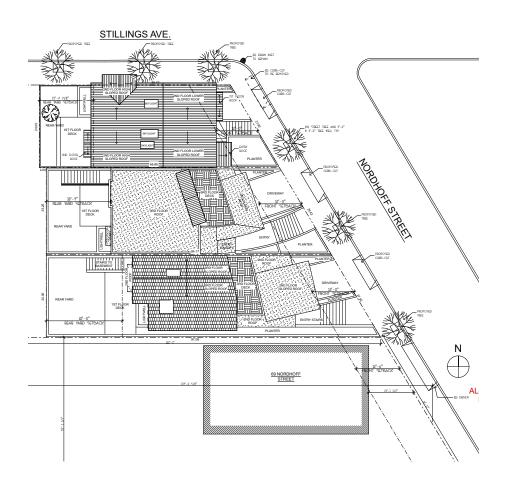


\*\* Original raw files were unavailable. Heights, locations, and camera angles in rendered images are approximate. All approximations made with available information to the best of her ability by Chelsea Allard, Interior Design Technologist.

### **2019 APPROVED DESIGN**

#### **BUILDING SQUARE FOOTAGES**

95 NORDHOFF: 2,014 SQ. FT. 91 NORDHOFF: 2,441 SQ. FT. 89 NORDHOFF: 2,506 SQ. FT.





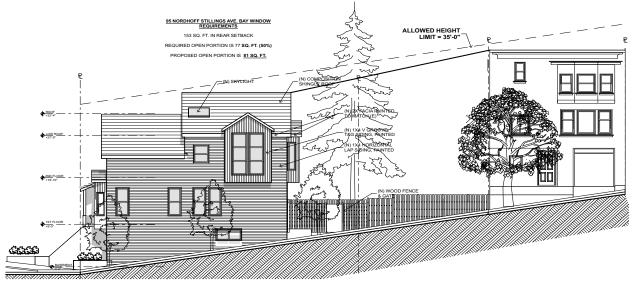
## **2019 APPROVED DESIGN**

### **OVERALL BUILDING HEIGHT**

95 NORDHOFF: 35'-0" 91 NORDHOFF: 35'-0" 89 NORDHOFF: 35'-0"



95 NORDHOFF EAST ELEVATION
SCALE: 1/8" = 1'-0"



95 NORDHOFF NORTH ELEVATION
SCALE: 1/8" = 1'-0"

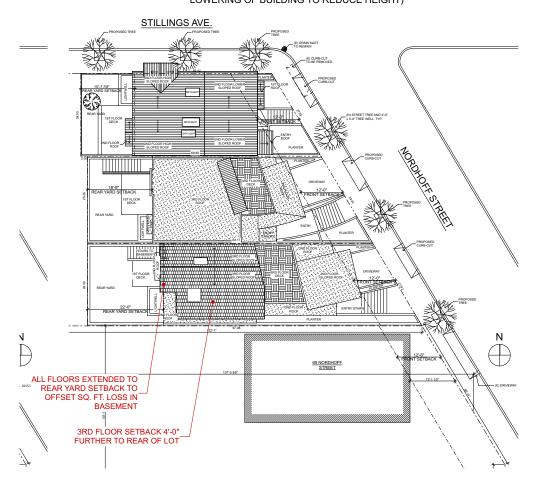
## **ALTERNATIVE #1**

### 2020 REDESIGN

### **BUILDING SQUARE FOOTAGES**

95 NORDHOFF: 2,014 SQ. FT. 91 NORDHOFF: 2,441 SQ. FT.

89 NORDHOFF: 2,800 SQ. FT.
(POTENTIAL LOSS OF 249 SQ. FT. @ BASEMENT DUE TO LOWERING OF BUILDING TO REDUCE HEIGHT)

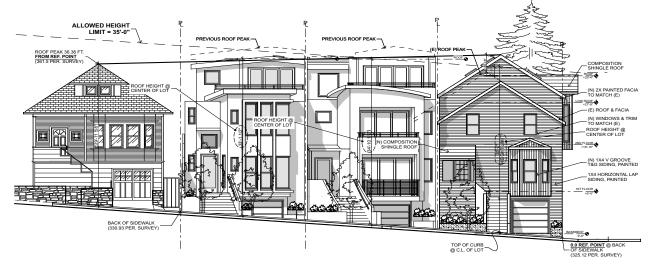




## **2020 REDESIGN**

### **OVERALL BUILDING HEIGHT**

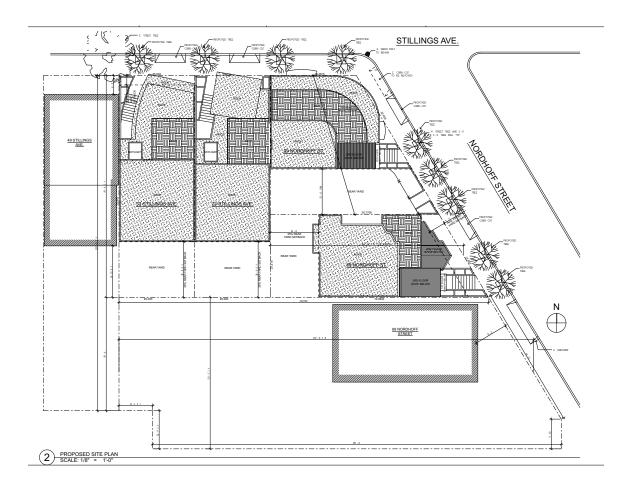
95 NORDHOFF: 33'-1" 91 NORDHOFF: 34'-10 1/2" 89 NORDHOFF: 33'-1 1/2"



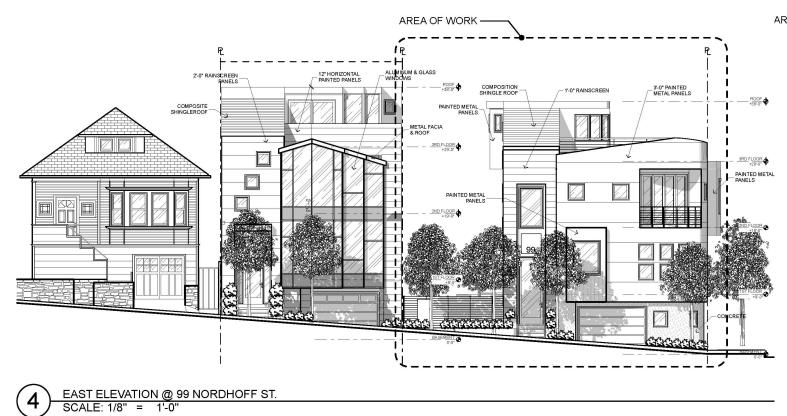
153 SQ. FT. IN REAR SETBACK

95 NORDHOFF NORTH ELEVATION SCALE: 1/8" = 1'-0"

95 NORDHOFF EAST ELEVATION SCALE: 1/8" = 1'-0"



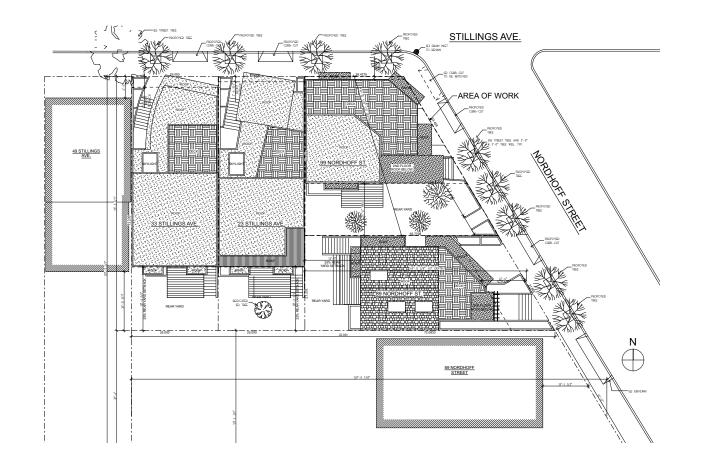




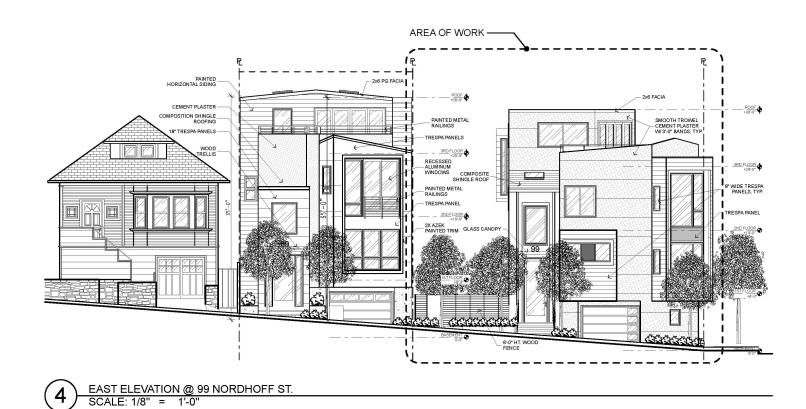


NORTH ELEVATION @ 99 NORDHOFF ST. SCALE: 1/8" = 1'-0"

# LATE 2015

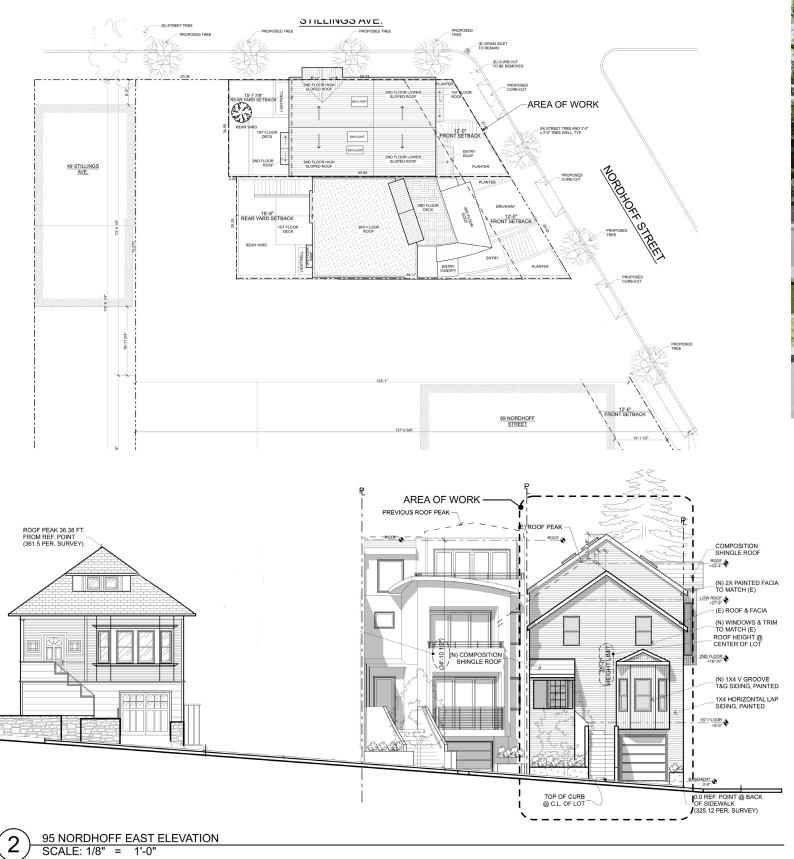




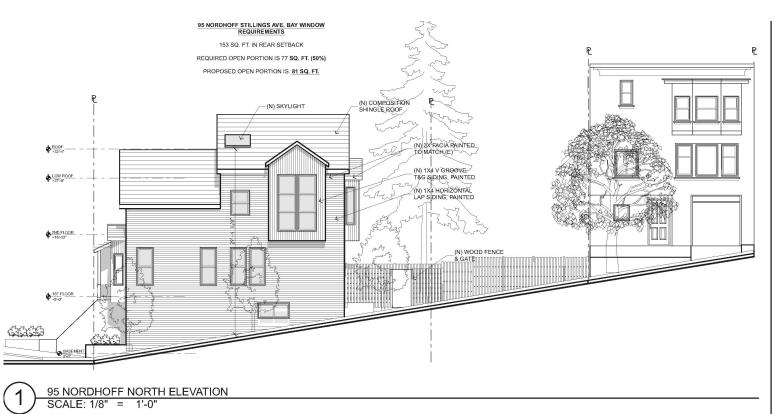




NORTH ELEVATION @ 99 NORDHOFF ST. SCALE: 1/8" = 1'-0"

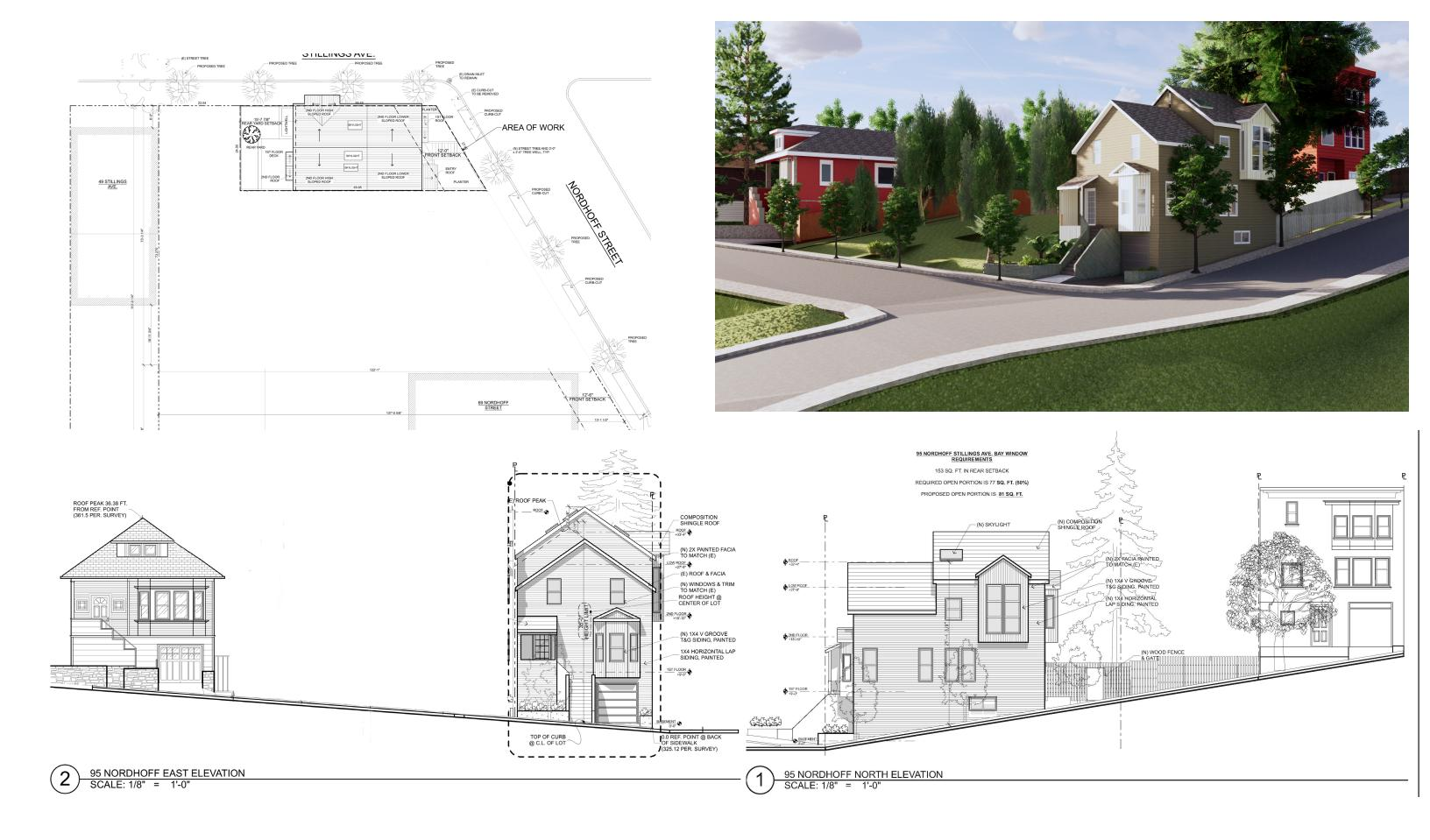




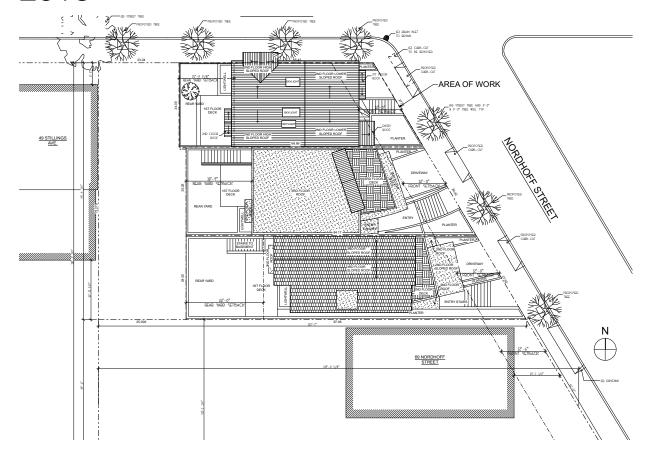


**ALTERNATIVE #2** 

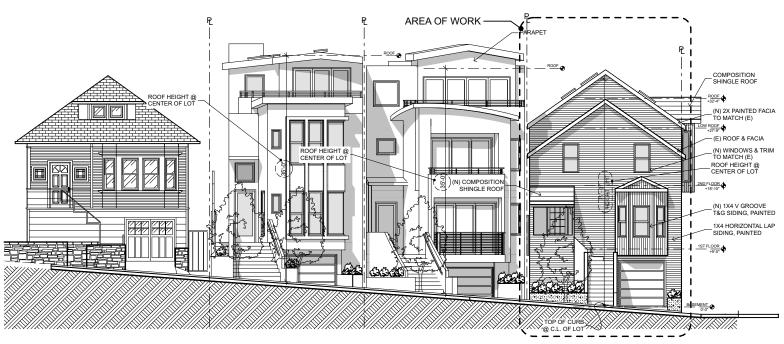
# **ALTERNATIVE #3**



# 2018







1 SO FIN NEAR BETRACK
REQUIRED OVER PORTION IS 78 AD. 17 (89%)
PROPOSED OPEN PORTION IS 18 SO. FT.

(N) SCALES ADER PORTION IS 18 SO. FT.

(N) SCALES ADER PORTION IS 18 SO. FT.

(N) TANGER POOP
(N) SAYLIGHT
(N) TANGE POOP
(N) TANGE

95 NORDHOFF EAST ELEVATION
SCALE: 1/8" = 1'-0"

















## Frederick T. Seher & Associates, Inc.

PROFESSIONAL LAND SURVEYORS

State License # 6216

June 17, 2020

John Kaufman for: 95 Nordhoff LLC 95 Nordhoff Street San Francisco, CA 94131

Re: Building Heights in the Vicinity of 95 Nordhoff Street, San Francisco, CA

Dear John,

We conducted a survey to determine building heights in conjunction with the subject site at 95 Nordhoff Street on June 16th 2020 at the following addresses:

25 Martha Avenue, 33 Martha Avenue, 37 Martha Avenue, 41 Martha Avenue, 88 Martha Avenue, 89 Martha Avenue, 22 Nordhoff Street, 65 Nordhoff Street, 541 Congo Street, 645 Congo Street, 701 Congo Street, 729 Congo Street, 750 Congo Street, 1221 Bosworth Street, 1223 Bosworth Street.

Building heights were determined by the difference from the highest peak or parapet elevation to the elevation of the top of curb at the centerline of the property where feasible.

Should you have any questions or concerns regarding the collection of the data or the procedures used, please feel free to contact me.

Sincerely,

Frederick T. Seher. PLS

Frederick of Scher



Enclosed: Excel Spreadsheet

841 LOMBARD STREET, SAN FRANCISCO, CA 94133 · PHONE (415) 921-7690 · FAX (415) 921-7655 · E-MAIL: info@sflandsurveyor.com

P:\Proj-20\2284-20\Deliverables & Submittals\95 Nordhoff Street Building Heights Letter.doc