File No	161097	_Committee Item No
_		Board Item No.

### **COMMITTEE/BOARD OF SUPERVISORS**

AGENDA PACKET CONTENTS LIST

Committee:	Government Audit and Oversight	Date November 3, 2016		
	pervisors Meeting	Date		
<b>Cmte Board</b>				
	Motion			
МП	Resolution			
	Ordinance			
HH	Legislative Digest			
HH	Budget and Legislative Analyst Report	r <b>t</b>		
HH	Youth Commission Report			
H	• • • • • • • • • • • • • • • • • • •			
	Introduction Form			
	Department/Agency Cover Letter and	or Report		
	MOU			
	Grant Information Form			
	Grant Budget			
	Subcontract Budget			
	Contract/Agreement			
$\square$	Form 126 – Ethics Commission			
Ħ Ħ	Award Letter	•		
	Application			
H H	Public Correspondence			
	T dbillo Collidopolidonico			
OTHER	(Use back side if additional space is r	needed)		
<del>                                      </del>	0 0 0 40/05/0045			
	Case Report - 10/05/2015			
M H	HPC Reso No. 793			
<u>X</u>	DRAFT Rehabilitation and Maintenance	Plan		
W L	DRAFT ASR Mills Act Valuation			
<b>Y</b>	Mills Act Application			
$\square$	Referral CEQA 10/25/2016			
	Referral FYI 10/25/2016			
T T				
H H				
Completed by: Erica Major Date October 28, 2016				
Completed b				

Resolution approving a Mills Act historical property contract between Dominique Lahaussois and David N. Low, the owners of 1338 Filbert Street, and the City and County of San Francisco, under Administrative Code, Chapter 71; and authorizing the Planning Director and the Assessor-Recorder to execute the historical property contract.

[Mills Act Historical Property Contract - 1338 Filbert Street]

WHEREAS, The California Mills Act (Government Code, Section 50280 et seq.) authorizes local governments to enter into a contract with the owners of a qualified historical property who agree to rehabilitate, restore, preserve, and maintain the property in return for property tax reductions under the California Revenue and Taxation Code; and

WHEREAS, The Planning Department has determined that the actions contemplated in this Resolution comply with the California Environmental Quality Act (California Public Resources Code, Sections 21000 et seq.); and

WHEREAS, Said determination is on file with the Clerk of the Board of Supervisors in File No. 161097, is incorporated herein by reference, and the Board herein affirms it; and

WHEREAS, San Francisco contains many historic buildings that add to its character and international reputation and that have not been adequately maintained, may be structurally deficient, or may need rehabilitation, and the costs of properly rehabilitating, restoring, and preserving these historic buildings may be prohibitive for property owners; and

WHEREAS, Administrative Code, Chapter 71, was adopted to implement the provisions of the Mills Act and to preserve these historic buildings; and

WHEREAS, 1338 Filbert Street is San Francisco Landmark No. 232, 1338 Filbert Cottages and thus qualifies as an historical property as defined in Administrative Code, Section 71.2; and

WHEREAS, A Mills Act application for an historical property contract has been submitted by Dominique Lahaussois and David N. Low, the owners of 1338 Filbert Street, detailing completed rehabilitation work and proposing a maintenance plan for the property; and

WHEREAS, As required by Administrative Code, Section 71.4(a), the application for the historical property contract for 1338 Filbert Street was reviewed by the Assessor's Office and the Historic Preservation Commission; and

WHEREAS, The Assessor-Recorder has reviewed the historical property contract and has provided the Board of Supervisors with an estimate of the property tax calculations and the difference in property tax assessments under the different valuation methods permitted by the Mills Act in its report transmitted to the Board of Supervisors on October 12, 2016, which report is on file with the Clerk of the Board of Supervisors in File No. 161097 and is hereby declared to be a part of this Resolution as if set forth fully herein; and

WHEREAS, The Historic Preservation Commission recommended approval of the historical property contract in its Resolution No. 793, including approval of the Rehabilitation Program and Maintenance Plan, attached to said Resolution, which is on file with the Clerk of the Board of Supervisors in File No. 161097 and is hereby declared to be a part of this resolution as if set forth fully herein; and

WHEREAS, The draft historical property contract between Dominique Lahaussois and David N. Low, the owners of 1338 Filbert Street, and the City and County of San Francisco is on file with the Clerk of the Board of Supervisors in File No. 161097 and is hereby declared to be a part of this resolution as if set forth fully herein; and

WHEREAS, The Board of Supervisors has conducted a public hearing pursuant to Administrative Code, Section 71.4(d) to review the Historic Preservation Commission's recommendation and the information provided by the Assessor's Office in order to determine whether the City should execute the historical property contract for 1338 Filbert Street; and

WHEREAS, The Board of Supervisors has balanced the benefits of the Mills Act to the owner of 1338 Filbert Street with the cost to the City of providing the property tax reductions authorized by the Mills Act, as well as the historical value of 1338 Filbert Street and the resultant property tax reductions, and has determined that it is in the public interest to enter into a historical property contract with the applicants; now, therefore, be it

RESOLVED, That the Board of Supervisors hereby approves the historical property contract between Dominique Lahaussois and David N. Low, the owners of 1338 Filbert Street, and the City and County of San Francisco; and, be it

FURTHER RESOLVED, That the Board of Supervisors hereby authorizes the Planning Director and the Assessor to execute the historical property contract.

File No. 161097

#### FORM SFEC-126: NOTIFICATION OF CONTRACT APPROVAL

(S.F. Campaign and Governmental Conduct Code § 1.126)

City Elective Officer Information (Please print clearly.)

Name of City elective officer(s):	City elective office(s) held:						
Members, Board of Supervisors	Members, Board of Supervisors						
Contractor Information (Please print clearly.)							
Name of contractor:							
1338 Filbert LLC	1338 Filbert LLC						
Please list the names of (1) members of the contractor's board of direction financial officer and chief operating officer; (3) any person who has a any subcontractor listed in the bid or contract; and (5) any political conditional pages as necessary.  Dominique Lahaussois David N. Low	n ownership of 20 percent or more in the contractor; (4)						
	<u> </u>						
Contractor address: 1338 Filbert Street, San Francisco, CA 94109							
Date that contract was approved:	Amount of contracts: \$6,107 (estimated property tax						
(By the SF Board of Supervisors)	savings)						
Describe the nature of the contract that was approved:							
Mills Act Historical Property Contract							
Comments:							
Comments,							
· · · · · · · · · · · · · · · · · · ·							
This continue to war a remarked by (about annihophic)							
This contract was approved by (check applicable):							
☐the City elective officer(s) identified on this form	•						
☑ a board on which the City elective officer(s) serves: San Fran	cisco Board of Supervisors  Name of Board						
☐ the board of a state agency (Health Authority, Housing Authori Board, Parking Authority, Redevelopment Agency Commission,	· ·						
Development Authority) on which an appointee of the City electrons.							
Development reactionity) on which all appointed of the City elect	ive officer(s) recreated on this form sits						
Print Name of Board							
·							
Filer Information (Please print clearly.)							
Name of filer: Angela Calvillo, Clerk of the Board	Contact telephone number: (415) 554-5184						
Address:	E-mail:						
City Hall, Room 244, 1 Dr. Carlton B. Goodlett Pl., San Francisco, CA	94102 Board.of.Supervisors@sfgov.org						
	·						
Signature of City Elective Officer (if submitted by City elective officer)	Date Signed						
Signature of Board Secretary or Clerk (if submitted by Board Secretary	or Clark) Data Signad						
Signature of Board Secretary of Cierk (If Submitted by Board Secretary	or Clerk) Date Signed						

#### BOARD of SUPERVISORS



City Hall 1 Dr. Carlton B. Goodlett Place, Room 244 San Francisco 94102-4689 Tel. No. 554-5184 Fax No. 554-5163 TDD/TTY No. 554-5227

October 25, 2016

File No. 161097

Lisa Gibson Acting Environmental Review Officer Planning Department 1650 Mission Street, 4th Floor San Francisco, CA 94103

Dear Ms. Gibson:

On October 18, 2016, Supervisor Farrell introduced the following legislation:

File No. 161097

Resolution approving a Mills Act historical property contract between Dominique Lahaussois and David N. Low, the owners of 1338 Filbert Street, and the City and County of San Francisco, under Administrative Code, Chapter 71; and authorizing the Planning Director and the Assessor-Recorder to execute the historical property contract.

This legislation is being transmitted to you for environmental review.

Angela Calvillo, Clerk of the Board

By: Erica Major, Assistant Clerk **Board of Supervisors** 

Attachment

Not defined as a project under CEQA Guidelines Joy Navarrete, Environmental Planning Sections 15378 and 15060(c)(2) because it does Jeanie Poling, Environmental Planning not result in a physical change in the environment. Individual projects enabled by this Ordinance would need subsequent CEQA review.

> Joy Navarrete

Digitally signed by Joy Navarrete DN: cn=Joy Navarrete, o=Planning, ou=Environmental Planning, email=joy.navarrete@sfgov.org, c=US Date: 2016.10.26 17:32:32 -07'00' October 11, 2016

Ms. Angela Calvillo, Clerk Board of Supervisors City and County of San Francisco City Hall, Room 244 1 Dr. Carlton B. Goodlett Place San Francisco, CA 94102

Re:

Transmittal of Planning Department Case Number: 2016-006229MLS

Mills Act Historical Property Contract Application for the following address: 1338 Filbert Street (San Francisco Landmark No. 232, 1338 Filbert Cottages)

BOS File No: (pending)

Historic Preservation Commission Recommendation: Approval

Dear Ms. Calvillo,

On October 5, 2015 the San Francisco Historic Preservation Commission (hereinafter "Commission") conducted a duly noticed public hearing at a regularly scheduled meeting to consider the proposed Mills Act Historical Property Contract for the property located at 1338 Filbert Street, San Francisco Landmark No. 232. At the October 5, 2015 hearing, the Commission voted to <u>recommend approval</u> of the attached draft Mills Act Historical Property Contract, rehabilitation and maintenance plans (hereinafter "Contract").

The Contract involves rehabilitation and maintenance plans that outline rehabilitation work and annual and long-term maintenance work to be performed. Please refer to the attached exhibits for specific work to be completed. The Contract will help the Project Sponsor mitigate these expenditures and will enable the Project Sponsor to maintain the property in excellent condition in the future.

The Planning Department will administer an inspection program to monitor the provisions of the Contract. This program will involve a yearly affidavit issued by the property owner verifying compliance with the approved maintenance and rehabilitation plans as well as a cyclical 5-year site inspection.

If you have any questions or require further information please do not hesitate to contact me.

Sincerely,

Aaron D Starr

Manager of Legislative Affairs

1650 Mission St. Suite 400 San Francisco, CA 94103-2479

Reception: 415.558.6378

Fax: 415.558.6409

Planning Information: 415.558.6377

### Transmittal Muterials CASE NO. 2016-006229MLS Mills Act Historical Property Contract

#### Attachments:

Historic Preservation Commission Resolution No. 793
Mills Act Contract Case Report, dated October 5, 2016
Draft Mills Act Historical Property Contract
Exhibits A & B: Draft Rehabilitation & Maintenance Plans
Draft Mills Act Valuation provided by the Assessor-Recorder's Office
Mills Act Application

#### CC:

Alisa Somera, Assistant Clerk
Derek Evans, Assistant Clerk
John Carroll, Legislative Clerk
Kanishka Burns, Aide to Supervisor Farrell
Andrea Ruiz-Esquide, Deputy City Attorney



## Historic Preservation Commission Resolution No. 793

**HEARING DATE OCTOBER 5, 2016** 

1650 Mission St. Suite 400 San Francisco, CA 94103-2479

Reception: 415,558,6378

Fax:

415.558.6409

Planning Information: 415.558.6377

Filing Dates:

May 1, 2015

Case No.:

2016-006229MLS

Project Address:

1338 Filbert Street

Landmark District:

City landmark No. 232, 1338 Filbert Cottages

Zoning:

RH-2 (Residential – House, Two Family)

40-X Height and Bulk District

Block/Lot:

0524/031-034

Applicant:

Dominique Lahaussois and David N. Low

30 Blackstone Court

San Francisco, CA 94123

Staff Contact:

Shannon Ferguson - (415) 575-9074

shannon.ferguson@sfgov.org

Reviewed By:

Tim Frye -- (415) 575-6822

tim.frye@sfgov.org

ADOPTING FINDINGS RECOMMENDING TO THE BOARD OF SUPERVISORS APPROVAL OF THE MILLS ACT HISTORICAL PROPERTY CONTRACT, REHABILITATION PROGRAM, AND MAINTENANCE PLAN FOR 1338 FILBERT STREET:

WHEREAS, The Mills Act, California Government Code Sections 50280 *et seq.* ("the Mills Act") authorizes local governments to enter into contracts with owners of private historical property who assure the rehabilitation, restoration, preservation and maintenance of a qualified historical property; and

WHEREAS, In accordance with Article 1.9 (commencing with Section 439) of Chapter 3 of Part 2 of Division 1 of the California Revenue and Taxation Code, the City and County of San Francisco may provide certain property tax reductions, such as those provided for in the Mills Act; and

WHEREAS, Ordinance No. 191-96 amended the San Francisco Administrative Code by adding Chapter 71, to implement Mills Act locally; and

WHEREAS, The Planning Department has determined that the actions contemplated in this Resolution are categorically exempt from with the California Environmental Quality Act (California Public Resources Code Sections 21000 et seq.) under section 15331; and

**WHEREAS**, The existing building located at 1338 Filbert Street is City landmark No. 232, 1338 Filbert Cottages, and thus qualifies as a historic property; and

WHEREAS, The Planning Department has reviewed the Mills Act Application, Historical Property Contract, Rehabilitation Program, and Maintenance Plan for 1338 Filbert Street, which are located in Case Docket No. 2016-006229MLS. The Planning Department recommends approval of the Mills Act Historical Property Contract, Rehabilitation Program, and Maintenance Plan; and

WHEREAS, The Historic Preservation Commission (HPC) recognizes the historic building at 1338 Filbert Street as an historical resource and believes the Rehabilitation Program and Maintenance Plan are appropriate for the property; and

WHEREAS, At a duly noticed public hearing held on October 5, 2016, the Historic Preservation Commission reviewed documents, correspondence and heard oral testimony on the Mills Act Application, Historical Property Contract, Rehabilitation Program, and Maintenance Plan for 1338 Filbert Street, which are located in Case Docket No. 2016-006229MLS.

**THEREFORE BE IT RESOLVED** That the Historic Preservation Commission hereby recommends that the Board of Supervisors approve the Mills Act Historical Property Contract, including Rehabilitation Program and Maintenance Plan for the historic building located at 1338 Filbert Street, attached herein as Exhibits A and B, and fully incorporated by this reference.

**BE IT FURTHER RESOLVED** That the Historic Preservation Commission hereby directs its Commission Secretary to transmit this Resolution, the Mills Act Historical Property Contract, Rehabilitation Program, and Maintenance Plan for 1338 Filbert Street, and other pertinent materials in the case file 2016-006229MLS to the Board of Supervisors.

I hereby certify that the foregoing Resolution was ADOPTED by the Historic Preservation Commission on October 5, 2016.

Ionas P. Ionin

Commissions Secretary

AYES:

K. Hasz, A. Hyland, E. Johnsk, R. Johns, D. Matsuda, J. Pearlman, A. Wolfram

NOES:

None

ABSENT:

None

ADOPTED:

October 5, 2016



### Mills Act Contracts Case Report

1650 Mission St. Suite 400 San Francisco. CA 94103-2479

Hearing Date: October 5, 2015

Reception: 415.558.6378

Fax:

415,558,6409

Planning Information: 415.558.6377

Project Address:

Landmark District:

a. Filing Date:

Zoning:

Case No.:

**Duboce Park Landmark District** 

RTO (Residential Transit Oriented District)

40-X Height and Bulk District

Block/Lot: 0866/009

Applicant: Jason Monberg & Karli Sager

May 1, 2015

2016-006192MLS

101-105 Steiner

56 Potomac Street San Francisco, CA94117

b. Filing Date:

May 1, 2015

Case No .:

2016-006185MLS

Project Address:

361 Oak Street

Landmark District:

Individually listed in the California Register of Historical Resources

Zoning:

RTO (Residential Transit Oriented District)

40-X Height and Bulk District

Block/Lot:

0839/023

Applicant:

Christopher J. Ludwig and Liesl Ludwig

361 Oak Street

San Francisco, CA 94102

c. Filing Date:

May 1, 2015

Case No .:

2016-006181MLS

Project Address:

1036 Vallejo Street

Landmark District:

Russian Hill-Vallejo Street Crest National Register Historic District

Zoning:

RH-2 (Residential-House, Two Family)

40-X Height and Bulk District

Block/Lot:

0127/007

Applicant:

Kian Beyzavi & Hamid Amiri

227 14th Ave

San Francisco, CA 94118

d. Filing Date:

May 1, 2015

Case No.:

2016-006229MLS

Project Address:

1338 Filbert Street

Landmark District:

San Francisco Landmark No 232, 1338 Filbert Cottages

Zoning:

RH-2 (Residential-House, Two Family)

40-X Height and Bulk District

Block/Lot:

0524/031, 0524/032, 0524/033, 0524/034

www.sfplanning.org

#### Mill Act Applications October 5, 2016

2016-006192MLS; 2016-006185MLS; 2016-006181MLS; 2016-006229MLS 101-105 Steiner Street; 361 Oak Street; 1036 Vallejo Street; 1338 Filbert Street

Applicant:

Dominique Lahaussois & David N. Low 30 Blackstone Court

San Francisco, CA 94123

#### PROPERTY DESCRIPTIONS

a. <u>101-105 Steiner Street</u>: The subject property is located on the west side of Steiner Street between Hermann and Waller streets; the south elevation abuts Duboce Park. Assessor's Block 0866, Lot 009. The subject property is within a RTO (Residential Transit Oriented District) Zoning District and a 40-X Height and Bulk District. The property is a contributor to the Duboce Park Landmark District. It is a three-story plus basement, wood frame, multiple family building designed in the Edwardian style and constructed in 1903.

- b. 361 Oak Street: The subject property is located on the south side of Oak Street between Laguna and Octavia streets. Assessor's Block 0839, Lot 023. The subject property is located within a RTO (Residential Transit Oriented District) and a 40-X Height and Bulk District. The property is individually listed on the California Register of Historical Resources, located in the Hayes Valley Residential Historic District. It is a two-story, wood frame, single-family dwelling designed in the Italianate style and built in 1885.
- c. 1036 Vallejo Street: The subject property is located on the north side of Vallejo Street between Jones and Taylor streets. Assessor's Block 0127, Lot 007. The subject property is located within a RH-2 (Residential House, Two Family) and a 40-X Height and Bulk District. The property is a contributor to the Russian Hill-Vallejo Street Crest National Register of Historic Places District. It is a two and half-story, wood frame, single-family dwelling designed in the Shingle style and built in 1906.
- d. 1338 Filbert Street: The subject property is located on the north side of Filbert Street between Polk and Larkin streets. Assessor's Block 0524/031, 0524/032, 0524/033, 0524/034. The subject property is located within a RH-2 (Residential House, Two Family) and a 40-X Height and Bulk District. The property is San Francisco Landmark No. 232, 1338 Filbert Cottages. It consists of four, two-story, wood frame, single family dwellings designed in a vernacular post-earthquake period style with craftsman references and built in 1907 with a 1943 addition.

#### PROJECT DESCRIPTION

This project is a Mills Act Historical Property Contract application.

#### **MILLS ACT REVIEW PROCESS**

Once a Mills Act application is received, the matter is referred to the Historic Preservation Commission (HPC) for review. The HPC shall conduct a public hearing on the Mills Act application, historical property contract, and proposed rehabilitation and maintenance plan, and make a recommendation for approval or disapproval to the Board of Supervisors.

The Board of Supervisors will hold a public hearing to review and approve or disapprove the Mills Act application and contract. The Board of Supervisors shall conduct a public hearing to review the Historic Preservation Commission recommendation, information provided by the Assessor's Office, and any other information the Board requires in order to determine whether the City should execute a historical property contract for the subject property.

The Board of Supervisors shall have full discretion to determine whether it is in the public interest to enter into a Mills Act contract and may approve, disapprove, or modify and approve the terms of the contract. Upon approval, the Board of Supervisors shall authorize the Director of Planning and the Assessor-Recorder's Office to execute the historical property contract.

#### MILLS ACT REVIEW PROCEDURES

The Historic Preservation Commission is requested to review and make recommendations on the following:

- The draft Mills Act Historical Property Contract between the property owner and the City and County of San Francisco.
- The proposed rehabilitation and maintenance plan.

The Historic Preservation Commission may also comment in making a determination as to whether the public benefit gained through restoration, continued maintenance and preservation of the property is sufficient to outweigh the subsequent loss of property taxes to the City.

#### **APPLICABLE PRESERVATION STANDARDS**

Ordinance No. 191-96 amended the San Francisco Administrative Code by adding Chapter 71 to implement the California Mills Act, California Government Code Sections 50280 *et seq.* The Mills Act authorizes local governments to enter into contracts with private property owners who will rehabilitate, restore, preserve, and maintain a "qualified historical property." In return, the property owner enjoys a reduction in property taxes for a given period. The property tax reductions must be made in accordance with Article 1.9 (commencing with Section 439) of Chapter 3 of Part 2 of Division 1 of the California Revenue and Taxation Code.

#### **TERM**

Mills Act contracts must be made for a minimum term of ten years. The ten-year period is automatically renewed by one year annually to create a rolling ten-year term. One year is added automatically to the initial term of the contract on the anniversary date of the contract, unless notice of nonrenewal is given or the contract is terminated. If the City issues a notice of nonrenewal, then one year will no longer be added to the term of the contract on its anniversary date and the contract will only remain in effect for the remainder of its term. The City must monitor the provisions of the contract until its expiration and may terminate the Mills Act contract at any time if it determines that the owner is not complying with the terms of the contract or the legislation. Termination due to default immediately ends the contract term. Mills Act contracts remain in force when a property is sold.

#### **ELIGIBILITY**

San Francisco Administrative Code Chapter 71, Section 71.2, defines a "qualified historic property" as one that is not exempt from property taxation and that is one of the following:

- (a) Individually listed in the National Register of Historic Places;
- (b) Listed as a contributor to an historic district included on the National Register of Historic Places;
- (c) Designated as a City landmark pursuant to San Francisco Planning Code Article 10;
- (d) Designated as contributory to a landmark district designated pursuant to San Francisco Planning Code Article 10; or
- (e) Designated as significant (Categories I or II) or contributory (Categories III or IV) to a conservation district designated pursuant to San Francisco Planning Code Article 11.

All properties that are eligible under the criteria listed above must also meet a tax assessment value to be eligible for a Mills Act Contract. The tax assessment limits are listed below:

#### Residential Buildings

Eligibility is limited to a property tax assessment value of not more than \$3,000,000.

#### Commercial, Industrial or Mixed Use Buildings

Eligibility is limited to a property tax assessment value of not more than \$5,000,000.

Properties may be exempt from the tax assessment values if it meets any one of the following criteria:

- The qualified historic property is an exceptional example of architectural style or represents a work of a master architect or is associated with the lives of persons important to local or national history; or
- Granting the exemption will assist in the preservation and rehabilitation of a historic structure (including unusual and/or excessive maintenance requirements) that would otherwise be in danger of demolition, deterioration, or abandonment;

Properties applying for a valuation exemption must provide evidence that it meets the exemption criteria, including a historic structure report to substantiate the exceptional circumstances for granting the exemption. The Historic Preservation Commission shall make specific findings in determining whether to recommend to the Board of Supervisors that the valuation exemption should be approved. Final approval of this exemption is under the purview of the Board of Supervisors.

#### PUBLIC/NEIGHBORHOOD INPUT

The Department has not received any public comment regarding the Mills Act Historical Property Contract.

#### STAFF ANAYLSIS

The Department received six Mills Act applications by the May 1, 2015 filing date. One application, 166 Geary (Block/Lot: 0127/007), was incomplete. 53-57 Potomac Street (0865/009) did not receive a first year

reduction and the application was withdrawn by the Project Sponsor. The Project Sponsors, Planning Department Staff, and the Office of the City Attorney have negotiated the remaining five attached draft historical property contracts, which include a draft rehabilitation and maintenance plan for the historic building. Department Staff believes the draft historical property contracts and plans are adequate.

a. 101-105 Steiner Street: As detailed in the Mills Act application, the applicant proposes to rehabilitate and maintain the historic property. Staff determined that the proposed work, detailed in the attachments, is consistent with the Secretary of Interior's Standards for Rehabilitation, Preservation and Restoration.

The subject property is currently valued by the Assessor's Office as under \$3,000,000 (see attached Market Analysis and Income Approach reports) and did not require a Historic Structure Report. The subject property qualifies for an exemption as a contributor to the Duboce Park Historic District under Article 10 of the Planning Code.

The applicant has already completed a partial foundation improvement to the enclosed porch at the rear of the building. The proposed Rehabilitation Plan includes repair and in-kind replacement of double-hung, wood sash windows; roof repair and replacement; seismic upgrade; replacement of non-original siding with compatible wood siding on enclosed rear porch; siding repair; and painting.

The proposed Maintenance Plan includes annual inspection of the roof and drainage systems; attic; exterior wood siding; windows; porch; basement and foundation with in-kind repair of any deteriorated elements as necessary. Any needed repairs will be made in kind and will avoid altering, removing or obscuring character-defining features of the building.

No changes to the use of the property are proposed. Please refer to the attached Rehabilitation and Maintenance Plan for a full description of the proposed work. The attached draft historical property contract will help the applicant mitigate these expenditures and will induce the applicant to maintain the property in excellent condition in the future.

b. 361 Oak Street: As detailed in the Mills Act application, the applicant proposes to rehabilitate and maintain the historic property. Staff determined that the proposed work, detailed in the attachments, is consistent with the Secretary of Interior's Standards for Rehabilitation, Preservation and Restoration.

The subject property is currently valued by the Assessor's Office as under \$3,000,000 (see attached Market Analysis and Income Approach reports) and did not require a Historic Structure Report. The subject property qualifies for an exemption as an individually listed property on the California Register of Historic Resources, located in Hayes Valley Residential Historic District.

The proposed Rehabilitation Plan includes consultation with a structural engineer on possible need for seismic upgrade; new compatible wood windows; new roof; and painting.

The proposed Maintenance Plan includes annual inspection siding, windows, and gutters; and inspection of the roof and cast iron fencing every five years with in-kind repair of any deteriorated elements as necessary Any needed repairs will be made in kind and will avoid altering, removing or obscuring character-defining features of the building.

No changes to the use of the property are proposed. Please refer to the attached Rehabilitation and Maintenance Plan for a full description of the proposed work. The attached draft historical property contract will help the applicant mitigate these expenditures and will induce the applicant to maintain the property in excellent condition in the future.

c. 1036 Vallejo Street: As detailed in the Mills Act application, the applicant proposes to rehabilitate and maintain the historic property. Staff determined that the proposed work, detailed in the attachments, is consistent with the Secretary of Interior's Standards for Rehabilitation, Preservation and Restoration.

The subject property is currently valued by the Assessor's Office as under \$3,000,000 (see attached Market Analysis and Income Approach reports) and did not require a Historic Structure Report. The subject property qualifies for an exemption as a contributor to the Russian Hill-Vallejo Crest National Register Historic District.

The proposed Rehabilitation Plan includes repair and in-kind replacement of multi-pane, double-hung, wood sash windows; seismic upgrade; in-kind repair to wood trim and shingles; roof and gutter repair; and in-kind repair to front stairs.

The proposed Maintenance Plan includes annual inspection of the windows, wood siding and shingles, and gutters; as well as inspection of the roof every five years with in-kind repair of any deteriorated elements as necessary. Any needed repairs will be made in kind and will avoid altering, removing or obscuring character-defining features of the building.

No changes to the use of the property are proposed. Please refer to the attached Rehabilitation and Maintenance Plan for a full description of the proposed work. The attached draft historical property contract will help the applicant mitigate these expenditures and will induce the applicant to maintain the property in excellent condition in the future.

d. 1338 Filbert Street: As detailed in the Mills Act application, the applicant proposes to rehabilitate and maintain the historic property. Staff determined that the proposed work, detailed in the attachments, is consistent with the Secretary of Interior's Standards for Rehabilitation, Preservation and Restoration.

The subject property is currently valued by the Assessor's Office as over \$3,000,000 (all four parcels; see attached Market Analysis and Income Approach reports). The subject property qualifies for an exemption as it is designated San Francisco Landmark No. 232, 1338 Filbert Cottages. A Historic Structure Report was required in order to demonstrate that granting the exemption would assist in the preservation of a property that might otherwise be in danger of demolition or substantial alterations

The applicant has already completed a substantial rehabilitation work to the property, including historic resource protection during construction; seismic upgrade; in-kind roof replacement; and in-kind gutter replacement. The proposed Rehabilitation Plan includes retention and in-kind replacement of siding; structural reframing; retention and in-kind replacement of doors and windows; exterior painting; and restoration of the garden.

The proposed Maintenance Plan includes annual inspection of the garden, downspouts, gutters and drainage; inspection of doors and windows, millwork every two years; inspection of wood siding and trim every three years; selected repainting every four years; and inspection of the roof every five years with in-kind repair of any deteriorated elements as necessary. Any needed repairs will be made in kind and will avoid altering, removing or obscuring character-defining features of the building.

No changes to the use of the property are proposed. Please refer to the attached Rehabilitation and Maintenance Plan for a full description of the proposed work. The attached draft historical property contract will help the applicant mitigate these expenditures and will induce the applicant to maintain the property in excellent condition in the future.

#### PLANNING DEPARTMENT RECOMMENDATION

Based on information received from the Assessor-Recorder, 101-105 Steiner Street will receive an estimated 44.5% first year reduction; 361 Oak Street will receive an estimated 55.0% first year reduction; 1036 Vallejo Street will receive an estimated 28.1% first year reduction; and 1338 Filbert Street #1 will not receive a first year reduction, 1338 Filbert Street #2 will receive a 22.7% first year reduction, 1338 Filbert Street #3 will receive a 12.2% first year reduction, and 1338 Filbert Street #4 will receive a 0.5% reduction as a result of the Mills Act Contract.

The Planning Department recommends that the Historic Preservation Commission adopt a resolution recommending approval of these Mills Act Historical Property Contracts and Rehabilitation and Maintenance Plans to the Board of Supervisors.

#### ISSUES AND OTHER CONSIDERATIONS

Mills Act Contract property owners are required to submit an annual affidavit demonstrating compliance with Rehabilitation and Maintenance Plans.

#### HISTORIC PRESERVATION COMMISSION ACTIONS

Review and adopt a resolution for each property:

- 1. Recommending to the Board of Supervisors the approval of the proposed Mills Act Historical Property Contract between the property owner(s) and the City and County of San Francisco;
- 2. Approving the proposed Mills Act Rehabilitation and Maintenance Plan for each property.

#### Attachments:

#### Mill Act Applications October 5, 2016

2016-006192MLS; 2016-006185MLS; 2016-006181MLS; 2016-006229MLS 101-105 Steiner Street; 361 Oak Street; 1036 Vallejo Street; 1338 Filbert Street

#### a. 101-105 Steiner Street

**Draft Resolution** 

**Draft Mills Act Historical Property Contract** 

Draft Rehabilitation Program& Maintenance Plan

Draft Mills Act Valuation provided by the Assessor-Recorder's Office

Mills Act Application

#### b. 361 Oak Street

**Draft Resolutions** 

Draft Mills Act Historical Property Contract

Draft Rehabilitation Program & Maintenance Plan

Draft Mills Act Valuation provided by the Assessor-Recorder's Office

Mills Act Application

#### c. 1036 Vallejo Street

**Draft Resolution** 

Draft Mills Act Historical Property Contract

Draft Rehabilitation Program & Maintenance Plan

Draft Mills Act Valuation provided by the Assessor-Recorder's Office

Mills Act Application

#### d. 1338 Filbert Street

**Draft Resolution** 


Draft Mills Act Historical Property Contract

Draft Rehabilitation Program & Maintenance Plan

Draft Mills Act Valuation provided by the Assessor-Recorder's Office

Mills Act Application and Historic Structure Report

## SITE PHOTO



## AERIAL PHOTO



SUBJECT PROPERTY

# DRAFT MILLS ACT HISTORICAL PROPERTY CONTRACT

Recording Requested by, and when recorded, send notice to: Shannon Ferguson 1650 Mission Street, Suite 400 San Francisco, CA 94103

#### CALIFORNIA MILLS ACT HISTORIC PROPERTY AGREEMENT 1338 FILBERT STREET SAN FRANCISCO, CALIFORNIA

THIS AGREEMENT is entered into by and between the City and County of San Francisco, a California municipal corporation ("City") and 1338 Filbert LLC ("Owners").

#### **RECITALS**

Owners are the owners of the property located at 1338 Filbert Street, in San Francisco, California (Block 0524, Lots 031, 032, 033, and 034). The building located at 1338 Filbert Street is designated as a Landmark No. 232 pursuant to Article 10 of the Planning Code, and is also known as the "Historic Property". The Historic Property is a Qualified Historic Property, as defined under California Government Code Section 50280.1.

Owners desire to execute a rehabilitation and ongoing maintenance project for the Historic Property. Owners' application calls for the rehabilitation and restoration of the Historic Property according to established preservation standards, which it estimates will cost Nine hundred thousand dollars (\$900,000.00). (See Rehabilitation Plan, Exhibit A.) Owners' application calls for the maintenance of the Historic Property according to established preservation standards, which is estimated will cost approximately eighteen thousand dollars (\$18,000.00) annually (See Maintenance Plan, Exhibit B).

The State of California has adopted the "Mills Act" (California Government Code Sections 50280-50290, and California Revenue & Taxation Code, Article 1.9 [Section 439 et seq.]) authorizing local governments to enter into agreements with property Owners to reduce their property taxes, or to prevent increases in their property taxes, in return for improvement to and maintenance of historic properties. The City has adopted enabling legislation, San Francisco Administrative Code Chapter 71, authorizing it to participate in the Mills Act program.

Owners desire to enter into a Mills Act Agreement (also referred to as a "Historic Property Agreement") with the City to help mitigate anticipated expenditures to restore and maintain the Historic Property. The City is willing to enter into such Agreement to mitigate these expenditures and to induce Owners to restore and maintain the Historic Property in excellent condition in the future.

NOW, THEREFORE, in consideration of the mutual obligations, covenants, and conditions contained herein, the parties hereto do agree as follows:

1. <u>Application of Mills Act.</u> The benefits, privileges, restrictions and obligations provided for in the Mills Act shall be applied to the Historic Property during the time that this Agreement is in effect commencing from the date of recordation of this Agreement.

- Rehabilitation of the Historic Property. Owners shall undertake and complete the work set forth in Exhibit A ("Rehabilitation Plan") attached hereto according to certain standards and requirements. Such standards and requirements shall include, but not be limited to: the Secretary of the Interior's Standards for the Treatment of Historic Properties ("Secretary's Standards"); the rules and regulations of the Office of Historic Preservation of the California Department of Parks and Recreation ("OHP Rules and Regulations"); the State Historical Building Code as determined applicable by the City; all applicable building safety standards; and the requirements of the Historic Preservation Commission, the Planning Commission, and the Board of Supervisors, including but not limited to any Certificates of Appropriateness approved under Planning Code Article 10. The Owners shall proceed diligently in applying for any necessary permits for the work and shall apply for such permits within no more than six (6) months after recordation of this Agreement, shall commence the work within six (6) months of receipt of necessary permits, and shall complete the work within three (3) years from the date of receipt of permits. Upon written request by the Owners, the Zoning Administrator, at his or her discretion, may grant an extension of the time periods set forth in this paragraph. Owners may apply for an extension by a letter to the Zoning Administrator, and the Zoning Administrator may grant the extension by letter without a hearing. Work shall be deemed complete when the Director of Planning determines that the Historic Property has been rehabilitated in accordance with the standards set forth in this Paragraph. Failure to timely complete the work shall result in cancellation of this Agreement as set forth in Paragraphs 12 and 13 herein.
- 3. <u>Maintenance</u>. Owners shall maintain the Historic Property during the time this Agreement is in effect in accordance with the standards for maintenance set forth in Exhibit B ("Maintenance Plan"), the Secretary's Standards; the OHP Rules and Regulations; the State Historical Building Code as determined applicable by the City; all applicable building safety standards; and the requirements of the Historic Preservation Commission, the Planning Commission, and the Board of Supervisors, including but not limited to any Certificates of Appropriateness approved under Planning Code Article 10.
- Damage. Should the Historic Property incur damage from any cause whatsoever, which damages fifty percent (50%) or less of the Historic Property, Owners shall replace and repair the damaged area(s) of the Historic Property. For repairs that do not require a permit, Owners shall commence the repair work within thirty (30) days of incurring the damage and shall diligently prosecute the repair to completion within a reasonable period of time, as determined by the City. Where specialized services are required due to the nature of the work and the historic character of the features damaged, "commence the repair work" within the meaning of this paragraph may include contracting for repair services. For repairs that require a permit(s), Owners shall proceed diligently in applying for any necessary permits for the work and shall apply for such permits within no more than sixty (60) days after the damage has been incurred, commence the repair work within one hundred twenty (120) days of receipt of the required permit(s), and shall diligently prosecute the repair to completion within a reasonable period of time, as determined by the City. Upon written request by the Owners, the Zoning Administrator, at his or her discretion, may grant an extension of the time periods set forth in this paragraph. Owners may apply for an extension by a letter to the Zoning Administrator, and the Zoning Administrator may grant the extension by letter without a hearing. All repair work shall comply with the design and standards established for the Historic Property in Exhibits A and B attached hereto and Paragraph 3 herein. In the case of damage to twenty percent (20%) or more of the Historic Property due to a catastrophic event, such as an earthquake, or in the case of damage from any cause whatsoever that destroys more than fifty percent (50%) of the Historic Property, the City and Owners may mutually agree to terminate this Agreement. Upon such termination, Owners shall not be obligated to pay the cancellation fee set forth in Paragraph 13 of this Agreement. Upon such termination, the City shall assess the full value of the Historic Property without regard to any restriction imposed upon the Historic Property by this Agreement and Owners shall

pay property taxes to the City based upon the valuation of the Historic Property as of the date of termination.

- 5. <u>Insurance.</u> Owners shall secure adequate property insurance to meet Owners' repair and replacement obligations under this Agreement and shall submit evidence of such insurance to the City upon request.
- 6. <u>Inspections and Compliance Monitoring.</u> Prior to entering into this Agreement and every five years thereafter, and upon seventy-two (72) hours advance notice, Owners shall permit any representative of the City, the Office of Historic Preservation of the California Department of Parks and Recreation, or the State Board of Equalization, to inspect of the interior and exterior of the Historic Property, to determine Owners' compliance with this Agreement. Throughout the duration of this Agreement, Owners shall provide all reasonable information and documentation about the Historic Property demonstrating compliance with this Agreement, as requested by any of the above-referenced representatives.
- 7. <u>Term.</u> This Agreement shall be effective upon the date of its recordation and shall be in effect for a term of ten years from such date ("Term"). As provided in Government Code section 50282, one year shall be added automatically to the Term, on each anniversary date of this Agreement, unless notice of nonrenewal is given as set forth in Paragraph 9 herein.
- 8. <u>Valuation.</u> Pursuant to Section 439.4 of the California Revenue and Taxation Code, as amended from time to time, this Agreement must have been signed, accepted and recorded on or before the lien date (January 1) for a fiscal year (the following July 1-June 30) for the Historic Property to be valued under the taxation provisions of the Mills Act for that fiscal year.
- 9. Notice of Nonrenewal. If in any year of this Agreement either the Owners or the City desire not to renew this Agreement, that party shall serve written notice on the other party in advance of the annual renewal date. Unless the Owners serves written notice to the City at least ninety (90) days prior to the date of renewal or the City serves written notice to the Owners sixty (60) days prior to the date of renewal, one year shall be automatically added to the Term of the Agreement. The Board of Supervisors shall make the City's determination that this Agreement shall not be renewed and shall send a notice of nonrenewal to the Owners. Upon receipt by the Owners of a notice of nonrenewal from the City, Owners may make a written protest. At any time prior to the renewal date, City may withdraw its notice of nonrenewal. If either party serves notice of nonrenewal of this Agreement, this Agreement shall remain in effect for the balance of the period remaining since the original execution or the last renewal of the Agreement, as the case may be. Thereafter, the Owners shall pay property taxes to the City without regard to any restriction imposed on the Historic Property by this Agreement, and based upon the Assessor's determination of the fair market value of the Historic Property as of expiration of this Agreement.
- 10. Payment of Fees. As provided for in Government Code Section 50281.1 and San Francisco Administrative Code Section 71.6, upon filing an application to enter into a Mills Act Agreement with the City, Owners shall pay the City the reasonable costs related to the preparation and approval of the Agreement. In addition, Owners shall pay the City for the actual costs of inspecting the Historic Property, as set forth in Paragraph 6 herein.
- 11. <u>Default.</u> An event of default under this Agreement may be any one of the following:
- (a) Owners' failure to timely complete the rehabilitation work set forth in Exhibit A, in accordance with the standards set forth in Paragraph 2 herein;
- (b) Owners' failure to maintain the Historic Property as set forth in Exhibit B, in accordance with the requirements of Paragraph 3 herein;

(c) Owners' failure to repair any damage to the Historic Property in a timely manner, as provided in Paragraph 4 herein;

(d) Owners' failure to allow any inspections or requests for information, as provided in

Paragraph 6 herein;

(e) Owners' failure to pay any fees requested by the City as provided in Paragraph 10 herein;

(f) Owners' failure to maintain adequate insurance for the replacement cost of the Historic Property, as required by Paragraph 5 herein; or

(g) Owners' failure to comply with any other provision of this Agreement.

An event of default shall result in Cancellation of this Agreement as set forth in Paragraphs 12 and 13 herein, and payment of the Cancellation Fee and all property taxes due upon the Assessor's determination of the full value of the Historic Property as set forth in Paragraph 13 herein. In order to determine whether an event of default has occurred, the Board of Supervisors shall conduct a public hearing as set forth in Paragraph 12 herein prior to cancellation of this Agreement.

- 12. <u>Cancellation.</u> As provided for in Government Code Section 50284, City may initiate proceedings to cancel this Agreement if it makes a reasonable determination that Owners have breached any condition or covenant contained in this Agreement, has defaulted as provided in Paragraph 11 herein, or has allowed the Historic Property to deteriorate such that the safety and integrity of the Historic Property is threatened or it would no longer meet the standards for a Qualified Historic Property. In order to cancel this Agreement, City shall provide notice to the Owners and to the public and conduct a public hearing before the Board of Supervisors as provided for in Government Code Section 50285. The Board of Supervisors shall determine whether this Agreement should be cancelled.
- 13. <u>Cancellation Fee.</u> If the City cancels this Agreement as set forth in Paragraph 12 above, and as required by Government Code Section 50286, Owners shall pay a Cancellation Fee of twelve and one-half percent (12.5%) of the fair market value of the Historic Property at the time of cancellation. The City Assessor shall determine fair market value of the Historic Property without regard to any restriction imposed on the Historic Property by this Agreement. The Cancellation Fee shall be paid to the City Tax Collector at such time and in such manner as the City shall prescribe. As of the date of cancellation, the Owners shall pay property taxes to the City without regard to any restriction imposed on the Historic Property by this Agreement and based upon the Assessor's determination of the fair market value of the Historic Property as of the date of cancellation.
- 14. Enforcement of Agreement. In lieu of the above provision to cancel the Agreement, the City may bring an action to specifically enforce or to enjoin any breach of any condition or covenant of this Agreement. Should the City determine that the Owners has breached this Agreement, the City shall give the Owners written notice by registered or certified mail setting forth the grounds for the breach. If the Owners do not correct the breach, or do not undertake and diligently pursue corrective action to the reasonable satisfaction of the City within thirty (30) days from the date of receipt of the notice, then the City may, without further notice, initiate default procedures under this Agreement as set forth in Paragraph 12 and bring any action necessary to enforce the obligations of the Owners set forth in this Agreement. The City does not waive any claim of default by the Owners if it does not enforce or cancel this Agreement.
- 15. <u>Indemnification</u>. The Owners shall indemnify, defend, and hold harmless the City and all of its boards, commissions, departments, agencies, agents and employees (individually and collectively, the "City") from and against any and all liabilities, losses, costs, claims, judgments, settlements, damages, liens, fines, penalties and expenses incurred in connection with or arising in whole or in part from: (a) any accident, injury to or death of a person, loss of or damage to

property occurring in or about the Historic Property; (b) the use or occupancy of the Historic Property by the Owners, their Agents or Invitees; (c) the condition of the Historic Property; (d) any construction or other work undertaken by Owners on the Historic Property; or (e) any claims by unit or interval Owners for property tax reductions in excess those provided for under this Agreement. This indemnification shall include, without limitation, reasonable fees for attorneys, consultants, and experts and related costs that may be incurred by the City and all indemnified parties specified in this Paragraph and the City's cost of investigating any claim. In addition to Owners' obligation to indemnify City, Owners specifically acknowledge and agree that they have an immediate and independent obligation to defend City from any claim that actually or potentially falls within this indemnification provision, even if the allegations are or may be groundless, false, or fraudulent, which obligation arises at the time such claim is tendered to Owners by City, and continues at all times thereafter. The Owners' obligations under this Paragraph shall survive termination of this Agreement.

- 16. <u>Eminent Domain.</u> In the event that a public agency acquires the Historic Property in whole or part by eminent domain or other similar action, this Agreement shall be cancelled and no cancellation fee imposed as provided by Government Code Section 50288.
- 17. <u>Binding on Successors and Assigns.</u> The covenants, benefits, restrictions, and obligations contained in this Agreement shall run with the land and shall be binding upon and inure to the benefit of all successors in interest and assigns of the Owners. Successors in interest and assigns shall have the same rights and obligations under this Agreement as the original Owners who entered into the Agreement.
- 18. <u>Legal Fees.</u> In the event that either the City or the Owners fail to perform any of their obligations under this Agreement or in the event a dispute arises concerning the meaning or interpretation of any provision of this Agreement, the prevailing party may recover all costs and expenses incurred in enforcing or establishing its rights hereunder, including reasonable attorneys' fees, in addition to court costs and any other relief ordered by a court of competent jurisdiction. Reasonable attorneys' fees of the City's Office of the City Attorney shall be based on the fees regularly charged by private attorneys with the equivalent number of years of experience who practice in the City of San Francisco in law firms with approximately the same number of attorneys as employed by the Office of the City Attorney.
- 19. <u>Governing Law.</u> This Agreement shall be construed and enforced in accordance with the laws of the State of California.
- 20. <u>Recordation</u>. Within 20 days from the date of execution of this Agreement, the parties shall cause this Agreement to be recorded with the Office of the Recorder of the City and County of San Francisco. From and after the time of the recordation, this recorded Agreement shall impart notice to all persons of the parties' rights and obligations under the Agreement, as is afforded by the recording laws of this state.
- 21. <u>Amendments.</u> This Agreement may be amended in whole or in part only by a written recorded instrument executed by the parties hereto in the same manner as this Agreement.
- 22. <u>No Implied Waiver.</u> No failure by the City to insist on the strict performance of any obligation of the Owners under this Agreement or to exercise any right, power, or remedy arising out of a breach hereof shall constitute a waiver of such breach or of the City's right to demand strict compliance with any terms of this Agreement.
- 23. <u>Authority.</u> If the Owners sign as a corporation or a partnership, each of the persons executing this Agreement on behalf of the Owners does hereby covenant and warrant that such entity is a duly authorized and existing entity, that such entity has and is qualified to do business

in California, that the Owner has full right and authority to enter into this Agreement, and that each and all of the persons signing on behalf of the Owners are authorized to do so.

- 24. <u>Severability.</u> If any provision of this Agreement is determined to be invalid or unenforceable, the remainder of this Agreement shall not be affected thereby, and each other provision of this Agreement shall be valid and enforceable to the fullest extent permitted by law.
- 25. <u>Tropical Hardwood Ban.</u> The City urges companies not to import, purchase, obtain or use for any purpose, any tropical hardwood or tropical hardwood product.
- 26. <u>Charter Provisions.</u> This Agreement is governed by and subject to the provisions of the Charter of the City.
- 27. Signatures. This Agreement may be signed and dated in parts

CITY AND COUNTY OF SAN FRANCISCO:

IN WITNESS WHEREOF, the parties hereto have executed this Agreement as follows:

By:	DATE:
Assessor-Recorder	
By:	DATE:
Director of Planning	÷
APPROVED AS TO FORM: DENNIS J. HERRERA CITY ATTORNEY	
By:, Deputy City Attorney	DATE:
OWNERS	
By:	DATE:
, Owner	·
By:	DATE:

OWNER(S)' SIGNATURE(S) MUST BE NOTARIZED. ATTACH PUBLIC NOTARY FORMS HERE.

EXHIBITS A AND B:
DRAFT REHABILITATION AND MAINTENANCE
PLAN

#### Exhibit A: Rehabilitation/Restoration Plan

SCOPE: #1

BUILDING FEATURE: Historic Resource Protection

REHAB/RESTORATION \*\*\* MAINTENANCE

COMPLETED \*\*\* **PROPOSED** 

CONTRACT YEAR WORK COMPLETION started July 2013, principally done April 2015, to be completed by the end of 2016

TOTAL COST \$125,000

DESCRIPTION OF WORK:

Brick pathways disassembled and stored securely. Structure and exteriors of 1907 cottages shored against West limit of the lot to allow excavation. Loose siding, windows and doors catalogued, removed and protected inside the cottages. Cottages covered. Trees on the street protected in anticipation of rehabilitation of the lot. Cottages moved numerous times throughout the progress of foundations and returned to their original positions after foundation finished. Brick pathways to be rebuilt when garden rehabilitated

This scope was approved before rehabilitation by the Historical Preservation Board and its execution is monitored by Mark Hulbert, Preservation Architecture. When on site situations require to make a change, Mark Hulbert discusses with Historical Preservation Planners before changes are approved and implemented. For example, the brick which was longing the South wall, along Filbert Street, was not salvageable because compromised by too much water infiltration.

SCOPE: #2

BUILDING FEATURE: Foundation/Structure

REHAB/RESTORATION \*\*\*

**MAINTENANCE** 

**COMPLETED** \*\*\* PROPOSED

CONTRACT YEAR WORK COMPLETION December 31, 2014

TOTAL COST \$800,000

DESCRIPTION OF WORK

Protect the site from failing retaining walls of the 5 Larkin adjacent properties along East Limit of lot with tie-backs and new walls when necessary, building and waterproofing new retaining wall along East, North and South,. Excavate foundations for the cottages and the studio, Rebuild the cement patio in front of the Studio

SCOPE: #3

BUILDING FEATURE: Roofs

REHAB/ RESTORATION \*\*\* MAINTENANCE

COMPLETED\*\*\*

**PROPOSED** 

CONTRACT YEAR WORK COMPLETION Finished in March 2016

TOTAL COST \$150,000

DESCRIPTION OF WORK:

The four roofs of the cottages and the roof of the studio need to be replaced and historical asphalt shingles have been installed after rafters consolidated and insulation and waterproofing in place.

This scope was approved before rehabilitation by the Historical Preservation Board and its execution is monitored by Mark Hulbert, Preservation Architecture. When on site situations require to make a change, Mark Hulbert discusses with Historical Preservation Planners before changes are approved and implemented.

SCOPE: #4

BUILDING FEATURE: Gutters

**REHAB/ RESTORATION** \*\*\* MAINTENANCE

COMPLETED \*\*\*

PROPOSED

CONTRACT YEAR WORK COMPLETION Done 2/2016

TOTAL COST: \$25,000

The redwood boxed gutters have been rebuilt.

SCOPE #5

BUILDING FEATURE: Siding

REHAB/RESTORATION \*\*\* MAINTENANCE

COMPETED PROPOSED\*\*\*

CONTRACT YEAR WORK COMPLETION to be done by end of 2016

TOTAL COST \$200,000

DESCRIPTION OF WORK:

Original redwood siding to be clean, incorporated with replacement siding and put back on framing after water-proofing.

This scope was approved before rehabilitation by the Historical Preservation Board and its execution is monitored by Mark Hulbert, Preservation Architecture. When on site situations require to make a change, Mark Hulbert discusses with Historical Preservation Planners before changes are approved and implemented.

For example, the salvageable siding was decoupled from the structures after the contractor demonstrated on a small scale that it could be done without destroying the material. As such, the original siding can be installed and protected by waterproofing.

SCOPE: #6

BUILDING FEATURE: Structural

REHAB/ RESTORATION \*\*\*

MAINTENANCE

COMPLETED

PROPOSED \*\*\*

CONTRACT YEAR WORK COMPLETION: to be completed by December 2016

TOTAL COST \$125,000

DESCRIPTION OF WORK

Reframing the cottages, adding steel posts, sheer walls, throughout the cottages, insulation and water-proofing in order to enhance the protection of the siding. Rebuilding the stairs going to various units including cement stairs.

This scope was approved before rehabilitation by the Historical Preservation Board and its execution is monitored by Mark Hulbert, Preservation Architecture. When on site situations require to make a change, Mark Hulbert discusses with Historical Preservation Planners before changes are approved and implemented.

SCOPE: #7

BUILDING FEATURE: Doors and Windows

REHAB/RESTORATION \*\*\*

MAINTENANCE

COMPLETED

PROPOSED \*\*\*

CONTRACT YEAR WORK COMPLETION to be completed by end of 2016

TOTAL COST \$300,000

DESCRIPTION OF WORK:

All doors and windows sent to Wooden Windows to rehabilitate, reframe, or replace with historical or new glass. Extensive doors and windows surveys were done over the years. The one included in the building permits had to be updated on the site.

This scope was approved before rehabilitation by the Historical Preservation Board and its execution is monitored by Mark Hulbert, Preservation Architecture. When on site situations require to make a change, Mark Hulbert discusses with Historical Preservation Planners before changes are approved and implemented.

SCOPE: #8

BUILDING FEATURE: Exterior Painting

REHAB/ RESTORATION \*\*\*

**MAINTENANCE** 

COMPLETED

PROPOSED\*\*\*

CONTRACT YEAR WORK COMPLETION 2017

TOTAL COST \$150,000

DESCRIPTION OF WORK

Siding, windows, stashes, wooden box gutters will be painted. Any loose and flaking paint have been removed.

Chosen colors were cleared with Historical Preservation Planner

SCOPE: #9

BUILDING FEATURE: Garden and Surroundings

REHAB/ RESTORATION \*\*\*

MAINTENANCE

COMPLETED

PROPOSED\*\*\*

CONTRACT YEAR WORK COMPLETION 2017

TOTAL COST \$125,000

DESCRIPTION OF WORK

The garden, cited in the historical landmark designation, was destroyed by the previous owner. Its layout was designed with attention to similar plants and colored that originally, but changing varieties when necessary to use materials more adapted to the climate, The garden needs to be replanted and irrigation systems installed. Furthermore, the original brick paths and little patios will be returned where they were. Finally, a grapevine fence along Filbert Street will be rebuilt to reproduce the historical fence and allows the mews to be visible from the street.

This scope was approved before rehabilitation by the Historical Preservation Board and its execution will be monitored by Martha Fry, MFLA Associates. If onsite situations require that changes would need to be made, the Historical Preservation Board will be consulted.

#### Exhibit B: Maintenance Plan

SCOPE: #1

BUILDING FEATURE: Garden

REHAB/RESTORATION

MAINTENANCE \*\*\* COMPLETED

PROPOSED \*\*\*

CONTRACT YEAR WORK COMPLETION Every 6-12 months

TOTAL COST: \$10,000

Garden: the Garden will be maintained on a regular basis and the planting will not be replaced by non-native plants or by plants very different from those presented to the various preservation and planning committees for Landmark #232, at 1338 Filbert Street, or the Filbert Cottages, AKA the Bush Cottages, AKA School of Color and Design.

SCOPE: #2

BUILDING FEATURE: Downspouts

REHAB/RESTORATION

MAINTENANCE \*\*\* COMPLETED

CONTRACT YEAR WORK COMPLETION Annually

TOTAL COST: 5,000

Downspouts: perform annual inspections of the downspouts. If any damage or deterioration is found, the extent and nature of the damage will be assessed. Any needed repairs will avoid altering, removing or obscuring character-defining features of the buildings. Work will be performed according to NPS Preservation Brief #47.

SCOPE: #3

BUILDING FEATURE: Gutters and Drainage

REHAB/ RESTORATION

MAINTENANCE \*\*\* COMPLETED

PROPOSED \*\*\*

CONTRACT YEAR WORK COMPLETION Annually

TOTAL COST: \$3,000

Gutters and Drainage: Inspect annually during raining season. Debris will be removed and thorough inspection for leaks will be performed. Verify that no water is infiltrating the foundations. Work will be performed according to NPS Preservation Brief #47.

SCOPE: #4

BUILDING FEATURE: Doors and Windows

REHAB/RESTORATION MAINTENANCE \*\*\* COMPLETED PROPOSED \*\*\*
CONTRACT YEAR WORK COMPLETION Every 2 years

TOTAL COST \$10,000

Windows and Doors: Perform regular inspections of the windows and exterior doors. If any damage or deterioration is found, the extent and nature of the damage will be assessed. Any needed repairs will avoid altering, removing or obscuring character-defining features of the buildings. If any elements are determined to be damaged or deteriorated beyond repair, replacement will be made in kind. This maintenance routine will be informed by the guidance outlined in the National Park Service's *Preservation Brief #47: Maintaining the Exterior of small and medium size historic buildings*.

SCOPE: #5

BUILDING FEATURE: Millworks

REHAB/RESTORATION

MAINTENANCE \*\*\* COMPLETED

PROPOSED \*\*\*

CONTRACT YEAR WORK COMPLETION Every 2 years

TOTAL COST: \$5,000

Exterior Millwork: Inspect every 2 years all exterior millwork, stair railings and stair treads for dry rot or water damage. If any damages are found, they will be repair or replace in kind with appropriate materials. Work will be performed according to NPS Preservation Brief #47: *Maintaining the Exterior of small and medium size historic buildings*.

SCOPE: #6

BUILDING FEATURE: Wood Siding and Trims

REHAB/ RESTORATION

MAINTENANCE \*\*\* COMPLETED

PROPOSED \*\*\*

CONTRACT YEAR WORK COMPLETION Every 3 years

TOTAL COST: \$15,000

Wood Siding and Trim: Inspect every three years all wood siding and decorative trim and repair if necessary. Replacement will be made in kind if necessary. Wood Siding and Trim will be routinely maintained by the guidance outlined in the National Park Service's *Preservation #47: Maintaining the Exterior of Small and Medium Historic Buildings* 

SCOPE: #7

BUILDING FEATURE: Exterior Paint

**REHAB/RESTORATION** 

**MAINTENANCE** \*\*\* COMPLETED

PROPOSED \*\*\*

CONTRACT YEAR WORK COMPLETION Every 4 years

TOTAL COST: \$30,000

Exterior painting: Perform inspections every four years to assess if the exterior siding and windows need to be repainted. Painting and maintenance of painted exterior elements will be undertaken in accordance with the National Park Service's Preservation Brief #10: Exterior Paint Problems on Historical Woodwork and Preservation Brief #47: Maintaining the exterior of small and medium size historic buildings

SCOPE: #8

BUILDING FEATURE: Roofs

**REHAB/RESTORATION** 

MAINTENANCE \*\*\* COMPLETED

PROPOSED \*\*\*

CONTRACT YEAR WORK COMPLETION Every 5 years

TOTAL COST: \$40,000

Roofs: Approximately every 5 years the roofs will be re-inspected by a licensed roof contractor. If any damage or deterioration is found, the extent and nature of the deterioration will be assessed. If the roof requires replacement, a new asphalt/ composition shingle roof will be installed. Replacement of the rood will avoid altering, removing or obscuring character-defining features of the building, including decorative elements, as well as eave trim and molding.

Roofs will be routinely maintained by the guidance outlined in the National Park Service's Preservation #47: Maintaining the Exterior of Small and Medium Historic **Buildings** 

Financial Justification of the numbers entered in the scopes:.


The preliminary Budget is enclosed as an appendix. The lines in yellow are specifically for the rehabilitation and the restoration of the cottages and the garden. Of course we are experiencing cost over-runs and change orders. They are also included, in addition to a number of specific invoices so that the expenses can be more categorized.

The maintenance numbers are estimates based on existing rehabilitation costs.

# DRAFT MILLS ACT VALUATION PROVIDED BY THE ASSESSOR-RECORDER'S OFFICE



# Office of the Assessor / Recorder - City and County of San Francisco Mills Act Valuation



# OFFICE OF THE ASSESSOR-RECORDER - CITY & COUNTY OF SAN FRANCISCO MILLS ACT VALUATION

APN:

0524-034

Lien Date:

7/1/2016

Address:

1338 Filbert St #4

**Application Date:** 

4/28/2016

SF Landmark No.:

232

Application Term:

10 years

Applicant's Name:

1338 Filbert LLC

Agt./Tax Rep./Atty:

Dominique Lahaussois

Last Sale Date:

6/28/2007

Fee Appraisal Provided:

No

Last Sale Price:

\$390,000

FACTORED BASE YEAR	(Roll) VALUE	INCOME CAPITALIZATIO	N APPROACH	SALES COMPARISON	APPROACH
Land	\$419,318	Land	\$811,503	Land	\$2,040,000
lmps.	\$939,547	lmps.	\$541,002	lmps.	\$1,360,000
Personal Prop	\$0	Personal Prop	\$0	Personal Prop	\$0
Total	\$1,358,865	Total	\$1,352,505	Total	\$ 3,400,000

# **Property Description**

Property Type:

Single-Tenant

Year Built:

1906/2016

Neighborhood:

Russian Hill

Type of Use:

Residential

(Total) Rentable Area:

3,005

Land Area:

0

Owner-Occupied:

No

Stories:

- 12

Zoning:

RH2

Unit Types:

Condominium

Parking Spaces:

Underground/2 spaces

Total No. of Units: 1

## Special Conditions (Where Applicable)

The factored base year value currently on the roll does not include final new construction valuation.

(45) - (52) 4 (45) - (4
Total
.20 \$ 1,358,865
1.08 \$ 1,352,505
.45 \$ 3,400,000

Appraiser:

Dennis May


Principal Appraiser: Christopher Castle

**Hearing Date:** 

# SUBJECT PHOTOGRAPHS AND LOCATOR MAP

Address: 1338 Filbert St #4

APN: 0524-034



Union St

# **INCOME APPROACH**

Address: 1338 Filbert St #4

Lien Date: 7/1/2016

	Monthly Rent	<u>Annualized</u>	
Potential Gross Income	\$11,770 x	12	\$141,240
Less: Vacancy & Collection Loss		5%	(\$7,062)
Effective Gross Income			\$134,178
Less: Anticipated Operating Expenses	s (Pre-Property Tax)*	15%	(\$20,127)
Net Operating Income (Pre-Property Ta	<b>x</b> )		\$114,051
Restricted Capitalization Rate			
2016 interest rate per State Board of Eq	ualization	4.2500%	
Risk rate (4% owner occuped / 2% all ot	her property types)	2.0000%	

# RESTRICTED VALUE ESTIMATE

Amortization rate for improvements only Remaining economic life (Years)

Improvements constitute % of total property value

2015 property tax rate \*\*

\$1,352,505

8.4326%

1.1826%

1.0000%

0.0250

#### Rent Roll as of

<u>Unit</u>	Bdrm/Ba	<u>SF</u>	Move In <u>Date</u>	Monthly Contract <u>Rent</u>	Annual Rent	Annual Rent / Foot
Tot	al:	0		\$0	\$0	#DIV/0!

#### <u>Notes</u>

Annual operating expenses include water service, refuse collection, insurance, and regular maintenance items. Assumes payment of PG&E by lessee.

\*\* The 2016 property tax rate will be determined in September 2015.

## Rent Comparables

Address:

1338 Filbert St #4

Lien Date:

Listing Agent:

Cross Streets:

**Monthly Rent** 

Rent/Foot/Mo

Annual Rent/Foot:

Address:

Layout:

SF:

7/1/2014

#### Rental Comp #1



Reagan Penwell
2450 Larkin St
Greenwich
3,000
3 bed, 2.5 BA, 1 car garage space
\$15,000
\$5.00
\$60.00

#### Rental Comp #5



 Listing Agent:
 Karen 415-755-3256

 Address:
 3011 Van Ness Ave #2

 Cross Streets:
 Francisco

 SF:
 2,300

 Layout:
 3 bed, 1.5 BA, no garage

#### Rental Comp #2



Joanne Fazzino 415-297-9777 1935 California St Gough 2,240 3 bed, 3 BA, 1 car garage space \$8,995 \$4.02 \$48.19

#### Rental Comp #6



Filiz Rezvan 1110 Page St Broderick 2,888 4 bed, 2 BA, 1 car garage space

#### Rental Comp #3



Jasmine Zazari 415-999-9981 1501 Beach St #301 Buchanan 2,000 3 bed, 3 BA, 1 car garage space \$7,900 \$3.95 \$47.40

#### Rental Comp #4



Bernat Pons 415-521-1587 2112 Pine St Buchanan 2,000 3 bed, 2 BA, 1 car garage space \$7,600 \$3.80 \$45.60

# SALES COMPARISON APPROACH

	Subject		1	. Sale	2	Sale 3		
APN	0524-034		0525-083		42	0947-054		
The state of the s								
Address	1338 Fillbert St #4	1374 Uni	1374 Union St		ce St	2869 Broderick St		
		\$3,000,000		\$3,500,000		\$3,300,000		
	Description	Description	Adjust.	Description	Adjust	Description	Adjust.	
Date of Valuation/Sale	07/01/16	12/02/15		5/20/2016		11/03/15		
Neighborhood	Russian Hill	Russian Hill		Cow Hollow	(*************************************	Cow Hollow		
Proximity to Subject		one block	÷.,,,,,,,,,,,,,,,,,,,,,,,,,,,,,,,,,,,,	11 blocks		14 blocks		
Lot Size	n/a	n/a		n/a	XXII. QOW HOL	ri/a		
View	none	none		none		partial bay		
Year Blt/Year Renovated	1906/2016	1907/2013		1906/2016	, minimage	1910/2004		
Condition	Good/Remodeled	Good/Remodeled		Good/Remodeled		Good/Remodeled		
Construction Quality	Good/Remodeled	Good	To the second of	Good	A	Good		
Gross Living Area	3,005	3,105	(\$40,000)	2,750	\$102,000	2,670	\$134,000	
Total Rooms	7	6	1. 2. 2	10		8		
Bedrooms	3.	3		3				
Bathrooms		3.5	(\$37,500)	2.5	\$37,500	3		
Stories	3	3		3		2		
Parking	2 car	2 car	S	2 car		2 car		
Net Adjustments			(\$77,500)		\$139,500		\$134,000	
Indicated Value	\$3,400,000		\$2,922,500		\$3,639,500		\$3,434,000	
Adjust, 5 Per Sq. Ft.	31.131 ST.131		\$941	1	\$1,323		\$1,286	

**VALUE RANGE:** 

\$2,922,500 to \$3,639,500

VALUE CONCLUSION:


\$3,400,000

REMARKS:

Subject is a 1906 "earthquake cottage," one of four built on one parcel, which has been renovated and additional living space added in a three story structure joining the four cottages. Also, an 8-car garage was excavated and constructed underneath the cottages. The four cottages are now separate condominiums. Difference in GLA is adjusted at \$400 per sq ft, bath adjustment is \$75,000 for a full bath, \$37,500 for half bath.



# Office of the Assessor / Recorder - City and County of San Francisco Mills Act Valuation



# OFFICE OF THE ASSESSOR-RECORDER - CITY & COUNTY OF SAN FRANCISCO MILLS ACT VALUATION

APN:

0524-033

Lien Date:

7/1/2016

Address:

1338 Filbert St #3

**Application Date: Application Term:**  4/28/2016

SF Landmark No.:

232

10 years

Applicant's Name:

1338 Filbert LLC

Last Sale Date:

6/28/2007

Agt/Tax Rep./Atty:

Dominique Lahaussois

Fee Appraisal Provided:

No

Last Sale Price:

\$375,000

FACTORED BASE YEAR (Roll) VALUE	INCOME CAPITÁLIZATIO	ON APPROACH	SALES COMPARISON	APPROACH
Land \$403,190	Land	\$706,704	Land	\$1,650,000
imps. \$938,699	lmps.	\$471,136	lmps.	\$1,100,000
Personal Prop \$0	Personal Prop	\$0	Personal Prop	\$0
Total \$1,341,889	Total	\$1,177,840	Total	\$ 2,750,000

## **Property Description**

Property Type:

Single-Tenant

Year Built:

1906/2016

Neighborhood:

Russian Hill

Type of Use:

Residential

(Total) Rentable Area:

2,617

Land Area:

0

Owner-Occupied:

No

Stories:

Zoning:

RH2

Unit Types:

Condominium

Parking Spaces:

Underground/2 spaces

Total No. of Units: 1

# Special Conditions (Where Applicable)

The factored base year value currently on the roll does not include final new construction valuation.

## Conclusions and Recommendations

				Per Unit	PerSF		Total
	Factored Base Yea	ar Roll		\$ 1,341,88	39 \$5	12,76 \$	1,341,889
	Income Approach -	- Direct Capitali	ization	\$1,177.8	40 \$4	50,07 \$	1,177,840
	Sales Comparison	Approach		\$2,750,0	00 \$1,0	50.82	2,750,000
H							

Appraiser:

Dennis May

Recommended Value Estimate

Principal Appraiser: Christopher Castle

1,177,840 \$

Hearing Date:


1,177,840

450

# SUBJECT PHOTOGRAPHS AND LOCATOR MAP

Address: 1338 Filbert St #3

APN: 0524-033



# **INCOME APPROACH**

Address: 1338 Filbert St #3

Lien Date: 7/1/2016

	Monthly Rent	<u>Annualized</u>	
Potential Gross Income	\$10,250 x	. 12	\$123,000
Less: Vacancy & Collection Loss		5%	(\$6,150)
Effective Gross Income			\$116,850
Less: Anticipated Operating Expenses	(Pre-Property Tax)*	15%	(\$17,528)
Net Operating Income (Pre-Property Tax	·)		\$99,323
Restricted Capitalization Rate			
2016 interest rate per State Board of Equ	alization	4.2500%	
Risk rate (4% owner occuped / 2% all oth		2.0000%	
2015 property tax rate **	,	1.1826%	
Amortization rate for improvements only	in the figure for the contraction of the con-		
Remaining economic life (Years)	40 0.0250	<u>1.0000%</u>	

# RESTRICTED VALUE ESTIMATE

Improvements constitute % of total property value

\$1,177,840

8.4326%

# Rent Roll as of

<u>Unit</u>	Bdrm/Ba	<u>SF</u>	Move In <u>Date</u>	Monthly Contract <u>Rent</u>	Annual Rent	Annual Rent / Foot
			ļ			
Tot	al:	0		\$0	\$0	#DIV/0!

# Notes:

Annual operating expenses include water service, refuse collection, insurance, and regular maintenance items. Assumes payment of PG&E by lessee.

\*\* The 2016 property tax rate will be determined in September 2015.

#### Rent Comparables

Address:

1338 Filbert St #3

Lien Date:

7/1/2016

Rental Comp #1



Listing Agent:
Address:
Cross Streets:
SF:
Layout:
Monthly Rent
Rent/Foot/Mo
Annual Rent/Foot:

Reagan Penwell 2450 Larkin St Greenwich 3,000 3 bed, 2.5 BA, 1 car garage space

3 bed, 2.5 | \$15,000 \$5.00 \$60,00

#### Rental Comp #5



Listing Agent: Address: Cross Streets: SF: Layout:

Karen 415-755-3256 3011 Van Ness Ave #2 Francisco 2,300 3 bed, 1.5 BA, no garage

#### Rental Comp #2



Joanne Fazzino 415-297-9777 1935 California St Gough 2,240 3 bed, 3 BA, 1 car garage space \$8,995 \$4.02 \$48.19

#### Rental Comp #6



Filiz Rezvan 1110 Page St Broderick 2,888 4 bed, 2 BA, 1 car garage space

#### Rental Comp #3



Jasmine Zazari 415-999-9981 1501 Beach St #301 Buchanan 2,000 3 bed, 3 BA, 1 car garage space \$7,900 \$3.95 \$47.40

#### Rental Comp #4



Bernat Pons 415-521-1587 2112 Pine St Buchanan 2,000 3 bed, 2 BA, 1 car garage space \$7,600 \$3.80 \$45.60

# SALES COMPARISON APPROACH

	Subject	Sale	1	Sale	2	Sale	3
APN	0524-033	0525-0	71	0525-0	83	0506-0	51
The Harry Decision on Knowledge & Marriedge & Marriedg							
Address	1338 Filbert St #3	2353 Larkin St		1374 Union St		1844 Greenwich St	
		\$2,610,	000	\$3,000,0	000	\$2,682,	000
	Description	Description	Adjust.	Description	Adjust	Description	Adjust,
Date of Valuation/Sale	07/01/16	08/11/15		12/2/2015		11/04/15	
Neighborhood	Russian Hill	Russian Hill		Russian Hill		Cow Hollow	
Proximity to Subject		1/2 Block		1 block		6 blocks	
Lot Size	n/a	n/a		c/a		n/a	
View	none	none		none		none	
Year BH/Year Renovated	1906/2016	1911/2007		1907/2013		1910/7	
Condition	Good/Remodeled	Good/Remodeled		Good/Remodeled		Good/Remodeled	
Construction Quality	Good	Good	e de la companya de l	Good		Good	
Gross Living Area	2,617	2,037	\$232,000	3,105	(\$195,200)	2,251	\$146,400
Total Rooms	8	6	1 111	6		7	
Bedrooms	2	2		3.		4	
Bathrooms	2	3	(\$75,000)	3,5	(\$112,500)	.3	(\$75,000)
Stories	3	2		33.11		2	- Lakar
Parking	2 car	1 car	\$100,000	2 car		2.car	
Net Adjustments			\$257,000		(\$307,700)		\$71,400
Indicated Value	\$2,750,000		\$2,867,000		\$2,692,300		\$2,753,400
Adjust, \$ Per Sq. Ft.	\$1,051		\$1,407		\$867		\$1,223

**VALUE RANGE:** 

\$2,693,500 to \$2,868,200

VALUE CONCLUSION:


\$2,750,000

REMARKS:

Subject is a 1906 "earthquake cottage," one of four built on one parcel, which has been renovated and additional living space added in a three story structure joining the four cottages. Also, an 8-car garage was excavated and constructed underneath the cottages. The four cottages are now separate condominiums. Difference in GLA is adjusted at \$400 per sq ft, bath adjustment is \$75,000 for a full bath, \$37,500 for half bath.



# Office of the Assessor / Recorder - City and County of San Francisco Mills Act Valuation



# OFFICE OF THE ASSESSOR-RECORDER - CITY & COUNTY OF SAN FRANCISCO MILLS ACT VALUATION

APN:

0524-032

Lien Date:

7/1/2016

Address:

1338 Filbert St #2

Application Date:

4/28/2016

SF Landmark No.:

232

Application Term:

10 years

Applicant's Name:

1338 Filbert LLC

Agt/Tax Rep./Atty:

Dominique Lahaussois

Last Sale Date:

6/28/2007

Fee Appraisal Provided:

No

Last Sale Price:

\$537,000

FACTORED BASE YEA	AR (Roll) VALUE	INCOME CAPITALIZATION APPROACH	SALES COMPARISON APPROACH		
Land	\$577,372	Land \$707,53	Land \$1,650,000		
lmps.	\$947,866	Imps. \$471,68	Imps. \$1,100,000		
Personal Prop	\$0	Personal Prop \$6	Personal Prop \$0		
Total	\$1,525,238	Total \$1,179,219	Total \$ 2,750,000		

## Property Description

Property Type:

Single-Tenant

Year Built:

1906/2016

Neighborhood:

Russian Hill

Type of Use:

Residential

(Total) Rentable Area:

2,620

Land Area:

0

Owner-Occupied:

No

Stories:

3

Zoning:

RH2

Unit Types:

Condominium

Parking Spaces:

Underground/2 spaces

Total No. of Units: 1

## Special Conditions (Where Applicable)

The factored base year value currently on the roll does not include final new construction valuation.

Conclusions and Re	commendations				5.55
			 Per Unit	Per SF	Total
Factored Base Year	r Roll		<b>\$</b> 1,525,238	<b>\$582.15</b>	\$ 1,525,238
Income Approach -	Direct Capitalizati	on	\$1,179,219	\$450.08	\$ 1,179,219
Sales Comparison A	Approach		\$2,750,000	\$1,049.62	\$ 2,750,000
Recommended Va	lue Estimate		 4.470.040 €	450	\$ 1470.040

Appraiser:

Dennis May


Principal Appraiser: Christopher Castle

**Hearing Date:** 

# SUBJECT PHOTOGRAPHS AND LOCATOR MAP

Address: 1338 Filbert St #2

APN:



Union St

# INCOME APPROACH

Address: 1338 Filbert St #2

Lien Date: 7/1/2016

	Monthly Rent		<b>Annualized</b>	
Potential Gross Income	\$10,262	x	12	\$123,144
Less: Vacancy & Collection Loss			5%	(\$6,157)
Effective Gross Income				\$116,987
Less: Anticipated Operating Expenses	(Pre-Property Ta	×)*	15%	(\$17,548)
Net Operating Income (Pre-Property Tax	<b>x</b> )			\$99,439
Restricted Capitalization Rate			•	·
2016 interest rate per State Board of Equ	ualization		4.2500%	
Risk rate (4% owner occuped / 2% all ot	her property types	s)	2.0000%	
2015 property tax rate **			1.1826%	
Amortization rate for improvements only	vijekoma, medinilikalni lihikar			

# RESTRICTED VALUE ESTIMATE

Remaining economic life (Years)

Improvements constitute % of total property value

\$1,179,219

8.4326%

## Rent Roll as of

<u>Unit</u>	Bdrm/Ba	<u>SF</u>	Move In <u>Date</u>	Monthly Contract <u>Rent</u>	<u>Annual Rent</u>	Annual Rent / Foot
To	tal:	0	· [	\$0	. \$0	#DIV/0!

0.0250

1.0000%

#### Notes

Annual operating expenses include water service, refuse collection, insurance, and regular maintenance items. Assumes payment of PG&E by lessee.

\*\* The 2016 property tax rate will be determined in September 2015.

## Rent Comparables

Address:

1338 Filbert St #2

Lien Date:

7/1/2016

Rental Comp #1



Listing Agent:
Address:
Cross Streets:
SF:
Layout:
Monthly Rent
Rent/Foot/Mo
Annual Rent/Foot;

Reagan Penwell 2450 Larkin St Greenwich 3,000

3 bed, 2.5 BA, 1 car garage space \$15,000 \$5.00 \$60.00

#### Rental Comp #5



Listing Agent: Address: Cross Streets: SF: Layout:

Karen 415-755-3256 3011 Van Ness Ave #2 Francisco 2,300 3 bed, 1.5 BA, no garage

Rental Comp #2



Joanne Fazzino 415-297-9777 1935 California St Gough 2,240 3 bed, 3 BA, 1 car garage space \$8,995 \$4.02 \$48.19

#### Rental Comp #6



Filiz Rezvan 1110 Page St Broderick 2,888 4 bed, 2 BA, 1 car garage space Rental Comp #3



Jazmine Zazari 415-999-9981 1501 Beach St #301 Buchanan 2,000 3 bed, 3 BA, 1 car garage space: \$7,900 \$3.95 \$47.40 Rental Comp #4



Bemat Pons 415-521-1587 2112 Pine St Buchanan 2,000 3 bed, 2 BA, 1 car garage space \$7,600 \$3.80 \$445.60

# SALES COMPARISON APPROACH

	Subject	Sale	1	Sale	2	Sale 3		
APN	0524-032	0525-0	71	0525-0	0525-083		0.606-051	
A State of Grands	Annual Payagesh Grangh D Pysis, 2014					USUS-051		
Address	1338 Filbert St #2	2353 Lar	kin St	1374 Uni	on St	1844 Green	wich St	
		\$2,610,		\$3,000,		\$2,682,		
en de la companya de	Description	Description	Adjust.	Description	Adjust.	Description	Adjust.	
Date of Valuation/Sale	07/01/16	08/11/15	Turk victim i i resident	12/2/2015		11/04/15		
Neighborhood	Russian Hill	Russian Hill		Russian Hill		Cow Hollow		
Proximity to Subject		1/2 Block		1 block		6 blocks		
Lot Size	n/a	n/a	Sec. 1, 1000	n/a	če Politica i dili	n/a	annular BER on the	
View	none	none	4	none		none		
Year BluYear Renovated	1906/2016	1911/2007	ly in the state of	1907/2013		1910/7		
Condition	Good/Remodeled	Good/Remodeled		Good/Remodeled		Good/Remodeled		
Construction Quality	Good	Good		Good		Good		
Gross Living Area	2,620	2,037	\$233,200	3,105	(\$194,000)	2,251	\$147,600	
Total Rooms	6	6		6		7		
Bedrooms	2/	2		3		4		
Bathrooms	4	8	(\$75,000)	3.5	(\$112,500)	3	(\$75,000)	
Stories	F 14 1 1 1 1 1 1 1 1 1 1 1 1 1 1 1 1 1 1	2		3		2		
Parking	2 car	1 car	\$100,000	2 car		2 car		
Net Adjustments			\$258,200		(\$306,500)		\$72,600	
Indicated Value	\$2,750,000		\$2,868,200		\$2,693,500		\$2,754,600	
Adjust. 5 Per Sq. Ft.	\$1.050		\$1,408		\$887		\$1,224	

**VALUE RANGE:** 

\$2,693,500 to \$2,868,200

VALUE CONCLUSION:


\$2,750,000

REMARKS:

Subject is a 1906 "earthquake cottage," one of four built on one parcel, which has been renovated and additional living space added in a three story structure joining the four cottages. Also, an 8-car garage was excavated and constructed underneath the cottages. The four cottages are now separate condominiums. Difference in GLA is adjusted at \$400 per sq ft, bath adjustment is \$75,000 for a full bath, \$37,500 for half bath.



# Office of the Assessor / Recorder - City and County of San Francisco Mills Act Valuation



# OFFICE OF THE ASSESSOR-RECORDER - CITY & COUNTY OF SAN FRANCISCO MILLS ACT VALUATION

APN:

0524-031

Lien Date:

7/1/2016

Address:

1338 Filbert St #1

Application Date: Application Term: 4/28/2016

SF Landmark No.:

10 years

Applicant's Name:

1338 Filbert LLC

Agt./Tax Rep./Atty:

Dominique Lahaussols

Last Sale Date:

6/28/2007

Fee Appraisal Provided:

No

232

Last Sale Price:

\$735,000

FACTORED BASE YEA	NR (Roll) VALUE	INCOME CAPITALIZATIO	N APPROACH	SALES COMPARISON	APPROACH
Land	\$790,258	Land	\$1,097,149	Land	\$2,205,000
lmps.	\$959,071	lmps.	\$731,433	lmps.	\$1,470,000
Personal Prop	\$0	Personal Prop	\$0	Personal Prop	\$0
Total	\$1,749,329	Total	\$1,828,582	Total	\$ 3,675,000

# **Property Description**

Property Type:

Single-Tenant

Year Built:

1906/2016

Neighborhood:

Russian Hill

Type of Use:

Residential

(Total) Rentable Area:

4,063

Land Area:

Owner-Occupied:

No

Stories:

Zoning:

RH2

Unit Types:

Condominium

Parking Spaces:

Underground/2 spaces

Total No. of Units: 1

## Special Conditions (Where Applicable)

The factored base year value currently on the roll does not include final new construction valuation.

# Conclusions and Recommendations

		Per Unit	Per SF	Total
Factored Base Year Roll		\$1,749,329	\$430.55	\$ 1,749,329
Income Approach - Direct	t Capitalization	\$1,828,582	\$450.06	\$ 1,828,582
Sales Comparison Appro	ach	\$3,675,000	\$904.50	\$ 3,675,000
Recommended Value E	Stimate	1 82R 582 \$	450	\$ 1.828.582

Appraiser:

Dennis May


Principal Appraiser: Christopher Castle

Hearing Date:

# SUBJECT PHOTOGRAPHS AND LOCATOR MAP

Address: 1338 Filbert St #1

APN: 0524-031



# INCOME APPROACH

Address: 1338 Filbert St #1

Lien Date: 7/1/2016

	Monthly Rent	<u>Annualized</u>	
Potential Gross Income	\$15,913	x 12	\$190,956
Less: Vacancy & Collection Loss		5%	(\$9,548)
Effective Gross Income			\$181,408
Less: Anticipated Operating Expenses	(Pre-Property Tax)	* 15%	(\$27,211)
Net Operating Income (Pre-Property Tax	k) ·		\$154,197
Restricted Capitalization Rate	•		
2016 interest rate per State Board of Equ	ualization	4.2500%	
Risk rate (4% owner occuped / 2% all ot	her property types)	2.0000%	
2015 property tax rate **		1.1826%	
Amortization rate for improvements only			
Remaining economic life (Years)	Last con representation and a second section	250 <u>1.0000%</u>	*
Improvements constitute % of total pr	operty value 40	)%	8,4326%

## **RESTRICTED VALUE ESTIMATE**

\$1,828,582

#### Rent Roll as of

<u>Unit</u>	Bdrm/Ba	SF	Move In <u>Date</u>	Monthly Contract <u>Rent</u>	Annual Rent	Annual Rent / Foot
						, , , , , , , , , , , , , , , , , , , ,
To	tal:	0		\$0	\$0	#DIV/0!

# Notes:

Annual operating expenses include water service, refuse collection, insurance, and regular maintenance items. Assumes payment of PG&E by lessee.

\* \* The 2016 property tax rate will be determined in September 2015.

# Rent Comparables

Address:

1338 Filbert St #1

Lien Date:

7/1/2018

#### Rental Comp #1



Listing Agent:
Address:
Cross Streets;
SF:
Layout:
Monthly Rent
Rent/Foot/Mo
Annual Rent/Foot:

Reagan Penwell 2450 Larkin St Greenwich 3,000 3 bed, 2.5 BA, 1 car garage

\$15,000 \$5.00 \$60.00

#### Rental Comp #5



Listing Agent: Address: Cross Streets: SF: Layout:

Karen 415-755-3256 3011 Van Ness Ave #2 Francisco 2,300 3 bed, 1.5 BA, no garage

#### Rental Comp #2



Joanne Fazzino 415-297-9777 1935 California St Gough 2,240 3 bed, 3 BA, 1 car garage space \$8,995 \$4.02 \$48,19

#### Rental Comp #6



Filiz Rezvan 1110 Page St Broderick 2,888 4 bed, 2 BA, 1 car garage space

#### Rental Comp #3



Jasmine Zazari 415-999-9981 1501 Beach St #301 Buchanan 2,000 3 bed, 3 BA, 1 car garage space \$7,900 \$3.95 \$47.40

#### Rental Comp #4



Bernat Pons 415-521-1587 2112 Pine St Buchanan 2,000 3 bed, 2 BA, 1 car garage space \$7,600 \$3.80 \$45,60

# SALES COMPARISON APPROACH

	Subject	Sale	1	Sale	2	Sale	3
APN	0524-031	0525-0	83	0593-0	38	0992-0	32
The state of the s							
Address	1338 Filbert St #1	1374 Uni	on St	1810 Jacks	on St #5	3876 Cla	y St
		\$3,000,	000	\$3,285,	000	\$4,035,0	
	Description	Description	Adjust	Description	Adjust.	Description	Adjust
Date of Valuation/Sale	07/01/16	12/02/15		3/18/2016		04/07/16	
Neighborhood	Russian Hill	Russian Hill		Pacific Heights		Presidio Heights	
Proximity to Subject	(C. VII	one block		nine blocks		29 blocks	
Lot Size	n/a	n/a		r/a		n/a	
View	none	none		none		none	
Year Blt/Year Renovated	1906/2016	1907/2013	(	1917/?	ļ:	1910/2000	
Condition	Good/Remodeled	Good/Remodeled		Good/Remodeled		Good/Remodeled	
Construction Quality	Good	Good	K	Good		Good	
Gross Living Area	4,063	3,105	\$383,200	3,271	\$316,800	3,078	\$394,000
Total Rooms	8	6	72.41.7 Fa.	9		9	
Bedrooms		3		5		<i>S</i>	
Bathrooms	4 1 1 1 1 1 1 1 1 1 1 1 1 1 1 1 1 1 1 1	3.5	\$37,500	3	\$75,000	2.5	\$112,500
Stories	5 ······· 3	3				2	
Parking	2 car	2 car		2 car		2 car	The state of the s
					the state of the s		
Net Adjustments			\$420,700		\$391,800		\$506,500
Indicated Value	\$3,675,000		\$3,420,700		\$3,676,800		\$4,541,500
Adjust & Per Sq. Ft	\$905		\$1,102		\$1,124		\$1,475

**VALUE RANGE:** 

\$3,420,700 to \$4,541,500

VALUE CONCLUSION:

\$3,675,000

REMARKS:

Subject is a 1906 "earthquake cottage," one of four built on one parcel, which has been renovated and additional living space added in a three story structure joining the four cottages. Also, an 8-car garage was excavated and constructed underneath the cottages. The four cottages are now separate condominiums. Difference in GLA is adjusted at \$400 per sq ft, bath adjustment is \$75,000 for a full bath, \$37,500 for half bath.

# MILLS ACT APPLICATION AND HISTORIC STRUCTURE REPORT

# **APPLICATION FOR**

# Mills Act Historical Property Contract

Applications must be submitted in both hard copy and digital copy form to the Planning Department at 1650 Mission St., Suite 400 by May 1st in order to comply with the timelines established in the Application Guide. Please submit only the Application and required documents.

1. Owner/Applicant Information (If more than three owners,	attach additiona	il sheets as necessary.)	
PROPERTY OWNER 1 NAME:		TELEPHONE:	The contract of the second sec
1338 Filbert LLC		( )	
PROPERTY OWNER 1 ADDRESS:		EMAIL	
			,
		L	
PROPERTY OWNER 2 NAME:		TELEPHONE:	
Dominique Lahaussoit	ı	ROB. 5707	827
PROPERTY OWNER 2 ADDRESS:		EMAIL:	
30 Blackstone Court ST	94 123	D_lahaus	iois a man.com
PROPERTY OWNER 3 NAME:		TELEPHONE:	
David N Low		(415-317	19 76
PROPERTY OWNER 3 ADDRESS:		EMAIL:	
30 Black stone Court SF	GA 122		100 /222
	JC+ (L)	-CUITE ALC	LESCIO .C
2. Subject Property Information			ZIP CODE:
1338 Frilbert Street	•		94109
PROPERTY PURCHASE DATE:	ASSESSOR BU	2004 OFFEN	24 103
	1		01-22/02/
June 2007  MOST RECENT ASSESSED VALUE:	6524 ZONING DISTR	. 031 /03	2/033/034
\$ 4,620,753	1	24-2	
Adams to the second			
Are taxes on all property owned within the City and County	of San Francis	sco paid to date?	YES INO [
Is the entire property owner-occupied?			YES NO Z
If No, please provide an approximate square footage for ov		i areas vs. rental	120 2 1.0 2
income (non-owner-occupied areas) on a separate sheet o	• •		
Do you own other property in the City and County of San F		its of Can	YES NO, IZ
If Yes, please list the addresses for all other property owne Francisco on a separate sheet of paper.	a within the C	ny of San	
• • • • • • • • • • • • • • • • • • • •	orty from the C	can Eranaicaa	
Are there any outstanding enforcement cases on the proper Planning Department or the Department of Building Inspec		an Francisco	YES NO D
If Yes, all outstanding enforcement cases must be abated a		eligibility for	
the Mills Act.			
	<u></u>	*	
I/we am/are the present owner(s) of the property described abo	ve and hereby	apply for an histori	cal property
contract. By signing below, I affirm that all information provide swear and affirm that false information will be subject to schale	ed in this appl	ication is true and co	orrect. I further
	iy and revocat		. /
Owner Signature:		Date: 4/2	9/16
Owner Signature:		Date: 💪 🎾	28.16
			+0
Owner Signature:		Date:	

3. Property Value Eligibility:	•
Choose one of the following options:	
The property is a Residential Building valued at less than \$3,000,000.	YES NO D
The property is a Commercial/Industrial Building valued at less than \$5,000,000.	YES NO
*If the property value exceeds these options, please complete the following: Appl	ication of Exemption.
Application for Exemption from Property Tax Valuation	
If answered "no" to either question above please explain on a separate sheet of paper, the following two criteria and why it should be exempt from the property tax valuation	
<ol> <li>The site, building, or object, or structure is a particularly significant resource and representation of an architectural style, the work of a master, or is associated with the lives events important to local or natural history; or</li> </ol>	
<ol><li>Granting the exemption will assist in the preservation of a site, building, or object, or otherwise be in danger of demolition, substantial alteration, or disrepair. (A Historic completed by a qualified historic preservation consultant, must be submitted in order</li></ol>	Structures Report,
4. Property Tax Bill	
All property owners are required to attach a copy of their recent property tax bill.	
Coltage C (68032) \$ 1.19 mm, Coltage C	(032) \$1.18mm
MOST RECENT ASSESSED PROPERTY VALUE:	
PROPERTY ADDRESS: 1338 Filbert Street	
5. Other Information All property owners are required to attach a copy of all other information as outlined in the this application.	checklist on page 7 of
By signing below, I/we acknowledge that I/we am/are the owner(s) of the structure reference for exemption from the limitations certify, under the penalty of periody, that the information is accurate.	
Owner Signature: Date:	4/28/16
Owner Signature: Date: L	1/27/16
Owner Signature:	

Property was valued at an aggregate value of about \$2.2 million from time of purchase in June 2007 till July of 2015, when the rehabilitation work of the Filbert Cottages was reported to the San Francisco tax authorities for the year 2014. Therefore the property's value was increased to an aggregate of \$4,620,753, which is over the \$3 million threshold.

Therefore, we are applying for Exemption from Property Tax Valuation because it will assist in the preservation of the property which otherwise would have been in danger of demolition, substantial alteration, or disrepair. We are enclosing an Historical Structure Report presented in the accompanying book and consisting of the following, by chronological order:

- Landmark Designation Report; Dated 7/12/2001
- Historic Fabric Assessment, Carey & Co, 8/21/2006
- Door and Window Survey, Architectural Resources Group, 2/15/2008
- Significance Diagram, Page & Turnbull, 2/4/2008
- Roof and Chimney Rehabilitation, Page & Turnbull, 1/14/2009
- Brick and Paving, Page & Turnbull, 4/28/2009
- HRER, Page & Turnbull, 7/22/2009\*\*\*
- Architectural Drawings, Buttrick Wong, 2009
- Landscape Drawings, MFLA, 2009
- Historic Buildings Survey, Mark Hulbert, August 2010

<sup>\*\*\*</sup>The Historic Resource Evaluation (HRER), Page & Turnbull, July 2009, had the following appencides:

<sup>-</sup>Architectural Drawings, Buttrick Wong, June 2009

<sup>-</sup>Historic Fabric Evaluation, Carey & Co, August 2006

<sup>-</sup>Door and Window Survey, Architectural Resources Group, February 2008

<sup>-</sup>Significance Diagram, Page & Turnbull

<sup>-</sup> Roof and Chimney, Page & Turnbull, January 2009

<sup>-</sup> Brick Paving, Page & Turnbull, April 2009

The Appendix also includes 3 sets of pictures,

- 1) historical from the Cottage Book, and as shared with us by our neighbor Winnie Siegel
- 2) during rehabilitation with pictures taken in 2014 and 2015
- 3) recent pictures showing the status of the cottages as of April 2016

5. Rehabilitation/Restor	ration & Maintenan			
A 10 Year Rehabilitation performed on the subject		s been submitted de	tailing work to be	YES MO
A 10 Year Maintenance the subject property	Plan has been submit	tted detailing work t	o be performed on	YES 🗹 NO 🗌
Proposed work will me Historic Properties and/o			r the Treatment of	YES 🗹 NO 🗌
Property owner will en- finance the preservation				YES NO 🗆
work you propose to comp				. 3 3
Please note that all applicabl components of the propose Zoning Administrator, or a Mills Act Historical Proper part of the Mills Act Historical	e Codes and Guidelines of d Plan require approve ny other government b tty Contract. This plan	als by the Historic Pro body, these approvals	eservation Commission must be secured prior	, Planning Commission, r to applying for a
all scopes of work in order Please note that all applicabl components of the propose Zoning Administrator, or a Mills Act Historical Proper	e Codes and Guidelines of d Plan require approve ny other government b tty Contract. This plan	als by the Historic Pre cody, these approvals will be included alor	eservation Commission must be secured prior	, Planning Commission, r to applying for a
all scopes of work in order Please note that all applicabl components of the propose Zoning Administrator, or a Mills Act Historical Proper part of the Mills Act Historical	e Codes and Guidelines of d Plan require approving ny other government b rty Contract. This plan ical Property contract.	als by the Historic Pre cody, these approvals will be included alor	eservation Commission must be secured prior	, Planning Commission, r to applying for a
all scopes of work in order Please note that all applicabl components of the propose Zoning Administrator, or a Mills Act Historical Proper part of the Mills Act Histori  #(Provide a scope number)	e Codes and Guidelines and Plan require approve the government be the Contract. This plantical Property contract.  BUILDING Maintenance	als by the Historic Pre- cody, these approvals will be included alor	eservation Commission must be secured prior ng with any other supp	, Planning Commission, r to applying for a
all scopes of work in order Please note that all applicabl components of the propose Zoning Administrator, or a Mills Act Historical Proper part of the Mills Act Histori  #(Provide a scope number) Rehab/Restoration	e Codes and Guidelines and Plan require approve the government betty Contract. This plantical Property contract.  BUILDING Maintenance   ETION:	als by the Historic Pre- cody, these approvals will be included alor	eservation Commission must be secured prior ng with any other supp	, Planning Commission, r to applying for a
all scopes of work in order Please note that all applicabl components of the propose Zoning Administrator, or a Mills Act Historical Proper part of the Mills Act Histori  #(Provide a scope number)  Rehab/Restoration  CONTRACT YEAR FOR WORK COMPL	e Codes and Guidelines and Plan require approve the government betty Contract. This plantical Property contract.  BUILDING Maintenance   ETION:	als by the Historic Pre- cody, these approvals will be included alor	eservation Commission must be secured prior ng with any other supp	, Planning Commission, r to applying for a
all scopes of work in order Please note that all applicabl components of the propose Zoning Administrator, or a Mills Act Historical Proper part of the Mills Act Histori  #(Provide a scope number)  Rehab/Restoration  CONTRACT YEAR FOR WORK COMPL  TOTAL COST (rounded to nearest dollar	e Codes and Guidelines and Plan require approve the government betty Contract. This plantical Property contract.  BUILDING Maintenance   ETION:	als by the Historic Pre- cody, these approvals will be included alor	eservation Commission must be secured prior ng with any other supp	, Planning Commission, r to applying for a
all scopes of work in order Please note that all applicabl components of the propose Zoning Administrator, or a Mills Act Historical Proper part of the Mills Act Histori  #(Provide a scope number)  Rehab/Restoration  CONTRACT YEAR FOR WORK COMPL  TOTAL COST (rounded to nearest dollar	e Codes and Guidelines and Plan require approve the government betty Contract. This plantical Property contract.  BUILDING Maintenance   ETION:	als by the Historic Pre- cody, these approvals will be included alor	eservation Commission must be secured prior ng with any other supp	, Planning Commission, r to applying for a
all scopes of work in order Please note that all applicabl components of the propose Zoning Administrator, or a Mills Act Historical Proper part of the Mills Act Histori  #(Provide a scope number)  Rehab/Restoration  CONTRACT YEAR FOR WORK COMPL  TOTAL COST (rounded to nearest dollar	e Codes and Guidelines and Plan require approve the government betty Contract. This plantical Property contract.  BUILDING Maintenance   ETION:	als by the Historic Pre- cody, these approvals will be included alor	eservation Commission must be secured prior ng with any other supp	, Planning Commission, r to applying for a

# 6. Draft Mills Act Historical Property Agreement

Please complete the following Draft Mills Act Historical Property Agreement and submit with your application. A final Mills Act Historical Property Agreement will be issued by the City Attorney once the Board of Supervisors approves the contract. The contract is not in effect until it is fully executed and recorded with the Office of the Assessor-Recorder.

Any modifications made to this standard City contract by the applicant or if an independently-prepared contract is used, it shall be subject to approval by the City Attorney prior to consideration by the Historic Preservation Commission and the Board of Supervisors. This will result in additional application processing time and the timeline provided in the application will be nullified.

Recording Requested by, and when recorded, send notice to: Director of Planning 1650 Mission Street San Francisco, California 94103-2414

California Mills Act Historical Property Agreement
1338 Filbert LLC  PROPERTY NAME (IF ANY)  1338 Filbert Stret, S F 94109  PROPERTY ADDRESS  San Francisco, California
THIS AGREEMENT is entered into by and between the City and County of San Francisco, a California municipal corporation ("City") and Dominique Labour and ("Owner/s").  Down Now Low RECITALS
Owners are the owners of the property located at 1338 F. Let Street, in San Francisco, California 0524-031/0321033/034The building located at 1338 F. Lev Street, Door Francisco
is designated as Leundmark # 232 (e.g. "a City Landmark pursuant to Article 10 of the Planning Code") and is also known as the Bush Cottages or the School of Basic Designated NAME OF PROPERTY (IF ANY)
Owners desire to execute a rehabilitation and ongoing maintenance project for the Historic Property. Owners' application calls for the rehabilitation and restoration of the Historic Property according to established preservation standards, which it estimates will cost approximately (\$ 2,000,000). See Rehabilitation Plan, AMOUNT IN WORD FORMAT AMOUNT IN NUMERICAL FORMAT
Owners' application calls for the maintenance of the Historic Property according to established preservation standards, which is estimated will cost approximately Fourly File Thousand / year (\$ 45,000 / year (\$ amount in Number Call Format) amount in Number Call Format
The State of California has adopted the "Mills Act" (California Government Code Sections 50280-50290, and California Revenue & Taxation Code, Article 1.9 [Section 439 et seq.) authorizing local governments to enter into agreements with property owners to potentially reduce their property taxes in return for improvement to and maintenance of historic properties. The City has adopted enabling legislation, San Francisco Administrative Code Chapter 71, authorizing it to

Owners desire to enter into a Mills Act Agreement (also referred to as a "Historic Property Agreement") with the City to help mitigate its anticipated expenditures to restore and maintain the Historic Property. The City is willing to enter into such Agreement to mitigate these expenditures and to induce Owners to restore and maintain the Historic Property in excellent

NOW, THEREFORE, in consideration of the mutual obligations, covenants, and conditions contained herein, the parties

Mills Act Application

hereto do agree as follows:

condition in the future.

participate in the Mills Act program.

#### 1. Application of Mills Act.

The benefits, privileges, restrictions and obligations provided for in the Mills Act shall be applied to the Historic Property during the time that this Agreement is in effect commencing from the date of recordation of this Agreement.

#### 2. Rehabilitation of the Historic Property.

Owners shall undertake and complete the work set forth in Exhibit A ("Rehabilitation Plan") attached hereto according to certain standards and requirements. Such standards and requirements shall include, but not be limited to: the Secretary of the Interior's Standards for the Treatment of Historic Properties ("Secretary's Standards"); the rules and regulations of the Office of Historic Preservation of the California Department of Parks and Recreation ("OHP Rules and Regulations"); the State Historical Building Code as determined applicable by the City; all applicable building safety standards; and the requirements of the Historic Preservation Commission, the Planning Commission, and the Board of Supervisors, including but not limited to any Certificates of Appropriateness approved under Planning Code Article 10. The Owners shall proceed diligently in applying for any necessary permits for the work and shall apply for such permits not less than six (6) months after recordation of this Agreement, shall commence the work within six (6) months of receipt of necessary permits, and shall complete the work within three (3) years from the date of receipt of permits. Upon written request by the Owners, the Zoning Administrator, at his or her discretion, may grant an extension of the time periods set forth in this paragraph. Owners may apply for an extension by a letter to the Zoning Administrator, and the Zoning Administrator may grant the extension by letter without a hearing. Work shall be deemed complete when the Director of Planning determines that the Historic Property has been rehabilitated in accordance with the standards set forth in this Paragraph. Failure to timely complete the work shall result in cancellation of this Agreement as set forth in Paragraphs 13 and 14 herein.

#### 3. Maintenance.

Owners shall maintain the Historic Property during the time this Agreement is in effect in accordance with the standards for maintenance set forth in Exhibit B ("Maintenance Plan"), the Secretary's Standards; the OHP Rules and Regulations; the State Historical Building Code as determined applicable by the City; all applicable building safety standards; and the requirements of the Historic Preservation Commission, the Planning Commission, and the Board of Supervisors, including but not limited to any Certificates of Appropriateness approved under Planning Code Article 10.

#### 4. Damage.

Should the Historic Property incur damage from any cause whatsoever, which damages fifty percent (50%) or less of the Historic Property, Owners shall replace and repair the damaged area(s) of the Historic Property. For repairs that do not require a permit, Owners shall commence the repair work within thirty (30) days of incurring the damage and shall diligently prosecute the repair to completion within a reasonable period of time, as determined by the City. Where specialized services are required due to the nature of the work and the historic character of the features damaged, "commence the repair work" within the meaning of this paragraph may include contracting for repair services. For repairs that require a permit(s), Owners shall proceed diligently in applying for any necessary permits for the work and shall apply for such permits not less than sixty (60) days after the damage has been incurred, commence the repair work within one hundred twenty (120) days of receipt of the required permit(s), and shall diligently prosecute the repair to completion within a reasonable period of time, as determined by the City. Upon written request by the Owners, the Zoning Administrator, at his or her discretion, may grant an extension of the time periods set forth in this paragraph. Owners may apply for an extension by a letter to the Zoning Administrator, and the Zoning Administrator may grant the extension by letter without a hearing. All repair work shall comply with the design and standards established for the Historic Property in Exhibits A and B attached hereto and Paragraph 3 herein. In the case of damage to twenty percent (20%) or more of the Historic Property due to a catastrophic event, such as an earthquake, or in the case of damage from any cause whatsoever that destroys more than fifty percent (50%) of the Historic Property, the City and Owners may mutually agree to terminate this Agreement, Upon such termination, Owners shall not be obligated to pay the cancellation fee set forth in Paragraph 14 of this Agreement. Upon such termination, the City shall assess the full value of the Historic Property without regard to any restriction imposed upon the Historic Property by this Agreement and Owners shall pay property taxes to the City based upon the valuation of the Historic Property as of the date of termination.

#### 5. Insurance.

Owners shall secure adequate property insurance to meet Owners' repair and replacement obligations under this Agreement and shall submit evidence of such insurance to the City upon request.

#### 6. Inspections.

Owners shall permit periodic examination of the exterior and interior of the Historic Property by representatives of the Historic Preservation Commission, the City's Assessor, the Department of Building Inspection, the Planning Department, the Office of Historic Preservation of the California Department of Parks and Recreation, and the State Board of Equalization, upon seventy-two (72) hours advance notice, to monitor Owners' compliance with the terms of this Agreement. Owners shall provide all reasonable information and documentation about the Historic Property demonstrating compliance with this Agreement as requested by any of the above-referenced representatives.

#### 7. Term.

This Agreement shall be effective upon the date of its recordation and shall be in effect for a term of ten years from such date ("Initial Term"). As provided in Government Code section 50282, one year shall be added automatically to the Initial Term, on each anniversary date of this Agreement, unless notice of nonrenewal is given as set forth in Paragraph 10 herein.

#### 8. Valuation.

Pursuant to Section 439.4 of the California Revenue and Taxation Code, as amended from time to time, this Agreement must have been signed, accepted and recorded on or before the lien date (January 1) for a fiscal year (the following July 1-June 30) for the Historic Property to be valued under the taxation provisions of the Mills Act for that fiscal year.

#### 9. Termination.

In the event Owners terminates this Agreement during the Initial Term, Owners shall pay the Cancellation Fee as set forth in Paragraph 15 herein. In addition, the City Assessor-Recorder shall determine the fair market value of the Historic Property without regard to any restriction imposed on the Historic Property by this Agreement and shall reassess the property taxes payable for the fair market value of the Historic Property as of the date of Termination without regard to any restrictions imposed on the Historic Property by this Agreement. Such reassessment of the property taxes for the Historic Property shall be effective and payable six (6) months from the date of Termination.

#### 10. Notice of Nonrenewal.

If in any year after the Initial Term of this Agreement has expired either the Owners or the City desires not to renew this Agreement that party shall serve written notice on the other party in advance of the annual renewal date. Unless the Owners serves written notice to the City at least ninety (90) days prior to the date of renewal or the City serves written notice to the Owners sixty (60) days prior to the date of renewal, one year shall be automatically added to the term of the Agreement. The Board of Supervisors shall make the City's determination that this Agreement shall not be renewed and shall send a notice of nonrenewal to the Owners. Upon receipt by the Owners of a notice of nonrenewal from the City, Owners may make a written protest. At any time prior to the renewal date, City may withdraw its notice of nonrenewal. If in any year after the expiration of the Initial Term of the Agreement, either party serves notice of nonrenewal of this Agreement, this Agreement shall remain in effect for the balance of the period remaining since the execution of the last renewal of the Agreement.

#### 11. Payment of Fees.

Within one month of the execution of this Agreement, City shall tender to Owners a written accounting of its reasonable costs related to the preparation and approval of the Agreement as provided for in Government Code Section 50281.1 and San Francisco Administrative Code Section 71.6. Owners shall promptly pay the requested amount within forty-five (45) days of receipt.

#### 12. Default.

An event of default under this Agreement may be any one of the following:

- (a) Owners' failure to timely complete the rehabilitation work set forth in Exhibit A in accordance with the standards set forth in Paragraph 2 herein;
- (b) Owners' failure to maintain the Historic Property in accordance with the requirements of Paragraph 3 herein;
- (c) Owners' failure to repair any damage to the Historic Property in a timely manner as provided in Paragraph 4 herein;
- (d) Owners' failure to allow any inspections as provided in Paragraph 6 herein;
- (e) Owners' termination of this Agreement during the Initial Term;
- (f) Owners' failure to pay any fees requested by the City as provided in Paragraph 11 herein;
- (g) Owners' failure to maintain adequate insurance for the replacement cost of the Historic Property; or
- (h) Owners' failure to comply with any other provision of this Agreement.

An event of default shall result in cancellation of this Agreement as set forth in Paragraphs 13 and 14 herein and payment of the cancellation fee and all property taxes due upon the Assessor's determination of the full value of the Historic Property as set forth in Paragraph 14 herein. In order to determine whether an event of default has occurred, the Board of Supervisors shall conduct a public hearing as set forth in Paragraph 13 herein prior to cancellation of this Agreement.

## 13. Cancellation.

As provided for in Government Code Section 50284, City may initiate proceedings to cancel this Agreement if it makes a reasonable determination that Owners have breached any condition or covenant contained in this Agreement, has defaulted as provided in Paragraph 12 herein, or has allowed the Historic Property to deteriorate such that the safety and integrity of the Historic Property is threatened or it would no longer meet the standards for a Qualified Historic Property. In order to cancel this Agreement, City shall provide notice to the Owners and to the public and conduct a public hearing before the Board of Supervisors as provided for in Government Code Section 50285. The Board of Supervisors shall determine whether this Agreement should be cancelled. The cancellation must be provided to the Office of the Assessor-Recorder for recordation.

#### 14. Cancellation Fee.

If the City cancels this Agreement as set forth in Paragraph 13 above, Owners shall pay a cancellation fee of twelve and one-half percent (12.5%) of the fair market value of the Historic Property at the time of cancellation. The City Assessor shall determine fair market value of the Historic Property without regard to any restriction imposed on the Historic Property by this Agreement. The cancellation fee shall be paid to the City Tax Collector at such time and in such manner as the City shall prescribe. As of the date of cancellation, the Owners shall pay property taxes to the City without regard to any restriction imposed on the Historic Property by this Agreement and based upon the Assessor's determination of the fair market value of the Historic Property as of the date of cancellation.

# 15. Enforcement of Agreement.

In lieu of the above provision to cancel the Agreement, the City may bring an action to specifically enforce or to enjoin any breach of any condition or covenant of this Agreement. Should the City determine that the Owners has breached this Agreement, the City shall give the Owners written notice by registered or certified mail setting forth the grounds for the breach. If the Owners do not correct the breach, or if it does not undertake and diligently pursue corrective action, to the reasonable satisfaction of the City within thirty (30) days from the date of receipt of the notice, then the City may, without further notice, initiate default procedures under this Agreement as set forth in Paragraph 13 and bring any action necessary to enforce the obligations of the Owners set forth in this Agreement. The City does not waive any claim of default by the Owners if it does not enforce or cancel this Agreement.

#### 16. Indemnification.

The Owners shall indemnify, defend, and hold harmless the City and all of its boards, commissions, departments, agencies, agents and employees (individually and collectively, the "City") from and against any and all liabilities, losses, costs, claims, judgments, settlements, damages, liens, fines, penalties and expenses incurred in connection with or arising in whole or in part from: (a) any accident, injury to or death of a person, loss of or damage to property occurring in or about the Historic Property; (b) the use or occupancy of the Historic Property by the Owners, their Agents or Invitees; (c) the condition of the Historic Property; (d) any construction or other work undertaken by Owners on the Historic Property; or (e) any claims by unit or interval Owners for property tax reductions in excess those provided for under this Agreement. This indemnification shall include, without limitation, reasonable fees for attorneys, consultants, and experts and related costs that may be incurred by the City and all indemnified parties specified in this Paragraph and the City's cost of investigating any claim. In addition to Owners' obligation to indemnify City, Owners specifically acknowledge and agree that they have an immediate and independent obligation to defend City from any claim that actually or potentially falls within this indemnification provision, even if the allegations are or may be groundless, false, or fraudulent, which obligation arises at the time such claim is tendered to Owners by City, and continues at all times thereafter. The Owners' obligations under this Paragraph shall survive termination of this Agreement.

# 17. Eminent Domain.

In the event that a public agency acquires the Historic Property in whole or part by eminent domain or other similar action, this Agreement shall be cancelled and no cancellation fee imposed as provided by Government Code Section 50288.

# 18. Binding on Successors and Assigns.

The covenants, benefits, restrictions, and obligations contained in this Agreement shall be deemed to run with the land and shall be binding upon and inure to the benefit of all successors and assigns in interest of the Owners.

## 19. Legal Fees.

In the event that either the City or the Owners fail to perform any of their obligations under this Agreement or in the event a dispute arises concerning the meaning or interpretation of any provision of this Agreement, the prevailing party may recover all costs and expenses incurred in enforcing or establishing its rights hereunder, including reasonable attorneys' fees, in addition to court costs and any other relief ordered by a court of competent jurisdiction. Reasonable attorneys fees of the City's Office of the City Attorney shall be based on the fees regularly charged by private attorneys with the equivalent number of years of experience who practice in the City of San Francisco in law firms with approximately the same number of attorneys as employed by the Office of the City Attorney.

#### 20. Governing Law.

This Agreement shall be construed and enforced in accordance with the laws of the State of California.

#### 21. Recordation.

The contract will not be considered final until this agreement has been recorded with the Office of the Assessor-Recorder of the City and County of San Francisco.

#### 22. Amendments.

This Agreement may be amended in whole or in part only by a written recorded instrument executed by the parties hereto in the same manner as this Agreement.

# 23. No Implied Waiver.

No failure by the City to insist on the strict performance of any obligation of the Owners under this Agreement or to exercise any right, power, or remedy arising out of a breach hereof shall constitute a waiver of such breach or of the City's right to demand strict compliance with any terms of this Agreement.

# 24. Authority.

If the Owners sign as a corporation or a partnership, each of the persons executing this Agreement on behalf of the Owners does hereby covenant and warrant that such entity is a duly authorized and existing entity, that such entity has and is qualified to do business in California, that the Owner has full right and authority to enter into this Agreement, and that each and all of the persons signing on behalf of the Owners are authorized to do so.

#### 25. Severability.

If any provision of this Agreement is determined to be invalid or unenforceable, the remainder of this Agreement shall not be affected thereby, and each other provision of this Agreement shall be valid and enforceable to the fullest extent permitted by law.

#### 26. Tropical Hardwood Ban.

The City urges companies not to import, purchase, obtain or use for any purpose, any tropical hardwood or tropical hardwood product.

#### 27. Charter Provisions.

This Agreement is governed by and subject to the provisions of the Charter of the City.

#### 28. Signatures.

This Agreement may be signed and dated in parts

IN WITNESS WHEREOF, the parties hereto have executed this Agreement as follows:

**CARMEN CHU** ASSESSOR-RECORDER CITY & COUNTY OF SAN FRANCISCO Date

JOHN RAHAIM DIRECTOR OF PLANNING CITY & COUNTY OF SAN FRANCISCO Date

APPROVED AS PER FORM: **DENNIS HERRERA** 

CITY ATTORNEY CITY & COUNTY OF SAN FRANCISCO Signature

Date

Print name

DEPUTY CITY ATTORNEY

OWNER

Print name OWNER

Owner/s' signatures must be notarized. Attach notary forms to the end of this agreement. (If more than one owner, add additional signature lines. All owners must sign this agreement.)

### 7. Notary Acknowledgment Form

The notarized signature of the majority representative owner or owners, as established by deed or contract, of the subject property or properties is required for the filing of this application. (Additional sheets may be attached.)

State of California  Pls See atta  County of:  Cestifica	chel loose
County of:	tc (cm) 4/27/10
On:before me,	FFICER
NOTARY PUBLIC personally appeared:	
who proved to me on the basis of satisfactory evidence to be the perso the within instrument and acknowledged to me that he/she/they execute capacity(ies), and that by his/her/their signature(s) on the instrument the of which the person(s) acted, executed the instrument.	ed the same in his/her/their authorized
I certify under PENALTY OF PERJURY under the laws of the State of Catrue and correct.	lifornia that the foregoing paragraph is
WITNESS my hand and official seal.	
SIGNATURE	
	(PLACE NOTARY SEAL ABOVE)

# ALL- PURPOSE CERTIFICATE OF ACKNOWLEDGMENT

A notary public or other officer completing this certificate verifies only the identity of the individual who signed the document to which this certificate is attached, and not the truthfulness, accuracy, or validity of that document.

2015 Version www.NotaryClasses.com 800-873-9865

State of California	}
County of Sa Flancisis	}
On Apr. 127, 2016 before me,	Chery Mer. 1, Noting Public
name(s) is/are subscribed to the within he/she/they executed the same in his/he	actory evidence to be the person(s) whose instrument and acknowledged to me that entitle authorized capacity(ies), and that by ent the person(s), or the entity upon behalf of
I certify under PENALTY OF PERJURY the foregoing paragraph is true and cor	under the laws of the State of California that rect.
WITNESS my hand and official seal.  Notary Public Signature (No.	CHERYL MERIL  Commission No. 1990475 & NOTARY PUBLIC-CALIFORNIA SAN FRANCISCO COUNTY  My Comm. Expires OCTOBER 3, 2016  otary Public Seal)
ADDITIONAL OPTIONAL INFORMATI	ON INSTRUCTIONS FOR COMPLETING THIS FORM
DESCRIPTION OF THE ATTACHED DOCUMENT	This form complies with current California statutes regarding notary wording and, if needed, should be completed and attached to the document. Acknolwedgents from other states may be completed for documents being sent to that state so long as the wording does not require the California notary to violate California notary law.
(Title or description of attached document)  Accement  (Title or description of attached document continued)	<ul> <li>State and County information must be the State and County where the document signer(s) personally appeared before the notary public for acknowledgment.</li> <li>Date of notarization must be the date that the signer(s) personally appeared which must also be the same date the acknowledgment is completed.</li> </ul>
Number of Pages Document Date	<ul> <li>The notary public must print his or her name as it appears within his or her commission followed by a comma and then your title (notary public).</li> <li>Print the name(s) of document signer(s) who personally appear at the time of notarization.</li> </ul>
CAPACITY CLAIMED BY THE SIGNER  Individual (s)  Corporate Officer	Indicate the correct singular or plural forms by crossing off incorrect forms (i.e. he/she/they, is /are) or circling the correct forms. Failure to correctly indicate this information may lead to rejection of document recording.  The notary seal impression must be clear and photographically reproducible. Impression must not cover text or lines. If seal impression smudges, re-seal if a sufficient area permits, otherwise complete a different acknowledgment form.
(Title) ☐ Partner(s) ☐ Attorney-in-Fact ☐ Trustee(s) ☐ Other	Signature of the notary public must match the signature on file with the office of the county clerk.  Additional information is not required but could help to ensure this acknowledgment is not misused or attached to a different document.  Indicate title or type of attached document, number of pages and date.  Indicate the capacity claimed by the signer. If the claimed capacity is a

corporate officer, indicate the title (i.e. CEO, CFO, Secretary).

· Securely attach this document to the signed document with a staple.





EXHIBIT B-1 Cottage A Studio From Sexton, "*The Cottage Book*," p. 45.







priginal Jena
























Photographic Illustrations of 1338 Filbert during Rehabilitation

Some retaining walls of the Larkin's neighbors





More retaining walls of the Larkin's neighbors






Ties Backs in Consolidated Larkin Retaining Walls







Cottages shored and cribbed during Rehabilitation







Shoring during Rehabilitation







More shoring during Rehabilitation






Cottages viewed from Larkin's neighbors








Between Cottage C and Cottage D April 2016




View from the street Cottages A through D, April 2016




Looking from Cottage D to Cottage A, April 2016




Between Cottage B and Cottage C April 2016




Main doors of the Studio ready for installation, April 2014




South Façade of Cottage A waiting for siding, April 2016





Cottage B from inside and outside, all windows and partial siding, April 2016





Cottage C from inside and outside, April 2016





Cottage D, exterior before stairs, April 2016



Restored entry door and window in unit D, April 2016



1 Dr. Carlton B. Goodlett Place City Hall, Room 140 San Francisco, CA 94102 www.sftreasurer.org

For Fiscal Year July 1, 2015 through June 30, 2016

(Vol 04	вюск 0524	031	Account Number 052400310	Tax Rate 1.1826%	Original Mail Date October 16, 2015	Property Loca 1338 FILBERT	
	d on January	-				Assessed Value	
To:	1338 FILBERT	LLC ,			Description	Full Value	Tax Amount
					Land	778,388	9,205.21
	1338	FILBERT L	LC		Structure	628,464	7,432.21
			HAUSSOIS		Fixtures	,	4.4
		ACKSTON		y - +	Personal Property		
					Gross Taxable Value	1,406,852	16,637.43
	SAN F	KANCISC	O CA 94123	•	Less HO Exemption		
					Less Other Exemption		
					Net Taxable Value	1,406,852	\$16,637.43

Code	Туре		Telephone	Amount Due
29	RENT STABILIZATION		(415) 701-2311	37.00
89	SFUSD FACILITY DIST		(415) 355-2203	· 35.34
91	SECCD PARCEL TAX		(415) 487-2400	79.00
92	APARTMENT LIC. FEE		(415) 558-6288	81.50
98	SF - TEACHER SUPPORT	f	(415) 355-2203	230.94

Total Direct Charges and Special Assessments

\$463.78

► TOTAL DUE	\$17,101.20
1st Installment	2nd Installment
\$8,550.60	\$8,550.60
Due: November 1, 2015	Due: February 1, 2016
Delinquent after Dec 10, 2015	Delinquent after April 10, 2016

Pay online at SFTREASURER.ORG



1 Dr. Carlton B. Goodlett Place City Hall, Room 140 San Francisco, CA 94102 www.sftreasurer.org

For Fiscal Year July 1, 2015 through June 30, 2016

Vol	Block	Lot	Account Number	Tax Rate	Original Mail Date	Property Loca	ition
04	0524	032	052400320	1.1826%	October 16, 2015	1338 FILBERT	ST #2
Assesse	ed on January	1, 2015				Assessed Value	
To:	1338 FILBER	LTTC .			Description Full Value Tax Amount Land 568,700 6,		
	1338	FILBERT L	.LC		Structure 617,427		7,301.69
		· -	i		Fixtures		
	DOMINIQUE LAHAUSSOIS 30 BLACKSTONE CT		Personal Property	•			
		ı		I Gross Taxable Value 1.		1,186,127	14,027.13
	SANF	KWINCIDC	O CA 94123	*	Less HO Exemption	n .	
				2	Less Other Exemption	,	
		,			Net Taxable Value	1,186,127	\$14,027.13

oue	type		Talephone	Amount Dire
29	RENT STABILIZATION		(415) 701-2311	37.00
89	SFUSD FACILITY DIST		(415) 355-2203	35.34
91	SFCCD PARCEL TAX		(415) 487-2400	79.00
92	APARTMENT LIC. FEE	* · ·	(415) 558-6288	81.50
98	SF - TEACHER SUPPORT		(415) 355-2203	230.94

Total Direct Charges and Special Assessments

\$463.78

► TOTAL DUE	\$14,490.90
1st Installment	2nd Installment
\$7,245.45	\$7,245.45
Due: November 1, 2015 Delinquent after Dec 10, 2015	Due: February 1, 2016 Delinquent after April 10, 2016

Pay online at SFTREASURER.ORG



1 Dr. Carlton B. Goodlett Place City Hall, Room 140 San Francisco, CA 94102 www.sftreasurer.org

For Fiscal Year July 1, 2015 through June 30, 2016

Vol	Block	Lot	Account Number	Tax Rate	Original Mail Date	Property Loca	tion
04	0524	033	052400330	1.1826%	October 16, 2015	1338 FILBERT	ST #3
	d on January	-				Assessed Value	
То:	1338 FILBER	TLLC			Description Full Value Tax Amount Land 397,134 4,6		
	1338	FILBERT L	.LC		Structure 608,398		7,194.91
			MAUSSOIS		Fixtures		
		ACKSTON			Personal Property Gross Taxable Value 1,005,532 Less HO Exemption		
				•			11,891.42
	SAN	-KANCISC	O CA 94123				
					Less Other Exemption		
					Net Taxable Value	1,005,532	\$11,891.42

Code	Туре		relepnone	Amount Due
89	SFUSD FACILITY DIST		(415) 355-2203	. 35.34
91	SFCCD PARCEL TAX	:	(415) 487-2400	79.00
92	APARTMENT LIC. FEE		(415) 558-6288	81,50
98	SF - TEACHER SUPPORT	•	(415) 355-2203	230.94

**Total Direct Charges and Special Assessments** 

\$426.78

► TOTAL DUE	\$12,515.94
1st Installment	2nd Installment
\$6,257.97	\$6,257.97
Due: November 1, 2015	Due: February 1, 2016
Delinquent after Dec 10, 2015	Delinquent after April 10, 2016

Pay online at SFTREASURER.ORG



1 Dr. Carlton B. Goodlett Place City Hall, Room 140 San Francisco, CA 94102 www.sftreasurer.org

For Fiscal Year July 1, 2015 through June 30, 2016

Vol         Block         Lot         Account Number         Tax R           04         0524         034         052400340         1.182		Property Location 1338 FILBERT ST #4	
ssessed on January 1, 2015		Assessed Value	· · · · · · · · · · · · · · · · · · ·
o: 1338 FILBERT LLC	Description	Full Value	Tax Amount
	Land	413,020	4,884.37
1338 FILBERT LLC	Structure	609,233	7,204.78
DOMINIQUE LAHAUSSOIS	Fixtures		
30 BLACKSTONE CT	Personal Property	*	,
	Gross Taxable Value	1,022,253	12,089.16
SAN FRANCISCO CA 94123	Less HO Exemption		
•	Less Other Exemption		
	Net Taxable Value	1,022,253	\$12,089.16

Code	туре		18tehttou€	Amount Due
29	RENT STABILIZATION		(415) 701-2311	74.00
89	SFUSD FACILITY DIST		(415) 355-2203	35.34
91	SFCCD PARCEL TAX		(415) 487-2400	79.00
92	APARTMENT LIC. FEE	•	(415) 558-6288	81.50
98	SF - TEACHER SUPPORT		(415) 355-2203	230.94

**Total Direct Charges and Special Assessments** 

\$500.78

► TOTAL DUE	\$12,392.20
1st Installment	2nd Installment
\$6,196.10	\$6,196.10
Due: November 1, 2015 Delinquent after Dec 10, 2015	Due: February 1, 2016 Delinquent after April 10, 2016

Pay online at SFTREASURER.ORG

Non-owner occupied properties currently undergoing rehabilitation must provide additional information:

- -The property bought in 2007 had been vacant for at least 7 years and the cottages were derelict. They could not be occupied or rented. Total area was 5,590 square feet. Building 031 (studio and Cottage A) was approximately 2,000 square feet. Building 032 (Cottage B) was about 1,480 square feet. Building 033 (Cottage C) was 1,035 square feet and building 034 (Cottage D) was 1,105 square feet.
- -No income prior to renovation. Expenses included preservation architects for historical resource evaluation, architects for designing plans, lawyers, surveyors, soil and structural engineers, all the expenses associated for securing proper historical surveys and authorization, and getting building permits. Also incurred were on-going property taxes, financing costs and insurance.
- -Rehabilitation started briefly in July 2013, stopped between August and November (because of legal continuance) and finally resumed in 2013.
- -It is anticipated that the rehabilitation will be completed in 2017 at which time it will be able to be owner-occupied for one unit and to generate rental income in the three other units.
- -The anticipated income for 031 is \$9,500 per month, 032 \$7,500, 033 at \$8,000 and 034 at \$8,750. This is based on comparable offerings in Russian Hill, adjusting for size and lack of water views. Annual expenses are estimated as 15% of annual income.

## Comparable Rental Statistics for zip codes 94109 and 94133

## Trulia/ Zillow/ Craigslist April 2016

Address	description	square footage	monthly rent other
2390 Hyde St #1 94109	3 and 3	3000 views	\$13,895
gated russian hill penthouse	3 and 2	views	\$13,500
1100 Lombard 94109	2 and 2.5	views	\$12,500
penthouse terrace patio	3 and ?	views	\$12,450
undisclosed 94109	2 and 3	views	\$11,000 furnished
2735 Larkin St #1 94109	2 and 2	views	\$10,995
2242 Leavenworth St 94133	3 and 2	2200	\$9,950
763 Bay Larkin 94109	3 and 3	1700	\$9,800
999 Green St, #1704, 94133	2 and 2	1681 views	\$9,000
flat plus studio	3 and 3	1800 views	\$8,900 furnished
premier condo doorman	3 and ?	1854	\$8,500
1360 Lombard St 94109	2 and 2		\$8,250 furnished
1056 Greenwich St 94133	3 and 2	2400 views	\$7 <b>,</b> 450
2625 Leavenworth St 94133	3 and 2	1400 views	\$7,500
wonderful and bright (hyde and filbert	) 3 and 1.5		\$6,995 includes utilities
1173 Filbet St	3 and 1.5	1350	\$6,800
lovely victorian building	3 and 2		\$6,384
1425 Vallejo St 94109	2 and 2		\$5,195
		mean	\$9,392.44
		median	\$8,950

#### EXHIBIT A - CONSTRUCTION COSTS

## **Attached signed Contractors Bid Proposal**

based on the Plans, including

1) Landmark Restoration and Addition, duted Dec 2016
2) Project Specifications, and
1813) Project Schedules

produced by Buttrick Wong Architects

topert	Filbert Street Cottages	Architects	Buttrick Wong Ar	chitects	
cation	1338 Filbert Street, San Francisco, CA 94109	Eugancers	GFDS Engineers		
#	Description		or Do Linguistry	May 1, 2013	May 1, 2013
				ACHILL BEG	LLC
010	General Requirements			\$ 234,400	\$ 388,250
	Project coordination & supervision			\$ 70,000	
	Site set-up & temporary toilet for workers			\$ 9,900	
	Tools, storage box & equipment rental			\$ 9,300	
	Forklift: loading & unloading			\$ 7,800	
	Scaffolding for exterior work & netting containment		•	\$ 28,400	
	Sidewalk safety barricade			\$ 4,100	
	Progress clean up and debris removal			\$ 19,200	
	Final clean-up			\$ 8,500	
	Mock-ups / design documentation layout diagrams			T & M By Owner	
	Flashing at property line walls				
	Roofing & roof flashings			1. 1. 1. 1. 1. 1. 1. 1. 1. 1. 1. 1. 1. 1	
	Kitchen cabinets, master bedroom cabinets & wall pa	anele			
	MEP Systems, design & equipment	ancis	•		
	Dumbwaiter				
	Car lift				
	Rolling car gate Low voltage systems			STATE OF THE STATE	
	ę •				
	Fireplace flues & vents				
	Shower pans & interior waterproofing				
	Retaining wall rebuild				
	Brick masonry paving replacement			* * * * * * * * * * * * * * * * * * *	
	Brick masonry wall			,	
	Siding replacement with representative window trim.	5		•	
	Soffit repairs		•		
	Window & door flashings				
	Colored concrete stairs		•	•	
	Roofing & roof flashings				
	Photo documentation & CDROM. Survey Monitoring & Fi	inal Affidavit (	Juring Excavation	\$ 13,000	
	Preservation measures & site protection			\$ 11,000	
	Green point.documentation & compliance, certification,				
	Sidewalk encroachment & closure permit and traffic con	itrol permits	Allowate		
	General contractor's liability insurance			\$12,000	
	Owner's wrap insurance policy - construction + 10 years th	ercalter	By Owner	Excluded	\$125,000
	Builders Risk Insurance Policy		By Owner		\$50,000
	Temporary water & power during construction		(In Owner	Excluded	\$10,000
	Special inspection fees & coordination		Allowance		\$5,000
	SF DBI permit/plan check & parking permits and fees	(18 M	onths) Allowance		\$6,250
	PG & E charges & fees		Allowance		\$15,000
	2" Domestic Water Meter Service SF Water Dept		Allowance		\$12,000
	6" Fire Service		Allowance		\$15,000
	New sewer lateral		Allowance	\$ 10,500	
	New street grading		Allowance	\$ [2,000	
	Preservation architects review & consultation		By Owner	The state of the s	\$150,000.00
	ou no a series				_
020	Site Preparation & Demolition			\$ 969,967	S
	Selective demolition & removal	h			
	Existing non-historically contributing additions		ork completed & pai		
	Existing foundations, slab on grade & site structures		,	\$ 3,250	
	Existing SF Landmark cottages temporary shoring / lift	ting / bracing	. *	\$ 26,240	

· L

CONFIDENTIAL

Page Lot

Achi	I Beg Construction, Inc.			Ci	st B	Breakdown
Project	Filbert Street Cottages	Architects	Buttrick Wong Ar			
Location	1338 Filbert Street, San Francisco, CA 94109	1 ngmeers	GFDS Engineers	Contest.		
#	Description	engineers	Gros engineers	May 1, 2013 ACHILL BEG	`	day 1, 2013
-	Excavation, shoring, tiebacks & lagging system Shoring, tiebacks & lagging system Mass excavation & soldier beams			\$ 886,730		
	Asbestos Abatement & Mitigation by MG Remediation, Inc Drainage System for Perimeter Concrete Walls	i.		\$ 8.281 \$41,966		
030	Landscaping & Planting			\$ 107,980	\$	75,000
	Landscape planting, irrigation & site lighting Reconstruct (e) grapestakes fence over (e) stepped masonry New auto sliding gate including 'Door King 9070" slide gat			1 14.250 5 9,340		\$75,000
	Pl. fence, 6'-0" high pressure treated posts and framing ced			\$ 15,260		
	Side yard fences, 4" x 4" steel tube - 1/2" wood & safety glas			\$ 34,080		
	Trellises, 5/4" x 312" lumber attached to steel brackets &			\$ 15,000		
	Main gates, steel frames with wood infill (4 FA)			\$ 3,180		
	Sidewalk entry gate including hardware			\$ 1,060		
	Landscape screen		Allowance	\$ 12,500		
	Prune street trees prior to construction			\$ 1,200		
	Protect (c) street tress during construction			\$ 1,910		
040	Concrete			\$ 887,160	S	· -
	Reinforced concrete foundations including rebars & formw	ork		\$ 594,400		
	Concrete foundations / mat slab			• .		
	Concrete retaining walls Concrete suspended slab, 14"					
	Concrete columns			<u>.</u> .		
	Concrete slabs			. • .		
	Excavate for concrete foundations			• • •		
	Sand and drain rock			•		
	Flyash in concrete for Green point points					
	Concrete sudewalk, curb & gutter			\$ 23,500		
	Preprufe 300R & 160R waterproofing system [Quote dated	06/19/20	12]	\$ 225,750		
	New concrete retaining wall under the sidewalk			S 20,610		
	New integral color concrete stairs			\$ 22,900	:	
050	Masonry			\$ 179,700	. \$	-
	Remove (e) brick paving, salvage, palletize, store, clean &	reinstall		\$ 46,000	 >	
	New precast concrete pavers between cottages A+B & C-1	)		\$ 7,900	-	
	Storage Facility for existing bricks to be determined			\$ 6,300		
NEW	Slabstone all elements			\$ 119,500		
060	Metals			\$ 197,250	\$	-
	Structural steel framing, plates & connections			\$ 126,400		
	Constrol stad ferming tube stad					

200

070 Wood Framing

Metal stair fabrication

Structural steel framing, plates & connections Structural steel framing / tube steel Steel plates, bolts, welding and miscellaneous

Rough framing for floors and walls Rough framing for reframing of cottage roofs Interior stairs framing

Coated metal fabric at stucco wall - Trellis on New Addition East Wall

CONFIDENTIAL

lage 1 of

35

61,250

9,600

546,730 S

\$ 377,430

48,000 12,400

4x \$12000

Achill Beg Construction, Inc.	Achill	Beg	Construc	tion.	lnc.
-------------------------------	--------	-----	----------	-------	------

Cost Breakdown

Project	Filbert Street Cottages	Árchitects	Buttrick Wong Ar	chitects	
Location	1338 Filbert Street, San Francisco, CA 94109	t nemeers	GFDS Engineers		
#	Description			May 1, 2013 ACHILL BEG	May 1, 2013 - LLC
	Exterior stairs framing, up to Unit D			\$ 8,310	
	Blocking, nailers, sheathing.		•	\$ 13,540	
	Holddowns, hangers, post cap, straps & ties			\$ 14,000	
	Premium for FSC certified lumber for framing Floating subfloor system for radiant heating			Included \$ 73,050	
	Troughg authroof system for tudium hearing			3 72,030	
080	Thermal & Moisture Protection			5 184,275	<b>s</b> -
	Batts insulation at roofs, walls & floors			\$ 13,010	
	Spray insulation in new addition ceiling Cellulose insulation in new addition walls			\$ 6,360 \$ 7,310	
	Premium for low VOC insulation for Green point points			\$ 7,310 \$ 2,500	
	Modify bitumen roofing / traffic topping			\$ 38,000	
	Waterproofing membrane sheetmetal pans - shower area			\$ 2,865	
	Stainless steel flashings & downspouts			\$ 38,535	
	Stainless steel drain pans at laundry area			\$ 4,770	
	Hot dipped heavy gauge GSM valley flashing, edges & pa	rapets		\$ 10,815	
	Natural zinc skirt flashing and zinc base flashings			\$ 8,400	
	Sealant and caulking			\$ 5,410	
	Living Roof Henry's Air Bloc waterproofing	•		\$ 6,300 \$ 20,000	
	riciny's An Bloc water probling			A. S. S. S. S. A.	
090	Exterior Finishes			\$ 275,840	<b>s</b> -
	Exterior window treatments, trims & moldings			\$ 12,210	
	Clear cedar wood siding, painted			\$ 51,900	
	Wood cedar siding, 312" v-groove, painted			\$ 4,950	
	Stucco finish - New Addition East Wall			\$ 9,800	
	Zinc siding panels 18 gauge, brackets & hat channels Prep & paint exterior wood siding & trims - low VOC pai	mt		\$ 108,680 \$ 71,300	
	Glass dividing fence between units	114		\$ 71,300 \$ 17,000	
100	Doors, Windows & Skylights			\$ 393,420	<b>s</b> -
	Custom windows, wood frames, double pane			\$ 167,060	•
	Aluminum "Blomberg" windows			\$ 24,000	
	Interior & exterior custom wood doors & frames			\$ 126,590	
	Windows installation - Labor  Doors installation - Labor			S 21,370	
	Window & door flexible flashings			\$ 21,030 \$ 6,700	
	Aluminum infill panels, clear anodized			\$ 9,330	
	Door hardware			\$ 8,140	
	Access doors			S 1,500	
	Skylight, triple insulated			\$ 4,800	
	Skylight option, lens cover			\$ 2,900	
110	Interior Finishes			S 695,400	s -
	Sheetrock wall & ceilings, level 4 finish			\$ 91,600	
	interior wall handrails & brackets			\$ 18,920	
	Interior moldings, trims, casing, baseboards, - paint grade			\$ 78,000	
	Bathrooms floor tile & walls tile - allow \$20'81 for material	s		\$ 98,350	
	Bathrooms floor tile & walls tile - Labor			\$ 73,760	

nul

CONFIDENTIAL

Page 1 of t



Signature

Date

# Achill Beg Construction, Inc.



Office (415) 643-4426 Fax (415) 643-4649 achillbeg@aol.com License #709622

## **CHANGE ORDER #7**

Cor	stract Cha	nge Order Request:		
το:	iliact Cija	David Low & Dominque Lahaussois	<u> </u>	
ro. Froi	<b>w</b> •	Achill Beg Construction Inc.		
	n: ect:	1338 Filbert Street, San Francisco, CA 94109		
_		7/16/2014		
		7/16/2014 FRCT AMOUNT: \$7,268,462		
		RACT AMOUNT: \$7,283,112 DMPLETION OF CONTRACT: + 4 DAYS		•
(EV	ISION TO CC	DIVIPLE HOW OF CONTRACT: + 4 DAYS		
·01	AL CHANGE	ORDER: \$ 14,650 + 4 DAYS		
tru	ctural shoring	equest Description: g Change Order and sequence concrete pours to reduce to from shoring elements.	e size of penetrati	on through 1 <sup>st</sup>
		ntract change order in the amount of \$ 14,650 and proorder and notice to proceed with this added work.	vide your accepta	nce of this
xis	ting Contract	Line Items:		
ŧ	Cost Code	Description	Amount	
	020.03	Existing SF Landmark cottages temporary shoring/lifting/bracing	\$ 26,240	
		TOTAL	\$ 26,240	
Proj	osed New Li	ine Items:		
•	Cost Code	Description	Amount	Difference
1	020.03	Existing SF Landmark cottages temporary shoring/lifting/bracing	\$37,740	\$ 11,500
2		Additional stop end requirement in segregation of concrete pour & striking of material	\$ 2,400	\$ 2,400
3		Additional Pump costs & pump set up	\$ 750	\$ 750
		TOTAL	\$ 40,890	\$ 14,650
ch	ill Beg Constr	uction, Inc. David Low	& Dominque Lah	aussois

Signature

Date



# Achill Beg Construction, Inc.

Office (415) 643-4426 Fax (415) 643-4649 achillbeg@aol.com License #709622

## **CHANGE ORDER #9**

Cor	itract Cha	nge Order Request: Revised Storage Area		
To:		David Low & Dominque Lahaussois		
From	m:	Achill Beg Construction Inc.		
Proj	ect:	1338 Filbert Street, San Francisco, CA 94109		
Date	e Created:	11/10/2014		
ORIG	GINAL CONT	RCT AMOUNT: \$7,337,710		
		RACT AMOUNT: \$ 7,344,074		
		OMPLETION OF CONTRACT: 1 day		
тот	AL CHANGE	ORDER: \$6,364 + 1 day		
Cha	nge Order Re	quest Description:		
	acian of Shor			
Plea	se issue a co	ing System as requested by Engineers  Intract change order in the amount of \$ 6,364 and prove  Order and notice to proceed with this added work.	ide your acceptance o	fthis
Plea addi	se issue a co itive change (	ntract change order in the amount of \$ 6,364 and provorder and notice to proceed with this added work.	ide your acceptance o	f this
Plea addi	se issue a co itive change (	ntract change order in the amount of \$ 6,364 and prov	ide your acceptance o Amount	fthis
Plea addi Exis	se issue a co itive change o ting Contract	ntract change order in the amount of \$ 6,364 and provorder and notice to proceed with this added work.  Line Item Per Plans:		fthis
Plea addi Exis	se issue a co itive change o ting Contract	ntract change order in the amount of \$ 6,364 and provorder and notice to proceed with this added work.  Line Item Per Plans:		fthis
Plea addi Exis #	se issue a co itive change o ting Contract Cost Code	ntract change order in the amount of \$ 6,364 and provorder and notice to proceed with this added work.  Line Item Per Plans:		fthis
Plea addi Exis #	se issue a co itive change o ting Contract Cost Code	ntract change order in the amount of \$ 6,364 and provorder and notice to proceed with this added work.  Line Item Per Plans:  Description	Amount	fthis
Plea addi Exis #	se issue a co itive change o ting Contract Cost Code nge Order Fin	ntract change order in the amount of \$ 6,364 and provorder and notice to proceed with this added work.  Line Item Per Plans:  Description  nancial Impact Details:  Redesign of Shoring system at back of lot per	Amount	fthis
Plea addi Exis #	se issue a co itive change o ting Contract Cost Code nge Order Fin	ntract change order in the amount of \$ 6,364 and provorder and notice to proceed with this added work.  Line Item Per Plans:  Description  mancial Impact Details:  Redesign of Shoring system at back of lot per Engineers recommendation  Change Order Financial Impact	Amount  Amount +\$ 6,364	



## **CHANGE ORDER #15**

To:		David Low & Domingue Lahaussoi		¥	
Froi	m:	Achill Beg Construction Inc.	-		
	ject:	1338 Filbert Street, San Francisco,	CA 94109		
	(	2550 1 112 21 22 25 34 11 21 21 25 35 7			
Date	e Created:	5/13/2015			
	c ci cateai	5/15/2015			
тот	AL CHANG	E ORDER: \$ 10,733.00			
Cha	nge Order Re	equest Description:			
Rem	oval of Histo	orical Siding, Re-sheath and plywood. C	ottages A, B, C an	d D.	
	ě				C.1.1
		ntract change order in the amount of \$	•	ovide your acceptance o	f this
addi	itive change	order and notice to proceed with this a	dded work.		
Fyic	ting Contrac	t Line Item Per Plans:			
#	Cost Code	Description	1 Discharges State (Control State )	Amount	
				\$	APAR I
Cha	nge Order Fi	nancial Impact Details:		Amount	
		Materials & Labor to perform additio	nal work	\$ 10,733.00*	radig.
	TOTA	. Change Order Financial li	mpact	\$	
57 singa			Committee of the second	Let Market be a control of the second	<u></u>
Achi	ill Beg Const	ruction, Inc.	David Low &	Domingue Lahaussois	
	<b>J</b> .	•		• • • • • • • • • • • • • • • • • • • •	
				_	
Si	gnature	Date	Signature	Date	!
		J			
			•		

\*This figure will be deducted from our current Time and Materials spreadsheet

Bary / Prom 10)



INVOICE -

865 Duncan St San Francisco, CA 94131 Tel: 415-643-4426 Fax: 415-643-4649

Invoice #2764 Date: 5/13/2015

TO: Dominique Lahaussois 1338 Filbert Street San Francisco, CA 94109

Re: Furing Wall to Architectural Cover Concrete

Quanity	Description	Rate	Hours	7	otal .
	Upstand walls at Cottages A, B, C & D				
•	MATERIALS		-		
	Additional materials needed		į	\$	800.00
		1.			
			1		
			İ		
			-		
	LABOR				
•	(20 Hours per cottage)	\$ 65.00	80	\$	5,200.00
	(20 Hours per cottage)	\$ 45.00	80	\$	3,600.00
				•	2,243,24
			•		
•		·			
	Over Head & Profit			\$	960.00
	Over Head & Front			۶	960.00
hank you fo	or your Business	1	TOTAL	\$	10,560.00



## **CHANGE ORDER #21**

Cont	ract Chang	e Order Request: Revise	d Roofing Specific	cation		
To:	D	avid Low & Dominque Lahau	ssois		·	
From	: A	chill Beg Construction Inc.	•			
Proje	ct: 13	338 Filbert Street, San Francis	sco, CA 94109			
Date	Created: 7/	16/015		•		•
тота	L CHANGE O	RDER: \$ 78,282	•			
Chang	ge Order Requ	est Description:				
Revise	ed roofing spe	cs.				
		act change order in the amount er and notice to proceed with t	•	ovide your accep	otance of th	nis
Existir		ne Item Per Plans:				
8.05	Modify bitu	men roofing / traffic topping (O	riginal Specification)	\$ 58,000		4
		* * * * * * * * * * * * * * * * * * * *				
		ncial Impact Details:		Amount	<del>- \(\frac{1}{4}\)</del>	
8.05	Modify bitu	men roofing/ traffic topping (Re	evised Specification)	\$ 136,282		
• •	Note: This C	hange Order only includes part	ial water proofing	4 4 7	" \ <u>\</u>	
		tail. River Rock and protection b			,e <sup>c</sup>	
	included.				at raint a productive section	
CO 2	<del>-</del> L	TAL Change Order Fi	nancial Impact	\$78,282.0	00	
				Market Comment		
Achili	Beg Construct	tion, Inc.	David Low &	Dominque Lah	aussois	
						·
Sign	nature	Date	Signature		Date	



## **CHANGE ORDER #28**.

<b>Contract Cha</b>	nge Order Request: Prune Street Tre	es Prior	Protection		
To:	David Low & Dominque Lahaussois	•			
From:	Achill Beg Construction Inc.			•	
Project:	1338 Filbert Street, San Francisco, CA 9410	9			
	•				. ]
Date Created:	11/24/2015			ž	
TOTAL CHANGE	ORDER: \$200.00				
Change Order Re	equest Description:				
Extra labor to Pro	ing Street Trace			•	
EXITA INDOL TO PIT	une su eet mees			•	1
				•	-
		•			
Please issue a co	ntract change order in the amount of \$200.00 a	ind provid	e your acceptant	e of this	
additive change	order and notice to proceed with this added wo	rk.			
<b>Existing Contract</b>	Line Item Per Plans:				
3.09				·	
Change Order Fi	nancial Impact Details:		Amount		<u> </u>
CO 28:	TOTAL Change Order Financial II	npact	\$200.00		
Achill Beg Constr	ruction, Inc. Dav	id Low & I	Dominque Laha	ussois	1
	<del>,</del> , , , , , , , , , , , , , , , , , ,				- [
Signature	Date S	ignature		Date	
Jignature	Date , 3	ibiia tai C		Date	
				<u>.</u>	لــــــــــــــــــــــــــــــــــــ



## **CHANGE ORDER #29**

Cont	ract Change Orde	r Request: St	orage Faci	lity for Exist	ing Bricks	
To:	David Low	& Dominque L	ahaussois.			'
From:	Achill Beg	Construction Ir	nc.			
Projec	t: 1338 Filbe	rt Street, San F	rancisco, CA	94109		
_						
Date (	Created: 11/20/201	5				
TOTA	L CHANGE ORDER: \$	1,780.00				
			*			
Chang	e Order Request Descr	iption:				
Extens	ion of storage facility r	ental for time de	lay in projec			
	•					
	•					•
Ploaco	issue a contract chang	a order in the an	nount of ¢1 -	190 00 and near	ido vour accentan	so of this
	e change order and no				nue your acceptan	ice of this
	g Contract Line Item P		WILL THE GOO	Su work.		
5.03	Storage Facility for ex		80 storage		<u> </u>	
				<u> </u>		
Change	e Order Financial Impa	ct Details:			Amount	
						1
CO 2	9: TOTAL C	hange Orde	er Financi	al Impact	\$1,780.00	
Achill E	Beg Construction, Inc.		4	David Low &	Dominque Lahau	ISSOIS
			•			-
			_			
Sign	ature	Date		Signature		Date
Jigin		·		Signature	•	

## Construction Enterprises Inc.

California Certified Small Business Seven Sidney Street Mill Valley, CA 94941 Phone (415) 383-4514
Fax (415) 383-9227
Email: constrent@comcast.net
www.constructionenterprisesinc.com

## **INVOICE**

DATE

INVOICE #

21380

0

10/2

10/22/14

\_

**BILL TO** 

ACHILL BEG CONSTRUCTION, INC. 865 DUNCAN STREET SAN FRANCISCO, CA 94131 SHIP TO

ACHILL BEG CONSTRUCTION CO., INC. 1338 FILBERT STREET SAN FRANCISCO, CA 94109

P.O. NUI	MBER	TERMS	SHIP	VIA	F.O.B.	PROJECT
		Net 30	9/5/14	FIRST CLASS	STOCKTON	
ITEM CODE			DESCRIP	TION	PRICE EACH	QUANTITY AMOUNT
4081	H K SHC	RING AND ALU	JMINUM BI	EAM - SEE ATTACHED	7,245.50	1 7.245.50
	RENTAL	PERIOD 10/8/14	I - 11/4/14			

\* SEE REVERSE SIDE FOR RENTAL AGREEMENT \*

SAN FRANCISCO SALES TAX

8.75%

633.98

## Solares House Movers Incorporated

## 1805 Wightman Lane . Antioch, CA 94509

	Phone #	925-777-9053	
	Fax#	925-754-7912	
\ V	/eb Site	www.solareshouser	noversine.com

#### Invoice

Date	Invoice #
2/6/2015	1250

Bill To

Archill Beg Construction, Inc. Address: 2522 Mission Street,

#215 S.F. CA

Phone: (415) 643-4426 Fax: (415) 643-4649

P.O. No.	Terms	
· · · · · · · · · · · · · · · · · · ·		

			<u> </u>	
Item		Description		Amourit
House Moving	Solares House Movers, Inc. second at 1338 Filbert Street, San Francisco.	nd last invoice for Moving	the property located at	20,000.00
·	· · · · · · · · · · · · · · · · · · ·		·	
	Payment Details: Please make a chec	k payable to Solares House	Movers, Inc.	
	Thank you for your business. John 3:16			
		Τ	otal	\$20,000.00

 Total
 \$20,000.00

 Payments/Credits
 \$0.00

 Balance Due
 \$20,000.00

M&S SHEET METAL 2125 Ingalls Street San Francisco, CA 94124 USA

Voice: 415)822-8948

Fax:

415)822-8984

Bill To:

ACHILL BEG CONSTRUCTION 2024 DIVISADERO ST. SUITE#1 SAN FRANCISCO, CA 94115

1.00

2,800.00

2,800.00

Invoice Number: 1617

Invoice Date:

Jun 8, 2015

Page:

Duplicate

Ship to:

Filbert\_roof GSM crickets

Gustomer ID	:	Customer PO	;	Payment 1	Terms
ACHILLBEG		James_filbert		Net 10 E	ays .
Sales Rep ID		Shipping Method	. ).	Ship Date	Due Date
		Hand Deliver		• · ·	6/18/15
Quantity	-Item	Description		Unit Price	Amount
4.00		Make templates for 4 pitched ro	of crickets	400.00	1,600,00
4.00	• •	Shop fabricate in 24 ga. GSM 4	crickets	600:00	2,400.00

NOTE: Any underlayment water proofing

Field installation

shall be provided by other.

Subtotal		6,800.00
Sales Tax		350.00
Total Invoice Amount		7,150.00
Payment/Credit Applied		
TOTAL		7,160.00

Check/Credit Memo No:

M&S SHEET METAL 2125 Ingalls Street San Francisco, CA 94124 USA

Voice: 415)822-8948 Fax: 415)822-8984

Bill To:

ACHILL BEG CONSTRUCTION 2024 DIVISADERO ST. SUITE#1 SAN FRANCISCO, CA 94115

Invoice Number 1616 Invoice Date:

May 29, 2015

Page:

Ship to:

James\_FILBERT S.S property line gutter, base flashing

Customer ID	Customer PO	Payment To	orns .
ACHILLBEG	James	Net 10 Da	ays
Sales Rep ID	Shipping Method	Ship Date	Due Date
	Hand Deliver		6/8/15
Quantity Item	Description	Unit Price	Amount
The fact to report Native Co.	Provide and install 24 ga. stainless steel	et en mangement soldenfage i vin v. T.	Seed To Dillie at the seeming
	304 property line gutter and flashing		
	including 2 comer saddles.		
	This scope includes only the East and North		•
	sides adjacent to neighboring buildings.		•
1.00	Material and fabrication in 24 ga, S.S	4,700.00	4,700.00
1.00	Installation	3,600.00	3,600.00

TOTAL	8,711.25
Payment/Credit Applied	
Total Invoice Amount	8,711.25
Sales Tax	411.25
Subtotal	8,300.00

Check/Credit Memo No:

LOWRYIS

INVOICE

05/27/15

SI517373

Order #:

SO567728

Bill to: Charge Account

NO RETURNS OR EXCHANGES WITH

OUT THIS SALES TICKET. HAYWARD, CA 94545 Ship to: achill beg

james p gallager 1-415-643-4426

1338 FILBERT STREET San Francisco, CA 94109

Customer No.

**COD303** 

Job Name

V#01102G\$3573.72

Purchase Order N 1338

SalesPerson

JR.

May 29, 2015 12:20 PM

Ship Via HALCO

05/27/15

**WHSE 103** 

Hayward

	•					
Item/Description	MSDS	Unit	Order Qty	Quantity	Unit Price	Total Price
PSRGCAT5RS05 Prosoco R-Guard Cat-5 F	No MSDS Required Rain Screen in 5 gallon pail	Gallon	20	20	103.50	2,070.00
PSRGJF20 Prosoco R-Guard Joint ar	No MSDS Required and Seam Filler 20/oz Sgs,	Sausage	60	60	18.01	1,080.60
PSRGGYPP01 Prosoco R-Guard GypPrin	No MSDS Required me Water-based primer in 1 gallo	Gallon n pail	1	. 1	54.21	54.21
PSRGSPD Prosoco R-Guard Spread	No MSDS Required er for Fast Flash	Each	10	10	0.02	0.20
ALB12SG20RG Albion B12S20 R-Guard S	No MSDS Required Special 20 Oz. Sausage Gun (B1:	Each 2S20PRO)	2	2	33.35	66.70
NBBLG Newborn Black Lightning	No MSDS Required Gloves (L) sold per box (100 per	Box box	1	1	14.47	14.47

Subtotal: 3,286.18
Invoice Discount: 0.00
Sales Tax: 287.54

Due Date

05/27/15

Terms

CERT/CHECK CASH ONLY

Page: 1

Total:

3,573.72

A Credit Card Surcharge of 2% for Visa/MC and 3% AMEX will be assessed on Invoices at 20 days after Invoice Date A SERVICE CHARGE OF 1.5% PER MONTH WILL BE ASSESSED ON THE UNPAID BALANCE OVER 30 DAYS

\*\*\* PLEASE REMIT TO: 8501 Telfair Avenue, Sun Valley, CA 91352

# Cost Analysis - Miscellaneous Materials Project #1338 Title: 1338 Filbert Street

Line Item	l emerges in	Date	Vendor	Invoice #	Life and a co	Total
1.14		7/27/2015	DBI	1364294	\$	1,534.87
3.03	1	6/17/2015	South City Lumber	857796	\$	1,300.82
3.03		7/10/2015	South City Lumber	859720	\$	260.40
5.01		5/18/2015	Golden City Bld Supply	3031811	\$	269.88
5.01		5/23/2015	Golden City Bld Supply	3033302	\$	1,138.13
	,	6/17/2015	Anvil Iron works	17890	\$	5,000.00
6.02		7/9/2015	Anvit Iron works	7915	\$	4,000.00
		7/17/2015	Anvil Iron works	71715	\$	2,000.00
6.03			Greenscreen		\$	3,576.24
		7/2/2015	South City Lumber	K59084	\$	665.54
7.01		7/7/2015	Beronio	M00360539-001	\$	873.24
		7/31/2015	South City Lumber	861666	\$.	1,077.24
7.05		6/3/2015	Golden Gate Supply	37685	\$	106.66
7.06		6/19/2015	HD Supply	10003649930	\$	. 146.77
		6/4/2015	HD Supply	10003574452	\$	397.99
		6/5/2015	South City Lumber	856837	\$	4,832.10
		6/12/2015	Beronio	M00350948-001	\$	2,275.4
		6/30/2015	South City Lumber	858886	\$	1,430.8
		7/31/2015	South City Lumber	861668	\$	1,647.0
		7/31/2015	South City Lumber	861667	\$	1,099.1
7.07		6/1/2015	Beronio	M00344753-001	\$	428.3
		6/3/2015	HD Supply	10003565983	\$	768.3
	1	6/8/2015	South City Lumber	856895	\$	1,300.4
		6/9/2015	South City Lumber	857004	\$	1,095.3
		6/9/2015	South City Lumber	857005	\$	943.4
		6/11/2015	HD Supply	10003608420	\$	230.1
		6/12/2015	HD Supply	10003612506	\$	265.8
8.01		4/29/2015	SupplyHouse.com		\$	707.0
9.04		7/27/2015	O'Driscoll Plastering	3,50.00	\$	9,800.0
10.05		5/15/2015	South City Lumber	857517	\$	440.1
15.04		7/4/2015	MCL Heating	2	\$	15,000.0
CO19		7/27/2015	O'Driscoll Plastering	3,50.00	\$	2,160.0
CO20		7/28/2015	O'Driscoll Plastering	3,50.00	\$	1,890.0
		7/20/2015	Anvil Iron works .	72015	\$	3,800.0
CO22		7/21/2015	HD Supply	10003800771	\$	347.1
CONTRACTOR PROCESS CONTROL	oron, or receivable	antal may ranged to a selected of the court of the consistence	कुल का कहिए कहि पर देश किए हैं एक प्रकार स्थानिक किए पहुँ एक दे कर के दे उसके स्थान कर का किए नहीं स्थानिक का सम्पाप है	Landing Control of the Control o	S	72,808.5



LIC #476513

EXCAVATION . DEMOLITION

141 South Maple, South San Francisco, California 94080 650-877-8088 650-877-1571 Office Fax

#### REQUEST CHANGE ORDER

Date:

2/26/2014

Achill Beg Construction, Inc. 865 Duncan St San Francisco, CA 94131 Attn:

Re:

Job Site:

1338 Filbert

Ryan Job No: Proj# 13-016

Subject:

Extra Work:

Temporary shoring system

Ryan Change Order Request No.

001

Dear James

This letter shall serve as our formal request for a change order to the contract for the following extra work performed at the request of Achill Beg Construction.

At Lot 2425 Larkin Street the soil condition encountered does not lend itself to the method of shoring figured at the time of bid. Ryan Engineering have been informed by Kevin O' Connor of K.O'C Engineering that a temporary shoring system in the form of beams and lagging will have to be installed to capture the upper 8 feet of loose soil in order to prevent a soil cave in from the subject property. This temporary shoring system will be installed at the back face of the proposed shotecrete wall inside the subject property and will be abandoned in-place after the shoring wall is complete.

The total estimated cost to perform this work which includes design (design \$1,500)

**Total This request** 

\$22,120.00

We request a change order to the contract be issued.

If you have any questions please contact the undersigned

Sincerely,

Ryan Engineering Inc

Ceire Fogleman

Céire Fogleman

#### RYAN ENGINEERING INC.

141 South Maple Avenue South San Francisco, CA 94080 phone 650/ 877-8088 fax 650/ 877-1571

monthly payment application - breakdown

Achill Beg ( 865 Dunca San Francis	n \$t		ıc.	(/)	, and a second	Επ	ngil		Fan ac		oeg@vmail.com	
Project: 1338 i	Filbert			. '*,•'					Date Invoice No	_	4/17/2014 6-13-016	
Ryan i Ryan i		į	Pro	j# 13-016					Billing Period		April-14	
Original Contrac		26,833.00		Contract	Cade		Amount Prev Billed		Amount This inv		Total Complete	
Shoring			\$	385,283.00		. \$	308,226.40	\$	• .	\$	308,226.40	80%
Earthwork			\$ \$ \$	341,550.00 - -		. \$ . \$	102,485,00	\$ \$ \$	68,310.00 ; - -	\$	170,775.00	50% 0% 0%
· ,			<b>\$</b> \$	-	·	\$	•	\$ \$		\$ \$		0% 0%
TOTAL (	ORIGINAL CO	NTRACT	\$	726,833.00		\$	410,691.40	\$	68,310.00	Y \$	479,001.40	66%
										/		
Change Orders	-			,								į
Tag # 5115	3/4/2014		\$	3,059.34		\$		\$	3,059.34	\$		
Tag# 5116	3/5/2014	;	\$	3,278.35	:	: \$	-	\$	3,278.35	: \$		
Tag # 5117	3/6/2014		\$	2,928.11	: •	\$		\$	2,928,11	\$		100%
Tag # 5118	3/7/2014	•	\$	3,526.45	:	\$	-	\$	3,526.45	. 3	3,526.45	100%
:			\$ \$	-		\$ \$	-	\$ \$ \$	- :		·	0% 0%
	TOT	AL CO'S	\$	12,792.25		\$		\$	12,792.25	\$		j
	·				77							
TOTAL	REVISED CO	ONTRACT	\$/	739,625.25	_2	\$	410,691.40	\$	81,102.25	\$	491,793.65	
			1		7	3ros	ss Contract Co L		lete To Date Retention	\$	491,793.65	66%
EXTRA WORK PERF		TE							ct Complete	\$	•	
PENDING CHANGE	ORWERS						Less Previous		•	4		
<u> </u>		1					Net Du	ıe 1	This Involce	_\$	81,102.25	



alogias EF

ACHILL BEG CONSTRUCTION

SAN FRANCISCO CA 94131

Composit maners

865 DUNCAN ST.

Central Bode. Westride INVOICE

MAKE CHECKS PAYABLE TO REMIT TO INQUIRIES:

### Central Concrete Supply Co., Inc.

File 748435

Los Angeles, CA 90074-8435 PHONE(408)293-6222 • FAX(408)294-3162

PROJECT.# LIEN LOCATION . A55016846 1202401 ORDER# ORDERDATE TERMS 1257 03/11/14 \$1 PER YD/10TH PURCHASE ORDER # CUSTOMER JOB#

DATE DUE DATE PAGE 7311718 CREDIT/DEBIT# CREDITIONER # DATE

Project Name Delivery Address

1338 FILBERT ST SAN FRANCISCO

PREVIOUS DATE PRODUCT ID TICKET# PLANT JNT PRICE AMOUNT PRODCT ID 100 7.5 SK 1 7586M 7.5 SK 1/2" AD 03/11/14 18789524 5.00cy 134.88 674.40 18789524 EMINLD 930 SHORTLOAD 1.00ea 80.00 \$0.00 03/11/14 18789524 **EWAITING** 910 STANDBY TIME -13.00ea 2,25 29.25 30 03/11/14 03/11/14 30 18789524 EFUEL06 FUEL 06 FUEL CHG 5.00ea .38 1.90 03/11/14 18789524 EENV12 964 ENVIRONMENT FE 5.00ea 3,00 15.00 18789534 7.5 SK 1 7.5 SK 1/2" AD 202.32 03/11/14 30 7586M 1.50cy 134.88 SHORTLOAD 1.00ea 100,00 18789534 EMINLD 100.00 03/11/14 30 930 03/11/14 18789534 **EWAITING** 910 STANDBY TIME -15.00ea 2.25 33.75 OVERTIME/DRIVE 2.00ea 60.00 120.00 03/11/14 30 18789534 EOVERDR 920 ENG/PLT TIME 1.00ea 150.00 150.00 03/11/14 30 18789534 ENGTIME 950 . 38 03/11/14 18789534 EFUEL06 FUEL06 FUEL CHG 1.50ea .57 30 EENV12 ENVIRONMENT FE 1.50ea 3.00 4.50 964 03/11/14 30 18789534 \*\*\*\*FOR YOUR CONVENIENCE, YOUR INVOICE AND STATEMENT CAN BE EMAILED!

FOR DETAILS, PLEASE CONTACT OUR CREDIT DEPARTMENT @ (408) \$93-6272

DISCOUNT OF

\$7.07 AVAILABLE IF PAID BY 04/10/14

\*TERMS\*\*- Invoices are due and payable by the end of the calendar month following the statement date. Discount, a applicable, will be allowed if payment is received by the 10th of the month following the statement date, provided no prior invoices are past due. Customer agrees to pay PROMP. Pay DISC. FINANCE CHARGES on at past due invoices. As required by the Truth in Lending Act, be advised that FINANCE CHARGES shall be computed by periodic rate of 11%%\* per month (which is an ANNUAL PERCENTAGE RATE of 18%) or a minimum finance charge of \$1.00 on balances or \$66.00. Customer further agrees to pay court costs and attorney's fees in the event action is instituted to coffect the amounts due. If any any at the control of the prevailing party shall be entitled to reasonable. 6.50 7.07 63.00 1,348.69 in at law or in equity is necessary to enforce or interpret the terms of this agreement the prevailing party shall be entitled to reasonable 118.01 aomey's fees and costs in addition to any other relief to which the party may be entitled. TOTAL 1,529.70 a US GONGRETTE Ex company

# **BRADY**

CONSTRUCTION INC. >>>>

Phone: 415 678 6805

Email: info@bradyconstructionsf.com

## Invoice

From: Brady Construction Inc. 318 West portal Ave San Francisco CA 94127.	No. 1
To: Achill Beg Construction, Inc.	Work Performed at: 1338 Filbert Street, San Francisco, CA 94109
Date: 03/11/2014	
Description of Work Performed:	
1. Supply equipment and labor to ins	stall shotcrete shoring at 1338 Filbert St.
Price per time \$1,250	
	TOTAL \$1,250
All Material is guaranteed to be as specifin accordance with the drawings and speand was completed in a substantial work \$1,250.00 Dollars (\$1,250.00).	ecifications provided for the above work
h	yable upon receipt of invoice  18th Day 2014 Year

Solares House Movers Incorporated 1805 Wightman Lane Antioch. CA 94509

	-
Phone #	925-777-9053
Fax#	925-754-7912
Web Site	www.solareshousemoversinc.com

Invoice

Date	Invoice #
12150/2013	1088

Payments/Credits

Balance Due

\$0.00

00.000,012

Bill To

Archill Beg Construction, Inc.
2522 Mission Street, #215 S.F., CA

Phone: (415) 643-4426

Fax: (415) 643-4649

Fax: (415) 643-4	4649				P.O. No.	Te	erns
item		· ·	Description				Amount
House Moving		e Movers, Inc. rancisco CA 94	First Invoice for Movin	ng the property	located at 1338 F	ilbert 1	0.000.00
	Trick a romine	les that Solares	ke a check payable to So House Movers, Inc. wil y, the charge will be \$20	II provide equi		; free	
	Thank you f	or your busine	SS.				
/					. • ·		
					otal		\$10,000.

## **VSQG** Hazardous Waste Disposal RECEIPT

Recology San Francisco = 501 Tunnel Avenue = San Francisco, CA 94134 = 415-330-1425

### **Waste Received From:**

**Appointment Date:** 

James Gallagher

Achill Beg Construction Inc

865 Duncan Street

San Francisco, CA 94131

09-Oct-13

#### **Waste Disposed Of**

Waste Type	Amount		Unit Price	Total
Acids			\$5/gallon	
Aerosol Cans			\$1/can	
Asbestos	ت 22		\$0.25/pound	57
Bases			\$5/gallon	
Batteries (HH)	LB Free	LB Charge	\$1/lb (1st 5gal Free)	
Batteries (Auto)			FREE	
Fluorescent CFLs	CFLs Free	CFLs Charge	\$3 Each (1st 30 Free)	
Fluorescent Tubes	Tubes Free	Tubes Charge	CFL & Tubes combined	
Mercury Amalgam			\$11/pound	
Motor Oil			FREE	·
Oxidizers			\$6/gallon	
Paint			\$3/gallon, \$0.37/pound	·
Paint Chips (lead)			\$0.50/pound	
Photochemicals			\$4/gallon	
Poisons			\$5/gallon, \$0.60/pound	
Solvents, Thinners			\$4/gallon	
Solids, Ink, Sludge	,		\$4/gallon, \$0.49/pound	
Unknowns			\$15/gallon	
	<u></u>		Total Cost	55

## Please note: Save this receipt for your records.

San Francisco City agencies may ask how you disposed of hazardous waste generated by your business. These receipts should be made readily available to the Department of Public Health, Fire Department, Water and Sewage Department or other City agencies that conduct inspections of businesses.

Staff Initials	Check#	Cash	☐ To Invoice
	14839		
ريد رسي	\$	\$	\$
/	2,7		



Phone: 415 678 6805

Email: info@bradyconstructionsf.com

License #: 941565

## Invoice

From:

Brady Construction Inc.

318 West Portal Avenue

San Francisco CA 94127

To:

Achill Beg Construction

865 Duncan Street

San Francisco CA 94131

No. 10

Work Performed at: 1338 Filbert Street

San Francisco CA 94109

Date

10/4/2014

#### Description of Work Performed:

Description		Amount
10/03/2014 Finish Concrete Slab	=	\$16,700.00
Total	=	\$16,700.00

#### **Total Inovice Amount**

\$16,700.00

All Material is guaranteed to be as specified, and the above work was performed in accordance with the drawings and specifications and/or the directions provided for the above work and was completed in a substantial workmanlike manner for the agreed sum of Sixteen Thousand and Seven Hundred Dollars. (\$16,700.00)

This is due and payable upon receipt of invoice Dated October Month 04 Day 2014 Year



1220 Century Court\* Santa Rosa. CA 95403 Ph. 707-528-7867 \* Fax 707-528-7881

## **INVOICE**

DATE	INVOICE#
10:3:2014	44018

BILL TO	PROJECT LOCATION
mil Ber Construction Inc 5 Diment Street (Trancisco CV 9413)	1338 Filbert Street San Francisco, CA

	P.O. NO	TERMS	DUE DATE .	YARDS
		Net 15th	11/15/2014	256
DESCRIPTION		· ,QŦY'.	RATE	AMOUNT
Hearly Charge 31 Meter Z-Boom Yurdinge Charge 3 Sharp Parmit Late 14 to Overrine Heathiesine Late Man Offshe Washap Late 1 ARB Surcharge		17.5 256 50 4 5.5 5	175,00 3.50 45,00 30.00 60.00 95,00 50.00 250.00	896.00 45.00 50.00 120.00 330.00 475.00 50.00

Total

\$5,278.50



Copley Butte Westskie INVOICE

WAVE COTORS
POYABLETY
SOUNDED
SOUNDED

Central Concrete Supply Co., Inc. File 748635

Los Angeles, UA 90074-8435

PHONE(408)293-6272 • FAX(400)294-3162

i kan seriki kanasarinan keri dinan 1971 belai Seri

ACHILL BEG CONSTRUCTION 865 DUNCAN ST. SAM ERANCICCO CA 54131

Project Name Delivery Address

1338 FILBERT ST SAM PRANCISCO

100				FREWOUS				
				PRODUCT D				
10/03/14	3.0	18905862	SOLK	5.05K 1"	5.0SK 1" AD 30	8.00cy	126.25	1.010.00
19/03/14	30	18905862	EPUEL06	FUEL 06	FUEL CHG	8.00ea		2,00
10/03/14	30	18905863	EEMV13	864	ENVIRONMENT FE	8.00ea	3.00	24.06
10/03/14	30	18905871	501X	5.0SK 1 "	5.05K 1" AD 30	8.00cy	128,25	1.010.00
10/03/14	30	18905871	EFUEL06	FUEL05	FUEL CHO	8.00 <del>a</del> a	.25	2.08
18/03/14	36	18905871	EEDVIZ	964	ENVIRONMENT FE	se00.8	3 00	24.00
10/03/14	30	18905893	501X	5 OSK 1:	5 0SK 10 AD 36	8.00cy	126 25	1.010.00
10/03/14	38	18905873	EFUEL06	FUEL06	FIEL CHA	8.00ca	. 25	2.00
10/03/14	30	18905871	TEMVIX	254	ENVIRONMENT FE	8.00ea	3.09	24.60
10/03/14	30	18905889	501M	9 USE 1"	5.0SK 1" AD 30	8.00cy	126.25	1.010.00
10/03/14	3.0	18905889	EFUELOS	FUELOS	FUEL CHG	ยี.ยย์⇔ล	2.5	2 00
10/03/14	30	18905889	EENV12	564	ENVIRONMENT FE	ŝ.00∌a	3.00	24,00
10/03/14	30	18905900	501X	5 ASK 15	5.05K 1 ' AD 36	8.00cy	126.25	1.010.00
<ul> <li>10703774</li> </ul>	30	18905900	EFUEL06	FUELOS	FUEL CEG	8,0098	. 25	3.00
10/03/14	30	18905900	EENVIE	254	ENVIRONMENT FE	0.00ea	3 00	24 80
10/03/14	30	18905904	501X	5.0SN 15	5.0 <b>S</b> K 1" AD 30	8.00ლუ	13E 35	2.010.00
10/03/14	3.0	18905904	EFUELOS	हास्तर, १४६	FULL CHE	8 90aa	. 25	2.00
10/03/14	3.0	18905904	EEHV12	364	ENVIRCEMENT FE	8.00€a	3.00	24.00
				TO TERMS	AND ADDRESS OF A STREET AND A STREET AND ADDRESS OF	OAK DO THAT TO DO NO	4 4*	

\*\*\* FOR YOUR CONVENIENCE, YOUR INVOICE AND STATEMENT CAN BE EMAILED \*\*\* FOR DETAILS, PLEASE CONTACT CUP CREDIT DEPARTMENT @ (408)293-8272

DISCOUNT OF | \$278.40 AVAILABLE OF FAID BY \$12.0214

TTERMST - Invesses are due and payable by the end of the catendar month following the statement date. Discount if applicable, will be although the payable of statement date, provided no prior process are past due. Customer agrees to pay FINANCE CHARGES on all past due involves as required by the Trith in Lending Act, be advised that FINANCE CHARGES shall be computed by periodic rate of TIXXT per month (which is an ANIVIAL PERCENTAGE RATE of 1975) or a minimum timence charge of \$1.00 on behaviors under \$55.00. Customer lighten grees to pay court basts are strongly these to they court between the substance of the strongly date of the collection of instituted to collect the arguments due, if any action at law or in county is increasing to induce to indepent the terms of this updeement free previous party shall be entitled to reasonable attempts addition to any other rollet to which the party tray be collided.

856 00
278.40
33.152 00 2.930 80
2,930 60
35,052.80

a US SUNBILLIE Extramacing

CONSTRUCTION INC. >>>>

Phone: 415 678 6805

Email: info@bradyconstructionsf.com

License #: 941565

## Invoice

From:

Brady Construction Inc

318 West Portal Avenue San Francisco CA 94127

To:

Achill Beg Construction

865 Duncan Street

San Francisco CA 94131

No. 6

Work Performed at: 1338 Filbert Street

San Francisco

CA 94109

Date

7/26/2014

Description of Work Performed:

Description		Amount
7/25/2014 Concrete Placement and Finishing	=	\$13,000.00
Total	=	\$13,000.00

**Total Inovice Amount** 

\$13,000.00

All Material is guaranteed to be as specified, and the above work was performed in accordance with the drawings and specifications and/or the directions provided for the above work and was completed in a substantial workmanlike manner for the agreed sum of Thirteen Thousand Dollars. (\$13,000.00)

This is due and payable upon receipt of invoice Dated July Month 26 Day 2014 Year



1220 Century Court\* Santa Rosa, CA 95403 Ph. 707-528-7867 \* Fax 707-528-7881

## INVOICE

DATE		INVOICE#
7/25/20	14	42580

BILL TO	
Achill Beg Construction Inc. 865 Duncan Street San Francisco. CA 94131	0

PROJECT LOCATION	1
1338 Filbert Street San Francisco, CA	1
	-

•			•	
•	P.O. NO.	TERMS	DUE DATE	YARDS
•		Net 15th	8/15/2014	360
DESCRIP	PTION	QTY	RATE	AMOUNT
Hourly Charge/32 Meter Extra Man Overtime-4 hours x 2 men Doubletimex1 man Yardage Charge Slurry/Permit Extra Hose Offsite Washup Puel/CARB Surcharge		15 12 8 3 360 50	175.00 95.00 35.00 70.00 3.50 45.00 1.00 100.00	1,260.00 45.00 50.00 100.00

Total

\$5,985.00



Çentral Bode Westside

## **INVOICE**

Central Concrete Supply Co., Inc. File 748435 Los Angeles, (CA 90074-8435 PHONE(408)293-6272 • FAX(408)294-3162

755 Steekton Americe, Son Japa, CA 95125



ACHILL BEG CONSTRUCTION 865 DUNCAN ST. SAN FRANCISCO CA 94131 PHONE (408) 293-52-72 • FAX (408) 294-316

1202401 A55016846

1021 07/25/14 \$1 PER YD/10TH

17340579 07/25/14 08/30/14 4

08/30/06/16 GROUNT DESCRIPTION

Project Name Delivery Address

1338 FILBERT ST SAN FRANCISCO

					DECEMBER 1		January .	ayyo uu
07/25/14	30	18865381	EFUEL06	FUEL 06	FUEL CHG	8.00ea	, 38	3.04
07/25/14	30	18865381	EENV12	964	ENVIRONMENT FE	8.00ea	3.00	24.00
07/25/14	30	18865400	501X	5.0SK 1"	5.0SK 1" AD 30	8.00cy	126.25	1,010.00
07/25/14	30	18865400	EFUEL06	FUEL 06	FUEL CHG	8.00ea	. 38	3.04
07/25/14	30	18865400	PENV12	964	ENVIRONMENT FE	8.00ea	3.00	24.00
07/25/14	30	18865433	501X	5.0SK 1"	5.0SK 1" AD 30	8.00cy	126.25	1,010.00
07/25/14	-30	18865433	EFUEL06	FUEL 06	FUEL CHG	8.00ea	. 38	3.04
07/25/14	30	18865433	EENV13	964	ENVIRONMENT FE	8.00ea	3.00	24.00
07/25/14	30	18865436	501X	5.0SK 1"	5.0SK 1" AD 30	8.00cy	126.25	1,010.00
07/25/14	30	18865436	EFUEL06	FUEL 06	FUEL CHG	8.00ea	. 38	3.04
07/25/14	30	18865436	EENV12	964	ENVIRONMENT FE	8.00ea	3.00	24.00
07/25/14	30	18865454	501X	5.0SK 1"	5.0SK 1" AD 30	8.00cy	126.25	1,010.00
07/25/14	30	18865454	EFUEL06	FUEL 06	FUEL CHG	8,00ea	. 38	3.04
07/25/14	30	18865454	EENV12	964	ENVIRONMENT FE	8.00ea	3,00	24,00
07/25/14	30	18865465	501X	5.0SK 1"	5.0\$K 1" AĎ 30	8.00cy	126.25	1,010.00
07/25/14	30	18865465	EFUEL06	FUEL06	FUEL CHG	8.00ea	.38	3.04
07/25/14	30	18865465	EENV12	964	ENVIRONMENT FE	8.00ea	3,00	24.00
07/25/14	30	18865471	501X	5.0SK 1"	5.0SK 1" AD 30	8.00cy	126.25	1,010.00
07/25/14	30	18865471	EFUEL06	FUEL 06	FUEL CHG	8.00ea	. 38	3.04
07/25/14	30	18865471	EENV12	964	ENVIRONMENT FE	8.00ea	3.00	24.00
07/25/14	30	18865488	501X	5.0SK 1"	5.0SK 1" AD 30	8.00cy	126.25	1,010.00
07/25/14	30	18865488	EWAITING	910	STANDBY TIME -	42.00ea	3.00	126.00
07/25/14	30	18865488	EFUPL06	FUEL 06	FUEL CHG	8.0 <b>0ea</b>	.38	3.04
07/25/14	30	18865488	EENV12	964	ENVIRONMENT FE	8.00ea	3.00	24.00
' ' '		**************************************	OUR CONVENIE	NCE: YOUR IN	VOICE AND STATEMENT CAL	N BE EMAILED	<b>★★★</b> *** ~	• •• •

FOR DETAILS. PLEASE CONTACT OUR CREDIT DEPARTMENT @ (408)293-6272

DISCOUNT OF \$391.50 AVAILABLE IF PAID BY 08/10/14

"TERMS" - Invoices are due and payable by the end of the calendar month following the statement date. Discount, if applicable, will be allowed if payment is received by the 10th of the month following the statement date, provided no price two-loss are past due. Customer agrees to pay FINANCE CHARGES on all past due invoices. As required by the Truth in Lending Act, be advised that FINANCE CHARGES shall be computed by periodic rate of "11%" per month (which is an ANNUAL PERCENTAGE RATE of 18%) or a minimum finance charge of \$1.00 on balances under \$65.00. Customer further agrees to pay court costs and sittings's fees in the event action is instituted to collect the amounts due. If any action at law or in equity is necessary to enforce or interpret the terms of this agreement the preveiling party shall be entitled to reasonable attorney's fees and costs in addition to any other relief to which the party may be entitled.

MARTINE DE C

360.00 391.50 276.00 46.666.80 4,083.3! 51,026.19

A US CONCRETE 25 COMPANY

CHECKED

	Excavation & Shoring							
Amount		Date	CO ·		IN#			
\$	2,717.55	5/2/2014	Central Concrete Supply Co.	1	7322528			
\$	1,512.91	5/9/2014	Central Concrete Supply Co.	1	7323887			
\$	1,290.91	5/15/2014	Central Concrete Supply Co.	1	7325093			
\$	1,353.91	5/21/2014	Central Concrete Supply Co.	1	7326327			
\$	1,335.91	5/30/2014	Central Concrete Supply Co.	1	7328100			
\$	5,000.00	6/3/2014	Brady Construction		3			
TO	TAL:			\$ 1	3,211.19			

71 - SANTA CLARA DISTRICT PAGE 0079 PDM Steel Service Centers, Inc. - Company Confidential INVOICE COPIES REPORT --- F2400/71 PDM 3
REPORT PAGE 0202
RUN ----- 23.07.55 03/04/14
BY ----- CGARIBALIT 645137-01 3/03/14 3/03/14 INVOICE NUMBER
EXTENDED
PRICE \*\* DO NOT MAIL \*\* SHIPPED TO - 108387 RYAN ENGINEERING, INC. SOLO TO - 108387 RYAN ENGINEERING, INC. LINE TY CLG DESCRIPTION  $\sim$ UNIT PRICE LBS MU YTITHAUQ o.: No. 1739 4.00 CREDIT CARD SALE \*\*AUTHORIZATION# PAID48MC8050 7,20 PER CW FUEL SURCHARGE Clara Santa

PDN Steel

B:24PM

2014 Mar. 19.

87.34

FINAL TOTAL 1085.54

TAX \*

SUB-TOTAL 998,20

WEIGHT 2000.000

9							
v	REPORT P2400/71 PDN Steel REPORT PAGE 0201 RUN 23.07.55 03/04/14 BY CGARIBALIT	Service Center INV	DICE COPIES	Company Cons		STRICT PAGE 0078 645137-01	
P. 2	SOLD TO - 108387 RYAR ENGINEBRING, INC. 141 SO. MAPLE ST SO SAN FRANCISCO CA 34080	SHIPPED TO - CRIAN ENGINEER 1338 FILBRET 18 SAN FRANCISCO TERRYO 415-28	108387 ING, LNC. ST		INVOICE DATE SHIP DATH ORDER DATE INSIDE SALESMAN OUTSIDE SALESMAN	3/03/14 3/03/14 2/28/14 R. PERDUS 003-P. RANGEL	
739	CUST PO# PLACED BY KEVIN O.	SHIP VIA OT	fob destinat	NOI	DIRECT SHIP N	•	b France
No. 17	LINE	QUANTITY OM	<b>LBS</b>	UNIT PRICE	extended Price		•
æ .	1.00 PLEASE SHIP BARLY AM AFTER T 8AM. PLEASE CALL 1HR 84 TERRY- 415-286-3423				· .		
··· .	2.00 M 6 % 25 HIUE FLANGE - 20 2 A992*GREENEXELLONGBLUE* 2 EA OF Heat# 413074	2 EA	1900,000	49.35 PBR CW	495.50 <sub>.</sub>	- h-1	Achill BOOT
						OPAD DY	
			· • •			prio by	
त्र () क त	3.40 W 6 X 25 WIDE FLANGE - 20 3 A992*GRESHEYRLLOW&BLUE* 2 EA of Heat# 415401	2 BA	1000.000	49.55 PER CN .	495.50	23/14	با <i>بر</i>
Sant		•			·	3 3 14	/. Z /
Steel	6					#1	
POM.	)		•			•	
¥						••	

Mar. 19. 2014



Phone: 415 678 6805

Email: info@bradyconstructionsf.com

# Invoice

;	rady Construction Inc. 18 West portal Ave San Francisco CA 94127	No. 2					
To: Ac	hill Beg Construction, Inc.	Work Performed at: 1338 Filbert Street, San Francisco, CA 94109					
Date:	5/2/2014						
Descrip	tion of Work Performed:						
1.	3/28/2014 Supply equipment and labor to install shotcrete shoring at 1338 Filbert St.						
2.	4/11/2014 Supply equipment and Filbert St.	Табоr to install shotcrete shoring at 1338					
3.	5/2/2014 Supply equipment and la Filbert St.	abor to install shotcrete shoring at 1338					
Price p	er day \$1,250 x 3= \$3,750						
	•	TOTAL \$3,750					
in acco	Material is guaranteed to be as specified, and the above work was performed accordance with the drawings and specifications provided for the above work d was completed in a substantial workmanlike manner for the agreed sum of 750,00 Dollars (\$3,750.00).						
This is Dated							



ologiast Ef

ACHILL BEG CONSTRUCTION

SAN FRANCISCO CA 94131

Colored Chieren

865 DUNCAN ST.

Central Bode Westside INVOICE

# C

Central Concrete Supply Co., Inc.

File 748435

Los Angeles, CA 90074-8435 PHONE(408)293-6272 • FAX(408)294-3162

0/

Project Neme Delivery Address

1338 FILBERT ST SAN FRANCISCO

04/11/14 18806967 8.0 SK 1 8.0 SK 1/2" AD 9.00cy 145.00 23.00ea 04/11/14 30 18806967 EWAITING STANDBY TIME -3.00 69,00 910 04/11/14 30 18806|967 EFUEL06 FUEL 06 FUEL CHG 9.00ea . 25 2.25 04/11/14 30. 18806967 EENV12 ENVIRONMENT FE 9.,000a 3.00 27.00 964 3.00cy 04/11/14 30 18806999 8.0 SK 1 8.0 SK 1/2"- AD-435.00 8086 145.00 04/11/14 3.0 18806999 EMINLD 930 SHORTLOAD 0.00ea 04/11/14 STANDBY TIME -18806999 30 EWAITING 910 38.00ea 3.00 114.00 04/11/14 30 18806999 ECVERTM OVERTIME OVERTIME 1.00ea 04/11/14 18806999 . 25 .75 30 EPUEL06 FUEL 06 FUEL CHG 3.00ea 18806999 04/11/14 30 EENV12 964 ENVIRONMENT FE 3.00ea 3.00 9,00

\*\*FOR YOUR CONVENIENCE, YOUR INVOICE AND STATEMENT CAN BE EMAILED\*\*\*\*
FOR DETAILS. PLEASE CONTACT OUR CREDIT DEPARTMENT @ (408)293-6272

DISCOUNT OF

\$13.05 AVAILABLE IF PAID BY 05/10/14 .

12.00 13.05 183.00 1,779.00 155.66

2.117.66



San Francisco, California, 94109

Del to: 1338 Filbert St.

xst. Larkin St.

Bill to: Achill Beg Construction

865 Duncan Street

James 415-760-5197

Sales Invoice

Invoice No. Invoice Date

1568961 03/31/2016

Terms Customer 1% 10th EOM. Net 30th EOM

Cust Reference

James Gallagher

Contact Job Code

101 7837105

Order Reference Our Reference

Rob White

Taken By

Terry Henneberry

Sales Rep

San Francisco, California, 94131

Special Instructions	Notes
DEL ASAP	

601 Tunnel Avenue

415-468-1000

Brisbane, California 94005

Line	Description	Qty/Footage	Price	Per If	Total
1	zz_SOMEDG_0491 - 1 x 8 WRC CLR KD VG shiplap 1/4, 5/6, 6/7, 3/8, 2/9, 43/10, 69/11, 2/12, 1/13, 2/14, 2/15, 12/16, 49/17, 9/18	2,589 If	3.75		9,708.75
2	zz_SOMLDG_0492 - set up charge	1 If	95.00	If	95.00
	Forklift - Forklift - Forklift Truck Surcharge	İ			75.00
			1		
		i :			
				•	7
		} ;			· · · · · · · · · · · · · · · · · · ·
					1
				1	
			! !		T T
4		** *** *** *** *** *** *** *** *** ***			Į Į
		; •	5 1 1		· •
		<u>.</u>			;
			•		•
				), to the control of	

Remit Payment To. Golden State Lumber PO Box 565 Brisbane, California 94005

Subtotal	\$9,878.75
CALPA	\$0,00
Sales Tax	\$864.39
Invoice Total	\$10,743.14

#### **DISCLOSURES**

All Lumber is sold in its nominal dimensions which is larger than the actual standard dimension (i.e. 2x4 is its nominal size and 1.5 x 3.5 inches is the approximate actual size).

## Search for David and Dominique

## Results for Checks with Payee = 'Wooden Window'

Date	Type	No.	Contact	Amount	<b>Last Modified Date</b>
02/02/2016	Check	11196	Wooden Window	\$1,645.84	02/02/2016, 11:26 AM
02/01/2016	Check	11163	Wooden Window	\$26,633.15	01/26/2016, 05:32 PM
01/18/2016	Check	11143	Wooden Window	\$825.41	01/19/2016, 01:40 PM
12/31/2015	Check	11111	Wooden Window	\$20,000.00	01/05/2016, 05:13 PM
11/12/2015	Check	10973	Wooden Window	\$46,643.52	11/12/2015, 10:01 AM
09/28/2015	Check	10850	Wooden Window	\$46,633.14	09/28/2015, 11:13 PM
04/18/2015	Check	10403	Wooden Window	\$30,000.00	04/18/2015, 02:32 PM
04/07/2015	Check	10357	Wooden Window	\$20,000.00	04/07/2015, 10:58 AM
03/13/2015	Check	10313	Wooden Window	\$2,462.00	03/13/2015, 02:20 PM

rehabilitation of doors and windows
material \$194,843.06

+ installation

total \$300,000

From: Carolyn Mueller-Ries carolyn.mueller.ries@woodenwindow.com &

Subject: Invoice 15075CO6F from Wooden Window, Inc.

Date: January 14, 2016 at 4:50 PM

To: d\_lahaussois@msn.com

Cc: Chris Hendricks chris.h@woodenwindow.com

#### Wooden Window, Inc.

**Invoice** Due:01/14/2016 15075CO6F Amount Due: \$825.41

Dear Dominique,

Your change order #6 invoice is attached. Please remit payment at your earliest convenience. We accept checks, major credit cards and now electronic transfers using Intuit Payment Network.

Thank you for your business - we appreciate it very much.

Sincerely,

Wooden Window, Inc. (510) 893-1157



#### Craftsmanship Making History!

849.20° STPEET, DANJAND CA 94905 (510) 893-1167 • (415) 557-1670 • Fax = (510) 854-3002 **Invoice** 

Invoice #

15075CO6F

Bill Ta

Filbert Street LLC
Dominique Lahaussois
30 Blackstone Ct.
San Francisco, CA 94123

Your Job No.

15075

Inv. Data 3 14/2016

Job Address:

1338 Filhert Street Cottages

Rep Terms
CMH Due on receipt

					C	MEL	Due on receipt
Description	Est Amt	Prior Inv.	Prior %	Curr %	Total %	Prev. Inv	o Amount
Change Order 86	759.00			100 804	100,00%	1	759 BOT
							e e mail Alemana e
:							7
							37 P
•	girling and an artist and an artist and an artist and artist artist and artist artist and artist artist and artist arti						in the second
	(	1	1	l .	ì	1	į

Thank you for your husatess	<u> </u>	· · · · · · · · · · · · · · · · · · ·	L	Sales Tax (8.75%)	566.41
				Total - This Invoice	\$825.41
				Payments/Credits	50.110
				Due - This Invoice	\$825.41

**Total Balance Due** 

\$27,458,56

Includes any other outstanding invoices previously presented.

Visit us at: woodenwandow.com

From: Carolyn Mueller-Ries carolyn.mueller.ries@woodenwindow.com &

Subject: Invoice 15075CO3F from Wooden Window, Inc.

Date: January 27, 2016 at 8:42 AM

To: d\_lahaussois@msn.com, Katie Watt katie.sjc@gmail.com

Cc: Chris Hendricks chris.h@woodenwindow.com

#### Wooden Window, Inc.

Invoice Due:12/30/2015 15075CQ3F

Amount Due: \$26,633.15

Dear Dominique,

The attached invoice is the remaining balance on change order #3 and you can see that everything is billed to 100%.. Please remit payment at your earliest convenience. We accept checks, major credit cards and now electronic transfers using Intuit Payment Network.

Thank you for your business - we appreciate it very much.

Sincerely,

Wooden Window, Inc. (510) 893-1157



Bill To

Filhert Street LLC

Dominique Lahaussois 30 Blackstone Ct.

San Francisco, CA 94123

#### Craftsmanship Making History!

849 29" STPEET, DANLAND CA 94608 (510) 593-1167 • (415) 557-1670 • Fax - (510) 854-3962 **Invoice** 

Invoice # 15075CO3F

Inv. Date

12/30/2015

15075

Your Job No.

1338 Filbert Street Cottages

Job Address:

					Zeeprositekez	Rep Terms  JB Due on rece		s mermandiin nootsi (nish c sun
Description	Est Amt	Prior Inv.	Prior %	Curr %	Total %	Prev. I	nvo	Amount
Change Order #3 Custom Manufactured Windows & or Doors No Installation	81.889 00	57,198,75	70,64th	24 ((2*).	100.402		The state of the s	24.490.25T
	line and the state of the state						CTORPORATION	
	والمرب سائنة ومدة استاره والم				Yanga da karangan da karangan da karangan da karangan da karangan da karangan da karangan da karangan da karang	The second secon	and all the Control of the Control o	



	of agrangement report on the control of the control				n posperantivistativas.
Thank you for your business.			- Particular Land	Sales Tax (8.75%)	\$2,142.90
			la con	Total - This Invoice	\$26,630[15
The second second second second second second second second second second second second second second second se	age of the second	and the second of the second of the second	skewana, p	Payments/Credits	\$0.00
				Due - This Invoice	\$26,633.15

**Total Balance Due** 

\$26,633.15

Includes any other outstanding invoices previously presented.

Visit us at: woodenwindow.co

From: Carolyn Mueller-Ries carolyn.mueller.ries@woodenwindow.com &

Subject: Invoice 15075CO1&2 from Wooden Window, Inc.

Date: November 11, 2015 at 1:49 PM

To: d\_lahaussois@msn.com

Cc: Mark Christiansen mark.christiansen@woodenwindow.com

#### Wooden Window, Inc.

Invoice Due.10/28/2015 15075CO182

Amount Due: \$46,643.52

Dear Dominique,

Thank you for checking to see if your payment was malled,

Your invoice is attached. Please remit payment at your earliest convenience. We accept checks, major credit cards and now electronic transfers using Intuit Payment Network.

Thank you for your business - we appreciate it very much.

Wooden Window, Inc. (510) 893-1157

Powered by ClackBooks

@ lotalt, Inc.all\_rights\_reserved\_privacy (Terms of Services



Bill To

Filbert Street LLC

Dominique Lahaussois 30 Blackstone Ct.

San Francisco, CA 94123

#### Crafismanship Making History!

24929" STPEET, DANLING CA 34905 (510) 893-1157 • (415) 557-1370 • Fax - (510) 854-3062 **Invoice** 

Invoice #

15075CO1&2

Inv. Date Your Job No.

10/28/2015

Job Address:

15075

1338 Fiffsert Street Cottages

Rep Terms 313 Dag on receipt

Description	Est Amt	Prior Inv.	Prior %	Curr %	Total %	Prev. Invo	Amount
Change Order #1	73,600,00	17.685 06	52,63%	47.37%	100.00%		15,416,327
Shop Drawing and or Project	750 00	375.00	50,00%	50.06%	100.00%		375.00
Management Fees (mon-taxed)			į	{	1		
Delivery Charge	785.00	392.50	50.00%	503(0%)	100.00%		392.50
Change Order #2	49,495.00	25,406.90	51,33%	48.67%	100.00%		24,089,22T :
Windows New \$48,185,81 Rehab Doors \$10,380,00							
Change Order #2 Delivery Charge Progress Invoge	900 80	450 (0)	50,00%	50.00%	100.00%	1	450 00
Change Order #2 Shop Drawing and/or Project Management Fees (non-taxed) Progress Invoice	3,846.60	1,920,00	50,0XI*6	50.00%	100,00%		1,920.00
:						Company of the compan	

Thank you for your business

Sales Tax

\$3,500.48

Total - This Invoice \$46,643.52 Payments/Credits Sti.IKi \$46,647.52 **Due - This Invoice** 

**Total Balance Due** 

\$46,643.52

Includes any other outstanding invoices previously presented.

Visit us at: woodenwandow.com

From: Carolyn Mueller-Ries carolyn.mueller.ries@woodenwindow.com &

Subject: Invoice 15075CO1D from Wooden Window, Inc.

Date: April 7, 2015 at 5:32 PM To: d\_lahaussois@msn.com

Cc: Jeff Bent jeff.bent@woodenwindow.com

#### Wooden Window, Inc.

Invoice Dub:04/07/2015

15075CO1D

Amount Due: \$20,000.00

Dear Dominique,

Your deposit invoice is attached for the Filbert Street Cottages Change Order.

Please remit payment at your earliest convenience.. We accept checks, major credit cards and now electronic transfers using Intuit Payment Network.

Thank you for your business - we appreciate it very much.

Sincerely,

Carolyn Mueller-Ries Finance Manager Wooden Window, Inc. (510) 893-1157

Powered by QuickBooks

# Intuit, Inc.all\_rights\_reserved\_privacy | Terms of Services



#### Craftsmanship Making History!

849.29° STPEET, OANLAND ICA 94505 (510) 693-1167 • (415) 357-1370 • Fax - (510) 824-3902 **Invoice** 

Invoice # 15075COID

Bill To

Filbert Street LLC Dominique Lahaussois 30 Blackstone Ct. San Francisco, CA 94123 Your Job No.

15075

Inv. Date 4/7/2015

Job Address:

1338 Fillsert Street Cottages

1					lер		Terms
					JB	Due on receipt	
Est Amit	Prior Inv.	Prior %	Curr %	Total %	Prev.	Invo	Amount
33.600.00 750.00			52.63% 50.00%	52.63% 50.00%			17,685,961 375,00
785.00	,		50.00%	50 00° a			392.50
	33.600.00 750.00	37.600.80 750.00	33,600,80 750,00	33,600,80 52,63%, 750,00 50,00%	Est Armt Prior Inv. Prior % Curr % Total % 33.600.00 52.63% 52.63% 50.00% 50.00%		JIB   Druc

			Due - This I	nvoica	\$20,000,00
	 		Payments/Cred	its	\$6.00
			Total - This I	nvoice	\$20,600,00
Thank you for your husaness.			Sales Tax		\$1,547-44

**Total Balance Due** 

\$20,000.00

Includes any other outstanding invoices previously presented.

Visit us at: woodenwindow.com

From: Carolyn Mueller-Ries carolyn.mueller.ries@woodenwindow.com &

Subject: Invoice 15075D from Wooden Window, Inc.

Date: March 18, 2015 at 12:17 PM

To: d\_lahaussois@msn.com

Cc: Jeff Bent jeff.bent@woodenwindow.com

#### Wooden Window, Inc.

Invoice Due:03/18/2015

15075D

Amount Due: **\$0.00** 

Dear Dominique,

Your paid invoice is attached for the Filbert Street Cottage Mock ups.

Thank you for your business - we appreciate it very much.

Sincerely,

Wooden Window, Inc. (510) 893-1157

Powered by QuickBooks

© Intuit, Inc.all\_rights\_reserved\_privacy | Terms of Services



# Crasismanship Making History!

849.29" STPEET, DANJUNG ICA 94608 (510) 893-1167 - (415) 857-1870 - Fax - (510) 854-3062

Bill To

Filhert Street LLC Dominique Lahaussois 30 Blackstone Ct. San Francisco, CA 94123 Invoice #

15075**D** 

**Invoice** 

Inv. Date 3/18/2015

Job Address:

Your Job No.

15075

1338 Filbert Street Cottages

Rep Terms

JB Due on receipt

					J	В	Dae	on receipt
Description	Est Amt	Prior Inv.	Prior %	Curr %	Total %	Prev. I	nvo	Amount
Custom Window Rehab Mack Up Delivery Charge	2.350.00 112.00			100310% 10040%	100.00% 100.00%			2.350.00 112.00
				-				

Thank you for your husaness.	Sales Tax	\$6.00
	Total - This Invoice	\$2,462.00
	Payments/Credits	-\$2,462.00

Due - This Invoice

\$0.00

**Total Balance Due** 

50/180

Includes any other outstanding invoices previously presented.

Visit us at: woodenwindow.com



# Craftsmanship Making History!

# **Invoice**

849 29<sup>™</sup> STREET, OAKLAND, CA:94608 (510) 893-1157 • (415) 357-1370 • Fax – (510) 834-3662

Invoice #

15075P2

Bill To

Filbert Street LLC
Dominique Lahaussois
30 Blackstone Ct.
San Francisco, CA 94123

Your Job No.

Inv. Date

15075

12/15/2015

Job Address:

1338 Filbert Street Cottages

					Rep	Terms
					JB	Due on receipt
Description	Est Amt	Prior Inv.	Prior %	Curr %	Total % Prev.	invo Amount
Change Order #3 Custom Manufactured Windows &/or Doors - No Installation Progress Invoice on inspection	81,889.00	40,944.50	50.00%	20.09%	70.09%	16,454.25T
Change Order #3 Shop Drawing and/or Project Management Fees (non-taxed)	4,212.00	2,106.00	50.00%	50.00%	100.00%	2,106.00

Thank you for your business.

Sales Tax

\$1,439.75

Total - This Invoice

\$20,000.00

Payments/Credits

\$0.00

**Due - This Invoice** 

\$20,000.00

**Total Balance Due** 

\$20,000.00

Includes any other outstanding invoices previously presented.

Visit us at:

woodenwindow.com

From: Carolyn Mueller-Ries carolyn.mueller.ries@woodenwindow.com &

Subject: Invoice 15075CO1&2 from Wooden Window, Inc.

Date: November 11, 2015 at 1:49 PM

To: d\_lahaussois@msn.com

Cc: Mark Christiansen mark.christiansen@woodenwindow.com

#### Wooden Window, Inc.

Invoice 0w/1028/2015 15075CO18/2

Amount Due: \$46,643.52

Dear Dominique,

Thank you for checking to see if your payment was malled.

Your invoice is attached. Please remit payment at your earliest convenience. We accept checks, major credit cards and now electronic transfers using Intuit Payment Network.

Thank you for your business - we appreciate it very much,

Wooden Window, Inc. (510) 893-1157

O totula incodi\_rights\_reserved\_privacy [Terms of Services

1 6643.52 46633.14 3.0 000 20000 2462 145 738-66

> 849 29 th Street Ockland CA 94608



# Craftsmanship Making History!

849 20° STPEET, OAKLAND ICA 94505 (510) 803-1167 • (415) 857-1375 • Fax - (510) 834-3002

Bill To

Thank you for your business

Filbert Street LLC Dominique Lahaussois 30 Blackstone Ct. San Francisco, CA 94123

Your Job No. 15075

Job Address:

Sales Tax

Rep

# **Invoice**

Invoice ₹ 15075CO1&2

Inv. Date

10/28, 2015

Terms

53,500.48

1338 Fillsert Street Cottages

				JI.	B Due	on receipt
Est Amt	Prior Inv.	Prior %	Curr %	Total %	Prev. Invo	Amount
33,600.00	17,685.06	52.63%	47,37%	100.00%	1 1	15,916 32T
750.00	375.00	50.00%	50,00%	100.00%		375 00
785.00	342,50	50,000 a	5630%	100.00%	1	392.50
49,495.00	25,406.90	51,33%	48.67%	100.00%	1	24,089.22T
-					and the state of t	
900 00	-\$5b,(n)	50.00° a	30 80%	100 80%	red property	450 00
3,840,00	1,920.00	50.00%	50.00%	100.00%		1,920,00
	·					
The same of the sa	73,600,00 750,00 785,00 49,495,00	33,600,800 17,685,06 750,00 375,00 785,00 392,50 49,495,00 25,404,90	33,600,800 17,685,06 52,63%, 750,00 375,00 50,00%, 785,00 392,50 50,00%, 49,495,00 25,406,90 51,33%, 900,00 450,00 50,00%,	33,600,00	33,600,80	Est Amt Prior Inv. Prior % Curr % Total % Prev. Invo  13.600.00 17.685.06 52.63% 47.37% 100.00% 750.00 375.00 50.00% 50.00% 100.00% 785.00 392.50 50.00% 50.00% 100.00% 49.495.00 25,406.90 51.33% 48.67% 100.00%  900.00 450.00 50.00% 50.00% 100.00%

Total - This Invoice \$46,643,52 Payments/Credits 50.00 **Due - This Invoice** \$46,043.52

**Total Balance Due** 

\$46,643.52

transmission to communication and many color, variance are seen to the includes any other outstanding invoices previously presented

Visit us at: woodenwandow.com

From: Katie Watt katie.sjc@gmail.com &

Subject: Landscaper info for you.
Date: April 28, 2016 at 1:38 PM
To: MSN d\_lahaussois@msn.com

Attached is the contract we have executed with Garden Route. Additionally, there is an add for \$800 attached. It is for the Garden Rout to install the transformers for the lighting. Originally, it was assumed Edmund would be doing it, but upon The Garden Rout and Edmund having a conversation, it became clear that the Garden Route should own the install of transformers for their lighting. I followed-up with Jerome last week and he agreed.

Katie Watt



,		e***. ***
:	Date	Estimate #
	4/21/2016	\$461

#### Name / Address

Cartmell Tam Construction, Inc. C'O 30: So EC Job. 4001 Page Mill Road Los Altos Helis, CA 94022

# LANDSCAPE INSTALLATION COST

<b>†</b>	lten .	Desc⇔ption	Total
	Sale preparation	Prepare entire site for Jayout and construction. Mobilize tools and equipment to site	3,000.0
	• •	Clear out the site of tools and de mobilize tools and equipment	
	Layout	Layout of site features by Project Manager	1,050.00
	Dramage allotusent	No drainage specifications to date.	0.08
	Steering	Install sleaving for farure helping electrical under paving.	1,420.0
	1	Import 12" of planting soil. Excludes excavation or off haul of existing soil.	5.916.3
	Soil Preparation		1,220,0
	Grading	Fine grading in soil of planting areas	
	Placing	Install all plant material as per plan and plant list. 48" boxes will be substituted with	44,574,0
	DP.	36° box or equivalent halled and hurlapped specimens.	
	45	7ea 36" Box - \$20,500 (0)	
	\$ many	19ea 24" Box - \$14,250,00	
	70	19va 15 gal/s\$3\$15,00	
	*10	57ea 5 gal - \$4275 00	
	70	547en   gal=12,034,00	
	Green Rend	Install modular pre-veguiated green roof (200) sq. ft.).	8,080.1
	lrmeation	Install arrigation system as per plan. Includes backflow preventer and control valves.	13,946.6
	ş •		8,020.
	Lighting	Install FX LX 300 transformer, 32V cable and lighting fixtures. Excludes	K30446
	e e	transformers and "soraa" replacement lamps for path fixtures	
	Mulch	Mulch: Cover plunting areas with a 2" layer 1/4" fir back.	1,500.0
	ę	SUBTOTAL.	88,646.
	Project administration	A 15% standard fee for overhead, insurance, administration and taxes	13,296.4
		Notes.  Excludes clear-up or harling of other contractors' construction debuts as well as any excavation or off hard of existing soft.  Price is based on using "Xeroflor" pre-vegetated green raofing system.  Price assumes that point of connection with independent shot off valve will be supplied by plumber at all valve locations and 120vae supply at irregation controller will be supplied by electrician.	
	Pilidago pod a Terradio Audorgo departo Fornos de	THE PRINCE AND THE PR	



FILBERT ST. CONTRACT.PDF



Date	Estimate#
3/29/2016	2024

Name / Address

. 1338 Filbert LLC, 21 Deer Park Dr. Greenwich Ct 96830

# LANDSCAPE INSTALLATION COST

#	lt <del>e</del> m	Description	Fotal
	Site preparation	Prepare entire site for layout and construction. Mobilize tools and equipment to site	3,000,00
	Remode	Clear out the site of tools and de mobilize tools and equipment	
	{ Layout	Layout of site features by Project Manager	3,050.0
	l Drainage allotment	No dramage specifications to date.	0.0
	§ Sleeving	Install sleering for finite lighting electrical under paying.	1,420.6
	§ Sort Preparation	Import 12" of planting soil. Excludes executation or off haul of existing soil.	5.916.0
	g Grading	Fine grading in soil of planting meas	1,220.0
	Planting	Instali all plant material as per plan and plant hist. 48" hoxes will be substituted with 36" box or equivalent bailed and burlapped specimens.	44,574,0
	86.54 4	7ea 16* Box - \$20,500 (0)	
	T C	19va 24" Bux-\$14,250.00	
	TI S	19ea 15 gal-\$3515,00	
	enco.	57ea 5 gai-54275 (R)	
	The second secon	§ 547ca 1 gal≈12.034.00	
	<sup>3</sup> Greeπ Roof	Install modular pre-vegetated green roof (200 sq. ft ).	8,600.0
	§ Irragation	Install arrigation system as per plan. Includes backflow presenter and control valves.	13,946.8
	Lighting	Install 12V cable and lighting fixtures. Excludes transformers and "soraa" replacement lamps for path fixtures	7,217.1
	å Mulch	Mulch: Cover planting areas with a 2" layer 1 4" fir bark	1,590.0
	along the second	SUBTOTAL	87,843.
	Propert administration	A 15% standard fee for overhead, insurance, administration and taxes	13,176.4
	in the second se	CT V V V V V V V V V V V V V V V V V V V	
	a badroon in	Nates Excludes clean-up or handing of other contractors' construction debris as well as	
	silves	any exercation or off-hard of existing soil.	
		Price is based on using "Xerotlor" pre-vegetated green ruoting system.	
	ş.	Price assumes that point of connection with independent shift off valve will be	
		supplied by plainter at all valve locations and 120vae supply at irregation controller	
	Ŷ.	will be supplied by electrician.	
	Series Control		
	A.		
	AC STATE OF THE ST		
	46.60		
	al and a second		
	5		
	Ì		
	£ 1		
	1		
	EL MOSE		
	No. of Contract,		

Estimate is valid for 30 days
Estimate does not include any removals of unforseen debuts

Total \$101,019.65

# HISTORICAL STRUCTURE REPORT

# 1338 Filbert LLC

- Landmark Designation Report; Dated 7/12/2001
- Historic Fabric Assessment, Carey & Co, 8/21/2006
- Door and Window Survey, Architectural Resources Group, 2/15/2008
- Significance Diagram, Page & Turnbull, 2/4/2008
- Roof and Chimney Rehabilitation, Page & Turnbull, 1/14/2009
- Brick and Paving, Page & Turnbull, 4/28/2009
- HRER, Page & Turnbull, 7/22/2009
- Architectural Drawings, Buttrick Wong, 2009
- Landscape Drawings, MFLA, 2009
- Historic Buildings Survey, Mark Hulbert, August 2010

DATE: JULY 12, 2001 CASE NO.: 2001.0232L

PAGE 1

LANDMARKS BOARD VOTE: NO ACTION

APPROVED: N/A

PLANNING COMMISSION VOTE:

APPROVED:

PROPOSED LANDMARK NO.: 232

HISTORIC NAME: Bush Cottages (1907-1946)

School of Basic Design and Color (1940's)

POPULAR NAME: 1338 Filbert Cottages

ADDRESS: 1338 Filbert Street, San Francisco

BLOCK/LOTS: 524/31,32,33,34

Location and Siting maps, Exhibit C.

OWNER: John P. Willis, 1338 Filbert Street

ORIGINAL USE: Residential/Rental/ Non-Owner Occupied

INTERIM USE: 1943-c. 1951: Institutional (Studio Addition); Residential/Rental

(Cottages B, C, D, students and others); Owner occupied

(Cottage A, from 1946)

1951-1972: Residential/Rental/ Owner occupied 1972-1990: Residential/Rental/non-owner occupied 1990- 2000: Residential/Rental/Owner occupied

CURRENT USE: Residential/home office, owner occupied (Building A).

Month-to-month use (Buildings B, C, D) by acquaintances of the

owner

ZONING: RH-2 (Residential, House, Two-Family) District and 40-X Height &

**Bulk District** 

#### **NATIONAL REGISTER CRITERIA:**

(A) X Association with events that have made a significant contribution to

the broad patterns of our history.

(B) X Association with the lives of persons significant in our past.

C) X Embody distinctive characteristics of a type, period, or method of construction, or that represent the works of a master, or that possess

high artistic values, or that represent a significant and distinguishable

entity whose components may lack individual distinction.

(D) \_\_\_\_ Has yielded, or may be likely to yield information important in history

or prehistory.

DATE: JULY 12, 2001 CASE NO.: 2001.0232L

PAGE 2

LANDMARKS BOARD VOTE: NO ACTION

APPROVED: N/A

PLANNING COMMISSION VOTE:

APPROVED:

PROPOSED LANDMARK NO.: 232

Period(s) of Significance: 1907, 1930's-1972

Integrity

The 1907 structure maintains integrity of location, setting, materials, workmanship, feeling and association. The four cottages remain parallel to each other in their original location. The 1943 studio addition perpendicular to and a part of Cottage A and the vertical additions made to the cottages in 1951 to accommodate additional tenants retain the original character of the 1907 buildings, and are included in the features to be preserved (page 3 and Exhibit C.4). The additions made to the rear of Cottages B, C, and D (probably 1953) are not visible to the street or to the walkway frontage of the cottages, and are excluded from the list of features to be preserved.

## ARTICLE 10 REQUIREMENTS - SECTION 1004 (b):

. Boundaries of the Landmark Site

Encompassing all of and limited to Lots 31-34 in Assessor's Block 524. Exhibits C.2, Assessor's Map Revised 1991, and C.3, Resubdivision Map 1979.

- Characteristics of the landmark which justify its designation: National Register Criteria A, B, and C (events, persons, building) as follows:
  - (A) Associated with the aftermath of the 1906 earthquake and fire and the post-emergency housing needs of that time.

Associated with important periods of San Francisco's art history.

(B) Associated with the life of Marian Hartwell, a faculty member of the California School of Fine Arts (now the San Francisco Art Institute). Hartwell taught subject areas of the California Decorative Arts for fourteen years and was a colleague of the great muralists and sculptors on the CSFA staff who created the distinguished public art of the 1930's and 1940's in the Bay Area. Hartwell left the CSFA in 1940 and opened the School of Basic Design and Color in the cottages at 1338 Filbert Street in the 1940's.

Embodies distinctive characteristics of vernacular post-earthquake period architecture (wood frame, rusticity, simplicity, informality); provides a unique example of siting, court plan, craftsman-period references. The buildings and ambiance of the landscaped and designed setting (planting,

fencing, brickwork) together represent a distinguishable entity.

)ATE: JULY 12, 2001 \SE NO.: 2001.0232L

PAGE 3

LANDMARKS BOARD VOTE: NO ACTION

APPROVED: N/A

**PLANNING COMMISSION VOTE:** 

APPROVED:

PROPOSED LANDMARK NO.: 232

Description of the particular features that should be preserved

# Structures (Exhibit C.4):

1907 Cottages: the exterior of the four original footprint cottages, including the 1951 22" additions to the height, and excluding the rear additions (probably in 1953) to Cottages B, C, and D.

1943 studio addition to Cottage A with entry patio.

## Landscaping features (Exhibit C.4):

The landscape is an integral part of the site's visual and historic presence, and connects with the professional design interests of the woman who installed it. The primary features to be preserved are:

The grapestake gated-fence and the stepped brick wall under it

Brick pathways and stairways

Brick patios

Boxwood hedges throughout

Two plum trees, southern property line

Three leptospermum (Australian tea) trees, trimmed as a hedge over the fence

Japanese Maple tree, Cottage A courtyard Mature magnolia, east property line

Flowering shrubs west of the walkway

## DESCRIPTION

#### 1. BACKGROUND

- The Location. The complex is located on the north side of Filbert Street between Polk and Larkin Streets, on a rectangular parcel with a frontage of 62.5 feet, and a depth of 137.5 feet north/south between Filbert and Greenwich. The parcel begins 100 feet west of Larkin Street (Exhibit C, Maps).
- The Block. The 1300 block of Filbert Street has seven multiple-unit brick or stucco apartment buildings (three with Filbert Street addresses, four others on the Polk and Larkin corners). The majority of the block's buildings are three or four-story Victorian-style apartment buildings. A single building moved to 1364 Filbert after the earthquake was placed at the back of its lot. Another post-earthquake building was moved behind 1346-1350, a four-story Victorian, and is not visible from the street. The 1338 Filbert configuration of parallel buildings in a landscaped setting provides a unique visual presence on this block, and adds to its diversity.
- The Neighborhood Surroundings. The block of Larkin Street uphill from the
  complex on the east has been rated by the Junior League in their 1963-1968
  Survey (38) as an "architecturally strong neighborhood (both sides of the block)."
  The Greenwich Street buildings that adjoin and overlook the cottages on the north
  include a mix of two and three-story buildings similar to those on Filbert; a nine-

DATE: JULY 12, 2001 CASE NO.: 2001.0232L

PAGE 4

LANDMARKS BOARD VOTE: NO ACTION

APPROVED: N/A

**PLANNING COMMISSION VOTE:** 

APPROVED:

**PROPOSED LANDMARK NO.: 232** 

story high rise on Larkin between Greenwich and Lombard (circa 1920's) can be seen from the property.

Pictures taken from the Larkin Street apartment building on the south side of Filbert and from a Greenwich Street apartment show the cottages as a cluster of small buildings surrounded by greenery, and because the complex is downhill from them and built partially below grade, surrounding structures have visual access to the property (Exhibit B, Photographs).

• Description of the 1907 Cottages, the 1943 Studio Addition and the Landscape at 1338 Filbert Street (site maps are in Exhibit C). 1338 Filbert Street consists of four two-story 1907 frame buildings (referred to in the permits as A, B, C, D, running from Filbert Street at the south of the property to the north of the property), originally 20' x 30,' and a studio addition to Cottage A built in 1943. The cottages are wood, parallel to each other, and oriented with their long dimension parallel to the street property line. A brick walkway extends the full length of the property, and at night is illuminated by craftsman-style lantern lighting at the corner of each building. The complex is surrounded by mature shrubs and trees. The studio addition to Cottage A creates an L-shaped space on two sides of a patio, and is visible from the front gate.

The complex is built on a steep portion of Filbert Street. It is separated from the sidewalk by a 62-foot long grapestake fence, which supports a continuous hedge formed by three 60-year old Australian tea trees. Dark red foliage from plum trees planted next to the fence in a below-grade garden area shows above the fence and the hedges. At the end of the eastern frontage of the property, one can see only glimpses of Cottage A's roof and red pipes; otherwise, only foliage is visible until one reaches the gate near the western edge of the fence. The gate opens onto five brick stairs leading down to the ground level of the buildings, the walkway, and a six-foot wide garden area that continues the full length of the property.

The central door of each cottage and doors added for one-room units open directly onto the brick walkway so that each has access to a small patio area defined by its front door, the walkway, and plantings. The windows vary from building to building, and include two-by-three-light windows on either side of the doors in Cottages A and B, four-by-five-light doors used as windows (the door hardware visible) on the second floors of B and C, a similar door-sized window, three-by-four-light in D, and a door-sized single pane on the second floor of C (Photographs, Exhibit B.3,4,5). The wooden frames are painted dark green. Because the walkway and plantings are close to the cottages, a pedestrian experiences the complex as a mews.

The buildings are separated by six-foot walkways, some of which have stairways or doors leading to apartment units. Additions have been made in the rear of cottages B, C and D. Building B has an apartment accessible from the rear, not visible from the front.

DATE: JULY 12, 2001 CASE NO.: 2001.0232L

PAGE 5

LANDMARKS BOARD VOTE: NO ACTION

APPROVED: N/A

**PLANNING COMMISSION VOTE:** 

APPROVED:

**PROPOSED LANDMARK NO.: 232** 

In addition, Cottage A has a brick stairway leading to its private front patio and a closely-planted garden area visible from the gate. One wall of the 1943 studio addition bordering this outdoor space includes six floor-to-ceiling panels of two-by-nine glass lights with two-foot ironwork filigree across the bottom that give the appearance of French doors. The adjoining wall has three two-by-five-light panels that together appear to be a horizontal window facing south (Photographs, Exhibit B). At the rear of Cottage A, not visible from the entry gate, is a patio adjoining a Larkin Street neighbor's brick wall (approximately 20 feet high) and facing clerestory windows on the studio's north-facing wall.

Cottage D uses the western extension at the end of the walkway as a patio and entry area. It has a first floor doorway leading to a studio apartment and a stairway at the north end of the building leading to the second floor units. Cottage D extends to the east boundary of the property and has a small rear patio.

### 2. ALTERATIONS

- Summary of Alterations. Appendix 3 provides a list of available permits and copies. Permits are not available for certain additions referred to in other documents (see Appendix 3.10 – 11.a).
  - 1943 Addition of a 600-square-foot art studio (1943, to Building A).
  - Addition of 22" height and interior reconfiguration to create second story living quarters (1951, probably Cottage C). Second story windows may have been added in C at this time. B and D may also have been altered at this time; 1979 permit requests describe them as buildings of 1000 square feet.
  - 1953 Addition of a 323-square-foot room and bath, window at the rear of B.
  - 1954 Window enlarged, Cottage A.
- The First Alterations: Permit for Marian Hartwell's Studio (1943). There is no record that the buildings were altered between 1907 and 1943. A permit to build a studio addition to the residence (Cottage A) of Marian Hartwell, a renter who was a craftsman and painter teaching at the California School of Fine Arts, was approved June 23, 1943 (Appendix 3.B. 4.). Hartwell indicated on the "Description of the Work to be Done" section of the Permit Request, "... work room, studio for teaching... Room to be used for professional work in designing-collaborating with students... Second-hand material used."
- The Second Alterations (1947-1955): Marian Hartwell, Owner. In 1946, Hartwell
  purchased the buildings. Permit requests between 1947 and 1955 signed by
  Hartwell outline changes she made to convert the cottages from four to ten units of

DATE: JULY 12, 2001 CASE NO.: 2001.0232L

PAGE 6

LANDMARKS BOARD VOTE: NO ACTION

APPROVED: N/A

**PLANNING COMMISSION VOTE:** 

APPROVED:

PROPOSED LANDMARK NO.: 232

rental housing. The exterior changes conformed with the building styles of the original buildings, and are visible today.<sup>1</sup>

#### STATEMENT OF SIGNIFICANCE

# CRITERIA A: ASSOCIATED WITH EVENTS THAT HAVE MADE A SIGNIFICANT CONTRIBUTION TO OUR HISTORY

### 1. Relationship to the immediate Post-Earthquake Period

Before the 1906 earthquake and fire, the property at what was later numbered 1338 Filbert Street consisted of two lots owned by a Peter Mathews, each with a house. Mr. Mathews' daughter was married to William Bush, who also lived on the site. After the fire that burned the north side of the 1300 block of Filbert Street in 1906 (Burn Map, Appendix 2.B.5), and the death of Peter Mathews in December, 1906, William Bush requested permits to build the Filbert Street cottages as rental housing. In the post-earthquake disruptions, it was not always possible for burned-out families to rebuild on the same property, but Bush's decision to rebuild there eventually resulted in the property being owned by the same family from 1885 until 1946.

The architecture itself represents the post-earthquake period when the demand for housing was met by anonymous craftsman-builders rather than known architects. As noted by Sally Woodbridge (19, p.10), "... the 1906 earthquake created the kind of egalitarian social situation[s] that made living in minimal spaces seem appropriate." The cottages demonstrated the effectiveness of quickly-built, closely-spaced construction as an innovative housing solution in a period of crisis when so many people who had lost their homes were looking for housing.

#### 2. Relationship to the History of Art in San Francisco

Marian Hartwell, instructor and then head of the Design Department of the California School of Fine Arts (CSFA) from 1926-1940, was associated with the cottages during 35 years of its 94-year history, first as a renter (1937-1946) and then as the owner (1946-1972). The story of her life and work provides significant connections between the cottages, important periods of San Francisco art history, and San Francisco's most distinguished art institution.

The California Decorative Style of the Early 20<sup>th</sup> Century

Hartwell's activities in the art world of the 1920's, including her teaching at the CSFA, occurred when the "California Decorative Style," popular in the early years of the century, was still included in the curriculum. A catalog from a 1972 Oakland Museum exhibit on the work of Arthur Mathews, Director of the California School of Fine Arts

<sup>&</sup>lt;sup>1</sup> Margot Patterson Doss, author of *San Francisco at Your Feet* (32) lived on Greenwich and confirms that Hartwell also replanted shrubbery and laid bricks on the pathways, but cannot confirm the date. The work may have been part of the remodeling that took place in the 1950's.

DATE: JULY 12, 2001 CASE NO.: 2001.0232L

PAGE 7

LANDMARKS BOARD VOTE: NO ACTION

APPROVED: N/A

PLANNING COMMISSION VOTE:

APPROVED:

**PROPOSED LANDMARK NO.: 232** 

from 1900-1906, describes the California Decorative Style as "elegantly styled and finely crafted work ranging from murals to easel paintings, frames, furniture, decorative objects, and publications" (11.f.).

Hartwell's description of the Design Department in the 1929-1930 CSFA Catalog describes the importance of the principles of the California Decorative Style in her teachings.

"The Design Department of the California School of Fine Arts is planned as an integral part of the study of fine arts. Its particular field is color, form, and line as related to pure Design and the applied arts. Its objective is the enlargement of the understanding of the Fine Arts in their application to Interior Decoration and the Industrial Arts, and the preparation of Instructors" (Appendix 5.B.p.3).<sup>2</sup>

The School of Basic Design and Color. When Hartwell left the CSFA, she opened a school in her studio at the 1338 Filbert cottages, the School of Basic Design and Color (Brochure, Exhibit D-1) and continued to teach the principles of the California Decorative style.<sup>3</sup>

#### Hartwell and the WPA Art of the 1930's

The 1930's, when Hartwell was on the CSFA faculty, was the period of great WPA art, both nationally and in San Francisco, where "the murals at Coit Tower... were a pioneer federal arts project" (16, Tom Malloy, Foreword).

The Coit Tower, Rincon Annex and Beach Chalet murals were created by many of Hartwell's colleagues and students at the CSFA. Faculty rosters (Appendix 5) and the Landmarks Preservation Advisory Board's 1975 history of the San Francisco Art Institute (39) include, with Hartwell, the names of the major defining artists of the 1930's (Piazzoni, Cravath, Stackpole, Oldfield, Labaudt). The fever of activity of the muralists beginning in 1934 made San Francisco a center for this kind of art and the political activity that accompanied it.

For additional information on the life of Marian Hartwell, see Appendix 5, Introduction, and for her significance as a person and in the design of the Filbert Street cottages and landscape see Criteria B and C below.

<sup>2</sup> See also course descriptions in the introduction to Appendix 5.

APPENDIX

2

3

4

(-D

<sup>&</sup>lt;sup>3</sup> Hartwell did not return to the CSFA when it expanded after the war. By that time, the school had become the West Coast birthplace of Abstract Expressionism, and the new faculty included not the "Fine Arts" group, but the Abstract Expressionists, including Clyfford Still and Mark Rothko.

LANDMARK DESIGNATION REPORT DATE: JULY 12, 2001

CASE NO.: 2001.0232L

PAGE 8

LANDMARKS BOARD VOTE: NO ACTION

APPROVED: N/A

**PLANNING COMMISSION VOTE:** 

APPROVED:

PROPOSED LANDMARK NO.: 232

# CRITERIA B: ASSOCIATION WITH THE LIVES OF PERSONS SIGNIFICANT IN OUR PAST

Marian Hartwell, as mentioned above in connection with Criteria A, was head of the Design Department and taught Basic Crafts, Historic Design, Beginning and Advanced Design and Color Theory at the California School of Fine Arts for 14 years (1926-1940), except for two years when she traveled independently to European art centers). She was an early member of the San Francisco Society of Women Artists and presented a program to them on European Art in 1929. Because her professional interest was in teaching and in the area of crafts and design, examples of her work are not found in major museums and collections. Through her life and work, however, Marian Hartwell provides a connection to an extended period of San Francisco art history (see Criteria A).

Her significance lies in the combination of her work as an influential teacher, head of a department in a distinguished center of art education in the Bay Area, colleague to artists creating well-known public work still available to the community, and creator of a school where the kind of art she practiced and taught could be continued. The influence of the school at 1338 Filbert is still noted by a currently-practicing local painter who attended it 60 years ago. Add Bonn, now 90 years old, has exhibited in the major museums of the Bay Area, now exhibits at the Art Institute and local galleries, and in the literature available at the exhibitions, credits Hartwell as a major influence in the development of her architectural painting style (Appendix 1.A).

What is visible at 1338 Filbert Street is also connected to the work and life of Marian Hartwell. As a renter, in 1943, she designed and had built the studio addition to her apartment, later used for her school. As an owner, in 1946, she housed students attending the school as well as students attending the CSFA in the other cottages; the complex was known as an "art place." As designer of the garden, she arranged a brick and plant landscape that reflected her professional expertise in design and color.<sup>4</sup>

In terms of the architecture of the buildings (see Criteria C), Hartwell made alterations that allowed increased occupancy, but did so by raising the height of the buildings 22", inserting windows made with older materials, and made interior reconfigurations, thereby retaining the period look and materials of the buildings. (Additions were made to the rear of the buildings in 1953, not visible from the street or from the front walkway; these are excluded from the list of features to be preserved. See Exhibit C-4.)

Hartwell's significance is in part that she was a person who connected art, teaching, architectural and garden design, entrepreneurship, and a 30-year stewardship of a historic property, making changes only in a way that was sensitive to the original. This combination determined the architecture and ambiance of a visually distinctive complex on Russian Hill, and influenced some of the students who lived and studied there.

<sup>&</sup>lt;sup>4</sup> See Exhibit D-2 for Phoebe Cutler's report (43) relating the garden details to Hartwell's time and design principles.

DATE: JULY 12, 2001 CASE NO.: 2001.0232L

PAGE 9

LANDMARKS BOARD VOTE: NO ACTION

APPROVED: N/A

**PLANNING COMMISSION VOTE:** 

APPROVED:

PROPOSED LANDMARK NO.: 232

CRITERIA C: EMBODY DISTINCTIVE CHARACTERISTICS OF A TYPE, PERIOD, OR METHOD OF CONSTRUCTION, OR THAT REPRESENT THE WORK OF A MASTER, OR THAT POSSESS HIGH ARTISTIC VALUES, OR THAT REPRESENT A SIGNIFICANT AND DISTINGUISHABLE ENTITY WHOSE COMPONENTS MAY LACK INDIVIDUAL DISTINCTION.

The architecture represents that of the post-earthquake period when the demand for housing was met by craftsman-builders, not architects. Buildings were quickly and simply built, with modest if any omamentation (see Criteria A). In addition, the significance of the architecture is based on the unique siting of the cottages on the lot, the unusual use of the court plan, the typical vernacular style with craftsman period references, and the early use of the cottage configuration as a form of housing for people of modest means. (A description of the original buildings taken from the permits may be found in Appendix 3. 10-11.a).

The siting. The cottages are semi-detached, with Cottage A and its 1943 studio addition
at the street and Cottage D at the northern end of the property. All four are oriented with
their long dimension parallel to the street frontage (Exhibits C.3-4) and with their entries
facing and approximately ten feet from the west side property line. The unusual siting
allowed four homes to be built on a 62.5' wide parcel at a time when housing was in
great demand.

Two other examples of perpendicular-to-the-property-line siting remain on Russian Hill: 1135-1139 Green (1909) and 2540-2550 Hyde (1900), both of which have attached gardens. 1135 Green, however, is built on a cliff and is not visible from the street. Both Green and Hyde Street were designed by architects and are larger in scale. 1338 Filbert remains the sole Russian Hill representative of vernacular cottages sited in a mews-like configuration.

The building arrangement at 1338 Filbert allows the first cottage, the pathway, gardens and open space to be viewed from the sidewalk at the front gate; conventional siting at that time would have set the front doors of all four cottages at the sidewalk. The unconventional siting takes advantage of the width of the lot for its walkways and gardens, and creates an enclosed community in which public and private spaces are related.

- The court plan. Each cottage opens directly onto the brick walkway and an adjoining brick area to the west property line suitable for two or three chairs. Each also has a patio in the rear.<sup>5</sup> These cottages, placed in a garden setting, become an early representation of a later hallmark of California architecture that connected the indoors with the outdoors.
- The vernacular architecture of 1907 and craftsman period elements. As noted in Criteria A, the complex is an example of the post-earthquake period when the demand for

<sup>&</sup>lt;sup>5</sup> Sally Woodbridge's introduction in Sexton (19, p. 9) says, "The court plan permitted developers to raise densities while allowing people to live on the ground level, a very important part of the California image... The landscaping was usually managed communally and promoted a spirit of neighborliness along with the feeling of privacy from the street."

DATE: JULY 12, 2001 CASE NO.: 2001.0232L

**PAGE 10** 

LANDMARKS BOARD VOTE: NO ACTION

APPROVED: N/A

PLANNING COMMISSION VOTE:

APPROVED:

PROPOSED LANDMARK NO.: 232

housing was met by skilled craftsmen-builders rather than known architects. Woodbridge and Woodbridge wrote in the AIA's *Architecture San Francisco* (20, p. 192), "Although the bungalow was the building type identified with the Craftsman style, in San Francisco, apartment complexes—compact versions of bungalow courts—are among the most effective examples of the style." With its rusticity, simplicity, the use of wood, minimal embellishment, informality, modest scale, and sensitivity to the site, 1338 Filbert exemplifies many of the characteristics of craftsman-era building.

- The cottages as a design example for modest-size housing. Throughout their nearly 100-year history, the cottages have provided a housing option for people of modest means. Studio apartments here have direct access to the out of doors and informal contact with neighbors. Practicing and student architects alike can see in this complex a working model of a now-rare, still viable housing configuration.
- The cottages' aesthetic contribution to the neighborhood. The cottages offer strong
  interest to neighbors and visitors, both for the ambiance of a protected enclave
  surrounded by mature and well-planned greenery, and for the wood, brick, fence,
  gnarled vine and outdoor space.

#### THE RELATIONSHIP BETWEEN THE CRITERIA CATEGORIES

While individual National Register criteria make this unusual property of great interest, significance is most meaningful when the interrelationship of the three criteria on the site is considered. For example, the earthquake is both historical event (A) and an influence on the architecture (C). Marian Hartwell's importance relates to two periods of San Francisco art history (A), the influence she had on students (B), and the strong design of the studio, brickwork, and landscape that provide a rare aesthetic and historic combination on Russian Hill (C). It is the combination that makes the whole of more value than the contributing parts.

<sup>&</sup>lt;sup>6</sup> The work of Donald MacDonald, a San Francisco architect who is "one of the nation's leading advocates and practitioners of cottage design and development" (19, p.117), has been strongly influenced by cottage housing in San Francisco. MacDonald contributed a section, "The Past is Tomorrow," to Sexton's book, in which 1338 Filbert is pictured.

DATE: JULY 12, 2001 CASE NO.: 2001.0232L

PAGE 11

LANDMARKS BOARD VOTE: NO ACTION APPROVED: N/A PLANNING COMMISSION VOTE:

APPROVED:

PROPOSED LANDMARK NO.: 232

#### REFERENCE LIST

#### Directories, Library Resources

- 1. Langley, San Francisco Directory, 1874, 1880, 1884-6, 1888-90, 1893
- 2. Crocker-Langley, San Francisco Directory, 1896-1901
- 3. San Francisco Directory, 1902-1935
- 4. San Francisco City Directory, 1936-1953

[1937: Hartwell, Instructor at CSFA, 1338 Filbert]

- California School of Fine Arts, San Francisco. (Directory, 1939-1940) with faculty biographies, schedule of classes, description of Design Department classes (Appendix 5.A.)
- CSFA Directory, 1929-1930, pp. 22-25. Faculty listing; description of Design classes, (In Appendix 5.B.)
- CSFA Directory, 1931-1932; 1936-1937, 1937-1938, 1939. Faculty lists. (In Appendix 5.C.)
- 8. CSFA Directory, 1938. Faculty List and Design and Color Composition course description. (In Appendix 5.C.)
- 9. California Death Index 1905-1929 (California Genealogical Society, Oakland)
- 10. San Francisco Block Books (various). 1894, 1906
- 11. Western Addition Map Book (pages 245-344), Map #411, page 250, Revised 1991
- 11.a. Red Cross Burn Map, 1906. (Appendix 2.B.5.)
- 11.b. Sanborn Map, Second Series, 1899-1900, Reel 1, Volume 2 (Appendix 2.B.1)
- 11.c. Sanborn Map, 1899 Updated to 1905, Volume 1, Map 107 (Appendix 2.B. 2)
- 11.d. Sanborn Map, 1913-1915, Reel 3, Volume I-IV, (Appendix 2.B.3).
- 11.e. Sanborn Map, 1913-1928 updated to 1950, reel 5, Vol. 1 and 2, p.99 (Appendix 2.B.4)
- Jones, Harvey L., Mathews: Masterpieces of the California Decorative Style. Catalog, The Oakland Museum, 1972.

#### **Books**

- Bakalinsky, Adah. Stairway Walks in San Francisco, Wilderness Press, Berkeley, 1995, [p.25: 1338 Filbert]
- Corbett, Michael. Splendid Survivors, San Francisco's Downtown Architectural Heritage. California' Living Books, Foundation for San Francisco's Architectural Heritage, 1979 pp. 9-13
- Hockaday, Joan and Henry Bowles. The Gardens of San Francisco. Timber Press, Portland, Oregon, 1988. Refers to Alice Eastwood, botanist, who lived on Russian Hill.
- 15. Hughes, Edom Milton. Artists in California 1786-1940, Hughes Publications, San Francisco, 1986. (pp. 202, 297, 298)
- Jewett, Masha Zakheim. Coit Tower, San Francisco. Volcano Press, San Francisco, 1983. Provides biographies of Coit Tower artists, including faculty and students at the CSFA.
- 17. Kostura, William. Russian Hill: The Summit, 1853-1906. Aene Publications, San Francisco, 1997.
- 18. Olmstead, Roger and T.H. Watkins, *Here Today*. Sponsored by Junior League of San Francisco. Chronicle Books, 1968 (Introduction and Chapter on Russian Hill)
- Sexton, Richard. The Cottage Book. Chronicle Books, San Francisco, 1989. [p. 45, two pictures and text for 1338 Filbert. Preface and Introduction for background, Donald MacDonald section on cottages and current architecture].
- Woodbridge, Sally B. and John M. Woodbridge, Architecture San Francisco, San Francisco, American Institute of Architects, 1982

5

4

7

DATE: JULY 12, 2001 CASE NO.: 2001.0232L

**PAGE 12** 

LANDMARKS BOARD VOTE: NO ACTION

APPROVED: N/A

**PLANNING COMMISSION VOTE:** 

APPROVED:

**PROPOSED LANDMARK NO.: 232** 

### Magazines, Newspapers, Websites

- California Art Research Project, San Francisco WPA Project 2874, 1936-1937.
   Smithsonian Institute Information System website. List of monographs on artists of the period.
- 22. "Hartwell Will go to Europe 1928" Argus Magazine (became Art Digest), June, 1927
- 23. "Mrs. Mary E. Bush" (obituary). Chronicle, 4/27/40, page 9.
- 24. Skylight Sketch, "Montgomery Street Skylight." 2/4/46, p.1. Article on Joan Hinchman, designer of textiles and screens sold at Gumps, who studied with Manon [sic] Hartwell in 1939 at the California School of Fine Arts.
- 25. "Women Artists Will Hear Talk on European Art." San Francisco Chronicle, 9/8/29.
- Starr, Kevin, "California Colors and Classical Themes were the Hallmark of Mathews' Murals," San Francisco Magazine, December, 1980. P.50.

#### **Oral Histories**

- 26. Cravath, Ruth and Dorothy Wagner Puccinelli Cravath. Two San Francisco Artists and Their Contemporaries 1920-1975. An oral history conducted by Ruth Teiser and Catherine Harroun, 19777. UC Bancroft Library, Regional Oral History Office. Ruth Cravath Wakefield was a well-known sculptor who grew up on Russian Hill. She was a good friend of Hartwell's, founded the Society of Women Artists and had a studio at Filbert and Hyde. A photograph of her taken by Imogen Cunningham is included.
- 27. Cravath, Ruth. Oral History Conversation with Ruth Cravath. Smithsonian Institution, Archives of American Art [on the Web]. Conducted by Mary McChesney, 9/23/65.
- Oldfield, Helen. Otis Oldfield and the San Francisco Art Community, 1920's 1960's.
   1931. Conducted by Michaela DuCasse and Ruth Cravath, 1981. UC Bancroft Library. Helen Oldfield was the wife of Otis Oldfield, prominent artist and faculty member of the CSFA.

#### Personal Communications (includes date of contact)

Note: the following people were contacted for information they might provide on the history of the buildings, people or periods.

- 29. Blatchly, Jayne Oldfield. Knew Hartwell as a friend of her father's (Otis Oldfield, faculty of the CSFA) 5/30/00
- 30. Bonn, Add, Artist, Member of SF Women Artists, exhibited through the SF Art Association at MOMA, deYoung, Legion. Attended Hartwell's School of Basic Design and Color in the 1940's. Ms. Bonn knows of another student who came to study with Hartwell, Carmen Stevens, a wood carver, who died some years ago. 7/14/00 3/16/01.
- 31. Cello, Armand. Last regular tenant at 1338 Filbert 4/30/00, 8/3/00. Described the pleasure of living close to the outdoors for ten years, even in a studio.
- 32. Doss, Margaret Patterson. Author of San Francisco at your Feet and neighbor at 1331 Greenwich. Provided information on use of the cottages for CSFA/Art Institute student housing; information on the botany and horticulture community on adjoining blocks of Russian Hill.4/17/00
- 33. Gunderson, Jeff. San Francisco Art Institute Librarian. Provided Hartwell file, CSFA Directories. Provided and suggested references.
- 34. Hesthal, Edna Dresher Van Nuys. Artist. Lived at 1338 as a CSFA student. 6/3/00
- 35. Jewett-Zakheim, Masha, author of Coit Tower (16).

DATE: JULY 12, 2001 CASE NO.: 2001.0232L

PAGE 13

7

/S'

ıd

at

LANDMARKS BOARD VOTE: NO ACTION APPROVED: N/A PLANNING COMMISSION VOTE: APPROVED: PROPOSED LANDMARK NO.; 232

- McClintock, Elizabeth. (Founder of Strybing Arboretum, author of *Trees of San Francisco*, UC Berkeley Faculty). The conversation was about Russian Hill gardens when she lived on Lombard Street.6/6/00
- 37. Piazzoni-Wood, Mireille. Her father was on the CSFA faculty at the same time as Hartwell. 5/31/00

#### Other

- Junior League of San Francisco, Inc. Individual files on six properties on the 1100-1350 blocks of Filbert. Research notes for the 1963 survey.
- 39. Landmarks Preservation Advisory Board, Final Case Report, December 17, 1975, "San Francisco Art Institute", p. 5, lists Hartwell and other faculty members of the 20's and 30's and describes public art.
- George H. Murray, "Say Frank, You Remember," Memoir, January 12, 1952 (page 7 includes a mention of "Billy Bush's butcher shop"). Typed copy given to William Kostura by a Russian Hill resident, John Walsh.
- 41. The Guide to Architecture in San Francisco, Peregrine Books, 1976. Lists buildings by Robert Marquis, an owner of the 1338 Filbert Cottages. Architecture Records in the Bay Area, Lowell, ed. 1988 lists Marquis Associates buildings.
- 42. School of Basic Design and Color, Fall Term '46-Spring Term'47. Brochure, for the school Marian Hartwell ran at 1338 Filbert Street, Exhibit D.
- 43. Cutler, Phoebe, "The Garden at 1338 Filbert Street," May, 2001 report by garden historian, Exhibit D.2.

**RATINGS**: none

#### PREPARED BY:

Winifred W. Siegel F. Joseph Butler, AIA (contributor) c/o The Little House Committee 1048 Union Street San Francisco, CA 94133

State of California The Resources Ager	cy Primary #
DEPARTMENT OF PARKS AND RECREAT	ION HRI#
PRIMARY RECORD	Trinomial
1	NRHP Status Code
Other Li	stings
Review	CodeDate

Page 1 of 13

P1. Resource name(s) or number: 1338 Filbert Street Cottages

\*P2. Location: \*a. County: San Francisco

\*c. Address: 1338 Filbert Street

\*e. Assessor's Parcel Number: Block 0254, Lots 31, 32, 33, 34

City: San Francisco

Zip: 94109

\*P3a. Description:

PLEASE SEE CONTINUATION SHEET, PAGE 3

\*P3b. Resource Attributes: HP3 - Multiple Family Property

\*P4. Resources Present: ■Buildings □Structure □Object □Site □District □Element of District ■ Landscaping



P5b. Photo date: March 2001

\*P6. Date Constructed: 1907. Sources: 1907 Permits; 1907. Water Records

\*P7. Owner and Address: John P. Willis 1338 Filbert Street San Francisco, CA 94109

\*P8. Recorded by: Winifred W. Siegel 1342 Filbert Street San Francisco, CA 94109

\*P9. Date Recorded: June 2001

\*P10. Survey Type: Intensive

\*P11. Report Citation: none

The south-facing window of Cottage A. Cottages B and C appear in the background along the brick pathway going north. Photo taken March, 2001.

\*Attachments: □Location Map □Sketch Map ■Continuation Sheet ■Building, Structure, and Object Record □Archaeological Record □District Record □Linear Feature Record □Milling Station Record □Rock Art Record □Artifact Record □Photograph Record ■ Other: Photographs, Reference List

State of California - The Resources Agency Primary # DEPARTMENT OF PARKS AND RECREATION HRI# BUILDING, STRUCTURE, AND OBJECT RECORD Page 2 of 13 \*Resource Name: 1338 Filbert Street Cottages B1. Historic name:: Bush Cottages (1907-1946); School of Basic Design and Color (1940's) Common name: 1338 Filbert Cottages Original Use: Residential/Rental/Non-Owner Occupied Interim Use: 1943-c.1951: Institutional (studio addition); Residential/Rental (Cottages B, C, D, students and others); One Occupied (Cottage A, from 1946) 1951-1972: Residential/Rental/Owner Occupied 1972-1990: Residential/Rental/Non-Owner Occupied 1990-2000: Residential/Rental Owner Occupied B4. Present use: Residential/home office, owner occupied (Building A); B, C, and D used by acquaintances of the owner. \*B5. Architectural Style: 1907 vernacular, post-earthquake frame \*B6. Construction History: 1907: four cottages built in the current alignment 1943: addition of art studio adjoining Cottage A on the south and extending to the east property line 1951: addition of 22" height and interior reconfiguration to create second story living quarters (Cottage C, and probably of Second story windows may have been added at this time. 1953: addition of 523 square feet to rear of Cottage B 1954: Window enlarged, Cottage A. Circa 1950's: patios and garden enhanced with brick, vines, hedges and shrubs \*B7. Moved? ■No □Yes □Unknown Date: Original Location: \*B8. Related Features: landscaping, walkway, patio areas, fence B9a. Architect: unknown b. Builder: 1907: W. K. Bush, using Armstro ig Construction Company 1943 studio: Marian Hartwell, using Carl Anderson Construction 1950's (circa) landscaping: Marian Hartwell, using labor of a tenut (per personal conversation with neighbor) \*B10. Significance: Theme(s): Association with Post-Earthquake Period (A) 1907 Post-Earthquake Cottage Architecture (C) Marian Hartwell and San Francisco Art History (B) Aesthetic contribution to the block and neighborhood (Other) Area: San Francisco Period of Significance: 1907-1972 **Property Type: Residential** Applicable Criteria: A. B and C Sketch Map: Parcel Map, 1979 PLEASE SEE CONTINUATION SHEET PAGE 5 **GREENWICH STREET** 53.65 B11. Additional Resource Attributes: HP 29: Landscape Architecture: brick walkway and patio HR 30: Trees, Vegetation HP 46: Fence PLEASE SEE CONTINUATION SHEET, PAGE 7 \*B12. References: : ; ; ; POLK STREET 5 5 PLEASE SEE CONTINUATION SHEET, PAGE 8 B13. Remarks: 5 5 \*B14. Evaluator: Winifred W. Siegel ۳ "Date of Evaluation: March 2001 (This space reserved for official comments.) ë ë

٦ Arch The ' **skille** infon The to a The othe visib Bety DP FN RERT STREET

state

DEP/ CO

Page

'Rec

P3a.

1338 |

has ar

rental

side 0

Street

The C

compl

dark f

própe

reach

the pr

studic

create

The n

faat W

e sha

and C

areas

a "me

Neigi

DPR 523L (1/95) June 14, 2001

_	⋗
_	τ
•	$\mathbf{z}$
	叿
	~
	$\subset$
	7

page 3 of 13
\*Recorded by: Winifred W. Siegel

\*Resource Name: 1338 Filbert Street Cottages

ion 🔲 Update

#### P3a. DESCRIPTION (from Primary Record)

338 Filbert is a complex of four two-story frame buildings ("cottages") originally built as rental units for four families. Cottage A as an attached one-story art studio, added in 1943. The buildings were modified in the 1940's and 1950's to be used as ten antal units. Additions to the rear, made in the 1950's are at the eastern property line of Cottages B and C, and the northern ide of Cottage D. The cottages are built on a rectangular parcel with a frontage of 62.5 feet east/west between Polk and Larkin treets, and a depth of 137.5 feet north/south between Filbert and Greenwich; the parcel begins 100 feet west of Larkin.

he cottages are parallel to each other, with their roofs perpendicular to the (south to north) pronerty line. The first view of the omplex from the street is of the wooden grapestake fence, above which is a thick Australian Tea tree hedge. Above the hedge is ark red foliage, fifteen feet high, from plum trees planted next to the fence in a below-grade garden area. At the eastern end of the roperty's uphill frontage, one can see glimpses of the studio addition's roof and vent; otherwise, only foliage is visible until one eaches the wooden gate near the western property line. At the gate, one can view a brick walkway that extends the full length of ne property, and to the right (east), Cottage A, built at a level five stairs down from the gate, as are all the buildings except the art tudio addition. The fence, the walkways, and the buildings relate to each other in scale, proportion and period feeling, and together reate the ambiance of the complex.

he most immediately visible feature of the first cottage is a south-facing horizontal window (picture, page 1) five feet high and six set wide. It is composed of three panels, each of ten lights, set in wood frames. This window overlooks Cottage A's brick patio and I shade garden. The window wall forms an L with the art studio addition. A view down the walkway shows the fronts of cottages B and C (cottage D cannot be seen from the gate), with front doors opening up to the walkway. Also visible are some of the brick areas adjoining parts of the walkway that serve as outdoor sitting areas for each cottage. The overall impression from the gate is of I mews in a densely planted, but orderly-appearing area of shrubs, trees and hedges.

#### eighborhood Context

- The Block. The 1300 block of Filbert Street has seven multiple-unit brick or stucco apartment buildings (three with Filbert Street addresses, four others on the Polk and Larkin corners). The majority of the block's buildings are Victorian-style structures of two or three flats. A 1911 shingled building of two flats is immediately west of the cottages. The 1906 fire destroyed the buildings on the north side of Filbert, including the two homes on what became the 1338 property. The buildings on the block date from 1910 to circa 1930 except for 1364 Filbert, from 1904, moved after the earthquake to the back of that lot, and 1350A, moved to an area behind a four-story Victorian, and not visible from the street. A one-floor cottage at the sidewalk of 1361 Filbert was built in 1916. Pictures taken from the Larkin Street apartment building on the south side of Filbert and from a Greenwich Street apartment to the north (picture, page 10) show the tops of the cottages as a row of buildings in a park-like setting; this configuration is unique on the block.
- The Neighborhood. The block of Larkin Street uphill from the complex on the east has been rated by the Junior League in their 1963-1968 Survey as an architecturally strong neighborhood (both sides of the block). The Greenwich Street buildings that adjoin and overlook the cottages on the north include a mix of two and three-story buildings similar to the three-and-four story buildings of flats on Filbert; a nine-story high rise on Larkin between Greenwich and Lombard (circa 1920's) can be seen from the property.

# **Architectural Description**

The four cottages are vernacular frame buildings, built in a post-earthquake period when the high demand for housing was met by skilled craftsmen-builders rather than by known architects. It is characterized by rusticity, simplicity, minimal embellishment, informality, modest scale, and sensitivity to the site. The overall appearance references the craftsman style of the early 20<sup>th</sup> century.

The central door of each cottage, and doors added for one-room units, open directly onto the brick walkway so that each has access to a small patio area defined by its front door, the walkway, and plantings and small brick areas on the west side of the walkway. The windows vary from building to building, and include a mix of multiple-paned windows, some with the long dimension vertical and others with the long dimension horizontal. There are several vertical installations of what appear to be used doors (door hardware visible) and one with a door-sized glass pane. The window and door panes are installed in wooden frames painted dark green. Between buildings are six-foot wide paths, some with gates and doors leading to second-floor units.

М.	C833	X		100	2000	W. 30	***	7.	2000	0.00	W. 24	200	100	990	200	- 33	300	30.00	2000		300				888	****	100		8888	****			332	200	000	****	888			(C) (C)
	St	ď			201	40		20		Th.		ندو	Ë	Ý 2 i					<b>61</b>	10			80							250	:D	rir	no	111						200
																							w.										delos	300	2330	***	2000	W. 400		
81	DEI	SÄ	ים	m		14			100	317	•	ÄÄ	m	Ö		M k	3E			1	AI.	***		***							100	DI	28							
		ST.	M.			V:1.	V.	88 s	. / M	w	•		w	. J.	٠.,	٠	٧.	٠.		v									888		· n	N			2000		2000		****	5.7
×				900		200		200			***	2 Y		œ.,	200	<u> </u>				200	***	***		300			400	<b>1000</b>	***	200			900	200	****	978	 9.633	90000	2000	00000
æ		- 1	<b>.</b> 1	П	N I	1		ल हो			188. ·	3 L	. 2 E	= !	C. (	8 66		**		200	833			980	***		1000	20						W.	***			900	***	200
a.	<b>197</b>	"	<b>N</b> .	ы	IV	u	м		w	IIN		3 F	71	_				88.			90.0						***					r e r	O	mi	21					

Page 4 of 13
\*Recorded by: Winifred W. Siegel

\*Resource Name: 1338 Filbert Street Cottages

\*Date: June 2001 

Continuation

□ Update

CI

Pal

**B10** 

Th

er:

[P3a. DESCRIPTION, from Primary Record, continued] [Architectural Description, continued]

Cottage A has a brick stairway leading to a gate to its private front patio and garden area, the whole visible from the entry to the complex. The west-facing wall of the addition that overlooks this patio includes six floor-to-ceiling panels of two-by-nine glassic with two-foot ironwork filigree across the bottom, giving the appearance of French doors. In the rear of Cottage A is a patio addition's notific at the control of the studio addition's notific at the control of the studio addition's notific at the control of the studio addition's notific at the control of the

Cottage D uses the end of the brick walkway as its patio and entry area. It has a first floor doorway leading to a studio apartme and a stairway at the north end of the building leading to the second floor.

• Alterations. Alterations include:

the addition of a 600 square-foot art studio (1943, Cottage A).

the addition of 22" in height and interior reconfiguration to create second story and rear living quarters (1951, probable Building C). Second story windows may have been added in Building C at this time. Building D may also have be altered in 1951: 1979 permit requests describe it as a building of 1000 square feet (the file does not contain the permit).

the addition of a 323-square foot room and bath, window (1953, behind Building B). enlargement of a window (1954, Building A).

installation of brick in patio and walkway areas and development of the landscape with hedges, shrubs, trees (c. 1956)

Changes were made in conformity with the original buildings' materials and aesthetics.

-	$\triangleright$
_	70
•	7
	m
	Z
	D
	$\overline{\mathbf{x}}$

2

ate of Calif	omia	The Resou	rces Ag	ency
		RKS AND		
ONTIN	UATIC	IN SHE	ET	

Primary #	
HRI#	
Trinomial	

ige 5 of 13 ecorded by: Winifred W. Siegel

\*Date: June 2001

Resource Name: 1338 Filbert Street Cottages

**SContinuation** 

□ Update

), SIGNIFICANCE (from Building, Structure, and Object Record)

#### le History

Pre-Earthquake,1894-1905: Peter Mathews, a gardener, milkman and laborer, lived at 1312 Filbert (which became 1338 Filbert) from 1885 to 1905. The Sanborn Map 1899-1900 Updated to 1905, shows the property divided into two lots, each with a house at Filbert Street. William K. Bush, a butcher, also lived at 1312 Filbert from 1897 to 1905. He was the son of John Bush, a boilermaker at the Pacific Iron Works in San Francisco, and Julia E. Bush. William Bush married Mary E. Mathews, Peter Mathews' daughter. The property passed from Peter Mathews to his daughter, and then to William K. Bush.

Post Earthquake: The Bush Cottages. After the fire that burned the north side of the 1300 block of Filbert Street in 1906. William K. Bush requested permits to build the Filbert Street cottages as rental housing. He did not live at the Filbert Street address again. The 1907 permits for the cottages include rough sketches of the intended placement of 20' x 30' frame buildings, 1979 permits state that they were originally constructed in 1907 as a one-story, type 5-N, with basement for one family, with the basement used for storage." 1907 water records show "four families with four basins, baths and water closets," and the 1913-15 Sanborn map shows four buildings in the current alignment. Ownership was maintained in the Mathews-Bush families until 1946, when the property was sold to Marian Hartwell. The permit record has no requests for atterations or additions until 1943, when Marian Hartwell, then a renter, built an addition to cottage A to use as an art studio.

Marian Hartwell's Ownership, 1946-1972. In the 1940's, Marian Hartwell developed the School of Basic Design and Color, using Cottage A as a classroom and the other units to house her students and other renters, some of whom attended the California School of Fine Arts, where she had been a faculty member until 1940. In the 1950's, she added some square footage at the rear, reconfigured the cottages into 10 units and added brick to the walkways and outdoor patio areas and landscaping as it appears today. The cottages continued as rental units for working people and retirees.

1972-Present. In 1972, Marian Hartwell sold the property to Marquis Investors (Robert and Ellen Marquis). Robert Marquis was a San Francisco architect. In 1979, they subdivided it into four condominiums and, beginning in 1985, sold it to investors who continued to make the units available to renters. Between 1988 and 1992, the buildings were resold until, in 1992, all four were owned solely by the present owner, John P. Willis, who has lived in Building A since 1989.

- \* significance of the Association with the Earthquake (Criterion A).
- 3 1906 earthquake and fire destroyed the housing that had been on the property. The need for housing in San Francisco, and the hitectural choices that became available were directly influenced by this defining event in San Francisco history.
- ▶ Significance of the Architecture (Criterion C)

As a reflection of the social conditions. In the first wave of construction after the earthquake emergency, William K. Bush built the four cottages as rental property. Constructing multiple units of a material that could be used for quick construction and building densely on a site were alternatives made appropriate in a period of San Francisco history when many people had lost their homes and were looking for housing. The architecture provided a housing option for recople of moderate means, and has continued that focus throughout its history.

As representative of the builders of the period. The architecture represents the post-earthquake use of anonymous skilled craftsman-builders rather than known architects.

The siting. The cottages are arranged from the front to the back of the property, with their long dimension perpendicular to the south property line. Conventional siting at that time would have set the buildings along the property line at the street. Two other examples of perpendicular-to-the-property line siting remain on Russian Hill: 1135-1139 Green (1909) and 2540-2550 Hyde (1900), but these are architect-designed buildings, larger in scale; the Green Street row is on a cliff and not visible from the street. 1338 is the sole remaining example of buildings in a mews-like configuration from the front to the back of the property. The unconventional siting also allowed placement of four units on a lot with a 62.5 foot frontage.

The court plan. Each cottage opens directly onto a front outdoor "court" area of brick, using the walkway in part. The court Plan is an early development of what would become a hallmark of California architecture that connected the indoors with the outdoors, and related public and private spaces.

PR 523L (1/95) June 14, 2001

\*Required Information

									8						
									N						
									L						

Primary # HRI# Trinomial

Page 6 of 13

\*Resource Name: 1338 Filbert Street Cottages

\*Recorded by: Winifred W. Siegel

\*Date: June 2001

**■**Continuation

□ Update

DE

CI

Pa

В.

Str

CON

1

B10. SIGNIFICANCE (from Building, Structure, and Object Record, continued) (The Significance of the Architecture, continued)

• The aesthetic contribution to the neighborhood. The cottages offer a unique visual presence in the neighborhood, one where the aesthetic pleasure offered by the architecture and the setting of the cottages in their landscape is enhanced by the historic connections and references to the art and architecture interests in the Russian Hill community.

The significance of Marian Hartwell and San Francisco Art History, 1930-1940 (Criterion B)

Marian Hartwell, instructor and then head of the Design Department of the California School of Fine Arts from 1926-1940, was associated with the cottages during 35 years of its 94-year history, first as a renter (1937-1943) and then as the owner (1946-th The story of her life and work provides long-term connections between the cottages, significant periods of San Francisco art his and a distinguished art institution in San Francisco.

Hartwell's Early Years. Hartwell was born September 23, 1891, received a BA in History from Stanford in 1914, and joing CSFA in 1926 to teach Basic Crafts, Historic Design, Beginning and Advanced Design, and Color Theory. These subject at were in the field of the California Decorative Style, popular in the early years of the century, and still a substantial part of the CSFA curriculum in the 1930's. Hartwell's description of the Design Department in the 1939-1940 CSFA Catalog described department's focus as follows:

"The Design Department of the California School of Fine Arts is planned as an integral part of the study of fine arts, particular field is color, form, and line as related to pure Design and the applied arts. Its objective is the enlargement the understanding of the Fine Arts in their application to Interior Decoration and the Industrial Arts, and the preparation of Instructors." One of her courses, Applied Design and Craft, was a course for "students who have reached some understanding of Color and Design, for the application of problems developed in the Design Classes in the various crafts mediums of Batik, Block Printing, Faience decoration, Creation of abstract Architectural decorative motifs in course plaster."

- Hartwell and the WPA Art of the 1930's. The 1930's, when Hartwell was on the CSFA faculty, was the period of great\( \frac{1}{2} \) art, represented in San Francisco by the murals created in Coit Tower, Rincon Annex and the Beach Chalet, most of their Hartwell's colleagues and students at the CSFA. Many of the mural artists of these buildings also appear in the CSFA call of those years. Her picture and a short descriptive paragraph are included in the 1939-1940 CSFA catalog. Hartwell left of CSFA in 1941 in a major staff reduction. When the CSFA again hired faculty after the War, the "Fine Arts Group" was replied to the properties of the CSFA again hired faculty after the War, the "Fine Arts Group" was replied to the collection.
- Hartwell's School of Basic Design and Color (1940's) at the 1338 Filbert Street Cottages. After leaving the CSFA in 1941, Hartwell designed and supervised the building of the studio as an addition to Cottage A while still a renter, and create the School of Basic Design and Color there. By 1946, she had purchased the cottages and was teaching in the studio and housing art students in the other cottages. We have been unable to locate records of the length of time the school operate but we have met a San Francisco artist, Add Bonn, now 90 years old, who came to the school specifically to study with Martwell, and is pictured with her on the school's 1946-1947 brochure. Ms. Bonn continues to exhibit her work, credits Hall with being a decisive influence on her architectural urban landscape paintings, and serves as a living connection with the history of the cottages.
- A Summary of the Significance of Marian Hartwell and the Cottages in San Francisco's Art History. Marian Hartwell provides a connection to an extended period of San Francisco art history through both her life and her work. Her significant lies in her professional work as a teacher, head of a department in a center of art education important to San Francisco the Bay Area, one with a strong presence on Russian Hill. She was a colleague of the artists who created public work the still available to San Francisco residents and visitors, and created a school where the kind of art she practiced and taught could be continued. Her changes in the cottages and development of the garden were done in a way that reflected the principles of the art that she taught.

#### The Relationship between the Criteria Categories

While individual criteria apply to this property, significance is most notable when the interrelationship of the three criteria on the is considered. For example, the earthquake is both an historical event and an influence on the architecture. Marian Hartwell's importance relates to two periods of San Francisco art history, to the influence she had on students, and to the strong design

DPR 523L (1/95) June 14, 2001

\*Required Information

DPp

DEPARTMENT OF PARKS AND RECREATION HRI#	State of California The Resources A	gency Primary#	

Page 7 of 13 Recorded by: Winifred W. Siegel \*Resource Name: 1338 Filbert Street Cottages

\*Date: June 2001

**■**Continuation

□ Update

8, 11. Additional Resource Attributes (from Building, Structure and Object Record)

Strong design of the studio, brickwork, and landscape that provide a rare historic and aesthetic combination on Russian Hill. The combination makes the whole of more value than the contributing parts.

The following list includes specific elements requested under the landmark designation (see plan on page 9):

#### Structures to be preserved;

1907 Cottages: the exterior of the four original footprint cottages, including the 1951 22" addition to the height, and excluding the rear additions (probably made in 1953) to Cottages B, C, D.

The 1943 studio addition to cottage A with entry patio

#### Landscaping to be preserved:

The landscape is an integral part of the site's visual and historic presence, and connects with the professional design interests of Marian Hartwell, who installed it. The primary features that support the scale and proportion of the buildings and create the ambiance of the complex are:

- The grapestake gated fence and the stepped brick wall under it
- The brick pathways and stairways
- The brick patios
- Boxwood hedges throughout
- Two plum trees, southern property line
- Three leptospermum (Australian Tea) trees, trimmed as a hedge over the fence
- The Japanese maple tree, Cottage A courtyard
- Mature magnolia, east property line
- Flowering shrubs, west of the walkway

#### \*B12. REFERENCES (from Building, Structure and Object Record)

#### Directories, Library Resources, Public Documents

San Francisco Directory, selected years from 1874-1953

California School of Fine Arts Catalog and Faculty Directories, 1929-1930, 1931-1932, 1936-1937, 1937-1938, 1939

San Francisco Block Books (various). 1894, 1906

Western Addition Map Book (pages 245-344), Map #411, page 250, Revised 1991

Red Cross Burn Map, 1906

Sanborn Maps, 1899-1900, 1899 Updated to 1905, 1913-1915, 1913-1928 updated to 1950

**Tap Records** 

McEnerney Judgment, March 24, 1911

Sales Ledgers, 1939-1947 (Recorder's Offices)

Parcel Map, 1979, Book 11, Official Records

Grant Deeds (Ledgers, 1980-1990)

Permits (Planning Department Offices)

# Books

Bakalinsky, Adah. Stairway Walks in San Francisco. Berkeley, Wilderness Walks, 1998, p. 25 (mention of 1338 Filbert). Corbett, Michael. Splendid Survivors, San Francisco's Downtown Architectural Heritage. California' Living Books, Foundation for San Francisco's Architectural Heritage, 1979 pp. 9-13

Hughes, Edom Milton. Artists in California 1786-1940, Hughes Publications, San Francisco, 1986. (pp. 202, 297, 298) Jewett, Masha Zakheim. Coit Tower, San Francisco. Volcano Press, San Francisco, 1983.

Kostura, William. Russian Hill: The Summit, 1853-1906. Aerie Publications, San Francisco, 1997.

Olmstead, Roger and T.H. Watkins, Here Today Sponsored by Junior League of San Francisco. Chronicle Books, 1968 (Introduction and Chapter on Russian Hill)

Sexton, Richard. The Cottage Book. Chronicle Books, San Francisco, 1989. Page 45 has two pictures and text for 1338 Filbert.

#### **Oral Histories**

Cravath, Ruth and Dorothy Wagner Puccinelli Cravath. Two San Frencisco Artists and Their Contemporaries 1920-1975. An oral history conducted by Ruth Teiser and Catherine Harroun, 1977. UC Bancroft Library, Regional Oral History Office. Ruth Cravath Wakefield was a well-known sculptor who grew up on Russian Hill. She was a good friend of Hartwell's, founded the Society of Women Artists and had a studio at Filbert and Hyde.

OPR 523L (1/95) June 14, 2001

\*Required Information

lmi	irv	8	*	×	×	×	8	×		8	*	**	8		8		8	×		8		×		
11#			×			×								Š			×		×			×		
				×	*		*	×		×		×		×		×	8		8	×	×			
lπo	ml	al				×			×	2						4	×				***			

State of California — The Resources Agency DEPARTMENT OF PARKS AND RECREATION CONTINUATION SHEET

Page 8 of 13
\*Recorded by: Winifred W. Siegel

\*Resource Name: 1338 Filbert Street Cottages

\*Date: June 2001

**■**Continuation

HI

□ Update

Cravath, Ruth. Oral History Conversation with Ruth Cravath. Smithsonian Institution, Archives of American Art [on Web]. Conducted by Mary McChesney, 9/23/65.

Oldfield, Helen. Otis Oldfield and the San Francisco Art Community, 1920's – 1960's. 1931. Conducted by Michael DuCasse and Ruth Cravath, 1981. UC Bancroft Library. Helen Oldfield was the wife of Otis Oldfield, promit artist and faculty member of the CSFA.

Communications (included as sources of historical information)

Blatchly, Jayne Oldfield (5/30/00, J. Butler). .Knew Hartwell as a friend of her father's (Otis Oldfield, faculty of the CBONN, Add. (7/14/00; 12/00; 3/16/01, W. Siegel). Artist, Member of SF Women Artists, exhibited through the SF All Association at MOMA, deYoung, Legion. Attended Hartwell's School of Basic Design and Color in the 1940 Ms. Bonn knows of another student who came to study with Hartwell, Carmen Stevens, a wood carver, who some years ago.

Doss, Margaret Patterson (4/17/00, W. Siegel). Author of San Francisco at your Feet and neighbor at 1331 Green, Gunderson, Jeff (several, 3/00-3/01, W. Siegel). San Francisco Art Institute Librarian

Hesthal, Edna Dresher Van Nuys (6/3/00, 12/13/00, W. Siegel). Artist. Lived at 1338 as a CSFA student. 6/3/00 Jewett-Zakheim, Masha, author of Colf Tower. (6/28/00, W. Siegel).

Piazzoni-Wood, Mireille (5/30/00, J. Butler). Her father was on the CSFA faculty at the same time as Hartwell. 5/31/ Other

Cutter, Phoebe, The Garden at 1338 Filbert Street," May, 2001 Report by garden historian.

Junior League of San Francisco, Inc. Individual research files on six properties on the 1100-1350 blocks of Filbert Landmarks Preservation Advisory Board, Final Case Report, December 17, 1975, \*San Francisco Art Institute\*, p.\$ Hartwell and other faculty members of the 20's and 30's and describes public art.

George H. Murray, "Say Frank, You Remember," Memoir, January 12, 1952 (page 7 includes a mention of "Billy & butcher shop"). Typed copy given to William Kostura by a Russian Hill resident, John Walsh.

The Guide to Architecture in San Francisco, Peregrine Books, 1976. Lists buildings by Robert Marquis, an ownerd 1338 Filbert Cottages.

School of Basic Design and Color, Fall Term '46-Spring Term'47. Brochure, for the school Marian Hartwell ran at 12 Filbert Street

	ifornia	The Res	urcet Agency	ř
State Of Cer			ources Agency D RECREATION	å
PEPARTME	NIUFF	akks ani	J KEUKEAI:UN	ļ
ANTIN	HIATI	an Cu	EET	٥
CONTIN	IUAIII			Š

Primary # HRI#\_ Trinomial

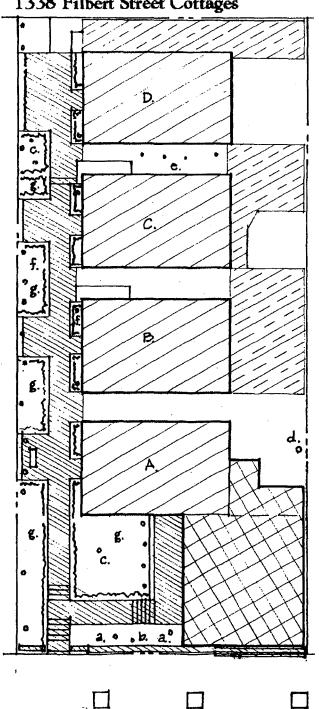
page 9 of 13 \*Recorded by: Winifred W. Siegel

\*Resource Name: 1338 Filbert Street Cottages \*Date: June 2001 **■**Continuation

☐ Update

Plan of the 1338 Filbert Street cottages and features

1338 Filbert Street Cottages



	K	ey	
Features	to b	e Pres	erved:

1. Buildings

Four 1907 Cottages A-D **Bush-Matthews** (Raised 22" in 1951)



1943 Studio Addition Hartwell.

II. Features of landscape and hardscape which contribute to the site's visual and historical significance

Boxwood hedges, shrubs and trees

Brick path/stair

Grape stakes fence, brick wall, Australian Tea hedge

III. Major Contributory **Plants** 

- a. 2 Plum trees
- **b**. 3 Leptospermum
- laevigatum Australian Tea, trimmed as hedge
- c. Japanese Maples
- d. Magnolia
- e. Pittosporum
- f. Boxwood hedges
- throughout
- g. Flowering shrubs

FILBERT STREET

DATE: JULY 12, 2001 CASE NO.: 2001.0232L

PAGE 17

PANDWAKKS ROWKD AO LE: NO MOTION

APPROVED: N/A

**PLANNING COMMISSION VOTE:** 

APPROVED:

PROPOSED LANDMARK NO.: 232

## **APPENDIX 3**

3.A. Introduction

3.B. Table of Permits

3.C. Copies of Permits

#### 3.A. Introduction

The first permits for buildings configured as on the current site at 1338 Filbert were dated 1907 and signed by William K. Bush, owner. The three available 1907 permit requests signed by Bush include rough sketches of the intended placement of each of the buildings for which a permit was being requested (Appendix 3.B. 1, 2, 3). The buildings are described as one-story frame buildings, 20' x 30'. One permit has presumably been lost since 1979 permit requests for all four buildings (A, B, C, D) state that each was "originally constructed in 1907 as a one-story, type 5-N, with basement for one family, with the basement used for storage." 1907 water records show "four families with four basins, baths and water closets," and the 1913-15 Sanborn edition shows four buildings in the current alignment (Appendix 2.B.3.).

#### 3.B. TABLE OF PERMITS for 1338 Filbert Street

PERMIT APPROVAL DATE	APPLICATION NUMBER	INFORMATION (Note: the letters for the buildings may have been applied later and are not always consistent)
9/23/07	12255 (copy, 3.B.1)	Building B. Application for a one-story building. The drawing shows the proposed building, to be 20 x 30', in the middle of the lot. Estimated cost: \$600. Wm. Bush (2224 Greenwich), owner. Architect: "owner." Armstrong Construction.
9/23/07	12256 (copy, 3.B.2.)	Labeled Building C. Same as above. Drawing shows the proposed building near the rear of the property.
9/23/07	12257 (copy, 3.B.3)	Labeled Building D. Same as above. Drawing shows three detached buildings. "D", unshaded, is toward the street.
6/23/43	72240 (copy, 3.B.4)	Marian Hartwell, "Leasee", Permit to Make Additions. Add studio, provide two means of egress. From "residence" to "residence and studio". \$450. "Addition to house: studio workroom, studio for teaching (present accommodations are inadequate). Room to be used for professional work in designing-collaborating with students. Part of work is related to occupational work in veterans hospitals. Light construction, second hand material used." Contractor: Carl Andersen, 49 Etna

DATE: JULY 12, 2001 CASE NO.: 2001.0232L

PAGE 18

LANDMARKS BOARD VOTE: NO ACTION

APPROVED: N/A

**PLANNING COMMISSION VOTE:** 

APPROVED:

PROPOSED LANDMARK NO.: 232

PERMIT APPROVAL DATE	APPLICATION NUMBER	INFORMATION (Note: the letters for the buildings may have been applied later and are not always consistent)
5/19/47	97462	All four buildings, Request for permit for alterations. Miss Marian Hartwell "Foundation, ratproofing, shoring of buildings, misc. \$3500. Use of building: rental housing. Five tenants." Clyde Construction 1944 Union [Owner's authorized agent: not legible]
[10/2/50 canceled 10/9/50]	131640	Permit request canceled [One family to two families Marian Hartwell, Owner, 1338 Filbert Raise building 2 feet to provide 8' ceiling in basement and install studio room and bath on open plans. Ground floor 800 square feet, height 20'. Clyde Construction, 1944 Union]
4/2/51	135782 (copy, 3.B.5.)	[not indicated; appears to be building C] Marian Hartwell. One to two families. To create an additional story. "Raising building 22 inches to obtain ceiling height [assuming 8', as on canceled permit request above]; installation of living quarters." Contractor: Gustave Bystrom, Mill Valley
2/25/53	0153214 (copy, 3.B.6.)	Building B Marian Hartwell, owner. General contractor: owner \$1500. Bedroom to studio-bedroom (one person) "Wreck part of present building- retain plumbing lines. Room with bath and two closets. Slanting roof. One window on west side- remainder of west side an addition to cottage B." One story, no additional story. "addition of 323 sq.ft. floor area to existing building which is 600 sq.ft."
5/7/54	165047 (copy, 3.B.6.a.)	[not indicated; appears to be building A] Marian Hartwell. Is two stories. Enlarge one window on South side of house.
2/7/55	172264	Building C Marian Hartwell Fireplace. "fireplace with screen of same material that projects from wall."Contractor. Edwin Nelson
8/5/71	0399202 (copy, 3.B.7.)	Building A Marian Hartwell (1338 Filbert #2)  "Legalize building per inspection report by Div. Of Apt. & Hotel Inspection." for two apartments and one housekeeping unit. \$4500 2 stories (basement included), 2 families to 3 or 4. "For three units" Supervision of Construction: self. Permit request Includes: electrical report, plumbing, and affidavit from Robert Gallagher that since 1955 there have been "10 apts with kitchens and continuous occupancy at this address."

DATE: JULY 12, 2001 CASE NO.: 2001.0232L

PAGE 19

LANDMARKS BOARD VOTE: NO ACTION

APPROVED: N/A

**PLANNING COMMISSION VOTE:** 

APPROVED:

PROPOSED LANDMARK NO.: 232

PERMIT APPROVAL DATE	APPLICATION NUMBER	INFORMATION (Note: the letters for the buildings may have been applied later and are not always consistent)
8/5/71	0399203 (copy, 3.B.8.)	Building B, Marian Hartwell (1338 Filbert #2)  "Comply to Div. Of Apt. and Hotel Insp. Report — Legalize Building."  \$4500. Permit for three units, legalizing 2 apartments and one housekeeping unit (no additional story in two-story building, including basement)  Supervision of Construction: self; Architect or engineer: "sublet". Includes electrical and plumbing reports, statement from Elaine Hodges, tenant since 1956 ("frequent guest of Miss Cornelia Long (Lung?), tenant." Testifies to 10 apartments, "each with its own kitchen," continuous occupancy; statement from Gallagher as above.
2/9/72	405891 (copy, 3.B.8.a.)	Building C To legalize existing buildings as two units, two stories, two families. Marian Hartwell, owner. [No cost indicated.]
2.8.72	405895 (copy, 3.B.9)	To legalize existing building – as two units. Total of 10 units on property.  Marian Hartwell
8/2/79	7907803 (copy, 3.B.10.)	Building B, Application to install handrail on the outside.  Owner of Record: Marquis Investors, 2040 Green. From attached Description of Property: "Premises contain four separate buildings 1338B is a 2-story, type 5-N without basement2 dwelling units, and one guest room with cooking, one occupancy on 2 floors. The first floor is used for one dwelling unit Building originally constructed in 1907 as a 1-story, type 5-N with basement for 1 family, with basement used for storage. There is a record of a permit to alter this building to its present use 1972. Building covers approximately 1000 sq. ft. of a lot 62.5 x 137.5, zoned R-4. Former zoning was 2n <sup>d</sup> residential. Bldg. Semi-detached. Land assessed at \$20,425; improvements at \$21,350. No off street parking. Attached Waiver of Time Restrictions is signed by Axel Clawson, 1338 D Filbert, Includes electrical and plumbing reports. Violation: "handrails for exterior stairs are missing."
8/8/79	7907862 (copy, 3.B.10.a.)	Building D Marquis, Owner [Axel Clawson, Applicant/Owner signature] Installation of vent on water heater. Description: two-story type 5-N without basement. Two dwelling units. Built 1907 as a one-story type 5-N with basement for one family. Basement storage. Altered in 1972 to present use. 1000 sq. feet. Former zone 2 <sup>nd</sup> residential semi-detached. No off street parking. Needs vent for gas water heater.

DATE: JULY 12, 2001 CASE NO.: 2001.0232L

PAGE 20

LANDMARKS BOARD VOTE: NO ACTION

APPROVED: N/A

PLANNING COMMISSION VOTE:

APPROVED:

**PROPOSED LANDMARK NO.: 232** 

PERMIT APPROVAL DATE	APPLICATION NUMBER	INFORMATION (Note: the letters for the buildings may have been applied later and are not always consistent)
8/24/79	7908205 (copy, 3.B.11.)	Building A Owner: Marquis Investors, 2460 Green. Axel Clawson, applicant. Description of Property [same as 7907803 above]. Bring electrical and plumbing to code. Violations: "Walls in the shower of #1 is [sic] in disrepair. The bathroom in #2 is lacking the required window area and has no substitute approved for exhaust system"
8/20/79	7908206 (copy, 3.B.11.a)	Building C Bring electric and plumbing to code. Axel Clawson, 199 Carl Owner: J. Marquis Investors, 2460 Green. Premises contain 4 separate buildings. C is a two-story, type 5-N with basement. Two dwelling units, one occupant on two floors, First floor is used for one dwelling unit. Built in 1907 [etc. as on 7907803, above]. Needs to take care of electrical and water violation.
8/2/79	7907862	Building D. Install vent on water heater in Unit #10
10/4/89	08918898	James Kunz, agent for John Parker Willis, 3141 (?) Balboa. Installation of new kitchen cabinets and appliances. Lighting tracks, paint, unit #1. 10 dwelling units. JMK Construction.
10/5/89	8918898	Job Card, Building C? Kitchen
9/24/91	9117750	Reroofing, Job Card, roof, Good News Roofing.

DATE: JULY 12, 2001 CASE NO.: 2001.0232L

PAGE 21

LANDMARKS BOARD VOTE: NO ACTION

APPROVED: N/A

**PLANNING COMMISSION VOTE:** 

APPROVED:

PROPOSED LANDMARK NO.: 232

APPENDIX 4: Ownership History and Documents

4.A. History of the Buildings and Owners

4.B.Tables of Owner Documents (1887-1985 and 1985-1982)

4.C. Copies

## 4. A. History of the Buildings and their Owners

 Pre-Earthquake: The History of the Early Owners (1894-1905): Peter Mathews and William K. Bush

In the 1894 Handy Block Book of San Francisco (10), the name Peter Mathews is penned in as owner of the property in Western Addition Block 26, Lot 10 (subsequently 1312 Filbert, and currently 1338 Filbert, Block 524, Lots 31-34).

**Peter Mathews**, listed in selected years from 1877 to 1887 in issues of the *San Francisco City Directory* (2) as gardener, milkman and laborer, lived on the southwest corner of Union and Franklin from 1877-1885 and at 1312 Filbert from 1885 to 1905 (Appendix 4.B.1). Peter Mathews died on December 18, 1906 at the age of 81 (9).

The first available Sanborn map to show the property, designated then as two lots, 1310 and 1312 Filbert, is the 1899-1900 edition (11.b). The earlier 1886-1892 edition does not include the north side of the 1300 block of Filbert Street. Both the 1899, and the 1899-1900 updated to 1905 editions (Appendix 2. B. 1 and 2) show the property divided into two lots, each with a house at Filbert Street, plus a small outbuilding at the northeast corner of the eastern lot.

William K. Bush also lived at 1312 Filbert from 1897 to 1905. Bush was married to Mary E. Mathews, Peter Mathews' daughter.

William K. Bush was the son of John Bush, a boilermaker at the Pacific Iron Works in San Francisco (SF Directory, 1874) and Julia E. Bush. They lived at 1234 Vallejo in 1894. William Bush is listed there in 1880; by 1889, William Bush, Elizabeth Bush, Joseph Bush and Theodore Bush lived at 1716 Hyde with John Bush (2).

In 1897, William Bush was listed for the first time at 1312 Filbert Street. The *Directories* from 1880 through 1909 that listed occupations note that he was a butcher, and he is also listed with Joseph Bush at the Bush Brother's Butcher Shop, 2203 Polk Street, in the 1890 and in certain subsequent *Directories*. A memoir written in the 1950's by George H. Murray (40) about the neighborhood in the late 1890's mentions "Billy Bush's butcher shop around Vallejo and Polk." (By 1920, William K. Bush was listed as "Mech;" the 1924 and 1928 *Directories* list him in "Real Estate," and living at

DATE: JULY 12, 2001 CASE NO.: 2001.0232L

PAGE 22

· · · · · ...

LANDMARKS BOARD VOTE: NO ACTION

APPROVED: N/A
PLANNING COMMISSION VOTE:

APPROVED:

PROPOSED LANDMARK NO.: 232

1238 Third Avenue, and his last listing is at his residence at 1238 Third Avenue, in 1930).

### Summary of Mathews-Bush Ownership Records, 1887-1946

Breviate #10551 shows that in 1887, Peter Mathews gave the property to his daughter, "Mary E. Mathews, of the same place," as a gift (recorded September 8, 1910). On May 25, 1910, Mary E. Bush ("formerly Mary E. Mathews, under which name she acquired the within described property") gave the property to William K. Bush (recorded September 8, 1910, Appendix 4.B.2.). Sales Ledgers 1914-1938 show an August 15, 1911 gift from W. K. Bush to M.E. Bush recorded on March 23, 1931, Appendix 4.B.3. Mary E. Bush died on April 23, 1940 in Humboldt County. Her sons, Bernard J. Bush, W. J. Bush, and C. M. Bush continued to own the property (Appendix 4.B.4 and 5) and to rent it to five tenants until August 10, 1946, when Bernard J. Bush sold it to Marian Hartwell.

## 4.B. TABLE OF DOCUMENTS OF OWNERS (1887-1985)

1338 Filbert: Block 524/10, Western Addition Old Block 26, New Block 524

YEAR	OWNER	SOURCE/NOTES		
1885	Peter Mathews	The following volumes of the San Francisco City Directory (1) show Peter Mathews living at 1312 or 1312A: 1885-1886, 1886, 1887, 1899, 1900, 1905(1312A); he was not listed in 1874 or 1907. (Note: not every SFCD volume was reviewed.)		
July 9, 1887 Breviate #10551 Copy, 4.B.1	From Peter Mathews to Mary E. Mathews "of the same place"	Date of Record September 8, 1910 (gift), Sales in Western Addition, Book 2, Part 1, Vol.1** Two lots, 1 and 2. Deed, Book 438, page 257.		
May 25, 1910 Breviate #10551 Copy, 4.B.2	From Mary E. Bush ("formerly Mary E. Mathews") to William K. Bush "of the same place"	Date of Record September 8, 1910 (consideration \$10). Book 438, page 438. Sales in Western Addition, Book 2, Part 1, Vol.1		
March 14, 1911 Breviate #10712	William K. Bush	McEnemey Judgment. Date of Record March 24, 1911 #23296.		
August 15, 1911 Breviate #16724 Copy 4.B.3	From W. K. Bush to M. E. Bush [William K. Bush and Mary E. Bush, "his wife"]	Recorded March 23, 1931 (gift). Sales ledgers 1914-1938.		
September 21, 1936 Breviate #19461 Copy, 4.B.4	From M. E. Bush to B. J. Bush [Bernard J. Bush]	Recorded May 8, 1940 (grant). Sales Ledgers 1939-1947. Note: Mary E. Bush died on April 23, 1940. In Garberville, CA. She lived with Bernard Bush according to her obituary in the <i>Chronicle</i> , April 27, 1940. Her sons are listed there as W. J., Clarence M. and Bernard J.		

DATE: JULY 12, 2001 CASE NO.: 2001.0232L

**PAGE 23** 

LANDMARKS BOARD VOTE: NO ACTION

APPROVED: N/A

PLANNING COMMISSION VOTE:

APPROVED:

PROPOSED LANDMARK NO.: 232

YEAR	OWNER	SOURCE/NOTES
September 2, 1941 Breviate #19831 Copy, 4.B.5	From W. J. Bush & Wife [?] to B. J. Bush [William J, Bush and Clarence M. Bush to Bernard J. Bush]	Recorded October 30, 1941 (grant). Sales Ledger 1939-1947. Note: W. J. and C.M. are identified as William J. and Clarence M., husband and wife (?), 3805, p. 219.
August 10, 1946	To Marian Hartwell.	Recorded August 10, 1946 (grant). Sales Ledger 1939- 1947. Water department records 7/18/47: 4 2-story studios = 4 families.
January 15, 1972 (date of record)	From Marian Hartwell to Marquis Investors	Book 606, page 298, Sales Ledgers 1967-1979
August 27, 1979		Parcel Map of 1338 Filbert Street, a Condominium, being a Resubdivision of Lot 10 into Lots 31-34, Portion of Assessor's Block No. 524," filed August 27, 1979 in Parcel Map Book 11 at Pages 80 and 81, Official Records.
March 15, 1985 Copy, 4.B.6	Marquis Investors grants to Harold Burk and Pola B. Burk ½ interest, and Victor Szteinbaurn and Betty Szteinbaurn, ½ interest on Lot 010, Block 524	Partnership Grant Deed. Book D801 page 1413, Sales Ledgers 1980-1990
September 23, 1988	Pola Burk, widow (1/4) and Pola Burk, Executrix of the Estate of Harold Burk (1/4)	Condominium Grant Deed, Document E249134, Book E686, page 459
Сору, 4.В.7	and Victor Szteinbaum and Betty Szteinbaum (1/2) to John Paul Willis and Denise Silver, husband and wife	

DATE: JULY 12, 2001 CASE NO.: 2001.0232L

PAGE 24

LANDMARKS BOARD VOTE: NO ACTION

APPROVED: N/A

PLANNING COMMISSION VOTE:

APPROVED:

PROPOSED LANDMARK NO.: 232

### **OWNERSHIP 1985-1992**

LOT	DATE	SALES BOOK, PAGE	SOLD (OR QUITCLAIM) TO:	
31	6/9/87	Sales Book E359, page 946	Szteinbaum, Samuel	
	4/13/88	E571, page 185	Szteinbaum, Victor and Betty ½ Burk, Pola ¼, Burk, Harold, Estate ¼.	
	9/23/88	E686, page 459	Willis, John P. and Silver, Denise, as husband and wife	
	10/27/92	F742, page 179	Willis, John P. (Quitclaim from Silver)	
32	3/15/85	D 801, page 1413	Burk, Harold and Pola ½ Szteinbaum, Victor and Betty ½	
	9/23/88	E686, page 474	Dick, Robert S. and Kathryn E.	
	6/12/91	F395, page 371	Willis, John P. and Silver, Denise, as husband and wife	
	6/12/91	F 395, page 371	Willis, John P. (Quitclaim from Silver)	
00	0.45.05	D004 4442	But the old and Bala 1/	
33	3/15/85	D801, page 1413	Burk, Harold and Pola ½ Szteinbaum, Victor and Betty ½	
	9/23/88	E686, page 489	Willis, John P. and Silver, Denise, as husband and wife	
	10/27/92	F742, page 179	Willis, John P. (Quitclaim from Silver)	
34	3/15/85	D801, page 1413	Burk, Harold and Pola 1/2	
34	0/10/03	boot, page 1710	Szteinbaum, Victor and Betty 1/2	
	9/23/88	E686, page 474	Dick, Robert S. and Kathryn E.	
	6/12/91	F395, page 373	Willis, John and Silver, Denise	
	6/12/91	F395, page 373	Willis, John P. (Quitclaim from Silver)	

DATE: JULY 12, 2001 CASE NO.: 2001,0232L

PAGE 25

LANDMARKS BOARD VOTE: NO ACTION

APPROVED: N/A

**PLANNING COMMISSION VOTE:** 

APPROVED:

**PROPOSED LANDMARK NO.: 232** 

### APPENDIX 5.

Introduction: Marian Hartwell's History

- A. 1939-1940 CSFA Catalog (cover and selected pages) with biography paragraph
- 5.B. Catalog, 1929-1930
- 5.C. 1931-1932, 1936-1939 (pages from 5 CSFA catalogs)

Introduction: Marian Hartwell's History

Hartwell's Early Years

Marian Hartwell was born September 23, 1891, received a BA in History from Stanford in 1914, and joined the CSFA in 1926 to teach Basic Crafts, Historic Design, Beginning and Advanced Design, and Color Theory (Gunderson, 33). Hughes (15) lists her as a "Craftsman, Painter, active in San Francisco in the 20's and 30's as an instructor in the CSFA." In 1927 and 1928, she traveled independently to European art centers and in 1929 presented an account of her trip to the San Francisco Society of Women Artists (22) of which she was a member.

Hartwell and the California Decorative Style (see text, p. 6 for discussion)

Hartwell's picture and a short descriptive paragraph are included in the 1939-1940 CSFA catalog (5.A.). Course descriptions include the following:

"APPLIED DESIGN AND CRAFTS: a course for students who have reached some understanding of Color and Design, for the application of problems developed in the Design Classes in the various crafts mediums of Batik, Block Printing, Faience decoration, Creation of abstract Architectural decorative motifs in course plaster.—Miss Hartwell" (6, 1929-1930, p.24, Appendix 5.B).

DESIGN AND COLOR COMPOSITION: Course 1. Basic form and space composition related to industrial forms and decoration (ceramics, textiles, bookbinding, and furniture). Dark-light and color. Illustrated lectures showing the principles as they are used in the fine and commercial arts."(7, 1936-1937) (Appendix 5.C.p.4.)

By 1941, Hartwell had left the CSFA, as had at least 12 of the 19 faculty members pictured. Because the CSFA was losing students, it reduced the staff. The copy of the 1939-1940 Directory/Catalog that was given to us by Jayne Blatchly, Otis Oldfield's daughter (5), has his hand-written notation on the cover, "End of the 'Fine Arts Fratemity" and, next to the picture of each of those faculty members, a notation about where they had gone. Next to Hartwell's picture, he has written "her school." (5.A.) By the time the CSFA again increased its student population in 1946, the school had

DATE: JULY 12, 2001 CASE NO.: 2001.0232L

**PAGE 26** 

LANDMARKS BOARD VOTE: NO ACTION APPROVED: N/A PLANNING COMMISSION VOTE:

APPROVED:

**PROPOSED LANDMARK NO.: 232** 

become "the West Coast birthplace of Abstract Expressionism" (38) p.5, and the new faculty included not the "Fine Arts Group," but the Abstract Expressionists.

 Hartwell's School of Basic Design and Color (1940's) at the 1338 Filbert Street Cottages

After leaving the CSFA, Hartwell designed and built a studio as an addition to the cottage she rented at 1338 Filbert. By 1946, she had purchased the cottages and had created the School of Basic Design and Color there, teaching in the studio and housing art students in the other cottages (Brochure, Exhibit D). Both Margot Patterson Doss (32) and Edna Dresher VanNuys Hesthal (34), a CSFA student who lived at 1338 Filbert in the late 1930's, confirmed that the cottages were used for housing for students of Hartwell's and the CSFA.

Legalization (1971-1972)

Hartwell made four permit requests to legalize the buildings "per inspection report by the Division of Apartment and Hotel Inspection," probably in preparations for the sale of the property and move to Santa Barbara. Attachments to these permit requests include affidavits that since 1955, "there have been ten apartments with kitchens and continuous occupancy at this address. (An earlier permit, from 1947, had noted five apartments at the 1338 Filbert address.)

• The History after Marian Hartwell, 1972-Present

1972-1985, Robert Marquis. Robert Marquis was a San Francisco architect known for building San Francisco town houses, St. Francis Square, and the JFK Memorial Library in Vallejo (1970). He and his wife Ellen bought the Filbert Street property from Marian Hartwell in 1972, subdivided it into four condominiums (1979), and sold it to investors beginning in 1985, who continued to make the units available to renters.

1985-Present. Between 1988 and 1992, the buildings were resold until, in 1992, all four were owned solely by the present owner. (Appendix 4.A. has a list of these transactions). Three buildings (8 units) were used as rental units until mid-1998; thereafter, as tenants left, they were not replaced. Since 1989, the owner has lived and had his office in Cottage A. In December, 1999, the remaining tenants were given notice to vacate. The last tenant moved out in September 2000. Currently some units are used on a month-to-month basis by family members, friends or acquaintances of the owner.

# 1338 Filbert Street Cottages

Exhibit C-4

Key

Features to be Preserved:

I. Buildings



Four 1907 Cottages A-D Bush-Matthews (Raised 22" in 1951)



1943 Studio Addition Hartwell

II. Features of landscape and hardscape which contribute to the site's visual and historical significance

min

Boxwood hedges, shrubs and trees



Brick path/stair

Grape stakes fence, brick wall, Australian Tea hedge

III. Major Contributory Plants

- a. 2 Plum trees
- b. 3 Leptospermum laevigatum Australian Tea, trimmed as hedge
- c. Japanese Maples
- d. Magnolia
- e. Pittosporum
- f. Boxwood hedges throughout
- g. Flowering shrubs

FILBERT STREET

# Historic Fabric Assessment

# 1338 FILBERT STREET COTTAGES San Francisco, California


August 21, 2006

Prepared by Carey & Co., Inc. Old Engine Co. No. 2 460 Bush Street San Francisco

### Historic Fabric Assessment


# 1338 FILBERT STREET COTTAGES San Francisco, California

August 21, 2006



Prepared for Mr. John Willis 3298 Pierce Street San Francisco, CA 94123

Prepared by Carey & Co., Inc.



CAREY & CO. INC. ARCHITECTURE

# Historic Fabric Assessment

# 1338 FILBERT STREET COTTAGES San Francisco, California

# TABLE OF CONTENTS

Introduction
Evaluation Methodology
BACKGROUND
Summary History
Period of Significance
DESCRIPTION
DESCRIPTION  General Description
Cottage A
Studio (1974) - 1974 - 1974 - 1974 - 1974 - 1974 - 1974 - 1974 - 1974 - 1974 - 1974 - 1974 - 1974 - 1974 - 1974
Studio and a second contract of the second co
Cottage C
. Cottage Dana, and a comparation and the second contract and comparation of the second contract and contract
EVALUATION
Exterior Elements
Exterior Elements
REFERENCES TELLEGISTISSINGS OF THE PROPERTY OF

### INTRODUCTION

Carey & Co. Inc. was commissioned to undertake a physical fabric assessment of five structures located at 1338 Filbert Street. The property has been identified as a San Francisco historic resource. This assessment addresses the four Bush Cottages built in 1907 and the 1943 studio built for the School of Basic Design and Color, as well as site components and landscaping.


Carey & Co. Inc. has prepared the following Physical Fabric Assessment to aid in advising the property owner regarding the appropriate treatment for the historic resources while further developing the property.


Background information, including the Landmark Designation Report, permit history, and as-built drawings, was provided by representatives of the property owner and reviewed prior to commencing the assessment. Field surveys were conducted in February and March 2006, during which both exterior and interior conditions were evaluated for each structure and supplemented by digital photo-documentation. An additional field visit was conducted in August 2006. Stabilization of the structures would aid in arresting continuing deterioration.

Figure 1 (left): Site facing south toward Filbert Street.

Figure 2 (right): Site facing north, cottages at right side of path.

This report identifies the character defining features of the property relative to its historical context, rating the importance of each feature to the historical integrity of the site, and assesses the existing physical condition of each identified feature. A feature may be determined to be in overall poor physical condition, while retaining characteristics that lend to the separate determination of historical significance and integrity. No independent archival research was undertaken by Carey & Co. Inc. Recommendations for treatment or use are not included in this report.





### **EVALUATION METHODOLOGY**

The property was evaluated using a three-tiered historic value rating system coupled with a three-tiered condition rating system. Assessing historic value entails professional judgement with consideration to historic context and meaning, and is primarily informed by historic documentation and on-site observation of physical evidence. No independent historical research was conducted by Carey & Co. Inc. for this report. Historic value ratings are based on the context and period of significance provided in the Landmark Designation Report for 1338 Filbert Street dated June 14, 2001. The historic value ratings are as follows:

**Significant:** The space or component is directly linked to the qualities that make the structure/property historically important. Overall, they make a primary contribution to the property's historic character and interpretation.

**Contributing:** The space or component may not be particularly important as an individual element, but as a group these elements contain sufficient historic character to impact the overall significance and interpretation of the property.

**Non-contributing:** The space or component is not historic, or is historic but has been substantially altered or modified, so as to largely diminish its historic integrity. The character and interpretation of the property are not affected by these elements.

The term *condition*, as used by Carey & Co. Inc., refers only to the physical state of the building materials and features as surveyed and analyzed by a qualified professional. The assessment of an element's condition is based on technical observation of the status of the physical material in reference to issues such as deterioration, structural stability or failure thereof, corrosion, water damage, etcetera.

The condition ratings are as follows:

**Good:** The space or component is intact, functional, and physically sound. Deterioration is limited to minor repairs and cosmetic issues.

Fair: The space or component shows signs of wear and some deterioration. Repairs may include minimal replacement of materials.

**Poor:** The space or component is severely deteriorated or missing. Repairs may require replacement of a majority of original material to restore structural and/or functional integrity.

### BACKGROUND

Development of the property at 1338 Filbert Street, after the 1906 earthquake and fire, began with the erection of four modest wood-frame cottages in 1907, the Bush Cottages. The cottages remained relatively unaltered until the 1940s and 1950s when additions were made to each cottage along the east edge of the property and existing features were altered to accommodate a shift in use. At this time the outdoor spaces were also developed and landscaped.

### **SUMMARY HISTORY**

A brief history of the property is included in this report in order to provide the historical context by which the character defining features were identified and historic values were determined. The following summation consists of a compilation of excerpts from the Landmark Designation Report for 1338 Filbert Street dated June 14, 2001:

"Before the 1906 earthquake and fire, the property at what was later numbered 1338 Filbert Street consisted of two lots owned by a Peter Mathews, each with a house. Mr. Mathews' daughter was married to William Bush, who also lived on the site. After the fire that burned the north side of the 1300 block of Filbert Street in 1906, and the death of Peter Mathews in December, 1906, William Bush requested permits to build the Filbert Street cottages as rental housing. In the post-earthquake disruptions, it was not always possible for burned-out families to rebuild on the same property, but Bush's decision to rebuild there eventually resulted in the property being owned by the same family from 1885 until 1946.

The architecture itself represents the post-earthquake period when the demand for housing was met by anonymous craftsman-builders rather than known architects...The cottages demonstrated the effectiveness of quickly-built, closely-spaced construction as an innovative housing solution in a period of crisis when so many people who had lost their homes were looking for housing." (page 6)

"Marian Hartwell, instructor and then head of the Design Department of the California School of Fine Arts (CSFA) from 1926-1940, was associated with the cottages during 35 years of its 94-year history, first as a renter (1937-1946) and then as the owner (1946-1972). The story of her life and work provides significant connections between the cottages, important periods in San Francisco art history, and San Francisco's most distinguished art institution." (page 6)

"When Hartwell left the CSFA, she opened a school in her studio at the 1338 Filbert Street cottages, the School of Basic Design and Color and continued to teach the principles of the California Decorative style." (page 7)

"What is visible at 1338 Filbert Street is also connected to the work and life of Marian Hartwell. As a renter, in 1943, she designed and had built the studio addition to her apartment, later used for her school. As an owner, in 1946, she housed students attending the school as well as students attending the CSFA in the other cottages; the

**9**)\_

complex was known as an "art place." As a garden designer, she arranged a brick and plant landscaped that reflected her professional expertise in design and color." (page 8)

"In terms of the architecture of the buildings (see Criteria C), Hartwell made alterations that allowed increased occupancy, but did so by extending the facades 22", inserting windows made with older materials, and made interior reconfigurations, thereby retaining the period look and materials of the buildings. (Additions were made to the rear of the buildings, not visible from the street or from the front walkway; these are excluded from the list of features to be preserved):"

[Proposition of the street or the front walkway] (page 8)

"Permit requests between 1947 and 1955 signed by Harrwell outline changes she made to convert the cottages from four to ten units of rental housing. The exterior changes conformed with the building styles of the original buildings, and are visible today." (pages 5 and 6)

### PERIOD OF SIGNIFICANCE

The periods of significance for 1338 Filbert Street, as identified in the 2001 Landmark Designation Report, are 1907 and the 1930s-1940s. These two dates/periods relate to the initial construction of the buildings and the subsequent occupation and alterations of artist Marian Hartwell.

Features identified in this report dating to the periods of significance are typically valued as either significant or contributing. Elements added or altered after the periods of significance are considered non-contributing to the historicity of the property.

Permit reference to extension of facades by 22" does not indicate which cottage received this alteration. The Landmark Designation Report June 14, 2001 states "addition of 22" height and interior reconfiguration to create second story living quarters (1951, probably Cottage C). Carey & Co. asserts in this report that the height addition was actually made to Cottage D based on field observations indicating that the roof ridge of Cottage D is approximately two feet higher than the other three cottages.

### DESCRIPTION

The complex of structures located at 1338 Filbert Street consists of four two-story wood-frame 1907 cottages set parallel to each other with access walkways in between. A variety of rearleast additions have been made to each cottage and some have subsequently been removed. A studio structure projects perpendicularly from the first cottage to the sidewalk of Filbert Street at the east property line. Landscape features include paving, retaining walls, fencing, and vegetation.

### GENERAL DESCRIPTION

The roughly rectangular shaped cottages and studio are of wood-frame construction set upon concrete foundations. Asphalt shingle-clad hipped roofs with shallow overhangs protect the horizontal wood sided walls. Each cottage is comprised of a studio unit at the first floor, consisting of a main living space with small kitchen and bathroom, and a larger living unit at the second floor featuring a variety of living spaces, kitchen and bathroom. Various additions extend the upper units to the rear. The lower units are accessed directly from the main entry path at the front/west facade, while upper units are entered at the south elevation of each cottage by way of paved path/stair or wood stair and porch.

The studio structure is also wood-frame construction, but is a single story under a broad shed roof. It is accessed by a flight of stairs and terraces and is level with the upper units of the cottages. The interior features a large living space and open kitchen and is connected to the first cottage.

The site is characterized by brick paved paths that connect the cottages and studio, brick or concrete terraces and brick edged planters, and grapestake gated fences between cottages. The primary paved path descends a flight of stairs from Filbert Street and runs north along the west facing primary elevations of the cottages. Each lower unit features an enlarged paved area across the primary path from its entry door and the upper units include planters between the cottages and/or rear yard space.

For the purposes of this report the buildings have been identified as illustrated below.

Figure 3: Site plan
- areas identified by
color legend below.

1907 Cottage
Contributing
Additions
Non-contributing
Additions
Landscaped areas
Concrete paying
Brick paying

Prick paying

**0**\_

Œ.

### COTTAGE A

### EXTERIOR

Building upon the common elements mentioned in the general description, Cottage A exhibits more differentiating features and early alterations than the other cottages due to its location and connection to the studio structure. Clad in horizontal wood v-groove siding with corner boards at the west elevation, the walls are punctuated by a variety of window and door types, mostly multi-lite and wood. Noteworthy features include floor-to-ceiling upper story windows at the south facade, lantern-like lighting at the southwest corner, and upper unit entry from the south terrace.

A false beveled drop-siding clad rear addition connects the interiors of Cottage A and the adjacent studio structure. The rear addition exhibits fixed four-over-one wood windows, French doors, and a flat roof.


Related landscaping includes a grapestake fence and gate, a concrete walk and stair between Cottages A and B, and a rear concrete patio accessed from the addition.


### INTERIOR

The upper/primary unit interior is composed of a large open room with modern kitchen and bath at the east/rear. The main room features floor-to-ceiling windows, a fireplace flanked by built-in casework, and a large skylight positioned above the fireplace and around the chimney. General finishes include press board, gypsum board or wood bead board on the walls and ceilings. Flooring is carpet over vinyl tile. Other finishes include track and recessed lighting, wood base, and wood window trim. The rear addition acts as an open passageway between Cottage A and the Studio.

Figure 4 (left): southwest corner of Cottage A.

Figure 5 (right): interior of Cottage A, main room, facing southwest.





Page 6 ■ HISTORIC FABRIC ASSESSMENT

The lower studio unit is roughly half the size of the upper unit with expressed battered and stepped foundation walls and crawlspace access. The unit is composed of a living room, small bathroom and kitchen, and large closet and built-in casework. Some important features of the lower unit are the wood casement windows at the west wall, fixed wood basement/clerestory windows at the south wall, and the utilitarian kitchen with counter dining space. Finishes include press board, wood veneer tile flooring, red concrete bathroom floor, and simple wood trim at openings.

### STUDIO ADDITION

### EXTERIOR

The Studio structure adjoins Cottage A at its southeast corner, bordered to the south by Filbert Street and west by landscaped terraces with both concrete and brick retaining walls. A brick stair with pipe railing ascends from the main walkway up the terraces to access the Studio. The Studio can also be entered from the rear patio shared with Cottage A.


The single-story structure's v-groove horizontal wood sided walls support a large shed roof sloping down to the south. Illuminating the interior are a band of six wood clerestory windows at the north elevation, the edge windows are double-hung for ventilation, and a series of four sets of French doors at the primary/west facade opening onto the front terrace.

Figure 6 (right): west exterior facade of Studio structure.

Figure 7 (left): interior of Studio, facing southwest.

### INTERIOR

The Studio is currently organized as an open floor plan. The ceiling slope and structural columns and beams are exposed. The Studio features a fireplace, small open kitchen and



connecting passageway to Cottage A. Interior finishes include painted gypsum board walls and ceiling, carpet, and modern kitchen fixtures.

### **COTTAGE B**

### EXTERIOR

Wood rustic horizontal drop-siding covers the main walls of Cottage B, while the rear studio addition is clad in *v*-groove horizontal siding. The upper unit of the cottage is accessed by wood stair and porch at the north facade and by concrete stair and walk between Cottages B and C. Distinguishing features of Cottage B include salvaged glazed wood sliding doors installed as fixed windows at the west facade of the upper unit. Also, a separate single room studio addition to the rear is accessed from the rear patio of Cottage A. The flat roof of the rear studio steps up to allow for clerestory windows.


### INTERIOR


Arranged similarly to Cottage A, unique aspects of Cottage B's interior include a woodburning brick fireplace and built-in shelving in the upper unit main room and french doors in the kitchen. Finishes include press board, carpet, simple quarter-round wood trim, and vinyl tile flooring in the lower unit.

The rear studio addition consists of a small room with open kitchen and small bathroom. South-facing clerestory windows and a domed skylight illuminate the space.

Figure 8 (left): southwest corner of Cottage B.

Figure 9 (right): rearleast studio addition to Cottage B.





Page 8 ■ HISTORIC FABRIC ASSESSMENT

**6**\_

### COTTAGE C

### EXTERIOR

Cottage C is distinguishable by its wood rustic drop-siding and wood stair and porch entry at the north facade. Three large windows also differentiate the west facade at the upper unit - two salvaged glazed sliding doors flanking a solid picture window. A small addition with a gable roof projects to the rear, leaving a narrow yard accessible only through Cottage D.

### INTERIOR

A fireplace, built-in casework, and modern kitchens and bathrooms are also features of Cottage C. In addition to these standard elements, Cottage C includes a rear addition for storage. Press board, wood trim, and track lighting are among the upper unit finishes. The lower unit is typical with built-in shelving and carpet.

### COTTAGE D

### EXTERIOR

A continuous band of windows on the west facade at the upper unit and a side addition to the north with a large entry porch and L-shaped stair differentiate Cottage D. Also notable are the angled 1940s boxed eaves with integrated gutter system, which remain




Figure 10 (left): southwest corner of Cottage C.

Figure 11 (right): interior Cottage C, lower unit kitchen, facing north.

Ø.

Œ


**@**\_

6\_

intact on Cottage D. The other three cottages feature the remains of this element, most missing the soffit component exposing the rafter tails and allowing miscellaneous conduit to run higher up the wall. Cottage D also features a higher roof line and wood rustic drop-siding.

### INTERIOR

The typical upper unit with fireplace and built-in shelving has been expanded north in Cottage D to allow for a larger bathroom, closet and storage, as well as a more open floor plan. Access is also provided to the rear yard through French doors. The lower unit also benefits from the north addition with a larger main room, kitchen, and closet. Carpet covers both unit floors and the upper unit features an applied wood tongue-and-groove ceiling.







Figure 12 (top left): southwest corner of Cottage D.

Figure 13 (top right): rearleast yard of Cottage D, facing north.

Figure 14 (bottom left): interior of Cottage D, main room, facing southeast.

Figure 15 (bottom right): interior of Cottage D, lower unit, facing north.





### **EVALUATION**

Carey & Co. Inc. surveyed all exterior and interior spaces to identify and evaluate the character defining features of the property. Character defining features are those elements or concepts that contribute to the property's historic value and interpretation relative to its historic context. The property's periods of significance are 1907 and the 1930s-1940s.

### **EXTERIOR ELEMENTS**

The following elements are common among the 1907 portions of the cottage and studio exteriors unless otherwise noted (see *Location* in side bar). Each element is described, assigned a historic value and condition rating, and most are illustrated. Value and condition ratings listed in the side bar are general for each feature type. Individual circumstances and/or conditions that differ are called out in the narrative.

SCALE/ PROPORTION Location: Cottages Value: Significant Condition: N/A

The two-story detached massing of the original cottage ensemble creates the humanscale and turn-of-the-century vernacular feeling experienced from the exterior landscape areas. This quality is significant to the property's interpretation and retains good integrity, despite the rear additions and the Studio, which do not contribute to this factor. Though Cottage D was raised 22" in 1951, just outside the period of significance, this non-contributing alteration does not equal a significant negative impact to the overall scale and proportion of the site.

REAR ADDITIONS Location: Cottages (excluding Studio) Value: Non-contributing Condition: N/A

All additions to the rear/east of the original 1907 cottage structures, as well as the addition to the north of Cottage D, were constructed outside of the period of significance and are therefore non-contributing elements. This does not include the Studio and lower unit additions to each cottage, which are considered contributing and listed in the Landmark Designation Report.

ROOF FORM Location: Cottages and Studio Value: Significant Condition: Good - Fair A wood-frame hipped roof covers the original portion of each cottage, while additions are topped by flat and shed roofs. The hipped roof form is significant in differentiating the 1907 portions of the cottages from the later additions for identification and interpretation purposes and has been maintained separate from addition roofs. The Studio features a large span shed roof original to its construction and significant to its interpretation.

COMPOSITION
SHINGLES
Location: Cottages
Value: Contributing
Condition: Fair - Poor

Though not physically the original material, building permits identify composition shingling as original to the design. The type of roof cladding currently used is therefore a contributor to the structures' historic character. Most material appears in poor condition and is at the end of its practical lifespan. The south slope of Cottage A seems to have suffered in particular a greater degree of deterioration.

CONCRETE
FOUNDATIONS
Location: Cottages
Value: Contributing
Condition: Fair

The lower units of each cottage express board-formed battered and stepped concrete foundation walls at their interiors. In some cases wood shelving has been integrated into the projecting portions. The incorporation of the foundation walls into the lower unit design and aesthetic is a defining feature. The foundation walls appear sound.

WOOD FRAMING Location: Cottages and Studio perimeter Value: Significant Condition: Fair The cottages and additions are of wood-frame construction including large dimension members such as the floor joists shown below. The quick, vernacular methods of construction are significant to the structures' post-earthquake history. Framing at the foundation and in below-grade areas exhibits some deterioration and moisture problems.

EXTERIOR
WINDOW TRIM
Location: Cottages
Value: Contributing
Condition: Fair


Wood window trim consists of a simple 6" surround with butt joints, slightly projecting sill, and simple apron element. Double-hung windows at the west facades feature more decorative molded aprons. These surrounds are generally in fair, weathered condition. Surrounds of narrower dimension are later alterations and considered non-contributing.


EXTERIOR
DOOR TRIM
Location: Cottages
Value: Contributing
Condition: Fair

The contributing exterior door trim is comprised of a 6" simple wood surround and wood threshold. Where they remain, these elements appear to be in fair condition. Thresholds are worn and those closer to the ground have suffered greater deterioration and moisture damage.

Figure 16 (left): Battered, stepped foundation wall exposed at lower unit interiors.

Figure 17 (right): Wood framing members, view from crawlspace below upper unit.





BOXED EAVES/ GUTTERS Location: Cottages Value: Contributing Condition: Fair The eave and gutter system used by the main portions of the cottages appears to be mid-twentieth century in styling, falling within the property's second period of significance. The eave design consists of angled fascia boards with smooth mitered connections and enclosed soffits. This composition allows the drainage system to be concealed within the eave with downspouts penetrating the assembly where necessary. Cottage D retains this element in its entirely, while Cottages A, B, and C are missing the soffit element. Materials suffer from some moisture damage and general deterioration. More severe deterioration is evident near downspout penetrations requiring Dutchman repair or limited replacement of surrounding material.

WOOD CLADDING
Location: Cottage and
Studio

Studio V

Value: Significant Condition: Fair Horizontal wood siding is common to all the structures on the site, most with corner board details at the west facade only. Two profiles of historic wood siding are used: y-groove and rustic drop siding (cove). All other types of siding are non-contributing.

Rustic Drop: This is the common profile found on the main bodies of Cottages B, C, and D, and likely the original cladding. Infill siding, where openings were closed and Cottage D was raised, was installed in-kind. The wood appears sound except for material located within +/- 12" of the ground or adjacent vegetation. All cladding material is suffering from paint deterioration.

V-groove: This profile appears on the main body of Cottage A and the Studio. It is likely that this siding replaced original drop siding on Cottage A at the time the Studio was constructed. It is generally in fair condition suffering from cosmetic damage, i.e. peeling or deteriorating paint. The wood appears sound except for material located within +/- 12" of the ground or adjacent vegetation.

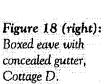
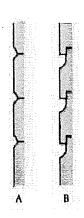


Figure 19 (left): Siding types - A: v-groove, B: rustic drop siding.





WOOD WINDOWS: CASEMENT Location: Cottages Value: Significant Condition: Fair - Poor Wood casement windows flank the lower unit entry door at each cottage. Each casement features a narrow frame and is divided horizontally into three stacked lites. These windows have reached a critical state of deterioration. Their fragile construction has made them susceptible to moisture damage and abuse. Several are unable to close tightly and are missing glass. Paint degradation is affecting all windows.

Cottage A casements: Damage is primarily at lower rail joints requiring Dutchman or epoxy repairs.

Cottage B casements: Fair condition requiring some repair.

Cottage C casements: Window north of door requires some repair, south window has been damaged beyond repair.

Cottage D casements: Damage is primarily at lower rail joints requiring Dutchman or epoxy repairs.

WOOD WINDOWS: DOUBLE-HUNG Location: Cottages A, B, & C Value: Contributing Condition: Fair

Double-hung wood windows are featured on all four cottages at various locations. They are typically one-over-one with shaped stops at the upper sash. The wood and glazed members of these windows appear in fair condition suffering from some weathering. Operability is an issue - some windows have been fixed closed and those that are operable need sash cord or hardware repairs. Paint is also degrading.

Contributing double-hung windows include:


Cottage A: (2) at upper unit west facade

Cottage B: (2) at lower unit south facade, (1) at upper unit south facade and (1) at upper unit north facade

Cottage C: (1) at lower unit south facade, (1) at upper unit north facade

Figure 20 (left): Divided wood casement.

Figure 21 (right): One-over-one wood double-hung.



WOOD WINDOWS: FIXED Location: Cottages A & D Value: Contributing Condition: Fair Fixed wood windows occur on three of the cottages in varying locations and configurations. These windows are wood frame with divided lites and range in size from modest to floor-to-ceiling. Some deterioration is evident at fixed windows located on the main cottage elevations and specifically at muntins. The clerestory windows at Cottage A's lower unit have suffered greater deterioration due to adjacent vegetation, but remain repairable.

Contributing fixed windows include:

Cottage A: (3) clerestories at lower unit south facade, (3) floor-to-ceiling windows at upper unit south facade

Cottage D: (4) consecutive windows at upper unit west facade, glazing has been painted

WOOD WINDOWS: SALVAGED DOORS Location: Cottages B & C Value: Significant Condition: Fair During the mid-century alterations salvaged glazed sliding doors, fixed in place, were installed in upper unit west facades of Cottages B and C. These are wood frame multi-lite doors with their original handle hardware. They provide near floor-to-ceiling glazing. Exterior trim at these doors consist of simple 6" plus wood surrounds with either mitered or butt joints and no sills. These doors appear to be in fair condition exhibiting some signs of weather deterioration and diminishing paint. Glazing is intact.

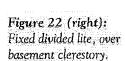




Figure 23 (right): Salvaged door installed fixed at upper unit.





**(**-

(\_\_

WOOD DOORS: STACKED GLAZING Location: Cottages A & C Value: Significant Condition: Fair Glazed single doors provide the primary entry to both upper and lower units. Several of these doors exhibit narrow frames with glazing divided by horizontal muntins into five stacked lites. Of these doors the entry doors to the lower units of Cottages A & C are significant. The wood frames and dividing members appear in fair condition, although some repair is needed near bases. Both doors are operable. The condition of the glazing varies, some panes are broken or missing. These doors match the lower unit casement windows in character and age.

Wood Doors: FRENCH Location: Studio Value: Significant Condition: Good - Fair French doors are prevalent through out the property on both cottages and additions. Most are non-contributing. The Studio, however, features a series of four tall narrow French doors - each leaf divided into 18 lites. These doors share continuous trim and are separated by mullions. Only one of the doors retains intact hardware and serves as the primary entrance to the Studio. These four pairs of doors are considered significant. The wood frames and dividing members of the doors appear in fair condition. All doors are operable. The condition of the glazing varies, some lower panes are missing.




Figure 24 (left): Single wood door with vertically stacked glazing.

Figure 25 (right): Series of tall, narrow french doors set in a row at the Studio west facade.


WOOD DOORS:
DIVIDED GLAZING
Location: Cottages
Value: Non-contributing
Condition: Good - Fair

Another single door type in both upper and lower units is slightly wider with multilite glazing (number of lites varies). These doors are non-contributing as they were installed a various times all likely after the periods of significance. The wood frames and dividing members of these doors appear in fair condition. All doors are operable. The condition of the glazing varies, some panes are broken or missing.

Wood Doors: Solid Location: Cottages Value: Not-contributing Condition: Good - Fair Solid flush exterior doors are non-contributing, but in functional and operable condition.

WOOD PORCH & ACCESS STAIR Location: Cottage C Value: Contributing Condition: Poor

Only two of the cottages retain early wood stair configurations and covered entry porches. Wood risers and treads ascend from brick landings at the north facades of Cottages B and C. The porches at the upper unit entry doors consist of wood landings and wood posts supporting small shed roofs. They also feature simple wood railings with square balusters. Wood skirts enclose the area under each stairway. The stair at Cottage C appears of earlier construction than Cottage B, exhibiting less replacement material. This stair is potentially a contributing element. The stair, landing floor, and skirting at Cottage C are in critical condition having suffered much abuse over the years. The railings and roof appear in fair condition with a few missing balusters. A majority of the stair at Cottage B has been reconstructed after the period of significance and is therefore non-contributing.






Figure 26 (left): Single divided-lite door.

Figure 27 (right): Covered wood entry porch and stair at Cottage C.

0

0

### **SKYLIGHTS**

Location: Cottage A, Cottage B (addition) Value: Non-contributing Condition: Fair Skylights were added to Cottage A and incorporated in the studio addition to Cottage B during the mid-century modifications, just outside of the property's period of significance. Therefore, skylights are considered non-contributing features. Glazing appears intact, however water penetration is evidenced by interior staining of ceiling material surrounding the openings.

### LIGHTING

Location: Cottages and Studio

Value: Non-contributing Condition: Fair

Three types of exterior lighting can be found on the property: corner mounted way-finding garden lamps, wall mounted early industrial entry porch fixtures, and wall mounted plastic fixtures. The metal industrial style porch lamps at Cottages B & C may border the period of significance and appear in fair condition. All other lighting is non-contributing.

### UTILITY ELEMENTS

Location: Cottages and

Studio

Value: Non-contributing

Condition: Fair

Exterior building mounted utility elements such as conduit, wiring, and plumbing lines and fixtures are non-contributing.




Figure 28: Wall mounted industrial entry porch light.

### INTERIOR ELEMENTS

The following elements are common among the cottage and studio interiors unless otherwise noted (see *Location* in side bar). Each element is described, assigned a historic value and condition rating, and most are illustrated. Value and condition ratings listed in the side bar are general for each feature type. Individual circumstances and/or conditions that differ are called out in the narrative.

FLOORING Location: all Value: Non-contributing Condition: Fair - Poor

Layers of carpet and vinyl tiling are non-contributing. Wood finish flooring underneath these materials was not visible and requires further destructive investigation to verify its existence and condition. Original or early wood flooring would be considered a significant interior feature.

WALL & CEILING FINISHES Location: all Value: Non-contributing Condition: Fair - Poor

Interior surfaces are either press board, gypsum board, or wood bead board in a few locations (Cottage A). These materials are non-contributing. However, the substrate should be investigated further to determine its historical value and condition.

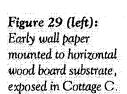



Figure 30 (right): Bead board mounted to substrate, exposed in Cottage A.





# INTERIOR WINDOW

TRIM

Location: Cottages Value: Contributing Condition: Fair

Contributing interior wood window trim is limited to surrounds four inches or more in width and of butt joint construction. This trim is most often found at the wood double-hung windows in upper units. All wood trim seems to be in fair condition.

# Interior Doors

Location: all

Value: Non-contributing

Condition: Fair

There are no original interior doors. Most are mid-century or later alterations. These doors are typically solid or hollow core with modern hardware. They are noncontributing elements and appear to be in fair condition.

# INTERIOR DOOR TRIM Location: Cottages

Value:

>4" - contributing

<4" - non-contributing Condition: Fair

Interior wood trim around doors at the perimeter walls are contributing if four inches. or more in width with simple profile. However most interior door trim appears to be of the narrow modern variety and considered non-contributing elements. Trim, in general, is in fair condition.

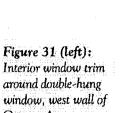




Figure 32 (right): Interior doors and trim at Cottage B.

Figure 31 (left):

Cottage A.





FIREPLACE Location: all Value: Non-contributing Condition: Fair The upper unit main room of each cottage, as well as the Studio, features a brick veneer fireplace with elevated hearth. Concealed metal flues penetrate the roof and terminate with metal caps. These fireplaces appear to be functional and intact requiring only cosmetic repair.

CASEWORK
Location: Cottages
lower units only
Value: Contributing
Condition: Fair


Built-in casework is only common to the lower units of the cottages. This includes wood shelving integrated with the battered foundation walls, and kitchen cabinet and counter elements. These elements are in fair condition in each lower unit. All casework at upper units appears to be non-contributing.

LIGHTING
Location: all
Value: Non-contributing
Condition: Good

Interior lighting is primarily ceiling mounted or track lighting. A majority are fairly recent fixtures. None are contributors to the property's character.

Figure 33 (left): Typical fireplace.

Figure 34 (right): Built-in shelving and trim at lower unit, Cottage C.



KITCHEN & BATH

FIXTURES
Location: all

PLUMBING

Value: Non-contributing Condition: Good - Fair

Most kitchens and bathrooms have been updated over the years. There are no original or contributing common fixtures.

Mechanical, Electrical, &

Location: all Value: Non-contributing

Condition: Fair

Interior systems have all been upgraded over time. There are no early wiring, piping, or conditioning systems. Existing elements are all non-contributing.




Figure 35: Existing kitchen, upper unit of Cottage D.

**(**\_\_

### REFERENCES

### BACKGROUND

Landmark Designation Report, Proposed Landmark No. 232, Case No. 2001.0232L. San Francisco: June 14, 2001.

### TECHNICAL

- Howard, Hugh. How Old Is This House? New York: Farrar, Straus and Giroux, 1989.
- McAlester, Virginia and Lee McAlester. A Field Guide to American Houses. New York: Alfred A. Knopf, 1986.
- Myers, John H. Preservation Brief 9: The Repair of Historic Wood Windows. Washington D.C.: National Park Service, 1981.
- Nelson, Lee H. Preservation Brief 17: Architectural Character Identifying the Visual Aspects of Historic Buildings as an Aid to Preserving Their Character. Washington D.C: National Park Service, 1988.
- New York Landmarks Conservancy. Repairing Old and Historic Windows: A Manual for Architects and Homeowners. Washington, D.C.: The Preservation Press, National Trust for Historic Preservation, 1992.
- Weaver, Martin E. Conserving Buildings. New York: John Wiley & Sons, Inc., 1993.
- Weeks, Kay D. and David W. Look. Preservation Brief 10: Exterior Paint Problems on Historic Woodwork. Washington D.C.: National Park Service, 1982.

### Filbert Cottages – Door and Window Survey San Francisco, California 15 February 2008

### INTRODUCTION AND METHODOLOGY

At the request of Buttrick Wong Architects, Architectural Resources Group was asked to conduct a survey of the doors and windows at the structures at 1338 Filbert Street. ARG visited the site on February 4, 2008 to conduct the survey using as-built drawings provided by Buttrick Wong Architects. The goal of the survey was two-fold: to assess whether a door or window is historic and of those that are judged to be historic, to evaluate whether the door or window is repairable. Historic value was assessed through on-site evaluation of the building elements; no additional historic research was performed as part of this report. Doors and windows were considered to be historic if they appeared to have been installed during the periods of significance identified in the 2001 Landmark Designation Report: 1907, when the cottages were constructed; and the 1930s-1940s, when the structures were occupied and altered by artist Marian Hartwell.

As part of the survey, the basic condition of the doors and windows were recorded for reference purposes. The condition categories include the following:

- Good: The component is physically sound, requiring only cosmetic repair.
- Fair: The component is somewhat deteriorated, requiring only minimal replacement of materials and cosmetic repair.
- Poor: The component is severely deteriorated or missing, requiring replacement in kind.

Each door or window was then placed in a treatment category, based on the condition and whether or not the component is historic. The treatment categories are as follows:

- Repair: The component is historic, and it should be repaired as part of the proposed work.
- Replace in kind: The component is historic, but it is too deteriorated to be repaired in a cost effective manner. The door or window should be replaced to match the historic design.
- Not historic: The component is not historic and may be repaired or replaced at the discretion of the design team.

The type, condition, treatment category and any additional notes about each door and window are included in the spreadsheets that follow.

### CONCLUSION

Most of the windows at the Filbert Cottages are historic and should be maintained after being repaired to working order. Several of the historic windows are in a severe state of deterioration or are missing; these windows should be replaced to match the historic design. Many of the

ARCHITECTURAL RESOURCES GROUP Architects, Planners & Conservators, Inc.

### Filbert Cottages – Door and Window Survey San Francisco, California 15 February 2008

doors are not historic, but the few doors that are historic should be repaired and maintained. Only one historic door is in such poor condition that it merits replacement in kind.

### **REFERENCES**

Carey & Co. Inc. "Historic Fabric Assessment: 1338 Filbert Street Cottages." San Francisco: 21 August 2006.

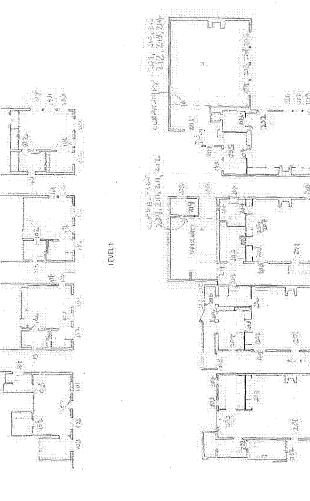
San Francisco Landmark Designation Report, 1338 Filbert Cottages, 14 June 2001.

Cottage	Number	Door Type	Historic?	Condition	Treatment Category	Notes
Α	101	1x5 French door	Υ	Poor	Replace in kind	3 broken panes and bottom rail
A	102	Solid-core door	N	Good	N/A - not historic	
A	201	2x5 French doors (pair)	N	Fair / Poor	N/A - not historic	1 broken pane, rotted wood
Α	202	2x5 French door	N	Fair	N/A - not historic	Deterioration at sill
Α	203	Solid-core door	N	Fair	N/A - not historic	
Α	204	Solid-core door	N	Fair	N/A - not historic	
Α	205	2x5 French door	N	Fair / Poor	N/A - not historic	
Α	206	2x9 French doors (pair)	Υ	Fair / Poor	Repair	1 broken pane, deteriorated bottom rail
Α	207	2x9 French doors (pair)	Y	Fair	Repair	
Α	208	2x9 French doors (pair)	Υ	Fair	Repair	2 panes missing, 1 pane cracked
Α	209	2x9 French doors (pair)	Y	Fair	Repair	1 cracked pane
В	101	Solid-core door	N	Fair	N/A - not historic	Replace to match 101 at A and C
В	102	Hollow-core door	N	Fair / Good	N/A - not historic	
В	201	Solid-core door	N	Fair / Good	N/A - not historic	
В	202	2x4 French doors (pair)	Υ	Fair	Repair	1 missing pane
В	203	Hollow-core door	N	Good	N/A - not historic	
В	204	Flush door	N	Good	N/A - not historic	
В	205	Plywood door	N	Fair / Good	N/A - not historic	
В	206	Solid-core door	N	Fair / Good	N/A - not historic	
В	207	Solid-core doors (pair)	N	Fair / Good	N/A - not historic	V 1 1 1 1 1 1 1 1 1 1 1 1 1 1 1 1 1 1 1
В	208	2x5 French doors (pair)	N	Fair / Good	N/A - not historic	
В	209	Hollow-core door	N	Fair / Poor	N/A - not historic	
С	101	1x5 French door	Υ	Fair	Repair	2 missing panes and mullion
С	102	Solid-core door	N	Good	N/A - not historic	
C	201	1x4 French door	Υ	Fair	Repair	2 broken panes
С	202	Plywood doors (pair)	N	Fair	N/A - not historic	
С	203	Paneled wood door with	N	Fair	N/A - not historic	Missing knob hardware
		glazing 2x5 French door		Fair	N/A - not historic	41
C	204	2x3 French door	N N	Fair	N/A - not historic	1 broken pane
C	205		N N	Fair	N/A - not historic	
C	206	Hollow-core door with panel veneer	N	rair	N/A - not historic	
D	101	2x4 French door	Y	Fair	Repair	2 broken panes and deteriorated bottom rail
D	102	Paneled wood door	Υ	Good	Repair	
D	103	Paneled wood door	Υ	Good	Repair	
D	201	2x5 French door	Y	Fair	Repair	3 broken panes and damage at hinges
D	202	Paneled wood door	Y	Good	Repair	
D	203	2x4 French doors (pair)	Υ	Fair?	Repair	Condition may be found to be worse under coating at bottom rails
D	204	Hollow-core doors (3-part)	N	Fair	N/A - not historic	

<sup>13</sup> Repair 1 Replace in kind 23 N/A - Not Historic

Cottage	Number	Sash Type	Historic?	Condition	Treatment Category	Notes
Α	101	1x3 casement (pair)	Y	Fair	Repair	Deteriorated bottom rail
Α	102	1x3 casement (pair)	Y	Poor	Replace in kind	
Α	103	1-lite transom	Y	Fair	Repair	Deteriorated bottom rail
Α	104	3-lite fixed	Y	Fair / Poor	Repair	Deteriorated bottom rail
Α	105	3-lite fixed	Y	Fair / Poor	Repair	Deteriorated bottom rail
Α	106	3-lite fixed	Y	Poor	Replace in kind	Deteriorated bottom rail
Α	201	1/1 double-hung	Y	Fair	Repair	
Α	202	1/1 double-hung	Υ	Fair	Repair	
Α	203	1x3 casement (pair)	Y	Fair	Repair	2 broken panes
Α	204	4/1 fixed bungalow style	N	Fair / Good	N/A - Not Historic	
Α	205	4/1 fixed bungalow style	N	Fair / Good	N/A - Not Historic	1 pane broken
A	206	2x5 fixed	Y	Fair / Good	Repair	
A	207	2x5 fixed	Υ	Fair / Good	Repair	
Α	208	2x5 fixed	Y	Fair / Good	Repair	
Α	209	2/2 double-hung clerestory	Y	Fair / Good	Repair	
Α	210	2x2 fixed clerestory	Y	Fair / Good	Repair	
Α	211	2x2 fixed clerestory	Y	Fair / Good	Repair	
Α	212	2x2 fixed clerestory	Υ	Fair / Good	Repair	
Α	213	2x2 fixed clerestory	Y	Fair / Good		
A	214	2/2 double-hung clerestory	Y	Fair / Good		
В	101	1x3 casement (pair)	Y	Fair / Poor	Repair	
В	102	1x3 casement (pair)	Y	Fair	Repair	Deteriorated bottom rail
В	103	1-lite awning	Y	Poor	Replace in kind	Missing bottom rail and pane
В	104	1/1 double-hung	Y	Fair	Repair	Deteriorated bottom rail
В	105	1/1 double-hung	Y	Fair	Repair	Deteriorated bottom rail
В	201	4x5 fixed (salvaged door)	Y	Fair	Repair	Deteriorated bottom rail
В	202	4x5 fixed (salvaged door)	Y	Fair	Repair	Deteriorated bottom rail
В	203	1/1 double-hung	Y	Fair / Good	Repair	
В	204	Hopper	Y	Missing	Replace in kind	Missing sash
В	205	1/1 double-hung	N	Poor / Fair	N/A - Not Historic	Replace to match 104 and 105
В	206	1/1 double-hung	Y	Good	Repair	Covered by wall finish on both sides
В	207	1x3 casement (pair)	Y	Fair	Repair	Deteriorated bottom rail
В	208	1x3 hopper	N	Fair	N/A - Not Historic	
В	209	3-lite fixed clerestory	N	Fair	N/A - Not Historic	
В	210	3-lite fixed clerestory	N	Fair	N/A - Not Historic	
В	211	3-lite fixed clerestory	N	Fair	N/A - Not Historic	
В	212	3-lite fixed clerestory	N	Fair	N/A - Not Historic	
$-\frac{1}{c}$	101	1x3 casement (pair)	Y	Poor	Replace in kind	
C	102	1x3 casement (pair)	Y	Роог	Replace in kind	
C	103	1-lite awning	Y	Fair	Repair	
<del>c</del>	104	1/1 double-hung	Ÿ	Fair	Repair	Deteriorated bottom rail
č	105	1/1 double-hung	Ÿ	Fair	Repair	Deteriorated bottom rail
c	201	3x5 fixed (salvaged door)	Y	Fair / Poor	Repair	Deteriorated bottom rail
C	202	1-lite fixed	N	Fair	Replace in kind	Replace with salvaged sash to match 201 and 203
С	203	3x5 fixed (salvaged door)	Y	Fair / Poor	Repair	Deteriorated bottom rail (may require replacement in kind)
С	204	1/1 double-hung	Y	Fair	Repair	
С	205	Sliding window	N	Fair	N/A - Not Historic	Deteriorated bottom rail
C	206	2x4 fixed	ΥΥ	Good / Fair		
С	207	3x3 fixed	N		N/A - Not Historic	
С	208	1-lite casements (pair)	N	Fair	N/A - Not Historic	1 broken pane
С	209	Hopper	Y	Poor	Replace in kind	Missing sash
D	101	1x3 casement (pair)	Y	Fair	Repair	
D	102	1x3 casement (pair)	Υ	Fair	Repair	
D	103	1x3 casement (pair)	Υ	Fair / Poor	Replace in kind	**
Q	104	3-lite awning	Υ	Good	Repair	
D	201	3x3 fixed (4-part)	Y	Fair	Repair	2 panes replaced with louvers
D	202	1/1 double-hung	N	Fair / Good	N/A - Not Historic	
D	203	1x3 casement	Y	Fair	Repair	Deteriorated bottom rail
		1x3 casement	Υ	Fair	Repair	<del></del>

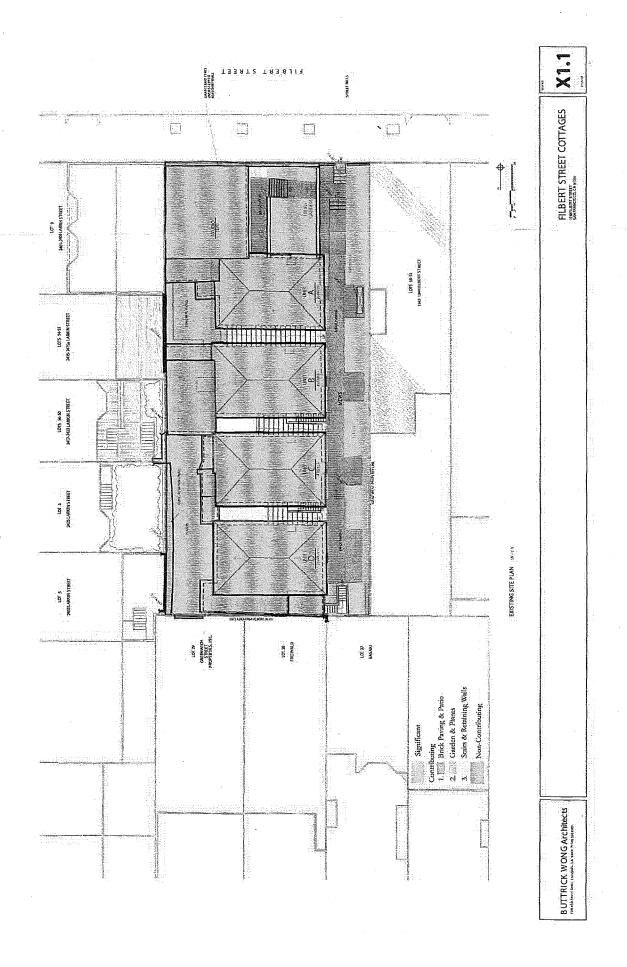
<sup>37</sup> Repair 9 Replace in kind 12 N/A - Not Historic



Triangle A. Contrade P. Contra

LEVELZ

ENERGYFIACE



# MEMORANDUM

DATE	January 14, 2009	PROJECT NO.	08207
TO	Buttrick Wong Architects	PROJECT NAME .	Filbert Cottages
OF	1144 65th Street Unit E Emeryville, CA 94608	FROM	Shannon Ferguson, Architectural Historian Michael Tornabene, Designer
CC	File	VIA	Email

# REGARDING: ROOF AND CHIMNEY REHABILITATION AT THE FILBERT COTTAGES

This memorandum will address the proposed roof and chimney rehabilitation treatment for the Filbert Cottages (1338 Filbert Street), as well as provide additional detail for review specifically regarding the Secretary of the Interior's Standards for Rehabilitation, Standards 4 and 6. Page & Turnbull has been retained to assess the available treatment options, as well as provide recommendation to the appropriate roof cladding. At the request of Buttrick Wong Architects, Page & Turnbull conducted a site visit on December 16, 2008, to analyze the historic integrity of the roof assembly, as well as assess alterations to the roof during the structures' periods of significance. This memo provides a summary of our review.

SECTION 1 – CONTEXT: This section provides the context for Page & Turnbull's review, including an abbreviated history of the Filbert Cottages as well as a description of the components and construction of the roof assemblies.

The cottages are situated on Block 524, Lots 31, 32, 33, and 34 in the Russian Hill neighborhood of San Francisco (Figure 1). The four original cottages were built in 1907 in a row running north and south. A later addition, called the studio, was added to the foremost cottage (Cottage A, closest to the street) in 1943 (Figures 3-4). Later additions were made to the rear of three of the cottages, probably in 1953. The property also contained a landscaped garden. The exterior of the four original footprint cottages, except for the additions added to the rear of the three cottages, the studio, and certain landscaping features were determined to be a San Francisco Landmark by the San Francisco Board of Supervisors in 2003. The cottages were determined to meet National Register of Historic Places Criterion A, for their association with the aftermath of the 1906 Earthquake and Fire and the post-emergency housing needs of the time, and for their association with important periods in San Francisco art history. The cottages were found to meet Criterion B for their association with the life of Marian Harwell, a faculty member of the California School of Fine Arts (now the San Francisco Art Institute). Lastly, the cottages were found to meet Criterion C for embodying distinctive characteristics of vernacular post-earthquake period architecture (wood frame, rusticity, simplicity, informality); the cottages also feature unique siting, a court plan, and Craftsman-period references. The landscape was also found to represent a distinguishable entity under Criterion C. As stated in the Landmark Designation report, the cottages' periods of significance are 1907 and 1930s-1972.

Cottages A, B, C and D are each capped by a hipped roof with boxed eaves (Figure 5). The roof assemblies consist of common rafters with purlins with hip rafters and a ridge board. Wood shingles, six to eight inches in width, are fastened directly to the purlins with a

double overlap. No sheathing or diaphragm appears to exist, as the shingles are visible and exposed on the underside of the roof. The wood shingles are covered with two layers of roofing material consisting of layers of asphalt shingles and tar. Roof drainage consists of box gutters. A layer of metal, likely a previously installed gutter, covers the perimeter of the roof. The Studio has a shed roof with common rafters. The roof is covered in lengths of asphalt paper (Figure 6). Both the Cottages and Studio have a round metal flue to provide exhaust for interior fireplaces.

SECTION 2 - VISUAL OBSERVATIONS: This section of the report describes conditions observed during our site visit on December 16, 2008.

Samples of the roofing materials were taken in three areas: (1) back of Cottage A; (2) joint of Cottage A and Studio; and (3) ridge of Cottage C (Figures 1-2, 7-8). The following observations were noted at each location:

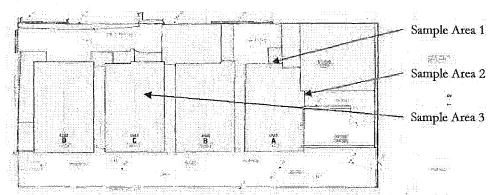


Figure 1. Filbert Cottages existing site plan (Buttrick Wong Architects, 2008).

### Sample Area 1:

Three layers of roof cladding are visible in this location. Visible layers, starting with earliest material applied to the extant roof framing, include:

- Wood Shingle and Metal Flashing: The earliest layer of roof cladding
  consists of redwood shingles that vary in width between 6 and 8 inches,
  with an exposure of approximately 10 inches. A painted sheet metal surface
  is fastened to the top surface of the shingles and continues into the existing
  gutter.
- Red Asphalt Shingle and Tar: Two distinct layers of red asphalt tiles are
  applied to the surface of the wood shingles. The two distinct roof cladding
  campaigns are differentiated by a layer of tar applied to the surface of the
  first asphalt shingle layer.
- Black Asphalt Shingle: A single layer of overlapping black asphalt shingles forms the most recent roof cladding applied.

2

# Sample Area 2:

All layers of roof cladding at Sample Area 2 were consistent with those noted at Sample Area 1. These layers consist of black asphalt on top, followed by a double layer of red asphalt shingles, tar, a single layer of red asphalt shingles, and finally the wood shingles. The order of the roofing layers should be consistent with sample area 1 and 3.

# Sample Area 3:

Three layers of roof cladding are visible in this location. Visible layers, starting with earliest material applied to the extant roof framing, include:

- Wood Shingle: The earliest layer of roof cladding consists of redwood shingles that vary in width between 6 and 8 inches (the exposure was unknown at this location). No sheet metal was visible at this sample area.
- Red Asphalt Paper and Tar: Two distinct layers of red asphalt rolled paper are applied to the surface of the wood shingles. The two distinct roof cladding campaigns are differentiated by a layer of tar applied to the surface of the first asphalt paper layer.
- Black Asphalt Shingle: A single layer of rolled black-asphalt sheathing forms the surface material.

Asphalt shingles on Cottages B and D appear to have been recently installed and are in fair condition, and thus no investigative demolition was undertaken at these roofs (Figure 2). Asphalt shingles on Cottages A and C are in poor condition with many shingles broken and missing, exposing the different layers of roofing material.




Figure 2. Detail of layers of roofing material at Sample Area 1. Note wood shingles on bottom, followed by metal flashing, red asphalt, tar, another layer of red asphalt and finally black asphalt.

SECTION 3 – DISCUSSION: This section is intended to review some of the factors in determining the appropriate solution for repairing the cottage roofs, including proper treatment of a Landmark building under the Secretary of the Interior's Standards for Rehabilitation.

The Secretary of the Interior's Standards for Rehabilitation (the Standards) are the benchmark by which Federal agencies and many local government bodies evaluate rehabilitative work on historic properties. The Standards are a useful analytic tool for understanding and describing the potential impacts of substantial changes to historic resources. Compliance with the Standards does not determine whether a project would cause a substantial adverse change in the significance of an historic resource. Rather, projects that comply with the Standards benefit from a regulatory presumption that they would have a less-than-significant adverse impact on an historic resource. Projects that do not comply with the Standards may or may not cause a substantial adverse change in the significance of an historic resource.

According to Secretary's Standards 4 and 6, respectively, "Changes to a property that have acquired historic significance in their own right will be retained and preserved," and "deteriorated historic features will be repaired rather than replaced. Where the severity of deterioration requires replacement of a distinctive feature, the new feature will match the old in design, color, texture, and, where possible, materials. Replacement of missing features will be substantiated by documentary and physical evidence."

The Landmark Designation report for the Filbert Cottages establishes the periods of significance as 1907 and 1930s-1972. Historically significant features and materials from the first period of significance (1907) include the wooden shingles found on the roofs of the cottages. The boxed eaves and asphalt and tar roofing materials are historically significant features and materials from the second period of significance (1930s-1972).

In addition, the Filbert Cottages can be compared to the "earthquake shacks" constructed as immediate housing for a population that was left homeless after the 1906 Earthquake and Fire. Like the Filbert Cottages, earthquake shacks were built in rows in a vernacular style with wood roof rafters and purlins covered with wood shingles and round metal flues for chimneys approximately 10" in diameter (Figures 9-11). Based on this documentary evidence, it would be appropriate to repair or replace in kind the wood roof rafters, shingles and round metal flues dating from the first period of significance.

Because the boxed eaves and asphalt and tar roofing materials from the second period of significance represent changes to the property that have acquired historic significance in their own right, it would also be appropriate to repair or replace these materials in kind.

SECTION 4 – RECOMMENDATION: This section provides guidance on how to proceed with determining the appropriate roof rehabilitation of the subject property.

As discussed in the Context section of this report, the Landmark Designation outlines two distinct periods of significance for the subject property. As such, two alternative treatments are available for the rehabilitation of the roof cladding and one alternative treatment for the chimney that are historically accurate and representative of the cottage's period of

significance. These options are:

Rehabilitation with Wood Shingles (Typical to the Original Period of Significance, 1907): In-kind reinstallation of shingle cladding would constitute a minor alteration under the San Francisco Planning Code, and does not have an impact on the integrity of the historic resource. Page & Turnbull recommends installation of shingles matching the oldest extant layer in finish, dimension, and surface treatment. Shingles characteristic to the earliest period of the cottage's construction are ¼ inch redwood, 6-8 inches wide, with a rough finish; further analysis would be necessary to determine exact exposure depth. New wood shingles should consist of fire retardant treated Class A assemblies in accordance with CBC Section 1505.6.

Rehabilitation with Asphalt Shingle (Typical to the Second Period of Significance, 1930s-1972): Red asphalt shingles, likely installed by Marian Harwell, would also be an appropriate replacement roof cladding representative of the second period of significance. New asphalt shingles should be designed to match the historic red asphalt in size, color, and installation pattern. Further analysis would be necessary to determine exact exposure depth and surface color. While red asphalt shingles are an appropriate roof cladding, they are not required. Black asphalt shingles would also be an appropriate roof cladding.

Rehabilitation with Round Metal Flue (Typical of Both Periods of Significance) a Metalbestos (or equal) flue-pipe style, 10" diameter, with a stainless finish would be appropriate.

Regardless of the cladding material chosen, the boxed eaves should be repaired or replaced in-kind. These eaves represent the historic condition, existing both at the original construction period and during the second period of significance.

Both roof and chimney treatments appear to be consistent with the Secretary of the Interior's Standards for Rehabilitation, and as such would not affect the landmark status of the Filbert Cottages.

SECTION 5 – PHOTOGRAPHS: This section includes photographs of the Filbert Cottages by Page & Turnbull, December 16, 2008, unless otherwise noted.




Figure 3: View of the primary (west) facades of the cottages and south façade of Cottage A. Note boxed eaves.




Figure 4. View of the primary (west) façade of the studio.




Figure 5. Detail of cottage roofs. Note the round metal flues on the cottages.




Figure 6. Detail of Studio roof. Note the round metal flue in the background.

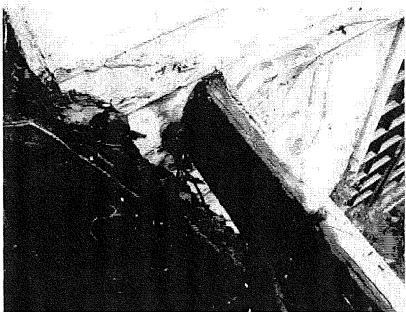


Figure 7. Location of Sample 2 at the joint of Cottage A and Studio.



Figure 8. Location of Sample 3 at the ridge of Cottage C. Sample area is circled in red.




Figure 9. Row of shacks on First Street, 1934. Note shack at left with hipped roof clad in wood shingles (San Francisco History Center, San Francisco Public Library).




Figure 10. Earthquake shack, 1906. Note exposed rafter tails, wood shingles and round flue (San Francisco History Center, San Francisco Public Library).



Figure 11. Richmond district refugee camp, 1906. Note roof construction consisting of rafters and purlins (San Francisco History Center, San Francisco Public Library).

# MEMORANDUM

DATE	April 28, 2009	PROJECT NO.	08207
TO	Buttrick Wong Architects	PROJECT NAME	Filbert Cottages
OF	1144 65th Street Unit E	FROM	Michael Tornabene
	Emeryville, CA 94608		Ben Marcus
CC	File; Ruth Todd	VIA	E-mail

### REGARDING: BRICK PAVING OF 1338 FILBERT ST.

This memorandum was prepared by Page & Turnbull at the request of Buttrick Wong Architects to address the treatment of brick paving at the Filbert Street Cottages (1338 Filbert Street).

Currently unoccupied, the Filbert Cottages are being rehabilitated by Buttrick Wong as residential units. To facilitate parking, a below grade parking structure is planned which require excavating under the existing structures. The construction of the parking structure and rehabilitation of the houses will disrupt the site's landscaping, including character defining brick pavement and steps, features deemed significant in the property's 2001 Landmark Designation Report.

Buttrick Wong has requested that Page & Turnbull evaluate means of preserving the brick pavement in place during construction, and specify procedures for selective removal and reinstallation of the historic bricks where necessary. Page & Turnbull conducted site visits on December 16th, 2008, and March 12th, 2009, to analyze the integrity of the brick paving and review viable alternatives for its preservation.

The following memorandum summarizes the pavement's historic context and significance, describes its current conditions, evaluates options for in-situ protection and selective removal, and makes recommendations for its conservation and post-construction restoration.

### Context and Site Description

Located in San Francisco's Russian Hill neighborhood, 1338 Filbert Street consists of four cottages in a row built in 1907. Known as "earthquake cottages," the structures were built to provide housing after the 1906 earthquake. A later addition, called the studio, was added to the foremost cottage (Cottage A, closest to the street) in 1943. The brick pavement consists of a walkway that extends the length of the west half of the site. Four small projecting patios connect the entry of each cottage to the walkway; on the opposite side of the walkway are larger patios for each cottage. Brick steps and an elevated brick patio are located in front of the studio.

The Landmark Designation Report for the property establishes the periods of significance as 1907 and 1930s-1972. The landscape of the first period of significance is unknown, and no documentation of it has been found to date. The current landscape features, which are listed in the report as "brick pathways, stairs and patios" appear to date from the second period of significance (1930s-1972) and are established as significant because of their association with Marian Hartwell, an artist and former resident.





Figure 1: View looking south of the brick path and 1907 cottages, at left.

### Visual Observations

The following construction details and conditions of the brick pavement were observed on December 16<sup>th</sup>, 2008, and March 12<sup>th</sup>, 2009:

- The pavement is constructed with common bricks of varying sizes. At least three different sizes of brick were noted.
- Some bricks exhibited a stamp with the letters "C H" (Figure 2).
- All bricks sit upon a compacted sandy soil bed (no evidence of concrete setting bed or slab was found except at the stairs and patio adjacent to the studio) (Figure 3).
- All pavers are set in a "stacked" coursing pattern. Garden plots are bordered by raised brick planters (figure 4).
- Grout was used in all joints between the brick units
- Grout joints are typically ¼ in. or less in the central walkway. Areas of brick patios adjacent to garden plots have joints of varying width.
- Hard concrete (Portland cement) parge coverings were added at some heavily trafficked areas, such as some stairs and patios. At these locations, the original bricks may also have been removed and replaced or reinstalled.
- There is approximately 1122 s.f. of brick paving, broken down into the following areas:
  - 1. Walkway: 545 s.f.
  - 2. Projecting patios adjacent to garden plots in front of cottages A, B, & C: 148 s.f.
  - 3. Patio of cottage D: 209 s.f.
  - 4. Patio of Studio: 135 s.f. (Figure 5)
  - 5. Path and Stair to Studio: 85 s.f.
- Deterioration conditions include:
  - Biological growth including algae, moss and higher plants
  - Cracked, spalled and missing masonry units
  - Cracked, eroded and missing mortar joints
  - General soiling of the brick surface



Figu<mark>re 2:</mark> Stamped brick




Figure 3: Bedding is a soil/sand mixture



Figure 4: Walkway showing "stacked" coursing and raised brick planter

<sup>&</sup>lt;sup>1</sup> Preliminary research revealed that "CH" may not be a manufacturer's stamp, but that bricks used in the construction of City Hall were stamped "CH." For information on stamped bricks see "California Bricks," <a href="http://calbricks.netfirms.com/brick.ch.html">http://calbricks.netfirms.com/brick.ch.html</a>

### **Proposed Treatment Options**

The Landmark Designation Report establishes the brick paving as a character-defining feature of the property and landscape. As such, the paving must be retained to comply with the guidelines established by *The Secretary of the Interior's Standards for Rehabilitation* (the Standards). Two primary treatment options are viable for the conservation of the extant brick paving. The choice of option is based directly upon the proposed construction activity at or around the paved area. The options are outlined below.

#### Retain in Place:

Retention of portions of the pathways and patio (Figure 5) in situ is possible and would be a preferable preservation option. However, because of the adjacent subterranean site work proposed, significant protection must be installed to mitigate potential damage and allow for full restoration. To adequately protect all masonry, the following layers should be installed above the bricks during construction:




Figure 5: Garden in between of Cottage A and Studio (lower right). The garden will be reconfigured, and the adjacent steps and walkway will most likely have to be removed and reinstalled.

- One layer of plastic sheathing
- One layer of 1-2 inch thick polyethylene foam
- One layer of 1 in, plywood over flat surfaces, with at least 4 in. extending past of all masonry surfaces
- 2x4 wood blocking at both sides of raised brick garden plot enclosures. Cover with plywood
  cut to fit and secure to wood blocking with screws.
- If heavy construction equipment is to be used, add one layer of 4 ft. by 8 ft. Trench Plate® (if no construction or heavy lifting equipment is expected on or adjacent to the existing masonry path-of-travel, a second layer of 1 in. plywood can be substituted for the Trench Plate®)

# Remove and Re-install:

Proposed subterranean site-work at the south eastern portion of the site is likely to damage the brick steps and pathway in that area. In addition, the garden in the courtyard between Cottage A and the Studio (Figure 5) will be removed and replaced in a somewhat different configuration due to the need to add a carlift for access to the garage.

Due to the potential for damage to the historic fabric, a viable treatment option in this area is the removal, salvage, and re-installation of the brick. The loose construction of the historic pavement on a soil/sand bedding would allow for retention of a high percentage of the existing masonry (retention of at least 95% of the individual brick units is anticipated). Masonry units would be removed and salvaged where possible, with new masonry installed to match the historic upon reinstallation where necessary.

# Recommendations

Page & Turnbull recommends preserving the pavement in place where possible using the protective measures outlined above. In areas directly affected by the garage construction, the bricks should be removed and reinstalled. To accomplish this, comprehensive documentation of the brick pavement throughout the site is necessary. The following section outlines procedures for preliminary vegetation removal (necessary for accurate documentation), documentation, brick removal mock-ups, proper storage, and brick reinstallation.

Vegetation Removal

Currently, the historic brick paving is overgrown with plants, moss and algae which obscure the individual pavers making accurate documentation difficult. Prior to beginning any survey, the pathways and adjacent garden plot areas should be completely cleared of plants. Plant removal should be accomplished without damage to the historic bricks, using hand tools only. Surface dirt, algae, and moss should be removed with a stiff, natural bristle brush. NOTE: chemical biocides, weed killers, or other chemicals should not be used during plant removal.

# Documentation of Brick Walkway, Garden Enclosures, Steps and Patio

Accurate documentation is critical to reproducing the existing configuration and appearance of the brick pavement following rehabilitation of the cottages. Documentation must be completed before any demolition or construction work on the site or structures is undertaken. Once the site has been cleared of plants, detailed measured drawings of the brick paver walkways and terraces should be completed.

The survey of the pavement should be performed by personnel trained in producing measured drawings and photogrammetry, and must include the following:

- An overall plan showing the layout and design of the brick walkways, garden enclosures, stairs and terraces, and their relationship to structures, retaining walls, and other features within the site.
- A minimum of three (3) detail plans or high resolution photogrammetric images, keyed to the overall plan, which divide the brick pavement into sections (by brick type and location, for example) in order to document the configuration of individual bricks in greater detail. Detail drawings or photographs should depict each brick, including steps and garden plot enclosures (low walls formed of vertically laid bricks). Information including typical brick size and joint width should be recorded and photographic representation of each brick type in a particular area keyed to the detail sheets.
- Rectified photogrammetric recording of raised features such as stairs, terraces, and garden plot enclosures.

# Brick Removal Mock-ups

Following documentation, the historic brick pavers which will be directly affected by the construction of the parking garage should be properly removed and stored, with their location noted on drawings. Mock-ups of brick removal and cleaning techniques should be tested on a small area of the pavement before full removal is undertaken. The following are recommended mock-ups for removal and cleaning.

# Mock-up 1: Removal in Sections

- Cut the pavement into 2 foot by 2 foot square sections. Make cuts ONLY through mortar
  joints. Do not cut through brick units.
- 2. Label section and mark location on corresponding drawings.
- 3. Dig a small trench approximately one foot down on either side of the sectioned pavement.
- 4. Insert shovels underneath pavement section and remove section.
- Remove bricks from one location (i.e. Patios, steps, etc.) at a time. Do not mix different brick types or sizes on a single palette unless they are removed from the same area.
- Stack brick sections on a wooden or plastic palette (palette bottom should be covered with layers of polyethylene plastic sheet to separate bricks from wood, as rising water, wood rot, and chemically treated wood can stain the masonry).
- Protect stacked bricks from elements if they are to remain at the site or be exposed to moisture.

### Mock-up 2: Piecemeal Removal

- Define area of bricks to be removed based on location of proposed construction/excavation activities (i.e. 5 square feet of walkway, steps, 10 square feet of patio, etc.).
- Remove bricks from one location (i.e. Patios, steps, etc.) at a time, taking care to clean and store bricks by brick type and size. Do not mix different brick types or sizes on a single palette unless they are removed from the same area.
- Pry loose bricks up from the soil bedding using hand tools only to reduce the potential for damage.
- 4. Remove all loose mortar by hand using a chisel. Tenacious mortar should be removed by chipping only the mortar portion away with a small brick hammer, or with a hammer and sharp masonry chisel. A hand held short stroke pneumatic hammer and chisel may be also be used, though care must be taken not to chip or otherwise damage the brick units. Further testing of mortar removal techniques should be conducted to establish the gentlest and most efficient mortar removal process.
- Clean bricks of dust and surface soiling using a natural bristle brush and potable water. To preserve the historic appearance and "patina" of the bricks, no wire bristle brushes or chemical cleaners should be used for cleaning.
- 6. See steps 6 and 7 above.

#### Reinstallation

Reinstallation of the bricks should take place during the landscaping phase of the project after major construction has been completed. Due to the age of the historic bricks and the desire to preserve their historic appearance, a combination of installation techniques should be used which adequately supports new pavement while protecting the historic masonry units. The following are recommendations for bedding the reinstalled walkway, ensuring proper drainage, rebuilding the steps, and selecting an appropriate grout for joints.

# Bedding and Joints

Brick paving can be classified by two basic systems; flexible and rigid. Flexible brick pavements usually consist of mortarless brick paving over a sand setting bed and an aggregate base. Rigid brick pavements generally consist of mortared brick paving over a concrete slab. The extant historic pavement is a unique "combination system," with mortared joints over a compacted soil bedding.

Page & Turnbull recommends reproducing as closely as possible the existing appearance of the pavement in order to retain the status of a character defining feature. This includes reproducing the existing configuration and mortar joints. Because the existing historic walkway is installed on soil alone, the removed bricks should be reinstalled in a manner similar to the historic paving. However, adequate compaction and grading of the soil, combined with appropriate bedding materials such as compacted aggregate base rock and leveling sand will ensure proper drainage. In addition, a soft mortar will retain the current appearance of the joints, yet remain permeable. The following are recommended products and procedures for preparing the base layer and reinstalling the paving bricks.

- Lay out the guidelines of walkways and steps based on historic configuration of bricks, recorded in previously completed documentation. Historic configuration includes asymmetries such as slightly rotated configuration of the overall paving in relation to buildings, variable joint sizes, etc. Such variations help to retain the historic character of the paving and avoid an overly "restored" look.
- 2. Dig out the soil to leave room for adequate bedding material. Bedding should include 6-8 inches of compacted aggregate base rock and two inches of bedding sand (total of 8-10 inches). Once subgrade has been excavated, compact the bottom using a mechanical compactor to avoid future settling or heaving of the pavement.

- Install a 6-8 Inch base layer of compacted aggregate base rock. Aggregate base rock is a dense, graded blend of coarse and fine aggregate which when properly placed and compacted provides a stable base
- Cover base rock layer with landscaping fabric. Lay the fabric on top of the tamped gravel.
   Overlap the sheets about 2 inches. Then spread, smooth, and tamp a two inch layer of sand.
- 5. Dampen sand and draw a straightedge across the sand to smooth it out. Screed the sand, give the surface a slight crown so that water will run off easily. A slope of 1/8 to 1/4 inch per foot is recommended for pavement and stair treads.<sup>2</sup>
- Use a level to check for proper slope and to make sure the bricks are all at the same height. Lay
  out bricks taking care to match the "stacked" coursing of the historic pavement.
- 7. Joint should be filled with a dry, lime based mortar mix rather than plain sand. This will provide a durable surface that matches the historic joint appearance, but allows water to permeate reducing potential ponding on the walkway surface. Sweep dry mortar mix into the joints, remove excess mortar, and sprinkle the surface gently with water until the mix is wet. Repeat the sprinkling process twice at 15-minute intervals to ensure adequate water in the mortar. The mortar will harden within a few hours. Over the following days, dampen the surface once again. The concrete will bond with the sand to form a hard joint.

#### Grout Type

Mortar should conform to ASTM C 270 Specification for Mortar for Unit Masonry. For historic brick paving, a soft mortar is recommended which will reduce potential damage to the brick units from thermal expansion, preferential deterioration and weathering, and cracking. A Type 'O' mortar is recommended consisting of the following component proportions:

- 1 part portland cement;
- 2 parts hydrated lime or lime putty;
- 9 parts washed sand, with color chosen to match the existing historic mortar.

The thickness of the mortar joints should be ¼ inch to match the joint spacing of the existing historic walkway. Joints in the garden patio areas can vary within an average of ¼ inch.

### Stairs

Brick steps should be supported by a concrete base. Deflections or settlement of the support must be minimized to avoid cracking in the brickwork. Figure 5 shows a typical concrete support system for steps. Brick should be adequately bonded to the support or restrained around its perimeter to avoid loosening of units. Mortar is usually used to bond the brick to the concrete. This paving system is very effective when proper materials and installation are used. Dowels or ties into the mortar joints are not necessary since the mortar provides adequate bond. Since the paving assembly is supported on its own footing, an isolation joint should be used between the pavement and steps.

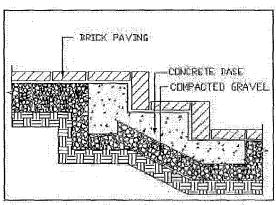


Figure 6: Typical construction of brick stairs, showing concrete base and aggregate base layer

<sup>&</sup>lt;sup>2</sup> Brick Institute of America (BIA). Technical Notes 29 - Brick in Landscape Architecture - Pedestrian Applications, July 1994. http://www.gobrick.com/BIA/technotes/t29.htm. Accessed March 18th, 2009.

#### Garden Plot Enclosures

Raised brick garden plot enclosures were constructed using bricks laid end-to-end, with the narrow face of the brick mortared to the underlying paver. Where protection in situ is possible, garden plot enclosures should be surrounded by 2 x 4 inch wood blocking at both sides and covered with plywood cut to fit and secured to the wood. Where garden plot enclosures must be removed, especially at the southern portion of the site, accurate reconstruction is necessary. Reconstruction is a simple procedure involving laying a thin band of new mortar bedding at the edge of the underlying pavers, laying bricks end-to-end (narrow face down, leaving ½ to 3/8 inch joints between the bricks), and grouting joints using the mixture specified in the previous "Grout Type" section. Bedding joints should be tooled to avoid excess mortar on the surface of the adjacent pavers.


### Conclusion

In addition to providing expertise in preservation matters, Page & Tumbull was asked to consider issues of sustainability such as increasing the drainage capacity of the pavement system through compacted aggregate base rock and the addition of water permeable joints. We agree that a base layer that increases permeability is an improved approach, and have included recommendations for such a system within the "Bedding and Joints" section. Regarding material for joints, we have recommended that new joint material resemble the existing joint system, which is a hard, likely Portland cement-based mortar. To increase porosity, we have suggested a soft, high sand-content, lime-based mortar that is brushed into joints in dry form, and sets up in place with water. The increased porosity and softness of this mortar should increase water percolation, while retaining the historic appearance of the joints.

The brick pavers at 1338 Filbert Street are a character defining feature listed in the properties' Landmark Designation Report and should be documented, protected and conserved during the planned rehabilitation of the cottages. Where possible, the pavers should be retained in situ and adequately protected. Where construction and excavation will interfere directly with the paving, careful removal, storage, and reinstallation using historically appropriate grouts should be carried out to ensure the preservation of these significant features.

STATE OF THE PARTY 

PAGE & TURNBULL
Architecture - Historic Preservation - Urban Planning
San Francisco - Sacramento - Los Angeles - www.page-turnbull.com



Istoric Resource Evaluation Final Draft Filbert Street Cottages 1338 Filbert Street San Francisco, California

22 July 2009

Prepared for Buttrick Wong Architects Emeryville, CA

Prepared by
PAGE & TURNBULL, INC.
724 Pine Street, San Francisco, California 94108
415.362.5154 / www.page-turnbull.com

# TABLE OF CONTENTS

I,	INTRODUCTION	2
II.	SUMMARY OF DETERMINATION	2
III.	CURRENT HISTORIC STATUS	3
	National Register of Historic Places  California Register of Historical Resources  San Francisco City Landmarks  Other Studies	3 3
IV.	EXISTING CONDITIONS	4
V.	HISTORIC CONTEXT	5
	Development of Russian Hill	5
VI.	EVALUATION	8
	San Francisco Landmark Designation Report (July 12, 2001)	0
VII.	PROJECT SPECIFIC IMPACTS1	2
	Proposed Project	3 5 6 4 94
VII	LCONCLUSION2	5
IX.	REFERENCES CITED2	6
Χ.	PHOTOGRAPHS	7
XI.	APPENDICES	0
AI,	A. Architectural Drawings, Buttrick Wong Architects, June 5, 2009	30 30 30 30

### I. INTRODUCTION

This Historic Resource Evaluation (HRE) has been prepared at the request of Buttrick Wong Architects for proposed alterations to the Filbert Street Cottages, also known as the Bush Cottages, at 1338 Filbert Street, San Francisco, California. The cottages are situated on Block 524, Lots 31, 32, 33, and 34 in the Russian Hill neighborhood of San Francisco (see Figure 1, site plan). The four original cottages were built in 1907 in a row running north and south. A later addition, called the studio, was added to the foremost cottage (Cottage A, closest to the street) in 1943. Later additions were made to the rear of three of the cottages, probably in 1953. The property also contained a landscaped garden. The exterior of the four original footprint cottages, except for the additions added to the rear of the three cottages, the studio, and certain landscaping features, were determined to be a San Francisco Landmark by the San Francisco Board of Supervisors in 2003 and are therefore considered historic resources for the purposes of review under the California Environmental Quality Act (CEQA).

The current owner of the Filbert Street Cottages proposes to add a three story addition behind the cottages and to construct a subterranean parking garage with a car lift. The exterior of the cottages and studio would be repaired or restored.

This report provides a description and historical context for the cottages, a review of a historic fabric assessment performed by Carey & Co. (August 21, 2006), a review of the door and window survey prepared by ARG (February 15, 2008), and an evaluation of the proposed project under the provisions of CEQA and the Secretary of the Interior Standards for the Rehabilitation of Historic Properties (Secretary's Standards). The project evaluation is based upon design documents dated June 5, 2009, prepared by Buttrick Wong Architects (Appendix A).

# II. SUMMARY OF DETERMINATION

The Filbert Street Cottages are designated as San Francisco Landmark #232, and are significant for their association with the aftermath of the 1906 Earthquake and Fire, their association with the life of Marian Hartwell, a faculty member of the California School of Fine Arts (now the San Francisco Art Institute), and as an example of vernacular post-earthquake period architecture with unique siting and court plan. Further discussion of the historical significance of the cottages can be found in the Landmark Designation Report, dated July 12, 2001 (Appendix B).

Page & Turnbull did not independently assess the historic significance of the Filbert Street Cottages, but has relied on the Board of Supervisors ordinance and the Landmark Designation Report for determination of significance of the cottages. As a San Francisco Landmark, the property is automatically eligible for inclusion in the California Register of Historic Resources. The cottages are therefore a historic resource under CEQA.

Page & Turnbull has been working with the project team to improve the treatment of the historic cottages and studio, and has reviewed several iterations of the proposed design. The project analysis in this report is based on the most recent design (design documents dated June 5, 2009), which appears to comply with the Secretary of the Interior's Standards for Rehabilitation and does not appear to have an impact on historic resources under CEQA.

# III. CURRENT HISTORIC STATUS

The following section examines the national, state, and local historical ratings currently assigned to the Filbert Street Cottages:

# National Register of Historic Places

The National Register of Historic Places (National Register) is the nation's most comprehensive inventory of historic resources. The National Register is administered by the National Park Service and includes buildings, structures, sites, objects, and districts that possess historic, architectural, engineering, archaeological, or cultural significance at the national, state, or local level.

The Filbert Street Cottages are not currently listed in the National Register of Historic Places, and do not appear to have been evaluated for potential eligibility.

# California Register of Historical Resources

The California Register of Historical Resources (California Register) is an inventory of significant architectural, archaeological, and historical resources in the State of California. Resources can be listed in the California Register through a number of methods. State Historical Landmarks and National Register-listed properties are automatically listed in the California Register. Properties can also be nominated to the California Register by local governments, private organizations, or citizens. The evaluative criteria used by the California Register for determining eligibility are closely based on those developed by the National Park Service for the National Register of Historic Places. Properties of local significance that have been designated under a local preservation ordinance (local landmarks or landmark districts) or that have been identified in a local historical resources inventory may be eligible for listing in the California Register and are presumed to be significant resources for purposes of CEQA unless a preponderance of evidence indicates otherwise.

The Filbert Street Cottages are not currently listed in the California Register of Historical Resources, but as a San Francisco Landmark (see below), the property appears to be eligible for listing.

# San Francisco City Landmarks

San Francisco City Landmarks are buildings, properties, structures, sites, districts and objects of "special character or special historical, architectural or aesthetic interest or value and are an important part of the City's historical and architectural heritage." Adopted in 1967 as Article 10 of the City Planning Code, the San Francisco City Landmark program protects listed buildings from inappropriate alterations and demolitions through review by the San Francisco Landmarks Preservation Advisory Board. These properties are important to the city's history and help to provide significant and unique examples of the past that are irreplaceable. In addition, these landmarks help to protect the surrounding neighborhood development and enhance the educational and cultural dimension of the city. As of May 2008, there are 259 landmark sites, eleven historic districts, and nine Structures of Merit in San Francisco that are subject to Article 10.

The Filbert Street Cottages were designated San Francisco Landmark #232, on April 3, 2003, by Ordinance 53-03, effective May 3, 2003. The cottages were determined to meet National Register of Historic Places Criterion A for their association with the aftermath of the 1906 Earthquake and Fire and the post-emergency housing needs of the time, and for their association with important periods in San Francisco art history. The

<sup>&</sup>lt;sup>1</sup> San Francisco Planning Department, Preservation Bulletin No. 9 - Landmarks. (San Francisco, CA: January 2003)

cottages were found to meet Criterion B for their association with the life of Marian Hartwell, a faculty member of the California School of Fine Arts (now the San Francisco Art Institute). Lastly, the cottages were found to meet Criterion C for embodying distinctive characteristics of vernacular post-earthquake period architecture (wood frame, rusticity, simplicity, informality); the cottages also feature unique siting, a court plan, and Craftsman-period references. The landscape was also found to represent a distinguishable entity under Criterion C. Further discussion of the historical significance of the cottages can be found in the Landmark Designation Report, dated July 12, 2001 (Appendix B).

Because the Filbert Street Cottages are a designated landmark under Article 10 of the San Francisco Planning Code, any proposed project on the site must be demonstrated to meet the Secretary of the Interior's Standards, and a Certificate of Appropriateness will be required before a building permit is issued.

# Other Studies

The Filbert Street Cottages were previously studied by Carey & Co. and Architectural Resources Group (ARG). Carey & Co. prepared a Historic Fabric Assessment (August 21, 2006), and ARG completed a door and window survey (February 15, 2008). These reports concurred with the conclusions of the Landmarks Designation Report regarding the significance of the property, and did not include any additional historical research.

### IV. EXISTING CONDITIONS

The Filbert Street Cottages are situated on the north side of Filbert Street between Larkin and Polk Streets in the Russian Hill neighborhood of San Francisco. The property consists of four rectangular-plan cottages with rear additions and one attached rectangular-plan studio, all currently vacant and in poor condition. The site is 62.50' wide and 137.50' deep and is located below the grade of the sidewalk on Filbert Street. The site is nearly flat while the street and sidewalk of Filbert Street have a steep grade. Along Filbert Street the property is bordered by a wooden fence that rests on a stepped brick wall that is below grade. A wooden gate in the fence provides access to concrete steps that descend to a walkway running in front of the cottages. The cottages are arranged in a row running the entire depth of the lot, with the studio at a higher grade than the cottages. The buildings on the property are minimally visible from Filbert Street because they are several feet below grade and blocked from view by a six foot high fence running along the sidewalk at the property line. The sidewalk contains mature street trees that screen almost entirely views to the property from the street.

The site is entered by descending a flight of stairs from Filbert Street to a brick paved path that runs north along the primary (west) facades of the cottages. The west facades contain the entries to the cottages. The brick pathway contains brick-edged planters. At the south end of the site, a brick pathway and flight of stairs lead up to the studio, which is bordered by a brick patio. Because of the change in grade, a concrete retaining wall supports the brick patio. A concrete retaining wall runs along the east edge of the property.

The four cottages are two-story, wood framed structures built in 1907. The cottages are referred to as A, B, C, and D running from Filbert Street to the north of the property. The cottages are roughly rectangular in plan and sit upon concrete foundations. The hipped roofs have shallow overhangs and are clad in asphalt shingles. The walls have horizontal wood siding. Each cottage has two units. Generally, the ground floor units have a living space, a small kitchen, and a bathroom, and are built into the slope of the hill (facing east) with windows on three sides. The lower units are entered directly from the main entry path at the west façade. A somewhat larger unit is located on the second story of each cottage, consisting of a variety of living spaces, a kitchen and bathroom, and windows on all four sides. The upper units are entered from wooden stairs located between the cottages. The rear façade of Cottage B features a non-historic rear addition that abuts

the concrete retaining wall to the east, while the other cottages (which feature smaller non-historic rear additions) each have open space to the rear.

The studio, connected to Cottage A at the front of the property, is also wood framed with a single story and shed roof. It is accessed by a flight of brick stairs leading to a brick terrace off the main pathway. The studio's interior features a large living space and kitchen and is connected to Cottage A by a hallway on the north side of the studio.

Horizontal wood siding is common to all the structures and consists of two profiles of historic siding, either V-groove or rustic drop siding. All four cottages are capped by hipped roofs with shallow overhangs clad in asphalt shingles. Cottage D features boxed eaves, while the eaves of the other cottages are open. Windows vary from structure to structure, and include a mix of multiple-paned, wood-sash fixed and casement windows, double-hung wood-sash windows, and wood-sash awning windows. There are several installations of what appear to be multiple-paned, wood-frame glass doors, with door hardware still intact.

The Landmark Designation Report states that Marian Hartwell made "alterations that allowed increased occupancy, but did so by raising the height of the buildings 22", inserting windows made with older materials, and made interior reconfigurations, thereby retaining the period look and materials of the buildings". The permit history is fragmentary and without sufficient detail to determine the specifics of the changes Hartwell made in the 1940s and 1950s. No historic photos are contained in the Landmark Designation Report or the DPR form completed in 2001. A search of San Francisco Public Library digital photos did not yield any photos.

# Landscape

The site formerly contained landscaping attributed to Hartwell. The Landmark Designation Report and subsequent action by the Board of Supervisors identified a number of landscape elements and plants as part of the landmark designation. Most of the landscape features identified in the Landmark Designation Report were removed in 2001 and 2002 by previous owners, leaving only the brick pathways, steps, patio and brick edged planter boxes intact. Page & Turnbull conducted a site visit on November 30, 2008, and observed that the boxwood trees bordering the studio patio and Cottage A appear to be growing back, while all other plantings designated in the Landmark Designation Report appear to have been removed.

### V. HISTORIC CONTEXT

# Development of Russian Hill

According to the San Francisco Planning Department, Russian Hill is a roughly rectangular district comprised of more than fifty blocks in an area bounded by Van Ness Avenue to the west, Pacific Avenue to the south, Bay Street to the north and Mason Street to the east. The dominant physical feature of the neighborhood is Russian Hill itself, with a summit that rises to 360 feet at the intersection of Vallejo and Florence Streets. Russian Hill streets can be steep, especially the blocks east of Jones Street and north of Green Street. Indeed, the neighborhood boasts three of the steepest blocks in the city: Filbert, between Leavenworth and Hyde; Jones, between Union and Filbert; and Jones between Green and Union. Several other blocks on Russian Hill were entirely too steep to be graded for vehicular traffic. Stairs still remain today that climb the right-of-ways along Vallejo and Green Streets, between Taylor and Jones, and also Greenwich, between Hyde and Larkin. Like nearby Telegraph Hill, these stair streets have become lush jungle-like gaps in the city due to the dedicated gardening efforts of many of the neighbors. The combined effects of dead-end streets, street stairs

<sup>&</sup>lt;sup>2</sup> Landmarks Designation Report, p. 8

and the traffic diverting Broadway Tunnel have contributed to the quiet and occasionally quasi-rural atmosphere of Russian Hill.

Russian Hill was named for the presence of Russian graves noticed by Bayard Taylor in 1849-1850, presumably the graves of Russians living in the Ft. Ross colony, seventy miles to the north. The name Russian Hill was initially applied to the entire ridge rearing up to the west of Yerba Buena Cove. Eventually Nob Hill got its own name and, henceforth, the name Russian Hill referred to the summit located north of Pacific Avenue.

Throughout the first two decades of American rule, Russian Hill remained relatively sparsely populated due to its steep grades; horse-drawn buggies and wagons could only approach the summit from the west. Nevertheless, like Telegraph and Rincon Hills, Russian Hill had excellent views and attracted weekend day trippers who scaled the formidable heights for picnics and panoramic views of downtown, San Francisco Bay, and Marin County.

The first section of Russian Hill to be settled was the Summit, a compact two-block enclave bounded by Jones Street to the west, Green Street to the north, Taylor Street to the east and Broadway to the south. The Summit of Russian Hill contains approximately two-dozen dwellings that are some of the oldest and most significant in San Francisco. From the 1850s to the 1880s, the Summit of Russian Hill was inhabited by a number of prominent individuals, several of whom were active members of San Francisco's artist's colony.

Development of Russian Hill lagged until an easier means of transportation could transverse the hills. The expansion of the cable car system finally reached the portion of Russian Hill near Filbert Street in 1891. The California Street Cable Railroad Company's O'Farrell, Jones and Hyde line began service on February 9, 1891, the last entirely new cable car lines built in the city. The line originally started at O'Farrell and Market and ran on O'Farrell, Jones, Pine, and Hyde to Beach Street. Although the Hyde Street cable car ran just two blocks east of the Filbert Street Cottages, a Sanborn map of 1899 shows about half of the block bounded by Filbert, Polk, Greenwich and Larkin Streets still vacant.

The Summit of Russian Hill was spared from the destruction of 1906 Earthquake and Fire. Most of the block bounded by Broadway, Jones, Green and Taylor was saved, as well as the south side of Green Street between Jones and Leavenworth Streets.

Following the 1906 Earthquake and Fire, the bohemian traditions of the 1890s continued on into the twentieth century, at least on the Summit. The surrounding streets, particularly toward the south and west to Van Ness were quickly reconstructed with dense rows of wood-frame flats and apartment buildings designed in a variety of styles. Prior to the disaster, Russian Hill had ceased to be a desirable residential neighborhood for the city's elite. Following its rapid reconstruction, the surrounding blocks filled up with working class residents of various ethnic and religious groups and diverse trade affiliations. The higher elevations remained somewhat more desirable, resulting in the construction of more elaborate and expensive apartment buildings closer to the Summit such as the elaborate Tudor Revival complex at 1117-33 Green built in 1909. The majority of the apartment buildings and flats built on Russian Hill did not fit into this category. More typical is a three-story, fourteen-unit Classical Revival apartment building located at 1650 Jones Street. Designed and built in 1907 by architect T. Patterson Ross, 1650 Jones is a typical, if larger than average, example of the relatively inexpensive post-quake construction.

Russian Hill was almost entirely reconstructed within five years of the disaster. Most of the buildings in the neighborhood date from the immediate post-quake reconstruction. Construction after 1906, however, did not just consist of apartment buildings or flats. One of the most interesting examples of post-quake

<sup>&</sup>lt;sup>3</sup> (http://www.streetcar.org/mim/cable/history/index.html, accessed December 8, 2008 and <a href="http://www.cable-car-guy.com/html/ccoeg.html#bec">http://www.cable-car-guy.com/html/ccoeg.html#bec</a> accessed December 8, 2008.)

reconstruction on Russian Hill is a row of three Tudor Revival cottages perched high atop a concrete retaining wall at 1135-39 Green Street. The cottages were designed by architect Maxwell G. Bugbee and constructed in 1909. Like 1338 Filbert Street, these cottages are all located on a single lot and are perpendicular in their orientation to the street. They replaced a similar cluster of cottages that were destroyed in 1906.

The 1915 Sanborn Map reveals that most of Russian Hill was solidly reconstructed. Nothing changed physically or socially in the neighborhood until the late 1920s, when developers began constructing several high-rise concrete apartment buildings in the area. The Spanish Colonial Revival apartment buildings built at 945, 947 and 1101 Green Street were initially quite controversial with Russian Hill residents, much as the 1960s high rises would be 40 years later. The 1920s also witnessed the construction of a booming commercial district on Upper Polk Street. One of the monuments of this era is the Alhambra Theater at 2320-36 Polk Street, designed by architect Timothy Pflueger and completed in 1926.

Between the late 1920s and early 1960s, Russian Hill remained largely unchanged physically. With very few exceptions, the neighborhood had long since been built out. During the Depression and the Second World War, very little new construction occurred. As the post-quake apartment buildings erected in the years immediately following 1906 aged, many owners began to remodel them. During the 1930s and 1940s, many buildings were either partially or fully stripped of their original siding and covered in stucco, a much more durable material. Other buildings were more systematically remodeled in the Art Deco or Streamline Moderne styles.

The 1960s witnessed one of the greatest periods of upheaval on Russian Hill as dozens of longtime residents fought a second and much more threatening wave of high-rise development. Although a half-dozen major buildings were constructed, including the twenty-five-story Summit at 999 Green (designed by Anshen & Allen in 1964) and the Royal Towers at 1750 Taylor (designed in 1965), a major battle erupted over the proposed construction of a massive project on the block bounded by Larkin, Hyde, Chestnut and Lombard Streets in 1972. The project called for the construction of two separate high-rise apartments, one 25 stories and the other, 31 stories. After a series of protracted battles at the San Francisco Planning Commission and the Board of Supervisors, the project was ultimately defeated and a height limit of 40 feet was enacted for Russian Hill.

With a limit of 40 feet in place, there is not much incentive to demolish functional residential buildings that are already at this height or taller, and Russian Hill has therefore undergone few physical changes since the 1970s. Socially, Russian Hill remains a diverse neighborhood with a mixture of ethnic groups and income levels. Over the past three decades, Chinese immigrants have moved from Chinatown to Russian Hill. Meanwhile, unlike many more transient neighborhoods, many long-time residents have remained on Russian Hill, particularly at the Summit, where family ownership patterns have ensured the preservation of many historic buildings and landscape features.

# Site History

According to the Landmark Designation Report, before the 1906 Earthquake and Fire, the property consisted of two lots, each containing a residence. Peter Mathews, a gardener, milkman and laborer lived at one of the houses. William Bush, a butcher, lived in the other house along with his wife, Mary E. Mathews, Peter Mathew's daughter. Ownership of the property transferred to Mary in 1887 and later to William Bush. After the 1906 Earthquake and Fire, William Bush requested permits to build the Filbert Street cottages as rental housing. The 1907 building permit includes rough sketches of the placement of four 20' x 30' wood frame buildings. A 1979 permit states that the cottages were originally constructed as single-family residences, each one-story with a basement for storage. 1907 water records show four families with four basins, baths, and water closets. The property remained in the Bush family until 1946, when it was sold to Marian Hartwell.

Marian Hartwell was a faculty member at the California School of Fine Arts until 1940. In 1943, Hartwell, then a renter, built an addition to Cottage A to use as an art studio and classroom for her School of Basic Design and Color. The other cottages were used to house her students and other renters. Hartwell purchased the property in 1946, and in the 1950s she added the additions to the rear and reconfigured the cottages into ten units. She also added the brick walkways, patios and landscaping.

Although additions to the rear of the cottages and other structural changes have been made over the decades, the 2001 Landmark Designation Report only chronicles the alterations to the four original cottages and the studio as they existed during the period of significance.

# VI. EVALUATION

Page and Turnbull did not independently assess the historic significance of the Filbert Street Cottages since the Filbert Street Cottages were designated San Francisco Landmark #232, on April 3, 2003, by Ordinance 53-03, effective May 3, 2003. The Board of Supervisors incorporated the Landmark Designation Report dated July 12, 2001, into the ordinance; that report found that the cottages meet several National Register of Historic Places criteria for Historic Significance.

The National Register of Historic Places (National Register) is the nation's most comprehensive inventory of historic resources. The National Register is administered by the National Park Service and includes buildings, structures, sites, objects, and districts that possess historic, architectural, engineering, archaeological, or cultural significance at the national, state, or local level. Resources are eligible for the National Register if they meet any one of the four criteria of significance and if they sufficiently retain historic integrity. However, resources under fifty years of age can be determined eligible if it can be demonstrated that they are of "exceptional importance," or if they are contributors to a potential historic district. The four criteria serve as a guide in evaluating historic properties that may be significant to local, state or national history and therefore worthy of designation.

National Register criteria are defined in depth in National Register Bulletin Number 15: How to Apply the National Register Criteria for Evaluation. There are four basic criteria under which a structure, site, building, district, or object can be considered eligible for listing in the National Register. These criteria are:

<u>Criterion A (Event)</u>: Properties associated with events that have made a significant contribution to the broad patterns of our history,

Criterion B (Person): Properties associated with the lives of persons significant in our past;

<u>Criterion C (Design/Construction)</u>: Properties that embody the distinctive characteristics of a type, period, or method of construction, or that represent the work of a master, or that possess high artistic values, or that represent a significant distinguishable entity whose components lack individual distinction; and

<u>Criterion D (Information Potential)</u>: Properties that have yielded, or may be likely to yield, information important in prehistory or history.

The following sections provide a summary of previous evaluations of the significance of the Filbert Street Cottages:

San Francisco Landmark Designation Report (July 12, 2001)

The Landmark Designation Report asserted that the cottages meet three of the National Register criteria:

Criterion A, for being associated with the aftermath of the 1906 Earthquake and Fire and the postemergency housing needs of the time, and for being associated with important periods in San Francisco art history.

Criterion B, for their association with the life of Marian Hartwell, a faculty member of the California School of Fine Arts.

Criterion C, for embodying distinctive characteristics of vernacular post-earthquake period architecture (wood frame, rusticity, simplicity, informality), unique siting, a court plan, and craftsman-period references. The landscape was found to represent a distinguishable entity under Criterion C.

Ordinance 53-03 passed by the Board of Supervisors states in finding number 13 that the Landmark Designation Report dated June 14, 2001, as amended on July 12, 2001, "is hereby incorporated by reference as if fully set forth herein." Thus the Board of Supervisors essentially stated that the resource is National Register-eligible, although such a determination can only be officially made by the State Historical Resources Board and the Keeper of the National Register.

The ordinance states that the features to be preserved are those generally described in the Landmark Designation Report (case No 2001,0232L). That report, dated July 21, 2001, finds that the particular features that should be preserved are:

- 1. Exterior of the four original footprint cottages, including the 22" additions to the height (1951), and excluding the rear additions (probably 1953) to Cottages B, C, and D.
- 2. Studio addition to Cottage A with entry patio (1943).
- 3. Landscaping features:

Grapestake fence and stepped brick wall under it
Brick pathways and stairways
Brick patios
Boxwood hedges throughout
2 plum trees, southern property line
3 leptospermum (Australian Tea) trees, trimmed as hedge over the fence
Japanese maple tree, Cottage A courtyard
Mature magnolia, east property line
Flowering shrubs, west of walkway

The additions made to the rear of Cottages B, C and D are specifically excluded from the list of features to be preserved.

Further discussion of the historical significance of the cottages and features to be preserved can be found in the Landmark Designation Report, dated July 12, 2001 (Appendix B).

Carey & Co., Historic Fabric Assessment (August 21, 2006)

Carey & Co performed a Historic Fabric Assessment on the cottages and their conclusions are contained in a report dated August 21, 2006. This historic fabric report can be used to help determine the character defining features of the property and the specific features that are historically significant. Such features should be treated according to the Secretary of Interior Standards for Rehabilitation.

The report was based on observations of the visible features during visits in February, March and August 2006 and the description contained in the Landmark Designation Report. Carey & Co. did not conduct independent historical research and did not conduct any destructive testing. Carey & Co. used a three-tiered historic value rating system (Significant, Contributing, Non-contributing) and a three tiered condition rating system (Good, Fair, Poor). In Carey & Co.'s opinion, features that are Significant or Contributing have sufficient historic character to contribute to the overall significance and interpretation of the property.

The features and elements that are significant and contributing in the Carey & Co, report are:

- Scale /Proportion: The two-story detached massing of the four cottages.
- Wood Cladding: Horizontal wood siding in either v-groove or rustic drop siding (cove). All other siding is not historic.
- Roof Form: Wood-framed hipped roof for the cottage and large span shed roof for the studio clad with composition shingles.
- Boxed Eaves/Gutter: Angled fascia boards with smooth mitered connections and enclosed soffits.
- Concrete Foundations: Lower units with board-formed battered and stepped concrete foundation wall at the interiors.
- Wood Framing: Wood frame construction including large diameter floor joists.
- Door and Window Trim: Door and window trim of simple 6" surrounds are contributing but narrower surrounds are not.
- Windows:
  - Wood casement windows flanking the door on the lower units.
  - Wood double hung windows on Cottages A, B and C.
  - Fixed windows on Cottages A and C.
  - Salvaged doors used as windows on Cottages B and C.
- Doors: Staked glazed entry to the lower level of Cottages A and C.4
- Interior Door and Window Trim: Significant wood window and door trim is limited to surrounds four inches or more in width. Most door trim is narrow, modern trim and is non-contributing.

<sup>4</sup> Carey & Co said that the Wood Porch and Access Stairs only on Cottage C are potentially contributing.

Casework: Built-in casework on the lower units includes wood shelving integrated with the battered foundation walls, and kitchen cabinet elements.

Further discussion of the significant features of the cottages can be found in the Carcy & Co. Historic Fabric Assessment, dated August 21, 2006 (Appendix C).

Architectural Resources Group, Door and Window Survey (February 15, 2008)

Architectural Resources Group (ARG) conducted a survey of the doors and windows at the cottages on February 4, 2008 to assess whether the doors and windows are historic and—of those that are judged to be historic—to evaluate whether the door or window is repairable. Doors and windows were considered to be historic if they appeared to have been installed during the periods of significance. As part of the survey, windows and doors were classified into three condition categories: good, fair and poor. Based on the condition, each door or window was then placed in a treatment category: repair, replace in kind, or not historic. ARG did not conduct independent historical research and concluded in their report dated February 15, 2006, that most of the windows at the cottages are historic and should be retained after being repaired to working order. Several of the historic windows were in a severe state of deterioration and should be replaced in kind. Most of the doors are not historic, but those that are should be retained and repaired. The historic doors and windows identified by ARG should be treated according to the Secretary of Interior Standards for Rebabilitation.

Further discussion of the condition of the doors and windows of the cottages can be found in the ARG Door and Window Survey, dated February 15, 2008 (Appendix D).

## Conclusion

After conducting a site visit on November 30, 2008, Page & Turnbull concurs with Carey & Co.'s list of significant and contributing features and elements identified above, with the exception of the built-in casework, which lacks distinction and is in poor condition. Additionally, Page & Turnbull agrees with ARG's assessment of the historic doors and windows. It should be noted that the doors and windows have further deteriorated since the ARG site visit was conducted on February 4, 2008. Page & Turnbull also observed that of the landscape features identified in the Landmark Designation Report that were cut down in 2001 and 2002 by the previous owners, the boxwood trees planted along the Studio patio and Cottage A appear to be growing back. All other plantings identified in the Landmark Designation Report no longer exist. Further discussion of the condition and significance of the landscaping can be found in the significance diagrams prepared by Page & Turnbull (Appendix E).

Although in poor condition, Page & Turnbull believes that the property retains the essential physical features that made up its appearance during the period of significance, identified as 1907 and 1930s-1972 in the Landmark Designation Report. The property has lost some historic materials through physical deterioration; however, it retains a majority of the features that illustrate its style in terms of the massing, spatial relationships, proportions, pattern of windows and doors, texture of materials, and utilitarian omamentation. The property as a whole retains its essential physical features that enable it to convey its significance. Despite its poor condition, the cottages retain their integrity of location, setting, design, materials, workmanship, feeling, and association.

# VII. PROJECT SPECIFIC IMPACTS

This section analyzes the proposed project and whether it complies with the Secretary Standards for Rehabilitation.

## Proposed Project

The current owner of the Filbert Street Cottages proposes to renovate the cottages and return them to single-family use. The proposed project includes constructing a new three-story addition to the rear of the cottages, changing the interiors, raising the cottages slightly to bring their foundation slabs above grade, excavating underneath and around the cottages to accommodate a new garage, and altering some landscape elements.

The project sponsor proposes to demolish the non-historic one-story rear additions of Cottages B, C and D and the non-historic addition at the north side of Cottage D. A new three story, rectangular-plan addition would be constructed at the rear of the cottages, and would abut the retaining wall to the east. The roofline of the addition would be higher than that of the cottages, but lower than the highest portion of the existing retaining wall to minimize its visibility from the street. The height of the proposed addition is largely driven by the floor heights of the existing cottages, which reflects the desire for seamless circulation and spatial transitions between old and new. The addition would be clad in a horizontal rain screen and would be punctuated by large rectangular aluminum frame windows. The rear façade of the addition facing the adjacent property would be screened with a wood trellis. The addition would be capped by a ballasted flat roof. The three story addition would contain mechanical rooms, laundry rooms and bathrooms on the first floor. Kitchens would be located on the second floor and the third floor would contain additional bedrooms and bathrooms.

The interiors of the cottages would be reconfigured as part of the rehabilitation, and existing interior partitions (which do not appear to be historic) would be removed. The ground level of the cottages would be excavated to provide additional living space and would be reconfigured to contain a family room/media room and bedroom. The second level of the cottages would contain a living room/dining room and bathroom in Cottages B, C and D, while Cottage A would contain a bedroom and bathrooms. Cottage A would connect with the studio, which would contain a living room/dining room and a stair providing access to a loft in the third floor of the new addition. Wherever possible, the new rear addition would feature floor heights at the same level as those of the existing cottages to provide a seamless interior transition between the two. Cottages B, C, and D and the studio would each contain a new fireplace, which would replace the existing fireplaces in approximately the same location; the existing fireplace in Cottage A would be removed. Existing kitchen and bathroom fixtures would be removed.

The composition shingle roofing, which is in poor condition, would be replaced with new asphalt shingles. Historically, the cottages have featured both wood shingles and composition shingles, and the new shingles would be designed to match the old in size and shape. (See Appendix F).

The foundation slabs of the cottages are currently below grade, which is causing deterioration of the wood siding near the base of the buildings. The cottages would therefore be raised slightly to bring their foundation slabs above grade. Each building would be raised from the bottom by approximately seven inches as part of the re-grading of the site; the cottages are all slightly different heights, and would be raised by varying amounts (see Table 1). The height of the studio would also be raised slightly: a raised roof addition would be constructed at the studio's east wall to accommodate stair access to the third floor of the Cottage A addition, and the roof of the studio would be raised to add new flashing at the clerestory windows. Two 7" boards to match the existing would be installed just above the windows on the west façade to accomplish these changes.

Table 1. Summary of proposed height changes to cottages

Height Above Grade		
Existing	Proposed	Difference
23'-3 1/2"	23'-10"	6 1/2"
23'-6"	24'-0 1/2''	6 1/2"
23'-2"	23'-8 1/2''	6 1/2"
24'-2"	24'-9''	7"
14'10"	16'-0"	14 ½" (relationship to Cottage A only changes by 8 ½")
	Existing 23'-3 ½" 23'-6"	Existing Proposed 23'-3 1/2" 23'-10'' 23'-6'' 24'-0 1/2" 23'-2'' 23'-8 1/2"

A new subterranean eight-car parking garage with additional space for tenant storage would be constructed underneath the footprint of the cottages and addition above. Vehicular access to the garage would be provided by a car lift that would be located at the south side of the property. In the open position, the car lift would raise from the basement to allow vehicular entry. When in the closed position, the roof of the car lift would be level with the ground. The roof of the car lift would be sloped in relation to the site and would have a planted canopy. Pedestrian access to the garage would be provided by stairs located at the northwest and southwest corners of the garage and would lead to the front and rear of the garden. Each condo unit would have access to the garage via a private internal stairway. The stairways are all located in the new addition, with the exception of one, which is located at the west end of Cottage A.

As part of the excavation for the new parking garage, the project sponsor proposes a grade change between the cottages. The site is currently sloped considerably, and would be re-graded to provide flat access to the new addition behind the cottages. A fence would be installed between Cottages A and B and Cottages C and D to screen the newly graded areas and the new three-story addition. New door openings would be cut in the secondary facades of each cottage to provide additional egress. The existing stairways to the second floors of the cottages would all be removed. A new concrete stairway in a similar configuration to the existing would be installed between Cottages B and C, and a new wood stairway at the northwest corner of Cottage D would be installed to match the existing.

The brick pathway that runs north along the west facing elevations of the cottages and brick patio bordering the studio would be retained. To accommodate the excavation for the subterranean garage, the brick paving would either be protected in place during construction or carefully removed and reinstalled to exactly match the existing orientation and paving pattern (see Appendix G). The brick stairway leading to the studio would be relocated adjacent to Cottage A, and the low concrete retaining wall to the west would be removed. The planted areas next to the brick path would be filled with new plant material similar in size, species, and location to the plantings listed in the Landmark Designation Report. The grapestake fence over the stepped brick wall would be reconstructed and a new gate to allow car access would be added.

### California Environment Quality Act (CEQA)

The California Environment Quality Act (CEQA) is state legislation (Pub. Res. Code §21000 et seq.), which provides for the development and maintenance of a high quality environment for the present-day and future through the identification of significant environmental effects. CEQA applies to "projects" proposed to be undertaken or requiring approval from state or local government agencies. "Projects" are defined as "...activities which have the potential to have a physical impact on the environment and may include the

<sup>&</sup>lt;sup>5</sup> State of California, California Environmental Quality Act, <a href="http://ceres.ca.gov/topic/env-law/ceea/summary.html">http://ceres.ca.gov/topic/env-law/ceea/summary.html</a>, accessed 31 August 2007.

enactment of zoning ordinances, the issuance of conditional use permits and the approval of tentative subdivision maps." Historic and cultural resources are considered to be part of the environment. In general, the lead agency must complete the environmental review process as required by CEQA. In the case of the proposed project at the Filbert Street Cottages, the City of San Francisco will act as the lead agency.

According to CEQA, a "project with an effect that may cause a substantial adverse change in the significance of an historic resource is a project that may have a significant effect on the environment." Substantial adverse change is defined as: "physical demolition, destruction, relocation, or alteration of the resource or its immediate surroundings such that the significance of an historic resource would be materially impaired." The significance of an historical resource is materially impaired when a project "demolishes or materially alters in an adverse manner those physical characteristics of an historical resource that convey its historical significance" and that justify or account for its inclusion in, or eligibility for inclusion in, the California Register. Thus, a project may cause a substantial change in a historic resource but still not have a significant adverse effect on the environment as defined by CEQA as long as the impact of the change on the historic resource is determined to be less-than-significant, negligible, neutral or even beneficial.

A building may qualify as a historic resource if it falls within at least one of four categories listed in CEQA Guidelines Section 15064.5(a), which are defined as:

- A resource listed in, or determined to be eligible by the State Historical Resources
  Commission, for listing in the California Register of Historical Resources (Pub. Res. Code
  SS5024.1, Title 14 CCR, Section 4850 et seq.).
- 2. A resource included in a local register of historical resources, as defined in Section 5020.1(k) of the Public Resources Code or identified as significant in an historical resource survey meeting the requirements of section 5024.1 (g) of the Public Resources Code, shall be presumed to be historically or culturally significant. Public agencies must treat any such resource as significant unless the preponderance of evidence demonstrates that it is not historically or culturally significant.
- 3. Any object, building, structure, site, area, place, record, or manuscript which a lead agency determines to be historically significant or significant in the architectural, engineering, scientific, economic, agricultural, educational, social, political, military, or cultural annals of California may be considered to be an historical resource, provided the lead agency's determination is supported by substantial evidence in light of the whole record. Generally, a resource shall be considered by the lead agency to be "historically significant" if the resource meets the criteria for listing on the California Register of Historical Resources (Pub. Res. Code SS5024.1, Title 14 CCR, Section 4852).
- 4. The fact that a resource is not listed in, or determined to be eligible for listing in the California Register of Historical Resources, not included in a local register of historical resources (pursuant to section 5020.1(k) of the Pub. Resources Code), or identified in an historical resources survey (meeting the criteria in section 5024.1(g) of the Pub. Resources Code) does not preclude a lead agency from determining that the resource may be an historical resource as defined in Pub. Resources Code sections 5020.1(j) or 5024.1.10

<sup>6</sup> Ibid

<sup>&</sup>lt;sup>7</sup> CEQA Guidelines subsection 15064.5(b).

<sup>8</sup> CEQA Guidelines subsection 15064.5(b)(1).

<sup>9</sup> CEOA Guidelines subsection 15064.5(b)(2).

<sup>&</sup>lt;sup>10</sup> Pub. Res. Code SS5024.1, Title 14 CCR, Section 4850 et seq.

The Filbert Street Cottages are San Francisco Landmark #232, and is thus included in the local register of historical resources. As such, the property falls within category 2 and therefore appears to qualify as a historic resource under CEQA.<sup>11</sup>

City and County of San Francisco Planning Department CEQA Review Procedures for Historic Resources

As a certified local government and the lead agency in CEQA determinations, the City and County of San Francisco has instituted guidelines for initiating CEQA review of historic resources. The San Francisco Planning Department's "CEQA Review Procedures for Historical Resources" incorporates the State's CEQA Guidelines into the City's existing regulatory framework. To facilitate the review process, the Planning Department has established the following categories to establish the baseline significance of historic properties based on their inclusion within cultural resource surveys and/or historic districts:

- Category A Historical Resources is divided into two sub-categories:
  - Category A.1 Resources listed on or formally determined to be eligible for the California Register. These properties will be evaluated as historical resources for purposes of CEQA. Only the removal of the property's status as listed in or determined to be eligible for listing in the California Register of Historic Resources by the California Historic Resources Commission will preclude evaluation of the property as an historical resource under CEQA.
  - O Category A.2 Adopted local registers, and properties that have been determined to appear or may become eligible, for the California Register. These properties will be evaluated as historical resources for purposes of CEQA. Only a preponderance of the evidence demonstrating that the resource is not historically or culturally significant will preclude evaluation of the property as an historical resource. In the case of Category A.2 resources included in an adopted survey or local register, generally the "preponderance of the evidence" must consist of evidence that the appropriate decision-maker has determined that the resource should no longer be included in the adopted survey or register. Where there is substantiated and uncontroverted evidence of an error in professional judgment, of a clear mistake or that the property has been destroyed, this may also be considered a "preponderance of the evidence that the property is not an historical resource."
- Category B Properties Requiring Further Consultation and Review. Properties that do not meet the criteria for listing in Categories A.1 or A.2, but for which the City has information indicating that further consultation and review will be required for evaluation whether a property is an historical resource for the purposes of CEQA.
- Category C Properties Determined Not To Be Historical Resources or Properties For Which The City Has No Information indicating that the Property is an Historical Resource. Properties that have been affirmatively determined not to be historical resources, properties less than 50 years of age, and properties for which the City has no information.<sup>13</sup>

<sup>&</sup>lt;sup>11</sup> According to CEQA Guidelines Section 15064.5(a), Category 3: "Generally, a resource shall be considered by the lead agency to be "historically significant" if the resource meets the criteria for listing on the California Register of Historical Resources."

<sup>&</sup>lt;sup>12</sup> San Francisco Planning Department, San Francisco Preservation Bulletin No. 16: City and County of San Francisco Planning Department CEQA Review Procedures for Historic Resources (October 8, 2004).

<sup>&</sup>lt;sup>13</sup> San Francisco Planning Department, "San Francisco Preservation Bulletin No. 16 – CEQA and Historical Resources" (May 5, 2004) 3-4.

The Filbert Street Cottages are designated as San Francisco Landmark #232, and are thus included in Article 10 of the San Francisco Planning Code, which qualifies as an adopted local register. Consequently, the Filbert Street Cottages are classified under Category A.2 – Adopted local registers, and properties that have been determined to appear or may become eligible, for the California Register, and are therefore considered by the City and County of San Francisco to be a historic resource under CEQA.

Compliance with the Secretary of the Interior's Standards for the Treatment of Historic Properties

The Secretary of the Interior's Standards for the Treatment of Historic Properties (the Standards) are the benchmark by which Federal agencies and many local government bodies evaluate rehabilitative work on historic properties. The Standards are a useful analytic tool for understanding and describing the potential impacts of substantial changes to historic resources. Compliance with the Standards does not determine whether a project would cause a substantial adverse change in the significance of an historic resource. Rather, projects that comply with the Standards benefit from a regulatory presumption under CEQA that they would have a less-than-significant impact on an historic resource. Projects that do not comply with the Standards may or may not cause a substantial adverse change in the significance of an historic resource.

The following analysis applies each of the Standards to the proposed project at the Filbert Street Cottages. The analysis is based upon design documents dated June 5, 2009, prepared by Buttrick Wong Architects (Appendix A). The findings are summarized in Table 2.

Rehabilitation Standard 1: A property will be used as it was historically or be given a new use that requires minimal change to its distinctive materials, features, spaces and spatial relationships.

The Filbert Street Cottages would continue to be used for residential purposes, although as owner-occupied units instead of rentals as during the period of significance. The continued residential use makes the project comply with Rehabilitation Standard 1.

Rehabilitation Standard 2: The historic character of a property will be retained and preserved. The removal of distinctive materials or alteration of features, spaces and spatial relationships that characterize the property will be avoided.

The one-story rear additions located behind Cottages B, C and D would be demolished as part of the proposed project. As these additions are non-contributing, distinctive materials would not be removed and spaces and spatial relationships that characterize that portion of the property would not be impacted. It appears that the new addition would not require the removal of a significant amount of the cottages' distinctive materials, and any necessary removal would occur at the rear of the cottages. Some historic fabric would be removed to accommodate the grade changes and new door and window openings on the secondary facades, but would not significantly alter the character of the property. Additionally, existing openings at the rear of the cottages would be retained and used to access the new addition.

The new three-story addition would be located at the rear of the cottages to minimize its impact on the Filbert Street Cottages, and would preserve the spatial relationships of the cottages as a row of semi-detached individual units. Since the height of the upper levels of the addition takes its cue from the 9'-0" nominal floor height, it would not overshadow the historic character of the cottages. Although the new addition would be taller than the cottages, it would be lower than the highest point of the existing retaining wall, and thus would not greatly affect the cottages' setting. The new three-story addition would be minimally visible from the street and the historic brick pathway, and visualizations of the site illustrate that the pedestrian perception of the cottages would not be impacted. The attachment of the new addition to the cottages would not require the removal of distinctive features or materials. While a small portion of the studio roof would be removed

to accommodate a raised roof stair addition that provides stair access to the third floor of the Cottage A addition, this action would not significantly alter the property's distinctive features.

The cottages would be raised slightly to bring their foundation slabs above grade. Each building would be raised from the bottom by approximately seven inches as part of the re-grading of the site, but the overall proportions and spatial relationships of each cottage would be retained and preserved (see Table 1). The roof of the studio would be raised slightly to add new flashing at the clerestory windows, and two 7" boards to match the existing would be installed just above the windows on the west façade to accomplish this change. The alterations at the studio would not significantly affect the relationship between the studio and Cottage A (due to the proposed grade changes, the relative height of the studio and Cottage A would change by eight inches).

The proposed project requires grading the area between Cottages A and B and Cottages C and D—currently sloped—in order to achieve level access to the new three-story addition at the rear of the property. A fence would be installed between Cottages A and B and Cottages C and D to screen the newly graded areas and the new three-story addition to preserve the spatial relationship of the cottages to the site. A new concrete stairway in a similar configuration to the existing would be installed between Cottages B and C, and a new wood stairway at the northwest corner of Cottage D would be installed to match the existing.

The proposed landscape changes to the site would also preserve the historic character of the property, and would not result in the removal of distinctive features. The brick paving is a character-defining feature of the site, and would be retained as part of the proposed project. The brick stairway near the studio would be moved to accommodate the new car lift; this would not result in the loss of historic character, as the stairway would be relocated just north of its current location. New plantings would be located in the historic planting beds and would feature specimens similar in size and species to the original.

The scale and spatial relationships of the cottages would be retained, and the new three-story addition would not diminish the integrity of setting of the property. Therefore, as designed, the project complies with Rehabilitation Standard 2.

**Rehabilitation Standard 3**: Each property will be recognized as a physical record of its time, place and use. Changes that create a false sense of historical development, such as adding conjectural features or elements from other historical properties, will not be undertaken.

The proposed project does not include adding features that create a false sense of historical development. No conjectural features or elements from other historical properties would be added. As designed, the proposed project therefore complies with Rehabilitation Standard 3.

Rehabilitation Standard 4: Changes to a property that have acquired significance in their own right will be retained and preserved.

At the Filbert Street Cottages, changes which have acquired significance in their own right include the 1943 studio addition, the 22" raised height (1951), alterations to the windows, and the landscaping and brick paving (all of which are called out as significant in the Landmark Designation Report).

The proposed project would retain and preserve the 1943 studio addition. The project would also retain and repair all existing windows on the primary (west) facades of the cottages, with the exception of the second story of Cottage C, where a salvaged multi-pane, wood-sash window similar to the existing adjacent windows would replace the existing wood-frame, plate glass window. Doors on the primary facades would also be retained and repaired. The door on Cottage B is deteriorated beyond repair and would be replaced in kind.

In addition, the boxed eaves, brick patios and pathways would be retained and preserved. The proposed project does require the relocation of the brick stair, which provides access to the studio at the east side of the property.

Significant later additions to the Filbert Street Cottages would largely be retained and preserved, and therefore the project complies with Rehabilitation Standard 4.

Rehabilitation Standard 5: Distinctive materials, features, finishes and construction techniques or examples of craftsmanship that characterize a property will be preserved.

The rehabilitation of the cottages would be undertaken in a manner consistent with the Standards and as much as possible of the distinctive materials, features, finishes, or construction techniques that characterize the property would be repaired or replaced with salvaged materials or new, compatible materials. Distinctive materials and finishes such as the horizontal wood siding would also be preserved. The wood frame construction including the large floor joists and the wood framed hip roof are examples of construction techniques from the first period of significance (1907) that would be preserved. The proposed project would salvage doors and windows from the existing rear additions and other locations and use them to replace deteriorated windows or install them in new locations, thereby continuing the building tradition of Marian Hartwell, who used salvaged materials in the alterations she made to the cottages.

Landscaping to be retained includes the brick pathways and patios, planting beds and front garden, and the brick wall beneath the grape stake fence. The grape stake fence would be repaired, and the brick stairway would be relocated just north of its current location. New plantings would be located in the historic planting beds and would feature specimens similar in size and species to the original.

As designed, the project largely complies with Rehabilitation Standard 5.

Rehabilitation Standard 6: Deteriorated historic features will be repaired rather than replaced. Where the severity of deterioration requires replacement of a distinctive feature, the new feature will match the old in design, color, texture, and, where possible, materials. Replacement of missing features will be substantiated by documentary and physical evidence.

The proposed project includes provisions to largely repair, rather than replace, historic materials. The historic windows and doors would be retained and repaired. Where severely deteriorated, windows and doors would be replaced with a new feature that matches the old in design and materials. The proposed project would also salvage doors and windows from the existing rear additions to be demolished and other locations and use them to replace deteriorated materials.

The landscaping at the Filbert Street Cottages is in poor condition. The project sponsor intends to replace the plants listed in the Landmark Designation Report with similar species and similar sized specimens in the approximate locations of the historic plantings where possible, which is a compatible treatment for this feature. The brick patios and walkways would be retained and restored. The brick paving would either be protected in place during construction or carefully removed and reinstalled to exactly match the existing orientation and paving pattern. Both options would be a compatible treatment for this feature.

The composition shingle roofing, which is in poor condition, would be replaced with new asphalt shingles to match the historic in size and shape. While the project drawings specify a galvalume roof, this was not an appropriate roofing material for the Filbert Street Cottages, and the project sponsor has changed the program to instead include asphalt shingles. (See **Appendix F** for additional information).

As designed, the project is largely in compliance with Standard 6.

Rehabilitation Standard 7: Chemical or physical treatments, if appropriate, will be undertaken using the gentlest means possible. Treatments that cause damage to historic materials will not be used.

No chemical or physical treatments are proposed as part of the project. However, if chemical or physical treatments are necessary, they would be undertaken using the gentlest means possible, and treatments that cause damage to historic materials would not be used.

As designed, the project complies with Standard 7.

Rehabilitation Standard 8: Archeological resources will be protected and preserved in place. If such resources must be disturbed, mitigation measure will be undertaken.

The proposed project involves substantial excavation. However, the areas around the building foundation have been previously disturbed, resulting in a low probability of encountering prehistoric archaeological material. If archaeological material is found, construction would be halted for proper investigation in compliance with Rehabilitation Standard 8. The project is thus assumed to be compliant with Standard 8.

Rehabilitation Standard 9: New additions, exterior alterations, or related new construction will not destroy historic materials, features, and spatial relationships that characterize the property. The new work shall be differentiated from the old and will be compatible with the historic materials, features, size, scale and proportion, and massing to protect the integrity of the property and environment.

As discussed in Standard 2, the new three-story addition would be a simple, rectangular mass located at the rear of the cottages in order to preserve the spatial relationships of the cottages as a row of semi-detached individual units. Since the height of the upper levels of the addition takes its cue from the 9'-0" nominal floor height, it would not overshadow the historic character of the cottages, and would allow for smooth circulation and spatial transitions between old and new. Although the new addition would be taller than the cottages, it would be lower than the highest point of the existing retaining wall, and thus its size and scale would not affect the cottages' integrity. The new three-story addition would be minimally visible from the street and the historic brick pathway, and visualizations of the site illustrate that the pedestrian perception of the cottages would not be impacted. Furthermore, the attachment of the new addition to the cottages would not require the removal of any distinctive features or materials. While a small portion of the studio roof would be removed to accommodate a raised roof stair addition that provides stair access to the third floor of the Cottage A addition, this action would not significantly alter the property's distinctive features.

The new addition would be contemporary in style and detailing to remain differentiated from, yet compatible with, the historic fabric of the Filbert Street Cottages. The design of the proposed addition is simple in form and materials, with horizontal rainscreen siding and minimal details to help the building blend in, and recede into the background of the existing cottages. The fenestration pattern of the addition is compatible with the rhythm of the cottages, and all new windows will remain differentiated from the historic in size, materials, and mullion configuration.

Substantial excavation would be required for the new subterranean parking garage and car lift to be constructed underneath the footprint of the cottages. The existing brick paving, brick staircase, and other landscaping features would be protected in place or removed and reinstalled during excavation. The finished result of the excavation would not be visible above ground and therefore would not affect any of the property's materials, features, or spatial relationships. The proposed project also requires grading the area between Cottages A and B and Cottages C and D—currently sloped—in order to achieve level access to the

new three-story addition at the rear of the property. A fence would be installed between Cottages A and B and Cottages G and D to screen the newly graded areas and the new three-story addition to preserve the spatial relationship of the cottages to the site. New siding to match the existing would be installed on the secondary facades of each cottage to patch the area where re-grading occurs (between Cottages A and B and Cottages C and D). A new concrete stairway in a similar configuration to the existing would be installed between Cottages B and C, and a new wood stairway at the northwest corner of Cottage D would be installed to match the existing.

As designed, the project complies with Rehabilitation Standard 9.

Rehabilitation Standard 10: New additions and adjacent or related new construction will be undertaken in such a manner that, if removed in the future, the essential form and integrity of the historic property and its environment would be unimpaired.

Because of the extensive excavation and site grading to accommodate the new three-story addition, subterranean garage and additional living space, future removal of these features, while technically possible, would be unlikely once they were built. If such removal were to occur, the essential form and integrity of the cottages and studio would be substantially intact. The installation of the car lift requires relocation of the existing brick stairway, a contributing feature of the cottages. While this does impact the integrity of this feature, if the car lift were removed in the future, the relocated brick stairway may be returned to its historic location. Finally, raising the cottages from the bottom and raising the height of studio roof are well-documented, and could be reversed if necessary in the future.

While the extensive excavation and site grading would be difficult to reverse, it could be done without altering the essential form and integrity of the cottages and studio. Therefore, as designed, the project complies with Standard 10.

Table 2. Summary of Project Compliance with the Secretary of the Interior's Standards for Rehabilitation

Standard 1: Retain Historic Use or Compatible New Use	
Task	Compliance?
Renovation for continued residential use	<b>Y</b>
Standard 2: Avoid removal of distinctive materials or alteration	n of factures, opened and
spatial relationships	ir or reatmes, spaces and
Task	Compliance?
Demolish existing non-contributing, one-story rear additions	Y
Construct new three-story addition at rear of cottages (height of upper levels takes cue from 9'-0" nominal height of the second floor of the existing cottages, and relationship of individual cottages is still apparent)	Ÿ
Construct raised-roof addition at east wall of studio, and raise roof of studio slightly to accommodate new stair	Y
Raise cottages to bring foundations above grade	Y
Grade changes are screened by fences between cottages	Y
Retain brick pathways and patio	X
Relocate brick stairway, using salvaged brick	Yan da
Retain planting beds and front garden	X
Repair grape stake fence	Y
Retain stepped brick wall beneath grape stake fence	Y
Standard 3: Creating False Sense of Historical Development I	Prohibited
Task	Compliance?
Project does not include addition of conjectural features or elements	<b>Y</b>
Project does not include addition of elements from other historical properties	Y
New windows and doors on cottages and new construction will be recognizable as new	Y
Replace composition shingling with new asphalt shingles	Y
Standard 4: Retain and Preserve Significant Changes to Prope	ifty
Task	Compliance?
Retain studio (1943)	Y
Retain windows on primary elevations of cottages and studio, including salvaged multi-pane window at Cottage C	Y
Retain 22" raised height of the cottages (1951)	X
Retain existing windows and doors from periods of significance	Y
Retain brick pathways and patios	Y
Relocate brick stairway at studio	Y
Retain planting beds and front garden	Y
Repair grape stake fence	
the state of the s	

Table 2. Summary of Project Compliance with the Secretary of the Interior's Standards for Rehabilitation (continued)

Standard 5: Preservation of Characteristic Materials, Feature Techniques	s, Finishes, and Constructio
Task	Compliance?
Retain wood cladding on exterior of cottages and studio	<b>Y</b>
Retain boxed eaves of cottages	Y
Retain existing windows and doors from periods of significance	Y
Retain roof shape and volume	Y
Retain brick pathways and patios	Y
Relocate brick stairway at studio	Y
Retain planting beds and front garden	Y
Repair grape stake fence	· · · · · · · · · · · · · · · · · · ·
Retain stepped brick wall beneath grape stake fence	Y
Standard 6: Repair and Replacement of Deteriorated Feature Features	es; Replacement of Missing
Task	Compliance?
Repair any deteriorated windows/doors rather than replace	Y
Replace severely deteriorated windows/doors in-kind	Y
Salvage windows/doors from demolished areas and reinstall where needed	Y
Repair existing horizontal wood siding	Y
Repair existing boxed eaves	Y
Replace plants listed in Landmark designation report with similar species and similar sized specimens in approximate locations of historic plantings (see sketch in Landmark Designation Report).	Y
Replace composition shingle roof with asphalt shingles	Y
Standard 7: Gentlest Possible Chemical or Physical Treatmen	
Task	Compliance?
	er til kritisk med som som til til som er som er som er som er som er som er som er som er som er som er som e
No chemical or physical treatments proposed	N/A
Standard 8: Preservation of Archaeological Resources	
Task	Compliance?
Limited potential to encounter archaeological material; if archaeological material found, project will comply with Standards	N/A

Table 2. Summary of Project Compliance with the Secretary of the Interior's Standards for Rehabilitation (continued)

Standard 9: Alterations Will Not Destroy Characteristic Featu but Compatible with Historic Materials	res and Be Discernable from,
Task	Compliance?
New three story addition will be differentiated from the old through simple, contemporary design. Addition features compatible yet differentiated fenestration pattern, shape, and mullion configuration.	<b>Y</b>
New three story addition retains relationship of cottages as individual units, and is lower than the rear retaining wall to minimize visual impact. Height of upper levels takes cue from 9'-0" nominal height of the second floor of the existing cottages.	<b>Y</b>
New three story addition includes raised-roof addition to studio	·¥
New window and door openings occur on secondary facades	Y
Brick stairway at studio will be relocated	Y
Excavation for subterranean garage and additional living space on ground floor will not be visible from the exterior	Y
Fences installed between cottages to screen newly graded areas and new addition	¥
Standard 10: New Additions Will Not Impair Integrity of His	toric Property if Removed
Task	Compliance?
Essential form and integrity of cottages and studio would be intact if three-story addition was removed	Y
If car lift is removed, relocated brick stairway may be returned to historic location depending on the reinstallation technique of bricks	<b>Y</b>
Excavation for the subterranean garage and additional living space on the ground level	Y
Drawings clearly document where impacts to historic fabric occur	Y
Raising height of studio roof is well-documented, and	Y

could be reversed if necessary in the future

### Analysis of Project Specific Impacts under CEQA

Because the Filbert Street Cottages are considered to be a historic resource under CEQA, the proposed project must be evaluated for potential impacts on the site. According to Section 15126.4(b)(1) of the Public Resources Code (CEQA), if a project complies with the Secretary of the Interior's Standards for Rehabilitation, the project's impact "will generally be considered mitigated below a level of significance and thus is not significant." If a project does not comply with the Standards, it must be evaluated under CEQA to determine whether or not it will have a significant adverse impact on the historic resource.

As demonstrated in the preceding analysis, the project as currently designed appears to be in compliance with the Secretary of the Interior's Standards for Rehabilitation, and does not appear to affect the eligibility of the Filbert Street Cottages for listing in any local, state, or national historical registers. Because the proposed project at the Filbert Street Cottages complies with the Secretary's Standards, it does not appear to have a significant effect on the environment under CEQA.

### Analysis of Cumulative Impacts under CEQA

### CEQA defines cumulative impacts as follows:

"Cumulative impacts" refers to two or more individual effects which, when considered together, are considerable or which compound or increase other environmental impacts. The individual effects may be changes resulting from a single project or a number of separate projects. The cumulative impact from several projects is the change in the environment which results from the incremental impact of the project when added to other closely related past, present, and reasonably foreseeable probable future projects. Cumulative impacts can result from individually minor but collectively significant projects taking place over a period of time.<sup>14</sup>

The proposed project at the Filbert Street Cottages does not appear to have any cumulative impacts as defined by CEQA.

# Analysis of Need for Mitigation

According to Section 15126.4 (b) (1) of the Public Resources Code: "Where maintenance, repair, stabilization, rehabilitation, restoration, preservation, conservation or reconstruction of the historical resource will be conducted in a manner consistent with the Secretary of the Interior's Standards for the Treatment of Historic Properties with Guidelines for Preserving, Rehabilitating, Restoring, and Reconstructing Historic Buildings, the project's impact on the historical resource will generally be considered mitigated below a level of significance and thus is not significant." Because the proposed project at the Filbert Street Cottages would not have a significant adverse effect on a historic resource, no mitigation measures would be required.

<sup>&</sup>lt;sup>14</sup> CEQA Guidelines, Article 20, subsection 15355.

#### VIII. CONCLUSION

The Filbert Street Cottages were built in 1907 and are designated as San Francisco Landmark #232. The cottages are significant for their association with the aftermath of the 1906 Earthquake and Fire, their association with the life of Marian Hartwell, a faculty member of the California School of Fine Arts (now the San Francisco Art Institute), and as an example of vernacular post-earthquake period architecture with unique siting and court plan.

Page & Turnbull did not independently assess the historic significance of the Filbert Street Cottages, but has relied on the Board of Supervisors ordinance and the Landmark Designation Report for determination of significance of the cottages. As a San Francisco Landmark, the property is automatically eligible for inclusion in the California Register of Historic Resources. The cottages are therefore a historic resource under CEQA.

As the above analysis demonstrates, the alterations proposed to the Filbert Street Cottages appear to comply with Secretary of the Interior's Standards for Rehabilitation. Because the proposed project at the Filbert Street Cottages appears to comply with the Secretary's Standards, it does not appear to have a significant effect on the environment under CEQA.

#### IX. REFERENCES CITED

Unpublished

Carey & Co., Inc. Architecture. Historic Fabric Assessment, 1338 Filbert Street Cottages, dated August 21, 2006.

Architectural Resources Group. Filbert Cottages - Door and Window Survey, dated February 15, 2008.

Published

McAlester, Virginia and Lee. A Field Guide to American Houses. New York: Alfred A Knopf, 2003.

Public Records

Ordinance No. 53-03 amending the Planning Code article 10 to designate the 1338 Filbert Street Cottages as a Landmark, file No. 030097 dated March 18, 2003 became effective April 3, 2003.

Landmark Designation Report, Date July 12, 2001 Case No. 2001.0232L

Online Resources

www.streetcar.org/mim/cable/history/index.html, accessed December 8, 2008.

www.cable-car-guy.com, accessed December 8, 2008.

Government Documents

California. Public Resource Code SS5024.1, Title 14 CCR, Section 4850 et seq.

California. 2006. Code of Regulations, Title 13, Chapter 3: Guidelines of Implementation of the California Environmental Quality Act.

California Office of Historic Preservation, Technical Assistance Series #6: California Register and National Register: A Comparison. Sacramento, CA: the Office, 2006. http://ohp.parks.ca.gov/pages/1056/files/06CalReg&NatReg\_090606.pdf (accessed September 2006.

California Office of Historic Preservation, Technical Assistance Series #7: How to Nominate a Resource to the California Register of Historical Resources. Sacramento, CA: the Office, 2001. http://ohp.parks.ca.gov/pages/1069/files/07%20cal%20reg%20how%20to%20nominate.pdf (accessed September 2006).

San Francisco Planning Department. San Francisco Preservation Bulletin No. 18 – Residential and Commercial Architectural Periods and Styles in San Francisco. San Francisco: the Department, 2003. http://www.sfgov.org/site/uploadedfiles/planning/preservation/PresBulletin18ARCHSTYLES.pdf (accessed September 2006).

Maps

Sanborn Insurance Company Maps, 1886-1950.

# X. PHOTOGRAPHS

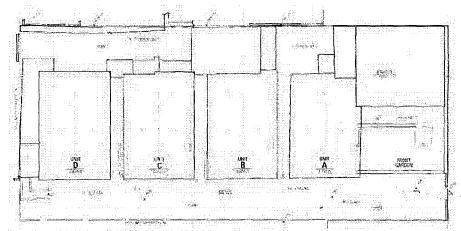


Figure 1. Existing site plan (Buttrick Wong Architects).




Figure 2. View of property from Filbert Street. View north.




Figure 3. West facade of cottages. Note brick pathway. View north.




Figure 4. West facade of studio. View east.



Figure 5. West facade of Cottage C. Note door used as window. View east.





Figure 6. Detail of brick steps to be relocated. View north.

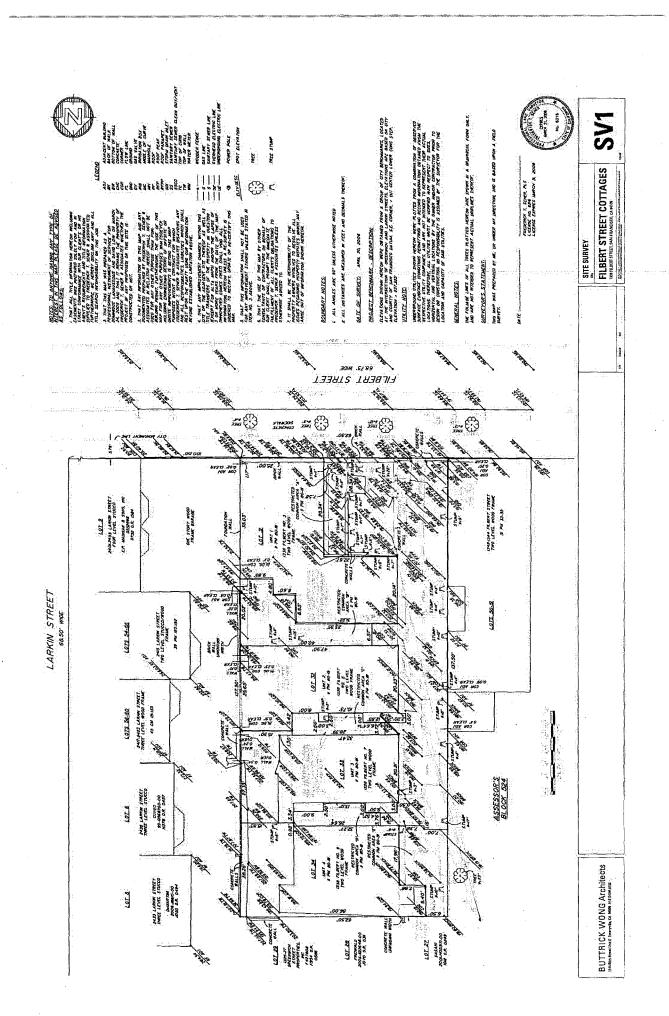
## XI. APPENDICES

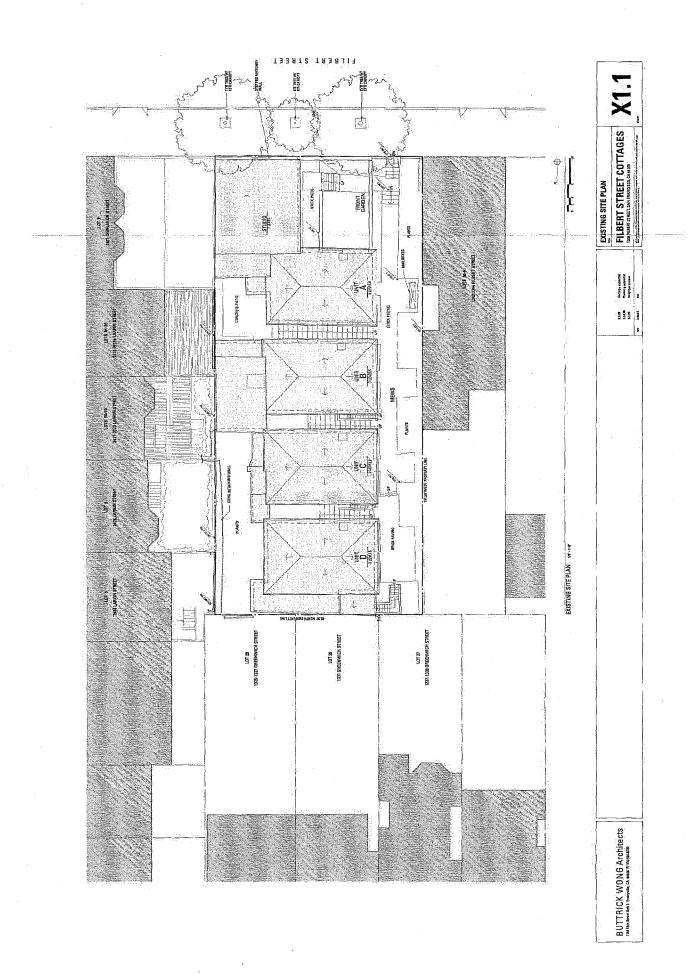
- A. Architectural Drawings, Buttrick Wong Architects, June 5, 2009
- B. Landmark Designation Report, July 21, 2001
- C. Historic Fabric Evaluation, Carey & Co., August 21, 2006
- D. Door and Window Survey, ARG, February 15, 2008
- E. Significance Diagram, Page & Turnbull
- F. Roof and Chimney Rehabilitation Memo, Page & Turnbull, January 14, 2009
- G. Landscape and Paving Rehabilitation Memo, Page & Turnbull, April 28, 2009

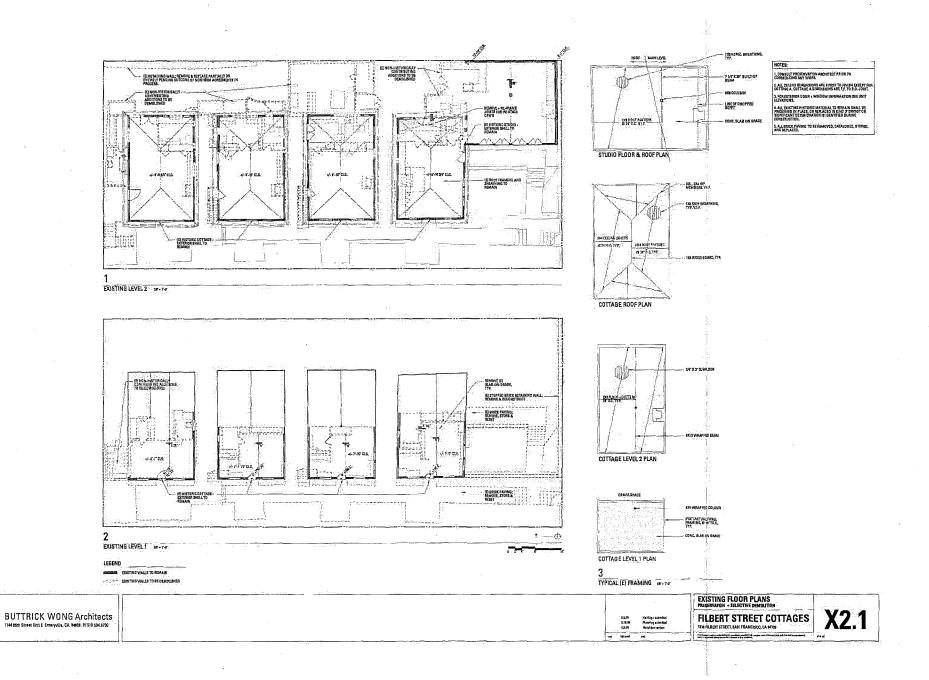


E 5.00 Herkage submitted S.100 Macring submitted S.100 Helpfoor review TITLE SHEET
14
FILBERT STREET COTTAGES
1219 FILBERT STREET, GAN FRANCISCO, GA MAIO?

A0.1








EXISTING SITE PHOTOS


























































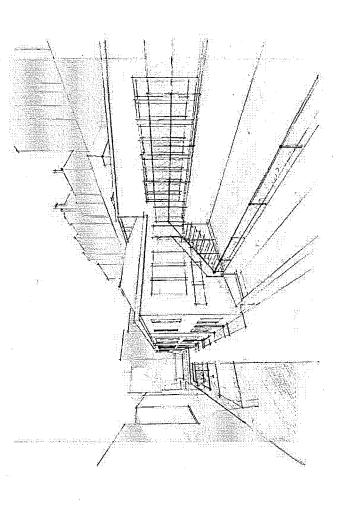


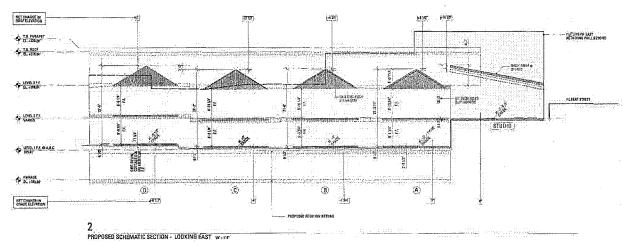












HOW BUTCH RESIST ADJUSTMENTS ARE DETERMINED.

1. TODGS AND SOOT AND OVERALL RESISTS OF ALL SOUTHER

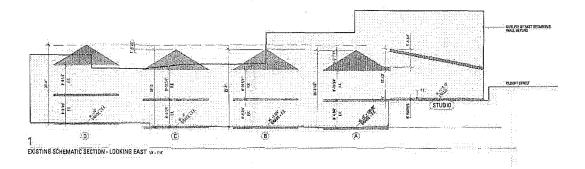
COTTOGS AND SOUTH ACTUS.

1. BUSINESS IN THE SOUTH ACTUS.

1. BUSINESS IN THE SOUTH ACTUS.

MINISTRUCTURE TO THE CARRIES.


MINISTRUCTURE TO THE CARR

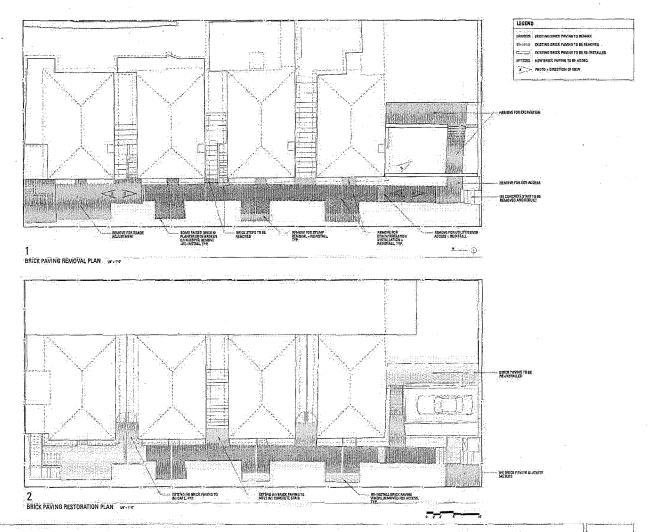


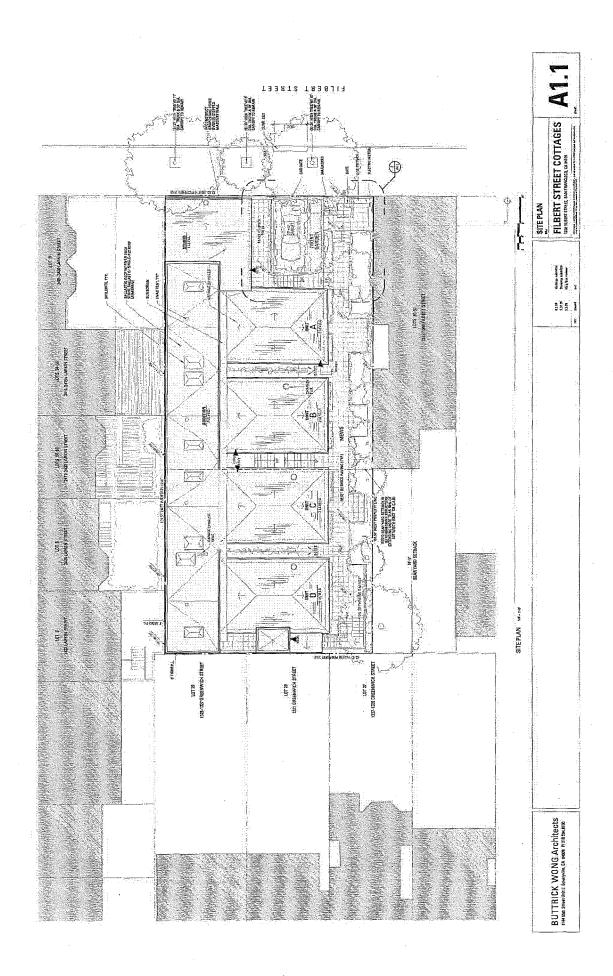
PROPOSED WEST ELEVATION: VF. 174

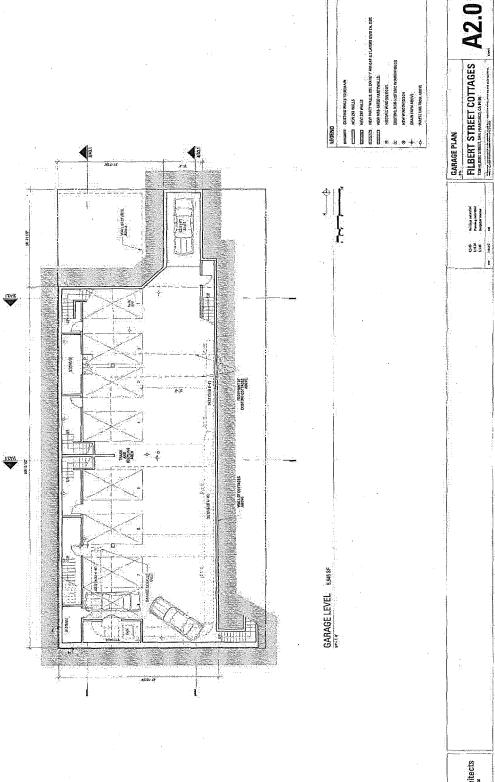
A0.8

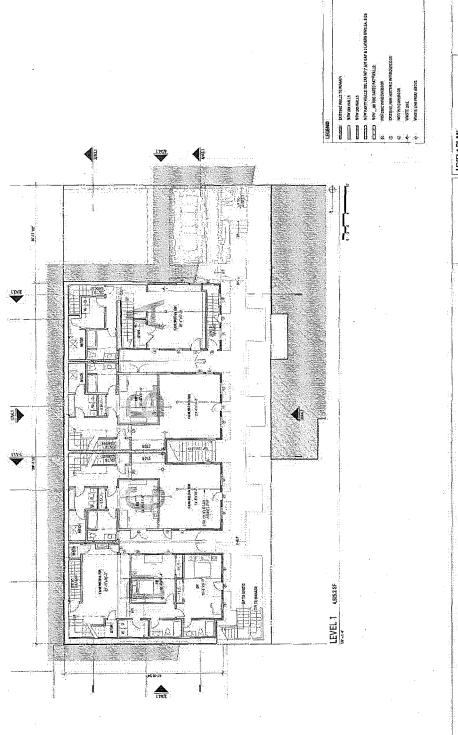
BUTTRICK WONG Architects





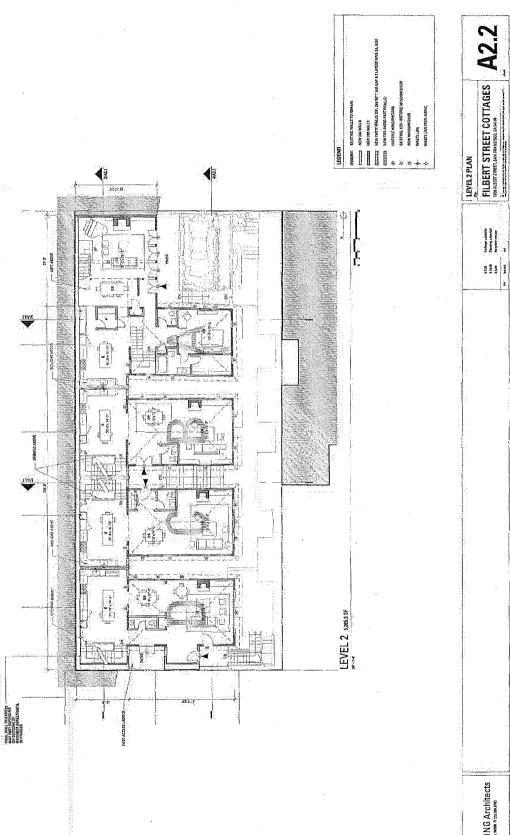


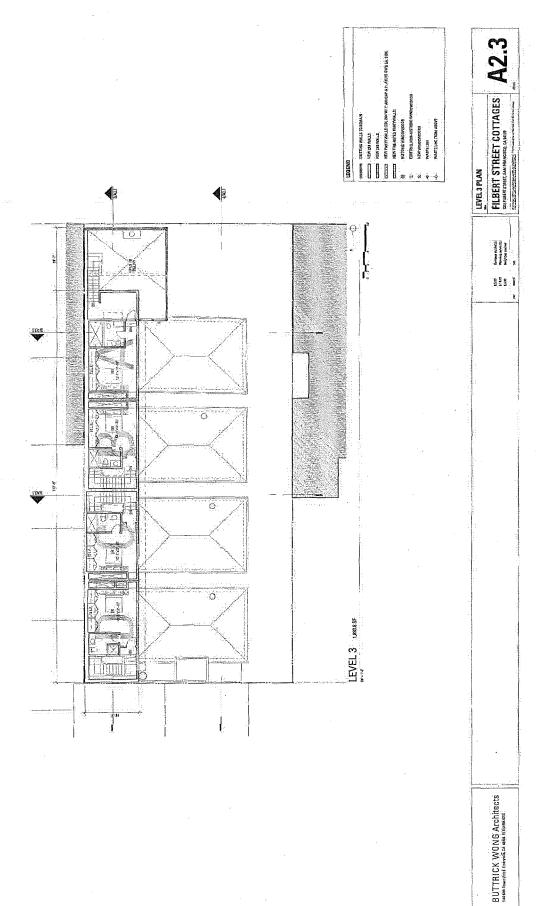


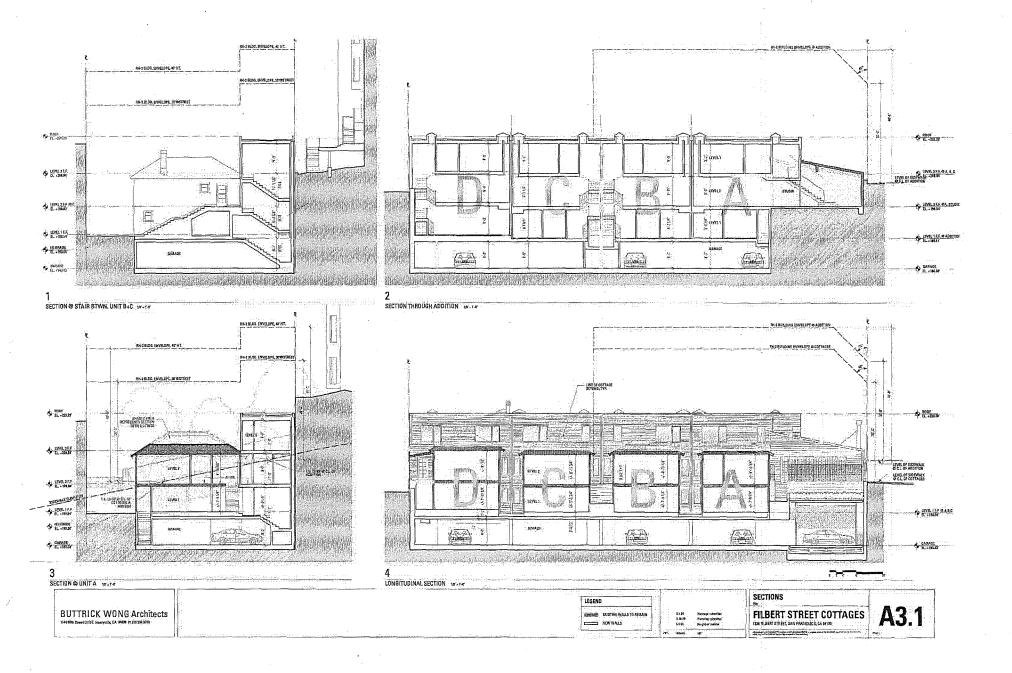


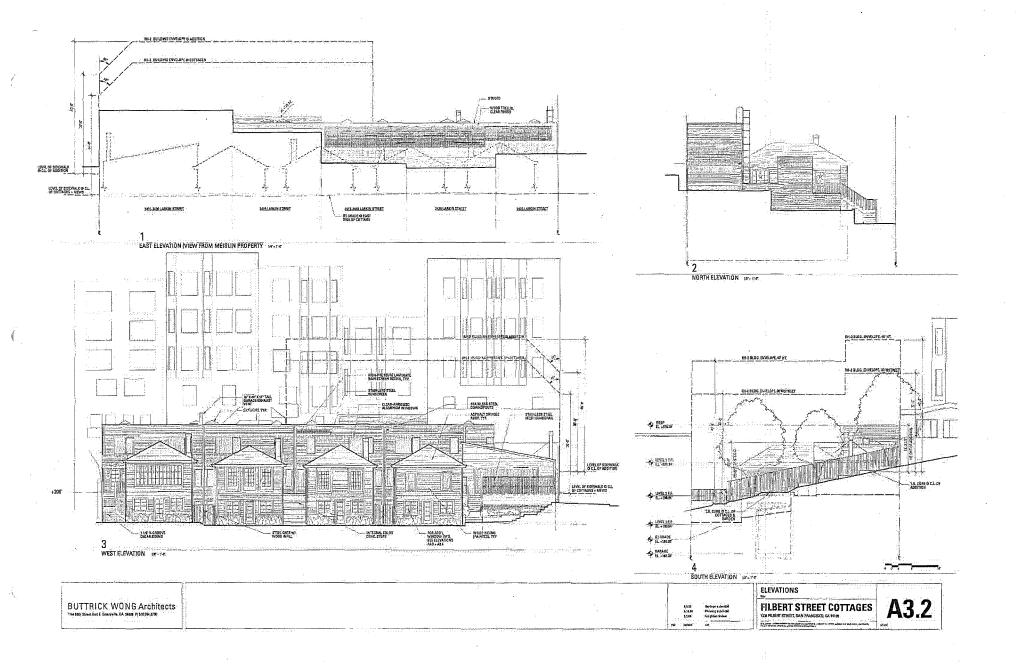
LEVEL PLAN
FILBERT STREET COTTAGES
TOTALGET STREET COTTAGES

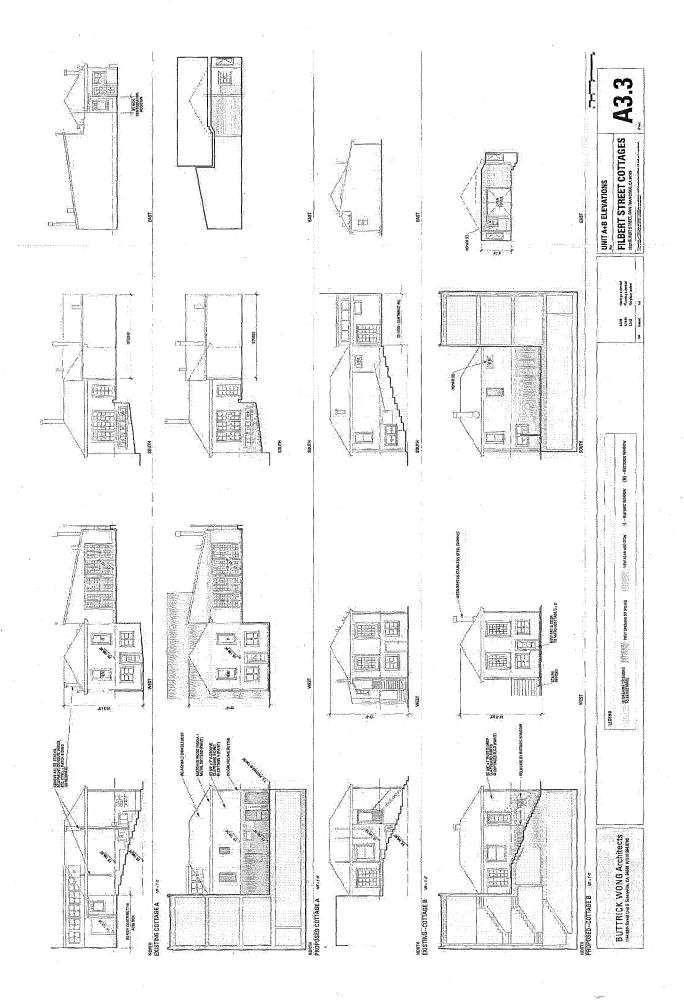
Heritap cometal Person schriftid Replacifieller

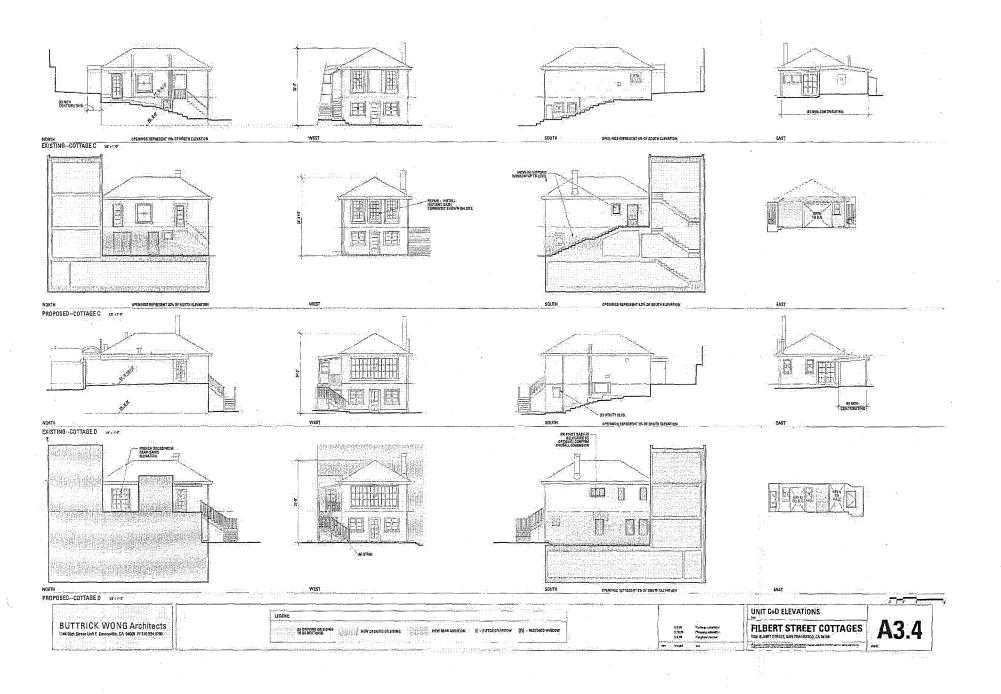


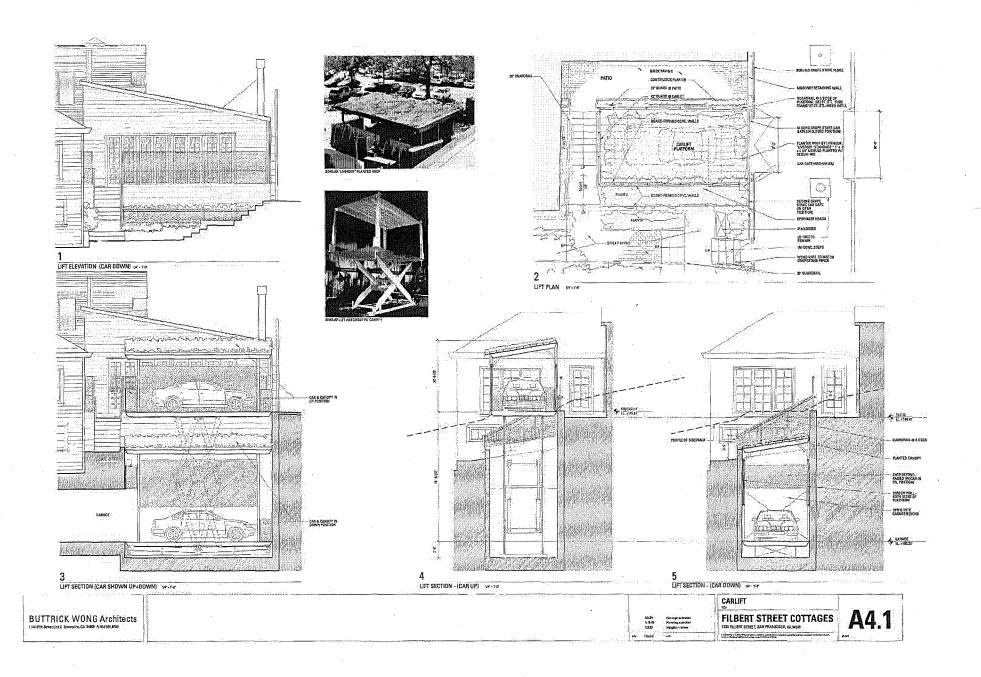


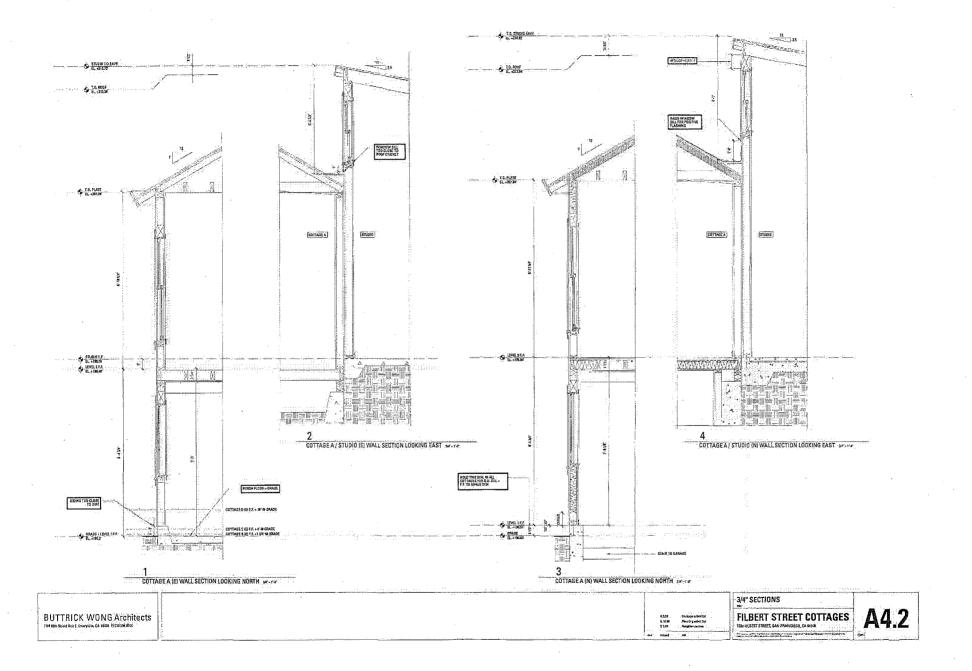


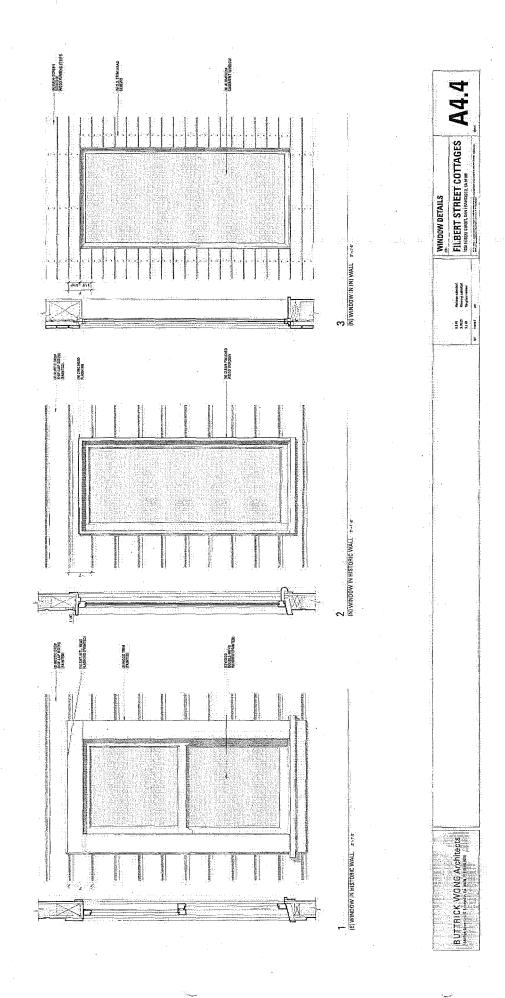


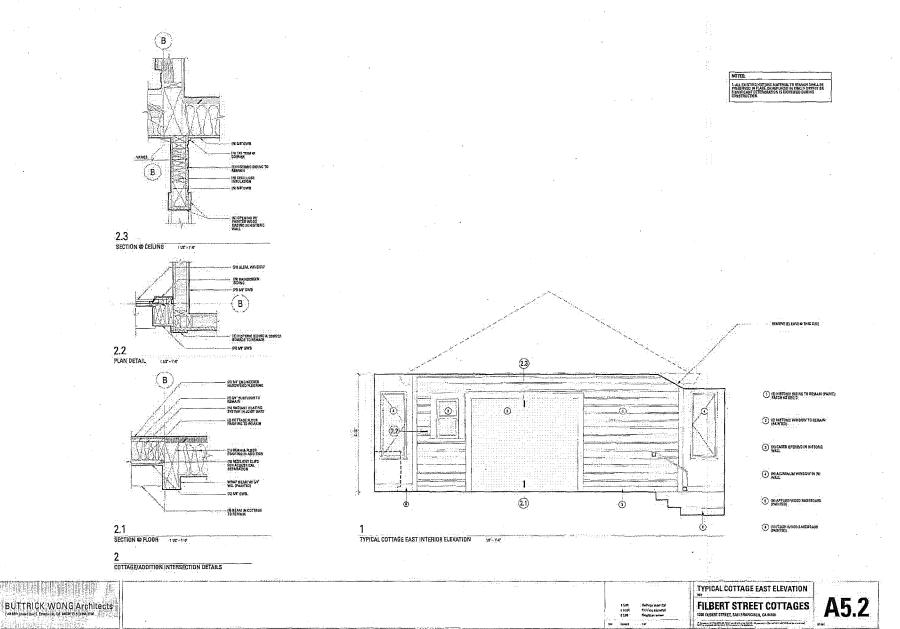



















MEWS AND COURT



EXISTING CONDITIONS

L 1 May 05, 2009

AERIAL

#### HISTORIC LANDSCAPE PALETTE



Promus verastiera var Atropuroureas Purple clinity plum

Constraints Wind burn, wask wood and breakage, a "trash tree"



Legiospermum Jaevigatum, Australian Tea Tree



Acer palmetum. Japanese Maple



Pittosporum tobito, Pittosporum



Buxus sempivicens, Boxwood



Flowering Shrubs [Understory]

Not specifically prescribed in the Report,

\* SOURCE : LANDMARK DESIGNATION REPORT.

JULY 21, 2001, CASE NO.: 2001,0232L

### NOTE REGARDING RECOMMENDED ALTERNATE TREE SPECIES :

SPECIES RECOMMENDED AS ALIEHNATES TO THOSE LISTED IN THE CULTURAL LANDSCAPE REPORT ARE SELECTED TO SHARE VALUES AND CHARACTERISTICS IE. C. COLOR, PEXTURE FATTERY, FORMADITY THOSE IN THE REPORT AND DO NOT AMOUNT TO A SIGNAPICANT IMPACT ON THE CULTURAL RESOURCE. THESE RECOMMENDED SPECIES ARE SELECTED BASEOON THEIR HORTICULTURAL VALUES RELATING TO SUITABILITY TO SAN FRANCISCO'S CLIMATE AND URBAN ENVIRONMENT. AND THEIR DISEASE RESISTANCE.

HISTORIC KEY PLAN\*

# PROPOSED LANDSCAPE PALETTE



Key

I. Buildings

Four 1907 Cottages A.D. Buth-Moubews (Raised 22" in 1951)

11. Fristmen of familiary and hardsenps which contillent to the site's great and himsers deatherst

Districted fieldped, whereby and trees TIE. Brick publisher

111. Major Contributors Plainte

n. 1 Print Struck
b. 11 print Struck
b. 11 printerstaurn
beetgenen deuerschian Teo,
trimmat en bedge,
d. posserse blangen
d. posserse blangen
d. posserse blangen
d. posserse blangen
d. posserse blangen
d. posserse blangen
d. posserse
d. posserse
d. posserse
d. posserse
d. posserse
d. posserse
d. posserse
d. posserse
d. posserse
d. posserse
d. posserse
d. posserse
d. posserse
d. posserse
d. posserse
d. posserse
d. posserse
d. posserse
d. posserse
d. posserse
d. posserse
d. posserse
d. posserse
d. posserse
d. posserse
d. posserse
d. posserse
d. posserse
d. posserse
d. posserse
d. posserse
d. posserse
d. posserse
d. posserse
d. posserse
d. posserse
d. posserse
d. posserse
d. posserse
d. posserse
d. posserse
d. posserse
d. posserse
d. posserse
d. posserse
d. posserse
d. posserse
d. posserse
d. posserse
d. posserse
d. posserse
d. posserse
d. posserse
d. posserse
d. posserse
d. posserse
d. posserse
d. posserse
d. posserse
d. posserse
d. posserse
d. posserse
d. posserse
d. posserse
d. posserse
d. posserse
d. posserse
d. posserse
d. posserse
d. posserse
d. posserse
d. posserse
d. posserse
d. posserse
d. posserse
d. posserse
d. posserse
d. posserse
d. posserse
d. posserse
d. posserse
d. posserse
d. posserse
d. posserse
d. posserse
d. posserse
d. posserse
d. posserse
d. posserse
d. posserse
d. posserse
d. posserse
d. posserse
d. posserse
d. posserse
d. posserse
d. posserse
d. posserse
d. posserse
d. posserse
d. posserse
d. posserse
d. posserse
d. posserse
d. posserse
d. posserse
d. posserse
d. posserse
d. posserse
d. posserse
d. posserse
d. posserse
d. posserse
d. posserse
d. posserse
d. posserse
d. posserse
d. posserse
d. posserse
d. posserse
d. posserse
d. posserse
d. posserse
d. posserse
d. posserse
d. posserse
d. posserse
d. posserse
d. posserse
d. posserse
d. posserse
d. posserse
d. posserse
d. posserse
d. posserse
d. posserse
d. posserse
d. posserse
d. posserse
d. posserse
d. posserse
d. posserse
d. posserse
d. posserse
d. posserse
d. posserse
d. posserse
d. posserse
d. posserse
d. posserse
d. posserse
d. posserse

PRIMERT STRUCT

HOW TO SCALE IN

724 1947 Studio Addition

waren. Grego stakes broce, brick wall, Australian Ten hodge a alt. T. Cercos penadensis. Redbud var. Ferest pensy

Shared Value Motole leaves. pink adring flowers



a alt. II Catinus coggyris, "Noyel purple". Purplo smoke tree

Sharod Vatues But pie leaves. proliffo ornamental projeta



Lapisspermam Taevigatum faultivach Australian Tes Tree



Acer painstum. Japanasa Wople



Pitrosporum topira, Pitrosporum



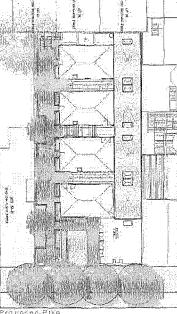
Busys samplyitens. Boxwood




Shrubs [UNDEASTORY]





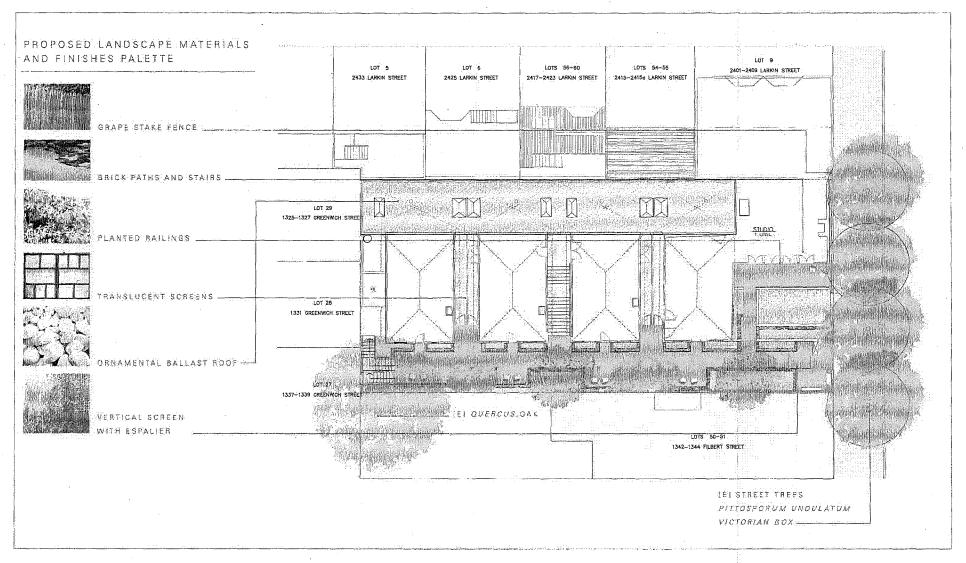


Proposed Plan



Front Entry Alternativo - Maplo at Garago Lift [TBD]







PROPOSED LANDSCAPE PLAN


a Pitti

L 3









EAST MEWS ELEVATION ALTERNATIVE Maple at Garage Lift LTSD)

PROPOSED COURT / MEWS ELEVATIONS

# BUSH COTTAGES/SCHOOL OF BASIC DESIGN & COLOR

1338 Filbert Street, San Francisco, California

## HISTORIC BUILDINGS SURVEY

August 11, 2010

#### HISTORIC BUILDINGS SURVEY

Bush Cottages/School of Basic Design and Color

(Filbert Street Cottages)

City and County of San Francisco, California

Location: 1338 Filbert Street, San Francisco, CA

(North side of Filbert Street centered between Polk and Larkin Streets)

Significance: [from Historic Resource Evaluation, page 2]

The [Bush Cottages/School of Basic Design and Color] are significant for their association with the aftermath of the 1906 Earthquake and Fire, their association with the life of Marian Hartwell, a faculty member of the California School of Fine Arts (now the San Francisco Art Institute), and as an example of vernacular post-earthquake period architecture with unique siting and court plan.

History: [from Historic Resource Evaluation, page 7]

Before the 1906 Earthquake and Fire, the property consisted of two lots, each containing a residence. Peter Mathews, a gardener, milkman and laborer lived at one of the houses. William Bush, a butcher, lived in the other house along with his wife, Mary E. Mathews, Peter Mathew's daughter. Ownership of the property transferred to Mary in 1887 and later to William Bush. After the 1906 Earthquake and Fire, William Bush requested permits to build the Filbert Street cottages as rental housing. The 1907 building permit includes rough sketches of the placement of four 20' x 30' wood frame buildings. A 1979 permit states that the cottages were originally constructed as single-family residences, each one-story with a basement for storage. 1907 water records show four families with four basins, baths, and water closets. The oronerty remained in the Bush family until 1946, when it was sold to Marian Hartwell.

Marion Hartwell was a faculty member at the California School of Fine Arts until 1940. In 1943, Hartwell, then a renter, built an addition to Cottage A to use as an art studio and classroom for her School of Basic Design and Color. The other cottages were used to house her students and other renters. Hartwell purchased the property in 1946, and in the 1950s she added the additions to the rear and reconfigured the cottages into ten units. She also added the brick walkways, patios and landscaping.

Description: [from Historic Resource Evaluation, pages 4-5]

The [Bush Cottages/School of Basic Design and Color] are situated on the north side of Filbert Street between Larkin and Polk Street in the Russian Hill Neighborhood of San Francisco. The property consists of four rectangular-plan cottages with rear additions and one attached rectangular-plan studio, all currently vacant and in poor condition. The site is 62.50° wide and 137.50° deep and is located below the grade of the sidewalk on Filbert Street. The site is nearly flat while the street and sidewalk of Filbert Street have a steep grade. Along Filbert Street the property is bordered by a wooden fence that rests on a stepped brick wall that is below grade. A wooden gate in the fence provides assess to concrete steps that descend to a walkway running in front of the cottages. The cottages are arranged in a row running the entire depth of the lot, with the studio at a higher grade than the cottages. The buildings on the property are minimally visible from Filbert Street because they are several feet below grade and blocked from view by a six foot high fence running along the sidewalk at the property line. The sidewalk contains mature street trees that screen almost entirely views to the property from the street.

The site is entered by descending a flight of stairs from Filbert Street to a brick paved path that runs north along the primary (west) facades of the cottages. The west facades contain the entries to the cottages. The brick pathway contains brick-edged planters. At the south end of the site, a brick pathway and flight of stairs lead up to the studio, which is bordered by a brick patio. Because of the change in grade, a concrete retaining wall supports the brick patio. A concrete retaining wall runs along the east edge of the property.

The four cottages are two-story, wood framed structures built in 1907. The cottages are referred to as A, B, C, and D running from Filbert Street to the north of the property. The cottages are roughly rectangular in plan and sit upon concrete foundations. The hipped roofs have shallow overhangs and are clad in asphalt shingles. The walls have horizontal wood siding. Each cottage has two units. Generally, the ground floor units have a living space, a small kitchen, and a bathroom, and are built into the slope of the hill (facing east) with windows on three sides. The lower units are entered directly from the main entry path at the west façade. A somewhat larger unit is located in the second story of each cottage, consisting of a variety of living spaces, a kitchen and bathroom, and windows on all four sides. The upper units are entered from wooden stairs located between the cottages. The rear façade of Cottage B features a non-historic rear addition that abuts the concrete retaining wall to the east, while the other cottages (which feature smaller non-historic rear additions) each have open space to the rear.

The studio, connected to Cottage A at the front of the property, is also wood framed with a single story and shed roof. It is accessed by a flight of brick stairs leading to a brick terrace off the main pathway. The studio's interior features a large living space and kitchen and is connected to Cottage A by a hallway on the north side of the studio.

Horizontal wood siding is common to all the structures and consists of two profiles of historic siding, either V-groove or rustic drop siding. All four cottages are capped by hipped roofs with shallow overhangs clad in asphalt shingles. Cottage D features boxed eaves, while the eaves of the other cottages are open. Windows vary from structure to structure, and include a mix of multiple-paned, wood-sash fixed and casement windows, double-hung wood-sash windows, and wood-sash awning windows. There are several installations of what appears to be multiple-paned, wood-frame glass doors, with door hardware still intact.

Summary of Alterations: [from Landmark Designation Report, page 5]

- 1943 Addition of a 600-square-foot art studio (to Building A).
- 1951 Addition of 22" height and interior reconfiguration to create second story living quarters (probably to Cottage C). Second story windows may have been added in C at this time. B and D may also have been altered at this time 1979 permit request describe them as buildings of 1000 square feet.
- 1953 Addition of a 323-square-foot room and bath, window at the rear of B.
- 1954 Window enlarged, Cottage A.

#### **Existing Conditions**

Currently vacant, the property and its structures are in poor condition. Building materials, doors and windows, and interiors are deteriorated and damaged. The landscape is also deteriorated, with most of the identified historic landscape feature missing, leaving only the brick pathways, steps and planters intact.

#### Sources:

Landmark Designation Report, Date July 12, 2001, Case No. 2001.02321.

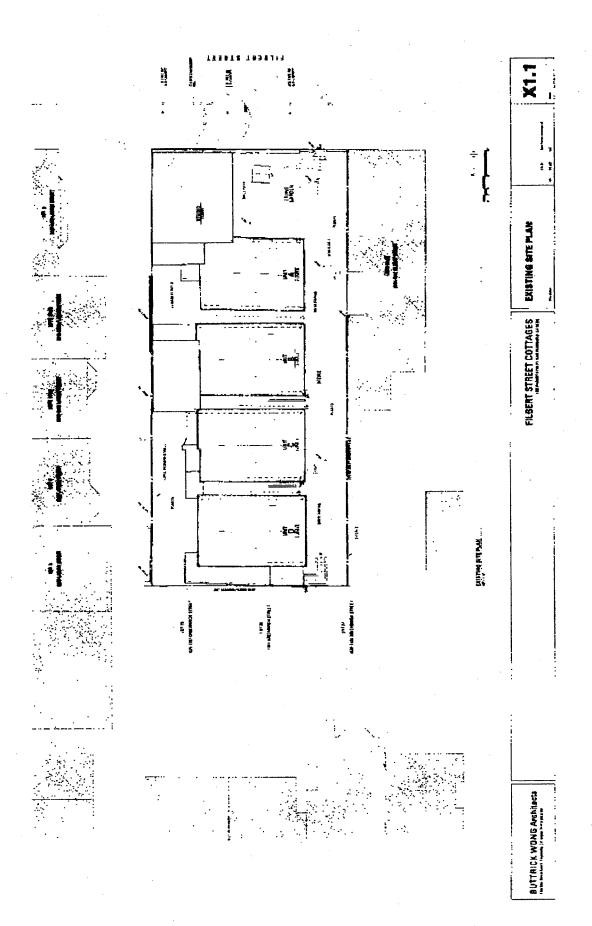
Page & Turnbull, Inc., Historic Resource Evaluation, 1338 Filbert Street Cottages, dated July 22, 2009.

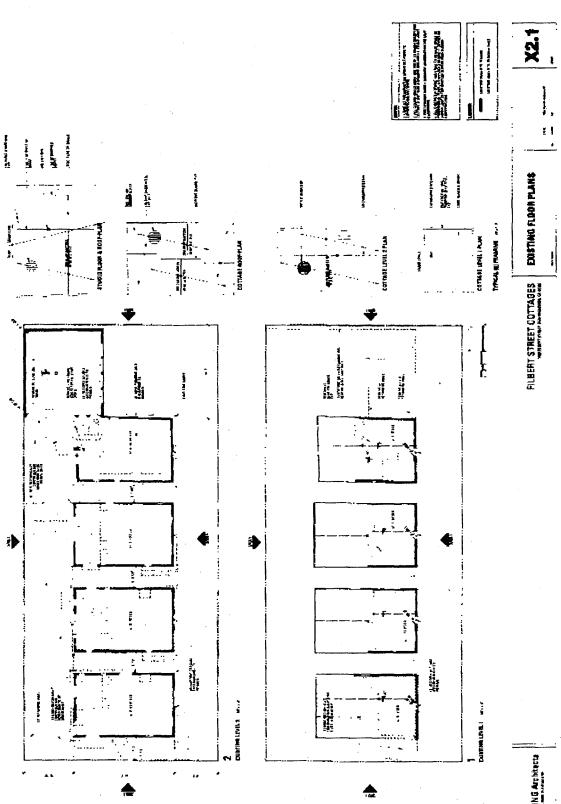
#### Preparers:

Mark Hulbert, Preservation Architecture, 446 17th Street #302, Oakland, CA 94612, <a href="mbulbert@earthlink.net">mbulbert@earthlink.net</a>, 510-418-0285.

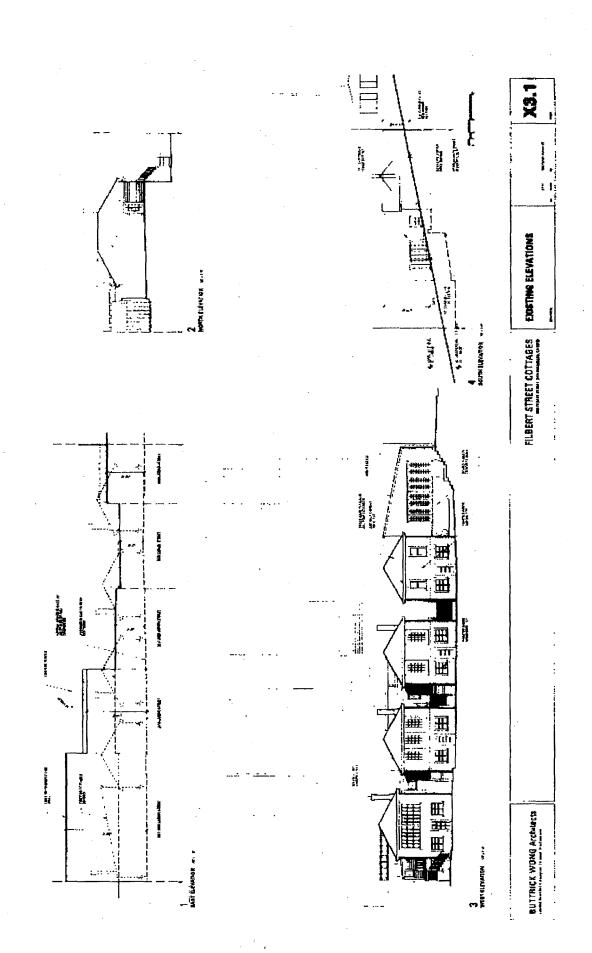
Frank Deras Photography, 118 Randolph Street, Napa, CA 94559, mail @frankderas.com, 707-252-4900.

Date of Historic Buildings Survey Publication: August 8, 2010





BUTTRICK WONG Architects



#### HISTORIC BUILDINGS SURVEY

Bush Cottages/School of Basic Design and Color (1338 Filbert Street Cottages)
City and County of San Francisco, California

INDEX TO PHOTOGRAPHS
Frank Deras Jr., Photographer
Photographs produced July 20th, 2010

#1 OVERALL VIEW FROM CORNER OF SITE, LOOKING NORTH

#2 VIEW OF WEST SIDE "STUDIO", LOOKING NORTHEAST

#3 VIEW OF WEST SIDE "COTTAGE A", LOOKING NORTH

#4 VIEW OF COURT BETWEEN COTTAGES "A & B", LOOKING NORTHEAST

#5 VIEW OF WEST SIDE "COTTAGE B", LOOKING NORTH

#6 VIEW OF COURT BETWEEN COTTAGES \*B & C\*, LOOKING NORTHEAST.

#7 VIEW OF WEST SIDE OF "COTTAGE C", LOOKING NORTH

#B VIEW OF COURT BETWEEN COTTAGES "C & D", LOOKING NORTHEAST

#9 VIEW OF WEST SIDE OF COTTAGES "A & B", LOOKING SOUTHEAST

#10 VIEW OF WEST SIDE OF COTTAGE "D", LOOKING NORTH

#11 VIEW OF WALKWAY FROM REAR OF PROPERTY, LOOKING SOUTHEAST

#12 VIEW FROM COURT BETWEEN "STUDIO", "COTTAGE A & B", LOOKING SOUTH

#13 VIEW FROM COURT BETWEEN "STUDIO", "COTTAGE A & B", LOOKING SOUTHWEST

#14 VIEW FROM LANDING OF ENTRY GATE, LOOKING NORTHWEST

#15 DETAIL VIEW OF DOOR AND WINDOW AT WEST SIDE OF "COTTAGE B", LOOKING NORTHEAST

#16 VIEW OF EAST SIDE OF "COTTAGE D", LOOKING NORTHWEST

#17 INTERIOR VIEW OF "COTTAGE D" SECOND FLOOR, LOOKING SOUTHWEST


#18 VIEW FROM FIRST FLOOR ENTRY DOOR INTO INTERIOR OF "COTTAGE B", LOOKING EAST

#19 INTERIOR VIEW AT SECOND FLOOR OF "COTTAGE B", LOOKING SOUTH


#20 INTERIOR VIEW AT "STUDIO", LOOKING EAST


#21 INTERIOR VIEW AT "STUDIO", LOOKING WEST

#22 INTERIOR VIEW AT SECOND FLOOR OF "COTTAGE A", LOOKING NORTH



#1 OVERALL VIEW FROM CORNER OF SITE, LOOKING NORTH HISTORIC BUILDING SURVEY






#3 VIEW OF WEST SIDE "COTTAGE A", LOOKING NORTH


HISTORIC BUILDING SURVEY




#4 VIEW OF COURT BETWEEN COTTAGES "A & B", LOOKING NORTHEAST





#5 VIEW OF WEST SIDE "COTTAGE B", LOOKING NORTH








#7 VIEW OF WEST SIDE OF "COTTAGE C", LOOKING NORTH HISTORIC BUILDING SURVEY














#13 VIEW FROM COURT BETWEEN "STUDIO", "COTTAGE A & B". LOOKING SOUTHWEST


HISTORIC BUILDING SURVEY

#15 DETAIL VIEW OF DOOR AND WINDOW WEST SIDE "COTTAGE B". LOOKING NORTHEAST










#21." TRIOR VIEW AT "STUDIO", LOOKING WEST



## Mills Act Historical Property Contract Pre-Approval Inspection Report

May 2016 1338 Filbert Street

**Property Information** 

Address: 1338 Filbert Street

Block/Lot: 0524/031, 0524/032, 0524/033, 0524/034

Zoning District: RH-2

Height & Bulk District: 40-X

Eligibility: San Francisco Landmark No. 232, 1338 Filbert Cottages,

#### **Owner Information**

Name: 1338 Filbert LLC

Contact: Dominique Lahaussois

David N. Low

Address: 30 Blackstone Court San Francisco, CA 94123

Phone: 203-570-7827

415-317-1976

Email: d lahaussois@msn.com

david.low@lazard.com

#### **Pre-Inspection**

☑ Application fee paid

☐ Record of calls or e-mails to applicant to schedule pre-contract inspection

4/26: meet with property owner to review draft application and terms of contract. 5/2: confirm receipt of application and schedule site visit

Inspection scheduled on: 5/12

**Inspection Overview** 

Date and	I time of in	spection: 5/20/16; 2:30pm
Parties p	resent: Sh	nannon Ferguson, Department staff; Katie Watt, Mark Hulbert, consultants
<b>☑</b> Provid	le applicar	nt with business cards
☑ Inform	applicant	of contract cancellation policy
☑ Inform	applicant	of monitoring process
Inspect p	roperty. If	multi-family or commercial building, inspection included a:
<u> </u>	<b>1</b> Thoroug	h sample of units/spaces
☐ Representative		
	1 Limited	
☑ Revie	w any rece	ently completed and in progress work to confirm compliance with Contract.
☑ Revie	w areas of	f proposed work to ensure compliance with Contract.
☑ Revie	w propose	ed maintenance work to ensure compliance with Contract.
	•	otograph any existing, non-compliant features to be returned to original ontract period. n/a
☑ Yes	□ No	Does the application and documentation accurately reflect the property's existing condition? If no, items/issues noted:
☑ Yes	□No	Does the proposed scope of work appear to meet the Secretary of the Interior's Standards? If no, items/issues noted:
☑ Yes	□ No	Does the property meet the exemption criteria, including architectural style work of a master architect, important persons or danger of deterioration or demolition without rehabilitation? If no, items/issues noted:
□ Yes	☑ No	Conditions for approval? If yes, see below.

# Mills Act Historical Property Contract Pre-Approval Inspection Report

May 2016 1338 Filbert Street

#### **Notes and Recommendations**

### Foundation/Structural

Subterranean garage constructed and seismic completed

#### **Exterior**

Historic siding salvaged and reinstalled

### Roof

Roof material replaced in kind. Roof form maintained.

## **Chimneys**

Retained and stabilized

## **Windows**

Historic windows retained and repaired or replaced in kind


### Landscape


Brick pathways salvaged and will be reinstalled.


## **Conditions for Approval**


None

# **Photographs**
















# Mills Act Historical Property Contract Pre-Approval Inspection Report

# May 2016 1338 Filbert Street





#### **BOARD of SUPERVISORS**



City Hall
1 Dr. Carlton B. Goodlett Place, Room 244
San Francisco 94102-4689
Tel. No. 554-5184
Fax No. 554-5163
TDD/TTY No. 554-5227

October 25, 2016

File No. 161097

Lisa Gibson Acting Environmental Review Officer Planning Department 1650 Mission Street, 4<sup>th</sup> Floor San Francisco, CA 94103

Dear Ms. Gibson:

On October 18, 2016, Supervisor Farrell introduced the following legislation:

File No. 161097

Resolution approving a Mills Act historical property contract between Dominique Lahaussois and David N. Low, the owners of 1338 Filbert Street, and the City and County of San Francisco, under Administrative Code, Chapter 71; and authorizing the Planning Director and the Assessor-Recorder to execute the historical property contract.

This legislation is being transmitted to you for environmental review.

Angela Calvillo, Clerk of the Board

By: Erica Major, Assistant Clerk Board of Supervisors

Attachment

c: Joy Navarrete, Environmental Planning Jeanie Poling, Environmental Planning

#### **BOARD of SUPERVISORS**



City Hall
1 Dr. Carlton B. Goodlett Place, Room 244
San Francisco 94102-4689
Tel. No. 554-5184
Fax No. 554-5163
TDD/TTY No. 554-5227

# MEMORANDUM

TO:

John Rahaim, Director, Planning Department

Carmen Chu, Assessor-Recorder, Office of the Assessor-Recorder

Jonas Ionin, Commissions Secretary, Historical Preservation Commission

FROM:

Erica Major, Assistant Clerk, Government Audit and Oversight Committee,

**Board of Supervisors** 

DATE:

October 25, 2016

SUBJECT:

LEGISLATION INTRODUCED

The Board of Supervisors' Government Audit and Oversight Committee has received the following proposed legislation, introduced by Supervisor Farrell on October 18, 2016:

File No. 161097

Resolution approving a Mills Act historical property contract between Dominique Lahaussois and David N. Low, the owners of 1338 Filbert Street, and the City and County of San Francisco, under Administrative Code, Chapter 71; and authorizing the Planning Director and the Assessor-Recorder to execute the historical property contract.

If you have any additional comments or reports to be included with the file, please forward them to me at the Board of Supervisors, City Hall, Room 244, 1 Dr. Carlton B. Goodlett Place, San Francisco, CA 94102.

c: Scott Sanchez, Planning Department
Lisa Gibson, Planning Department
AnMarie Rodgers, Planning Department
Aaron Starr, Planning Department
Joy Navarrete, Planning Department
Jeanie Poling, Planning Department
Edward McCaffrey, Office of the Assessor-Recorder