File No.	250468	Committee Item No.	2	
		Board Item No.		

COMMITTEE/BOARD OF SUPERVISORS

AGENDA PACKET CONTENTS LIST

	Committee: Government Audit and Oversight Board of Supervisors Meeting: Date: May 15, 2025 Date:					
Cmte Board Motion Resolution Ordinance Legislative Digest Budget and Legislative Analyst Report Youth Commission Report Introduction Form Department/Agency Cover Letter and/or Report MOU - FY2022-2024 - Clean MOU - FY2022-2024 - Redline Grant Information Form Grant Budget Subcontract Budget Contract / DRAFT Mills Act Agreement Form 126 - Ethics Commission Award Letter Application Public Correspondence			port			
OTHER	Mgmnt Dist Plan Oct 2024 Engineers Rpt Oct 2024 Boundary Map Yes Petition Tracker Petition Threshold Ltr 042525 Sample Ballot Ballot Affidavit					
Prepared by: Prepared by: Prepared by:	Monique Crayton	Date: May Date:	9, 2025			

balloting as required by law.

1	[Resolution of Intention - Renew and Expand - Dogpatch & Northwest Potrero Hill Green Benefit District]
2	
3	Resolution declaring the intention of the Board of Supervisors to renew a property-
4	based business improvement district known as the "Dogpatch & Northwest Potrero Hill
5	Green Benefit District" and to levy a multi-year assessment on all parcels in the
6	district; approving the management district plan and engineer's report, and proposed
7	boundaries map for the district; ordering and setting a time and place for a public
8	hearing of the Board of Supervisors, sitting as a Committee of the Whole, on July 22,
9	2025, at 3:00 p.m.; approving the form of the Notice of Public Hearing and Assessment
10	Ballot Proceeding, and Assessment Ballot; directing environmental findings; and
11	directing the Clerk of the Board of Supervisors to give notice of the public hearing and

1314

15

16

17

18

19

20

21

22

23

24

25

12

WHEREAS, Article XIIID of the California Constitution and the Property and Business Improvement District Law of 1994 (California Streets and Highways Code, Sections 36600 et seq., "1994 Act") authorize cities to establish property and business improvement districts funded by special assessments to promote the economic revitalization and physical maintenance of such districts; and

WHEREAS, Consistent with Section 36603 of the 1994 Act, the City adopted Article
15A of the San Francisco Business and Tax Regulations Code ("Article 15A") which augments
certain procedural and substantive requirements related to the formation of Green Benefit
Districts and the assessments on real property or businesses within such districts; and
WHEREAS, On July 31, 2015, via Resolution No. 301-15, the City established the

"Dogpatch & Northwest Potrero Hill Green Benefit District" and levied multi-year assessments on identified parcels in that district for the purpose of funding economic revitalization and

physical maintenance of the district, and this District is scheduled to expire on December 31, 2025; and

WHEREAS, The Board of Supervisors has received a petition to renew the GBD for an additional 15-year term expiring on December 31, 2040, signed by property owners who will pay 30 percent or more of the total amount of assessments, for the purpose of levying additional multi-year assessments on properties located in the district to fund property-related services, activities and improvements within the district; and

WHEREAS, A Management District Plan entitled the "Dogpatch & NW Potrero Hill Green Benefit District (GBD) Management District Plan" containing information about the proposed renewal of the district and assessments required by Section 36622 of the 1994 Act, including but not limited to maps showing all identified parcels located in the district, a description of the boundaries of the district, the name of the district, the amount of the proposed assessment for each identified parcel, the total annual amount chargeable to the entire district, the duration of the payments, the property-related services, activities and improvements to be funded by the assessments for each year and the maximum cost thereof, the method and basis upon which the assessments are calculated in sufficient detail to allow each property owner to calculate the amount of the assessment to be levied against his or her property, a statement that no bonds will be issued, the time and manner of collecting the assessments, and a list of the properties to be assessed (including assessor parcel numbers), is on file with the Clerk of the Board of Supervisors in File No. 250468, which is hereby declared to be a part of this Resolution as if set forth fully herein; and

WHEREAS, A detailed engineer's report supporting the assessments within the proposed district, prepared by Terrance E. Lowell, California Registered Professional Engineer No. 13398, titled "Dogpatch & NW Potrero Hill Green Benefit District Engineer's

1 Report" (the "District Assessment Engineer's Report"), is on file with the Clerk of the

Board of Supervisors in File No. 250468, which is hereby declared to be a part of this

Resolution as if set forth herein; and

WHEREAS, A Proposed Boundaries Map, submitted pursuant to California Streets and Highways Code, Section 3110, is on file with the Clerk of the Board of Supervisors in File No. 250468, which is hereby declared to be a part of this Resolution as if set forth fully herein; now therefore, be it

RESOLVED, That the Board of Supervisors declares as follows:

Section 1. Pursuant to Section 36621(a) of the 1994 Act and Article 15A, the Board of Supervisors declares its intention to renew the property and business improvement district known as the "Dogpatch & Northwest Potrero Hill Green Benefit District" (the "District") for a period of 15 years, and to levy and collect assessments against all identified parcels of real property in the District for a period of 15 years, commencing with Fiscal Year (FY) 2025-2026, subject to approval by a majority of the property owners in the District who cast assessment ballots, which ballots shall be weighted according to the proportional financial obligations of the affected properties. No bonds will be issued. District operations will commence on or about January 1, 2026, following collection of the assessments for FY2025-2026 and disbursement of the assessment proceeds to the nonprofit owners' association that will administer the property-related services, activities and improvements in the District pursuant to Section 36651 of the 1994 Act and a written agreement with the City.

Section 2. Nonpayment of assessments will have the same lien priority and delinquent payment penalties and be subject to the same enforcement procedures and remedies as the ad valorem property tax. All delinquent payment of assessments will be subject to interest and penalties. The City Treasurer and Tax Collector will enforce imposition of interest and penalties and collection of assessments pursuant to the 1994 Act, Article 15A and the San

1	Francisco Business and Tax Regulation Code, Article 6, as each may be amended from time
2	to time.
3	Section 3. The Board of Supervisors hereby approves the Management District Plan
4	and District Assessment Engineer's Report, including the estimates of the costs of the
5	property-related services, activities and improvements set forth in the plan, and the
6	assessment of said costs on the properties that will specially benefit from such services,
7	activities and improvements. The Clerk of the Board shall make the Management District
8	Plan, District Assessment Engineer's Report and other documents related to the District and
9	included in the record before the Board of Supervisors available to the public for review during
10	normal business hours, Monday through Friday 8:00 a.m. through 5:00 p.m., excluding legal
11	holidays.
12	Section 4. The Board of Supervisors hereby approves the Proposed Boundaries Map
13	showing the exterior boundaries of the District. The proposed District contains two zones,
14	Zone I and Zone II.
15	Zone I of the proposed district contains approximately 1,612 identified parcels, located
16	on approximately 48 whole or partial blocks.
17	Specifically, the Zone I District boundaries are:
18	 Mariposa Street from Iowa Street to Illinois Street (South side only)
19	 Illinois Street from Mariposa Street to Cesar Chavez Street (West side only)
20	Cesar Chavez Street from Illinois Street to Pennsylvania Street (North side only)
21	 Pennsylvania Street from Cesar Chavez Street to 22nd Street (East side only)
22	 22nd Street from Pennsylvania to Iowa Street (North side only)
23	 Iowa Street from 22nd Street to Mariposa Street (East side only)
24	

1	 Tunnel Top Park Cesar Chavez Street (North side only) north past 25th Street to
2	parcel 4224015; 25th Street from Pennsylvania to parcel 4224-160-162 at Texas
3	traveling north to include parcel 4224-040.
4	Zone II of the proposed District contains approximately 356 identified parcels, located
5	on approximately 19 whole or partial blocks.
6	Specifically, Zone II District boundaries are:
7	16th Street from Potrero Avenue to Kansas Street (south side only) (completely)
8	encompassing parcel 3958-006)
9	 Kansas Street from the northeast corner of parcel 3958-006 traveling south
10	along the eastern perimeter of the parcel for 100 feet, then traveling west along
11	the southern perimeter of the parcel for 100 feet, then traveling south to the
12	southeast corner of 20th Street
13	 19th Street from southeast corner of parcel 4029-022 to Potrero Avenue (North
14	side only);
15	 19th Street (South side only) from Kansas Street to Utah Street including parcel
16	4076-021
17	 Potrero Avenue from 19th Street to 16th Street (East side only)
18	 20th Street (North side only) from Kansas to Utah including parcel 4076-011
19	
20	Reference should be made to the detailed maps and the lists of parcels identified by
21	Assessor Parcel Number that are contained in the Management District Plan, in order to
22	determine which specific parcels are included in the Dogpatch & Northwest Potrero Hill Green
23	Benefit District.

Section 5. A public hearing on the establishment of the District, and the levy and

collection of assessments starting with fiscal year 2025-2026 and continuing through FY2040-

24

1 2041, shall be conducted before the Board of Supervisors, sitting as a Committee of the 2 Whole, on July 22, 2025, at 3:00 p.m., or as soon thereafter as the matter may be heard in the 3 Board's Legislative Chamber, Second Floor, City Hall, 1 Dr. Carlton B. Goodlett Place, San 4 Francisco, California, 94102. At this public hearing, the Board of Supervisors will hear public 5 testimony regarding the proposed renewal of the District, assessments, boundaries of the 6 District, including testimony from all interested persons for or against renewal of the District, 7 the extent of the District, the levy of the assessments, the furnishing of specific types of 8 property-related services, improvements and activities, and other matters related to the 9 District. The Board of Supervisors may waive any irregularity in the form or content of any 10 written protest, and at the public hearing may correct minor defects in the proceedings. All 11 protests submitted by affected property owners and received prior to the conclusion of the 12 public testimony portion of the public hearing shall be tabulated to determine whether a

Section 6. The Board of Supervisors hereby approves the form of the Notice of Public Hearing and Assessment Ballot Proceeding, and Assessment Ballot which are on file with the Clerk of the Board of Supervisors in File No. 250468 and which are declared to be a part of this Resolution as if set forth fully herein.

Section 7. The proposed property-related services, improvements or activities for the District include Maintenance, Capital Improvements, Accountability, Transparency & Citizen Services, and Operations & Contingency/Reserves:

Maintenance: Maintenance includes, but is not limited to, maintenance care for new and existing street trees, the maintenance and repair of irrigation systems, graffiti abatement patrol officers to patrol graffiti hotspots, responses to requests for the removal of trash and debris, pruning of shrubs, weed removal and fertilization, and the setting aside for the first year only assessment funds to improve the maintenance of specific spaces.

majority protest exists.

13

14

15

16

17

18

19

20

21

22

23

24

Capital Improvements: Capital Improvements includes, but is not limited to: (1)
improvements to existing public realm areas, such as providing new playground equipment,
new trash and recycling receptacles, new park benches, and new irrigation systems; (2) the
development of new public realm areas, such as new parks, parklets, and plazas, planting
new trees and related bulb-outs, installing street furniture, and constructing traffic-calming
round-about, green spaces, at wide street intersections; and (3) developing green
infrastructure, such as providing new recycled water collection and distribution systems, new
storm water capture systems, new rainwater/storm water cisterns, and the installation of
energy generation and distribution systems.

Accountability, Transparency, & Citizen Services: Accountability, Transparency, & Citizen Services includes, but is not limited to: (1) management of District affairs, such as the finances and contracts for services, management of the relationship with the City, and management of volunteer staff for the District; (2) performing marketing and communications for the District, including, without limitations, the management of public relations and media relations; (3) development of public communication and accountability, including, without limitation, designing and updating the District's website, designing and updating the District's smart phone application, and the development an outreach campaign to the City and the media to ensure understanding of the purpose, work, and accomplishments of the District; and (4) strategic planning, including, without limitation, updates to the District's "Green Vision Plan," to convey the values, mission, goals and accomplishments of the District.

Operations & Contingency/Reserves: Operations & Contingency/Reserves, includes, but is not limited to, the acquisition of insurance for operations and services, providing for the expense of audit or financial reviews, and providing for potential cost overruns for maintenance and improvement services up to 10%.

Section 8. Within the area encompassed by the proposed District, the City currently
provides services at the same level provided to other similar areas of the City. It is the intent
of the Board of Supervisors to continue to provide the area encompassed by the District with
the same level of services provided to these other similar areas of the City. The
establishment of the District will not affect the City's policy to continue to provide the same
level of service to the areas encompassed by the District as it provides to other similar areas
of the City during the duration of the District.

Section 9. The annual total assessments proposed to be levied and collected for the first year of the District (FY2025-2026) is estimated to be \$ 900,190. The assessments for years two through fifteen (FYs 2026-2027 through 2040 - 2041) may be increased from one year to the next by a percentage that does not exceed either the change in the Consumer Price Index for All Urban Consumers in the San Francisco-Oakland-San Jose Consolidated Metropolitan Statistical Area (the "CPI"), or seven percent (7%), whichever is less. A parcel's assessment also may increase in the event of future development of the parcel, based on the assessment methodology in the Management Plan and Engineer's Report.

Section 10. Environmental Findings. Following the approval of this Resolution, the Planning Department shall determine whether the actions contemplated in this Resolution are in compliance with the California Environmental Quality Act (California Public Resource Code, Sections 21000 et seq.), and respond in writing to the Clerk of the Board of Supervisors prior to the Board's public hearing on the renewal of the District on July 22, 2025, at 3:00 p.m.

Section 11. The Clerk of the Board is directed to give notice of the public hearing as provided in California Streets and Highways Code, Section 36623, California Government Code, Section 53753, California Constitution, Article XIIID Section 4, San Francisco Charter, Section 16.112, and San Francisco Administrative Code, Section 67.7-1.

FINAL

Dogpatch & NW Potrero Hill Green Benefit District (GBD)

Management District Plan

For Renewal of
A Property-Based
Green Benefit District
In the City and County of San Francisco

October 2024

Prepared By Urban Place Consulting Group, Inc.

Prepared pursuant to the State of California Property and Business Improvement District Law of 1994 as amended and augmented by Article 15 of the San Francisco Business and Tax Regulations Code and Article XIIID of the California Constitution to create a property-based business improvement district

Table of Contents

For the Dogpatch & NW Potrero Hill Green Benefit District (GBD) San Francisco, California

CONTENTS

Section Number	Page Number	
1. Management District Plan Summary	3 - 7	
2. Green Benefit District Boundaries + Map	7 - 10	
3. District Improvement and Activity Plan	11 - 15	
4. Assessment Budget	15-16	
5. Assessment Methodology	16 - 29	
6. Governance	29	
7. Implementation Timetable	30	
8. Assessment Roll-Year 1	30 - 66	

Attachment

A. Engineer's Report

Section 1 Management District Plan Summary

The Dogpatch & NW Potrero Hill Green Benefit District ("GBD") is being renewed, pursuant to the California Constitution and the Property and Business Improvement District Law of 1994, as amended and augmented by Article 15A of the San Francisco Business and Tax Regulations Code.

Developed by the GBD Renewal Steering Committee, a committee of the Dogpatch & NW Potrero Hill Green Benefit District (GBD) Board of Directors, in coordination with the San Francisco Office of Public Works, the GBD Management District Plan describes how the GBD will improve and convey special benefits to assessed parcels located within the Dogpatch & NW Potrero Hill Green Benefit District (GBD) area. The GBD will provide services that create and care for green, resilient, and vibrant urban spaces across Dogpatch and NW Potrero Hill. The properties within the boundaries of both zones of the GBD are a mix of residential, commercial, industrial and green spaces. Services and improvements provided by the District are designed to provide special benefits to each of these property types. The programs will enhance the social, physical and mental health of residents and workers.

Since its establishment in 2015, the GBD has maintained and improved 110,000 sq ft of parks and greenspaces, adding seating, paths, gathering areas, and sports and exercise amenities. The GBD has added an additional 36,800 sq ft of greenspace in the district and has replaced 20,000 sq ft of asphalt and concrete with permeable landscaping. The GBD has secured enhanced amenities for the district by agreeing to maintain street trees and sidewalks gardens and similar streetscape projects.

Location	The Dogpatch & NW Potrero Hill Green Benefit District (GBD) comprises two distinct zones: (1) the Dogpatch Neighborhood and (2) NW Potrero Hill. (See Maps)	
Boundary	See Section 2, page 7 and map, pages 9-11.	
Improvements, Activities, Services	The GBD will finance activities and improvements that will provide direct benefit to the assessed parcels, to improve the District's environment in the following ways:	
	Maintenance and Capital Improvements District-wide public realm maintenance may include, but is not limited to: - Tree care - including pruning, watering and new trees - Irrigation systems management - maintain and repair irrigation systems and supply water - Graffiti patrol - graffiti removal	

- Trash & debris patrol litter and debris pick-up
- sidewalk repair
- Horticulture
- Weed removal
- Turf care

Capital Improvement Programs may consist of, but are not limited to, the following:

- Improvements to the existing public realm such as: playground equipment, trash and recycling receptacles, new park benches, new lighting systems, new wayfinding signage, landscaping, irrigations systems, stormwater retention systems, new gardens, dog runs and dog parks
- Development of new public realm may include but is not limited to: green spaces, new street trees, bulb-outs, street furniture, and traffic calming green islands
- Development of green infrastructure may include but is not limited to: new recycled water collection and distribution systems, stormwater capture, enhance existing green infrastructure

Outreach & Advocacy

These programs may include but are not limited to the following:

- Marketing and communications
- Public relations
- Website and social media
- Activation of public spaces with events
- Coordination with city agencies

Operations & Contingency Reserves

Administrative staff oversees the GBD's services which are delivered seven days a week. Administrative operations also include accounting, financial, insurance, professional services and legal.

Budget			
	EXPENDITURES	TOTAL BUDGET	% of Budget
	Maintenance & Capital Improvements	\$674,893	75%
	Outreach & Advocacy	\$64,086	7%
	Operations	\$161,211	18%
	Total Expenditures	\$900,190	100.00%
	REVENUES		
	Assessment Revenues	\$882,186.20	98%
	General Benefit (other revenue)	\$18,003.80	2%
	Total Revenues	\$900,190	100.00%
Method of Financing	Levy of assessments upon real property that specially benefit from improvements and activities.		
Assessments	The method of apportioning benefits to parcels within the GBD reflects the proportional special benefit that each property receives from the GBD services, activities and improvements, based upon the characteristics for each parcel. The services include public realm area maintenance, capital improvements, outreach & advocacy and organizational operations. The assessments are allocated among the specially benefiting parcels based on lot square footage, building square footage and land use.		

	Assessment rates by parcel land use	Zone 1	Zone 2
	Commercial/residential/other parcels (standard rate)	\$0.1136	\$0.1136
	Vacant parcels (standard rate)	\$0.1136	\$0.1136
	Industrial parcels (weighted at 50%)	\$0.0568	\$0.0568
	Green parcels (weighted at 25%)	\$0.0284	\$0.0284
	Limited access parcels (weighted at 12.5%)	\$0.0142	\$0.0142
Annual Assessment Increase	Expenditures may require an annual adjustment up or down to continue the intended level of programs and services. In no case shall these annual assessment increases exceed 7%. Total assessment revenue may also increase based on development in the District. The determination of annual adjustments in assessment rates will be subject to the approval of the GBD's Board of Directors		
City Services	The City and County of San Francisco has established and documented the base level of pre-existing City services. The GBD will not replace any pre-existing general City services.		
Collection	GBD assessments generally appear as a separate line item on the San Francisco City and County property tax bills.		
District Governance	The City will contract with the Owners' Association (the Dogpatch & NW Potrero Green Benefit District (GBD)) to provide the day-to-day operations and carry out the services as provided for in this Management District Plan.		
District Renewal	GBD renewal requires property owner approval through a two-step voting process in which the votes are weighted		

Duration	District are equal to or greater than those opposed, the Board of Supervisors may vote to establish the GBD. The Dogpatch & NW Potrero Hill GBD will have a 15-year life beginning July 1, 2025 and ending December 31, 2040.
	Ballots are weighted by the amount of assessment to be paid. If returned ballots voting in support of renewing the
	Supervisors. 2. If the Board of Supervisors adopts a "resolution of intent" to establish the District, the property owners will receive notice of the proposed assessment and a Ballot, with instructions on how to return the Ballot to the City.
	according to the proportional financial obligation of each affected property. The voting process is as follows: 1. Property owners representing at least 30% of assessments proposed to be levied must submit a signed petition to the San Francisco Board of

Section 2 Dogpatch & NW Potrero Hill Green Benefit District (GBD) Boundaries

The Dogpatch & NW Potrero Hill GBD comprises 2 distinct zones: (1) the Dogpatch Neighborhood and (2) NW Potrero Hill (see Page 9-11 – Maps of the Management Plan).

Zone I – Boundary Description:

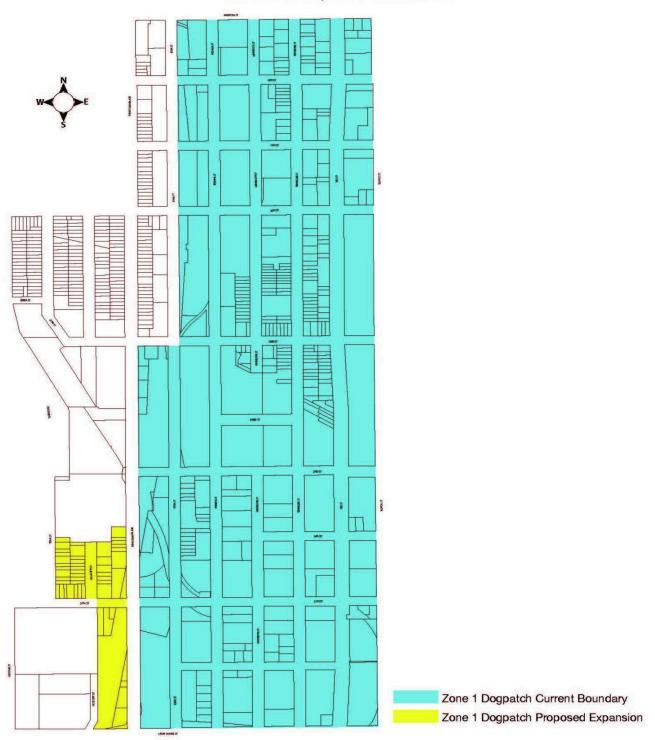
- Mariposa Street from Iowa Street to Illinois Street (South side only)
- Illinois Street from Mariposa Street to Cesar Chavez Street (West side only)
- Cesar Chavez Street from Illinois Street to Pennsylvania Street (North side only)
- Pennsylvania Street from Cesar Chavez Street to 22nd Street (East Side Only)
- 22nd Street from Pennsylvania to Iowa Street (North Side Only)
- Iowa Street from 22nd Street to Mariposa Street (East Side Only)
- Tunnel Top Park Cesar Chavez Street (north side only) north past 25th Street to parcel 4224015; 25th Street from Pennsylvania to parcel 4224-160-162 at Texas Street traveling north to include parcel 4224-040

Zone II – Boundary Description:

- 16th Street from Potrero Avenue to Kansas Street (South side only) (completely encompassing parcel 3958-006)
- Kansas Street from the northeast corner of parcel 3958-006 traveling south along the eastern perimeter of the parcel for 100 feet, then traveling west along the southern perimeter of the parcel for 100 feet, then traveling south to the southeast corner of 20th Street
- 19th Street from southeast corner of parcel 4029-022 to Potrero Avenue (North side only)
- 19th Street (South side only) from Kansas Street to Utah Street including parcel 4076-021
- Potrero Avenue from 19 Street to 16 Street (East side only)
- 20th Street (north side only) from Kansas to Utah include parcel 4076-011

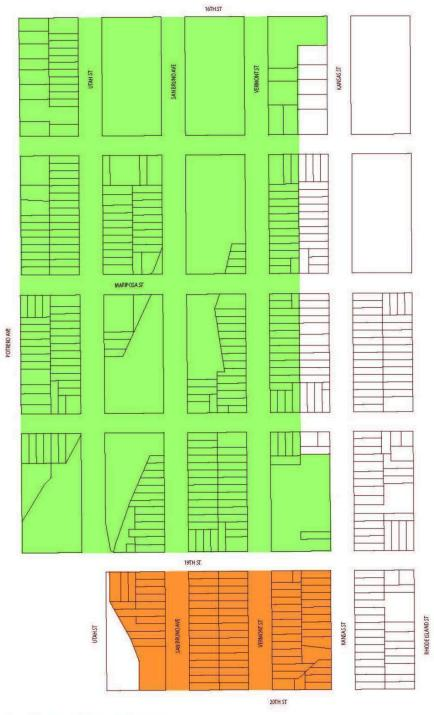
Green Benefit District

Zone 1 Dogpatch Current & Proposed Boundaries



Green Benefit District

Zone 2 NW Potrero Hill Current & Proposed Boundaries





Section 3 District Improvement and Activity Plan

Process to Renew the GBD and its Improvement and Activity Plan

In November of 2012, a group of community leaders from the Dogpatch and NW Potrero Hill neighborhoods convened with Build Public, a D.B.A of UP Urban Inc., a local non-profit organization, to explore the potential of forming a Green Benefit District ("GBD"). The community's goals for a GBD were defined as:

- a desire to improve maintenance of existing publicly accessible green spaces, including open space, and parks, informal community gardens, and sidewalk greenings;
- to develop new "green infrastructure";
- to improve the long term ecological health of the neighborhood; and,
- to fund the creation of new open spaces, parks and gardens.

A GBD Formation Committee (the "Formation Committee") made up of landowners, tenants, developers, condominium owners, renters and advocates for open space, parks, and gardens was established to guide the formation process and ensure that a diversity of community opinions and voices were incorporated into the GBD's vision, mission, and budget proposals to the community. After 8 months of extensive outreach, public meetings, and a professionally designed survey, querying residents about their interest and goals, NW Potrero Hill and the Dogpatch emerged as the two areas with the greatest support for the formation of a GBD.

The Resolution to Establish the GBD was approved by the San Francisco Board of Supervisors on July 31, 2015. The Department of Public Works indicated its intent to accept management and oversight of the GBD in an agreement dated November 17, 2015. That agreement was approved by the Board of Supervisors on December 16, 2015.

Since its establishment, the GBD has maintained and improved 110,000 sq ft of parks and greenspaces, adding seating, paths, gathering areas, and sports and exercise amenities. The GBD has added an additional 36,800 sq ft of greenspace in the district and has replaced 20,000 sq ft of asphalt and concrete with permeable landscaping. The GBD has secured enhanced amenities for the district by agreeing to maintain street trees and sidewalks gardens installed as part of streetscape projects.

In the late summer of 2023, the GBD Board of Directors created a Renewal Steering Committee to renew the GBD after it expires in July 2025. The mission of the Dopatch & NW Potrero Hill GBD is to clean, maintain, enhance and expand public realm areas in the Dogpatch & NW Potrero Hill neighborhoods. The GBD will continue to provide the following benefits to the property owners and other stakeholders of the district:

Provide maintenance of Public Realm areas in the GBD as defined by Subsection 15A.2(1) of

the San Francisco Business and Tax Regulation Code. Public Realm areas are outdoor spaces open to the public that include but are not limited to parks, plazas, parklets, sidewalks, unimproved areas, landscaped areas and gardens.

- Support capital improvements to Public Realm areas.
- Provide owners with direct oversight in the administration of all funds and a high-level of transparency and accountability in how funds are spent.
- Provide a steady source of revenue and leverage local GBD capital.
- Distribute costs and benefits fairly and proportionately across property owners in the GBD.

The proposed services are based on the needs of the GBD and will provide particular and distinct benefits to each of the GBD parcels. The services provided by the GBD are designed to meet the needs of the retail, residential, parking, non-profit, publicly-owned, office, and mixed-use parcels that make up the GBD and provide special benefit to each of the assessed parcels. The services are provided only to the assessed parcels and are not provided to parcels outside the GBD.

The total improvement and activity plan budget for the GBD in 2025 is projected at \$900,190. Of the total budget, \$882,186.20 is attributable to providing special benefits and is therefore funded by property assessments. General benefit from the GBD budget is calculated to be \$18,003.80 and is not funded by assessment revenue. The budget is made up of the following components:

Maintenance and Capital Improvements

The capital improvements plan includes improvement of existing public realm areas, the creation of new public realm areas and the establishment of new green infrastructure in the GBD. The maintenance service plan for the GBD includes activities like tree care, graffiti removal, trash and debris removal and maintenance for all public realm areas in the GBD. The special benefit to parcels from these services includes increased safety and security, reduced maintenance costs, as well as increased commercial activity which directly relates to increases in lease rates, and increased usage and quality of life for district businesses and residents.

Outreach and Advocacy

Programs may consist of but are not limited to, the following: branding, communication, activation of public spaces, media relations, website, social media, and stakeholder outreach.

Operations

The improvements and activities of the GBD are managed by a professional staff that requires centralized administrative support. Administration staff oversee the GBD's services, which are delivered seven days a week. Administration staff actively work on behalf of the GBD parcels and advocate to ensure that City and County services and policies support the GBD. Included in this item is grant writing, office expenses, professional services such as accounting and legal, organizational expenses such as insurance and the cost to conduct a yearly financial review. GBD funds from the Administration category may be used for renewing the GBD.

Baseline City Services

The City currently provides a baseline of services to the Dogpatch and NW Potrero Hill neighborhoods, based upon annual City budget allocations. By adopting this Management Plan, the Board of Supervisors will confirm and guarantee a baseline level of service equivalent to that begin provided in similar areas of the City. Throughout the duration of the GBD, these services will be maintained consistently with other similar areas of the City. The services, activities and improvements funded by the GBD annual assessments are in addition to those already provided by the City and County of San Francisco (CCSF). These City services are enhanced by collaborative partnership and careful coordination with the GBD.

The tables below give recent information on CCSF's existing cleaning and maintenance services for the Dogpatch and NW Potrero Hill neighborhoods, provided by SF Rec & Park and DPW.

SF Rec & Park Baseline Services			
	Custodial	Horticultural	Maintenance Yard*
	Weekly	Weekly	Yearly
Esprit Park	7 hours	21 hours	\$5,900
Utah/18th Park	2 hours	2 hours	\$2,225

^{*}Maintenance Yard includes as needed work of plumbers, electricians, planters, etc. and is quantified by annual investment, not hours worked.

DPW Baseline Services for Zone 1	: Dogpatch
Services	Frequency
Mechanical street sweep	DPW mechanically sweeps on a regular basis.
Litter patrol workfare crew	The Dogpatch neighborhood is in DPW's Zone E, which has a litter patrol seven days a week from 6:00 am-3:00 pm. This area is also serviced by a roving litter patrol to pick up light debris.
Graffiti removal services	Public graffiti removal is on an as-needed basis per service requests from 311. A private graffiti inspector is assigned to this area to post Notices of Violation to remove graffiti, which can also be called in through 311.
Street tree maintenance	City-owned street trees are watered regularly for the first three years and inspected for trimming every several years on an as-needed basis.
Public litter receptacles	City Trash cans are serviced daily by DPW and Recology.

Code enforcement (environmental, safety, cleanliness, and litter laws)	Recology responds to calls from 311 or DPW for illegal dumping. If a city trash can is missing a liner/door/lock or needs to be painted, then a service request is generated by staff or 311. DPW provides regular education and enforcement of sidewalk cleanliness standards with property owners on an as-needed basis and in response to calls to 311.
Sidewalk steam cleaning/power washing	Sidewalks are private property owners' responsibility. DPW responds to calls for steam cleaning of human/dog waste on the sidewalk per public health hazard.

DPW Baseline Services for Zone 2: NW Potrero Hill					
Services	Frequency				
Mechanical street sweep	DPW mechanically sweeps on a regular basis.				
Litter patrol workfare crew	The NW Potrero neighborhood is in DPW's Zone D, which has a litter patrol seven days a week from 6:00 am-3:00 pm. This area is also serviced by a roving litter patrol to pick up light debris.				
Graffiti removal services	Public graffiti removal is on an as-needed basis per service requests from 311. A private graffiti inspector is assigned to this area to post Notices of Violation to remove graffiti, which can also be called in through 311.				
Street tree maintenance	City-owned street trees are watered regularly for tinspected for trimming every several years on an		•		
Public litter receptacles	City Trash cans are serviced daily by DPW and Re	ecology.			
Code enforcement (environmental, safety, cleanliness, and litter laws)	Recology responds to calls from 311 or DPW for ill trash can is missing a liner/door/lock or needs to be request is generated by staff or 311. DPW provide enforcement of sidewalk cleanliness standards with as-needed basis and in response to calls to 311.	pe painted, these regular edu	en a service cation and		
Sidewalk steam cleaning/power washing	Sidewalks are private property owners' responsible calls for steam cleaning of human/dog waste on the health hazard.	•			

SFMTA Baseline Services for Woods Yard Muni Park

SFMTA's obligations to perform the Routine Maintenance on the Playground Improvement shall not exceed \$15,000 per each SFMTA fiscal year. Routine Maintenance of the Playground Improvements includes:

-Daily sweeping, removal of graffiti from sidewalks and the Playground Improvements as needed, maintenance of landscaping as needed.

-Monthly inspection of Playground Improvements for any cracking, rust, or splinters, and for bubbling, crackling, or fading of any painted surface; monthly inspection of mulch/fiber, gravel, sand, and loose synthetic features to remove debris and sharp objects, and annual replenishment of such mulch/fiber, gravel, san and loose synthetic features as needed.

-Annual inspection of the Playground Improvements for structural integrity and proper anchoring to surface areas; annual stripping, re-painting, and touch-up of any painted or finished surfaces; annual inspection of surface areas for gaps, settling, and non-level transition areas; annual patching of any damage to the protective coating on the retaining walls at the Playground.

In addition to maintenance of the Playground Improvement, SFMTA performs approximately 3 hours a week of routine maintenance activities on Woods Yard Muni Park including mowing, raking, pruning, trash pick-up, and irrigation as needed.

Section 4 Dogpatch & NW Potrero Hill GBD Assessment Budget

Fifteen-Year Operating Budget

A projected fifteen-year operating budget for the Dogpatch & NW Potrero Hill GBD is provided below. The projections are based upon the following assumptions:

The cost of providing programs and services may vary depending on the change in market cost for those programs and services. Expenditures may require an annual adjustment up or down to continue the intended level of programs and services. Annual adjustments in assessment rates will be subject to the approval of the GBD Board of Directors. The projections below illustrate a 7% annual increase as an example for all budget items for the purpose of this Management District Plan. Assessment income may also increase based on development in the GBD.

The GBD Board of Directors shall have the right to reallocate up to 10% by line item of the budget allocation within the budgeted categories. Any change beyond 10% will be subject to approval by the board of directors and submitted to the City and County of San Francisco within the GBD's annual planning report, pursuant to Section 36650 of the California Streets and Highways Code. The overall budget shall remain consistent with this Management District Plan. Each assessed parcel's assessment shall be no greater than its proportionate share of the special benefits received.

Fiscal Year	Total Budget
2025/26	\$900,190
2026/27	\$963,203
2027/28	\$1,030,628

\$1,102,771		
\$1,179,965		
\$1,262,563		
\$1,350,942		
\$1,445,508		
\$1,546,694		
\$1,654,963		
\$1,770,810		
\$1,894,767		
\$2,027,400		
\$2,169,318		
\$2,321,171		

Future Development

The above table is based on the GBD's current development status and does not account for possible increases to assessments due to changes to the parcel characteristics that are used to allocate special benefits (e.g., building square footage). The amount of each parcel's assessment will depend on the existing assessment rates as well as the specific characteristics of the parcel, as explained in further detail below in Section 5. Each parcel will be assessed on a prorated basis from the date it receives a temporary and/or permanent certificate of occupancy. Thus, changes to a parcel may result in corresponding revisions to the assessments. Over time, the total assessments levied in the GBD likely will increase as parcels are developed.

Section 5 Assessment Methodology

General

This Management District Plan provides for the levy of assessments to fund services and activities that specially benefit real property in the Dogpatch & NW Potrero Green Benefit District (GBD). These assessments are not taxes for the general benefit of the City, but are assessments on the parcels in the GBD to cover the cost of providing those parcels special benefits.

As provided by State Law, the GBD assessment will appear as a separate line item on the

annual San Francisco County property tax bills, or by a special manual bill prepared by the GBD, and either paid in one lump sum or in two equal installments. Laws for enforcement and collection of property taxes also apply to the GBD assessment

Assessment Factors

The method of apportioning benefits to parcels within the GBD reflects the proportional special benefit assigned to each property from the GBD services, activities and improvements based upon the various property characteristics for each parcel as compared to other properties within the GBD. The special benefits stem from public realm area maintenance, capital improvements, outreach & advocacy and organizational operations, therefore, lot square footage, building square footage and land use have been used as the assessment variables for the special benefit calculation.

Each parcel's proportional special benefit from the GBD activities is determined by analyzing two land use factors: Building Square Footage and Lot Square Footage. Each of these factors as well as land use type are an indication of the potential pedestrian traffic or number of park users that may be generated from each parcel. These land use factors are an equitable way to identify the proportional special benefit that each of the parcels receive. Together, these land use factors serve as the basic unit of measure to calculate how much special benefit each parcel receives in relationship to the district as a whole, which is the basis to then proportionately allocate the cost of the special benefits.

Building square footage is defined as the total building square footage as determined by the outside measurements of a building. The gross building square footage is taken from the County of San Francisco Assessor's records.

<u>Lot Square Footage and Building Square Footage</u> - Lot Square Footage is used for vacant undeveloped parcels (parcels containing no built structures) and "Greenspace Parcels" and Building Square footage is used for all developed parcels, such as Commercial, Residential and Industrial parcels. These assessment variables acknowledge the special benefits received both at the ground level and distributed throughout the buildings.

- Building Square Footage is defined as gross building square footage as determined by the outside measurements of a building recorded with the San Francisco Assessor's Office.
- Lot Square Footage is defined as the total amount of area within the borders of the parcel.
 The borders of a parcel are recorded on the Assessor's parcel maps.

<u>Property Use Considerations</u> - The assessment methodology provides the following treatments for various types of land uses:

 Commercial Parcels: Those parcels classified and recorded as commercial property by the Assessor. Commercial parcels are assessed at the standard rate based on building square footage. The parcels generate the highest level of pedestrian traffic and potential park users.

- Residential Parcels: Those parcels classified and recorded as residential property by the Assessor. Residential parcels are assessed at the standard rate based on building square footage. The parcels also generate the highest level of pedestrian traffic and potential park users.
- Industrial Parcels: Those parcels classified as and recorded as Industrial by the Assessor. Industrial Parcels are assessed at 50% of the building square footage rate. Industrial parcels will not benefit to the same degree as either Residential or Commercial Parcels. On average, Industrial Parcels have fifty percent (50%) or fewer occupants per square foot than either Residential or Commercial Parcels. Therefore, Industrial Parcels do not receive the same level of benefit from the GBD's services and improvements. Due to the reduced level of benefit these parcels receive, their assessment will be reduced by 50% of the standard assessment rate. If, however, any Industrial Parcel changes its use it will be subject to the assessment rate associated with the new land use.
- Greenspace Parcels: Those parcels occupied by park, landscaping, or open space amenities. Vacant publicly-owned parcels located within the GBD are currently designated as "Greenspaces" in the Management Plan because they either have a park, landscaping or open space amenities as their primary land use. Examples include Esprit Park, Woods Yard Mini-Park and many of the landscaped parcels adjacent to Interstate 280 in Dogpatch, and Fallen Bridge Park and many landscaped parcels adjacent to Interstate 101 in NW Potrero Hill. Greenspace Parcels are assessed at 25% of the standard rate based on Lot Square Footage. Greenspace Parcels will receive some direct benefit in the form of new maintenance and capital improvements funded by the GBD. However, due to the fact that these parcels do not contain any permanent buildings that contain residents, customers, or employees that benefit from the activities of the GBD, the level of benefit these parcels receive is significantly less than the level of benefits received by Residential, Commercial, or Industrial Parcels. To account for this lower benefit, Greenspace Parcels are assessed at 25% of the standard assessment.
- Limited Access Parcels: Those parcels that have no Building Square Footage and/or are used solely to access Caltrans facilities or are occupied by Interstate 280 and where pedestrian access is limited. These parcels do not contain any permanent buildings that contain residents, customers, or employees that benefit from the activities of the GBD. The level of benefit these parcels do receive is significantly less than the level of benefits that Residential, Commercial, or Industrial Parcels receive. Limited Access Parcels will receive some direct benefit of the GBD services in the form of street cleaning (which prevents debris from accumulating on vacant parcels), and graffiti abatement. Limited Access Parcels will be assessed at 12.5% of the standard assessment to account for the direct benefits received.

Each one of these land use factors represents the benefit units allocated to each specially benefitted parcel.

The total number of benefit units in the GBD are as follows:

Assessable Footage

Zone 1	Building Sq Ft	Lot Sq Ft	Adjusted Weight
Commercial/Residential/Other	4,549,130	•	4,549,130.00
Vacant	0	779,890	779,890.00
Industrial*	2,214,399		1,107,199.50
Green*	0	238,957	59,739.25
Limited Access*		606,104	75,763.00
			6,571,721.75
Zone 2			
Commercial/Residential/Other	991,993		991,993.00
Vacant		7,820	7,820.00
Industrial*	301,558		150,779.00
Green*		13,947	3,486.75
Limited Access*		333,283	41,660.38
			1,195,739.13

^{*}Industrial parcels are weighted at 50%.

Special Benefit Analysis

The assessments outlined in this report are for property-related activities that are specifically intended for and directly benefiting each individual assessed parcel in the District. The activities provide special benefits because they affect the parcels in a way that is particular and distinct from how they affect other real property or the public at large. No parcel's assessment shall be greater than its proportionate share of the costs of the special benefits received.

Streets and Highways Code Section 36601(e) states that "Property and business improvement districts formed throughout this state have conferred special benefits upon properties and businesses within their districts and have made those properties and businesses more useful by providing the following benefits: (1) Crime reduction. A study by the Rand Corporation has confirmed a 12-percent reduction in the incidence of robbery and an 8-percent reduction in the total incidence of violent crimes within the 30 districts studied. (2) Job creation. (3) Business attraction. (4) Business retention. (5) Economic growth. (6) New investments."

The Dogpatch & NW Potrero GBD's goal is to fund activities and improvements that will clean, enhance, expand and maintain open spaces, parks and gardens, provide a more clean, and environmentally-appealing neighborhood, and increase the area's vitality.

^{*}Green parcels are weighted at 25%.

^{*}Limited Access parcels are weighted at 12.5%.

The GBD will provide special benefits through the following:

- Cleaner sidewalks, streets, and common areas
- Well maintained open spaces, parks and gardens
- Greater pedestrian traffic
- Enhanced rental incomes
- Improved business climate
- New business and investment
- Well-managed GBD programs and services

Specifically, each parcel specially benefits from the Dogpatch & NW Potrero GBD activities as defined below.

Maintenance and Capital Improvements

The maintenance and capital improvement activities specially benefit each assessed parcel within the Dogpatch & NW Potrero GBD by providing clean, well-maintained, enhanced and expanded greenspaces and public realm which creates an aesthetically pleasing and ecologically healthy environment. These activities create the environment needed to achieve the GBD's goals and are more extensive than the City's baseline level of activities and are intended to provide care and enhancement of open space, parks, and gardens; tree care; irrigation systems management; graffiti patrol; trash and debris patrol. The special benefit to the District's assessed parcels include benefits like increased maintainance, the development of open space parks and gardens, personal life enhancement, and economic investment in the neighborhood.

Some of the special benefits that well-maintained parks and greenspaces provide to residential parcels is their ability to attract and retain its residents and to improve quality of life, such as:

Personal Benefits:

- Nearby destinations for recreation and exercise
- o Opportunities for entertainment (fairs, special events) and fun
- o Opportunities for learning and education (classes, organized activities)
- o Quiet, scenic places to enhance relaxation

Social Benefits:

- o Gathering places to interact with neighbors
- o Participation in neighborhood events and group activities
- o Opportunities to make new friends
- o Socializing between children and adults
- o Community pride and a sense of belonging

Environmental Benefits:

- o Open spaces with fresh air
- o Natural areas with trees, gardens and wildlife
- o Green outdoor spaces to soften a dense urban setting

The Outreach and Advocacy activities consist of services provided directly to the assessed parcels. For example, the district will maintain a website, social media, stakeholder communications, volunteer activities, events and activations. These activities will specially benefit each assessed parcel by encouraging increased pedestrian activity and use of greenspaces and parks and promoting environmental stewardship of the GBD improvements.

Operations

The Dogpatch & NW Potrero GBD requires a professional staff to properly manage programs, communicate with stakeholders, advocate with City/County departments, and provide leadership. Each parcel will specially benefit from the Dogpatch & NW Potrero GBD Administration staff that will ensure that the Dogpatch & NW Potrero GBD services are provided as detailed in this Management District Plan and will provide leadership to represent the community with one clear voice.

Special Benefit Conclusion

Based on the special benefits each assessed parcel receives from the Dogpatch & NW Potrero GBD activities, we conclude that each of the proposed activities provides special benefits to the real property within the Dogpatch & NW Potrero GBD and that each parcel's assessment is in direct relationship to and no greater than the special benefits received.

The special benefit to parcels from the proposed Dogpatch & NW Potrero GBD activities and improvements described in this report is the basis for allocating the proposed assessments. Each individual assessed parcel's assessment does not exceed the reasonable cost of the proportionate special benefit it receives from the Dogpatch & NW Potrero GBD activities.

General Benefit Analysis

As required by the State Constitution Article XIIID Section 4(a), the general benefits of an assessment district must be quantified and separated out so that the cost of the activities that are attributed to general benefit are deducted from the cost assessed against each specially benefitted parcel. General benefits are benefits from the GBD activities and improvements that are not special in nature, are not particular and distinct and are not over and above the benefits that other parcels receive.

The GBD improvements and activities are designed to provide service only to those parcels that are within the district boundary. As discussed above, these activities are determined to provide special benefits only to the assessed parcels. If there is any general benefit to property located in the district or to the public at large, it is incidental to providing special benefits to the assessed parcels, as defined in the amended State Law. However, it is conceivable that there may be some general benefit that is not quantifiable, and it is judicious to allocate a portion of the budget to acknowledge this.

For the purposes of the Dogpatch-NW Potrero Hill GBD, we assigned 2.0%, or \$18,003.80 of the budget to general benefit. This portion of the budget will need to be funded from sources other than the special assessments.

Calculation of Assessments

The proportionate special benefit derived by each identified parcel shall be determined in relation to the special benefits provided by the services across the entire Dogpatch & NW Potrero GBD. The proposed services are narrowly defined to confer a particular and distinct benefit to the parcels within the Dogpatch & NW Potrero GBD. To pay for these special benefits, these parcels will be assessed at a rate that covers each parcel's proportionate share of the special benefits received. Only special benefits are assessable and these benefits must be separated from any general benefits. The Engineer's Report has calculated that 2% of the benefits provided by the Dogpatch & NW Potrero GBD are general in nature, and cannot be paid for with assessments. Assessments will cover the remaining 98% of the GBD budget. (See Section E, Page 12 of the Engineer's Report for discussion of general and special benefits.)

Benefit Zones

Article XIIID of the California Constitution requires that special assessments be levied according to the special benefit each individual parcel receives from the improvements. In order to match assessments to special benefits, the levels of appropriate service delivery were determined by analyzing the current conditions of the Dogpatch & NW Potrero GBD and quantifying the amount of services that are needed to be delivered to parcels, and projecting future needs over the term of the Dogpatch & NW Potrero GBD, in order to produce a common level of service throughout the Dogpatch & NW Potrero GBD. All parcels within the Dogpatch & NW Potrero GBD will receive services and be assessed using the same assessment method and rate structure.

Assessments

Example of annual budget for year one:

	Assessment Budget	Percent of Budget	Number Sq. Ft.	Percentage of Total Sq. Ft.
Zone 1 -Dogpatch	\$746,373.63	85%	6,572,973.00	85%
Zone 2-NW Potrero Hill	\$135,812.57	15%	1,195,739.13	15%
Total Assessment Budget	\$882,186.20	98%	7,768,712.13	100%
General Benefit Budget	\$18,003.80	2%		
Total Budget Year One	\$900,190.00	100%		

Based on the individual parcels benefit zone, land use classification and special benefit from the GBD activities the following illustrates the first year's maximum annual assessment rates:

Assessment Rates by Parcel Land Use	Zone 1	Zone 2
Commercial/Residential/Other (standard rate)	\$0.1136	\$0.1136
Vacant Parcels (standard rate)	\$0.1136	\$0.1136
Industrial (weighted @ 50%)	\$0.0568	\$0.0568
Green (weighted @ 25%)	\$0.0284	\$0.0284
Limited Access (weighted at 12.5%)	\$0.0142	\$0.0142

Commercial/Residential/Other parcels assessed on building square footage Vacant parcels assessed on lot square footage Industrial parcels assessed on building square footage Green parcels assessed on lot square footage Limited Access parcels assessed on lot square footage

The Zone 1 assessment rates are determined by the following calculation:

Zone 1 Assessment Budget = \$746,373.63

Zone 1 Standard Assessment Rate (Comm/Res/Vacant) - Assessment Budget \$746,373.63 / 6,572,973 Assessable Sq Ft = \$0.1136

Zone 1 Industrial Assessment Rate-Standard Rate \$0.1136 x 0.50 = \$0.0568

Zone 1 Green Assessment Rate-Standard Rate \$0.1136 x 0.25 = \$0.0284

Zone 1 Limited Access Assessment Rate-Standard Rate \$0.1136 x 0.125 = \$0.0142

To calculate each parcel's assessment, multiply each parcel's Building Square Footage or Lot Square Footage assessable square footage by the appropriate assessment rate for that benefit zone. For example:

The assessment for a commercial/residential parcel in Zone 1 with a 10,000 square foot building is: $10,000 \times 0.1136 = 1,136.00$ annual parcel assessment

The assessment for a vacant parcel in Zone 1 with a 10,000 square foot lot is: $10,000 \times 0.1136 = 1,136.00$ annual parcel assessment

The assessment for a industrial parcel in Zone 1 with a 10,000 square foot building is: $10,000 \times 0.0568 = 0$

The assessment for a green parcel in Zone 1 with a 10,000 square foot lot is: $10,000 \times \$0.0284 = \284.00 annual parcel assessment

The assessment for a limited access parcel in Zone 1 with a 10,000 square foot lot is: $10,000 \times 0.0124 = 124.00$ annual parcel assessment

The Zone 2 assessment rates are determined by the following calculation:

Zone 2 Assessment Budget = \$135,812.57

Zone 2 Standard Assessment Rate (Comm/Res/Vacant) - Assessment Budget \$135,812.57 / 1,195,739.13 Assessable Sq Ft = \$0.1136

Zone 2 Industrial Assessment Rate-Standard Rate \$0.1136 x 0.50 = \$0.568

Zone 2 Green Assessment Rate-Standard Rate \$0.1136 x 0.25 = \$0.284

Zone 2 Limited Access Assessment Rate-Standard Rate \$0.1136 x 0.125 = \$0.0142

To calculate each parcel's assessment, multiply each parcel's Building Square Footage or Lot Square Footage assessable square footage by the appropriate assessment rate for that benefit zone. For example:

The assessment for a commercial/residential parcel in Zone 2 with a 10,000 square foot building is: $10,000 \times 0.1136 = 1,136.00$ annual parcel assessment

The assessment for a vacant parcel in Zone 2 with a 10,000 square foot lot is: $10,000 \times 0.1136 = 1,136.00$ annual parcel assessment

The assessment for a industrial parcel in Zone 2 with a 10,000 square foot building is: $10,000 \times 0.0568 = 0$

The assessment for a green parcel in Zone 2 with a 10,000 square foot lot is: $10,000 \times 0.0284 = 284.00$ annual parcel assessment

The assessment for a limited access parcel in Zone 2 with a 10,000 square foot lot is: $10,000 \times 0.0124 = 124.00$ annual parcel assessment

The projections below illustrate a maximum 7% annual increase for all assessment rates.

Maximum Assessment Table

Zone 1	2026	2027	2028	2029	2030
Parcel Land Use:					
Commercial/Residential/Other (Standard Rate)	\$0.1136	\$0.1215	\$0.1300	\$0.1391	\$0.1488
Vacant (Standard Rate)	\$0.1136	\$0.1215	\$0.1300	\$0.1391	\$0.1488
Industrial (weighted @ 50%)	\$0.0568	\$0.0608	\$0.0650	\$0.0696	\$0.0744
Green (weighted @ 25%)	\$0.0284	\$0.0304	\$0.0325	\$0.0348	\$0.0372
Limited Access (weighted @ 12.5%)	\$0.0142	\$0.0152	\$0.0163	\$0.0174	\$0.0186
7000 2	2026	2027	2020	2020	2020
Zone 2	2026	2027	2028	2029	2030
Parcel Land Use:	¢0.1126	ĆO 1215	¢0.1200	¢0 1201	ĆO 1490
Commercial/Residential/Other (Standard Rate)	\$0.1136	\$0.1215	\$0.1300	\$0.1391	\$0.1489
Vacant (Standard Rate)	\$0.1136	\$0.1215	\$0.1300	\$0.1391	\$0.1489
Industrial (weighted @ 50%)	\$0.0568	\$0.0608	\$0.0650	\$0.0696	\$0.0744
Green (weighted @ 25%)	\$0.0284 \$0.0142	\$0.0304	\$0.0325	\$0.0348	\$0.0372
Limited Access (weighted @ 12.5%)	\$0.0142	\$0.0152	\$0.0163	\$0.0174	\$0.0186
Zone 1	2031	2032	2033	2034	2035
Parcel Land Use:					
Commercial/Residential/Other (Standard Rate)	\$0.1593	\$0.1704	\$0.1823	\$0.1951	\$0.2088
Vacant (Standard Rate)	\$0.1593	\$0.1704	\$0.1823	\$0.1951	\$0.2088
Industrial (weighted @ 50%)	\$0.0796	\$0.0852	\$0.0912	\$0.0976	\$0.1044
Green (weighted @ 25%)	\$0.0398	\$0.0426	\$0.0456	\$0.0488	\$0.0522
Limited Access (weighted @ 12.5%)	\$0.0199	\$0.0213	\$0.0228	\$0.0244	\$0.0261
Zone 2	2031	2032	2033	2034	2035
Parcel Land Use:					
Commercial/Residential/Other (Standard Rate)	\$0.1593	\$0.1705	\$0.1824	\$0.1952	\$0.2088
Vacant (Standard Rate)	\$0.1593	\$0.1705	\$0.1824	\$0.1952	\$0.2088
Industrial (weighted @ 50%)	\$0.0797	\$0.0852	\$0.0912	\$0.0976	\$0.1044
Green (weighted @ 25%)	\$0.0398	\$0.0426	\$0.0456	\$0.0488	\$0.0522
Limited Access (weighted @ 12.5%)	\$0.0199	\$0.0213	\$0.0228	\$0.0244	\$0.0261
Zone 1	2036	2037	2038	2039	2040
Parcel Land Use:					
Commercial/Residential/Other (Standard Rate)	\$0.2234	\$0.2390	\$0.2557	\$0.2736	\$0.2928

Vacant (Standard Rate)	\$0.2234	\$0.2390	\$0.2557	\$0.2736	\$0.2928
Industrial (weighted @ 50%)	\$0.1117	\$0.1195	\$0.1279	\$0.1368	\$0.1464
Green (weighted @ 25%)	\$0.0558	\$0.0598	\$0.0639	\$0.0684	\$0.0732
Limited Access (weighted @ 12.5%)	\$0.0279	\$0.0299	\$0.0320	\$0.0342	\$0.0366
Zone 2	2036	2037	2038	2039	2040
Parcel Land Use:					
Commercial/Residential/Other (Standard Rate)	\$0.2234	\$0.2391	\$0.2558	\$0.2737	\$0.2929
Vacant (Standard Rate)	\$0.2234	\$0.2391	\$0.2558	\$0.2737	\$0.2929
Industrial (weighted @ 50%)	\$0.1117	\$0.1195	\$0.1279	\$0.1369	\$0.1464
Green (weighted @ 25%)	\$0.0559	\$0.0598	\$0.0640	\$0.0684	\$0.0732
Limited Access (weighted @ 12.5%)	\$0.0279	\$0.0299	\$0.0320	\$0.0342	\$0.0366

Maximum Annual Assessment Adjustments

The cost of providing programs and services may vary depending on the change in market cost for those programs and services. Expenditures may require an annual adjustment up or down to continue the intended level of programs and services. Annual assessment increases will not exceed 7% per year. Increases will be determined by the GBD Board of Directors. Assessments will vary between 0% and 7% in any given year. Any annual budget surplus, including those created through cost saving measures, labor vacancies, unexpected reductions in expenses caused by one-time events or unanticipated increases to income, will be rolled into the following year's budget, including surpluses from the prior year's budget. The budget will be set accordingly, within the constraints of the Management District Plan, to adjust for surpluses that are carried forward to ensure that the District is spending these funds in a timely manner and is complying with applicable State laws and City policies. The estimated budget surplus amount will be included in the annual report each year and submitted to the City within its annual planning report, pursuant to Section 36650 of the California Streets and Highways Code.

Budget Adjustments

Any annual budget surplus will be rolled into the following year's Dogpatch & NW Potrero GBD budget. The budget will be set accordingly, within the constraints of the Management District Plan to adjust for surpluses that are carried forward. Dogpatch & NW Potrero GBD funds may also be used for renewal of the Dogpatch & NW Potrero GBD. Funds from an expired Dogpatch & NW Potrero GBD shall be rolled over into the renewed Dogpatch & NW Potrero GBD if one is established or returned to the property owners if one is not established, in accordance with Streets and Highways Code section 36671.

Assessment Roll Corrections

If an error is discovered on a parcel's assessed footages or land use type, the Dogpatch & NW Potrero GBD may investigate and correct the error after confirming the correction with the San Francisco City and County Assessor Data. The correction will be made in accordance with the assessment methodology and may result in an increase or decrease to the parcel's assessment.

A property owner who believes that the assessment roll contains an error (for example, if it overstates

the amount of assessable square footage) must submit a written request for review to the Dogpatch & NW Potrero GBD prior to April 1 of each year. Corrections shall be limited to the current assessment year and will not be considered for prior years.

Future Development

The proposed assessment rates as defined above are based on the Dogpatch & NW Potrero GBD's current development status and does not account for possible increases to assessments due to changes in parcel characteristics that are used to allocate special benefits (e.g., building square footage). The amount of each parcel's assessment will depend on the existing assessment rates as well as the specific characteristics of the parcel, as explained in further detail above in Section 4. Each parcel will be assessed on a prorated basis from the date it receives a temporary and/or permanent certificate of occupancy. Thus, changes to a parcel may result in corresponding revisions to the assessments. Over time the total assessments levied in the Dogpatch & NW Potrero GBD may increase as parcels are developed. Parcels that experience a loss of building square footage need to notify the Dogpatch & NW Potrero GBD of changes by April 1st of each year.

Time and Manner for Collecting Assessments

As provided by State Law, the Dogpatch & NW Potrero GBD assessment will appear as a separate line item on the annual San Francisco County property tax bills and either paid in one lump sum or in two equal installments. Laws for enforcement and collection of property taxes also apply to the Dogpatch & NW Potrero GBD assessment.

Disestablishment

There will be a 30-day period each year during which property owners will have the opportunity to request disestablishment of the GBD. This 30-day period begins each year on the anniversary of the date the GBD was established. Within that 30-day period, if a written petition is submitted by the owners of real property who pay 50% or more of the assessments levied, the Board of Supervisors shall convene a hearing on whether to disestablish the Dogpatch & NW Potrero GBD. In addition, a majority of the Board of Supervisors (six members) may initiate disestablishment at any time based on misappropriation of funds, malfeasance, or violation of law in connection with management of the Dogpatch & NW Potrero GBD. And a supermajority (eight members) of the Board of Supervisors may initiate disestablishment proceedings for any reason. All outstanding bonds, financing leases, or similar obligations of the City payable from or secured by the GBD assessment must be paid prior to disestablishment of the GBD.

Bond Issuance

The Dogpatch & NW Potrero GBD will not issue Bonds.

Public Property Assessments

Proposition 218 provides that no parcel can be assessed for more than its fair share of special benefits, including public property. All publicly-owned parcels, including parcels owned by the State of California and City and County of San Francisco, will pay their proportional share of costs based on the special benefits conferred to those individual parcels. These parcels specially benefit from the activities and improvements as described above. The publicly-owned parcels and their assessments within the Dogpatch & NW Potrero GBD boundary are listed below.

APN	OWNER	Zone	Land Use	25/26 Asmt	%	Site Address
APN	OWNER	Zone	LIMITE	25/26 Asmt	76	Site Address
3998 -005	CA DEPT OF TRANSPORTATION	Zone 1	D	\$33.63	0.00%	I-280 N OFF RAMP
			LIMITE	·		
3998 -008	CA DEPT OF TRANSPORTATION	Zone 1	D	\$124.79	0.01%	I-280 N OFF RAMP
			LIMITE	4	/	
3998 -009	CA DEPT OF TRANSPORTATION	Zone 1	D	\$265.08	0.03%	I-280 N OFF RAMP
3998 -013	CA DEPT OF TRANSPORTATION	Zone 1	LIMITE	\$20.30	0.00%	I-280 N OFF RAMP
3998 -013	CA DEFT OF TRANSFORTATION	Zone 1	LIMITE	\$20.30	0.0076	1-280 N OFF RAIVIE
4041 -002	CA DEPT OF TRANSPORTATION	Zone 1	D	\$312.28	0.04%	I-280 N OFF RAMP
			LIMITE	·		
4041 -003	CA DEPT OF TRANSPORTATION	Zone 1	D	\$393.42	0.04%	901-967 18TH ST 967
			LIMITE			
4062 -004	CA DEPT OF TRANSPORTATION	Zone 1	D	\$697.24	0.08%	935-999 19TH ST 999
4405 005	64 DEDT OF TRANSCORPTATION		LIMITE	6200.40	0.040/	L 200 NODTUDOUND
4105 -005	CA DEPT OF TRANSPORTATION	Zone 1	D	\$380.19	0.04%	I-280 NORTHBOUND
4168 -005	CA DEPT OF TRANSPORTATION	Zone 1	LIMITE	\$111.87	0.01%	1101-1199 22ND ST 1199
4108 -003	CA DEFT OF TRANSFORTATION	Zone 1	LIMITE	Ş111.67	0.0176	1101-1133 22100 31 1133
4168 -006	CA DEPT OF TRANSPORTATION	Zone 1	D	\$18.41	0.00%	1101-1199 22ND ST 1199
			LIMITE	·		
4169 -003	CA DEPT OF TRANSPORTATION	Zone 1	D	\$24.92	0.00%	1198 23RD ST
			LIMITE			
4226 -007	CA DEPT OF TRANSPORTATION	Zone 1	D	\$186.32	0.02%	910 IOWA ST
4226 000	64 DEDT OF TRANSCORPTATION		LIMITE	¢220.00	0.040/	040 000 10144 57 000
4226 -008	CA DEPT OF TRANSPORTATION	Zone 1	D	\$339.80	0.04%	912-998 IOWA ST 998
4226 -012	CA DEPT OF TRANSPORTATION	Zone 1	LIMITE	\$20.23	0.00%	910 IOWA ST
4220 012	CA DELL OF TRANSFORMATION	Zone 1	LIMITE	\$20.23	0.0070	310 IOWA 31
4226 -013	CA DEPT OF TRANSPORTATION	Zone 1	D	\$6.33	0.00%	1001-1049 PENNSYLVANIA AVE 1049
			LIMITE			
4226 -015	CA DEPT OF TRANSPORTATION	Zone 1	D	\$407.80	0.05%	I-280 S OFF RAMP
			LIMITE			
4227 -008	CA DEPT OF TRANSPORTATION	Zone 1	D	\$41.11	0.00%	1280-1298 INDIANA ST 1298
4227 000	CA DEDT OF TRANSPORTATION	7 1	LIMITE	6240.04	0.040/	10CF 10WA CT
4227 -009	CA DEPT OF TRANSPORTATION	Zone 1	D LIMITE	\$319.84	0.04%	1065 IOWA ST
4227 -013B	CA DEPT OF TRANSPORTATION	Zone 1	D	\$109.23	0.01%	1230-1298 25TH ST 1298
.==, 0105	G. (2 _ ()	20110 1	LIMITE	Ψ 203.20	0.0270	1230 1230 130. 1230
4227 -015	CA DEPT OF TRANSPORTATION	Zone 1	D	\$35.42	0.00%	I-280 SOUTHBOUND
			LIMITE			
4227 -016	CA DEPT OF TRANSPORTATION	Zone 1	D	\$35.42	0.00%	1015-1017 IOWA ST 1017
4227.057	CA DEDT OF TRANSCOSTITION		LIMITE	40	0.0001	007 4043 101/2 57 4045
4227 -017	CA DEPT OF TRANSPORTATION	Zone 1	D	\$35.42	0.00%	997-1013 IOWA ST 1013
4227 -018	CA DEPT OF TRANSPORTATION	Zone 1	LIMITE D	\$39.69	0.00%	997-1013 IOWA ST 1013
7227 010	CA DEL LOI TRANSFORMATION	ZOIIC I	LIMITE	Ç.03.03	0.0070	237 1013 10 W 31 1013
4227 -019	CA DEPT OF TRANSPORTATION	Zone 1	D	\$47.30	0.01%	995-997 IOWA ST 997
			LIMITE	,		-
4227 -020	CA DEPT OF TRANSPORTATION	Zone 1	D	\$41.11	0.00%	989-991 IOWA ST 991
			LIMITE			
4227 -021	CA DEPT OF TRANSPORTATION	Zone 1	D	\$41.11	0.00%	1017-1029 IOWA ST 1029

901-949 IOWA ST 949
901-949 IOWA ST 949
901-949 IOWA ST 949
501 545 10 WA 51 545
901-949 IOWA ST 949
901-949 IOWA ST 949
1280-1298 INDIANA ST 1298
2200 2230
1065 IOWA ST
1500-1598 CESAR CHAVEZ ST
1100 26TH ST
1100 2011131
1400-1448 INDIANA ST 1448
1149-1199 26TH ST
347-359 SAN BRUNO AVE 359
347 333 3/11 BRONO /11 2 333
HWY 101
501-569 SAN BRUNO AVE 569
HWY 101
11001
HWY 101
615-691 UTAH ST 691
700 MINNESOTA ST
901-917 22ND ST 917
915-917 22ND ST 917
909 22ND ST
1600-1698 Cesar Chavez St
1095 INDIANA ST
2300 3RD ST
715 IOWA ST
1001-1099 MINNESOTA ST 1099
1001-1099 MINNESOTA ST 1099
1040 MINNESOTA ST
1000-1098 MINNESOTA ST 1098

			VACAN			
4171 -011	CITY & COUNTY OF SAN FRANCISCO	Zone 1	Т	\$283.71	0.03%	1101-1199 TENNESSEE ST 1199
			VACAN			
4171 -021	CITY & COUNTY OF SAN FRANCISCO	Zone 1	Т	\$6,770.80	0.77%	1168 TENNESSEE ST
			VACAN			
4171 -022	CITY & COUNTY OF SAN FRANCISCO	Zone 1	T	\$576.84	0.07%	1021 MINNESOTA ST
4291 -018	CITY & COUNTY OF SAN FRANCISCO	Zone 1	VACAN T	\$93.70	0.01%	1241-1299 PENNSYLVANIA AVE 1299
4231 010	CITT & COUNTY OF SAMPLIANCESCO	Zone 1	VACAN	ψ33.70	0.0170	1241 1233 1 ENNISTEW (NIN / / VE 1233
4314 -001	CITY & COUNTY OF SAN FRANCISCO	Zone 1	T	\$328.91	0.04%	1601-1699 ILLINOIS ST 1699
			VACAN			
4317 -014	CITY & COUNTY OF SAN FRANCISCO	Zone 1	Т	\$360.60	0.04%	1500-1598 INDIANA ST 1598
			VACAN			
4318 -017	CITY & COUNTY OF SAN FRANCISCO	Zone 1	Т	\$922.22	0.10%	1201-1299 IOWA ST
4076-011	CITY & COUNTY OF SAN FRANCISCO	Zone 2	GREEN	\$396.03	0.04%	700-798 San Bruno Ave
			VACAN			
3975 -001N	CITY & COUNTY OF SAN FRANCISCO	Zone 2	T	\$180.02	0.02%	401-499 SAN BRUNO AVE
				\$38,921.26	4.41%	
3997 -003	REGENTS OF THE UNIVERSITY OF C	Zone 1	OTHER	\$18,560.19	2.10%	590 MINNESOTA ST
3997 -004	REGENTS OF THE UNIVERSITY OF C	Zone 1	OTHER	\$4,156.79	0.47%	777 MARIPOSA ST
4042 -006	REGENTS OF THE UNIVERSITY OF C	Zone 1	OTHER	\$29,859.05	3.38%	600-654 MINNESOTA ST 654
4044 -052	REGENTS OF THE UNIVERSITY OF C	Zone 1	OTHER	\$19,080.35	2.16%	2130 3RD ST
4044 032	REGERTS OF THE ONIVERSITY OF C	Zone 1	VACAN	\$15,000.55	2.1070	2130 310 31
3997 -005	REGENTS OF THE UNIVERSITY OF C	Zone 1	T	\$386.15	0.04%	500-698 INDIANA ST 698
				\$72,042.53	8.17%	
4107 -006	SAN FRANCISCO UNIFIED SCHOOL D	Zone 1	GREEN	\$851.77	0.10%	1060 TENNESSEE ST
4029 -017	SAN FRANCISCO UNIFIED SCHOOL D	Zone 2	OTHER	\$0.00	0.00%	693 VERMONT ST
4029 -022	SAN FRANCISCO UNIFIED SCHOOL D	Zone 2	OTHER	\$6,218.53	0.70%	2106-2110 19TH ST 2110
			VACAN			
4029 -009	SAN FRANCISCO UNIFIED SCHOOL D	Zone 2	Т	\$283.38	0.03%	600-698 KANSAS ST 698
				\$7,353.68	0.83%	
					14.92	
	Total Publicly-Owned Parcels			\$131,653.95	%	

Section 6 Governance

The City and County of San Francisco may contract with a non-profit organization to provide the day-to-day operations of the Dogpatch & NW Potrero GBD. The non-profit organization will act as the Owners' Association and governing board for the Dogpatch & NW Potrero GBD. In this case the Owner's Association will be the Dogpatch & NW Potrero Green Benefit District ("GBD") governed by its Board of Directors. Their role is consistent with similar Community Benefit Districts and management organizations throughout California. The Board determines budgets, assessment adjustments, and monitors service delivery.

The Board of Directors, selected by the property owners, will represent a cross section of property

owners and tenants found throughout the Dogpatch & NW Potrero GBD and Green Space Advocates. At least 50% of the Board members will be property owners that pay an assessment and, per City requirements, at least 20% of the members be non-property-owning residents and/or business owners within the Dogpatch & NW Potrero GBD boundary.

Section 7 Implementation Timetable

The Dogpatch & NW Potrero GBD is expected to be established and begin implementation of the Management District Plan on January 1, 2026. The Dogpatch & NW Potrero GBD will have a fifteen-year life through December 31, 2040.

Section 8 Assessment Roll -Year 1

			1			
APN	OWNER	Zone	Land Use	25/26 Asmt	%	Site Address
3998 -005	CA DEPT OF TRANSPORTATION	Zone 1	LIMITED	\$33.63	0.00%	I-280 N OFF RAMP
3998 -008	CA DEPT OF TRANSPORTATION	Zone 1	LIMITED	\$124.79	0.01%	I-280 N OFF RAMP
3998 -009	CA DEPT OF TRANSPORTATION	Zone 1	LIMITED	\$265.08	0.03%	I-280 N OFF RAMP
3998 -013	CA DEPT OF TRANSPORTATION	Zone 1	LIMITED	\$20.30	0.00%	I-280 N OFF RAMP
4041 -002	CA DEPT OF TRANSPORTATION	Zone 1	LIMITED	\$312.28	0.04%	I-280 N OFF RAMP
4041 -003	CA DEPT OF TRANSPORTATION	Zone 1	LIMITED	\$393.42	0.04%	901-967 18TH ST 967
4062 -004	CA DEPT OF TRANSPORTATION	Zone 1	LIMITED	\$697.24	0.08%	935-999 19TH ST 999
4105 -005	CA DEPT OF TRANSPORTATION	Zone 1	LIMITED	\$380.19	0.04%	I-280 NORTHBOUND
4168 -005	CA DEPT OF TRANSPORTATION	Zone 1	LIMITED	\$111.87	0.01%	1101-1199 22ND ST 1199
4168 -006	CA DEPT OF TRANSPORTATION	Zone 1	LIMITED	\$18.41	0.00%	1101-1199 22ND ST 1199
4169 -003	CA DEPT OF TRANSPORTATION	Zone 1	LIMITED	\$24.92	0.00%	1198 23RD ST
4226 -007	CA DEPT OF TRANSPORTATION	Zone 1	LIMITED	\$186.32	0.02%	910 IOWA ST
4226 -008	CA DEPT OF TRANSPORTATION	Zone 1	LIMITED	\$339.80	0.04%	912-998 IOWA ST 998
4226 -012	CA DEPT OF TRANSPORTATION	Zone 1	LIMITED	\$20.23	0.00%	910 IOWA ST
4226 -013	CA DEPT OF TRANSPORTATION	Zone 1	LIMITED	\$6.33	0.00%	1001-1049 PENNSYLVANIA AVE 1049
4226 -015	CA DEPT OF TRANSPORTATION	Zone 1	LIMITED	\$407.80	0.05%	I-280 S OFF RAMP
4227 -008	CA DEPT OF TRANSPORTATION	Zone 1	LIMITED	\$41.11	0.00%	1280-1298 INDIANA ST 1298
4227 -009	CA DEPT OF TRANSPORTATION	Zone 1	LIMITED	\$319.84	0.04%	1065 IOWA ST
4227 -013B	CA DEPT OF TRANSPORTATION	Zone 1	LIMITED	\$109.23	0.01%	1230-1298 25TH ST 1298
4227 -015	CA DEPT OF TRANSPORTATION	Zone 1	LIMITED	\$35.42	0.00%	I-280 SOUTHBOUND
4227 -016	CA DEPT OF TRANSPORTATION	Zone 1	LIMITED	\$35.42	0.00%	1015-1017 IOWA ST 1017
4227 -017	CA DEPT OF TRANSPORTATION	Zone 1	LIMITED	\$35.42	0.00%	997-1013 IOWA ST 1013
4227 -018	CA DEPT OF TRANSPORTATION	Zone 1	LIMITED	\$39.69	0.00%	997-1013 IOWA ST 1013
4227 -019	CA DEPT OF TRANSPORTATION	Zone 1	LIMITED	\$47.30	0.01%	995-997 IOWA ST 997
4227 -020	CA DEPT OF TRANSPORTATION	Zone 1	LIMITED	\$41.11	0.00%	989-991 IOWA ST 991
4227 -021	CA DEPT OF TRANSPORTATION	Zone 1	LIMITED	\$41.11	0.00%	1017-1029 IOWA ST 1029
4227 -026	CA DEPT OF TRANSPORTATION	Zone 1	LIMITED	\$35.42	0.00%	901-949 IOWA ST 949
4227 -027	CA DEPT OF TRANSPORTATION	Zone 1	LIMITED	\$35.42	0.00%	901-949 IOWA ST 949
4227 -028	CA DEPT OF TRANSPORTATION	Zone 1	LIMITED	\$53.18	0.01%	901-949 IOWA ST 949
4227 -029	CA DEPT OF TRANSPORTATION	Zone 1	LIMITED	\$53.18	0.01%	901-949 IOWA ST 949

4227 -030	CA DEPT OF TRANSPORTATION	Zone 1	LIMITED	\$70.93	0.01%	901-949 IOWA ST 949
4227 -033	CA DEPT OF TRANSPORTATION	Zone 1	LIMITED	\$359.02	0.04%	1280-1298 INDIANA ST 1298
4227 -045	CA DEPT OF TRANSPORTATION	Zone 1	LIMITED	\$507.42	0.06%	1065 IOWA ST
4291 -017	CA DEPT OF TRANSPORTATION	Zone 1	LIMITED	\$1,833.86	0.21%	1500-1598 CESAR CHAVEZ ST
4292 -008	CA DEPT OF TRANSPORTATION	Zone 1	LIMITED	\$843.26	0.10%	1100 26TH ST
4292 -009	CA DEPT OF TRANSPORTATION	Zone 1	LIMITED	\$218.49	0.02%	1400-1448 INDIANA ST 1448
4318 -018	CA DEPT OF TRANSPORTATION	Zone 1	LIMITED	\$506.23	0.06%	1149-1199 26TH ST
3959 -001	CA DEPT OF TRANSPORTATION	Zone 2	LIMITED	\$1,135.76	0.13%	347-359 SAN BRUNO AVE 359
3976 -029	CA DEPT OF TRANSPORTATION	Zone 2	LIMITED	\$1,052.83	0.12%	HWY 101
4011 -019	CA DEPT OF TRANSPORTATION	Zone 2	LIMITED	\$424.07	0.05%	501-569 SAN BRUNO AVE 569
4012 -031	CA DEPT OF TRANSPORTATION	Zone 2	LIMITED	\$807.87	0.09%	HWY 101
4026 -018	CA DEPT OF TRANSPORTATION	Zone 2	LIMITED	\$718.38	0.08%	HWY 101
4027 -001	CA DEPT OF TRANSPORTATION	Zone 2	LIMITED	\$592.89	0.07%	615-691 UTAH ST 691
				\$13,336.47	1.51%	
4061 -002	CITY & COUNTY OF SAN FRANCISCO	Zone 1	GREEN	\$2,271.47	0.26%	700 MINNESOTA ST
4170 -001	CITY & COUNTY OF SAN FRANCISCO	Zone 1	GREEN	\$51.08	0.01%	901-917 22ND ST 917
4170 -006	CITY & COUNTY OF SAN FRANCISCO	Zone 1	GREEN	\$50.09	0.01%	915-917 22ND ST 917
4170 -007	CITY & COUNTY OF SAN FRANCISCO	Zone 1	GREEN	\$38.33	0.00%	909 22ND ST
4290-014	CITY & COUNTY OF SAN FRANCISCO	Zone 1	GREEN	\$68.74	0.01%	1600-1698 Cesar Chavez St
4170 -010	CITY & COUNTY OF SAN FRANCISCO	Zone 1	IND	\$4,340.67	0.49%	1095 INDIANA ST
4108 -037	CITY & COUNTY OF SAN FRANCISCO	Zone 1	OTHER	\$1,361.97	0.15%	2300 3RD ST
4169 -002	CITY & COUNTY OF SAN FRANCISCO	Zone 1	VACANT	\$19,471.39	2.21%	715 IOWA ST
4170 -002	CITY & COUNTY OF SAN FRANCISCO	Zone 1	VACANT	\$688.94	0.08%	1001-1099 MINNESOTA ST 1099
4170 -003	CITY & COUNTY OF SAN FRANCISCO	Zone 1	VACANT	\$175.13	0.02%	1001-1099 MINNESOTA ST 1099
4170 -004	CITY & COUNTY OF SAN FRANCISCO	Zone 1	VACANT	\$283.93	0.03%	1040 MINNESOTA ST
4170 -011	CITY & COUNTY OF SAN FRANCISCO	Zone 1	VACANT	\$206.70	0.02%	1000-1098 MINNESOTA ST 1098
4171 -011	CITY & COUNTY OF SAN FRANCISCO	Zone 1	VACANT	\$283.71	0.03%	1101-1199 TENNESSEE ST 1199
4171 -021	CITY & COUNTY OF SAN FRANCISCO	Zone 1	VACANT	\$6,770.80	0.77%	1168 TENNESSEE ST
4171 -022	CITY & COUNTY OF SAN FRANCISCO	Zone 1	VACANT	\$576.84	0.07%	1021 MINNESOTA ST
4291 -018	CITY & COUNTY OF SAN FRANCISCO	Zone 1	VACANT	\$93.70	0.01%	1241-1299 PENNSYLVANIA AVE 1299
4314 -001	CITY & COUNTY OF SAN FRANCISCO	Zone 1	VACANT	\$328.91	0.04%	1601-1699 ILLINOIS ST 1699
4317 -014	CITY & COUNTY OF SAN FRANCISCO	Zone 1	VACANT	\$360.60	0.04%	1500-1598 INDIANA ST 1598
4318 -017	CITY & COUNTY OF SAN FRANCISCO	Zone 1	VACANT	\$922.22	0.10%	1201-1299 IOWA ST
4076-011	CITY & COUNTY OF SAN FRANCISCO	Zone 2	GREEN	\$396.03	0.04%	700-798 San Bruno Ave
3975 -001N	CITY & COUNTY OF SAN FRANCISCO	Zone 2	VACANT	\$180.02	0.02%	401-499 SAN BRUNO AVE
				\$38,921.26	4.41%	
3997 -003	REGENTS OF THE UNIVERSITY OF C	Zone 1	OTHER	\$18,560.19	2.10%	590 MINNESOTA ST
3997 -004	REGENTS OF THE UNIVERSITY OF C	Zone 1	OTHER	\$4,156.79	0.47%	777 MARIPOSA ST
4042 -006	REGENTS OF THE UNIVERSITY OF C	Zone 1	OTHER	\$29,859.05	3.38%	600-654 MINNESOTA ST 654
4044 -052	REGENTS OF THE UNIVERSITY OF C	Zone 1	OTHER	\$19,080.35	2.16%	2130 3RD ST
3997 -005	REGENTS OF THE UNIVERSITY OF C	Zone 1	VACANT	\$386.15	0.04%	500-698 INDIANA ST 698
				\$72,042.53	8.17%	
4107 -006	SAN FRANCISCO UNIFIED SCHOOL D	Zone 1	GREEN	\$851.77	0.10%	1060 TENNESSEE ST
4029 -017	SAN FRANCISCO UNIFIED SCHOOL D	Zone 2	OTHER	\$0.00	0.00%	693 VERMONT ST
4029 -022	SAN FRANCISCO UNIFIED SCHOOL D	Zone 2	OTHER	\$6,218.53	0.70%	2106-2110 19TH ST 2110
4029 -009	SAN FRANCISCO UNIFIED SCHOOL D	Zone 2	VACANT	\$283.38	0.03%	600-698 KANSAS ST 698

		\$7,353.68	0.83%	
Total Publicly	-Owned Parcels	\$131,653.95	14.92%	

APN	Zone	Land Use	25/26 Asmt	%	Site Address
3958 -001A	Zone 2	IND	\$283.95	0.03%	375-395 VERMONT ST 395
3958 -001B	Zone 2	OTHER	\$1,476.55	0.17%	365 VERMONT ST
3958 -001H	Zone 2	IND	\$95.41	0.01%	2040 17TH ST
3958 -006	Zone 2	OTHER	\$17,037.06	1.93%	300 KANSAS ST
3958 -007	Zone 2	OTHER	\$799.61	0.09%	343-345 VERMONT ST 345
3960 -001	Zone 2	IND	\$15,143.51	1.72%	2222 17TH ST
3961 -001	Zone 2	OTHER	\$649.68	0.07%	2001-2009 16TH ST 2009
3961 -001A	Zone 2	OTHER	\$193.09	0.02%	312 UTAH ST
3961 -001B	Zone 2	OTHER	\$290.99	0.03%	314-316 UTAH ST 316
3961 -001C	Zone 2	OTHER	\$290.99	0.03%	318-320 UTAH ST 320
3961 -002	Zone 2	OTHER	\$168.10	0.02%	322-324 UTAH ST 324
3961 -003	Zone 2	OTHER	\$238.52	0.03%	326-328 UTAH ST 328
3961 -004	Zone 2	OTHER	\$127.21	0.01%	330 UTAH ST
3961 -006A	Zone 2	OTHER	\$494.07	0.06%	360-364 UTAH ST 364
3961 -010	Zone 2	OTHER	\$454.32	0.05%	390 UTAH ST
3961 -011	Zone 2	OTHER	\$999.51	0.11%	2330-2346 17TH ST 2346
3961 -015	Zone 2	OTHER	\$567.90	0.06%	361-373 POTRERO AVE 373
3961 -016	Zone 2	OTHER	\$567.90	0.06%	359 POTRERO AVE
3961 -018	Zone 2	OTHER	\$201.72	0.02%	333-335 POTRERO AVE 335
3961 -019	Zone 2	OTHER	\$914.10	0.10%	321-331 POTRERO AVE 331
3961 -020	Zone 2	OTHER	\$866.16	0.10%	311-317 POTRERO AVE 317
3961 -021	Zone 2	IND	\$306.95	0.03%	301 POTRERO AVE
3961 -022	Zone 2	OTHER	\$1,621.36	0.18%	375 POTRERO AVE
3961 -023	Zone 2	OTHER	\$168.67	0.02%	366 UTAH ST
3961 -024	Zone 2	OTHER	\$154.02	0.02%	368 UTAH ST
3961 -025	Zone 2	OTHER	\$132.43	0.02%	370 UTAH ST
3961 -041	Zone 2	OTHER	\$122.10	0.01%	342 UTAH ST
3961 -042	Zone 2	OTHER	\$138.68	0.02%	344 UTAH ST
3961 -043	Zone 2	OTHER	\$44.30	0.01%	344A UTAH ST
3961 -044	Zone 2	OTHER	\$161.51	0.02%	354 UTAH ST
3961 -045	Zone 2	OTHER	\$166.28	0.02%	356 UTAH ST
3961 -046	Zone 2	OTHER	\$148.56	0.02%	358 UTAH ST
3974 -001	Zone 2	OTHER	\$290.77	0.03%	400-402 UTAH ST 402
3974 -002	Zone 2	OTHER	\$294.97	0.03%	404 UTAH ST
3974 -006	Zone 2	OTHER	\$312.01	0.04%	436-438 UTAH ST 438
3974 -007	Zone 2	OTHER	\$439.22	0.05%	440 UTAH ST
3974 -008	Zone 2	OTHER	\$146.18	0.02%	448 UTAH ST
3974 -009	Zone 2	OTHER	\$317.12	0.04%	454-456 UTAH ST 456
3974 -010	Zone 2	OTHER	\$118.46	0.01%	460 UTAH ST
3974 -011	Zone 2	OTHER	\$256.69	0.03%	466-468 UTAH ST 468
3974 -012	Zone 2	OTHER	\$199.90	0.02%	472 UTAH ST
3974 -013	Zone 2	OTHER	\$302.58	0.03%	478-480 UTAH ST 480
3974 -014	Zone 2	OTHER	\$391.85	0.04%	484-486 UTAH ST 486
3974 -015	Zone 2	OTHER	\$354.37	0.04%	496-498 UTAH ST 498

3974 -016	Zone 2	OTHER	\$341.88	0.04%	2330-2332 MARIPOSA ST 2332
3974 -018	Zone 2	OTHER	\$204.44	0.02%	467 POTRERO AVE
3974 -019	Zone 2	OTHER	\$294.40	0.03%	459-461 POTRERO AVE 461
3974 -020	Zone 2	OTHER	\$438.99	0.05%	455-457 POTRERO AVE 457
3974 -021	Zone 2	OTHER	\$234.66	0.03%	447 POTRERO AVE
3974 -022	Zone 2	OTHER	\$1,135.80	0.13%	435 POTRERO AVE
3974 -023	Zone 2	IND	\$868.89	0.10%	425 POTRERO AVE
3974 -024	Zone 2	OTHER	\$1,113.09	0.13%	401 POTRERO AVE
3974 -025	Zone 2	OTHER	\$120.85	0.01%	422 UTAH ST
3974 -026	Zone 2	OTHER	\$149.02	0.02%	426 UTAH ST
3974 -027	Zone 2	OTHER	\$357.78	0.04%	487 POTRERO AVE
3974 -029	Zone 2	OTHER	\$360.62	0.04%	479 POTRERO AVE
3974 -041	Zone 2	OTHER	\$112.10	0.01%	485A POTRERO AVE A
3974 -042	Zone 2	OTHER	\$111.08	0.01%	485B POTRERO AVE B
3974 -043	Zone 2	OTHER	\$125.17	0.01%	485C POTRERO AVE C
3974 -048	Zone 2	OTHER	\$207.74	0.02%	408 UTAH ST
3974 -048	Zone 2	OTHER	\$131.41	0.01%	410 UTAH ST
			· .		
3974 -050	Zone 2	OTHER	\$120.28 \$141.75	0.01%	414-416 UTAH ST 416
3974 -051	Zone 2	OTHER	\$141.75	0.02%	414-416 UTAH ST 416
3975 -001	Zone 2	OTHER	\$361.75	0.04%	2201 17TH ST
3975 -001A	Zone 2	OTHER	\$164.69	0.02%	424 SAN BRUNO AVE
3975 -001C	Zone 2	OTHER	\$164.69	0.02%	430 SAN BRUNO AVE
3975 -001D	Zone 2	OTHER	\$159.01	0.02%	436 SAN BRUNO AVE
3975 -001E	Zone 2	OTHER	\$159.01	0.02%	464 SAN BRUNO AVE
3975 -001F	Zone 2	OTHER	\$173.21	0.02%	472 SAN BRUNO AVE
3975 -001G	Zone 2	OTHER	\$173.21	0.02%	466 SAN BRUNO AVE
3975 -001H	Zone 2	OTHER	\$170.37	0.02%	454 SAN BRUNO AVE
3975 -0011	Zone 2	OTHER	\$173.21	0.02%	2200 MARIPOSA ST
3975 -001J	Zone 2	OTHER	\$310.76	0.04%	2208 MARIPOSA ST
3975 -001L	Zone 2	OTHER	\$159.01	0.02%	444 SAN BRUNO AVE
3975 -002	Zone 2	OTHER	\$503.39	0.06%	2242-2248 MARIPOSA ST 2248
3975 -003	Zone 2	OTHER	\$463.41	0.05%	489-495 UTAH ST 495
3975 -004	Zone 2	OTHER	\$144.82	0.02%	477 UTAH ST
3975 -005	Zone 2	OTHER	\$210.69	0.02%	471-473 UTAH ST 473
3975 -006	Zone 2	OTHER	\$340.74	0.04%	465 UTAH ST
3975 -007	Zone 2	OTHER	\$147.65	0.02%	459 UTAH ST
3975 -008	Zone 2	OTHER	\$284.63	0.03%	453-457 UTAH ST 457
3975 -009	Zone 2	OTHER	\$199.90	0.02%	447-449 UTAH ST 449
3975 -010	Zone 2	OTHER	\$199.79	0.02%	439-441 UTAH ST 441
3975 -011	Zone 2	OTHER	\$666.49	0.08%	401-415 UTAH ST 415
3975 -012	Zone 2	OTHER	\$2,384.51	0.27%	2235 17TH ST
3975 -013	Zone 2	VACANT	\$283.38	0.03%	2203 17TH ST
3975 -014	Zone 2	OTHER	\$513.84	0.06%	435 UTAH ST
3975 -015	Zone 2	OTHER	\$190.82	0.02%	427 UTAH ST
3975 -016	Zone 2	OTHER	\$128.57	0.01%	450 SAN BRUNO AVE #1
3975 -017	Zone 2	OTHER	\$212.17	0.02%	450 SAN BRUNO AVE 2
3976 -030	Zone 2	OTHER	\$96.54	0.01%	460 VERMONT ST
3976 -031	Zone 2	OTHER	\$216.26	0.02%	470 VERMONT ST
3976 -032	Zone 2	OTHER	\$96.54	0.01%	480 VERMONT ST
3976 -033	Zone 2	OTHER	\$274.41	0.03%	490 VERMONT ST
3977 -005B	Zone 2	OTHER	\$183.43	0.02%	479 VERMONT ST
3977 -005B	Zone 2	OTHER	\$155.04	0.02%	477 VERMONT ST
3977 -006	Zone 2	OTHER	\$307.92	0.03%	473-475 VERMONT ST 475

3977 -007	Zone 2	OTHER	\$172.30	0.02%	461 VERMONT ST
3977 -008	Zone 2	OTHER	\$364.59	0.04%	455-457 VERMONT ST 457
3977 -009	Zone 2	OTHER	\$225.80	0.03%	449-451 VERMONT ST 451
3977 -010	Zone 2	OTHER	\$383.11	0.04%	447 VERMONT ST
3977 -011	Zone 2	OTHER	\$469.54	0.05%	437-439 VERMONT ST 439
3977 -012	Zone 2	OTHER	\$208.65	0.02%	435 VERMONT ST
3977 -013	Zone 2	OTHER	\$347.56	0.04%	425-429 VERMONT ST 429
3977 -016	Zone 2	OTHER	\$236.25	0.03%	2021-2023 17TH ST 2023
3977 -017	Zone 2	OTHER	\$522.47	0.06%	2015-2019 17TH ST 2019
3977 -020	Zone 2	OTHER	\$283.95	0.03%	2025 17TH ST
3977 -021	Zone 2	OTHER	\$28.40	0.00%	2024 MARIPOSA ST
3977 -022	Zone 2	OTHER	\$359.14	0.04%	497-499 VERMONT ST 499
3977 -023	Zone 2	OTHER	\$295.31	0.03%	491 VERMONT ST
3994 -002	Zone 1	OTHER	\$637.83	0.07%	2085 3RD ST
3994 -009	Zone 1	IND	\$281.44	0.03%	2001 3RD ST
3994 -011	Zone 1	IND	\$281.44	0.03%	600 ILLINOIS ST
3994 -011		OTHER	\$91.43	0.03%	
	Zone 1 Zone 1	OTHER	:	0.01%	610 ILLINOIS ST 101
3994 -016			\$98.92		610 ILLINOIS ST 102
3994 -017	Zone 1	OTHER	\$96.99	0.01%	610 ILLINOIS ST 103
3994 -018	Zone 1	OTHER	\$116.19	0.01%	610 ILLINOIS ST 104
3994 -019	Zone 1	OTHER	\$134.58	0.02%	610 ILLINOIS ST 105
3994 -020	Zone 1	OTHER	\$98.81	0.01%	610 ILLINOIS ST 201
3994 -021	Zone 1	OTHER	\$98.81	0.01%	610 ILLINOIS ST 202
3994 -022	Zone 1	OTHER	\$121.30	0.01%	610 ILLINOIS ST 203
3994 -023	Zone 1	OTHER	\$94.27	0.01%	610 ILLINOIS ST 204
3994 -024	Zone 1	OTHER	\$94.27	0.01%	610 ILLINOIS ST 205
3994 -025	Zone 1	OTHER	\$98.81	0.01%	610 ILLINOIS ST 301
3994 -026	Zone 1	OTHER	\$98.92	0.01%	610 ILLINOIS ST 302
3994 -027	Zone 1	OTHER	\$120.96	0.01%	610 ILLINOIS ST 303
3994 -028	Zone 1	OTHER	\$94.72	0.01%	610 ILLINOIS ST 304
3994 -029	Zone 1	OTHER	\$134.58	0.02%	610 ILLINOIS ST 305
3994 -030	Zone 1	OTHER	\$139.70	0.02%	2011 3RD ST 1
3994 -031	Zone 1	OTHER	\$128.11	0.01%	2011 3RD ST 2
3994 -032	Zone 1	OTHER	\$147.08	0.02%	2011 3RD ST 3
3994 -033	Zone 1	OTHER	\$145.94	0.02%	2011 3RD ST 4
3994 -034	Zone 1	OTHER	\$137.54	0.02%	2011 3RD ST 5
3994 -035	Zone 1	OTHER	\$137.42	0.02%	2011 3RD ST #6
3994 -036	Zone 1	OTHER	\$123.23	0.01%	2011 3RD ST 7
3994 -037	Zone 1	OTHER	\$123.34	0.01%	2011 3RD ST 8
3994 -038	Zone 1	OTHER	\$158.55	0.02%	2011 3RD ST #9
3994 -039	Zone 1	OTHER	\$156.73	0.02%	2011 3RD ST 10
3994 -040	Zone 1	OTHER	\$115.85	0.01%	2011 3RD ST 11
3994 -041	Zone 1	OTHER	\$116.19	0.01%	2011 3RD ST 12
3994 -042	Zone 1	IND	\$134.64	0.02%	455 MARIPOSA ST
3994 -043	Zone 1	IND	\$134.64	0.02%	457 MARIPOSA ST
3994 -044	Zone 1	OTHER	\$6,237.34	0.71%	550-560 18TH ST 560
3994 -084	Zone 1	OTHER	\$12,355.66	1.40%	650 ILLINOIS ST
3995 -007	Zone 1	OTHER	\$390.69	0.04%	2092 3RD ST
3995 -015	Zone 1	OTHER	\$2,737.12	0.31%	603 TENNESSEE ST
3995 -020	Zone 1	OTHER	\$850.55	0.10%	691 TENNESSEE ST
3995 -022	Zone 1	OTHER	\$2,205.03	0.25%	595 MARIPOSA ST
3995 -030	Zone 1	OTHER	\$177.29	0.02%	615 TENNESSEE ST 101
3995 -031	Zone 1	OTHER	\$139.92	0.02%	615 TENNESSEE ST 102

3995 -032	Zone 1	OTHER	\$139.47	0.02%	615 TENNESSEE ST 201
3995 -033	Zone 1	OTHER	\$180.81	0.02%	615 TENNESSEE ST 202
3995 -035	Zone 1	OTHER	\$203.41	0.02%	2080 3RD ST #1
3995 -036	Zone 1	OTHER	\$124.02	0.01%	2080 3RD ST #2
3995 -037	Zone 1	OTHER	\$129.70	0.01%	2080 3RD ST 3
3995 -038	Zone 1	OTHER	\$134.02	0.02%	2080 3RD ST #4
3995 -039	Zone 1	OTHER	\$113.69	0.01%	2080 3RD ST 5
3995 -040	Zone 1	OTHER	\$224.08	0.03%	2080 3RD ST #6
3995 -041	Zone 1	OTHER	\$124.93	0.01%	2080 3RD ST #7
3995 -042	Zone 1	OTHER	\$105.40	0.01%	2080 3RD ST #8
3995 -043	Zone 1	OTHER	\$102.90	0.01%	2080 3RD ST #9
3995 -044	Zone 1	OTHER	\$117.55	0.01%	2080 3RD ST #10
3995 -045	Zone 1	OTHER	\$123.91	0.01%	685 TENNESSEE ST #101
3995 -046	Zone 1	OTHER	\$169.11	0.02%	685 TENNESSEE ST #102
3995 -047	Zone 1	OTHER	\$123.91	0.01%	685 TENNESSEE ST #201
3995 -048	Zone 1	OTHER	\$125.39	0.01%	685 TENNESSEE ST #202
3995 -049	Zone 1	OTHER	\$124.02	0.01%	675 TENNESSEE ST A
3995 -050	Zone 1	OTHER	\$161.05	0.02%	675 TENNESSEE ST B
3995 -051	Zone 1	OTHER	\$124.02	0.01%	675 TENNESSEE ST C
3995 -052	Zone 1	OTHER	\$125.73	0.01%	675 TENNESSEE ST #4
3995 -057	Zone 1	OTHER	\$119.37	0.01%	635 TENNESSEE ST #201
3995 -058	Zone 1	OTHER	\$142.76	0.02%	635 TENNESSEE ST #202
3995 -059	Zone 1	OTHER	\$142.76	0.02%	635 TENNESSEE ST #203
3995 -060	Zone 1	OTHER	\$132.99	0.02%	635 TENNESSEE ST #204
3995 -061	Zone 1	OTHER	\$107.78	0.01%	635 TENNESSEE ST #205
3995 -062	Zone 1	OTHER	\$107.67	0.01%	635 TENNESSEE ST #206
3995 -063	Zone 1	OTHER	\$107.67	0.01%	635 TENNESSEE ST #207
3995 -064	Zone 1	OTHER	\$108.80	0.01%	635 TENNESSEE ST #208
3995 -065	Zone 1	OTHER	\$164.34	0.02%	635 TENNESSEE ST #401
3995 -066	Zone 1	OTHER	\$194.67	0.02%	635 TENNESSEE ST #402
3995 -067	Zone 1	OTHER	\$196.26	0.02%	635 TENNESSEE ST #403
3995 -068	Zone 1	OTHER	\$171.84	0.02%	635 TENNESSEE ST #404
3995 -069	Zone 1	OTHER	\$177.63	0.02%	635 TENNESSEE ST #405
3995 -070	Zone 1	OTHER	\$176.95	0.02%	635 TENNESSEE ST #406
3995 -071	Zone 1	OTHER	\$175.47	0.02%	635 TENNESSEE ST #407
3995 -072	Zone 1	OTHER	\$163.21	0.02%	635 TENNESSEE ST #408
3995 -073	Zone 1	OTHER	\$115.28	0.01%	655 TENNESSEE ST #408
3995 -074	Zone 1	OTHER	\$95.40	0.01%	655 TENNESSEE ST #101
3995 -075	Zone 1	OTHER	\$97.79	0.01%	655 TENNESSEE ST #103
3995 -076	Zone 1	OTHER	\$94.27	0.01%	655 TENNESSEE ST #104
3995 -077	Zone 1	OTHER	\$97.79	0.01%	655 TENNESSEE ST #105
3995 -078	Zone 1	OTHER	\$95.63	0.01%	655 TENNESSEE ST #106
3995 -078				0.01%	
	Zone 1	OTHER	\$117.32		655 TENNESSEE ST #107
3995 -080	Zone 1	OTHER	\$95.40	0.01%	655 TENNESSEE ST #108
3995 -081	Zone 1	OTHER	\$145.94	0.02%	655 TENNESSEE ST #201
3995 -082	Zone 1	OTHER	\$153.32	0.02%	655 TENNESSEE ST #202
3995 -083	Zone 1	OTHER	\$172.86	0.02%	655 TENNESSEE ST #203
3995 -084	Zone 1	OTHER	\$151.73	0.02%	655 TENNESSEE ST
3995 -085	Zone 1	OTHER	\$172.86	0.02%	655 TENNESSEE ST #205
3995 -086	Zone 1	OTHER	\$153.89	0.02%	655 TENNESSEE ST #206
3995 -087	Zone 1	OTHER	\$145.94	0.02%	655 TENNESSEE ST #207
3995 -088	Zone 1	OTHER	\$153.32	0.02%	655 TENNESSEE ST #208
3995 -089	Zone 1	OTHER	\$114.71	0.01%	2068 3RD ST #1

	1				
3995 -090	Zone 1	OTHER	\$86.32	0.01%	2068 3RD ST #2
3995 -091	Zone 1	OTHER	\$96.99	0.01%	2068 3RD ST #3
3995 -092	Zone 1	OTHER	\$97.56	0.01%	2068 3RD ST #4
3995 -093	Zone 1	OTHER	\$96.99	0.01%	2068 3RD ST #5
3995 -094	Zone 1	OTHER	\$97.56	0.01%	2068 3RD ST #6
3995 -095	Zone 1	OTHER	\$134.36	0.02%	2068 3RD ST #7
3995 -096	Zone 1	OTHER	\$97.56	0.01%	2068 3RD ST #8
3995 -097	Zone 1	OTHER	\$144.69	0.02%	2068 3RD ST #9
3995 -098	Zone 1	OTHER	\$147.76	0.02%	2068 3RD ST #10
3995 -099	Zone 1	OTHER	\$172.06	0.02%	2068 3RD ST #11
3995 -100	Zone 1	OTHER	\$167.63	0.02%	2068 3RD ST #12
3995 -101	Zone 1	OTHER	\$167.63	0.02%	2068 3RD ST #14
3995 -102	Zone 1	OTHER	\$172.06	0.02%	2068 3RD ST #15
3995 -103	Zone 1	OTHER	\$167.63	0.02%	2068 3RD ST #16
3995 -104	Zone 1	OTHER	\$87.22	0.01%	2068 3RD ST #17
3995 -105	Zone 1	OTHER	\$71.32	0.01%	2030 3RD ST #1
3995 -106	Zone 1	OTHER	\$88.36	0.01%	2030 3RD ST #2
3995 -107	Zone 1	OTHER	\$139.81	0.02%	2030 3RD ST #3
3995 -108	Zone 1	OTHER	\$100.17	0.01%	2030 3RD ST #4
3995 -109	Zone 1	OTHER	\$100.85	0.01%	2030 3RD ST #5
3995 -110	Zone 1	OTHER	\$100.17	0.01%	2030 3RD ST #6
3995 -111	Zone 1	OTHER	\$136.63	0.02%	2030 3RD ST #7
3995 -112	Zone 1	OTHER	\$100.17	0.01%	2030 3RD ST #8
3995 -113	Zone 1	OTHER	\$120.27	0.01%	2030 3RD ST #9
3995 -114	Zone 1	OTHER	\$100.51	0.01%	2030 3RD ST #10
3995 -115	Zone 1	OTHER	\$80.07	0.01%	2030 3RD ST #10
3995 -116	Zone 1	OTHER	\$149.12	0.02%	2030 3RD ST #12
3995 -117	Zone 1	OTHER	\$175.70	0.02%	2030 3RD ST #12
3995 -118	Zone 1	OTHER	\$168.32	0.02%	2030 3RD ST #14
3995 -119	Zone 1	OTHER	\$175.70	0.02%	2030 3RD ST #15
3995 -120	Zone 1	OTHER	\$161.62	0.02%	2030 3RD ST #15
3995 -121	Zone 1	OTHER	\$175.70	0.02%	2030 3RD ST #17
3995 -122	Zone 1	OTHER	\$168.32	0.02%	2030 3RD ST #17
3995 -123	Zone 1	OTHER	\$171.38	0.02%	2030 3RD ST #19
3995 -124	Zone 1	OTHER	\$168.88	0.02%	2030 3RD ST #20
3995 -125	Zone 1	OTHER	\$88.13	0.01%	2002 3RD ST #102
3995 -126	Zone 1	OTHER	\$215.68	0.01%	2002 3RD ST #102 2002 3RD ST #103
3995 -127	Zone 1	OTHER	\$88.13	0.01%	2002 3RD ST #103
3995 -128	Zone 1	OTHER	\$151.28	0.02%	2002 3RD ST #105
3995 -128	Zone 1	OTHER	\$131.28	0.02%	2002 3RD ST #106
3995 -130	Zone 1	OTHER	\$150.14	0.01%	2002 3RD ST #107
3995 -131	Zone 1	OTHER	\$130.14	0.02%	2002 3RD ST #107 2002 3RD ST 108
3995 -132	Zone 1	OTHER	\$93.70	0.01%	2002 3RD ST #109
3995 -133	Zone 1	OTHER	\$88.13	0.01%	2002 3RD ST #110
3995 -133			\$85.29	0.01%	
3995 -134 3995 -135	Zone 1	OTHER OTHER	\$85.29	0.01%	2002 3RD ST 111
3995 -135 3995 -136	Zone 1				2002 3RD ST #112 2002 3RD ST 113
	Zone 1	OTHER	\$150.60	0.02%	
3995 -137	Zone 1	OTHER	\$88.13	0.01%	2002 3RD ST #114
3995 -138	Zone 1	OTHER	\$150.14	0.02%	2002 3RD ST 115
3995 -139	Zone 1	OTHER	\$88.13	0.01%	2002 3RD ST 116
3995 -140	Zone 1	OTHER	\$146.74	0.02%	2002 3RD ST #117
3995 -141	Zone 1	OTHER	\$88.13	0.01%	2002 3RD ST #118
3995 -142	Zone 1	OTHER	\$108.58	0.01%	2002 3RD ST #119

3995 -143	Zone 1	OTHER	\$88.13	0.01%	2002 3RD ST #120
3995 -144	Zone 1	OTHER	\$158.55	0.02%	2002 3RD ST #202
3995 -145	Zone 1	OTHER	\$288.82	0.03%	2002 3RD ST #203
3995 -146	Zone 1	OTHER	\$154.23	0.02%	2002 3RD ST 204
3995 -147	Zone 1	OTHER	\$153.78	0.02%	2002 3RD ST #205
3995 -148	Zone 1	OTHER	\$154.23	0.02%	2002 3RD ST #206
3995 -149	Zone 1	OTHER	\$153.78	0.02%	2002 3RD ST #207
3995 -150	Zone 1	OTHER	\$154.23	0.02%	2002 3RD ST 208
3995 -151	Zone 1	OTHER	\$153.78	0.02%	2002 3RD ST 209
3995 -152	Zone 1	OTHER	\$154.23	0.02%	2002 3RD ST #210
3995 -153	Zone 1	OTHER	\$153.78	0.02%	2002 3RD ST #211
3995 -154	Zone 1	OTHER	\$154.23	0.02%	2002 3RD ST 212
3995 -155	Zone 1	OTHER	\$153.78	0.02%	2002 3RD ST #213
3995 -156	Zone 1	OTHER	\$154.23	0.02%	2002 3RD ST #214
3995 -157	Zone 1	OTHER	\$153.78	0.02%	2002 3RD ST #215
3995 -158	Zone 1	OTHER	\$154.23	0.02%	2002 3RD ST #216
3995 -159	Zone 1	OTHER	\$148.21	0.02%	2002 3RD ST #217
3995 -160	Zone 1	OTHER	\$154.23	0.02%	2002 3RD ST #217
3995 -161	Zone 1	OTHER	\$129.36	0.01%	2002 3RD ST #219
3995 -162	Zone 1	OTHER	\$154.23	0.01%	2002 3RD ST #219
3996 -004	Zone 1	OTHER	\$245.32	0.02%	670-674 TENNESSEE ST 674
3996 -005	Zone 1	OTHER	\$638.28	0.03%	680-682 TENNESSEE ST 682
3996 -005			\$212.95	0.07%	
3996 -006	Zone 1 Zone 1	OTHER			690 TENNESSEE ST
		OTHER	\$318.01	0.04%	704 18TH ST
3996 -012	Zone 1	OTHER	\$1,135.74	0.13%	640 TENNESSEE ST
3996 -013	Zone 1	IND	\$425.90	0.05%	625 MARIPOSA ST
3996 -014	Zone 1	IND	\$672.36	0.08%	630 TENNESSEE ST
3996 -015	Zone 1	IND	\$1,176.05	0.13%	501 MINNESOTA ST
3996 -016	Zone 1	IND	\$467.64	0.05%	535 MINNESOTA ST
3996 -017	Zone 1	IND	\$755.26	0.09%	555 MINNESOTA ST
3996 -018	Zone 1	IND	\$755.26	0.09%	750 18TH ST
3998 -017	Zone 1	IND	\$283.93	0.03%	570 INDIANA ST
3998 -018	Zone 1	IND	\$283.93	0.03%	580 INDIANA ST
3998 -021	Zone 1	IND	\$8,920.86	1.01%	500-550 INDIANA ST
4010 -002	Zone 2	OTHER	\$236.36	0.03%	2126 18TH ST
4010 -003	Zone 2	OTHER	\$142.20	0.02%	2128 18TH ST
4010 -004	Zone 2	OTHER	\$185.48	0.02%	2136 18TH ST
4010 -005	Zone 2	OTHER	\$515.66	0.06%	587-591 VERMONT ST 591
4010 -006	Zone 2	OTHER	\$104.49	0.01%	575 VERMONT ST
4010 -007	Zone 2	OTHER	\$243.63	0.03%	563 VERMONT ST
4010 -007A	Zone 2	OTHER	\$201.61	0.02%	567 VERMONT ST
4010 -008	Zone 2	OTHER	\$158.56	0.02%	559 VERMONT ST
4010 -009	Zone 2	OTHER	\$252.49	0.03%	557 VERMONT ST
4010 -010	Zone 2	OTHER	\$205.92	0.02%	555 VERMONT ST
4010 -011	Zone 2	OTHER	\$120.74	0.01%	537 VERMONT ST
4010 -012	Zone 2	OTHER	\$158.22	0.02%	531 VERMONT ST
4010 -013	Zone 2	OTHER	\$145.61	0.02%	529 VERMONT ST
4010 -014	Zone 2	OTHER	\$170.37	0.02%	519 VERMONT ST
4010 -016	Zone 2	OTHER	\$197.97	0.02%	509 VERMONT ST
4010 -017	Zone 2	OTHER	\$159.01	0.02%	501 VERMONT ST
4010 -018	Zone 2	VACANT	\$141.41	0.02%	2025 MARIPOSA ST
4010 -021	Zone 2	OTHER	\$351.30	0.04%	2116 18TH ST
4010 -031	Zone 2	OTHER	\$177.07	0.02%	515 VERMONT ST

4010 -032	Zone 2	OTHER	\$82.57	0.01%	517 VERMONT ST
4011 -001	Zone 2	OTHER	\$908.64	0.10%	2101 MARIPOSA ST
4011 -002	Zone 2	OTHER	\$292.02	0.03%	514 VERMONT ST
4011 -003	Zone 2	OTHER	\$318.03	0.04%	520-522 VERMONT ST 522
4011 -004	Zone 2	OTHER	\$216.48	0.02%	524-526 VERMONT ST 526
4011 -005	Zone 2	OTHER	\$311.21	0.04%	528-530 VERMONT ST 530
4011 -006	Zone 2	OTHER	\$247.61	0.03%	536 VERMONT ST
4011 -009	Zone 2	OTHER	\$195.81	0.02%	554-556 VERMONT ST 556
4011 -010	Zone 2	OTHER	\$251.24	0.03%	560-562 VERMONT ST 562
4011 -011	Zone 2	OTHER	\$266.23	0.03%	566-568 VERMONT ST 568
4011 -012	Zone 2	OTHER	\$255.33	0.03%	572-576 VERMONT ST 576
4011 -013	Zone 2	OTHER	\$124.94	0.01%	578 VERMONT ST
4011 -014	Zone 2	OTHER	\$335.52	0.04%	584-586 VERMONT ST 586
4011 -016	Zone 2	OTHER	\$126.64	0.01%	2230 18TH ST
4011 -016A	Zone 2	OTHER	\$397.53	0.05%	2236-2242 18TH ST 2242
4011 -017	Zone 2	OTHER	\$310.07	0.04%	585-587 SAN BRUNO AVE 587
4011 -017A	Zone 2	OTHER	\$136.30	0.02%	579 SAN BRUNO AVE
4011 -018	Zone 2	OTHER	\$222.16	0.03%	575 SAN BRUNO AVE
4011 -018	Zone 2	OTHER	\$113.58	0.01%	2222 18TH ST
4011 -024	Zone 2	OTHER	\$272.59	0.01%	594-598 VERMONT ST 598
4011 -023	Zone 2	OTHER	\$125.73	0.01%	542 VERMONT ST
4011 -041	Zone 2	OTHER	\$111.31	0.01%	
4011 -042			·		544 VERMONT ST
	Zone 2	OTHER	\$95.29	0.01%	548 VERMONT ST
4011 -044	Zone 2	OTHER	\$147.09	0.02%	550 VERMONT ST
4011 -045	Zone 2	OTHER	\$68.15	0.01%	552 VERMONT ST
4012 -023	Zone 2	OTHER	\$182.41	0.02%	531 UTAH ST
4012 -024	Zone 2	OTHER	\$163.56	0.02%	525-529 UTAH ST 529
4012 -025	Zone 2	OTHER	\$375.38	0.04%	521 521A 523 UTAH ST
4012 -028	Zone 2	OTHER	\$754.74	0.09%	2255 MARIPOSA ST
4012 -030	Zone 2	OTHER	\$206.83	0.02%	2201 2215 2225 MARIPOSA ST
4013 -001	Zone 2	OTHER	\$333.93	0.04%	2301-2305 MARIPOSA ST 2305
4013 -002	Zone 2	OTHER	\$215.80	0.02%	506-508 UTAH ST 508
4013 -003	Zone 2	OTHER	\$329.38	0.04%	510 UTAH ST
4013 -004	Zone 2	OTHER	\$357.21	0.04%	514 UTAH ST
4013 -005	Zone 2	OTHER	\$277.14	0.03%	516-518 UTAH ST 518
4013 -006	Zone 2	OTHER	\$220.35	0.02%	520-522 UTAH ST 522
4013 -007	Zone 2	OTHER	\$345.17	0.04%	526-528 UTAH ST 528
4013 -008	Zone 2	OTHER	\$257.71	0.03%	530 UTAH ST
4013 -009	Zone 2	OTHER	\$193.09	0.02%	534 UTAH ST
4013 -010	Zone 2	OTHER	\$152.77	0.02%	538 UTAH ST
4013 -011	Zone 2	OTHER	\$141.98	0.02%	542 UTAH ST
4013 -012	Zone 2	OTHER	\$177.19	0.02%	546 UTAH ST
4013 -013	Zone 2	OTHER	\$145.16	0.02%	550 UTAH ST
4013 -014	Zone 2	OTHER	\$709.88	0.08%	586-592 UTAH ST 592
4013 -015	Zone 2	OTHER	\$572.45	0.06%	593-595 POTRERO AVE 595
4013 -015A	Zone 2	OTHER	\$491.69	0.06%	585-587 POTRERO AVE 587
4013 -017A	Zone 2	IND	\$212.96	0.02%	579 POTRERO AVE
4013 -018	Zone 2	IND	\$213.87	0.02%	519 POTRERO AVE
4013 -019	Zone 2	OTHER	\$275.32	0.03%	517 POTRERO AVE
4013 -020	Zone 2	OTHER	\$275.32	0.03%	515 POTRERO AVE
4013 -021	Zone 2	OTHER	\$275.32	0.03%	513 POTRERO AVE
4013 -022	Zone 2	OTHER	\$366.18	0.04%	511 POTRERO AVE
4013 -023	Zone 2	OTHER	\$563.70	0.06%	509 POTRERO AVE
	-				

4013 -024	Zone 2	OTHER	\$192.41	0.02%	507 POTRERO AVE
4013 -024A	Zone 2	OTHER	\$194.45	0.02%	505 POTRERO AVE
4013 -024C	Zone 2	OTHER	\$161.06	0.02%	2325 MARIPOSA ST
4013 -025	Zone 2	OTHER	\$452.16	0.05%	2375 MARIPOSA ST
4013 -026	Zone 2	OTHER	\$378.22	0.04%	2365 MARIPOSA ST
4013 -027	Zone 2	OTHER	\$378.22	0.04%	2345 MARIPOSA ST
4013 -031	Zone 2	OTHER	\$213.53	0.02%	2418-2420 18TH ST 2420
4013 -032	Zone 2	OTHER	\$213.53	0.02%	2412-2414 18TH ST 2414
4026 -008	Zone 2	OTHER	\$474.54	0.05%	601 POTRERO AVE
4026 -009	Zone 2	OTHER	\$124.94	0.01%	2441 18TH ST
4026 -010	Zone 2	OTHER	\$124.94	0.01%	2421 18TH ST
4026 -011	Zone 2	OTHER	\$246.02	0.03%	2419 18TH ST
4026 -012	Zone 2	OTHER	\$216.48	0.02%	2415-2417 18TH ST 2417
4026 -013	Zone 2	OTHER	\$151.86	0.02%	2409 18TH ST
4026 -015	Zone 2	OTHER	\$764.85	0.09%	625-635 POTRERO AVE 635
4026 -017	Zone 2	OTHER	\$249.76	0.03%	2405 18TH ST
4027 -003	Zone 2	OTHER	\$229.09	0.03%	610A 1/2 SAN BRUNO AVE
4027 -004	Zone 2	OTHER	\$229.09	0.03%	612 SAN BRUNO AVE 612
4027 -006	Zone 2	OTHER	\$279.98	0.03%	616 SAN BRUNO AVE
4027 -000	Zone 2	OTHER	\$256.92	0.03%	618 SAN BRUNO AVE
4027 -007	Zone 2	OTHER	\$142.77	0.03%	624 SAN BRUNO AVE
4027 -009	Zone 2	OTHER	\$253.97	0.02%	
4027 -010					628 SAN BRUNO AVE 630 SAN BRUNO AVE
	Zone 2	OTHER	\$349.26	0.04%	
4027 -012	Zone 2	OTHER	\$498.16	0.06%	632 SAN BRUNO AVE
4027 -013	Zone 2	OTHER	\$241.93	0.03%	634 SAN BRUNO AVE
4027 -015	Zone 2	OTHER	\$224.66	0.03%	2324 19TH ST
4027 -021	Zone 2	OTHER	\$364.59	0.04%	2334 19TH ST
4027 -022	Zone 2	OTHER	\$228.07	0.03%	2310 19TH ST
4027 -023	Zone 2	OTHER	\$225.23	0.03%	636 SAN BRUNO AVE
4027 -024	Zone 2	OTHER	\$306.67	0.03%	620 SAN BRUNO AVE 620
4027 -026	Zone 2	OTHER	\$164.69	0.02%	622A SAN BRUNO AVE
4027 -027	Zone 2	OTHER	\$209.33	0.02%	622B SAN BRUNO AVE 622
4027 -037	Zone 2	OTHER	\$127.78	0.01%	614 SAN BRUNO AVE
4027 -038	Zone 2	OTHER	\$109.72	0.01%	614A SAN BRUNO AVE
4028 -001	Zone 2	OTHER	\$1,131.03	0.13%	600-604 VERMONT ST 604
4028 -001B	Zone 2	OTHER	\$329.38	0.04%	612-614 VERMONT ST 614
4028 -001C	Zone 2	OTHER	\$286.22	0.03%	618-620 VERMONT ST 620
4028 -001D	Zone 2	OTHER	\$212.85	0.02%	674 VERMONT ST
4028 -001E	Zone 2	OTHER	\$772.57	0.09%	698 VERMONT ST
4028 -001F	Zone 2	OTHER	\$140.84	0.02%	2218-2220 19TH ST 2220
4028 -001G	Zone 2	OTHER	\$127.78	0.01%	678 VERMONT ST
4028 -001H	Zone 2	OTHER	\$153.33	0.02%	624 VERMONT ST
4028 -0011	Zone 2	OTHER	\$501.80	0.06%	630-632 VERMONT ST 632
4028 -001J	Zone 2	OTHER	\$447.73	0.05%	636 VERMONT ST
4028 -001K	Zone 2	OTHER	\$266.91	0.03%	642-644 VERMONT ST 644
4028 -001N	Zone 2	OTHER	\$307.80	0.03%	660 VERMONT ST
4028 -0010	Zone 2	OTHER	\$422.52	0.05%	666-668 VERMONT ST 668
4028 -002	Zone 2	OTHER	\$100.18	0.01%	2240 19TH ST
4028 -003	Zone 2	OTHER	\$143.79	0.02%	2242 19TH ST
4028 -004	Zone 2	OTHER	\$148.45	0.02%	2244 19TH ST
4028 -006	Zone 2	OTHER	\$108.13	0.01%	635 SAN BRUNO AVE
4028 -007	Zone 2	OTHER	\$169.80	0.02%	633 SAN BRUNO AVE
4028 -008	Zone 2	OTHER	\$115.17	0.01%	631 SAN BRUNO AVE
-	-				

4028 -008A	Zone 2	OTHER	\$193.09	0.02%	627 SAN BRUNO AVE
4028 -009	Zone 2	OTHER	\$112.67	0.01%	623 SAN BRUNO AVE
4028 -010	Zone 2	OTHER	\$145.95	0.02%	619 SAN BRUNO AVE
4028 -011	Zone 2	OTHER	\$181.16	0.02%	615 SAN BRUNO AVE
4028 -012	Zone 2	OTHER	\$236.25	0.03%	611 SAN BRUNO AVE
4028 -013	Zone 2	OTHER	\$341.31	0.04%	609 SAN BRUNO AVE
4028 -014	Zone 2	OTHER	\$155.04	0.02%	607 SAN BRUNO AVE
4028 -015	Zone 2	OTHER	\$216.37	0.02%	605 SAN BRUNO AVE 605
4028 -016	Zone 2	OTHER	\$144.82	0.02%	603 SAN BRUNO AVE
4028 -017	Zone 2	OTHER	\$467.04	0.05%	2245 18TH ST
4028 -031	Zone 2	OTHER	\$151.18	0.02%	654 VERMONT ST
4028 -032	Zone 2	OTHER	\$141.86	0.02%	656 VERMONT ST
4028 -033	Zone 2	OTHER	\$49.18	0.01%	658 VERMONT ST
4028 -034	Zone 2	OTHER	\$89.61	0.01%	681 SAN BRUNO AVE
4028 -035	Zone 2	OTHER	\$128.46	0.01%	2246 19TH ST
4028 -036	Zone 2	OTHER	\$97.11	0.01%	2248 19TH ST
4028 -039	Zone 2	OTHER	\$141.41	0.02%	648-650 VERMONT ST 650
4028 -040	Zone 2	OTHER	\$152.77	0.02%	648-650 VERMONT ST 650
4028 -040	Zone 2	OTHER	\$215.12	0.02%	2145 18TH ST
4029 -019	Zone 2	OTHER	\$175.48	0.02%	2137 18TH ST
4029 -019	Zone 2	OTHER	\$208.99	0.02%	
			·		2131 18TH ST
4029 -021	Zone 2	OTHER	\$279.64	0.03%	2125 18TH ST
4041 -009	Zone 1	OTHER	\$14,391.70	1.63%	680 INDIANA ST
4041 -010	Zone 1	IND	\$283.93	0.03%	600 INDIANA ST
4043 -001	Zone 1	OTHER	\$275.98	0.03%	700 TENNESSEE ST
4043 -002	Zone 1	OTHER	\$170.13	0.02%	704 TENNESSEE ST
4043 -003	Zone 1	OTHER	\$525.85	0.06%	712 TENNESSEE ST
4043 -004	Zone 1	OTHER	\$275.98	0.03%	718-720 TENNESSEE ST 720
4043 -005A	Zone 1	OTHER	\$257.81	0.03%	730-732 TENNESSEE ST 732
4043 -006	Zone 1	OTHER	\$477.01	0.05%	740 TENNESSEE ST
4043 -011B	Zone 1	OTHER	\$511.08	0.06%	790 TENNESSEE ST
4043 -012A	Zone 1	OTHER	\$3,730.89	0.42%	601 MINNESOTA ST
4043 -013	Zone 1	IND	\$354.63	0.04%	725 18TH ST
4043 -014	Zone 1	IND	\$283.71	0.03%	760 TENNESSEE ST
4043 -015	Zone 1	IND	\$283.71	0.03%	780 TENNESSEE ST
4043 -016	Zone 1	OTHER	\$2,271.81	0.26%	695 MINNESOTA ST
4043 -061	Zone 1	OTHER	\$130.84	0.01%	724 TENNESSEE ST
4043 -062	Zone 1	OTHER	\$118.23	0.01%	726 TENNESSEE ST
4044 -003	Zone 1	OTHER	\$594.22	0.07%	2146-2148 3RD ST 2148
4044 -004	Zone 1	OTHER	\$340.72	0.04%	2150-2152 3RD ST 2152
4044 -013	Zone 1	OTHER	\$9,301.67	1.05%	777 TENNESSEE ST
4044 -018	Zone 1	OTHER	\$154.57	0.02%	755 TENNESSEE ST 1
4044 -019	Zone 1	OTHER	\$155.14	0.02%	755 TENNESSEE ST 2
4044 -020	Zone 1	OTHER	\$155.14	0.02%	755 TENNESSEE ST 3
4044 -021	Zone 1	OTHER	\$155.14	0.02%	755 TENNESSEE ST 4
4044 -022	Zone 1	OTHER	\$155.71	0.02%	755 TENNESSEE ST 5
4044 -023	Zone 1	OTHER	\$152.87	0.02%	755 TENNESSEE ST #6
4044 -024	Zone 1	OTHER	\$149.58	0.02%	755 TENNESSEE ST #7
4044 -025	Zone 1	OTHER	\$150.26	0.02%	755 TENNESSEE ST #8
4044 -026	Zone 1	OTHER	\$148.55	0.02%	755 TENNESSEE ST #9
4044 -027	Zone 1	OTHER	\$157.07	0.02%	755 TENNESSEE ST 10
4044 -028	Zone 1	OTHER	\$157.07	0.02%	755 TENNESSEE ST 11
4044 -029	Zone 1	OTHER	\$119.03	0.01%	755 TENNESSEE ST 12
-	-		•		

4044 -031	Zone 1	OTHER	\$270.87	0.03%	638 19TH ST C-1
4044 -032	Zone 1	OTHER	\$127.54	0.01%	638 19TH ST C-2
4044 -033	Zone 1	OTHER	\$108.69	0.01%	638 19TH ST C-3
4044 -034	Zone 1	OTHER	\$171.95	0.02%	638 19TH ST #1
4044 -035	Zone 1	OTHER	\$171.95	0.02%	638 19TH ST #2
4044 -036	Zone 1	OTHER	\$177.06	0.02%	638 19TH ST #3
4044 -037	Zone 1	OTHER	\$182.29	0.02%	638 19TH ST #4
4044 -038	Zone 1	OTHER	\$182.40	0.02%	638 19TH ST #5
4044 -039	Zone 1	OTHER	\$182.40	0.02%	638 19TH ST #6
4044 -040	Zone 1	OTHER	\$178.88	0.02%	638 19TH ST #7
4044 -041	Zone 1	OTHER	\$156.85	0.02%	638 19TH ST #8
4044 -042	Zone 1	OTHER	\$168.66	0.02%	638 19TH ST #9
4044 -043	Zone 1	OTHER	\$166.61	0.02%	638 19TH ST #10
4044 -044	Zone 1	OTHER	\$169.22	0.02%	638 19TH ST #11
4044 -045	Zone 1	OTHER	\$166.61	0.02%	638 19TH ST #12
4044 -046	Zone 1	OTHER	\$169.22	0.02%	638 19TH ST #13
4044 -047	Zone 1	OTHER	\$166.61	0.02%	638 19TH ST #14
4044 -048	Zone 1	OTHER	\$151.62	0.02%	638 19TH ST #15
4044 -049	Zone 1	OTHER	\$164.00	0.02%	638 19TH ST #16
4044 -050	Zone 1	OTHER	\$152.76	0.02%	638 19TH ST #17
4044 -051	Zone 1	OTHER	\$158.21	0.02%	638 19TH ST #18
4045 -007	Zone 1	VACANT	\$1,727.45	0.20%	500 19TH ST
4045 -008	Zone 1	OTHER	\$190.80	0.02%	700 ILLINOIS ST #1
4045 -009	Zone 1	OTHER	\$81.09	0.01%	700 ILLINOIS ST #2
4045 -010	Zone 1	OTHER	\$82.11	0.01%	700 ILLINOIS ST #3
4045 -011	Zone 1	OTHER	\$105.74	0.01%	700 ILLINOIS ST #4
4045 -012	Zone 1	OTHER	\$103.69	0.01%	700 ILLINOIS ST #5
4045 -013	Zone 1	OTHER	\$103.69	0.01%	700 ILLINOIS ST #6
4045 -014	Zone 1	OTHER	\$102.10	0.01%	700 ILLINOIS ST #7
4045 -015	Zone 1	OTHER	\$98.01	0.01%	700 ILLINOIS ST #108
4045 -016	Zone 1	OTHER	\$80.75	0.01%	700 ILLINOIS ST #109
4045 -017	Zone 1	OTHER	\$210.91	0.02%	700 ILLINOIS ST #10
4045 -018	Zone 1	OTHER	\$243.62	0.03%	700 ILLINOIS ST #201
4045 -019	Zone 1	OTHER	\$160.82	0.02%	700 ILLINOIS ST #12
4045 -020	Zone 1	OTHER	\$172.29	0.02%	700 ILLINOIS ST #13
4045 -021	Zone 1	OTHER	\$220.67	0.03%	700 ILLINOIS ST #204
4045 -022	Zone 1	OTHER	\$211.02	0.02%	700 ILLINOIS ST #15
4045 -023	Zone 1	OTHER	\$211.47	0.02%	700 ILLINOIS ST #206
4045 -024	Zone 1	OTHER	\$211.93	0.02%	700 ILLINOIS ST #17
4045 -025	Zone 1	OTHER	\$206.70	0.02%	700 ILLINOIS ST #17
4045 -026	Zone 1	OTHER	\$162.52	0.02%	700 ILLINOIS ST #19
4045 -027	Zone 1	OTHER	\$247.59	0.02%	700 ILLINOIS ST #19
4045 -041	Zone 1	OTHER	\$13,310.59	1.51%	2121 3RD ST
4045 -148	Zone 1	OTHER	\$13,310.39	0.02%	2175 3RD ST #C-1
4045 -149	Zone 1	OTHER	\$112.89	0.01%	2179 3RD ST #C-2
4045 -150	Zone 1	OTHER	\$285.86	0.01%	2179 3RD ST #C-3
4045 -155	Zone 1	OTHER	\$115.85	0.01%	2177 3RD ST #102
4045 -156	Zone 1	OTHER	\$94.04	0.01%	2177 3RD ST #104
4045 -157	Zone 1	OTHER	\$144.58	0.01%	2177 3RD ST #106
4045 -158	Zone 1	OTHER	\$99.60	0.02%	2177 3RD ST #108
4045 -159	Zone 1	OTHER	\$156.28	0.01%	2177 3RD ST #108
4045 -160	Zone 1	OTHER	\$138.90	0.02%	2177 3RD ST #121 2177 3RD ST #122
4045 -161	Zone 1	OTHER	\$156.39	0.02%	2177 3RD ST #125

4045 -162	Zone 1	OTHER	\$137.20	0.02%	2177 3RD ST #202
4045 -163	Zone 1	OTHER	\$77.34	0.01%	2177 3RD ST #204
4045 -164	Zone 1	OTHER	\$108.80	0.01%	2177 3RD ST #206
4045 -165	Zone 1	OTHER	\$78.48	0.01%	2177 3RD ST #208
4045 -166	Zone 1	OTHER	\$59.06	0.01%	2177 3RD ST #213
4045 -167	Zone 1	OTHER	\$113.80	0.01%	2177 3RD ST #214
4045 -168	Zone 1	OTHER	\$131.06	0.01%	2177 3RD ST #215
4045 -169	Zone 1	OTHER	\$161.27	0.02%	2177 3RD ST #221
4045 -170	Zone 1	OTHER	\$73.94	0.01%	2177 3RD ST #222
4045 -171	Zone 1	OTHER	\$74.28	0.01%	2177 3RD ST #223
4045 -172	Zone 1	OTHER	\$73.14	0.01%	2177 3RD ST #224
4045 -173	Zone 1	OTHER	\$161.27	0.02%	2177 3RD ST #225
4045 -174	Zone 1	OTHER	\$120.39	0.01%	2177 3RD ST #301
4045 -175	Zone 1	OTHER	\$111.42	0.01%	2177 3RD ST #302
4045 -176	Zone 1	OTHER	\$81.66	0.01%	2177 3RD ST #303
4045 -177	Zone 1	OTHER	\$77.91	0.01%	2177 3RD ST #304
4045 -178	Zone 1	OTHER	\$81.66	0.01%	2177 3RD ST #305
4045 -179	Zone 1	OTHER	\$108.80	0.01%	2177 3RD ST #306
4045 -180	Zone 1	OTHER	\$58.49	0.01%	2177 3RD ST #307
4045 -181	Zone 1	OTHER	\$78.48	0.01%	2177 3RD ST #308
4045 -182	Zone 1	OTHER	\$81.43	0.01%	2177 3RD ST #309
4045 -183	Zone 1	OTHER	\$85.29	0.01%	2177 3RD ST #311
4045 -184	Zone 1	OTHER	\$125.84	0.01%	2177 3RD ST #312
4045 -185	Zone 1	OTHER	\$57.01	0.01%	2177 3RD ST #313
4045 -186	Zone 1	OTHER	\$113.80	0.01%	2177 3RD ST #314
4045 -187	Zone 1	OTHER	\$131.18	0.01%	2177 3RD ST #314 2177 3RD ST #315
4045 -188	Zone 1	OTHER	\$161.27	0.02%	2177 3RD ST #315
4045 -189	Zone 1	OTHER	\$73.94	0.01%	2177 3RD ST #322
4045 -190	Zone 1	OTHER	\$74.28	0.01%	2177 3RD ST #322 2177 3RD ST #323
4045 -191	Zone 1	OTHER	\$73.14	0.01%	2177 3RD ST #324
4045 -192	Zone 1	OTHER	\$161.27	0.01%	2177 3RD ST #324 2177 3RD ST #325
4045 -193	Zone 1	OTHER	\$120.39	0.01%	2177 3RD ST #401
4045 -194	Zone 1	OTHER	\$111.42	0.01%	2177 3RD ST #401 2177 3RD ST #402
4045 -195	Zone 1	OTHER	\$81.66	0.01%	2177 3RD ST #403
4045 -196		OTHER	\$77.91	0.01%	2177 3RD ST #404
4045 -197	Zone 1	OTHER	\$81.66	0.01%	2177 3RD ST #404 2177 3RD ST #405
4045 -198	Zone 1	OTHER	\$108.80	0.01%	2177 3RD ST #405 2177 3RD ST #406
4045 -199	Zone 1		\$58.49	0.01%	
4045 -200	Zone 1 Zone 1	OTHER	\$78.48	0.01%	2177 3RD ST #407 2177 3RD ST #408
		OTHER	\$1.43		
4045 -201 4045 -202	Zone 1	OTHER	\$81.43	0.01% 0.01%	2177 3RD ST #409 2177 3RD ST #411
4045 -202	Zone 1 Zone 1	OTHER			
		OTHER	\$125.84	0.01%	2177 3RD ST #412
4045 -204	Zone 1	OTHER	\$57.01	0.01%	2177 3RD ST #414
4045 -205	Zone 1	OTHER	\$113.80	0.01%	2177 3RD ST #414
4045 -206	Zone 1	OTHER	\$131.18	0.01%	2177 3RD ST #415
4045 -207	Zone 1	OTHER	\$161.27	0.02%	2177 3RD ST #421
4045 -208	Zone 1	OTHER	\$73.94	0.01%	2177 3RD ST #422
4045 -209	Zone 1	OTHER	\$74.28	0.01%	2177 3RD ST #423
4045 -210	Zone 1	OTHER	\$73.14	0.01%	2177 3RD ST #424
4045 -211	Zone 1	OTHER	\$161.27	0.02%	2177 3RD ST #425
4045 -212	Zone 1	OTHER	\$120.39	0.01%	2177 3RD ST #501
4045 -213	Zone 1	OTHER	\$111.42	0.01%	2177 3RD ST #502
4045 -214	Zone 1	OTHER	\$81.66	0.01%	2177 3RD ST #503

	1				
4045 -215	Zone 1	OTHER	\$77.91	0.01%	2177 3RD ST #504
4045 -216	Zone 1	OTHER	\$81.66	0.01%	2177 3RD ST #505
4045 -217	Zone 1	OTHER	\$108.80	0.01%	2177 3RD ST #506
4045 -218	Zone 1	OTHER	\$58.49	0.01%	2177 3RD ST #507
4045 -219	Zone 1	OTHER	\$78.48	0.01%	2177 3RD ST #508
4045 -220	Zone 1	OTHER	\$81.43	0.01%	2177 3RD ST #509
4045 -221	Zone 1	OTHER	\$85.29	0.01%	2177 3RD ST #511
4045 -222	Zone 1	OTHER	\$125.84	0.01%	2177 3RD ST #512
4045 -223	Zone 1	OTHER	\$57.01	0.01%	2177 3RD ST #513
4045 -224	Zone 1	OTHER	\$113.80	0.01%	2177 3RD ST #514
4045 -225	Zone 1	OTHER	\$131.18	0.01%	2177 3RD ST #515
4045 -226	Zone 1	OTHER	\$161.27	0.02%	2177 3RD ST #521
4045 -227	Zone 1	OTHER	\$73.94	0.01%	2177 3RD ST #522
4045 -228	Zone 1	OTHER	\$74.28	0.01%	2177 3RD ST #523
4045 -229	Zone 1	OTHER	\$73.14	0.01%	2177 3RD ST #524
4045 -230	Zone 1	OTHER	\$161.27	0.02%	2177 3RD ST #525
4045 -231	Zone 1	OTHER	\$120.39	0.01%	2177 3RD ST #601
4045 -232	Zone 1	OTHER	\$111.42	0.01%	2177 3RD ST #602
4045 -233	Zone 1	OTHER	\$81.66	0.01%	2177 3RD ST #603
4045 -234	Zone 1	OTHER	\$77.91	0.01%	2177 3RD ST #604
4045 -235	Zone 1	OTHER	\$81.66	0.01%	2177 3RD ST #605
4045 -236	Zone 1	OTHER	\$108.80	0.01%	2177 3RD ST #606
4045 -237	Zone 1	OTHER	\$58.49	0.01%	2177 3RD ST #607
4045 -238	Zone 1	OTHER	\$78.48	0.01%	2177 3RD ST #608
4045 -239	Zone 1	OTHER	\$81.43	0.01%	2177 3RD ST #609
4045 -240	Zone 1	OTHER	\$85.29	0.01%	2177 3RD ST #605 2177 3RD ST #611
4045 -241	Zone 1	OTHER	\$125.84	0.01%	2177 3RD ST #612
4045 -242	Zone 1	OTHER	\$57.01	0.01%	2177 3RD ST #612 2177 3RD ST #613
4045 -243	Zone 1	OTHER	\$113.80	0.01%	2177 3RD ST #614
4045 -244	Zone 1	OTHER	\$131.18	0.01%	2177 3RD ST #615
4045 -245	Zone 1	OTHER	\$161.27	0.02%	2177 3RD ST #615
4045 -246	Zone 1	OTHER	\$73.94	0.01%	2177 3RD ST #622
4045 -247	Zone 1	OTHER	\$74.28	0.01%	2177 3RD ST #622 2177 3RD ST #623
4045 -248	Zone 1	OTHER	\$73.14	0.01%	2177 3RD ST #624
4045 -249	Zone 1	OTHER	\$161.27	0.02%	2177 3RD ST #625
4045 -250	Zone 1	OTHER	\$120.39	0.01%	2177 3RD ST #701
4045 -251	Zone 1	OTHER	\$111.42	0.01%	2177 3RD ST #701 2177 3RD ST #702
4045 -252	Zone 1	OTHER	\$81.66	0.01%	2177 3RD ST #702 2177 3RD ST #703
4045 -253	Zone 1	OTHER	\$77.91	0.01%	2177 3RD ST #703 2177 3RD ST #704
4045 -254	Zone 1	OTHER	\$81.66	0.01%	2177 3RD ST #705
4045 -255	Zone 1	OTHER	\$108.80	0.01%	2177 3RD ST #706
4045 -256	Zone 1	OTHER	\$58.49	0.01%	2177 3RD ST #707
4045 -257	Zone 1	OTHER	\$78.48	0.01%	2177 3RD ST #707
4045 -258	Zone 1	OTHER	\$81.43	0.01%	2177 3RD ST #709
4045 -259			\$81.43	0.01%	
4045 -260	Zone 1 Zone 1	OTHER	\$125.84	0.01%	2177 3RD ST #711
		OTHER	·		2177 3RD ST #712
4045 -261	Zone 1	OTHER	\$57.01	0.01%	2177 3RD ST #714
4045 -262	Zone 1	OTHER	\$113.80	0.01%	2177 3RD ST #714
4045 -263	Zone 1	OTHER	\$131.18	0.01%	2177 3RD ST #715
4045 -264	Zone 1	OTHER	\$166.95	0.02%	2177 3RD ST #721
4045 -265	Zone 1	OTHER	\$73.94	0.01%	2177 3RD ST #722
4045 -266	Zone 1	OTHER	\$74.28	0.01%	2177 3RD ST #723
4045 -267	Zone 1	OTHER	\$73.14	0.01%	2177 3RD ST #724

4045 -268	Zone 1	OTHER	\$168.20	0.02%	2177 3RD ST #725
4058 -002	Zone 1	OTHER	\$1,044.88	0.12%	600-602 20TH ST 602
4058 -005	Zone 1	OTHER	\$1,243.63	0.14%	636-638 20TH ST 638
4058 -009	Zone 1	OTHER	\$5,250.50	0.60%	2203 3RD ST
4058 -010	Zone 1	OTHER	\$27,505.81	3.12%	2235 3RD ST
4058 -223	Zone 1	OTHER	\$340.72	0.04%	616 20TH ST
4058 -224	Zone 1	OTHER	\$87.45	0.01%	616 20TH ST #210
4058 -225	Zone 1	OTHER	\$87.45	0.01%	616 20TH ST #220
4058 -226	Zone 1	OTHER	\$84.95	0.01%	616 20TH ST #230
4058 -227	Zone 1	OTHER	\$84.95	0.01%	616 20TH ST #240
4058 -228	Zone 1	OTHER	\$87.45	0.01%	616 20TH ST #310
4058 -229	Zone 1	OTHER	\$87.45	0.01%	616 20TH ST #320
4058 -230	Zone 1	OTHER	\$84.50	0.01%	616 20TH ST #330
4058 -231	Zone 1	OTHER	\$84.50	0.01%	616 20TH ST #340
4058 -232	Zone 1	OTHER	\$87.45	0.01%	616 20TH ST #410
4058 -233	Zone 1	OTHER	\$87.45	0.01%	616 20TH ST #420
4058 -234	Zone 1	OTHER	\$84.50	0.01%	616 20TH ST #430
4058 -235	Zone 1	OTHER	\$84.50	0.01%	616 20TH ST #440
4058 -236	Zone 1	OTHER	\$87.45	0.01%	616 20TH ST #510
4058 -237	Zone 1	OTHER	\$87.45	0.01%	616 20TH ST #520
4058 -238	Zone 1	OTHER	\$84.50	0.01%	616 20TH ST #530
4058 -239	Zone 1	OTHER	\$84.50	0.01%	616 20TH ST #540
4059 -001	Zone 1	OTHER	\$1,474.53	0.17%	601 19TH ST
4059 -001C	Zone 1	OTHER	\$636.01	0.07%	2230 3RD ST
4059 -008	Zone 1	OTHER	\$567.87	0.06%	2250 3RD ST
4059 -009	Zone 1	OTHER	\$8,041.01	0.91%	2290-2298 3RD ST 2298
4059 -010	Zone 1	OTHER	\$333.91	0.04%	851 TENNESSEE ST
4059 -011	Zone 1	OTHER	\$741.64	0.08%	724-728 20TH ST 728
4059 -013	Zone 1	OTHER	\$97.33	0.01%	815 TENNESSEE ST #101
4059 -014	Zone 1	OTHER	\$125.16	0.01%	815 TENNESSEE ST #102
4059 -015	Zone 1	OTHER	\$129.36	0.01%	815 TENNESSEE ST #103
4059 -016	Zone 1	OTHER	\$95.40	0.01%	815 TENNESSEE ST #104
4059 -017	Zone 1	OTHER	\$83.82	0.01%	815 TENNESSEE ST #106
4059 -018	Zone 1	OTHER	\$78.03	0.01%	815 TENNESSEE ST #107
4059 -019	Zone 1	OTHER	\$84.04	0.01%	815 TENNESSEE ST #108
4059 -020	Zone 1	OTHER	\$64.40	0.01%	815 TENNESSEE ST #109
4059 -021	Zone 1	OTHER	\$85.07	0.01%	815 TENNESSEE ST #110
4059 -022	Zone 1	OTHER	\$93.70	0.01%	815 TENNESSEE ST #111
4059 -023	Zone 1	OTHER	\$93.70	0.01%	815 TENNESSEE ST #112
4059 -024	Zone 1	OTHER	\$75.75	0.01%	815 TENNESSEE ST #113
4059 -025	Zone 1	OTHER	\$117.21	0.01%	815 TENNESSEE ST #114
4059 -026	Zone 1	OTHER	\$99.15	0.01%	815 TENNESSEE ST #201
4059 -027	Zone 1	OTHER	\$125.16	0.01%	815 TENNESSEE ST #202
4059 -028	Zone 1	OTHER	\$140.38	0.02%	815 TENNESSEE ST #203
4059 -029	Zone 1	OTHER	\$102.90	0.01%	815 TENNESSEE ST #204
4059 -030	Zone 1	OTHER	\$117.55	0.01%	815 TENNESSEE ST #205
4059 -031	Zone 1	OTHER	\$86.43	0.01%	815 TENNESSEE ST #206
4059 -032	Zone 1	OTHER	\$70.76	0.01%	815 TENNESSEE ST #207
4059 -033	Zone 1	OTHER	\$86.66	0.01%	815 TENNESSEE ST #208
4059 -034	Zone 1	OTHER	\$70.76	0.01%	815 TENNESSEE ST #209
4059 -035	Zone 1	OTHER	\$87.68	0.01%	815 TENNESSEE ST #210
4059 -036	Zone 1	OTHER	\$99.94	0.01%	815 TENNESSEE ST #211
4059 -037	Zone 1	OTHER	\$102.67	0.01%	815 TENNESSEE ST #212
_					

4059 -038	Zone 1	OTHER	\$98.92	0.01%	815 TENNESSEE ST #213
4059 -039	Zone 1	OTHER	\$128.11	0.01%	815 TENNESSEE ST #214
4059 -040	Zone 1	OTHER	\$99.15	0.01%	815 TENNESSEE ST #301
4059 -041	Zone 1	OTHER	\$125.16	0.01%	815 TENNESSEE ST #302
4059 -042	Zone 1	OTHER	\$141.29	0.02%	815 TENNESSEE ST #303
4059 -043	Zone 1	OTHER	\$102.90	0.01%	815 TENNESSEE ST #304
4059 -044	Zone 1	OTHER	\$117.55	0.01%	815 TENNESSEE ST #305
4059 -045	Zone 1	OTHER	\$86.43	0.01%	815 TENNESSEE ST #306
4059 -046	Zone 1	OTHER	\$70.76	0.01%	815 TENNESSEE ST #307
4059 -047	Zone 1	OTHER	\$86.66	0.01%	815 TENNESSEE ST #308
4059 -048	Zone 1	OTHER	\$70.76	0.01%	815 TENNESSEE ST #309
4059 -049	Zone 1	OTHER	\$87.68	0.01%	815 TENNESSEE ST #310
4059 -050	Zone 1	OTHER	\$99.94	0.01%	815 TENNESSEE ST #311
4059 -051	Zone 1	OTHER	\$102.67	0.01%	815 TENNESSEE ST #312
4059 -052	Zone 1	OTHER	\$98.92	0.01%	815 TENNESSEE ST #313
4059 -053	Zone 1	OTHER	\$128.11	0.01%	815 TENNESSEE ST #314
4059 -054	Zone 1	OTHER	\$99.15	0.01%	815 TENNESSEE ST #401
4059 -055	Zone 1	OTHER	\$125.16	0.01%	815 TENNESSEE ST #402
4059 -056	Zone 1	OTHER	\$140.38	0.02%	815 TENNESSEE ST #403
4059 -057	Zone 1	OTHER	\$102.90	0.01%	815 TENNESSEE ST #404
4059 -058	Zone 1	OTHER	\$117.55	0.01%	815 TENNESSEE ST #405
4059 -059	Zone 1	OTHER	\$79.73	0.01%	815 TENNESSEE ST #406
4059 -060	Zone 1	OTHER	\$70.76	0.01%	815 TENNESSEE ST #407
4059 -061					
	Zone 1	OTHER	\$79.96 \$70.76	0.01%	815 TENNESSEE ST #408
4059 -062	Zone 1	OTHER	\$70.76	0.01%	815 TENNESSEE ST #409
4059 -063	Zone 1	OTHER	\$81.21	0.01%	815 TENNESSEE ST #410
4059 -064	Zone 1	OTHER	\$99.94	0.01%	815 TENNESSEE ST #411
4059 -065	Zone 1	OTHER	\$102.67	0.01%	815 TENNESSEE ST #412
4059 -066	Zone 1	OTHER	\$98.92	0.01%	815 TENNESSEE ST #413
4059 -067	Zone 1	OTHER	\$128.11	0.01%	815 TENNESSEE ST #414
4059 -068	Zone 1	OTHER	\$96.65	0.01%	815 TENNESSEE ST #501
4059 -069	Zone 1	OTHER	\$125.16	0.01%	815 TENNESSEE ST #502
4059 -070	Zone 1	OTHER	\$135.38	0.02%	815 TENNESSEE ST #503
4059 -071	Zone 1	OTHER	\$102.90	0.01%	815 TENNESSEE ST #504
4059 -072	Zone 1	OTHER	\$117.55	0.01%	815 TENNESSEE ST #505
4059 -073	Zone 1	OTHER	\$66.89	0.01%	815 TENNESSEE ST #506
4059 -074	Zone 1	OTHER	\$68.26	0.01%	815 TENNESSEE ST #507
4059 -075	Zone 1	OTHER	\$66.89	0.01%	815 TENNESSEE ST #508
4059 -076	Zone 1	OTHER	\$68.26	0.01%	815 TENNESSEE ST #509
4059 -077	Zone 1	OTHER	\$68.14	0.01%	815 TENNESSEE ST #510
4059 -078	Zone 1	OTHER	\$97.56	0.01%	815 TENNESSEE ST #511
4059 -079	Zone 1	OTHER	\$102.67	0.01%	815 TENNESSEE ST #512
4059 -080	Zone 1	OTHER	\$97.56	0.01%	815 TENNESSEE ST #513
4059 -081	Zone 1	OTHER	\$128.11	0.01%	815 TENNESSEE ST #514
4060 -001	Zone 1	OTHER	\$4,374.85	0.50%	888 TENNESSEE ST
4060 -004	Zone 1	VACANT	\$204.09	0.02%	888 TENNESSEE ST
4060 -006	Zone 1	OTHER	\$139.58	0.02%	701 MINNESOTA ST 101
4060 -007	Zone 1	OTHER	\$139.58	0.02%	701 MINNESOTA ST 102
4060 -008	Zone 1	OTHER	\$139.58	0.02%	701 MINNESOTA ST 103
4060 -009	Zone 1	OTHER	\$139.58	0.02%	701 MINNESOTA ST 104
4060 -010	Zone 1	OTHER	\$116.53	0.01%	701 MINNESOTA ST 105
4060 -011	Zone 1	OTHER	\$116.53	0.01%	701 MINNESOTA ST 106
4060 -012	Zone 1	OTHER	\$140.60	0.02%	701 MINNESOTA ST 107

4060 -013	Zone 1	OTHER	\$148.33	0.02%	701 MINNESOTA ST 108
4060 -014	Zone 1	OTHER	\$110.51	0.01%	701 MINNESOTA ST 109
4060 -015	Zone 1	OTHER	\$134.13	0.02%	701 MINNESOTA ST 110
4060 -016	Zone 1	OTHER	\$134.13	0.02%	701 MINNESOTA ST 111
4060 -017	Zone 1	OTHER	\$135.27	0.02%	701 MINNESOTA ST 112
4060 -018	Zone 1	OTHER	\$143.22	0.02%	701 MINNESOTA ST 113
4060 -019	Zone 1	OTHER	\$121.41	0.01%	701 MINNESOTA ST 114
4060 -020	Zone 1	OTHER	\$111.19	0.01%	701 MINNESOTA ST 115
4060 -021	Zone 1	OTHER	\$101.99	0.01%	701 MINNESOTA ST 116
4060 -022	Zone 1	OTHER	\$118.46	0.01%	701 MINNESOTA ST 117
4060 -023	Zone 1	OTHER	\$135.27	0.02%	701 MINNESOTA ST 118
4060 -024	Zone 1	OTHER	\$112.32	0.01%	701 MINNESOTA ST 119
4060 -025	Zone 1	OTHER	\$120.96	0.01%	701 MINNESOTA ST 120
4060 -026	Zone 1	OTHER	\$94.15	0.01%	701 MINNESOTA ST 121
4060 -027	Zone 1	OTHER	\$75.07	0.01%	701 MINNESOTA ST 122
4060 -028	Zone 1	OTHER	\$140.94	0.02%	701 MINNESOTA ST #151
4060 -029	Zone 1	OTHER	\$83.70	0.01%	701 MINNESOTA ST 152
4060 -030	Zone 1	OTHER	\$157.75	0.02%	701 MINNESOTA ST 153
4060 -031	Zone 1	OTHER	\$109.14	0.01%	701 MINNESOTA ST 154
4060 -032	Zone 1	OTHER	\$95.97	0.01%	701 MINNESOTA ST 155
4060 -033	Zone 1	OTHER	\$170.47	0.02%	701 MINNESOTA ST 156
4060 -034	Zone 1	OTHER	\$124.14	0.01%	701 MINNESOTA ST 157
4060 -035	Zone 1	OTHER	\$116.64	0.01%	701 MINNESOTA ST 158
4060 -036	Zone 1	OTHER	\$155.94	0.02%	701 MINNESOTA ST #201
4060 -037	Zone 1	OTHER	\$159.12	0.02%	701 MINNESOTA ST 202
4060 -038	Zone 1	OTHER	\$145.03	0.02%	701 MINNESOTA ST 203
4060 -039	Zone 1	OTHER	\$143.22	0.02%	701 MINNESOTA ST 204
4060 -040	Zone 1	OTHER	\$142.08	0.02%	701 MINNESOTA ST 205
4060 -041	Zone 1	OTHER	\$135.95	0.02%	701 MINNESOTA ST 206
4060 -042	Zone 1	OTHER	\$142.08	0.02%	701 MINNESOTA ST 207
4060 -043	Zone 1	OTHER	\$142.08	0.02%	701 MINNESOTA ST 208
4060 -044	Zone 1	OTHER	\$159.12	0.02%	701 MINNESOTA ST 209
4060 -045	Zone 1	OTHER	\$145.03	0.02%	701 MINNESOTA ST 210
4060 -046	Zone 1	OTHER	\$155.94	0.02%	701 MINNESOTA ST 211
4060 -047	Zone 1	OTHER	\$155.94	0.02%	701 MINNESOTA ST 212
4060 -048	Zone 1	OTHER	\$142.08	0.02%	701 MINNESOTA ST 213
4060 -049	Zone 1	OTHER	\$142.08	0.02%	701 MINNESOTA ST #214
4060 -050	Zone 1	OTHER	\$142.08	0.02%	701 MINNESOTA ST 215
4060 -051	Zone 1	OTHER	\$160.03	0.02%	701 MINNESOTA ST 216
4060 -052	Zone 1	OTHER	\$160.03	0.02%	701 MINNESOTA ST 217
4060 -053	Zone 1	OTHER	\$160.03	0.02%	701 MINNESOTA ST 218
4060 -054	Zone 1	OTHER	\$160.03	0.02%	701 MINNESOTA ST 219
4060 -055	Zone 1	OTHER	\$181.38	0.02%	701 MINNESOTA ST 220
4060 -056	Zone 1	OTHER	\$143.22	0.02%	701 MINNESOTA ST 221
4060 -057	Zone 1	OTHER	\$160.03	0.02%	701 MINNESOTA ST 222
4060 -058	Zone 1	OTHER	\$160.03	0.02%	701 MINNESOTA ST 223
4060 -059	Zone 1	OTHER	\$160.03	0.02%	701 MINNESOTA ST 224
4060 -060	Zone 1	OTHER	\$160.03	0.02%	701 MINNESOTA ST 225
4060 -061	Zone 1	OTHER	\$161.39	0.02%	701 MINNESOTA ST 226
4060 -062	Zone 1	OTHER	\$142.08	0.02%	701 MINNESOTA ST 227
4060 -063	Zone 1	OTHER	\$142.08	0.02%	701 MINNESOTA ST 228
4062 -007	Zone 1	IND	\$855.66	0.10%	700 INDIANA ST
4074-001	Zone 2	OTHER	\$260.33	0.03%	700-702 Kansas St

4074-002	Zone 2	OTHER	\$356.30	0.04%	706 Kansas St
4074-003	Zone 2	OTHER	\$421.04	0.05%	714 Kansas St
4074-004	Zone 2	OTHER	\$114.83	0.01%	720 Kansas St
4074-005	Zone 2	OTHER	\$123.92	0.01%	724 Kansas St
4074-006	Zone 2	OTHER	\$199.90	0.02%	736 Kansas St
4074-007	Zone 2	OTHER	\$164.69	0.02%	742 Kansas St
4074-008	Zone 2	OTHER	\$252.83	0.03%	746 Kansas St
4074-009	Zone 2	OTHER	\$94.16	0.01%	748 Kansas St 748a
4074-010	Zone 2	OTHER	\$139.48	0.02%	756 Kansas St
4074-011	Zone 2	OTHER	\$644.23	0.07%	766 Kansas St
4074-011a	Zone 2	OTHER	\$164.12	0.02%	775 Vermont St
4074-011b	Zone 2	OTHER	\$209.67	0.02%	765 Vermont St
4074-013	Zone 2	OTHER	\$208.08	0.02%	778 Kansas St
4074-013a	Zone 2	OTHER	\$215.80	0.02%	780-782 Kansas St
4074-014	Zone 2	OTHER	\$215.80	0.02%	784-786 Kansas St
4074-015	Zone 2	OTHER	\$160.49	0.02%	790 Kansas St
4074-016	Zone 2	OTHER	\$213.53	0.02%	2222 20th St
4074-017	Zone 2	OTHER	\$203.88	0.02%	2240 20th St
4074-018	Zone 2	OTHER	\$120.96	0.01%	785 Vermont St
4074-018a	Zone 2	OTHER	\$143.68	0.02%	779 Vermont St
4074-019	Zone 2	OTHER	\$110.74	0.01%	759 Vermont St
4074-020	Zone 2	OTHER	\$216.71	0.02%	753 Vermont St
4074-021	Zone 2	OTHER	\$124.94	0.01%	743 Vermont St
4074-022	Zone 2	OTHER	\$93.14	0.01%	741 Vermont St
4074-023	Zone 2	OTHER	\$123.23	0.01%	739 Vermont St
4074-025	Zone 2	OTHER	\$272.82	0.01%	731-733 Vermont St
4074-026	Zone 2	OTHER	\$136.52	0.02%	717 Vermont St
4074-027	Zone 2	OTHER	\$141.98	0.02%	711 Vermont St
4074-030	Zone 2	OTHER	\$163.44	0.02%	2125 19th St
4074-041	Zone 2	OTHER	\$118.58	0.01%	735 Vermont St
4074-042	Zone 2	OTHER	\$121.42	0.01%	737 Vermont St
4074-043	Zone 2	OTHER	\$179.12	0.02%	701 Vermont St
4074-044	Zone 2	OTHER	\$190.25	0.02%	703 Vermont St
4074-045	Zone 2	OTHER	\$105.86	0.01%	705 Vermont St
4075-001	Zone 2	OTHER	\$416.61	0.05%	700-704 Vermont St
4075-002	Zone 2	OTHER	\$282.25	0.03%	702 Vermont St
4075-002	Zone 2	OTHER	\$259.53	0.03%	706 Vermont St
4075-004	Zone 2	OTHER	\$298.26	0.03%	708 Vermont St
4075-005	Zone 2	OTHER	\$193.09	0.03%	710 Vermont St
4075-006	Zone 2	OTHER	\$314.62	0.04%	712 Vermont St
4075-007	Zone 2	OTHER	\$314.62	0.04%	716 Vermont St
4075-008	Zone 2	OTHER	\$138.91	0.04%	718 Vermont St
4075-008			\$138.91	0.02%	
	Zone 2	OTHER			720 Vermont St
4075-010	Zone 2	OTHER	\$106.99	0.01%	722 Vermont St 726 Vermont St
4075-011	Zone 2	OTHER	\$294.74	0.03%	
4075-012	Zone 2	OTHER	\$286.34	0.03%	728 Vermont St 728
4075-014	Zone 2	OTHER	\$105.63	0.01%	732 Vermont St
4075-015	Zone 2	OTHER	\$268.05	0.03%	734 Vermont St
4075-016	Zone 2	OTHER	\$143.45	0.02%	740 Vermont St
4075-017	Zone 2	OTHER	\$425.47	0.05%	791 San Bruno Ave
4075-019	Zone 2	OTHER	\$144.82	0.02%	779 San Bruno Ave
4075-020	Zone 2	OTHER	\$51.68	0.01%	773 San Bruno Ave
4075-021	Zone 2	OTHER	\$159.01	0.02%	767 San Bruno Ave

4075-022	Zone 2	OTHER	\$206.72	0.02%	761-763 San Bruno Ave
4075-024	Zone 2	OTHER	\$236.25	0.03%	721 San Bruno Ave
4075-025	Zone 2	OTHER	\$107.90	0.01%	719 San Bruno Ave
4075-026	Zone 2	OTHER	\$113.24	0.01%	717 San Bruno Ave
4075-028	Zone 2	OTHER	\$89.27	0.01%	711 San Bruno Ave
4075-029	Zone 2	OTHER	\$206.72	0.02%	709 San Bruno Ave
4075-031	Zone 2	OTHER	\$195.13	0.02%	703 San Bruno Ave
4075-032	Zone 2	OTHER	\$187.07	0.02%	701 San Bruno Ave
4075-033	Zone 2	OTHER	\$194.11	0.02%	713 San Bruno Ave
4075-034	Zone 2	OTHER	\$106.65	0.01%	715 San Bruno Ave
4075-035	Zone 2	OTHER	\$204.10	0.02%	730 Vermont St 1
4075-036	Zone 2	OTHER	\$140.39	0.02%	730 Vermont St Unit-2
4075-037	Zone 2	OTHER	\$155.38	0.02%	723 San Bruno Ave
4075-038	Zone 2	OTHER	\$248.74	0.03%	727 San Bruno Ave
4075-039	Zone 2	OTHER	\$217.39	0.02%	785 San Bruno Ave
4075-040	Zone 2	OTHER	\$186.16	0.02%	787 San Bruno Ave
4075-041	Zone 2	OTHER	\$165.83	0.02%	707 San Bruno Ave
4075-042	Zone 2	OTHER	\$76.89	0.01%	707 San Bruno Ave A
4075-042	Zone 2	OTHER	\$269.64	0.01%	700 San Bruno Ave
4076-001	Zone 2	OTHER	\$261.23	0.03%	702 San Bruno Ave
4076-002	Zone 2	OTHER	\$148.79	0.03%	704 San Bruno Ave
4076-004	Zone 2	OTHER	\$222.05	0.03%	718 San Bruno Ave
4076-005	Zone 2	OTHER	\$143.45	0.02%	724 San Bruno Ave
4076-007	Zone 2	OTHER	\$109.04	0.01%	736 San Bruno Ave
4076-009	Zone 2	OTHER	\$89.73	0.01%	748 San Bruno Ave
4076-014	Zone 2	OTHER	\$286.90	0.03%	705 Utah St
4076-017	Zone 2	OTHER	\$251.69	0.03%	2331 19th St
4076-018	Zone 2	OTHER	\$247.26	0.03%	2311 19th St
4076-019	Zone 2	OTHER	\$145.38	0.02%	742 San Bruno Ave
4076-021	Zone 2	OTHER	\$211.03	0.02%	2347 19th St
4076-023	Zone 2	OTHER	\$169.58	0.02%	730 San Bruno Ave
4076-024	Zone 2	OTHER	\$188.20	0.02%	732 San Bruno Ave
4076-025	Zone 2	OTHER	\$198.77	0.02%	752 San Bruno Ave
4076-026	Zone 2	OTHER	\$198.77	0.02%	754 San Bruno Ave
4105 -009	Zone 1	OTHER	\$37,847.70	4.29%	800 INDIANA ST
4105 -010	Zone 1	VACANT	\$1,147.89	0.13%	970 INDIANA ST
4105 -011	Zone 1	IND	\$999.45	0.11%	998 INDIANA ST
4106 -003	Zone 1	OTHER	\$199.89	0.02%	914 MINNESOTA ST
4106 -004	Zone 1	OTHER	\$352.99	0.04%	918 MINNESOTA ST 918A
4106 -005A	Zone 1	OTHER	\$321.64	0.04%	924-926 MINNESOTA ST 926
4106 -006	Zone 1	OTHER	\$272.58	0.03%	930-932 MINNESOTA ST 932
4106 -007	Zone 1	OTHER	\$169.00	0.02%	934 MINNESOTA ST
4106 -008	Zone 1	OTHER	\$342.99	0.04%	944-946 MINNESOTA ST 946
4106 -009	Zone 1	OTHER	\$315.73	0.04%	948-950 MINNESOTA ST 950
4106 -009A	Zone 1	OTHER	\$340.72	0.04%	952-954 MINNESOTA ST 954
4106 -010	Zone 1	OTHER	\$163.09	0.02%	958 MINNESOTA ST
4106 -011	Zone 1	OTHER	\$394.90	0.04%	962-964 MINNESOTA ST 964
4106 -012	Zone 1	OTHER	\$290.07	0.03%	966-968 MINNESOTA ST 968
4106 -013	Zone 1	OTHER	\$545.15	0.06%	972-976 MINNESOTA ST 976
4106 -014	Zone 1	OTHER	\$533.80	0.06%	900-902 22ND ST 902
4106 -015	Zone 1	IND	\$425.90	0.05%	904-922 22ND ST 922
4106 -023	Zone 1	OTHER	\$2,288.05	0.26%	975-999 INDIANA ST 999
4106 -024	Zone 1	OTHER	\$2,288.05	0.26%	951-953 INDIANA ST
	-		• • • • • • • • • • • • • • • • • • • •		

4106 -025	Zone 1	OTHER	\$144.47	0.02%	920 MINNESOTA ST
4106 -026	Zone 1	OTHER	\$206.02	0.02%	922 MINNESOTA ST
4106 -030	Zone 1	OTHER	\$127.66	0.01%	895 INDIANA ST
4106 -031	Zone 1	OTHER	\$97.67	0.01%	891 INDIANA ST #102
4106 -032	Zone 1	OTHER	\$122.21	0.01%	887 INDIANA ST
4106 -033	Zone 1	OTHER	\$122.21	0.01%	883 INDIANA ST
4106 -034	Zone 1	OTHER	\$124.82	0.01%	879 INDIANA ST #105
4106 -035	Zone 1	OTHER	\$122.21	0.01%	877 INDIANA ST
4106 -036	Zone 1	OTHER	\$127.20	0.01%	871 INDIANA ST
4106 -037	Zone 1	OTHER	\$118.80	0.01%	867 INDIANA ST
4106 -038	Zone 1	OTHER	\$97.79	0.01%	863 INDIANA ST
4106 -039	Zone 1	OTHER	\$126.18	0.01%	859 INDIANA ST
4106 -040	Zone 1	OTHER	\$97.11	0.01%	868 MINNESOTA ST #111
4106 -041	Zone 1	OTHER	\$94.83	0.01%	868 MINNESOTA ST #112
4106 -042	Zone 1	OTHER	\$96.76	0.01%	868 MINNESOTA ST #113
4106 -043	Zone 1	OTHER	\$141.29	0.02%	900 MINNESOTA ST #114
4106 -044	Zone 1	OTHER	\$141.51	0.02%	900 MINNESOTA ST #115
4106 -045	Zone 1	OTHER	\$141.29	0.02%	900 MINNESOTA ST #116
4106 -046	Zone 1	OTHER	\$141.51	0.02%	900 MINNESOTA ST #117
4106 -047	Zone 1	OTHER	\$141.29	0.02%	900 MINNESOTA ST #118
4106 -048	Zone 1	OTHER	\$141.29	0.02%	900 MINNESOTA ST #119
4106 -049	Zone 1	OTHER	\$96.76	0.01%	875 INDIANA ST #120
4106 -050	Zone 1	OTHER	\$94.83	0.01%	875 INDIANA ST #121
4106 -051	Zone 1	OTHER	\$97.11	0.01%	875 INDIANA ST #122
4106 -052	Zone 1	OTHER	\$97.11	0.01%	868 MINNESOTA ST #211
4106 -053	Zone 1	OTHER	\$94.83	0.01%	868 MINNESOTA ST #212
4106 -054	Zone 1	OTHER	\$96.76	0.01%	868 MINNESOTA ST #213
4106 -055	Zone 1	OTHER	\$96.76	0.01%	875 INDIANA ST #220
4106 -056	Zone 1	OTHER	\$94.83	0.01%	875 INDIANA ST #221
4106 -057	Zone 1	OTHER	\$97.11	0.01%	875 INDIANA ST #222
4106 -058	Zone 1	OTHER	\$127.09	0.01%	851 INDIANA ST #301
4106 -059	Zone 1	OTHER	\$128.22	0.01%	851 INDIANA ST #302
4106 -060	Zone 1	OTHER	\$124.02	0.01%	851 INDIANA ST #303
4106 -061	Zone 1	OTHER	\$121.98	0.01%	851 INDIANA ST #304
4106 -062	Zone 1	OTHER	\$125.04	0.01%	851 INDIANA ST #305
4106 -063	Zone 1	OTHER	\$122.77	0.01%	851 INDIANA ST #306
4106 -064	Zone 1	OTHER	\$126.52	0.01%	851 INDIANA ST #307
4106 -065	Zone 1	OTHER	\$121.52	0.01%	851 INDIANA ST #308
4106 -066	Zone 1	OTHER	\$91.65	0.01%	851 INDIANA ST #309
4106 -067	Zone 1	OTHER	\$128.91	0.01%	851 INDIANA ST #310
4106 -068	Zone 1	OTHER	\$97.11	0.01%	868 MINNESOTA ST #311
4106 -069	Zone 1	OTHER	\$94.83	0.01%	868 MINNESOTA ST #312
4106 -070	Zone 1	OTHER	\$96.76	0.01%	868 MINNESOTA ST #313
4106 -071	Zone 1	OTHER	\$244.18	0.03%	900 MINNESOTA ST #314
4106 -072	Zone 1	OTHER	\$151.39	0.02%	900 MINNESOTA ST #315
4106 -073	Zone 1	OTHER	\$151.39	0.02%	900 MINNESOTA ST #316
4106 -074	Zone 1	OTHER	\$151.39	0.02%	900 MINNESOTA ST #317
4106 -075	Zone 1	OTHER	\$151.39	0.02%	900 MINNESOTA ST #318
4106 -076	Zone 1	OTHER	\$151.39	0.02%	900 MINNESOTA ST #319
4106 -077	Zone 1	OTHER	\$151.39	0.02%	900 MINNESOTA ST #320
4106 -078	Zone 1	OTHER	\$151.39	0.02%	900 MINNESOTA ST #321
4106 -079	Zone 1	OTHER	\$153.10	0.02%	900 MINNESOTA ST #322
4106 -080	Zone 1	OTHER	\$340.04	0.04%	888 MINNESOTA ST
			Ç3 10.0 T	0.01/0	

4106 -081	Zone 1	OTHER	\$96.76	0.01%	875 INDIANA ST #324
4106 -082	Zone 1	OTHER	\$94.83	0.01%	875 INDIANA ST #325
4106 -083	Zone 1	OTHER	\$97.11	0.01%	875 INDIANA ST #326
4106 -084	Zone 1	OTHER	\$97.11	0.01%	868 MINNESOTA ST #411
4106 -085	Zone 1	OTHER	\$94.83	0.01%	868 MINNESOTA ST #412
4106 -086	Zone 1	OTHER	\$96.76	0.01%	868 MINNESOTA ST #413
4106 -087	Zone 1	OTHER	\$96.76	0.01%	875 INDIANA ST #424
4106 -088	Zone 1	OTHER	\$94.83	0.01%	875 INDIANA ST #425
4106 -089	Zone 1	OTHER	\$97.11	0.01%	875 INDIANA ST #426
4106 -090	Zone 1	OTHER	\$172.75	0.02%	851 INDIANA ST #501
4106 -091	Zone 1	OTHER	\$205.00	0.02%	851 INDIANA ST #502
4106 -092	Zone 1	OTHER	\$172.29	0.02%	851 INDIANA ST #503
4106 -093	Zone 1	OTHER	\$172.29	0.02%	851 INDIANA ST #504
4106 -094	Zone 1	OTHER	\$172.29	0.02%	851 INDIANA ST #505
4106 -095	Zone 1	OTHER	\$173.99	0.02%	851 INDIANA ST #506
4106 -096	Zone 1	OTHER	\$177.06	0.02%	851 INDIANA ST #507
4106 -097	Zone 1	OTHER	\$237.37	0.03%	851 INDIANA ST #508
4106 -097	Zone 1	OTHER	\$205.68	0.03%	851 INDIANA ST #509
4106 -098	Zone 1	OTHER	\$182.85	0.02%	868 MINNESOTA ST #511
4106 -099	Zone 1	OTHER	\$180.13	0.02%	868 MINNESOTA ST #512
4106 -100	Zone 1	OTHER	\$189.78	0.02%	
					868 MINNESOTA ST #513
4106 -102	Zone 1	OTHER	\$189.78	0.02%	875 INDIANA ST #514
4106 -103	Zone 1	OTHER	\$180.13	0.02%	875 INDIANA ST #515
4106 -104	Zone 1	OTHER	\$182.85	0.02%	875 INDIANA ST #516
4106 -105	Zone 1	OTHER	\$94.83	0.01%	850 MINNESOTA ST #155
4106 -106	Zone 1	OTHER	\$94.83	0.01%	850 MINNESOTA ST #156
4106 -107	Zone 1	OTHER	\$94.83	0.01%	850 MINNESOTA ST #157
4106 -108	Zone 1	OTHER	\$94.83	0.01%	850 MINNESOTA ST #158
4106 -109	Zone 1	OTHER	\$138.67	0.02%	801 INDIANA ST #159
4106 -110	Zone 1	OTHER	\$141.17	0.02%	801 INDIANA ST #160
4106 -111	Zone 1	OTHER	\$141.17	0.02%	801 INDIANA ST #161
4106 -112	Zone 1	OTHER	\$99.38	0.01%	801 INDIANA ST #162
4106 -113	Zone 1	OTHER	\$190.58	0.02%	810 MINNESOTA ST
4106 -114	Zone 1	OTHER	\$188.42	0.02%	820 MINNESOTA ST
4106 -115	Zone 1	OTHER	\$188.42	0.02%	830 MINNESOTA ST
4106 -116	Zone 1	OTHER	\$190.24	0.02%	840 MINNESOTA ST
4106 -117	Zone 1	OTHER	\$94.83	0.01%	850 MINNESOTA ST #255
4106 -118	Zone 1	OTHER	\$94.83	0.01%	850 MINNESOTA ST #256
4106 -119	Zone 1	OTHER	\$94.83	0.01%	850 MINNESOTA ST #257
4106 -120	Zone 1	OTHER	\$94.83	0.01%	850 MINNESOTA ST #258
4106 -121	Zone 1	OTHER	\$144.01	0.02%	801 INDIANA ST #259
4106 -122	Zone 1	OTHER	\$141.17	0.02%	801 INDIANA ST #260
4106 -123	Zone 1	OTHER	\$141.17	0.02%	801 INDIANA ST #261
4106 -124	Zone 1	OTHER	\$104.71	0.01%	808 MINNESOTA ST #351
4106 -125	Zone 1	OTHER	\$94.83	0.01%	808 MINNESOTA ST #352
4106 -126	Zone 1	OTHER	\$94.83	0.01%	808 MINNESOTA ST #353
4106 -127	Zone 1	OTHER	\$97.11	0.01%	808 MINNESOTA ST #354
4106 -128	Zone 1	OTHER	\$94.83	0.01%	850 MINNESOTA ST #355
4106 -129	Zone 1	OTHER	\$94.83	0.01%	850 MINNESOTA ST #356
4106 -130	Zone 1	OTHER	\$94.83	0.01%	850 MINNESOTA ST #357
4106 -131	Zone 1	OTHER	\$94.83	0.01%	850 MINNESOTA ST #358
4106 -132	Zone 1	OTHER	\$144.01	0.02%	801 INDIANA ST #359
4106 -133	Zone 1	OTHER	\$141.17	0.02%	801 INDIANA ST #360
-			•		

4106 -134	Zone 1	OTHER	\$141.17	0.02%	801 INDIANA ST #361
4106 -135	Zone 1	OTHER	\$139.24	0.02%	801 INDIANA ST #362
4106 -136	Zone 1	OTHER	\$157.98	0.02%	801 INDIANA ST #363
4106 -137	Zone 1	OTHER	\$94.83	0.01%	989 20TH ST #364
4106 -138	Zone 1	OTHER	\$94.83	0.01%	989 20TH ST #365
4106 -139	Zone 1	OTHER	\$94.83	0.01%	989 20TH ST #366
4106 -140	Zone 1	OTHER	\$94.83	0.01%	989 20T ST #367
4106 -141	Zone 1	OTHER	\$152.42	0.02%	989 20TH ST #368
4106 -142	Zone 1	OTHER	\$189.67	0.02%	808 MINNESOTA ST #451
4106 -143	Zone 1	OTHER	\$180.13	0.02%	808 MINNESOTA ST #452
4106 -144	Zone 1	OTHER	\$180.13	0.02%	808 MINNESOTA ST #453
4106 -145	Zone 1	OTHER	\$183.31	0.02%	808 MINNESOTA ST #454
4106 -146	Zone 1	OTHER	\$94.83	0.01%	850 MINNESOTA ST #455
4106 -147	Zone 1	OTHER	\$94.83	0.01%	850 MINNESOTA ST #456
4106 -148	Zone 1	OTHER	\$94.83	0.01%	850 MINNESOTA ST #457
4106 -149	Zone 1	OTHER	\$94.83	0.01%	850 MINNESOTA ST #458
4106 -150	Zone 1	OTHER	\$141.17	0.02%	801 INDIANA ST #461
4106 -151	Zone 1	OTHER	\$141.17	0.02%	801 INDIANA ST #462
4106 -152	Zone 1	OTHER	\$94.83	0.01%	989 20TH ST #465
4106 -153	Zone 1	OTHER	\$94.83	0.01%	989 20TH ST #466
4106 -154	Zone 1	OTHER	\$94.83	0.01%	989 20TH ST #467
4106 -155	Zone 1	OTHER	\$94.83	0.01%	989 20TH ST #468
4106 -156	Zone 1	OTHER	\$152.42	0.02%	989 20TH ST #469
4106 -157	Zone 1	OTHER	\$184.90	0.02%	850 MINNESOTA ST #555
4106 -158	Zone 1	OTHER	\$180.13	0.02%	850 MINNESOTA ST #556
4106 -159	Zone 1	OTHER	\$180.13	0.02%	850 MINNESOTA ST #557
4106 -160	Zone 1	OTHER	\$189.67	0.02%	850 MINNESOTA ST #558
4106 -161	Zone 1	OTHER	\$178.88	0.02%	801 INDIANA ST #559
4106 -162	Zone 1	OTHER	\$173.43	0.02%	801 INDIANA ST #560
4106 -163	Zone 1	OTHER	\$160.59	0.02%	801 INDIANA ST #561
4106 -164	Zone 1	OTHER	\$160.59	0.02%	801 INDIANA ST #562
4106 -165	Zone 1	OTHER	\$173.43	0.02%	801 INDIANA ST #563
4106 -166	Zone 1	OTHER	\$178.88	0.02%	801 INDIANA ST #564
4106 -167	Zone 1	OTHER	\$94.83	0.01%	989 20TH ST #565
4106 -168	Zone 1	OTHER	\$94.83	0.01%	989 20TH ST #566
4106 -169	Zone 1	OTHER	\$94.83	0.01%	989 20TH ST #567
4106 -170	Zone 1	OTHER	\$94.83	0.01%	989 20TH ST #568
4106 -171	Zone 1	OTHER	\$144.69	0.02%	989 20TH ST #569
4106 -172	Zone 1	OTHER	\$144.12	0.02%	901 20TH ST
4106 -173	Zone 1	OTHER	\$109.37	0.01%	900 MINNESOTA ST C-2
4106 -174	Zone 1	OTHER	\$115.50	0.01%	900 MINNESOTA ST C-3
4106 -175	Zone 1	OTHER	\$118.34	0.01%	900 MINNESOTA ST C-4
4106 -176	Zone 1	OTHER	\$119.82	0.01%	900 MINNESOTA ST C-5
4107 -002A	Zone 1	OTHER	\$109.03	0.01%	1008 TENNESSEE ST
4107 -002B	Zone 1	OTHER	\$104.03	0.01%	1010 TENNESSEE ST
4107 -002C	Zone 1	OTHER	\$180.92	0.02%	1012 TENNESSEE ST
4107 -002E	Zone 1	OTHER	\$99.38	0.01%	909 MINNESOTA ST
4107 -002F	Zone 1	OTHER	\$192.85	0.02%	911 MINNESOTA ST
4107 -002G	Zone 1	OTHER	\$99.04	0.01%	913 MINNESOTA ST
4107 -002H	Zone 1	OTHER	\$109.03	0.01%	915 MINNESOTA ST
4107 -0021	Zone 1	OTHER	\$104.03	0.01%	1014 TENNESSEE ST
4107 -002J	Zone 1	OTHER	\$218.06	0.02%	1006 TENNESSEE ST
4107 -002K	Zone 1	OTHER	\$99.26	0.01%	1004 TENNESSEE ST
7107 -002K	LOTIC I	UTILIN	٧٥٥.٤٥	0.01/0	TOO I ILIVIALOOLL OI

4107 -002L	Zone 1	OTHER	\$97.67	0.01%	905 MINNESOTA ST
4107	74	OTHER	Ć245.70	0.020/	OOO MANINIFECITA CT
-002M	Zone 1	OTHER	\$215.79	0.02%	903 MINNESOTA ST
4107 -002N	Zone 1	OTHER	\$99.26	0.01%	1002 TENNESSEE ST
4107 -004	Zone 1	OTHER	\$131.97	0.01%	1036 TENNESSEE ST
4107 -005	Zone 1	OTHER	\$140.83	0.02%	1042 TENNESSEE ST
4107 -007	Zone 1	OTHER	\$308.92	0.04%	1074-1076 TENNESSEE ST 1076
4107 -008	Zone 1	OTHER	\$312.33	0.04%	1078-1080 TENNESSEE ST 1080
4107 -009	Zone 1	OTHER	\$608.07	0.07%	800-802 22ND ST 802
4107 -010	Zone 1	OTHER	\$418.63	0.05%	804-806 22ND ST 806
4107 -011	Zone 1	OTHER	\$289.61	0.03%	808-810 22ND ST 810
4107 -013	Zone 1	OTHER	\$255.54	0.03%	816-818 22ND ST 818
4107 -014	Zone 1	OTHER	\$465.08	0.05%	820-824 22ND ST 824
4107 -015	Zone 1	OTHER	\$453.16	0.05%	836-840 22ND ST 840
4107 -016	Zone 1	OTHER	\$514.49	0.06%	894-898 22ND ST 898
4107 -017	Zone 1	OTHER	\$425.90	0.05%	949-953 MINNESOTA ST 953
4107 -018	Zone 1	OTHER	\$357.53	0.04%	945-947 MINNESOTA ST 947
4107 -019	Zone 1	OTHER	\$277.91	0.03%	923 MINNESOTA ST
4107 -020	Zone 1	OTHER	\$220.56	0.03%	921 MINNESOTA ST
4107 -021	Zone 1	OTHER	\$415.68	0.05%	917-919 MINNESOTA ST 919
4107 -022	Zone 1	OTHER	\$1,283.38	0.15%	901 MINNESOTA ST
4107 -023	Zone 1	OTHER	\$105.85	0.01%	907 MINNESOTA ST
4107 -026	Zone 1	OTHER	\$90.86	0.01%	801 MINNESOTA ST #1
4107 -027	Zone 1	OTHER	\$90.86	0.01%	801 MINNESOTA ST #2
4107 -028	Zone 1	OTHER	\$90.86	0.01%	801 MINNESOTA ST #3
4107 -029	Zone 1	OTHER	\$90.86	0.01%	801 MINNESOTA ST #4
4107 -030	Zone 1	OTHER	\$90.86	0.01%	801 MINNESOTA ST #5
4107 -031	Zone 1	OTHER	\$90.86	0.01%	801 MINNESOTA ST #6
4107 -031	Zone 1	OTHER	\$90.86	0.01%	801 MINNESOTA ST #7
4107 -032	Zone 1	OTHER	\$90.86	0.01%	801 MINNESOTA ST #8
4107 -033	Zone 1	OTHER	\$90.86	0.01%	
4107 -034					801 MINNESOTA ST #9
	Zone 1	OTHER	\$90.86	0.01%	801 MINNESOTA ST #10
4107 -036	Zone 1	OTHER	\$90.86	0.01%	801 MINNESOTA ST #11
4107 -037	Zone 1	OTHER	\$90.86	0.01%	801 MINNESOTA ST #12
4107 -038	Zone 1	OTHER	\$90.86	0.01%	801 MINNESOTA ST #13
4107 -039	Zone 1	OTHER	\$90.86	0.01%	801 MINNESOTA ST #14
4107 -040	Zone 1	OTHER	\$90.86	0.01%	801 MINNESOTA ST #15
4107 -041	Zone 1	OTHER	\$90.86	0.01%	801 MINNESOTA ST #16
4107 -042	Zone 1	OTHER	\$90.86	0.01%	801 MINNESOTA ST #17
4107 -043	Zone 1	OTHER	\$90.86	0.01%	801 MINNESOTA ST #18
4107 -044	Zone 1	OTHER	\$90.86	0.01%	801 MINNESOTA ST #19
4107 -045	Zone 1	OTHER	\$90.86	0.01%	801 MINNESOTA ST #20
4107 -046	Zone 1	OTHER	\$90.86	0.01%	801 MINNESOTA ST #21
4107 -047	Zone 1	OTHER	\$90.86	0.01%	801 MINNESOTA ST #22
4107 -048	Zone 1	OTHER	\$134.47	0.02%	825 MINNESOTA ST #1
4107 -049	Zone 1	OTHER	\$101.65	0.01%	825 MINNESOTA ST #2
4107 -050	Zone 1	OTHER	\$101.99	0.01%	825 MINNESOTA ST #3
4107 -051	Zone 1	OTHER	\$100.51	0.01%	825 MINNESOTA ST #4
4107 -052	Zone 1	OTHER	\$86.77	0.01%	825 MINNESOTA ST #5
4107 -053	Zone 1	OTHER	\$94.72	0.01%	825 MINNESOTA ST #6
4107 -054	Zone 1	OTHER	\$84.04	0.01%	825 MINNESOTA ST #7
4107 -055	Zone 1	OTHER	\$88.81	0.01%	825 MINNESOTA ST #8
4107 -056	Zone 1	OTHER	\$87.22	0.01%	825 MINNESOTA ST #9

4107 -057	Zone 1	OTHER	\$79.50	0.01%	825 MINNESOTA ST #10
4107 -058	Zone 1	OTHER	\$168.09	0.02%	1018 TENNESSEE ST
4107 -059	Zone 1	OTHER	\$187.51	0.02%	1016 TENNESSEE ST
4107 -060	Zone 1	OTHER	\$131.97	0.01%	812 22ND ST
4107 -061	Zone 1	OTHER	\$131.97	0.01%	814 22ND ST
4107 -062	Zone 1	OTHER	\$96.08	0.01%	950 TENNESSEE ST #101
4107 -063	Zone 1	OTHER	\$53.72	0.01%	950 TENNESSEE ST #102
4107 -064	Zone 1	OTHER	\$53.72	0.01%	950 TENNESSEE ST #103
4107 -065	Zone 1	OTHER	\$55.20	0.01%	950 TENNESSEE ST #104
4107 -066	Zone 1	OTHER	\$52.13	0.01%	950 TENNESSEE ST #105
4107 -067	Zone 1	OTHER	\$103.47	0.01%	950 TENNESSEE ST #106
4107 -068	Zone 1	OTHER	\$132.88	0.02%	950 TENNESSEE ST #107
4107 -069	Zone 1	OTHER	\$88.13	0.01%	950 TENNESSEE ST #108
4107 -070	Zone 1	OTHER	\$87.79	0.01%	950 TENNESSEE ST #109
4107 -071	Zone 1	OTHER	\$133.11	0.02%	950 TENNESSEE ST #110
4107 -072	Zone 1	OTHER	\$103.47	0.01%	950 TENNESSEE ST #111
4107 -073	Zone 1	OTHER	\$52.47	0.01%	950 TENNESSEE ST #112
4107 -074	Zone 1	OTHER	\$55.31	0.01%	950 TENNESSEE ST #113
4107 -075	Zone 1	OTHER	\$53.61	0.01%	950 TENNESSEE ST #114
4107 -076	Zone 1	OTHER	\$53.61	0.01%	950 TENNESSEE ST #115
4107 -077	Zone 1	OTHER	\$53.61	0.01%	950 TENNESSEE ST #116
4107 -078	Zone 1	OTHER	\$53.61	0.01%	950 TENNESSEE ST #117
4107 -079	Zone 1	OTHER	\$53.61	0.01%	950 TENNESSEE ST #118
4107 -080	Zone 1	OTHER	\$53.61	0.01%	950 TENNESSEE ST #119
4107 -081	Zone 1	OTHER	\$57.35	0.01%	950 TENNESSEE ST #120
4107 -082	Zone 1	OTHER	\$109.94	0.01%	950 TENNESSEE ST #121
4107 -083	Zone 1	OTHER	\$98.92	0.01%	950 TENNESSEE ST #122
4107 -084	Zone 1	OTHER	\$90.40	0.01%	950 TENNESSEE ST #123
4107 -085	Zone 1	OTHER	\$107.55	0.01%	950 TENNESSEE ST #124
4107 -086	Zone 1	OTHER	\$160.37	0.02%	950 TENNESSEE ST #125
4107 -087	Zone 1	OTHER	\$161.27	0.02%	950 TENNESSEE ST #126
4107 -088	Zone 1	OTHER	\$163.77	0.02%	950 TENNESSEE ST #127
4107 -089	Zone 1	OTHER	\$134.47	0.02%	950 TENNESSEE ST #201
4107 -090	Zone 1	OTHER	\$57.35	0.01%	950 TENNESSEE ST #202
4107 -091	Zone 1	OTHER	\$50.20	0.01%	950 TENNESSEE ST #203
4107 -092	Zone 1	OTHER	\$53.04	0.01%	950 TENNESSEE ST #204
4107 -093	Zone 1	OTHER	\$49.75	0.01%	950 TENNESSEE ST #205
4107 -094	Zone 1	OTHER	\$52.24	0.01%	950 TENNESSEE ST #206
4107 -095	Zone 1	OTHER	\$149.69	0.02%	950 TENNESSEE ST #207
4107 -096	Zone 1	OTHER	\$48.95	0.01%	950 TENNESSEE ST #208
4107 -097	Zone 1	OTHER	\$89.61	0.01%	950 TENNESSEE ST #209
4107 -098	Zone 1	OTHER	\$139.01	0.02%	950 TENNESSEE ST #210
4107 -099	Zone 1	OTHER	\$121.86	0.01%	950 TENNESSEE ST #211
4107 -100	Zone 1	OTHER	\$161.27	0.02%	950 TENNESSEE ST #212
4107 -101	Zone 1	OTHER	\$156.62	0.02%	950 TENNESSEE ST #213
4107 -102	Zone 1	OTHER	\$123.00	0.01%	950 TENNESSEE ST #214
4107 -103	Zone 1	OTHER	\$138.90	0.02%	950 TENNESSEE ST #215
4107 -104	Zone 1	OTHER	\$89.84	0.01%	950 TENNESSEE ST #216
4107 -105	Zone 1	OTHER	\$48.95	0.01%	950 TENNESSEE ST #217
4107 -106	Zone 1	OTHER	\$150.03	0.02%	950 TENNESSEE ST #218
4107 -107	Zone 1	OTHER	\$48.95	0.01%	950 TENNESSEE ST #219
4107 -108	Zone 1	OTHER	\$49.63	0.01%	950 TENNESSEE ST #220
4107 -109	Zone 1	OTHER	\$102.44	0.01%	950 TENNESSEE ST #221
+101 -103	LOTIC I	OTTIEN.	7102.44	0.01/0	JJO ILIVIALIZEL DI MAZI

4107 -110	Zone 1	OTHER	\$52.93	0.01%	950 TENNESSEE ST #222
4107 -111	Zone 1	OTHER	\$47.93	0.01%	950 TENNESSEE ST #223
4107 -112	Zone 1	OTHER	\$100.40	0.01%	950 TENNESSEE ST #224
4107 -113	Zone 1	OTHER	\$90.18	0.01%	950 TENNESSEE ST #225
4107 -114	Zone 1	OTHER	\$115.62	0.01%	950 TENNESSEE ST #226
4107 -115	Zone 1	OTHER	\$110.73	0.01%	950 TENNESSEE ST #227
4107 -116	Zone 1	OTHER	\$134.47	0.02%	950 TENNESSEE ST #301
4107 -117	Zone 1	OTHER	\$109.14	0.01%	950 TENNESSEE ST #302
4107 -118	Zone 1	OTHER	\$53.04	0.01%	950 TENNESSEE ST #304
4107 -119	Zone 1	OTHER	\$49.75	0.01%	950 TENNESSEE ST #305
4107 -120	Zone 1	OTHER	\$52.24	0.01%	950 TENNESSEE ST #306
4107 -121	Zone 1	OTHER	\$149.69	0.02%	950 TENNESSEE ST #307
4107 -122	Zone 1	OTHER	\$48.95	0.01%	950 TENNESSEE ST #308
4107 -123	Zone 1	OTHER	\$89.61	0.01%	950 TENNESSEE ST #309
4107 -124	Zone 1	OTHER	\$139.01	0.02%	950 TENNESSEE ST #310
4107 -125	Zone 1	OTHER	\$121.86	0.01%	950 TENNESSEE ST #311
4107 -126	Zone 1	OTHER	\$161.27	0.02%	950 TENNESSEE ST #312
4107 -127	Zone 1	OTHER	\$156.62	0.02%	950 TENNESSEE ST #313
4107 -127	Zone 1	OTHER	\$123.00	0.01%	950 TENNESSEE ST #314
4107 -128	Zone 1	OTHER	\$138.90	0.01%	950 TENNESSEE ST #315
4107 -129	Zone 1	OTHER	\$89.84	0.01%	950 TENNESSEE ST #316
4107 -131	Zone 1	OTHER	\$48.95	0.01%	950 TENNESSEE ST #317
4107 -132	Zone 1	OTHER	\$150.03	0.02%	950 TENNESSEE ST #318
4107 -133	Zone 1	OTHER	\$52.13	0.01%	950 TENNESSEE ST #319
4107 -134	Zone 1	OTHER	\$49.63	0.01%	950 TENNESSEE ST #320
4107 -135	Zone 1	OTHER	\$102.44	0.01%	950 TENNESSEE ST #321
4107 -136	Zone 1	OTHER	\$52.93	0.01%	950 TENNESSEE ST #322
4107 -137	Zone 1	OTHER	\$47.93	0.01%	950 TENNESSEE ST #323
4107 -138	Zone 1	OTHER	\$100.40	0.01%	950 TENNESSEE ST #324
4107 -139	Zone 1	OTHER	\$90.18	0.01%	950 TENNESSEE ST #325
4107 -140	Zone 1	OTHER	\$115.62	0.01%	950 TENNESSEE ST #326
4107 -141	Zone 1	OTHER	\$110.73	0.01%	950 TENNESSEE ST #327
4107 -142	Zone 1	OTHER	\$114.14	0.01%	950 TENNESSEE ST #401
4107 -143	Zone 1	OTHER	\$109.14	0.01%	950 TENNESSEE ST #402
4107 -144	Zone 1	OTHER	\$104.03	0.01%	950 TENNESSEE ST #403
4107 -145	Zone 1	OTHER	\$116.30	0.01%	950 TENNESSEE ST #404
4107 -146	Zone 1	OTHER	\$103.24	0.01%	950 TENNESSEE ST #405
4107 -147	Zone 1	OTHER	\$81.66	0.01%	950 TENNESSEE ST #406
4107 -148	Zone 1	OTHER	\$129.93	0.01%	950 TENNESSEE ST #407
4107 -149	Zone 1	OTHER	\$121.75	0.01%	950 TENNESSEE ST #408
4107 -150	Zone 1	OTHER	\$160.37	0.02%	950 TENNESSEE ST #409
4107 -151	Zone 1	OTHER	\$155.82	0.02%	950 TENNESSEE ST #410
4107 -152	Zone 1	OTHER	\$122.32	0.01%	950 TENNESSEE ST #411
4107 -153	Zone 1	OTHER	\$129.81	0.01%	950 TENNESSEE ST #412
4107 -154	Zone 1	OTHER	\$81.89	0.01%	950 TENNESSEE ST #413
4107 -155	Zone 1	OTHER	\$137.65	0.02%	950 TENNESSEE ST #414
4107 -156	Zone 1	OTHER	\$103.12	0.01%	950 TENNESSEE ST #415
4107 -157	Zone 1	OTHER	\$104.37	0.01%	950 TENNESSEE ST #416
4107 -158	Zone 1	OTHER	\$144.01	0.02%	950 TENNESSEE ST #417
4107 -159	Zone 1	OTHER	\$139.92	0.02%	950 TENNESSEE ST #418
4107 -160	Zone 1	OTHER	\$140.49	0.02%	950 TENNESSEE ST #419
4107 -161	Zone 1	OTHER	\$110.39	0.01%	950 TENNESSEE ST #420
4108 -003	Zone 1	OTHER	\$348.67	0.04%	2350 3RD ST
1	-				

4108 -003A	Zone 1	OTHER	\$664.41	0.08%	2342-2344 3RD ST 2344
4108 -003B	Zone 1	OTHER	\$511.08	0.06%	2368 3RD ST
4108 -003C	Zone 1	OTHER	\$1,084.63	0.12%	1025 TENNESSEE ST
4108 -003D	Zone 1	OTHER	\$282.80	0.03%	2476-2478 3RD ST 2478
4108 -003E	Zone 1	OTHER	\$362.53	0.04%	997-999 TENNESSEE ST 999
4108 -003F	Zone 1	VACANT	\$227.03	0.03%	2420-2422 3RD ST 2422
4108 -003H	Zone 1	VACANT	\$323.46	0.04%	1003-1009 TENNESSEE ST 1009
4108 -003J	Zone 1	IND	\$388.42	0.04%	2440 3RD ST
4108 -003L	Zone 1	IND	\$181.72	0.02%	2460 3RD ST
4108	20.10 1		ψ101// <u>1</u>	0.0270	2.000.00
-003M	Zone 1	IND	\$272.86	0.03%	2430 3RD ST
4108 -003N	Zone 1	IND	\$366.39	0.04%	2472 3RD ST
4108 -0030	Zone 1	OTHER	\$2,574.14	0.29%	2400 3RD ST
4108 -003P	Zone 1	OTHER	\$999.45	0.11%	1001 TENNESSEE ST
4108 -003R	Zone 1	OTHER	\$1,081.45	0.12%	2360-2364 3RD ST 2364
4108 -004	Zone 1	OTHER	\$429.88	0.05%	702 22ND ST
4108 -005	Zone 1	OTHER	\$362.87	0.04%	710-716 22ND ST 716
4108 -006	Zone 1	OTHER	\$203.75	0.02%	718 22ND ST
4108 -009	Zone 1	IND	\$359.52	0.04%	1069 TENNESSEE ST
4108 -010	Zone 1	OTHER	\$348.22	0.04%	1067 TENNESSEE ST
4108 -011	Zone 1	OTHER	\$312.78	0.04%	1063 TENNESSEE ST
4108 -013	Zone 1	OTHER	\$163.55	0.02%	1053A TENNESSEE ST 1053B
4108 -014	Zone 1	OTHER	\$357.76	0.04%	1049-1051 TENNESSEE ST 1051
4108 -014 4108 -014A	Zone 1	OTHER	\$337.76	0.04%	1045-1047 TENNESSEE ST 1047
4108 -0147	Zone 1	VACANT	\$283.37	0.03%	1003-1009 TENNESSEE ST 1009
4108 -013	Zone 1	OTHER		0.18%	
			\$1,595.71		991 TENNESSEE ST
4108 -020	Zone 1	OTHER	\$1,351.98	0.15%	728-732 22ND ST 732
4108 -021	Zone 1	OTHER	\$772.30	0.09%	1089 TENNESSEE ST
4108 -022	Zone 1	OTHER	\$159.12	0.02%	993 TENNESSEE ST #1
4108 -023	Zone 1	OTHER	\$188.30	0.02%	993 TENNESSEE ST #2
4108 -024	Zone 1	OTHER	\$142.65	0.02%	993 TENNESSEE ST #3
4108 -025	Zone 1	OTHER	\$140.60	0.02%	993 TENNESSEE ST #4
4108 -026	Zone 1	OTHER	\$208.29	0.02%	993 TENNESSEE ST #5
4108 -027	Zone 1	OTHER	\$177.86	0.02%	993 TENNESSEE ST #6
4108 -028	Zone 1	OTHER	\$206.70	0.02%	993 TENNESSEE ST #7
4108 -029	Zone 1	OTHER	\$196.60	0.02%	993 TENNESSEE ST #8
4108 -030	Zone 1	OTHER	\$191.60	0.02%	993 TENNESSEE ST #9
4108 -031	Zone 1	OTHER	\$153.21	0.02%	993 TENNESSEE ST #10
4108 -032	Zone 1	OTHER	\$138.11	0.02%	1059 TENNESSEE ST
4108 -033	Zone 1	OTHER	\$131.63	0.01%	1061 TENNESSEE ST
4108 -034	Zone 1	OTHER	\$128.91	0.01%	1077 TENNESSEE ST
4108 -035	Zone 1	OTHER	\$140.38	0.02%	1079 TENNESSEE ST
4108 -036	Zone 1	OTHER	\$694.27	0.08%	909 TENNESSEE ST
4108 -038	Zone 1	OTHER	\$179.79	0.02%	1011 TENNESSEE ST
4108 -039	Zone 1	OTHER	\$168.09	0.02%	1013 TENNESSEE ST
4108 -040	Zone 1	OTHER	\$163.89	0.02%	1015 TENNESSEE ST
4108 -041	Zone 1	OTHER	\$46.00	0.01%	901 TENNESSEE ST 101
4108 -042	Zone 1	OTHER	\$111.30	0.01%	901 TENNESSEE ST 102
4108 -043	Zone 1	OTHER	\$82.91	0.01%	901 TENNESSEE ST 103
4108 -044	Zone 1	OTHER	\$67.92	0.01%	901 TENNESSEE ST 104
4108 -045	Zone 1	OTHER	\$74.16	0.01%	901 TENNESSEE ST 105
4108 -046	Zone 1	OTHER	\$49.40	0.01%	901 TENNESSEE ST 106
4108 -047	Zone 1	OTHER	\$112.10	0.01%	901 TENNESSEE ST 107
	-		· · · · · ·		

4108 -048	Zone 1	OTHER	\$98.70	0.01%	901 TENNESSEE ST 108
4108 -049	Zone 1	OTHER	\$98.70	0.01%	901 TENNESSEE ST 201
4108 -050	Zone 1	OTHER	\$44.98	0.01%	901 TENNESSEE ST 202
4108 -051	Zone 1	OTHER	\$70.87	0.01%	901 TENNESSEE ST 203
4108 -052	Zone 1	OTHER	\$45.09	0.01%	901 TENNESSEE ST 204
4108 -053	Zone 1	OTHER	\$70.76	0.01%	901 TENNESSEE ST 205
4108 -054	Zone 1	OTHER	\$85.98	0.01%	901 TENNESSEE ST 206
4108 -055	Zone 1	OTHER	\$44.98	0.01%	901 TENNESSEE ST 207
4108 -056	Zone 1	OTHER	\$88.36	0.01%	901 TENNESSEE ST 208
4108 -057	Zone 1	OTHER	\$39.52	0.00%	901 TENNESSEE ST #209
4108 -058	Zone 1	OTHER	\$61.33	0.01%	901 TENNESSEE ST 210
4108 -059	Zone 1	OTHER	\$139.47	0.02%	901 TENNESSEE ST 211
4108 -060	Zone 1	OTHER	\$98.70	0.01%	901 TENNESSEE ST 301
4108 -061	Zone 1	OTHER	\$44.98	0.01%	901 TENNESSEE ST 302
4108 -062	Zone 1	OTHER	\$70.87	0.01%	901 TENNESSEE ST 303
4108 -062	Zone 1	OTHER	\$45.09	0.01%	901 TENNESSEE ST 304
4108 -064	Zone 1	OTHER	\$70.87	0.01%	
4108 -065	Zone 1	OTHER	\$85.98	0.01%	901 TENNESSEE ST 305 901 TENNESSEE ST 306
4108 -065			\$44.98	0.01%	901 TENNESSEE ST 307
4108 -067	Zone 1	OTHER	\$88.36	0.01%	
	Zone 1	OTHER	·		901 TENNESSEE ST 308
4108 -068	Zone 1	OTHER	\$39.52	0.00%	901 TENNESSEE ST 309
4108 -069	Zone 1	OTHER	\$61.67	0.01%	901 TENNESSEE ST 310
4108 -070	Zone 1	OTHER	\$139.47	0.02%	901 TENNESSEE ST 311
4108 -071	Zone 1	OTHER	\$98.70	0.01%	901 TENNESSEE ST 401
4108 -072	Zone 1	OTHER	\$44.98	0.01%	901 TENNESSEE ST 402
4108 -073	Zone 1	OTHER	\$62.47	0.01%	901 TENNESSEE ST 403
4108 -074	Zone 1	OTHER	\$45.09	0.01%	901 TENNESSEE ST 404
4108 -075	Zone 1	OTHER	\$100.74	0.01%	901 TENNESSEE ST 405
4108 -076	Zone 1	OTHER	\$85.98	0.01%	901 TENNESSEE ST 406
4108 -077	Zone 1	OTHER	\$88.36	0.01%	901 TENNESSEE ST 407
4108 -078	Zone 1	OTHER	\$39.52	0.00%	901 TENNESSEE ST 408
4108 -079	Zone 1	OTHER	\$61.67	0.01%	901 TENNESSEE ST 409
4108 -080	Zone 1	OTHER	\$139.47	0.02%	901 TENNESSEE ST 410
4109 -001	Zone 1	IND	\$26,122.03	2.96%	2325-2445 3RD ST 3532
4168 -007	Zone 1	IND	\$141.97	0.02%	765 PENNSYLVANIA AVE
4168 -011	Zone 1	VACANT	\$16,130.85	1.83%	PENNSYLVANIA AVE
4168 -012	Zone 1	IND	\$419.94	0.05%	757 PENNSYLVANIA AVE
4168 -013	Zone 1	IND	\$382.46	0.04%	755 PENNSYLVANIA AVE
4168 -015	Zone 1	OTHER	\$136.29	0.02%	701 PENNSYLVANIA AVE #101
4168 -016	Zone 1	OTHER	\$112.55	0.01%	701 PENNSYLVANIA AVE UNIT-2
4168 -017	Zone 1	OTHER	\$121.30	0.01%	701 PENNSYLVANIA AVE UNIT-3
4168 -018	Zone 1	OTHER	\$121.30	0.01%	701 PENNSYLVANIA AVE 104
4168 -019	Zone 1	OTHER	\$121.30	0.01%	701 PENNSYLVANIA AVE UNIT-5
4168 -020	Zone 1	OTHER	\$123.00	0.01%	701 PENNSYLVANIA AVE UNIT-6
4168 -021	Zone 1	OTHER	\$111.42	0.01%	701 PENNSYLVANIA AVE UNIT-7
4168 -022	Zone 1	OTHER	\$75.98	0.01%	701 PENNSYLVANIA AVE UNIT-8
4168 -023	Zone 1	OTHER	\$183.76	0.02%	701 PENNSYLVANIA AVE UNIT-9
4168 -024	Zone 1	OTHER	\$94.38	0.01%	701 PENNSYLVANIA AVE UNIT-1
4168 -025	Zone 1	OTHER	\$85.86	0.01%	701 PENNSYLVANIA AVE #202
4168 -026	Zone 1	OTHER	\$95.63	0.01%	701 PENNSYLVANIA AVE UNIT-1
4168 -027	Zone 1	OTHER	\$95.63	0.01%	701 PENNSYLVANIA AVE UNIT-1
4168 -028	Zone 1	OTHER	\$95.63	0.01%	701 PENNSYLVANIA AVE UNIT-1
4168 -029	Zone 1	OTHER	\$96.88	0.01%	701 PENNSYLVANIA AVE UNIT-1
-	•				

4168 -030	Zone 1	OTHER	\$101.88	0.01%	701 PENNSYLVANIA AVE UNIT-1
4168 -031	Zone 1	OTHER	\$100.97	0.01%	701 PENNSYLVANIA AVE UNIT-1
4168 -032	Zone 1	OTHER	\$138.79	0.02%	701 PENNSYLVANIA AVE UNIT-1
4170 -009	Zone 1	IND	\$4,283.88	0.49%	1155-1199 INDIANA ST 1199
4171 -001	Zone 1	OTHER	\$567.87	0.06%	1100 TENNESSEE ST
4171 -002	Zone 1	OTHER	\$374.79	0.04%	1102-1106 TENNESSEE ST 1106
4171 -003	Zone 1	OTHER	\$228.28	0.03%	1108-1110 TENNESSEE ST 1110
4171 -004	Zone 1	OTHER	\$262.35	0.03%	1112-1114 TENNESSEE ST 1114
4171 -005	Zone 1	OTHER	\$227.15	0.03%	1116-1118 TENNESSEE ST 1118
4171 -014	Zone 1	OTHER	\$349.81	0.04%	1015-1021 MINNESOTA ST 1021
4171 -015	Zone 1	OTHER	\$1,141.41	0.13%	1001-1005 MINNESOTA ST 1005
4171 -017	Zone 1	OTHER	\$572.41	0.06%	825-829 22ND ST 829
4171 -020	Zone 1	IND	\$2,784.26	0.32%	1250 TENNESSEE ST
4171 -025	Zone 1	OTHER	\$136.74	0.02%	1120 TENNESSEE ST #1
4171 -026	Zone 1	OTHER	\$136.74	0.02%	1120 TENNESSEE ST #2
4171 -027	Zone 1	OTHER	\$111.42	0.01%	1120 TENNESSEE ST #3
4171 -028	Zone 1	OTHER	\$169.45	0.02%	1124 TENNESSEE ST #1
4171 -029	Zone 1	OTHER	\$169.45	0.02%	1124 TENNESSEE ST #2
4171 -023	Zone 1	OTHER	\$140.26	0.02%	1124 TENNESSEE ST #2
4171 -030	Zone 1	OTHER	\$1,584.35	0.02%	711 22ND ST
4172 -001	Zone 1	OTHER	\$363.44	0.18%	2514 3RD ST
4172 -002			\$271.44	0.04%	
	Zone 1	OTHER			2518-2520 3RD ST 2520
4172 -004	Zone 1	OTHER	\$253.61	0.03%	2524-2526 3RD ST 2526
4172 -005	Zone 1	OTHER	\$180.58	0.02%	2530 3RD ST
4172 -006	Zone 1	OTHER	\$299.38	0.03%	2538 3RD ST
4172 -007	Zone 1	OTHER	\$386.15	0.04%	2542-2544 3RD ST 2544
4172 -010	Zone 1	IND	\$128.57	0.01%	2560 3RD ST
4172 -014	Zone 1	OTHER	\$644.19	0.07%	2586 3RD ST
4172 -015	Zone 1	OTHER	\$322.55	0.04%	2604-2608 3RD ST 2608
4172 -016	Zone 1	OTHER	\$794.45	0.09%	2620 3RD ST
4172 -018	Zone 1	OTHER	\$1,235.68	0.14%	2624-2626 3RD ST 2626
4172 -018A	Zone 1	OTHER	\$95.40	0.01%	1195 TENNESSEE ST
4172 -019	Zone 1	OTHER	\$367.98	0.04%	2628-2632 3RD ST 2632
4172 -020	Zone 1	OTHER	\$252.13	0.03%	2636-2638 3RD ST 2638
4172 -022	Zone 1	OTHER	\$27,618.36	3.13%	2660 3RD ST
4172 -025	Zone 1	VACANT	\$374.45	0.04%	1193 TENNESSEE ST
4172 -027	Zone 1	OTHER	\$119.48	0.01%	1139 TENNESSEE ST
4172 -028	Zone 1	OTHER	\$275.98	0.03%	1133-1137 TENNESSEE ST 1137
4172 -029	Zone 1	OTHER	\$395.12	0.04%	1129 TENNESSEE ST
4172 -032	Zone 1	OTHER	\$208.41	0.02%	1117 TENNESSEE ST
4172 -034	Zone 1	OTHER	\$293.47	0.03%	1105-1107 TENNESSEE ST 1107
4172 -034A	Zone 1	VACANT	\$147.65	0.02%	711 22ND ST
4172 -034B	Zone 1	OTHER	\$210.11	0.02%	795-797 22ND ST 797
4172 -035	Zone 1	OTHER	\$110.73	0.01%	1113 TENNESSEE ST
4172 -036	Zone 1	OTHER	\$235.55	0.03%	1109-1111 TENNESSEE ST 1111
4172 -047	Zone 1	OTHER	\$222.94	0.03%	1121 TENNESSEE ST 1
4172 -048	Zone 1	OTHER	\$233.51	0.03%	1121 TENNESSEE ST 2
4172 -049	Zone 1	OTHER	\$148.78	0.02%	1121 TENNESSEE ST 3
4172 -050	Zone 1	OTHER	\$168.43	0.02%	1121 TENNESSEE ST 4
4172 -051	Zone 1	OTHER	\$145.83	0.02%	1121 TENNESSEE ST 5
4172 -052	Zone 1	OTHER	\$162.86	0.02%	1121 TENNESSEE ST 6
4172 -055	Zone 1	OTHER	\$124.25	0.01%	2546 3RD ST 1
4172 -056	Zone 1	OTHER	\$231.58	0.03%	2546 3RD ST #1
	-				

4172 -057	Zone 1	OTHER	\$191.03	0.02%	2546 3RD ST #2
4172 -058	Zone 1	OTHER	\$180.24	0.02%	2546 3RD ST #3
4172 -059	Zone 1	OTHER	\$186.37	0.02%	2546 3RD ST #4
4172 -060	Zone 1	OTHER	\$179.90	0.02%	2546 3RD ST #5
4172 -061	Zone 1	OTHER	\$176.61	0.02%	2546 3RD ST #6
4172 -062	Zone 1	OTHER	\$224.88	0.03%	2580 3RD ST #C-A
4172 -063	Zone 1	OTHER	\$411.36	0.05%	2580 3RD ST #C-B
4172 -064	Zone 1	OTHER	\$90.63	0.01%	2580 3RD ST #1
4172 -065	Zone 1	OTHER	\$108.92	0.01%	2580 3RD ST #2
4172 -066	Zone 1	OTHER	\$104.03	0.01%	2580 3RD ST #3
4172 -067	Zone 1	OTHER	\$105.62	0.01%	2580 3RD ST #4
4172 -068	Zone 1	OTHER	\$115.39	0.01%	2580 3RD ST #5
4172 -069	Zone 1	OTHER	\$126.75	0.01%	2580 3RD ST #6
4172 -070	Zone 1	OTHER	\$158.66	0.02%	2580 3RD ST #7
4172 -071	Zone 1	OTHER	\$154.01	0.02%	2580 3RD ST #8
4172 -072	Zone 1	OTHER	\$110.28	0.01%	2580 3RD ST #9
4172 -073	Zone 1	OTHER	\$131.06	0.01%	2580 3RD ST #10
4172 -074	Zone 1	OTHER	\$126.86	0.01%	2580 3RD ST #10
4172 -074	Zone 1	OTHER	\$87.57	0.01%	2644 3RD ST
4172 -075	Zone 1	OTHER	\$224.88	0.01%	2642 3RD ST
4172 -070	Zone 1	OTHER	\$69.28	0.01%	2646A 3RD ST
4172 -077		OTHER		0.01%	
	Zone 1		\$70.19		2646B 3RD ST
4172 -080	Zone 1	OTHER	\$175.13	0.02%	1155 TENNESSEE ST
4172 -081	Zone 1	OTHER	\$176.61	0.02%	1161 TENNESSEE ST
4172 -082	Zone 1	OTHER	\$193.53	0.02%	1163 TENNESSEE ST
4172 -083	Zone 1	OTHER	\$39.41	0.00%	1169 TENNESSEE ST
4172 -084	Zone 1	OTHER	\$133.90	0.02%	1171 TENNESSEE ST
4172 -085	Zone 1	OTHER	\$144.12	0.02%	1173 TENNESSEE ST
4172 -086	Zone 1	OTHER	\$158.78	0.02%	1175 TENNESSEE ST
4172 -087	Zone 1	OTHER	\$213.06	0.02%	1177 TENNESSEE ST
4172 -096	Zone 1	OTHER	\$95.86	0.01%	1189 TENNESSEE ST #101
4172 -097	Zone 1	OTHER	\$178.42	0.02%	1189 TENNESSEE ST #102
4172 -098	Zone 1	OTHER	\$107.67	0.01%	1189 TENNESSEE ST #103
4172 -099	Zone 1	OTHER	\$139.13	0.02%	1189 TENNESSEE ST #201
4172 -100	Zone 1	OTHER	\$216.24	0.02%	1189 TENNESSEE ST #202
4172 -101	Zone 1	OTHER	\$187.17	0.02%	1189 TENNESSEE ST #203
4172 -102	Zone 1	OTHER	\$188.42	0.02%	1189 TENNESSEE ST #204
4172 -103	Zone 1	OTHER	\$102.44	0.01%	1189 TENNESSEE ST #401
4172 -104	Zone 1	OTHER	\$30.89	0.00%	1189 TENNESSEE ST #402
4172 -105	Zone 1	OTHER	\$120.73	0.01%	1189 TENNESSEE ST #403
4172 -106	Zone 1	OTHER	\$118.68	0.01%	1189 TENNESSEE ST #404
4173 -001	Zone 1	IND	\$18,739.63	2.12%	2501 3RD ST
4224-004	Zone 1	OTHER	\$130.95	0.01%	1002 Pennsylvania Ave
4224-006	Zone 1	OTHER	\$116.41	0.01%	1016 Pennsylvania Ave
4224-007	Zone 1	OTHER	\$94.27	0.01%	1018 Pennsylvania Ave
4224-015	Zone 1	VACANT	\$283.93	0.03%	1004 Mississippi St
4224-016	Zone 1	VACANT	\$851.80	0.10%	1064 Mississippi St V
4224-018	Zone 1	VACANT	\$283.93	0.03%	1042 Mississippi St
4224-021	Zone 1	OTHER	\$125.50	0.01%	1056 Mississippi St
4224-023	Zone 1	OTHER	\$216.13	0.02%	1060 Mississippi St
4224-024	Zone 1	OTHER	\$280.53	0.03%	1062 Mississippi St
4224-026	Zone 1	OTHER	\$127.77	0.01%	1506 25th St 1506a
4224-030	Zone 1	OTHER	\$504.61	0.06%	1075 Texas St
1					

4224-034	Zone 1	OTHER	\$176.04	0.02%	1051 Texas St
4224-035	Zone 1	VACANT	\$283.93	0.03%	991 Texas St V
4224-036	Zone 1	OTHER	\$198.75	0.02%	1033 Texas St
4224-037	Zone 1	VACANT	\$283.93	0.03%	913 Texas St V
4224-038	Zone 1	VACANT	\$283.93	0.03%	909 Texas St V
4224-039	Zone 1	VACANT	\$567.87	0.06%	905 Texas St V
4224-040	Zone 1	VACANT	\$374.79	0.04%	901 Texas St V
4224-043	Zone 1	OTHER	\$203.86	0.02%	1500 25th St
4224-044	Zone 1	OTHER	\$243.73	0.03%	1504 25th St
4224-047	Zone 1	IND	\$340.10	0.04%	1035 Mississippi St
4224-048	Zone 1	IND	\$566.90	0.06%	1025 Mississippi St
4224-051	Zone 1	OTHER	\$167.86	0.02%	1099 Mississippi St 1
4224-052	Zone 1	OTHER	\$167.52	0.02%	1099 Mississippi St 2
4224-053	Zone 1	OTHER	\$167.86	0.02%	1099 Mississippi St 3
4224-054	Zone 1	OTHER	\$167.52	0.02%	1099 Mississippi St 4
4224-055	Zone 1	OTHER	\$164.11	0.02%	1099 Mississippi St 5
4224-056	Zone 1	OTHER	\$143.33	0.02%	1099 Mississippi St 6
4224-057	Zone 1	OTHER	\$136.74	0.02%	1099 Mississippi St 7
4224-058	Zone 1	OTHER	\$136.74	0.02%	1099 Mississippi St 8
4224-059	Zone 1	OTHER	\$136.74	0.02%	1099 Mississippi St 9
4224-060	Zone 1	OTHER	\$136.74	0.02%	1099 Mississippi St 10
4224-063	Zone 1	VACANT	\$596.37	0.07%	1468 25th St
4224-064	Zone 1	OTHER	\$132.77	0.02%	1000 Pennsylvania Ave 1
4224-065	Zone 1	OTHER	\$102.33	0.01%	1000 Pennsylvania Ave 1
4224-066	Zone 1	OTHER	\$107.33	0.01%	1000 Pennsylvania Ave 3
4224-067	Zone 1	OTHER	\$114.48	0.01%	1000 Pennsylvania Ave 4
4224-067	Zone 1	OTHER	\$101.88	0.01%	1000 Pennsylvania Ave 5
4224-069	Zone 1	OTHER	\$114.48	0.01%	1000 Pennsylvania Ave 6
4224-009	Zone 1	OTHER	\$113.23	0.01%	
4224-070			\$113.23	0.01%	1000 Pennsylvania Ave 7
4224-071	Zone 1	OTHER OTHER	\$114.48	0.01%	1000 Pennsylvania Ave 8
4224-072	Zone 1		\$103.24	0.01%	1000 Pennsylvania Ave 9
	Zone 1 Zone 1	OTHER			1000 Pennsylvania Ave 10
4224-074		OTHER	\$115.73	0.01%	1000 Pennsylvania Ave 11
4224-075	Zone 1	OTHER	\$196.14	0.02%	1000 Pennsylvania Ave 12
4224-076	Zone 1	OTHER	\$113.01	0.01%	1000 Pennsylvania Ave 13
4224-077	Zone 1	OTHER	\$196.14	0.02%	1000 Pennsylvania Ave 14
4224-078	Zone 1	OTHER	\$89.04	0.01%	1000 Pennsylvania Ave 15
4224-079	Zone 1	OTHER	\$196.14	0.02%	1000 Pennsylvania Ave 16
4224-080	Zone 1	OTHER	\$180.70	0.02%	1047 Mississippi St 1
4224-081	Zone 1	OTHER	\$146.96	0.02%	1047 Mississippi St 2
4224-082	Zone 1	OTHER	\$137.20	0.02%	1047 Mississippi St 3
4224-083	Zone 1	OTHER	\$127.20	0.01%	1047 Mississippi St 4
4224-084	Zone 1	OTHER	\$88.25	0.01%	1047 Mississippi St 5
4224-085	Zone 1	OTHER	\$101.08	0.01%	1047 Mississippi St 6
4224-086	Zone 1	OTHER	\$101.08	0.01%	1047 Mississippi St 7
4224-087	Zone 1	OTHER	\$145.94	0.02%	1047 Mississippi St 8
4224-088	Zone 1	OTHER	\$131.52	0.01%	1047 Mississippi St 9
4224-091	Zone 1	OTHER	\$137.65	0.02%	1050 Mississippi St 1
4224-092	Zone 1	OTHER	\$137.65	0.02%	1050 Mississippi St 2
4224-093	Zone 1	OTHER	\$95.29	0.01%	1050 Mississippi St 3
4224-094	Zone 1	OTHER	\$166.27	0.02%	1082 Pennsylvania Ave 201
4224-095	Zone 1	OTHER	\$138.56	0.02%	1082 Pennsylvania Ave 202
4224-096	Zone 1	OTHER	\$139.13	0.02%	1082 Pennsylvania Ave 203

4224-097	Zone 1	OTHER	\$133.90	0.02%	1082 Pennsylvania Ave 204
4224-098	Zone 1	OTHER	\$119.59	0.01%	1082 Pennsylvania Ave 205
4224-099	Zone 1	OTHER	\$162.07	0.02%	1082 Pennsylvania Ave 301
4224-100	Zone 1	OTHER	\$132.65	0.02%	1082 Pennsylvania Ave 302
4224-101	Zone 1	OTHER	\$133.56	0.02%	1082 Pennsylvania Ave 303
4224-102	Zone 1	OTHER	\$128.79	0.01%	1082 Pennsylvania Ave 304
4224-103	Zone 1	OTHER	\$119.25	0.01%	1082 Pennsylvania Ave 305
4224-104	Zone 1	OTHER	\$96.65	0.01%	1082 Pennsylvania Ave 306
4224-105	Zone 1	OTHER	\$104.71	0.01%	1082 Pennsylvania Ave 307
4224-106	Zone 1	OTHER	\$103.58	0.01%	1082 Pennsylvania Ave 308
4224-107	Zone 1	OTHER	\$105.06	0.01%	1082 Pennsylvania Ave 309
4224-108	Zone 1	OTHER	\$162.98	0.02%	1082 Pennsylvania Ave 310
4224-109	Zone 1	OTHER	\$155.26	0.02%	1082 Pennsylvania Ave 311
4224-110	Zone 1	OTHER	\$158.09	0.02%	1082 Pennsylvania Ave 401
4224-111	Zone 1	OTHER	\$114.60	0.01%	1082 Pennsylvania Ave 402
4224-112	Zone 1	OTHER	\$113.12	0.01%	1082 Pennsylvania Ave 403
4224-113	Zone 1	OTHER	\$112.32	0.01%	1082 Pennsylvania Ave 404
4224-114	Zone 1	OTHER	\$103.58	0.01%	1082 Pennsylvania Ave 405
4224-115	Zone 1	OTHER	\$112.66	0.01%	1082 Pennsylvania Ave 406
4224-116	Zone 1	OTHER	\$111.87	0.01%	1082 Pennsylvania Ave 407
4224-117	Zone 1	OTHER	\$112.55	0.01%	1082 Pennsylvania Ave 408
4224-118	Zone 1	OTHER	\$115.28	0.01%	1082 Pennsylvania Ave 409
4224-119	Zone 1	OTHER	\$71.55	0.01%	1082 Pennsylvania Ave 410
4224-120	Zone 1	OTHER	\$163.55	0.02%	1008 Pennsylvania Ave
4224-121	Zone 1	OTHER	\$221.70	0.03%	1010 Pennsylvania Ave
4224-121	Zone 1	OTHER	\$154.91	0.03%	1044 Mississippi St 1
4224-123	Zone 1	OTHER	\$150.03	0.02%	1044 Mississippi St 2
4224-124	Zone 1	OTHER	\$104.49	0.01%	1044 Mississippi St 3
4224-125	Zone 1	OTHER	\$124.59	0.01%	1468 25th St 201
4224-126	Zone 1	OTHER	\$142.42	0.02%	1468 25th St 202
4224-127	Zone 1	OTHER	\$146.51	0.02%	1468 25th St 203
4224-128	Zone 1	OTHER	\$102.22	0.01%	1468 25th St 204
4224-129	Zone 1	OTHER	\$76.09	0.01%	1468 25th St 205
4224-130	Zone 1	OTHER	\$125.16	0.01%	1468 25th St 206
4224-131	Zone 1	OTHER	\$153.78	0.02%	1468 25th St 207
4224-132	Zone 1	OTHER	\$111.98	0.01%	1468 25th St 301
4224-133	Zone 1	OTHER	\$116.19	0.01%	1468 25th St 302
4224-134	Zone 1	OTHER	\$108.58	0.01%	1468 25th St 303
4224-135	Zone 1	OTHER	\$147.87	0.02%	1468 25th St 304
4224-135	Zone 1	OTHER	\$91.77	0.01%	1468 25th St 305
4224-137	Zone 1	OTHER	\$126.75	0.01%	1468 25th St 306
4224-137	Zone 1	OTHER	\$123.80	0.01%	1468 25th St 307
4224-138	Zone 1	OTHER	\$123.80	0.01%	1468 25th St 308
4224-139	Zone 1	OTHER	\$128.00	0.01%	1468 25th St 309
4224-140	Zone 1	OTHER	\$112.32	0.01%	1468 25th St 310
4224-141	Zone 1	OTHER	\$112.32	0.01%	1468 25th St 401
4224-142		OTHER	\$119.39	0.01%	1468 25th St 402
4224-143	Zone 1	OTHER	\$132.31	0.01%	1468 25th St 403
4224-144	Zone 1	OTHER	\$106.08	0.01%	1468 25th St 404
4224-145	Zone 1	OTHER	\$120.84	0.01%	1468 25th St 405
4224-146	Zone 1		\$121.75	0.01%	
	Zone 1	OTHER			1468 25th St 406
4224-148	Zone 1	OTHER	\$100.74	0.01%	1468 25th St 407
4224-149	Zone 1	OTHER	\$118.34	0.01%	1468 25th St 408

	1				
4224-150	Zone 1	OTHER	\$339.36	0.04%	1516 25th St
4224-151	Zone 1	OTHER	\$143.10	0.02%	1514 25th St
4224-154	Zone 1	OTHER	\$192.73	0.02%	1081 Mississippi St
4224-155	Zone 1	OTHER	\$216.36	0.02%	1083 Mississippi St
4224-156	Zone 1	OTHER	\$160.59	0.02%	1085 Mississippi St
4224-157	Zone 1	OTHER	\$151.05	0.02%	1087 Mississippi St
4224-158	Zone 1	OTHER	\$125.39	0.01%	1510 25th St
4224-159	Zone 1	OTHER	\$78.71	0.01%	1512 25th St
4224-160	Zone 1	OTHER	\$131.75	0.01%	1518 25th St 1
4224-161	Zone 1	OTHER	\$118.80	0.01%	1518 25th St 2
4224-162	Zone 1	OTHER	\$121.75	0.01%	1518 25th St 3
4224-163	Zone 1	OTHER	\$140.26	0.02%	1051 Mississippi St
4224-164	Zone 1	OTHER	\$183.65	0.02%	1053 Mississippi St
4224-165	Zone 1	OTHER	\$170.13	0.02%	1055 Mississippi St
4224-166	Zone 1	OTHER	\$157.64	0.02%	1057 Mississippi St
4224-167	Zone 1	OTHER	\$140.26	0.02%	1071 Mississippi St
4224-168	Zone 1	OTHER	\$183.65	0.02%	1073 Mississippi St
4224-169	Zone 1	OTHER	\$170.13	0.02%	1075 Mississippi St
4224-170	Zone 1	OTHER	\$157.64	0.02%	1077 Mississippi St
4224-171	Zone 1	OTHER	\$230.10	0.03%	1030 Mississippi St
4224-172	Zone 1	OTHER	\$285.86	0.03%	1032 Mississippi St
4224-173	Zone 1	OTHER	\$185.12	0.02%	1069 Texas St
4224-174	Zone 1	OTHER	\$185.12	0.02%	1071 Texas St
4224-175	Zone 1	OTHER	\$185.12	0.02%	1073 Texas St
4224-176	Zone 1	OTHER	\$190.01	0.02%	1058 Mississippi St 1
4224-177	Zone 1	OTHER	\$184.44	0.02%	1058 Mississippi St 2
4224-178	Zone 1	VACANT	\$567.87	0.06%	999 Texas St
4226 -011	Zone 1	VACANT	\$4,186.32	0.47%	901-999 PENNSYLVANIA AVE 999
4226 -014	Zone 1	VACANT	\$1,633.76	0.19%	1050 IOWA ST
4226 -016	Zone 1	VACANT	\$2,356.42	0.27%	1340 25TH ST
4226 -018	Zone 1	IND	\$446.68	0.05%	1080 IOWA ST
4226 -021	Zone 1	IND	\$619.60	0.07%	1069 PENNSYLVANIA AVE
4226 -022	Zone 1	IND	\$141.97	0.02%	1300 25TH ST A
4226 -023	Zone 1	IND	\$141.97	0.02%	1300 25TH ST B
4226 -024	Zone 1	IND	\$141.97	0.02%	1300 25TH ST C
4226 -025	Zone 1	IND	\$141.97	0.02%	1350 25TH ST
4226 -026	Zone 1	IND	\$141.97	0.02%	1350 25TH ST B
4226 -027	Zone 1	IND	\$141.97	0.02%	1336 25TH ST
4227 -001	Zone 1	OTHER	\$454.29	0.05%	1200 INDIANA ST
4227 -001	Zone 1	VACANT	\$567.87	0.05%	1258 INDIANA ST
4227 -003	Zone 1	OTHER	\$200.23	0.00%	1270 INDIANA ST
4227 -031	Zone 1	OTHER	\$1,249.31	0.02%	1278 INDIANA ST
4227 -032	Zone 1	OTHER	\$1,721.89	0.14%	1234 INDIANA ST
4227 -034		VACANT			1200 25TH ST
4227 -044	/nna 1				
4440-013	Zone 1		\$824.32	0.09%	
1220 017	Zone 1	OTHER	\$2,622.53	0.30%	1240 MINNESOTA ST
4228 -017	Zone 1 Zone 1	OTHER OTHER	\$2,622.53 \$6,023.26	0.30% 0.68%	1240 MINNESOTA ST 1150 25TH ST
4228 -018	Zone 1 Zone 1 Zone 1	OTHER OTHER OTHER	\$2,622.53 \$6,023.26 \$78.03	0.30% 0.68% 0.01%	1240 MINNESOTA ST 1150 25TH ST 1099 23RD ST #1
4228 -018 4228 -019	Zone 1 Zone 1 Zone 1 Zone 1	OTHER OTHER OTHER OTHER	\$2,622.53 \$6,023.26 \$78.03 \$117.09	0.30% 0.68% 0.01% 0.01%	1240 MINNESOTA ST 1150 25TH ST 1099 23RD ST #1 1099 23RD ST #2
4228 -018 4228 -019 4228 -020	Zone 1 Zone 1 Zone 1 Zone 1 Zone 1 Zone 1	OTHER OTHER OTHER OTHER OTHER	\$2,622.53 \$6,023.26 \$78.03 \$117.09 \$101.99	0.30% 0.68% 0.01% 0.01% 0.01%	1240 MINNESOTA ST 1150 25TH ST 1099 23RD ST #1 1099 23RD ST #2 1099 23RD ST #3
4228 -018 4228 -019 4228 -020 4228 -021	Zone 1	OTHER OTHER OTHER OTHER OTHER OTHER	\$2,622.53 \$6,023.26 \$78.03 \$117.09 \$101.99 \$180.24	0.30% 0.68% 0.01% 0.01% 0.01% 0.02%	1240 MINNESOTA ST 1150 25TH ST 1099 23RD ST #1 1099 23RD ST #2 1099 23RD ST #3 1099 23RD ST #4
4228 -018 4228 -019 4228 -020 4228 -021 4228 -022	Zone 1	OTHER OTHER OTHER OTHER OTHER OTHER OTHER	\$2,622.53 \$6,023.26 \$78.03 \$117.09 \$101.99 \$180.24 \$185.92	0.30% 0.68% 0.01% 0.01% 0.01% 0.02%	1240 MINNESOTA ST 1150 25TH ST 1099 23RD ST #1 1099 23RD ST #2 1099 23RD ST #3 1099 23RD ST #4 1099 23RD ST #5
4228 -018 4228 -019 4228 -020 4228 -021	Zone 1	OTHER OTHER OTHER OTHER OTHER OTHER	\$2,622.53 \$6,023.26 \$78.03 \$117.09 \$101.99 \$180.24	0.30% 0.68% 0.01% 0.01% 0.01% 0.02%	1240 MINNESOTA ST 1150 25TH ST 1099 23RD ST #1 1099 23RD ST #2 1099 23RD ST #3 1099 23RD ST #4

4228 -025	Zone 1	OTHER	\$126.52	0.01%	1099 23RD ST #8
4228 -026	Zone 1	OTHER	\$142.88	0.02%	1099 23RD ST #9
4228 -027	Zone 1	OTHER	\$124.48	0.01%	1099 23RD ST #10
4228 -028	Zone 1	OTHER	\$136.17	0.02%	1099 23RD ST #11
4228 -029	Zone 1	OTHER	\$195.35	0.02%	1099 23RD ST #12
4228 -030	Zone 1	OTHER	\$180.13	0.02%	1099 23RD ST #14
4228 -031	Zone 1	OTHER	\$316.08	0.04%	1099 23RD ST #15
4228 -032	Zone 1	OTHER	\$195.91	0.02%	1099 23RD ST #16
4228 -033	Zone 1	OTHER	\$216.24	0.02%	1099 23RD ST #17
4228 -034	Zone 1	OTHER	\$195.91	0.02%	1099 23RD ST #18
4228 -035	Zone 1	OTHER	\$216.24	0.02%	1099 23RD ST #19
4228 -036	Zone 1	OTHER	\$170.36	0.02%	1099 23RD ST #20
4228 -037	Zone 1	OTHER	\$213.63	0.02%	1099 23RD ST #21
4228 -038	Zone 1	OTHER	\$157.41	0.02%	1207 INDIANA ST #1
4228 -039	Zone 1	OTHER	\$159.80	0.02%	1207 INDIANA ST #2
4228 -040	Zone 1	OTHER	\$91.20	0.01%	1207 INDIANA ST #3
4228 -041	Zone 1	OTHER	\$180.47	0.02%	1207 INDIANA ST #4
4228 -042	Zone 1	OTHER	\$149.35	0.02%	1207 INDIANA ST #5
4228 -043	Zone 1	OTHER	\$143.56	0.02%	1207 INDIANA ST #6
4228 -044	Zone 1	OTHER	\$159.80	0.02%	1207 INDIANA ST #7
4228 -045	Zone 1	OTHER	\$115.50	0.01%	1207 INDIANA ST #8
4228 -046	Zone 1	OTHER	\$180.47	0.02%	1207 INDIANA ST #9
4228 -047	Zone 1	OTHER	\$143.44	0.02%	1207 INDIANA ST #10
4228 -048	Zone 1	OTHER	\$157.41	0.02%	1207 INDIANA ST #11
4228 -049	Zone 1	OTHER	\$144.35	0.02%	1207 INDIANA ST #12
4228 -050	Zone 1	OTHER	\$148.44	0.02%	1207 INDIANA ST #13
4228 -051	Zone 1	OTHER	\$184.67	0.02%	1207 INDIANA ST #14
4228 -052	Zone 1	OTHER	\$163.21	0.02%	1207 INDIANA ST #15
4228 -053	Zone 1	OTHER	\$159.23	0.02%	1207 INDIANA ST #16
4228 -054	Zone 1	OTHER	\$159.80	0.02%	1207 INDIANA ST #17
4228 -055	Zone 1	OTHER	\$159.23	0.02%	1207 INDIANA ST #18
4228 -056	Zone 1	OTHER	\$182.74	0.02%	1207 INDIANA ST #19
4228 -057	Zone 1	OTHER	\$149.69	0.02%	1207 INDIANA ST #20
4228 -058	Zone 1	OTHER	\$123.11	0.01%	1011 23RD ST #1
4228 -059	Zone 1	OTHER	\$138.90	0.02%	1011 23RD ST #2
4228 -060	Zone 1	OTHER	\$124.02	0.01%	1011 23RD ST #2
4228 -061	Zone 1	OTHER	\$177.74	0.02%	1011 23RD ST #4
4228 -062	Zone 1	OTHER	\$123.11	0.01%	1011 23RD ST #5
4228 -063	Zone 1	OTHER	\$177.74	0.02%	1011 23RD ST #6
4228 -064	Zone 1	OTHER	\$182.29	0.02%	1011 23RD ST #7
4228 -065	Zone 1	OTHER	\$101.53	0.01%	1011 23RD ST #8
4228 -066	Zone 1	OTHER	\$114.03	0.01%	1011 23RD ST #9
4228 -067	Zone 1	OTHER	\$75.87	0.01%	1011 23RD ST #10
4228 -067	Zone 1	OTHER	\$213.97	0.01%	1011 23RD ST #10
4228 -069	Zone 1	OTHER	\$170.13	0.02%	1011 23RD ST #11
4228 -009	Zone 1	OTHER	\$214.43	0.02%	1011 23RD ST #12
4228 -070	Zone 1	OTHER	\$193.76	0.02%	1011 23RD ST #14
4228 -071	Zone 1	OTHER	\$214.43	0.02%	1011 23RD ST #15
4228 -072	Zone 1	OTHER	\$193.64	0.02%	1011 23RD ST #16
4228 -073	Zone 1	OTHER	\$308.01	0.02%	1011 23RD ST #17
4228 -074	Zone 1	OTHER	\$175.02	0.03%	1011 23RD ST #17
4228 -075	Zone 1	OTHER	\$173.02	0.02%	1011 23RD ST #19
4228 -076			\$133.79	0.02%	
4220-0//	Zone 1	OTHER	\$155.79	0.02%	1011 23RD ST #20

	1				
4228 -080	Zone 1	OTHER	\$179.22	0.02%	1325 INDIANA ST #101
4228 -081	Zone 1	OTHER	\$159.34	0.02%	1325 INDIANA ST #102
4228 -082	Zone 1	OTHER	\$161.16	0.02%	1325 INDIANA ST #103
4228 -083	Zone 1	OTHER	\$149.69	0.02%	1325 INDIANA ST #104
4228 -084	Zone 1	OTHER	\$127.32	0.01%	1325 INDIANA ST #105
4228 -085	Zone 1	OTHER	\$127.32	0.01%	1325 INDIANA ST #106
4228 -086	Zone 1	OTHER	\$127.32	0.01%	1325 INDIANA ST #107
4228 -087	Zone 1	OTHER	\$127.32	0.01%	1325 INDIANA ST #108
4228 -088	Zone 1	OTHER	\$127.32	0.01%	1325 INDIANA ST #109
4228 -089	Zone 1	OTHER	\$127.32	0.01%	1325 INDIANA ST #110
4228 -090	Zone 1	OTHER	\$127.32	0.01%	1325 INDIANA ST #111
4228 -091	Zone 1	OTHER	\$127.32	0.01%	1325 INDIANA ST #112
4228 -092	Zone 1	OTHER	\$127.32	0.01%	1325 INDIANA ST #113
4228 -093	Zone 1	OTHER	\$127.32	0.01%	1325 INDIANA ST #114
4228 -094	Zone 1	OTHER	\$111.98	0.01%	1325 INDIANA ST #115
4228 -095	Zone 1	OTHER	\$127.66	0.01%	1325 INDIANA ST #116
4228 -096	Zone 1	OTHER	\$103.81	0.01%	1325 INDIANA ST #17
4228 -097	Zone 1	OTHER	\$98.81	0.01%	1325 INDIANA ST #202
4228 -098	Zone 1	OTHER	\$98.24	0.01%	1325 INDIANA ST #203
4228 -099	Zone 1	OTHER	\$90.52	0.01%	1325 INDIANA ST #204
4228 -100	Zone 1	OTHER	\$107.33	0.01%	1325 INDIANA ST #21
4228 -101	Zone 1	OTHER	\$107.33	0.01%	1325 INDIANA ST #22
4228 -102	Zone 1	OTHER	\$107.33	0.01%	1325 INDIANA ST #207
4228 -103	Zone 1	OTHER	\$107.33	0.01%	1325 INDIANA ST #24
4228 -104	Zone 1	OTHER	\$107.33	0.01%	1325 INDIANA ST #25
4228 -105	Zone 1	OTHER	\$107.33	0.01%	1325 INDIANA ST #26
4228 -106	Zone 1	OTHER	\$107.33	0.01%	1325 INDIANA ST #211
4228 -107	Zone 1	OTHER	\$107.33	0.01%	1325 INDIANA ST #212
4228 -108	Zone 1	OTHER	\$107.33	0.01%	1325 INDIANA ST #213
4228 -109	Zone 1	OTHER	\$107.33	0.01%	1325 INDIANA ST #214
4228 -110	Zone 1	OTHER	\$91.99	0.01%	1325 INDIANA ST #215
4228 -111	Zone 1	OTHER	\$107.67	0.01%	1325 INDIANA ST #216
4228 -112	Zone 1	OTHER	\$102.90	0.01%	1325 INDIANA ST #301
4228 -113	Zone 1	OTHER	\$90.86	0.01%	1325 INDIANA ST #34
4228 -114	Zone 1	OTHER	\$107.10	0.01%	1325 INDIANA ST #35
4228 -115	Zone 1	OTHER	\$91.99	0.01%	1325 INDIANA ST #36
4228 -116	Zone 1	OTHER	\$107.10	0.01%	1325 INDIANA ST #305
4228 -117	Zone 1	OTHER	\$107.10	0.01%	1325 INDIANA ST #306
4228 -118	Zone 1	OTHER	\$107.10	0.01%	1325 INDIANA ST #307
4228 -119	Zone 1	OTHER	\$107.10	0.01%	1325 INDIANA ST #308
4228 -120	Zone 1	OTHER	\$107.10	0.01%	1325 INDIANA ST #309
4228 -121	Zone 1	OTHER	\$107.10	0.01%	1325 INDIANA ST #310
4228 -121	Zone 1	OTHER	\$107.10	0.01%	1325 INDIANA ST #310
4228 -122	Zone 1	OTHER	\$107.10	0.01%	1325 INDIANA ST #43
4228 -123	Zone 1	OTHER	\$107.10	0.01%	1325 INDIANA ST #45
4228 -124	Zone 1	OTHER	\$107.10	0.01%	1325 INDIANA ST #45
4228 -125	Zone 1	OTHER	\$91.99	0.01%	1325 INDIANA ST #47
4228 -120	Zone 1	OTHER	\$107.10	0.01%	1325 INDIANA ST #47
4228 -127	Zone 1	OTHER	\$103.35	0.01%	1310 MINNESOTA ST #1
4228 -128	Zone 1	OTHER	\$103.53	0.01%	1310 MINNESOTA ST #103
4228 -129	Zone 1	OTHER	\$124.93	0.01%	1310 MINNESOTA ST #3
4228 -131	Zone 1	OTHER	\$105.06	0.01%	1310 MINNESOTA ST #4
4228 -131			\$103.06	0.01%	
4220 -132	Zone 1	OTHER	\$101.88	0.01%	1310 MINNESOTA ST #5

	1	1			
4228 -133	Zone 1	OTHER	\$96.20	0.01%	1310 MINNESOTA ST #106
4228 -134	Zone 1	OTHER	\$104.94	0.01%	1310 MINNESOTA ST #7
4228 -135	Zone 1	OTHER	\$126.07	0.01%	1310 MINNESOTA ST #8
4228 -136	Zone 1	OTHER	\$103.81	0.01%	1310 MINNESOTA ST #9
4228 -137	Zone 1	OTHER	\$104.83	0.01%	1310 MINNESOTA ST #110
4228 -138	Zone 1	OTHER	\$104.37	0.01%	1310 MINNESOTA ST #201
4228 -139	Zone 1	OTHER	\$102.44	0.01%	1310 MINNESOTA ST #203
4228 -140	Zone 1	OTHER	\$93.70	0.01%	1310 MINNESOTA ST #13
4228 -141	Zone 1	OTHER	\$105.85	0.01%	1310 MINNESOTA ST #14
4228 -142	Zone 1	OTHER	\$105.17	0.01%	1310 MINNESOTA ST #205
4228 -143	Zone 1	OTHER	\$99.60	0.01%	1310 MINNESOTA ST #206
4228 -144	Zone 1	OTHER	\$105.85	0.01%	1310 MINNESOTA ST #17
4228 -145	Zone 1	OTHER	\$93.70	0.01%	1310 MINNESOTA ST #209
4228 -146	Zone 1	OTHER	\$103.69	0.01%	1310 MINNESOTA ST #19
4228 -147	Zone 1	OTHER	\$100.06	0.01%	1310 MINNESOTA ST #210
4228 -148	Zone 1	OTHER	\$102.44	0.01%	1310 MINNESOTA ST #21
4228 -149	Zone 1	OTHER	\$102.44	0.01%	1310 MINNESOTA ST #22
4228 -150	Zone 1	OTHER	\$93.70	0.01%	1310 MINNESOTA ST #23
4228 -151	Zone 1	OTHER	\$107.78	0.01%	1310 MINNESOTA ST #24
4228 -152	Zone 1	OTHER	\$105.40	0.01%	1310 MINNESOTA ST #25
4228 -153	Zone 1	OTHER	\$99.26	0.01%	1310 MINNESOTA ST #26
4228 -154	Zone 1	OTHER	\$108.80	0.01%	1310 MINNESOTA ST #307
4228 -155	Zone 1	OTHER	\$93.70	0.01%	1310 MINNESOTA ST #28
4228 -156	Zone 1	OTHER	\$106.99	0.01%	1310 MINNESOTA ST #308
4228 -157	Zone 1	OTHER	\$105.74	0.01%	1310 MINNESOTA ST #310
4228 -160	Zone 1	OTHER	\$1,044.42	0.12%	1258 MINNESOTA ST
4228 -161	Zone 1	OTHER	\$142.31	0.02%	1265 INDIANA ST
4228 -162	Zone 1	OTHER	\$110.28	0.01%	1285 INDIANA ST
4228 -163	Zone 1	OTHER	\$154.46	0.02%	1275 INDIANA ST #101
4228 -164	Zone 1	OTHER	\$125.84	0.01%	1275 INDIANA ST #101
4228 -165	Zone 1	OTHER	\$124.25	0.01%	1275 INDIANA ST #102
4228 -166	Zone 1	OTHER	\$90.52	0.01%	1275 INDIANA ST #103
4228 -167	Zone 1	OTHER	\$147.65	0.01%	1275 INDIANA ST #104
4228 -167	Zone 1	OTHER	\$136.63	0.02%	1275 INDIANA ST #105
4228 -169	Zone 1	OTHER	\$186.49	0.02%	1260 MINNESOTA ST #101
4228 -109	Zone 1	OTHER	\$127.32	0.01%	1260 MINNESOTA ST #101
4228 -170	Zone 1	OTHER	\$166.61	0.01%	1260 MINNESOTA ST #102
		OTHER	\$129.70	0.01%	
4228 -172 4228 -173	Zone 1 Zone 1	OTHER	\$123.70	0.01%	1260 MINNESOTA ST #104 1260 MINNESOTA ST #105
			·		
4228 -174 4228 -175	Zone 1	OTHER OTHER	\$149.46 \$129.02	0.02% 0.01%	1275 INDIANA ST #201
4228 -175	Zone 1		\$129.02	0.01%	1275 INDIANA ST #202
	Zone 1	OTHER	\$138.90		1275 INDIANA ST #203
4228 -177	Zone 1	OTHER		0.01%	1275 INDIANA ST #204
4228 -178	Zone 1	OTHER	\$142.65	0.02%	1275 INDIANA ST #205
4228 -179	Zone 1	OTHER	\$138.67	0.02%	1275 INDIANA ST #206
4228 -180	Zone 1	OTHER	\$186.15	0.02%	1260 MINNESOTA ST #201
4228 -181	Zone 1	OTHER	\$127.32	0.01%	1260 MINNESOTA ST #202
4228 -182	Zone 1	OTHER	\$181.72	0.02%	1260 MINNESOTA ST #203
4228 -183	Zone 1	OTHER	\$129.70	0.01%	1260 MINNESOTA ST #204
4228 -184	Zone 1	OTHER	\$182.97	0.02%	1260 MINNESOTA ST #205
4228 -185	Zone 1	OTHER	\$149.46	0.02%	1275 INDIANA ST #301
4228 -186	Zone 1	OTHER	\$129.13	0.01%	1275 INDIANA ST #302
4228 -187	Zone 1	OTHER	\$139.13	0.02%	1275 INDIANA ST #303

4228 -188	Zone 1	OTHER	\$124.25	0.01%	1275 INDIANA ST #304
4228 -189	Zone 1	OTHER	\$143.10	0.02%	1275 INDIANA ST #305
4228 -190	Zone 1	OTHER	\$138.90	0.02%	1275 INDIANA ST #306
4228 -191	Zone 1	OTHER	\$186.03	0.02%	1260 MINNESOTA ST #301
4228 -192	Zone 1	OTHER	\$127.32	0.01%	1260 MINNESOTA ST #302
4228 -193	Zone 1	OTHER	\$181.72	0.02%	1260 MINNESOTA ST #303
4228 -194	Zone 1	OTHER	\$129.70	0.01%	1260 MINNESOTA ST #304
4228 -195	Zone 1	OTHER	\$182.85	0.02%	1260 MINNESOTA ST #305
4228 -196	Zone 1	OTHER	\$194.21	0.02%	1275 INDIANA ST #401
4228 -197	Zone 1	OTHER	\$75.75	0.01%	1275 INDIANA ST #402
4228 -198	Zone 1	OTHER	\$124.48	0.01%	1275 MINNESOTA ST #403
4228 -199	Zone 1	OTHER	\$121.41	0.01%	1275 INDIANA ST #404
4228 -200	Zone 1	OTHER	\$137.99	0.02%	1275 INDIANA ST #405
4228 -201	Zone 1	OTHER	\$136.40	0.02%	1275 INDIANA ST #406
4228 -202	Zone 1	OTHER	\$906.66	0.10%	1278 MINNESOTA ST
4228 -203	Zone 1	OTHER	\$120.16	0.01%	1295 INDIANA ST
4228 -204	Zone 1	OTHER	\$80.75	0.01%	1305 INDIANA ST
4228 -205	Zone 1	OTHER	\$170.59	0.02%	1301 INDIANA ST #101
4228 -206	Zone 1	OTHER	\$156.96	0.02%	1301 INDIANA ST #102
4228 -207	Zone 1	OTHER	\$177.17	0.02%	1301 INDIANA ST #103
4228 -208	Zone 1	OTHER	\$165.93	0.02%	1301 INDIANA ST #104
4228 -209	Zone 1	OTHER	\$129.59	0.01%	1280 MINNESOTA ST #101
4228 -210	Zone 1	OTHER	\$122.66	0.01%	1280 MINNESOTA ST #102
4228 -211	Zone 1	OTHER	\$126.63	0.01%	1280 MINNESOTA ST #103
4228 -212	Zone 1	OTHER	\$129.25	0.01%	1280 MINNESOTA ST #104
4228 -213	Zone 1	OTHER	\$176.49	0.02%	1280 MINNESOTA ST #105
4228 -214	Zone 1	OTHER	\$178.76	0.02%	1301 INDIANA ST #201
4228 -215	Zone 1	OTHER	\$155.94	0.02%	1301 INDIANA ST #201
4228 -216	Zone 1	OTHER	\$179.33	0.02%	1301 INDIANA ST #202
4228 -217	Zone 1	OTHER	\$164.57	0.02%	1301 INDIANA ST #204
4228 -217	Zone 1	OTHER	\$145.83	0.02%	1280 MINNESOTA ST #201
4228 -218	Zone 1	OTHER	\$123.91	0.01%	1280 MINNESOTA ST #201
4228 -219	Zone 1	OTHER	\$125.27	0.01%	1280 MINNESOTA ST #202
4228 -220	Zone 1	OTHER	\$130.72	0.01%	1280 MINNESOTA ST #204
4228 -221			\$130.72	0.01%	
	Zone 1	OTHER			1280 MINNESOTA ST #205 1301 INDIANA ST #301
4228 -223	Zone 1	OTHER	\$178.76	0.02%	
4228 -224	Zone 1	OTHER	\$156.05	0.02%	1301 INDIANA ST 302
4228 -225	Zone 1	OTHER	\$178.88	0.02%	1301 INDIANA ST 303
4228 -226	Zone 1	OTHER	\$164.34	0.02%	1301 INDIANA ST #304
4228 -227	Zone 1	OTHER	\$144.12	0.02%	1280 MINNESOTA ST #301
4228 -228	Zone 1	OTHER	\$122.77	0.01%	1280 MINNESOTA ST #302
4228 -229	Zone 1	OTHER	\$132.88	0.02%	1280 MINNESOTA ST #303
4228 -230	Zone 1	OTHER	\$129.93	0.01%	1280 MINNESOTA ST #304
4228 -231	Zone 1	OTHER	\$180.47	0.02%	1280 MINNESOTA ST #305
4228 -232	Zone 1	OTHER	\$154.46	0.02%	1301 INDIANA ST #401
4228 -233	Zone 1	OTHER	\$111.19	0.01%	1301 INDIANA ST #402
4228 -234	Zone 1	OTHER	\$82.57	0.01%	1301 INDIANA ST #403
4228 -235	Zone 1	OTHER	\$167.63	0.02%	1301 INDIANA ST #404
4228 -236	Zone 1	OTHER	\$166.16	0.02%	1301 INDIANA ST #405
4229 -002	Zone 1	IND	\$2,271.47	0.26%	1225 MINNESOTA ST
4229 -003	Zone 1	IND	\$1,448.06	0.16%	1237 MINNESOTA ST
4229 -004	Zone 1	OTHER	\$3,920.44	0.44%	1275 MINNESOTA ST
4230 -001	Zone 1	VACANT	\$9,085.54	1.03%	2700 3RD ST

4231 -002	Zone 1	OTHER	\$1,851.25	0.21%	1300 ILLINOIS ST
4231 -004	Zone 1	IND	\$283.93	0.03%	750 24TH ST
4231 -005	Zone 1	IND	\$259.80	0.03%	2797 3RD ST
4245 -001	Zone 1	OTHER	\$572.41	0.06%	2833 3RD ST
4245 -002	Zone 1	IND	\$976.73	0.11%	2895 3RD ST
4246 -001	Zone 1	IND	\$1,996.62	0.23%	1425 TENNESSEE ST
4246 -003	Zone 1	VACANT	\$2,129.50	0.24%	2890 3RD ST
4246 -004	Zone 1	IND	\$550.83	0.06%	1495 TENNESSEE ST
4247 -002	Zone 1	IND	\$1,398.15	0.16%	1000-1050 25TH ST 1050
4247 -003	Zone 1	OTHER	\$2,180.61	0.25%	1410 TENNESSEE ST
4247 -004	Zone 1	IND	\$1,135.74	0.13%	1444 TENNESSEE ST
4290-008	Zone 1	VACANT	\$505.06	0.06%	
4290-010	Zone 1	IND	\$68.14	0.01%	
4290-011	Zone 1	IND	\$528.12	0.06%	
4290-012	Zone 1	IND	\$479.34	0.05%	
4290-015	Zone 1	IND	\$221.47	0.03%	
4290-016	Zone 1	IND	\$379.34	0.04%	
4290-017	Zone 1	IND	\$113.29	0.01%	
4290-018	Zone 1	GREEN	\$3,453.32	0.39%	
4291 -015	Zone 1	VACANT	\$4,348.62	0.49%	1111 PENNSYLVANIA AVE
4292 -012	Zone 1	IND	\$283.99	0.03%	1201 25TH ST
4293 -006	Zone 1	IND	\$702.91	0.08%	1405 INDIANA ST
4293 -012	Zone 1	IND	\$139.13	0.02%	1440 MINNESOTA ST
4293 -012	Zone 1	IND	\$286.89	0.02%	1496 MINNESOTA ST
4293 -013	Zone 1	OTHER	\$578.43	0.03%	
4293 -014	Zone 1	IND	\$378.43	0.07%	1050 26TH ST
4293 -015			\$428.74	0.04%	1090 26TH ST
	Zone 1	IND IND			1475 INDIANA ST
4293 -018	Zone 1		\$1,847.61	0.21%	1400 MINNESOTA ST
4293 -019	Zone 1	OTHER	\$163.32	0.02%	1415 INDIANA ST #101
4293 -020	Zone 1	OTHER	\$101.08	0.01%	1415 INDIANA ST #102
4293 -021	Zone 1	OTHER	\$244.98	0.03%	1415 INDIANA ST #103
4293 -022	Zone 1	OTHER	\$160.03	0.02%	1415 INDIANA ST #104
4293 -023	Zone 1	OTHER	\$162.30	0.02%	1415 INDIANA ST #105
4293 -024	Zone 1	OTHER	\$169.00	0.02%	1415 INDIANA ST #106
4293 -025	Zone 1	OTHER	\$159.34	0.02%	1415 INDIANA ST #201
4293 -026	Zone 1	OTHER	\$165.70	0.02%	1415 INDIANA ST #202
4293 -027	Zone 1	OTHER	\$171.16	0.02%	1415 INDIANA ST #203
4293 -028	Zone 1	OTHER	\$173.88	0.02%	1415 INDIANA ST #204
4293 -029	Zone 1	OTHER	\$164.80	0.02%	1415 INDIANA ST #205
4293 -030	Zone 1	OTHER	\$172.52	0.02%	1415 INDIANA ST #206
4293 -031	Zone 1	OTHER	\$173.09	0.02%	1415 INDIANA ST #301
4293 -032	Zone 1	OTHER	\$165.70	0.02%	1415 INDIANA ST #302
4293 -033	Zone 1	OTHER	\$171.16	0.02%	1415 INDIANA ST #303
4293 -034	Zone 1	OTHER	\$173.88	0.02%	1415 INDIANA ST #304
4293 -035	Zone 1	OTHER	\$164.80	0.02%	1415 INDIANA ST #305
4293 -036	Zone 1	OTHER	\$172.52	0.02%	1415 INDIANA ST #306
4294 -003	Zone 1	OTHER	\$1,885.32	0.21%	1001-1061 25TH ST 1061
4294 -012	Zone 1	IND	\$681.44	0.08%	1500 TENNESSEE ST
4294 -013	Zone 1	IND	\$399.15	0.05%	1520 TENNESSEE ST
4294 -014	Zone 1	IND	\$241.12	0.03%	1550 TENNESSEE ST
4294 -015	Zone 1	IND	\$274.62	0.03%	1580 TENNESSEE ST
4294 -016	Zone 1	IND	\$347.59	0.04%	1425 MINNESOTA ST
4294 -017	Zone 1	OTHER	\$1,625.81	0.18%	1407-1411 MINNESOTA ST 1411

4295 -016 Z 4296 -005 Z 4296 -010 Z 4296 -015 Z 4296 -016 Z 4296 -017 Z 4314 -001A Z 4315 -008 Z 4315 -001 Z	Zone 1	OTHER OTHER VACANT VACANT OTHER IND VACANT IND	\$2,040.01 \$13,528.65 \$5,796.68 \$675.65 \$431.58 \$264.40	0.23% 1.53% 0.66% 0.08% 0.05%	901-971 25TH ST 971 2930 3RD ST 2955 3RD ST 2901 3RD ST 801 25TH ST
4296 -005 Z 4296 -010 Z 4296 -015 Z 4296 -016 Z 4296 -017 Z 4314 -001A Z 4315 -008 Z 4315 -013 Z 4316 -001 Z	Zone 1	VACANT VACANT OTHER IND VACANT	\$5,796.68 \$675.65 \$431.58 \$264.40	0.66% 0.08% 0.05%	2955 3RD ST 2901 3RD ST
4296 -010 Z 4296 -015 Z 4296 -016 Z 4296 -017 Z 4314 -001A Z 4315 -008 Z 4315 -013 Z 4316 -001 Z	Zone 1	VACANT OTHER IND VACANT	\$675.65 \$431.58 \$264.40	0.08% 0.05%	2901 3RD ST
4296 -015 Z 4296 -016 Z 4296 -017 Z 4314 -001A Z 4315 -008 Z 4315 -013 Z 4316 -001 Z	Zone 1 Zone 1 Zone 1 Zone 1 Zone 1	OTHER IND VACANT	\$431.58 \$264.40	0.05%	
4296 -016 Z 4296 -017 Z 4314 -001A Z 4315 -008 Z 4315 -013 Z 4316 -001 Z	Zone 1 Zone 1 Zone 1 Zone 1	IND VACANT	\$264.40		801 25TH ST
4296 -017 Z 4314 -001A Z 4315 -008 Z 4315 -013 Z 4316 -001 Z	Zone 1 Zone 1 Zone 1	VACANT			
4314 -001A Z 4315 -008 Z 4315 -013 Z 4316 -001 Z	Zone 1 Zone 1		¢100 €1	0.03%	2945 3RD ST
4315 -008 Z 4315 -013 Z 4316 -001 Z	Zone 1	IND	\$403.64	0.05%	851 25TH ST
4315 -013 Z 4316 -001 Z			\$2,657.62	0.30%	3003-3095 3RD ST 3095
4316 -001 Z	Zone 1	IND	\$12,748.74	1.45%	3000 3RD ST
		IND	\$630.22	0.07%	3000 3RD ST
1	Zone 1	IND	\$2,826.50	0.32%	1600-1680 TENNESSEE ST 1680
4316 -002 Z	Zone 1	IND	\$1,828.08	0.21%	1100 CESAR CHAVEZ ST
4317 -012 Z	Zone 1	VACANT	\$567.87	0.06%	1501 INDIANA ST
4317 -015 Z	Zone 1	IND	\$419.09	0.05%	1051 26TH ST
4317 -017 Z	Zone 1	IND	\$2,908.56	0.33%	1575 INDIANA ST
4317 -018 Z	Zone 1	IND	\$987.64	0.11%	1595 INDIANA ST
4318 -011 Z	Zone 1	IND	\$1,281.79	0.15%	1500 INDIANA ST
	Zone 1	IND	\$1,281.79	0.15%	1500 INDIANA ST
	Zone 1	OTHER	\$1,804.46	0.20%	1500 INDIANA ST
	Zone 1	OTHER	\$150.94	0.02%	1568 INDIANA ST #1
	Zone 1	OTHER	\$150.14	0.02%	1568 INDIANA ST #2
	Zone 1	OTHER	\$164.45	0.02%	1568 INDIANA ST #3
	Zone 1	OTHER	\$165.36	0.02%	1568 INDIANA ST #4
	Zone 1	OTHER	\$136.97	0.02%	1568 INDIANA ST #5
	Zone 1	OTHER	\$136.06	0.02%	1568 INDIANA ST #6
		OTHER	\$136.97	0.02%	1568 INDIANA ST #7
	Zone 1	OTHER	\$137.54	0.02%	1568 INDIANA ST #8
	Zone 1				
	Zone 1	OTHER	\$129.13	0.01%	1588 INDIANA ST #1
	Zone 1	OTHER	\$143.44	0.02%	1588 INDIANA ST #2
	Zone 1	OTHER	\$144.35	0.02%	1588 INDIANA ST #3
	Zone 1	OTHER	\$141.85	0.02%	1588 INDIANA ST #4
	Zone 1	OTHER	\$85.63	0.01%	1588 INDIANA ST #5
H	Zone 1	OTHER	\$111.07	0.01%	1588 INDIANA ST #6
	Zone 1	OTHER	\$111.76	0.01%	1588 INDIANA ST #7
H	Zone 1	OTHER	\$105.85	0.01%	1588 INDIANA ST #8
4318 -038 Z	Zone 1	OTHER	\$105.40	0.01%	1588 INDIANA ST #9
	Zone 1	OTHER	\$105.62	0.01%	1588 INDIANA ST #10
	Zone 1	OTHER	\$85.63	0.01%	1588 INDIANA ST #11
4318 -041 Z	Zone 1	OTHER	\$111.98	0.01%	1588 INDIANA ST #12
4318 -042 Z	Zone 1	OTHER	\$129.59	0.01%	1578 INDIANA ST #1
4318 -043 Z	Zone 1	OTHER	\$129.59	0.01%	1578 INDIANA ST #2
4318 -044 Z	Zone 1	OTHER	\$116.53	0.01%	1578 INDIANA ST #3
4318 -045 Z	Zone 1	OTHER	\$141.29	0.02%	1578 INDIANA ST #4
4318 -046 Z	Zone 1	OTHER	\$140.49	0.02%	1578 INDIANA ST #5
4318 -047 Z	Zone 1	OTHER	\$140.94	0.02%	1578 INDIANA ST #6
4318 -048 Z	Zone 1	OTHER	\$109.26	0.01%	1578 INDIANA ST #7
4318 -049 Z	Zone 1	OTHER	\$142.42	0.02%	1578 INDIANA ST #8
4318 -050 Z	Zone 1	OTHER	\$141.17	0.02%	1578 INDIANA ST #9
4318 -051 Z	Zone 1	OTHER	\$134.47	0.02%	1578 INDIANA ST #10
	Zone 1	OTHER	\$109.26	0.01%	1578 INDIANA ST #11
	Zone 1	OTHER	\$129.59	0.01%	1578 INDIANA ST #12
		Total Private Parcels	\$750,532.25	85.08%	
		Total Publicly-Owned Parcels	\$131,653.95	14.92%	

	4000 400 00	400 000/	
I I Total All Parcels	\$882 186.20	100.00%	

Dogpatch & NW Potrero Hill Green Benefit District Engineer's Report

San Francisco, California October 2024

Prepared by:
Kristin Lowell Inc.

Prepared pursuant to:

Article XIIID of the California State Constitution and the State of California Property and Business Improvement District Law of 1994 as augmented by Article 15A of the San Francisco Business and Tax Regulations Code to authorize a Green Benefits District

Table of Contents

ENGINEER'S STA	ATEMENT	1
ENGINEER'S RE	PORT:	
SECTION A:	Legislative and Judicial Review	2
SECTION B:	Improvements and Activities	4
SECTION C:	Benefitting Parcels	5
SECTION D:	Proportional Benefits	9
SECTION E:	Special and General Benefits	12
SECTION F:	Cost Estimate	17
SECTION G:	Apportionment Method	18
SECTION H:	Assessment Roll	23

ENGINEER'S STATEMENT

This Report is prepared pursuant to Article XIIID of the California State Constitution (Proposition 218) and the State of California Property and Business Improvement District Law of 1994 as augmented by Article 15A of the San Francisco Business and Tax Regulations Code.

The Dogpatch & Northwest Potrero Hill Green Benefits District ("GBD") will provide activities either currently not provided or that are above and beyond what the City of San Francisco provides. Every individual assessed parcel within the GBD receives special benefit from the activities identified under <u>Section B</u> of this Report. Only the individual assessed parcels within the GBD receive the special benefit of these proposed activities; parcels contiguous to and outside the GBD and the public at large may receive a general benefit, as outlined in <u>Section E</u>. The cost to provide general benefits, if any, will be funded from sources other than special assessments.

The duration of the renewed GBD is fifteen (15) years, commencing January 2025 and ending December 31, 2040. An estimated budget for the GBD improvements and activities is set forth in Section D. By vote of the GBD Board of Directors (the "Board"), the budget may be increased to continue the intended level of programs and services, up to a maximum of 7% per year. Funding for the GBD improvements and activities will be derived from a property-based assessment of each specially benefitted parcel in the GBD in proportion to the benefit received. A detailed description of the methodology for determining the proportional special benefit each individual assessable parcel receives from the activities and the assessment for each parcel is set forth in Section F.

I hereby certify to the best of my professional knowledge that each of the identified assessable parcels located within the GBD will receive a special benefit over and above the benefits conferred to those parcels outside of the GBD boundary and to the public at large and that the amount of the proposed special assessment is proportional to, and no greater than the special benefits received.



Respectfully submitted,

Terrance E. Lowell, P.E.

SECTION A: LEGISLATIVE AND JUDICIAL REVIEW

Property and Business Improvement District Law of 1994

The State Law as augmented by Article 15A of the San Francisco Business and Tax Regulations Code ("Article 15A")¹ is the legislation that authorizes the City to levy assessments upon the real property for the purposes of providing improvements and activities that specially benefit each individual assessed parcel in the GBD. The purpose of the GBD is to improve the neighborhood open spaces, parks, gardens and sidewalks; create an ecologically sustainable environment; and engage the community in neighborhood-based innovation and accountability. In order to meet these goals, the GBD will fund activities and improvements to Public Realm areas (see Section I: Glossary of Terms for definitions of capitalized terms). Unlike other assessment districts that fund the construction of public capital improvements or maintenance thereof, GBDs provide activities and improvements that provide special benefit to property owners. The improvements and activities funded through the GBD are over and above those already provided by the City within the GBD's boundaries.

Specifically, the Property and Business Improvement District Law of 1994 (the "State Law") defines "Improvements" and "Activities" as follows:

"Improvement" means the acquisition, construction, installation, or maintenance of any tangible property with an estimated useful life of five years..."

"Activities" means, but is not limited to, all of the following:

- (a) Promotion of public events which benefit businesses or real property in the district.
- (b) Furnishing of music in any public place within the district.
- (c) Promotion of tourism within the district.
- (d) Marketing and economic development, including retail retention and recruitment.
- (e) Providing safety, sanitation, graffiti removal, street and sidewalk cleaning, and other municipal services supplemental to those normally provided by the municipality.
 - (f) Activities which benefit businesses and real property located in the district.²

Article 15A augments the State Law by authorizing assessment districts for the purpose of landscaping, improving and maintaining public realm areas, including parks, plazas, parklets, sidewalks, unimproved areas, landscaped areas and gardens. Such services, improvements and activities include maintaining the ecological system such as soil, geology, wildlife, vegetation and watersheds, and providing recreational improvements, such as repairing grass soccer fields, or installing new facilities, for example, playground equipment.

As of July 19, 2022, the State Law, Section 36615.5 (b), was amended to further define special benefit as it relates to the improvements and activities these districts provide. Specifically, the amendment states: "Special benefit also includes, for purposes of a property-based district, a particular and distinct benefit provided directly to each assessed parcel within the district. Merely

-

¹ Article 15A of the San Francisco Business and Tax Regulations Code: Public Realm Landscaping, Improvement and Maintenance Assessment Districts ("Green Benefit Districts"),

http://www.amlegal.com/nxt/gateway.dll?f=templates&fn=default.htm&vid=amlegal:sanfrancisco ca

² California Streets and Highways Code, Section 36606.

because parcels throughout an assessment district share the same special benefits does not make the benefits general."³

Article XIIID of the State Constitution

In 1996, California voters approved Proposition 218, codified in part as Article XIIID of the State Constitution. Among other requirements, Article XIIID changes the way local agencies enact local taxes and levy assessments on real property. It states, in relevant part, that:

- (a) An agency which proposes to levy an assessment shall identify all parcels which will have a special benefit conferred upon them and upon which an assessment will be imposed. The proportionate special benefit derived by each identified parcel shall be determined in relationship to the entirety of the capital cost of a public improvement, the maintenance and operation expenses of a public improvement, or the cost of the property related service being provided. No assessment shall be imposed on any parcel which exceeds the reasonable cost of the proportional special benefit conferred on that parcel. Only special benefits are assessable, and an agency shall separate the general benefits from the special benefits conferred on a parcel. Parcels within a district that are owned or used by any agency, the State of California or the United States shall not be exempt from assessment unless the agency can demonstrate by clear and convincing evidence that those publicly owned parcels in fact receive no special benefit.
- (b) All assessments shall be supported by a detailed engineer's report prepared by a registered professional engineer certified by the State of California.⁴

"Special benefit" means a particular and distinct benefit over and above general benefits conferred on real property located in the district or to the public at large. General enhancement of property value does not constitute "special benefit."⁵

Judicial Guidance

Since the enactment of Article XIIID, the courts have rendered opinions regarding various aspects of Article XIIID. The notable portion of a case that applies to PBIDs in particular is noted below.

"The engineer's report describes the services to be provided by the PBID [i.e. the PBID]; (1) security, (2) streetscape maintenance (e.g., street sweeping, gutter cleaning, graffiti removal), and (3) marketing, promotion, and special events. They are all services over and above those already provided by the City within the boundaries of the PBID. And they are particular and distinct benefits to be provided only to the properties within the PBID, not to the public at large—they 'affect the assessed property in a way that is particular and distinct from [their] effect on other parcels and that real property in general and the public at large do not share."

The contents of this Engineer's Report are prepared in compliance with the above noted authorizing State Law, the State Constitution, and the judicial opinion.

³ California Streets and Highways Code, Section 36615.5(b)

⁴ Section 4, Article XIIID of the State Constitution.

⁵ Section 2 (i), Article XIIID of the State Constitution.

⁶ Dahms v. Downtown Pomona Property and Business Improvement District (2009) 174 Cal.App. 4th 708, 722.

SECTION B: IMPROVEMENTS AND ACTIVITIES

The GBD formation committee collectively determined the priority for improvements and activities that the GBD will deliver. Specifically, Maintenance and Capital Improvements, Outreach and Advocacy, and Operations, all described in greater detail in Section 3 of this Management District Plan.

SECTION C: BENEFITTING PARCELS

Benefit Zones

Article XIIID of the California Constitution requires that special assessments be levied according to the special benefit each individual parcel receives from the improvements. In order to match assessments to special benefits, the levels of appropriate service delivery were determined by analyzing the current conditions of the Dogpatch & NW Potrero GBD and quantifying the amount of services that are needed to be delivered to parcels, and projecting future needs over the term of the Dogpatch & NW Potrero GBD, in order to produce a common level of service throughout the Dogpatch & NW Potrero GBD. All parcels within the Dogpatch & NW Potrero GBD will receive services and be assessed using the same assessment method and rate structure.

Zone 1

Boundary:

- Mariposa Street from Iowa Street to Illinois Street (South side only)
- Illinois Street from Mariposa Street to Cesar Chavez Street (West side only)
- Cesar Chavez Street from Illinois Street to Pennsylvania Street (North side only)
- Pennsylvania Street from Cesar Chavez Street to 22nd Street (East Side Only)
- 22nd Street from Pennsylvania to Iowa Street (North Side Only)
- lowa Street from 22nd Street to Mariposa Street (East Side Only)
- Tunnel Top Park Cesar Chavez Street (north side only) north past 25th Street to parcel 4224015; 25th Street from Pennsylvania to parcel 4224-160-162 at Texas Street traveling north to include parcel 4224-040

Zone 2

Boundaries

- 16th Street from Potrero Avenue to Kansas Street (South side only) (completely encompassing parcel 3958-006)
- Kansas Street from the northeast corner of parcel 3958-006 traveling south along the eastern perimeter of the parcel for 100 feet, then traveling west along the southern perimeter of the parcel for 100 feet, then traveling south to the southeast corner of 20th Street
- 19th Street from southeast corner of parcel 4029-022 to Potrero Avenue (North side only)
- 19th Street (South side only) from Kansas Street to Utah Street including parcel 4076-021
- Potrero Avenue from 19 Street to 16 Street (East side only)
- 20th Street (north side only) from Kansas to Utah include parcel 4076-011

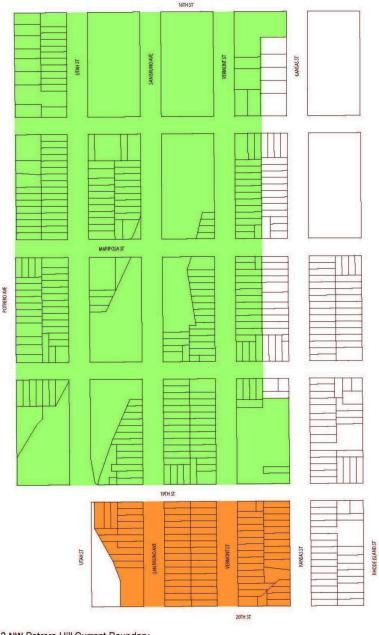
Green Benefit District

Zone 1 Dogpatch Current & Proposed Boundaries

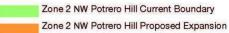


Green Benefit District

Zone 2 NW Potrero Hill Current & Proposed Boundaries







SECTION D: PROPORTIONAL BENEFITS

Methodology

Article XIIID Section 4(a) of the State Constitution states that "The proportionate special benefit derived by each identified parcel shall be determined in relationship to the entirety of the capital cost of the public improvement, the maintenance and operation expenses of a public improvement, or the cost of the property related service being provided."

Determining the proportionate special benefit among the parcels of real property within the proposed assessment district which benefit from the proposed improvements, services, and activities is the result of a four-step process:

- 1. Defining the proposed activities,
- 2. Determining which parcels specially benefit from the proposed activities,
- 3. Determining the amount of special benefit each parcel receives,
- 4. Determining the proportional special benefit a parcel receives in relation to the amount of special benefit all other parcels in the GBD receive.

Each identified parcel within the GBD will be assessed based upon each parcel's unique characteristics in relationship to all other specially benefitted parcels' characteristics. Due to the proportionate special benefits received by each parcel from the GBD services, each parcel will be assessed a rate which is commensurate with the amount of special benefits received.

Special Benefit Factors

A determination of how much each individual assessed parcel benefits from the GBD activities and improvements is related to each parcel's lot or gross building square footage. These property characteristics as well as land use type are an indication of the potential pedestrian traffic or number of park users that may be generated from each parcel. The best measure of proportional special benefit for an individual parcel is determined by a ratio of the parcel's assessable square footage to the total assessable square footage of all parcels in the GBD boundary.

Lot Square Footage or Gross Building Square Footage: In calculating assessments, Lot Square Footage is used for vacant undeveloped parcels (parcels containing no built structures) and "Greenspace Parcels" (see definition below) and Building Square Footage is used for all developed parcels. These assessment variables acknowledge the special benefits received both at the ground level and distributed throughout the buildings.

<u>Building Square Footage:</u> Defined as gross building square footage as determined by the outside measurements of a building recorded with the San Francisco Assessor's Office.

Lot Square Footage: Defined as the total amount of area within the borders of the parcel. The borders of a parcel are recorded on the Assessor's parcel maps.

Property Use Considerations

The assessment methodology provides the following treatments for various types of land uses:

- Commercial Parcels: Those parcels classified and recorded as commercial property by the Assessor. Commercial parcels are assessed at the standard rate based on building square footage. The parcels generate the highest level of pedestrian traffic and potential park users.
- Residential Parcels: Those parcels classified and recorded as residential property by the Assessor. Residential parcels are assessed at the standard rate based on building square footage. The parcels also generate the highest level of pedestrian traffic and potential park users.
- Industrial Parcels: Those parcels classified as and recorded as Industrial by the Assessor. Industrial Parcels are assessed at 50% of the standard rate based on building square footage. Industrial parcels will not benefit to the same degree as either Residential or Commercial Parcels. On average, Industrial Parcels have fifty percent (50%) or fewer occupants per square foot than either Residential or Commercial Parcels. Therefore, Industrial Parcels do not receive the same level of benefit from the GBD's services and improvements. Due to the reduced level of benefit these parcels receive, their assessment will be reduced by 50% of the standard assessment rate. If, however, any Industrial Parcel changes its use it will be subject to the assessment rate associated with the new land use.
- Greenspace Parcels: Those parcels occupied by park, landscaping, or open source amenities. Vacant publicly-owned parcels located within the GBD are currently designated as "Greenspaces" in the Management Plan because they either have a park, landscaping or open space amenities as their primary land use. Examples include Esprit Park, Woods Yard Mini-Park and many of the landscaped parcels adjacent to Interstate 280 in Dogpatch, and Fallen Bridge Park and many landscaped parcels adjacent to Interstate 101 in NW Potrero Hill. Greenspace Parcels are assessed at 25% of the standard rate based on Lot Square Footage. Greenspace Parcels will receive some direct benefit in the form of new maintenance and capital improvements funded by the GBD. However, due to the fact that these parcels do not contain any permanent buildings that contain residents, customers, or employees that benefit from the activities of the GBD, the level of benefit these parcels receive is significantly less than the level of benefits received by Residential, Commercial, or Industrial Parcels. To account for this lower benefit, Greenspace Parcels are assessed at 25% of the standard assessment.
- Limited Access Parcels: Those parcels that have no Building Square Footage and/or are used solely to access Caltrans facilities or are occupied by Interstate 280 and where pedestrian access is limited. These parcels do not contain any permanent buildings that contain residents, customers, or employees that benefit from the activities of the GBD. The level of benefit these parcels do receive is significantly less than the level of benefits that Residential, Commercial, or Industrial Parcels receive. Limited Access Parcels will receive some direct benefit of the GBD services in the form of street cleaning (which prevents debris from accumulating on vacant parcels), and graffiti abatement. Limited Access

Parcels will be assessed at 12.5% of the standard assessment to account for the direct benefits received.

New Assessments for a Change in Land Use

If any parcel within the GBD changes land use because it is developed or redeveloped during the life of the GBD, it will be subject to the assessment rate consistent with the building Square Footage and use classification assigned by the Assessor's Office as a result of the new development or redevelopment.

Benefit Units

Each one of the Special Benefit Factors and Property Uses represents the benefit units allocated to each specially benefitted parcel. The total number of assessable benefit units in the GBD are as follows:

	Benefit Units				
Benefit Zone	Building SF	Lot SF	Adjusted Weight		
Zone 1					
Commercial/Residential/Other	4,549,130	0	4,549,130.00		
Vacant	0	779,890	779,890.00		
Industrial*	2,214,399	0	1,107,199.50		
Green*	0	238,957	59,739.25		
Limited Access*	0	606,104	75,763.00		
Total Zone 1:			6,571,721.75		
Zone 2					
Commercial/Residential/Other	991,993	0	991,993.00		
Vacant	0	7,820	7,820.00		
Industrial*	301,558	0	150,779.00		
Green*	0	13,947	3,486.75		
Limited Access*	0	333,283	41,660.38		
Total Zone 2:			1,195,739.13		

^{*}Industrial parcels are weighted at 50%.

^{*}Green parcels are weighted at 25%.

*Limited Access parcels are weighted at 12.5%.

SECTION E: SPECIAL and GENERAL BENEFITS

Special Benefit Defined

State Law, Proposition 218, and judicial opinions require that assessments be levied according to the estimated special benefit each assessed parcel receives from the activities and improvements. Article XIIID Section 4(a) of the California Constitution in part states that "only special benefits are assessable".

The State Law defines special benefit as "...for purposes of a property-based district, a particular and distinct benefit over and above general benefits conferred on real property located in a district or to the public at large. Special benefit includes incidental or collateral effects that arise from the improvements, maintenance, or activities of property-based districts even if those incidental or collateral effects benefit property or persons not assessed. Special benefit excludes general enhancement of property value."⁷

As of July 19, 2022, the State Law, Section 36615.5 (b), was amended to further define special benefit as it relates to the improvements and activities these districts provide. Specifically, the amendment states: "Special benefit also includes, for purposes of a property-based district, a particular and distinct benefit provided directly to each assessed parcel within the district. Merely because parcels throughout an assessment district share the same special benefit does not make the benefits general."

Furthermore, the amendment (Section 36622(k)(3)) states: "In a property-based district, properties throughout the district may share the same special benefits. In a district with boundaries that define which parcels are to receive improvements, maintenance, or activities over and above those services provided by the city, the improvements, maintenance or activities themselves may constitute a special benefit. The city may impose assessments that are less than the proportional special benefit conferred but shall not impose assessments that exceed the reasonable costs of the proportional special benefit conferred. Because one or more parcels pay less than the special benefit conferred does not necessarily mean that other parcels are assessed more than the reasonable cost of their special benefit."

Special Benefit Analysis

In the 2014 San Francisco Infrastructure Level of Service Analysis, the San Francisco Planning Department defined one of its target Level of Service (LOS) metrics for recreation and open space as a half-mile/10-minute walk radius.⁸ As the study explains, "a stock measure of accessibility is a ten-minute walk, which is roughly equivalent to a half-mile distance." This half-mile/10-minute walk service area radius identifies those parcels that stand to benefit from the proposed GBD services, improvements, and activities for Green Spaces within the district. As such, each assessed parcel receives direct special benefits from the proposed GBD services, improvements, and activities. Every parcel's special benefit from these services, improvements, and activities is equal to or exceeds the amount of the proposed assessment.

⁷ California Streets and Highways Code, Section 36615.5(a)

⁸ AECOM. San Francisco Infrastructure Level of Service Analysis March 2014. San Francisco Planning Department, Table 7, p. 20.

In addition, each of the GBD Improvement and activities is designed to meet the goals of the GBD:

- Improve maintenance of open spaces, parks, plazas, parklets, gardens, and sidewalks (and anything within Public Realm areas)
- Build neighborhood capacity to enhance existing, and create new open spaces, parks, and gardens.
- Advocate for the delivery of CCSF's existing commitments to our neighborhood parks, Public Realm areas, and services.
- Create a more ecologically sustainable urban environment with sidewalk greening and green infrastructure projects for plant, animal, insect habitats, air quality management, and watershed management.
- Create a new model of "open-source" neighborhood-level governance, by providing state-of-the-art citizen engagement technology, and an accessible and transparent management framework.
- Actively engage the community with the use of online tools that allow citizens to track the GBD's performance and finances, participate in decision-making and fiscal management, and "crowd-source" new capital project ideas.

Each of these is designed to create a more vibrant environment that will enhance the economic benefits to each parcel and thus creating a special benefit to all assessed parcels. In addition, it will enhance the social, physical and mental health of residents and workers.

Inasmuch as all activities will be provided to each of the individual assessable parcels within the District boundary and no activities will be provided to any parcel outside of the District boundary, and whereas these activities are above and beyond what the City currently provides with its General Fund, the assessments levied are only for the special benefits received. As stated in the Management District Plan, the GBD's mission statement and purpose is to clean, enhance, expand and maintain open spaces, parks, and gardens in the Dogpatch and Northwest Potrero Hill neighborhoods; fund public activities and improvements that will provide a more clean, and environmentally-appealing neighborhood, and increase the area's economic vitality.

Maintenance and Capital Improvements

The maintenance activities are more extensive than the City's baseline level of activities and are intended to provide: care and enhancement of open space, parks, and gardens; tree care; irrigation systems management; graffiti patrol; trash and debris patrol; and an initial maintenance iumpstart.

The special benefit to the District's assessed parcels from the GBD maintaining and developing open space, parks and gardens ranges from personal life enhancement to economic investment in the neighborhood.

Some of the special benefits that well-maintained parks and greenspaces provide to residential parcels is their ability to attract and retain its residents and to improve quality of life, such as⁹:

Personal Benefits:

o Nearby destinations for recreation and exercise

⁹ Godby, Geoffrey, Graefe, Alan, and James, Stephen. 1992. *The Benefits of Local Recreation and Park Activities - A Nationwide Study of the Perceptions of the American Public*. The National Recreation and Parks Association.

- o Opportunities for entertainment (fairs, special events) and fun
- o Opportunities for learning and education (classes, organized activities)
- o Quiet, scenic places to enhance relaxation
- Social Benefits:
 - o Gathering places to interact with neighbors
 - o Participation in neighborhood events and group activities
 - o Opportunities to make new friends
 - o Socializing between children and adults
 - o Community pride and a sense of belonging
- Environmental Benefits:
 - o Open spaces with fresh air
 - o Natural areas with trees, gardens, and wildlife
 - o Green outdoor spaces to soften a dense urban setting.

In addition, parks, greenspaces, and an enhanced public realm also provide an economic special benefit to all assessed parcels because pockets of scenic open space help attract investment into the community and to commercial and residential parcels specifically. One study¹⁰ found that:

- Parks and open space create a high quality of life that attracts businesses and residents to communities.
- Corporate CEOs say that employee quality of life is the third most important factor in locating a new business.
- Small company owners say recreation, parks, and open space are the highest priority in choosing a new location for their business.
- Urban parks, gardens, and recreational open space stimulate commercial growth.
- Open space boosts local economies by attracting tourists and supporting outdoor recreation.
- Across the U.S., access to parks and open space has become a measure of community wealth – a tool for attracting businesses and residents by guaranteeing quality of life and economic health.

Other studies show that corporations and businesses acknowledge that there is a renewed emphasis on the placemaking and environment in which they are located and that it has never been more important to their image and their ability to recruit and retain a talented employee base, as presented in Richard Florida's book, *The Creative Class*. Businesses view parks as an extension of their building that offers numerous amenities to its employees. Since businesses are more in tune with their employee's well-being they are looking for business locations that will offer such amenities for its employees. The following two case studies demonstrate the economic special benefit commercial property owners receive from their buildings being adjacent to or near a park.

Bryant Park, New York – Between 1990-2002, asking rents for commercial office space near Bryant Park increased from 114% to 225% as compared to increases ranging from 41% to 73% in the surrounding submarkets. For example, the Grace Building on 42nd Street saw asking rents

¹⁰ Lerner, Steve and Poole, William, 2009. *The Economic Benefits of Parks and Open Space - How Land Conservation Helps Communities Grow Smart and Protect the Bottom Line*. Trust for Public Land. June 22.

rise more than 114% through 2002. A \$10-per-square-foot increase in rent translated to \$13 million in additional rent for the 1.3 million-square-foot building.¹¹

Shaw Park, Clayton, Missouri – Office properties in the business district fronting Shaw Park "achieve the highest lease rates in the St. Louis region, and operate at high occupancies." ¹²

Some of the additional special benefits that well-maintained Parks and Green Spaces will provide to Commercial Parcels within the GBD include the following:

- Space for employees to take lunch breaks¹³
- Space for employees to take work breaks¹⁴
- Space for employees to relax and de-stress¹⁵
- Decreased tenant turnover rates¹⁶
- Increased foot traffic

Outreach and Advocacy

The Outreach and Advocacy activities consist of services provided directly to the assessed parcels. For example, the district will highlight the special benefits that the assessed parcels are receiving through a website, social media, stakeholder communications, volunteer activities, events and activations. These activities will specially benefit each assessed parcel by encouraging an increased pedestrian activity and access to greenspaces and parks.

Operations

The Dogpatch & NW Potrero GBD requires a professional staff to properly manage programs, communicate with stakeholders, advocate with City/County departments, and provide leadership. Each parcel will specially benefit from the Dogpatch & NW Potrero GBD Administration staff that will ensure that the Dogpatch & NW Potrero GBD services are provided as detailed in this Management District Plan and will provide leadership to represent the community with one clear voice.

Special Benefit Conclusion

The fact that each GBD improvement and activity defined above will be provided to each assessed parcel is above and beyond what the city currently provides constitutes a special benefit. In addition, the GBD activities are targeted to clean, enhance, expand and maintain open spaces, parks, and gardens in the Dogpatch and Northwest Potrero Hill neighborhoods. Therefore, we conclude that each of the proposed activities provides special benefits to the assessed parcels within the district and that each parcel's assessment is in direct relationship to and no greater than its proportional special benefits received.

¹¹ Howard Kozloff. *The Payoff from Parks*. Urbanland. August 29, 2012.

¹² Matthew Wetli, Leveraging Real Estate Value with Public Open Space. White paper August 2010.

¹³ Dogpatch & Northwest Potrero Hill GBD Green Spaces Survey. 2013.

¹⁴ Ibid

¹⁵ Howard Kozloff. *The Payoff from Parks*. Urbanland. August 29, 2012.

¹⁶ Ernst & Young, LLP. 2002. *How Smart Parks Investment Pays its Way.* New Yorkers for Parks, p. 1.

General Benefit Defined

As required by the State Constitution Article XIIID Section 4(a), the general benefits of an assessment district must be quantified and separated out so that the cost of the activities that are attributed to general benefit are deducted from the cost assessed against each specially benefitted parcel. General benefits are benefits from the GBD activities and improvements that are not special in nature, are not particular and distinct and are not over and above the benefits that other parcels receive.

General Benefit Analysis

The GBD improvements and activities are designed to provide service only to those parcels that are within the district boundary. As discussed above, these activities are determined to provide special benefits only to the assessed parcels. If there is any general benefit to property located in the district or to the public at large, it is incidental to providing special benefits to the assessed parcels, as defined in the amended State Law. However, it is conceivable that there may be some general benefit that is not quantifiable, and it is judicious to allocate a portion of the budget to acknowledge this.

For the purposes of the Dogpatch-NW Portero Hill GBD, we assigned 2.0%, or \$18,003.80 of the budget to general benefit. This portion of the budget will need to be funded from sources other than the special assessments.

SECTION F: COST ESTIMATE

2026 GBD Budget

The GBD's operating budget takes into consideration:

- 1. The improvements and activities needed to provide special benefits to each individual parcel within the GBD boundary (Section B),
- 2. The parcels that specially benefit from said improvements and activities (Section C), and
- 3. The costs associated with the special and general benefits conferred (Section E).

EXPENDITURES	TOTAL BUDGET	% of Budget
Zone 1 - Dogpatch	\$761,605.75	84.61%
Zone 2 – NW Potrero Hill	\$138,584.25	15.40%
Total Expenditures	\$900,190.00	100.00%
REVENUES		
Assessment Revenues	\$882,186.20	98.00%
Other Revenues (1)	\$18,003.80	2.00%
Total Revenues	\$900,190.00	100.00%

⁽¹⁾ Other non-assessment funding to cover the cost associated with general benefit.

Budget Notations

The cost of providing programs and services may vary depending on the market cost for those programs and services. Expenditures may require adjustment up or down to continue the intended level of programs and services. The Board of Directors of the Owner's Association shall have the right to reallocate up to 10% by line item of the budget allocation within the budgeted categories. Any change will be approved by the Owners' Association Board of Directors and submitted within its annual planning report, pursuant to Section 36650 of the California Streets and Highways Code. The overall budget shall remain consistent with this Management District Plan. Each assessed parcel pays for 100% of the special benefit received based on the level of benefit received. Any annual budget surplus, including those created through cost saving measures, labor vacancies, unexpected reductions in expenses caused by one-time events or unanticipated increases to income, will be rolled into the following year's budget. The carryover funds will be applied to the same budget line item as the line item that was the source of the carryover funds. The budget will be set accordingly, within the constraints of the Management District Plan, to adjust for surpluses that are carried forward to ensure that the District is spending these funds in a timely manner and is complying with applicable State laws and City policies. The estimated budget surplus amount will be included in the Annual Planning Report each year. District funds may be used for renewal. Funds from an expired District shall be rolled over into the new District if one is established or returned to the property owners if one is not established in

accordance with Streets and Highways Code section 36671. The amount of actual prior year carryover funds, if any, from the 2025 budget will be applied to the 2026 District budget. The funds will be applied to the same budget line item in 2026 as the line item in 2025 that was the source of the carryover funds.

Bond Issuance

The District will not issue bonds.

SECTION G: APPORTIONMENT METHOD

Assessment Methodology

The proportionate special benefit derived by each identified parcel shall be determined in relationship to the entirety of the capital cost of an improvement or the cleaning and operation expenses of an improvement or the cost of the property service being provided. Due to the proportionate special benefits received by these individual parcels from the District services, these parcels will be assessed a rate which is proportionate to the amount of special benefits received.

As previously discussed above in Section D, the methodology for allocating the cost of the special benefits is allocated to Building Square Footage and Lot Square Footage as well as the property use type. The table below indicates the assessable footage for each.

	Benefit Units				
Benefit Zone	Building SF	Lot SF	Adjusted Weight		
Zone 1					
Commercial/Residential/Other	4,549,130	0	4,549,130.00		
Vacant	0	779,890	779,890.00		
Industrial*	2,214,399	0	1,107,199.50		
Green*	0	238,957	59,739.25.25		
Limited Access*	0	606,104	75,763.00		
Total Zone 1:			6,571,721.75		
Zone 2					
Commercial/Residential/Other	991,993	0	991,993.00		
Vacant	0	7,820	7,820.00		
Industrial*	301,558	0	150,779.00		
Green*	0	13,947	3,486.75		

Limited Access*	0	333,283	41,660.38
Total Zone 2:			1,195,739.13

^{*}Industrial parcels are weighted at 50%.

Calculation of Assessments

Based on the budget allocated to each benefit zone, special benefit factors, and property use allocations, all of which are discussed above, the following table illustrates the maximum first year annual assessment per assessable benefit unit for each benefit zone. Note, assessment rates are rounded off to the fourth decimal place and a parcel's assessment may vary slightly when calculated using the assessment rates below.

Assessment Rates by Parcel Land Use	Zone 1	Zone 2
Commercial/Residential/Other (standard rate)	\$0.1136	\$0.1136
Vacant Parcels (standard rate)	\$0.1136	\$0.1136
Industrial Parcels (weighted @ 50%)	\$0.0568	\$0.0568
Green Parcels (weighted @ 25%)	\$0.0284	\$0.0284
Limited Access Parcels (weighted @ 12.5%)	\$0.0124	\$0.0124

Commercial/Residential/Other parcels assessed on building square footage Vacant parcels assessed on lot square footage Industrial parcels assessed on building square footage Green parcels assessed on lot square footage Limited Access parcels assessed on lot square footage

The Zone 1 assessment rates are determined by the following calculation:

Zone 1 Assessment Budget = \$746,373.63

Zone 1 Standard Assessment Rate (Comm/Res/Vacant) - Assessment Budget \$746,373.63 / 6,572,973 Assessable Sq Ft = \$0.1136

Zone 1 Industrial Assessment Rate-Standard Rate \$0.1136 x 0.50 = \$0.0568

Zone 1 Green Assessment Rate-Standard Rate \$0.1136 x 0.25 = \$0.0284

Zone 1 Limited Access Assessment Rate-Standard Rate \$0.1136 x 0.125 = \$0.0142

To calculate each parcel's assessment, multiply each parcel's Building Square Footage or Lot

^{*}Green parcels are weighted at 25%.

^{*}Limited Access parcels are weighted at 12.5%.

Square Footage assessable square footage by the appropriate assessment rate for that benefit zone. For example:

The assessment for a commercial/residential parcel in Zone 1 with a 10,000 square foot building is:

 $10,000 \times 0.1136 = 1,136.00$ annual parcel assessment

The assessment for a vacant parcel in Zone 1 with a 10,000 square foot lot is: $10,000 \times \$0.1136 = \$1,136.00$ annual parcel assessment

The assessment for a industrial parcel in Zone 1 with a 10,000 square foot building is: $10,000 \times \$0.0568 = \568.00 annual parcel assessment

The assessment for a green parcel in Zone 1 with a 10,000 square foot lot is: $10,000 \times \$0.0284 = \284.00 annual parcel assessment

The assessment for a limited access parcel in Zone 1 with a 10,000 square foot lot is: $10,000 \times \$0.0124 = \124.00 annual parcel assessment

The Zone 2 assessment rates are determined by the following calculation:

Zone 2 Assessment Budget = \$135,812.57

Zone 2 Standard Assessment Rate (Comm/Res/Vacant) - Assessment Budget \$135,812.57 / 1,195,739.13 Assessable Sq Ft = \$0.1136

Zone 2 Industrial Assessment Rate-Standard Rate \$0.1136 x 0.50 = \$0.568

Zone 2 Green Assessment Rate-Standard Rate \$0.1136 x 0.25 = \$0.284

Zone 2 Limited Access Assessment Rate-Standard Rate \$0.1136 x 0.125 = \$0.0142

To calculate each parcel's assessment, multiply each parcel's Building Square Footage or Lot Square Footage assessable square footage by the appropriate assessment rate for that benefit zone. For example:

The assessment for a commercial/residential parcel in Zone 2 with a 10,000 square foot building is:

 $10,000 \times \$0.1136 = \$1,136.00$ annual parcel assessment

The assessment for a vacant parcel in Zone 2 with a 10,000 square foot lot is: $10,000 \times \$0.1136 = \$1,136.00$ annual parcel assessment

The assessment for a industrial parcel in Zone 2 with a 10,000 square foot building is: $10,000 \times 0.0568 = 568.00$ annual parcel assessment

The assessment for a green parcel in Zone 2 with a 10,000 square foot lot is: $10,000 \times \$0.0284 = \284.00 annual parcel assessment

The assessment for a limited access parcel in Zone 2 with a 10,000 square foot lot is: $10,000 \times \$0.0124 = \124.00 annual parcel assessment

Government Assessments

The Dogpatch-Northwest Potrero Hill GBD will provide all the improvements and activities to the City and County of San Francisco or any other government-owned parcels within the GBD boundary. All publicly-owned parcels will pay their proportional share of costs based on the special benefits conferred to those individual parcels. Public owned parcels will receive special benefit in the form of potential increased use of the public facilities, increased attraction and retention of employees, which directly relates to fulfilling their public service mission. Article XIII D of the California Constitution was added in November of 1996 to provide for these assessments. It specifically states in Section 4(a) that "Parcels within a district that are owned or used by any agency...shall not be exempt from assessment unless the agency can demonstrate by clear and convincing evidence that those publicly owned parcels in fact receive no special benefit."

Maximum Annual Assessment Adjustments

The cost of providing programs and services may vary depending on the change in market cost for those programs and services. Expenditures may require an annual adjustment up or down to continue the intended level of programs and services. Annual assessment increases will not exceed 7% per year. Increases will be determined by the GBD Board of Directors. Assessments will vary between 0% and 7% in any given year. Any annual budget surplus, including those created through cost saving measures, labor vacancies, unexpected reductions in expenses caused by one-time events or unanticipated increases to income, will be rolled into the following year's budget, including surpluses from the prior year's budget. The budget will be set accordingly, within the constraints of the Management District Plan, to adjust for surpluses that are carried forward to ensure that the District is spending these funds in a timely manner and is complying with applicable State laws and City policies. The estimated budget surplus amount will be included in the annual report each year and submitted to the City within its annual planning report, pursuant to Section 36650 of the California Streets and Highways Code.

Zone 1	2026	2027	2028	2029	2030
Parcel Land Use:					
Commercial/Residential/Other (Standard Rate)	\$0.1136	\$0.1215	\$0.1300	\$0.1391	\$0.1488
Vacant (Standard Rate)	\$0.1136	\$0.1215	\$0.1300	\$0.1391	\$0.1488
Industrial (weighted @ 50%)	\$0.0568	\$0.0608	\$0.0650	\$0.0696	\$0.0744
Green (weighted @ 25%)	\$0.0284	\$0.0304	\$0.0325	\$0.0348	\$0.0372
Limited Access (weighted @ 12.5%)	\$0.0142	\$0.0152	\$0.0163	\$0.0174	\$0.0186
Zone 2	2026	2027	2028	2029	2030
Parcel Land Use:					
Commercial/Residential/Other (Standard Rate)	\$0.1136	\$0.1215	\$0.1300	\$0.1391	\$0.1489
Vacant (Standard Rate)	\$0.1136	\$0.1215	\$0.1300	\$0.1391	\$0.1489
Industrial (weighted @ 50%)	\$0.0568	\$0.0608	\$0.0650	\$0.0696	\$0.0744
Green (weighted @ 25%)	\$0.0284	\$0.0304	\$0.0325	\$0.0348	\$0.0372
Limited Access (weighted @ 12.5%)	\$0.0142	\$0.0152	\$0.0163	\$0.0174	\$0.0186
Zone 1	2031	2032	2033	2034	2035
Parcel Land Use:					
Commercial/Residential/Other (Standard Rate)	\$0.1593	\$0.1704	\$0.1823	\$0.1951	\$0.2088
Vacant (Standard Rate)	\$0.1593	\$0.1704	\$0.1823	\$0.1951	\$0.2088
Industrial (weighted @ 50%)	\$0.0796	\$0.0852	\$0.0912	\$0.0976	\$0.1044
Green (weighted @ 25%)	\$0.0398	\$0.0426	\$0.0456	\$0.0488	\$0.0522
Limited Access (weighted @ 12.5%)	\$0.0199	\$0.0213	\$0.0228	\$0.0244	\$0.0261
Zone 2	2031	2032	2033	2034	2035
Parcel Land Use:					
Commercial/Residential/Other (Standard Rate)	\$0.1593	\$0.1705	\$0.1824	\$0.1952	\$0.2088
Vacant (Standard Rate)	\$0.1593	\$0.1705	\$0.1824	\$0.1952	\$0.2088
Industrial (weighted @ 50%)	\$0.0797	\$0.0852	\$0.0912	\$0.0976	\$0.1044
Green (weighted @ 25%)	\$0.0398	\$0.0426	\$0.0456	\$0.0488	\$0.0522
Limited Access (weighted @ 12.5%)	\$0.0199	\$0.0213	\$0.0228	\$0.0244	\$0.0261
	2026	2027	2020	2020	2040
Zone 1	2036	2037	2038	2039	2040
Parcel Land Use: Commercial/Residential/Other (Standard Rate)	\$0.2234	\$0.2390	\$0.2557	\$0.2736	\$0.2928
					\$0.2928
Vacant (Standard Rate)	\$0.2234 \$0.1117	\$0.2390	\$0.2557 \$0.1279	\$0.2736	
Industrial (weighted @ 50%)		\$0.1195		\$0.1368	\$0.1464
Green (weighted @ 25%)	\$0.0558	\$0.0598	\$0.0639	\$0.0684	\$0.0732

Limited Access (weighted @ 12.5%)	\$0.0279	\$0.0299	\$0.0320	\$0.0342	\$0.0366
Zone 2	2036	2037	2038	2039	2040
Parcel Land Use:					
Commercial/Residential/Other (Standard Rate)	\$0.2234	\$0.2391	\$0.2558	\$0.2737	\$0.2929
Vacant (Standard Rate)	\$0.2234	\$0.2391	\$0.2558	\$0.2737	\$0.2929
Industrial (weighted @ 50%)	\$0.1117	\$0.1195	\$0.1279	\$0.1369	\$0.1464
Green (weighted @ 25%)	\$0.0559	\$0.0598	\$0.0640	\$0.0684	\$0.0732
Limited Access (weighted @ 12.5%)	\$0.0279	\$0.0299	\$0.0320	\$0.0342	\$0.0366

SECTION H: ASSESSMENT ROLL

The total assessment amount for FY 2025/26 is apportioned to each individual assessed parcel as follows:

			l			
APN	OWNER	Zone	Land Use	25/26 Asmt	%	Site Address
3998 -005	CA DEPT OF TRANSPORTATION	Zone 1	LIMITED	\$33.63	0.00%	I-280 N OFF RAMP
3998 -008	CA DEPT OF TRANSPORTATION	Zone 1	LIMITED	\$124.79	0.01%	I-280 N OFF RAMP
3998 -009	CA DEPT OF TRANSPORTATION	Zone 1	LIMITED	\$265.08	0.03%	I-280 N OFF RAMP
3998 -013	CA DEPT OF TRANSPORTATION	Zone 1	LIMITED	\$20.30	0.00%	I-280 N OFF RAMP
4041 -002	CA DEPT OF TRANSPORTATION	Zone 1	LIMITED	\$312.28	0.04%	I-280 N OFF RAMP
4041 -003	CA DEPT OF TRANSPORTATION	Zone 1	LIMITED	\$393.42	0.04%	901-967 18TH ST 967
4062 -004	CA DEPT OF TRANSPORTATION	Zone 1	LIMITED	\$697.24	0.08%	935-999 19TH ST 999
4105 -005	CA DEPT OF TRANSPORTATION	Zone 1	LIMITED	\$380.19	0.04%	I-280 NORTHBOUND
4168 -005	CA DEPT OF TRANSPORTATION	Zone 1	LIMITED	\$111.87	0.01%	1101-1199 22ND ST 1199
4168 -006	CA DEPT OF TRANSPORTATION	Zone 1	LIMITED	\$18.41	0.00%	1101-1199 22ND ST 1199
4169 -003	CA DEPT OF TRANSPORTATION	Zone 1	LIMITED	\$24.92	0.00%	1198 23RD ST
4226 -007	CA DEPT OF TRANSPORTATION	Zone 1	LIMITED	\$186.32	0.02%	910 IOWA ST
4226 -008	CA DEPT OF TRANSPORTATION	Zone 1	LIMITED	\$339.80	0.04%	912-998 IOWA ST 998
4226 -012	CA DEPT OF TRANSPORTATION	Zone 1	LIMITED	\$20.23	0.00%	910 IOWA ST
4226 -013	CA DEPT OF TRANSPORTATION	Zone 1	LIMITED	\$6.33	0.00%	1001-1049 PENNSYLVANIA AVE 1049
4226 -015	CA DEPT OF TRANSPORTATION	Zone 1	LIMITED	\$407.80	0.05%	I-280 S OFF RAMP
4227 -008	CA DEPT OF TRANSPORTATION	Zone 1	LIMITED	\$41.11	0.00%	1280-1298 INDIANA ST 1298
4227 -009	CA DEPT OF TRANSPORTATION	Zone 1	LIMITED	\$319.84	0.04%	1065 IOWA ST
4227 -013B	CA DEPT OF TRANSPORTATION	Zone 1	LIMITED	\$109.23	0.01%	1230-1298 25TH ST 1298
4227 -015	CA DEPT OF TRANSPORTATION	Zone 1	LIMITED	\$35.42	0.00%	I-280 SOUTHBOUND
4227 -016	CA DEPT OF TRANSPORTATION	Zone 1	LIMITED	\$35.42	0.00%	1015-1017 IOWA ST 1017
4227 -017	CA DEPT OF TRANSPORTATION	Zone 1	LIMITED	\$35.42	0.00%	997-1013 IOWA ST 1013
4227 -018	CA DEPT OF TRANSPORTATION	Zone 1	LIMITED	\$39.69	0.00%	997-1013 IOWA ST 1013
4227 -019	CA DEPT OF TRANSPORTATION	Zone 1	LIMITED	\$47.30	0.01%	995-997 IOWA ST 997
4227 -020	CA DEPT OF TRANSPORTATION	Zone 1	LIMITED	\$41.11	0.00%	989-991 IOWA ST 991
4227 -021	CA DEPT OF TRANSPORTATION	Zone 1	LIMITED	\$41.11	0.00%	1017-1029 IOWA ST 1029
4227 -026	CA DEPT OF TRANSPORTATION	Zone 1	LIMITED	\$35.42	0.00%	901-949 IOWA ST 949
4227 -027	CA DEPT OF TRANSPORTATION	Zone 1	LIMITED	\$35.42	0.00%	901-949 IOWA ST 949
4227 -028	CA DEPT OF TRANSPORTATION	Zone 1	LIMITED	\$53.18	0.01%	901-949 IOWA ST 949
4227 -029	CA DEPT OF TRANSPORTATION	Zone 1	LIMITED	\$53.18	0.01%	901-949 IOWA ST 949
4227 -030	CA DEPT OF TRANSPORTATION	Zone 1	LIMITED	\$70.93	0.01%	901-949 IOWA ST 949
4227 -033	CA DEPT OF TRANSPORTATION	Zone 1	LIMITED	\$359.02	0.04%	1280-1298 INDIANA ST 1298
4227 -045	CA DEPT OF TRANSPORTATION	Zone 1	LIMITED	\$507.42	0.06%	1065 IOWA ST
4291 -017	CA DEPT OF TRANSPORTATION	Zone 1	LIMITED	\$1,833.86	0.21%	1500-1598 CESAR CHAVEZ ST
4292 -008	CA DEPT OF TRANSPORTATION	Zone 1	LIMITED	\$843.26	0.10%	1100 26TH ST
4292 -009	CA DEPT OF TRANSPORTATION	Zone 1	LIMITED	\$218.49	0.02%	1400-1448 INDIANA ST 1448
4318 -018	CA DEPT OF TRANSPORTATION	Zone 1	LIMITED	\$506.23	0.06%	1149-1199 26TH ST
3959 -001	CA DEPT OF TRANSPORTATION	Zone 2	LIMITED	\$1,135.76	0.13%	347-359 SAN BRUNO AVE 359
3976 -029	CA DEPT OF TRANSPORTATION	Zone 2	LIMITED	\$1,052.83	0.12%	HWY 101
4011 -019	CA DEPT OF TRANSPORTATION	Zone 2	LIMITED	\$424.07	0.05%	501-569 SAN BRUNO AVE 569
4012 -031	CA DEPT OF TRANSPORTATION	Zone 2	LIMITED	\$807.87	0.09%	HWY 101

4026 -018	CA DEPT OF TRANSPORTATION	Zone 2	LIMITED	\$718.38	0.08%	HWY 101
4027 -001	CA DEPT OF TRANSPORTATION	Zone 2	LIMITED	\$592.89	0.07%	615-691 UTAH ST 691
				\$13,336.47	1.51%	
4061 -002	CITY & COUNTY OF SAN FRANCISCO	Zone 1	GREEN	\$2,271.47	0.26%	700 MINNESOTA ST
4170 -001	CITY & COUNTY OF SAN FRANCISCO	Zone 1	GREEN	\$51.08	0.01%	901-917 22ND ST 917
4170 -006	CITY & COUNTY OF SAN FRANCISCO	Zone 1	GREEN	\$50.09	0.01%	915-917 22ND ST 917
4170 -007	CITY & COUNTY OF SAN FRANCISCO	Zone 1	GREEN	\$38.33	0.00%	909 22ND ST
4290-014	CITY & COUNTY OF SAN FRANCISCO	Zone 1	GREEN	\$68.74	0.01%	1600-1698 Cesar Chavez St
4170 -010	CITY & COUNTY OF SAN FRANCISCO	Zone 1	IND	\$4,340.67	0.49%	1095 INDIANA ST
4108 -037	CITY & COUNTY OF SAN FRANCISCO	Zone 1	OTHER	\$1,361.97	0.15%	2300 3RD ST
4169 -002	CITY & COUNTY OF SAN FRANCISCO	Zone 1	VACANT	\$19,471.39	2.21%	715 IOWA ST
4170 -002	CITY & COUNTY OF SAN FRANCISCO	Zone 1	VACANT	\$688.94	0.08%	1001-1099 MINNESOTA ST 1099
4170 -003	CITY & COUNTY OF SAN FRANCISCO	Zone 1	VACANT	\$175.13	0.02%	1001-1099 MINNESOTA ST 1099
4170 -004	CITY & COUNTY OF SAN FRANCISCO	Zone 1	VACANT	\$283.93	0.03%	1040 MINNESOTA ST
4170 -011	CITY & COUNTY OF SAN FRANCISCO	Zone 1	VACANT	\$206.70	0.02%	1000-1098 MINNESOTA ST 1098
4171 -011	CITY & COUNTY OF SAN FRANCISCO	Zone 1	VACANT	\$283.71	0.03%	1101-1199 TENNESSEE ST 1199
4171 -021	CITY & COUNTY OF SAN FRANCISCO	Zone 1	VACANT	\$6,770.80	0.77%	1168 TENNESSEE ST
4171 -022	CITY & COUNTY OF SAN FRANCISCO	Zone 1	VACANT	\$576.84	0.07%	1021 MINNESOTA ST
4291 -018	CITY & COUNTY OF SAN FRANCISCO	Zone 1	VACANT	\$93.70	0.01%	1241-1299 PENNSYLVANIA AVE 1299
4314 -001	CITY & COUNTY OF SAN FRANCISCO	Zone 1	VACANT	\$328.91	0.04%	1601-1699 ILLINOIS ST 1699
4317 -014	CITY & COUNTY OF SAN FRANCISCO	Zone 1	VACANT	\$360.60	0.04%	1500-1598 INDIANA ST 1598
4318 -017	CITY & COUNTY OF SAN FRANCISCO	Zone 1	VACANT	\$922.22	0.10%	1201-1299 IOWA ST
4076-011	CITY & COUNTY OF SAN FRANCISCO	Zone 2	GREEN	\$396.03	0.04%	700-798 San Bruno Ave
3975 -001N	CITY & COUNTY OF SAN FRANCISCO	Zone 2	VACANT	\$180.02	0.02%	401-499 SAN BRUNO AVE
				\$38,921.26	4.41%	
3997 -003	REGENTS OF THE UNIVERSITY OF C	Zone 1	OTHER	\$18,560.19	2.10%	590 MINNESOTA ST
3997 -004	REGENTS OF THE UNIVERSITY OF C	Zone 1	OTHER	\$4,156.79	0.47%	777 MARIPOSA ST
4042 -006	REGENTS OF THE UNIVERSITY OF C	Zone 1	OTHER	\$29,859.05	3.38%	600-654 MINNESOTA ST 654
4044 -052	REGENTS OF THE UNIVERSITY OF C	Zone 1	OTHER	\$19,080.35	2.16%	2130 3RD ST
3997 -005	REGENTS OF THE UNIVERSITY OF C	Zone 1	VACANT	\$386.15	0.04%	500-698 INDIANA ST 698
				\$72,042.53	8.17%	
4107 -006	SAN FRANCISCO UNIFIED SCHOOL D	Zone 1	GREEN	\$851.77	0.10%	1060 TENNESSEE ST
4029 -017	SAN FRANCISCO UNIFIED SCHOOL D	Zone 2	OTHER	\$0.00	0.00%	693 VERMONT ST
4029 -022	SAN FRANCISCO UNIFIED SCHOOL D	Zone 2	OTHER	\$6,218.53	0.70%	2106-2110 19TH ST 2110
4029 -009	SAN FRANCISCO UNIFIED SCHOOL D	Zone 2	VACANT	\$283.38	0.03%	600-698 KANSAS ST 698
				\$7,353.68	0.83%	
	Total Publicly-Owned Parcels			\$131,653.95	14.92%	

APN	Zone	Land Use	25/26 Asmt	%	Site Address
3958 -001A	Zone 2	IND	\$283.95	0.03%	375-395 VERMONT ST 395
3958 -001B	Zone 2	OTHER	\$1,476.55	0.17%	365 VERMONT ST
3958 -001H	Zone 2	IND	\$95.41	0.01%	2040 17TH ST
3958 -006	Zone 2	OTHER	\$17,037.06	1.93%	300 KANSAS ST
3958 -007	Zone 2	OTHER	\$799.61	0.09%	343-345 VERMONT ST 345
3960 -001	Zone 2	IND	\$15,143.51	1.72%	2222 17TH ST
3961 -001	Zone 2	OTHER	\$649.68	0.07%	2001-2009 16TH ST 2009
3961 -001A	Zone 2	OTHER	\$193.09	0.02%	312 UTAH ST
3961 -001B	Zone 2	OTHER	\$290.99	0.03%	314-316 UTAH ST 316
3961 -001C	Zone 2	OTHER	\$290.99	0.03%	318-320 UTAH ST 320
3961 -002	Zone 2	OTHER	\$168.10	0.02%	322-324 UTAH ST 324
3961 -003	Zone 2	OTHER	\$238.52	0.03%	326-328 UTAH ST 328
3961 -004	Zone 2	OTHER	\$127.21	0.01%	330 UTAH ST
3961 -006A	Zone 2	OTHER	\$494.07	0.06%	360-364 UTAH ST 364
3961 -010	Zone 2	OTHER	\$454.32	0.05%	390 UTAH ST
3961 -011	Zone 2	OTHER	\$999.51	0.11%	2330-2346 17TH ST 2346
3961 -015	Zone 2	OTHER	\$567.90	0.06%	361-373 POTRERO AVE 373
3961 -016	Zone 2	OTHER	\$567.90	0.06%	359 POTRERO AVE
3961 -018	Zone 2	OTHER	\$201.72	0.02%	333-335 POTRERO AVE 335
3961 -019	Zone 2	OTHER	\$914.10	0.10%	321-331 POTRERO AVE 331
3961 -020	Zone 2	OTHER	\$866.16	0.10%	311-317 POTRERO AVE 317
3961 -021	Zone 2	IND	\$306.95	0.03%	301 POTRERO AVE
3961 -022	Zone 2	OTHER	\$1,621.36	0.18%	375 POTRERO AVE
3961 -023	Zone 2	OTHER	\$168.67	0.02%	366 UTAH ST
3961 -024	Zone 2	OTHER	\$154.02	0.02%	368 UTAH ST
3961 -025	Zone 2	OTHER	\$132.43	0.02%	370 UTAH ST
3961 -041	Zone 2	OTHER	\$122.10	0.01%	342 UTAH ST
3961 -042	Zone 2	OTHER	\$138.68	0.02%	344 UTAH ST
3961 -043	Zone 2	OTHER	\$44.30	0.01%	344A UTAH ST
3961 -044	Zone 2	OTHER	\$161.51	0.02%	354 UTAH ST
3961 -045	Zone 2	OTHER	\$166.28	0.02%	356 UTAH ST
3961 -046	Zone 2	OTHER	\$148.56	0.02%	358 UTAH ST
3974 -001	Zone 2	OTHER	\$290.77	0.03%	400-402 UTAH ST 402
3974 -001	Zone 2	OTHER	\$294.97	0.03%	404 UTAH ST
3974 -002	Zone 2	OTHER	\$312.01	0.04%	436-438 UTAH ST 438
3974 -000	Zone 2	OTHER	\$439.22	0.05%	440 UTAH ST
3974 -007	Zone 2	OTHER	\$146.18	0.03%	448 UTAH ST
3974 -008	Zone 2	OTHER	\$317.12	0.02%	454-456 UTAH ST 456
3974 -009 3974 -010	Zone 2	OTHER	\$118.46	0.04%	460 UTAH ST
3974 -010 3974 -011	Zone 2	OTHER	\$256.69	0.01%	
3974 -011 3974 -012	Zone 2	OTHER	\$199.90	0.03%	466-468 UTAH ST 468 472 UTAH ST
					478-480 UTAH ST 480
3974 -013	Zone 2	OTHER	\$302.58	0.03%	
3974 -014	Zone 2	OTHER	\$391.85	0.04%	484-486 UTAH ST 486
3974 -015	Zone 2	OTHER	\$354.37	0.04%	496-498 UTAH ST 498
3974 -016	Zone 2	OTHER	\$341.88	0.04%	2330-2332 MARIPOSA ST 2332
3974 -018	Zone 2	OTHER	\$204.44	0.02%	467 POTRERO AVE
3974 -019	Zone 2	OTHER	\$294.40	0.03%	459-461 POTRERO AVE 461
3974 -020	Zone 2	OTHER	\$438.99	0.05%	455-457 POTRERO AVE 457

3974 -021	Zone 2	OTHER	\$234.66	0.03%	447 POTRERO AVE
3974 -022	Zone 2	OTHER	\$1,135.80	0.13%	435 POTRERO AVE
3974 -023	Zone 2	IND	\$868.89	0.10%	425 POTRERO AVE
3974 -024	Zone 2	OTHER	\$1,113.09	0.13%	401 POTRERO AVE
3974 -025	Zone 2	OTHER	\$120.85	0.01%	422 UTAH ST
3974 -026	Zone 2	OTHER	\$149.02	0.02%	426 UTAH ST
3974 -027	Zone 2	OTHER	\$357.78	0.04%	487 POTRERO AVE
3974 -029	Zone 2	OTHER	\$360.62	0.04%	479 POTRERO AVE
3974 -041	Zone 2	OTHER	\$112.10	0.01%	485A POTRERO AVE A
3974 -042	Zone 2	OTHER	\$111.08	0.01%	485B POTRERO AVE B
3974 -043	Zone 2	OTHER	\$125.17	0.01%	485C POTRERO AVE C
3974 -048	Zone 2	OTHER	\$207.74	0.02%	408 UTAH ST
3974 -049	Zone 2	OTHER	\$131.41	0.01%	410 UTAH ST
3974 -050	Zone 2	OTHER	\$120.28	0.01%	414-416 UTAH ST 416
3974 -051	Zone 2	OTHER	\$141.75	0.02%	414-416 UTAH ST 416
3975 -001	Zone 2	OTHER	\$361.75	0.04%	2201 17TH ST
3975 -001A	Zone 2	OTHER	\$164.69	0.02%	424 SAN BRUNO AVE
3975 -001C	Zone 2	OTHER	\$164.69	0.02%	430 SAN BRUNO AVE
3975 -001D	Zone 2	OTHER	\$159.01	0.02%	436 SAN BRUNO AVE
3975 -001E	Zone 2	OTHER	\$159.01	0.02%	464 SAN BRUNO AVE
3975 -001F	Zone 2	OTHER	\$173.21	0.02%	472 SAN BRUNO AVE
3975 -001G	Zone 2	OTHER	\$173.21	0.02%	
				0.02%	466 SAN BRUNO AVE
3975 -001H	Zone 2	OTHER	\$170.37		454 SAN BRUNO AVE
3975 -0011	Zone 2	OTHER	\$173.21	0.02%	2200 MARIPOSA ST
3975 -001J	Zone 2	OTHER	\$310.76	0.04%	2208 MARIPOSA ST
3975 -001L	Zone 2	OTHER	\$159.01	0.02%	444 SAN BRUNO AVE
3975 -002	Zone 2	OTHER	\$503.39	0.06%	2242-2248 MARIPOSA ST 2248
3975 -003	Zone 2	OTHER	\$463.41	0.05%	489-495 UTAH ST 495
3975 -004	Zone 2	OTHER	\$144.82	0.02%	477 UTAH ST
3975 -005	Zone 2	OTHER	\$210.69	0.02%	471-473 UTAH ST 473
3975 -006	Zone 2	OTHER	\$340.74	0.04%	465 UTAH ST
3975 -007	Zone 2	OTHER	\$147.65	0.02%	459 UTAH ST
3975 -008	Zone 2	OTHER	\$284.63	0.03%	453-457 UTAH ST 457
3975 -009	Zone 2	OTHER	\$199.90	0.02%	447-449 UTAH ST 449
3975 -010	Zone 2	OTHER	\$199.79	0.02%	439-441 UTAH ST 441
3975 -011	Zone 2	OTHER	\$666.49	0.08%	401-415 UTAH ST 415
3975 -012	Zone 2	OTHER	\$2,384.51	0.27%	2235 17TH ST
3975 -013	Zone 2	VACANT	\$283.38	0.03%	2203 17TH ST
3975 -014	Zone 2	OTHER	\$513.84	0.06%	435 UTAH ST
3975 -015	Zone 2	OTHER	\$190.82	0.02%	427 UTAH ST
3975 -016	Zone 2	OTHER	\$128.57	0.01%	450 SAN BRUNO AVE #1
3975 -017	Zone 2	OTHER	\$212.17	0.02%	450 SAN BRUNO AVE 2
3976 -030	Zone 2	OTHER	\$96.54	0.01%	460 VERMONT ST
3976 -031	Zone 2	OTHER	\$216.26	0.02%	470 VERMONT ST
3976 -032	Zone 2	OTHER	\$96.54	0.01%	480 VERMONT ST
3976 -033	Zone 2	OTHER	\$274.41	0.03%	490 VERMONT ST
3977 -005B	Zone 2	OTHER	\$183.43	0.02%	479 VERMONT ST
3977 -005C	Zone 2	OTHER	\$155.04	0.02%	477 VERMONT ST
3977 -006	Zone 2	OTHER	\$307.92	0.03%	473-475 VERMONT ST 475
3977 -007	Zone 2	OTHER	\$172.30	0.02%	461 VERMONT ST
3977 -008	Zone 2	OTHER	\$364.59	0.04%	455-457 VERMONT ST 457
3977 -009	Zone 2	OTHER	\$225.80	0.03%	449-451 VERMONT ST 451

	ı				
3977 -010	Zone 2	OTHER	\$383.11	0.04%	447 VERMONT ST
3977 -011	Zone 2	OTHER	\$469.54	0.05%	437-439 VERMONT ST 439
3977 -012	Zone 2	OTHER	\$208.65	0.02%	435 VERMONT ST
3977 -013	Zone 2	OTHER	\$347.56	0.04%	425-429 VERMONT ST 429
3977 -016	Zone 2	OTHER	\$236.25	0.03%	2021-2023 17TH ST 2023
3977 -017	Zone 2	OTHER	\$522.47	0.06%	2015-2019 17TH ST 2019
3977 -020	Zone 2	OTHER	\$283.95	0.03%	2025 17TH ST
3977 -021	Zone 2	OTHER	\$28.40	0.00%	2024 MARIPOSA ST
3977 -022	Zone 2	OTHER	\$359.14	0.04%	497-499 VERMONT ST 499
3977 -023	Zone 2	OTHER	\$295.31	0.03%	491 VERMONT ST
3994 -002	Zone 1	OTHER	\$637.83	0.07%	2085 3RD ST
3994 -009	Zone 1	IND	\$281.44	0.03%	2001 3RD ST
3994 -011	Zone 1	IND	\$281.44	0.03%	600 ILLINOIS ST
3994 -015	Zone 1	OTHER	\$91.43	0.01%	610 ILLINOIS ST 101
3994 -016	Zone 1	OTHER	\$98.92	0.01%	610 ILLINOIS ST 102
3994 -017	Zone 1	OTHER	\$96.99	0.01%	610 ILLINOIS ST 103
3994 -018	Zone 1	OTHER	\$116.19	0.01%	610 ILLINOIS ST 104
3994 -019	Zone 1	OTHER	\$134.58	0.02%	610 ILLINOIS ST 105
3994 -020	Zone 1	OTHER	\$98.81	0.01%	610 ILLINOIS ST 201
3994 -021	Zone 1	OTHER	\$98.81	0.01%	610 ILLINOIS ST 202
3994 -022	Zone 1	OTHER	\$121.30	0.01%	610 ILLINOIS ST 203
3994 -023	Zone 1	OTHER	\$94.27	0.01%	610 ILLINOIS ST 204
3994 -024	Zone 1	OTHER	\$94.27	0.01%	610 ILLINOIS ST 205
3994 -025	Zone 1	OTHER	\$98.81	0.01%	610 ILLINOIS ST 301
3994 -026	Zone 1	OTHER	\$98.92	0.01%	610 ILLINOIS ST 302
3994 -027	Zone 1	OTHER	\$120.96	0.01%	610 ILLINOIS ST 303
3994 -028	Zone 1	OTHER	\$94.72	0.01%	610 ILLINOIS ST 304
3994 -029	Zone 1	OTHER	\$134.58	0.02%	610 ILLINOIS ST 305
3994 -030	Zone 1	OTHER	\$139.70	0.02%	2011 3RD ST 1
3994 -031	Zone 1	OTHER	\$128.11	0.01%	2011 3RD ST 2
3994 -032	Zone 1	OTHER	\$147.08	0.02%	2011 3RD ST 3
3994 -033	Zone 1	OTHER	\$145.94	0.02%	2011 3RD ST 4
3994 -034	Zone 1	OTHER	\$137.54	0.02%	2011 3RD ST 5
3994 -035	Zone 1	OTHER	\$137.42	0.02%	2011 3RD ST #6
3994 -035	Zone 1	OTHER	\$123.23	0.01%	2011 3RD ST 7
3994 -037	Zone 1	OTHER		0.01%	
3994 -037	Zone 1	OTHER	\$123.34 \$158.55		2011 3RD ST #0
				0.02%	2011 3RD ST #9
3994 -039	Zone 1	OTHER	\$156.73	0.02%	2011 3RD ST 10
3994 -040	Zone 1	OTHER	\$115.85	0.01%	2011 3RD ST 11
3994 -041	Zone 1	OTHER	\$116.19	0.01%	2011 3RD ST 12
3994 -042	Zone 1	IND	\$134.64	0.02%	455 MARIPOSA ST
3994 -043	Zone 1	IND	\$134.64	0.02%	457 MARIPOSA ST
3994 -044	Zone 1	OTHER	\$6,237.34	0.71%	550-560 18TH ST 560
3994 -084	Zone 1	OTHER	\$12,355.66	1.40%	650 ILLINOIS ST
3995 -007	Zone 1	OTHER	\$390.69	0.04%	2092 3RD ST
3995 -015	Zone 1	OTHER	\$2,737.12	0.31%	603 TENNESSEE ST
3995 -020	Zone 1	OTHER	\$850.55	0.10%	691 TENNESSEE ST
3995 -022	Zone 1	OTHER	\$2,205.03	0.25%	595 MARIPOSA ST
3995 -030	Zone 1	OTHER	\$177.29	0.02%	615 TENNESSEE ST 101
3995 -031	Zone 1	OTHER	\$139.92	0.02%	615 TENNESSEE ST 102
3995 -032	Zone 1	OTHER	\$139.47	0.02%	615 TENNESSEE ST 201
3995 -033	Zone 1	OTHER	\$180.81	0.02%	615 TENNESSEE ST 202

3995 -035	Zone 1	OTHER	\$203.41	0.02%	2080 3RD ST #1
3995 -036	Zone 1	OTHER	\$124.02	0.01%	2080 3RD ST #2
3995 -037	Zone 1	OTHER	\$129.70	0.01%	2080 3RD ST 3
3995 -038	Zone 1	OTHER	\$134.02	0.02%	2080 3RD ST #4
3995 -039	Zone 1	OTHER	\$113.69	0.01%	2080 3RD ST 5
3995 -040	Zone 1	OTHER	\$224.08	0.03%	2080 3RD ST #6
3995 -041	Zone 1	OTHER	\$124.93	0.01%	2080 3RD ST #7
3995 -042	Zone 1	OTHER	\$105.40	0.01%	2080 3RD ST #8
3995 -043	Zone 1	OTHER	\$102.90	0.01%	2080 3RD ST #9
3995 -044	Zone 1	OTHER	\$117.55	0.01%	2080 3RD ST #10
3995 -045	Zone 1	OTHER	\$123.91	0.01%	685 TENNESSEE ST #101
3995 -046	Zone 1	OTHER	\$169.11	0.02%	685 TENNESSEE ST #102
3995 -047	Zone 1	OTHER	\$123.91	0.01%	685 TENNESSEE ST #201
3995 -048	Zone 1	OTHER	\$125.39	0.01%	685 TENNESSEE ST #202
3995 -049	Zone 1	OTHER	\$124.02	0.01%	675 TENNESSEE ST A
3995 -050	Zone 1	OTHER	\$161.05	0.02%	675 TENNESSEE ST B
3995 -051	Zone 1	OTHER	\$124.02	0.01%	675 TENNESSEE ST C
3995 -052	Zone 1	OTHER	\$125.73	0.01%	675 TENNESSEE ST #4
3995 -057	Zone 1	OTHER	\$119.37	0.01%	635 TENNESSEE ST #201
3995 -058	Zone 1	OTHER	\$142.76	0.02%	635 TENNESSEE ST #202
3995 -059	Zone 1	OTHER	\$142.76	0.02%	635 TENNESSEE ST #203
3995 -060	Zone 1	OTHER	\$132.99	0.02%	635 TENNESSEE ST #204
3995 -061	Zone 1	OTHER	\$107.78	0.01%	635 TENNESSEE ST #205
3995 -062	Zone 1	OTHER	\$107.67	0.01%	635 TENNESSEE ST #206
3995 -063	Zone 1	OTHER	\$107.67	0.01%	635 TENNESSEE ST #207
3995 -064	Zone 1	OTHER	\$108.80	0.01%	635 TENNESSEE ST #208
3995 -065	Zone 1	OTHER	\$164.34	0.02%	635 TENNESSEE ST #401
3995 -066	Zone 1	OTHER	\$194.67	0.02%	635 TENNESSEE ST #402
3995 -067	Zone 1	OTHER	\$196.26	0.02%	635 TENNESSEE ST #403
3995 -068	Zone 1	OTHER	\$171.84	0.02%	635 TENNESSEE ST #404
3995 -069	Zone 1	OTHER	\$177.63	0.02%	635 TENNESSEE ST #405
3995 -070	Zone 1	OTHER	\$176.95	0.02%	635 TENNESSEE ST #406
3995 -071	Zone 1	OTHER	\$175.47	0.02%	635 TENNESSEE ST #407
3995 -072	Zone 1	OTHER	\$163.21	0.02%	635 TENNESSEE ST #408
3995 -073	Zone 1	OTHER	\$115.28	0.01%	655 TENNESSEE ST #101
3995 -074	Zone 1	OTHER	\$95.40	0.01%	655 TENNESSEE ST #102
3995 -075	Zone 1	OTHER	\$97.79	0.01%	655 TENNESSEE ST #103
3995 -076	Zone 1	OTHER	\$94.27	0.01%	655 TENNESSEE ST #104
3995 -077	Zone 1	OTHER	\$97.79	0.01%	655 TENNESSEE ST #105
3995 -078	Zone 1	OTHER	\$95.63	0.01%	655 TENNESSEE ST #106
3995 -079	Zone 1	OTHER	\$117.32	0.01%	655 TENNESSEE ST #107
3995 -080	Zone 1	OTHER	\$95.40	0.01%	655 TENNESSEE ST #108
3995 -081	Zone 1	OTHER	\$145.94	0.02%	655 TENNESSEE ST #201
3995 -082	Zone 1	OTHER	\$153.32	0.02%	655 TENNESSEE ST #202
3995 -083	Zone 1	OTHER	\$172.86	0.02%	655 TENNESSEE ST #203
3995 -084	Zone 1	OTHER	\$151.73	0.02%	655 TENNESSEE ST
3995 -085	Zone 1	OTHER	\$172.86	0.02%	655 TENNESSEE ST #205
3995 -086	Zone 1	OTHER	\$153.89	0.02%	655 TENNESSEE ST #206
3995 -087	Zone 1	OTHER	\$145.94	0.02%	655 TENNESSEE ST #207
3995 -088	Zone 1	OTHER	\$153.32	0.02%	655 TENNESSEE ST #208
3995 -089	Zone 1	OTHER	\$114.71	0.01%	2068 3RD ST #1
3995 -089		OTHER	\$86.32	0.01%	2068 3RD ST #2
2222-020	Zone 1	OHILIN	300.32	0.01%	2000 JI/D JI #2

3995 -091	Zone 1	OTHER	\$96.99	0.01%	2068 3RD ST #3
3995 -092	Zone 1	OTHER	\$97.56	0.01%	2068 3RD ST #4
3995 -093	Zone 1	OTHER	\$96.99	0.01%	2068 3RD ST #5
3995 -094	Zone 1	OTHER	\$97.56	0.01%	2068 3RD ST #6
3995 -095	Zone 1	OTHER	\$134.36	0.02%	2068 3RD ST #7
3995 -096	Zone 1	OTHER	\$97.56	0.01%	2068 3RD ST #8
3995 -097	Zone 1	OTHER	\$144.69	0.02%	2068 3RD ST #9
3995 -098	Zone 1	OTHER	\$147.76	0.02%	2068 3RD ST #10
3995 -099	Zone 1	OTHER	\$172.06	0.02%	2068 3RD ST #11
3995 -100	Zone 1	OTHER	\$167.63	0.02%	2068 3RD ST #12
3995 -101	Zone 1	OTHER	\$167.63	0.02%	2068 3RD ST #14
3995 -102	Zone 1	OTHER	\$172.06	0.02%	2068 3RD ST #15
3995 -103	Zone 1	OTHER	\$167.63	0.02%	2068 3RD ST #16
3995 -104	Zone 1	OTHER	\$87.22	0.01%	2068 3RD ST #17
3995 -105	Zone 1	OTHER	\$71.32	0.01%	2030 3RD ST #1
3995 -106	Zone 1	OTHER	\$88.36	0.01%	2030 3RD ST #2
3995 -107	Zone 1	OTHER	\$139.81	0.02%	2030 3RD ST #3
3995 -108	Zone 1	OTHER	\$100.17	0.01%	2030 3RD ST #4
3995 -109	Zone 1	OTHER	\$100.85	0.01%	2030 3RD ST #5
3995 -110	Zone 1	OTHER	\$100.17	0.01%	2030 3RD ST #6
3995 -111	Zone 1	OTHER	\$136.63	0.02%	2030 3RD ST #7
3995 -112	Zone 1	OTHER	\$100.17	0.01%	2030 3RD ST #8
3995 -113	Zone 1	OTHER	\$120.27	0.01%	2030 3RD ST #9
3995 -114	Zone 1	OTHER	\$100.51	0.01%	2030 3RD ST #10
3995 -115	Zone 1	OTHER	\$80.07	0.01%	2030 3RD ST #11
3995 -116	Zone 1	OTHER	\$149.12	0.02%	2030 3RD ST #12
3995 -117	Zone 1	OTHER	\$175.70	0.02%	2030 3RD ST #13
3995 -118	Zone 1	OTHER	\$168.32	0.02%	2030 3RD ST #14
3995 -119	Zone 1	OTHER	\$175.70	0.02%	2030 3RD ST #15
3995 -120	Zone 1	OTHER	\$161.62	0.02%	2030 3RD ST 16
3995 -121	Zone 1	OTHER	\$175.70	0.02%	2030 3RD ST #17
3995 -122	Zone 1	OTHER	\$168.32	0.02%	2030 3RD ST #18
3995 -123	Zone 1	OTHER	\$171.38	0.02%	2030 3RD ST #19
3995 -124	Zone 1	OTHER	\$168.88	0.02%	2030 3RD ST #20
3995 -125	Zone 1	OTHER	\$88.13	0.01%	2002 3RD ST #102
3995 -126	Zone 1	OTHER	\$215.68	0.02%	2002 3RD ST #103
3995 -127	Zone 1	OTHER	\$88.13	0.01%	2002 3RD ST #104
3995 -128	Zone 1	OTHER	\$151.28	0.02%	2002 3RD ST #105
3995 -129	Zone 1	OTHER	\$88.13	0.01%	2002 3RD ST #106
3995 -130	Zone 1	OTHER	\$150.14	0.02%	2002 3RD ST #107
3995 -131	Zone 1	OTHER	\$88.13	0.01%	2002 3RD ST 108
3995 -132	Zone 1	OTHER	\$93.70	0.01%	2002 3RD ST #109
3995 -133	Zone 1	OTHER	\$88.13	0.01%	2002 3RD ST #110
3995 -134	Zone 1	OTHER	\$85.29	0.01%	2002 3RD ST 111
3995 -135	Zone 1	OTHER	\$88.13	0.01%	2002 3RD ST #112
3995 -136	Zone 1	OTHER	\$150.60	0.02%	2002 3RD ST 113
3995 -137	Zone 1	OTHER	\$88.13	0.01%	2002 3RD ST #114
3995 -138	Zone 1	OTHER	\$150.14	0.02%	2002 3RD ST #115
3995 -139	Zone 1	OTHER	\$88.13	0.01%	2002 3RD ST #115
3995 -140	Zone 1	OTHER	\$146.74	0.02%	2002 3RD ST #117
3995 -141	Zone 1	OTHER	\$88.13	0.01%	2002 3RD ST #117 2002 3RD ST #118
3995 -142	Zone 1	OTHER	\$108.58	0.01%	2002 3RD ST #119
			Ç100.00	0.01/0	=

3995 -143	Zone 1	OTHER	\$88.13	0.01%	2002 3RD ST #120
3995 -144	Zone 1	OTHER	\$158.55	0.02%	2002 3RD ST #202
3995 -145	Zone 1	OTHER	\$288.82	0.03%	2002 3RD ST #203
3995 -146	Zone 1	OTHER	\$154.23	0.02%	2002 3RD ST 204
3995 -147	Zone 1	OTHER	\$153.78	0.02%	2002 3RD ST #205
3995 -148	Zone 1	OTHER	\$154.23	0.02%	2002 3RD ST #206
3995 -149	Zone 1	OTHER	\$153.78	0.02%	2002 3RD ST #207
3995 -150	Zone 1	OTHER	\$154.23	0.02%	2002 3RD ST 208
3995 -151	Zone 1	OTHER	\$153.78	0.02%	2002 3RD ST 209
3995 -152	Zone 1	OTHER	\$154.23	0.02%	2002 3RD ST #210
3995 -153	Zone 1	OTHER	\$153.78	0.02%	2002 3RD ST #211
3995 -154	Zone 1	OTHER	\$154.23	0.02%	2002 3RD ST #211 2002 3RD ST 212
3995 -155	Zone 1	OTHER	\$153.78	0.02%	2002 3RD ST #213
3995 -156	Zone 1	OTHER	\$154.23	0.02%	2002 3RD ST #215
3995 -157	Zone 1	OTHER	\$153.78	0.02%	2002 3RD ST #215
3995 -158	Zone 1	OTHER	\$154.23	0.02%	2002 3RD ST #216
3995 -159	Zone 1	OTHER	\$148.21	0.02%	2002 3RD ST #217
3995 -160	Zone 1	OTHER	\$154.23	0.02%	2002 3RD ST #218
3995 -161	Zone 1	OTHER	\$129.36	0.01%	2002 3RD ST #219
3995 -162	Zone 1	OTHER	\$154.23	0.02%	2002 3RD ST #220
3996 -004	Zone 1	OTHER	\$245.32	0.03%	670-674 TENNESSEE ST 674
3996 -005	Zone 1	OTHER	\$638.28	0.07%	680-682 TENNESSEE ST 682
3996 -006	Zone 1	OTHER	\$212.95	0.02%	690 TENNESSEE ST
3996 -007	Zone 1	OTHER	\$318.01	0.04%	704 18TH ST
3996 -012	Zone 1	OTHER	\$1,135.74	0.13%	640 TENNESSEE ST
3996 -013	Zone 1	IND	\$425.90	0.05%	625 MARIPOSA ST
3996 -014	Zone 1	IND	\$672.36	0.08%	630 TENNESSEE ST
3996 -015	Zone 1	IND	\$1,176.05	0.13%	501 MINNESOTA ST
3996 -016	Zone 1	IND	\$467.64	0.05%	535 MINNESOTA ST
3996 -017	Zone 1	IND	\$755.26	0.09%	555 MINNESOTA ST
3996 -018	Zone 1	IND	\$755.26	0.09%	750 18TH ST
3998 -017	Zone 1	IND	\$283.93	0.03%	570 INDIANA ST
3998 -018	Zone 1	IND	\$283.93	0.03%	580 INDIANA ST
3998 -021	Zone 1	IND	\$8,920.86	1.01%	500-550 INDIANA ST
4010 -002	Zone 2	OTHER	\$236.36	0.03%	2126 18TH ST
4010 -003	Zone 2	OTHER	\$142.20	0.02%	2128 18TH ST
4010 -004	Zone 2	OTHER	\$185.48	0.02%	2136 18TH ST
4010 -005	Zone 2	OTHER	\$515.66	0.06%	587-591 VERMONT ST 591
4010 -006	Zone 2	OTHER	\$104.49	0.01%	575 VERMONT ST
4010 -007	Zone 2	OTHER	\$243.63	0.03%	563 VERMONT ST
4010 -007A	Zone 2	OTHER	\$201.61	0.02%	567 VERMONT ST
4010 -008	Zone 2	OTHER	\$158.56	0.02%	559 VERMONT ST
4010 -009	Zone 2	OTHER	\$252.49	0.03%	557 VERMONT ST
4010 -010	Zone 2	OTHER	\$205.92	0.02%	555 VERMONT ST
4010 -011	Zone 2	OTHER	\$120.74	0.01%	537 VERMONT ST
4010 -012	Zone 2	OTHER	\$158.22	0.02%	531 VERMONT ST
4010 -013	Zone 2	OTHER	\$145.61	0.02%	529 VERMONT ST
4010 -014	Zone 2	OTHER	\$170.37	0.02%	519 VERMONT ST
4010 -016	Zone 2	OTHER	\$197.97	0.02%	509 VERMONT ST
4010 -010	Zone 2	OTHER	\$159.01	0.02%	501 VERMONT ST
4010 -017	Zone 2	VACANT	\$141.41	0.02%	2025 MARIPOSA ST
4010 -021	Zone 2	OTHER	\$351.30	0.04%	2116 18TH ST

4010 - 931						
4011-001 Zone 2	4010 -031	Zone 2	OTHER	\$177.07	0.02%	515 VERMONT ST
MODIT COUNTY CO	4010 -032	Zone 2	OTHER	\$82.57	0.01%	517 VERMONT ST
MODIT COURT COUR	4011 -001	Zone 2	OTHER	\$908.64	0.10%	2101 MARIPOSA ST
	4011 -002	Zone 2	OTHER	\$292.02	0.03%	514 VERMONT ST
4011-005 Zone 2	4011 -003	Zone 2	OTHER	\$318.03	0.04%	520-522 VERMONT ST 522
	4011 -004	Zone 2	OTHER	\$216.48	0.02%	524-526 VERMONT ST 526
	4011 -005	Zone 2	OTHER	\$311.21	0.04%	528-530 VERMONT ST 530
4011-010 Zone 2	4011 -006	Zone 2	OTHER	\$247.61	0.03%	536 VERMONT ST
4011-011 Zone 2	4011 -009	Zone 2	OTHER	\$195.81	0.02%	554-556 VERMONT ST 556
4011-012 Zone 2	4011 -010	Zone 2	OTHER	\$251.24	0.03%	560-562 VERMONT ST 562
	4011 -011	Zone 2	OTHER	\$266.23	0.03%	566-568 VERMONT ST 568
A011-014 Zone 2	4011 -012	Zone 2	OTHER	\$255.33	0.03%	572-576 VERMONT ST 576
MOII - O16	4011 -013	Zone 2	OTHER	\$124.94	0.01%	578 VERMONT ST
A011-016A Zone 2	4011 -014	Zone 2	OTHER	\$335.52	0.04%	584-586 VERMONT ST 586
4011 -017 Zone 2	4011 -016	Zone 2	OTHER	\$126.64	0.01%	2230 18TH ST
4011-017A Zone 2	4011 -016A	Zone 2	OTHER	\$397.53	0.05%	2236-2242 18TH ST 2242
4011-018 Zone 2	4011 -017	Zone 2	OTHER	\$310.07	0.04%	585-587 SAN BRUNO AVE 587
4011 - 024 Zone 2	4011 -017A	Zone 2	OTHER	\$136.30	0.02%	579 SAN BRUNO AVE
4011 - 025 Zone 2	4011 -018	Zone 2	OTHER	\$222.16	0.03%	575 SAN BRUNO AVE
4011 - 041	4011 -024	Zone 2	OTHER	\$113.58	0.01%	2222 18TH ST
4011 - 042 Zone 2	4011 -025	Zone 2	OTHER	\$272.59	0.03%	594-598 VERMONT ST 598
4011-043 Zone 2	4011 -041	Zone 2	OTHER	\$125.73	0.01%	542 VERMONT ST
4011-044 Zone 2	4011 -042	Zone 2	OTHER	\$111.31	0.01%	544 VERMONT ST
4011-045 Zone 2	4011 -043	Zone 2	OTHER	\$95.29	0.01%	548 VERMONT ST
4012 - 023 Zone 2	4011 -044	Zone 2	OTHER	\$147.09	0.02%	550 VERMONT ST
4012 - 024 Zone 2 OTHER \$163.56 0.02% \$25-529 UTAH ST 529 4012 - 025 Zone 2 OTHER \$375.38 0.04% \$21 521A 523 UTAH ST 4012 - 028 Zone 2 OTHER \$754.74 0.09% 2255 MARIPOSA ST 4012 - 030 Zone 2 OTHER \$206.83 0.02% 2201 2215 2225 MARIPOSA ST 4013 - 001 Zone 2 OTHER \$333.93 0.04% 2301-2305 MARIPOSA ST 2305 4013 - 002 Zone 2 OTHER \$325.80 0.02% 506-508 UTAH ST 508 4013 - 003 Zone 2 OTHER \$329.38 0.04% 510 UTAH ST 4013 - 003 Zone 2 OTHER \$357.21 0.04% 510 UTAH ST 4013 - 004 Zone 2 OTHER \$357.14 0.03% 516-518 UTAH ST 518 4013 - 005 Zone 2 OTHER \$277.14 0.03% 516-518 UTAH ST 518 4013 - 006 Zone 2 OTHER \$220.35 0.02% 520-522 UTAH ST 522 4013 - 007 Zone 2 OTHER<	4011 -045	Zone 2	OTHER	\$68.15	0.01%	552 VERMONT ST
4012 -025 Zone 2 OTHER \$375.38 0.04% 521 521A 523 UTAH ST 4012 -028 Zone 2 OTHER \$754.74 0.09% 2255 MARIPOSA ST 4012 -030 Zone 2 OTHER \$206.83 0.02% 2201 2215 2225 MARIPOSA ST 4013 -001 Zone 2 OTHER \$333.93 0.04% 2301-2305 MARIPOSA ST 2305 4013 -002 Zone 2 OTHER \$333.93 0.04% 2301-2305 MARIPOSA ST 2305 4013 -003 Zone 2 OTHER \$3215.80 0.02% 506-508 UTAH ST 508 4013 -003 Zone 2 OTHER \$329.38 0.04% 510 UTAH ST 4013 -004 Zone 2 OTHER \$327.21 0.04% 510 UTAH ST 4013 -005 Zone 2 OTHER \$220.35 0.02% 520-522 UTAH ST 522 4013 -006 Zone 2 OTHER \$345.17 0.04% 526-528 UTAH ST 528 4013 -007 Zone 2 OTHER \$193.09 0.02% 534 UTAH ST 4013 -010 Zone 2 OTHER	4012 -023	Zone 2	OTHER	\$182.41	0.02%	531 UTAH ST
4012 - 028 Zone 2 OTHER \$754.74 0.09% 2255 MARIPOSA ST 4012 - 030 Zone 2 OTHER \$206.83 0.02% 2201 2215 2225 MARIPOSA ST 4013 - 001 Zone 2 OTHER \$333.93 0.04% 2301-2305 MARIPOSA ST 2305 4013 - 002 Zone 2 OTHER \$333.93 0.04% 2301-2305 MARIPOSA ST 2305 4013 - 002 Zone 2 OTHER \$215.80 0.02% 506-508 UTAH ST 508 4013 - 003 Zone 2 OTHER \$329.38 0.04% 510 UTAH ST 4013 - 004 Zone 2 OTHER \$357.21 0.04% 514 UTAH ST 4013 - 005 Zone 2 OTHER \$277.14 0.03% 516-518 UTAH ST 518 4013 - 006 Zone 2 OTHER \$220.35 0.02% \$20-522 UTAH ST 522 4013 - 007 Zone 2 OTHER \$345.17 0.04% \$26-528 UTAH ST 528 4013 - 008 Zone 2 OTHER \$193.09 0.02% \$34 UTAH ST 4013 - 009 Zone 2 OTHER <td>4012 -024</td> <td>Zone 2</td> <td>OTHER</td> <td>\$163.56</td> <td>0.02%</td> <td>525-529 UTAH ST 529</td>	4012 -024	Zone 2	OTHER	\$163.56	0.02%	525-529 UTAH ST 529
4012 -030 Zone 2 OTHER \$206.83 0.02% 2201 2215 2225 MARIPOSA ST 4013 -001 Zone 2 OTHER \$333.93 0.04% 2301-2305 MARIPOSA ST 2305 4013 -002 Zone 2 OTHER \$215.80 0.02% 506-508 UTAH ST 508 4013 -003 Zone 2 OTHER \$329.38 0.04% 510 UTAH ST 4013 -004 Zone 2 OTHER \$357.21 0.04% 514 UTAH ST 4013 -005 Zone 2 OTHER \$277.14 0.03% 516-518 UTAH ST 518 4013 -006 Zone 2 OTHER \$220.35 0.02% 520-522 UTAH ST 522 4013 -007 Zone 2 OTHER \$345.17 0.04% 526-528 UTAH ST 528 4013 -008 Zone 2 OTHER \$257.71 0.03% 530 UTAH ST 4013 -009 Zone 2 OTHER \$193.09 0.02% 534 UTAH ST 4013 -010 Zone 2 OTHER \$152.77 0.02% 538 UTAH ST 4013 -011 Zone 2 OTHER \$141.98	4012 -025	Zone 2	OTHER	\$375.38	0.04%	521 521A 523 UTAH ST
4013 - 001 Zone 2 OTHER \$333.93 0.04% 2301-2305 MARIPOSA ST 2305 4013 - 002 Zone 2 OTHER \$215.80 0.02% 506-508 UTAH ST 508 4013 - 003 Zone 2 OTHER \$329.38 0.04% 510 UTAH ST 4013 - 004 Zone 2 OTHER \$357.21 0.04% 514 UTAH ST 4013 - 005 Zone 2 OTHER \$277.14 0.03% 516-518 UTAH ST 518 4013 - 006 Zone 2 OTHER \$220.35 0.02% 520-522 UTAH ST 522 4013 - 007 Zone 2 OTHER \$345.17 0.04% 526-528 UTAH ST 528 4013 - 008 Zone 2 OTHER \$345.17 0.04% 526-528 UTAH ST 528 4013 - 009 Zone 2 OTHER \$193.09 0.02% 534 UTAH ST 4013 - 010 Zone 2 OTHER \$152.77 0.02% 538 UTAH ST 4013 - 011 Zone 2 OTHER \$141.98 0.02% 542 UTAH ST 4013 - 012 Zone 2 OTHER \$177.19	4012 -028	Zone 2	OTHER	\$754.74	0.09%	2255 MARIPOSA ST
4013 -002 Zone 2 OTHER \$215.80 0.02% 506-508 UTAH ST 508 4013 -003 Zone 2 OTHER \$329.38 0.04% 510 UTAH ST 4013 -004 Zone 2 OTHER \$357.21 0.04% 514 UTAH ST 4013 -005 Zone 2 OTHER \$277.14 0.03% 516-518 UTAH ST 518 4013 -006 Zone 2 OTHER \$220.35 0.02% 520-522 UTAH ST 522 4013 -007 Zone 2 OTHER \$345.17 0.04% 526-528 UTAH ST 528 4013 -008 Zone 2 OTHER \$257.71 0.03% 530 UTAH ST 4013 -009 Zone 2 OTHER \$193.09 0.02% 534 UTAH ST 4013 -010 Zone 2 OTHER \$152.77 0.02% 538 UTAH ST 4013 -011 Zone 2 OTHER \$141.98 0.02% 542 UTAH ST 4013 -012 Zone 2 OTHER \$177.19 0.02% 546 UTAH ST 4013 -013 Zone 2 OTHER \$145.16 0.02% <td< td=""><td>4012 -030</td><td>Zone 2</td><td>OTHER</td><td>\$206.83</td><td>0.02%</td><td>2201 2215 2225 MARIPOSA ST</td></td<>	4012 -030	Zone 2	OTHER	\$206.83	0.02%	2201 2215 2225 MARIPOSA ST
4013 -003 Zone 2 OTHER \$329.38 0.04% \$510 UTAH ST 4013 -004 Zone 2 OTHER \$357.21 0.04% \$14 UTAH ST 4013 -005 Zone 2 OTHER \$277.14 0.03% \$516-518 UTAH ST 518 4013 -006 Zone 2 OTHER \$220.35 0.02% \$20-522 UTAH ST 522 4013 -007 Zone 2 OTHER \$345.17 0.04% \$26-528 UTAH ST 528 4013 -008 Zone 2 OTHER \$257.71 0.03% \$30 UTAH ST 4013 -009 Zone 2 OTHER \$193.09 0.02% \$34 UTAH ST 4013 -010 Zone 2 OTHER \$152.77 0.02% \$38 UTAH ST 4013 -011 Zone 2 OTHER \$141.98 0.02% \$42 UTAH ST 4013 -012 Zone 2 OTHER \$177.19 0.02% \$54 UTAH ST 4013 -013 Zone 2 OTHER \$145.16 0.02% \$50 UTAH ST 4013 -014 Zone 2 OTHER \$799.88 0.08% \$86-5	4013 -001	Zone 2	OTHER	\$333.93	0.04%	2301-2305 MARIPOSA ST 2305
4013 -004 Zone 2 OTHER \$357.21 0.04% 514 UTAH ST 4013 -005 Zone 2 OTHER \$277.14 0.03% 516-518 UTAH ST 518 4013 -006 Zone 2 OTHER \$220.35 0.02% 520-522 UTAH ST 522 4013 -007 Zone 2 OTHER \$345.17 0.04% 526-528 UTAH ST 528 4013 -008 Zone 2 OTHER \$257.71 0.03% 530 UTAH ST 4013 -009 Zone 2 OTHER \$193.09 0.02% 534 UTAH ST 4013 -010 Zone 2 OTHER \$193.09 0.02% 538 UTAH ST 4013 -011 Zone 2 OTHER \$152.77 0.02% 538 UTAH ST 4013 -011 Zone 2 OTHER \$141.98 0.02% 542 UTAH ST 4013 -012 Zone 2 OTHER \$177.19 0.02% 546 UTAH ST 4013 -013 Zone 2 OTHER \$145.16 0.02% 550 UTAH ST 4013 -014 Zone 2 OTHER \$709.88 0.08% 586-592	4013 -002	Zone 2	OTHER	\$215.80	0.02%	506-508 UTAH ST 508
4013 -005 Zone 2 OTHER \$277.14 0.03% 516-518 UTAH ST 518 4013 -006 Zone 2 OTHER \$220.35 0.02% 520-522 UTAH ST 522 4013 -007 Zone 2 OTHER \$345.17 0.04% 526-528 UTAH ST 528 4013 -008 Zone 2 OTHER \$257.71 0.03% 530 UTAH ST 4013 -009 Zone 2 OTHER \$193.09 0.02% 534 UTAH ST 4013 -010 Zone 2 OTHER \$152.77 0.02% 538 UTAH ST 4013 -011 Zone 2 OTHER \$141.98 0.02% 542 UTAH ST 4013 -012 Zone 2 OTHER \$177.19 0.02% 546 UTAH ST 4013 -013 Zone 2 OTHER \$145.16 0.02% 550 UTAH ST 4013 -014 Zone 2 OTHER \$799.88 0.08% 586-592 UTAH ST 592 4013 -015 Zone 2 OTHER \$572.45 0.06% 593-595 POTRERO AVE 595 4013 -015A Zone 2 OTHER \$491.69 0.06% <td>4013 -003</td> <td>Zone 2</td> <td>OTHER</td> <td>\$329.38</td> <td>0.04%</td> <td>510 UTAH ST</td>	4013 -003	Zone 2	OTHER	\$329.38	0.04%	510 UTAH ST
4013 -006 Zone 2 OTHER \$220.35 0.02% \$20-522 UTAH ST 522 4013 -007 Zone 2 OTHER \$345.17 0.04% \$26-528 UTAH ST 528 4013 -008 Zone 2 OTHER \$257.71 0.03% \$30 UTAH ST 4013 -009 Zone 2 OTHER \$193.09 0.02% \$34 UTAH ST 4013 -010 Zone 2 OTHER \$152.77 0.02% \$38 UTAH ST 4013 -011 Zone 2 OTHER \$141.98 0.02% \$42 UTAH ST 4013 -012 Zone 2 OTHER \$177.19 0.02% \$46 UTAH ST 4013 -013 Zone 2 OTHER \$145.16 0.02% \$50 UTAH ST 4013 -014 Zone 2 OTHER \$709.88 0.08% \$86-592 UTAH ST 592 4013 -015 Zone 2 OTHER \$572.45 0.06% 593-595 POTRERO AVE 595 4013 -015A Zone 2 OTHER \$491.69 0.06% 585-587 POTRERO AVE 587 4013 -017A Zone 2 IND \$213.87 0.02%<	4013 -004	Zone 2	OTHER	\$357.21	0.04%	514 UTAH ST
4013 -007 Zone 2 OTHER \$345.17 0.04% 526-528 UTAH ST 528 4013 -008 Zone 2 OTHER \$257.71 0.03% 530 UTAH ST 4013 -009 Zone 2 OTHER \$193.09 0.02% 534 UTAH ST 4013 -010 Zone 2 OTHER \$152.77 0.02% 538 UTAH ST 4013 -011 Zone 2 OTHER \$141.98 0.02% 542 UTAH ST 4013 -012 Zone 2 OTHER \$177.19 0.02% 546 UTAH ST 4013 -013 Zone 2 OTHER \$145.16 0.02% 550 UTAH ST 4013 -014 Zone 2 OTHER \$709.88 0.08% 586-592 UTAH ST 592 4013 -015 Zone 2 OTHER \$572.45 0.06% 593-595 POTRERO AVE 595 4013 -015A Zone 2 OTHER \$491.69 0.06% 585-587 POTRERO AVE 587 4013 -018 Zone 2 IND \$213.87 0.02% 519 POTRERO AVE 4013 -019 Zone 2 OTHER \$275.32 0.03%	4013 -005	Zone 2	OTHER	\$277.14	0.03%	516-518 UTAH ST 518
4013 -008 Zone 2 OTHER \$257.71 0.03% 530 UTAH ST 4013 -009 Zone 2 OTHER \$193.09 0.02% 534 UTAH ST 4013 -010 Zone 2 OTHER \$152.77 0.02% 538 UTAH ST 4013 -011 Zone 2 OTHER \$141.98 0.02% 542 UTAH ST 4013 -012 Zone 2 OTHER \$177.19 0.02% 546 UTAH ST 4013 -013 Zone 2 OTHER \$145.16 0.02% 550 UTAH ST 4013 -014 Zone 2 OTHER \$709.88 0.08% 586-592 UTAH ST 592 4013 -015 Zone 2 OTHER \$572.45 0.06% 593-595 POTRERO AVE 595 4013 -015A Zone 2 OTHER \$491.69 0.06% 585-587 POTRERO AVE 587 4013 -017A Zone 2 IND \$212.96 0.02% 579 POTRERO AVE 4013 -018 Zone 2 IND \$213.87 0.02% 519 POTRERO AVE 4013 -019 Zone 2 OTHER \$275.32 0.03%	4013 -006	Zone 2	OTHER	\$220.35	0.02%	520-522 UTAH ST 522
4013 -009 Zone 2 OTHER \$193.09 0.02% 534 UTAH ST 4013 -010 Zone 2 OTHER \$152.77 0.02% 538 UTAH ST 4013 -011 Zone 2 OTHER \$141.98 0.02% 542 UTAH ST 4013 -012 Zone 2 OTHER \$177.19 0.02% 546 UTAH ST 4013 -013 Zone 2 OTHER \$145.16 0.02% 550 UTAH ST 4013 -014 Zone 2 OTHER \$709.88 0.08% 586-592 UTAH ST 592 4013 -015 Zone 2 OTHER \$572.45 0.06% 593-595 POTRERO AVE 595 4013 -015A Zone 2 OTHER \$491.69 0.06% 585-587 POTRERO AVE 587 4013 -017A Zone 2 IND \$212.96 0.02% 579 POTRERO AVE 4013 -018 Zone 2 IND \$213.87 0.02% 519 POTRERO AVE 4013 -019 Zone 2 OTHER \$275.32 0.03% 517 POTRERO AVE	4013 -007	Zone 2	OTHER	\$345.17	0.04%	526-528 UTAH ST 528
4013 -010 Zone 2 OTHER \$152.77 0.02% 538 UTAH ST 4013 -011 Zone 2 OTHER \$141.98 0.02% 542 UTAH ST 4013 -012 Zone 2 OTHER \$177.19 0.02% 546 UTAH ST 4013 -013 Zone 2 OTHER \$145.16 0.02% 550 UTAH ST 4013 -014 Zone 2 OTHER \$709.88 0.08% 586-592 UTAH ST 592 4013 -015 Zone 2 OTHER \$572.45 0.06% 593-595 POTRERO AVE 595 4013 -015A Zone 2 OTHER \$491.69 0.06% 585-587 POTRERO AVE 587 4013 -017A Zone 2 IND \$212.96 0.02% 579 POTRERO AVE 4013 -018 Zone 2 IND \$213.87 0.02% 519 POTRERO AVE 4013 -019 Zone 2 OTHER \$275.32 0.03% 517 POTRERO AVE	4013 -008	Zone 2	OTHER	\$257.71	0.03%	530 UTAH ST
4013 -011 Zone 2 OTHER \$141.98 0.02% 542 UTAH ST 4013 -012 Zone 2 OTHER \$177.19 0.02% 546 UTAH ST 4013 -013 Zone 2 OTHER \$145.16 0.02% 550 UTAH ST 4013 -014 Zone 2 OTHER \$709.88 0.08% 586-592 UTAH ST 592 4013 -015 Zone 2 OTHER \$572.45 0.06% 593-595 POTRERO AVE 595 4013 -015A Zone 2 OTHER \$491.69 0.06% 585-587 POTRERO AVE 587 4013 -017A Zone 2 IND \$212.96 0.02% 579 POTRERO AVE 4013 -018 Zone 2 IND \$213.87 0.02% 519 POTRERO AVE 4013 -019 Zone 2 OTHER \$275.32 0.03% 517 POTRERO AVE	4013 -009	Zone 2	OTHER	\$193.09	0.02%	534 UTAH ST
4013 -012 Zone 2 OTHER \$177.19 0.02% 546 UTAH ST 4013 -013 Zone 2 OTHER \$145.16 0.02% 550 UTAH ST 4013 -014 Zone 2 OTHER \$709.88 0.08% 586-592 UTAH ST 592 4013 -015 Zone 2 OTHER \$572.45 0.06% 593-595 POTRERO AVE 595 4013 -015A Zone 2 OTHER \$491.69 0.06% 585-587 POTRERO AVE 587 4013 -017A Zone 2 IND \$212.96 0.02% 579 POTRERO AVE 4013 -018 Zone 2 IND \$213.87 0.02% 519 POTRERO AVE 4013 -019 Zone 2 OTHER \$275.32 0.03% 517 POTRERO AVE	4013 -010	Zone 2	OTHER	\$152.77	0.02%	538 UTAH ST
4013 -013 Zone 2 OTHER \$145.16 0.02% 550 UTAH ST 4013 -014 Zone 2 OTHER \$709.88 0.08% 586-592 UTAH ST 592 4013 -015 Zone 2 OTHER \$572.45 0.06% 593-595 POTRERO AVE 595 4013 -015A Zone 2 OTHER \$491.69 0.06% 585-587 POTRERO AVE 587 4013 -017A Zone 2 IND \$212.96 0.02% 579 POTRERO AVE 4013 -018 Zone 2 IND \$213.87 0.02% 519 POTRERO AVE 4013 -019 Zone 2 OTHER \$275.32 0.03% 517 POTRERO AVE	4013 -011	Zone 2	OTHER	\$141.98	0.02%	542 UTAH ST
4013 -014 Zone 2 OTHER \$709.88 0.08% 586-592 UTAH ST 592 4013 -015 Zone 2 OTHER \$572.45 0.06% 593-595 POTRERO AVE 595 4013 -015A Zone 2 OTHER \$491.69 0.06% 585-587 POTRERO AVE 587 4013 -017A Zone 2 IND \$212.96 0.02% 579 POTRERO AVE 4013 -018 Zone 2 IND \$213.87 0.02% 519 POTRERO AVE 4013 -019 Zone 2 OTHER \$275.32 0.03% 517 POTRERO AVE	4013 -012	Zone 2	OTHER	\$177.19	0.02%	546 UTAH ST
4013 -015 Zone 2 OTHER \$572.45 0.06% 593-595 POTRERO AVE 595 4013 -015A Zone 2 OTHER \$491.69 0.06% 585-587 POTRERO AVE 587 4013 -017A Zone 2 IND \$212.96 0.02% 579 POTRERO AVE 4013 -018 Zone 2 IND \$213.87 0.02% 519 POTRERO AVE 4013 -019 Zone 2 OTHER \$275.32 0.03% 517 POTRERO AVE	4013 -013	Zone 2	OTHER	\$145.16	0.02%	550 UTAH ST
4013 -015A Zone 2 OTHER \$491.69 0.06% 585-587 POTRERO AVE 587 4013 -017A Zone 2 IND \$212.96 0.02% 579 POTRERO AVE 4013 -018 Zone 2 IND \$213.87 0.02% 519 POTRERO AVE 4013 -019 Zone 2 OTHER \$275.32 0.03% 517 POTRERO AVE	4013 -014	Zone 2	OTHER	\$709.88	0.08%	586-592 UTAH ST 592
4013 -017A Zone 2 IND \$212.96 0.02% 579 POTRERO AVE 4013 -018 Zone 2 IND \$213.87 0.02% 519 POTRERO AVE 4013 -019 Zone 2 OTHER \$275.32 0.03% 517 POTRERO AVE	4013 -015	Zone 2	OTHER	\$572.45	0.06%	593-595 POTRERO AVE 595
4013 -018 Zone 2 IND \$213.87 0.02% 519 POTRERO AVE 4013 -019 Zone 2 OTHER \$275.32 0.03% 517 POTRERO AVE	4013 -015A	Zone 2	OTHER	\$491.69	0.06%	585-587 POTRERO AVE 587
4013 -019 Zone 2 OTHER \$275.32 0.03% 517 POTRERO AVE	4013 -017A	Zone 2	IND	\$212.96	0.02%	579 POTRERO AVE
	4013 -018	Zone 2	IND	\$213.87	0.02%	519 POTRERO AVE
4013 -020 Zone 2 OTHER \$275.32 0.03% 515 POTRERO AVE	4013 -019	Zone 2	OTHER	\$275.32	0.03%	517 POTRERO AVE
	4013 -020	Zone 2	OTHER	\$275.32	0.03%	515 POTRERO AVE
4013 - 021 Zone 2 OTHER \$275.32 0.03% 513 POTRERO AVE	4013 -021	Zone 2	OTHER	\$275.32	0.03%	513 POTRERO AVE

	1				
4013 -022	Zone 2	OTHER	\$366.18	0.04%	511 POTRERO AVE
4013 -023	Zone 2	OTHER	\$563.70	0.06%	509 POTRERO AVE
4013 -024	Zone 2	OTHER	\$192.41	0.02%	507 POTRERO AVE
4013 -024A	Zone 2	OTHER	\$194.45	0.02%	505 POTRERO AVE
4013 -024C	Zone 2	OTHER	\$161.06	0.02%	2325 MARIPOSA ST
4013 -025	Zone 2	OTHER	\$452.16	0.05%	2375 MARIPOSA ST
4013 -026	Zone 2	OTHER	\$378.22	0.04%	2365 MARIPOSA ST
4013 -027	Zone 2	OTHER	\$378.22	0.04%	2345 MARIPOSA ST
4013 -031	Zone 2	OTHER	\$213.53	0.02%	2418-2420 18TH ST 2420
4013 -032	Zone 2	OTHER	\$213.53	0.02%	2412-2414 18TH ST 2414
4026 -008	Zone 2	OTHER	\$474.54	0.05%	601 POTRERO AVE
4026 -009	Zone 2	OTHER	\$124.94	0.01%	2441 18TH ST
4026 -010	Zone 2	OTHER	\$124.94	0.01%	2421 18TH ST
4026 -011	Zone 2	OTHER	\$246.02	0.03%	2419 18TH ST
4026 -012	Zone 2	OTHER	\$216.48	0.02%	2415-2417 18TH ST 2417
4026 -013	Zone 2	OTHER	\$151.86	0.02%	2409 18TH ST
4026 -015	Zone 2	OTHER	\$764.85	0.09%	625-635 POTRERO AVE 635
4026 -017	Zone 2	OTHER	\$249.76	0.03%	2405 18TH ST
4027 -003	Zone 2	OTHER	\$229.09	0.03%	610A 1/2 SAN BRUNO AVE
4027 -004	Zone 2	OTHER	\$229.09	0.03%	612 SAN BRUNO AVE 612
4027 -006	Zone 2	OTHER	\$279.98	0.03%	616 SAN BRUNO AVE
4027 -007	Zone 2	OTHER	\$256.92	0.03%	618 SAN BRUNO AVE
4027 -009	Zone 2	OTHER	\$142.77	0.02%	624 SAN BRUNO AVE
4027 -010	Zone 2	OTHER	\$253.97	0.03%	628 SAN BRUNO AVE
4027 -011	Zone 2	OTHER	\$349.26	0.04%	630 SAN BRUNO AVE
4027 -012	Zone 2	OTHER	\$498.16	0.06%	632 SAN BRUNO AVE
4027 -013	Zone 2	OTHER	\$241.93	0.03%	634 SAN BRUNO AVE
4027 -015	Zone 2	OTHER	\$224.66	0.03%	2324 19TH ST
4027 -021	Zone 2	OTHER	\$364.59	0.04%	2334 19TH ST
4027 -022	Zone 2	OTHER	\$228.07	0.03%	2310 19TH ST
4027 -023	Zone 2	OTHER	\$225.23	0.03%	636 SAN BRUNO AVE
4027 -024	Zone 2	OTHER	\$306.67	0.03%	620 SAN BRUNO AVE 620
4027 -026	Zone 2	OTHER	\$164.69	0.02%	622A SAN BRUNO AVE
4027 -027	Zone 2	OTHER	\$209.33	0.02%	622B SAN BRUNO AVE 622
4027 -037	Zone 2	OTHER	\$127.78	0.01%	614 SAN BRUNO AVE
4027 -038	Zone 2	OTHER	\$109.72	0.01%	614A SAN BRUNO AVE
4028 -001	Zone 2	OTHER	\$1,131.03	0.13%	600-604 VERMONT ST 604
4028 -001B	Zone 2	OTHER	\$329.38	0.04%	612-614 VERMONT ST 614
4028 -001C	Zone 2	OTHER	\$286.22	0.03%	618-620 VERMONT ST 620
4028 -001D	Zone 2	OTHER	\$212.85	0.02%	674 VERMONT ST
4028 -001E	Zone 2	OTHER	\$772.57	0.09%	698 VERMONT ST
4028 -001F	Zone 2	OTHER	\$140.84	0.02%	2218-2220 19TH ST 2220
4028 -001G	Zone 2	OTHER	\$127.78	0.01%	678 VERMONT ST
4028 -001H	Zone 2	OTHER	\$153.33	0.02%	624 VERMONT ST
4028 -0011	Zone 2	OTHER	\$501.80	0.06%	630-632 VERMONT ST 632
4028 -001J	Zone 2	OTHER	\$447.73	0.05%	636 VERMONT ST
4028 -001K	Zone 2	OTHER	\$266.91	0.03%	642-644 VERMONT ST 644
4028 -001N	Zone 2	OTHER	\$307.80	0.03%	660 VERMONT ST
4028 -0010	Zone 2	OTHER	\$422.52	0.05%	666-668 VERMONT ST 668
4028 -0010	Zone 2	OTHER	\$100.18	0.01%	2240 19TH ST
4028 -002	Zone 2	OTHER	\$143.79	0.01%	2242 19TH ST
4028 -003		OTHER	\$148.45	0.02%	2244 19TH ST
+020-004	Zone 2	OTTILIN	Ş140.4 <u>5</u>	0.0270	4477 17111 JI

4028 -006	Zone 2	OTHER	\$108.13	0.01%	635 SAN BRUNO AVE
4028 -007	Zone 2	OTHER	\$169.80	0.02%	633 SAN BRUNO AVE
4028 -008	Zone 2	OTHER	\$115.17	0.01%	631 SAN BRUNO AVE
4028 -008A	Zone 2	OTHER	\$193.09	0.02%	627 SAN BRUNO AVE
4028 -009	Zone 2	OTHER	\$112.67	0.01%	623 SAN BRUNO AVE
4028 -010	Zone 2	OTHER	\$145.95	0.02%	619 SAN BRUNO AVE
4028 -011	Zone 2	OTHER	\$181.16	0.02%	615 SAN BRUNO AVE
4028 -012	Zone 2	OTHER	\$236.25	0.03%	611 SAN BRUNO AVE
4028 -013	Zone 2	OTHER	\$341.31	0.04%	609 SAN BRUNO AVE
4028 -014	Zone 2	OTHER	\$155.04	0.02%	607 SAN BRUNO AVE
4028 -015	Zone 2	OTHER	\$216.37	0.02%	605 SAN BRUNO AVE 605
4028 -016	Zone 2	OTHER	\$144.82	0.02%	603 SAN BRUNO AVE
4028 -017	Zone 2	OTHER	\$467.04	0.05%	2245 18TH ST
4028 -031	Zone 2	OTHER	\$151.18	0.02%	654 VERMONT ST
4028 -032	Zone 2	OTHER	\$141.86	0.02%	656 VERMONT ST
4028 -033	Zone 2	OTHER	\$49.18	0.01%	658 VERMONT ST
4028 -034	Zone 2	OTHER	\$89.61	0.01%	681 SAN BRUNO AVE
4028 -035	Zone 2	OTHER	\$128.46	0.01%	2246 19TH ST
4028 -036	Zone 2	OTHER	\$97.11	0.01%	2248 19TH ST
4028 -039	Zone 2	OTHER	\$141.41	0.02%	648-650 VERMONT ST 650
4028 -040	Zone 2	OTHER	\$152.77	0.02%	648-650 VERMONT ST 650
4029 -018	Zone 2	OTHER	\$215.12	0.02%	2145 18TH ST
4029 -019	Zone 2	OTHER	\$175.48	0.02%	2137 18TH ST
4029 -020	Zone 2	OTHER	\$208.99	0.02%	2131 18TH ST
4029 -021	Zone 2	OTHER	\$279.64	0.03%	2125 18TH ST
4041 -009	Zone 1	OTHER	\$14,391.70	1.63%	680 INDIANA ST
4041 -010	Zone 1	IND	\$283.93	0.03%	600 INDIANA ST
4043 -001	Zone 1	OTHER	\$275.98	0.03%	700 TENNESSEE ST
4043 -002	Zone 1	OTHER	\$170.13	0.02%	704 TENNESSEE ST
4043 -003	Zone 1	OTHER	\$525.85	0.06%	712 TENNESSEE ST
4043 -004	Zone 1	OTHER	\$275.98	0.03%	718-720 TENNESSEE ST 720
4043 -005A	Zone 1	OTHER	\$257.81	0.03%	730-732 TENNESSEE ST 732
4043 -005A	Zone 1	OTHER	\$477.01	0.05%	740 TENNESSEE ST
4043 -000 4043 -011B	Zone 1	OTHER	\$511.08	0.06%	790 TENNESSEE ST
4043 -011B	Zone 1	OTHER	\$3,730.89	0.42%	601 MINNESOTA ST
4043 -0127	Zone 1	IND	\$354.63	0.42%	725 18TH ST
4043 -013	Zone 1	IND	\$283.71	0.03%	760 TENNESSEE ST
4043 -014	Zone 1	IND	\$283.71	0.03%	780 TENNESSEE ST
4043 -015		OTHER		0.26%	695 MINNESOTA ST
4043 -010	Zone 1		\$2,271.81		
	Zone 1	OTHER	\$130.84	0.01%	724 TENNESSEE ST
4043 -062	Zone 1	OTHER	\$118.23	0.01%	726 TENNESSEE ST
4044 -003	Zone 1	OTHER	\$594.22	0.07%	2146-2148 3RD ST 2148
4044 -004	Zone 1	OTHER	\$340.72	0.04%	2150-2152 3RD ST 2152
4044 -013	Zone 1	OTHER	\$9,301.67	1.05%	777 TENNESSEE ST
4044 -018	Zone 1	OTHER	\$154.57	0.02%	755 TENNESSEE ST 1
4044 -019	Zone 1	OTHER	\$155.14	0.02%	755 TENNESSEE ST 2
4044 -020	Zone 1	OTHER	\$155.14	0.02%	755 TENNESSEE ST 3
4044 -021	Zone 1	OTHER	\$155.14	0.02%	755 TENNESSEE ST 4
4044 -022	Zone 1	OTHER	\$155.71	0.02%	755 TENNESSEE ST 5
4044 -023	Zone 1	OTHER	\$152.87	0.02%	755 TENNESSEE ST #6
4044 -024	Zone 1	OTHER	\$149.58	0.02%	755 TENNESSEE ST #7
4044 -025	Zone 1	OTHER	\$150.26	0.02%	755 TENNESSEE ST #8

4044 -026	Zone 1	OTHER	\$148.55	0.02%	755 TENNESSEE ST #9
4044 -027	Zone 1	OTHER	\$157.07	0.02%	755 TENNESSEE ST 10
4044 -028	Zone 1	OTHER	\$157.07	0.02%	755 TENNESSEE ST 11
4044 -029	Zone 1	OTHER	\$119.03	0.01%	755 TENNESSEE ST 12
4044 -031	Zone 1	OTHER	\$270.87	0.03%	638 19TH ST C-1
4044 -032	Zone 1	OTHER	\$127.54	0.01%	638 19TH ST C-2
4044 -033	Zone 1	OTHER	\$108.69	0.01%	638 19TH ST C-3
4044 -034	Zone 1	OTHER	\$171.95	0.02%	638 19TH ST #1
4044 -035	Zone 1	OTHER	\$171.95	0.02%	638 19TH ST #2
4044 -036	Zone 1	OTHER	\$177.06	0.02%	638 19TH ST #3
4044 -037	Zone 1	OTHER	\$182.29	0.02%	638 19TH ST #4
4044 -038	Zone 1	OTHER	\$182.40	0.02%	638 19TH ST #5
4044 -039	Zone 1	OTHER	\$182.40	0.02%	638 19TH ST #6
4044 -040	Zone 1	OTHER	\$178.88	0.02%	638 19TH ST #7
4044 -041	Zone 1	OTHER	\$156.85	0.02%	638 19TH ST #8
4044 -042	Zone 1	OTHER	\$168.66	0.02%	638 19TH ST #9
4044 -043	Zone 1	OTHER	\$166.61	0.02%	638 19TH ST #10
4044 -044	Zone 1	OTHER	\$169.22	0.02%	638 19TH ST #11
4044 -045	Zone 1	OTHER	\$166.61	0.02%	638 19TH ST #12
4044 -046	Zone 1	OTHER	\$169.22	0.02%	638 19TH ST #13
4044 -047	Zone 1	OTHER	\$166.61	0.02%	638 19TH ST #14
4044 -048	Zone 1	OTHER	\$151.62	0.02%	638 19TH ST #15
4044 -049	Zone 1	OTHER	\$164.00	0.02%	638 19TH ST #16
4044 -050	Zone 1	OTHER	\$152.76	0.02%	638 19TH ST #17
4044 -051	Zone 1	OTHER	\$158.21	0.02%	638 19TH ST #18
4045 -007	Zone 1	VACANT	\$1,727.45	0.20%	500 19TH ST
4045 -008	Zone 1	OTHER	\$190.80	0.02%	700 ILLINOIS ST #1
4045 -009	Zone 1	OTHER	\$81.09	0.01%	700 ILLINOIS ST #2
4045 -010	Zone 1	OTHER	\$82.11	0.01%	700 ILLINOIS ST #3
4045 -011	Zone 1	OTHER	\$105.74	0.01%	700 ILLINOIS ST #4
4045 -012	Zone 1	OTHER	\$103.69	0.01%	700 ILLINOIS ST #5
4045 -013	Zone 1	OTHER	\$103.69	0.01%	700 ILLINOIS ST #6
4045 -014	Zone 1	OTHER	\$102.10	0.01%	700 ILLINOIS ST #7
4045 -015	Zone 1	OTHER	\$98.01	0.01%	700 ILLINOIS ST #108
4045 -016	Zone 1	OTHER	\$80.75	0.01%	700 ILLINOIS ST #109
4045 -017	Zone 1	OTHER	\$210.91	0.02%	700 ILLINOIS ST #10
4045 -018	Zone 1	OTHER	\$243.62	0.03%	700 ILLINOIS ST #201
4045 -019	Zone 1	OTHER	\$160.82	0.02%	700 ILLINOIS ST #12
4045 -020	Zone 1	OTHER	\$172.29	0.02%	700 ILLINOIS ST #13
4045 -021	Zone 1	OTHER	\$220.67	0.03%	700 ILLINOIS ST #204
4045 -022	Zone 1	OTHER	\$211.02	0.02%	700 ILLINOIS ST #15
4045 -023	Zone 1	OTHER	\$211.47	0.02%	700 ILLINOIS ST #206
4045 -024	Zone 1	OTHER	\$211.93	0.02%	700 ILLINOIS ST #17
4045 -025	Zone 1	OTHER	\$206.70	0.02%	700 ILLINOIS ST #18
4045 -026	Zone 1	OTHER	\$162.52	0.02%	700 ILLINOIS ST #19
4045 -027	Zone 1	OTHER	\$247.59	0.03%	700 ILLINOIS ST #20
4045 -041	Zone 1	OTHER	\$13,310.59	1.51%	2121 3RD ST
4045 -148	Zone 1	OTHER	\$146.74	0.02%	2175 3RD ST #C-1
4045 -149	Zone 1	OTHER	\$112.89	0.01%	2179 3RD ST #C-2
4045 -150	Zone 1	OTHER	\$285.86	0.03%	2179 3RD ST #C-3
4045 -155	Zone 1	OTHER	\$115.85	0.01%	2177 3RD ST #102
4045 -156	Zone 1	OTHER	\$94.04	0.01%	2177 3RD ST #102 2177 3RD ST #104
10-13 130	20110 1	UTITEN	40.44ر	0.01/0	Σ11, 3ΝΟ 31 HIOT

r	ı				
4045 -157	Zone 1	OTHER	\$144.58	0.02%	2177 3RD ST #106
4045 -158	Zone 1	OTHER	\$99.60	0.01%	2177 3RD ST #108
4045 -159	Zone 1	OTHER	\$156.28	0.02%	2177 3RD ST #121
4045 -160	Zone 1	OTHER	\$138.90	0.02%	2177 3RD ST #122
4045 -161	Zone 1	OTHER	\$156.39	0.02%	2177 3RD ST #125
4045 -162	Zone 1	OTHER	\$137.20	0.02%	2177 3RD ST #202
4045 -163	Zone 1	OTHER	\$77.34	0.01%	2177 3RD ST #204
4045 -164	Zone 1	OTHER	\$108.80	0.01%	2177 3RD ST #206
4045 -165	Zone 1	OTHER	\$78.48	0.01%	2177 3RD ST #208
4045 -166	Zone 1	OTHER	\$59.06	0.01%	2177 3RD ST #213
4045 -167	Zone 1	OTHER	\$113.80	0.01%	2177 3RD ST #214
4045 -168	Zone 1	OTHER	\$131.06	0.01%	2177 3RD ST #215
4045 -169	Zone 1	OTHER	\$161.27	0.02%	2177 3RD ST #221
4045 -170	Zone 1	OTHER	\$73.94	0.01%	2177 3RD ST #222
4045 -171	Zone 1	OTHER	\$74.28	0.01%	2177 3RD ST #223
4045 -172	Zone 1	OTHER	\$73.14	0.01%	2177 3RD ST #224
4045 -173	Zone 1	OTHER	\$161.27	0.02%	2177 3RD ST #225
4045 -174	Zone 1	OTHER	\$120.39	0.01%	2177 3RD ST #301
4045 -175	Zone 1	OTHER	\$111.42	0.01%	2177 3RD ST #302
4045 -176	Zone 1	OTHER	\$81.66	0.01%	2177 3RD ST #303
4045 -177	Zone 1	OTHER	\$77.91	0.01%	2177 3RD ST #304
4045 -178	Zone 1	OTHER	\$81.66	0.01%	2177 3RD ST #305
4045 -179	Zone 1	OTHER	\$108.80	0.01%	2177 3RD ST #306
4045 -180	Zone 1	OTHER	\$58.49	0.01%	2177 3RD ST #307
4045 -181	Zone 1	OTHER	\$78.48	0.01%	2177 3RD ST #308
4045 -182	Zone 1	OTHER	\$81.43	0.01%	2177 3RD ST #309
4045 -183	Zone 1	OTHER	\$85.29	0.01%	2177 3RD ST #311
4045 -184	Zone 1	OTHER	\$125.84	0.01%	2177 3RD ST #312
4045 -185	Zone 1	OTHER	\$57.01	0.01%	2177 3RD ST #313
4045 -186	Zone 1	OTHER	\$113.80	0.01%	2177 3RD ST #314
4045 -187	Zone 1	OTHER	\$131.18	0.01%	2177 3RD ST #315
4045 -188	Zone 1	OTHER	\$161.27	0.02%	2177 3RD ST #321
4045 -189	Zone 1	OTHER	\$73.94	0.01%	2177 3RD ST #322
4045 -190	Zone 1	OTHER	\$74.28	0.01%	2177 3RD ST #323
4045 -191	Zone 1	OTHER	\$73.14	0.01%	2177 3RD ST #324
4045 -192	Zone 1	OTHER	\$161.27	0.02%	2177 3RD ST #325
4045 -193	Zone 1	OTHER	\$120.39	0.01%	2177 3RD ST #401
4045 -194	Zone 1	OTHER	\$111.42	0.01%	2177 3RD ST #402
4045 -195	Zone 1	OTHER	\$81.66	0.01%	2177 3RD ST #403
4045 -196	Zone 1	OTHER	\$77.91	0.01%	2177 3RD ST #404
4045 -197	Zone 1	OTHER	\$81.66	0.01%	2177 3RD ST #105
4045 -198	Zone 1	OTHER	\$108.80	0.01%	2177 3RD ST #405
4045 -199	Zone 1	OTHER	\$58.49	0.01%	2177 3RD ST #400
4045 -200	Zone 1	OTHER	\$78.48	0.01%	2177 3RD ST #407
4045 -201	Zone 1	OTHER	\$81.43	0.01%	2177 3RD ST #408 2177 3RD ST #409
4045 -202	Zone 1	OTHER	\$85.29	0.01%	2177 3RD ST #405
4045 -203	Zone 1	OTHER	\$125.84	0.01%	2177 3RD ST #411 2177 3RD ST #412
4045 -204	Zone 1	OTHER	\$57.01	0.01%	2177 3RD ST #412 2177 3RD ST #413
4045 -204	Zone 1	OTHER	\$113.80	0.01%	2177 3RD ST #414
4045 -206		OTHER	\$131.18	0.01%	2177 3RD ST #415
4045 -206	Zone 1	OTHER	\$131.18	0.01%	2177 3RD ST #415
	Zone 1				
4045 -208	Zone 1	OTHER	\$73.94	0.01%	2177 3RD ST #422

r	ı				
4045 -209	Zone 1	OTHER	\$74.28	0.01%	2177 3RD ST #423
4045 -210	Zone 1	OTHER	\$73.14	0.01%	2177 3RD ST #424
4045 -211	Zone 1	OTHER	\$161.27	0.02%	2177 3RD ST #425
4045 -212	Zone 1	OTHER	\$120.39	0.01%	2177 3RD ST #501
4045 -213	Zone 1	OTHER	\$111.42	0.01%	2177 3RD ST #502
4045 -214	Zone 1	OTHER	\$81.66	0.01%	2177 3RD ST #503
4045 -215	Zone 1	OTHER	\$77.91	0.01%	2177 3RD ST #504
4045 -216	Zone 1	OTHER	\$81.66	0.01%	2177 3RD ST #505
4045 -217	Zone 1	OTHER	\$108.80	0.01%	2177 3RD ST #506
4045 -218	Zone 1	OTHER	\$58.49	0.01%	2177 3RD ST #507
4045 -219	Zone 1	OTHER	\$78.48	0.01%	2177 3RD ST #508
4045 -220	Zone 1	OTHER	\$81.43	0.01%	2177 3RD ST #509
4045 -221	Zone 1	OTHER	\$85.29	0.01%	2177 3RD ST #511
4045 -222	Zone 1	OTHER	\$125.84	0.01%	2177 3RD ST #512
4045 -223	Zone 1	OTHER	\$57.01	0.01%	2177 3RD ST #513
4045 -224	Zone 1	OTHER	\$113.80	0.01%	2177 3RD ST #514
4045 -225	Zone 1	OTHER	\$131.18	0.01%	2177 3RD ST #515
4045 -226	Zone 1	OTHER	\$161.27	0.02%	2177 3RD ST #521
4045 -227	Zone 1	OTHER	\$73.94	0.01%	2177 3RD ST #522
4045 -228	Zone 1	OTHER	\$74.28	0.01%	2177 3RD ST #523
4045 -229	Zone 1	OTHER	\$73.14	0.01%	2177 3RD ST #524
4045 -230	Zone 1	OTHER	\$161.27	0.02%	2177 3RD ST #525
4045 -231	Zone 1	OTHER	\$120.39	0.01%	2177 3RD ST #601
4045 -232	Zone 1	OTHER	\$111.42	0.01%	2177 3RD ST #602
4045 -233	Zone 1	OTHER	\$81.66	0.01%	2177 3RD ST #603
4045 -234	Zone 1	OTHER	\$77.91	0.01%	2177 3RD ST #604
4045 -235	Zone 1	OTHER	\$81.66	0.01%	2177 3RD ST #605
4045 -236	Zone 1	OTHER	\$108.80	0.01%	2177 3RD ST #606
4045 -237	Zone 1	OTHER	\$58.49	0.01%	2177 3RD ST #607
4045 -238	Zone 1	OTHER	\$78.48	0.01%	2177 3RD ST #608
4045 -239	Zone 1	OTHER	\$81.43	0.01%	2177 3RD ST #609
4045 -240	Zone 1	OTHER	\$85.29	0.01%	2177 3RD ST #611
4045 -241	Zone 1	OTHER	\$125.84	0.01%	2177 3RD ST #612
4045 -242	Zone 1	OTHER	\$57.01	0.01%	2177 3RD ST #613
4045 -243	Zone 1	OTHER	\$113.80	0.01%	2177 3RD ST #614
4045 -244	Zone 1	OTHER	\$131.18	0.01%	2177 3RD ST #615
4045 -245	Zone 1	OTHER	\$161.27	0.02%	2177 3RD ST #621
4045 -246	Zone 1	OTHER	\$73.94	0.01%	2177 3RD ST #622
4045 -247	Zone 1	OTHER	\$74.28	0.01%	2177 3RD ST #623
4045 -248	Zone 1	OTHER	\$73.14	0.01%	2177 3RD ST #624
4045 -249	Zone 1	OTHER	\$161.27	0.02%	2177 3RD ST #625
4045 -250	Zone 1	OTHER	\$120.39	0.01%	2177 3RD ST #701
4045 -251	Zone 1	OTHER	\$111.42	0.01%	2177 3RD ST #702
4045 -252	Zone 1	OTHER	\$81.66	0.01%	2177 3RD ST #702 2177 3RD ST #703
4045 -253	Zone 1	OTHER	\$77.91	0.01%	2177 3RD ST #703
4045 -254	Zone 1	OTHER	\$81.66	0.01%	2177 3RD ST #704 2177 3RD ST #705
4045 -255	Zone 1	OTHER	\$108.80	0.01%	2177 3RD ST #706
4045 -256		OTHER	\$58.49	0.01%	2177 3RD ST #700
4045 -257	Zone 1 Zone 1	OTHER	\$78.48	0.01%	2177 3RD ST #707
4045 -258		OTHER		0.01%	
	Zone 1		\$81.43		2177 3RD ST #709
4045 -259	Zone 1	OTHER	\$85.29	0.01%	2177 3RD ST #711
4045 -260	Zone 1	OTHER	\$125.84	0.01%	2177 3RD ST #712

1045 264	1 74	OTUED	Ć57.04	0.040/	2477 200 CT #742
4045 -261	Zone 1	OTHER	\$57.01	0.01%	2177 3RD ST #713
4045 -262	Zone 1	OTHER	\$113.80	0.01%	2177 3RD ST #714
4045 -263	Zone 1	OTHER	\$131.18	0.01%	2177 3RD ST #715
4045 -264	Zone 1	OTHER	\$166.95	0.02%	2177 3RD ST #721
4045 -265	Zone 1	OTHER	\$73.94	0.01%	2177 3RD ST #722
4045 -266	Zone 1	OTHER	\$74.28	0.01%	2177 3RD ST #723
4045 -267	Zone 1	OTHER	\$73.14	0.01%	2177 3RD ST #724
4045 -268	Zone 1	OTHER	\$168.20	0.02%	2177 3RD ST #725
4058 -002	Zone 1	OTHER	\$1,044.88	0.12%	600-602 20TH ST 602
4058 -005	Zone 1	OTHER	\$1,243.63	0.14%	636-638 20TH ST 638
4058 -009	Zone 1	OTHER	\$5,250.50	0.60%	2203 3RD ST
4058 -010	Zone 1	OTHER	\$27,505.81	3.12%	2235 3RD ST
4058 -223	Zone 1	OTHER	\$340.72	0.04%	616 20TH ST
4058 -224	Zone 1	OTHER	\$87.45	0.01%	616 20TH ST #210
4058 -225	Zone 1	OTHER	\$87.45	0.01%	616 20TH ST #220
4058 -226	Zone 1	OTHER	\$84.95	0.01%	616 20TH ST #230
4058 -227	Zone 1	OTHER	\$84.95	0.01%	616 20TH ST #240
4058 -228	Zone 1	OTHER	\$87.45	0.01%	616 20TH ST #310
4058 -229	Zone 1	OTHER	\$87.45	0.01%	616 20TH ST #320
4058 -230	Zone 1	OTHER	\$84.50	0.01%	616 20TH ST #330
4058 -231	Zone 1	OTHER	\$84.50	0.01%	616 20TH ST #340
4058 -232	Zone 1	OTHER	\$87.45	0.01%	616 20TH ST #410
4058 -233	Zone 1	OTHER	\$87.45	0.01%	616 20TH ST #420
4058 -234	Zone 1	OTHER	\$84.50	0.01%	616 20TH ST #430
4058 -235	Zone 1	OTHER	\$84.50	0.01%	616 20TH ST #440
4058 -236	Zone 1	OTHER	\$87.45	0.01%	616 20TH ST #510
4058 -237	Zone 1	OTHER	\$87.45	0.01%	616 20TH ST #520
4058 -238	Zone 1	OTHER	\$84.50	0.01%	616 20TH ST #530
4058 -239	Zone 1	OTHER	\$84.50	0.01%	616 20TH ST #540
4059 -001	Zone 1	OTHER	\$1,474.53	0.17%	601 19TH ST
4059 -001C	Zone 1	OTHER	\$636.01	0.07%	2230 3RD ST
4059 -008	Zone 1	OTHER	\$567.87	0.06%	2250 3RD ST
4059 -009	Zone 1	OTHER	\$8,041.01	0.91%	2290-2298 3RD ST 2298
4059 -010	Zone 1	OTHER	\$333.91	0.04%	851 TENNESSEE ST
4059 -011	Zone 1	OTHER	\$741.64	0.08%	724-728 20TH ST 728
4059 -013	Zone 1	OTHER	\$97.33	0.01%	815 TENNESSEE ST #101
4059 -013	Zone 1	OTHER	\$125.16	0.01%	815 TENNESSEE ST #102
4059 -015	Zone 1	OTHER	\$129.36	0.01%	815 TENNESSEE ST #102
		OTHER			
4059 -016	Zone 1		\$95.40	0.01%	815 TENNESSEE ST #104
4059 -017	Zone 1	OTHER	\$83.82	0.01%	815 TENNESSEE ST #106
4059 -018	Zone 1	OTHER	\$78.03	0.01%	815 TENNESSEE ST #107
4059 -019	Zone 1	OTHER	\$84.04	0.01%	815 TENNESSEE ST #108
4059 -020	Zone 1	OTHER	\$64.40	0.01%	815 TENNESSEE ST #109
4059 -021	Zone 1	OTHER	\$85.07	0.01%	815 TENNESSEE ST #110
4059 -022	Zone 1	OTHER	\$93.70	0.01%	815 TENNESSEE ST #111
4059 -023	Zone 1	OTHER	\$93.70	0.01%	815 TENNESSEE ST #112
4059 -024	Zone 1	OTHER	\$75.75	0.01%	815 TENNESSEE ST #113
4059 -025	Zone 1	OTHER	\$117.21	0.01%	815 TENNESSEE ST #114
4059 -026	Zone 1	OTHER	\$99.15	0.01%	815 TENNESSEE ST #201
4059 -027	Zone 1	OTHER	\$125.16	0.01%	815 TENNESSEE ST #202
4059 -028	Zone 1	OTHER	\$140.38	0.02%	815 TENNESSEE ST #203
4059 -029	Zone 1	OTHER	\$102.90	0.01%	815 TENNESSEE ST #204

	1				
4059 -030	Zone 1	OTHER	\$117.55	0.01%	815 TENNESSEE ST #205
4059 -031	Zone 1	OTHER	\$86.43	0.01%	815 TENNESSEE ST #206
4059 -032	Zone 1	OTHER	\$70.76	0.01%	815 TENNESSEE ST #207
4059 -033	Zone 1	OTHER	\$86.66	0.01%	815 TENNESSEE ST #208
4059 -034	Zone 1	OTHER	\$70.76	0.01%	815 TENNESSEE ST #209
4059 -035	Zone 1	OTHER	\$87.68	0.01%	815 TENNESSEE ST #210
4059 -036	Zone 1	OTHER	\$99.94	0.01%	815 TENNESSEE ST #211
4059 -037	Zone 1	OTHER	\$102.67	0.01%	815 TENNESSEE ST #212
4059 -038	Zone 1	OTHER	\$98.92	0.01%	815 TENNESSEE ST #213
4059 -039	Zone 1	OTHER	\$128.11	0.01%	815 TENNESSEE ST #214
4059 -040	Zone 1	OTHER	\$99.15	0.01%	815 TENNESSEE ST #301
4059 -041	Zone 1	OTHER	\$125.16	0.01%	815 TENNESSEE ST #302
4059 -042	Zone 1	OTHER	\$141.29	0.02%	815 TENNESSEE ST #303
4059 -043	Zone 1	OTHER	\$102.90	0.01%	815 TENNESSEE ST #304
4059 -044	Zone 1	OTHER	\$117.55	0.01%	815 TENNESSEE ST #305
4059 -045	Zone 1	OTHER	\$86.43	0.01%	815 TENNESSEE ST #306
4059 -046	Zone 1	OTHER	\$70.76	0.01%	815 TENNESSEE ST #307
4059 -047	Zone 1	OTHER	\$86.66	0.01%	815 TENNESSEE ST #308
4059 -048	Zone 1	OTHER	\$70.76	0.01%	815 TENNESSEE ST #309
4059 -049	Zone 1	OTHER	\$87.68	0.01%	815 TENNESSEE ST #310
4059 -050	Zone 1	OTHER	\$99.94	0.01%	815 TENNESSEE ST #311
4059 -051	Zone 1	OTHER	\$102.67	0.01%	815 TENNESSEE ST #312
4059 -052	Zone 1	OTHER	\$98.92	0.01%	815 TENNESSEE ST #313
4059 -053	Zone 1	OTHER	\$128.11	0.01%	815 TENNESSEE ST #314
4059 -054	Zone 1	OTHER	\$99.15	0.01%	815 TENNESSEE ST #401
4059 -055	Zone 1	OTHER	\$125.16	0.01%	815 TENNESSEE ST #402
4059 -056	Zone 1	OTHER	\$140.38	0.02%	815 TENNESSEE ST #403
4059 -057	Zone 1	OTHER	\$102.90	0.01%	815 TENNESSEE ST #404
4059 -058	Zone 1	OTHER	\$117.55	0.01%	815 TENNESSEE ST #405
4059 -059	Zone 1	OTHER	\$79.73	0.01%	815 TENNESSEE ST #406
4059 -060	Zone 1	OTHER	\$70.76	0.01%	815 TENNESSEE ST #407
4059 -061	Zone 1	OTHER	\$79.96	0.01%	815 TENNESSEE ST #408
4059 -062	Zone 1	OTHER	\$70.76	0.01%	815 TENNESSEE ST #409
4059 -063	Zone 1	OTHER	\$81.21	0.01%	815 TENNESSEE ST #410
4059 -064	Zone 1	OTHER	\$99.94	0.01%	815 TENNESSEE ST #411
4059 -065	Zone 1	OTHER	\$102.67	0.01%	815 TENNESSEE ST #412
4059 -066	Zone 1	OTHER	\$98.92	0.01%	815 TENNESSEE ST #413
4059 -067	Zone 1	OTHER	\$128.11	0.01%	815 TENNESSEE ST #414
4059 -068	Zone 1	OTHER	\$96.65	0.01%	815 TENNESSEE ST #501
4059 -069	Zone 1	OTHER	\$125.16	0.01%	815 TENNESSEE ST #502
4059 -070	Zone 1	OTHER	\$135.38	0.02%	815 TENNESSEE ST #503
4059 -071	Zone 1	OTHER	\$102.90	0.01%	815 TENNESSEE ST #504
4059 -072	Zone 1	OTHER	\$117.55	0.01%	815 TENNESSEE ST #505
4059 -073	Zone 1	OTHER	\$66.89	0.01%	815 TENNESSEE ST #506
4059 -074	Zone 1	OTHER	\$68.26	0.01%	815 TENNESSEE ST #507
4059 -075	Zone 1	OTHER	\$66.89	0.01%	815 TENNESSEE ST #508
4059 -076	Zone 1	OTHER	\$68.26	0.01%	815 TENNESSEE ST #509
4059 -077	Zone 1	OTHER	\$68.14	0.01%	815 TENNESSEE ST #510
4059 -078	Zone 1	OTHER	\$97.56	0.01%	815 TENNESSEE ST #511
4059 -079	Zone 1	OTHER	\$102.67	0.01%	815 TENNESSEE ST #512
4059 -080	Zone 1	OTHER	\$97.56	0.01%	815 TENNESSEE ST #513
4059 -081	Zone 1	OTHER	\$128.11	0.01%	815 TENNESSEE ST #514
1002 -001	LOIIC I	OTTIEN.	7120.11	0.01/0	OTO I FINING COOLE OF MOTH

4060 -001	Zone 1	OTHER	\$4,374.85	0.50%	888 TENNESSEE ST
4060 -004	Zone 1	VACANT	\$204.09	0.02%	888 TENNESSEE ST
4060 -006	Zone 1	OTHER	\$139.58	0.02%	701 MINNESOTA ST 101
4060 -007	Zone 1	OTHER	\$139.58	0.02%	701 MINNESOTA ST 102
4060 -008	Zone 1	OTHER	\$139.58	0.02%	701 MINNESOTA ST 103
4060 -009	Zone 1	OTHER	\$139.58	0.02%	701 MINNESOTA ST 104
4060 -010	Zone 1	OTHER	\$116.53	0.01%	701 MINNESOTA ST 105
4060 -011	Zone 1	OTHER	\$116.53	0.01%	701 MINNESOTA ST 106
4060 -012	Zone 1	OTHER	\$140.60	0.02%	701 MINNESOTA ST 107
4060 -013	Zone 1	OTHER	\$148.33	0.02%	701 MINNESOTA ST 108
4060 -014	Zone 1	OTHER	\$110.51	0.01%	701 MINNESOTA ST 109
4060 -015	Zone 1	OTHER	\$134.13	0.02%	701 MINNESOTA ST 110
4060 -016	Zone 1	OTHER	\$134.13	0.02%	701 MINNESOTA ST 111
4060 -017	Zone 1	OTHER	\$135.27	0.02%	701 MINNESOTA ST 112
4060 -018	Zone 1	OTHER	\$143.22	0.02%	701 MINNESOTA ST 113
4060 -019	Zone 1	OTHER	\$121.41	0.01%	701 MINNESOTA ST 114
4060 -020	Zone 1	OTHER	\$111.19	0.01%	701 MINNESOTA ST 115
4060 -021	Zone 1	OTHER	\$101.99	0.01%	701 MINNESOTA ST 116
4060 -022	Zone 1	OTHER	\$118.46	0.01%	701 MINNESOTA ST 117
4060 -023	Zone 1	OTHER	\$135.27	0.02%	701 MINNESOTA ST 118
4060 -024	Zone 1	OTHER	\$112.32	0.01%	701 MINNESOTA ST 119
4060 -025	Zone 1	OTHER	\$120.96	0.01%	701 MINNESOTA ST 120
4060 -026	Zone 1	OTHER	\$94.15	0.01%	701 MINNESOTA ST 121
4060 -027	Zone 1	OTHER	\$75.07	0.01%	701 MINNESOTA ST 122
4060 -028	Zone 1	OTHER	\$140.94	0.02%	701 MINNESOTA ST #151
4060 -029	Zone 1	OTHER	\$83.70	0.01%	701 MINNESOTA ST 152
4060 -030	Zone 1	OTHER	\$157.75	0.02%	701 MINNESOTA ST 153
4060 -031	Zone 1	OTHER	\$109.14	0.01%	701 MINNESOTA ST 154
4060 -032	Zone 1	OTHER	\$95.97	0.01%	701 MINNESOTA ST 155
4060 -033	Zone 1	OTHER	\$170.47	0.02%	701 MINNESOTA ST 156
4060 -034	Zone 1	OTHER	\$124.14	0.01%	701 MINNESOTA ST 157
4060 -035	Zone 1	OTHER	\$116.64	0.01%	701 MINNESOTA ST 158
4060 -036	Zone 1	OTHER	\$155.94	0.02%	701 MINNESOTA ST #201
4060 -037	Zone 1	OTHER	\$159.12	0.02%	701 MINNESOTA ST 202
4060 -038	Zone 1	OTHER	\$145.03	0.02%	701 MINNESOTA ST 203
4060 -039	Zone 1	OTHER	\$143.22	0.02%	701 MINNESOTA ST 204
4060 -040	Zone 1	OTHER	\$142.08	0.02%	701 MINNESOTA ST 205
4060 -041	Zone 1	OTHER	\$135.95	0.02%	701 MINNESOTA ST 206
4060 -042	Zone 1	OTHER	\$142.08	0.02%	701 MINNESOTA ST 207
1000 012	Lone 1	OTTIER			701 1411141425017151 207
4060 -043	Zone 1	OTHER			701 MINNESOTA ST 208
4060 -043 4060 -044	Zone 1	OTHER OTHER	\$142.08	0.02%	701 MINNESOTA ST 208
4060 -044	Zone 1	OTHER	\$142.08 \$159.12	0.02% 0.02%	701 MINNESOTA ST 209
4060 -044 4060 -045	Zone 1 Zone 1	OTHER OTHER	\$142.08 \$159.12 \$145.03	0.02% 0.02% 0.02%	701 MINNESOTA ST 209 701 MINNESOTA ST 210
4060 -044 4060 -045 4060 -046	Zone 1 Zone 1 Zone 1	OTHER OTHER OTHER	\$142.08 \$159.12 \$145.03 \$155.94	0.02% 0.02% 0.02% 0.02%	701 MINNESOTA ST 209 701 MINNESOTA ST 210 701 MINNESOTA ST 211
4060 -044 4060 -045 4060 -046 4060 -047	Zone 1 Zone 1 Zone 1 Zone 1	OTHER OTHER OTHER OTHER	\$142.08 \$159.12 \$145.03 \$155.94 \$155.94	0.02% 0.02% 0.02% 0.02% 0.02%	701 MINNESOTA ST 209 701 MINNESOTA ST 210 701 MINNESOTA ST 211 701 MINNESOTA ST 212
4060 -044 4060 -045 4060 -046 4060 -047 4060 -048	Zone 1 Zone 1 Zone 1 Zone 1 Zone 1	OTHER OTHER OTHER OTHER OTHER	\$142.08 \$159.12 \$145.03 \$155.94 \$155.94 \$142.08	0.02% 0.02% 0.02% 0.02% 0.02% 0.02%	701 MINNESOTA ST 209 701 MINNESOTA ST 210 701 MINNESOTA ST 211 701 MINNESOTA ST 212 701 MINNESOTA ST 213
4060 -044 4060 -045 4060 -046 4060 -047 4060 -048 4060 -049	Zone 1	OTHER OTHER OTHER OTHER OTHER OTHER	\$142.08 \$159.12 \$145.03 \$155.94 \$155.94 \$142.08	0.02% 0.02% 0.02% 0.02% 0.02% 0.02% 0.02%	701 MINNESOTA ST 209 701 MINNESOTA ST 210 701 MINNESOTA ST 211 701 MINNESOTA ST 212 701 MINNESOTA ST 213 701 MINNESOTA ST #214
4060 -044 4060 -045 4060 -046 4060 -047 4060 -048 4060 -049 4060 -050	Zone 1	OTHER OTHER OTHER OTHER OTHER OTHER OTHER OTHER	\$142.08 \$159.12 \$145.03 \$155.94 \$155.94 \$142.08 \$142.08	0.02% 0.02% 0.02% 0.02% 0.02% 0.02% 0.02%	701 MINNESOTA ST 209 701 MINNESOTA ST 210 701 MINNESOTA ST 211 701 MINNESOTA ST 212 701 MINNESOTA ST 213 701 MINNESOTA ST #214 701 MINNESOTA ST 215
4060 -044 4060 -045 4060 -046 4060 -047 4060 -048 4060 -049 4060 -050 4060 -051	Zone 1	OTHER	\$142.08 \$159.12 \$145.03 \$155.94 \$155.94 \$142.08 \$142.08 \$142.08 \$160.03	0.02% 0.02% 0.02% 0.02% 0.02% 0.02% 0.02% 0.02%	701 MINNESOTA ST 209 701 MINNESOTA ST 210 701 MINNESOTA ST 211 701 MINNESOTA ST 212 701 MINNESOTA ST 213 701 MINNESOTA ST #214 701 MINNESOTA ST 215 701 MINNESOTA ST 216
4060 -044 4060 -045 4060 -046 4060 -047 4060 -048 4060 -049 4060 -050 4060 -051 4060 -052	Zone 1	OTHER	\$142.08 \$159.12 \$145.03 \$155.94 \$155.94 \$142.08 \$142.08 \$142.08 \$160.03	0.02% 0.02% 0.02% 0.02% 0.02% 0.02% 0.02% 0.02%	701 MINNESOTA ST 209 701 MINNESOTA ST 210 701 MINNESOTA ST 211 701 MINNESOTA ST 212 701 MINNESOTA ST 213 701 MINNESOTA ST 214 701 MINNESOTA ST 215 701 MINNESOTA ST 216 701 MINNESOTA ST 217
4060 -044 4060 -045 4060 -046 4060 -047 4060 -048 4060 -049 4060 -050 4060 -051	Zone 1	OTHER	\$142.08 \$159.12 \$145.03 \$155.94 \$155.94 \$142.08 \$142.08 \$142.08 \$160.03	0.02% 0.02% 0.02% 0.02% 0.02% 0.02% 0.02% 0.02%	701 MINNESOTA ST 209 701 MINNESOTA ST 210 701 MINNESOTA ST 211 701 MINNESOTA ST 212 701 MINNESOTA ST 213 701 MINNESOTA ST #214 701 MINNESOTA ST 215 701 MINNESOTA ST 216
4060 -044 4060 -045 4060 -046 4060 -047 4060 -048 4060 -049 4060 -050 4060 -051 4060 -052	Zone 1	OTHER	\$142.08 \$159.12 \$145.03 \$155.94 \$155.94 \$142.08 \$142.08 \$142.08 \$160.03	0.02% 0.02% 0.02% 0.02% 0.02% 0.02% 0.02% 0.02%	701 MINNESOTA ST 209 701 MINNESOTA ST 210 701 MINNESOTA ST 211 701 MINNESOTA ST 212 701 MINNESOTA ST 213 701 MINNESOTA ST 214 701 MINNESOTA ST 215 701 MINNESOTA ST 216 701 MINNESOTA ST 217

1000 050	I	OTUES.	4440.00	0.000/	
4060 -056	Zone 1	OTHER	\$143.22	0.02%	701 MINNESOTA ST 221
4060 -057	Zone 1	OTHER	\$160.03	0.02%	701 MINNESOTA ST 222
4060 -058	Zone 1	OTHER	\$160.03	0.02%	701 MINNESOTA ST 223
4060 -059	Zone 1	OTHER	\$160.03	0.02%	701 MINNESOTA ST 224
4060 -060	Zone 1	OTHER	\$160.03	0.02%	701 MINNESOTA ST 225
4060 -061	Zone 1	OTHER	\$161.39	0.02%	701 MINNESOTA ST 226
4060 -062	Zone 1	OTHER	\$142.08	0.02%	701 MINNESOTA ST 227
4060 -063	Zone 1	OTHER	\$142.08	0.02%	701 MINNESOTA ST 228
4062 -007	Zone 1	IND	\$855.66	0.10%	700 INDIANA ST
4074-001	Zone 2	OTHER	\$260.33	0.03%	700-702 Kansas St
4074-002	Zone 2	OTHER	\$356.30	0.04%	706 Kansas St
4074-003	Zone 2	OTHER	\$421.04	0.05%	714 Kansas St
4074-004	Zone 2	OTHER	\$114.83	0.01%	720 Kansas St
4074-005	Zone 2	OTHER	\$123.92	0.01%	724 Kansas St
4074-006	Zone 2	OTHER	\$199.90	0.02%	736 Kansas St
4074-007	Zone 2	OTHER	\$164.69	0.02%	742 Kansas St
4074-008	Zone 2	OTHER	\$252.83	0.03%	746 Kansas St
4074-009	Zone 2	OTHER	\$94.16	0.01%	748 Kansas St 748a
4074-010	Zone 2	OTHER	\$139.48	0.02%	756 Kansas St
4074-011	Zone 2	OTHER	\$644.23	0.07%	766 Kansas St
4074-011a	Zone 2	OTHER	\$164.12	0.02%	775 Vermont St
4074-011b	Zone 2	OTHER	\$209.67	0.02%	765 Vermont St
4074-013	Zone 2	OTHER	\$208.08	0.02%	778 Kansas St
4074-013a	Zone 2	OTHER	\$215.80	0.02%	780-782 Kansas St
4074-014	Zone 2	OTHER	\$215.80	0.02%	784-786 Kansas St
4074-015	Zone 2	OTHER	\$160.49	0.02%	790 Kansas St
4074-016	Zone 2	OTHER	\$213.53	0.02%	2222 20th St
4074-017	Zone 2	OTHER	\$203.88	0.02%	2240 20th St
4074-018	Zone 2	OTHER	\$120.96	0.01%	785 Vermont St
4074-018a	Zone 2	OTHER	\$143.68	0.02%	779 Vermont St
4074-019	Zone 2	OTHER	\$110.74	0.01%	759 Vermont St
4074-020	Zone 2	OTHER	\$216.71	0.02%	753 Vermont St
4074-021	Zone 2	OTHER	\$124.94	0.01%	743 Vermont St
4074-022	Zone 2	OTHER	\$93.14	0.01%	741 Vermont St
4074-023	Zone 2	OTHER	\$123.23	0.01%	739 Vermont St
4074-025	Zone 2	OTHER	\$272.82	0.03%	731-733 Vermont St
4074-026	Zone 2	OTHER	\$136.52	0.02%	717 Vermont St
4074-027	Zone 2	OTHER	\$141.98	0.02%	711 Vermont St
4074-030	Zone 2	OTHER	\$163.44	0.02%	2125 19th St
4074-041	Zone 2	OTHER	\$118.58	0.01%	735 Vermont St
4074-042	Zone 2	OTHER	\$121.42	0.01%	737 Vermont St
4074-043	Zone 2	OTHER	\$179.12	0.02%	701 Vermont St
4074-044	Zone 2	OTHER	\$190.25	0.02%	703 Vermont St
4074-045	Zone 2	OTHER	\$105.86	0.01%	705 Vermont St
4075-001	Zone 2	OTHER	\$416.61	0.05%	700-704 Vermont St
4075-002	Zone 2	OTHER	\$282.25	0.03%	702 Vermont St
4075-003	Zone 2	OTHER	\$259.53	0.03%	706 Vermont St
4075-004	Zone 2	OTHER	\$298.26	0.03%	708 Vermont St
4075-005	Zone 2	OTHER	\$193.09	0.02%	710 Vermont St
4075-006	Zone 2	OTHER	\$314.62	0.04%	712 Vermont St
4075-007	Zone 2	OTHER	\$314.62	0.04%	716 Vermont St
4075-008	Zone 2	OTHER	\$138.91	0.02%	718 Vermont St
			, 100.5 I	/-	· · · · · · · · · · · · · · · · · · ·

4075-009	Zone 2	OTHER	\$126.30	0.01%	720 Vermont St
4075-009	Zone 2	OTHER	\$106.99	0.01%	722 Vermont St
4075-010	Zone 2	OTHER	\$294.74	0.01%	726 Vermont St
4075-011		OTHER		0.03%	728 Vermont St 728
4075-012	Zone 2	OTHER	\$286.34	0.03%	
	Zone 2		\$105.63		734 Vermont St
4075-015	Zone 2	OTHER	\$268.05	0.03%	734 Vermont St
4075-016	Zone 2	OTHER	\$143.45	0.02%	740 Vermont St
4075-017	Zone 2	OTHER	\$425.47		791 San Bruno Ave
4075-019	Zone 2	OTHER	\$144.82	0.02%	779 San Bruno Ave
4075-020	Zone 2	OTHER	\$51.68	0.01%	773 San Bruno Ave
4075-021	Zone 2	OTHER	\$159.01	0.02%	767 San Bruno Ave
4075-022	Zone 2	OTHER	\$206.72	0.02%	761-763 San Bruno Ave
4075-024	Zone 2	OTHER	\$236.25	0.03%	721 San Bruno Ave
4075-025	Zone 2	OTHER	\$107.90	0.01%	719 San Bruno Ave
4075-026	Zone 2	OTHER	\$113.24	0.01%	717 San Bruno Ave
4075-028	Zone 2	OTHER	\$89.27	0.01%	711 San Bruno Ave
4075-029	Zone 2	OTHER	\$206.72	0.02%	709 San Bruno Ave
4075-031	Zone 2	OTHER	\$195.13	0.02%	703 San Bruno Ave
4075-032	Zone 2	OTHER	\$187.07	0.02%	701 San Bruno Ave
4075-033	Zone 2	OTHER	\$194.11	0.02%	713 San Bruno Ave
4075-034	Zone 2	OTHER	\$106.65	0.01%	715 San Bruno Ave
4075-035	Zone 2	OTHER	\$204.10	0.02%	730 Vermont St 1
4075-036	Zone 2	OTHER	\$140.39	0.02%	730 Vermont St Unit-2
4075-037	Zone 2	OTHER	\$155.38	0.02%	723 San Bruno Ave
4075-038	Zone 2	OTHER	\$248.74	0.03%	727 San Bruno Ave
4075-039	Zone 2	OTHER	\$217.39	0.02%	785 San Bruno Ave
4075-040	Zone 2	OTHER	\$186.16	0.02%	787 San Bruno Ave
4075-041	Zone 2	OTHER	\$165.83	0.02%	707 San Bruno Ave
4075-042	Zone 2	OTHER	\$76.89	0.01%	707 San Bruno Ave A
4076-001	Zone 2	OTHER	\$269.64	0.03%	700 San Bruno Ave
4076-002	Zone 2	OTHER	\$261.23	0.03%	702 San Bruno Ave
4076-003	Zone 2	OTHER	\$148.79	0.02%	704 San Bruno Ave
4076-004	Zone 2	OTHER	\$222.05	0.03%	718 San Bruno Ave
4076-005	Zone 2	OTHER	\$143.45	0.02%	724 San Bruno Ave
4076-007	Zone 2	OTHER	\$109.04	0.01%	736 San Bruno Ave
4076-009	Zone 2	OTHER	\$89.73	0.01%	748 San Bruno Ave
4076-014	Zone 2	OTHER	\$286.90	0.03%	705 Utah St
4076-017	Zone 2	OTHER	\$251.69	0.03%	2331 19th St
4076-018	Zone 2	OTHER	\$247.26	0.03%	2311 19th St
4076-019	Zone 2	OTHER	\$145.38	0.02%	742 San Bruno Ave
4076-021	Zone 2	OTHER	\$211.03	0.02%	2347 19th St
4076-023	Zone 2	OTHER	\$169.58	0.02%	730 San Bruno Ave
4076-024	Zone 2	OTHER	\$188.20	0.02%	732 San Bruno Ave
4076-025	Zone 2	OTHER	\$198.77	0.02%	752 San Bruno Ave
4076-026	Zone 2	OTHER	\$198.77	0.02%	754 San Bruno Ave
4105 -009	Zone 1	OTHER	\$37,847.70	4.29%	800 INDIANA ST
4105 -010	Zone 1	VACANT	\$1,147.89	0.13%	970 INDIANA ST
4105 -011	Zone 1	IND	\$999.45	0.11%	998 INDIANA ST
4106 -003	Zone 1	OTHER	\$199.89	0.02%	914 MINNESOTA ST
4106 -004	Zone 1	OTHER	\$352.99	0.04%	918 MINNESOTA ST 918A
4106 -005A	Zone 1	OTHER	\$321.64	0.04%	924-926 MINNESOTA ST 926
4106 -006	Zone 1	OTHER	\$272.58	0.03%	930-932 MINNESOTA ST 932

	ı				
4106 -007	Zone 1	OTHER	\$169.00	0.02%	934 MINNESOTA ST
4106 -008	Zone 1	OTHER	\$342.99	0.04%	944-946 MINNESOTA ST 946
4106 -009	Zone 1	OTHER	\$315.73	0.04%	948-950 MINNESOTA ST 950
4106 -009A	Zone 1	OTHER	\$340.72	0.04%	952-954 MINNESOTA ST 954
4106 -010	Zone 1	OTHER	\$163.09	0.02%	958 MINNESOTA ST
4106 -011	Zone 1	OTHER	\$394.90	0.04%	962-964 MINNESOTA ST 964
4106 -012	Zone 1	OTHER	\$290.07	0.03%	966-968 MINNESOTA ST 968
4106 -013	Zone 1	OTHER	\$545.15	0.06%	972-976 MINNESOTA ST 976
4106 -014	Zone 1	OTHER	\$533.80	0.06%	900-902 22ND ST 902
4106 -015	Zone 1	IND	\$425.90	0.05%	904-922 22ND ST 922
4106 -023	Zone 1	OTHER	\$2,288.05	0.26%	975-999 INDIANA ST 999
4106 -024	Zone 1	OTHER	\$2,288.05	0.26%	951-953 INDIANA ST
4106 -025	Zone 1	OTHER	\$144.47	0.02%	920 MINNESOTA ST
4106 -026	Zone 1	OTHER	\$206.02	0.02%	922 MINNESOTA ST
4106 -030	Zone 1	OTHER	\$127.66	0.01%	895 INDIANA ST
4106 -031	Zone 1	OTHER	\$97.67	0.01%	891 INDIANA ST #102
4106 -032	Zone 1	OTHER	\$122.21	0.01%	887 INDIANA ST
4106 -033	Zone 1	OTHER	\$122.21	0.01%	883 INDIANA ST
4106 -034	Zone 1	OTHER	\$124.82	0.01%	879 INDIANA ST #105
4106 -035	Zone 1	OTHER	\$122.21	0.01%	877 INDIANA ST
4106 -036	Zone 1	OTHER	\$127.20	0.01%	871 INDIANA ST
4106 -037	Zone 1	OTHER	\$118.80	0.01%	867 INDIANA ST
4106 -038	Zone 1	OTHER	\$97.79	0.01%	863 INDIANA ST
4106 -039	Zone 1	OTHER	\$126.18	0.01%	859 INDIANA ST
4106 -040	Zone 1	OTHER	\$97.11	0.01%	868 MINNESOTA ST #111
4106 -041	Zone 1	OTHER	\$94.83	0.01%	868 MINNESOTA ST #112
4106 -042	Zone 1	OTHER	\$96.76	0.01%	868 MINNESOTA ST #113
4106 -043	Zone 1	OTHER	\$141.29	0.02%	900 MINNESOTA ST #114
4106 -044	Zone 1	OTHER	\$141.51	0.02%	900 MINNESOTA ST #115
4106 -045	Zone 1	OTHER	\$141.29	0.02%	900 MINNESOTA ST #116
4106 -046	Zone 1	OTHER	\$141.51	0.02%	900 MINNESOTA ST #117
4106 -047	Zone 1	OTHER	\$141.29	0.02%	900 MINNESOTA ST #118
4106 -048	Zone 1	OTHER	\$141.29	0.02%	900 MINNESOTA ST #119
4106 -049	Zone 1	OTHER	\$96.76	0.01%	875 INDIANA ST #120
4106 -050	Zone 1	OTHER	\$94.83	0.01%	875 INDIANA ST #121
4106 -051	Zone 1	OTHER	\$97.11	0.01%	875 INDIANA ST #122
4106 -052	Zone 1	OTHER	\$97.11	0.01%	868 MINNESOTA ST #211
4106 -053	Zone 1	OTHER	\$94.83	0.01%	868 MINNESOTA ST #212
4106 -054	Zone 1	OTHER	\$96.76	0.01%	868 MINNESOTA ST #213
4106 -055	Zone 1	OTHER	\$96.76	0.01%	875 INDIANA ST #220
4106 -056	Zone 1	OTHER	\$94.83	0.01%	875 INDIANA ST #221
4106 -057	Zone 1	OTHER	\$97.11	0.01%	875 INDIANA ST #222
4106 -058	Zone 1	OTHER	\$127.09	0.01%	851 INDIANA ST #301
4106 -059	Zone 1	OTHER	\$128.22	0.01%	851 INDIANA ST #302
4106 -060	Zone 1	OTHER	\$124.02	0.01%	851 INDIANA ST #303
4106 -061	Zone 1	OTHER	\$121.98	0.01%	851 INDIANA ST #304
4106 -062	Zone 1	OTHER	\$125.04	0.01%	851 INDIANA ST #305
4106 -063	Zone 1	OTHER	\$122.77	0.01%	851 INDIANA ST #306
4106 -064	Zone 1	OTHER	\$126.52	0.01%	851 INDIANA ST #307
4106 -065	Zone 1	OTHER	\$121.52	0.01%	851 INDIANA ST #308
4106 -066	Zone 1	OTHER	\$91.65	0.01%	851 INDIANA ST #309
4106 -067	Zone 1	OTHER	\$128.91	0.01%	851 INDIANA ST #300
1100 007	20110 1	OTTIEN.	7120.31	0.01/0	021 HADIWAY 21 #210

	1				
4106 -068	Zone 1	OTHER	\$97.11	0.01%	868 MINNESOTA ST #311
4106 -069	Zone 1	OTHER	\$94.83	0.01%	868 MINNESOTA ST #312
4106 -070	Zone 1	OTHER	\$96.76	0.01%	868 MINNESOTA ST #313
4106 -071	Zone 1	OTHER	\$244.18	0.03%	900 MINNESOTA ST #314
4106 -072	Zone 1	OTHER	\$151.39	0.02%	900 MINNESOTA ST #315
4106 -073	Zone 1	OTHER	\$151.39	0.02%	900 MINNESOTA ST #316
4106 -074	Zone 1	OTHER	\$151.39	0.02%	900 MINNESOTA ST #317
4106 -075	Zone 1	OTHER	\$151.39	0.02%	900 MINNESOTA ST #318
4106 -076	Zone 1	OTHER	\$151.39	0.02%	900 MINNESOTA ST #319
4106 -077	Zone 1	OTHER	\$151.39	0.02%	900 MINNESOTA ST #320
4106 -078	Zone 1	OTHER	\$151.39	0.02%	900 MINNESOTA ST #321
4106 -079	Zone 1	OTHER	\$153.10	0.02%	900 MINNESOTA ST #322
4106 -080	Zone 1	OTHER	\$340.04	0.04%	888 MINNESOTA ST
4106 -081	Zone 1	OTHER	\$96.76	0.01%	875 INDIANA ST #324
4106 -082	Zone 1	OTHER	\$94.83	0.01%	875 INDIANA ST #325
4106 -083	Zone 1	OTHER	\$97.11	0.01%	875 INDIANA ST #326
4106 -084	Zone 1	OTHER	\$97.11	0.01%	868 MINNESOTA ST #411
4106 -085	Zone 1	OTHER	\$94.83	0.01%	868 MINNESOTA ST #412
4106 -086	Zone 1	OTHER	\$96.76	0.01%	868 MINNESOTA ST #413
4106 -087	Zone 1	OTHER	\$96.76	0.01%	875 INDIANA ST #424
4106 -088	Zone 1	OTHER	\$94.83	0.01%	875 INDIANA ST #425
4106 -089	Zone 1	OTHER	\$97.11	0.01%	875 INDIANA ST #426
4106 -090	Zone 1	OTHER	\$172.75	0.02%	851 INDIANA ST #501
4106 -091	Zone 1	OTHER	\$205.00	0.02%	851 INDIANA ST #502
4106 -092	Zone 1	OTHER	\$172.29	0.02%	851 INDIANA ST #503
4106 -093	Zone 1	OTHER	\$172.29	0.02%	851 INDIANA ST #504
4106 -094	Zone 1	OTHER	\$172.29	0.02%	851 INDIANA ST #505
4106 -095	Zone 1	OTHER	\$173.99	0.02%	851 INDIANA ST #506
4106 -096	Zone 1	OTHER	\$177.06	0.02%	851 INDIANA ST #507
4106 -097	Zone 1	OTHER	\$237.37	0.03%	851 INDIANA ST #508
4106 -098	Zone 1	OTHER	\$205.68	0.02%	851 INDIANA ST #509
4106 -099	Zone 1	OTHER	\$182.85	0.02%	868 MINNESOTA ST #511
4106 -100	Zone 1	OTHER	\$180.13	0.02%	868 MINNESOTA ST #512
4106 -101	Zone 1	OTHER	\$189.78	0.02%	868 MINNESOTA ST #513
4106 -102	Zone 1	OTHER	\$189.78	0.02%	875 INDIANA ST #514
4106 -103	Zone 1	OTHER	\$180.13	0.02%	875 INDIANA ST #515
4106 -104	Zone 1	OTHER	\$182.85	0.02%	875 INDIANA ST #516
4106 -105	Zone 1	OTHER	\$94.83	0.01%	850 MINNESOTA ST #155
4106 -106	Zone 1	OTHER	\$94.83	0.01%	850 MINNESOTA ST #156
4106 -107	Zone 1	OTHER	\$94.83	0.01%	850 MINNESOTA ST #157
4106 -108	Zone 1	OTHER	\$94.83	0.01%	850 MINNESOTA ST #158
4106 -109	Zone 1	OTHER	\$138.67	0.02%	801 INDIANA ST #159
4106 -110	Zone 1	OTHER	\$141.17	0.02%	801 INDIANA ST #160
4106 -111	Zone 1	OTHER	\$141.17	0.02%	801 INDIANA ST #161
4106 -112	Zone 1	OTHER	\$99.38	0.01%	801 INDIANA ST #162
4106 -113	Zone 1	OTHER	\$190.58	0.02%	810 MINNESOTA ST
4106 -114	Zone 1	OTHER	\$188.42	0.02%	820 MINNESOTA ST
4106 -115	Zone 1	OTHER	\$188.42	0.02%	830 MINNESOTA ST
4106 -116	Zone 1	OTHER	\$190.24	0.02%	840 MINNESOTA ST
4106 -117	Zone 1	OTHER	\$94.83	0.01%	850 MINNESOTA ST #255
4106 -117	Zone 1	OTHER	\$94.83	0.01%	850 MINNESOTA ST #256
4106 -118		OTHER	\$94.83	0.01%	850 MINNESOTA ST #257
+100-113	Zone 1	OTITLIN	<i>33</i> 4.83	0.01%	050 IVIIIVINESO IA 31 #237

4106 -120	Zone 1	OTHER	\$94.83	0.01%	850 MINNESOTA ST #258
4106 -121	Zone 1	OTHER	\$144.01	0.02%	801 INDIANA ST #259
4106 -122	Zone 1	OTHER	\$141.17	0.02%	801 INDIANA ST #260
4106 -123	Zone 1	OTHER	\$141.17	0.02%	801 INDIANA ST #261
4106 -124	Zone 1	OTHER	\$104.71	0.01%	808 MINNESOTA ST #351
4106 -125	Zone 1	OTHER	\$94.83	0.01%	808 MINNESOTA ST #352
4106 -126	Zone 1	OTHER	\$94.83	0.01%	808 MINNESOTA ST #353
4106 -127	Zone 1	OTHER	\$97.11	0.01%	808 MINNESOTA ST #354
4106 -128	Zone 1	OTHER	\$94.83	0.01%	850 MINNESOTA ST #355
4106 -129	Zone 1	OTHER	\$94.83	0.01%	850 MINNESOTA ST #356
4106 -130	Zone 1	OTHER	\$94.83	0.01%	850 MINNESOTA ST #357
4106 -131	Zone 1	OTHER	\$94.83	0.01%	850 MINNESOTA ST #358
4106 -132	Zone 1	OTHER	\$144.01	0.02%	801 INDIANA ST #359
4106 -133	Zone 1	OTHER	\$141.17	0.02%	801 INDIANA ST #360
4106 -134	Zone 1	OTHER	\$141.17	0.02%	801 INDIANA ST #361
4106 -135	Zone 1	OTHER	\$139.24	0.02%	801 INDIANA ST #362
4106 -136	Zone 1	OTHER	\$157.98	0.02%	801 INDIANA ST #363
4106 -137	Zone 1	OTHER	\$94.83	0.01%	989 20TH ST #364
4106 -138	Zone 1	OTHER	\$94.83	0.01%	989 20TH ST #365
4106 -139	Zone 1	OTHER	\$94.83	0.01%	989 20TH ST #366
4106 -140	Zone 1	OTHER	\$94.83	0.01%	989 20T ST #367
4106 -141	Zone 1	OTHER	\$152.42	0.02%	989 20TH ST #368
4106 -142	Zone 1	OTHER	\$189.67	0.02%	808 MINNESOTA ST #451
4106 -143	Zone 1	OTHER	\$180.13	0.02%	808 MINNESOTA ST #452
4106 -144	Zone 1	OTHER	\$180.13	0.02%	808 MINNESOTA ST #453
4106 -145	Zone 1	OTHER	\$183.31	0.02%	808 MINNESOTA ST #454
4106 -146	Zone 1	OTHER	\$94.83	0.01%	850 MINNESOTA ST #455
4106 -147	Zone 1	OTHER	\$94.83	0.01%	850 MINNESOTA ST #456
4106 -148	Zone 1	OTHER	\$94.83	0.01%	850 MINNESOTA ST #457
4106 -149	Zone 1	OTHER	\$94.83	0.01%	850 MINNESOTA ST #458
4106 -150	Zone 1	OTHER	\$141.17	0.02%	801 INDIANA ST #461
4106 -151	Zone 1	OTHER	\$141.17	0.02%	801 INDIANA ST #462
4106 -152	Zone 1	OTHER	\$94.83	0.01%	989 20TH ST #465
4106 -153	Zone 1	OTHER	\$94.83	0.01%	989 20TH ST #466
4106 -154	Zone 1	OTHER	\$94.83	0.01%	989 20TH ST #467
4106 -155	Zone 1	OTHER	\$94.83	0.01%	989 20TH ST #468
4106 -156	Zone 1	OTHER	\$152.42	0.02%	989 20TH ST #469
4106 -157	Zone 1	OTHER	\$184.90	0.02%	850 MINNESOTA ST #555
4106 -158	Zone 1	OTHER	\$180.13	0.02%	850 MINNESOTA ST #556
4106 -159	Zone 1	OTHER	\$180.13	0.02%	850 MINNESOTA ST #557
4106 -160	Zone 1	OTHER	\$189.67	0.02%	850 MINNESOTA ST #558
4106 -161	Zone 1	OTHER	\$178.88	0.02%	801 INDIANA ST #559
4106 -162	Zone 1	OTHER	\$173.43	0.02%	801 INDIANA ST #560
4106 -163	Zone 1	OTHER	\$160.59	0.02%	801 INDIANA ST #561
4106 -164	Zone 1	OTHER	\$160.59	0.02%	801 INDIANA ST #562
4106 -165	Zone 1	OTHER	\$173.43	0.02%	801 INDIANA ST #563
4106 -166	Zone 1	OTHER	\$178.88	0.02%	801 INDIANA ST #564
4106 -167	Zone 1	OTHER	\$94.83	0.01%	989 20TH ST #565
4106 -168	Zone 1	OTHER	\$94.83	0.01%	989 20TH ST #566
4106 -169	Zone 1	OTHER	\$94.83	0.01%	989 20TH ST #567
4106 -170	Zone 1	OTHER	\$94.83	0.01%	989 20TH ST #568
4106 -171	Zone 1	OTHER	\$144.69	0.01%	989 20TH ST #569
1100 1/1	20110 1	OTTIEN.	7144.03	0.02/0	303 £011131 #303

4106 -172	Zone 1	OTHER	\$144.12	0.02%	901 20TH ST
4106 -173	Zone 1	OTHER	\$109.37	0.01%	900 MINNESOTA ST C-2
4106 -174	Zone 1	OTHER	\$115.50	0.01%	900 MINNESOTA ST C-3
4106 -175	Zone 1	OTHER	\$118.34	0.01%	900 MINNESOTA ST C-4
4106 -176	Zone 1	OTHER	\$119.82	0.01%	900 MINNESOTA ST C-5
4107 -002A	Zone 1	OTHER	\$109.03	0.01%	1008 TENNESSEE ST
4107 -002B	Zone 1	OTHER	\$104.03	0.01%	1010 TENNESSEE ST
4107 -002C	Zone 1	OTHER	\$180.92	0.02%	1012 TENNESSEE ST
4107 -002E	Zone 1	OTHER	\$99.38	0.01%	909 MINNESOTA ST
4107 -002F	Zone 1	OTHER	\$192.85	0.02%	911 MINNESOTA ST
4107 -002G	Zone 1	OTHER	\$99.04	0.01%	913 MINNESOTA ST
4107 -002H	Zone 1	OTHER	\$109.03	0.01%	915 MINNESOTA ST
4107 -0021	Zone 1	OTHER	\$104.03	0.01%	1014 TENNESSEE ST
4107 -002J	Zone 1	OTHER	\$218.06	0.02%	1006 TENNESSEE ST
4107 -002K	Zone 1	OTHER	\$99.26	0.01%	1004 TENNESSEE ST
4107 -002L	Zone 1	OTHER	\$97.67	0.01%	905 MINNESOTA ST
4107			·		
-002M	Zone 1	OTHER	\$215.79	0.02%	903 MINNESOTA ST
4107 -002N	Zone 1	OTHER	\$99.26	0.01%	1002 TENNESSEE ST
4107 -004	Zone 1	OTHER	\$131.97	0.01%	1036 TENNESSEE ST
4107 -005	Zone 1	OTHER	\$140.83	0.02%	1042 TENNESSEE ST
4107 -007	Zone 1	OTHER	\$308.92	0.04%	1074-1076 TENNESSEE ST 1076
4107 -008	Zone 1	OTHER	\$312.33	0.04%	1078-1080 TENNESSEE ST 1080
4107 -009	Zone 1	OTHER	\$608.07	0.07%	800-802 22ND ST 802
4107 -010	Zone 1	OTHER	\$418.63	0.05%	804-806 22ND ST 806
4107 -011	Zone 1	OTHER	\$289.61	0.03%	808-810 22ND ST 810
4107 -013	Zone 1	OTHER	\$255.54	0.03%	816-818 22ND ST 818
4107 -014	Zone 1	OTHER	\$465.08	0.05%	820-824 22ND ST 824
4107 -015	Zone 1	OTHER	\$453.16	0.05%	836-840 22ND ST 840
4107 -016	Zone 1	OTHER	\$514.49	0.06%	894-898 22ND ST 898
4107 -017	Zone 1	OTHER	\$425.90	0.05%	949-953 MINNESOTA ST 953
4107 -018	Zone 1	OTHER	\$357.53	0.04%	945-947 MINNESOTA ST 947
4107 -019	Zone 1	OTHER	\$277.91	0.03%	923 MINNESOTA ST
4107 -020	Zone 1	OTHER	\$220.56	0.03%	921 MINNESOTA ST
4107 -021	Zone 1	OTHER	\$415.68	0.05%	917-919 MINNESOTA ST 919
4107 -022	Zone 1	OTHER	\$1,283.38	0.15%	901 MINNESOTA ST
4107 -023	Zone 1	OTHER	\$105.85	0.01%	907 MINNESOTA ST
4107 -026	Zone 1	OTHER	\$90.86	0.01%	801 MINNESOTA ST #1
4107 -027	Zone 1	OTHER	\$90.86	0.01%	801 MINNESOTA ST #2
4107 -028	Zone 1	OTHER	\$90.86	0.01%	801 MINNESOTA ST #3
4107 -029	Zone 1	OTHER	\$90.86	0.01%	801 MINNESOTA ST #4
4107 -030	Zone 1	OTHER	\$90.86	0.01%	801 MINNESOTA ST #5
4107 -031	Zone 1	OTHER	\$90.86	0.01%	801 MINNESOTA ST #6
4107 -032	Zone 1	OTHER	\$90.86	0.01%	801 MINNESOTA ST #7
4107 -033	Zone 1	OTHER	\$90.86	0.01%	801 MINNESOTA ST #8
4107 -034	Zone 1	OTHER	\$90.86	0.01%	801 MINNESOTA ST #9
4107 -035	Zone 1	OTHER	\$90.86	0.01%	801 MINNESOTA ST #10
4107 -036	Zone 1	OTHER	\$90.86	0.01%	801 MINNESOTA ST #11
4107 -037	Zone 1	OTHER	\$90.86	0.01%	801 MINNESOTA ST #12
4107 -038	Zone 1	OTHER	\$90.86	0.01%	801 MINNESOTA ST #13
			\$90.86	0.01%	801 MINNESOTA ST #14
4107 -039	Zone 1	OTHER	240.00		I OUT MININESO IN 21 #14

4407.044	4	OTUED	¢00.05	0.040/	OOA NAININESOTA ST HAS
4107 -041	Zone 1	OTHER	\$90.86	0.01%	801 MINNESOTA ST #16
4107 -042	Zone 1	OTHER	\$90.86	0.01%	801 MINNESOTA ST #17
4107 -043	Zone 1	OTHER	\$90.86	0.01%	801 MINNESOTA ST #18
4107 -044	Zone 1	OTHER	\$90.86	0.01%	801 MINNESOTA ST #19
4107 -045	Zone 1	OTHER	\$90.86	0.01%	801 MINNESOTA ST #20
4107 -046	Zone 1	OTHER	\$90.86	0.01%	801 MINNESOTA ST #21
4107 -047	Zone 1	OTHER	\$90.86	0.01%	801 MINNESOTA ST #22
4107 -048	Zone 1	OTHER	\$134.47	0.02%	825 MINNESOTA ST #1
4107 -049	Zone 1	OTHER	\$101.65	0.01%	825 MINNESOTA ST #2
4107 -050	Zone 1	OTHER	\$101.99	0.01%	825 MINNESOTA ST #3
4107 -051	Zone 1	OTHER	\$100.51	0.01%	825 MINNESOTA ST #4
4107 -052	Zone 1	OTHER	\$86.77	0.01%	825 MINNESOTA ST #5
4107 -053	Zone 1	OTHER	\$94.72	0.01%	825 MINNESOTA ST #6
4107 -054	Zone 1	OTHER	\$84.04	0.01%	825 MINNESOTA ST #7
4107 -055	Zone 1	OTHER	\$88.81	0.01%	825 MINNESOTA ST #8
4107 -056	Zone 1	OTHER	\$87.22	0.01%	825 MINNESOTA ST #9
4107 -057	Zone 1	OTHER	\$79.50	0.01%	825 MINNESOTA ST #10
4107 -058	Zone 1	OTHER	\$168.09	0.02%	1018 TENNESSEE ST
4107 -059	Zone 1	OTHER	\$187.51	0.02%	1016 TENNESSEE ST
4107 -060	Zone 1	OTHER	\$131.97	0.01%	812 22ND ST
4107 -061	Zone 1	OTHER	\$131.97	0.01%	814 22ND ST
4107 -062	Zone 1	OTHER	\$96.08	0.01%	950 TENNESSEE ST #101
4107 -063	Zone 1	OTHER	\$53.72	0.01%	950 TENNESSEE ST #102
4107 -064	Zone 1	OTHER	\$53.72	0.01%	950 TENNESSEE ST #103
4107 -065	Zone 1	OTHER	\$55.20	0.01%	950 TENNESSEE ST #104
4107 -066	Zone 1	OTHER	\$52.13	0.01%	950 TENNESSEE ST #105
4107 -067	Zone 1	OTHER	\$103.47	0.01%	950 TENNESSEE ST #106
4107 -068	Zone 1	OTHER	\$132.88	0.02%	950 TENNESSEE ST #107
4107 -069	Zone 1	OTHER	\$88.13	0.01%	950 TENNESSEE ST #108
4107 -070	Zone 1	OTHER	\$87.79	0.01%	950 TENNESSEE ST #109
4107 -071	Zone 1	OTHER	\$133.11	0.02%	950 TENNESSEE ST #110
4107 -072	Zone 1	OTHER	\$103.47	0.01%	950 TENNESSEE ST #111
4107 -073	Zone 1	OTHER	\$52.47	0.01%	950 TENNESSEE ST #112
4107 -074	Zone 1	OTHER	\$55.31	0.01%	950 TENNESSEE ST #113
4107 -075	Zone 1	OTHER	\$53.61	0.01%	950 TENNESSEE ST #114
4107 -075	Zone 1	OTHER	\$53.61	0.01%	950 TENNESSEE ST #115
4107 -077	Zone 1	OTHER	\$53.61	0.01%	950 TENNESSEE ST #116
4107 -077	Zone 1	OTHER	\$53.61	0.01%	950 TENNESSEE ST #117
4107 -078		OTHER		0.01%	950 TENNESSEE ST #117
	Zone 1		\$53.61		
4107 -080	Zone 1	OTHER	\$53.61	0.01%	950 TENNESSEE ST #119
4107 -081	Zone 1	OTHER	\$57.35	0.01%	950 TENNESSEE ST #120
4107 -082	Zone 1	OTHER	\$109.94	0.01%	950 TENNESSEE ST #121
4107 -083	Zone 1	OTHER	\$98.92	0.01%	950 TENNESSEE ST #122
4107 -084	Zone 1	OTHER	\$90.40	0.01%	950 TENNESSEE ST #123
4107 -085	Zone 1	OTHER	\$107.55	0.01%	950 TENNESSEE ST #124
4107 -086	Zone 1	OTHER	\$160.37	0.02%	950 TENNESSEE ST #125
4107 -087	Zone 1	OTHER	\$161.27	0.02%	950 TENNESSEE ST #126
4107 -088	Zone 1	OTHER	\$163.77	0.02%	950 TENNESSEE ST #127
4107 -089	Zone 1	OTHER	\$134.47	0.02%	950 TENNESSEE ST #201
4107 -090	Zone 1	OTHER	\$57.35	0.01%	950 TENNESSEE ST #202
4107 -091	Zone 1	OTHER	\$50.20	0.01%	950 TENNESSEE ST #203
4107 -092	Zone 1	OTHER	\$53.04	0.01%	950 TENNESSEE ST #204

4107 -093	Zone 1	OTHER	\$49.75	0.01%	950 TENNESSEE ST #205
4107 -094	Zone 1	OTHER	\$52.24	0.01%	950 TENNESSEE ST #206
4107 -095	Zone 1	OTHER	\$149.69	0.02%	950 TENNESSEE ST #207
4107 -096	Zone 1	OTHER	\$48.95	0.01%	950 TENNESSEE ST #208
4107 -097	Zone 1	OTHER	\$89.61	0.01%	950 TENNESSEE ST #209
4107 -098	Zone 1	OTHER	\$139.01	0.02%	950 TENNESSEE ST #210
4107 -099	Zone 1	OTHER	\$121.86	0.01%	950 TENNESSEE ST #211
4107 -100	Zone 1	OTHER	\$161.27	0.02%	950 TENNESSEE ST #212
4107 -101	Zone 1	OTHER	\$156.62	0.02%	950 TENNESSEE ST #213
4107 -102	Zone 1	OTHER	\$123.00	0.01%	950 TENNESSEE ST #214
4107 -103	Zone 1	OTHER	\$138.90	0.02%	950 TENNESSEE ST #215
4107 -104	Zone 1	OTHER	\$89.84	0.01%	950 TENNESSEE ST #216
4107 -105	Zone 1	OTHER	\$48.95	0.01%	950 TENNESSEE ST #217
4107 -106	Zone 1	OTHER	\$150.03	0.02%	950 TENNESSEE ST #218
4107 -107	Zone 1	OTHER	\$48.95	0.01%	950 TENNESSEE ST #219
4107 -108	Zone 1	OTHER	\$49.63	0.01%	950 TENNESSEE ST #220
4107 -109	Zone 1	OTHER	\$102.44	0.01%	950 TENNESSEE ST #221
4107 -110	Zone 1	OTHER	\$52.93	0.01%	950 TENNESSEE ST #222
4107 -111	Zone 1	OTHER	\$47.93	0.01%	950 TENNESSEE ST #223
4107 -112	Zone 1	OTHER	\$100.40	0.01%	950 TENNESSEE ST #224
4107 -113	Zone 1	OTHER	\$90.18	0.01%	950 TENNESSEE ST #225
4107 -114	Zone 1	OTHER	\$115.62	0.01%	950 TENNESSEE ST #226
4107 -115	Zone 1	OTHER	\$110.73	0.01%	950 TENNESSEE ST #227
4107 -116	Zone 1	OTHER	\$134.47	0.02%	950 TENNESSEE ST #301
4107 -117	Zone 1	OTHER	\$109.14	0.01%	950 TENNESSEE ST #302
4107 -118	Zone 1	OTHER	\$53.04	0.01%	950 TENNESSEE ST #304
4107 -119	Zone 1	OTHER	\$49.75	0.01%	950 TENNESSEE ST #305
4107 -120	Zone 1	OTHER	\$52.24	0.01%	950 TENNESSEE ST #306
4107 -121	Zone 1	OTHER	\$149.69	0.02%	950 TENNESSEE ST #307
4107 -122	Zone 1	OTHER	\$48.95	0.01%	950 TENNESSEE ST #308
4107 -123	Zone 1	OTHER	\$89.61	0.01%	950 TENNESSEE ST #309
4107 -124	Zone 1	OTHER	\$139.01	0.02%	950 TENNESSEE ST #310
4107 -125	Zone 1	OTHER	\$121.86	0.01%	950 TENNESSEE ST #311
4107 -126	Zone 1	OTHER	\$161.27	0.02%	950 TENNESSEE ST #312
4107 -127	Zone 1	OTHER	\$156.62	0.02%	950 TENNESSEE ST #313
4107 -128	Zone 1	OTHER	\$123.00	0.01%	950 TENNESSEE ST #314
4107 -129	Zone 1	OTHER	\$138.90	0.02%	950 TENNESSEE ST #315
4107 -130	Zone 1	OTHER	\$89.84	0.01%	950 TENNESSEE ST #316
4107 -131	Zone 1	OTHER	\$48.95	0.01%	950 TENNESSEE ST #317
4107 -132	Zone 1	OTHER	\$150.03	0.02%	950 TENNESSEE ST #318
4107 -133	Zone 1	OTHER	\$52.13	0.01%	950 TENNESSEE ST #319
4107 -134	Zone 1	OTHER	\$49.63	0.01%	950 TENNESSEE ST #320
4107 -135	Zone 1	OTHER	\$102.44	0.01%	950 TENNESSEE ST #321
4107 -136	Zone 1	OTHER	\$52.93	0.01%	950 TENNESSEE ST #322
4107 -137	Zone 1	OTHER	\$47.93	0.01%	950 TENNESSEE ST #323
4107 -138	Zone 1	OTHER	\$100.40	0.01%	950 TENNESSEE ST #324
4107 -139	Zone 1	OTHER	\$90.18	0.01%	950 TENNESSEE ST #325
4107 -140	Zone 1	OTHER	\$115.62	0.01%	950 TENNESSEE ST #326
4107 -141	Zone 1	OTHER	\$110.73	0.01%	950 TENNESSEE ST #327
4107 -142	Zone 1	OTHER	\$114.14	0.01%	950 TENNESSEE ST #401
4107 -142	Zone 1	OTHER	\$109.14	0.01%	950 TENNESSEE ST #402
4107 -143	Zone 1	OTHER	\$104.03	0.01%	950 TENNESSEE ST #403
1107 -144	20110 1	OTTIEN.	7104.03	0.01/0	JOO ILIVIALOOLL OI HAOD

	T				
4107 -145	Zone 1	OTHER	\$116.30	0.01%	950 TENNESSEE ST #404
4107 -146	Zone 1	OTHER	\$103.24	0.01%	950 TENNESSEE ST #405
4107 -147	Zone 1	OTHER	\$81.66	0.01%	950 TENNESSEE ST #406
4107 -148	Zone 1	OTHER	\$129.93	0.01%	950 TENNESSEE ST #407
4107 -149	Zone 1	OTHER	\$121.75	0.01%	950 TENNESSEE ST #408
4107 -150	Zone 1	OTHER	\$160.37	0.02%	950 TENNESSEE ST #409
4107 -151	Zone 1	OTHER	\$155.82	0.02%	950 TENNESSEE ST #410
4107 -152	Zone 1	OTHER	\$122.32	0.01%	950 TENNESSEE ST #411
4107 -153	Zone 1	OTHER	\$129.81	0.01%	950 TENNESSEE ST #412
4107 -154	Zone 1	OTHER	\$81.89	0.01%	950 TENNESSEE ST #413
4107 -155	Zone 1	OTHER	\$137.65	0.02%	950 TENNESSEE ST #414
4107 -156	Zone 1	OTHER	\$103.12	0.01%	950 TENNESSEE ST #415
4107 -157	Zone 1	OTHER	\$104.37	0.01%	950 TENNESSEE ST #416
4107 -158	Zone 1	OTHER	\$144.01	0.02%	950 TENNESSEE ST #417
4107 -159	Zone 1	OTHER	\$139.92	0.02%	950 TENNESSEE ST #418
4107 -160	Zone 1	OTHER	\$140.49	0.02%	950 TENNESSEE ST #419
4107 -161	Zone 1	OTHER	\$110.39	0.01%	950 TENNESSEE ST #420
4108 -003	Zone 1	OTHER	\$348.67	0.04%	2350 3RD ST
4108 -003A	Zone 1	OTHER	\$664.41	0.08%	2342-2344 3RD ST 2344
4108 -003B	Zone 1	OTHER	\$511.08	0.06%	2368 3RD ST
4108 -003C	Zone 1	OTHER	\$1,084.63	0.12%	1025 TENNESSEE ST
4108 -003D	Zone 1	OTHER	\$282.80	0.03%	2476-2478 3RD ST 2478
4108 -003E	Zone 1	OTHER	\$362.53	0.04%	997-999 TENNESSEE ST 999
4108 -003F	Zone 1	VACANT	\$227.03	0.03%	2420-2422 3RD ST 2422
4108 -003H	Zone 1	VACANT	\$323.46	0.04%	1003-1009 TENNESSEE ST 1009
4108 -003J	Zone 1	IND	\$388.42	0.04%	2440 3RD ST
4108 -003L	Zone 1	IND	\$181.72	0.02%	2460 3RD ST
4108			7-9-11-	0.02.7	
-003M	Zone 1	IND	\$272.86	0.03%	2430 3RD ST
4108 -003N	Zone 1	IND	\$366.39	0.04%	2472 3RD ST
4108 -0030	Zone 1	OTHER	\$2,574.14	0.29%	2400 3RD ST
4108 -003P	Zone 1	OTHER	\$999.45	0.11%	1001 TENNESSEE ST
4108 -003R	Zone 1	OTHER	\$1,081.45	0.12%	2360-2364 3RD ST 2364
4108 -004	Zone 1	OTHER	\$429.88	0.05%	702 22ND ST
4108 -005	Zone 1	OTHER	\$362.87	0.04%	710-716 22ND ST 716
4108 -006	Zone 1	OTHER	\$203.75	0.02%	718 22ND ST
4108 -009	Zone 1	IND	\$359.52	0.04%	1069 TENNESSEE ST
4108 -010	Zone 1	OTHER	\$348.22	0.04%	1067 TENNESSEE ST
4108 -011	Zone 1	OTHER	\$312.78	0.04%	1063 TENNESSEE ST
4108 -013	Zone 1	OTHER	\$163.55	0.02%	1053A TENNESSEE ST 1053B
4108 -014	Zone 1	OTHER	\$357.76	0.04%	1049-1051 TENNESSEE ST 1051
4108 -014A	Zone 1	OTHER	\$323.68	0.04%	1045-1047 TENNESSEE ST 1047
4108 -015	Zone 1	VACANT	\$283.37	0.03%	1003-1009 TENNESSEE ST 1009
4108 -018	Zone 1	OTHER	\$1,595.71	0.18%	991 TENNESSEE ST
4108 -020	Zone 1	OTHER	\$1,351.98	0.15%	728-732 22ND ST 732
4108 -021	Zone 1	OTHER	\$772.30	0.09%	1089 TENNESSEE ST
4108 -022	Zone 1	OTHER	\$159.12	0.02%	993 TENNESSEE ST #1
4108 -023	Zone 1	OTHER	\$188.30	0.02%	993 TENNESSEE ST #2
4108 -024	Zone 1	OTHER	\$142.65	0.02%	993 TENNESSEE ST #3
			γ± 1 2 .03		222 /22022 0. 110
4108 -025	Zone 1	OTHER	\$140.60	0.02%	993 TENNESSEE ST #4
4108 -025 4108 -026	Zone 1 Zone 1	OTHER OTHER	\$140.60 \$208.29	0.02% 0.02%	993 TENNESSEE ST #4 993 TENNESSEE ST #5

4400,020	1 74	OTUED	¢205 70	0.020/	002 TENNISCOSE CT //7
4108 -028	Zone 1	OTHER	\$206.70	0.02%	993 TENNESSEE ST #7
4108 -029	Zone 1	OTHER	\$196.60	0.02%	993 TENNESSEE ST #8
4108 -030	Zone 1	OTHER	\$191.60	0.02%	993 TENNESSEE ST #9
4108 -031	Zone 1	OTHER	\$153.21	0.02%	993 TENNESSEE ST #10
4108 -032	Zone 1	OTHER	\$138.11	0.02%	1059 TENNESSEE ST
4108 -033	Zone 1	OTHER	\$131.63	0.01%	1061 TENNESSEE ST
4108 -034	Zone 1	OTHER	\$128.91	0.01%	1077 TENNESSEE ST
4108 -035	Zone 1	OTHER	\$140.38	0.02%	1079 TENNESSEE ST
4108 -036	Zone 1	OTHER	\$694.27	0.08%	909 TENNESSEE ST
4108 -038	Zone 1	OTHER	\$179.79	0.02%	1011 TENNESSEE ST
4108 -039	Zone 1	OTHER	\$168.09	0.02%	1013 TENNESSEE ST
4108 -040	Zone 1	OTHER	\$163.89	0.02%	1015 TENNESSEE ST
4108 -041	Zone 1	OTHER	\$46.00	0.01%	901 TENNESSEE ST 101
4108 -042	Zone 1	OTHER	\$111.30	0.01%	901 TENNESSEE ST 102
4108 -043	Zone 1	OTHER	\$82.91	0.01%	901 TENNESSEE ST 103
4108 -044	Zone 1	OTHER	\$67.92	0.01%	901 TENNESSEE ST 104
4108 -045	Zone 1	OTHER	\$74.16	0.01%	901 TENNESSEE ST 105
4108 -046	Zone 1	OTHER	\$49.40	0.01%	901 TENNESSEE ST 106
4108 -047	Zone 1	OTHER	\$112.10	0.01%	901 TENNESSEE ST 107
4108 -048	Zone 1	OTHER	\$98.70	0.01%	901 TENNESSEE ST 108
4108 -049	Zone 1	OTHER	\$98.70	0.01%	901 TENNESSEE ST 201
4108 -050	Zone 1	OTHER	\$44.98	0.01%	901 TENNESSEE ST 202
4108 -051	Zone 1	OTHER	\$70.87	0.01%	901 TENNESSEE ST 203
4108 -052	Zone 1	OTHER	\$45.09	0.01%	901 TENNESSEE ST 204
4108 -053	Zone 1	OTHER	\$70.76	0.01%	901 TENNESSEE ST 205
4108 -054	Zone 1	OTHER	\$85.98	0.01%	901 TENNESSEE ST 206
4108 -055	Zone 1	OTHER	\$44.98	0.01%	901 TENNESSEE ST 207
4108 -056	Zone 1	OTHER	\$88.36	0.01%	901 TENNESSEE ST 208
4108 -057	Zone 1	OTHER	\$39.52	0.00%	901 TENNESSEE ST #209
4108 -058	Zone 1	OTHER	\$61.33	0.01%	901 TENNESSEE ST 210
4108 -059	Zone 1	OTHER	\$139.47	0.02%	901 TENNESSEE ST 211
4108 -060	Zone 1	OTHER	\$98.70	0.01%	901 TENNESSEE ST 301
4108 -061	Zone 1	OTHER	\$44.98	0.01%	901 TENNESSEE ST 302
4108 -062	Zone 1	OTHER	\$70.87	0.01%	901 TENNESSEE ST 303
4108 -063	Zone 1	OTHER	\$45.09	0.01%	901 TENNESSEE ST 304
4108 -064	Zone 1	OTHER	\$70.87	0.01%	901 TENNESSEE ST 305
4108 -065	Zone 1	OTHER	\$85.98	0.01%	901 TENNESSEE ST 306
4108 -066	Zone 1	OTHER	\$44.98	0.01%	901 TENNESSEE ST 307
4108 -067	Zone 1	OTHER	\$88.36	0.01%	901 TENNESSEE ST 308
4108 -068	Zone 1	OTHER	\$39.52	0.00%	901 TENNESSEE ST 309
4108 -069	Zone 1	OTHER	\$61.67	0.01%	901 TENNESSEE ST 310
4108 -009	Zone 1	OTHER	\$139.47	0.01%	901 TENNESSEE ST 311
4108 -070		OTHER	\$98.70	0.02%	901 TENNESSEE ST 401
	Zone 1				
4108 -072	Zone 1	OTHER	\$44.98	0.01%	901 TENNESSEE ST 402 901 TENNESSEE ST 403
4108 -073	Zone 1	OTHER	\$62.47	0.01%	
4108 -074	Zone 1	OTHER	\$45.09	0.01%	901 TENNESSEE ST 404
4108 -075	Zone 1	OTHER	\$100.74	0.01%	901 TENNESSEE ST 405
4108 -076	Zone 1	OTHER	\$85.98	0.01%	901 TENNESSEE ST 406
4108 -077	Zone 1	OTHER	\$88.36	0.01%	901 TENNESSEE ST 407
4108 -078	Zone 1	OTHER	\$39.52	0.00%	901 TENNESSEE ST 408
4108 -079	Zone 1	OTHER	\$61.67	0.01%	901 TENNESSEE ST 409
4108 -080	Zone 1	OTHER	\$139.47	0.02%	901 TENNESSEE ST 410

	1				
4109 -001	Zone 1	IND	\$26,122.03	2.96%	2325-2445 3RD ST 3532
4168 -007	Zone 1	IND	\$141.97	0.02%	765 PENNSYLVANIA AVE
4168 -011	Zone 1	VACANT	\$16,130.85	1.83%	PENNSYLVANIA AVE
4168 -012	Zone 1	IND	\$419.94	0.05%	757 PENNSYLVANIA AVE
4168 -013	Zone 1	IND	\$382.46	0.04%	755 PENNSYLVANIA AVE
4168 -015	Zone 1	OTHER	\$136.29	0.02%	701 PENNSYLVANIA AVE #101
4168 -016	Zone 1	OTHER	\$112.55	0.01%	701 PENNSYLVANIA AVE UNIT-2
4168 -017	Zone 1	OTHER	\$121.30	0.01%	701 PENNSYLVANIA AVE UNIT-3
4168 -018	Zone 1	OTHER	\$121.30	0.01%	701 PENNSYLVANIA AVE 104
4168 -019	Zone 1	OTHER	\$121.30	0.01%	701 PENNSYLVANIA AVE UNIT-5
4168 -020	Zone 1	OTHER	\$123.00	0.01%	701 PENNSYLVANIA AVE UNIT-6
4168 -021	Zone 1	OTHER	\$111.42	0.01%	701 PENNSYLVANIA AVE UNIT-7
4168 -022	Zone 1	OTHER	\$75.98	0.01%	701 PENNSYLVANIA AVE UNIT-8
4168 -023	Zone 1	OTHER	\$183.76	0.02%	701 PENNSYLVANIA AVE UNIT-9
4168 -024	Zone 1	OTHER	\$94.38	0.01%	701 PENNSYLVANIA AVE UNIT-1
4168 -025	Zone 1	OTHER	\$85.86	0.01%	701 PENNSYLVANIA AVE #202
4168 -026	Zone 1	OTHER	\$95.63	0.01%	701 PENNSYLVANIA AVE UNIT-1
4168 -027	Zone 1	OTHER	\$95.63	0.01%	701 PENNSYLVANIA AVE UNIT-1
4168 -028	Zone 1	OTHER	\$95.63	0.01%	701 PENNSYLVANIA AVE UNIT-1
4168 -029	Zone 1	OTHER	\$96.88	0.01%	701 PENNSYLVANIA AVE UNIT-1
4168 -030	Zone 1	OTHER	\$101.88	0.01%	701 PENNSYLVANIA AVE UNIT-1
4168 -031	Zone 1	OTHER	\$100.97	0.01%	701 PENNSYLVANIA AVE UNIT-1
4168 -032	Zone 1	OTHER	\$138.79	0.02%	701 PENNSYLVANIA AVE UNIT-1
4170 -009	Zone 1	IND	\$4,283.88	0.49%	1155-1199 INDIANA ST 1199
4171 -001	Zone 1	OTHER	\$567.87	0.06%	1100 TENNESSEE ST
4171 -002	Zone 1	OTHER	\$374.79	0.04%	1102-1106 TENNESSEE ST 1106
4171 -003	Zone 1	OTHER	\$228.28	0.03%	1108-1110 TENNESSEE ST 1110
4171 -004	Zone 1	OTHER	\$262.35	0.03%	1112-1114 TENNESSEE ST 1114
4171 -005	Zone 1	OTHER	\$227.15	0.03%	1116-1118 TENNESSEE ST 1118
4171 -014	Zone 1	OTHER	\$349.81	0.04%	1015-1021 MINNESOTA ST 1021
4171 -015	Zone 1	OTHER	\$1,141.41	0.13%	1001-1005 MINNESOTA ST 1005
4171 -017	Zone 1	OTHER	\$572.41	0.06%	825-829 22ND ST 829
4171 -020	Zone 1	IND	\$2,784.26	0.32%	1250 TENNESSEE ST
4171 -025	Zone 1	OTHER	\$136.74	0.02%	1120 TENNESSEE ST #1
4171 -026	Zone 1	OTHER	\$136.74	0.02%	1120 TENNESSEE ST #2
4171 -027	Zone 1	OTHER	\$111.42	0.01%	1120 TENNESSEE ST #3
4171 -028	Zone 1	OTHER	\$169.45	0.02%	1124 TENNESSEE ST #1
4171 -029	Zone 1	OTHER	\$169.45	0.02%	1124 TENNESSEE ST #2
4171 -030	Zone 1	OTHER	\$140.26	0.02%	1124 TENNESSEE ST #3
4172 -001	Zone 1	OTHER	\$1,584.35	0.18%	711 22ND ST
4172 -002	Zone 1	OTHER	\$363.44	0.04%	2514 3RD ST
4172 -003	Zone 1	OTHER	\$271.44	0.03%	2518-2520 3RD ST 2520
4172 -004	Zone 1	OTHER	\$253.61	0.03%	2524-2526 3RD ST 2526
4172 -005	Zone 1	OTHER	\$180.58	0.02%	2530 3RD ST
4172 -006	Zone 1	OTHER	\$299.38	0.03%	2538 3RD ST
4172 -007	Zone 1	OTHER	\$386.15	0.04%	2542-2544 3RD ST 2544
4172 -010	Zone 1	IND	\$128.57	0.01%	2560 3RD ST
4172 -010	Zone 1	OTHER	\$644.19	0.07%	2586 3RD ST
4172 -014	Zone 1	OTHER	\$322.55	0.04%	2604-2608 3RD ST 2608
4172 -013	Zone 1	OTHER	\$794.45	0.04%	2620 3RD ST
4172 -018	Zone 1	OTHER	\$1,235.68	0.09%	2624-2626 3RD ST 2626
4172 -018 4172 -018A		OTHER	\$1,233.08	0.14%	1195 TENNESSEE ST
+112 -010H	Zone 1	OTHER	333. 4 0	0.01%	TTJJ ILININCOOLL OI

	1				
4172 -019	Zone 1	OTHER	\$367.98	0.04%	2628-2632 3RD ST 2632
4172 -020	Zone 1	OTHER	\$252.13	0.03%	2636-2638 3RD ST 2638
4172 -022	Zone 1	OTHER	\$27,618.36	3.13%	2660 3RD ST
4172 -025	Zone 1	VACANT	\$374.45	0.04%	1193 TENNESSEE ST
4172 -027	Zone 1	OTHER	\$119.48	0.01%	1139 TENNESSEE ST
4172 -028	Zone 1	OTHER	\$275.98	0.03%	1133-1137 TENNESSEE ST 1137
4172 -029	Zone 1	OTHER	\$395.12	0.04%	1129 TENNESSEE ST
4172 -032	Zone 1	OTHER	\$208.41	0.02%	1117 TENNESSEE ST
4172 -034	Zone 1	OTHER	\$293.47	0.03%	1105-1107 TENNESSEE ST 1107
4172 -034A	Zone 1	VACANT	\$147.65	0.02%	711 22ND ST
4172 -034B	Zone 1	OTHER	\$210.11	0.02%	795-797 22ND ST 797
4172 -035	Zone 1	OTHER	\$110.73	0.01%	1113 TENNESSEE ST
4172 -036	Zone 1	OTHER	\$235.55	0.03%	1109-1111 TENNESSEE ST 1111
4172 -047	Zone 1	OTHER	\$222.94	0.03%	1121 TENNESSEE ST 1
4172 -048	Zone 1	OTHER	\$233.51	0.03%	1121 TENNESSEE ST 2
4172 -049	Zone 1	OTHER	\$148.78	0.02%	1121 TENNESSEE ST 3
4172 -050	Zone 1	OTHER	\$168.43	0.02%	1121 TENNESSEE ST 4
4172 -051	Zone 1	OTHER	\$145.83	0.02%	1121 TENNESSEE ST 5
4172 -052	Zone 1	OTHER	\$162.86	0.02%	1121 TENNESSEE ST 6
4172 -055	Zone 1	OTHER	\$124.25	0.01%	2546 3RD ST 1
4172 -056	Zone 1	OTHER	\$231.58	0.03%	2546 3RD ST #1
4172 -057	Zone 1	OTHER	\$191.03	0.02%	2546 3RD ST #2
4172 -058	Zone 1	OTHER	\$180.24	0.02%	2546 3RD ST #3
4172 -059	Zone 1	OTHER	\$186.37	0.02%	2546 3RD ST #4
4172 -060	Zone 1	OTHER	\$179.90	0.02%	2546 3RD ST #5
4172 -061	Zone 1	OTHER	\$176.61	0.02%	2546 3RD ST #6
4172 -062	Zone 1	OTHER	\$224.88	0.03%	2580 3RD ST #C-A
4172 -063	Zone 1	OTHER	\$411.36	0.05%	2580 3RD ST #C-B
4172 -064	Zone 1	OTHER	\$90.63	0.01%	2580 3RD ST #1
4172 -065	Zone 1	OTHER	\$108.92	0.01%	2580 3RD ST #2
4172 -066	Zone 1	OTHER	\$104.03	0.01%	2580 3RD ST #3
4172 -067	Zone 1	OTHER	\$105.62	0.01%	2580 3RD ST #4
4172 -068	Zone 1	OTHER	\$115.39	0.01%	2580 3RD ST #5
4172 -069	Zone 1	OTHER	\$126.75	0.01%	2580 3RD ST #6
4172 -070	Zone 1	OTHER	\$158.66	0.02%	2580 3RD ST #7
4172 -071	Zone 1	OTHER	\$154.01	0.02%	2580 3RD ST #8
4172 -072	Zone 1	OTHER	\$110.28	0.01%	2580 3RD ST #9
4172 -073	Zone 1	OTHER	\$131.06	0.01%	2580 3RD ST #10
4172 -074	Zone 1	OTHER	\$126.86	0.01%	2580 3RD ST #11
4172 -075	Zone 1	OTHER	\$87.57	0.01%	2644 3RD ST
4172 -076	Zone 1	OTHER	\$224.88	0.03%	2642 3RD ST
4172 -077	Zone 1	OTHER	\$69.28	0.01%	2646A 3RD ST
4172 -078	Zone 1	OTHER	\$70.19	0.01%	2646B 3RD ST
4172 -080	Zone 1	OTHER	\$175.13	0.02%	1155 TENNESSEE ST
4172 -081	Zone 1	OTHER	\$176.61	0.02%	1161 TENNESSEE ST
4172 -082	Zone 1	OTHER	\$193.53	0.02%	1163 TENNESSEE ST
4172 -083	Zone 1	OTHER	\$39.41	0.00%	1169 TENNESSEE ST
4172 -084	Zone 1	OTHER	\$133.90	0.02%	1171 TENNESSEE ST
4172 -085	Zone 1	OTHER	\$144.12	0.02%	1173 TENNESSEE ST
4172 -086	Zone 1	OTHER	\$158.78	0.02%	1175 TENNESSEE ST
4172 -080	Zone 1	OTHER	\$213.06	0.02%	1177 TENNESSEE ST
4172 -087	Zone 1	OTHER	\$95.86	0.01%	1189 TENNESSEE ST #101
11/2 000	20110 1	OTTILIN.	00،درډ	0.01/0	TTOO I LIMINESSEE SI WIDI

	T		4		
4172 -097	Zone 1	OTHER	\$178.42	0.02%	1189 TENNESSEE ST #102
4172 -098	Zone 1	OTHER	\$107.67	0.01%	1189 TENNESSEE ST #103
4172 -099	Zone 1	OTHER	\$139.13	0.02%	1189 TENNESSEE ST #201
4172 -100	Zone 1	OTHER	\$216.24	0.02%	1189 TENNESSEE ST #202
4172 -101	Zone 1	OTHER	\$187.17	0.02%	1189 TENNESSEE ST #203
4172 -102	Zone 1	OTHER	\$188.42	0.02%	1189 TENNESSEE ST #204
4172 -103	Zone 1	OTHER	\$102.44	0.01%	1189 TENNESSEE ST #401
4172 -104	Zone 1	OTHER	\$30.89	0.00%	1189 TENNESSEE ST #402
4172 -105	Zone 1	OTHER	\$120.73	0.01%	1189 TENNESSEE ST #403
4172 -106	Zone 1	OTHER	\$118.68	0.01%	1189 TENNESSEE ST #404
4173 -001	Zone 1	IND	\$18,739.63	2.12%	2501 3RD ST
4224-004	Zone 1	OTHER	\$130.95	0.01%	1002 Pennsylvania Ave
4224-006	Zone 1	OTHER	\$116.41	0.01%	1016 Pennsylvania Ave
4224-007	Zone 1	OTHER	\$94.27	0.01%	1018 Pennsylvania Ave
4224-015	Zone 1	VACANT	\$283.93	0.03%	1004 Mississippi St
4224-016	Zone 1	VACANT	\$851.80	0.10%	1064 Mississippi St V
4224-018	Zone 1	VACANT	\$283.93	0.03%	1042 Mississippi St
4224-021	Zone 1	OTHER	\$125.50	0.01%	1056 Mississippi St
4224-023	Zone 1	OTHER	\$216.13	0.02%	1060 Mississippi St
4224-024	Zone 1	OTHER	\$280.53	0.03%	1062 Mississippi St
4224-026	Zone 1	OTHER	\$127.77	0.01%	1506 25th St 1506a
4224-030	Zone 1	OTHER	\$504.61	0.06%	1075 Texas St
4224-034	Zone 1	OTHER	\$176.04	0.02%	1051 Texas St
4224-035	Zone 1	VACANT	\$283.93	0.03%	991 Texas St V
4224-036	Zone 1	OTHER	\$198.75	0.02%	1033 Texas St
4224-037	Zone 1	VACANT	\$283.93	0.03%	913 Texas St V
4224-038	Zone 1	VACANT	\$283.93	0.03%	909 Texas St V
4224-039	Zone 1	VACANT	\$567.87	0.06%	905 Texas St V
4224-040	Zone 1	VACANT	\$374.79	0.04%	901 Texas St V
4224-043	Zone 1	OTHER	\$203.86	0.02%	1500 25th St
4224-044	Zone 1	OTHER	\$243.73	0.03%	1504 25th St
4224-047	Zone 1	IND	\$340.10	0.04%	1035 Mississippi St
4224-048	Zone 1	IND	\$566.90	0.06%	1025 Mississippi St
4224-051	Zone 1	OTHER	\$167.86	0.02%	1099 Mississippi St 1
4224-052	Zone 1	OTHER	\$167.52	0.02%	1099 Mississippi St 2
4224-053	Zone 1	OTHER	\$167.86	0.02%	1099 Mississippi St 3
4224-054	Zone 1	OTHER	\$167.52	0.02%	1099 Mississippi St 4
4224-055	Zone 1	OTHER	\$164.11	0.02%	1099 Mississippi St 5
4224-056	Zone 1	OTHER	\$143.33	0.02%	1099 Mississippi St 6
4224-057	Zone 1	OTHER	\$136.74	0.02%	1099 Mississippi St 7
4224-058	Zone 1	OTHER	\$136.74	0.02%	1099 Mississippi St 8
4224-059	Zone 1	OTHER	\$136.74	0.02%	1099 Mississippi St 9
4224-060	Zone 1	OTHER	\$136.74	0.02%	1099 Mississippi St 10
4224-063	Zone 1	VACANT	\$596.37	0.07%	1468 25th St
4224-064	Zone 1	OTHER	\$132.77	0.02%	1000 Pennsylvania Ave 1
4224-065	Zone 1	OTHER	\$102.33	0.01%	1000 Pennsylvania Ave 2
4224-066	Zone 1	OTHER	\$107.33	0.01%	1000 Pennsylvania Ave 3
4224-067	Zone 1	OTHER	\$114.48	0.01%	1000 Pennsylvania Ave 4
4224-068	Zone 1	OTHER	\$101.88	0.01%	1000 Pennsylvania Ave 5
4224-069	Zone 1	OTHER	\$114.48	0.01%	1000 Pennsylvania Ave 6
4224-070	Zone 1	OTHER	\$113.23	0.01%	1000 Pennsylvania Ave 7
4224-071	Zone 1	OTHER	\$114.48	0.01%	1000 Pennsylvania Ave 8
	1 -0 1		711 II 10	J.01/J	

4224 072	71	OTLIED	¢102.24	0.010/	1000 Dengan kanais Ava 0
4224-072	Zone 1	OTHER	\$103.24	0.01%	1000 Pennsylvania Ave 9
4224-073	Zone 1	OTHER	\$192.28	0.02%	1000 Pennsylvania Ave 10
4224-074	Zone 1	OTHER	\$115.73	0.01%	1000 Pennsylvania Ave 11
4224-075	Zone 1	OTHER	\$196.14	0.02%	1000 Pennsylvania Ave 12
4224-076	Zone 1	OTHER	\$113.01	0.01%	1000 Pennsylvania Ave 13
4224-077	Zone 1	OTHER	\$196.14	0.02%	1000 Pennsylvania Ave 14
4224-078	Zone 1	OTHER	\$89.04	0.01%	1000 Pennsylvania Ave 15
4224-079	Zone 1	OTHER	\$196.14	0.02%	1000 Pennsylvania Ave 16
4224-080	Zone 1	OTHER	\$180.70	0.02%	1047 Mississippi St 1
4224-081	Zone 1	OTHER	\$146.96	0.02%	1047 Mississippi St 2
4224-082	Zone 1	OTHER	\$137.20	0.02%	1047 Mississippi St 3
4224-083	Zone 1	OTHER	\$127.20	0.01%	1047 Mississippi St 4
4224-084	Zone 1	OTHER	\$88.25	0.01%	1047 Mississippi St 5
4224-085	Zone 1	OTHER	\$101.08	0.01%	1047 Mississippi St 6
4224-086	Zone 1	OTHER	\$101.08	0.01%	1047 Mississippi St 7
4224-087	Zone 1	OTHER	\$145.94	0.02%	1047 Mississippi St 8
4224-088	Zone 1	OTHER	\$131.52	0.01%	1047 Mississippi St 9
4224-091	Zone 1	OTHER	\$137.65	0.02%	1050 Mississippi St 1
4224-092	Zone 1	OTHER	\$137.65	0.02%	1050 Mississippi St 2
4224-093	Zone 1	OTHER	\$95.29	0.01%	1050 Mississippi St 3
4224-094	Zone 1	OTHER	\$166.27	0.02%	1082 Pennsylvania Ave 201
4224-095	Zone 1	OTHER	\$138.56	0.02%	1082 Pennsylvania Ave 202
4224-096	Zone 1	OTHER	\$139.13	0.02%	1082 Pennsylvania Ave 203
4224-097	Zone 1	OTHER	\$133.90	0.02%	1082 Pennsylvania Ave 204
4224-098	Zone 1	OTHER	\$119.59	0.01%	1082 Pennsylvania Ave 205
4224-099	Zone 1	OTHER	\$162.07	0.02%	1082 Pennsylvania Ave 301
4224-100	Zone 1	OTHER	\$132.65	0.02%	1082 Pennsylvania Ave 302
4224-101	Zone 1	OTHER	\$133.56	0.02%	1082 Pennsylvania Ave 303
4224-102	Zone 1	OTHER	\$128.79	0.01%	1082 Pennsylvania Ave 304
4224-103	Zone 1	OTHER	\$119.25	0.01%	1082 Pennsylvania Ave 305
4224-104	Zone 1	OTHER	\$96.65	0.01%	1082 Pennsylvania Ave 306
4224-105	Zone 1	OTHER	\$104.71	0.01%	1082 Pennsylvania Ave 307
4224-106	Zone 1	OTHER	\$103.58	0.01%	1082 Pennsylvania Ave 308
4224-107	Zone 1	OTHER	\$105.06	0.01%	1082 Pennsylvania Ave 309
4224-108	Zone 1	OTHER	\$162.98	0.02%	1082 Pennsylvania Ave 310
4224-109	Zone 1	OTHER	\$155.26	0.02%	1082 Pennsylvania Ave 311
4224-110	Zone 1	OTHER	\$158.09	0.02%	1082 Pennsylvania Ave 401
4224-111	Zone 1	OTHER	\$114.60	0.01%	1082 Pennsylvania Ave 402
4224-111	Zone 1	OTHER	\$113.12	0.01%	1082 Pennsylvania Ave 403
4224-112	Zone 1	OTHER	\$113.12	0.01%	1082 Pennsylvania Ave 404
4224-113	Zone 1	OTHER	\$103.58	0.01%	1082 Pennsylvania Ave 404
	1			0.01%	1082 Pennsylvania Ave 405
4224-115	Zone 1	OTHER	\$112.66		,
4224-116	Zone 1	OTHER	\$111.87	0.01%	1082 Pennsylvania Ave 407
4224-117	Zone 1	OTHER	\$112.55	0.01%	1082 Pennsylvania Ave 408
4224-118	Zone 1	OTHER	\$115.28	0.01%	1082 Pennsylvania Ave 409
4224-119	Zone 1	OTHER	\$71.55	0.01%	1082 Pennsylvania Ave 410
4224-120	Zone 1	OTHER	\$163.55	0.02%	1008 Pennsylvania Ave
4224-121	Zone 1	OTHER	\$221.70	0.03%	1010 Pennsylvania Ave
4224-122	Zone 1	OTHER	\$154.91	0.02%	1044 Mississippi St 1
4224-123	Zone 1	OTHER	\$150.03	0.02%	1044 Mississippi St 2
4224-124	Zone 1	OTHER	\$104.49	0.01%	1044 Mississippi St 3
4224-125	Zone 1	OTHER	\$124.59	0.01%	1468 25th St 201

4224-126	Zone 1	OTHER	\$142.42	0.02%	1468 25th St 202
4224-127	Zone 1	OTHER	\$146.51	0.02%	1468 25th St 203
4224-128	Zone 1	OTHER	\$102.22	0.01%	1468 25th St 204
4224-129	Zone 1	OTHER	\$76.09	0.01%	1468 25th St 205
4224-130	Zone 1	OTHER	\$125.16	0.01%	1468 25th St 206
4224-131	Zone 1	OTHER	\$153.78	0.02%	1468 25th St 207
4224-132	Zone 1	OTHER	\$111.98	0.01%	1468 25th St 301
4224-133	Zone 1	OTHER	\$116.19	0.01%	1468 25th St 302
4224-134	Zone 1	OTHER	\$108.58	0.01%	1468 25th St 303
4224-135	Zone 1	OTHER	\$147.87	0.02%	1468 25th St 304
4224-136	Zone 1	OTHER	\$91.77	0.01%	1468 25th St 305
4224-137	Zone 1	OTHER	\$126.75	0.01%	1468 25th St 306
4224-138	Zone 1	OTHER	\$123.80	0.01%	1468 25th St 307
4224-139	Zone 1	OTHER	\$128.00	0.01%	1468 25th St 308
4224-140	Zone 1	OTHER	\$99.94	0.01%	1468 25th St 309
4224-141	Zone 1	OTHER	\$112.32	0.01%	1468 25th St 310
4224-142	Zone 1	OTHER	\$119.59	0.01%	1468 25th St 401
4224-143	Zone 1	OTHER	\$132.31	0.01%	1468 25th St 402
4224-144	Zone 1	OTHER	\$106.08	0.01%	1468 25th St 403
4224-145	Zone 1	OTHER	\$120.84	0.01%	1468 25th St 404
4224-146	Zone 1	OTHER	\$121.75	0.01%	1468 25th St 405
4224-147	Zone 1	OTHER	\$128.57	0.01%	1468 25th St 406
4224-148	Zone 1	OTHER	\$100.74	0.01%	1468 25th St 407
4224-149	Zone 1	OTHER	\$118.34	0.01%	1468 25th St 408
4224-150	Zone 1	OTHER	\$339.36	0.04%	1516 25th St
4224-151	Zone 1	OTHER	\$143.10	0.02%	1514 25th St
4224-154	Zone 1	OTHER	\$192.73	0.02%	1081 Mississippi St
4224-155	Zone 1	OTHER	\$216.36	0.02%	1083 Mississippi St
4224-156	Zone 1	OTHER	\$160.59	0.02%	1085 Mississippi St
4224-157	Zone 1	OTHER	\$151.05	0.02%	1087 Mississippi St
4224-158	Zone 1	OTHER	\$125.39	0.01%	1510 25th St
4224-159	Zone 1	OTHER	\$78.71	0.01%	1512 25th St
4224-160	Zone 1	OTHER	\$131.75	0.01%	1518 25th St 1
4224-161	Zone 1	OTHER	\$118.80	0.01%	1518 25th St 2
4224-162	Zone 1	OTHER	\$121.75	0.01%	1518 25th St 3
4224-163	Zone 1	OTHER	\$140.26	0.02%	1051 Mississippi St
4224-164	Zone 1	OTHER	\$183.65	0.02%	1053 Mississippi St
4224-165	Zone 1	OTHER	\$170.13	0.02%	1055 Mississippi St
4224-166	Zone 1	OTHER	\$157.64	0.02%	1057 Mississippi St
4224-167	Zone 1	OTHER	\$140.26	0.02%	1071 Mississippi St
4224-168	Zone 1	OTHER	\$183.65	0.02%	1073 Mississippi St
4224-169	Zone 1	OTHER	\$170.13	0.02%	1075 Mississippi St
4224-109	Zone 1	OTHER	\$157.64	0.02%	1077 Mississippi St
			\$137.64	0.02%	1030 Mississippi St
4224-171	Zone 1	OTHER			··
4224-172	Zone 1	OTHER	\$285.86	0.03%	1032 Mississippi St
4224-173	Zone 1	OTHER	\$185.12	0.02%	1069 Texas St
4224-174	Zone 1	OTHER	\$185.12	0.02%	1071 Texas St
4224-175	Zone 1	OTHER	\$185.12	0.02%	1073 Texas St
4224-176	Zone 1	OTHER	\$190.01	0.02%	1058 Mississippi St 1
4224-177	Zone 1	OTHER	\$184.44	0.02%	1058 Mississippi St 2
4224-178	Zone 1	VACANT	\$567.87	0.06%	999 Texas St
4226 -011	Zone 1	VACANT	\$4,186.32	0.47%	901-999 PENNSYLVANIA AVE 999

	•				
4226 -014	Zone 1	VACANT	\$1,633.76	0.19%	1050 IOWA ST
4226 -016	Zone 1	VACANT	\$2,356.42	0.27%	1340 25TH ST
4226 -018	Zone 1	IND	\$446.68	0.05%	1080 IOWA ST
4226 -021	Zone 1	IND	\$619.60	0.07%	1069 PENNSYLVANIA AVE
4226 -022	Zone 1	IND	\$141.97	0.02%	1300 25TH ST A
4226 -023	Zone 1	IND	\$141.97	0.02%	1300 25TH ST B
4226 -024	Zone 1	IND	\$141.97	0.02%	1300 25TH ST C
4226 -025	Zone 1	IND	\$141.97	0.02%	1350 25TH ST
4226 -026	Zone 1	IND	\$141.97	0.02%	1350 25TH ST B
4226 -027	Zone 1	IND	\$141.97	0.02%	1336 25TH ST
4227 -001	Zone 1	OTHER	\$454.29	0.05%	1200 INDIANA ST
4227 -005	Zone 1	VACANT	\$567.87	0.06%	1258 INDIANA ST
4227 -031	Zone 1	OTHER	\$200.23	0.02%	1270 INDIANA ST
4227 -032	Zone 1	OTHER	\$1,249.31	0.14%	1278 INDIANA ST
4227 -034	Zone 1	OTHER	\$1,721.89	0.20%	1234 INDIANA ST
4227 -044	Zone 1	VACANT	\$824.32	0.09%	1200 25TH ST
4228 -015	Zone 1	OTHER	\$2,622.53	0.30%	1240 MINNESOTA ST
4228 -017	Zone 1	OTHER	\$6,023.26	0.68%	1150 25TH ST
4228 -018	Zone 1	OTHER	\$78.03	0.01%	1099 23RD ST #1
4228 -019	Zone 1	OTHER	\$117.09	0.01%	1099 23RD ST #2
4228 -020	Zone 1	OTHER	\$101.99	0.01%	1099 23RD ST #3
4228 -021	Zone 1	OTHER	\$180.24	0.02%	1099 23RD ST #4
4228 -022	Zone 1	OTHER	\$185.92	0.02%	1099 23RD ST #5
4228 -023	Zone 1	OTHER	\$126.52	0.01%	1099 23RD ST #6
4228 -024	Zone 1	OTHER	\$185.92	0.02%	1099 23RD ST #7
4228 -025	Zone 1	OTHER	\$126.52	0.01%	1099 23RD ST #8
4228 -026	Zone 1	OTHER	\$142.88	0.02%	1099 23RD ST #9
4228 -027	Zone 1	OTHER	\$124.48	0.01%	1099 23RD ST #10
4228 -028	Zone 1	OTHER	\$136.17	0.02%	1099 23RD ST #11
4228 -029	Zone 1	OTHER	\$195.35	0.02%	1099 23RD ST #12
4228 -030	Zone 1	OTHER	\$180.13	0.02%	1099 23RD ST #14
4228 -031	Zone 1	OTHER	\$316.08	0.04%	1099 23RD ST #15
4228 -032	Zone 1	OTHER	\$195.91	0.02%	1099 23RD ST #16
4228 -033	Zone 1	OTHER	\$216.24	0.02%	1099 23RD ST #17
4228 -034	Zone 1	OTHER	\$195.91	0.02%	1099 23RD ST #18
4228 -035	Zone 1	OTHER	\$216.24	0.02%	1099 23RD ST #19
4228 -036	Zone 1	OTHER	\$170.36	0.02%	1099 23RD ST #20
4228 -037	Zone 1	OTHER	\$213.63	0.02%	1099 23RD ST #21
4228 -038	Zone 1	OTHER	\$157.41	0.02%	1207 INDIANA ST #1
4228 -039	Zone 1	OTHER	\$159.80	0.02%	1207 INDIANA ST #2
4228 -040	Zone 1	OTHER	\$91.20	0.01%	1207 INDIANA ST #3
4228 -041	Zone 1	OTHER	\$180.47	0.02%	1207 INDIANA ST #4
4228 -042	Zone 1	OTHER	\$149.35	0.02%	1207 INDIANA ST #5
4228 -043	Zone 1	OTHER	\$143.56	0.02%	1207 INDIANA ST #6
4228 -044	Zone 1	OTHER	\$159.80	0.02%	1207 INDIANA ST #7
4228 -045	Zone 1	OTHER	\$115.50	0.01%	1207 INDIANA ST #8
4228 -046	Zone 1	OTHER	\$180.47	0.02%	1207 INDIANA ST #9
4228 -047	Zone 1	OTHER	\$143.44	0.02%	1207 INDIANA ST #10
4228 -048	Zone 1	OTHER	\$157.41	0.02%	1207 INDIANA ST #11
4228 -049	Zone 1	OTHER	\$144.35	0.02%	1207 INDIANA ST #12
4228 -050	Zone 1	OTHER	\$148.44	0.02%	1207 INDIANA ST #13
4228 -051	Zone 1	OTHER	\$184.67	0.02%	1207 INDIANA ST #14
	•				

	1				
4228 -052	Zone 1	OTHER	\$163.21	0.02%	1207 INDIANA ST #15
4228 -053	Zone 1	OTHER	\$159.23	0.02%	1207 INDIANA ST #16
4228 -054	Zone 1	OTHER	\$159.80	0.02%	1207 INDIANA ST #17
4228 -055	Zone 1	OTHER	\$159.23	0.02%	1207 INDIANA ST #18
4228 -056	Zone 1	OTHER	\$182.74	0.02%	1207 INDIANA ST #19
4228 -057	Zone 1	OTHER	\$149.69	0.02%	1207 INDIANA ST #20
4228 -058	Zone 1	OTHER	\$123.11	0.01%	1011 23RD ST #1
4228 -059	Zone 1	OTHER	\$138.90	0.02%	1011 23RD ST #2
4228 -060	Zone 1	OTHER	\$124.02	0.01%	1011 23RD ST #3
4228 -061	Zone 1	OTHER	\$177.74	0.02%	1011 23RD ST #4
4228 -062	Zone 1	OTHER	\$123.11	0.01%	1011 23RD ST #5
4228 -063	Zone 1	OTHER	\$177.74	0.02%	1011 23RD ST #6
4228 -064	Zone 1	OTHER	\$182.29	0.02%	1011 23RD ST #7
4228 -065	Zone 1	OTHER	\$101.53	0.01%	1011 23RD ST #8
4228 -066	Zone 1	OTHER	\$114.03	0.01%	1011 23RD ST #9
4228 -067	Zone 1	OTHER	\$75.87	0.01%	1011 23RD ST #10
4228 -068	Zone 1	OTHER	\$213.97	0.02%	1011 23RD ST #11
4228 -069	Zone 1	OTHER	\$170.13	0.02%	1011 23RD ST #12
4228 -070	Zone 1	OTHER	\$214.43	0.02%	1011 23RD ST #13
4228 -071	Zone 1	OTHER	\$193.76	0.02%	1011 23RD ST #14
4228 -072	Zone 1	OTHER	\$214.43	0.02%	1011 23RD ST #15
4228 -073	Zone 1	OTHER	\$193.64	0.02%	1011 23RD ST #16
4228 -074	Zone 1	OTHER	\$308.01	0.03%	1011 23RD ST #17
4228 -075	Zone 1	OTHER	\$175.02	0.02%	1011 23RD ST #18
4228 -076	Zone 1	OTHER	\$193.19	0.02%	1011 23RD ST #19
4228 -077	Zone 1	OTHER	\$133.79	0.02%	1011 23RD ST #20
4228 -080	Zone 1	OTHER	\$179.22	0.02%	1325 INDIANA ST #101
4228 -081	Zone 1	OTHER	\$159.34	0.02%	1325 INDIANA ST #102
4228 -082	Zone 1	OTHER	\$161.16	0.02%	1325 INDIANA ST #103
4228 -083	Zone 1	OTHER	\$149.69	0.02%	1325 INDIANA ST #104
4228 -084	Zone 1	OTHER	\$127.32	0.01%	1325 INDIANA ST #105
4228 -085	Zone 1	OTHER	\$127.32	0.01%	1325 INDIANA ST #106
4228 -086	Zone 1	OTHER	\$127.32	0.01%	1325 INDIANA ST #107
4228 -087	Zone 1	OTHER	\$127.32	0.01%	1325 INDIANA ST #108
4228 -088	Zone 1	OTHER	\$127.32	0.01%	1325 INDIANA ST #109
4228 -089	Zone 1	OTHER	\$127.32	0.01%	1325 INDIANA ST #110
4228 -090	Zone 1	OTHER	\$127.32	0.01%	1325 INDIANA ST #111
4228 -091	Zone 1	OTHER	\$127.32	0.01%	1325 INDIANA ST #112
4228 -092	Zone 1	OTHER	\$127.32	0.01%	1325 INDIANA ST #113
4228 -093	Zone 1	OTHER	\$127.32	0.01%	1325 INDIANA ST #114
4228 -094	Zone 1	OTHER	\$111.98	0.01%	1325 INDIANA ST #115
4228 -095	Zone 1	OTHER	\$127.66	0.01%	1325 INDIANA ST #116
4228 -096	Zone 1	OTHER	\$103.81	0.01%	1325 INDIANA ST #17
4228 -097	Zone 1	OTHER	\$98.81	0.01%	1325 INDIANA ST #202
4228 -098	Zone 1	OTHER	\$98.24	0.01%	1325 INDIANA ST #203
4228 -099	Zone 1	OTHER	\$90.52	0.01%	1325 INDIANA ST #204
4228 -100	Zone 1	OTHER	\$107.33	0.01%	1325 INDIANA ST #21
4228 -101	Zone 1	OTHER	\$107.33	0.01%	1325 INDIANA ST #22
4228 -102	Zone 1	OTHER	\$107.33	0.01%	1325 INDIANA ST #227
4228 -103	Zone 1	OTHER	\$107.33	0.01%	1325 INDIANA ST #24
4228 -104	Zone 1	OTHER	\$107.33	0.01%	1325 INDIANA ST #25
4228 -105	Zone 1	OTHER	\$107.33	0.01%	1325 INDIANA ST #26
=== ====			Ç107.00	U.U.1/0	

4228 -106	Zone 1	OTHER	\$107.33	0.01%	1325 INDIANA ST #211
4228 -107	Zone 1	OTHER	\$107.33	0.01%	1325 INDIANA ST #212
4228 -108	Zone 1	OTHER	\$107.33	0.01%	1325 INDIANA ST #213
4228 -109	Zone 1	OTHER	\$107.33	0.01%	1325 INDIANA ST #214
4228 -110	Zone 1	OTHER	\$91.99	0.01%	1325 INDIANA ST #215
4228 -111	Zone 1	OTHER	\$107.67	0.01%	1325 INDIANA ST #216
4228 -112	Zone 1	OTHER	\$102.90	0.01%	1325 INDIANA ST #301
4228 -113	Zone 1	OTHER	\$90.86	0.01%	1325 INDIANA ST #34
4228 -114	Zone 1	OTHER	\$107.10	0.01%	1325 INDIANA ST #35
4228 -115	Zone 1	OTHER	\$91.99	0.01%	1325 INDIANA ST #36
4228 -116	Zone 1	OTHER	\$107.10	0.01%	1325 INDIANA ST #305
4228 -117	Zone 1	OTHER	\$107.10	0.01%	1325 INDIANA ST #306
4228 -118	Zone 1	OTHER	\$107.10	0.01%	1325 INDIANA ST #307
4228 -119	Zone 1	OTHER	\$107.10	0.01%	1325 INDIANA ST #308
4228 -120	Zone 1	OTHER	\$107.10	0.01%	1325 INDIANA ST #309
4228 -121	Zone 1	OTHER	\$107.10	0.01%	1325 INDIANA ST #310
4228 -122	Zone 1	OTHER	\$107.10	0.01%	1325 INDIANA ST #43
4228 -123	Zone 1	OTHER	\$107.10	0.01%	1325 INDIANA ST #312
4228 -124	Zone 1	OTHER	\$107.10	0.01%	1325 INDIANA ST #45
4228 -125	Zone 1	OTHER	\$107.10	0.01%	1325 INDIANA ST #314
4228 -126	Zone 1	OTHER	\$91.99	0.01%	1325 INDIANA ST #47
4228 -127	Zone 1	OTHER	\$107.10	0.01%	1325 INDIANA ST #48
4228 -128	Zone 1	OTHER	\$103.35	0.01%	1310 MINNESOTA ST #1
4228 -129	Zone 1	OTHER	\$101.53	0.01%	1310 MINNESOTA ST #103
4228 -130	Zone 1	OTHER	\$124.93	0.01%	1310 MINNESOTA ST #3
4228 -131	Zone 1	OTHER	\$105.06	0.01%	1310 MINNESOTA ST #4
4228 -132	Zone 1	OTHER	\$101.88	0.01%	1310 MINNESOTA ST #5
4228 -133	Zone 1	OTHER	\$96.20	0.01%	1310 MINNESOTA ST #106
4228 -134	Zone 1	OTHER	\$104.94	0.01%	1310 MINNESOTA ST #7
4228 -135	Zone 1	OTHER	\$126.07	0.01%	1310 MINNESOTA ST #8
4228 -136	Zone 1	OTHER	\$103.81	0.01%	1310 MINNESOTA ST #9
4228 -137	Zone 1	OTHER	\$104.83	0.01%	1310 MINNESOTA ST #110
4228 -138	Zone 1	OTHER	\$104.37	0.01%	1310 MINNESOTA ST #201
4228 -139	Zone 1	OTHER	\$102.44	0.01%	1310 MINNESOTA ST #203
4228 -140	Zone 1	OTHER	\$93.70	0.01%	1310 MINNESOTA ST #13
4228 -141	Zone 1	OTHER	\$105.85	0.01%	1310 MINNESOTA ST #14
4228 -142	Zone 1	OTHER	\$105.17	0.01%	1310 MINNESOTA ST #205
4228 -143	Zone 1	OTHER	\$99.60	0.01%	1310 MINNESOTA ST #206
4228 -144	Zone 1	OTHER	\$105.85	0.01%	1310 MINNESOTA ST #17
4228 -145	Zone 1	OTHER	\$93.70	0.01%	1310 MINNESOTA ST #209
4228 -146	Zone 1	OTHER	\$103.69	0.01%	1310 MINNESOTA ST #19
4228 -147	Zone 1	OTHER	\$100.06	0.01%	1310 MINNESOTA ST #210
4228 -148	Zone 1	OTHER	\$102.44	0.01%	1310 MINNESOTA ST #21
4228 -149	Zone 1	OTHER	\$102.44	0.01%	1310 MINNESOTA ST #22
4228 -150	Zone 1	OTHER	\$93.70	0.01%	1310 MINNESOTA ST #23
4228 -151	Zone 1	OTHER	\$107.78	0.01%	1310 MINNESOTA ST #24
4228 -152	Zone 1	OTHER	\$105.40	0.01%	1310 MINNESOTA ST #25
4228 -153	Zone 1	OTHER	\$99.26	0.01%	1310 MINNESOTA ST #25
4228 -154	Zone 1	OTHER	\$108.80	0.01%	1310 MINNESOTA ST #20
4228 -155	Zone 1	OTHER	\$93.70	0.01%	1310 MINNESOTA ST #307
4228 -156	Zone 1	OTHER	\$106.99	0.01%	1310 MINNESOTA ST #28
4228 -157		OTHER	\$105.74	0.01%	1310 MINNESOTA ST #310
+220-13/	Zone 1	OHILIN	Ş1U5./4	0.01%	1010 MINANTOCIW 21 #210

4228 -160	Zone 1	OTHER	\$1,044.42	0.12%	1258 MINNESOTA ST
4228 -161	Zone 1	OTHER	\$142.31	0.02%	1265 INDIANA ST
4228 -162	Zone 1	OTHER	\$110.28	0.01%	1285 INDIANA ST
4228 -163	Zone 1	OTHER	\$154.46	0.02%	1275 INDIANA ST #101
4228 -164	Zone 1	OTHER	\$125.84	0.01%	1275 INDIANA ST #102
4228 -165	Zone 1	OTHER	\$124.25	0.01%	1275 INDIANA ST #103
4228 -166	Zone 1	OTHER	\$90.52	0.01%	1275 INDIANA ST #104
4228 -167	Zone 1	OTHER	\$147.65	0.02%	1275 INDIANA ST #105
4228 -168	Zone 1	OTHER	\$136.63	0.02%	1275 INDIANA ST #106
4228 -169	Zone 1	OTHER	\$186.49	0.02%	1260 MINNESOTA ST #101
4228 -170	Zone 1	OTHER	\$127.32	0.01%	1260 MINNESOTA ST #102
4228 -171	Zone 1	OTHER	\$166.61	0.02%	1260 MINNESOTA ST #103
4228 -172	Zone 1	OTHER	\$129.70	0.01%	1260 MINNESOTA ST #104
4228 -173	Zone 1	OTHER	\$183.19	0.02%	1260 MINNESOTA ST #105
4228 -174	Zone 1	OTHER	\$149.46	0.02%	1275 INDIANA ST #201
4228 -175	Zone 1	OTHER	\$129.02	0.01%	1275 INDIANA ST #202
4228 -176	Zone 1	OTHER	\$138.90	0.02%	1275 INDIANA ST #203
4228 -177	Zone 1	OTHER	\$124.48	0.01%	1275 INDIANA ST #204
4228 -178	Zone 1	OTHER	\$142.65	0.02%	1275 INDIANA ST #205
4228 -179	Zone 1	OTHER	\$138.67	0.02%	1275 INDIANA ST #206
4228 -180	Zone 1	OTHER	\$186.15	0.02%	1260 MINNESOTA ST #201
4228 -181	Zone 1	OTHER	\$127.32	0.01%	1260 MINNESOTA ST #202
4228 -182	Zone 1	OTHER	\$181.72	0.02%	1260 MINNESOTA ST #203
4228 -183	Zone 1	OTHER	\$129.70	0.01%	1260 MINNESOTA ST #204
4228 -184	Zone 1	OTHER	\$182.97	0.02%	1260 MINNESOTA ST #205
4228 -185	Zone 1	OTHER	\$149.46	0.02%	1275 INDIANA ST #301
4228 -186	Zone 1	OTHER	\$129.13	0.01%	1275 INDIANA ST #302
4228 -187	Zone 1	OTHER	\$139.13	0.02%	1275 INDIANA ST #303
4228 -188	Zone 1	OTHER	\$124.25	0.01%	1275 INDIANA ST #304
4228 -189	Zone 1	OTHER	\$143.10	0.02%	1275 INDIANA ST #305
4228 -190	Zone 1	OTHER	\$138.90	0.02%	1275 INDIANA ST #306
4228 -191	Zone 1	OTHER	\$186.03	0.02%	1260 MINNESOTA ST #301
4228 -192	Zone 1	OTHER	\$127.32	0.01%	1260 MINNESOTA ST #302
4228 -193	Zone 1	OTHER	\$181.72	0.02%	1260 MINNESOTA ST #303
4228 -194	Zone 1	OTHER	\$129.70	0.01%	1260 MINNESOTA ST #304
4228 -195	Zone 1	OTHER	\$182.85	0.02%	1260 MINNESOTA ST #305
4228 -196	Zone 1	OTHER	\$194.21	0.02%	1275 INDIANA ST #401
4228 -197	Zone 1	OTHER	\$75.75	0.01%	1275 INDIANA ST #402
4228 -198	Zone 1	OTHER	\$124.48	0.01%	1275 MINNESOTA ST #403
4228 -199	Zone 1	OTHER	\$121.41	0.01%	1275 INDIANA ST #404
4228 -200	Zone 1	OTHER	\$137.99	0.02%	1275 INDIANA ST #405
4228 -201	Zone 1	OTHER	\$136.40	0.02%	1275 INDIANA ST #406
4228 -202	Zone 1	OTHER	\$906.66	0.10%	1278 MINNESOTA ST
4228 -203	Zone 1	OTHER	\$120.16	0.01%	1295 INDIANA ST
4228 -204	Zone 1	OTHER	\$80.75	0.01%	1305 INDIANA ST
4228 -205	Zone 1	OTHER	\$170.59	0.02%	1301 INDIANA ST #101
4228 -205	Zone 1	OTHER	\$156.96	0.02%	1301 INDIANA ST #101
4228 -200	Zone 1	OTHER	\$177.17	0.02%	1301 INDIANA ST #102
4228 -207	Zone 1	OTHER	\$165.93	0.02%	1301 INDIANA ST #103
4228 - 208	Zone 1	OTHER	\$129.59	0.01%	1280 MINNESOTA ST #101
4228 -209	Zone 1	OTHER	\$122.66	0.01%	1280 MINNESOTA ST #101
4228 -210		OTHER	\$126.63	0.01%	1280 MINNESOTA ST #102
4660-611	Zone 1	OTTIEN	2120.03	0.01%	1500 IAIIIAIAF201W 21 #102


	I		4		F
4228 -212	Zone 1	OTHER	\$129.25	0.01%	1280 MINNESOTA ST #104
4228 -213	Zone 1	OTHER	\$176.49	0.02%	1280 MINNESOTA ST #105
4228 -214	Zone 1	OTHER	\$178.76	0.02%	1301 INDIANA ST #201
4228 -215	Zone 1	OTHER	\$155.94	0.02%	1301 INDIANA ST #202
4228 -216	Zone 1	OTHER	\$179.33	0.02%	1301 INDIANA ST #203
4228 -217	Zone 1	OTHER	\$164.57	0.02%	1301 INDIANA ST #204
4228 -218	Zone 1	OTHER	\$145.83	0.02%	1280 MINNESOTA ST #201
4228 -219	Zone 1	OTHER	\$123.91	0.01%	1280 MINNESOTA ST #202
4228 -220	Zone 1	OTHER	\$125.27	0.01%	1280 MINNESOTA ST #203
4228 -221	Zone 1	OTHER	\$130.72	0.01%	1280 MINNESOTA ST #204
4228 -222	Zone 1	OTHER	\$179.67	0.02%	1280 MINNESOTA ST #205
4228 -223	Zone 1	OTHER	\$178.76	0.02%	1301 INDIANA ST #301
4228 -224	Zone 1	OTHER	\$156.05	0.02%	1301 INDIANA ST #302
4228 -225	Zone 1	OTHER	\$178.88	0.02%	1301 INDIANA ST 303
4228 -226	Zone 1	OTHER	\$164.34	0.02%	1301 INDIANA ST #304
4228 -227	Zone 1	OTHER	\$144.12	0.02%	1280 MINNESOTA ST #301
4228 -228	Zone 1	OTHER	\$122.77	0.01%	1280 MINNESOTA ST #302
4228 -229	Zone 1	OTHER	\$132.88	0.02%	1280 MINNESOTA ST #303
4228 -230	Zone 1	OTHER	\$129.93	0.01%	1280 MINNESOTA ST #304
4228 -231	Zone 1	OTHER	\$180.47	0.02%	1280 MINNESOTA ST #305
4228 -232	Zone 1	OTHER	\$154.46	0.02%	1301 INDIANA ST #401
4228 -233	Zone 1	OTHER	\$111.19	0.01%	1301 INDIANA ST #402
4228 -234	Zone 1	OTHER	\$82.57	0.01%	1301 INDIANA ST #403
4228 -235	Zone 1	OTHER	\$167.63	0.02%	1301 INDIANA ST #404
4228 -236	Zone 1	OTHER	\$166.16	0.02%	1301 INDIANA ST #405
4229 -002	Zone 1	IND	\$2,271.47	0.26%	1225 MINNESOTA ST
4229 -003	Zone 1	IND	\$1,448.06	0.16%	1237 MINNESOTA ST
4229 -004	Zone 1	OTHER	\$3,920.44	0.44%	1275 MINNESOTA ST
4230 -001	Zone 1	VACANT	\$9,085.54	1.03%	2700 3RD ST
4231 -002	Zone 1	OTHER	\$1,851.25	0.21%	1300 ILLINOIS ST
4231 -004	Zone 1	IND	\$283.93	0.03%	750 24TH ST
4231 -005	Zone 1	IND	\$259.80	0.03%	2797 3RD ST
4245 -001	Zone 1	OTHER	\$572.41	0.06%	2833 3RD ST
4245 -002	Zone 1	IND	\$976.73	0.11%	2895 3RD ST
4246 -001	Zone 1	IND	\$1,996.62	0.23%	1425 TENNESSEE ST
4246 -003	Zone 1	VACANT	\$2,129.50	0.24%	2890 3RD ST
4246 -004	Zone 1	IND	\$550.83	0.06%	1495 TENNESSEE ST
4247 -002	Zone 1	IND	\$1,398.15	0.16%	1000-1050 25TH ST 1050
4247 -003	Zone 1	OTHER	\$2,180.61	0.25%	1410 TENNESSEE ST
4247 -004	Zone 1	IND	\$1,135.74	0.13%	1444 TENNESSEE ST
4290-008	Zone 1	VACANT	\$505.06	0.06%	
4290-010	Zone 1	IND	\$68.14	0.01%	
4290-011	Zone 1	IND	\$528.12	0.06%	
4290-012	Zone 1	IND	\$479.34	0.05%	
4290-015	Zone 1	IND	\$221.47	0.03%	
4290-016	Zone 1	IND	\$379.34	0.04%	
4290-017	Zone 1	IND	\$113.29	0.01%	
4290-018	Zone 1	GREEN	\$3,453.32	0.39%	
4291 -015	Zone 1	VACANT	\$4,348.62	0.49%	1111 PENNSYLVANIA AVE
4292 -012	Zone 1	IND	\$283.99	0.03%	1201 25TH ST
4293 -006	Zone 1	IND	\$702.91	0.08%	1405 INDIANA ST
4293 -012	Zone 1	IND	\$139.13	0.02%	1440 MINNESOTA ST
			7-22:20		

	,				
4293 -013	Zone 1	IND	\$286.89	0.03%	1496 MINNESOTA ST
4293 -014	Zone 1	OTHER	\$578.43	0.07%	1050 26TH ST
4293 -015	Zone 1	IND	\$372.18	0.04%	1090 26TH ST
4293 -016	Zone 1	IND	\$428.74	0.05%	1475 INDIANA ST
4293 -018	Zone 1	IND	\$1,847.61	0.21%	1400 MINNESOTA ST
4293 -019	Zone 1	OTHER	\$163.32	0.02%	1415 INDIANA ST #101
4293 -020	Zone 1	OTHER	\$101.08	0.01%	1415 INDIANA ST #102
4293 -021	Zone 1	OTHER	\$244.98	0.03%	1415 INDIANA ST #103
4293 -022	Zone 1	OTHER	\$160.03	0.02%	1415 INDIANA ST #104
4293 -023	Zone 1	OTHER	\$162.30	0.02%	1415 INDIANA ST #105
4293 -024	Zone 1	OTHER	\$169.00	0.02%	1415 INDIANA ST #106
4293 -025	Zone 1	OTHER	\$159.34	0.02%	1415 INDIANA ST #201
4293 -026	Zone 1	OTHER	\$165.70	0.02%	1415 INDIANA ST #202
4293 -027	Zone 1	OTHER	\$171.16	0.02%	1415 INDIANA ST #203
4293 -028	Zone 1	OTHER	\$173.88	0.02%	1415 INDIANA ST #204
4293 -029	Zone 1	OTHER	\$164.80	0.02%	1415 INDIANA ST #205
4293 -030	Zone 1	OTHER	\$172.52	0.02%	1415 INDIANA ST #206
4293 -031	Zone 1	OTHER	\$173.09	0.02%	1415 INDIANA ST #301
4293 -032	Zone 1	OTHER	\$165.70	0.02%	1415 INDIANA ST #302
4293 -033	Zone 1	OTHER	\$171.16	0.02%	1415 INDIANA ST #303
4293 -034	Zone 1	OTHER	\$173.88	0.02%	1415 INDIANA ST #304
4293 -035	Zone 1	OTHER	\$164.80	0.02%	1415 INDIANA ST #305
4293 -036	Zone 1	OTHER	\$172.52	0.02%	1415 INDIANA ST #306
4294 -003	Zone 1	OTHER	\$1,885.32	0.21%	1001-1061 25TH ST 1061
4294 -012	Zone 1	IND	\$681.44	0.08%	1500 TENNESSEE ST
4294 -013	Zone 1	IND	\$399.15	0.05%	1520 TENNESSEE ST
4294 -014	Zone 1	IND	\$241.12	0.03%	1550 TENNESSEE ST
4294 -015	Zone 1	IND	\$274.62	0.03%	1580 TENNESSEE ST
4294 -016	Zone 1	IND	\$347.59	0.04%	1425 MINNESOTA ST
4294 -017	Zone 1	OTHER	\$1,625.81	0.18%	1407-1411 MINNESOTA ST 1411
4295 -003	Zone 1	OTHER	\$2,040.01	0.23%	901-971 25TH ST 971
4295 -016	Zone 1	OTHER	\$13,528.65	1.53%	2930 3RD ST
4296 -005	Zone 1	VACANT	\$5,796.68	0.66%	2955 3RD ST
4296 -010	Zone 1	VACANT	\$675.65	0.08%	2901 3RD ST
4296 -015	Zone 1	OTHER	\$431.58	0.05%	801 25TH ST
4296 -016	Zone 1	IND	\$264.40	0.03%	2945 3RD ST
4296 -017	Zone 1	VACANT	\$403.64	0.05%	851 25TH ST
4314 -001A	Zone 1	IND	\$2,657.62	0.30%	3003-3095 3RD ST 3095
4315 -008	Zone 1	IND	\$12,748.74	1.45%	3000 3RD ST
4315 -013	Zone 1	IND	\$630.22	0.07%	3000 3RD ST
4316 -001	Zone 1	IND	\$2,826.50	0.32%	1600-1680 TENNESSEE ST 1680
4316 -002	Zone 1	IND	\$1,828.08	0.21%	1100 CESAR CHAVEZ ST
4317 -012	Zone 1	VACANT	\$567.87	0.06%	1501 INDIANA ST
4317 -012	Zone 1	IND	\$419.09	0.05%	1051 26TH ST
4317 -013	Zone 1	IND	\$2,908.56	0.33%	1575 INDIANA ST
4317 -017	Zone 1	IND	\$987.64	0.33%	1595 INDIANA ST
4317 -018	Zone 1	IND	\$1,281.79	0.11%	1500 INDIANA ST
4318 -011	Zone 1	IND	\$1,281.79	0.15%	1500 INDIANA ST
4318 -012		OTHER	\$1,281.79	0.15%	1500 INDIANA ST
4318 -013	Zone 1		\$1,804.46	0.20%	
	Zone 1	OTHER			1568 INDIANA ST #1
4318 -023	Zone 1	OTHER	\$150.14	0.02%	1568 INDIANA ST #2
4318 -024	Zone 1	OTHER	\$164.45	0.02%	1568 INDIANA ST #3

		Total All Parcels	\$882,186.20	100.00%	
		Total Publicly-Owned Parcels	\$131,653.95	14.92%	
		Total Private Parcels	\$750,532.25	85.08%	
4318 -053	Zone 1	OTHER	\$129.59	0.01%	1578 INDIANA ST #12
4318 -051	Zone 1	OTHER	\$109.26	0.01%	1578 INDIANA ST #10
4318 -050	Zone 1	OTHER	\$134.47	0.02%	1578 INDIANA ST #3
4318 -049	Zone 1	OTHER	\$141.17	0.02%	1578 INDIANA ST #9
4318 -048	Zone 1	OTHER	\$142.42	0.01%	1578 INDIANA ST #8
4318 -047	Zone 1	OTHER	\$109.26	0.02%	1578 INDIANA ST #7
4318 -040	Zone 1	OTHER	\$140.94	0.02%	1578 INDIANA ST #6
4318 -045	Zone 1	OTHER	\$141.29	0.02%	1578 INDIANA ST #5
4318 -044	Zone 1	OTHER	\$141.29	0.01%	1578 INDIANA ST #4
4318 -043	Zone 1	OTHER	\$116.53	0.01%	1578 INDIANA ST #2
4318 -042	Zone 1	OTHER	\$129.59	0.01%	1578 INDIANA ST #2
4318 -042	Zone 1	OTHER	\$129.59	0.01%	1578 INDIANA ST #1
4318 -041	Zone 1	OTHER	\$111.98	0.01%	1588 INDIANA ST #12
4318 -040	Zone 1	OTHER	\$85.63	0.01%	1588 INDIANA ST #10
4318 -038	Zone 1	OTHER	\$105.62	0.01%	1588 INDIANA ST #10
4318 -038	Zone 1	OTHER	\$105.40	0.01%	1588 INDIANA ST #9
4318 -037	Zone 1	OTHER	\$105.85	0.01%	1588 INDIANA ST #8
4318 -036	Zone 1	OTHER	\$111.76	0.01%	1588 INDIANA ST #7
4318 -035	Zone 1	OTHER	\$111.07	0.01%	1588 INDIANA ST #6
4318 -034	Zone 1	OTHER	\$85.63	0.01%	1588 INDIANA ST #5
4318 -033	Zone 1	OTHER	\$141.85	0.02%	1588 INDIANA ST #4
4318 -032	Zone 1	OTHER	\$144.35	0.02%	1588 INDIANA ST #3
4318 -031	Zone 1	OTHER	\$143.44	0.02%	1588 INDIANA ST #2
4318 -030	Zone 1	OTHER	\$129.13	0.01%	1588 INDIANA ST #1
4318 -029	Zone 1	OTHER	\$137.54	0.02%	1568 INDIANA ST #8
4318 -028	Zone 1	OTHER	\$136.97	0.02%	1568 INDIANA ST #7
4318 -027	Zone 1	OTHER	\$136.06	0.02%	1568 INDIANA ST #6
4318 -026	Zone 1	OTHER	\$165.36 \$136.97	0.02%	1568 INDIANA ST #5


Green Benefit District

Zone 1 Dogpatch Current & Proposed Boundaries



Green Benefit District

Zone 2 NW Potrero Hill Current & Proposed Boundaries





APN 1316 -002	OWNER 1100 LLC	Building Area 32,192.00	25/26 Asmt \$1,828.08	% 0.21%	Site Address 1100 CESAR CHAVEZ ST	Respons
228 -015	1240 MINNESOTA STREET LLC	23,091.00	\$2,622.53	0.30%	1240 MINNESOTA ST	x
247 -003 293 -006	1400 TENNESSEE STREET LLC 1405 INDIANA STREET LLC	19,200.00 12,378.00	\$2,180.61 \$702.91		1410 TENNESSEE ST 1405 INDIANA ST	X X
172 -025	1999 BREUER LUNDBERG FMLY TR	0.00	\$374.45	0.04%	1193 TENNESSEE ST	x
172 -016 245 -001	1999 BREUER-LUNDBERG TR 2833 THIRD STREET LLC	6,995.00 5,040.00	\$794.45 \$572.41		2620 3RD ST 2833 3RD ST	X X
291 -015	50 QUINT LLC	1,400.00	\$4,348.62		1111 PENNSYLVANIA AVE	x
1075-024 1106 -150	721 San Bruno Llc AANYA HARI RATHI TR	2,080.00 1.243.00	\$236.25 \$141.17		721 San Bruno Ave 801 INDIANA ST #461	X X
1060 -130	ACPF TENNESSEE SF CORP	38,520.00	\$4,374.85		888 TENNESSEE ST	x
1028 -001I 1109 -001	AGARWAL-MAHWAL FMLY TR AMERICAN INDUSTRIAL CENTER NOR	4,418.00 460,002.00	\$501.80 \$26.122.03		630-632 VERMONT ST 632 2325-2445 3RD ST 3532	X X
173 -001	AMERICAN INDUSTRIAL CENTER NOR	330,000.00	\$18,739.63		2525-2445 SRD 31 3532 2501 3RD ST	x
106 -067	AMONETTE JOAN	1,135.00	\$128.91		851 INDIANA ST #310	X X
224-168 228 -092	Anirban Bardalaye/anirban Lalitha APRIL OCONE 2008 IRREVOC TR	1,617.00 1,121.00	\$183.65 \$127.32		1073 Mississippi St 1325 INDIANA ST #113	X
172 -100 105 -009	ASHWORTH ALAN	1,904.00	\$216.24		1189 TENNESSEE ST #202	X
105 -009 108 -023	AVB OPERA WAREHOUSE LP BABICZ ANDREW W & ROOKE LAUREN	333,244.00 1,658.00	\$37,847.70 \$188.30		800 INDIANA ST 993 TENNESSEE ST #2	X X
961 -046	BADEN KARINA & ROBERT	1,308.00	\$148.56		358 UTAH ST	х
060 -010 172 -032	BARBARA SILVER 2000 TR BARGERT HENRY	1,026.00 1.835.00	\$116.53 \$208.41		701 MINNESOTA ST 105 1117 TENNESSEE ST	x
228 -137	BASSI GININA K	923.00	\$104.83		1310 MINNESOTA ST #110	х
045 -018 106 -069	BEAN 2020 LVG TR BEAN MEREDITH	2,145.00 835.00	\$243.62 \$94.83		700 ILLINOIS ST #201 868 MINNESOTA ST #312	X X
228 -035	BEAVER BRIAN D & SKAGGS SARAH	1,904.00	\$216.24	0.02%	1099 23RD ST #19	х
998 -021 228 -068	BLUE STONE INVESTMENTS LLC BRADSHAW SIMMONS FAMILY LVG TR	157,094.00 1,884.00	\$8,920.86 \$213.97		500-550 INDIANA ST 1011 23RD ST #11	X X
228 -220	BRIAN POLIVCHAK TRUST	1,103.00	\$125.27		1280 MINNESOTA ST #203	x
228 -156 010 -009	BRIGHT ADAM KEAUMALUHIAMAIKALA BRODSKY-PORGES BETHANY	942.00 2,223.00	\$106.99 \$252.49		1310 MINNESOTA ST #308 557 VERMONT ST	X X
228 -076	BRYCE & JACQUELINE ZABEL 2000	1,701.00	\$193.19	0.02%	1011 23RD ST #19	Х
013 -004 293 -025	BULLARD WILSON REVOCABLE TRUST BURDETTE MATTHEW JACOB	3,145.00 1,403.00	\$357.21 \$159.34		514 UTAH ST 1415 INDIANA ST #201	X X
172 -047 044 -025	BURNETT/BENJAMIN FAMILY TR C & D TRUST I	1,963.00	\$222.94 \$150.26	0.03%	1121 TENNESSEE ST 1 755 TENNESSEE ST #8	X X
106 -007	CARPINELLI JANET A	1,488.00	\$169.00	0.02%	934 MINNESOTA ST	х
028 -007 228 -136	CATE GUMPERT FMLY TR CHANDRASHEKAR ARVIND	1,495.00 914.00	\$169.80 \$103.81		633 SAN BRUNO AVE 1310 MINNESOTA ST #9	X X
228 -221	CHANG KAREN C	1,151.00	\$130.72	0.01%	1280 MINNESOTA ST #204	х
228 -164 106 -163	CHANG LEONARD & LEE STEHENIE CHEN JAMES W & WONG LORRAINE L	1,108.00 1,414.00	\$125.84 \$160.59		1275 INDIANA ST #102 801 INDIANA ST #561	X X
318 -048 228 -150	CHENG YUCHUN CHRISTIE DAVID N	962.00 825.00	\$109.26 \$93.70	0.01%	1578 INDIANA ST #7 1310 MINNESOTA ST #23	X X
228 -142	CHRISTINE L BLISS REVOC TR	926.00	\$105.17	0.01%	1310 MINNESOTA ST #205	Х
106 -033 106 -124	CHRISTOF WITTIG LVG TRUST CHUN ALEX & GAYNOR STRACHAN	1,076.00 922.00	\$122.21 \$104.71		883 INDIANA ST 808 MINNESOTA ST #351	X X
975 -0011	CHUY GWO WILLIAM CHANG LVG TR	1,525.00	\$173.21	0.02%	2200 MARIPOSA ST	Х
224-057 228 -130	Clews Kenneth J CODY DOUGLAS B	1,204.00 1,100.00	\$136.74 \$124.93		1099 Mississippi St 7 1310 MINNESOTA ST #3	X X
106 -047	COLLINS-UNRUH JOSEPH	1,244.00	\$141.29	0.02%	900 MINNESOTA ST #118	X
107 -074 012 -025	CORTIS-JONES IMOGEN & PROUST N COSTELLO-GOOD JESSE	487.00 3,305.00	\$55.31 \$375.38		950 TENNESSEE ST #113 521 521A 523 UTAH ST	X
228 -131 108 -022	CROWE JASON E DANA BOLSTAD TRUST	925.00 1,401.00	\$105.06 \$159.12		1310 MINNESOTA ST #4 993 TENNESSEE ST #1	x x
228 -149	DANG JAMES M	902.00	\$102.44	0.01%	1310 MINNESOTA ST #22	Х
961 -023 106 -165	DAPHNE MAGNAWA LIVING TRUST DAVE ANIL & DAKSHA	1,485.00 1,527.00	\$168.67 \$173.43		366 UTAH ST 801 INDIANA ST #563	X X
228 -195	DAVIDSON JASON C	1,610.00	\$182.85	0.02%	1260 MINNESOTA ST #305	X
107 -019 318 -027	DERENZY ELIZABETH A & MARTINI DEVITA DEBORAH A	2,447.00 1,198.00	\$277.91 \$136.06		923 MINNESOTA ST 1568 INDIANA ST #6	X X
228 -032 106 -166	DIEP SANDY DIMANTHA SHAWN T & KALRA SOUMY	1,725.00 1.575.00	\$195.91 \$178.88		1099 23RD ST #16 801 INDIANA ST #564	X X
106 -024	DLC INDIANA STREET	20,146.00	\$2,288.05	0.26%	951-953 INDIANA ST	x
974 -012 228 -146	DO FONSECA TR DOMINGO ADRIAN & RAMOS KATRINA	1,760.00 913.00	\$199.90 \$103.69		472 UTAH ST 1310 MINNESOTA ST #19	X X
107 -002K	DOMINSKI ANTHONY J & AHNA P	874.00	\$99.26	0.01%	1004 TENNESSEE ST	х
107 -002N 224-007	DOMINSKI, ANTHONY & AHNA P Don Ma/lam Nancy	874.00 830.00	\$99.26 \$94.27		1002 TENNESSEE ST 1018 Pennsylvania Ave	X X
058 -237 107 -002J	DOUGLAS L BRACKBILL 2013 REVOC DOUMANI FAMILY TRUST DTD 1/21/	770.00 1,920.00	\$87.45 \$218.06		616 20TH ST #520 1006 TENNESSEE ST	X X
228 -143	DUENSER DANIEL GUNTRAM	877.00	\$99.60	0.01%	1310 MINNESOTA ST #206	Х
228 -191 328 -006	DWIGHT MARK MCGILVRAY EDELSTEIN & GILLEN 2020 TR	1,638.00 952.00	\$186.03 \$108.13		1260 MINNESOTA ST #301 635 SAN BRUNO AVE	X X
060 -032	EHRENKAUFER GRETCHEN MARIE	845.00	\$95.97	0.01%	701 MINNESOTA ST 155	Х
106 -072 028 -017	EMMA O DUQUE LIVING TR ENGLISH SHUFINA KNOEBBER	1,333.00 4,112.00	\$151.39 \$467.04		900 MINNESOTA ST #315 2245 18TH ST	X X
172 -029 106 -086	ESLICK SUSAN K FAHNESTOCK MARGOT HARRIS	3,479.00	\$395.12		1129 TENNESSEE ST 868 MINNESOTA ST #413	X
107 -014	FALETA BALDO & VAN DE MOORTEL	852.00 4,095.00	\$96.76 \$465.08	0.05%	820-824 22ND ST 824	X X
107 -020 974 -048	FATHEREE PAUL R FAUSTINO REYNALDO I & WAUGH SE	1,942.00 1,829.00	\$220.56 \$207.74		921 MINNESOTA ST 408 UTAH ST	X X
106 -091	FERRALL-NUNGE ADAM & ELIZABETH	1,805.00	\$205.00	0.02%	851 INDIANA ST #502	X
170 -009 171 -020	FFF-SFIP LLC FFF-SFIP LLC	75,438.00 49,030.00	\$4,283.88 \$2,784.26		1155-1199 INDIANA ST 1199 1250 TENNESSEE ST	X X
228 -227 228 -230	FINN ANDREW K FITSCHEN MONIKA MARIE	1,269.00 1,144.00	\$144.12 \$129.93	0.02%	1280 MINNESOTA ST #301 1280 MINNESOTA ST #304	X X
060 -061	FRANK D & RHONDA KINGMAN FML TR	1,421.00	\$161.39	0.02%	701 MINNESOTA ST 226	Х
228 -118 228 -231	FRENCH KENNETH G & BARBARA W FRITZ BARBARA IFAN	943.00 1.589.00	\$107.10 \$180.47		1325 INDIANA ST #307 1280 MINNESOTA ST #305	X X
229 -004	FULLER FAMILY PROPERTIES LLC	34,519.00	\$3,920.44	0.44%	1275 MINNESOTA ST	Х
229 -002 028 -001D	FULLER FAMILY PROPERTIES LLC GEIS MATTHEW & GROOM SANDRA	40,000.00 1,874.00	\$2,271.47 \$212.85		1225 MINNESOTA ST 674 VERMONT ST	X X
168 -012 108 -0030	GEORGE T SLACK REVOCABLE TRUST GFB PROPERTIES LLC	7,395.00 22.665.00	\$419.94 \$2.574.14	0.05%	757 PENNSYLVANIA AVE 2400 3RD ST	X
108 -003H	GFB PROPERTIES LLC GFB PROPERTIES LLC	22,665.00 0.00	\$2,574.14 \$323.46		2400 3RD ST 1003-1009 TENNESSEE ST 100	X !X
108 -015 318 -051	GFB PROPERTIES LLC GOLDENSTEIN SUSANNA	0.00 1,184.00	\$283.37 \$134.47		1003-1009 TENNESSEE ST 100 1578 INDIANA ST #10	!X
060 -009	GORDON MARK EVANS & DARCY JO D	1,229.00	\$139.58	0.02%	701 MINNESOTA ST 104	Х
975 -001A 108 -004	GOUSSEV CHARLENE GOWER FAMILY TRUST	1,450.00 3,785.00	\$164.69 \$429.88		424 SAN BRUNO AVE 702 22ND ST	X X
172 -034B	GOWER FAMILY TRUST	1,850.00	\$210.11	0.02%	795-797 22ND ST 797	х
172 -080 172 -104	GRAVETTE PATRICK LINDSAY & VIR GREEN MICHELLE L & RUSSELL MAT	1,542.00 272.00	\$175.13 \$30.89	0.00%	1155 TENNESSEE ST 1189 TENNESSEE ST #402	X X
106 -129 171 -005	HANELIN CARA E HERRERA FAMILY TRUST	835.00 2.000.00	\$94.83 \$227.15		850 MINNESOTA ST #356 1116-1118 TENNESSEE ST 111	X
060 -040	HOANG BAO	1,251.00	\$142.08	0.02%	701 MINNESOTA ST 205	х
172 -105 106 -074	HONG JIN 2012 HERITAGE TR HOOD CAVENESS TR	1,063.00 1,333.00	\$120.73 \$151.39		1189 TENNESSEE ST #403 900 MINNESOTA ST #317	X X
247 -004	HOSODA LIVING TRUST	20,000.00	\$1,135.74	0.13%	1444 TENNESSEE ST	X
228 -029 228 -219	HUIE BRUCE K IYER NEETHA	1,720.00 1,091.00	\$195.35 \$123.91		1099 23RD ST #12 1280 MINNESOTA ST #202	X X
060 -014	J & A GILKISON FMLY TRUST	973.00	\$110.51	0.01%	701 MINNESOTA ST 109	Х
045 -175 318 -047	JACOBSON MATTHEW PAUL & CHU JU JAIN ANUBHAV	981.00 1,241.00	\$111.42 \$140.94		2177 3RD ST #302 1578 INDIANA ST #6	X X
228 -022	JAMES R SOSS REVOC TRUST	1,637.00	\$185.92	0.02%	1099 23RD ST #5	Х
013 -008 013 -013	JAYO FAMILY 1993 REVOCABLE TRU JEAN BOGIAGES TRUST	2,269.00 1,278.00	\$257.71 \$145.16	0.02%	530 UTAH ST 550 UTAH ST	X X
060 -051 026 -009	JEFFREY J DORSEY FMLY TR JEFFREY L MCDONALD 2001 REVOC	1,409.00 1.100.00	\$160.03 \$124.94		701 MINNESOTA ST 216 2441 18TH ST	X X
107 -095	JILLSON ANGELA	1,318.00	\$149.69	0.02%	950 TENNESSEE ST #207	Х
246 -001 293 -021	JOHN A TEDESCO SURVIVORS TRUST JOHN A TEDESCO SURVIVORS TRUST	35,160.00 2,157.00	\$1,996.62 \$244.98		1425 TENNESSEE ST 1415 INDIANA ST #103	X X
293 -029	JOHN A TEDESCO SURVIVORS TRUST	1,451.00	\$164.80	0.02%	1415 INDIANA ST #205	х
	JOHN A TEDESCO SURVIVORS TRUST	1,438.00	\$163.32		1415 INDIANA ST #101	Х
293 -019 108 -013	JOHN F RAMSBACHER LIVING TRUST	1,440.00	\$163.55	0.07%	1053A TENNESSEE ST 1053B	X

4290-016	John Giotta Bypass/giotta Adrienne	6,680.00	\$379.34	0.04% 1465 25th St X
4106 -059	JOHN W SCHAFER TRUST	1,129.00	\$128.22	0.01% 851 INDIANA ST #302 X
4228 -226	JOHNNY WANG REVOC TR	1,447.00	\$164.34	0.02% 1301 INDIANA ST #304 X
4106 -101	JOHNSON-GATTEGNO HO FAMILY 201	1,671.00	\$189.78	0.02% 868 MINNESOTA ST #513 X
4106 -087	KAI RA SHRIITI	852.00	\$96.76	0.01% 875 INDIANA ST #424 X
3961 -024	KATO LVG TR	1,356.00	\$154.02	0.02% 368 UTAH ST X
4228 -147	KAWAGUCHI MIHO	881.00	\$100.06	0.01% 1310 MINNESOTA ST #210 X
3977 -005C	KELLEY JORDAN LEWIS	1,365.00	\$155.04	0.02% 477 VERMONT ST X
3976 -033 4107 -097	KELLEY KANWAR S	2,416.00	\$274.41	0.03% 490 VERMONT ST X
4076-005	KHAN ZIA & HOLMES CHRISTINE MA Kravitz James F/kubi Jeffrey	789.00 1,263.00	\$89.61 \$143.45	0.02% 724 San Bruno Ave X
4045 -266	KROWNE SHARIE LVG TR	654.00	\$74.28	0.01% 2177 3RD ST #723 X
4106 -160	KUNG CHEUNG FAMILY TRUST	1,670.00	\$189.67	0.02% 850 MINNESOTA ST #558 X
4106 -084	KUNG CHEUNG FMLY TR	855.00	\$97.11	0.01% 868 MINNESOTA ST #411 X
4028 -016	KURT D & DEBORAH M HUYSENTRUYT	1,275.00	\$144.82	0.02% 603 SAN BRUNO AVE X
4060 -011	LACY DONOVAN & SHARROCK SALLY	1,026.00	\$116.53	0.01% 701 MINNESOTA ST 106 X
4012 -028	LANCKRIET GERT	6,645.00	\$754.74	0.09% 2255 MARIPOSA ST X
4224-059	Lee Richard D	1,204.00	\$136.74	0.02% 1099 Mississippi St 9 X
4228 -025	LEE STEPHANIE HIU-YUN	1,114.00	\$126.52	0.01% 1099 23RD ST #8 X
3975 -002	LEONORA MEUSEL SURVIVORS TR	4,432.00	\$503.39	0.06% 2242-2248 MARIPOSA ST 2248 X
4224-053	Leung Michael Christopher	1.478.00	\$167.86	0.02% 1099 Mississippi St 3 X
4060 -030	LEUTHOLD MARK PETER	1,389.00	\$157.75	0.02% 701 MINNESOTA ST 153 X
3961 -042	LEWIS MATTHEW KURT	1,221.00	\$138.68	0.02% 344 UTAH ST X
4318 -050	LI XIAXING	1,243.00	\$141.17	0.02% 1578 INDIANA ST #9 X
4045 -026	LIN KRISTIN & KETTLER DAVID	1,431.00	\$162.52	0.02% 700 ILLINOIS ST #19 X
4106 -006	LINDSAY ROBERT	2,400.00	\$272.58	0.03% 930-932 MINNESOTA ST 932 X
4060 -023	LISA & ALEXANDER ANDRESEN FMLY	1,191.00	\$135.27	0.02% 701 MINNESOTA ST 118 X
4060 -024	LISA & ALEXANDER FMLY TR	989.00	\$112.32	0.01% 701 MINNESOTA ST 119 X
4228 -148	LITTLE ADAM HENRY	902.00	\$102.44	0.01% 1310 MINNESOTA ST #21 X
4076-017	Liu Family Trust	2,216.00	\$251.69	0.03% 2331 19th St X
4224-124	Liu Family Trust	920.00	\$104.49	0.01% 1044 Mississippi St 3 X
4045 -213	LIU XINRAN & ZHUANG YINGYING	981.00	\$111.42	0.01% 2177 3RD ST #502 X
4060 -047	LYNN BROWN 2017 REVOC TR	1,373.00	\$155.94	0.02% 701 MINNESOTA ST 212 X
3995 -153	MA YIRAN	1,354.00	\$153.78	0.02% 2002 3RD ST #211 X
4228 -138	MADONNA THOMAS	919.00	\$104.37	0.01% 1310 MINNESOTA ST #201 X
4059 -041	MAHENDRA TAKASHI BHATI REVOC T	1,102.00	\$125.16	0.01% 815 TENNESSEE ST #302 X
4010 -008	MARCY A FRASER & LANA S SANDAH	1,396.00	\$158.56	0.02% 559 VERMONT ST X
4060 -018	MARINOFF BRETT ANDREW & HO MIC	1,261.00	\$143.22	0.02% 701 MINNESOTA ST 113 X
4228 -069	MARK OLSEN & KERRY RODGERS 201	1.498.00	\$170.13	0.02% 1011 23RD ST #12 X
4228 -107	MARK P FRIZZELL REVOC TRUST	945.00	\$107.33	0.01% 1325 INDIANA ST #212 X
4106 -011	MARSHALL GUBERMAN FMLY TR	3,477.00	\$394.90	0.04% 962-964 MINNESOTA ST 964 X
4076-025	Martello Dominic D	1,750.00	\$198.77	0.02% 752 San Bruno Ave X
3977 -010	MARTIN-MEKHOVICH FAMILY TRUST	3,373.00	\$383.11	0.04% 447 VERMONT ST X
3975 -001F	MARY GOOSEFF LVG TRUST	1,400.00	\$159.01	0.02% 464 SAN BRUNO AVE X
4062 -007	MBC BIOLABS @ 700	15,068.00	\$855.66	0.10% 700 INDIANA ST X
4106 -109	MCNALL HARDEBECK REVOC TR	1,221.00	\$138.67	0.02% 801 INDIANA ST #159 X
3976 -030	MENDAROS MICHELLE C	850.00	\$96.54	0.01% 460 VERMONT ST X
4228 -060 4106 -097	MENDOZA KIRSTIE JUNE	1,092.00	\$124.02 \$237.37	0.01% 1011 23RD ST #3 X
4060 -050	MERETZKY STEVEN & ROCK ELIZABE MERYL KROUSS REV TR	2,090.00 1,251.00	\$142.08	0.03% 851 INDIANA ST #508 X 0.02% 701 MINNESOTA ST 215 X
4060 -059	MIERS SARAH	1,409.00	\$160.03	0.02% 701 MINNESOTA ST 224 X
4228 -202	MILLWHEEL LLC	7,983.00	\$906.66	0.10% 1278 MINNESOTA ST X
4228 -203	MILLWHEEL LLC	1,058.00	\$120.16	0.01% 1295 INDIANA ST X
4228 -204	MILLWHEEL LLC	711.00	\$80.75	0.01% 1305 INDIANA ST X
4228 -160	MILLWHEEL NORTH INC	9,196.00	\$1,044.42	0.12% 1258 MINNESOTA ST X
4228 -180	MILLWHEEL NORTH INC MILLWHEEL NORTH INC	1,639.00	\$186.15	0.02% 1260 MINNESOTA ST #201 X
4228 -184		1.611.00	\$182.97	0.02% 1260 MINNESOTA ST #205 X
4228 -161	MILLWHEEL NORTH INC	1,253.00	\$142.31	0.02% 1265 INDIANA ST X
4228 -201	MILLWHEEL NORTH INC	1,201.00	\$136.40	0.02% 1275 INDIANA ST #406 X
4228 -162	MILLWHEEL NORTH INC	971.00	\$110.28	0.01% 1285 INDIANA ST X
4171 -014	MINNESOTA LLC	3,080.00	\$349.81	0.04% 1015-1021 MINNESOTA ST 10; X
4228 -141	MOHSENZADEH MOHAMMAD & NAVI MA	932.00	\$105.85	0.01% 1310 MINNESOTA ST #14 X
4224-044	Montalto Dennis Bergeron Winif	2,146.00	\$243.73	0.03% 1504 25th St X
4228 -038	MURASAKI-CARVER FMLY TRUST	1,386.00	\$157.41	0.02% 1207 INDIANA ST #1 X
4106 -107	NACHTRIEB PETER SINN	835.00	\$94.83	0.01% 850 MINNESOTA ST #157 X
4228 -236	NADAV & VIDHYA TRUST	1,463.00	\$166.16	0.02% 1301 INDIANA ST #405 X
4318 -044	NG ANDREW C	1,026.00	\$116.53	0.01% 1578 INDIANA ST #3 X
4107 -048	NIBBI INVESTMENTS	1,184.00	\$134.47	0.02% 825 MINNESOTA ST #1 X
4107 -050	NIBBI INVESTMENTS NIBBI INVESTMENTS	898.00	\$101.99	0.01% 825 MINNESOTA ST #3 X
4107 -049		895.00	\$101.65	0.01% 825 MINNESOTA ST #2 X
4107 -051	NIBBI INVESTMENTS	885.00	\$100.51	0.01% 825 MINNESOTA ST #4 X
4107 -053	NIBBI INVESTMENTS	834.00	\$94.72	0.01% 825 MINNESOTA ST #6 X
4107 -026	NIBBI INVESTMENTS	800.00	\$90.86	0.01% 801 MINNESOTA ST #1 X
4107 -035	NIBBI INVESTMENTS	800.00	\$90.86	0.01% 801 MINNESOTA ST #10 X
4107 -036		800.00	\$90.86	0.01% 801 MINNESOTA ST #11 X
4107 -037	NIBBI INVESTMENTS NIBBI INVESTMENTS	800.00	\$90.86	0.01% 801 MINNESOTA ST #12 X
4107 -038	NIBBI INVESTMENTS	800.00	\$90.86	0.01% 801 MINNESOTA ST #13 X
4107 -039	NIBBI INVESTMENTS	800.00	\$90.86	0.01% 801 MINNESOTA ST #14 X
4107 -040	NIBBI INVESTMENTS	800.00	\$90.86	0.01% 801 MINNESOTA ST #15 X
4107 -041	NIBBI INVESTMENTS	800.00	\$90.86	0.01% 801 MINNESOTA ST #16 X
4107 -042	NIBBI INVESTMENTS	800.00	\$90.86	0.01% 801 MINNESOTA ST #17 X
4107 -043	NIBBI INVESTMENTS	800.00	\$90.86	0.01% 801 MINNESOTA ST #18 X
4107 -044	NIBBI INVESTMENTS	800.00	\$90.86	0.01% 801 MINNESOTA ST #19 X
4107 -027	NIBBI INVESTMENTS	800.00	\$90.86	0.01% 801 MINNESOTA ST #2 X
4107 -045	NIBBI INVESTMENTS	800.00	\$90.86	0.01% 801 MINNESOTA ST #20 X
4107 -046	NIBBI INVESTMENTS	800.00	\$90.86	0.01% 801 MINNESOTA ST #21 X
4107 -047	NIBBI INVESTMENTS NIBBI INVESTMENTS	800.00	\$90.86	0.01% 801 MINNESOTA ST #22 X
4107 -028		800.00	\$90.86	0.01% 801 MINNESOTA ST #3 X
4107 -029	NIBBI INVESTMENTS	800.00	\$90.86	0.01% 801 MINNESOTA ST #4 X
4107 -030	NIBBI INVESTMENTS	800.00	\$90.86	0.01% 801 MINNESOTA ST #5 X
4107 -031	NIBBI INVESTMENTS	800.00	\$90.86	0.01% 801 MINNESOTA ST #6 X
4107 -032	NIBBI INVESTMENTS	800.00	\$90.86	0.01% 801 MINNESOTA ST #7 X
4107 -033	NIBBI INVESTMENTS	800.00	\$90.86	0.01% 801 MINNESOTA ST #8 X
4107 -034	NIBBI INVESTMENTS	800.00	\$90.86	0.01% 801 MINNESOTA ST #9 X
4107 -055	NIBBI INVESTMENTS	782.00	\$88.81	0.01% 825 MINNESOTA ST #8 X
4107 -056	NIBBI INVESTMENTS	768.00	\$87.22	0.01% 825 MINNESOTA ST #9 X
4107 -052	NIBBI INVESTMENTS	764.00	\$86.77	0.01% 825 MINNESOTA ST #5 X
4107 -054	NIBBI INVESTMENTS	740.00	\$84.04	0.01% 825 MINNESOTA ST #7 X
4107 -057	NIBBI INVESTMENTS	700.00	\$79.50	0.01% 825 MINNESOTA ST #10 X
3974 -018	NUEVO POTRERO TR	1,800.00	\$204.44	0.02% 467 POTRERO AVE X
4108 -027	NUFIRE TIMOTHY M	1,566.00	\$177.86	0.02% 993 TENNESSEE ST #6 X
4106 -144	NUYTEN & ZOJWALLA LIVING TRUST	1,586.00	\$180.13	0.02% 808 MINNESOTA ST #453 X
4028 -012	OFFENHARTZ JOHN K & VICTORIA P	2,080.00	\$236.25	0.03% 611 SAN BRUNO AVE X
4228 -020	OWENS JORDAN	898.00	\$101.99	0.01% 1099 23RD ST #3 X
4228 -210	PANG EDWIN	1,080.00	\$122.66	0.01% 1280 MINNESOTA ST #102 X
4106 -060	PARK JEFFREY BULU & GASTON MAR	1,092.00	\$124.02	0.01% 851 INDIANA ST #303 X
4060 -025	PATEL SEEMA R	1,065.00	\$120.96	0.01% 701 MINNESOTA ST 120 X
4106 -052	PATRICIA MOK LIVING TRUST PAUL PAGE-HANSON REVOC TR	855.00	\$97.11	0.01% 868 MINNESOTA ST #211 X
4027 -013		2.130.00	\$241.93	0.03% 634 SAN BRUNO AVE X
4059 -010	PERRY CLOSE LIVING TRUST	2,940.00	\$333.91	0.04% 851 TENNESSEE ST X
4059 -011	PERRY CLOSE LVG TRUST PETER BELDEN & APRIL CHOU TRUS	6,530.00	\$741.64	0.08% 724-728 20TH ST 728 X
4010 -014		1,500.00	\$170.37	0.02% 519 VERMONT ST X
4107 -010	PETERS LIVING TRUST	3,686.00	\$418.63	0.05% 804-806 22ND ST 806 X
3974 -002	PFISTER DAVID M	2,597.00	\$294.97	0.03% 404 UTAH ST X
4228 -216	PITIYANUVATH VISNU	1,579.00	\$179.33	0.02% 1301 INDIANA ST #203 X
3995 -140	PLATER MICHAEL ANDRE II	1,292.00	\$146.74	0.02% 2002 3RD ST #117 X
4106 -043	PON RYAN	1,244.00	\$141.29	0.02% 900 MINNESOTA ST #114 X
4228 -154	POULSEN KRISTIAN	958.00	\$108.80	0.01% 1310 MINNESOTA ST #307 X
4172 -085	PRAGER DAVID L	1,269.00	\$144.12	0.02% 1173 TENNESSEE ST X
4224-170	Rabanal Michael L/victorio Alfredo Jr	1,388.00	\$157.64	0.02% 1077 Mississippi St X
4171 -004	RADER JEFFREY W	2,310.00	\$262.35	0.03% 1112-1114 TENNESSEE ST 111: X
3994 -084	RAINTREE 2051 THIRD STREET LLC	108,790.00	\$12,355.66	1.40% 650 ILLINOIS ST X
4228 -135	RALSTON BARNES JR & EMILY SCHE	1,110.00	\$126.07	0.01% 1310 MINNESOTA ST #8 X
4045 -014	RANDY L THUEME REVOC INTER VIV	899.00	\$102.10	0.01% 700 ILLINOIS ST #7 X
4224-156	Reed Brian L	1,414.00	\$160.59	0.02% 1085 Mississippi St X
4042 -006	REGENTS OF THE UNIVERSITY OF C	262,905.00	\$29,859.05	3.38% 600-654 MINNESOTA ST 654 X
4044 -052	REGENTS OF THE UNIVERSITY OF C	168,000.00	\$19,080.35	2.16% 2130 3RD ST X
3997 -003	REGENTS OF THE UNIVERSITY OF C	163,420.00	\$18,560.19	2.10% 590 MINNESOTA ST X
3997 -004	REGENTS OF THE UNIVERSITY OF C	36,600.00	\$4,156.79	0.47% 777 MARIPOSA ST X
3997 -005	REGENTS OF THE UNIVERSITY OF C	0.00	\$386.15	0.04% 500-698 INDIANA ST 698 X
4012 -023	REVOC LVG TR OF CONNIE C CHUN	1,606.00	\$182.41	0.02% 531 UTAH ST X
4224-054	Richey/richey Reagan A & Silverman	1,475.00	\$167.52	0.02% 1099 Mississippi St 4 X

4106 -036	ROBERT S LEVY REVOC TR	1.120.00	\$127.20	0.01%	871 INDIANA ST	х
4106 -013	ROBERT T NOELKE 2012 TR	4,800.00	\$545.15		972-976 MINNESOTA ST 976	Х
4172 -019	ROBERT T NOELKE 2012 TR	3,240.00	\$367.98		2628-2632 3RD ST 2632	х
4107 -007	ROBERT T NOELKE 2012 TR	2,720.00	\$308.92		1074-1076 TENNESSEE ST 107	
4172 -028 4108 -006	ROBERT T NOELKE 2012 TR	2,430.00	\$275.98		1133-1137 TENNESSEE ST 113	
4076-019	ROBERT T NOELKE 2012 TR Ronay Thomas Robert/ronay Nguyen T	1,794.00 1,280.00	\$203.75 \$145.38		718 22ND ST 742 San Bruno Ave	X
4228 -098	ROSSI ALESSANDRO & IANNICIELLO	865.00	\$98.24		1325 INDIANA ST #203	x
3977 -005B	RUSSO RAYMOND F & BONNIE J FAM	1,615.00	\$183.43		479 VERMONT ST	Х
4059 -040	RUST GEORGIA	873.00	\$99.15		815 TENNESSEE ST #301	х
4107 -023	RUTH ERZNOZNIK REVOC TR	932.00	\$105.85		907 MINNESOTA ST	Х
4075-019	Rys Christopher	1,275.00	\$144.82		779 San Bruno Ave	Х
4228 -153	SALAS EDUARDO & ARGUELLO ANNIE	874.00	\$99.26		1310 MINNESOTA ST #26	Х
3995 -109	SANDOVAL JESUS	888.00	\$100.85		2030 3RD ST #5	Х
3975 -001G 4106 -135	SANDOVAL JORGE A & CAMPBELL LA SANGAMESWARA OJAS	1,525.00	\$173.21 \$139.24		466 SAN BRUNO AVE 801 INDIANA ST #362	Х
4106 -135	SANTIAGO IAMES M & KAREN M	1,226.00 1.191.00	\$139.24		701 MINNESOTA ST 112	X
4107 -062	SCHAFER JOHN W & JOHNNA	846.00	\$96.08		950 TENNESSEE ST #101	x
4060 -012	SCHENONE ANGELA ROSE	1,238.00	\$140.60		701 MINNESOTA ST 107	х
4106 -106	SCOTT ROBERT SMITH & SHEPHERD	835.00	\$94.83		850 MINNESOTA ST #156	х
4228 -030	SCOTT/CHOI FAMILY TRUST	1,586.00	\$180.13	0.02%	1099 23RD ST #14	Х
3995 -119	SEAN HARRIS REVOCTR	1,547.00	\$175.70		2030 3RD ST #15	Х
4228 -104	SHANE LARSON TR	945.00	\$107.33		1325 INDIANA ST #25	Х
4108 -003L	SHARMA SURENDRA	3,200.00	\$181.72		2460 3RD ST	Х
4168 -007 3961 -025	SHERIDAN REVOCABLE TRUST	2,500.00	\$141.97 \$132.43		765 PENNSYLVANIA AVE 370 UTAH ST	Х
4318 -045	SHIEH IAN C & GETZ JENNIFER A SILVA IFNNY	1,166.00 1,244.00	\$132.43		1578 INDIANA ST #4	X X
4293 -034	SIMMONS KEVIN D	1,531.00	\$173.88		1415 INDIANA ST #304	x
4075-029	Skafel Matthew/skafel Andrea	1,820.00	\$206.72		709 San Bruno Ave	x
4228 -155	SMITH MICHAEL BRENDAN	825.00	\$93.70		1310 MINNESOTA ST #28	Х
4107 -078	SOFFER DAVID ALAN	472.00	\$53.61	0.01%	950 TENNESSEE ST #117	х
4045 -022	SOOD LVG TR	1,858.00	\$211.02		700 ILLINOIS ST #15	х
4106 -008	SPAIN MICHAEL & HUANG CHIN LIN	3,020.00	\$342.99		944-946 MINNESOTA ST 946	Х
4228 -031	SPARKS FAMILY LVG TR	2,783.00	\$316.08		1099 23RD ST #15	Х
4028 -001J	SPILLER STONER FMLY TR	3,942.00	\$447.73		636 VERMONT ST	Х
4228 -145 4106 -099	STANLEY CHANG REVOC LVG TR STARKE REVOC TR	825.00 1,610.00	\$93.70 \$182.85		1310 MINNESOTA ST #209 868 MINNESOTA ST #511	X
4027 -022	STARRE REVOCTR STEPHANIE EDWARDS LIVING TRUST	2.008.00	\$182.85		2310 19TH ST	X
4027 -022	STEPHEN B LEWIS & BARBARA S PO	3.075.00	\$349.26		630 SAN BRUNO AVE	x
3995 -118	STERN JUSTIN	1,482.00	\$168.32		2030 3RD ST #14	X
4108 -003P	SURMA MAURO 2012 TRUST	8,800.00	\$999.45		1001 TENNESSEE ST	х
4028 -015	SWANSON LOREN	1,905.00	\$216.37	0.02%	605 SAN BRUNO AVE 605	Х
4106 -170	TATE STEVEN DOUGLAS	835.00	\$94.83		989 20TH ST #568	Х
4041 -009	TAUBE OM LP	126,717.00	\$14,391.70		680 INDIANA ST	Х
4106 -050	TAYLOR JAMES TRUEHEART	835.00	\$94.83		875 INDIANA ST #121	Х
4106 -085 4106 -159	TENG AULIHAN TERLOUW LAURA A & BUTTORF JASO	835.00 1.586.00	\$94.83 \$180.13		868 MINNESOTA ST #412 850 MINNESOTA ST #557	X
3975 -010	THOMAS WEAVER TR	1,759.00	\$199.79		439-441 UTAH ST 441	x
3975 -010	TITTERTON-TRIMBLE FMLY TR	2,736.00	\$310.76		2208 MARIPOSA ST	x
4228 -157	TOVAR REBECCA R	931.00	\$105.74		1310 MINNESOTA ST #310	х
4045 -259	TRANQUILITY BASE TR	751.00	\$85.29		2177 3RD ST #711	х
4045 -009	TROEDSON SHAWN V	714.00	\$81.09		700 ILLINOIS ST #2	Х
4228 -228	TSANG JIMMY & CHAN STELLA	1,081.00	\$122.77		1280 MINNESOTA ST #302	Х
4106 -095	TURNER RODNEY W & THONGCHAROEN	1,532.00	\$173.99		851 INDIANA ST #506	Х
4045 -160	VAFAI OJAN	1,223.00	\$138.90		2177 3RD ST #122	Х
4228 -174 4059 -060	WANG YIGE & YOON PATRICIA H WEIDENFELD ZOE S	1,316.00 623.00	\$149.46 \$70.76		1275 INDIANA ST #201 815 TENNESSEE ST #407	X
4228 -206	WHITMORE FAMILY TRUST	1.382.00	\$156.96		1301 INDIANA ST #102	x
4060 -058	WILDES DAVID E & COUEY PAUL P	1,409.00	\$160.03		701 MINNESOTA ST 223	x
4228 -133	WILKINSON SCOTT A & HUTCHINSON	847.00	\$96.20		1310 MINNESOTA ST #106	X
4228 -134	WILLIAM A SANDER LIVING TR	924.00	\$104.94	0.01%	1310 MINNESOTA ST #7	х
4106 -162	WILLIAMS DAETWAN & OKABAYASHI	1,527.00	\$173.43		801 INDIANA ST #560	Х
4044 -037	WILSON & HONG FAMILY TRUST	1,605.00	\$182.29		638 19TH ST #4	Х
4107 -002F	WILSON-MARTIN FMLY TR	1,698.00	\$192.85		911 MINNESOTA ST	Х
4172 -103	WILSON-MARTIN FMLY TR	902.00	\$102.44		1189 TENNESSEE ST #401	Х
4228 -021 4106 -155	WU CHRISTINE J YATES CHARLES EDWARD	1,587.00 835.00	\$180.24 \$94.83		1099 23RD ST #4 989 20TH ST #468	X
4171 -015	YELLOW BUILDING LLC	10,050.00	\$1,141.41		1001-1005 MINNESOTA ST 10	
4228 -229	YENNY R MENDEZ TR	1,170.00	\$132.88		1280 MINNESOTA ST #303	X
4060 -022	YODER DANIEL ROBERT	1,043.00	\$118.46		701 MINNESOTA ST 117	х
4106 -064	YOUNG ALASDAIR GEORGE	1,114.00	\$126.52	0.01%	851 INDIANA ST #307	Х
4228 -152	YOUNG LIVING TR	928.00	\$105.40		1310 MINNESOTA ST #25	Х
4011 -010	YU DIX REVOC TRUST	2,212.00	\$251.24		560-562 VERMONT ST 562	Х
3977 -013	YUN YOEUN	3,060.00	\$347.56		425-429 VERMONT ST 429	Х
4228 -163	ZACUTO JEFFREY S & ALLEN ROY H	1,360.00	\$154.46		1275 INDIANA ST #101	Х
3995 -141 4059 -021	ZILLES MARITZIA ZUCKER SCOTT H	776.00 749.00	\$88.13 \$85.07		2002 3RD ST #118 815 TENNESSEE ST #110	X
4106 -140	YOUNG ANTHONY PAUL	749.00 835.00	\$94.83		989 20T ST #367	X
4106 -009A	BERKOWITZ MICHAEL ALAN & KUNIN	3,000.00	\$340.72		952-954 MINNESOTA ST 954	x
4106 -141	IKEDA TRACY & COLIN	1,342.00	\$152.42		989 20TH ST #368	Х
4045 -007	ILLINOIS NINETEEN LLC	0.00	\$1,727.45		500 19TH ST	Х

\$287,845.61 Total % 32.60%



April 25, 2025

Board of Supervisors
City and County of San Francisco
Legislative Chamber, Room 250
City Hal, 1 Dr. Carlton B. Goodlett Place
San Francisco, CA 94102-4689

Re: Dogpatch Northwest Potrero Hill - Green Benefit District Petition Submittal Renewal

Dear Board of Supervisors,

Please find attached the written petitions signed by property owners in the proposed Dogpatch NW Potrero Hill Green Benefit District (GBD) who are in favor of the assessment and who will pay more than 30% of the assessments proposed to be levied. We are pleased to report that the GBD has met the requisite threshold for the Board of Supervisors to initiate proceedings to renew the GBD.

The following summarizes the status of the petitions returned:

Yes Petitions: 279 Individual "Yes" petitions representing 341 parcels

Percentage Yes: 32.6% representing total assessment in favor

No Petitions: 32 number of owners in opposition **Percentage:** 1.40% of total assessment in opposition

Sincerely,

Rena Leddy Vice President

Bene leddy



Ballot on assessment for the establishment of the property-based business improvement district known as the "Dogpatch and Northwest Potrero Hill Green Benefit District"

Assessor's Parcel Number: Address of Parc	cel:		
Property Owner's Name:			
Property Owner's Address:			
Proposed Assessment for this Parcel Beginning 2025-2040	O Fiscal Year: of Total:		
Proposed Range or Inflation Adjustment Formula: Year 2 t adjustments based upon changes in the Bay Area Consum 3% per year.	through 10 assessments may be subject to annual ner Price Index (CPI) for all urban consumers, not to exceed	t	
·	ng and Delivering this Ballot		
*To express your view on the proposed assessment and the line before the word "YES" or "NO" below, then sign and on the proposed assessment and the line before the word "YES" or "NO" below, then sign and on the proposed assessment and the line before the word "YES" or "NO" below, then sign and on the proposed assessment and the line before the word "YES" or "NO" below, then sign and on the proposed assessment and the line before the word "YES" or "NO" below, then sign and on the proposed assessment and the line before the word "YES" or "NO" below, then sign and on the line before the word "YES" or "NO" below, then sign and on the line before the word "YES" or "NO" below, then sign and on the line before the word "YES" or "NO" below, then sign and on the line before the word "YES" or "NO" below, the line before the word "YES" or "NO" below, the line before the word "YES" or "NO" below, the line before the word "YES" or "NO" below, the line before the word "YES" or "NO" below, the line before the word "YES" or "NO" below, the line before the word "YES" or "NO" below, the line before the word "YES" or "NO" below, the line before the word "YES" or "NO" below, the line before the word "YES" or "NO" below the line before the word "YES" or "NO" below the word "YES" or "YES" o	he proposed range or inflation adjustment, check above the date the ballot.	ne	
Ballots without a printed name or signature WILL NOT BE	ACCEPTED.		
	described above on the parcel identified in this ballot, and to the inflation adjustment formula described above.	I	
No, I do not approve the proposed annual assess adjustment formula described above.	ment, on the parcel identified in this ballot, nor the inflation	on	
I hereby declare by penalty of perjury that I am a record o listed above.	owner or authorized agent for the record owner of the pare	cel	
Signature of Owner of Record, or Authorized Agent	Date		
Print Name of Owner or Authorized Agent: If Agent of Ow	ner, State Authorization		
*After completing your ballot, please mail to: Director Department of Elections P.O. Box	To hand deliver, please use the following address: Director Department of Elections, City Hall 1 Dr. Carlton B. Goodlett Place, Room 48		
San Francisco, CA 94142-2189 San Francisco, CA 94102			

Ballots may also be delivered to the Director at the Public Hearing prior to the close of public testimony.

*Ballots may be sent or delivered to the Director at any time, but MUST be received in the mail not later than 12 P.M. (noontime) on the day of the public hearing or in person before the conclusion of the public testimony portion of the public hearing on the proposed assessment and assessment range. That hearing is set for 3:00 p.m. on July 28, 2015. Ballots received after that time will only be counted if the Board elects to continue public comment until a later date.

Dognatch &	Morthwoot	Dotroro	Hill Groon	Benefit District
Dog patter &	Northwest	Potrero	HIII Green	Benefit District

AFFIDAVIT OF IDENTIFICATION (Property Owner)

,, the undersigned, declare that I are	m
authorized to cast a ballot for the following parcel identified as:	
, as eit	ther
1) the sole owner or agent, or (2) co-owner or agent to payment of the assessment which will be levied for the proposed renewal of the Properand Business Improvement District to be known as the "Dogpatch & Northwest Potrero Hill Green Benefit District."	
declare under penalty of perjury under the laws of the State of Californ that this declaration made thisthe day of, 2025, in the City and County of San Francisco, is true and correct.	
Signature of Property Owner/Co-Property Owner/Authorized Agent	
Print Name of Property Owner/Co-Property Owner/Authorized Agent	

Introduction Form

(by a Member of the Board of Supervisors or the Mayor)

I here	by subn	nit the following item for introduction (select only one):				
	1.	For reference to Committee (Ordinance, Resolution, Motion or Charter Amendment)				
	2.	Request for next printed agenda (For Adoption Without Committee Reference) (Routine, non-controversial and/or commendatory matters only)				
	3.	Request for Hearing on a subject matter at Committee				
	4.	Request for Letter beginning with "Supervisor inquires"				
	5.	City Attorney Request				
	6.	Call File No. from Committee.				
	7.	Budget and Legislative Analyst Request (attached written Motion)				
	8.	Substitute Legislation File No.				
	9.	Reactivate File No.				
	10.	Topic submitted for Mayoral Appearance before the Board on				
	al Plan ☐ Ye	Referral sent to the Planning Department (proposed legislation subject to Charter 4.105 & Admin 2A.53): Building Inspection Commission Human Resources Department (Proposed legislation Subject to Charter 4.105 & Admin 2A.53): Building Inspection Commission Human Resources Department (Proposed legislation Subject to Charter 4.105 & Admin 2A.53): Building Inspection Commission Human Resources Department (Proposed legislation Subject to Charter 4.105 & Admin 2A.53): Building Inspection Commission Referral sent to the Planning Department (Proposed legislation Subject to Charter 4.105 & Admin 2A.53): Building Inspection Commission Building Inspection Building Ins				
Spons	sor(s):					
Subje	ct:					
Long	Title or	text listed:				
		Signature of Sponsoring Supervisor:				