#### **BOARD of SUPERVISORS**



City Hall
1 Dr. Carlton B. Goodlett Place, Room 244
San Francisco 94102-4689
Tel. No. (415) 554-5184
Fax No. (415) 554-5163
TDD/TTY No. (415) 554-5227

#### **MEMORANDUM**

Date: December 20, 2021

To: Joaquin Torres, Assessor-Recorder From: Joaquin Calvillo, Clerk of the Board

Subject: Final Map No. 10240 - 18-28 Turk Murphy Lane

On December 14, 2021, the Board of Supervisors approved Map 10240; the certification is below. Additionally, I have attached the Tax Statement, stating there are no liens against this subdivision or any part thereof for unpaid state, county, municipal or local taxes, or special assessments collected as taxes.

#### FINAL MAP NO. 10240 A 6 UNIT RESIDENTIAL CONDOMINIUM PROJECT BEING A SUBDIVISION OF PARCEL "D" AS DESCRIBED IN THAT CERTAIN DEED FILED FOR RECORD JANUARY 10, 2013. DOCUMENT NUMBER 2013-J580 OF OFFICIAL RECORDS, ON FILE IN THE OFFICE OF THE RECORDER OF THE CITY AND COUNTY OF SAN FRANCISCO, CALIFORNIA. ALSO BEING A PART OF 50 VARA BLOCK NO. 132 CITY AND COUNTY OF SAN FRANCISCO OCTOBER 2021 CLERK'S STATEMENT: I, ANGELA CALVILLO, CLERK OF THE BOARD OF SUPERVISORS OF THE CITY AND COUNTY OF SAN FRANCISCO, STATE OF CALIFORNIA, HEREBY STATE THAT SAID BOARD OF SUPERVISORS BY ITS MOTION NO. M21-177 December 14, 20.21, APPROVED THIS MAP .., ADOPTED .... ENTITLED, "FINAL MAP NO. 10240". IN TESTIMONY WHEREOF, I HAVE HEREUNTO SUBSCRIBED MY HAND AND CAUSED THE SEAL OF THE OFFICE TO BE AFFIXED. Alisa Emera December 20, 2021 CLERK OF THE BOARD OF SUPERVISORS CITY AND COUNTY OF SAN FRANCISCO STATE OF CALIFORNIA TAX STATEMENT: I, ANGELA CALVILLO, CLERK OF THE BOARD OF SUPERVISORS OF THE CITY AND COUNTY OF SAN FRANCISCO, STATE OF CALIFORNIA, DO HEREBY STATE THAT THE SUBDIVIDER HAS FILED A STATEMENT FROM THE TREASURER AND TAX COLLECTOR OF THE CITY AND COUNTY OF SAN FRANCISCO, SHOWING THAT ACCORDING TO THE RECORDS OF HIS OR HER OFFICE THERE ARE NO LIENS AGAINST THIS SUBDIVISION OR ANY PART THEREOF FOR UNPAID STATE, COUNTY, MUNICIPAL OR LOCAL TAXES, OR SPECIAL ASSESSMENTS COLLECTED AS TAXES. DAY OF December CLERK OF THE BOARD OF SUPERVISORS CITY AND COUNTY OF SAN FRANCISCO BOARD OF SUPERVISORS' APPROVAL: December 14 ......, 20...21, THE BOARD OF SUPERVISORS OF THE CITY AND COUNTY OF SAN FRANCISCO, STATE OF CALIFORNIA APPROVED AND PASSED MOTION NO. ., A COPY OF WHICH IS ON FILE IN THE OFFICE OF THE BOARD 211255 OF SUPERVISORS IN FILE NO. ..

Final Map No. 10240 - 18-28 Turk Murphy Lane December 20, 2021 Page 2

c: Juan Carlos Cancino, Office of the Assessor-Recorder Kurt Fuchs, Office of the Assessor-Recorder Holly Lung, Office of the Assessor-Recorder Copy to the File [Final Map No. 10240 - 18-28 Turk Murphy Lane]

Motion approving Final Map No. 10240, a six residential unit condominium project, located at 18-28 Turk Murphy Lane, being a subdivision of Assessor's Parcel Block No. 0147, Lot No. 022; and adopting findings pursuant to the General Plan, and the eight priority policies of Planning Code, Section 101.1.

MOVED, That the certain map entitled "Final Map No. 10240," a six residential unit condominium project, located at 18-28 Turk Murphy Lane, being a subdivision of Assessor's Parcel Block No. 0147, Lot No. 022, comprising four sheets, approved October 28, 2021, by Department of Public Works Order No. 205633 is hereby approved and said map is adopted as an Official Final Map No. 10240; and, be it

FURTHER MOVED, That the San Francisco Board of Supervisors adopts as its own and incorporates by reference herein as though fully set forth the findings made by the Planning Department, by its letter dated February 5, 2020, that the proposed subdivision is consistent with the General Plan, and the eight priority policies of Planning Code, Section 101.1; and, be it

FURTHER MOVED, That the San Francisco Board of Supervisors hereby authorizes the Director of the Department of Public Works to enter all necessary recording information on the Final Map and authorizes the Clerk of the Board of Supervisors to execute the Clerk's Statement as set forth herein; and, be it

FURTHER MOVED, That approval of this map is also conditioned upon compliance by the subdivider with all applicable provisions of the San Francisco Subdivision Code and amendments thereto.

1		
1	DESCRIPTION APPROVED:	RECOMMENDED:
2		
3	<u>/s/</u>	<u>/s/</u>
4	James M. Ryan, PLS	Carla Short
5	Acting City and County Surveyor	Interim Director of Public Works
6		
7		
8		
9		
10		
11		
12		
13		
14		
15		
16		
17		
18		
19		
20		
21		
22		
23		
24		

25



#### City and County of San Francisco Tails

City Hall 1 Dr. Carlton B. Goodlett Place San Francisco, CA 94102-4689

Motion: M21-177

File Number:

211255

Date Passed: December 14, 2021

Motion approving Final Map No. 10240, a six residential unit condominium project, located at 18-28 Turk Murphy Lane, being a subdivision of Assessor's Parcel Block No. 0147, Lot No. 022; and adopting findings pursuant to the General Plan, and the eight priority policies of Planning Code, Section 101.1.

December 14, 2021 Board of Supervisors - APPROVED

Ayes: 11 - Chan, Haney, Mandelman, Mar, Melgar, Peskin, Preston, Ronen, Safai, Stefani and Walton

File No. 211255

I hereby certify that the foregoing Motion was APPROVED on 12/14/2021 by the Board of Supervisors of the City and County of San Francisco.

> Angela Calvillo Clerk of the Board

#### OWNER'S STATEMENT:

"WE HEREBY STATE THAT WE ARE ALL THE OWNERS OF AND HOLDERS OF SECURITY INTEREST OR HAVE SOME RIGHT, TITLE, OR INTEREST IN AND TO THE REAL PROPERTY INCLUDED WITHIN THE SUBDIVISION SHOWN UPON THIS MAP; THAT WE ARE THE ONLY PERSONS WHOSE CONSENT IS NECESSARY TO PASS A CLEAR TITLE TO SAID REAL PROPERTY; THAT WE HEREBY CONSENT TO THE MAKING AND RECORDING OF SAID MAP AS SHOWN WITHIN THE DISTINCTIVE BORDERLINE; THAT SAID MAP CONSTITUTES AND CONSISTS OF A SURVEY MAP SHOWING MONUMENTATION ON THE GROUND WITHIN THE MEANING OF PARAGRAPHS 4120 AND 4285 OF THE CIVIL CODE OF THE STATE OF CALIFORNIA; AND THAT WE HEREBY CONSENT TO THE MAKING AND RECORDING OF SAID MAP PURSUANT TO DIVISION 4, PART 5, CHAPTER 3, ARTICLE 4 OF THE CIVIL CODE OF THE STATE OF CALIFORNIA".

IN WITNESS WHEREOF, WE, THE UNDERSIGNED, HAVE CAUSED THIS STATEMENT TO BE EXECUTED.

#### OWNERS:

CHAK LUNG SIU AND ANNIE YU SIU, TRUSTEES OF THE CHAK LUNG SIU AND ANNIE YU SIU TRUST DATED DECEMBER 7, 2012

HAK LUNG SIU. TRUSTEE

Hamie Gu Sin.
ANNIE YU SIU, TRUSTEE

#### OWNER'S ACKNOWLEDGMENT:

A NOTARY PUBLIC OR OTHER OFFICER COMPLETING THIS CERTIFICATE VERIFIES ONLY THE IDENTITY OF THE INDIVIDUAL WHO SIGNED THE DOCUMENT TO WHICH THIS CERTIFICATE IS ATTACHED, AND NOT THE TRUTHFULNESS, ACCURACY, OR VALIDITY OF THAT DOCUMENT.

STATE OF CALIFORNIA

COUNTY OF SAN FRANCISCO , ON OCTOBER 15, 2021

BEFORE ME.....

ANGELA M. POST

...., NOTARY PUBLIC

PERSONALLY APPEARED: CHAK LUNG SIU AND ANNIE YN SIU — WHO PROVED TO ME ON THE BASIS OF SATISFACTORY EVIDENCE TO BE THE PERSON(S) WHOSE NAME(S) IS/ARE SUBSCRIBED TO THE WITHIN INSTRUMENT AND ACKNOWLEDGED TO ME THAT HE/SHE/THEY EXECUTED THE SAME IN HIS/HER/THEIR AUTHORIZED CAPACITY(IES), AND THAT BY HIS/HER/THEIR SIGNATURE(S) ON THE INSTRUMENT THE PERSON(S) OR THE ENTITY UPON BEHALF OF WHICH THE PERSON(S) ACTED, EXECUTED THE INSTRUMENT.

I CERTIFY UNDER PENALTY OF PERJURY UNDER THE LAWS OF THE STATE OF CALIFORNIA THAT THE FOREGOING PARAGRAPH IS TRUE AND CORRECT.

WITNESS MY HAND AND OFFICIAL SEAL.

She fort

ANGELA M. POST
Notary Public - California
San Francisco County
Commission # 2319782
My Comm. Expires Feb 21, 2024

(NOTE: SEAL OPTIONAL IF THE FOLLOWING INFORMATION IS COMPLETED)

ANGELA M. POS

2319782 COMMISSION # OF NOTARY

FEB. 21. 2024

SAN FLANCISCO

FEB. 21, 202

PRINCIPAL COUNTY OF BUSINESS:

#### RECORDER'S STATEMENT:

IN BOOK ...... OF FINAL MAPS, AT PAGE(S) ...... AT THE REQUEST OF FREDERICK T. SEHER.

SIGNED ......
COUNTY RECORDER

#### SURVEYOR'S STATEMENT:

THIS MAP WAS PREPARED BY ME OR UNDER MY DIRECTION AND IS BASED UPON A FIELD SURVEY IN CONFORMANCE WITH THE REQUIREMENTS OF THE SUBDIVISION MAP ACT AND LOCAL ORDINANCE AT THE REQUEST OF CHAK LUNG SIU ON APRIL 1, 2016. I HEREBY STATE THAT ALL THE MONUMENTS ARE OF THE CHARACTER AND OCCUPY THE POSITIONS INDICATED OR THAT THEY WILL BE SET IN THOSE POSITIONS BEFORE JANUARY 1, 2022, AND THAT THE MONUMENTS ARE, OR WILL BE, SUFFICIENT TO ENABLE THE SURVEY TO BE RETRACED, AND THAT THIS FINAL MAP SUBSTANTIALLY CONFORMS TO THE CONDITIONALLY APPROVED TENTATIVE MAP.



FREDERICK T. SEHER, PLS

DATE: 10-19-21

#### CITY AND COUNTY SURVEYOR'S STATEMENT:

I HEREBY STATE THAT I HAVE EXAMINED THIS MAP; THAT THE SUBDIVISION AS SHOWN IS SUBSTANTIALLY THE SAME AS IT APPEARED ON THE TENTATIVE MAP, AND ANY APPROVED ALTERATIONS THEREOF; THAT ALL PROVISIONS OF THE CALIFORNIA SUBDIVISION MAP ACT AND ANY LOCAL ORDINANCES APPLICABLE AT THE TIME OF APPROVAL OF THE TENTATIVE MAP HAVE BEEN COMPLIED WITH; AND THAT I AM SATISFIED THIS MAP IS TECHNICALLY CORRECT.

JAMES M. RYAN , ACTING CITY AND COUNTY SURVEYOR CITY AND COUNTY OF SAN FRANCISCO

BY: L.S. 8630

DATE: 10-27-2021



# FINAL MAP NO. 10240 A 6 UNIT RESIDENTIAL CONDOMINIUM PROJECT

BEING A SUBDIVISION OF PARCEL "D" AS DESCRIBED IN THAT CERTAIN DEED FILED FOR RECORD JANUARY 10, 2013, DOCUMENT NUMBER 2013-J580996-00 OF OFFICIAL RECORDS, ON FILE IN THE OFFICE OF THE RECORDER OF THE CITY AND COUNTY OF SAN FRANCISCO, CALIFORNIA.

ALSO BEING A PART OF 50 VARA BLOCK NO. 132

CITY AND COUNTY OF SAN FRANCISCO

CALIFORNIA OCTOBER, 2021



Frederick T. Seher & Associates, Inc.

PROFESSIONAL LAND SURVEYORS 841 LOMBARD STREET, SAN FRANCISCO, CA 94133 PHONE (415) 921-7690 FAX (415) 921-7655

SHEET ONE OF FOUR SHEETS

APN: 0147-022 18-28 TURK MURPHY LANE

#### TAX STATEMENT:

I, ANGELA CALVILLO, CLERK OF THE BOARD OF SUPERVISORS OF THE CITY AND COUNTY OF SAN FRANCISCO, STATE OF CALIFORNIA, DO HEREBY STATE THAT THE SUBDIVIDER HAS FILED A STATEMENT FROM THE TREASURER AND TAX COLLECTOR OF THE CITY AND COUNTY OF SAN FRANCISCO, SHOWING THAT ACCORDING TO THE RECORDS OF HIS OR HER OFFICE THERE ARE NO LIENS AGAINST THIS SUBDIVISION OR ANY PART THEREOF FOR UNPAID STATE, COUNTY, MUNICIPAL OR LOCAL TAXES, OR SPECIAL ASSESSMENTS COLLECTED AS TAXES.

DATED 20th	DAY OF December	20.2.1
,		
Signed in counte	erpart	
CLERK OF THE BOARD	OF SUPERVISORS	
CITY AND COUNTY OF S	AN FRANCISCO	
STATE OF CALIFORNIA		

#### CLERK'S STATEMENT:

I. ANGELA CALVILLO, CLERK OF THE BOARD OF SUPERVISORS OF THE CITY AND COUNTY OF SAN FRANCISCO, STATE OF CALIFORNIA, HEREBY STATE THAT SAID BOARD OF SUPERVISORS BY

December 14 2021 APPROVED THIS MAP ITS MOTION NO. ..... M21-177 ADOPTED ..... ENTITLED, "FINAL MAP NO. 10240".

IN TESTIMONY WHEREOF, I HAVE HEREUNTO SUBSCRIBED MY HAND AND CAUSED THE SEAL OF THE OFFICE TO BE AFFIXED.

Signed in counterpart	12/20/21
CLERK OF THE BOARD OF SUPERVISORS CITY AND COUNTY OF SAN FRANCISCO STATE OF CALIFORNIA	

APP	RO	VAL	S
-----	----	-----	---

APPROVALS:	noth	011.	1.50
THIS MAP IS APPROVED THIS .	70	DAY OF October	20.21
20512	2		and the second second second second
BY ORDER NO. 20563	<i>&gt;</i>		
BY: Carladow	1	DATE: 11 01 203	. 1
BY:	.V	DATE: 11 01 20 2	<u> </u>

CARLA SHORT INTERIM DIRECTOR OF PUBLIC WORKS CITY AND COUNTY OF SAN FRANCISCO STATE OF CALIFORNIA

#### APPROVED AS TO FORM:

NAME: DAVID CHIY

DEPUTY CITY ATTORNEY CITY AND COUNTY OF SAN FRANCISCO

#### BOARD OF SUPERVISORS' APPROVAL:

M21-177	, A COPY OF WHICH IS ON FILE IN THE OFFICE OF THE BOARD
OF SUPERVISORS IN FILE NO	211255

#### **GENERAL NOTES:**

A) THIS MAP IS THE SURVEY MAP PORTION OF A CONDOMINIUM PLAN AS DESCRIBED IN CALIFORNIA CIVIL CODE SECTIONS 4120 AND 4285. THIS CONDOMINIUM PROJECT IS LIMITED TO A MAXIMUM NUMBER OF SIX (6) DWELLING UNITS.

B) ALL INGRESS(ES), EGRESS(ES), PATH(S) OF TRAVEL, FIRE/EMERGENCY EXIT(S) AND EXITING COMPONENTS, EXIT PATHWAY(S) AND PASSAGEWAY(S), STAIRWAY(S), CORRIDOR(S), ELEVATOR(S), AND COMMON USE ACCESSIBLE FEATURE(S) AND FACILITIES SUCH AS RESTROOMS THAT THE BUILDING CODE REQUIRES FOR COMMON USE SHALL BE HELD IN COMMON UNDIVIDED INTEREST.

C) UNLESS SPECIFIED OTHERWISE IN THE GOVERNING DOCUMENTS OF A CONDOMINIUM HOMEOWNERS' ASSOCIATION, INCLUDING ITS CONDITIONS, COVENANTS, AND RESTRICTIONS, THE HOMEOWNERS' ASSOCIATION SHALL BE RESPONSIBLE, IN PERPETUITY, FOR THE MAINTENANCE, REPAIR, AND REPLACEMENT OF:

(i) ALL GENERAL USE COMMON AREA IMPROVEMENTS; AND (ii) ALL FRONTING SIDEWALKS, ALL PERMITTED OR UNPERMITTED PRIVATE ENCROACHMENTS AND PRIVATELY MAINTAINED STREET TREES FRONTING THE PROPERTY, AND ANY OTHER OBLIGATION IMPOSED ON PROPERTY OWNERS FRONTING A PUBLIC RIGHT-OF-WAY PURSUANT TO THE PUBLIC WORKS CODE OR OTHER APPLICABLE MUNICIPAL CODES.

D) IN THE EVENT THE AREAS IDENTIFIED IN (C)(ii) ARE NOT PROPERLY MAINTAINED, REPAIRED, AND REPLACED ACCORDING TO THE CITY REQUIREMENTS, EACH HOMEOWNER SHALL BE RESPONSIBLE TO THE EXTENT OF HIS/HER PROPORTIONATE OBLIGATION TO THE HOMEOWNERS' ASSOCIATION FOR THE MAINTENANCE, REPAIR, AND REPLACEMENT OF THOSE AREAS. FAILURE TO UNDERTAKE SUCH MAINTENANCE, REPAIR, AND REPLACEMENT MAY RESULT IN CITY ENFORCEMENT AND ABATEMENT ACTIONS AGAINST THE HOMEOWNERS' ASSOCIATION AND/OR THE INDIVIDUAL. HOMEOWNERS, WHICH MAY INCLUDE, BUT NOT BE LIMITED TO IMPOSITION OF A LIEN AGAINST THE HOMEOWNER'S PROPERTY.

E) APPROVAL OF THIS MAP SHALL NOT BE DEEMED APPROVAL OF THE DESIGN. LOCATION. SIZE. DENSITY OR USE OF ANY STRUCTURE(S) OR ANCILLARY AREAS OF THE PROPERTY ASSOCIATED WITH STRUCTURES, NEW OR EXISTING, WHICH HAVE NOT BEEN REVIEWED OR APPROVED BY APPROPRIATE CITY AGENCIES NOR SHALL SUCH APPROVAL CONSTITUTE A WAIVER OF THE SUBDIVIDER'S OBLIGATION TO ABATE ANY OUTSTANDING MUNICIPAL CODE VIOLATIONS. ANY STRUCTURES CONSTRUCTED SUBSEQUENT TO APPROVAL OF THIS FINAL MAP SHALL COMPLY WITH ALL RELEVANT MUNICIPAL CODES, INCLUDING BUT NOT LIMITED TO THE PLANNING, HOUSING AND BUILDING CODES, IN EFFECT AT THE TIME OF ANY APPLICATION FOR REQUIRED PERMITS.

F) BAY WINDOWS, FIRE ESCAPES AND OTHER ENCROACHMENTS (IF ANY SHOWN HEREON, THAT EXIST, OR THAT MAY BE CONSTRUCTED) ONTO OR OVER TURK MURPHY LANE ARE PERMITTED THROUGH AND ARE SUBJECT TO THE RESTRICTIONS SET FORTH IN THE BUILDING CODE AND PLANNING CODE OF THE CITY AND COUNTY OF SAN FRANCISCO. THIS MAP DOES NOT CONVEY ANY OWNERSHIP INTEREST IN SUCH ENCROACHMENT AREAS TO THE CONDOMINIUM UNIT OWNER(S).

G) SIGNIFICANT ENCROACHMENTS, TO THE EXTENT THEY WERE VISIBLE AND OBSERVED, ARE NOTED HEREON. HOWEVER, IT IS ACKNOWLEDGED THAT OTHER ENCROACHMENTS FROM/ONTO ADJOINING PROPERTIES MAY EXIST OR BE CONSTRUCTED. IT SHALL BE THE RESPONSIBILITY SOLELY OF THE PROPERTY OWNERS INVOLVED TO RESOLVE ANY ISSUES THAT MAY ARISE FROM ANY ENCROACHMENTS WHETHER DEPICTED HEREON OR NOT. THIS MAP DOES NOT PURPORT TO CONVEY ANY OWNERSHIP INTEREST IN AN ENCROACHMENT AREA TO ANY PROPERTY OWNER.

#### NOTES:

THE PROPERTY SHOWN HEREIN IS SUBJECT TO THE TERMS AND PROVISIONS AS DESCRIBED IN THE FOLLOWING RECORDED DOCUMENTS:

"NOTICE OF SPECIAL RESTRICTIONS UNDER THE PLANNING CODE" RECORDED ON AUGUST 9, 2017 DOCUMENT NUMBER 2017-K492645-00

### FINAL MAP NO. 10240 A 6 UNIT RESIDENTIAL CONDOMINIUM PROJECT

BEING A SUBDIVISION OF PARCEL "D" AS DESCRIBED IN THAT CERTAIN DEED FILED FOR RECORD JANUARY 10, 2013, DOCUMENT NUMBER 2013-J580996-00 OF OFFICIAL RECORDS, ON FILE IN THE OFFICE OF THE RECORDER OF THE CITY AND COUNTY OF SAN FRANCISCO, CALIFORNIA.

ALSO BEING A PART OF 50 VARA BLOCK NO. 132

CITY AND COUNTY OF SAN FRANCISCO

CALIFORNIA OCTOBER, 2021

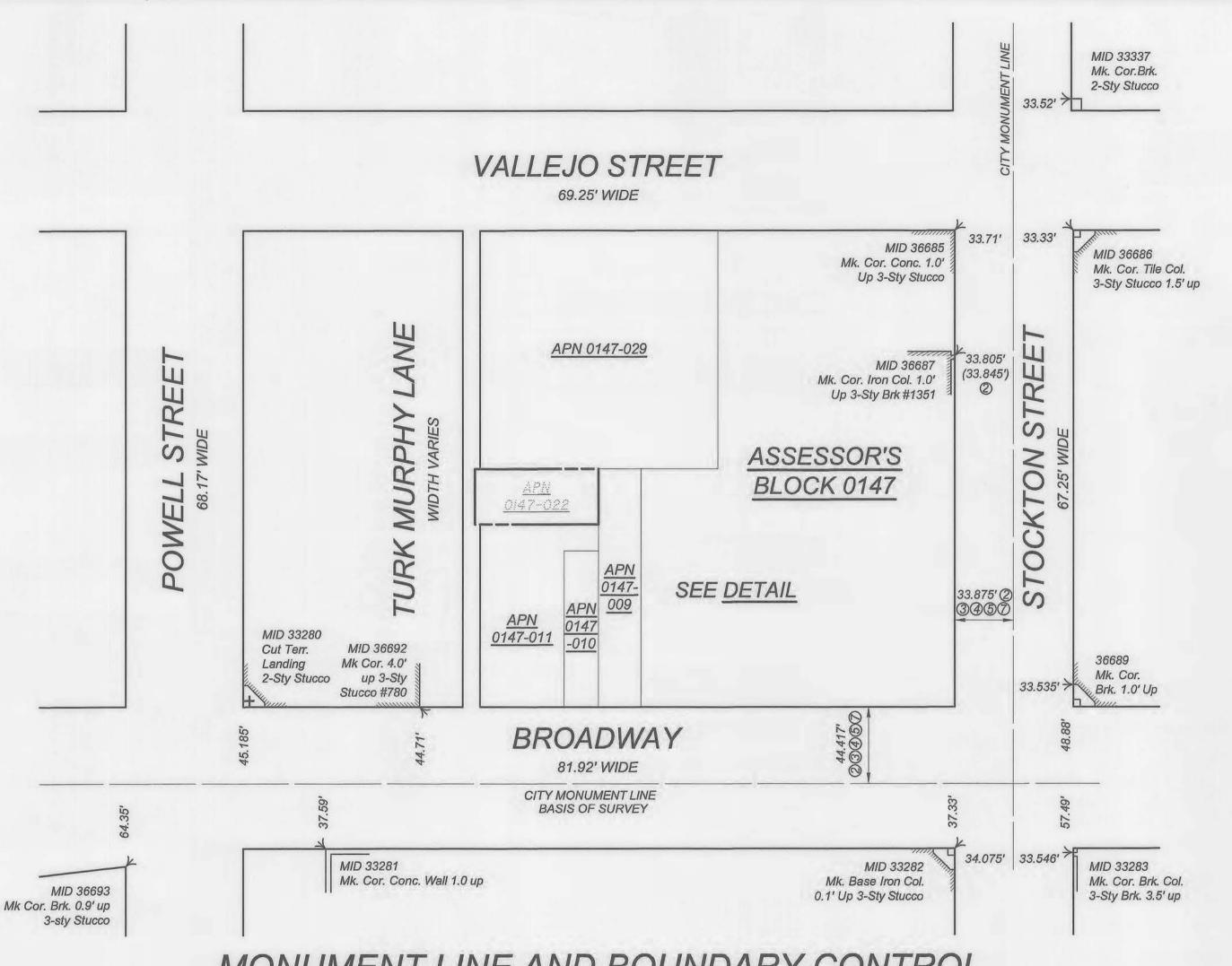


#### Frederick T. Seher & Associates, Inc.

PROFESSIONAL LAND SURVEYORS 841 LOMBARD STREET, SAN FRANCISCO, CA 94133 PHONE (415) 921-7690 FAX (415) 921-7655

SHEET TWO OF FOUR SHEETS

APN: 0147-022 18-28 TURK MURPHY LANE




## MONUMENT LINE AND BOUNDARY CONTROL

#### MAP AND DEED REFERENCES:

- ① GRANT DEED RECORDED JANUARY 10, 2013, DOCUMENT NUMBER 2013-J580996-00 SAN FRANCISCO COUNTY RECORDS
- 2 MONUMENT MAP NO. 8, ON FILE IN THE OFFICE OF THE COUNTY SURVEYOR.
- BLOCK DIAGRAM OF VARA BLOCK 132, DATED NOV. 18, 1908, FILE "0147a", ON FILE IN THE OFFICE OF THE COUNTY SURVEYOR
- (4) "RECORD OF SURVEY 7744", RECORDED SEPTEMBER 17, 2013, IN BOOK EE OF MAPS, PAGE 106, SAN FRANCISCO COUNTY RECORDS
- (5) PARCEL MAP RECORDED JULY 6, 2000, IN BOOK 44 OF PARCEL MAPS, PAGE 120, SAN FRANCISCO COUNTY RECORDS
- 6 AFFIDAVIT OF DEATH OF TRUSTEES RECORDED MARCH 1, 2006, DOCUMENT NUMBER 2006-1136609-00, SAN FRANCISCO COUNTY RECORDS
- (7) MONUMENT MAP OF THE FIFTY VARA DISTRICT OF THE CITY AND COUNTY OF SAN FRANCISCO, PREPARED UNDER RESOLUTION 2764 (NEW SERIES), OCTOBER 12, 1908, AND APPROVED BY ORDINANCE 1028 (NEW SERIES) DECEMBER 20, 1909, ON FILE IN THE OFFICE OF THE COUNTY SURVEYOR

JOB # 1961-16



#### **BOUNDARY NOTES:**

ALL ANGLES ARE 90° UNLESS OTHERWISE NOTED; MONUMENT LINES ARE AS SHOWN.

ALL DISTANCES ARE MEASURED UNLESS SHOWN OTHERWISE.

ALL DISTANCES ARE MEASURED IN FEET AND DECIMALS THEREOF.

DETAILS MAY NOT BE TO SCALE AND MAY BE EXAGGERATED FOR CLARITY.

DISTANCES FROM BUILDING CORNERS TO PROPERTY LINE WERE MEASURED 5.0' UP FROM GROUND, OR AS NOTED. BUILDING TRIM IS EXCLUDED FROM THESE DISTANCES.

#### FIELD SURVEY COMPLETION:

THE FIELD SURVEY FOR THIS MAP WAS COMPLETED ON APRIL 1, 2016. ALL PHYSICAL DETAILS INCLUDING CITY AND PRIVATE MONUMENTATION SHOWN HEREON EXISTED AS OF THE FIELD SURVEY COMPLETION DATE, UNLESS OTHERWISE NOTED. TAGS WERE SET AND CURB LOCATED ON 9-29-2021.

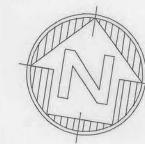
#### BASIS OF SURVEY:

BLOCK LINES OF BLOCK 0147 WERE ESTABLISHED PARALLEL AND PERPENDICULAR TO THE CITY MONUMENT LINE IDENTIFIED AS BASIS OF SURVEY LINE. OTHER STREET LINES SHOWN HEREON WERE NOT ESTABLISHED. THEY ARE SHOWN TO FACILITATE THE RECOVERY OF MONUMENT LINE REFERENCE POINTS.

#### ASSESSOR'S PARCEL NUMBER (APN) NOTE:

THE PROPOSED ASSESSOR PARCEL NUMBERS SHOWN HEREON ARE FOR INFORMATIONAL USE ONLY AND SHOULD NOT BE RELIED UPON FOR ANY OTHER PURPOSE.

6 CONDOMINIUM UNITS = APN 0147-030 THRU 035



#### LINETYPES:

MONUMENT LINE
RIGHT OF WAY LINE
PROPERTY LINE
ADJOINING LOT LINE

#### LEGEND:

- O SET CUT CROSS, RIVET & 3/4" BRASS TAG L.S. 6216 IN NEW CURB
- FOUND NAIL & 3/4" BRASS TAG PLS 7639 PER (4)
- L FOUND "L" CUT, UNKNOWN ORIGIN
- ( ) INDICATES RECORD DATA IN DISCREPANCY WITH MEASURED, PER REFERENCE
- CLR CLEAR OF PROPERTY LINE
- MID MONUMENT IDENTIFICATION PER CITY AND COUNTY OF SAN FRANCISCO DATABASE
- OVR OVER PROPERTY LINE

P.O.B. POINT OF BEGINNING OF SUBJECT DEED

## FINAL MAP NO. 10240 A 6 UNIT RESIDENTIAL

CONDOMINIUM PROJECT

BEING A SUBDIVISION OF PARCEL "D" AS DESCRIBED IN THAT CERTAIN DEED FILED FOR RECORD JANUARY 10, 2013, DOCUMENT NUMBER 2013-J580996-00 OF OFFICIAL RECORDS, ON FILE IN THE OFFICE OF THE RECORDER OF THE CITY AND COUNTY OF SAN FRANCISCO, CALIFORNIA.

ALSO BEING A PART OF 50 VARA BLOCK NO. 132

CITY AND COUNTY OF SAN FRANCISCO SCALE AS NOTED CALIFORNIA OCTOBER, 2021



#### Frederick T. Seher & Associates, Inc.

PROFESSIONAL LAND SURVEYORS 841 LOMBARD STREET, SAN FRANCISCO, CA 94133 PHONE (415) 921-7690 FAX (415) 921-7655

SHEET THREE OF FOUR SHEETS

APN: 0147-022 18-28 TURK MURPHY LANE

