## HISTORIC RESOURCES INVENTORY

		Ser. No		
HABS	_ HAER	NR 4	SHL	Loc X
UTM: 10	552450	NR 4 /4183300 <sub>B</sub>		
С		D _		

IDENTII 1.	Common name: 222 Columbus
2.	Historic name: Hotel Vendome
3.	Street or rural address: 222 Columbus Avenue/1007 Kearny Street
	City San Fra ncisco Zip 94133 County San Francisco
4.	Parcel number:162/3
5.	Present Owner: Ocnde Hamlin et al. Address: 222 Columbus Ave.

6. Present Use: offices: Chinatown ChildOriginal use: hotel above 6 shops
Development Center


#### DESCRIPTION

7a. Architectural style: commercial brick block with vernacular Classic details

San Francisco Zip 94133 Ownership is: Public Private X

7b. Briefly describe the present *physical description* of the site or structure and describe any major alterations from its original condition:

On a triangular lot formed by the intersection of Columbus and Kearny, this 4-story-&-basement painted brick block has a round metal bay at the corner. Brick string courses punctuate the whole, and a deep, pressed metal cornice balances it. Windows are rectangular with deep reveals and modest sills. The storefronts have original or restored brick bases, pilaster-posts and mezzanine transom strip windows. The stores have been closed and the corner entry bricked and glassed in, so that now the only entries are an old-style store door on Kearny for the Chinatown Child Development Center and the new major entrance at the north end of the Columbus Avenue facade. The former shop windows have been divided vertically and horizontally, and given openable sections, but the proportions remain. The building has been converted to offices, and the ground floor windows achieve the desired privacy from interior blinds and curtains. Very little has been changed



8.	Construction date: 1907 Estimated FactualX
9.	Architect Welsh & Carey
10.	Builder unknown
11.	Approx. property size (in feet)  Frontage 110 & Depth 0-70  or approx. acreage

13.	Condition: Excellent X Good Fair Deteriorated No longer in existence
14.	Alterations: corner shop closed in; new entry doors; shop windows subdivided
15.	Surroundings: (Check more than one if necessary) Open land Scattered buildings Densely built-up Residential Industrial Commercial Other:
16.	Threats to site: None knownPrivate development Zoning _X Vandalism  Public Works project Other:
17.	Is the structure: On its original site? X Moved? Unknown?
18.	Related features:
SIGI 19.	NIFICANCE  Briefly state historical and/or architectural importance (include dates, events, and persons associated with the site.)
	This is an exemplary conversion of residential hotel-over-shops into quality offices. To begin with, the building was a typical turn-of-the-century vernacular Classic commercial brick block, and the remodeling has only cleaned up and emphasized its lines and charm. The treatment of former shop windows is especially good. Thomas J. Welsh, the senior architect, had learned the profession from George Boardwell and from Kenitzer & Farquharson in the 1860s. He did Sacred Heart Church at Fillmore and Fell, and other works for the Catholic church, as well as many residences and some small business buildings. He was born in Australia in 1845 and died in San Francisco in 1918.
	Locational sketch map (draw and label site and
20.	Main theme of the historic resource: (If more than one is checked, number in order of importance.)  Architecture Arts & Leisure
	Economic/Industrial 2 Exploration/Settlement  Government Military  Religion Social/Education
21.	Edwards Abstract, S.F., 1 Feb. 1907  Davis Commercial Encyclopedia,  (Berkeley, 1911): 217.
22.	Architect & Engineer, Nov. 1909:116.  Kirker, CA's Arch'l Frontier: 21582  Date form prepared  By (name) Anne Bloomfield  Organization No. Beach Hist'l Project
	Address: 2229 Webster St. City San Francisco. CA zip 94115 Phone: (415) 922-1063  PACIFIC

#### HISTORIC RESOURCES INVENTORY


	Ser. No.			
HABSHAERHAER		4	SHL	Loc_X_
UTM10/552375/41	83350	В		
C		D		

IDENTIF 1.	Common name:	Bank of I	America,	North	Beach	Branch		
2.	Historic name:	Italian-/	American	Bank,	North	Beach Bran	nch	
3.	Street or rural ac	ddress: 270	O Columbu	ıs Ave	nue			
	City	San Franci	isco, CA	Zip	94133	County	San	Francisco
4.	Parcel number:	162/22						
5.	Present Owner:	Bank of	America			Address:		
	City		Zi	p	Owners	nip is: Public		Private <u>x</u>
6.	Present Use:	bank		Or	iginal use:	bank		

## **DESCRIPTION**

- 7a. Architectural style: Venetian Gothic
- 7b. Briefly describe the present *physical description* of the site or structure and describe any major alterations from its original condition:

This single-story, 20-foot-high triangular building is a concrete structure with terra cotta facade and marble base. It has a four-bay arcade on the Columbus facade, a two-bay arcade on the Broadway side, and an incredibly ornate cornice. Entry is at the cut-off corner, with cartouche and swags above the door. All columns are Gothic-style clusters. The only exterior changes are the name and six canvas awnings which emphasize the round-headed arches of the colonnades.



- 8. Construction date: 1922
  Estimated \_\_\_\_\_ Factual \_\_X

  9. Architect \_\_\_\_ Italo Zanolini
  - 10. Builder unknown
- 11. Approx. property size (in feet)
  Frontage 67 Depth 43-51
  or approx. acreage
- 12. Date(s) of enclosed photograph(s)

  1982

13.	Condition: ExcellentGood _X Fair Deteriorated No longer in existence
14.	Alterations:name
15.	Surroundings: (Check more than one if necessary) Open land Scattered buildings Densely built-upX ResidentialX Industrial Commercial _X Other:
16.	Threats to site: None knownPrivate development _X Zoning _X Vandalism  Public Works project Other:
17.	Is the structure: On its original site? X Moved? Unknown?
18.	Related features:street trees
19.	Briefly state historical and/or architectural importance (include dates, events, and persons associated with the site.)  This building is an important, eye-catching design for a major intersection. It was the North Beach Branch of Andrea Sbarbaro's Banco Italo-Americano, rival of Fugazi's Banca Popolare and Giannini's Banca d'Italia for the business of San Francisco's Italian community. By 1930 the other two had been merged with Banca d'Italia, which then became the Bank of America. The Italian-American Bank, chartered in 1899, was the community's second bank, specializing originally in serving Italian-American merchants. Its founder Andrea Sbarbaro (1837-1923) had come from a small town near Genoa and became a true community leader in San Francisco. In addition to the Bank he founded Italian-Swiss colony winery, five mutual savings societies, an Italian Masonic lodge, a scavenger company and, in 1860, an Americanization school. Like Giannini, after the 1906 fire Sbarbaro helped the Italian community rebuild quickly by providing easy loans and specially ordered lumber.
20.	Main theme of the historic resource: (If more than one is checked, number in order of importance.)  Architecture 1
21.	Economic/Industrial 2 Exploration/Settlement  Government Military  Religion Social/Education3  Sources (List books, documents, surveys, personal interviews and their dates).  Edwards Abstract, S.F., 18 July
22.	Date form prepared  By (name) Anne Bloomfield  Organization No. Beach Hist'l Project  Address: 2229 Webster St.  City San Francisco, CA Zip 94115
9	Phone: (415) 922-1063

## HISTORIC RESOURCES INVENTORY


		Ser. No		300 8
HABS	HAER	NR 7 74183420 <sub>B</sub>	SHL	Loc
UTM: 16	552220	/4183420 <sub>B</sub>		
C	:	D _		

DENTIF 1.	Common name: Molinari Delicatessen
2.	Historic name: P.G. Molinari & Sons
3.	Street or rural address: 371-373 Columbus Avenue
	City San Francisco, CA zip 94133 County San Francisco
4.	Parcel number:146/25
5.	Present Owner: Frank & Aida Molinari Address: 373 Columbus
	City San Francisco, CA Zip 94133 Ownership is: Public Private X
6.	Present Use: delicatessen; Liguria Original use: similar Hotel

### DESCRIPTION

- 7a. Architectural style: vernacular Classic
- 7b. Briefly describe the present *physical description* of the site or structure and describe any major alterations from its original condition:

Structurally this long, narrow, angle-faced building is two stories of concrete over a one-story-&-basement brick, with frame facade. The second & third stories were added in 1912. They have 2 round bays in the center of the facade, a very rich and deep cornice and several string courses, one including segment pediments. The store is little changed except for a base in 1930s tile.



- 8. Construction date: 1910 & 1912 Estimated 1910 Factual 1912
- 9. Architect 1910 unknown: 1912, Paul J. Capurro
- 10. Builder unknown
- 11. Approx. property size (in feet)
  Frontage 41 Depth 95-130
  or approx. acreage
- 12. Date(s) of enclosed photograph(s) 1982

13.	Condition: Excellent Good Fair Deteriorate	ted No longer in existence
14.	Alterations: storefront base; signage	
5.	Surroundings: (Check more than one if necessary) Open land Residential X Industrial Commercial X Other:	
16.	Threats to site: None knownPrivate development Public Works project Other:	
17.	Is the structure: On its original site? X Moved?	Unknown?
18.	Related features:none	
19. T g a D c	Briefly state historical and/or architectural importance (include this building is significant for its going down to the Transamerica "pyrand fine vernacular Classic facade, elicatessen, which goes back to 189 atessens whose wares attract later o North Beach: Panelli's and the Flory vallejo and Molinari's, all within	position at the brow of the hill amid," for its curious construction but even more for the Molinari 6. There are four Italian deligeneration Italian-Americans back orence on Stockton, the Glorian two blocks of each other
I m a t d	olinari's is the only one of the for n the 1890s Pasquale G. Molinari be aker. In the 1920s and 1930s he an grocery, but one imagines the stoo oday's: sausages, cheeses, imported ried or canned Italian specialties.	egan as a pork butcher and sausage and his sons called the business was not much different from pastas, wine, olive oil, imported and made dishes like frittata.
		Locational sketch map (draw and label site and surrounding streets, roads, and prominent landmarks):
	Main theme of the historic resource: (If more than one is checked, number in order of importance.)  Architecture Arts & Leisure	NORTH
	Economic/Industrial 2 Exploration/Settlement  Government Military	8
	Religion Social/Education	16
21.	Sources (List books, documents, surveys, personal interviews and their dates).	VALLEJO VALLEJO
	Edward's Abstracts: 6 May 1912 San Francisco Directories, various Sanborn maps, 1929 & 1981	
22.	Date form prepared June 1982  By (name) Anne Bloomfield  Organization No. Beach Hist'l Project  Address: 22 29 Webster St.  City San Francisco, CA Zip 94115	
	Phone: (415) 922–1063	

## HISTORIC RESOURCES INVENTORY

			Ser. No		
HABS		HAER	NR 4	SHL	Loc X
UTM:	A	10/552	230/418347	70	
	C		D		

IDENTIF	Common name:	Columbus Building
		Columbus Building
3.	Street or rural ad	dress: 408-414 Columbus Avenue
	City San	Francisco Zip 94133 County San Francisco
4.	Parcel number:	131/15
5.	Present Owner:	Delfine M. Capurro et al. Address: 408 Columbus Ave.
	City San Fr	ancisco Zip 94133 Ownership is: Public Private x
6	Present Lise:	efe store offices Originaluse: bakery, store apartments

### DESCRIPTION

- 7a. Architectural style: combination of vernacular Classic and Arts-&-Crafts
- 7b. Briefly describe the present *physical description* of the site or structure and describe any major alterations from its original condition:

This 2-story frame with brick-faced base has 2 stores slanting to the facade because of the shape of the lot. Arranged symmetrically are 3 second-story windows between 2 rectangular bays above a pair of round-headed entry arches resting on non-Classical brick pilasters. The stores retain their original fronts. A visibly false-front parapet with the building name rises above the cornice, which blends into broken pediments over the bays. The cafe interior features murals of cherub bakers and confectioners at work, painted in the 1920s.



8.	Estimated X Factual
9.	Architect unknown
40	nula unknown

- 11. Approx. property size (in feet)
  Frontage 61 Depth 112-102
  or approx. acreage
- 12. Date(s) of enclosed photograph(s) 1982

13.	Condition: ExcellentGood _X Fair Deteriorat	red No longer in existence
14.	Alterations: _windows	
15.	Surroundings: (Check more than one if necessary) Open land Residential Other:	Scattered buildings Densely built-up
16.	Threats to site: None knownPrivate development Public Works project Other:	
17.	Is the structure: On its original site? Moved?	Unknown?
18.	Related features:street_trees	
	NIFICANCE Briefly state historical and/or architectural importance (includ	e dates, events, and persons associated with the site.)
	has also housed Galdieri's Pharmacy Italian Cemetery (1940). It is the largely intact storefronts-and-apar variations on vernacular Classic an by the Capurro family.	cornerpiece of a blockfront of ctments buildings, all original
		Locational sketch map (draw and label site and
20.	Main theme of the historic resource: (If more than one is checked, number in order of importance.)	surrounding streets, roads, and prominent landmarks):
	Architecture 1 Arts & Leisure 4  Economic/Industrial 3 Exploration/Settlement  Government Military	GREEN
21.	and their dates).	80
	G.T. Young, article in Cafe Roma's menu, spring 1982. S.F. Assessor's records. S.F. Directory, various	COLOMBUS DUK.
22.	By (name) Anne Bloomfield Organization No. Beach Hist'l Project Address: 2229 Webster Street	TOCKTON
9	City <u>San Francisco</u> zip 94115 Phone: (415) 922-1063	
		VALIFUO

## HISTORIC RESOURCES INVENTORY

		Ser. No. ——		
HABS_ UTM:	HAER A10/55221	10/4183490	SHL	Loc X
	C	D _		

DENTIF	FICATION Common name: 420 Columbus
2.	Historic name:
3.	Street or rural address: 420-436 Columbus Avenue
	City San Francisco Zip 94133 County San Francisco
4.	Parcel number:131/16
5.	Present Owner:Adele DemartiniAddress:420 Columbus
	City San Francisco Zip 94133 Ownership is: Public Private X
6.	Present Use: 3 shops, restaurant, soriginal use:same

## DESCRIPTION

7a. Architectural style: vernacular Classic modified with Art Nouveau

residential above

7b. Briefly describe the present *physical description* of the site or structure and describe any major alterations from its original condition:

This 2-story frame has four rectangular bays placed symmetrically, with Art Nouveau transoms and wooden casement windows. A cornice with plain wood block consoles follows the line of building and bays. Four shops line up under the four bays, separated from them by a taller-than-usual transom strip. Though altered with tile and brick, the shopfronts retain their original lines and do not intrude.



8.	Construction date: 1926 Estimated X Factual
9.	Architect unknown
10.	Builder_unknown
11.	Approx. property size (in feet) Frontage 70 Depth 0-35

or approx. acreage

13.	Condition: ExcellentGood _X Fair Deteriorate	ed No longer in existence
14.	Alterations: shopfronts	
15.	Surroundings: (Check more than one if necessary) Open land Residential X Industrial Commercial X Other:	Scattered buildings Densely built-up
16.	Threats to site: None known Private development Public Works project Other:	
17.	Is the structure: On its original site? Moved?	Unknown?
18.	Related features:none	
SIGN 19.	NIFICANCE  Briefly state historical and/or architectural importance (include	e dates, events, and persons associated with the site.)
	This building of shops below and a Nouveau detail on the bay windows. been subdued and simplified to mak use, plan and complexity of facade its neighbors. The store fronts contra building is an important contral largely intact storefronts—and—apa variations on vernacular Classic.	All other ornamentation has the this detail stand out, yet in the building harmonizes with ontribute to the overall harmony. Tibution to a blockfront of
		Locational sketch map (draw and label site and surrounding streets, roads, and prominent landmarks):
20.	Main theme of the historic resource: (If more than one is checked, number in order of importance.)	NORTH
	Architecture 1 Arts & Leisure Economic/Industrial 2 Exploration/Settlement Government Military	GREEN
	Religion Social/Education	
21.	Sources (List books, documents, surveys, personal interviews and their dates).  San Francisco Assessor's records.	0
		000
22.	Date form prepared June 1982  By (name) Anne Bloomfield  Organization No. Beach Hist'l Project  Address: 2229 Webster St.	COLOMBUS PAIR.
	City <u>San Francisco</u> , <u>CA</u> Zip <u>94115</u> Phone: <u>(415)</u> <u>922-1063</u>	3
		VALLEJO
		VALLLO

## HISTORIC RESOURCES INVENTORY

		Ser. No		11.15.4
HABS_	HAER	NR 4	SHL	Loc
O TIVI:	C	D _		

IDENTIF	Common name: 444 Columbus Avenue
	Common name.
2.	Historic name:
3.	Street or rural address: 444-454 Columbus Avenue
	City San Francisco Zip 94133 County San Francisco
4.	Parcel number:131/7
5.	Present Owner: Delphine M. Capurro et al. Address: 444 Columbus Ave.
	City San Francisco Zip 94133 Ownership is; Public Private x
6.	Present Use: 3 shops below? Original use: shops below residential (upper floors being remodeled)

#### DESCRIPTION

7a. Architectural style: vernacular Classic
7b. Briefly describe the present physical description of the site or structure and describe any major alterations from its original condition:

This 3-B frame fills its trapezoidal lot, the facade on the angled side. The cornice overhangs the four bays in a single plane, with cartouches on the deep-set frieze between bays. The upper floors were being remodeled inside, in Nov. 1981. Small windows light the staircase to the left of the facade; otherwise all upper floor windows are on the 4 bays. The shop windows are the original proportions, and the 3 ground-floor shops themselves to not intrude. R. Matteucci & Co. Jewelers' pre-1920 street clock stands on a fluted column on a pedestal at the curb side of the sidewalk, moved here in the late 1970s from 229 Columbus. Matteucci also installed much of its 1910era store fixtures at the same time.



- Construction date: 1906 Estimated \_\_\_\_\_ \_ Factual \_
- Architect Mooser & Milwain
- Builder Gustave Peterson 10.
- Approx. property size (in feet) Frontage 80 Depth 38-75 or approx. acreage
- Date(s) of enclosed photograph(s) 1982

ons: Storefront bases  Indings: (Check more than one if necessary) Open land Scattered buildings Densely built-up X  Indings: (Check more than one if necessary) Open land Scattered buildings Densely built-up X  Indings: (Check more than one if necessary) Open land Scattered buildings Densely built-up X  Indings: (Check more than one if necessary) Open land Scattered buildings Densely built-up X  Indings: (Check more than one if necessary) Open land Scattered buildings Densely built-up X  Indings: (Check more than one if necessary) Open land Scattered buildings Densely built-up X  Indings: (Check more than one if necessary) Open land Scattered buildings Densely built-up X  Indings: (Check more than one if necessary) Open land Scattered buildings Densely built-up X  Indings: (Check more than one if necessary) Open land Scattered buildings Densely built-up X  Indings: (Check more than one if necessary) Open land Scattered buildings Densely built-up X  Indings: (Check more than one if necessary) Open land Scattered buildings Densely built-up X  Indings: (Check more than one if necessary) Open land Scattered buildings Densely built-up X  Indings: (Check more than one if necessary) Open land Scattered buildings Densely built-up X  Indings: (Check more than one if necessary) Open land Scattered buildings Densely built-up X  Indings: (Check more than one if necessary) Open land Scattered buildings Densely built-up X  Indings: (Check more than one if necessary) Open land Scattered buildings Densely built-up X  Indings: (Check more than one if necessary) Open land Scattered buildings Densely built-up X  Indings: (Check more than one if necessary) Open land Scattered buildings Densely built-up X  Indings: (Check more than one if necessary) Open land Scattered buildings Densely built-up X  Indings: (Check more than one if necessary) Open land Scattered buildings Densely built-up X  Indings: (Check more than one if necessary) Open land Scattered buildings Densely built-up X  Indings: (Check more than one if necessary) Open
to site: None known Private development Zoning _x Vandalism
to site: None known Private development Zoning _x Vandalism Vorks project Other:
tructure: On its original site? x Moved? Unknown?
features: street clock; street tree
ICE
state historical and/or architectural Importance (include dates, events, and persons associated with the site.)
of a blockfront of largely intact storefronts under apartments, original variations on vernacular Classic, this is the only one d with rustic siding. The heavy brow of the cornice balances the ht, which is greater than the 2 buildings to its south. In the er shop R. Matteucci & Co. can trace its history back to the 1880s August Castagnetto was a watchmaker with A. Markewitz at 217-219 mbus, site of 229 Columbus where first Costagnetto & Matteucci, from the early 1920s the latter along kept the jewelry store from 907 to the late 1970s. When forced out of that building, Matteucc with him to this store as much of the furnishings as were portabluding the fine street clock. The Stella Pastry has been in the shop for at least a quarter century. The building has always beed by the Capurro family, whose San Francisco ties go back to the s in produce, hardware and Ghirardelli chocolate. William Mooser generation of that name) was president of the San Francisco
ter of the American Institute of Architects, 1908-1911.
Locational sketch map (draw and label site and surrounding streets, roads, and prominent landmarks):
neme of the historic resource: (If more than one is
d, number in order of importance.)
ecture 2 Arts & Leisure GREE N
ment Military
n Social/Education
s (List books, documents, surveys, personal interviews eir dates).
rds Abstracts, 15 Sept. 1906,
& 6 Oct. 1906.
Francisco Directory, various
s (List books, documents, surveys, personal interviews eir dates).  ords Abstracts, 15 Sept. 1906,  & 6 Oct. 1906.  Francisco Directory, various rears.  orm prepared
e: 16

## HISTORIC RESOURCES INVENTORY


		Ser. No		
HABS_	HAER	NR 7	SHL	Loc X
UTM:	10/552190	0/4183516		
	C	D _		

DENTIF	ICATION Common name: 456-468 Columbus
1.	Common name: 490-400 COTUMBUS
2.	Historic name:
3.	Street or rural address: 458-468 Columbus Avenue
	City San Francisco Zip 94133 County San Francisco
4.	Parcel number: 131/19, portion
5.	Present Owner: Delphine M. Capurro et al. Address: 460 Columbus Ave.
	City San Francisco Zip 94133 Ownership is: Public Private x
6.	Present Use: residences above bank Original use: residences above 2 shops

#### **DESCRIPTION**

- 7a. Architectural style: vernacular Classic
- 7b. Briefly describe the present *physical description* of the site or structure and describe any major alterations from its original condition:

On this 3-story frame the facade is at a diagonal to the other 3 walls. Three rounded bays, placed symmetrically, adorn the facade with numerous minor cornices and string moldings. The architect made free use of large-scaled ornaments at the top cornice and fascia, creating below-bracket circles like huge teething rings, and keystones like giant musical accent marks. Yet the bay-following cornice itself retains the weight of the major importance. The ground-level store is an unsympathetic alteration, with a building-wide marquee that extends over much of the sidewalk.



4.0	Condition: ExcellentGood _X Fair Deteriorate	Carre Al-Charles Fello Selve Selve Selve
		ted No longer in existence
14.	Alterations: storefront; windows	
. J.	Surroundings: (Check more than one if necessary) Open land Residential Commercial Other: _	
16.	Threats to site: None knownPrivate development Public Works project Other:	
17.	Is the structure: On its original site? X Moved?	Unknown?
18.	Related features:none	
SIGN 19.	NIFICANCE  Briefly state historical and/or architectural importance (include	de dates, events, and persons associated with the site.)
	In spite of the unfortunate shopfr has so fine and unusual a cornice, floors, that it merits a place with intact storefront-and-apartment but on vernacular Classic. Like 444-44 has belonged to the Capurro family back to the 1880s with produce, has Buon Gusto Sausage factory, now are was located in this building for or It has also held Imperato Salvators shoemaker, 1909; L.J. Cicornio bake Cafe, 1944.	th this blockfront of largely aildings, all original variations 454 Columbus next door, it always whose San Francisco ties go ardware and Ghirardelli occupations cound the corner at 535 Green St., over a dozen years (1925-1937). The fruits, 1909; Thomas Darone
		Locational sketch map (draw and label site and
20.	Main theme of the historic resource: (If more than one is checked, number in order of importance.)  Architecture Arts & Leisure  Economic/Industrial Exploration/Settlement  Government Military  Religion Social/Education	surrounding streets, roads, and prominent landmarks):  NORTH  GREEN
21.	Sources (List books, documents, surveys, personal interviews and their dates).  San Francisco Directory, various years.  San Francisco Assessor's records.	STO STORY
22.	Date form prepared June 1982  By (name) Anne Bloomfield  Organization No. Beach Hist'l Project  Address: 2229 Webster St.  City San Francisco Zip 94115  Phone: (415) 922-1063	COLUMBUS PUE.

## HISTORIC RESOURCES INVENTORY


	Ser. No.		
HABS HAER UTM: 19/552180	NR 4	SHL	Loc_X
UTM: 19/552180	/4183535 <sub>B</sub>		
C	D _		

DENTIF	Common name: 470 Columbus Avenue
2.	Historic name: Buon Gusto Market
3.	Street or rural address: 470-490 Columbus Avenue
	City San Francisco zip 94133 County San Francisco
4.	Parcel number: 131/18 & portion of 19
5.	18: Jos.A. & Linda Capurro et al.  Present Owner: 19: Delphine M. Capurro et al. Address: 470 Columbus
	City San Francisco Zip 941330wnership is: Public Private x
6	Promot How offices shows we can't Original way Offices shows market

#### DESCRIPTION

- 7a. Architectural style: streamlined Moderne
- 7b. Briefly describe the present *physical description* of the site or structure and describe any major alterations from its original condition:

This 2-story, 32-foot-high concrete-&-wood-posts building rounds the acute-angled corner where Columbus Avenue meets Green Street. The 2nd floor is an uninterrupted strip of windows between 2 almost equally high strips of buff-colored, glazed terra cotta. The lintel is a contrasting round molding, and the cornice a contrasting 3-fold wave motif. The entrance to the second-floor offices, at the south end of the facade, is an exceptionally fine example of Art Moderne in peach-colored, high-gloss terra cotta, with streamlined moldings, round transom light, brass fittings and Moderne graphics. The ground floor, empty now but always previously a market, has been altered but is capable of reconstruction, not having lost its essential lines.



Construction date:	
Estimated	_ FactualX
Architect <u>Mart</u>	in Rist
Builder	<u> </u>
an ginoon.	117 /
engineer:	W. Adrian
Approx. property	W. Adrian size (in feet) Depth 80-14

١.	Alterations: store front					
	Surroundings: (Check more than one if necessary) Open land Residential Industrial Commercial Other: _	Scatter	ed buildings	Den	sely built-up	<u>x</u>
	Threats to site: None knownPrivate development Public Works project Other:			ism	-	
	Is the structure: On its original site? X Moved?	Unk	nown?			
	Related features:none					
	Briefly state historical and/or architectural importance (include This building has one of the fines.) With its rounded facade it enhances intersect. It is still owned by the also owns most of the buildings in Little is known of Martin J. Rist, as an architect all through the Grepractising about 1920. Wilhelm Add The ground floor was originally occording to the state of the ground floor was originally occording to the state of the ground floor was originally occording to the state of the state	t Art M s an im he orig this b except eat Dep rian wa cupied	oderne portant inal ov lock of that h ression s the s by the	doorwater corner's Column te mans tructum Buon (	ays in er wher family abus Avaged to probablaral en	the ci e 3 st , which enue. exist y began gineer arket
	and Delicatessen. Fred Casissa, in Gusto Sausage Factory in the 1920s Columbus, since then and currently but-one. About 20 years ago the stillage Market, which vacated the statement of the stat	and 19 at 535 tore na	30s nez Green me.char	t door Stree	r at 45 t, next o Itali	8 door-
	Gusto Sausage Factory in the 1920s Columbus, since then and currently but-one. About 20 years ago the second	and 19 at 535 tore na space a	30s neo Green me char bout a	Stree ged to year a	r at 45 t, next o Itali ago.	8 door- an
	Gusto Sausage Factory in the 1920s Columbus, since then and currently but-one. About 20 years ago the sillage Market, which vacated the sillage Market, which was a sillage Ma	and 19 at 535 tore na space a	30s neo Green me char bout a	Stree ged to year a	r at 45 t, next o Itali ago.	8 door- an
).	Gusto Sausage Factory in the 1920s Columbus, since then and currently but-one. About 20 years ago the sillage Market, which vacated the sillage Market, which was also sillage Market, which vacated the sillage Market, which was also sillage Market, w	and 19 at 535 tore na space a	Green me char bout a  sketch map g streets, ro	Stree ged to year a	r at 45 t, next o Itali ago.	door- an
).	Gusto Sausage Factory in the 1920s Columbus, since then and currently but-one. About 20 years ago the since the service of the historic resource: (If more than one is checked, number in order of importance.)  Architecture 1 Arts & Leisure Economic/Industrial 2 Exploration/Settlement Government Military Religion Social/Education Sources (List books, documents, surveys, personal interviews and their dates).  Building Permit Application #16662, filed 5 Feb. 1936. San Francisco Directory, various. photo, "Buon Gusto Sausage Factory	and 19 at 535 tore na space a	Green me char bout a  sketch map g streets, ro	Stree ged to year a	r at 45 t, next o Itali ago.	door- an
	Gusto Sausage Factory in the 1920s Columbus, since then and currently but-one. About 20 years ago the since the service of the historic resource: (If more than one is checked, number in order of importance.) Architecture 1 Arts & Leisure Economic/Industrial 2 Exploration/Settlement Government Military Religion Social/Education Sources (List books, documents, surveys, personal interviews and their dates). Building Permit Application #16662, filed 5 Feb. 1936. San Francisco Directory, various.	and 19 at 535 tore na space a	30s neo Green me char bout a	Stree ged to year a	r at 45 t, next o Itali ago.  Habel site an rominent lan	door- an

## HISTORIC RESOURCES INVENTORY

	Ser. No		
HABS HAER UTM.10/551900/41	83690 B	SHL	Loc
C	D _		

	FICATION 721 Fil	.bert			
2.	Historic name: Hildebrand S	tables			
3.	Street or rural address: 721 Fill	ert Street	t		
	City San Francisco, CA	Zip	94133	_County_Sa:	n Francisco
4.	Parcel number:101/31				
5.	Present Owner:Crown Buildi	ng Mainter	nance Co.	Address:7	21 Filbert
	City San Francisco, CA	Zip <u>941</u> 3	33_Ownership	is: Public	Private X
6.	Present Use: garage: indus	trial or Or	riginal use: <u>S</u>	table & s	tores

#### DESCRIPTION

- 7a. Architectural style: Mission Revival
- 7b. Briefly describe the present *physical description* of the site or structure and describe any major alterations from its original condition:

This 2-story-&-basement garage is a brick structure with clinker brick facade. Three elliptical arches cover three automobile-sized entrances, but the two outer ones originally were stores. Windows with factory sash are between the arches and in one transom. A curved parapet above clay tile rooflets sets the Mission Revival atmosphere. The upper window sills have been significantly lowered and dark metal sash inserted, but the job is sympathetically done. A string course completes the ornamentation, in contrasting red brick like the four-course arch voussoirs.



- 8. Construction date: 1906
  Estimated X Factual

  9. Architect M.J. Lyon

  10. Builder R.W. Moller

  11. Approx. property size (in feet)
  Frontage 80 Depth 138
  or approx. acreage
- 12. Date(s) of enclosed photograph(s) 1982

13.	Condition: ExcellentGood _X Fair Deteriorate	ed No longer in existence
14.	Alterations:sandblasted; upper window	s; conversion from stable to garage
15.	Surroundings: (Check more than one if necessary) Open land Residential X Industrial Commercial X Other:	
16.	Threats to site: None known Private development Public Works project Other:	
17.	Is the structure: On its original site? X Moved?	Unknown?
18.	Related features:none	
SIGN 19.	NIFICANCE  Briefly state historical and/or architectural importance (include	e dates, events, and persons associated with the site.)
	tirely of clinker brick, and the site (corner of Powell & Vallejo brick garage in the city, worth thing like the original color fr covered it. The architect M.J. and its conversion from stable t Madison and Marshall Schools, th corner of Van Ness and Pacific, in Splendid Survivors. His clie boss Abe Ruef, who had bought th	in North Beach has a facade en- other is on a much less visible ). This may be the only clinker even sand-blasting to restore some- om the bright paints that once Lyon did both the original building o garage in 1924. He designed also e office structure at the northwest and a couple of buildings listed nt here was the notorious political e land together with the adjacent chodox Church. Later he was to have Washington Square Theater, now subject building was long called  Locational sketch map (draw and label site and
20.	Main theme of the historic resource: (If more than one is checked, number in order of importance.)  Architecture 1 Arts & Leisure  Economic/Industrial 2 Exploration/Settlement  Government Military  Religion Social/Education	surrounding streets, roads, and prominent landmarks):  NORTH  FILBERT ST
EB	Sources (List books, documents, surveys, personal interviews and their dates).  dwards Abstracts: 20 Oct. 1906.  ldg. Perm.Applic. 124076, 7706559.  umina, Italians of S.F.: 65.	FILBERT ST COUNTRY
22.	Date form prepared June 1982  By (name) Anne Bloomfield  Organization No. Beach Hist'l Project  Address: 2229 Webster St.  City San Francisco, CA Zip 94115	Y//A
2	Phone:	

## HISTORIC RESOURCES INVENTORY

	Ser. No. —		
HABS HAER UTM: 10/551665	NR 4	SHL	_ Loc
UTM: 10/551665	/4184070 <sub>B</sub>		
C	D .		

IDENTIF 1.	Common name: A. Friscia Sea Foods
2.	Historic name:unknown
3.	Street or rural address: 555 Francisco St.
	City San Francisco, CA Zip 94133 County San Francisco
4.	Parcel number:51/20
5.	Present Owner:Carl FrisciaAddress:555 Francisco
	City San Francisco, CA Zip 94133 Ownership is: Public Private x
6.	Present Use: fish wholesaler Original use: unknown

#### DESCRIPTION

2-574 Per 2-70

7a. Architectural style: industrial/Art Deco

7b. Briefly describe the present *physical description* of the site or structure and describe any major alterations from its original condition:

This is a rectangular, 1-story-&-mezzanine, symple, symmetrical concrete industrial building. It is faced with stucco and decorated with mottled green glazed tiles outling gabled parapet, building edges and all windows: shop, transom and mezzanine. Below shop windows the base is outlined by additional green tiles around a center of pale gold tiles with zigzag top. If the 1929 Sanborn map indication of auto repairing on the site refers to this building, there may have been some alteration, as the style, condition and probable age of the base tiles indicate no facade provision for auto entrance since at least the mid-30s. However cars may have entered from Water Street at the rear of the building, in which case there would have been no facade alterations.



8.	Construction date:	1928	
	Estimated	Factual X	_

Q	Architect	Paul	F.	Demartini

10	Ruilder	в.	Milano

11.	Approx. property size (in feet) Frontage 46 Depth 55
	or approx. acreage

12.	Date(s) of	enclosed photograph(s) 1982

1/	Alterations: <u>probably none</u>	
14.	Afterations.	
15.	Surroundings: (Check more than one if necessary) Open land Residential Commercial Other:	
16.	Threats to site: None known Private development Z  Public Works project Other:	
17.	Is the structure: On its original site? X Moved?	Unknown?
18.	Related features:property next door (57)	o) is also Friscia
SIG	NIFICANCE	
19.		tes, events, and persons associated with the site.)
fi du or An Fr	building more common south of Marketshermen, Anton Friscia was a fish who aring World War II after the U.S. Secretiginal restrictions against alien fish ton's son Vincent Friscia servied in riscia company continues an important	et Street. From a family of lesaler who came to this site etary of the Navy had lifted hinermen using the waterfront. the U.S. Navy at the time. The component of the city's seafood
Fr of a	resha Fisha" shuttling between the what I Justice and 555 Francisco. Historica I close economic and social community I the most profitable industries of Cal	rves, the branch near the Hall ally the Italian fishermen, struggled to develop one
Fr of a	resha Fisha" shuttling between the what Justice and 555 Francisco. Historica close economic and social community the most profitable industries of Cal	rves, the branch near the Hall ally the Italian fishermen, struggled to develop one lifornia." (Gumina: 97.)
Fr of of	resha Fisha" shuttling between the what Justice and 555 Francisco. Historica close economic and social community the most profitable industries of Cal	rves, the branch near the Hall ally the Italian fishermen, struggled to develop one lifornia." (Gumina: 97.)
Fr of a of	resha Fisha" shuttling between the what Justice and 555 Francisco. Historica close economic and social community the most profitable industries of Cal	rves, the branch near the Hall ally the Italian fishermen, struggled to develop one lifornia." (Gumina: 97.)  ocational sketch map (draw and label site and prominent landmarks):
Fr of of	resha Fisha" shuttling between the what Justice and 555 Francisco. Historica close economic and social community the most profitable industries of Cat  Main theme of the historic resource: (If more than one is checked, number in order of importance.) Architecture Arts & Leisure Economic/Industrial Exploration/Settlement	rves, the branch near the Hall ally the Italian fishermen, struggled to develop one lifornia." (Gumina: 97.)  ocational sketch map (draw and label site and urrounding streets, roads, and prominent landmarks):
Fr of a of	resha Fisha" shuttling between the what Justice and 555 Francisco. Historica close economic and social community the most profitable industries of Ca.  Main theme of the historic resource: (If more than one is checked, number in order of importance.)  Architecture Arts & Leisure Economic/Industrial 1 Exploration/Settlement Government Military	rves, the branch near the Hall ally the Italian fishermen, struggled to develop one lifornia." (Gumina: 97.)  ocational sketch map (draw and label site and arrounding streets, roads, and prominent landmarks):
Fr of a of	resha Fisha" shuttling between the what Justice and 555 Francisco. Historica close economic and social community the most profitable industries of Cat  Main theme of the historic resource: (If more than one is checked, number in order of importance.) Architecture Arts & Leisure Economic/Industrial Exploration/Settlement	rves, the branch near the Hall ally the Italian fishermen, struggled to develop one lifornia." (Gumina: 97.)  ocational sketch map (draw and label site and arrounding streets, roads, and prominent landmarks):
Fr f "a of	Main theme of the historic resource: (If more than one is checked, number in order of importance.)  Architecture Arts & Leisure Economic/Industrial Exploration/Settlement Government Military Religion Social/Education 2	rves, the branch near the Hall ally the Italian fishermen, struggled to develop one lifornia." (Gumina: 97.)  ocational sketch map (draw and label site and arrounding streets, roads, and prominent landmarks):
Fr f 'a of '20.	Main theme of the historic resource: (If more than one is checked, number in order of importance.)  Architecture Arts & Leisure Economic/Industrial Exploration/Settlement Government Military Religion Social/Education Sources (List books, documents, surveys, personal interviews and their dates).  Building Permit Application #121828	rves, the branch near the Hall ally the Italian fishermen, struggled to develop one lifornia." (Gumina: 97.)  ocational sketch map (draw and label site and arrounding streets, roads, and prominent landmarks):
Tr f 'a of 20.	Main theme of the historic resource: (If more than one is checked, number in order of importance.)  Architecture Arts & Leisure Economic/Industrial Exploration/Settlement Government Military Religion Social/Education Sources (List books, documents, surveys, personal interviews and their dates).  Building Permit Application #121828 Gumina, Italians of SF: 79-97.	rves, the branch near the Hall ally the Italian fishermen, struggled to develop one lifornia." (Gumina: 97.)  ocational sketch map (draw and label site and arrounding streets, roads, and prominent landmarks):
Transfer of 20.	Main theme of the historic resource: (If more than one is checked, number in order of importance.)  Architecture Arts & Leisure Economic/Industrial Exploration/Settlement Government Military Religion Social/Education Sources (List books, documents, surveys, personal interviews and their dates).  Building Permit Application #121828	rves, the branch near the Hall ally the Italian fishermen, struggled to develop one lifornia." (Gumina: 97.)  ocational sketch map (draw and label site and arrounding streets, roads, and prominent landmarks):  NORTH
France of 20.	Main theme of the historic resource: (If more than one is checked, number in order of importance.)  Architecture Arts & Leisure Economic/Industrial Exploration/Settlement Government Military Religion Social/Education 2  Sources (List books, documents, surveys, personal interviews and their dates).  Building Permit Application #121828 Gumina, Italians of SF: 79-97.  Ean Francisco Directory, various.	rves, the branch near the Hall ally the Italian fishermen, struggled to develop one lifornia." (Gumina: 97.)  ocational sketch map (draw and label site and arrounding streets, roads, and prominent landmarks):  NORTH  TER
Fr ff a of	Main theme of the historic resource: (If more than one is checked, number in order of importance.)  Architecture Arts & Leisure Economic/Industrial _1 Exploration/Settlement Government Military Religion Social/Education _2  Sources (List books, documents, surveys, personal interviews and their dates).  Building Permit Application #121828 Gumina, Italians of SF: 79-97. San Francisco Directory, various.  Date form prepared June _ 1982 By (name) Anne _ Bloomfield Organization No Beach Hist'l Project Address: 2229 Webster St.	rves, the branch near the Hall ally the Italian fishermen, struggled to develop one lifornia." (Gumina: 97.)  ocational sketch map (draw and label site and arrounding streets, roads, and prominent landmarks):  NORTH
Fr ff a of control of	Main theme of the historic resource: (If more than one is checked, number in order of importance.)  Architecture Arts & Leisure Economic/Industrial Exploration/Settlement Government Military Religion Social/Education 2  Sources (List books, documents, surveys, personal interviews and their dates).  Building Permit Application #121828 Gumina, Italians of SF: 79-97.  Ean Francisco Directory, various.	rves, the branch near the Hall ally the Italian fishermen, struggled to develop one lifornia." (Gumina: 97.)  ocational sketch map (draw and label site and arrounding streets, roads, and prominent landmarks):  NORTH  TER
Fr ff a of control of	Main theme of the historic resource: (If more than one is checked, number in order of importance.)  Architecture Arts & Leisure Economic/Industrial Exploration/Settlement Government Military Religion Social/Education Social/Education Sources (List books, documents, surveys, personal interviews and their dates).  Building Permit Application #121828 Sumina, Italians of SF: 79-97. San Francisco Directory, various.  Date form prepared June 1982	rves, the branch near the Hall ally the Italian fishermen, struggled to develop one lifornia." (Gumina: 97.)  ocational sketch map (draw and label site and arrounding streets, roads, and prominent landmarks):  NORTH  TER
Fr ff a of control of	Main theme of the historic resource: (If more than one is checked, number in order of importance.)  Architecture Arts & Leisure Economic/Industrial Exploration/Settlement Government Military Religion Social/Education Social/Education Sources (List books, documents, surveys, personal interviews and their dates).  Building Permit Application #121828 Sumina, Italians of SF: 79-97. San Francisco Directory, various.  Date form prepared June 1982	rves, the branch near the Hall ally the Italian fishermen, struggled to develop one lifornia." (Gumina: 97.)  ocational sketch map (draw and label site and arrounding streets, roads, and prominent landmarks):  NORTH  TER

## HISTORIC RESOURCES INVENTORY

		Ser. No		
HABS	HAER		SHL	Loc X
	Α	В		
UTM:	C10/552030	/41835Ao		

IDEI	NTIE	TION

1	Common name:	Fugazi	Hall
	Committee manne.		-AA-HALASAN

- 2. Historic name: Casa Coloniale Italiana (Italian Settlement House)
- 3. Street or rural address: 678 Green Street

City San Francisco Zip 94133 County San Francisco

- 4. Parcel number: Lot 10 of Block 117
- 5. Present Owner: Italian Welfare Agency, trustee Address: 678 Green Street

City San Francisco Zip 94133 Ownership is: Public Private X

theater, Museo Italo theater, offices & meeting rooms

Proved the American Organization


6. Present Use: Americano, Italian Wel- Original use: for Italian-American organization fare Agency, meeting rooms,

DESCRIPTION custodian's apartment

7a. Architectural style: Italian baroque revival

7b. Briefly describe the present *physical description* of the site or structure and describe any major alterations from its original condition:

Casa Coloniale Italiana is a 3-story & basement brick & steel frame building of rectangular plan. A slightly projecting central pavilion features a recessed portico at ground level, corbelled balcony at the 2nd floor, giant pilasters at 2nd & 3rd, and a roofline balustrade with vases & a central pediment over a fluted recess sheltering a bust of the bearded donor, John F. Fugazi. There are 5 openings per floor, ordered symmetrically and vertically; windows are hinged casements. The the first floor are faced with stucco. basement and painted. Yellow brick faces the side panels & forms part of the cornice. The central pavilion, 2 swag-decorated friezes, window surrounds & parapet ornaments are all terra cotta. The 2nd floor balustrade and perhaps part of the cornice are pressed metal; fine wrought iron work provides entry lamps and fencing. In 1951 the interiors of upper floors & basement were much remodeled, including installation of an elevator. The main floor theater, on the other hand, seems unaltered. The facade is Unchanged except for deterioration



- 8. Construction date: Estimated Factual 1912
- 9. Architect Italo Zanolini
- 10. Builder Thomas Elam & Son
- 11. Approx. property size (in feet)
  Frontage 43 Depth 137.5
  or approx. acreage
- 12. Date(s) of enclosed photograph(s)

  1981

13.	Condition: ExcellentGood _X Fair Deteriorated No longer in existence
14.	Alterations: none on exterior
15.	Surroundings: (Check more than one if necessary) Open land Scattered buildings Densely built-up Residential Industrial Commercial Other:
16.	Threats to site: None known Private development Zoning _x Vandalism  Public Works project Other:
17.	Is the structure: On its original site? X Moved? Unknown?
18.	Related features: none
19. Ca It tu fr co St	Briefly state historical and/or architectural importance (include dates, events, and persons associated with the site.) as a Coloniale Italiana was built by John F. Fugazi (1838-1916) as the talian community center. He donated the handsome and substantial structure to the Italian community as a trust for cultural, philanthropic and raternal purposes. These uses for the Casa began in Fugazi's time and on tinue today, though at the moment much of the building is leased to seve Silva Productions for "Beach Blanket Babylon," producing income to selp maintain the building.
co ho co li )p ci th th Cl Su wa 20.	asa Colonials Italiana must be one of California's oldest buildings in ontinuous use as a community center for a single ethnic group. It has bused the Italian Welfare Agency most of the time since that group's incrporation in 1916. It has played host to an Italian school, an Italian brary, concerts of Italian music, and chamber performances of Italian beras like "The Barber of Seville." It has been rented to the San Frances of Opera for rehearsals. It has sheltered the Italian Cemetery office the Italian Workingmen's Aid Society, the Italian Catholic Federation and the Italian Benevolent Society. It used to be home of the Italian Family the Working with dancing after—that the Continuation Page.  Main theme of the historic resource: (If more than one is checked, number in order of importance.)  Architecture 2 Arts & Leisure 3  Economic/Industrial Exploration/Settlement
	Economic/IndustrialExploration/Settlement  Government Military  Religion Social/Education  Sources (List books, documents, surveys, personal interviews
21.	Sources (List books, documents, surveys, personal interviews and their dates).  See continuation page.
22.	Date form prepared 21 Feb. 1982  By (name) Anne Bloomfield  Organization North Beach Hist'l Project  Address: 2229 Webster Street  City San Francisco Zip 94115  Phone: (415) 922-1063  GREEN ST.

HISTORIC RESOURCES INVENTORY \*\* CONTINUATION SHEET

Casa Coloniale Italiana, 678 Green Street, San Francisco 94133

ITEM 19. It was rented out to Italian-Americans for their dances and wedding parties. Today it gives mail services and meeting rooms to the Associazione Luccesi nel Mondo, the Megara Augusta Society, the Columbus Civic Club and the North Beach Historical Project. It houses the Museo Italo-Americano, which specializes in Italian and Italian-American artists, collecting works and information, mounting changing exhibits and sponsoring educational programs. Also in the Casa today is the Italian Welfare Agency, a professional social work agency which originally helped immigrants and now specializes in serving Italian-speaking seniors.

The donor of the building, John F. Fugazi, was born in Milan province in 1833 and came to this country in 1855. About 1870 he founded a travel agency, now split into Fugazi-Dana Giusti Travel, Inc. and James Fugazi, Bulotti & Co., which originally specialized in transportation to and from Italy and France. Through forwarding money to people's relatives in Italy, and keeping a safe for money, Fugazi gradually moved into banking, opening the Italian colony's first full-fledged bank, the Banca Colomba, in 1893. This was the very conservative institution from whose board A.P. Giannini resigned in order to found the Bank of America. Fugazi resigned in 1905 and in Nov. 1906 founded yet another, the Banca Popolare Operaia Italiana (Italian Workers Bank). Both of Fugazi's banks were eventually merged into Bank of America, the Colombo in 1923 and the Popolare in 1930.

Since the original trust contained no provision for maintenance, other than what rentals might bring, in recent years the difference has been made up from a trust donated by Frank Marini (1862-1952), another Italian community benefactor. His money came from real estate and from his mortuary now called Valente-Marini-Perata & Co. Born in San Francisco's Bay View district, Marini and his sisters donated some \$500,000 to various Italian community charities, including Sts. Peter & Paul Church and the gymn at St. Francis Church. In 1951 he established a trust to support the Italian Welfare Agency, which had not yet recovered the Community Chest support it lost to the emotions of World War II. With the Marini trust income, the Agency embarked on an ambitious interior remodeling in 1951 and has since then acted as the Casa's trustee on behalf of all the Italian people of San Francisco.

ITEM 20. SOURCES.

Bagnatori, Lisa, interview 16 Oct. 1981.

The Bay of San Francisco, Chicago, 1892, Lewis Publishing Co. II: 54.

Building Permit Applications #129862, filed 5 June 1951; and #138246, filed 22 June 1951 (architect Edmund de Martini).

Edwards Abstracts of Records, S.F., 10 April 1912; 10 Sept. 1912.

Fugazi obituary, unidentified newspaper clipping, hand-dated 5 June 1916.

Gumina, Deanna Paoli, The Italians of San Francisco, New York, 1978, Center for Migration Studies: 27, 55, 141, 145, 151, 153, 155.

Montesano, Philip & Sandra, California Italian-American Historical Calendar, 1980.

Scherini, R.D., The Italian Community of San Francisco, NY 1930, Arno Press, 104-110. 133-137, 168-174, 245-246.

#### HISTORIC RESOURCES INVENTORY

	Ser. No		
HABS HAER_	NR _4	SHL	Loc_X
UTM:104/551925	/4183495B		
	D		

Zip \_\_\_\_Ownership is: Public \_\_\_\_\_ Private \_\_\_\_

DENTIF	Common name:	745-751 Green			
2.	Historic name: _	unknown			
3.	Street or rural ac	ddress: <u>745-751</u> Gre	en Street		
	City San	Francisco.CA	z <sub>ip</sub> _94133	County	San Francisco
4.	Parcel number:	129/30			
5.	Present Owner:	Joseph Deluca		Address:_	

DESCRIPTION

City

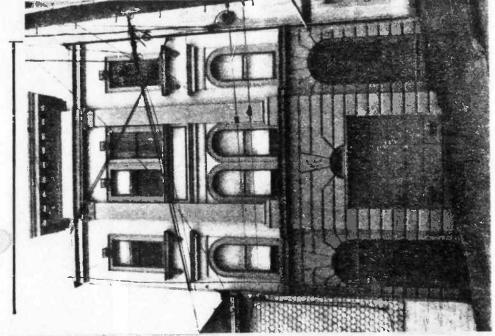
7a. Architectural style: Beaux Arts

6. Present Use: 2 flats

7b. Briefly describe the present *physical description* of the site or structure and describe any major alterations from its original condition:

This two-story-and-high-basement frame is a rectangular building containing two flats and a pass-through to a separate rear structure, which contains two more flats and is numbered 749-751. A rigidly symmetrical building in spite of the steeply sloping site, the front building's center pavilion stands out a few inches marked by smooth giant pilasters and a false front with heavy consoled cornice rising well above the very simple cornice of the two side sections. All windows are double-hung. Those on the first floor are round-headed, those above rectangular with keystone consoles. Window entablatures lie between the floors. The basement is heavily rusticated, the indentations turning into voussoirs over the three arches. The garage door is new but conforms to the symmetry.

\_\_\_Original use: \_\_<u>Same</u>



8.	Construction date: 1908
	Estimated Factual
9.	Architect <u>unknown</u>
10.	Builder unknown
11.	Approx. property size (in feet)
	Frontage 22 Depth 138
	or approx. acreage

12. Date(s) of enclosed photograph(s) 1982

DPR 523 (Rev. 4/79)

	Condition: ExcellentGood _X Fair Deteriorated No longer in existence
14.	Alterations: garage door
، 5.	Surroundings: (Check more than one if necessary) Open land Scattered buildings Densely built-upX ResidentialX Industrial Commercial Other:
16.	Threats to site: None knownPrivate development Zoning Vandalism Public Works project Other:
17.	Is the structure: On its original site? X Moved? Unknown?
18.	Related features: rear building, not visible from street
SIGN 19.	NIFICANCE  Briefly state historical and/or architectural importance (include dates, events, and persons associated with the site.)
	This building closes the vista of August Alley. From the alley it seems a monumental structure of major importance, for one doesn't perceive that it's only 22 feet wide. The design is a triumph of creating a monumental feeling in a very small space. it is also the truest Beaux Arts design in North Beach.
	Locational sketch map (draw and label site and surrounding streets, roads, and prominent landmarks):
20.	Main theme of the historic resource: (If more than one is checked, number in order of importance.)  Architecture Arts & Leisure  Economic/Industrial Exploration/Settlement
	Government Military Religion Social/Education
21.	The state of the s
	Sources (List books, documents, surveys, personal interviews and their dates).  San Francisco Assessor's records
	San Francisco Assessor's records
	Date form prepared June 1982  By (name) Anne Bloomfield  GREEN ST.
22.	Organization No. Beach Hist'l Project Address: 2229 Webster St.
	City San Francisco, CA Zip 94115 Phone: (415) 922-1063
-	I B I

## HISTORIC RESOURCES INVENTORY

		Ser. No		
HABS_	HAER	NR 3 00/4183200	SHL	Loc_X
O I MI	C	D _		

IDENTII 1.	Common name: Columbus Tower
2.	Historic name:Sentinel Building
3.	Street or rural address: 916 Kearny Street
	City San Francisco Zip 94133 County San Francisco
4.	Parcel number:176/13
5.	Present Owner: Francis Ford Coppola Address: 916 Kearny St.
	City San Francisco Zip 94133 Ownership is: Public Private X
6	Procent Use: Offices restaurant. Original use: Offices, probably store

## DESCRIPTION

- 7a. Architectural style: vernacular Classic flatiron
- 7b. Briefly describe the present *physical description* of the site or structure and describe any major alterations from its original condition:

This is a steel-frame, 7-story-&-attic structure with a cupola over a 2/3-round bay at the acute angle of Columbus Ave. and Kearny. It is faced with white glazed brick, "copper"-painted bays, and bands of ceramic tiles with Gothic motifs. The ground floor has been entirely refaced. The building dominates all vistas along Columbus Avenue.



	Estimated FactualX	
9.	Architect <u>Salfield &amp; Kohlberg</u>	
10.	Builder	e L
11.	Approx. property size (in feet) Frontage 71 Depth 0 to or approx. acreage	_30

Construction date: 1906-1907

13.	Condition: ExcellentGood _X Fair Deteriorated	No longer in existence	
14.	Alterations: ground floor		
15.	Surroundings: (Check more than one if necessary) Open land Residential Industrial Commercial Other:		loor
16.	Threats to site: None known X Private development Public Works project Other:	Zoning Vandalism	
17.	Is the structure: On its original site? X Moved?	Unknown?	
18.	Related features:none		_
	INIFICANCE Briefly state historical and/or architectural importance (include da	ates, events, and persons associated with the site.)	
	in 1907. This is the most outstanding architectural practice of Salfield & in both the California Architect & Bu Engineer. They were known for good a buildings and the pre-fire Rosenthal owners and occupants of this building political boss imprisoned as a result In the 1930s and 1940s it became an a writers colony centered in the late Mill.	Kohlberg, whose work was illust ailding News and Architect & residences, medium-sized busines Building. One of the original was Abe Ruef, San Francisco t of the 1907 graft prosecutions adjunct of the Bohemian artists fontgomery Block and on Telegrap	crated
	s	Locational sketch map (draw and label site and surrounding streets, roads, and prominent landmarks):	
20.	Main theme of the historic resource: (If more than one is checked, number in order of importance.)	NORTH	_
	Architecture 1 Arts & Leisure 3  Economic/Industrial 2 Exploration/Settlement Government Military Social/Education	So The	
	Sources (List books, documents, surveys, personal interviews and their dates).  S.F. Landmarks Case Report, 1969.  Kirker, California's Architectural  Frontier, 1973: 107, 116, 209, 214  Architect & Engineer 11-1906: 80;  8-1906: 73; 5-1908: 91; 11-1908:	COLUMBUS ANK.	
22.	Date form prepared June 1982 62  By (name) Anne Bloomfield  OrganizationNo. Beach Historical Proj.  Address: 2229 Webster St.  City San Francisco, CA Zip 94115  Phone: (415) 922-1063	\circ	
		JACKSON ST.	1 :-

н	П	C	T	0	R	1	~	R	ES <sub>O</sub>	1	R	CES	1	N	V	FA	IT	OB	V
п	Н	D		v	п	ĸ.	C	п	LJU	··	п	O E O	, ,	1.0	v	-11		Un	


		Ser. No. ——		
HABS	HAER	NR 7 4183770B	SHL	Loc X
UTM: 104	/ <u>55 810/</u>	4183770B		
С		D _		

DENTIF 1.	Common name: 1934-1938 Mason
2.	Historic name:
3.	Street or rural address: 1934-1938 Mason Street
	City San Francisco, CA Zip 94133 County San Francisco
4.	Parcel number:90/17
5.	Present Owner: Howard & Edmund Jow Address: 438 - 29th Ave
	City San Francisco, CA Zip 94121 Ownership is: Public Private X
6.	Present Use:3 flatsOriginal use:3 flats

## DESCRIPTION

- 7a. Architectural style: vernacular Classic
- 7b. Briefly describe the present *physical description* of the site or structure and describe any major alterations from its original condition:

This 3-story-&-basement frame has an extraordinary radiating arch as the entry. In outline the entry is a round-headed arch resting on round columns, the whole fit into a square section of the facade. Both arch and columns are decorated with exaggerated banding that gives almost a sunburst effect. Otherwise the building has two round bays with colonnettes between the windows and many moldings; a novelty cornice that follows the lines of bays and base facade; a recessed vestibule with doors to the three flats; and a hill-compensating basement faced with concrete imitating rustic-cut stone. The wood siding is narrow clapboards beside the bays and alternating wide and medium-width rustic below them.



8.	Construction date: 1907 Estimated Factual
9.	Architect unknown
10.	Builder unknown
11.	Approx. property size (in feet) Frontage 25 Depth 58 or approx. acreage
12.	Date(s) of enclosed photograph(s)

1982

14. Atterations: Sand textured paint  15. Surroundings: (Check more than one if necessary)	13.	Condition: ExcellentGood Fair Deteriorat	ed No longer in existence
Residential X Industrial Commercial Other:    Public Works project Other:	14.	Alterations: sand textured paint	
Public Works project Other:  17. Is the structure: On its original site? X Moved? Unknown?  18. Related features: none  SIGNIFICANCE  19. Briefly state historical and/or architectural importance (include dates, events, and persons associated with the site.)  This building is significant for its architecture. The entrance is stunning and probably unique in San Francisco; even without the entrance, the building is a fine example of the vernacular Classiframe flats buildings with bays that were constructed all over the part of San Francisco burned in 1906, and especially in North Beach. A fine vista down Valparaiso from Taylor St. shows this building in the middle distance and Coit Tower on the horizon.  20. Main theme of the historic resource: (If more than one is checked, number in order of importance.)  Architecture 1 Arts & Leisure Economic/Industrial Exploration/Settlement Government Military  Religion Social/Education 60 Social/Education 70 Social/E	15.		
SIGNIFICANCE  19. Briefly state historical and/or architectural importance (include dates, events, and persons associated with the site.)  This building is significant for its architecture. The entrance is stunning and probably unique in San Francisco; even without th entrance, the building is a fine example of the vernacular Classi frame flats buildings with bays that were constructed all over the part of San Francisco burned in 1906, and especially in North Beach. A fine vista down Valparaiso from Taylor St. shows this building in the middle distance and Coit Tower on the horizon.  20. Main theme of the historic resource: (If more than one is checked, number in order of importance.) Architecture 1 Arts & Leisure Economic/Industrial Exploration/Settlement Government Military Religion Social/Education Religion Social/Education Religion Social/Education Religion No. Reach Hist'l Project Address: 2229 Webster St. City San Francisco. CA Zip 94115 Phone: (415) 922-1063	16.		
SIGNIFICANCE  19. Briefly state historical and/or architectural importance (include dates, events, and persons associated with the site.)  This building is significant for its architecture. The entrance is stunning and probably unique in San Francisco; even without th entrance, the building is a fine example of the vernacular Classi frame flate buildings with bays that were constructed all over the part of San Francisco burned in 1906, and especially in North Beach. A fine vista down Valparaiso from Taylor St. shows this building in the middle distance and Coit Tower on the horizon.  20. Main theme of the historic resource: (If more than one is checked, number in order of importance.)  Architecture 1 Arts & Leisure Economic/Industrial Exploration/Settlement Government Military Religion Social/Education Social/Education Social/Education Social/Education Interviews and their dates).  San Francisco Assessor's records  21. Sources (List books, documents, surveys, personal interviews and their dates).  San Francisco Assessor's records  22. Date form prepared June 1982  By (name) Anne Bloomfield Organization, No. Reach Hist'l Project Address: 2229 Webster St.  City San Francisco, CA Zip 94115  Phone: (415) 922-1063	17.	Is the structure: On its original site? X Moved?	Unknown?
This building is significant for its architecture. The entrance is stunning and probably unique in San Francisco; even without the entrance, the building is a fine example of the vernacular Classi frame flats buildings with bays that were constructed all over the part of San Francisco burned in 1906, and especially in North Beach. A fine vista down Valparaiso from Taylor St. shows this building in the middle distance and Coit Tower on the horizon.  20. Main theme of the historic resource: (If more than one is checked, number in order of importance.)  Architecture 1	18.	Related features:none	
This building is significant for its architecture. The entrance is stunning and probably unique in San Francisco; even without the entrance, the building is a fine example of the vernacular Classiframe flats buildings with bays that were constructed all over the part of San Francisco burned in 1906, and especially in North Beach. A fine vista down Valparaiso from Taylor St. shows this building in the middle distance and Coit Tower on the horizon.  20. Main theme of the historic resource: (If more than one is checked, number in order of importance.)  Architecture 1			
This building is significant for its architecture. The entrance is stunning and probably unique in San Francisco; even without the entrance, the building is a fine example of the vernacular Classes frame flats buildings with bays that were constructed all over the part of San Francisco burned in 1906, and especially in North Beach. A fine vista down Valparaiso from Taylor St. shows this building in the middle distance and Coit Tower on the horizon.  20. Main theme of the historic resource: (If more than one is checked, number in order of importance.)  Architecture 1 Arts & Leisure  Economic/Industrial Exploration/Settlement Government Military Religion Social/Education  21. Sources (List books, documents, surveys, personal interviews and their dates).  San Francisco Assessor's records  22. Date form prepared June 1982 By (name) Anne Bloomfield Organization No. Beach Hist'll Project Address: 2229 Webster St. City San Francisco. CA Zip 94115 Phone: (415) 922-1063			datas avents and narrane associated with the site )
is stunning and probably unique in San Francisco; even without the entrance, the building is a fine example of the vernacular Classi frame flats buildings with bays that were constructed all over the part of San Francisco burned in 1906, and especially in North Beach. A fine vista down Valparaiso from Taylor St. shows this building in the middle distance and Coit Tower on the horizon.  20. Main theme of the historic resource: (If more than one is checked, number in order of importance.)  Architecture 1 Arts & Leisure  Economic/Industrial Exploration/Settlement Government Military Religion Social/Education  21. Sources (List books, documents, surveys, personal interviews and their dates).  San Francisco Assessor's records  22. Date form prepared June 1982 By (name) Anne Bloomfield Organization No. Beach Hist'l Project Address: 2229 Webster St. City San Francisco. CA Zip 94115 Phone: (415) 922-1063	19.	Briefly state historical and/or architectural importance (include	e dates, events, and persons associated with the site.)
20. Main theme of the historic resource: (If more than one is checked, number in order of importance.)  Architecture 1 Arts & Leisure Economic/Industrial Exploration/Settlement Government Military Religion Social/Education  21. Sources (List books, documents, surveys, personal interviews and their dates).  San Francisco Assessor's records  22. Date form prepared June 1982  By (name) Anne Bloomfield  Organization No. Beach Hist'l Project  Address: 2229 Webster St.  City San Francisco, CA Zip 94115  Phone: (415) 922-1063		frame flats buildings with bays the part of San Francisco burned Beach. A fine vista down Valpar	that were constructed all over in 1906, and especially in North aiso from Taylor St. shows this
20. Main theme of the historic resource: (If more than one is checked, number in order of importance.)  Architecture 1			
20. Main theme of the historic resource: (If more than one is checked, number in order of importance.)  Architecture 1 Arts & Leisure  Economic/Industrial Exploration/Settlement  Government Military  Religion Social/Education  21. Sources (List books, documents, surveys, personal interviews and their dates).  San Francisco Assessor's records  22. Date form prepared June 1982  By (name) Anne Bloomfield  Organization No. Beach Hist'l Project  Address: 2229 Webster St.  City San Francisco, CA Zip 94115  Phone: (415) 922-1063			
checked, number in order of importance.) Architecture 1 Arts & Leisure Economic/Industrial Exploration/Settlement Government Military Religion Social/Education  21. Sources (List books, documents, surveys, personal interviews and their dates).  San Francisco Assessor's records  22. Date form prepared June 1982 By (name) Anne Bloomfield Organization No. Beach Hist'l Project Address: 2229 Webster St. City San Francisco, CA Zip 94115 Phone: (415) 922-1063	20	Main thomas of the historia resource: //f mare then one is	
Architecture 1 Arts & Leisure Economic/Industrial Exploration/Settlement Government Military Religion Social/Education Social/Education Social/Education Social/Education Social/Education San Francisco Assessor's records  21. Sources (List books, documents, surveys, personal interviews and their dates).  San Francisco Assessor's records  22. Date form prepared June 1982 By (name) Anne Bloomfield Organization No. Beach Hist'l Project Address: 2229 Webster St. City San Francisco, CA zip 94115 Phone: (415) 922-1063	20.		\ \\\\\\\\\\\\\\\\\\\\\\\\\\\\\\\\\\\\
Religion Social/Education  21. Sources (List books, documents, surveys, personal interviews and their dates).  San Francisco Assessor's records  22. Date form prepared June 1982  By (name) Anne Bloomfield  Organization No. Beach Hist'l Project  Address: 2229 Webster St.  City San Francisco, CA zip 94115  Phone: (415) 922-1063			- WCH
Religion Social/Education  21. Sources (List books, documents, surveys, personal interviews and their dates).  San Francisco Assessor's records  22. Date form prepared June 1982  By (name) Anne Bloomfield  Organization No. Beach Hist'l Project  Address: 2229 Webster St.  City San Francisco, CA zip 94115  Phone: (415) 922-1063		Economic/IndustrialExploration/Settlement	GREENWICH
22. Date form prepared		Government Military	
22. Date form prepared		Religion Social/Education	1 3
22. Date form prepared	21.		AS Jos
22. Date form prepared		San Francisco Assessor's records	12
By (name) Anne Bloomfield Organization No. Beach Hist'l Project Address: 2229 Webster St. City San Francisco, CA zip 94115 Phone: (415) 922-1063			TO PAISOLD
By (name) Anne Bloomfield Organization No. Beach Hist'l Project Address: 2229 Webster St. City San Francisco, CA zip 94115 Phone: (415) 922-1063	22	Date form prepared .June 1982	VALHAMA
City <u>San Francisco</u> , <u>CA</u> zip 94115 Phone: (415) 922-1063	££.	By (name) Anne Bloomfield Organization No. Beach Hist'l Project Address: 2229 Webster St.	
TIL BERT		City San Francisco, CA zip 94115	
FUBERT	_		
T SI BER!			-27
			CII BEKI

### HISTORIC RESOURCES INVENTORY


	Ser. No. —		
HABS HAER	NR 7 25/4184000B	SHL	Loc X
UTM: 104 22192	25/4184000B		
C	D .		

DENTIF 1.	Common name: 2032-2034 Powell
2.	Historic name:
3.	Street or rural address: 2032-2034 Powell Street
	City San Francisco, CA zip 94133 County San Francisco
4.	Parcel number: 63/20
5.	Present Owner: Melba Bianchi Address: 2032 Powell
	City San Francisco, CA Zip 94133 Ownership is: Public Private x
6.	Present Use: 2 flats Original use: same

#### DESCRIPTION

- 7a. Architectural style: vernacular Classic
- 7b. Briefly describe the present physical description of the site or structure and describe any major alterations from its original condition:

A 2-story-&-high basement rectangular frame occupies the full front of the lot. The predominant motif, half a rectangle with generously rounded corners, describes the plan of the 2 bays, the cornice and the entry arch. The last covers a 3-legged flight of steps and paneled vestibule with doors to the 2 flats. The 1-story bay over the entry and the 2-story bay on the other side of the facade are joined at the top by the cornice, which is supported between them on a huge bracket. At the bottom the longer bay and the entry are joined by a balustrade on a basement door hood. Siding is smoothfinished, with paneling and shouldered moldings in every logically available space. The garage is a later addition.



8.	Construction date: 1912 Estimated Factual
9.	Architect L. Mastropasqua
10.	Builderuhknown
11.	Approx. property size (in feet) Frontage or approx. acreage

1982

13.	Condition: ExcellentGoodX Fair Deteriorated	No longer in existence
14.	Alterations:garage	
15.	Surroundings: (Check more than one if necessary) Open land Residential Other:	
16.	Threats to site: None knownPrivate development Public Works project Other:	
17.	Is the structure: On its original site? X Moved?	Unknown?
18.	Related features:none	
	NIFICANCE Briefly state historical and/or architectural importance (include d This is a high-quality example of t Beach vernacular Classic flats. Wh curved corners is not usual, it occ	he typical post-1906-fire North ile the bay-joining cornice with urs similarly on several buildings
	of which this may have the best orn several very good buildings. Archi in Arts-&-Crafts modes and tended twhich include Julius' Castle restau in Jackson Square.	tect Mastropasqua worked often originality in his buildings,
) .		
		_ocational sketch map (draw and label site and
20		surrounding streets, roads, and prominent landmarks):
20.	checked, number in order of importance.)	CHESTNUT ST.
	Architecture Arts & Leisure Economic/Industrial Exploration/Settlement	" IE STNU"
	Government Military  Religion Social/Education	CHIC
21.		
21.	and their dates).	10
	Edwards Abstracts: 25 Sept. & 3 Oct. 1912.	\\\\\\\\\\\\\\\\\\\\\\\\\\\\\\\\\\\\\\
	Case Report, Landmarks, Julius' Castle.	POWELL
22.		
	By (name) Anne Bloomfield Organization No. Beach Hist'l Project	12/
	Address: 2229 Webster St.  City Sen Francisco Zip 94115	
9	Phone: (415) 922-1063	

## HISTORIC RESOURCES INVENTORY

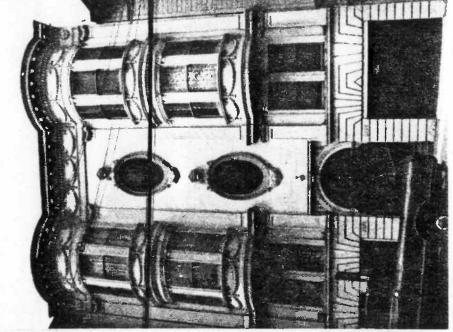
	Ser. No		
HABSHAER UTM:10/551905		SHL	Loc_X
UTM: 10/551905	/4184010 <sub>B</sub>		
C	D .		4

IDENTII 1.	FICATION Common name:	2055-2059 Powe:	11				
2.	Historic name: _	unknown					
3.	Street or rural ac	ddress: 2055-2059	Powell	Street			
	City San Fr	ancisco, CA	Zip	94133	County	San	Francisco
4.	Parcel number:	64/2					
5.	Present Owner:	Gim Young			Address:		
	City		_ Zip	Ownership	p is: Public		Private
6	Present Lies:	8 apartments	(	Original use:	6 anai	rtmar	1+6

## DESCRIPTION

- 7a. Architectural style: vernacular Classic
- 7b. Briefly describe the present *physical description* of the site or structure and describe any major alterations from its original condition:

This ornate 3-stories-&-basement frame is organized as an enclosed "Romeo" apartment with a central entry leading to a central stair-case leading to individual apartment doors. The central staircase is lit from oval windows, with stained glass, that occur between the floors of the building. On either side of the staircase a round-plan bay window lights the second and third floors, with a pair of flat windows beneath. There is a complete cornice, pilasters beside the windows, smooth wood siding, rusticated basement, and garlands on fascia and on bays. The garage easily replaces two small basement windows.



8.	Construction date: 1908 Estimated Factual X
9.	Architect Louis Traverso
10.	Builder unknown
11.	Approx. property size (in feet) Frontage 36 Depth 100 or approx. acreage
12.	Date(s) of enclosed photograph(s)

1982

13.	Condition: ExcellentGoodX_ Fair Deteriorat	ed No longer in existence
14.	Alterations: garage; one piece of stair	ned glass replaced
15.	Surroundings: (Check more than one if necessary) Open land Residential X Industrial Commercial Other:	
16.	Threats to site: None known Private development Public Works project Other:	Zoning Vandalism
17.	Is the structure: On its original site? X Moved?	Unknown?
18.	Related features:none	
SIGI 19.	NIFICANCE  Briefly state historical and/or architectural importance (include	e dates, events, and persons associated with the site.)
	This building is lovely and gracic staircase window surrounds are lil ornate enclosed "Romeo" apartment preserved.	ce picture frames. It is the most
		Locational sketch map (draw and label site and
20.	Main theme of the historic resource: (If more than one is	surrounding streets, roads, and prominent landmarks):  NORTH
	checked, number in order of importance.)  Architecture Arts & Leisure	
	Economic/Industrial Exploration/Settlement Military	
	Religion Social/Education	- vuit
21.	Sources (List books, documents, surveys, personal interviews and their dates).	CHESTNUT
	records of Gary Goss, researcher.	OWEL
22.	Date form preparedJune 1982  By (name)Anne Bloomfield  OrganizationNo. Beach Hist'l Project  Address:229 Webster St.	
	City <u>San Francisco</u> , <u>CA</u> Zip <u>94115</u> Phone: <u>(415)</u> 922-1063	

## HISTORIC RESOURCES INVENTORY

	Ser. No		
HABSHAER	83500 B	SHL	Loc
C	D		

IDENTII 1.	Common name: 1435-1443 Stockton
2.	Historic name:
3.	Street or rural address: 1435-1443 Stockton Street
	City San Francisco, CA zip 94133 County San Francisco
4.	Parcel number: 130/2
5,	Present Owner:Marguerite AvansinoAddress:
	City Zip Ownership is: Public Private
6.	A.Cavalli & Co.  Present Use: Eureka Fed. Savings Original use: A. Cavalli & Co., offices etc.
	tailor: offices

### DESCRIPTION

- 7a. Architectural style: Art Deco
- 7b. Briefly describe the present *physical description* of the site or structure and describe any major alterations from its original condition:

This 2-story-and-basement-and-mezzanine, nearly square concrete building has a zigzag parapet with 5 piers rising slightly above it. After a fire in 1976 necessitated serious remodeling, the southern part of the ground floor was hollowed out to create an open, greenery-bedecked space leading to a ground floor bank and a basement shop. The 2 northern shops were not changed, except that, before the fire, Cavalli's occupied both of them

DAAA		
EUREKA	FEDERAL SAVINGS	A CAVALLIÉ CO
	Josephi) Figsti	THE PARTY NAMED IN COLUMN TWO IS NOT THE PARTY NAMED IN COLUMN TWO IS NAMED IN COLUMN TWO

- 8. Construction date: 1934
  Estimated \_\_\_\_\_ Factual \_\_\_\_
- 9. Arkitest engineer:
  A.G. Spargo
- 10. Builder Vannucci Bros.
- 11. Approx. property size (in feet)
  Frontage 62 Depth 78
  or approx. acreage
- 12. Date(s) of enclosed photograph(s)

	Alterations: ground floor opened and re-	cessea
		Consequent buildings - Departs building - SP
5.	Surroundings: (Check more than one if necessary) Open land Residential Commercial Other:	Scattered buildings Densely built-up
6.	Threats to site: None known Private development Public Works project Other:	
7.	Is the structure: On its original site? Moved?	Unknown?
8.	Related features:none	
IGI	NIFICANCE	
	Briefly state historical and/or architectural importance (include d	dates, events, and persons, associated with the site.)
	The building is significant as th 1934. The company, for whose ten began as a business in 1880. It magazine and records retailer and specializing in materials in Ital	ancy the building was constructed has been a bookseller, stationer, coutlet for Kodak products, ian or about Italy and things
	Italian. It originally opened at moved to about 308 Columbus 1894-1919, to 255 Columbus 1920-1934, father of Cavalli's present owner	1906, then to 263 Columbus 1907- and here since 1934. The grand- John Valentini bought the busine
	from the original family in the l store consistently serving the It	calian community of North Beach.
	In the 1940s, 1950s and early 196	os it used to hold autograph
	parties for Italian opera stars 1 Also in the building is the North of Eureka Federal Savings & Loan,	ike Tebaldi, Gobbi and Schipa. Beach Museum, on the mezzanine which shows historic photographs
	parties for Italian opera stars 1 Also in the building is the North of Eureka Federal Savings & Loan, in exhibits changing twice a year	ike Tebaldi, Gobbi and Schipa. Beach Museum, on the mezzanine which shows historic photographs
	parties for Italian opera stars 1 Also in the building is the North of Eureka Federal Savings & Loan, in exhibits changing twice a year	ike Tebaldi, Gobbi and Schipa. Beach Museum, on the mezzanine which shows historic photographs  Locational sketch map (draw and label site and
20.	parties for Italian opera stars 1 Also in the building is the North of Eureka Federal Savings & Loan, in exhibits changing twice a year	ike Tebaldi, Gobbi and Schipa. Beach Museum, on the mezzanine which shows historic photographs  Locational sketch map (draw and label site and
20.	parties for Italian opera stars 1 Also in the building is the North of Eureka Federal Savings & Loan, in exhibits changing twice a year  Main theme of the historic resource: (If more than one is checked, number in order of importance.)	ike Tebaldi, Gobbi and Schipa. Beach Museum, on the mezzanine which shows historic photographs.  Locational sketch map (draw and label site and
20.	parties for Italian opera stars 1 Also in the building is the North of Eureka Federal Savings & Loan, in exhibits changing twice a year  Main theme of the historic resource: (If more than one is checked, number in order of importance.)  Architecture Arts & Leisure1	ike Tebaldi, Gobbi and Schipa. Beach Museum, on the mezzanine which shows historic photographs  Locational sketch map (draw and label site and
20.	parties for Italian opera stars 1 Also in the building is the North of Eureka Federal Savings & Loan, in exhibits changing twice a year  Main theme of the historic resource: (If more than one is checked, number in order of importance.)	ike Tebaldi, Gobbi and Schipa. Beach Museum, on the mezzanine which shows historic photographs.  Locational sketch map (draw and label site and surrounding streets, roads, and prominent landmarks):  CREEN ST.  NORTH
	parties for Italian opera stars 1 Also in the building is the North of Eureka Federal Savings & Loan, in exhibits changing twice a year  Main theme of the historic resource: (If more than one is checked, number in order of importance.) Architecture Arts & Leisure Economic/Industrial _2 Exploration/Settlement Government Military Religion Social/Education _3	ike Tebaldi, Gobbi and Schipa. Beach Museum, on the mezzanine which shows historic photographs.  Locational sketch map (draw and label site and surrounding streets, roads, and prominent landmarks):  CREEN ST.  NORTH
	parties for Italian opera stars 1 Also in the building is the North of Eureka Federal Savings & Loan, in exhibits changing twice a year  Main theme of the historic resource: (If more than one is checked, number in order of importance.) Architecture Arts & Leisure Economic/Industrial _2 Exploration/Settlement Government Military Religion Social/Education _3  Sources (List books, documents, surveys, personal interviews and their dates).	ike Tebaldi, Gobbi and Schipa. Beach Museum, on the mezzanine which shows historic photographs.  Locational sketch map (draw and label site and surrounding streets, roads, and prominent landmarks):  CREEN ST.  NORTH
220.	parties for Italian opera stars 1 Also in the building is the North of Eureka Federal Savings & Loan, in exhibits changing twice a year  Main theme of the historic resource: (If more than one is checked, number in order of importance.) Architecture Arts & Leisure Economic/Industrial _2 Exploration/Settlement Government Military Religion Social/Education _3  Sources (List books, documents, surveys, personal interviews and their dates). Cavalli's Scrapbook	Like Tebaldi, Gobbi and Schipa.  Beach Museum, on the mezzanine which shows historic photographs  Locational sketch map (draw and label site and surrounding streets, roads, and prominent landmarks):  CREEN ST.  NORTH
	parties for Italian opera stars 1 Also in the building is the North of Eureka Federal Savings & Loan, in exhibits changing twice a year  Main theme of the historic resource: (If more than one is checked, number in order of importance.) Architecture Arts & Leisure Economic/Industrial _2 Exploration/Settlement Government Military Religion Social/Education _3  Sources (List books, documents, surveys, personal interviews and their dates). Cavalli's Scrapbook John Valentini, interview, c.	Like Tebaldi, Gobbi and Schipa.  Beach Museum, on the mezzanine which shows historic photographs  Locational sketch map (draw and label site and surrounding streets, roads, and prominent landmarks):  CREEN ST.  NORTH
	parties for Italian opera stars 1 Also in the building is the North of Eureka Federal Savings & Loan, in exhibits changing twice a year  Main theme of the historic resource: (If more than one is checked, number in order of importance.) Architecture Arts & Leisure Economic/Industrial _2 Exploration/Settlement Government Military Religion Social/Education _3  Sources (List books, documents, surveys, personal interviews and their dates). Cavalli's Scrapbook John Valentini, interview, c.  Jan. 1982 L'Italia, San Francisco, 21	Like Tebaldi, Gobbi and Schipa.  Beach Museum, on the mezzanine which shows historic photographs  Locational sketch map (draw and label site and surrounding streets, roads, and prominent landmarks):  CREEN ST.  NORTH
21.	parties for Italian opera stars 1 Also in the building is the North of Eureka Federal Savings & Loan, in exhibits changing twice a year  Main theme of the historic resource: (If more than one is checked, number in order of importance.) Architecture Arts & Leisure Economic/Industrial _2 Exploration/Settlement Government Military Religion Social/Education _3  Sources (List books, documents, surveys, personal interviews and their dates). Cavalli's Scrapbook John Valentini, interview, c.         Jan. 1982 L'Italia, San Francisco, 21         April 1934.  Date form prepared June 1982	Like Tebaldi, Gobbi and Schipa.  Beach Museum, on the mezzanine which shows historic photographs  Locational sketch map (draw and label site and surrounding streets, roads, and prominent landmarks):  CREEN ST.  NORTH
21.	parties for Italian opera stars 1 Also in the building is the North of Eureka Federal Savings & Loan, in exhibits changing twice a year  Main theme of the historic resource: (If more than one is checked, number in order of importance.) Architecture Arts & Leisure1 Economic/Industrial _2 Exploration/Settlement Government Military Religion Social/Education _3  Sources (List books, documents, surveys, personal interviews and their dates). Cavalli's Scrapbook John Valentini, interview, c.         Jan. 1982         L'Italia, San Francisco, 21         April 1934.  Date form prepared June 1982 By (name) Anne Bloomfield Organization No. Beach Hist'l Project	Like Tebaldi, Gobbi and Schipa.  Beach Museum, on the mezzanine which shows historic photographs  Locational sketch map (draw and label site and surrounding streets, roads, and prominent landmarks):  CREEN ST.  NORTH
21.	parties for Italian opera stars 1 Also in the building is the North of Eureka Federal Savings & Loan, in exhibits changing twice a year  Main theme of the historic resource: (If more than one is checked, number in order of importance.) Architecture Arts & Leisure1 Economic/Industrial _2 Exploration/Settlement Government Military Religion Social/Education _3  Sources (List books, documents, surveys, personal interviews and their dates). Cavalli's Scrapbook John Valentini, interview, c.  Jan. 1982 L'Italia, San Francisco, 21 April 1934.  Date form prepared June 1982 By (name) Anne Bloomfield Organization No. Beach Hist'l Project Address: 229 Webster St. City San Francisco, CA 2ip_94115	Like Tebaldi, Gobbi and Schipa.  Beach Museum, on the mezzanine which shows historic photographs  Locational sketch map (draw and label site and surrounding streets, roads, and prominent landmarks):  CREEN ST.  NORTH
21.	parties for Italian opera stars 1 Also in the building is the North of Eureka Federal Savings & Loan, in exhibits changing twice a year  Main theme of the historic resource: (If more than one is checked, number in order of importance.) Architecture Arts & Leisure1 Economic/Industrial _2 Exploration/Settlement Government Military Religion Social/Education _3  Sources (List books, documents, surveys, personal interviews and their dates). Cavalli's Scrapbook John Valentini, interview, c.         Jan. 1982         L'Italia, San Francisco, 21         April 1934.  Date form prepared June 1982 By (name) Anne Bloomfield Organization No. Beach Hist'l Project	ike Tebaldi, Gobbi and Schipa.  Beach Museum, on the mezzanine which shows historic photographs  Locational sketch map (draw and label site and surrounding streets, roads, and prominent landmarks):  CREEN ST.  NORTH  ST.  ST.  ST.  ST.  ST.  ST.  ST.  S
21.	parties for Italian opera stars 1 Also in the building is the North of Eureka Federal Savings & Loan, in exhibits changing twice a year  Main theme of the historic resource: (If more than one is checked, number in order of importance.) Architecture Arts & Leisure1 Economic/Industrial _2 Exploration/Settlement Government Military Religion Social/Education _3  Sources (List books, documents, surveys, personal interviews and their dates). Cavalli's Scrapbook John Valentini, interview, c.  Jan. 1982 L'Italia, San Francisco, 21 April 1934.  Date form prepared June 1982 By (name) Anne Bloomfield Organization No. Beach Hist'l Project Address: 229 Webster St. City San Francisco, CA 2ip_94115	Like Tebaldi, Gobbi and Schipa.  Beach Museum, on the mezzanine which shows historic photographs  Locational sketch map (draw and label site and surrounding streets, roads, and prominent landmarks):  CREEN ST.  NORTH
21.	parties for Italian opera stars 1 Also in the building is the North of Eureka Federal Savings & Loan, in exhibits changing twice a year  Main theme of the historic resource: (If more than one is checked, number in order of importance.) Architecture Arts & Leisure1 Economic/Industrial _2 Exploration/Settlement Government Military Religion Social/Education _3  Sources (List books, documents, surveys, personal interviews and their dates). Cavalli's Scrapbook John Valentini, interview, c.  Jan. 1982 L'Italia, San Francisco, 21 April 1934.  Date form prepared June 1982 By (name) Anne Bloomfield Organization No. Beach Hist'l Project Address: 229 Webster St. City San Francisco, CA 2ip_94115	ike Tebaldi, Gobbi and Schipa.  Beach Museum, on the mezzanine which shows historic photographs  Locational sketch map (draw and label site and surrounding streets, roads, and prominent landmarks):  CREEN ST.  NORTH  ST.  ST.  ST.  ST.  ST.  ST.  ST.  S

#### HISTORIC RESOURCES INVENTORY

		Ser. No.			
HABS	HAER	NR	4	SHL	Loc X
UTM:	10/552130/	418351	OB		
	c		D		

IDENTIF 1.	Common name: Bank of America, Columbus Branch
2.	Historic name: Bank of Italy, Columbus Branch
3.	Street or rural address: 1455 Stockton Street
	City San Francisco, CA Zip 94133 County San Francisco
4.	Parcel number:130/1
5.	Present Owner: Alfred E. & Beverly C. Sassus Address:
	CityOwnership is: PublicPrivate
6.	Present Use:bankOriginal use:bank

#### DESCRIPTION

- 7a. Architectural style: Art Deco
- 7b. Briefly describe the present *physical description* of the site or structure and describe any major alterations from its original condition:

This 1-story-&-basement, 20-foot-high reinforced concrete, nearly square bank building has a hipped roof of tile, and Mayan-inspired sculptures as capitals on wide, solid piers. Moorish-feeling lamps flank the entrance, which has a lacy, vernacular Classic iron pediment featuring the ship symbol of Bank of America. Four tall and wide windows on each facade relate the building to the ground-floor shops of the neighborhood and successfully tie together the building's seemingly disparate elements.



1927
Factual X
Minton
n
ize (in feet) Depth 80

1	3.	Condition: ExcellentGood _X Fair Deteriorated No longer in existence
	٥.	Condition. Excellent dood   No longer in existence
1	4.	Alterations:mottled tile base replaces paneling shown in architect's rendering
	5.	Surroundings: (Check more than one if necessary) Open land Scattered buildings Densely built-up _X Residential Commercial X Other:
1	6.	Threats to site: None knownPrivate development Zoning _X Vandalism Public Works project Other:
1	7.	Is the structure: On its original site? X Moved? Unknown?
1	8.	Related features: <u>Street_trees</u>
S	igi	NIFICANCE
1	9.	Briefly state historical and/or architectural importance (include dates, events, and persons associated with the site.)
		This bank was built as the Columbus Branch of the Bank of Italy, one of three rivals for the patronage of the local Italian community. The competitors, Andrea Sbarbaro's Italian-American Bank at 460 Montgomery and John F. Fugazi's Italian Popular Bank at 4 Columbus, eventually merged into this institution, which became the Bank of America. A.P. Giannini placed this special branch for North Beach after Sbarbaro had opened his branch at 270 Columbus (q.v.) Both men had contributed to the swift rebuilding of North Beach after the 1906 fire by providing easy credit and specially ordered lumber. The building is intact on the exterior except for a glazed tile base which replaces the paneling shown on Minton's rendering exhibited inside. Henry A. Minton also built
		a Bank of America building at 540 Montgomery and the Shaw Hotel at 1100 Market St. The bank's parking lot next door is the site of the Green Street Theater, which successively played Italian variety theater, the world premiere of Steinbeck's Of Mice & Men,
		and a 5-year run of The Drunkard Locational sketch map (draw and label site and
2	20.	surrounding streets, roads, and prominent landmarks):
		Main theme of the historic resource: (If more than one is checked, number in order of importance.)  Architecture 1 Arts & Leisure Economic/Industrial 2 Exploration/Settlement Government Military  Religion Social/Education
2	1.	Sources (List books, documents, surveys, personal interviews
	1	Sources (List books, documents, surveys, personal interviews and their dates).  architect's rendering shown inside Gumina, Italians of SF: 143-149.  Myrick, Telegraph Hill: 162 San Francisco Directory, various.
2	22.	Date form prepared June 1982  By (name) Anne Bloomfield  Organization No. Beach Hist'l Project  Address: 2229 Webster St.  City San Francisco, CA zip 94115  There (A15) 932-1063
		City <u>San Francisco</u> , <u>CA</u> Zip 94115 Phone: (415) 922-1063

# State of California — The Resources Agency DEPARTMENT OF PARKS AND RECREATION

### HISTORIC RESOURCES INVENTORY


		Ser. No.			
HABS UTM: 10/	HAER_ 7552150/	NR 4183570	<u>44</u> D <sub>B</sub> _	SHL	Loc
С.			D _		

IDENTIF 1.	Common name: North Beach Restaurant
2.	Historic name:unknown
3.	Street or rural address: 1512 Stockton Street
	City San Francisco, CA Zip 94133 County San Francisco
4.	Parcel number:116/20C
5.	Present Owner: Lucy Gallo Address: 89 Cervantes Blvd.
	City San Francisco, CA Zip 94123 Ownership is: Public Private x
6.	Present Use:restaurantOriginal use:bakery & 2 other stores

### DESCRIPTION

- 7a. Architectural style: Vernacular Classic
- 7b. Briefly describe the present *physical description* of the site or structure and describe any major alterations from its original condition:

This is a 1-story-&-basement, 16-foot-high store building. It has a false-front parapet and vernacular Classic cornice. The transom strip windows, now painted over, feature three segment arches, one for each store originally but now all occupied by the restaurant. The storefronts have new window framing and bases but retain their original lines.



and their dates).  San Francisco Assessor's records photo, S.F. Department of Public Works ("new anti-litter sign") c. 1925.  Myrick, Telegraph Hill: 133.	1.	Alterations:store windows enlarged; awnings
Public Works project Other:  Is the structure: On its original site? X Moved? Unknown?  Related features: Street trees in pots  GNIFICANCE  Briefly state historical and/or architectural importance (include dates, events, and persons associated with the site.)  This building represents an almost—vanished type, the single-story store building. It has a false-front parapet and vernacular Class cornice, but basically it was something put up quickly after the 1906 fire to get business going right away. Nost such buildings were replaced long ago by taller structures. The few survivors, like this one, 801 Greenwich and 716-722 Columbus, are reminders of a pact ere. At one time the Gallo Pastry company (c. 1925-1933 at least) shared the building with the Silver Slipper, a nightclub raided by Prohibition agents in 1927.  Main theme of the historic resource: (If more than one is checked, number in order of importance.)  Architecture 2 Arts & Leisure Economic/Industrial Exploration/Settlement Government Military Religion Social/Education Government Military Religion Social/Education San Francisco Assessor's records photo, S.F. Department of Public Works ("new anti-litter sign") c. 1925.  Myrick, Telegraph Hill: 133.  Date form prepared  Related features: Street trees in pots  Architecture 2 Arts & Leisure Economic/Industrial Exploration/Settlement Government Military Religion Social/Education Government Military Religion Company Comp		Surroundings: (Check more than one if necessary) Open land Scattered buildings Densely built-upX Residential X Industrial CommercialX Other:
Related features: street trees in pots  SINFICANCE  Briefly state historical and/or architectural importance (include dates, events, and persons associated with the site.)  This building represents an almost-vanished type, the single-story store building. It has a false-front parapet and vernacular Class cornice, but basically it was something put up quickly after the 1906 fire to get business going right away. Most such buildings were replaced long ago by taller structures. The few survivors, like this one, 801 Greenwich and 716-722 Columbus, are reminders of a past era. At one time (c. 1925-1933 at least) shared the building with the Silver Slipper, a nightclub raided by Prohibition agents in 1927.  Main theme of the historic resource: (If more than one is checked, number in order of importance.)  Architecture 2 Arts & Leisure Economic/Industrial Exploration/Settlement Government Military Religion Social/Education Return Military Religion Social/Education Sand Francisco Assessor's records photo, S.F. Department of Public Works ("new anti-litter sign") c. 1925.  Myrick, Telegraph Hill: 133.  Date form prepared Sylname Anne Rloomfield Organization No. Beach Hist'l Project Address: 2229 Webster St.  City San Francisco, CA Zip 94115		Threats to site: None knownPrivate development _X Zoning _X Vandalism  Public Works project Other:
GNIFICANCE  Briefly state historical and/or architectural importance (include dates, events, and persons associated with the site.)  This building represents an almost-vanished type, the single-story store building. It has a false-front parapet and vernacular Class cornice, but basically it was something put up quickly after the 1906 fire to get business going right away. Most such buildings were replaced long ago by taller structures. The few survivors, like this one, 801 Greenwich and 716-722 Columbus, are reminders of a part era. At one time the Gallo Pastry company (c. 1925-1933 at least) shared the building with the Silver Slipper, a nightclub raided by Prohibition agents in 1927.  Main theme of the historic resource: (If more than one is checked, number in order of importance.) Architecture 2 Arts & Leisure Economic/Industrial 1 Exploration/Settlement Government Military Religion Social/Education  1. Sources (List books, documents, surveys, personal interviews and their dates).  San Francisco Assessor's records photo, S. F. Department of Public Works ("new anti-litter sign") c. 1925.  Myrick, Telegraph Hill: 133.  Date form prepared Syngmene Anne Bloomfield Organization No. Beach Hist'l Project Address: 2229 Webster St.  City San Francisco, CA Zip 94115	'.	Is the structure: On its original site? X Moved? Unknown?
Briefly state historical and/or architectural importance (include dates, events, and persons associated with the site.)  This building represents an almost-vanished type, the single-story store building. It has a false-front parapet and vernacular Class cornice, but basically it was something put up quickly after the 1906 fire to get business going right away. Most such buildings were replaced long ago by taller structures. The few survivors, like this one, 801 Greenwich and 716-722 Columbus, are reminders of a past ere. At one time the Gallo Pastry company (c. 1925-1933 at least) shared the building with the Silver Slipper, a nightclub raided by Prohibition agents in 1927.  O. Main theme of the historic resource: (If more than one is checked, number in order of importance.)  Architecture 2 Arts & Leisure Economic/Industrial Exploration/Settlement Government Military Religion Social/Education Military Religion Social/Education Social/Education Covernment Military Columbus ("new anti-litter sign") c. 1925.  Myrick, Telegraph Hill: 133.  Date form prepared Synney Anne Bloomfield Organization No. Beach Hist'l Project Address: 2229 Webster St.  City San Francisco, CA Zip 94115	3.	Related features:street trees in pots
This building represents an almost-vanished type, the single-story store building. It has a false-front parapet and vernacular Class cornice, but basically it was something put up quickly after the 1906 fire to get business going right away. Most such buildings were replaced long ago by taller structures. The few survivors, like this one, 801 Greenwich and 716-722 Columbus, are reminders of a past era. At one time the Gallo Pastry company (c. 1925-1933 at least) shared the building with the Silver Slipper, a nightclub raided by Prohibition agents in 1927.  10. Main theme of the historic resource: (If more than one is checked, number in order of importance.)  Architecture 2 Arts & Leisure Economic/Industrial = Exploration/Settlement Government Military Religion Social/Education	-	NIFICANCE  Rejective state historical and/or architectural importance (include dates, events, and persons associated with the site.)
Sources (List books, documents, surveys, personal interviews and their dates).  San Francisco Assessor's records photo, S.F. Department of Public Works ("new anti-litter sign") c. 1925.  Myrick, Telegraph Hill: 133.  Date form prepared  By (name) Anne Bloomfield Organization No. Beach Hist'l Project Address: 2229 Webster St.  City San Francisco, CA Zip 94115		cornice, but basically it was something put up quickly after the 1906 fire to get business going right away. Most such buildings were replaced long ago by taller structures. The few survivors, like this one, 801 Greenwich and 716-722 Columbus, are reminders of a past era. At one time the Gallo Pastry compan (c. 1925-1933 at least) shared the building with the Silver
c. 1925.  Myrick, Telegraph Hill: 133.  Date form prepared  By (name) Anne Bloomfield  Organization No. Beach Hist'l Project  Address: 2229 Webster St.  City San Francisco, CA Zip 94115		
c. 1925.  Myrick, Telegraph Hill: 133.  22. Date form prepared  By (name) Anne Bloomfield  Organization No. Beach Hist'l Project  Address: 2229 Webster St.  City San Francisco, CA Zip 94115	20.	Main theme of the historic resource: (If more than one is
Address: 2229 Webster St.  City San Francisco, CA Zip 94115	20.	Main theme of the historic resource: (If more than one is
City San Francisco, CA Zip 94115		Main theme of the historic resource: (If more than one is checked, number in order of importance.)  Architecture 2 Arts & Leisure
	21.	Main theme of the historic resource: (If more than one is checked, number in order of importance.)  Architecture 2 Arts & Leisure

State of California — The Resources Agency DEPARTMENT OF PARKS AND RECREATION

# HISTORIC RESOURCES INVENTORY

	Ser. No. —		
HABS HA UTM:10/552	ERNR_3 100/4183810B	SHL	Loc_X
c	D		

DENTIF	Common name: Maybeck Building
2.	Historic name: Telegraph Hill Neighborhood Association
3.	Street or rural address: 1736 Stockton Street
	City San Francisco, CA Zip 94133 County San Francisco
4.	Parcel number: 88/20
5.	Present Owner:
	CityOwnership is: PublicPrivate
6	Procent lies: offices Original way cottlement house

#### DESCRIPTION

- 7a. Architectural style: Arts & Crafts
- 7b. Briefly describe the present *physical description* of the site or structure and describe any major alterations from its original condition:

This is a complex of several adjoining frame buildings around an interior courtyard. No two buildings are alike in size, shape, fenestration or date, but all are unified by board-&-batten exteriors stained dark brown, railings with 2-dimensional balusters, simple white trim, Arts-&-Crafts typical eaves brackets, planter boxes and an orientation toward the courtyard. The street facade presents 2 buildings, one gable-ended, separated by steps uphill to the court-yard and joined by a covered bridge at 3rd floor level. Both have 2-dimensional balusters on balconies. Next clockwise from the gable-ended building is another connecting building which appears the tallest of the group as its first story is on a level with the front building's second story, and it presents a gable to the courtyard. Entrance is through a round-headed arch between the two buildings, or via a courtyard-side partial flight of stairs and balcony with balustrade. Next clockwise, at the rear of the lot, is another 3-story building with acch stor - - scessed behind the lower



(see continuation page Construction date: 1906-1927 Estimated X Factual X

Architect <u>Maybeck</u>, <u>Lionel</u> Pries, & unknown

Builderunknown & C.A. Rushton & Herbert J. Burns


. Approx. property size (in feet)
Frontage 69 Depth 100
or approx. acreage

2. Date(s) of enclosed photograph(s) 1982

13.	Condition: Excellent Good X Fair Deteriorate	ed No longer in existence
14.	Alterations: courtyard fenestration, for	ountain turned into planter, perhaps more
15.	Surroundings: (Check more than one if necessary) Open land Residential X Industrial Commercial X Other:	Scattered buildings Densely built-upX
16.	Threats to site: None knownPrivate development  Public Works project Other:	Zoning X Vandalism
17.	Is the structure: On its original site? Moved?	Unknown?
18.	Related features: <u>street trees</u> , <u>planter</u> turned-planter	boxes, courtyard landscaping, fountain
	NIFICANCE	
19.	Briefly state historical and/or architectural importance (includ	e dates, events, and persons associated with the site.)
	immigrants in 1888. Its activities housekeeping classes, social activities girls, involvement in neighborhood and a day care center. In 1954 the building at 660 Lombard Street and services. Bernard Maybeck, archithe Roos House, the Berkeley Christiather superb Arts-&-Crafts building have designed one building of this whole, a tone faithfully followed and maintained.	and for its architecture, the and for its architecture, the the North Beach area and a welraph Hill Settlement Association, bunded in 1902 by Elizabeth H. begun to help the city's impoverished have included a medical clinic, ties and summer camps for boys and civic matters such as bad housing, Association moved into a new there continues its important tect of the Palace of Fine Arts, ian Science church and a host of in the S.F. Bay Area, seems to complex and set the tone for the Locational sketch map (draw and label site and surrounding streets, roads, and prominent landmarks):
20.	Main theme of the historic resource: (If more than one is checked, number in order of importance.)  Architecture Arts & Leisure 3  Economic/Industrial Exploration/Settlement Government Military Religion Social/Education 2	GREENWICH STORTH
I	and their dates). Building Permit Applications 6719, 7751, 22725, 3195, 50433, 122319, & 166363.  Myrick, Telegraph Hill: 130-134. Cardwell, Bernard Maybeck 1977: 241	7.7
		FILBERT

HISTORIC RESOURCES INVENTORY \*\* CONTINUATION SHEET 1.


"Maybeck Building," 1736 Stockton Street, San Francisco.



"tallest" building northwest corner of courtyard

one and a balustraded balcony on each space thus left open. with access from two balustraded stairs off to the left and one to the right. Right of that, on the south side of the lot, is a one-story building whose roof is a balustraded balcony leading to the rear building. The ground floors of these last two are largely glass. Finally clockwise is the rear of the Stockton-facaded building. has one-story and two-story extensions into the courtyard. with exterior balustraded stairs and balcony over the former. The whole complex is labeled "Maybeck Building", as that architect designed one of the buildings and set the tone for the whole. Researchers disagree on how much he actually did and even on the dates of additions. Based on Building Permit Applications, on outline plans and on Kenneth Cardwell's inclusion of "Telegraph Hill Neighborhood House" among Bernard Maybeck's works for Dec. 1906, this researcher offers the following estimates: The two buildings facing Stockton St. are the earliest, one of them probably by Maybeck. A May 1907 Water Department sketch shows yet another

rear building east end of courtyard



HISTORIC RESOURCES INVENTORY \*\* CONTINUATION SHEET 2.


"Maybeck Building." 1736 Stockton Street Son Prancisco.



south building southwest corner of courtyard

building (presumably now demolished) in place of the south building on Stockton, which could conceivably be THE Maybeck building, and it also shows only a one-story residence in place of the other building on Stockton. The north building, which appears tallest, is probably the "3½-story tower" contemplated in architect Lionel Pries' Building Permit Application 166363, filed Nov. 1927. The building across the rear is probably the "2-story frame addition" with "2 outside stairs" of contractor Cavanaugh's Application 50433, filed July 1913, plus a third story added after the 1929 Sanborn map. The one-story south building would seem to be the "bath house" for which carpenter Charles A. Rushton filed Building Permit Application 122319 in Nov. 1923. There was also a Building Permit Application 43195, in June 1912, by carpenter Herbert J. Burns, to "excavate 10 ft. to rear & extend rooms" which may represent the rear extension of the south building on Stockton; however these extensions do not appear on the

South building on Stockton west end of courtyard fountain-turnedplanter




HISTORIC RESOURCES INVENTORY \*\* CONTINUATION SHEET 3.

"Maybeck Building," 1736 Stockton Street, San Francisco.

site sketch of the 1913 application. The stairs between the two buildings on Stockton do appear there. Three other Building Permit Applications, in 1906, 1907 and 1909 are puzzling. The bridge over the stairs does not appear on the 1913 sketch but shows up on the 1929 Sanborn map. Whatever the exact histories, the present owner has kept the buildings as they came to him and enhanced them with a sensitively preserved courtyard and numerous plantings, all appropriate to the Maybeck ideals about the relationships of indoors and out. The courtyard's pedestaled planter was a fountain in the Neighborhood Association days.

# courtyard seen from steps to Stockton



# State of California — The Resources Agency DEPARTMENT OF PARKS AND RECREATION

## HISTORIC RESOURCES INVENTORY


	S	er. No		
HABS H	AER_ 2090/418	NR 7	SHL	Loc X
C		D _		

IDENTI 1.	FICATION Common name: 1864-1866 Stockton
2.	Historic name:unknown
3.	Street or rural address: 1864-1866 Stockton Street
	City San Francisco, CA Zip 94133 County San Francisco
4.	Parcel number: 77/32A
5.	Present Owner: <u>Matilda Foggiato</u> Address: <u>1864 Stockton</u>
	City San Francisco Zip 94133 Ownership is: Public Private x
6	Present Use: 2 flots Original use: Come

### DESCRIPTION

- 7a. Architectural style: vernacular Classic/Mission Revival/Arts & Crafts
- 7b. Briefly describe the present *physical description* of the site or structure and describe any major alterations from its original condition:

This is a 2-story-&-basement rectangular frame flats building, with 4 rectangular bays. Over entry and garage, which must be original with the building, the "white"-brick-faced basement features matching segment arches, and archivolt trim of rusticated brick. The stucco facing above is original. The cornice moldings are a novelty pattern of tiny blind arcades over anthemia. Upper sash is divided into 15 panes; the door light mullions repeat the outline of the glass and cross at the corners.



8.	Construction date: EstimatedX	
9.	Architect un	known
10.	Builder unl	mown
11.	Approx. property s	ize (in feet) Depth 50

Date(s) of enclosed photograph(s)

or approx. acreage

1982

12.

13.	Condition: ExcellentGood _X Fair Deteriorate	tu ivo longer in oxisi	
4.	Alterations: door of garage		
5.	Surroundings: (Check more than one if necessary) Open land Residential Industrial Commercial Other: _		
6.	Threats to site: None knownPrivate development Public Works project Other:		
7.	Is the structure: On its original site? Moved?	Unknown?	
8.	Related features:garden_behind		
SIGI 19.	NIFICANCE  Briefly state historical and/or architectural importance (include	e dates, events, and persons a	associated with the site.)
	Revival and Arts-&-Crafts detail garage under a brick arch matching Crafts mullions and cornice constrafters. The Mission Revival fland novelty cornice moldings. The pleasing blend, individually were appeared to the cornice moldings.	ng the entry are oles looking a avor comes from he three differe	ch, the Arts-&- bit like exposed stucco, arches
		Locational sketch map (d	
20.	Main theme of the historic resource: (If more than one is checked, number in order of importance.)  Architecture Arts & Leisure Economic/Industrial Exploration/Settlement Government Military Religion Social/Education		, and prominent landmarks): NORTH
20.	checked, number in order of importance.)  Architecture Arts & Leisure  Economic/Industrial Exploration/Settlement  Government Military  Religion Social/Education  Sources (List books, documents, surveys, personal interviews		, and prominent landmarks):
21.	checked, number in order of importance.)  Architecture 1 Arts & Leisure  Economic/Industrial Exploration/Settlement  Government Military  Religion Social/Education	surrounding streets, roads	, and prominent landmarks):  NORTH  LOMBARD
21.	checked, number in order of importance.)  Architecture Arts & Leisure  Economic/Industrial Exploration/Settlement  Government Military  Religion Social/Education  Sources (List books, documents, surveys, personal interviews and their dates).  F. Assessor's records.		, and prominent landmarks):  NORTH  LOMBARD

#### State of California - The Resources Agency DEPARTMENT OF PARKS AND RECREATION

## HISTORIC RESOURCES INVENTORY

HABS_		HAER_	Ser. No NR _3_	SHL	Loc X
UTM:	A	10/552	NR 3 250/418348	30	
	C		D .		

		'ION

1. Common name: St. Francis Church

2. Historic name: St. Francis of Assisi Church

3. Street or rural address: 620 Vallejo Street

City San Francisco Zip 94133 County San Francisco

4. Parcel number: 131/9

5. Present Owner: R. C. Archbishop of San Francisc Address: 445 Church St.


City San Francisco Zip 94114 Ownership is: Public Private x

6. Present Use: Roman Catholic Church Original use: Roman Catholic Church

### DESCRIPTION

- 7a. Architectural style: Gothic
- 7b. Briefly describe the present physical description of the site or structure and describe any major alterations from its original condition:

This stucco-covered brick church has a symmetrical facade with a pair of 3-story towers flanking a 2-story gabled center section. Except for a rose window in the gable, all openings and 2 niches are pointed arches with label moldings. In the reconstruction after the 1906 fire, the brick was stuccoed for the first time, spires were added to the towers. and upper-story tower mullions were changed.



- Construction date: 1860, 1913 Estimated \_\_\_\_\_ Factual \_\_X
  - Architect unknown: C.J.I. Devlin
- 10. Builder unknown 1860: Llewellyn Co. & J.W. Smith & Son, 1913.
- 11. Approx. property size (in feet) Frontage 77 Depth 138 or approx. acreage\_
- 12. Date(s) of enclosed photograph(s) 1982

13.	Condition: Excellent X Good Fair Deteriorated No longer in existence
14.	Alterations: facade stuccoed, spires added to towers, tower mullions changed
	Surroundings: (Check more than one if necessary) Open land Scattered buildings Densely built-up X Residential X Industrial Commercial _X Other:
16.	Threats to site: None known X Private development Zoning Vandalism Public Works project Other:
17.	Is the structure: On its original site? Moved? Unknown?
18.	Related features: Frank Marini gymnasium on parcel 131/9A; rectory, parcel 131/8
	NIFICANCE  Briefly state historical and/or architectural importance (include dates, events, and persons associated with the site.)
	Founded in 1849, St. Francis was San Francisco's first Roman Catholic church after Mission Dolores. Here in 1870 began the diocese's first special accomodations for Italian Catholics. In this parish were the first parochial school in San Francisco and the first ordination of priests. The cornerstone was laid in 1857 and the building dedicated in 1860. Except for stucco, spires, mullions & glass, the reconstruction after the 1906 earthquake and fire kept most of the original fabric, since the building contracts called for only \$1200-worth of brickwork as against \$12,785 of carpentry. The building is San Francisco Landmark #5.
	Locational sketch map (draw and label site and surrounding streets, roads, and prominent landmarks):
20.	Main theme of the historic resource: (If more than one is checked, number in order of importance.)  Architecture 2 Arts & Leisure
21.	Sources (List books, documents, surveys, personal interviews and their dates).  Edwards Abstracts, S.F., 16 Aug. & 10 Dec. 1912, 26 Apr. 1913.  Landmarks Case Report, 1968.  Myrick, Telegraph Hill: 154-155, 157.
22.	Date form prepared June 1982  By (name) Anne Bloomfield  ST.
	Organization North Beach Historical Proj.  Address: 2229 Webster St.  City San Francisco zip 94115  Phone: (415) 922-1063