File No.
 220237
 Committee Item No.
 1
 Board Item No.

COMMITTEE/BOARD OF SUPERVISORS

AGENDA PACKET CONTENTS LIST

Committee: Land Use and Transportation Committee Date April 4, 2022

Board of Su	pervisors Meeting Date
Cmte Board	
	Motion
\boxtimes	Resolution
	Ordinance
	Legislative Digest
	Budget and Legislative Analyst Report
	Youth Commission Report
	Introduction Form
	Department/Agency Cover Letter and/or Report
	MOU
	Grant Information Form
	Grant Budget
	Subcontract Budget
	Contract/Agreement
	Form 126 – Ethics Commission
	Award Letter
	Application
	Public Correspondence
OTHER	(Use back side if additional space is needed)
\boxtimes	DRAFT Grant of Avigation Easement
	Air Comm Reso No. 22-0009 011822
	PLN GPR 020122
	SFO CEQA 063021
	SFO Ltr 030722
Completed k	by: Erica Major Date March 31, 2022

Completed by:	Erica Major	Date	March 31, 2022
Completed by:	Erica Major	Date	

1	[Acceptance and Recording of Avigation Easement - Gabriel Gonzalez Jr 297 Alta Vista Drive, South San Francisco]
2	
3	Resolution authorizing the acceptance and recording of an avigation easement by the
4	City and County of San Francisco from Gabriel Gonzalez Jr. for the development at 297
5	Alta Vista Drive in South San Francisco, California, at no cost to the City and County of
6	San Francisco; and affirming the Planning Department's determination under the
7	California Environmental Quality Act.
8	
9	WHEREAS, Gabriel Gonzalez Jr. ("Grantor"), owns a 0.92-acre parcel located at
10	297 Alta Vista Drive in unincorporated South San Francisco, California, that Grantor proposes
11	construction of an additional 9,428 square-foot single family residential structure within the
12	existing lot (the "Development"); and
13	WHEREAS, The San Francisco International Airport (the "Airport") is required by the
14	State of California Noise Standards for Airports (Title 21, California Code of Regulations) to
15	eliminate incompatible land uses within its noise impact area; and
16	WHEREAS, The Airport can eliminate incompatibility under Title 21 by acquiring
17	avigation easements; and
18	WHEREAS, The California Public Utilities Code provides for the adoption of airport
19	land use compatibility plans to safeguard the general welfare of the inhabitants within the
20	vicinity of airports and the public in general; and
21	WHEREAS, The City/County Association of Governments of San Mateo County
22	adopted the Comprehensive Airport Land Use Compatibility Plan for the Environs of San
23	Francisco International Airport (the "ALUCP"); and
24	WHEREAS, The ALUCP requires, as a condition of approving the Development, that
25	the Grantor grant the City and County of San Francisco, at no cost to City and County of San

Francisco, an avigation easement, a copy of which is on file with the Clerk of the Board of
 Supervisors in File No. 220237; and

WHEREAS, On January 8, 2022, the Airport Commission by Resolution No. 22-0009, a copy of which is on file with the Clerk of the Board of Supervisors under File No. 220237 and incorporated by reference, authorized the Airport to request the Board of Supervisors approval to accept and record the grant of avigation easement; and

WHEREAS, The Director of Planning, by letter dated February 1, 2022, which is on file
with the Board of Supervisors under File No. 220237 and incorporated by reference, found
that the acquisition of the avigation easement is consistent with the General Plan, and with the
eight priority policies of Planning Code, Section 101.1; and

WHEREAS, The Planning Department has determined that the actions contemplated in
this Resolution comply with the California Environmental Quality Act (California Public
Resources Code, Sections 21000 et seq.); said determination is on file with the Clerk of the
Board of Supervisors in File No. 220237 and is incorporated herein by reference; the Board
affirms this determination; now, therefore, be it

16 RESOLVED, That in accordance with the recommendations of the Airport Commission 17 and the Director of Property, the Board of Supervisors approves and authorizes the Director of 18 Property to accept the grant of avigation easement; and, be it

FURTHER RESOLVED, That the Board of Supervisors authorizes the Director of Property to enter into any additions, amendments, or other modifications to the grant of avigation easement that the Director of Property determines, in consultation with the Office of the City Attorney, are in the best interest of the City, do not materially increase the obligations or liabilities of the City, and are necessary and advisable to complete the transaction and effectuate the purpose and intent of this Resolution, such determination to be conclusively

evidenced by the execution and delivery by the Director of Property of the grant of avigation
 easement and any amendments; and, be it

3 FURTHER RESOLVED, That the Director of Property is authorized, in the name and on behalf of the City and County, to accept the grant of avigation easement from the Grantor 4 5 and to take any and all steps (including, but not limited to, the execution and delivery of any 6 and all certificates, agreements, notices, escrow instructions, closing documents, and other 7 instruments or documents) as the Director of Property deems necessary or appropriate in 8 order to accept the grant of avigation easement, or to otherwise effectuate the purpose and 9 intent of this Resolution, such determination to be conclusively evidenced by the execution 10 and delivery by the Director of Property of any such documents; and, be it FURTHER RESOLVED, That within thirty (30) days of the grant of avigation easement 11 12 being fully executed by all parties, the Director of Property shall provide a copy of the grant of 13 avigation easement to the Clerk of the Board for inclusion in the official file. 14

15 RECOMMENDED:

16

17 /s/
18 Ivar C. Satero Airport Director
19
20
21 /s/ Andrico Penick
22 Director of Property
23
24
25

AIRPORT COMMISSION

CITY AND COUNTY OF SAN FRANCISCO RESOLUTION NO. 22-0009

AUTHORIZATION TO ACQUIRE AN AVIGATION EASEMENT FOR A DEVELOPMENT PROJECT IN UNINCORPORATED SOUTH SAN FRANCISCO AT NO COST, AND TO **REQUEST THE BOARD OF SUPERVISORS' APPROVAL TO ACCEPT AND RECORD THE** EASEMENT

- WHEREAS, the Airport is required by the State of California Noise Standards for Airports (Title 21, California Code of Regulations) to eliminate incompatible land uses within its noise impact area, and the Airport can eliminate incompatibility under Title 21 by acquiring avigation easements, which acknowledge the right for the passage of aircraft over a property and grant the right to cause noise and other environmental effects of aircraft operations to and from the Airport; and
- the California Public Utilities Code provides for the adoption of airport land use WHEREAS, compatibility plans to safeguard the general welfare of the inhabitants within the vicinity of airports and the public in general; and
- WHEREAS, the City/County Association of Governments of San Mateo County adopted the Comprehensive Airport Land Use Compatibility Plan for the Environs of San Francisco International Airport (ALUCP), which requires as a condition of approving developments in San Mateo County located within the 65 decibel Community Noise Equivalent Level noise contour for the Airport, that property owners grant the City and County of San Francisco, at no cost, a perpetual avigation easement; and
- the property owner developing a single family residential development at 297 Alta Vista WHEREAS, Drive in unincorporated South San Francisco, California is granting a perpetual avigation easement to the City and County of San Francisco, as required under Policy NP-3, Grant of Avigation Easement, of the ALUCP; and
- following a General Plan conformity determination by the Planning Department and WHEREAS, approval by the Board of Supervisors, the Director of Real Estate would sign the avigation easement and Airport staff would record the easement in San Mateo County; now, therefore, be it
- RESOLVED, that the Airport Commission hereby authorizes the Director to acquire an avigation easement for 297 Alta Vista Drive (APN Number 013-122-150) in unincorporated South San Francisco; and, be it further
- RESOLVED, that the Airport Commission hereby authorizes the Director to request the Board of Supervisors' approval to accept and record the easement.

I hereby certify that the foregoing resolution was adopted by the Airport Commission at its meeting of ______ JAN 18 2022

Jan Secretary

22-0009

JAN 1 8 2022

San Francisco International Airport

MEMORANDUM

January 18, 2022

TO:	AIRPORT COMMISSION
	Hon. Larry Mazzola, President
	Hon. Eleanor Johns, Vice President
	Hon. Everett A. Hewlett, Jr.
	Hon. Jane Natoli
	Hon. Malcolm Yeung

FROM: Airport Director

SUBJECT: Authorization to Accept and Record an Avigation Easement

DIRECTOR'S RECOMMENDATION: AUTHORIZE THE AIRPORT DIRECTOR TO ACQUIRE AN AVIGATION EASEMENT FOR A DEVELOPMENT PROJECT IN UNINCORPORATED SOUTH SAN FRANCISCO AT NO COST TO THE CITY AND COUNTY OF SAN FRANCISCO, AND TO REQUEST THE BOARD OF SUPERVISORS' APPROVAL TO ACCEPT AND RECORD THE EASEMENT.

Executive Summary

Staff seeks authorization to acquire an avigation easement from a property owner located in an area affected by aircraft noise in unincorporated South San Francisco, at no cost to the City and County of San Francisco. The property owner of a single-family residential development project is granting the Airport an avigation easement, as required by the Airport Land Use Compatibility Plan. The avigation easement provides protection to the Airport in that property owner would acknowledge the City and County of San Francisco's right to permit the flight of aircraft through the airspace above and in the vicinity of the property, and grant the right to impose noise, sound, vibration, and other environmental effects incident to the operation of aircraft. Staff also seeks authorization to request the Board of Supervisors' approval to accept and record the easement.

In light of the ongoing COVID-19 crisis and its impact on Airport finances, Staff has considered the financial implications of accepting and recording the avigation easement and determined that the easement would be acquired at no cost to the City and County of San Francisco.

Background

The San Francisco International Airport (Airport) is required by the State of California Noise Standards for Airports (Title 21, California Code of Regulations) to eliminate incompatible land uses within its noise impact area. Incompatible land uses include residences, schools, hospitals, and places of worship. The Airport can eliminate incompatibility under Title 21 by acquiring avigation easements, which acknowledge the right for the passage of aircraft over a property, and grant the right to cause noise and other environmental effects of aircraft operations, to and from the Airport.

The California Public Utilities Code provides for the adoption of airport land use compatibility plans to safeguard the general welfare of the inhabitants within the vicinity of airports and the public in general. The City/County Association of Governments of San Mateo County adopted the *Comprehensive Airport Land Use Compatibility Plan for the Environs of San Francisco International Airport* (ALUCP). The ALUCP

THIS PRINT COVERS CALENDAR ITEM NO. 9

AIRPORT COMMISSION CITY AND COUNTY OF SAN FRANCISCO						
LONDON N. BREED MAYOR	LARRY MAZZOLA PRESIDENT	ELEANOR JOHNS VICE PRESIDENT	EVERETT A. HEWLETT, JR.	JANE NATOLI	MALCOLM YEUNG	IVAR C. SATERO AIRPORT DIRECTOR

requires, as a condition of approving developments in San Mateo County located within the 65 decibel Community Noise Equivalent Level noise contour for the Airport, that property owners grant the City and County of San Francisco, at no cost, a perpetual avigation easement.

A property owner is developing a single-family residential development at 297 Alta Vista Drive (APN Number 013-122-150) in unincorporated South San Francisco, California. Because the project is located inside of the Noise Impact Boundary, the San Mateo County Airport Land Use Commission conditionally approved the proposed development, pending the property owner granting an avigation easement to the City and County of San Francisco, as required under Policy NP-3, Grant of Avigation Easement, of the ALUCP.

Acceptance and Recordation of Easements

With Airport Commission authorization, Staff can submit the easement signed by the property owner to the Real Estate Division. Following a General Plan conformity determination by the Planning Department and approval by the Board of Supervisors, the Director of Real Estate would sign the avigation easement and Airport staff would record the easement in San Mateo County.

Recommendation

I recommend the Commission authorize the Director to acquire an avigation easement for 297 Alta Vista Drive (APN Number 013-122-150) in unincorporated South San Francisco, and request the Board of Supervisors' approval to accept and record the easement.

Ivar C. Satero Airport Director

Prepared by: Geoffrey W. Neumayr Chief Development Officer Planning, Design & Construction

Attachment

RECORDING REQUESTED BY AND WHEN RECORDED MAIL TO:

City and County of San Francisco Real Estate Department 25 Van Ness Avenue, Suite 400 San Francisco, CA 94102

GRANT OF AVIGATION EASEMENT

.

53

This Grant of Avigation Easement is executed and delivered as of this <u>13</u> day of <u>December</u>, 2021, by <u>Gabriel Gonzalez Jr.</u> ("GRANTOR"), and the City and County of San Francisco, a political subdivision of the State of California ("CITY" or "GRANTEE"), with reference to the following facts:

Recitals

A. GRANTOR is the owner of that certain property ("Real Property"), legally described in Exhibit "A," attached hereto and incorporated herein by reference, the street address of which is: <u>297 Alta</u> Vista Drive, South San Francisco, California.

B. CITY is the owner and operator of the San Francisco International Airport (SFO).

C. Pursuant to the relevant content in the Comprehensive Airport Land Use Compatibility Plan (ALUCP) for the environs of SFO, as amended, as a condition of, and prior to, approval of a permit by the relevant land use authority (city or county) for the development or improvement of property within the 65 decibel (dB) Community Noise Equivalent Level (CNEL) boundary and higher as shown on the 2020 noise contour map in the ALUCP, the grant by GRANTOR of a permanent non-exclusive easement for the purposes set forth in Section 1 below, and rights and servitudes pertaining thereto (the "Avigation Easement"), shall be required in favor of CITY. A copy of the noise contour map for the Fourth Quarter of 2019, filed with the State of California, Department of Transportation, Division of Aeronautics, in accordance with Section 5025 of Title 21 of the California Code of Regulations, referenced herein that illustrates the location of the GRANTOR's Real Property is attached hereto as Exhibit "B." The Avigation Easement shall be recorded in the chain of title in the County of San Mateo Assessor-Clerk-Recorder's Office prior to issuance of the permit.

D. All relevant CNEL noise contour maps and grid data needed to identify the aircraft noise levels for all properties located within the 65 dB CNEL aircraft noise contour and higher, to determine the application of this Avigation Easement as stated in Section 3.2 herein, are available from the www.flysfo.com website or from the Noise Abatement Office staff at SFO.

Grant of Avigation Easement

1. <u>Grant</u>. GRANTOR, individually and for the heirs, successors and assigns of GRANTOR, hereby grants, conveys and assigns to CITY and its successors, a perpetual and assignable Avigation Easement in and over the Real Property for the purposes described herein below.

1.1 Passage of Aircraft. The Avigation Easement shall include for the use and benefit of the public, the easement and continuing right to fly, or cause or permit the flight by any and all persons, of any aircraft, of any and all kinds now or hereafter known, in, through, across or about any portion of the airspace above and within the vicinity of the Real Property, with such rights of use and passage by aircraft without restriction as to frequency, type of aircraft and proximity to the surface of the Real Property, so long as the exercise of such rights is not in violation of then applicable federal laws governing flight operations.

1.2 <u>Noise and Other Incidental Effects</u>. The Avigation Easement shall include the right to cause within, and to enter or penetrate into or transmit through, any improved or unimproved portion of Real Property, and within all airspace above Real Property, such noise, sounds, vibrations, air currents, illumination, electronic interference and aircraft engine exhaust and emissions, dust, discomfort or other environmental effects incident to aircraft operations, and any and all resulting interference with use and enjoyment, and any consequent reduction in market value, all due to the operation of aircraft to and from SFO upon GRANTOR's Real Property.

1.3 <u>Interference with Air Navigation/Communications</u>. In furtherance of this Avigation Easement, GRANTOR covenants that it will not construct, install, permit or allow any building, structure, improvement, tree, or other object on the Real Property to constitute an obstruction to air navigation, or to use or permit the use of Real Property in such a manner as to create electrical or electronic interference with aircraft communications systems, aircraft navigation equipment, or with Federal Aviation Administration, airline, or airport personnel communication with any aircraft.

2. <u>Baseline</u>. The 65 dB CNEL noise contour shown on the quarterly noise map for the Fourth Quarter of 2019, attached as Exhibit B, shall be the basis for determining the baseline level for the GRANTOR's Real Property.

3. <u>Waiver of Legal Actions and Exceptions</u>. GRANTOR, together with its successors in interest and assigns, hereby waives its right to legal action against CITY, its successors or assigns, for monetary damages or other redress due to impacts, as described in Section 1.2 of the granted rights of easement, associated with aircraft operations in the air or on the ground at SFO, including future increases in the volume or changes in location of said operations. However, this waiver shall not apply under the circumstances specified below.

3.1 For Property Located Outside the 65 dB CNEL Boundary. The waiver shall not be in effect for property located outside the 65 dB CNEL noise contour boundary as shown in Exhibit B, if three (3) of any four (4) quarterly noise report maps, as reported to the State of California, for any calendar year show that the noise level imposed on GRANTOR's Real Property exceeds 68 dB CNEL or higher, and the waiver shall remain not in effect until two (2) consecutive subsequent quarterly noise maps show the level of noise to be at or lower than 68 dB CNEL.

3.2 For Property Located Within the 65 dB CNEL Boundary and Higher. The waiver shall not be in effect for property located within the 65 dB CNEL noise contour boundary and higher, as shown in Exhibit B, if three (3) of any four (4) quarterly noise report maps, as reported to the State of California, for any calendar year show that the noise level imposed on GRANTOR's Real Property exceeds the baseline CNEL level as stated in Section 2 by more than 3 dB CNEL (68 dB CNEL and higher), and the waiver shall remain not in effect until two (2) consecutive subsequent quarterly noise maps show the level of noise to have been no more than 3 dB CNEL greater than the baseline.

3.3. <u>Exceptions.</u> Any change in the noise level, as reported on a quarterly noise map for SFO filed with the State of California, Department of Transportation, Division of Aeronautics, in accordance with Section 5025 of Title 21 of the California Code of Regulations, which reflects a change in noise level which results from the temporary increased use of certain runways, due to construction or repair of other runways, or due to any other cause or causes beyond the control of CITY (e.g., weather or wind conditions, but not flight pattern shifts authorized by the Federal Aviation Administration) shall not be used to compute the noise level imposed on GRANTOR's Real Property for the purposes of this Section 3.

4. <u>Negligent or Unlawful Acts Excepted</u>. This grant of Avigation Easement shall not operate to deprive the GRANTOR, its successors or assigns, of any rights which it may from time to time have against any air carrier or private operator for negligent and/or unlawful operation of aircraft to, from, or in or about SFO, nor does this Avigation Easement include or authorize aircraft landing, explosion, crash, or falling objects causing direct physical injury to persons or direct physical damage to property.

5. <u>Easement Benefit</u>. The Avigation Easement shall be deemed both appurtenant to and for the direct benefit of that real property which constitutes the San Francisco International Airport, and shall be deemed in gross, being conveyed to CITY for the benefit of the CITY and any and all members of the general public who may use said easement, taking off from, landing upon, or operating such aircraft in or about SFO, or otherwise flying through the airspace above or in the vicinity of Real Property.

6. <u>Covenants Run with the Land</u>. These covenants and agreements run with the land (Real Property) in perpetuity, and any grantee, heir, agent, successor, or assign of the GRANTOR who acquires

any estate or interest in or right to use Real Property shall be bound by this Avigation Easement for the benefit of CITY, and its agents, successors and assigns.

7. <u>Termination</u>. This Avigation Easement shall terminate and have no further force and effect if the project for which the easement was granted is not built and the permit and any permit extensions authorizing the construction of the use have expired or been revoked. Upon notification by the city or county granting the permit, CITY shall record a Notice of Termination in the chain of title in the County of San Mateo Recorder's Office.

IN WITNESS WHEREOF, the parties have caused this agreement to be executed this $_$ day of

December, 204.

GRANTOR

By: Name:

Title:

GABRIEL GONZALEZ Jn. OWNER

A notary public or other officer completing this certificate verifies only the identity of the individual who signed the document to which this certificate is attached, and not the truthfulness, accuracy, or validity of that document.

State of California) County of <u>San mateo</u>)

I certify under PENALTY OF PERJURY under the laws of the State of California that the foregoing paragraph is true and correct.

WITNESS my hand and official seal.

Signature

Theras	
V	



CERTIFICATE OF ACCEPTANCE

As required under Government Code Section 27281, this is to certify that the interest in real property conveyed by the Grant of Avigation Easement dated from ______ ("Grantor"), to the City and County of San Francisco, a municipal corporation ("Grantee"), is hereby accepted by order of its Board of Supervisors' Resolution No. _____, adopted on _____, and Grantee consents to recordation thereof by its duly authorized officer.

Dated:

CITY AND COUNTY OF SAN FRANCISCO, a municipal corporation

By: ______Andrico Penick Director of Property

APPROVED LEGAL DESCRIPTION

By: ______Bradley Luken SFO Chief Surveyor

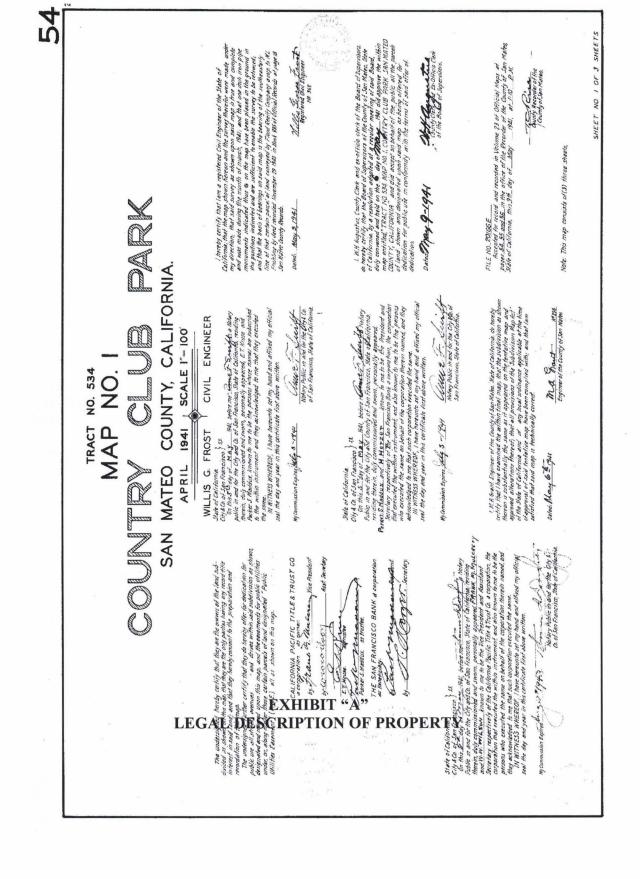
Attachments: Exhibit "A" - Legal Description of Real Property Exhibit "B" – Quarterly Noise Map Depicting Location of Real Property

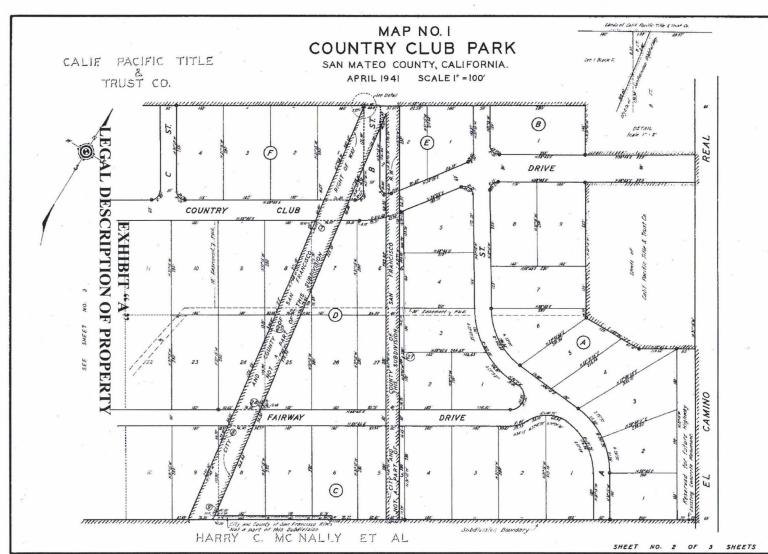
EXHIBIT "A" LEGAL DESCRIPTION OF PROPERTY

Real Property in the unincorporated area of the County of San Mateo, State of California, described as follows:

LOT 14 IN BLOCK C, AS SHOWN ON THAT MAP ENTITLED TRACT NO. 534, MAP NO. 1, COUNTY CLUB PARK, FILED IN THE OFFICE OF THE COUNTY RECORDER OF SAN MATEO COUNTY, STATE OF CALIFORNIA ON MAY 9, 1941, IN BOOK 23 OF MAPS, AT PAGES 54, 55, AND 56, AS ATTACHED HERETO AND MADE PART HEREOF.

APN: 013-122-150





E

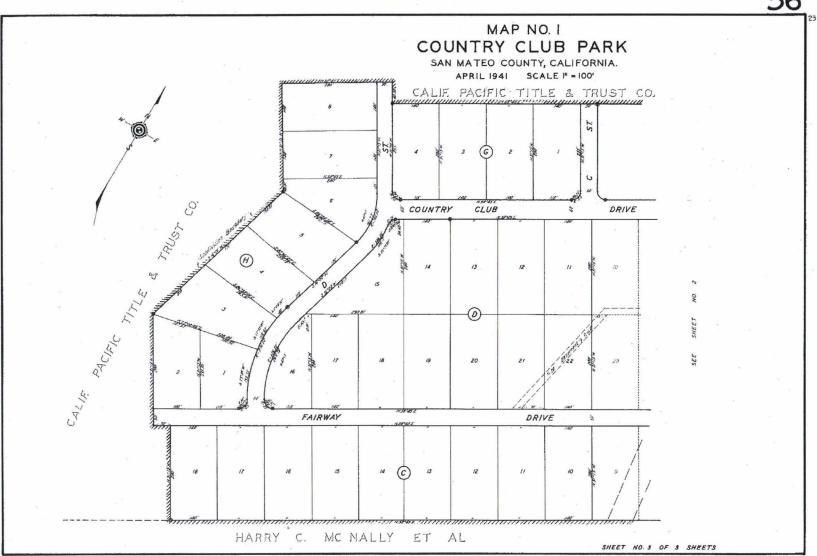


EXHIBIT "B" QUARTERLY NOISE MAP DEPICTING LOCATION OF REAL PROPERTY









7,000 ft

NORTH

P:\GIS\Projects\SFO\MXD\SF0_ExA_2019Q4_NoiseMapDepicting_297AltaVistaDr_20211119.mxd



San Francisco International Airport

June 30, 2021

VIA EMAIL ONLY

Don Lewis San Francisco Planning Department Environmental Planning Division 49 South Van Ness Avenue, Suite 1400 San Francisco, California 94103

Subject: Not a Project Request: Acceptance and Recording of Avigation Easements, Comprehensive Airport Land Use Compatibility Plan (ALUCP) for the Environs of San Francisco International Airport

The City and County of San Francisco, by and through the San Francisco Airport Commission, proposes to continue to adhere to Title 21 of the California Code of Regulations and eliminate new incompatible land uses within the noise impact area of the San Francisco International Airport (SFO or the Airport) by acquiring avigation easements.

The California Public Utilities Code outlines the statutory requirements for designated airport land use commissions to prepare an Airport Land Use Compatibility Plan (ALUCP). The City/County Association of Governments of San Mateo County (C/CAG) is the designated airport land use commission for SFO. In 2011, C/CAG prepared and adopted the *Comprehensive Airport Land Use Compatibility Plan (ALUCP) for the Environs of San Francisco International Airport* with policies to be adopted by C/CAG members to ensure members' general plans and applicable specific plans are kept consistent with the ALUCP (California Government Code Section 65302.3). As a condition of approval of new noise-sensitive residential developments (within the Community Noise Equivalent Level 65-70 A-weighted decibel contour), the SFO ALUCP requires the property owners grant avigation easements to the City and County of San Francisco at no cost.

Airport staff seeks the San Francisco Planning Department, Environmental Planning Division's concurrence that the acceptance and recording of an avigation easement by the City and County of San Francisco is defined as not a project under CEQA Guidelines Sections 15378 and 15060 (c)(2). The recordation of an easement is an organizational or administrative activity of the local government that would not result in a direct or indirect physical change to the environment.

* * *

Please contact me with any questions or concerns at (650) 821-7844 or audrey.park@flysfo.com.

Sincerely, ______DocuSigned by:

Audrey Park

6/30/2021 Audrey Park San Francisco International Airport Planning and Environmental Affairs Not defined as a project under CEQA Guidelines Sections 15378 and 15060(c)(2) because it would not result in a direct or indirect physical change in the environment.

Don Lewis 7/13/2021

AIRPORT COMMISSION CITY AND COUNTY OF SAN FRANCISCO

 LONDON N. BREED
 LARRY MAZZOLA
 ELEANOR JOHNS
 RICHARD J. GUGGENHIME
 EVERETT A. HEWLETT, JR.
 MALCOLM YEUNG
 IVAR C. SATERO

 MAYOR
 PRESIDENT
 VICE PRESIDENT
 AIRPORT DIRECTOR
 AIRPORT DIRECTOR

San Francisco International Airport

March 7, 2022

Ms. Angela Calvillo Clerk of the Board Board of Supervisors City Hall 1 Dr. Carlton B. Goodlett Place, Room 244 San Francisco, California 94102-4689

Subject: Board of Supervisors' Approval to Accept and Record an Avigation Easement in Favor of the City and County of San Francisco at 297 Alta Vista Drive, South San Francisco, California, as Provided for in the Airport Land Use Compatibility Plan for the Environs of San Francisco International Airport

The San Francisco International Airport (the Airport) requests the Board of Supervisors' approval to accept and record an avigation easement in favor of the City and County of San Francisco (the City) at 297 Alta Vista Drive in South San Francisco, California. The property owner has proposed building an additional single family dwelling unit on the site. Because the project is located inside of the Noise Impact Boundary for the Airport, the San Mateo County Airport Land Use Commission conditionally approved the proposed development, pending the property owner granting an avigation easement to the City at no cost, as required under Noise Compatibility Policy NP-3 (Grant of Avigation Easement) of the *Comprehensive Airport Land Use Compatibility Plan for the Environs of San Francisco International Airport*. The avigation easement would grant the City the right to permit the flight of aircraft through the airspace above and in the vicinity of the properties and to impose noise, sound, vibration, and other environmental effects incident to the operation of aircraft.

The following is a list of accompanying documents:

- Board of Supervisors Resolution (one original and one copy);
- Airport Commission Resolution No. 22-0009;
- Memorandum accompanying Airport Commission Resolution No. 22-0009;
- General Plan Referral for 297 Alta Vista Drive, South San Francisco (2022-000701GPR);
- Avigation Easement for 297 Alta Vista Drive, South San Francisco; and
- San Francisco Planning Department determination of "Not a Project" under CEQA.

The following person may be contacted regarding this matter:

Audrey Park, Environmental Affairs Manager (650) 821-7844 | audrey.park@flysfo.com

Very truly yours,

Kantrice Ogletree /s/

Kantrice Ogletree Commission Secretary

Enclosures

cc: Dyanna Quizon, SFO Governmental Affairs Nupur Sinha, SFO Director of Planning and Environmental Affairs

AIRPORT COMMISSION CITY AND COUNTY OF SAN FRANCISCO

LONDON N. BREED	ELEANOR JOHNS	MALCOLM YEUNG	EVERETT A. HEWLETT, JR.	JANE NATOLI	IVAR C. SATERO
MAYOR	PRESIDENT	VICE PRESIDENT			AIRPORT DIRECTOR