### **OWNER'S STATEMENT:**

"WE HEREBY STATE THAT WE ARE ALL THE OWNERS OF AND HOLDERS OF SECURITY INTEREST OR HAVE SOME RIGHT, TITLE, OR INTEREST IN AND TO THE REAL PROPERTY INCLUDED WITHIN THE SUBDIVISION SHOWN UPON THIS MAP; THAT WE ARE THE ONLY PERSONS WHOSE CONSENT IS NECESSARY TO PASS A CLEAR TITLE TO SAID REAL PROPERTY; THAT WE HEREBY CONSENT TO THE MAKING AND RECORDING OF SAID MAP AS SHOWN WITHIN THE DISTINCTIVE BORDERLINE; THAT SAID MAP CONSTITUTES AND CONSISTS OF A SURVEY MAP SHOWING MONUMENTATION ON THE GROUND WITHIN THE MEANING OF PARAGRAPHS 4120 AND 4285 OF THE CIVIL CODE OF THE STATE OF CALIFORNIA; AND THAT WE HEREBY CONSENT TO THE MAKING AND RECORDING OF SAID MAP PURSUANT TO DIVISION 4, PART 5, CHAPTER 3, ARTICLE 4 OF THE CIVIL CODE OF THE STATE OF CALIFORNIA".

"WE FURTHER STATE THAT, AT OUR REQUEST, AND IN CONFORMANCE WITH THE SUBDIVISION CODE OF THE CITY AND COUNTY OF SAN FRANCISCO AND WITH SECTION 66445(c) OF THE GOVERNMENT CODE. THE SIGNATURE(S) OF THE HOLDER(S) OF BENEFICIAL INTEREST(S) OR THE TRUSTEE( SAID INTEREST(S) HAVE BEEN OMITTED FROM THIS PARCEL MAP. WE ALSO FURTHER STATE THAT THE CERTIFICATE OF CONSENT AND SUBORDINATION OF THESE PARTIES TO THIS MAP AND TO THE CONDOMINIUM PLAN AS REQUIRED BY SECTION 4290 OF THE CIVIL CODE HAS, OR WILL BE, OBTAINED BY SEPARATE INSTRUMENT.

IN WITNESS WHEREOF, WE, THE UNDERSIGNED, HAVE CAUSED THIS STATEMENT TO BE EXECUTED.

### **OWNERS:**

BRENDAN McGRATH AND KELLY McGRATH

### OWNER'S ACKNOWLEDGMENT:

A NOTARY PUBLIC OR OTHER OFFICER COMPLETING THIS CERTIFICATE VERIFIES ONLY THE IDENTITY OF THE INDIVIDUAL WHO SIGNED THE DOCUMENT TO WHICH THIS CERTIFICATE IS ATTACHED, AND NOT THE TRUTHFULNESS, ACCURACY, OR VALIDITY OF THAT DOCUMENT.

STATE OF CALIFORNIA

BEFORE ME. .....

COUNTY OF San Francisco ON May 23,2022

James Kahn INSERT NAME)

NOTARY PUBLIC

PERSONALLY APPEARED: Brendan McGrath WHO PROVED TO ME ON THE BASIS OF SATISFACTORY EVIDENCE TO BE THE PERSON(S) WHOSE NAME(S) IS/ARE SUBSCRIBED TO THE WITHIN INSTRUMENT AND ACKNOWLEDGED TO ME THAT HE/SHE/THEY EXECUTED THE SAME IN HIS/HER/THEIR AUTHORIZED CAPACITY(IES), AND THAT BY HIS/HER/THEIR SIGNATURE(S) ON THE INSTRUMENT THE PERSON(S) OR THE ENTITY UPON BEHALF OF WHICH THE PERSON(S) ACTED. EXECUTED THE INSTRUMENT.

I CERTIFY UNDER PENALTY OF PERJURY UNDER THE LAWS OF THE STATE OF CALIFORNIA THAT THE FOREGOING PARAGRAPH IS TRUE AND CORRECT.

WITNESS MY HAND AND OFFICIAL SEAL.

SIGNATURE: (NOTE: SEAL OPTIONAL IF THE FOLLOWING INFORMATION IS COMPLETED)

-ames hallen PRINTED NAME.

06/09/2023 COMMISSION EXPIRE

COMMISSION # OF NOTARY: San Mateo

PRINCIPAL COUNTY OF BUSINESS

2288376

## RECORDER'S STATEMENT:

FILED THIS . DAY OF ...

.. OF FINAL MAPS, AT PAGE(S) . IN BOOK ..... FREDERICK T. SEHER.

SIGNED. COUNTY RECORDER

**BENEFICIARY**:

COMMUNITY BANK OF THE BAY

Tommy Rodrign

BENEFICIARY ACKNOWLEDGMENT:

A NOTARY PUBLIC OR OTHER OFFICER COMPLETING THIS CERTIFICATE VERIFIES ONLY THE IDENTITY OF THE INDIVIDUAL WHO SIGNED THE DOCUMENT TO WHICH THIS CERTIFICATE IS ATTACHED, AND NOT THE TRUTHFULNESS, ACCURACY, OR VALIDITY OF THAT DOCUMENT.

STATE OF CALIFORNIA COUNTY OF San Francisco James

PERSONALLY APPEARED: JOMMY WHO PROVED TO ME ON THE BASIS OF SATISFACT VIDENCE TO BE THE PERSON(S) WHOSE NAME(S) IS/ARE SUBSCRIBED TO THE WITHIN INSTRUMENT AND ACKNOWLEDGED TO ME THAT HE/SHE/THEY EXECUTED THE SAME IN HIS/HER/THEIR AUTHORIZED CAPACITY(IES), AND THAT BY HIS/HER/THEIR SIGNATURE(S) ON THE INSTRUMENT THE PERSON(S) OR THE ENTITY UPON BEHALF OF WHICH THE PERSON(S) ACTED, EXECUTED THE INSTRUMENT.

I CERTIFY UNDER PENALTY OF PERJURY UNDER THE LAWS OF THE STATE OF CALIFORNIA THAT THE FOREGOING PARAGRAPH IS TRUE AND CORRECT.

WITNESS MY HAND AND OFFICIAL SEAL

IGNATURE.

(NØTE: SEAL OPTIONAL IF THE FOLLOWING INFORMATION IS COMPLETED)

JOB # 2063-17

, 20....., AT ..... M.

AT THE REQUEST OF

### SURVEYOR'S STATEMENT:

THIS MAP WAS PREPARED BY ME OR UNDER MY DIRECTION AND IS BASED UPON A FIELD SURVEY IN CONFORMANCE WITH THE REQUIREMENTS OF THE SUBDIVISION MAP ACT AND LOCAL ORDINANCE AT THE REQUEST OF BRENDAN MCGRATH ON JULY 6, 2017. I HEREBY STATE THAT ALL THE MONUMENTS ARE OF THE CHARACTER AND OCCUPY THE POSITIONS INDICATED OR THAT THEY WILL BE SET IN THOSE POSITIONS BEFORE JANUARY 1, 2023, AND THAT THE MONUMENTS ARE, OR WILL BE, SUFFICIENT TO ENABLE THE SURVEY TO BE RETRACED, AND THAT THIS FINAL MAP SUBSTANTIALLY CONFORMS TO THE CONDITIONALLY APPROVED TENTATIVE MAP.



FREDERICK T. SEHER, PLS

DATE: 06-02-72

LICENSE NO. 6216

### CITY AND COUNTY SURVEYOR'S STATEMENT:

I HEREBY STATE THAT I HAVE EXAMINED THIS MAP; THAT THE SUBDIVISION AS SHOWN IS SUBSTANTIALLY THE SAME AS IT APPEARED ON THE TENTATIVE MAP, IF ANY, AND ANY APPROVED ALTERATION THEREOF; THAT ALL PROVISIONS OF THE CALIFORNIA SUBDIVISION MAP ACT AND ANY LOCAL ORDINANCE APPLICABLE AT THE TIME OF APPROVAL OF THE TENTATIVE MAP, IF ANY, HAVE BEEN COMPLIED WITH; AND THAT I AM SATISFIED THIS MAP IS TECHNICALLY CORRECT.


WILLIAM E. BLACKWELL JR., PLS 825 ACTING CITY AND COUNTY SURVEYOR CITY AND COUNTY OF SAN FRANCISCO



NOTARY PUBLIC

TITLE:

2288376 COMMISSION # OF NOTAR



FINAL MAP NO. 10859

A 2 LOT VERTICAL SUBDIVISION: LOT 2 BEING A ONE LOT SUBDIVISION FOR 3 RESIDENTIAL CONDOMINIUM UNITS

BEING A SUBDIVISION OF THAT CERTAIN REAL PROPERTY AS DESCRIBED IN THAT CERTAIN DEED FILED FOR RECORD ON MAY 25, 2017, DOCUMENT NUMBER 2017-K455951-00 OF OFFICIAL RECORDS, ON FILE IN THE OFFICE OF THE RECORDER OF THE CITY AND COUNTY OF SAN FRANCISCO, CALIFORNIA.

ALSO BEING A PART OF MISSION BLOCK NO. 99.

CITY AND COUNTY OF SAN FRANCISCO

CALIFORNIA MAY, 2022



Frederick T. Seher & Associates, Inc. PROFESSIONAL LAND SURVEYORS

841 LOMBARD STREET, SAN FRANCISCO, CA 94133 PHONE (415) 921-7690 FAX (415) 921-7655

SHEET ONE OF FIVE SHEETS

APN: 3537-059



### TAX STATEMENT:

I, ANGELA CALVILLO, CLERK OF THE BOARD OF SUPERVISORS OF THE CITY AND COUNTY OF SAN FRANCISCO, STATE OF CALIFORNIA, DO HEREBY STATE THAT THE SUBDIVIDER HAS FILED A STATEMENT FROM THE TREASURER AND TAX COLLECTOR OF THE CITY AND COUNTY OF SAN FRANCISCO, SHOWING THAT ACCORDING TO THE RECORDS OF HIS OR HER OFFICE THERE ARE NO LIENS AGAINST THIS SUBDIVISION OR ANY PART THEREOF FOR UNPAID STATE, COUNTY, MUNICIPAL OR LOCAL TAXES, OR SPECIAL ASSESSMENTS COLLECTED AS TAXES.

CLERK OF THE BOARD OF SUPERVISORS CITY AND COUNTY OF SAN FRANCISCO STATE OF CALIFORNIA

#### CLERK'S STATEMENT:

I, ANGELA CALVILLO, CLERK OF THE BOARD OF SUPERVISORS OF THE CITY AND COUNTY OF SAN FRANCISCO, STATE OF CALIFORNIA, HEREBY STATE THAT SAID BOARD OF SUPERVISORS BY

ITS MOTION NO. ....., ADOPTED ......, 20....., 20....., APPROVED THIS MAP ENTITLED, "FINAL MAP NO. 10859".

IN TESTIMONY WHEREOF, I HAVE HEREUNTO SUBSCRIBED MY HAND AND CAUSED THE SEAL OF THE OFFICE TO BE AFFIXED.

DATE:

. DAY OF .....

07.06.2022

BY: CLERK OF THE BOARD OF SUPERVISORS CITY AND COUNTY OF SAN FRANCISCO STATE OF CALIFORNIA

APPROVALS:

THIS MAP IS APPROVED THIS .....

BY ORDER NO

CARLA SHORT INTERIM DIRECTOR OF PUBLIC WORKS CITY AND COUNTY OF SAN FRANCISCO STATE OF CALIFORNIA

### APPROVED AS TO FORM:

DAVID CHIU, CITY ATTORNEY

DEPUTY CITY ATTORNEY CITY AND COUNTY OF SAN FRANCISCO

BOARD OF SUPERVISORS' APPROVAL:

ON ....., 20....., THE BOARD OF SUPERVISORS OF THE CITY AND COUNTY OF SAN FRANCISCO, STATE OF CALIFORNIA APPROVED AND PASSED MOTION NO.

., A COPY OF WHICH IS ON FILE IN THE OFFICE OF THE BOARD

OF SUPERVISORS IN FILE NO. .....

### GENERAL NOTES REGARDING LOT 2 CONDOMINIUM PROJECT:

A) THIS MAP IS THE SURVEY MAP PORTION OF A CONDOMINIUM PLAN AS DESCRIBED IN CALIFORNIA CIVIL CODE SECTIONS 4120 AND 4285. THIS CONDOMINIUM PROJECT IS LIMITED TO A MAXIMUM NUMBER OF THREE (3) DWELLING UNITS.

B) ALL INGRESS(ES), EGRESS(ES), PATH(S) OF TRAVEL, FIRE/EMERGENCY EXIT(S) AND EXITING COMPONENTS, EXIT PATHWAY(S) AND PASSAGEWAY(S), STAIRWAY(S), CORRIDOR(S), ELEVATOR(S), AND COMMON USE ACCESSIBLE FEATURE(S) AND FACILITIES SUCH AS RESTROOMS THAT THE BUILDING CODE REQUIRES FOR COMMON USE SHALL BE HELD IN COMMON UNDIVIDED INTEREST.

C) UNLESS SPECIFIED OTHERWISE IN THE GOVERNING DOCUMENTS OF A CONDOMINIUM HOMEOWNERS' ASSOCIATION, INCLUDING ITS CONDITIONS, COVENANTS, AND RESTRICTIONS, THE HOMEOWNERS' ASSOCIATION SHALL BE RESPONSIBLE, IN PERPETUITY, FOR THE MAINTENANCE, REPAIR, AND REPLACEMENT OF:
(i) ALL GENERAL USE COMMON AREA IMPROVEMENTS; AND
(ii) ALL FRONTING SIDEWALKS, ALL PERMITTED OR UNPERMITTED PRIVATE ENCROACHMENTS AND PRIVATELY MAINTAINED STREET TREES FRONTING THE PROPERTY, AND ANY OTHER OBLIGATION IMPOSED ON PROPERTY OWNERS FRONTING A PUBLIC RIGHT-OF-WAY PURSUANT TO THE PUBLIC WORKS CODE OR OTHER APPLICABLE MUNICIPAL CODES.

D) IN THE EVENT THE AREAS IDENTIFIED IN (C)(ii) ARE NOT PROPERLY MAINTAINED, REPAIRED, AND REPLACED ACCORDING TO THE CITY REQUIREMENTS, EACH HOMEOWNER SHALL BE RESPONSIBLE TO THE EXTENT OF HIS/HER PROPORTIONATE OBLIGATION TO THE HOMEOWNERS' ASSOCIATION FOR THE MAINTENANCE, REPAIR, AND REPLACEMENT OF THOSE AREAS. FAILURE TO UNDERTAKE SUCH MAINTENANCE, REPAIR, AND REPLACEMENT MAY RESULT IN CITY ENFORCEMENT AND ABATEMENT ACTIONS AGAINST THE HOMEOWNERS' ASSOCIATION AND/OR THE INDIVIDUAL HOMEOWNERS, WHICH MAY INCLUDE, BUT NOT BE LIMITED TO IMPOSITION OF A LIEN AGAINST THE HOMEOWNER'S PROPERTY.

E) APPROVAL OF THIS MAP SHALL NOT BE DEEMED APPROVAL OF THE DESIGN, LOCATION, SIZE, DENSITY OR USE OF ANY STRUCTURE(S) OR ANCILLARY AREAS OF THE PROPERTY ASSOCIATED WITH STRUCTURES, NEW OR EXISTING, WHICH HAVE NOT BEEN REVIEWED OR APPROVED BY APPROPRIATE CITY AGENCIES NOR SHALL SUCH APPROVAL CONSTITUTE A WAIVER OF THE SUBDIVIDER'S OBLIGATION TO ABATE ANY OUTSTANDING MUNICIPAL CODE VIOLATIONS. ANY STRUCTURES CONSTRUCTED SUBSEQUENT TO APPROVAL OF THIS FINAL MAP SHALL COMPLY WITH ALL RELEVANT MUNICIPAL CODES, INCLUDING BUT NOT LIMITED TO THE PLANNING, HOUSING AND BUILDING CODES, IN EFFECT AT THE TIME OF ANY APPLICATION FOR REQUIRED PERMITS.

F) BAY WINDOWS, FIRE ESCAPES AND OTHER ENCROACHMENTS (IF ANY SHOWN HEREON, THAT EXIST, OR THAT MAY BE CONSTRUCTED) ONTO OR OVER BELCHER STREET ARE PERMITTED THROUGH AND ARE SUBJECT TO THE RESTRICTIONS SET FORTH IN THE BUILDING CODE AND PLANNING CODE OF THE CITY AND COUNTY OF SAN FRANCISCO. THIS MAP DOES NOT CONVEY ANY OWNERSHIP INTEREST IN SUCH ENCROACHMENT AREAS TO THE CONDOMINIUM UNIT OWNER(S).

G) SIGNIFICANT ENCROACHMENTS, TO THE EXTENT THEY WERE VISIBLE AND OBSERVED, ARE NOTED HEREON. HOWEVER, IT IS ACKNOWLEDGED THAT OTHER ENCROACHMENTS FROM/ONTO ADJOINING PROPERTIES MAY EXIST OR BE CONSTRUCTED. IT SHALL BE THE RESPONSIBILITY SOLELY OF THE PROPERTY OWNERS INVOLVED TO RESOLVE ANY ISSUES THAT MAY ARISE FROM ANY ENCROACHMENTS WHETHER DEPICTED HEREON OR NOT. THIS MAP DOES NOT PURPORT TO CONVEY ANY OWNERSHIP INTEREST IN AN ENCROACHMENT AREA TO ANY PROPERTY OWNER.

JOB # 2063-17

# FINAL MAP NO. 10859

## A 2 LOT VERTICAL SUBDIVISION: LOT 2 BEING A ONE LOT SUBDIVISION FOR 3 RESIDENTIAL CONDOMINIUM UNITS

BEING A SUBDIVISION OF THAT CERTAIN REAL PROPERTY AS DESCRIBED IN THAT CERTAIN DEED FILED FOR RECORD ON MAY 25, 2017, DOCUMENT NUMBER 2017-K455951-00 OF OFFICIAL RECORDS, ON FILE IN THE OFFICE OF THE RECORDER OF THE CITY AND COUNTY OF SAN FRANCISCO, CALIFORNIA.

ALSO BEING A PART OF MISSION BLOCK NO. 99.

CITY AND COUNTY OF SAN FRANCISCO

CALIFORNIA MAY, 2022



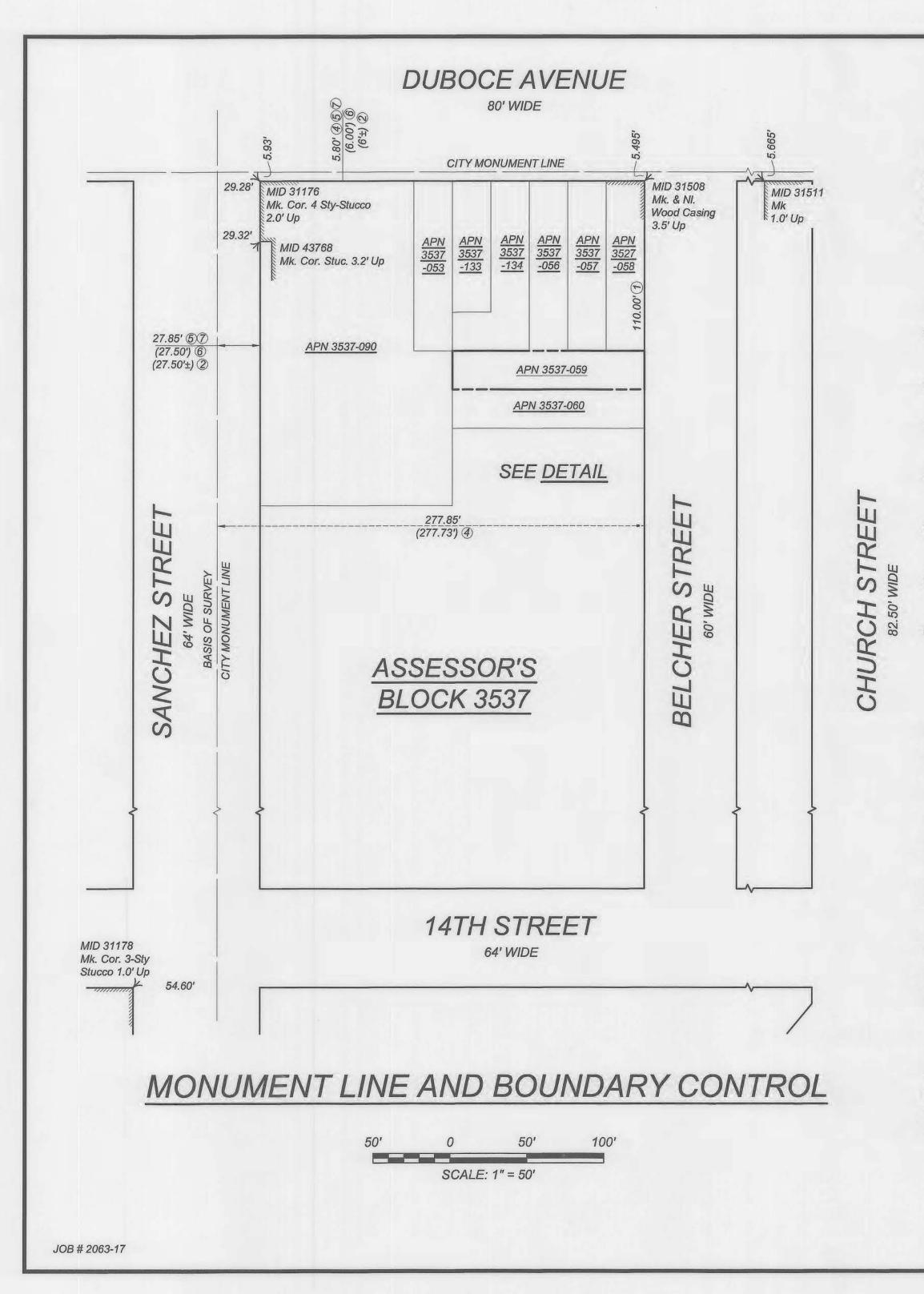
Frederick T. Seher & Associates, Inc.

PROFESSIONAL LAND SURVEYORS 841 LOMBARD STREET, SAN FRANCISCO, CA 94133 PHONE (415) 921-7690 FAX (415) 921-7655

SHEET TWO OF FIVE SHEETS

APN: 3537-059





### BASIS OF SURVEY:

BLOCK LINES OF BLOCK BOUNDED BY SANCHEZ STREET, BELCHER STREET, DUBOCE AVENUE, AND 14TH STREET WERE ESTABLISHED PARALLEL AND PERPENDICULAR TO THE CITY MONUMENT LINE IDENTIFIED AS BASIS OF SURVEY LINE. OTHER STREET LINES SHOWN HEREON WERE NOT ESTABLISHED. THEY ARE SHOWN TO FACILITATE THE RECOVERY OF MONUMENT LINE REFERENCE POINTS.

### MAP AND DEED REFERENCES:

- 1 GRANT DEED RECORDED MAY 25, 2017, DOCUMENT NUMBER 2017-K455941-00, ON FILE IN THE OFFICE OF THE RECORDER OF THE CITY AND COUNTY OF SAN FRANCISCO
- MONUMENT MAP NO. 234, ON FILE IN THE OFFICE OF THE CITY 2 AND COUNTY SURVEYOR
- PARCEL MAP FILED FOR RECORD JUNE 13, 2002, IN BOOK 74 OF (3) CONDOMINIUM MAPS, AT PAGES 120-122, SAN FRANCISCO COUNTY RECORDS
- 4 PARCEL MAP NO. 3605 FILED FOR RECORD DECEMBER 26, 2006, IN BOOK 98 OF CONDOMINIUM MAPS, AT PAGES 134-135, SAN FRANCISCO COUNTY RECORDS
- PARCEL MAP NO. 5578 FILED FOR RECORD SEPTEMBER 23, 2011, 5 IN BOOK 48 OF PARCEL MAPS, AT PAGES 87-88, SAN FRANCISCO COUNTY RECORDS
- RECORD OF SURVEY NO. 8758 FILED FOR RECORD MARCH 16, 6 2016, IN BOOK GG OF SURVEY MAPS, AT PAGE 23, SAN FRANCISCO COUNTY RECORDS
- 0 PARCEL MAP NO. 9547 FILED FOR RECORD NOVEMBER 1, 2019, IN BOOK 137 OF CONDOMINIUM MAPS, AT PAGES 16-18, SAN FRANCISCO COUNTY RECORDS

### BOUNDARY NOTES:

ALL ANGLES ARE 90° UNLESS OTHERWISE NOTED; MONUMENT LINES ARE AS SHOWN.

ALL DISTANCES ARE MEASURED UNLESS SHOWN OTHERWISE.

ALL DISTANCES ARE MEASURED IN FEET AND DECIMALS THEREOF

DETAILS MAY NOT BE TO SCALE AND MAY BE EXAGGERATED FOR CLARITY.

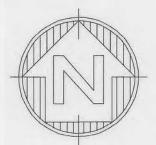
MONUMENT MARKS WITHIN THE SUBJECT BLOCK FOR ESTABLISHED MONUMENT LINES NOT SHOWN HEREON WERE SEARCHED FOR, NOT FOUND.

TAGS AND CUTS PER SURVEYS OF REFERENCE NOT SHOWN HEREON WERE SEARCHED FOR, NOT FOUND.

DISTANCES FROM BUILDING CORNERS TO PROPERTY LINE WERE MEASURED 5.0' UP FROM GROUND, OR AS NOTED. BUILDING TRIM IS EXCLUDED FROM THESE DISTANCES.

### FIELD SURVEY COMPLETION:

THE FIELD SURVEY FOR THIS MAP WAS COMPLETED ON JULY 6, 2017. ALL PHYSICAL DETAILS INCLUDING CITY AND PRIVATE MONUMENTATION SHOWN HEREON EXISTED AS OF THE FIELD SURVEY COMPLETION DATE, UNLESS OTHERWISE NOTED.



### LINETYPES:

MONUMENT LINE RIGHT OF WAY LINE PROPERTY LINE ADJACENT LOT LINE

### LEGEND:

- O SET RIVET & 3/4" BRASS TAG L.S. 6216 IN CURB
- FOUND NAIL & 3/4" BRASS TAG R.C.E. 12149 PER 3 .
- FOUND 2" BRASS DISK STAMPED P.L.S. 8934 PER 6 X.
- FOUND "L" CUT, ORIGIN UNKNOWN
- INDICATES RECORD DATA IN DISCREPANCY () WITH MEASURED, PER REFERENCE
- CLR CLEAR OF PROPERTY LINE
- MID MONUMENT NAME PER CITY AND COUNTY OF SAN FRANCISCO DATABASE
- OVR OVER PROPERTY LINE

# FINAL MAP NO. 10859

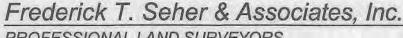
## A 2 LOT VERTICAL SUBDIVISION: LOT 2 BEING A ONE LOT SUBDIVISION FOR 3 RESIDENTIAL CONDOMINIUM UNITS

BEING A SUBDIVISION OF THAT CERTAIN REAL PROPERTY AS DESCRIBED IN THAT CERTAIN DEED FILED FOR RECORD ON MAY 25, 2017, DOCUMENT NUMBER 2017-K455951-00 OF OFFICIAL RECORDS, ON FILE IN THE OFFICE OF THE RECORDER OF THE CITY AND COUNTY OF SAN FRANCISCO, CALIFORNIA.

ALSO BEING A PART OF MISSION BLOCK NO. 99.

CITY AND COUNTY OF SAN FRANCISCO SCALE AS NOTED

CALIFORNIA MAY, 2022

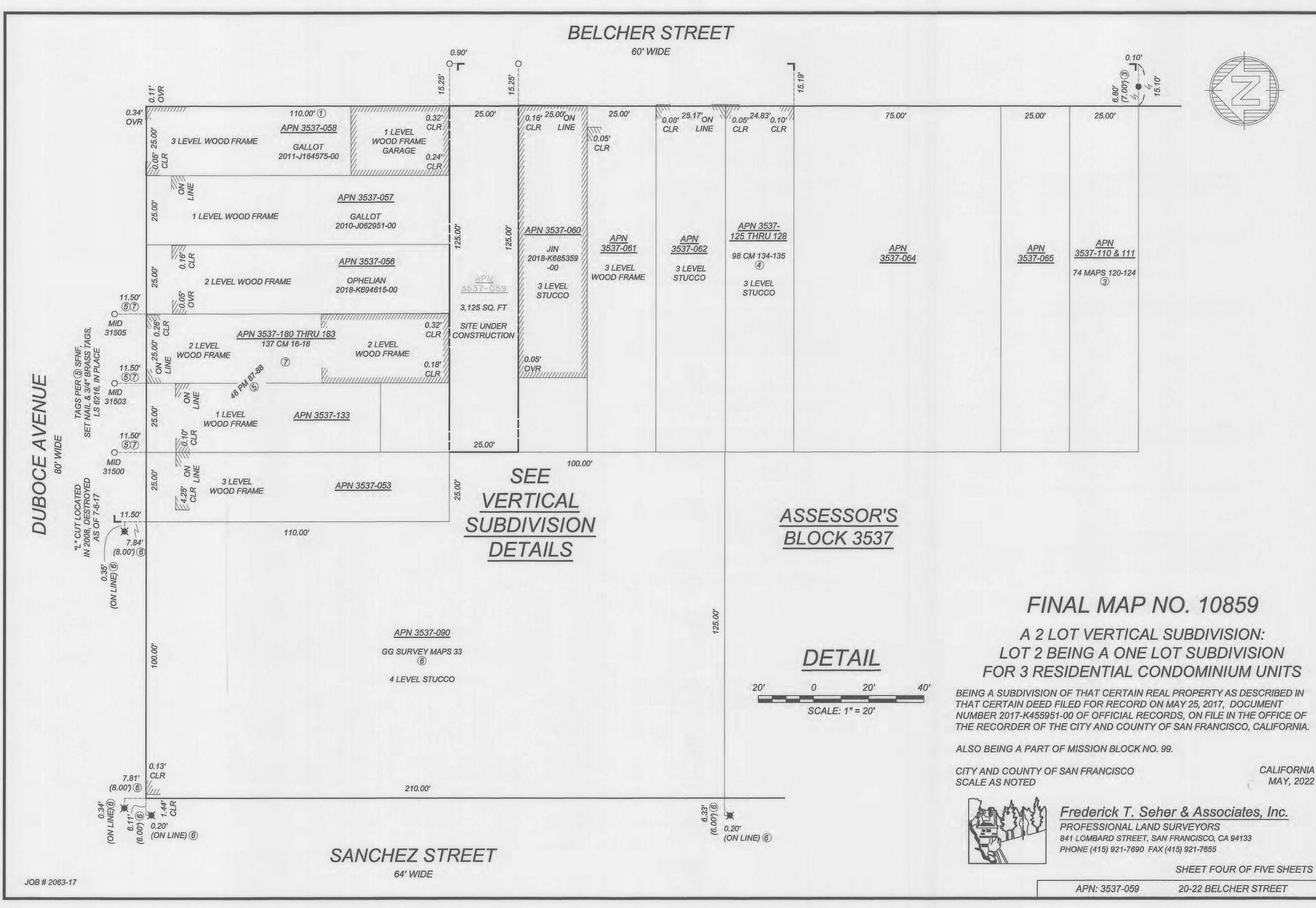


PROFESSIONAL LAND SURVEYORS 841 LOMBARD STREET, SAN FRANCISCO, CA 94133 PHONE (415) 921-7690 FAX (415) 921-7655

### SHEET THREE OF FIVE SHEETS

APN: 3537-059



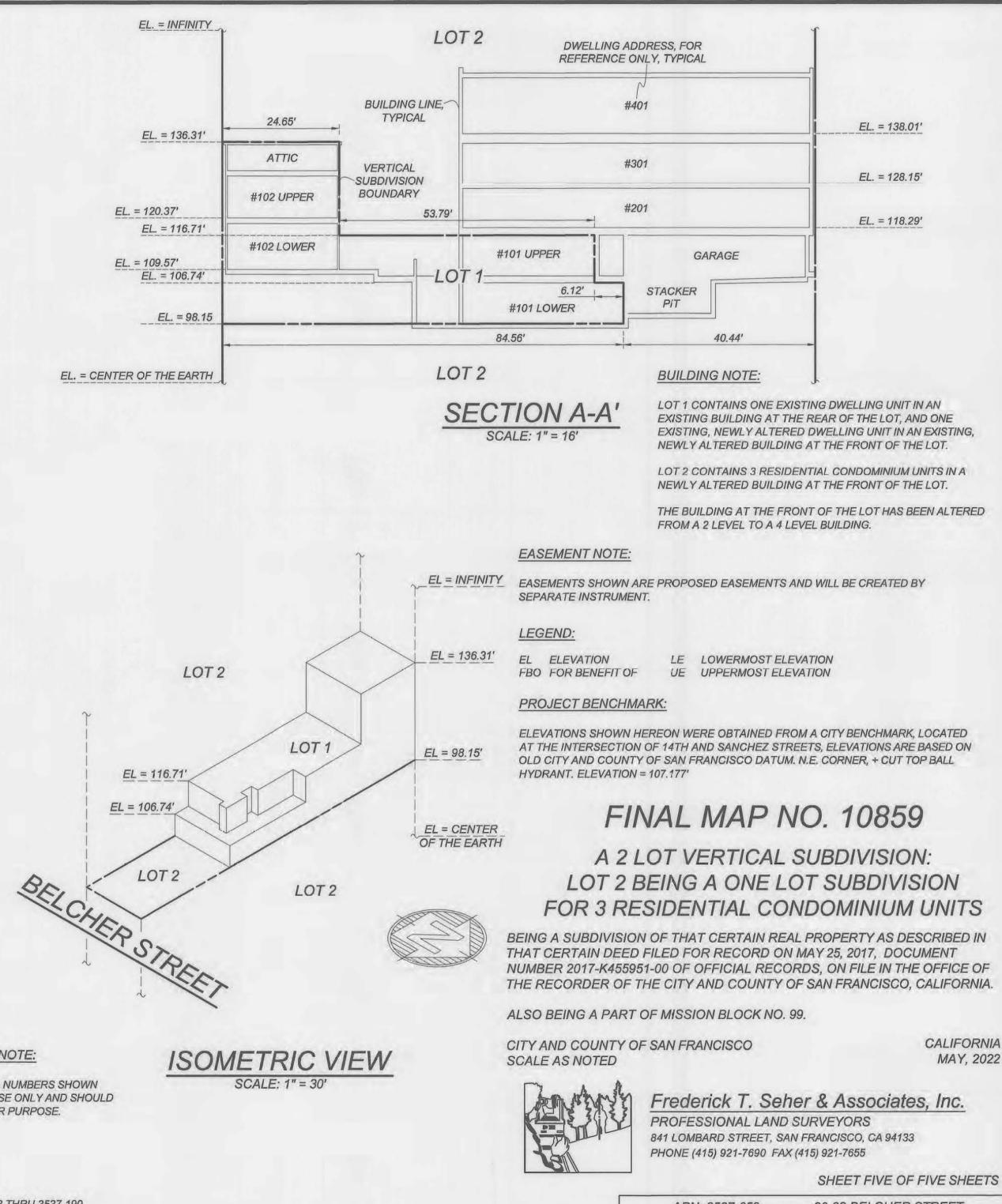


NUMBER 2017-K455951-00 OF OFFICIAL RECORDS, ON FILE IN THE OFFICE OF THE RECORDER OF THE CITY AND COUNTY OF SAN FRANCISCO, CALIFORNIA.

MAY, 2022



L 125.00' 2 24.65' 100.35' VERTICAL SUBDIVISION S BOUNDARY LOT 2 -(A') A-LOT 1 C 1 CH 100.35' 24.65' 125.00' BEL **UPPER FLOORS** U.E. = 136.31' L.E. = 116.71' VERTICAL SUBDIVISION BOUNDARY Ц 125.00' 2 75.06' 49.94' F EASEMENT\_ 16.26' 8 106 0.50' 102 E SHARED OPEN INGRESS, EGRESS & +4.89' S LINE, TYPICAL SPACE EASEMENT GARAGE EASEMENT A-FBO LOT 1 -A) P FBO LOT 2 2.06' 0 Ш LOT 2 -LOT 1 CH 24.65' 25.29' 28.50' 6.95' 39.61 46.56' 78.44' BEL STREET LEVEL U.E. = 116.71 L.E. = 106.74' Ш 125.00' 2 84.56' 40.44' VERTICAL S SUBDIVISION<sup>-</sup> BOUNDARY LOT 1 A-LOT 2 -(A') 0 4 I C 40.44' 84.56' 125.00' BE BASEMENT LEVEL U.E. = 106.74 L.E. = 98.15' **VERTICAL SUBDIVISION DETAILS** SCALE: 1" = 16' ASSESSOR'S PARCEL NUMBER NOTE: 32' 16' 16' 0 THE PROPOSED ASSESSOR'S PARCEL NUMBERS SHOWN SCALE: 1" = 16' HEREON ARE FOR INFORMATIONAL USE ONLY AND SHOULD NOT BE RELIED UPON FOR ANY OTHER PURPOSE. VERTICAL SUBDIVISION LOTS: LOT 1 = APN 3537-186 LOT 2 = APN 3537-187 SUBDIVISION OF LOT 2: JOB # 2063-17 3 CONDOMINIUM UNITS = APN 3537-188 THRU 3537-190



APN: 3537-059

