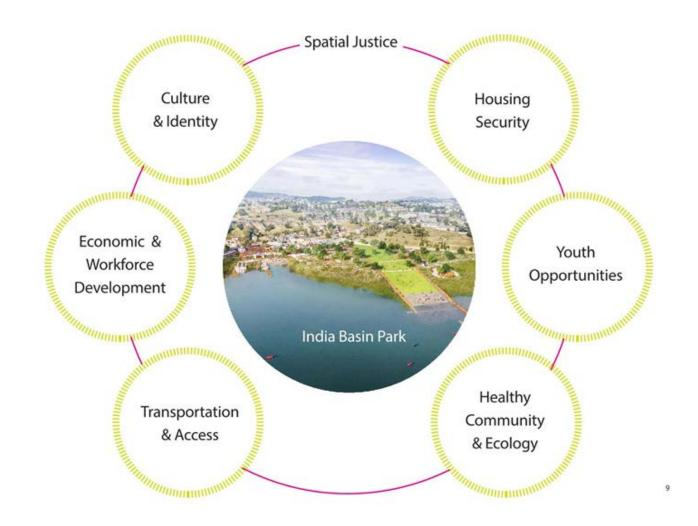


EQUITABLE DEVELOPMENT PLAN

Purpose: To facilitate a community-drafted plan that sets forth a series of transparent strategies and commitments to be honored by the India Basin Park Development






- Prevent the project from catalyzing displacement
- Assure the project serves and represents the existing community
- Proactively support the existing community to thrive in place

PRIORITIES FOR PARK DEVELOPMENT

- Address decades of environmental contamination from boat building and repair activities
- Create inspiring and amenity-rich waterfront parks that build community capacity and are reflective of the Bayview community
- Create a resilient, healthy and adaptive shoreline and community



RECPARK PROJECT @ INDIA BASIN SHORLINE PARK



900 INNES

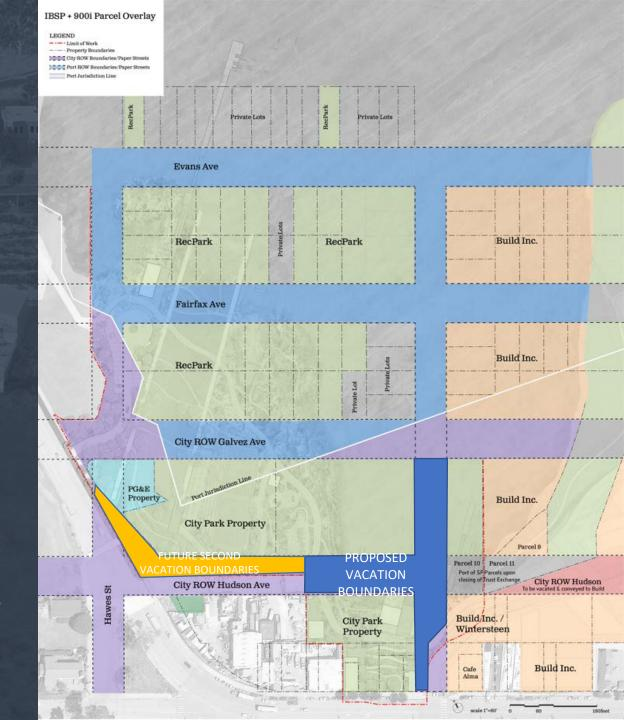
- Reconstruct or rehab 3 buildings & piers
- Food Pavilion is only building not previously in existing site
- Install new accessible path/trail
- New piers

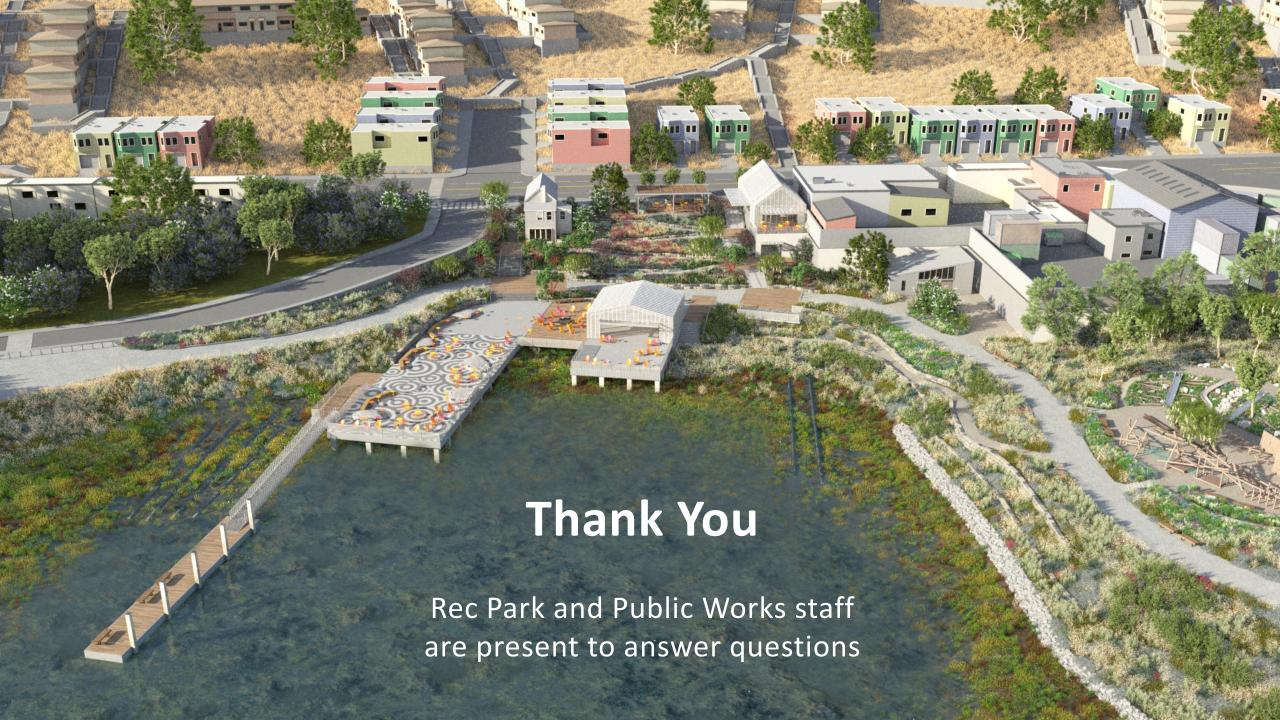
SHORELINE PARK

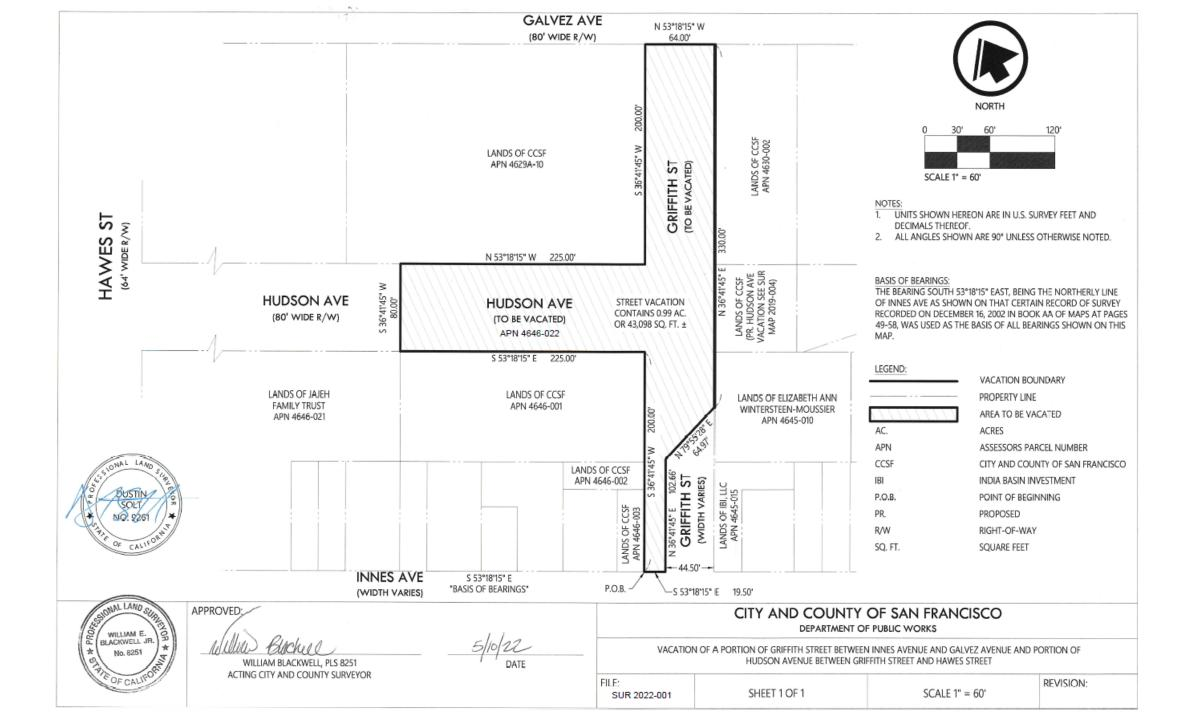
- Cookout terrace with grills
- 2 Basketball courts
- New Playground
- New public restroom
- Gathering and observation decks
- Fitness area
- Boathouse
- Boat launch
- Public access pier/dock
- Increased wetlands
- Intended to increase functional value of habitat

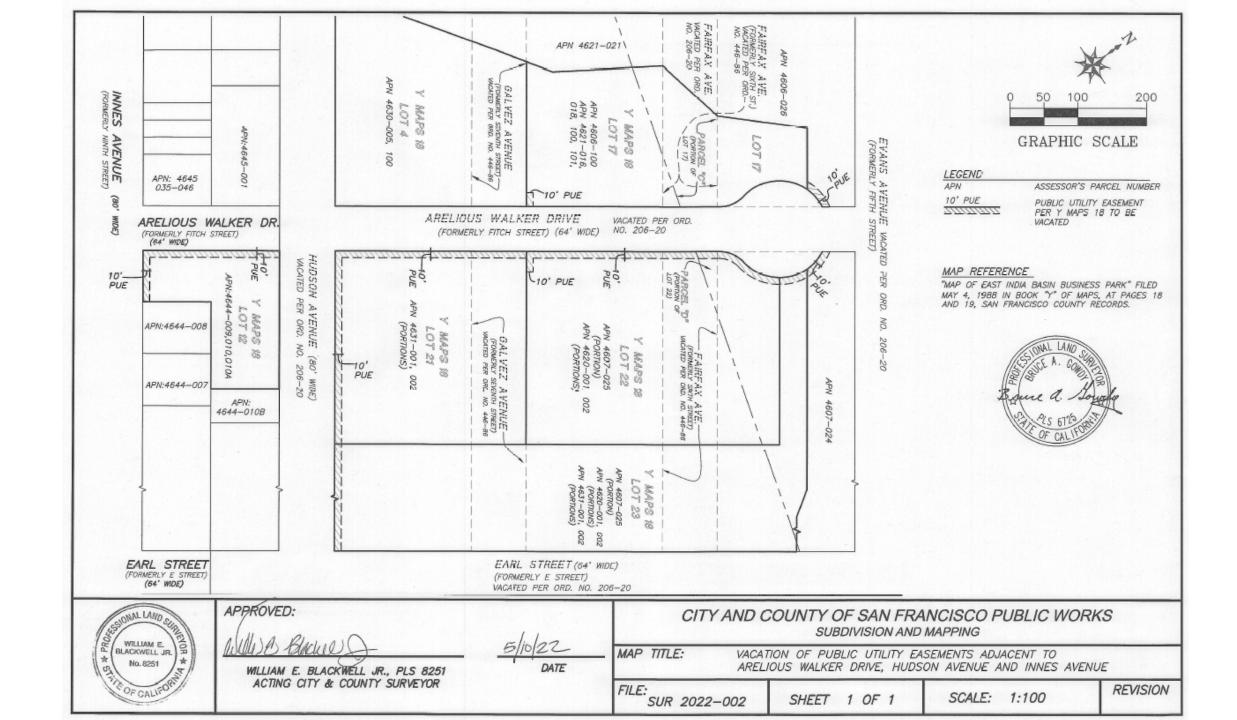
Summary of Proposed Vacation

- Vacates unused Griffith and Hudson street area (dark blue)
 and transfers to Rec Park jurisdiction
- Allows start of construction of the RPD 900 Innes park project for public access and future bay trail alignment
- Port Paper Streets TIDELANDS blue and other DPW streets (including paper streets) purple to remain
 - Portion of Griffith to maintain access to private properties on the east side; Will become part of an improved public street as part of 700 Innes development
- This legislation would also vacate a 10' wide unused public utility easement adjacent to Arelious Walker Drive and Hudson Ave.
 - Easement was never accepted by the City and must be vacated to implement the future expansion of India Basin Open Space and the adjacent India Basin Mixed Use Project.









LEGISLATION AND ANTICIPATED SCHEDULE

- Board File Numbers
 - 220448 <u>Resolution of Intention</u> to Vacate Streets
 - 220450 Ordinance Street Vacation Order
- June 6, 2022 Land Use and Transportation Committee
- June 7, 2022 Full Board, Resolution of Intention as Committee Report
- July 12, 2022 Committee of the Whole and First Reading of Ordinance
- July 19, 2022 Second Reading of Ordinance