File	No.	220805

Committee Item No.	·	
Board Item No.	68	

COMMITTEE/BOARD OF SUPERVISORS

AGENDA PACKET CONTENTS LIST

Committee: Board of Supervisors Meeting			11.00.000	
Board of Su	pervisors Meeting	Date:	July 26, 2022	
Cmte Boar	^r d			
	Motion Resolution Ordinance Legislative Digest Budget and Legislative Analys Youth Commission Report Introduction Form Department/Agency Cover Lett MOU Grant Information Form Grant Budget Subcontract Budget Contract/Agreement Form 126 – Ethics Commission Award Letter	er and/		
	Application Public Correspondence			
OTHER				
	Public Works Order No. 206769 Tentative Map Decision - 10/19/2 Planning Department CEQA - 10 Tax Certificate - 5/20/22			
	Updated Tax Certificate - 7/15/22 Final Map	2		
	Prepared by: Lisa Lew Date: July 22, 2022			
Prepared by	Prepared by: Date:			

1	[Final Map No. 10859 - 20 Belcher Street]
2	
3	Motion approving Final Map No. 10859, a two Lot Vertical Subdivision, Lot 2 contains
4	three New Condominium Units, located at 20 Belcher Street, being a subdivision of
5	Assessor's Parcel Block No. 3537, Lot No. 059; and adopting findings pursuant to the
6	General Plan, and the eight priority policies of Planning Code, Section 101.1.
7	
8	MOVED, That the certain map entitled "FINAL MAP No. 10859", a two Lot Vertical
9	Subdivision, Lot 2 contains three New Condominium Units, located at 20 Belcher Street, being
10	a subdivision of Assessor's Parcel Block No. 3537, Lot No. 059, comprising five sheets,
11	approved June 29, 2022, by Department of Public Works Order No. 206769 is hereby
12	approved and said map is adopted as an Official Final Map No. 10859; and, be it
13	FURTHER MOVED, That the San Francisco Board of Supervisors adopts as its own
14	and incorporates by reference herein as though fully set forth the findings made by the
15	Planning Department, by its letter dated October 19, 2021, that the proposed subdivision is
16	consistent with the General Plan, and the eight priority policies of Planning Code, Section
17	101.1; and, be it
18	FURTHER MOVED, That the San Francisco Board of Supervisors hereby authorizes
19	the Director of the Department of Public Works to enter all necessary recording information on
20	the Final Map and authorizes the Clerk of the Board of Supervisors to execute the Clerk's
21	Statement as set forth herein; and, be it
22	FURTHER MOVED, That approval of this map is also conditioned upon compliance by
23	the subdivider with all applicable provisions of the San Francisco Subdivision Code and
24	amendments thereto.
25	

1	DESCRIPTION APPROVED:	RECOMMENDED:
2		
3	<u>/s/</u>	<u>/s/</u>
4	Jacob F. Rems, PLS 4636	Carla Short
5	San Francisco Chief Surveyor	Interim Director of Public Works
6		
7		
8		
9		
10		
11		
12		
13		
14		
15		
16		
17		
18		
19		
20		
21		
22		
23		
24		

25



San Francisco Public Works General – Director's Office 49 South Van Ness Ave., Suite 1600 San Francisco, CA 94103 (628) 271-3160 www.SFPublicWorks.org

Public Works Order No: 206769

CITY AND COUNTY OF SAN FRANCISCO SAN FRANCISCO PUBLIC WORKS

APPROVING FINAL MAP NO.10859, 20 BELCHER STREET, A 2 LOT VERTICAL SUBDIVISION, (LOT 2 CONTAINS 3 NEW CONDOMNIUM UNITS) CONDOMINIUM PROJECT, BEING A SUBDIVISION OF LOT 059 IN ASSESSORS BLOCK NO. 3537 (OR ASSESSORS PARCEL NUMBER 3537-059). [SEE MAP]

A 2 LOT VERTICAL SUBDIVISION WHERE LOT 2 CONTAINS 3 NEW CONDOMNIUM UNITS

The City Planning Department in its letter dated October 19, 2021, stated that the subdivision is consistent with the General Plan and the Priority Policies of City Planning Code Section 101.1.

The Director of Public Works, the Advisory Agency, acting in concurrence with other City agencies, has determined that said Final Map complies with all subdivision requirements related thereto. Pursuant to the California Subdivision Map Act and the San Francisco Subdivision Code, the Director recommends that the Board of Supervisors approve the aforementioned Final Map.

Transmitted herewith are the following:

- 1. One (1) paper copy of the Motion approving said map one (1) copy in electronic format.
- 2. One (1) mylar signature sheet and one (1) paper set of the "Final Map No. 10859", comprising 5 sheets.
- 3. One (1) copy of the Tax Certificate from the Office of the Treasurer and Tax Collector certifying that there are no liens against the property for taxes or special assessments collected as taxes.
- 4. One (1) copy of the letter dated October 19, 2021, from the City Planning Department stating the subdivision is consistent with the General Plan and the Priority Policies set forth in City Planning Code Section 101.1.

It is recommended that the Board of Supervisors adopt this legislation	on.
--	-----

RECOMMENDED: APPROVED:

X William Blackwell

Blackwell, WRMAP7707222400... Acting City and County Surveyor DocuSigned by:

Short, Carla 073CF73A4EA6486... Interim Director of Public Works



City and County of San Francisco

San Francisco Public Works - Bureau of Street Use and Mapping 49 South Van Ness Ave, Suite 300 - San Francisco, CA 94103 sfpublicworks.org - tel (628) 271-2000



Date: Sept 27, 2021

TENTATIVE MAP DECISION

Department of City Planning 49 South Van Ness Avenue 14th Floor, Suite 1400 San Francisco, CA 94103

Project Ty	t ID:10859 ype:2 Lot Vertical Subd Condominium units	ivision, Lot 2 co	ntain 3 New
Address#	StreetName	Block	Lot
20	BELCHER ST	3537	059

Attention: Mr. Corey Teague.

Please review* and respond to this referral within 30 days in accordance with the Subdivision Map Act.

(*In the course of review by City agencies, any discovered items of concern should be brought to the attention of Public Works for consideration.)

Sincerely, James Ryan	Digitally signed by James Ryan Date; 2021.09.27 09 44:55 -07'00'
James Ryan, PLS Acti Surveyor	ing City and County

✓ The subject Tentative Map has been reviewed by provisions of the Planning Code. On balance, the Tentative of Planning Code Section 101.1 based on the attached findi Environmental Quality Act (CEQA) environmental review categorically exempt Class, CEQA Determination Determination Determination Determination	as as
The subject Tentative Map has been reviewed by provisions of the Planning Code subject to the attached cor	the Planning Department and does comply with applicable nditions.
The subject Tentative Map has been reviewed by provisions of the Planning Code due to the following reason	the Planning Department and does not comply with applicable on(s):
PLANNING DEPARTMENT	
Signed Gabriela Pantoja Digitally signed by Gabriela Pantoja Dale: 2021.10.19 17:38:56 -07'00'	Date 10/19/2021

Planner's Name Gabriela Pantoja

for, Corey Teague, Zoning Administrator



49 South Van Ness Avenue, Suite 1400 San Francisco, CA 94103 628.652.7600 www.sfplanning.org

CEQA Exemption Determination

PROPERTY INFORMATION/PROJECT DESCRIPTION

			D. 10.00		
Project Address 20 Belcher St			Block/Lot(s) 3537059		
	-				
Case No.			Permit No.		
2021-	·010726PRJ				
l —	ldition/	Demolition (requires HRE for	New		
Alt	teration	Category B Building)	Construction		
Proje	ct description for	Planning Department approval.			
2 Lot	Vertical Subdivisio	n Lot 2 contain 3 New Condominium units			
STEP	1: EXEMPTION T	YPE			
The p	project has been d	etermined to be exempt under the California E	nvironmental Quality Act (CEQA).		
	-	·	, ,		
	Class 1 - Existin	g Facilities. Interior and exterior alterations; add	itions under 10,000 sq. ft.		
$ \sqcap $	Class 3 - New Co	onstruction. Up to three new single-family reside	ences or six dwelling units in one building;		
	commercial/office	e structures; utility extensions; change of use und	der 10,000 sq. ft. if principally permitted or		
	with a CU.				
	Class 32 - In-Fill	I Development. New Construction of seven or m	ore units or additions greater than 10,000		
	•	the conditions described below:			
	(a) The project is consistent with the applicable general plan designation and all applicable general plan				
	policies as well as with applicable zoning designation and regulations. (b) The proposed development occurs within city limits on a project site of no more than 5 acres				
		rounded by urban uses.	ect site of no more triair 3 acres		
	(c) The project site has no value as habitat for endangered rare or threatened species.				
		he project would not result in any significant effec			
	water quality.				
	(e) The site can be adequately served by all required utilities and public services.				
	Other				
	Common Sense	Exemption (CEQA Guidelines section 15061(I	o)(3)). It can be seen with certainty that		
	there is no possibility of a significant effect on the environment.				

STEP 2: ENVIRONMENTAL SCREENING ASSESSMENT TO BE COMPLETED BY PROJECT PLANNER

	Air Quality: Would the project add new sensitive receptors (specifically, schools, day care facilities, hospitals, residential dwellings, and senior-care facilities within an Air Pollution Exposure Zone? Does the project have the potential to emit substantial pollutant concentrations (e.g. use of diesel construction equipment, backup diesel generators, heavy industry, diesel trucks, etc.)? (refer to the Environmental
	Hazardous Materials: Maher or Cortese Is the project site located within the Maher area or on a site containing potential subsurface soil or groundwater contamination and would it involve ground disturbance of at least 50 cubic yards or a change of use from an industrial use to a residential or institutional use? Is the project site located on a Cortese site or would the project involve work on a site with an existing or former gas station, parking lot, auto repair, dry cleaners, or heavy manufacturing use, or a site with current or former underground storage tanks? if Maher box is checked, note below whether the applicant has enrolled in or received a waiver from the San Francisco Department of Public Health (DPH) Maher program, or if Environmental Planning staff has determined that hazardous material effects would be less than significant. Note that a categorical exemption shall not be issued for a project located on the Cortese List
	Transportation: Does the project involve a child care facility or school with 30 or more students, or a location 1,500 sq. ft. or greater? Does the project have the potential to adversely affect transit, pedestrian and/or bicycle safety (hazards) or the adequacy of nearby transit, pedestrian and/or bicycle facilities? Would the project involve the intensification of or a substantial increase in vehicle trips at the project site or elsewhere in the region due to autonomous vehicle or for-hire vehicle fleet maintenance, operations or
	Archeological Resources: Would the project result in soil disturbance/modification greater than two (2) feet below grade in an archeological sensitive area or eight (8) feet in a non-archeological sensitive area? If yes, archeology review is required.
	Subdivision/Lot Line Adjustment: Does the project site involve a subdivision or lot line adjustment on a lot with a slope average of 20% or more? (refer to the Environmental Information tab on https://sfplanninggis.org/PIM/) If box is checked, Environmental Planning must issue the exemption.
	Average Slope of Parcel = or > 25%, or site is in Edgehill Slope Protection Area or Northwest Mt. Sutro Slope Protection Area: Does the project involve any of the following: (1) New building construction, except one-story storage or utility occupancy, (2) horizontal additions, if the footprint area increases more than 50%, or (3) horizontal and vertical additions increase more than 500 square feet of new projected roof area? (refer to the Environmental Information tab on https://sfplanninggis.org/PIM/) If box is checked, a geotechnical report is likely required and Environmental Planning must issue the exemption.
	Seismic Hazard: Landslide or Liquefaction Hazard Zone: Does the project involve any of the following: (1) New building construction, except one-story storage or utility occupancy, (2) horizontal additions, if the footprint area increases more than 50%, (3) horizontal and vertical additions increase more than 500 square feet of new projected roof area, or (4) grading performed at a site in the landslide hazard zone? (refer to the Environmental Information tab on https://sfplanninggis.org/PIM/) If box is checked, a geotechnical report is required and Environmental Planning must issue the exemption.
Com	ments and Planner Signature (optional): Gabriela Pantoja

STEP 3: PROPERTY STATUS - HISTORIC RESOURCE TO BE COMPLETED BY PROJECT PLANNER PROPERTY IS ONE OF THE FOLLOWING: (refer to Property Information Map) Category A: Known Historical Resource. GO TO STEP 5. Category B: Potential Historical Resource (over 45 years of age). GO TO STEP 4. Category C: Not a Historical Resource or Not Age Eligible (under 45 years of age). GO TO STEP 6. STEP 4: PROPOSED WORK CHECKLIST TO BE COMPLETED BY PROJECT PLANNER Check all that apply to the project. 1. Change of use and new construction. Tenant improvements not included. 2. Regular maintenance or repair to correct or repair deterioration, decay, or damage to building. 3. Window replacement that meets the Department's Window Replacement Standards. Does not include storefront window alterations. 4. Garage work. A new opening that meets the Guidelines for Adding Garages and Curb Cuts, and/or replacement of a garage door in an existing opening that meets the Residential Design Guidelines. 5. Deck, terrace construction, or fences not visible from any immediately adjacent public right-of-way. 6. Mechanical equipment installation that is not visible from any immediately adjacent public right-of-way. 7. **Dormer installation** that meets the requirements for exemption from public notification under *Zoning* Administrator Bulletin No. 3: Dormer Windows. 8. Addition(s) that are not visible from any immediately adjacent public right-of-way for 150 feet in each direction; does not extend vertically beyond the floor level of the top story of the structure or is only a П single story in height; does not have a footprint that is more than 50% larger than that of the original building: and does not cause the removal of architectural significant roofing features. Note: Project Planner must check box below before proceeding. Project is not listed. GO TO STEP 5. Project does not conform to the scopes of work. GO TO STEP 5. Project involves four or more work descriptions. GO TO STEP 5. Project involves less than four work descriptions. GO TO STEP 6. STEP 5: ADVANCED HISTORICAL REVIEW TO BE COMPLETED BY PRESERVATION PLANNER Check all that apply to the project. 1. Reclassification of property status. (Attach HRER Part I) П Reclassify to Category C Reclassify to Category A a. Per HRER (No further historic review) b. Other (specify): 2. Project involves a known historical resource (CEQA Category A) as determined by Step 3 and conforms entirely to proposed work checklist in Step 4. 3. Interior alterations to publicly accessible spaces that do not remove, alter, or obscure character defining features. 4. Window replacement of original/historic windows that are not "in-kind" but are consistent with existing historic character. 5. Façade/storefront alterations that do not remove, alter, or obscure character-defining features.

	6. Raising the building in a manner that does not remove, alter, or obscure character-defining features.		
	7. Restoration based upon documented evidence of a building's historic condition, such as historic photographs, plans, physical evidence, or similar buildings.		
	8. Work consistent with the Secretary of the Interior Standards (Analysis required):	s for the Treatment of Historic Properties	
	9. Work compatible with a historic district (Analysis required):		
<u> </u>			
Ш	10. Work that would not materially impair a historic resource	(Attach HRER Part II).	
	Note: If ANY box in STEP 5 above is checked, a Pres	servation Planner MUST sign below.	
	Project can proceed with exemption review. The project has been reviewed by the Preservation Planner and can proceed with exemption review. GO TO STEP 6.		
Comm	ents (optional):		
Vertica	l Subdivision and Condo Conversion		
D	vation Planner Signature: Gabriela Pantoja		
Preser	vation Planner Signature: Gabriela Pantoja		
STEP 6: EXEMPTION DETERMINATION TO BE COMPLETED BY PROJECT PLANNER			
	No further environmental review is required. The project is exempt under CEQA. There are no		
_	unusual circumstances that would result in a reasonable possibility of a significant effect.		
	Project Approval Action:	Signature:	
	DPW LLA Referral	Gabriela Pantoja	
		10/19/2021	
	Supporting documents are available for review on the San Francisco Property Information Map, which can be accessed at		

Project Approval Action:	Signature:
DPW LLA Referral	Gabriela Pantoja
	10/19/2021
nttps://sfplanninggis.org/PIM/. Individual files can be viewed Details" link under the project's environmental record number	rancisco Property Information Map, which can be accessed at by clicking on the Planning Applications link, clicking the "More or (ENV) and then clicking on the "Related Documents" link. The san exemption pursuant to CEQA Guidelines and Chapter 31 of the

STEP 7: MODIFICATION OF A CEQA EXEMPT PROJECT

TO BE COMPLETED BY PROJECT PLANNER

In accordance with Chapter 31 of the San Francisco Administrative Code, when a California Environmental Quality Act (CEQA) exempt project changes after the Approval Action and requires a subsequent approval, the Environmental Review Officer (or his or her designee) must determine whether the proposed change constitutes a substantial modification of that project. This checklist shall be used to determine whether the proposed changes to the approved project would constitute a "substantial modification" and, therefore, be subject to additional

MODIFIED PROJECT DESCRIPTION

Modi	Modified Project Description:							
DETERMINATION IF PROJECT CONSTITUTES SUBSTANTIAL MODIFICATION								
Compared to the approved project, would the modified project:								
	Result in expansion of the building envelope, as defined in the Planning Code;							
	Result in the change of use that would require public notice under Planning Code Sections 311 or 312;							
	Result in demolition as defined under Planning Code Section 317 or 19005(f)?							
	Is any information being presented that was not known and could not have been known							
	at the time of the original determination, that shows the originally approved project may no longer qualify for the exemption?							
If at least one of the above boxes is checked, further environmental review is required								
DETERMINATION OF NO SUBSTANTIAL MODIFICATION								
	The proposed modification would not result in any of the above changes.							
If this box is checked, the proposed modifications are exempt under CEQA, in accordance with prior project								
approval and no additional environmental review is required. This determination shall be posted on the Planning Department website and office and mailed to the applicant, City approving entities, and anyone requesting written notice.								
In accordance with Chapter 31, Sec 31.08j of the San Francisco Administrative Code, an appeal of this determination can								
Plan	ner Name:	Date:						



José Cisneros, Treasurer

TAX CERTIFICATE

I, David Augustine, Tax Collector of the City and County of San Francisco, State of California, do hereby certify, pursuant to the provisions of California Government Code Section 66492 et. seq., that according to the records of my office regarding the subdivision identified below:

There are no liens for unpaid City & County property taxes or special assessments collected as taxes, except taxes or assessments not yet payable.

The City and County property taxes and special assessments which are a lien, but not yet due, including estimated taxes, have been paid.

Block: **3537** Lot: **059**

Address: 20-22 BELCHER ST

David Augustine, Tax Collector

Dated **May 20, 2022** this certificate is valid for the earlier of 60 days from **May 20, 2022** or **December 31, 2022**. If this certificate is no longer valid please contact the Office of Treasurer and Tax Collector at tax.certificate@sfgov.org to obtain another certificate.

TAX CERTIFICATE

I, David Augustine, Tax Collector of the City and County of San Francisco, State of California, do hereby certify, pursuant to the provisions of California Government Code Section 66492 et. seq., that according to the records of my office regarding the subdivision identified below:

There are no liens for unpaid City & County property taxes or special assessments collected as taxes, except taxes or assessments not yet payable.

The City and County property taxes and special assessments which are a lien, but not yet due, including estimated taxes, have been paid.

Block: **3537** Lot: **059**

Address: 20-22 BELCHER ST

David Augustine, Tax Collector

Dated **July 15, 2022** this certificate is valid for the earlier of 60 days from **July 15, 2022** or **December 31, 2022**. If this certificate is no longer valid please contact the Office of Treasurer and Tax Collector at tax.certificate@sfgov.org to obtain another certificate.

OWNER'S STATEMENT:

"WE HEREBY STATE THAT WE ARE ALL THE OWNERS OF AND HOLDERS OF SECURITY INTEREST OR HAVE SOME RIGHT, TITLE, OR INTEREST IN AND TO THE REAL PROPERTY INCLUDED WITHIN THE SUBDIVISION SHOWN UPON THIS MAP; THAT WE ARE THE ONLY PERSONS WHOSE CONSENT IS NECESSARY TO PASS A CLEAR TITLE TO SAID REAL PROPERTY; THAT WE HEREBY CONSENT TO THE MAKING AND RECORDING OF SAID MAP AS SHOWN WITHIN THE DISTINCTIVE BORDERLINE; THAT SAID MAP CONSTITUTES AND CONSISTS OF A SURVEY MAP SHOWING MONUMENTATION ON THE GROUND WITHIN THE MEANING OF PARAGRAPHS 4120 AND 4285 OF THE CIVIL CODE OF THE STATE OF CALIFORNIA; AND THAT WE HEREBY CONSENT TO THE MAKING AND RECORDING OF SAID MAP PURSUANT TO DIVISION 4, PART 5, CHAPTER 3, ARTICLE 4 OF THE CIVIL CODE OF THE STATE OF

"WE FURTHER STATE THAT, AT OUR REQUEST, AND IN CONFORMANCE WITH THE SUBDIVISION CODE OF THE GITY AND COUNTY OF SAN FRANCISCO AND WITH SECTION 66445(e) OF THE GOVERNMENT CODE, THE SIGNATURE(S) OF THE HOLDER(S) OF BENEFICIAL INTEREST(S) OR THE TRUSTEE(S) OF SAID INTEREST(S) HAVE BEEN OMITTED FROM THIS PARCEL MAP. WE ALSO FURTHER STATE THAT THE CERTIFICATE OF CONSENT AND SUBORDINATION OF THESE PARTIES TO THIS MAP AND TO THE CONDOMINIUM PLAN AS REQUIRED BY SECTION 4290 OF THE CIVIL GODE HAS, OR WILL BE, OBTAINED BY SEPARATE INSTRUMENT."

IN WITNESS WHEREOF, WE, THE UNDERSIGNED, HAVE CAUSED THIS STATEMENT TO BE EXECUTED.

0	M	1	F	RS
~	W W			

BRENDAN McGRATH AND KELLY McGRATH

BRENDAN MCRATH

WELL WOCDATH

OWNER'S ACKNOWLEDGMENT:

A NOTARY PUBLIC OR OTHER OFFICER COMPLETING THIS CERTIFICATE VERIFIES ONLY THE IDENTITY OF THE INDIVIDUAL WHO SIGNED THE DOCUMENT TO WHICH THIS CERTIFICATE IS ATTACHED, AND NOT THE TRUTHFULNESS, ACCURACY, OR VALIDITY OF THAT DOCUMENT.

STATE OF CALIFORNIA

COUNTY OF SON Francisco

BEFORE ME

James Kah

NOTARY PURI IC

PERSONALLY APPEARED: Brenolan HcGrath, and Kely McGrath WHO PROVED TO ME ON THE BASIS OF SATISFACTORY EVIDENCE TO BE THE PERSON(S) WHOSE NAME(S) IS/ARE SUBSCRIBED TO THE WITHIN INSTRUMENT AND ACKNOWLEDGED TO ME THAT HE/SHE/THEY EXECUTED THE SAME IN HIS/HER/THEIR AUTHORIZED CAPACITY(IES), AND THAT BY HIS/HER/THEIR SIGNATURE(S) ON THE INSTRUMENT THE PERSON(S) OR THE ENTITY UPON BEHALF OF WHICH THE PERSON(S) ACTED. EXECUTED THE INSTRUMENT.

I CERTIFY UNDER PENALTY OF PERJURY UNDER THE LAWS OF THE STATE OF CALIFORNIA THAT THE FOREGOING PARAGRAPH IS TRUE AND CORRECT.

WITNESS MY HAND AND OFFICIAL SEAL.

SIGNATURE:

(NOTE: SEAL OPTIONAL IF THE FOLLOWING INFORMATION IS COMPLETED)

James Kalu

2788376

COMMISSION EXPIRES:

San Mateo

RECORDER'S STATEMENT:

IN BOOK OF <u>FINAL MAPS</u>, AT PAGE(S), AT THE REQUEST OF FREDERICK T. SEHER.

SIGNED

COUNTY RECORDER

BENEFICIARY:

COMMINITY BANK OF THE BAY

BY:

TITLE:

Tommy Rodriguez

BENEFICIARY ACKNOWLEDGMENT:

A NOTARY PUBLIC OR OTHER OFFICER COMPLETING THIS CERTIFICATE VERIFIES ONLY THE IDENTITY OF THE INDIVIDUAL WHO SIGNED THE DOCUMENT TO WHICH THIS CERTIFICATE IS ATTACHED, AND NOT THE TRUTHFULNESS, ACCURACY, OR VALIDITY OF THAT DOCUMENT.

STATE OF CALIFORNIA

ON May 24, 2022

REFORE ME

James Kah

...., NOTARY PUBLIC

PERSONALLY APPEARED: JOMMY KOCK AUC Z
WHO PROVED TO ME ON THE BASIS OF SATISFACTORY EVIDENCE TO BE THE PERSON(S) WHOSE
NAME(S) IS/ARE SUBSCRIBED TO THE WITHIN INSTRUMENT AND ACKNOWLEDGED TO ME THAT
HE/SHE/THEY EXECUTED THE SAME IN HIS/HER/THEIR AUTHORIZED CAPACITY(IES), AND THAT BY
HIS/HER/THEIR SIGNATURE(S) ON THE INSTRUMENT THE PERSON(S) OR THE ENTITY UPON BEHALF
OF WHICH THE PERSON(S) ACTED, EXECUTED THE INSTRUMENT.

I CERTIFY UNDER PENALTY OF PERJURY UNDER THE LAWS OF THE STATE OF CALIFORNIA THAT THE FOREGOING PARAGRAPH IS TRUE AND CORRECT.

WITNESS MY HAND AND OFFICIAL SEAL.

SIGNATURE:

(NOTE: SEAL OPTIONAL IF THE FOLLOWING INFORMATION IS COMPLETED)

James V

COMMISSION

COMMISSION # OF NOTARY:

06/09/2023

San Mateo

PRINCIPAL COUNTY OF BUSINESS:

SURVEYOR'S STATEMENT:

THIS MAP WAS PREPARED BY ME OR UNDER MY DIRECTION AND IS BASED UPON A FIELD SURVEY IN CONFORMANCE WITH THE REQUIREMENTS OF THE SUBDIVISION MAP ACT AND LOCAL ORDINANCE AT THE REQUEST OF BRENDAN MCGRATH ON JULY 6, 2017. I HEREBY STATE THAT ALL THE MONUMENTS ARE OF THE CHARACTER AND OCCUPY THE POSITIONS INDICATED OR THAT THEY WILL BE SET IN THOSE POSITIONS BEFORE JANUARY 1, 2023, AND THAT THE MONUMENTS ARE, OR WILL BE, SUFFICIENT TO ENABLE THE SURVEY TO BE RETRACED, AND THAT THIS FINAL MAP SUBSTANTIALLY CONFORMS TO THE CONDITIONALLY APPROVED TENTATIVE MAP.



FREDERICK T. SEHER, PLS LICENSE NO. 6216

DATE: 06-02-72

CITY AND COUNTY SURVEYOR'S STATEMENT:

I HEREBY STATE THAT I HAVE EXAMINED THIS MAP; THAT THE SUBDIVISION AS SHOWN IS SUBSTANTIALLY THE SAME AS IT APPEARED ON THE TENTATIVE MAP, IF ANY, AND ANY APPROVED ALTERATION THEREOF; THAT ALL PROVISIONS OF THE CALIFORNIA SUBDIVISION MAP ACT AND ANY LOCAL ORDINANCE APPLICABLE AT THE TIME OF APPROVAL OF THE TENTATIVE MAP, IF ANY, HAVE BEEN COMPLIED WITH; AND THAT I AM-SATISFIED THIS MAP IS TECHNICALLY CORRECT.

WILLIAM E. BLACKWELL JR., PLS 8251
ACTING CITY AND COUNTY SURVEYOR
CITY AND COUNTY OF SAN FRANCISCO

DATE: 6 16 2022



FINAL MAP NO. 10859

A 2 LOT VERTICAL SUBDIVISION: LOT 2 BEING A ONE LOT SUBDIVISION FOR 3 RESIDENTIAL CONDOMINIUM UNITS

BEING A SUBDIVISION OF THAT CERTAIN REAL PROPERTY AS DESCRIBED IN THAT CERTAIN DEED FILED FOR RECORD ON MAY 25, 2017, DOCUMENT NUMBER 2017-K455951-00 OF OFFICIAL RECORDS, ON FILE IN THE OFFICE OF THE RECORDER OF THE CITY AND COUNTY OF SAN FRANCISCO, CALIFORNIA.

PHONE (415) 921-7690 FAX (415) 921-7655

ALSO BEING A PART OF MISSION BLOCK NO. 99.

CITY AND COUNTY OF SAN FRANCISCO

CALIFORNIA MAY, 2022



Frederick T. Seher & Associates, Inc.
PROFESSIONAL LAND SURVEYORS
841 LOMBARD STREET, SAN FRANCISCO, CA 94133

SHEET ONE OF FIVE SHEETS

APN: 3537-059

20-22 BELCHER STREET

TAX STATEMENT:

I, ANGELA CALVILLO, CLERK OF THE BOARD OF SUPERVISORS OF THE CITY AND COUNTY OF SAN FRANCISCO, STATE OF CALIFORNIA, DO HEREBY STATE THAT THE SUBDIVIDER HAS FILED A STATEMENT FROM THE TREASURER AND TAX COLLECTOR OF THE CITY AND COUNTY OF SAN FRANCISCO, SHOWING THAT ACCORDING TO THE RECORDS OF HIS OR HER OFFICE THERE ARE NO LIENS AGAINST THIS SUBDIVISION OR ANY PART THEREOF FOR UNPAID STATE, COUNTY, MUNICIPAL OR LOCAL TAXES. OR SPECIAL ASSESSMENTS COLLECTED AS TAXES.

CLERK OF THE BOARD OF SUPERVISORS
CITY AND COUNTY OF SAN FRANCISCO
STATE OF CALIFORNIA

CLERK'S STATEMENT:

I, ANGELA CALVILLO, CLERK OF THE BOARD OF SUPERVISORS OF THE CITY AND COUNTY OF SAN FRANCISCO, STATE OF CALIFORNIA, HEREBY STATE THAT SAID BOARD OF SUPERVISORS BY

ITS MOTION NO., ADOPTED, 20....., APPROVED THIS MAP ENTITLED, "FINAL MAP NO. 10859".

IN TESTIMONY WHEREOF, I HAVE HEREUNTO SUBSCRIBED MY HAND AND CAUSED THE SEAL OF THE OFFICE TO BE AFFIXED.

APPROVALS:

THIS MAP IS APPROVED THIS DAY OF, 20.

BY ORDER NO.

CARLA SHORT
INTERIM DIRECTOR OF PUBLIC WORKS
CITY AND COUNTY OF SAN FRANCISCO

APPROVED AS TO FORM:

STATE OF CALIFORNIA

DAVID CHIU, CITY ATTORNEY

DEPUTY CITY ATTORNEY

BY: ##

CITY AND COUNTY OF SAN FRANCISCO

BOARD OF SUPERVISORS' APPROVAL:

GENERAL NOTES REGARDING LOT 2 CONDOMINIUM PROJECT:

A) THIS MAP IS THE SURVEY MAP PORTION OF A CONDOMINIUM PLAN AS DESCRIBED IN CALIFORNIA CIVIL CODE SECTIONS 4120 AND 4285. THIS CONDOMINIUM PROJECT IS LIMITED TO A MAXIMUM NUMBER OF THREE (3) DWELLING UNITS.

B) ALL INGRESS(ES), EGRESS(ES), PATH(S) OF TRAVEL, FIRE/EMERGENCY EXIT(S) AND EXITING COMPONENTS, EXIT PATHWAY(S) AND PASSAGEWAY(S), STAIRWAY(S), CORRIDOR(S), ELEVATOR(S), AND COMMON USE ACCESSIBLE FEATURE(S) AND FACILITIES SUCH AS RESTROOMS THAT THE BUILDING CODE REQUIRES FOR COMMON USE SHALL BE HELD IN COMMON UNDIVIDED INTEREST.

C) UNLESS SPECIFIED OTHERWISE IN THE GOVERNING DOCUMENTS OF A CONDOMINIUM HOMEOWNERS' ASSOCIATION, INCLUDING ITS CONDITIONS, COVENANTS, AND RESTRICTIONS, THE HOMEOWNERS' ASSOCIATION SHALL BE RESPONSIBLE, IN PERPETUITY, FOR THE MAINTENANCE, REPAIR, AND REPLACEMENT OF:

(i) ALL GENERAL USE COMMON AREA IMPROVEMENTS; AND

(ii) ALL FRONTING SIDEWALKS, ALL PERMITTED OR UNPERMITTED PRIVATE ENCROACHMENTS AND PRIVATELY MAINTAINED STREET TREES FRONTING THE PROPERTY, AND ANY OTHER OBLIGATION IMPOSED ON PROPERTY OWNERS FRONTING A PUBLIC RIGHT-OF-WAY PURSUANT TO THE PUBLIC WORKS CODE OR OTHER APPLICABLE MUNICIPAL CODES.

D) IN THE EVENT THE AREAS IDENTIFIED IN (C)(ii) ARE NOT PROPERLY MAINTAINED, REPAIRED, AND REPLACED ACCORDING TO THE CITY REQUIREMENTS, EACH HOMEOWNER SHALL BE RESPONSIBLE TO THE EXTENT OF HIS/HER PROPORTIONATE OBLIGATION TO THE HOMEOWNERS' ASSOCIATION FOR THE MAINTENANCE, REPAIR, AND REPLACEMENT OF THOSE AREAS. FAILURE TO UNDERTAKE SUCH MAINTENANCE, REPAIR, AND REPLACEMENT MAY RESULT IN CITY ENFORCEMENT AND ABATEMENT ACTIONS AGAINST THE HOMEOWNERS' ASSOCIATION AND/OR THE INDIVIDUAL HOMEOWNERS, WHICH MAY INCLUDE, BUT NOT BE LIMITED TO IMPOSITION OF A LIEN AGAINST THE HOMEOWNER'S PROPERTY.

E) APPROVAL OF THIS MAP SHALL NOT BE DEEMED APPROVAL OF THE DESIGN, LOCATION, SIZE, DENSITY OR USE OF ANY STRUCTURE(S) OR ANCILLARY AREAS OF THE PROPERTY ASSOCIATED WITH STRUCTURES, NEW OR EXISTING, WHICH HAVE NOT BEEN REVIEWED OR APPROVED BY APPROPRIATE CITY AGENCIES NOR SHALL SUCH APPROVAL CONSTITUTE A WAIVER OF THE SUBDIVIDER'S OBLIGATION TO ABATE ANY OUTSTANDING MUNICIPAL CODE VIOLATIONS. ANY STRUCTURES CONSTRUCTED SUBSEQUENT TO APPROVAL OF THIS FINAL MAP SHALL COMPLY WITH ALL RELEVANT MUNICIPAL CODES, INCLUDING BUT NOT LIMITED TO THE PLANNING, HOUSING AND BUILDING CODES, IN EFFECT AT THE TIME OF ANY APPLICATION FOR REQUIRED PERMITS.

F) BAY WINDOWS, FIRE ESCAPES AND OTHER ENCROACHMENTS (IF ANY SHOWN HEREON, THAT EXIST, OR THAT MAY BE CONSTRUCTED) ONTO OR OVER BELCHER STREET ARE PERMITTED THROUGH AND ARE SUBJECT TO THE RESTRICTIONS SET FORTH IN THE BUILDING CODE AND PLANNING CODE OF THE CITY AND COUNTY OF SAN FRANCISCO. THIS MAP DOES NOT CONVEY ANY OWNERSHIP INTEREST IN SUCH ENCROACHMENT AREAS TO THE CONDOMINIUM UNIT OWNER(S).

G) SIGNIFICANT ENCROACHMENTS, TO THE EXTENT THEY WERE VISIBLE AND OBSERVED, ARE NOTED HEREON. HOWEVER, IT IS ACKNOWLEDGED THAT OTHER ENCROACHMENTS FROM/ONTO ADJOINING PROPERTIES MAY EXIST OR BE CONSTRUCTED. IT SHALL BE THE RESPONSIBILITY SOLELY OF THE PROPERTY OWNERS INVOLVED TO RESOLVE ANY ISSUES THAT MAY ARISE FROM ANY ENCROACHMENTS WHETHER DEPICTED HEREON OR NOT. THIS MAP DOES NOT PURPORT TO CONVEY ANY OWNERSHIP INTEREST IN AN ENCROACHMENT AREA TO ANY PROPERTY OWNER.

FINAL MAP NO. 10859

A 2 LOT VERTICAL SUBDIVISION: LOT 2 BEING A ONE LOT SUBDIVISION FOR 3 RESIDENTIAL CONDOMINIUM UNITS

BEING A SUBDIVISION OF THAT CERTAIN REAL PROPERTY AS DESCRIBED IN THAT CERTAIN DEED FILED FOR RECORD ON MAY 25, 2017, DOCUMENT NUMBER 2017-K455951-00 OF OFFICIAL RECORDS, ON FILE IN THE OFFICE OF THE RECORDER OF THE CITY AND COUNTY OF SAN FRANCISCO, CALIFORNIA.

ALSO BEING A PART OF MISSION BLOCK NO. 99.

CITY AND COUNTY OF SAN FRANCISCO

CALIFORNIA MAY, 2022



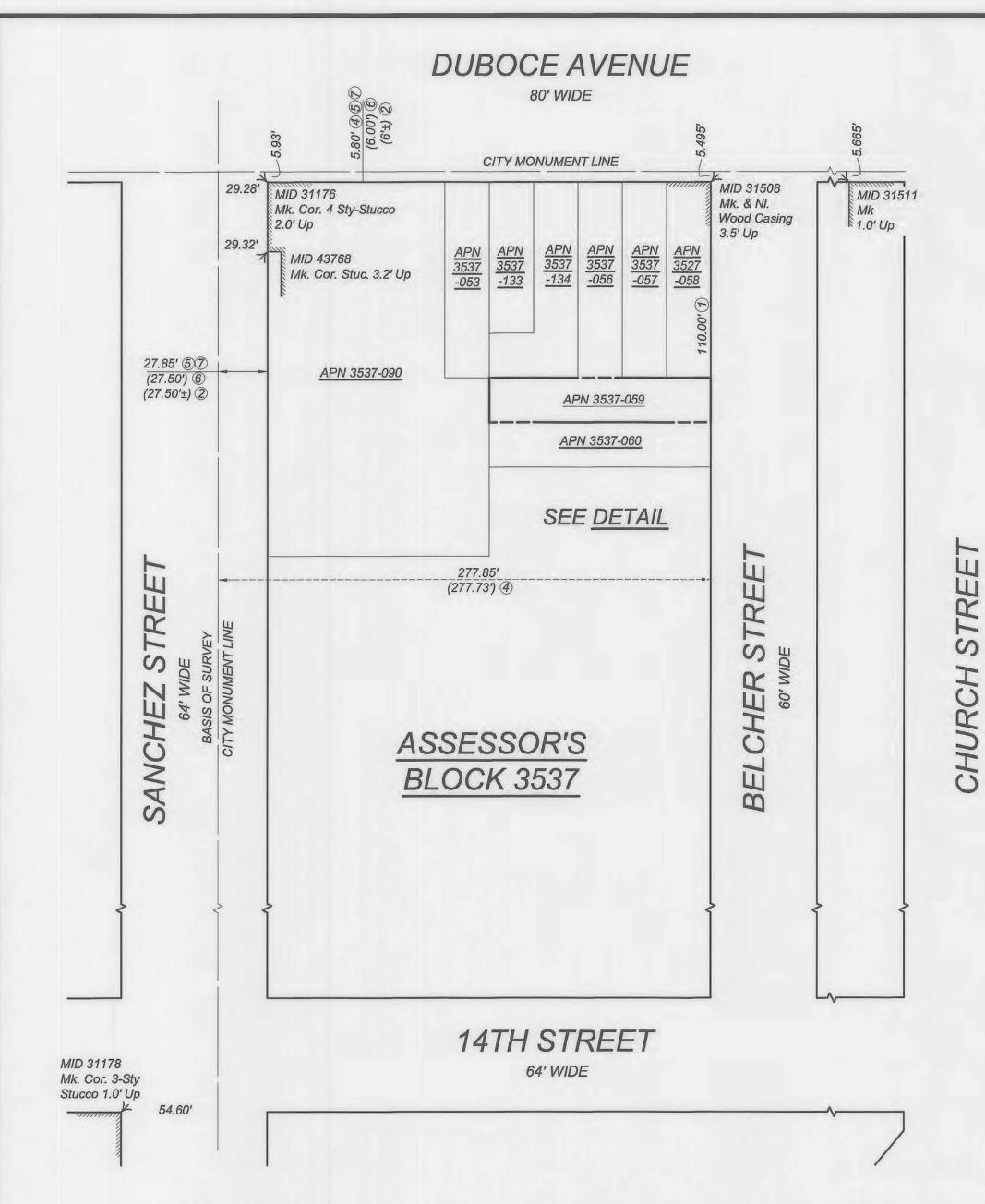
Frederick T. Seher & Associates, Inc.

PROFESSIONAL LAND SURVEYORS 841 LOMBARD STREET, SAN FRANCISCO, CA 94133 PHONE (415) 921-7690 FAX (415) 921-7655

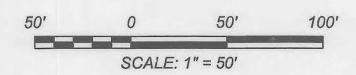
SHEET TWO OF FIVE SHEETS

APN: 3537-059

20-22 BELCHER STREET



MONUMENT LINE AND BOUNDARY CONTROL



BASIS OF SURVEY:

BLOCK LINES OF BLOCK BOUNDED BY SANCHEZ STREET, BELCHER STREET, DUBOCE AVENUE, AND 14TH STREET WERE ESTABLISHED PARALLEL AND PERPENDICULAR TO THE CITY MONUMENT LINE IDENTIFIED AS BASIS OF SURVEY LINE. OTHER STREET LINES SHOWN HEREON WERE NOT ESTABLISHED. THEY ARE SHOWN TO FACILITATE THE RECOVERY OF MONUMENT LINE REFERENCE POINTS.

MAP AND DEED REFERENCES:

- GRANT DEED RECORDED MAY 25, 2017, DOCUMENT NUMBER
 2017-K455941-00, ON FILE IN THE OFFICE OF THE RECORDER OF
 THE CITY AND COUNTY OF SAN FRANCISCO
- (2) MONUMENT MAP NO. 234, ON FILE IN THE OFFICE OF THE CITY AND COUNTY SURVEYOR
- 3 PARCEL MAP FILED FOR RECORD JUNE 13, 2002, IN BOOK 74 OF CONDOMINIUM MAPS, AT PAGES 120-122, SAN FRANCISCO COUNTY RECORDS
- (4) PARCEL MAP NO. 3605 FILED FOR RECORD DECEMBER 26, 2006, IN BOOK 98 OF CONDOMINIUM MAPS, AT PAGES 134-135, SAN FRANCISCO COUNTY RECORDS
- (5) PARCEL MAP NO. 5578 FILED FOR RECORD SEPTEMBER 23, 2011, IN BOOK 48 OF PARCEL MAPS, AT PAGES 87-88, SAN FRANCISCO COUNTY RECORDS
- ® RECORD OF SURVEY NO. 8758 FILED FOR RECORD MARCH 16, 2016, IN BOOK GG OF SURVEY MAPS, AT PAGE 23, SAN FRANCISCO COUNTY RECORDS
- PARCEL MAP NO. 9547 FILED FOR RECORD NOVEMBER 1, 2019, IN BOOK 137 OF CONDOMINIUM MAPS, AT PAGES 16-18, SAN FRANCISCO COUNTY RECORDS

BOUNDARY NOTES:

FOUND.

ALL ANGLES ARE 90° UNLESS OTHERWISE NOTED; MONUMENT LINES ARE AS SHOWN.

ALL DISTANCES ARE MEASURED UNLESS SHOWN OTHERWISE.

ALL DISTANCES ARE MEASURED IN FEET AND DECIMALS THEREOF.

DETAILS MAY NOT BE TO SCALE AND MAY BE EXAGGERATED FOR

CLARITY.

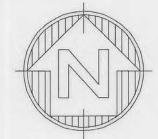
MONUMENT MARKS WITHIN THE SUBJECT BLOCK FOR ESTABLISHED MONUMENT LINES NOT SHOWN HEREON WERE SEARCHED FOR, NOT

TAGS AND CUTS PER SURVEYS OF REFERENCE NOT SHOWN HEREON WERE SEARCHED FOR, NOT FOUND.

DISTANCES FROM BUILDING CORNERS TO PROPERTY LINE WERE MEASURED 5.0' UP FROM GROUND, OR AS NOTED. BUILDING TRIM IS EXCLUDED FROM THESE DISTANCES.

FIELD SURVEY COMPLETION:

THE FIELD SURVEY FOR THIS MAP WAS COMPLETED ON JULY 6, 2017. ALL PHYSICAL DETAILS INCLUDING CITY AND PRIVATE MONUMENTATION SHOWN HEREON EXISTED AS OF THE FIELD SURVEY COMPLETION DATE, UNLESS OTHERWISE NOTED.



LINETYPES:

MONUMENT LINE
RIGHT OF WAY LINE
PROPERTY LINE
ADJACENT LOT LINE

LEGEND:

- O SET RIVET & 3/4" BRASS TAG L.S. 6216 IN CURB
- FOUND NAIL & 3/4" BRASS TAG R.C.E. 12149 PER 3
- FOUND 2" BRASS DISK STAMPED P.L.S. 8934 PER 6
- FOUND "L" CUT, ORIGIN UNKNOWN
- () INDICATES RECORD DATA IN DISCREPANCY WITH MEASURED, PER REFERENCE
- CLR CLEAR OF PROPERTY LINE
- MID MONUMENT NAME PER CITY AND COUNTY OF SAN FRANCISCO DATABASE
- OVR OVER PROPERTY LINE

FINAL MAP NO. 10859

A 2 LOT VERTICAL SUBDIVISION: LOT 2 BEING A ONE LOT SUBDIVISION FOR 3 RESIDENTIAL CONDOMINIUM UNITS

BEING A SUBDIVISION OF THAT CERTAIN REAL PROPERTY AS DESCRIBED IN THAT CERTAIN DEED FILED FOR RECORD ON MAY 25, 2017, DOCUMENT NUMBER 2017-K455951-00 OF OFFICIAL RECORDS, ON FILE IN THE OFFICE OF THE RECORDER OF THE CITY AND COUNTY OF SAN FRANCISCO, CALIFORNIA.

ALSO BEING A PART OF MISSION BLOCK NO. 99.

CITY AND COUNTY OF SAN FRANCISCO SCALE AS NOTED CALIFORNIA MAY, 2022



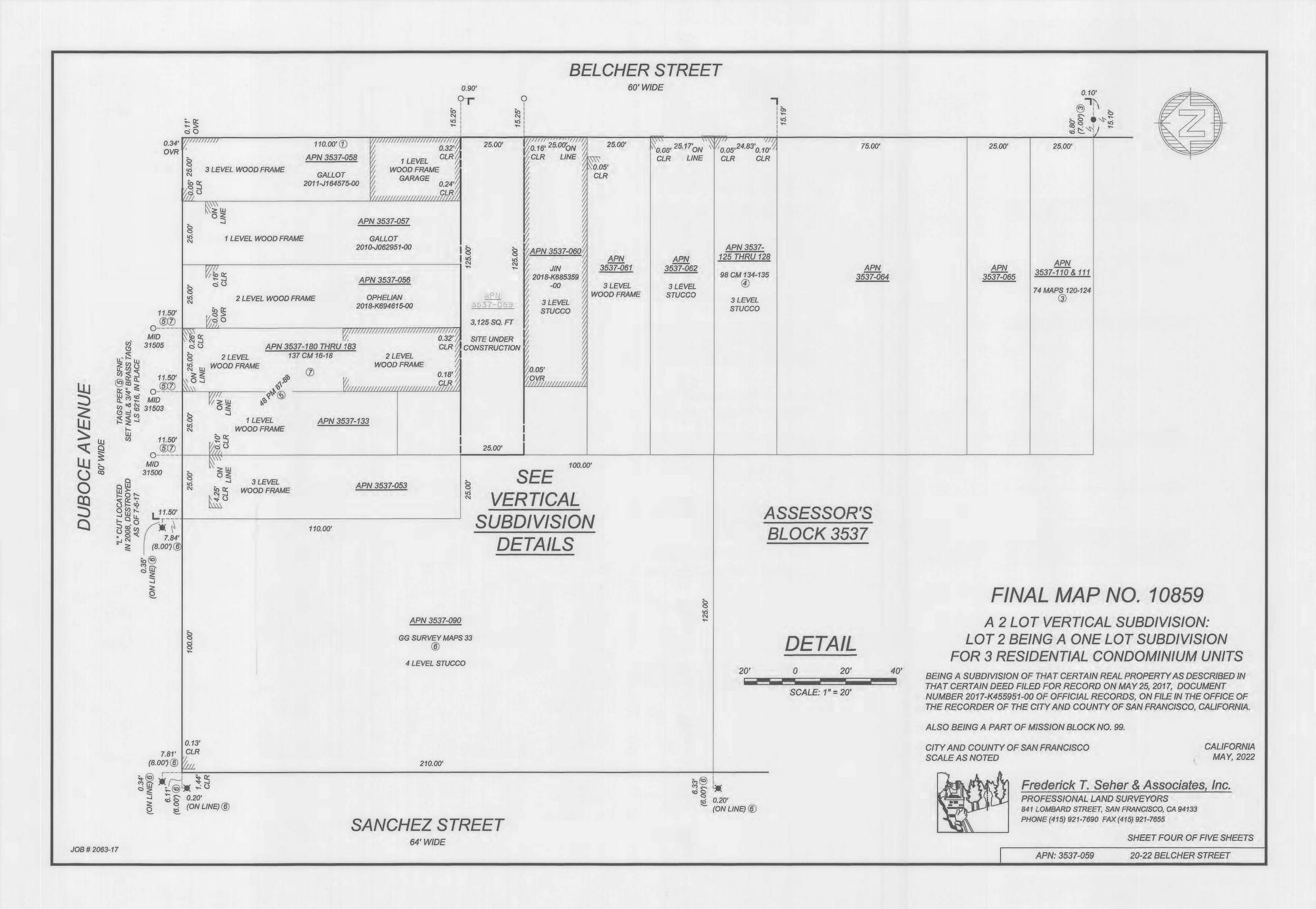
Frederick T. Seher & Associates, Inc.

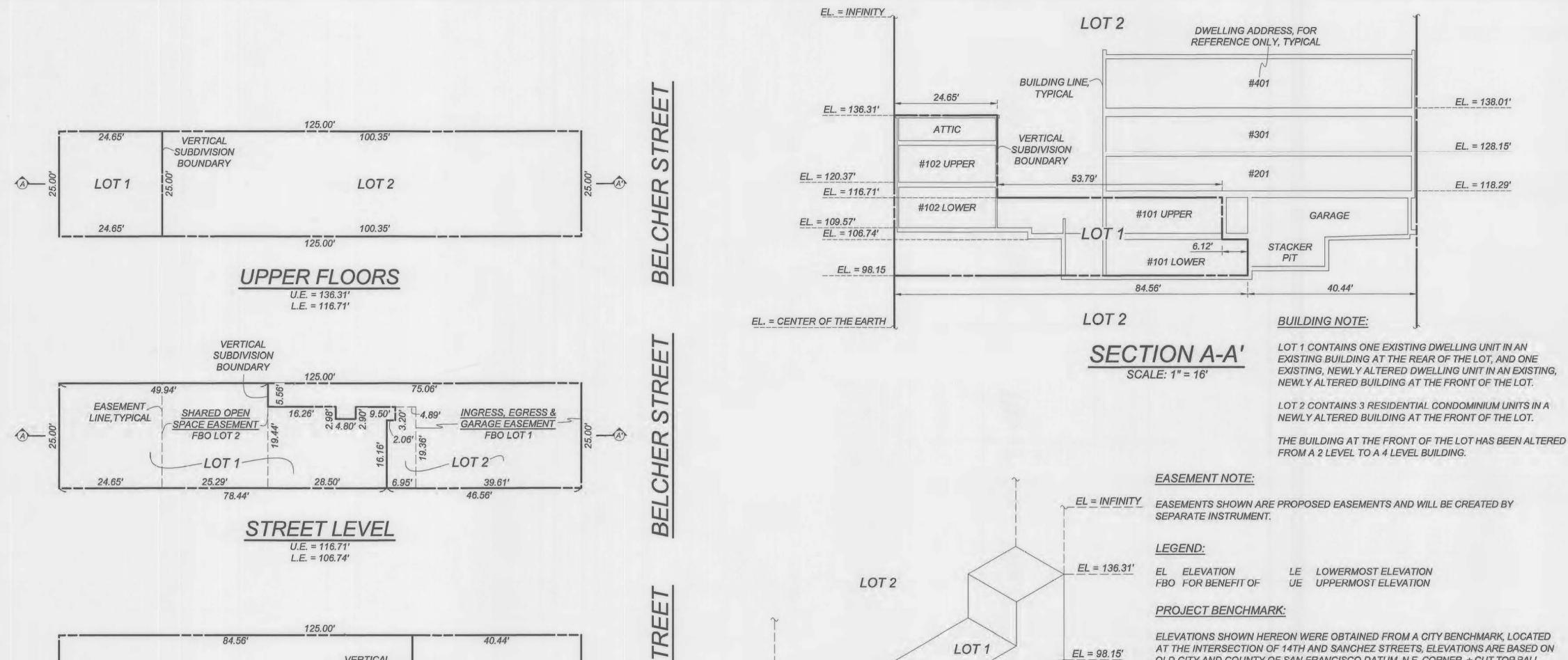
PROFESSIONAL LAND SURVEYORS 841 LOMBARD STREET, SAN FRANCISCO, CA 94133 PHONE (415) 921-7690 FAX (415) 921-7655

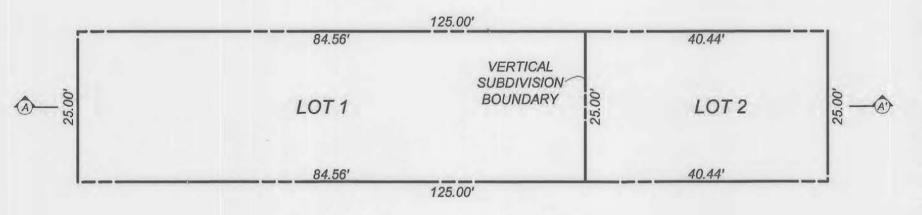
SHEET THREE OF FIVE SHEETS

APN: 3537-059

20-22 BELCHER STREET







BASEMENT LEVEL L.E. = 98.15'

VERTICAL SUBDIVISION DETAILS

SCALE: 1" = 16'



SCALE: 1" = 16'

ASSESSOR'S PARCEL NUMBER NOTE:

THE PROPOSED ASSESSOR'S PARCEL NUMBERS SHOWN HEREON ARE FOR INFORMATIONAL USE ONLY AND SHOULD NOT BE RELIED UPON FOR ANY OTHER PURPOSE.

S

BE

VERTICAL SUBDIVISION LOTS: LOT 1 = APN 3537-186 LOT 2 = APN 3537-187

SUBDIVISION OF LOT 2: 3 CONDOMINIUM UNITS = APN 3537-188 THRU 3537-190



EL = CENTER OF THE EARTH

ISOMETRIC VIEW SCALE: 1" = 30'

EL = 116.71'

EL = 106.74'

EASEMENTS SHOWN ARE PROPOSED EASEMENTS AND WILL BE CREATED BY

LE LOWERMOST ELEVATION UE UPPERMOST ELEVATION

ELEVATIONS SHOWN HEREON WERE OBTAINED FROM A CITY BENCHMARK, LOCATED AT THE INTERSECTION OF 14TH AND SANCHEZ STREETS, ELEVATIONS ARE BASED ON OLD CITY AND COUNTY OF SAN FRANCISCO DATUM. N.E. CORNER, + CUT TOP BALL HYDRANT. ELEVATION = 107.177'

FINAL MAP NO. 10859


A 2 LOT VERTICAL SUBDIVISION: LOT 2 BEING A ONE LOT SUBDIVISION FOR 3 RESIDENTIAL CONDOMINIUM UNITS

BEING A SUBDIVISION OF THAT CERTAIN REAL PROPERTY AS DESCRIBED IN THAT CERTAIN DEED FILED FOR RECORD ON MAY 25, 2017, DOCUMENT NUMBER 2017-K455951-00 OF OFFICIAL RECORDS, ON FILE IN THE OFFICE OF THE RECORDER OF THE CITY AND COUNTY OF SAN FRANCISCO, CALIFORNIA.

ALSO BEING A PART OF MISSION BLOCK NO. 99.

CITY AND COUNTY OF SAN FRANCISCO SCALE AS NOTED

CALIFORNIA MAY, 2022



Frederick T. Seher & Associates, Inc.

PROFESSIONAL LAND SURVEYORS 841 LOMBARD STREET, SAN FRANCISCO, CA 94133 PHONE (415) 921-7690 FAX (415) 921-7655

SHEET FIVE OF FIVE SHEETS

JOB # 2063-17

APN: 3537-059

20-22 BELCHER STREET

EL. = 138.01'

EL. = 128.15'

EL. = 118.29'

From: Mapping, Subdivision (DPW)
To: BOS Legislation, (BOS)

Cc: MARQUEZ, JENINE (CAT); SKELLEN, LAUREN (CAT); PETERSON, ERIN (CAT); Blackwell, William (DPW); Rems,

Jacob (DPW); Banks, Ernie (DPW)

Subject: PID:10859 BOS Final Map Submittal

Date: Friday, July 8, 2022 10:46:15 AM

Attachments: Order206769.docx.pdf

10859 DCP APPROVAL 20211020.pdf

2021-010726PRJ-CEQA Checklist0 (ID 1261969).pdf

10859 Motion 20220629.doc

10859 SIGNED MOTION 20220708.pdf Tax Certificate - 3537-059.pdf 10859 SIGNED MYLAR 202207082 .pdf

To: Board of Supervisors,

The following map is being forwarded to you for your information, as this map will be in front of you for approval at the July 19, 2022 meeting.

Please view attached documents for review:

RE: Final Map signature for 20 Belcher Street, PID: 10859

Regarding: BOS Approval for Final Map

APN: 3537/059

Project Type: 2 Lot Vertical Subdivision, Lot 2 contain 3 New Condominium Units

See attached documents:

- PDF of signed DPW Order
- PDF of DCP Approval & Checklist
- Word document of Motion and signed Motion
- PDF of current Tax Certificate
- PDF of signed Mylar map

If you have any questions regarding this submittal please feel free to contact William Blackwell by email at <u>William.Blackwell@sfdpw.org</u>.

Kind regards,

Jessica Mendoza | Subdivision and Mapping
Bureau of Street Use & Mapping | San Francisco Public Works
49 South Van Ness Avenue, 9th Floor | San Francisco, CA 94103
Jessica.Mendoza@sfdpw.org