

CITY CEMETERY LANDMARK DESIGNATION RECOMMENDATION

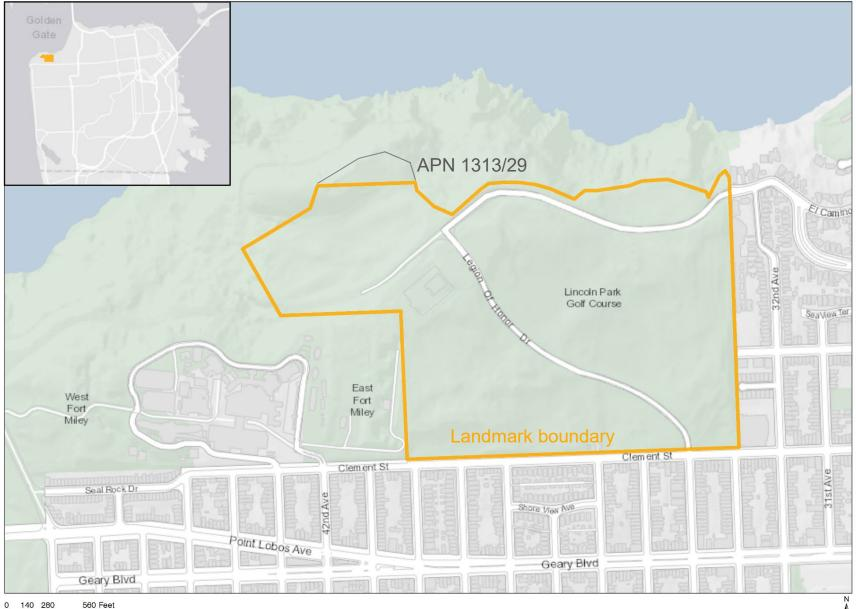
SEPTEMBER 12, 2022 LAND USE AND TRANSPORTATION COMMITTEE OF THE BOARD OF SUPERVISORS

Kari Hervey-Lentz Environmental Planner Kari.Herveylentz@sfgov.org

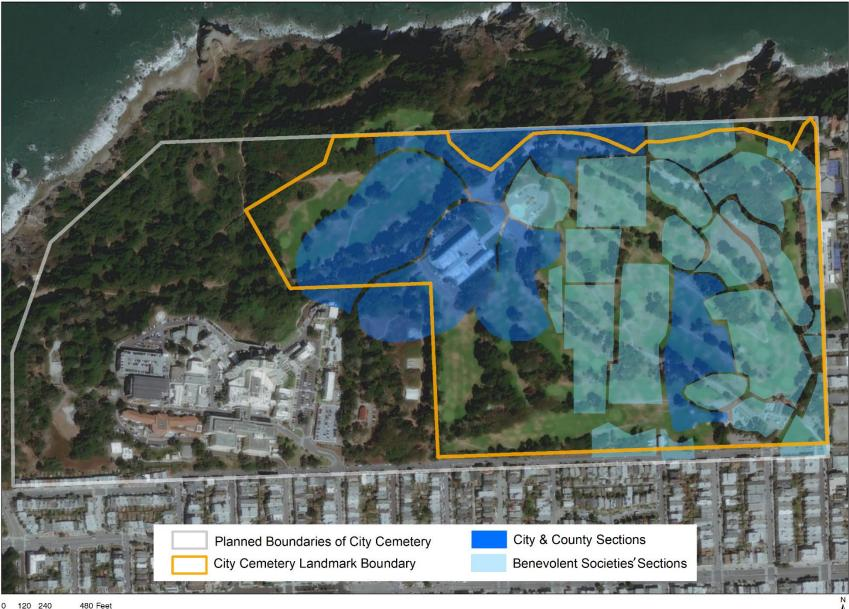




LOCATION MAP



HISTORICAL CONTEXT



SIGNIFICANCE OF CITY CEMETERY

Period of Significance:	1868 – 1909
Significance Criteria	Statement of Significance
Criteria 1: <i>Event</i>	Reflects how social organizations took responsibility for burial of their deceased members in the late 19 th century Shifting attitudes regarding cemeteries in urban spaces in the 19 th and early 20 th centuries
Criteria 3: Design/ Construction	Extant cemetery structures embody distinctive architectural characteristics of late 19 th century funerary design
Criteria 4: Information Potential	Buried remnants can yield important information about the city's history

CHARACTER DEFINING FEATURES

- 1. TOPOGRAPHY AND SETTING
- 2. TREES ASSOCIATED WITH CEMETERY SECTIONS
- **3. CEMETERY OPERATIONAL INFRASTRUCTURE**
- 4. STANDING MORTUARY STRUCTURES
- **5. EXHUMATION PITS**
- 6. HUMAN REMAINS
- 7. MORTUARY FURNITURE AND GRAVE GOODS

Topography and setting



View looking northwest at City Cemetery, c. 1898 (WNP71.1431)

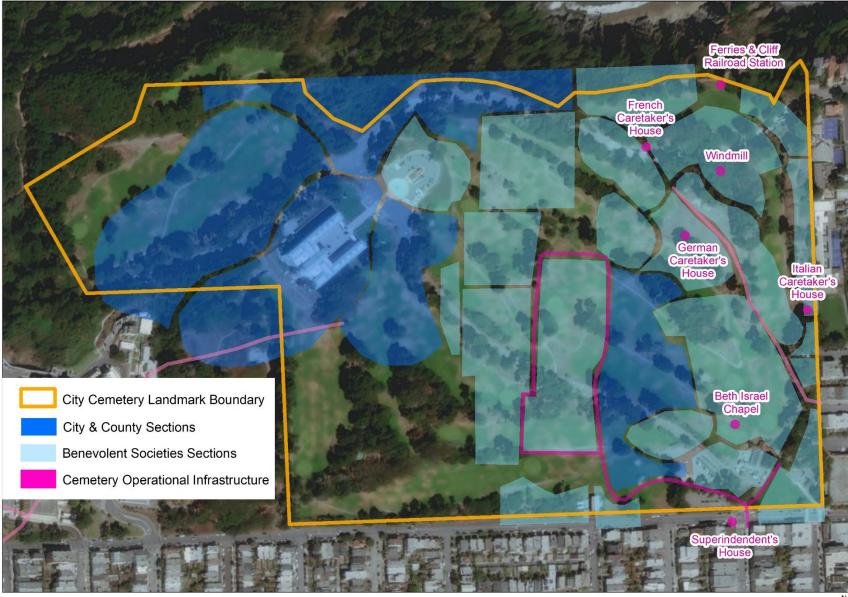


View looking southwest at City Cemetery, c. 1890 (WNP26.511)

Trees associated with cemetery section boundaries



Cemetery operational infrastructure



0 87.5 175 350 Feet


Standing structure: Kong Chow monument



SF Chamber of Commerce 1914

Standing structure: Seamen's obelisk



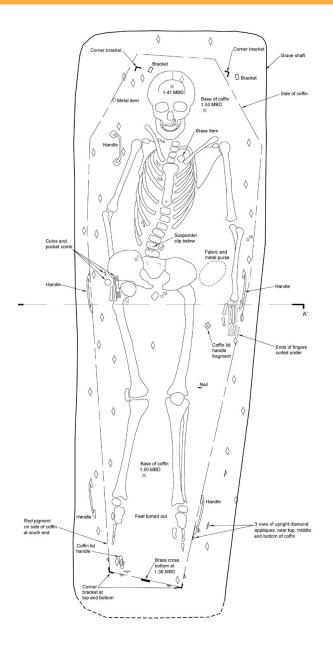


Alex Ryder 2018

Exhumation pits



Human remains



Mortuary furniture and grave goods





Coffin





Tombstone fragment







Chinese name brick

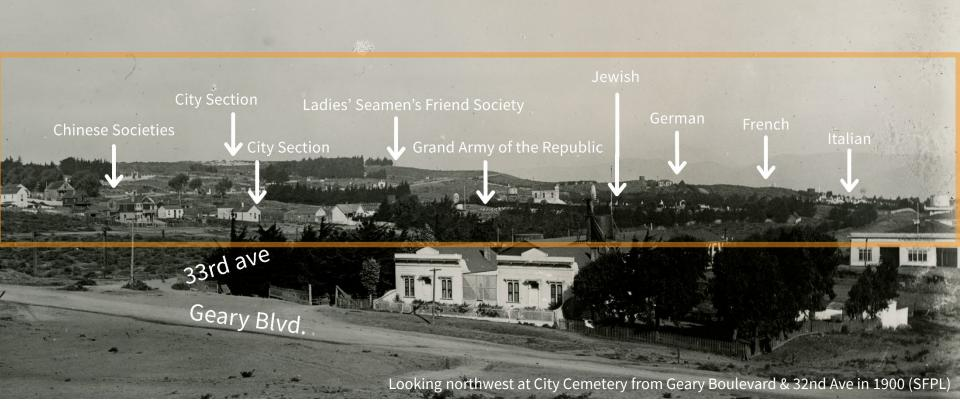








Rosary



THANK YOU





Kari Hervey-Lentz Environmental Planner Kari.Herveylentz@sfgov.org

www.sfplanning.org