File No.
221234
Committee Item No.
Board Item No. 54

COMMITTEE/BOARD OF SUPERVISORS

AGENDA PACKET CONTENTS LIST

Committee: Board of Supervisors Meeting

Date:

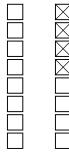
Date: December 13, 2022

Cmte Board

\bowtie	Motion
	Resolution
	Ordinance
	Legislative Digest
	Budget and Legislative Analyst Report
	Youth Commission Report
	Introduction Form
X	Department/Agency Cover Letter and/or Report
	MOU
	Grant Information Form
	Grant Budget
	Subcontract Budget
	Contract/Agreement
	Award Letter
	Application

Public Corresponde	ence

OTHER



PW Order No. 207310
Planning Department Tentative Decisions 4/29/20
Tax Certificates 11/18/22
Final Map

Prepared by:	Jocelyn Wong	Date:	December 9, 2022
Prepared by:		Date:	

FILE NO. 221234

MOTION NO.

1	[Final Map No. 9625 - 1532 Howard Street]
2	
3	Motion approving Final Map No. 9625, a 15-unit residential condominium project,
4	located at 1532 Howard Street, being a subdivision of Assessor's Parcel Block No.
5	3511, Lot No. 015; and adopting findings pursuant to the General Plan, and the eight
6	priority policies of Planning Code, Section 101.1.
7	
8	MOVED, That the certain map entitled "FINAL MAP No. 9625", a 15-unit residential
9	condominium project, located at 1532 Howard Street, being a subdivision of Assessor's
10	Parcel Block No. 3511, Lot No. 015, comprising three sheets, approved November 10, 2022,
11	by Department of Public Works Order No. 207310 is hereby approved and said map is
12	adopted as an Official Final Map No. 9625; and, be it
13	FURTHER MOVED, That the San Francisco Board of Supervisors adopts as its own
14	and incorporates by reference herein as though fully set forth the findings made by the
15	Planning Department, by its letter dated May 15, 2018, that the proposed subdivision is
16	consistent with the General Plan, and the eight priority policies of Planning Code, Section
17	101.1; and, be it
18	FURTHER MOVED, That the San Francisco Board of Supervisors hereby authorizes
19	the Director of the Department of Public Works to enter all necessary recording information on
20	the Final Map and authorizes the Clerk of the Board of Supervisors to execute the Clerk's
21	Statement as set forth herein; and, be it
22	FURTHER MOVED, That approval of this map is also conditioned upon compliance by
23	the subdivider with all applicable provisions of the San Francisco Subdivision Code and
24	amendments thereto.

25

1	DESCRIPTION APPROVED:	RECOMMENDED:
2		
3	/s/	<u>/s/</u>
4	Katharine S. Anderson, PLS 8499	Carla Short
5	City and County Surveyor	Interim Director of Public Works
6		
7		
8		
9		
10		
11		
12		
13		
14		
15		
16		
17		
18		
19		
20		
21		
22		
23		
24		
25		



San Francisco Public Works General – Director's Office 49 South Van Ness Ave., Suite 1600 San Francisco, CA 94103 (628) 271-3160 www.SFPublicWorks.org

Public Works Order No: 207310

CITY AND COUNTY OF SAN FRANCISCO SAN FRANCISCO PUBLIC WORKS

APPROVING FINAL MAP NO. 9625, 1532 HOWARD STREET, A 15 UNIT RESIDENTIAL CONDOMINIUM PROJECT, BEING A SUBDIVISION OF LOT 015 IN ASSESSOR'S BLOCK NO. 3511 (OR ASSESSOR'S PARCEL NUMBER 3511-015). [SEE MAP]

A 15 UNIT RESIDENTIAL CONDOMINIUM PROJECT

The City Planning Department in its letter dated May 15, 2018, stated that the subdivision is consistent with the General Plan and the Priority Policies of City Planning Code Section 101.1.

The Director of Public Works, the Advisory Agency, acting in concurrence with other City agencies, has determined that said Final Map complies with all subdivision requirements related thereto. Pursuant to the California Subdivision Map Act and the San Francisco Subdivision Code, the Director recommends that the Board of Supervisors approve the aforementioned Final Map.

Transmitted herewith are the following:

- 1. One (1) paper copy of the Motion approving said map one (1) copy in electronic format.
- 2. One (1) mylar signature sheet and one (1) paper set of the "Final Map No. 9625", comprising 3 sheets.
- 3. One (1) copy of the Tax Certificate from the Office of the Treasurer and Tax Collector certifying that there are no liens against the property for taxes or special assessments collected as taxes.
- 4. One (1) copy of the letter dated MAY 15, 2018, from the City Planning Department stating the subdivision is consistent with the General Plan and the Priority Policies set forth in City Planning Code Section 101.1.

It is recommended that the Board of Supervisors adopt this legislation.

RECOMMENDED:

APPROVED:

DocuSigned by: Х kathanine Anderson

Anderson, Kallingfife^{122465...} City and County Surveyor

DocuSigned by: Х anol Z

Short, Carla 073CF73A4EA6486... Interim Director of Public Works



1155 Market Street, 3rd Floor · San Francisco, CA 94103 sfpublicworks.org · tel 415-554-5810 · fax 415-554-6161



TENTATIVE MAP DECISION

Date: March 16, 2018

Department of City Planning 1650 Mission Street, Suite 400 San Francisco, CA 94103

Project	I D: 9625			
Project Ty	/pe:15 Residential Unit	15 Residential Units New Condominium Project		
Address#	StreetName	Block	Lot	
1532	HOWARD ST	3511	015	
Tentative Map	Referral		-	

Attention: Mr. Scott F. Sanchez

Please review and respond to this referral within 30 days in accordance with the Subdivision Map Act.

Sincerely,		
ADRIAN	Digitally signed by ADRIAN VERHAGEN DN: cn=ADRIAN VERHAGEN, o, ou=DPW-	
VERHAGEN	BSM, email=adrian.verhagen@sfdpw.org, c=US Date: 2018.03.15 16:13:03 -07'00'	

for, Bruce R. Storrs, P.L.S. City and County Surveyor

The subject Tentative Map has been reviewed by the Planning Department and does comply with applicable provisions of the Planning Code. On balance, the Tentative Map is consistent with the General Plan and the Priority Policies of Planning Code Section 101.1 based on the attached findings. The subject referral is exempt from California Environmental Quality Act (CEQA) environmental review as categorically exempt Class_____, CEQA Determination Date______, based on the attached checklist.

The subject Tentative Map has been reviewed by the Planning Department and does comply with applicable provisions of the Planning Code subject to the attached conditions.

The subject Tentative Map has been reviewed by the Planning Department and does not comply with applicable provisions of the Planning Code due to the following reason(s):

PLANNING DEPARTMENT

Signed Michael Christensen bergend Michael Christensen bergende Christen

Date 5/15/2018

Planner's Name Michael Christensen for, Scott F. Sanchez, Zoning Administrator Office of the Treasurer & Tax Collector City and County of San Francisco

Property Tax Section



José Cisneros, Treasurer

TAX CERTIFICATE

I, David Augustine, Tax Collector of the City and County of San Francisco, State of California, do hereby certify, pursuant to the provisions of California Government Code Section 66492 et. seq., that according to the records of my office regarding the subdivision identified below:

There are no liens for unpaid City & County property taxes or special assessments collected as taxes, except taxes or assessments not yet payable. The City and County property taxes and special assessments which are a lien, but not yet due, including estimated taxes, have been paid.

> Block: **3511** Lot: **015** Address: **1532 HOWARD ST**

Dundals

David Augustine, Tax Collector

Dated **October 28, 2022** this certificate is valid for the earlier of 60 days from **October 28, 2022** or **December 31, 2022.** If this certificate is no longer valid please contact the Office of Treasurer and Tax Collector at tax.certificate@sfgov.org to obtain another certificate.

City Hall - Room 140 • 1 Dr. Carlton B. Goodlett Place • San Francisco, CA 94102-4638

OWNER'S STATEMENT:

OWNERS:

WE HEREBY STATE THAT WE ARE ALL THE OWNERS OF AND HOLDERS OF SECURITY INTEREST OR HAVE SOME RIGHT, TITLE, OR INTEREST IN AND TO THE REAL PROPERTY INCLUDED WITHIN THE SUBDIVISION SHOWN UPON THIS MAP; THAT WE ARE THE ONLY PERSONS WHOSE CONSENT IS NECESSARY TO PASS A CLEAR TITLE TO SAID REAL PROPERTY; THAT WE HEREBY CONSENT TO THE MAKING AND RECORDING OF SAID MAP AS SHOWN WITHIN THE DISTINCTIVE BORDERI INF: THAT SAID MAP CONSTITUTES AND CONSISTS OF A SURVEY MAP SHOWING MONUMENTATION ON THE GROUND WITHIN THE MEANING OF PARAGRAPHS 4120 AND 4285 OF THE CIVIL CODE OF THE STATE OF CALIFORNIA: AND THAT WE HEREBY CONSENT TO THE MAKING AND RECORDING OF SAID MAP PURSUANT TO DIVISION 4, PART 5, CHAPTER 3, ARTICLE 4 OF THE CIVIL CODE OF THE STATE OF CALIEORNIA

IN WITNESS WHEREOF, WE. THE UNDERSIGNED. HAVE CAUSED THIS STATEMENT TO BE EXECUTED.

1532 HOWARD STREET LLC, A CALIFORNIA LIMITED LIABILITY COMPANY

A NOTARY PUBLIC OR OTHER OFFICER COMPLETING THIS CERTIFICATE VERIFIES ONLY THE

IDENTITY OF THE INDIVIDUAL WHO SIGNED THE DOCUMENT TO WHICH THIS CERTIFICATE IS ATTACHED, AND NOT THE TRUTHFULNESS, ACCURACY, OR VALIDITY OF THAT DOCUMENT.

ON Oct 27, 2022 BEFORE ME James Jared Chavis NOTARY PUBLIC

PERSONALLY APPEARED. William Bernard Shine. WHO PROVED TO ME ON THE BASIS OF SATISFACTORY EVIDENCE TO BE THE PERSON(S) WHOSE

NAME(S) IS/ARE SUBSCRIBED TO THE WITHIN INSTRUMENT AND ACKNOWLEDGED TO ME THAT HE/SHE/THEY EXECUTED THE SAME IN HIS/HER/THEIR AUTHORIZED CAPACITY(IES), AND THAT BY

(INSERT NAME)

Nullam B. Shine BY: WILLIAM SHINE, MEMBER/MANAGER

WILLIAM B. SHINE

RECORDER'S STATEMENT

.. OF FINAL MAPS, AT PAGE(S) AT THE REQUEST OF IN BOOK FREDERICK T. SEHER.

SIGNED . COUNTY RECORDER

BENEFICIARY:

SURVEYOR'S STATEMENT:

THIS MAP WAS PREPARED BY ME OR UNDER MY DIRECTION AND IS BASED UPON A FIELD SURVEY IN CONFORMANCE WITH THE REQUIREMENTS OF THE SUBDIVISION MAP ACT AND LOCAL ORDINANCE AT THE REQUEST OF BRIAN KENNY ON OCTOBER 5, 2017. I HEREBY STATE THAT ALL THE MONUMENTS ARE OF THE CHARACTER AND OCCUPY THE POSITIONS INDICATED AND THAT THE MONUMENTS ARE SUFFICIENT TO ENABLE THE SURVEY TO BE RETRACED, AND THAT THIS FINAL MAP SUBSTANTIALLY CONFORMS TO THE CONDITIONALLY APPROVED TENTATIVE MAP.



CITY AND COUNTY SURVEYOR'S STATEMENT:

Milleron

KATHARINE S. ANDERSON, PLS 8499 CITY AND COUNTY SURVEYOR

DATE 11/9/2022

CITY AND COUNTY OF SAN FRANCISCO

I HEREBY STATE THAT I HAVE EXAMINED THIS MAP; THAT THE SUBDIVISION AS SHOWN IS SUBSTANTIALLY THE SAME AS IT APPEARED ON THE TENTATIVE MAP, IF ANY, AND ANY APPROVED ALTERATION THEREOF; THAT ALL PROVISIONS OF THE CALIFORNIA SUBDIVISION MAP ACT AND ANY LOCAL ORDINANCE APPLICABLE AT THE TIME OF APPROVAL OF THE TENTATIVE MAP, IF ANY, HAVE BEEN COMPLIED WITH; AND THAT I AM SATISFIED THIS MAP IS TECHNICALLY CORRECT.

ONAL LAND

KATHARINE S ANDERSON

NO. 8499

Mark Dressel DDINT NAME

BENEFICIARY ACKNOWLEDGMENT:

COLORADO FEDERAL SAVINGS BANK

A NOTARY PUBLIC OR OTHER OFFICER COMPLETING THIS CERTIFICATE VERIFIES ONLY THE IDENTITY OF THE INDIVIDUAL WHO SIGNED THE DOCUMENT TO WHICH THIS CERTIFICATE IS ATTACHED, AND NOT THE TRUTHFULNESS, ACCURACY, OR VALIDITY OF THAT DOCUMENT.

1 Starl SVP, Origination Manager

COUNTY OF Allegheny

(INSERT NAME)

PERSONALLY APPEARED: <u>MOR K</u> <u>Oressel</u> WHO PROVED TO ME ON THE BASIS OF SATISFACTORY EVIDENCE TO BE THE PERSON(S) WHOSE NAME(S) (CANER SUBSCRIBED TO THE WITHIN INSTRUMENT AND ACKNOWLEDGED TO ME THAT MERICITHE PERSON(S) THE SAME IN <u>GENERATION FOR ACCOMPACTIVIES</u>), AND THAT BY GENERATHEIR SIGNATURE(S) ON THE INSTRUMENT THE PERSON(S) OR THE ENTITY UPON BEHALF OF WHICH THE PERSON(S) ACTED, EXECUTED THE INSTRUMENT.

Scott R. M.

(NOTE: SEAL OPTIONAL IF THE FOLLOWING INFORMATION IS COMPLETED)

Scott R. Mersinger	1360094	
PRINTED NAME:	COMMISSION # OF NOTARY:	
10/25/2023	Allegheny PRINCIPAL COUNTY OF BUSINESS:	
COMMISSION EXPIRES:	PRINCIPAL COUNTY OF BUSINESS:	

FINAL MAP NO. 9625 A 15 UNIT RESIDENTIAL CONDOMINIUM PROJECT

BEING A SUBDIVISION OF THAT CERTAIN REAL PROPERTY AS DESCRIBED IN THAT CERTAIN DEED FILED FOR RECORD ON JUNE 2, 2017, DOCUMENT NUMBER 2017-K459058-00 OF OFFICIAL RECORDS, ON FILE IN THE OFFICE OF THE RECORDER OF THE CITY AND COUNTY OF SAN FRANCISCO, CALIFORNIA.

ALSO BEING A PART OF MISSION BLOCK NO. 11

CITY AND COUNTY OF SAN FRANCISCO

CALIFORNIA OCTOBER, 2022



Frederick T. Seher & Associates, Inc. PROFESSIONAL LAND SURVEYORS 841 LOMBARD STREET, SAN FRANCISCO, CA 94133 PHONE (415) 921-7690 FAX (415) 921-7655

SHEET ONE OF THREE SHEETS

APN: 3511-015 1532 HOWARD STREET

HIS/HER/THEIR SIGNATURE(S) ON THE INSTRUMENT THE PERSON(S) OR THE ENTITY UPON BEHALF OF WHICH THE PERSON(S) ACTED, EXECUTED THE INSTRUMENT I CERTIFY UNDER PENALTY OF PERJURY UNDER THE LAWS OF THE STATE OF CALIFORNIA THAT THE FOREGOING PARAGRAPH IS TRUE AND CORRECT.

STATE OF CALIFORNIA

OWNER'S ACKNOWLEDGMENT:

COUNTY OF San Francisco)

WITNESS MY HAND AND OFFICIAL SEAL.

SIGNATURE

(NOTE: SEAL OPTIONAL IF THE FOLLOWING INFORMATION IS COMPLETED)

James Jared Chavis PRINTED NAME:


COMMISSION # OF NOTARY: San Francisco

2377274

PRINCIPAL COUNTY OF BUSINESS:

Oct 2, 2025 COMMISSION EXPIRES

JOB # 2066-17



STATE OF PENNSYLVANIA

ON 10/25/2022 BEFORE ME, Scott R. Mersinger NOTARY PUBLIC

ĉ

SIGNATURE:

WITNESS MY HAND AND OFFICIAL SEAL

TAX STATEMENT:

I, ANGELA CALVILLO, CLERK OF THE BOARD OF SUPERVISORS OF THE CITY AND COUNTY OF SAN FRANCISCO, STATE OF CALIFORNIA, DO HEREBY STATE THAT THE SUBDIVIDER HAS FILED A STATEMENT FROM THE TREASURER AND TAX COLLECTOR OF THE CITY AND COUNTY OF SAN FRANCISCO, SHOWING THAT ACCORDING TO THE RECORDS OF HIS OR HER OFFICE THERE ARE NO LIENS AGAINST THIS SUBDIVISION OR ANY PART THEREOF FOR UNPAID STATE, COUNTY, MUNICIPAL OR LOCAL TAXES, OR SPECIAL ASSESSMENTS COLLECTED AS TAXES.

DATED _____ DAY OF _____ 20......

CLERK OF THE BOARD OF SUPERVISORS CITY AND COUNTY OF SAN FRANCISCO STATE OF CALIFORNIA

CLERK'S STATEMENT:

I, ANGELA CALVILLO, CLERK OF THE BOARD OF SUPERVISORS OF THE CITY AND COUNTY OF SAN FRANCISCO, STATE OF CALIFORNIA, HEREBY STATE THAT SAID BOARD OF SUPERVISORS BY

ITS MOTION NO......, ADOPTED, 20...., APPROVED THIS MAP ENTITLED, 'FINAL MAP NO. 9625'.

IN TESTIMONY WHEREOF, I HAVE HEREUNTO SUBSCRIBED MY HAND AND CAUSED THE SEAL OF THE OFFICE TO BE AFFIXED

..... DATE: CLERK OF THE BOARD OF SUPERVISORS CITY AND COUNTY OF SAN FRANCISCO STATE OF CALIFORNIA

APPROVALS:

10th DAY OF November 20.2.2 THIS MAP IS APPROVED THIS

207310 BY ORDER NO

0 Lave BY:

CARLA SHORT INTERIN ACTING DIRECTOR OF PUBLIC WORKS CITY AND COUNTY OF SAN FRANCISCO STATE OF CALIFORNIA

APPROVED AS TO FORM:

DAVID CHIU. CITY ATTORNEY

BY:

JOB # 2066-17

DEPUTY CITY ATTORNEY CITY AND COUNTY OF SAN FRANCISCO

BOARD OF SUPERVISORS' APPROVAL:

., 20....., THE BOARD OF SUPERVISORS OF THE CITY AND COUNTY OF SAN FRANCISCO, STATE OF CALIFORNIA APPROVED AND PASSED MOTION NO

....., A COPY OF WHICH IS ON FILE IN THE OFFICE OF THE BOARD

OF SUPERVISORS IN FILE NO.

GENERAL NOTES:

A) THIS MAP IS THE SURVEY MAP PORTION OF A CONDOMINIUM PLAN AS DESCRIBED IN CALIFORNIA CIVIL CODE SECTIONS 4120 AND 4285. THIS CONDOMINIUM PROJECT IS LIMITED TO A MAXIMUM NUMBER OF FIFTEEN (15) DWELLING UNITS.

B) ALL INGRESS(ES), EGRESS(ES), PATH(S) OF TRAVEL, FIRE/EMERGENCY EXIT(S) AND EXITING OMEDIATE INSTITUTION OF THE ADDRESS AND ADDRESS AND ADDRESS AND ADDRESS ADDRES BUILDING CODE REQUIRES FOR COMMON USE SHALL BE HELD IN COMMON UNDIVIDED INTEREST.

C) UNLESS SPECIFIED OTHERWISE IN THE GOVERNING DOCUMENTS OF A CONDOMINIUM HOMEOWNERS' ASSOCIATION, INCLUDING ITS CONDITIONS, COVENANTS, AND RESTRICTIONS, THE HOMEOWNERS' ASSOCIATION SHALL BE RESPONSIBLE, IN PERPETUITY, FOR THE MAINTENANCE, REPAIR AND REPLACEMENT OF (i) ALL GENERAL USE COMMON AREA IMPROVEMENTS; AND

(ii) ALL FRONTING SIDEWALKS, ALL PERMITTED OR UNPERMITTED PRIVATE ENCROACHMENTS AND PRIVATELY MAINTAINED STREET TREES FRONTING THE PROPERTY, AND ANY OTHER OBLIGATION IMPOSED ON PROPERTY OWNERS FRONTING A PUBLIC RIGHT-OF-WAY PURSUANT TO THE PUBLIC WORKS CODE OR OTHER APPLICABLE MUNICIPAL CODES.

D) IN THE EVENT THE AREAS IDENTIFIED IN (C)(ii) ARE NOT PROPERLY MAINTAINED, REPAIRED, AND REPLACED ACCORDING TO THE CITY REQUIREMENTS, EACH HOMEOWNER SHALL BE RESPONSIBLE TO THE EXTENT OF HIS/HER PROPORTIONATE OBLIGATION TO THE HOMEOWNERS' ASSOCIATION FOR THE MAINTENANCE, REPAIR, AND REPLACEMENT OF THOSE AREAS. FAILURE TO UNDERTAKE SUCH MAINTENANCE, REPAIR, AND REPLACEMENT MAY RESULT IN CITY ENFORCEMENT AND ABATEMENT ACTIONS AGAINST THE HOMEOWNERS' ASSOCIATION AND/OR THE INDIVIDUAL HOMEOWNERS, WHICH MAY INCLUDE, BUT NOT BE LIMITED TO IMPOSITION OF A LIEN AGAINST THE HOMEOWNER'S PROPERTY.

E) APPROVAL OF THIS MAP SHALL NOT BE DEEMED APPROVAL OF THE DESIGN, LOCATION, SIZE, DENSITY OR USE OF ANY STRUCTURE(S) OR ANCILLARY AREAS OF THE PROPERTY ASSOCIATED WITH STRUCTURES, NEW OR EXISTING, WHICH HAVE NOT BEEN REVIEWED OR APPROVED BY APPROPRIATE CITY AGENCIES NOR SHALL SUCH APPROVAL CONSTITUTE A WAIVER OF THE SUBDIVIDER'S OBLIGATION TO ABATE ANY OUTSTANDING MUNICIPAL CODE VIOLATIONS. ANY STRUCTURES CONSTRUCTED SUBSEQUENT TO APPROVAL OF THIS FINAL MAP SHALL COMPLY WITH ALL RELEVANT MUNICIPAL CODES, INCLUDING BUT NOT LIMITED TO THE PLANNING, HOUSING AND BUILDING CODES, IN EFFECT AT THE TIME OF ANY APPLICATION FOR REQUIRED PERMITS.

F) BAY WINDOWS, FIRE ESCAPES AND OTHER ENCROACHMENTS (IF ANY SHOWN HEREON, THAT EXIST, OR THAT MAY BE CONSTRUCTED) ONTO OR OVER HOWARD STREET ARE PERMITTED THROUGH AND ARE SUBJECT TO THE RESTRICTIONS SET FORTH IN THE BUILDING CODE AND PLANNING CODE OF THE CITY AND COUNTY OF SAN FRANCISCO. THIS MAP DOES NOT CONVEY ANY OWNERSHIP INTEREST IN SUCH ENCROACHMENT AREAS TO THE CONDOMINIUM UNIT OWNER(S).

G) SIGNIFICANT ENCROACHMENTS, TO THE EXTENT THEY WERE VISIBLE AND OBSERVED, ARE NOTED HEREON. HOWEVER, IT IS ACKNOWLEDGED THAT OTHER ENCROACHMENTS FROM/ONTO ADJOINING PROPERTIES MAY EXIST OR BE CONSTRUCTED. IT SHALL BE THE RESPONSIBILITY SOLELY OF THE PROPERTY OWNERS INVOLVED TO RESOLVE ANY ISSUES THAT MAY ARISE FROM ANY ENCROACHMENTS WHETHER DEPICTED HEREON OR NOT. THIS MAP DOES NOT PURPORT TO CONVEY ANY OWNERSHIP INTEREST IN AN ENCROACHMENT AREA TO ANY PROPERTY OWNER.

NOTES:

THE PROPERTY SHOWN HEREIN IS SUBJECT TO THE TERMS AND PROVISIONS AS DESCRIBED IN THE FOLLOWING RECORDED DOCUMENTS:

"NOTICE OF SPECIAL RESTRICTIONS UNDER PLANNING CODE" RECORDED ON JULY 20, 2016 DOCUMENT NUMBER 2016-K290872-00

ASSESSOR'S PARCEL NUMBER (APN) NOTE:

THE PROPOSED ASSESSOR PARCEL NUMBERS (APNs) SHOWN HEREON ARE FOR INFORMATIONAL USE ONLY AND SHOULD NOT BE RELIED UPON FOR ANY OTHER PURPOSE.

UNIT NO .:	PROPOSED APN:
101	3511-187
201	3511-188
202	3511-189
203	3511-190
301	3511-191
302	3511-192
303	3511-193
401	3511-194
402	3511-195
403	3511-196
501	3511-197
502	3511-198
503	3511-199
601	3511-200
602	3511-201

FINAL MAP NO. 9625 A 15 UNIT RESIDENTIAL CONDOMINIUM PROJECT

BEING A SUBDIVISION OF THAT CERTAIN REAL PROPERTY AS DESCRIBED IN THAT CERTAIN DEED FILED FOR RECORD ON JUNE 2, 2017, DOCUMENT NUMBER 2017-K459058-00 OF OFFICIAL RECORDS, ON FILE IN THE OFFICE OF THE RECORDER OF THE CITY AND COUNTY OF SAN FRANCISCO, CALIFORNIA.

ALSO BEING A PART OF MISSION BLOCK NO. 11

CITY AND COUNTY OF SAN FRANCISCO

CALIFORNIA OCTOBER, 2022

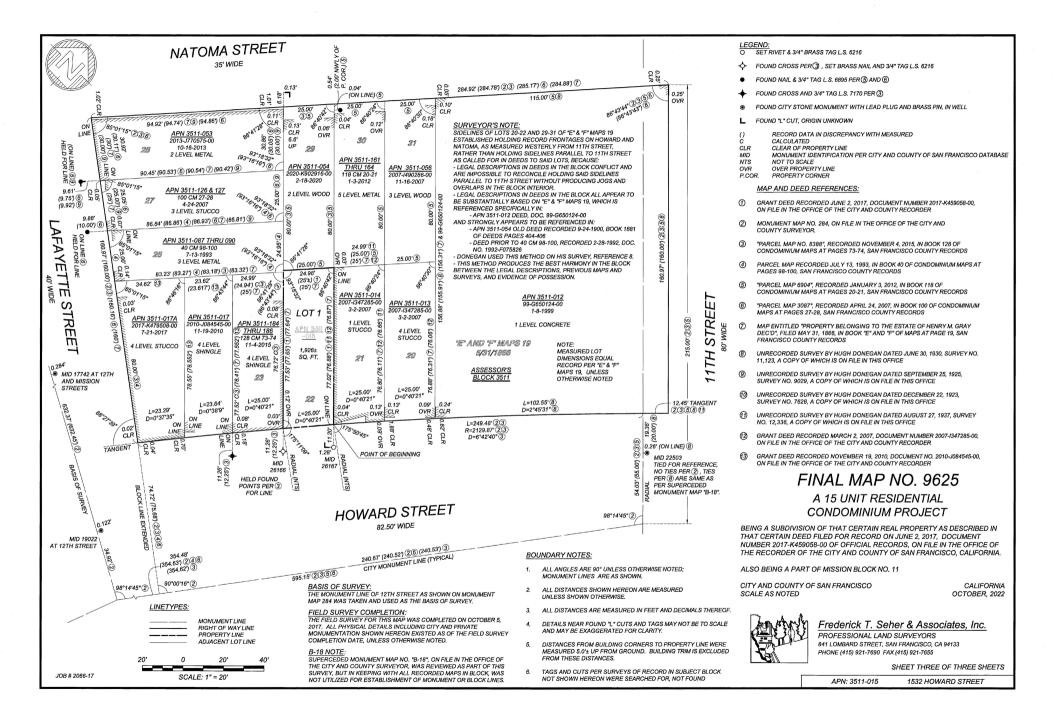


Frederick T. Seher & Associates, Inc. PROFESSIONAL LAND SURVEYORS 841 LOMBARD STREET, SAN FRANCISCO, CA 94133 PHONE (415) 921-7690 FAX (415) 921-7655

SHEET TWO OF THREE SHEETS

APN: 3511-015 1532 HOWARD STREET





From:	Mapping, Subdivision (DPW)		
To:	BOS Legislation, (BOS)		
Cc:	MARQUEZ, JENINE (CAT); SKELLEN, LAUREN (CAT); PETERSON, ERIN (CAT); Rems, Jacob (DPW); Mendoza, Jessica (DPW); Schneider, Ian (DPW); Anderson, Katharine (DPW); TOM, CHRISTOPHER (CAT)		
Subject:	Final Map No. 9625 - 1532 Howard Street		
Date:	Monday, December 5, 2022 11:19:28 AM		
Attachments:	Order207310.docx.pdf 9625 Motion 20221110.doc 9625 SIGNED MOTION 20221115.pdf 9625 DCP Referral signedAV.pdf 9625 TAX CERT 20221031.pdf 9625 SIGNEDMYLAR 20221115.pdf		

To: Board of Supervisors,

Thank you for confirming that you have received the final map in your office.

The following map is being forwarded to you for your information, as this map will be in front of you for approval at the December 13, 2022, meeting.

RE: BOS Final Map Approval for 1532 Howard Street, PID: 9625

Regarding: BOS Approval for Final Map APN: 3511/015 Project Type: 15-unit Residential Condominium

See attached documents:

- PDF of signed DPW Order
- Word document of Motion & signed Motion
- PDF of DCP approval
- PDF of current Tax Certificate
- PDF of signed mylar map

If you have any questions regarding this submittal, please feel free to contact Katharine Anderson by email at <u>katharine.anderson@sfdpw.org</u>.

Thank you,

Jessica Mendoza | Subdivision and Mapping Bureau of Street Use & Mapping | San Francisco Public Works 49 South Van Ness Avenue, 9th Floor | San Francisco, CA 94103 Jessica.Mendoza@sfdpw.org