FILE NO. 130062

1

22

23

24

25

ORDINANCE NO.

2	
3	Ordinance amending the Planning and Administrative Codes, to correct errors, and
4	make language revisions and updates; revise graphics to be consistent with text;
5	
6	amend fees to be charged for certain kinds of applications and appeals; clarify the
7	meaning of certain Planning Code sections; and adopt findings, including findings
	under the California Environmental Quality Act and Planning Code, Section 302, and
8 9	findings of consistency with the General Plan and Planning Code, Section 101.1.
9 10	Note: Additions are <u>single-underline italics Times New Roman</u> ; deletions are <u>strikethrough italics Times New Roman</u> .
11 12	Board amendment additions are <u>double underlined</u> . Board amendment deletions are strikethrough normal .
12	Be it ordained by the People of the City and County of San Francisco:
14	Section 1. Findings. The Board of Supervisors finds and declares as follows:
15	(a) The Planning Department has determined that the actions contemplated in this
16	Ordinance are in compliance with the California Environmental Quality Act (California Public
17	Resources Code sections 21000 et seq.). Said determination is on file with the Clerk of the
18	Board of Supervisors in File No. 130062, and is incorporated herein by reference.
19	(b) On November 29, 2012, the Planning Commission, in Resolution No. 18750,
20	approved and recommended for adoption by the Board this legislation and adopted findings
21	that it is consistent, on balance, with the City's General Plan and eight priority policies of
_ ·	Planning Code Section 101.1. The Board adopts these findings as its own. A copy of said

Resolution is on file with the Clerk of the Board of Supervisors in File No. 130062, and is

[Planning, Administrative Codes - Miscellaneous Technical Amendments, Fee Changes, Clarifications, and Corrections]

Supervisor Chu BOARD OF SUPERVISORS

incorporated herein by reference.

(c) Pursuant to Planning Code Section 302, this Board of Supervisors finds that this
 legislation will serve the public necessity, convenience, and welfare for the reasons set forth in
 Planning Commission Resolution No. 18750, and incorporates such reasons herein by
 reference.

5 Section 2. The San Francisco Planning Code is hereby amended by amending 6 Sections 102.5, 121.2, 121.4, 132, 132.1, 134, 136, 139, 145.4, 151.1, 155, 156, 163, 171, 7 176, 178, 186, 201, 206.3, 207.6, 209.8, 212, 218, 218.1, 218.2, 219, 227, 235, 249.5, 8 249.23, 249.33, 249.52, 249.54 249.60, 249.63, 249.65, 270, 303, 304, 307, 309, 309.2, 9 312, 352, 355, 415.5, 416.3, 419.1, 419.5, 423.3, 423.5, 424.6.2, 429.3, 429.5, 606, 607, 10 608.13, 702.1, 702.3, 702.4, 703.2, 703.3, 710, 711, 712, 713, 714, 714.1, 715, 716, 717, 11 718, 719, 720, 721, 722, 723, 724, 725, 726, 727, 728, 728, 728, 729, 729, 1, 730, 731, 732, 733, 12 733A, 734.1, 735, 736.1, 737, 737.1, 738, 740, 780.3, 781.1, 781.5, 786, 790.22, 790.55, 13 790.60, 790.90, 790.91, 790.123, 802.2, 803.2, 803.3, 803.6, 803.7, 803.9, 810, 811, 812, 14 815, 823, 825, 827, 829, 890.60, 890.123, 890.124, 911, and 916, to read as follows:

15

SEC. 102.5. DISTRICT.

16 A portion of the territory of the City, as shown on the Zoning Map, within which certain 17 regulations and requirements or various combinations thereof apply under the provisions of 18 this Code. The term "district" shall include any use, special use, height and bulk, or special 19 sign district. The classes of use districts are described in Section 201 of this Code. The term 20 "R District" shall mean any RH-1(D), RH-1, RH-1(S), RH-2, RH-3, RM-1, RM-2, RM-3, RM-4, RTO, 21 RTO-M, RC-1, RC-2, RC-3, RC-4 or RED District. The term "C District" shall mean any C-1, C-2, C-3, 22 or C-M District. The term "RTO District" shall be that subset of R Districts which are the RTO and 23 RTO-M District. The term "M District" shall mean any M-1 or M-2 District. The term "PDR District" 24 shall mean any PDR-1-B, PDR-1-D, PDR-1-G, or PDR-2 District. The term "RH District" shall mean

25 *any RH-1(D), RH-1, RH-1(S), RH-2, or RH-3 District. The term "RM District" shall mean any RM-1,*

1 RM-2, RM-3, or RM-4 District. The term "RC District" shall mean any RC-1, RC-2, RC-3, or RC-4

- 2 *District. The term "C-3 District" shall mean any C-3-O, C-3-O(SD), C-3-R, C-3-G, or C-3-S District.*
- 3 For the purposes of Section 128 and Article 11 of this Code, the term "C-3 District" shall also include
- 4 *the Extended Preservation District designated on Section Map 3SU of the Zoning Map. The term "NC*
- 5 *District" shall mean any NC-1, NC-2, NC-3, NC-T, NC-S, and any Neighborhood Commercial District*
- 6 and Neighborhood Commercial Transit District identified by street or area name in Section 702.1. The
- 7 *term "NCT" shall mean any district listed in Section 702.1(b), including any NCT-1, NCT-2, NCT-3*
- 8 and any Neighborhood Commercial Transit District identified by street or area name. The term "Mixed
- 9 Use" District shall mean all Chinatown Mixed Use, South of Market Mixed Use, Eastern
- 10 Neighborhoods Mixed Use, and Downtown Residential Districts. The term "Chinatown Mixed Use
- 11 *District" shall mean any Chinatown CB, Chinatown VR, or Chinatown R/NC District named in Section*
- 12 802.1. The term "South of Market Mixed Use Districts" shall refer to all RED, RSD, SLR, SLI, or SSO
- 13 Districts named in Section 802.1. The term "Eastern Neighborhoods Mixed Use Districts" shall refer to
- 14 *all SPD, MUG, MUO, MUR, and UMU Districts named in Section 802.1. The term "DTR District" or*
- 15 *"Downtown Residential District" shall refer to any Downtown Residential District identified by street*
- 16 *or area name in Section* 825, 827, 828, and 829. *The term "PM District" or "Parkmerced District"*
- 17 *shall refer to any PM-R, PM-MU1, PM-MU2, PM-S, PM-CF, or PM-OS District named in Section*
- 18 249.64. The terms "TI District" and "YBI District" shall refer to any TI-R, TI-MU, TI-OS, TI-PCI, YBI-
- 19 *R, YBI-MU, YBI-OS, YBI-PCI, as set forth in Section 249.52.*
- 20

21 SEC. 121.2. USE SIZE LIMITS (NON-RESIDENTIAL), NEIGHBORHOOD COMMERCIAL

22 **DISTRICTS.**

(a) In order to protect and maintain a scale of development appropriate to each
district, nonresidential uses of the same size or larger than the square footage stated in the
table below may be permitted only as conditional uses subject to the provisions set forth in

1 Sections 316 through 316.8 of this Code. The use area shall be measured as the gross floor

2		
3	District	<u>Use</u> Lot Size Limits
4	North Beach	
5		-
6	Castro Street	2,000 sq. ft.
7	Pacific Avenue	
8	Inner Clement Street	
9		-
10	Inner Sunset	
11	Outer Clement Street	
12	Upper Fillmore Street	
13		-
14	Haight Street	_
15	Polk Street	2,500 sq. ft.
16	Sacramento Street	
17		
18	Union Street	_
19	24th Street-Mission NCT	
20	24th Street-Noe Valley	
21	Mart Dortal Assesso	
22	West Portal Avenue	
23	NC-1, NCT-1	2 000 cg. ft
24	Broadway	3,000 sq. ft.

2 area for each individual nonresidential use.

1		Hayes-Gough <u>NCT</u>		
2		<u>Upper Market Street</u>		
3				
4		Upper Market Street <u>NCT</u>		
5		Valencia Street		
6		NC-2, NCT-2, SoMa <u>NCT</u> , Ocean Avenue		
7		<u>NCT,</u> Glen Park <u>NCT</u>	4,000 sq. ft.	
8				
9		NC-3, NCT-3, Mission Street	0.000	
10		NC-S	6,000 sq. ft.	
11	In a	addition to the criteria of Section 303(c) of this C	ode, the Commission shall c	consider
12	the exten	t to which the following criteria are met:		
13		(1) The intensity of activity in the district is	s not such that allowing the l	larger
14	use will b	e likely to foreclose the location of other needed	-	-
15			neighborhood-serving uses	
16	area.			
		(2) The proposed use will serve the neigh	borhood, in whole or in sign	ificant
17	part, and	the nature of the use requires a larger size in or	der to function.	
18		(3) The building in which the use is to be	located is designed in discre	ete
19	elements	which respect the scale of development in the c	listrict.	
20	(b)	In order to protect and maintain a scale of de	evelopment appropriate to ea	ach
21	district, n	onresidential uses which exceed the square foot	age stated in the table below	w shall
22	not be pe	rmitted, except that in the North Beach Neighbo	rhood Commercial District th	าเร
23	Subsection 121.2(b) shall not apply to a Movie Theater use as defined in Section 790.64. The			
24		shall be measured as the gross floor area for ea		
25				uge.
-				

1		District		<u>Use</u> Lot Size Limits	
2		West Portal Avenue			
3					
4		North Beach		4,000 sq. ft.	
5		Castro Street			
6					
7	SEC. 121	.4. USE SIZE LIMITS	(NON-RESIDENTIAL). M	IXED USE DISTRICTS.	
8	SEC. 121.4. USE SIZE LIMITS (NON-RESIDENTIAL), MIXED USE DISTRICTS.				
9	In order to protect and maintain small scale use within an historically significant area and to				
10	conserve neighborhood-serving uses in Chinatown, commercial uses which exceed the use				
11	size limits up to the maximum limits stated in the table below shall be permitted only as				
12	conditional uses subject to the provisions set forth in Section 303 of this Code. The use area				
13	shall be measured as the gross floor area for each individual commercial use. Individual				
14	commercial uses above the maximum limit shall not be permitted.				
15 16	District		Use Size Maximum	Use Size Limit	

16		Maximum	Limit
17	Chinatown Visitor	5,000 sq. ft.	2,500 sq. ft.
18	Chinatown Residential Neighborhood Commercial	4,000 sq. ft.	2,500 sq. ft.
19 20	Chinatown Community Business	None	5,000 sq. ft.

21

In the Chinatown Visitor Retail District, the use size limit shall not apply to *full service*

22 restaurants <u>Restaurants</u> as defined in Section <u>890.92</u> <u>790.91</u>.

23

24 SEC. 132. FRONT SETBACK AREAS, RTO, RH AND RM DISTRICTS AND FOR

25 **REQUIRED SETBACKS FOR PLANNED UNIT DEVELOPMENTS.**

1

. . .

2 Landscaping and Permeable Surfaces. The landscaping and permeable surface (g) 3 requirements of this Section and Section (h) below shall be met by the permittee in the case 4 of construction of a new building; the addition of a new dwelling unit, a garage, or additional 5 parking: or paving or repaying more than 200 square feet of the front setback. All front 6 setback areas required by this Section 132 shall be appropriately landscaped, meet any 7 applicable water use requirements of Administrative Code Chapter 63, and in every case not 8 less than 20 percent of the required setback area shall be and remain unpaved and devoted 9 to plant material, including the use of climate appropriate plant material as defined in Public 10 Works Code Section 802.1. For the purposes of this Section, permitted obstructions as 11 defined by Section 136(c)(6) chimneys, 136(c)(14) stairs, and 136(c)(26) underground garages shall 12 be excluded from the front setback area used to calculate the required landscape and 13 permeable surface area. If the required setback area is entirely taken up by one or more 14 permitted obstructions, the Zoning Administrator may allow the installation of sidewalk 15 landscaping that is compliant with applicable water use requirements of Chapter 63 of the 16 Administrative Code to satisfy the requirements of this section, subject to permit approval from 17 the Department of Public Works in accordance with Public Works Code Section 810B. 18 . . .

19

Planned Unit Developments.

In addition to the front yard landscaping requirements in Section 132(g). Planned Unit
 Developments are required to install the following front yard landscape features:

(1) Where ground floor setbacks are required, landscaping is also required in
 the setbacks per Section 132(g). All building setback areas not occupied by steps, porches or
 other permitted obstructions shall be permeable as defined in Section 102.33. Setbacks

should be designed to provide access to landscaped areas, encouraging active use by
 residents.

3 (*i*) (A) A water source should be provided for each residential setback
4 reachable by a 30-foot hose.

5 (*ii*) (B) To allow for landscaping and street trees at street grade, below6 grade parking shall be located at a depth below any surface of the setback to provide a
7 minimum soil depth of 3 feet 6 inches.

8 (2) The Zoning Administrator is authorized to modify the additional *lardscaping* 9 landscaping requirements for Planned Unit Developments. The Zoning Administrator shall 10 allow modifications only when he or she finds that modifications provide equal or greater 11 ecological benefit than the above requirements, including the use of climate appropriate plant 12 materials as defined in Public Works Code Section 802.1. Acceptable modifications may 13 include alternative landscape treatments such as landscaped berms, detention or retention 14 basins, perimeter plantings, pedestrian lighting, benches and seating areas, or additional 15 landscaping and tree planting elsewhere on the site or on the adjacent public right-of-way 16 itself, subject to permit approval from the Department of Public Works.

17

18 SEC 132.1 SETBACKS AND STREETWALL ARTICULATION: C-3 DISTRICTS.

19

20 (c) C-3-O(SD) District.

. . .

(1) Streetwall Base. In order to establish an appropriate street wall in relation to
the width of the street and to adjacent structures and to avoid the perception of overwhelming
mass that would be created by a number of tall buildings built close together with unrelieved
vertical rise, new buildings taller than 150 feet on development lots in the C-3-O(SD) district
facing a street wider than 35 feet shall establish a distinctive streetwall, even where no distinct

1 cornice line or streetwall exists, at a height between 50 and 110 feet for not less than 40 2 percent of the linear frontage of all street frontages of such development lot. Such streetwall 3 shall be established, by an upper story setback or by a combination of upper story setback 4 and horizontal projection (either occupied or decorative, as allowed in Section 136), creating 5 horizontal relief totaling at least 10 feet as indicated in Figure 132.1B, however the upper story 6 setback shall not be less than 5 feet. In the New Montgomery-Mission-Second Street 7 Conservation District, such streetwall height shall be set by the prevailing cornice line of the 8 buildings on the subject block face and the minimum dimension of the upper story setback 9 shall be increased to not less than 15 feet. Exceptions to this subsection (c)(1) may be 10 allowed in accordance with the procedures of Section 309 if the Planning Commission 11 affirmatively determines that all of the following criteria have been met: 12 (i) (A) the design of the proposed project successfully creates a clearly 13 defined building base that establishes or maintains an appropriate streetwall at the height or 14 height range described above, 15 (ii) (B) the base is not defined solely by recessing the base, 16 (*iiii*) (C) the overall building mass tapers or steps away from the street 17 above the streetwall reducing any sense of unrelieved vertical rise directly from the sidewalk 18 edge, and 19 (iv) (D) the overall architectural expression of the proposed project is 20 exceptional, unique, and consistent with the intent of the streetwall requirement. 21 (2) Pedestrian Zone. In order to establish an appropriate and inviting 22 relationship to the pedestrian realm at street level and create visual and varied interest for 23 pedestrians, all new structures in the C-3-O(SD) district shall incorporate architectural 24 features, awnings, marguees, or canopies, that project from the building face at least one foot 25

at height of between 15 and 25 feet above grade, for at least 20 percent of the linear frontage
of all street facing facades.

3 (3) Building Setbacks. In order to provide necessary and sufficient area for 4 pedestrian circulation, building facades on new development facing certain street frontages 5 are required to be setback from the street-facing property line. 6 (A) Building setbacks are required on the following frontages: 7 (i) Mission Street, south side, between 1st and Fremont 8 Streets (minimum 12.5 feet). 9 (B) A setback of up to 10 feet may be required by the Planning 10 Commission pursuant to the procedures of Section 309 on the following streets if the 11 Commission finds that such setback is necessary, desirable and will not result in an 12 undesirable sawtooth condition of building frontages along the sidewalk due to existing 13 intervening building between the subject lot and the nearest street corner: 14 (i) Mission Street, north side between 1st Street and Anthony 15 Street; 16 (ii) 1st Street, west side between Mission and Stevenson Streets; 17 (iii) Howard Street, north side, between 1st and 2nd Streets. 18 (C) Design Requirements. Setbacks provided pursuant to this 19 subsection (3) shall be: 20 (i) Designed and treated as a seamless extension of the adjacent 21 public sidewalk, providing for pedestrian circulation and/or other activities typically expected 22 on a public sidewalk; 23 (ii) Free and clear of all permanent building elements from 24 sidewalk grade to a minimum height of 35 feet above sidewalk grade, except as otherwise 25

1 allowed as obstructions over streets according to Section 136 or as allowed by the Planning

- 2 Department as an exception according to the procedures of Section 309, and
- 3 (iii) Available to the public.

4 (D) The area of setbacks provided pursuant to this subsection (3) shall be 5 counted toward the open space requirements of Section 138. If the subject development does 6 not rely on this area to meet its Section 138 requirements, and the area of the setback is 7 dedicated in fee title to the City for public use or, under exceptional circumstances, dedicated 8 to the City via easement for public use, the value of the setback may be credited as an in-kind 9 improvement toward the satisfaction of the development's fee requirements per Sections 10 424.6 or 424.7.

11

12 (d) (e) Permitted Obstructions. Obstructions above the horizontal plane or planes of 13 the setback required pursuant to Subsections (a), (b), (c) and (d) which will create limited 14 blockage of light and air and which will not be inconsistent with the purpose of the setback 15 may be permitted within the setback area, in accordance with the provisions of Section 309. 16 Such obstructions may include, but are not limited to, open railings, decorative spires and 17 finials, flagpoles and flags, sparse landscaping, unroofed recreation facilities with open 18 fencing, and unenclosed seating areas.

19

20 <u>SEC. 134. REAR YARDS, R, NC, C, SPD, M, MUG, MUO, MUR, UMU, RSD, SLR, SLI AND</u> 21 <u>SSO DISTRICTS</u>.

The rear yard requirements established by this Section 134 shall apply to every building in an R, NC-1, NC-2 District or Individual Neighborhood Commercial District as noted in Subsection (a), except those buildings which contain only single room occupancy (SRO) or live/work units and except in the Bernal Heights Special Use District and Residential Character Districts to

1 the extent these provisions are inconsistent with the requirements set forth in Section 242 of 2 this Code. With the exception of dwellings in the South of Market Mixed Use and Eastern 3 Neighborhoods Mixed Use Districts containing only SRO units, the rear yard requirements of 4 this Section 134 shall also apply to every dwelling in a(n) MUG, MUO, MUR, UMU, SPD, 5 RSD, SLR, SLI, SSO, NC-2, NCT-1, NCT-2, NC-3, NCT-3, Individual Area Neighborhood 6 Commercial Transit District, Individual Neighborhood Commercial District as noted in 7 Subsection (a), C or M District. Rear yards shall not be required in NC-S Districts. These 8 requirements are intended to assure the protection and continuation of established midblock, 9 landscaped open spaces, and maintenance of a scale of development appropriate to each 10 district, consistent with the location of adjacent buildings. 11 (a) Basic Requirements. The basic rear yard requirements shall be as follows for the 12 districts indicated: 13 (1) RH-1(D), RH-1, RH-1(S), RM-3, RM-4, RC-1, RC-2, RC-3, RC-4, NC, C, M, 14 MUG, MUO, MUR, UMU, RED, SPD, RSD, SLR, SLI and SSO Districts. The minimum rear 15 yard depth shall be equal to 25 percent of the total depth of the lot on which the building is 16 situated, but in no case less than 15 feet. For buildings containing only SRO units in the South 17 of Market Mixed Use and Eastern Neighborhoods Mixed Use Districts, the minimum rear yard 18 depth shall be equal to 25 percent of the total depth of the lot on which the building is situated. but the required rear yard of SRO buildings not exceeding a height of 65 feet shall be reduced 19 20 in specific situations as described in Subsection (c) below. 21 (A) RH-1(D), RH-1, RH-1(S), RM-3, RM-4, RC-1, NC-1, NCT-1, Inner 22 Sunset, Outer Clement Street, Haight Street, Sacramento Street, 24th Street-Noe Valley, 23 and West Portal Avenue Districts. Rear yards shall be provided at grade level and at each

succeeding level or story of the building.

1	(B) NC-2, NCT-2, Ocean Avenue, Castro Street, Inner Clement Street,
2	Upper Fillmore Street, North Beach, Union Street, Valencia Street, 24th Street-Mission
3	and Glen Park Districts. Rear yards shall be provided at the second story, and at each
4	succeeding story of the building, and at the first story if it contains a dwelling unit.
5	
6	[Figure omitted; no changes to figure]
7	
8	(C) RC-2, RC-3, RC-4, NC-3, NCT-3, Broadway, Hayes-Gough <u>NCT</u> ,
9	Upper Market Street, <u>Upper Market Street NCT</u> , SoMa <u>NCT</u> , Mission Street <u>NCT</u> , Polk
10	Street, <u>Pacific Avenue</u> , C, M, RED, SPD, RSD, SLR, SLI, SSO, MUR, MUG, MUO, and UMU
11	Districts. Rear yards shall be provided at the lowest story containing a dwelling unit, and at
12	each succeeding level or story of the building. In the Hayes-Gough NCT, lots fronting the east
13	side of Octavia Boulevard between Linden and Market Streets (Central Freeway Parcels L, M,
14	N, R, S, T, U, and V) are not required to provide rear yards at any level of the building,
15	provided that the project fully meets the usable open space requirement for dwelling units per
16	Section 135 of this Code, the exposure requirements of Section 140, and gives adequate
17	architectural consideration to the light and air needs of adjacent buildings given the
18	constraints of the project site.
19	(D) Upper Market NCT and Upper Market NCD. Rear yards shall be
20	provided at the grade level, and at each succeeding story of the building. For buildings in the
21	Upper Market NCT that do not contain residential uses and that do not abut adjacent lots with
22	an existing pattern of rear yards or mid-block open space, the Zoning Administrator may
23	waive or reduce this rear yard requirement pursuant to the procedures of subsection (e).
24	(2) RH-2, RH-3, RTO, RTO-M, RM-1 and RM-2 Districts. The minimum rear
25	yard depth shall be equal to 45 percent of the total depth of the lot on which the building is

1	situated, except to the extent that a reduction in this requirement is permitted by Subsection				
2	(c) below. Rear yards shall be provided at grade level and at each succeeding level or story of				
3	the buil	ding.			
4				[Figure omitted; no changes to figure]
5					
6	<u>SEC. 1</u>	<u>36. OB</u>	STRUC	TIONS	OVER STREETS AND ALLEYS AND IN REQUIRED
7	<u>SETBA</u>	CKS, Y	ARDS	AND U	SABLE OPEN SPACE.
8	Streets			Usable	e
9	and	Set-		Open	
10	Alleys	backs	Yards	Space	
11					
12	x	x			(12) Marquees, awnings and canopies in P, NC, C, M, MUG,
13	Λ	~			MUO, MUR, UMU, RSD, SPD, SLR, SLI, DTR, <u>PDR</u> and SSO
14					
15					districts, and for Limited Commercial Uses in Residential and
16					RTO Districts, as regulated by the Building Code, and as further
17					limited in Section 136.1 and other provisions of this Code;
18					
19					
20	SEC. 139. STANDARDS FOR BIRD-SAFE BUILDINGS.				
21	(a) Purpose . The purpose of this Section is to establish Bird-Safe Standards for new				
22	building construction and replacement facades to reduce bird mortality from circumstances				
23	that are known to pose a high risk to birds and are considered to be "bird hazards." The two				
24	circums	stances	regulat	ed by th	nis Section are 1) location-related hazards, where the siting of a
25	structure creates increased risk to birds and 2) feature-related hazards, which may create				

1 increased risk to birds regardless of where the structure is located. Location-related hazards 2 are created by structures that are near or adjacent to large open spaces and/or water. When 3 structures are located in such an area, the portion of the structure most likely to sustain bird-4 strikes requires facade treatments. Even if a structure is not located near a1ocational 5 *locational* hazard, particular building features also may create a hazard for birds. Structures 6 that create such a feature-related hazard are required to treat all of the feature-related hazard. 7 While these controls do not apply retroactively, the purpose of these controls is to ensure that 8 new construction that is bird-safe and to decrease existing bird-hazards over time.

9

(b) Definitions.

(1) Bird-Safe Glazing Treatment. Bird-Safe Glazing Treatment may include
 fritting, netting, permanent stencils, frosted glass, exterior screens, physical grids placed on
 the exterior of glazing or UV patterns visible to birds. To qualify as Bird-Safe Glazing
 Treatment vertical elements of window patterns should be at least 1/4 inch wide at a
 maximum minimum spacing of 4 inches or horizontal elements at least 1/8 inch wide at a
 maximum spacing of 2 inches.

16 (2) Bird Hazard. Specific circumstances that create a hazard for birds due to 17 either the location of the building or due to specific building features that increase the risk of 18 bird-building collisions as described under (c) below.

(c) Controls. The following Bird-Safe Standards shall apply to: 1) new construction,
2) building additions that create a Bird Hazard, or 3) the replacement of 50% or more of the
glazing on an existing Bird Hazard. Additions to existing buildings subject to this subsection
are required only to treat the new building addition. Bird Hazards consist of: 1) locationrelated hazards and 2) feature-related hazards and the standards specified below shall apply
to structures that present these hazards. These controls shall apply to all structures subject to
this Section regardless of whether the ownership or use is public or private.

(1) Location-Related Standards. These standards apply to buildings located
 inside of open spaces two acres and larger dominated by vegetation, including vegetated
 landscaping, forest, meadows, grassland, or wetlands, or open water (hereinafter an Urban
 Bird Refuge). These standards also shall apply to buildings less than 300 feet from an Urban
 Bird Refuge if such buildings are in an unobstructed line to the refuge. The standards are as
 follows:

7 (A) Facade Requirement. Bird-Safe Glazing Treatment is required 8 such that the Bird Collision Zone, as defined below, facing the Urban Bird Refuge consists of 9 no more than 10% untreated glazing. Building owners are encouraged to concentrate 10 permitted transparent glazing on the ground floor and lobby entrances to enhance visual 11 interest for pedestrians. The Bird Collision Zone shall mean the portion of buildings most likely 12 to sustain bird-strikes from local and migrant birds in search of food and shelter and includes: 13 (i) The building facade beginning at grade and extending 14 upwards for 60 feet, or 15 (ii) Glass facades directly adjacent to landscaped roofs 2 acres 16 or larger and extending upwards 60 feet from the level of the subject roof. 17 (B) **Lighting.** Minimal lighting shall be used. Lighting shall be *shielding* 18 shielded. No uplighting shall be used. No uplighting shall be used. Event searchlights are be 19 prohibited on property subject to these controls. 20 (C) Wind Generation. Wind generators in this area shall comply with 21 the Planning Department's permitting requirements, including any monitoring of wildlife 22 impacts that the Department may require. 23 (2)Feature-Related Standards. Feature-related hazards include free-24 standing glass walls, wind barriers, skywalks, balconies, and greenhouses on rooftops that

25 have unbroken glazed segments 24 square feet and larger in size. Feature-related hazards

can occur throughout the City. Any structure that contains these elements shall treat 100% of
the glazing on Feature-Specific hazards.

3

(3) **Exceptions**. Certain exceptions apply to this Section as set forth below.

4 (A) Certain Exceptions for Location-Related Standards to be
 5 Applied to Residential Buildings Within R-Districts.

6 (i) Limited Glass Facade. Residential buildings within R7 Districts that are less than 45 feet in height and have an exposed facade comprised of less
8 than 50% glass are exempt from new or replacement facade glazing requirements included in
9 Section 139(c)(1) Location-Related Standards.

10 (ii) Substantial Glass Facade. Residential buildings that are
11 less than 45 feet in height but have a facade with surface area composed of more than 50%
12 glass, shall provide glazing treatments as described in Section 139(c)(1)(A) for 95% of all
13 large, unbroken glazed segments that are 24 square feet and larger.

14 (B) General Exceptions for Historic Buildings. Treatment of 15 replacement glass facades for structures designated as City landmarks or within landmark 16 districts pursuant to Article 10 of the Planning Code, or any building Category I-IV or Category 17 V within a Conservation District pursuant to Article 11 of the Planning Code, shall conform to 18 Secretary of Interior Standards for Rehabilitation of Historic Properties. Reversible treatment 19 methods such as netting, glass films, grates, and screens are recommended. Netting or any 20 other method demonstrated to protect historic buildings from pest species that meets the 21 Specifications for Bird-Safe Glazing Treatment stated above also may be used to fulfill the 22 requirement.

(C) General Waivers and Modifications. The Zoning Administrator
 may either waive the requirements contained within Section 139(c)(1) and Section 139(c)(2)

1	or modify such requirements to allow equivalent Bird-Safe Glazing Treatments upon the
2	recommendation of a qualified biologist.
3	
4	SEC. 145.4 REQUIRED GROUND FLOOR COMMERCIAL USES.
5	(a) Purpose: To support active, pedestrian-oriented commercial uses on important
6	commercial streets.
7	(b) Applicability. The requirements of this Section apply to the following street
8	frontages.
9	(1) Folsom Street for the entirety of the Rincon Hill DTR, pursuant to Section
10	827;
11	(2) Folsom Street for the entirety of the Folsom and Main
12	Residential/Commercial Special Use District;
13	(3) Van Ness Avenue, in the Van Ness and Market Downtown Residential
14	Special Use District, from Fell Street to Market Street;
15	(4) South Van Ness Avenue, for the entirety of the Van Ness and Market
16	Downtown Residential Special Use District;
17	(5) Market Street, for the entirety of the Van Ness and Market Downtown
18	Residential Special Use District;
19	(6) 3rd Street, in the UMU districts for parcel frontages wholly contained within
20	100 linear feet north or south of Mariposa Street or 100 linear feet north or south of 20th
21	Street;
22	(7) 4th Street, between Bryant and Townsend in the SLI and MUO Districts;
23	(8) Hayes Street, for the entirety of the Hayes-Gough NCT;
24	(9) Octavia Boulevard, between Fell Street and Hayes Street, in the Hayes-
25	Gough NCT;

1	(10) Market Street, for the entirety of the NCT-3, Upper Market NCD, and Upper
2	Market NCT Districts;
3	(11) Church Street, for the entirety of the NCT-3 and Upper Market NCT
4	Districts;
5	(12) 22nd Street, between 3rd Street and Minnesota Streets within the NCT-2
6	District;
7	(13) Valencia Street, between 15th and 23rd Streets in the Valencia Street NCT
8	District;
9	(14) Mission Street, for the entirety of the Mission Street NCT District;
10	(15) 24th Street, for the entirety of the 24th Street-Mission NCT;
11	(16) 16th Street, between Guerrero and Capp Streets;
12	(17) 22nd Street, between Valencia and Mission Streets;
13	(18) 6th Street for its entirety within the SoMa NCT District;
14	(19) Ocean Avenue, for the entirety of the Ocean Avenue NCT District, except
15	on the north side of Ocean Avenue between Plymouth and Brighton Avenues;
16	(20) Geneva Avenue, between I-280 and Delano Avenue within the NCT-2
17	District;
18	(21) Fillmore Street, in the NC-3 District from Bush Street to McAllister Street;
19	(22) Diamond Street, for the entirety of the Glen Park NCT District;
20	(23) Chenery Street, for the entirety of the Glen Park NCT District;
21	(24) Geneva Avenue, between I-280 and Delano Avenue within the NCT-1 District.
22	
23	SEC. 151.1. SCHEDULE OF PERMITTED OFF-STREET PARKING SPACES IN SPECIFIED
24	DISTRICTS.
25	

1	Table	151.1			
2	OFF-STREET PARKING PERMITTED AS ACCESSORY				
3 4	Use or Activity	Number of Off-Street Car Parking Spaces or Space Devoted to Off- Street Car Parking Permitted			
5 6	Dwelling units in RH-DTR Districts	P up to one car for each two dwelling units; \underline{C} up to one car for each dwelling unit, subject to the criteria and procedures of Section 151.1(e); NP			
7		above one space per unit.			
8 9	Dwelling units in C-3 <u>or</u> and SB-DTR, Districts, except as specified below	P up to one car for each four dwelling units; <u>C</u> up to 0.75 cars for each dwelling unit, subject to the criteria and procedures of Section 151.1(f); NP			
10		above 0.75 cars for each dwelling unit.			
11 12	Dwelling units in C-3 <u>or</u> and SB-DTR, Districts with at least 2 bedrooms and at least 1,000 square feet of occupied	P up to one car for each four dwelling units; \underline{C} up to one car for each dwelling unit, subject to the criteria and			
13	floor area	unit, subject to the criteria and procedures of Section 151.1(f); NP above one car for each dwelling unit.			
14 15 16 17	Dwelling units in C-3 Districts and in the Van Ness and Market Downtown Residential Special Use District	P up to one car for each four dwelling units; C up to .5 cars for each dwelling unit, subject to the criteria and procedures of Section 151.1(f); NP above two cars for each four dwelling units.			
18	Dwelling units and SRO units in SLI, SSO, MUG, MUR, MUO, SPD	P up to one car for each four dwelling units; <u>C</u> up to 0.75 cars for each			
19	Districts, except as specified below	dwelling unit, subject to the criteria and			
20		conditions and procedures of Section 151.1(g); NP above 0.75 cars for each			
21		dwelling unit.			
22	Dwelling units in SLI, SSO, MUG, MUR, MUO, SPD Districts with at least	P up to one car for each four dwelling units; \underline{C} up to one car for each dwelling			
23	2 bedrooms and at least 1,000 square	unit, subject to the criteria and			
24 25	feet of occupied floor area	conditions and procedures of Section 151.1(g); NP above one car for each dwelling unit.			
		-			

1 2	Dwelling units and SRO units in NCT, C-M, RSD, and SLR Districts and the Upper Market Street NCD, except as specified below	P up to one car for each two dwelling units; C up to 0.75 cars for each dwelling unit, subject to the criteria and procedures of Section 151.1(g); NP
3		above 0.75 cars for each dwelling unit.
4	Dwelling units in the Ocean Avenue	P up to one car for each unit; NP
5	NCT Districts and Glen Park NCT District	above.
6	Dwelling units and SRO units in RTO	P up to three cars for each four
7	and RED Districts, except as specified below	dwelling units; C up to one car for each dwelling unit, subject to the criteria and
8		procedures of Section 151.1(g); NP above one car for each dwelling unit.
9	Dwelling units and SRO units in UMU	P up to 0.75 cars for each dwelling
10	Districts, except as specified below	unit; NP above.
11	Dwelling units in UMU District with at least 2 bedrooms and at least 1,000	P up to 1 car for each dwelling unit and subject to the conditions of 151.1(g);
12	square feet of occupied floor area	NP above.
13	Group housing of any kind	P up to one car for each three bedrooms or for each six beds,
14		whichever results in the greater requirement, plus one for the
15		manager's dwelling unit if any. NP above.
16	All non-residential uses in C-3 and C-	Not to exceed 7% of gross floor area of
17	M Districts	such uses. See requirements in Section 204.5.
18	Hotel, inn, or hostel	P up to one for each 16 guest
19 20		bedrooms, plus one for the manager's dwelling unit, if any.
	Motel	P up to one for each guest unit, plus
21 22		one for the manager's dwelling unit, if any.
	Hospital or other inpatient medical	P up to one for each 8 guest beds
23	institution	excluding bassinets or for each 2,400 square feet of gross floor area devoted
24		to sleeping rooms, whichever results in
25		the lesser requirement.

		1
1	Residential care facility	P up to one for each 10 residents.
2	Child care facility	P up to one for each 25 children to be accommodated at any one time.
3	Elementary school	P up to one for each six classrooms.
4	Secondary school	P up to one for each two classrooms.
5	Post-secondary educational institution	P up to one for each two classrooms.
6	Church or other religious institutions	P up to one for each 20 seats.
7 8	Theater or auditorium	P up to one for each eight seats up to 1,000 seats, plus one for each 10 seats in excess of 1,000.
9	Stadium or sports arena	P up to one for each 15 seats.
10	Medical or dental office or outpatient clinic	P up to one for each 300 square feet of occupied floor area.
11	All office uses in C-3, DTR, C-M, SSO,	P up to seven percent of the gross
12 13	SPD, MUG, MUR, and MUO Districts	floor area of such uses and subject to the pricing conditions of Section 155(g); NP above.
14 15	Office uses in M-1, UMU, PDR-1-D, and PDR-1-G Districts, except as specified below	P up to one car per 1,000 square feet of gross floor area and subject to the pricing conditions of Section 155(g); NP above.
16	Office uses in M-1, UMU, PDR-1-D,	P up to one car per 500 square feet of
17	and PDR-1-G Districts where the entire parcel is greater than ¼-mile from	gross floor area; NP above.
18	Market, Mission, 3rd Streets and 4th	
19	Street north of Berry Street	N1
20	Non-residential uses in RTO and RM districts permitted under Section 231.	None permitted.
21	All non-residential uses in NCT, RSD,	For uses in Table 151 that are
22	and SLR districts and the Upper Market NCD, except for retail grocery	described as a ratio of occupied floor area, P up to 1 space per 1,500 square
23	stores with over 20,000 gross square feet as specified below	feet of occupied floor area or the quantity specified in Table 151,
24		whichever is less, and subject to the conditions and criteria of Section
25		151.1(g) NP above.

1	Retail grocery store uses in NCT, RSD, and SLR districts and the Upper	P up 1 space per 500 square feet of occupied floor area, and subject to the
2	Market Street NCD with over 20,000	conditions and criteria of Section
3	square feet of occupied floor area	151.1(g) C up to 1 space per 250 square feet of occupied floor area for
4		that area in excess of 20,000 square feet, subject to the conditions and criteria of Section 151.1(g). NP above.
5		
6	All retail in the Eastern Neighborhoods Mixed Use Districts where any portion	P up to one for each 1,500 square feet of gross floor area.
7	of the parcel is less than 1/4 mile from Market, Mission, 3rd Streets and 4th	
8	Street north of Berry Street, except	
9	grocery stores of over 20,000 gross square feet.	
10	With the exception of Eastern	P up to one for each 200 square feet of
11	Neighborhoods Mixed Use Districts as set forth above, all other restaurant,	occupied floor area. In South of Market Mixed Use Districts, participation in
12	bar, nightclub, pool hall, dance hall, bowling alley or other similar enterprise	transportation programs may be required per Section 151.1(i).
13	With the exception of Eastern	P up to one for each 1,000 square feet
14	Neighborhoods Mixed Use Districts as set forth above, all other retail space	of occupied floor area.
15	devoted to the handling of bulky	
16	merchandise such as motor vehicles, machinery or furniture	
17	With the exception of Eastern Neighborhoods Mixed Use Districts as	P up to one for each 4,000 square feet of occupied floor area.
18	set forth above, all other greenhouse	
19	or plant nursery	
20	With the exception of Eastern Neighborhoods Mixed Use Districts as	P up to one for each 500 square feet of gross floor area up to 20,000 square
21	set forth above, all other retail space	feet, plus one for each 250 square feet of gross floor area in excess of 20,000.
22	Service, repair or wholesale sales	P up to one for each 1,000 square feet
23	space, including personal, home or business service space in South of	of occupied floor area.
24	Market Districts	
25	Mortuary	P up to five.

1	Storage or warehouse space, and space devoted to any use first	P up to one for each 2,000 square feet of occupied floor area.	
2	permitted in an M-2 District		
3 4	Arts activities and spaces except theater or auditorium spaces	P up to one for each 2,000 square feet of occupied floor area. In South of Market Mixed Use Districts,	
5		participation in transportation programs may be required per Section 151.1(i).	
6	Laboratory	P up to one for each 1,500 square feet of occupied floor area.	
7 8	Small Enterprise Workspace Building	P up to one for each 1,500 square feet of occupied floor area.	
9	Integrated PDR	P up to one for each 1,500 square feet of occupied floor area.	
10 11	Other manufacturing and industrial uses	P up to one for each 1,500 square feet of occupied floor area.	
12			
13	(e) In DTR districts, any request for a	ccessory parking in excess of what is permitted	
14	by right shall be reviewed on a case-by-case b	asis by the Planning Commission, subject to	
15	the procedures set forth in Section 309.1 of thi	s Code.	
16	(1) In granting approval for pa	rking accessory to residential uses above that	
17	permitted by right in Table 151.1, the Commiss	sion shall make the following affirmative	
18	findings:		
19	(A) All parking in exces	s of that allowed by right is stored and accessed	
20	by mechanical means, valet, or non-independe	ently accessible method that maximizes space	
21	efficiency and discourages use of vehicles for	commuting or daily errands;	
22	(B) Vehicle movement	on or around the project site associated with the	
23	excess accessory parking does not unduly imp	pact pedestrian spaces or movement, transit	
24	service, bicycle movement, or the overall traffic movement in the district;		
25			

(C) Accommodating excess accessory parking does not degrade the
 overall urban design quality of the project proposal;

- 3 (D) All parking in the project is set back from facades facing streets
 4 and alleys and lined with active uses, and that the project sponsor is not requesting any
 5 exceptions or variances requiring such treatments elsewhere in this Code; and
- 6 (E) Excess accessory parking does not diminish the quality and
 7 viability of existing or planned streetscape enhancements.
- 8 (2) Additionally, in granting approval for such accessory parking above that 9 permitted by right, the Commission may require the property owner to pay the annual 10 membership fee to a certified car-share organization, as defined in Section 166(b)(2), for any
- resident of the project who so requests and who otherwise qualifies for such membership,
- provided that such requirement shall be limited to one membership per dwelling unit, when thefollowing findings are made by the Commission:
- 14 (A) that the project encourages additional private-automobile use,
- 15 thereby creating localized transportation impacts for the neighborhood; and
- (B) that these localized transportation impacts may be lessened for the
 neighborhood by the provision of car-share memberships to residents.
- (f) In C-3 Districts, any request for accessory parking in excess of what is permitted
 by right in Table 151.1, shall be reviewed on a case-by-case basis by the Planning
 Commission, subject to the procedures set forth in Section 309 of this Code.
- (1) In granting approval for parking accessory to residential uses above that
 permitted by right in Table 151.1, the Planning Commission shall make the following
 affirmative findings:
- 24 (A) For projects with 50 units or more, all residential accessory parking
 25 in excess of 0.5 parking spaces for each dwelling unit shall be stored and accessed by

1 mechanical stackers or lifts, valet, or other space-efficient means that allows more space 2 above-ground for housing, maximizes space efficiency and discourages use of vehicles for 3 commuting or daily errands. The Planning Commission may authorize the request for 4 additional parking notwithstanding that the project sponsor cannot fully satisfy this 5 requirement provided that the project sponsor demonstrates hardship or practical infeasibility 6 (such as for retrofit of existing buildings) in the use of space-efficient parking given the 7 configuration of the parking floors within the building and the number of independently 8 accessible spaces above 0.5 spaces per unit is de minimus and subsequent valet operation or 9 other form of parking space management could not significantly increase the capacity of the 10 parking space above the maximums in Table 151.1;

(B) For any project with residential accessory parking in excess of
0.375 parking spaces for each dwelling unit, the project complies with the housing
requirements of Sections 415 through 415.9 of this Code except as follows: the inclusionary
housing requirements that apply to projects seeking conditional use authorization as
designated in Section 415.3(a)(2) shall apply to the project;

16 (C) The findings of *Section 151.1 (d)(2), (d)(3) and (d)(5) Section* 17 <u>151.1(e)(1)(B), (e)(1)(C) and (e)(1)(E)</u> are satisfied;

18 (D) All parking meets the active use and architectural screening 19 requirements in Sections 155(s)(1)(B) and 155(s)(1)(C) and the project sponsor is not 20 requesting any exceptions or variances requiring such treatments elsewhere in this Code. 21 (2)Additionally, in granting approval for such accessory parking above that 22 permitted by right, the Commission may require the property owner to pay the annual 23 membership fee to a certified car-share organization, as defined in Section 166(b)(2), for any 24 resident of the project who so requests and who otherwise qualifies for such membership,

1	provided that such requirement shall be limited to one membership per dwelling unit, when the
2	findings set forth in Section 151.1(e)(2) are made.
3	
4	SEC. 155. GENERAL STANDARDS AS TO LOCATION AND ARRANGEMENT OF
5	OFF-STREET PARKING, FREIGHT LOADING AND SERVICE VEHICLE FACILITIES.
6	
7	(r) Protected Pedestrian-, Cycling-, and Transit-Oriented Street Frontages. In
8	order to preserve the pedestrian character of certain downtown and neighborhood commercial
9	districts and to minimize delays to transit service, garage entries, driveways or other vehicular
10	access to off-street parking or loading (except for the creation of new publicly-accessible
11	streets and alleys) shall be regulated on development lots as follows on the following street
12	frontages:
13	(1) Folsom Street, from Essex Street to the Embarcadero, not permitted except
14	as set forth in Section 827.
15	(2) Not permitted:
16	(A) The entire portion of Market Street from The Embarcadero to Castro
17	Street,
18	(B) Hayes Street from Franklin Street to Laguna Street, Church Street in
19	the NCT-3 and Upper Market NCT Districts,
20	(C) Van Ness Avenue from Hayes Street to Mission Street,
21	(D) Mission Street from The Embarcadero to Annie Street and from 10th
22	Street to Division Street,
23	(E) Octavia Street from Hayes Street to Fell Street,
24	(F) Embarcadero in the DTR Districts,
25	

1		(G) 22nd Street between 3rd Street and Minnesota Streets within the
2	NCT-2 District,	
3		(H) Valencia Street between 15th and 23rd Streets in the Valencia Street
4	NCT District,	
5		(I) Mission Street for the entirety of the Mission Street NCT District,
6		(J) 24th Street for the entirety of the 24th Street-Mission NCT,
7		(K) 16th Street between Guerrero and Capp Streets within the Valencia
8	Street NCT and Mis	ssion Street NCT Districts,
9		(L) 16th Street between Kansas and Mississippi Streets in the UMU and
10	PDR-1-D Districts,	
11		(M) 6th Street for its entirety within the SoMa NCT District,
12		(N) 3rd Street, in the UMU districts for 100 feet north and south of
13	Mariposa and 100	feet north and south of 20th Streets, and 4th Street between Bryant and
14	Townsend in the S	LI and MUO District,
15		(O) Ocean Avenue within the Ocean Avenue NCT District,
16		(P) Geneva Avenue from I-280 to San Jose Avenue within the NCT-2
17	District,	
18		(Q) Columbus Avenue between Washington and North Point Streets,
19		(R) Broadway from the Embarcadero on the east to Polk Street on the
20	west, and	
21		(S) All alleyways in the Chinatown Mixed Use Districts,
22		(T) Diamond Street within the Glen Park NCT District,
23		(U) Chenery Street within the Glen Park NCT District,
24		$(\mathcal{F} \underline{V})$ Natoma Street from 300 feet westerly of 1st Street to 2nd Street,
25		$(\underline{U} \underline{W})$ Ecker Alley in its entirety,

1	$(\Psi \underline{X})$ Shaw Alley in its entirety,
2	$(\underline{W} \underline{Y})$ 2nd Street from Market to Folsom Streets.
3	(3) Not permitted except with a Conditional Use authorization, except that in the
4	C-3-O(SD) District, the Planning Commission may grant such permission as an exception
5	pursuant to Section 309 in lieu of a Conditional Use authorization where the amount of
6	parking proposed does not exceed the amounts permitted as accessory according to Section
7	151.1.
8	(A) The entire portion of California Street, The Embarcadero, Folsom
9	Street, Geary Street, Mission Street, Powell Street and Stockton Street in the C-3 Districts,
10	(B) Grant Avenue from Market Street to Bush Street,
11	(C) Montgomery Street from Market Street to Columbus Avenue,
12	(D) Haight Street from Market Street to Webster Street,
13	(E) Church Street and 16th Street in the RTO District,
14	(F) Duboce Street from Noe Street to Market Street,
15	(G) Duboce Street from Noe Street to Market Street,
16	(H) Octavia Street from Fell Street to Market Street, and
17	(I) 1st, Fremont and Beale Streets from Market to Folsom Street.
18	(4) In C-3, NCT and RTO Districts, no curb cuts accessing off-street parking or
19	loading shall be created or utilized on street frontages identified along any Transit Preferential,
20	Citywide Pedestrian Network or Neighborhood Commercial Streets as designated in the
21	Transportation Element of the General Plan or official City bicycle routes or bicycle lanes,
22	where an alternative frontage is available. For bicycle lanes, the prohibition on curb cuts
23	applies to the side or sides of the street where bicycle lanes are located; for one-way bicycle
24	routes or lanes, the prohibition on curb cuts shall apply to the right side of the street only,
25	unless the officially adopted alignment is along the left side of the street. Where an alternative

frontage is not available, parking or loading access along any Transit Preferential, Citywide
Pedestrian Network or Neighborhood Commercial Streets as designated in the Transportation
Element of the General Plan or official City bicycle lane or bicycle route, may be allowed on
streets not listed in subsection (2) above as an exception in the manner provided in Section
309 for C-3 Districts and in Section 303 for NCT and RTO Districts in cases where it can be
clearly demonstrated that the final design of the parking access minimizes negative impacts to
transit movement and to the safety of pedestrians and bicyclists to the fullest extent feasible.

8 (5) A "development lot" shall mean any lot containing a proposal for new
9 construction, building alterations which would increase the gross square footage of a structure
10 by 20 percent or more, or change of use of more than 50 percent of the gross floor area of a
11 structure containing parking. Pre-existing access to off-street parking and loading on
12 development lots that violates the restrictions of this Section 155(r) may not be maintained.
13

14

SEC. 156. PARKING LOTS.

(a) A "parking lot" is hereby defined as an off-street open area or portion thereof
solely for the parking of passenger automobiles. Such an area or portion shall be considered
a parking lot whether or not on the same lot as another use, whether or not required by this
Code for any structure or use, and whether classified as an accessory, principal or conditional
use.

(b) Where parking lots are specified in Articles 2 or 7 of this Code as a use for which
conditional use approval is required in a certain district, such conditional use approval shall be
required only for such parking lots in such district as are not qualified as accessory uses
under Section 204.5 of this Code. The provisions of this Section 156 shall, however, apply to
all parking lots whether classified as accessory, principal or conditional uses.

(c) In considering any <u>conditional use</u> application for a conditional use for a parking lot
 for a specific use or uses, where the amount of parking provided exceeds the amount
 classified as accessory parking in Section 204.5 of this Code, the Planning Commission shall
 consider the criteria set forth in Section 157.

(d) Any vehicle use area that is less than 25 linear feet adjacent to a public right-ofway or *is a* parking lot for the parking of two or more automobiles which adjoins a lot in any R
District, or which faces a lot in any R District across a street or alley, shall be screened from
view therefrom, except at driveways necessary for ingress and egress, by a solid fence, a
solid wall, or a compact evergreen hedge, not less than four feet in height.

10

(f) All artificial lighting used to illuminate a parking lot for any number of automobiles
in any District shall be so arranged <u>so</u> that all direct rays from such lighting fall entirely within
such parking lot.

14

(k) Street Tree Requirement. All parking lots shall meet the street tree
requirements specified in Section <u>138.1(c)(1)</u>143.

(I) The conditions of approval for the extension an existing parking lot in the C-3-O(SD)
District shall include the following:

(A) (1) a minimum of one parking space for car sharing vehicles meeting all of
 the requirements in Section 166 for every 20 spaces in said lot;

(B) (2) a minimum of two Class 2 bicycle parking spaces for every 50 linear feet
 of frontage in a highly visible area on the property adjacent to a public sidewalk or shall attain
 approval from the appropriate City agencies to install such bicycle parking on a public
 aidewalk on the same block.

24 sidewalk on the same block;

. . .

. . .

25 (C) (3) interior landscaping compliant with the requirements in subsection (j)

above, provided that if a site permit has been approved by the Planning Department for

2 construction of building on the subject lot that would replace the parking lot in less than 2

3 years, the trees may be planted in movable planters and the lot need not provide permeable

- 4 surfaces described in subsection (j).
- 5

6

SEC. 163. TRANSPORTATION MANAGEMENT PROGRAMS AND

TRANSPORTATION BROKERAGE SERVICES IN C-3, EASTERN NEIGHBORHOODS MIXED USE, AND SOUTH OF MARKET MIXED USE DISTRICTS.

9

. . .

(b) Applicability. The requirements of this Section apply to any project meeting one ofthe following conditions:

(1) In the C-3, Eastern Neighborhoods, Mixed Use and South of Market Mixed
Use Districts, projects where the gross square feet of new construction, conversion, or added
floor area for office use equals at least 100,000 square feet;

15 (2) In the C-3-O(SD) District, where new construction, conversion, or added floor

16 area for residential use equals at least 100,000 square feet *equals at least* <u>or</u> 100 dwelling

- 17 units;
- 18 (3) In the C-3-O(SD) District, projects where the gross square feet of new

19 construction or added floor area for any non-residential use equals at least 100,000 square

20 feet; or

(4) In the case of the SSO or MUO District, where the gross square feet of new, conve
rted or added floor area for office use equals at least 25,000 square feet.

23 ...

24 SEC. 171. COMPLIANCE OF USES REQUIRED.

25

1 Except as otherwise provided in this Code, structures and land in any district shall be 2 used only for the purposes listed in this Code as permitted in that district, and in accordance 3 with the regulations established for that district. A Permit of Occupancy shall be issued by the 4 Department of Building Inspection Department of Public Works (Central Permit Bureau) to the 5 effect that the use or proposed use of a structure or land conforms to the provisions of this 6 and related ordinances, prior to the occupancy of any structure erected, enlarged or 7 structurally altered, or where any vacant land is proposed to be occupied or used except for 8 permitted agricultural uses. Such a permit shall also be issued whenever the use of any 9 structure or land is proposed to be changed from a use first permitted in any district to a use 10 that is more widely permitted by the use districts of the City. Upon written request from the 11 owner, such a permit shall also be issued covering any lawful use of a structure or land 12 existing on the effective date of this Code, including nonconforming uses. 13 14 SEC. 176. ENFORCEMENT AGAINST VIOLATIONS. 15 . . . 16 (c) **Penalties.**

17

(1) Administrative Penalties. In the notice requiring the cessation, removal or
correction of any violation of this Code, the Zoning Administrator may assess upon the
responsible party an administrative penalty for each violation in an amount up to \$250.00 for
each day the violation continues unabated. The "responsible party" is the owner(s) of the real
property on which the code violation is located, as listed in the records of the San Francisco
Assessor, and the current leaseholder if different from the current owner(s) of the real
property.

The responsible party may request a Zoning Administrator's hearing in order to show cause why the notice requiring the cessation, removal or correction of the violation and any assessment of administrative penalties is in error and should be rescinded. The Zoning Administrator may designate a member of Department staff to act as the hearing officer in his or her place. The Department shall send a notice of the date, hour, and place of the hearing to the responsible party at the address specified in the request for hearing and to any member of the public who has expressed an interest in the matter.

8

The responsible party may also request that the Zoning Administrator terminate abatement proceedings under Section 176 and refer the matter to the Director for enforcement action under the process set forth in Section 176.1 of this Code. If the Zoning Administrator determines that the enforcement case will proceed under Section 176, that determination shall be made as part of the final written decision and is not appealable separately from the decision on the merits.

15 The responsible party may waive the right to a Zoning Administrator's hearing and proceed 16 directly to an appeal to the Board of Appeals under Section 308.2 of this Code. Administrative 17 penalties shall not accrue during the period of time that the matter is pending before the 18 Zoning Administrator on a request for hearing or before the Board of Appeals on appeal. If the 19 responsible party elects to request a Zoning Administrator's hearing, the request for hearing 20 must be in writing and submitted to the Zoning Administrator prior to expiration of the time for 21 appeal of the Zoning Administrator's determination to the Board of Appeals the expiration date of the 22 *Notice of Violation and Penalty.* If a request for a Zoning Administrator's hearing is timely filed, 23 any appeal to the Board of Appeals shall be from the decision of the Zoning Administrator 24 rendered after the hearing.

1	The Zoning Administrator or the Zoning Administrator's designee, after a full and fair
2	consideration of the evidence and testimony received at the hearing, shall render within thirty
3	days following the conclusion of the hearing a written decision that either rescinds the notice
4	of violation and dismisses the proceedings, upholds the original decision, or modifies the
5	original decision. In rendering a decision, the Zoning Administrator or the Zoning
6	Administrator's designee shall consider:
7	(A) whether the responsible party was properly identified;
8	(B) whether the accrual dates for the administrative penalties are
9	accurate;
10	(C) the amount of documented staff time spent in order to secure
11	abatement of the violation;
12	(D) the nature of the violation;
13	(E) the duration of the violation;
14	(F) efforts made by the responsible party to correct the violation;
15	(G) the impact of the violation upon the community;
16	(H) any instance in which the responsible party has been in violation of
17	the same or similar laws at the same or other locations in the City and County of San
18	Francisco;
19	(I) the responsible party's good faith efforts to comply;
20	(J) whether the violation is easy to correct; and
21	(K) such other factors as the Zoning Administrator or his or her designee
22	may consider relevant.
23	In hearing any appeal of the Zoning Administrator's determination, the Board of Appeals shall
24	consider the above factors. If the Board upholds the Zoning Administrator's decision in whole
25	or in part but reduces the amount of the penalty, it may not reduce the amount of the penalty
	Supervisor Chu

BOARD OF SUPERVISORS

below \$100.00 for each day that the violation exists, excluding the period of time that the
matter has been pending either before the Zoning Administrator on a request for hearing or
before the Board of Appeals on appeal.

The provision of administrative penalties is not intended to be punitive in nature but is
intended to secure compliance with the Planning Code and to compensate the City for its
costs of enforcement.

7 (2) **Civil Penalties.** Any individual, firm, partnership, corporation, company, 8 association, society, group or other person or legal entity that violates any provision of this 9 Code shall be liable for the City's costs of enforcement and a civil penalty, of not less than 10 \$200.00 for each day such violation is committed or permitted to continue, which penalty shall 11 be assessed and recovered in a civil action brought in the name of the people of the City and 12 County of San Francisco by the City Attorney in any court of competent jurisdiction. The City 13 Attorney may seek recovery of any attorneys' fees and costs, including but not limited to 14 expert witness fees, incurred by the City in bringing such civil action. For civil actions to 15 enforce Municipal Code provisions related to general advertising signs, the penalties, 16 attorneys' fees and costs set forth in this Section 176 shall be in addition to those authorized by Section 610 of this Code. 17

(3) Criminal Penalties. Any individual, firm, partnership, corporation, company,
association, society, group or other person or legal entity that violates any provision of this
Code shall be deemed guilty of a misdemeanor and upon conviction thereof shall be fined in
an amount not less than \$200.00 or be imprisoned for a period not exceeding six months or
be both so fined and imprisoned. Each day such violation is committed or permitted to
continue shall constitute a separate offense and shall be punishable as such hereunder.
(4) Planning Code Enforcement Fund. Any fees and penalties collected

25 pursuant to this Section 176 shall be deposited in the Planning Code Enforcement Fund

1 established by Administrative Code Section 10.100-166. The Planning Department, through

2 the Planning Code Enforcement Fund, shall reimburse City departments and agencies,

3 including the City Attorney's Office, for all costs and fees incurred in the enforcement of this

4 Section 176.

5

7

8

6 SEC. 178. CONDITIONAL USES.

. . .

. . .

The following provisions shall apply to conditional uses:

9 (f) Notwithstanding the foregoing provisions of this Section 178, a structure occupied by 10 a permitted conditional use that is damaged or destroyed by fire, or other calamity, or by Act 11 of God, or by the public enemy, may be restored to its former condition and use without the 12 approval of a new conditional use application, provided that such restoration is permitted by 13 the Building Code, and is started within *one year18 months* and diligently pursued to 14 completion. Except as provided in Subsection (g) below, no structure occupied by a permitted 15 conditional use that is voluntarily razed or required by law to be razed by the owner thereof 16 may thereafter be restored except upon approval of a new conditional use application 17 pursuant to the provisions of Article 3 of this Code.

18 (g) None of the provisions of this Section 178 shall be construed to prevent any 19 measures of construction, alteration or demolition necessary to correct the unsafe or 20 dangerous condition of any structure, other feature, or part thereof, where such condition has 21 been declared unsafe or dangerous by the Superintendent of the Bureau of Building 22 Inspection or the Chief of the Bureau of Fire Prevention and Public Safety, and where the 23 proposed measures have been declared necessary, by such official, to correct the said 24 condition; provided, however, that only such work as is absolutely necessary to correct the 25 unsafe or dangerous condition may be performed pursuant to this Section.

SEC. 186. EXEMPTION OF LIMITED COMMERCIAL AND INDUSTRIAL NONCONFORMING USES IN RH, RM, RTO, AND RED DISTRICTS.

4 The purpose of this Section is to provide for the further continuance in RH, RM, RTO, 5 and RED Districts of nonconforming uses of a limited commercial and industrial character, as 6 herein described, which are beneficial to, or can be accommodated within, the residential 7 areas in which they are located. It is hereby found and declared that, despite the general 8 incompatibility of nonconforming uses with the purposes of this Code, and with other nearby 9 uses, these limited commercial uses may be tolerated in residential areas, and tend to provide 10 convenience goods and services on a retail basis to meet the frequent and recurring needs of 11 neighborhood residents within a short distance of their homes or, within the South of Market 12 RED Districts, tend to provide jobs and continuation of small scale service and light industrial 13 activities. These uses tend to be small in scale, to serve primarily a walk-in trade, and cause a 14 minimum of interference with nearby streets and properties. Accordingly, this Section 15 recognizes the public advantages of these uses and establishes conditions for their continued 16 operation.

17 (a) The following nonconforming uses in R Districts shall be exempt from the
18 termination provisions of Section 185, provided such uses comply with all the conditions
19 specified in Subsection (b) below:

(1) Any nonconforming use at any story in an <u>*RTO*</u>, RH or RM District which is
located more than ¼ mile from the nearest Individual Area Neighborhood Commercial District
or Restricted Use Subdistrict described in Article 7 of this Code, and which complies with the
use limitations specified for the first story and below of an NC-1 District, as set forth in
Sections 710.10 through 710.95 of this Code.

25

1		(2) Any	nonconforming use in an RH or RM District which is lo	cated within 1/4			
2	mile from any	e from any Individual Area Neighborhood Commercial District or restricted use subdistrict					
3	and which complies with the most restrictive use limitations specified for the first story and						
4	below of:						
5		(A)) NC-1 District, as set forth in Sections 710.10 throug	h 710.95 of this			
6	Code; and						
7		(B)) Any Individual Area Neighborhood Commercial Dist	rict within 1/4			
8	mile of the us	se, as set t	forth in Sections 714.10 through 729.95 of this Code;				
9		(C) Any Restricted Use Subdistrict within ¼ mile of the	use, as set forth			
10	in Sections 7	81 throug	h 781.7 of this Code.				
11	(3) In the RED Districts, any nonconforming use which is a personal service						
12	use falling within zoning category 816.31; home and business service use falling within zoning						
13	categories 816.42 through 816.47; live/work unit falling within zoning category 816.55;						
14	wholesale sales, storage or light manufacturing uses falling within zoning categories 816.64						
15	through 816.67.						
16							
17	<u>SEC. 201.</u>	CLASSE	ES OF USE DISTRICTS.				
18	In order to carry out the purposes and provisions of this Code, the City is hereby divided						
19	into the following classes of use districts:						
20	Public Use (P) Districts						
21		(Defined in Sec. 234)					
22			Residential (R) Districts				
23			(Defined in Sec. 206)				
24			(Defined in Sec. 200)	_			
25		RH-1(D)	Residential, House Districts, One-Family				

1		(Detached Dwellings) (Defined in Sec. 206.1)
2	RH-1	Residential, House Districts, One-Family (<i>Defined</i>
3		in Sec. 206.1)
4		
5	RH-1(S)	Residential, House Districts, One-Family with
6		Minor Second Unit (Defined in Sec. 206.1)
7	RH-2	Residential, House Districts, Two-Family (Defined
8		<u>in Sec. 206.1)</u>
9	RH-3	Residential, House Districts, Three-Family
10		(Defined in Sec. 206.1)
11		<u>[] [] [] [] [] [] [] [] [] [] [] [] [] [</u>
12	RM-1	Residential, Mixed Districts, Low Density (Defined
13		<u>in Sec. 206.2)</u>
14	RM-2	Residential, Mixed Districts, Moderate Density
15		(Defined in Sec. 206.2)
16	RM-3	Residential, Mixed Districts, Medium Density
17		(Defined in Sec. 206.3)
18		
19	RM-4	Residential, Mixed Districts, High Density
20		(Defined in Sec. 206.3)
21	<u>RTO</u>	Residential, Transit-Oriented Neighborhood
22		(Defined in Sec. 206.4)
23	RTO-M	Residential, Transit-Oriented – Mission
24		Defined in Sec. 206.5)
25		

1	Residentia	al-Commercial Districts (Defined in Sec. 206.3)		
2	RC-1	Residential-Commercial Combined Districts.		
3	KC I	Low Density		
4				
5	RC-2	Residential-Commercial Combined Districts,		
6		Moderate Density		
7	RC-3	Residential-Commercial Combined Districts,		
8		Medium Density (Defined in Sec. 206.3)		
9	RC-4	Residential-Commercial Combined Districts,		
0		High Density (<i>Defined in Sec. 206.4</i>)		
1				
2	N	Neighborhood Commercial Districts		
3	(Also see Article 7)			
4	General A <i>rea <u>Neighborhood Commercial</u> Districts</i>			
5		<u>(Defined in Sec. 702.1)</u>		
6	NC-1	Neighborhood Commercial Cluster District		
7		(Defined in Sec. 710.1)		
3	NC-2	Small-Scale Neighborhood Commercial District		
9		(Defined in Sec. 711.1)		
)				
1	NC-3	Moderate-Scale Neighborhood Commercial		
2		District <u>(Defined in Sec. 712.1)</u>		
3	NC-S	Neighborhood Commercial Shopping Center		
24		District <u>(Defined in Sec. 713.1)</u>		
25				

	1
1	Individual Area Named Neighborhood Commercial Districts (Defined
2	<u>in Sec. 702.1)</u>
3	Broadway Neighborhood Commercial District (Defined in Sec.
4	714.1)
5	
6	Castro Street Neighborhood Commercial District (Defined in Sec.
7	<u>715.1)</u>
8	Inner Clement Street Neighborhood Commercial District (Defined
9	<u>in Sec. 716.1)</u>
10	Outer Clement Street Neighborhood Commercial District (Defined
11	<u>in Sec. 717.1)</u>
12	
13	Upper Fillmore Street Neighborhood Commercial District (Defined
14	<u>in Sec. 718.1)</u>
15	Haight Street Neighborhood Commercial District (Defined in Sec.
16	<u>719.1)</u>
17	Inner Sunset Neighborhood Commercial District (Defined in Sec.
18	730.1)
19	
20	Upper Market Street Neighborhood Commercial District (Defined in
21	<u>Sec. 721.1)</u>
22	North Beach Neighborhood Commercial District (Defined in Sec.
23	<u>722.1)</u>
24	Pacific Avenue Neighborhood Commercial District (<i>Defined in Sec.</i>
25	

1	<u>732.1)</u>		
2	Polk Street Neighborhood Commercial District (Defined in Sec.		
3	723.1)		
4	<u>/23.1)</u>		
5	Sacramento Stre	eet Neighborhood Commercial District (Defined in	
6	<u>Sec. 724.1)</u>		
7	Union Street Nei	ighborhood Commercial District (Defined in	
8	<u>Sec.725.1</u>)		
9	24th Street-Noe	Valley Neighborhood Commercial District (Defined	
10	24th Street-Noe Valley Neighborhood Commercial District (<i>Defined</i> <i>in Sec.</i> 728.1)		
11	<u>in Sec. 728.1)</u>		
12	West Portal Avenue Neighborhood Commercial District (Defined in		
13	<u>Sec. 729.1)</u>		
14	Noriega Street Neighborhood Commercial District (Defined in Sec.		
15	<u>739.1)</u>		
16	Irving Street Neighborhood Commercial District (Defined in Sec. 740.1)		
17	Tangual Street Noighborhood Commercial District (Defined in Sec		
18	Taraval Street Neighborhood Commercial District (Defined in Sec.		
19	<u>741.1)</u>		
20	Judah Street Neighborhood Commercial District (Defined in Sec. 742.1)		
21	Neighbor	hood Commercial Transit Districts (NCT)	
22	(Defined in Sec. 702.1)		
23			
24	NCT-1	Neighborhood Commercial Transit Cluster	
25		District (<i>Defined in Sec. 733A.1</i>)	

1	NCT-2	Small-Scale Neighborhood Commercial Transit		
2		District (<i>Defined in Sec. 734.1</i>)		
3	NCT-3	Moderate Scale Neighborhood Commercial		
4		Transit District (<i>Defined in Sec. 731.1</i>)		
5				
6	Individual	Area <u>Named Neighborhood Commercial Transit</u>		
7		(NCT) Districts (<i>Defined in Sec. 702.1</i>)		
8	Hayes-Goug	h NCT <u>(Defined in Sec. 720.1)</u>		
9	Upper Marke	et Street NCT <u>(Defined in Sec. 733.1)</u>		
10				
11	Valencia Stre	Valencia Street NCT(<i>Defined in Sec. 726.1</i>)		
12	24th Street -	24th Street - Mission NCT(<i>Defined in Sec. 727.1</i>)		
13	Mission Stree	Mission Street NCT (<i>Defined in Sec. 736.1</i>)		
14 15	SoMa NCT <u>(/</u>	SoMa NCT <u>(Defined in Sec. 735.1)</u>		
16	Ocean Aven	Ocean Avenue NCT <u>(Defined in Sec. 737.1)</u>		
17	Glen Park N	Glen Park NCT(Defined in Sec. 738.1)		
18				
19	Neigh	Neighborhood Commercial Special Use Districts		
20		(Defined in Sec. 702.2)		
21	Lakeshore P	laza Special Use District (<i>Defined in Sec. 780.1)</i>		
22	Bayshore-He	ester Special Use District (<i>Defined in Sec. 780.2)</i>		
23	North Reach	North Beach Special Use District (Defined in Sec. 780.3)		
24				

1	Taraval Street Restaurant Subdistrict (Defined in Sec. 726)
2	Mission-Harrison Special Use District (Defined in Sec. 780.4)
3	<u>Elinea in Sec. 760.77</u>
4	Irving Street Restaurant Subdistrict (Defined in Sec. 781.2)
5	Geary Boulevard Formula Retail Pet Supply Store and Formula Retail
6	<i><u>Eating and Drinking</u> Fast Food</i> Subdistrict (<i>Defined in Sec. 781.4</i>)
7	Mission Street Formula Retail Restaurant Subdistrict (Defined in
8	<u>Sec. 781.5)</u>
9	North Beach Financial Service, Limited Financial Service, and
10 11	Business or Professional Service Subdistrict (<i>Defined in Sec. 781.6</i>)
12	Chestnut Street Financial Subdistrict (Defined in Sec. 781.7)
12	
13	Neighborhood Commercial Restricted Use Districts and
13 14	
	Subdistricts
14	
14 15	Subdistricts
14 15 16	<u>Subdistricts</u> (Defined in Sec. 781)
14 15 16 17	<u>Subdistricts</u> (Defined in Sec. 781) Irving Street Restaurant and Fast-Food Subdistrict (Defined in Sec.
14 15 16 17 18	<u>Subdistricts</u> (Defined in Sec. 781) Irving Street Restaurant and Fast-Food Subdistrict (Defined in Sec. 781.2) Mission Alcoholic Beverage Special Use District (Defined in Sec. 781.8
14 15 16 17 18 19	<u>Subdistricts</u> (Defined in Sec. 781) Irving Street Restaurant and Fast-Food Subdistrict (Defined in Sec. 781.2)
14 15 16 17 18 19 20	<u>Subdistricts</u> (Defined in Sec. 781) Irving Street Restaurant and Fast-Food Subdistrict (Defined in Sec. 781.2) Mission Alcoholic Beverage Special Use District (Defined in Sec. 781.8
14 15 16 17 18 19 20 21	<u>Subdistricts</u> (Defined in Sec. 781) Irving Street Restaurant and Fast-Food Subdistrict (Defined in Sec. 781.2) Mission Alcoholic Beverage Special Use District (Defined in Sec. 781.8 Haight Street Alcohol Special Use District (Defined in Sec. 781.9)
14 15 16 17 18 19 20 21 21	Subdistricts (Defined in Sec. 781) Irving Street Restaurant and Fast-Food Subdistrict (Defined in Sec. 781.2) Mission Alcoholic Beverage Special Use District (Defined in Sec. 781.8) Haight Street Alcohol Special Use District (Defined in Sec. 781.9) Third Street Alcohol Restricted Use District (Defined in Sec. 782)

1	Divisadero Street Alcohol Restricted Use District (Defined in Sec.			
2	<u>783)</u>			
3	Lower Haight Street Alcohol Restricted Use District (Defined in			
4	<u>Sec. 784)</u>			
5				
6	Excelsior Alcoh	ol Restricted Use District (<i>Defined in Sec. 785)</i>		
7	Lower Haight Street Tobacco Paraphernalia Restricted Use			
8	District (<i>Defined in Sec. 786</i>)			
9	Fringe Financial	I Service Restricted Use District (Defined in Sec.		
10	249.35)			
11	<u>249.53)</u>			
12	Commercial Districts			
13		(Defined in Sec. 210)		
14	C-1	Neighborhood Shopping Districts		
15	C-2	Community Business Districts (Defined in Sec.		
16		210.2)		
17				
18	C-M	Heavy Commercial Districts (Defined in Sec.		
19		<u>210.4)</u>		
20	C-3-O	Downtown Office District (Defined in Sec. 210.3)		
21	C-3-R	Downtown Retail District (Defined in Sec. 210.3)		
22	C 2 C	Downtown Conorol Commercial District (D. (* 1		
23	C-3-G	Downtown General Commercial District (<i>Defined</i>		
24		<u>in Sec. 210.3)</u>		

1	C-3-S	Downtown Support District (Defined in Sec. 210.3)		
2	Industrial Districts			
3				
4		(Defined in Sec. 210 and Sec 802.4)		
5	M-1	Light Industrial Districts (Defined in Sec. 210.5)		
6	M-2	Heavy Industrial Districts (Defined in Sec. 210.6)		
7	Product	tion Distribution Repair (PDR) Districts Category (Defined in Sec. 210.7)		
8		(Defined in Sec. 210.7)		
9	PDR-1-B	Production Distribution and Repair - Light		
10		Industrial Buffer (Defined in Sec. 210.8)		
11	PDR-1-D	Production Distribution and Repair - Design		
12		(Defined in Sec. 210.9)		
13	PDR-1-G	Production Distribution and Repair – General		
14		(Defined in Sec. 210.10)		
15		[Defined in Sec. 210.10]		
16	PDR-2	Core Production Distribution and Repair -		
17		Bayview (Defined in Sec. 210.11)		
18		Chinatown Mixed Use Districts		
19		(Also see <u>Article 8 Sec. 802.3)</u>		
20	ССВ	Chinatown Community Business District (Defined		
21				
22		<u>in Sec. 810.1)</u>		
23	CR/NC	Chinatown Residential/Neighborhood		
24		Commercial District (Defined in Sec. 812.1)		

1	CVR	Chinatown Visitor Retail District (Defined in Sec.
2		<u>811.1)</u>
3	Sou	th of Market Use Mixed Use Districts
4		
5		(Also see Article 8 Sec. 802.5)
6	RED	Residential Enclave Districts (Defined in Sec. 813)
7	RSD	Residential Service District (Defined in Sec. 815)
8	SLR	Service/Light Industrial/Residential District
9		-
10	ļ	(Defined in Sec. 816)
11	SLI	Service/Light Industrial District (Defined in Sec.
12		<u>817)</u>
13	SSO	Service/Secondary Office District (Defined in Sec.
14		<u>818)</u>
15	Easta	
	EdSIE	rn Neighborhoods Mixed Use Districts
16	Easte	rn Neighborhoods Mixed Use Districts
16 17		rn Neighborhoods Mixed Use Districts (Also see <i>Article 8 Sec. 802.4</i>)
-	SPD	-
17		(Also see Article 8 Sec. 802.4)
17 18	SPD MUG	(Also see <i>Article 8 Sec. 802.4</i>) South Park District (<i>Defined in Sec. 814</i>) Mixed Use - General (<i>Defined in Sec. 840</i>)
17 18 19	SPD	(Also see Article 8 Sec. 802.4) South Park District (Defined in Sec. 814)
17 18 19 20	SPD MUG	(Also see <i>Article 8 Sec. 802.4</i>) South Park District (<i>Defined in Sec. 814</i>) Mixed Use - General (<i>Defined in Sec. 840</i>)
17 18 19 20 21	SPD MUG MUO	(Also see <i>Article 8 Sec. 802.4</i>) South Park District (<i>Defined in Sec. 814</i>) Mixed Use - General (<i>Defined in Sec. 840</i>) Mixed Use - Office(<i>Defined in Sec. 842</i>)
17 18 19 20 21 22	SPD MUG MUO MUR	(Also see Article 8 Sec. 802.4) South Park District (Defined in Sec. 814) Mixed Use - General (Defined in Sec. 840) Mixed Use - Office(Defined in Sec. 842) Mixed Use - Residential (Defined in Sec. 841)

	·			
1		(Also see Article 8 Sec. 802.6)		
2	RH-DTR	Rincon Hill Downtown Residential (Defined in Sec		
3		<u>827)</u>		
4				
5	SB-DTR	South Beach Downtown Residential (Defined in		
6		<u>Sec 829)</u>		
7	TB-DTR	Transbay Downtown Residential District(Defined		
8		<u>in Sec 828)</u>		
9		Mission Bay Districts		
10		(Also see Article 9 Sec. 902)		
11		(7.100 000 Millett) <u>.500.702</u>)		
12	MB-R-1	Mission Bay Lower Density Residential District		
13		(Defined in Sec 906)		
14	MB-R-2	Mission Bay Moderate Density Residential		
15		District (<i>Defined in Sec 907</i>)		
16	MB-R-3	Mission Bay High Density Residential District		
17		(Defined in Sec 908)		
18				
19	MB-NC-2	Mission Bay Small Scale Neighborhood		
20		Commercial District (<i>Defined in Sec 909</i>)		
21	MB-NC-3	Mission Bay Moderate Scale Neighborhood		
22		Commercial District (Defined in Sec 910)		
23	MB-NC-S	Mission Bay Neighborhood Commercial		
24		Shopping Center District (<i>Defined in Sec 911</i>)		
25		11 9 <u> </u>		

1	MB-O	Mission Bay Office District (Defined in Sec 912)		
2	MB-CI	Mission Bay Commercial-Industrial District		
3		(Defined in Sec 913)		
4		(Defined in Sec 915)		
5	MB-H	Mission Bay Hotel District (Defined in Sec 914)		
6	MB-CF	Mission Bay Community Facilities District		
7		(Defined in Sec 915)		
8	MB-OS	Mission Bay Open Space District (Defined in Sec		
9		<u>916)</u>		
10				
11		Parkmerced Districts		
12		(Also see Section 249.64)		
13	PM-R	Parkmerced Residential District (Defined in Sec		
14		<u>249.64(b)(2)(i))</u>		
15	PM-MU1	Parkmerced Mixed Use - Social Heart		
16		District(<i>Defined in Sec</i> 249.64(b)(2)(ii))		
17				
18	PM-MU2	Parkmerced Mixed Use - Neighborhood		
19		Commons(<i>Defined in Sec 249.64(b)(2)(iii))</i>		
20	PM-S	Parkmerced School District (Defined in Sec		
21		<u>249.64(b)(2)(iv))</u>		
22	PM-CF	Parkmerced Community/Fitness District(Defined		
23		in Sec 249.64(b)(2)(v))		
24				
25	PM-OS	Parkmerced Open Space District(<i>Defined in Sec</i>		

1		<u>249.64(b)(2)(vi))</u>
2	Troas	ure Island and Yerba Buena Island Districts
3	neas	
4		(Also see Section 249.52)
5	TI-R	Treasure Island-Residential (Defined in Sec
6		<u>249.52)</u>
7	TI-MU	Treasure Island-Mixed Use (Defined in Sec 249.52)
8	TI-OS	Treasure Island-Open Space (<i>Defined in Sec</i>
9		249.52)
10		
11	TI-PCI	Treasure Island-Public/Civic/Institutional (<u>Defined</u>
12		<u>in Sec 249.52)</u>
13	YBI-R	Yerba Buena Island-Residential (Defined in Sec
14		<u>249.52)</u>
15	YBI-MU	Yerba Buena Island-Mixed Use (Defined in Sec
16		<u>249.52)</u>
17		<u>249.32)</u>
18	YBI-OS	Yerba Buena Island-Open Space (Defined in Sec
19		<u>249.52)</u>
20	YBI-PCI	Yerba Buena Island-Public/Civic/Institutional
21		(Defined in Sec 249.52)
22	L	•

²³ SEC. 206.3. RC (RESIDENTIAL-COMMERCIAL) DISTRICTS.

²⁴ These districts are intended to recognize, protect, conserve and enhance areas characterized

25

1 by structures combining residential uses with neighborhood-serving commercial uses. The

2 predominant residential uses are preserved, while provision is made for supporting

3 commercial uses, usually in or below the ground story, which meet the frequent needs of

4 nearby residents without generating excessive vehicular traffic. The RC Districts are

5 composed of *two four* separate districts, as follows:

6 *RC-1 Districts: Low Density. These districts are no longer in use.*

7 **RC-2 Districts: Moderate Density.** These districts are no longer in use.

8 RC-3 Districts: Medium Density. These districts provide for a mixture of medium-density
9 dwellings similar to those in RM-3 Districts, with supporting commercial uses. Open spaces
10 are required for dwellings in the same manner as in RM-3 Districts, except that rear yards
11 need not be at ground level and front setback areas are not required.

RC-4 Districts: High Density. These districts provide for a mixture of high-density dwellings similar to those in RM-4 Districts with supporting commercial uses. Open spaces are required for dwellings in the same manner as in RM-4 Districts, except that rear yards need not be at ground level and front setback areas are not required. The high-density and mixed-use nature of these districts is recognized by certain reductions in off-street parking requirements.

17

18 SEC. 207.6. REQUIRED MINIMUM DWELLING UNIT MIX IN RTO, NCT, DTR, AND 19 EASTERN NEIGHBORHOODS MIXED USE DISTRICTS.

(a) Purpose. In order to foster flexible and creative infill development while
 maintaining the character of the district, dwelling unit density is not controlled by lot area in
 RTO, NCT, and Eastern Neighborhoods Mixed Use Districts but rather by the physical
 constraints of this Code (such as height, bulk, setbacks, open space, and dwelling unit
 exposure). However, to ensure an adequate supply of family-sized units in existing and new

housing stock, new residential construction must include a minimum percentage of units of at
least 2 bedrooms.

3 (b) Applicability.

4

4

(1) This Section shall apply in the RTO, NCT, DTR and Eastern

5

Neighborhoods Mixed Use Districts.

6 (2) This Section shall apply to all applications for building permits and/or
7 Planning Commission entitlements which propose the creation of five or more dwelling units.
8 (3) This Section does not apply to buildings for which 100 percent of the
9 residential uses are: group housing, dwelling units which are provided at below market rates

10 pursuant to Section $\frac{326.3(h)(2)(B)}{406(b)(1)}$ of this Code, Single Room Occupancy Units,

student housing (as defined in Sec. 315.1.38) 102.36), or housing specifically and permanently
designated for seniors or persons with physical disabilities.

13 (c) Controls.

14 (1) For the RTO, *Haves-Gough <u>Hayes-Gough</u> NCT*, Upper Market Street NCT,
15 and NCT-3 districts, no less than 40 percent of the total number of dwelling units on site shall
16 contain at least two bedrooms. Any fraction resulting from this calculation shall be rounded to
17 the nearest whole number of dwelling units. While existing dwelling units in buildings which do
18 not comply with this Subsection need not be expanded to meet this requirement, all new
19 dwelling units shall provide at least two bedrooms when less than 40 percent of the total
20 number of dwelling units contain less than two bedrooms.

(2) For all other RTO and NCT districts, as well as DTR and Eastern
 Neighborhoods Mixed Use Districts, one of the following two must apply;

(A) no less than 40 percent of the total number of proposed dwelling
units shall contain at least two bedrooms. Any fraction resulting from this calculation shall be
rounded to the nearest whole number of dwelling units. or

2 units shall contain at least three bedrooms. Any fraction resulting from this calculation shall be 3 rounded to the nearest whole number of dwelling units. 4 (d) Modifications. In NCT and RTO Districts, these requirements may be waived or modified 5 (1)6 with Conditional Use Authorization. In addition to those conditions set forth in Section 303, the 7 Planning Commission shall consider the following criteria: 8 (A) The project demonstrates a need or mission to serve unique 9 populations, or 10 (B) The project site or existing building(s), if any, feature physical 11 constraints that make it unreasonable to fulfill these requirements. 12 (2)In Eastern Neighborhoods Mixed Use Districts, these requirements may 13 be waived in return for provision of family-sized affordable units, pursuant to Section 319.4(b). 14 To receive this waiver, 100 percent of the total number of inclusionary units required under 15 Section 315.4 or Section 319.4 shall contain at least two bedrooms. Also in Eastern

no less than 30 percent of the total number of proposed dwelling

16 Neighborhoods Mixed Use Districts, these requirements may be waived or modified through

17 the Variance process set forth in Section 305, or in the case of projects subject to Section

18 329, through the procedures of that section.

(B)

19 (3) In DTR Districts, these requirements may be modified per the procedures20 of Section 309.1.

21

23

1

22 SEC. 209.8. COMMERCIAL ESTABLISHMENTS IN R DISTRICTS.

20														
24	RH	RH	RH	RH	RH	RM	RM	RM	RM	RT	RTO	RC	RC	
27	-1	-1	-1	-2	-3	-1	-2	-3	-4	0	-M	-3	-4	
25	(D)		(S)											

1								SEC. 209.8.
2								COMMERCIAL ESTABLISHMENTS
3						Ρ	Ρ	(a) Except for
4								
5								massage
6								establishments as
7								noted in Section
8								218.1, retail,
9								personal service or
10								other commercial
11								establishment is
12								permitted as a
13								principle <u>principal</u>
14								use on the ground
15								floor or below of a
16								building if permitted
17								as a principal use on
18								the ground floor in
19								an NC-3 District,
20								unless otherwise
21								specified in this
22								Code.
23								
24								
25								(i) Walk-up Facility,

								1					1	1
1												Р	Ρ	as defined in Section
2														790.140 of this
3														Code, is permitted
4														as a <i>principle</i>
5														<i>principal</i> use on the
6														ground floor if
7														recessed 3 feet;
8														requires a
9														conditional use if not
10														recessed.
11												Ρ	Ρ	(j) Outdoor Activity
12														Area, as defined in
13														Section 790.70 of
14														this Code, if in front;
15														requires a
16														conditional use if
17														elsewhere.
18														
19	SEC	212		οιτιο	ΝΔΙ	RFQI	JIRFN		S FOF		S IN C	FRT		AND M DISTRICTS.
20														tions 215 through
21				•										tion 212.
22	221							•						
23		(a)						•						bermitted uses, and all
24		•		•		0.1		Ū	•			ssory	there	eto, shall be
25	cond	luctec	l withi	n enc	losed	l build	ings,	with th	ne exc	ceptior	ns of:			
	Super	visor Cl	าน											

1	(1)	Those uses indicated by an asterisk (*) in the column for the district;
2	(2)	Accessory off-street parking and loading areas where permitted;
3	(3)	Accessory outdoor dining areas where permitted;
4	(4)	Accessory recreation areas where permitted; and,
5	(5)	Mobile Food Facilities as defined in Section- <u>102.31-102.34</u> .
6	(b) Drive	-in uses. In C-1, and C-3 Districts, no permitted use shall include an
7	establishment of th	ne "drive-in" type, serving customers waiting in parked motor vehicles, with
8	the exception of a	utomobile service stations and automobile washes where permitted.
9	(c) Requ	ired ground-floor commercial frontage in the C-3 Districts.
10	(1)	Purpose. The purpose of this section is to assure continuity of retail and
11	consumer service	uses in the C-3-R <i>district District</i> , and in other important commercial streets
12	in C-3 Districts.	
13	(2)	Applicability.
14		(A) In the C-3-R District, along any block frontage that is entirely within
15	such district or par	tly in such district and partly in the C-3-O District, where such block
16	frontage faces a s	treet 40 feet or more in width;
17		(B) On building frontages facing Destination Alleyways, as defined in
18	the Downtown Stre	eetscape Plan;
19		(C) Along any street frontage facing Market Street in all C-3 Districts
20	except the Van Ne	ess and Market Downtown Residential Special Use District.
21	(3)	Controls.
22		(c)(1) (A) Ground story. Permitted uses listed in Sections 218 and 227
23	221 shall be locate	d facing such street in the ground story of any building. At least 1/2 the total
24	width of any new o	or reconstructed building, parallel to and facing such street, shall be devoted
25	at the ground story	to entrances, show windows or other displays of such uses.

(c)(2) (B) All levels. All other permitted uses shall be located either on
 stories above or below the ground story or at a distance of not less than 20 feet behind *the front of the building each street frontage* at the ground story. No more than 1/3 the width of any
 lot, parallel to and facing such street, shall be devoted to entrances to such other permitted
 uses.

6

7

. . .

SEC. 218. RETAIL SALES AND PERSONAL SERVICES.

8	С	C-	C-	C-	C-	C-	C-	M-	M-	PDR-1-G	PDR-1-D	PDR	PDR	
9	-1	2	3-	3-	3-	3-	М	1	2			-1-B	-2	
10			0	R	G	s								
11														SEC. 218.
12														RETAIL
13														SALES AND
14														PERSONAL
15														SERVICES.
16														SERVICES.
17														The uses
18														specified in
19														this Section
20														shall not
21														include any
22														use first
23														specifically
24														listed in a
25														subsequent

1														
														Section of
2														this Code.
3	₽	₽	₽	₽	₽	₽	₽	₽	₽	NA	NA	NA	NA	(a) R etail
4		A	A	A	A	A	A	A	A					business or
5														personal
6														service
7														establishment,
8														of a type
9														which
10														supplies new
11														commodities
12														or offers
13														personal
14														services
15 16														primarily to
														residents in
17														the immediate
18														vicinity.
19		Р	Р	Р	Р	Р	Р	Р	Р	Р	Р	Р	Р	(<u>a</u> Æ)
20			1	•	1	1	1	1		' under 2,500	' under 5,000	' unde	unde	Retail
21														
22										gsf per lot; C	gsf per lot; C	r	r	business or
23										above for	above for	2,50	2,50	personal
24										Grocery	Grocery	0 gsf	0 gsf	service
25										stores, as	stores, as		per	establishme

1	 							
1					defined in	defined in	lot*#	nt not limited
2					Section	Section		to sales or
3					790.102(a)	790.102(a)		services
4					and Health	and Health		primarily for
5					club, fitness,	club, fitness,		residents in
6					gymnasium,	gymnasium,		the immediate
7					or exercise	or exercise		vicinity, and
8					facility when	facility when		not restricted
9					including	including		to sale of new
10					equipment	equipment		commodities.
11					and space for	and space for		
12					weight-lifting	weight-lifting		
13					and	and		
14					cardiovascul	cardiovascul		
15					ar activities.	ar activities		
16								*Subject to
17								the
18								limitations of
19								Section
20								121.8.
21								
22								

20

24

25

SEC. 218.1. MASSAGE ESTABLISHMENTS.

2	(a) Definition. Massage establishments are defined by Section 1900 of the San Francisco
3	Health Code. Any massage establishment shall have first obtained a permit from the Department of
4	Public Health pursuant to Section 1908 of the San Francisco Health Code.
5	(b) Controls. Massage establishments shall generally be subject to Conditional Use
6	authorization. Certain exceptions to the Conditional Use for accessory use massage are described in
7	subsection (c) below. When considering an application for a conditional use permit pursuant to this
8	subsection, the Planning Commission shall consider, in addition to the criteria listed in Section 303(c),
9	the additional criteria described in Section 303(o).
10	(c) Exceptions. Certain exceptions would allow a massage use to be "permitted" without a
11	Conditional Use authorization including:
12	(1) Certain Accessory Use Massage, provided that the massage use is accessory to a
13 14	principal use and the massage use is accessed by the principal use; and
15	(A) the principal use is a dwelling unit and the massage use conforms to the
16	requirements of Section 204.1, for accessory uses for dwelling units in R or NC districts; or
17	(B) the principal use is a tourist hotel, as defined in Section 790.46 of this
18	Code, that contains 100 or more rooms,
19	(C) the principal use is a large institution as defined in Section 790.50 of this
20	<u>Code, or</u>
21	(D) the principal use is a hospital or medical center, as defined in Section 790.44
22	of this Code.
23	
24	(2) Chair Massage. The only massage service provided is chair massage, such service
25	is visible to the public, and customers are fully-clothed at all times.

1			<u>(3)</u>	Califo	rnia Si	tate Ce	rtifica	tion.	A <u>State</u>	e certifie	d massa	<u>ge establishment, as defined</u>			
2															
3	<u>California Business and Professions Code Section 4612(b)(1), and where the sole proprietor is</u> <u>certified pursuant to the California Business and Professions Code Section 4600 et seq., or one that</u>														
4															
5	employs or uses only persons certified by the state's Massage Therapy Organization, pursuant to the														
6	California Business and Professions Code Section 4600 et seq., shall be regulated as a "Medical														
7	Service" use as defined by Section 790.114 or 890.114 provided that the massage establishment has														
8	first obtained a permit from the Department of Public Health pursuant to Section 1908 of the San														
9	<u>Franc</u>	cisco H	lealth	<u>Code.</u>											
10	<u>Francisco Health Code.</u> (d) Enforcement. Any massage establishment or exempted massage use found to be operating,														
11	(d) Enforcement . Any massage establishment or exempted massage use found to be operating, conducted or maintained contrary to the provisions of this Code shall be found to be operating in														
12	conducted or maintained contrary to the provisions of this Code shall be found to be operating in violation of the Code and will be subject to enforcement as provided in Section 176. No application or														
13	violation of the Code and will be subject to enforcement as provided in Section 176. No application or building permit to establish a massage establishment or exempted massage use will be accepted within														
14										-		rovisions of this Code.			
15	<u>ence</u>)	<u></u>	<u></u>	<u>, , , , , , , , , , , , , , , , , , , </u>	<u>prop</u> c	<u>, , ,</u>	<u> </u>	<u>p e : e</u>	<u></u>		<u>oj inte p</u>	<u>, , , , , , , , , , , , , , , , , , , </u>			
16			1					1	r			· · · · · · · · · · · · · · · · · · ·			
17	C-1	C-2	C-3- O	C-3- R	C-3- G	C-3- S	C-M	M-1	M-2	PDR- 1	PDR- 2				
18												SEC. 218.1.			
19												MASSAGE			
20												ESTABLISHMENTS.			
21															
22															
23															
24															
25															
	0														

	·	1		1	1	1	1		1	1	1	T
1	£	C	C	C	£	C	C	e	C	£	e	<u>Certain Accessory</u>
2	<u>P</u>	<u>Massage as defined above</u>										
3												<u>in 218.1(c)(1)_Massage</u>
4												establishments, as defined
5												by Section 1900 of the San
6												Francisco Health Code,
7												except a use that is a sole
8												proprietorship, as defined
9												in California Business and
10												Professions Code Section
11												4612(b)(1), and where the
12												sole proprietor is certified
13												pursuant to the California
14												Business and Professions
15												Code Section 4600 et seq.,
16												or one that employs or
17												uses only persons certified
18												by the state's Massage
19												Therapy Organization,
20												pursuant to the California
21												Business and Professions
22												Code Section 4600 et seq.,
23												provided that the massage
24												establishment has first
25								I				

1						obtained a permit from the
2						Department of Public
3						Health pursuant to Section
4						1908 of the San Francisco
5						Health Code, and provided
6						that:
7						(a) the massage use is
8						accessory to a principal
9						use, if the massage use is
10						accessed by the principal
11						use and:
12						(1) the principal use
13						is a dwelling unit and the
14						massage use conforms to
15						the requirements of Section
16						204.1, for accessory uses
17						for dwelling units in R or
18						NC districts; or
19						<u>(2) the principal use</u>
20						is a tourist hotel as defined
21						in Section 790.46 of this
22						Code, that contains 100 or
23						more rooms, a large
24						institution as defined in
<u>م</u> ر						

1								1				
1												Section 790.50 of this
2												Code, or a hospital or
3												medical center, as defined
4												in Section 790.44 of this
5												Code, or
6												
7												
8												
9												
10												
11												
12												
13												
14												
15	<u>P</u>	Chair Massage as defined										
16												<u>above in 218.1(c)(2)</u> (b)
17												The only massage service
18												provided is chair massage,
19												such service is visible to
20												the public, and customers
21												are fully clothed at all
22												times.
23	<u>C</u>	(a) All other massage 16										
24												(c) <u>All other massage</u> . If
25												the massage use does

1						not meet <u>the definition of</u>
2						California State Certification
3						<u>per 218.1(c)(3) or </u> the
4						requirements of (a)
5						<u>218.1(c)(1) or (b)</u>
6						<u>218.1(c)(2)</u> , above, then
7						the massage use shall
8						obtain a conditional use
9						permit from the Planning
10						Commission, pursuant
11						to Section 303 <u>(c), the</u>
12						additional criteria
13						described in Section
14						<u>303(o) and 218.1(b)</u> of
15						this Code <i>When</i>
16						considering an application
17						for a conditional use
18						permit pursuant to this
19						subsection, the Planning
20						Commission shall
21						consider, in addition to the
22						criteria listed in Section
23						303(c), the following
24						criteria:
0E						a

25

1						(1) Whether
2						the applicant has obtained,
3						and maintains in good
4						standing, a permit for a
5						Massage Establishment
6						from the Department of
7						Public Health pursuant to
8						Section 1908 of the San
9						Francisco Health Code;
10						-(2) Whether
11						
12						the use's facade is
13						transparent and open to
						the public. Permanent
14						transparency and openness
15						are preferable. Elements
16						that lend openness and
17						transparency to a facade
18						include: i) active street
19						
20						frontage of at least 25' in
21						length where 75% of that
22						length is devoted to
22						entrances to commercially
						used space or windows at
24						the pedestrian eye-level; ii)
25		 				

		1	 				
1							windows that use clear,
2							untinted glass, except for
3							decorative or architectural
4							accent; iii) any decorative
5							railings or decorative
6							grille work, other than
7							wire mesh, which is placed
8							in front of or behind such
9							windows, should be at
10							least 75 percent open to
11							perpendicular view and no
12							more than six feet in height
13							above grade;
14							(3) Whether
15							the use includes
16							
17							pedestrian-oriented
17 18							pedestrian-oriented lighting. Well lit
							pedestrian-oriented lighting. Well lit establishments where
18							pedestrian-oriented lighting. Well lit establishments where lighting is installed and
18 19							pedestrian-oriented lighting. Well-lit establishments where lighting is installed and maintained along-all
18 19 20							pedestrian-oriented lighting. Well lit establishments where lighting is installed and maintained along all public rights-of-way
18 19 20 21							pedestrian-oriented lighting. Well lit establishments where lighting is installed and maintained along all public rights-of-way adjacent to the building
18 19 20 21 22							pedestrian-oriented lighting. Well lit establishments where lighting is installed and maintained along all public rights-of-way

	i	- 1	-					
1								hours of the massage use
2								are encouraged;
3								(4) Whether
4								
5								the use is reasonably
6								oriented to facilitate public
7								access. Barriers that make
8								entrance to the use more
9								<i>difficult than to an average</i>
10								service-provider in the
								area are to be strongly
11								discouraged. These include
12								(but are not limited to)
13								foyers equipped with
14								double doors that can be
15								
16								opened only from the
								inside and security
17								cameras.
18								
19								(d) Nothing
20								herein shall preclude the
21								Board of Supervisors from
22								adopting more restrictive
23								provisions for Massage
24								Establishments, or
25								prohibiting Massage

	·				-			_			- 1 -				
1														Establi.	shments in specific
2														areas o ्	f the City.
3	SE	C. 2	18.2	2. LI	міт		ON (ON	СНА	NG	E IN USE	OR DEMO			ENERAL
4	GR		ERY	′ STO	ORE	US	<u>Е.</u>								
5	Notwithstanding any other provision of this Article, a change in use or demolition of a														
6	general grocery store use, a retail sales use as set forth in Section 218(a) $\frac{\partial r}{\partial r}$ and as further														
7	defined in Section 790.102, which use exceeds 5,000 gross square feet shall require														
3	conditional use authorization pursuant to Section 303. This Section shall not authorize a														
9	change in use if the new use or uses are otherwise prohibited.														
0															
1	SEC. 219. OFFICES.														
2	C- 1	C- 2	C- 3-	C- 3-	C- 3-	C- 3-	C- 3-	C- M	М- 1	М- 2	PDR-1- G	PDR-1- D	PDR- 1-B	PDR- 2	
3	•	-	Õ	Õ	R	Ğ	S			_	•	_	. 2	_	
4				SD											
5															SEC. 219. OFFICES.
6	P	Р	P	Р	P	Р	Р	Р	Р	Р			P*#	P*#	
7								•			NP <u>,</u>	NP <u>,</u>	• <u>~</u>	• <u>~</u>	(a) Professional
8											<u>unless in a</u>	<u>unless in a</u>			and business
9											<u>designated</u>	<u>designated</u>			offices, as defined
20											<u>landmark</u>	<u>landmark</u>			in 890.70, not
21											<u>building.</u>	<u>building.</u>			more than 5,000
22											<u>P in</u>	<u>P in</u>			gross square feet
23											<u>designated</u>	<u>designated</u>			in size and

<u>landmark</u>

<u>landmark</u>

25

24

offering on-site

1											<u>buildings.</u>	<u>buildings.</u>			services to the
2															general public.
3	Ρ	Ρ	Ρ	Ρ	С	Ρ	Ρ	Ρ	Ρ	Ρ	NP <u>,</u>	NP <u>,</u>			(b) Professional
4											<u>unless in a</u>	<u>unless in a</u>			and business
5											designated	<u>designated</u>			offices, as defined
6											landmark	landmark			in 890.70, larger
7											building.	building.			than 5,000 gross
8											_	_			
9											<u>P in</u>	<u>P in</u>			square feet in size
10											<u>designated</u>	<u>designated</u>			and offering on-
11											<u>landmark</u>	<u>landmark</u>			site services to the
											<u>buildings.</u>	<u>buildings</u> .			general public.
12 13	Ρ	Ρ	Ρ	Ρ	С	Ρ	Ρ	Ρ	Ρ	Ρ	NP <u>,</u>	NP <u>,</u>	Р	Р	(c) Other
14											<u>unless in a</u>	<u>unless in a</u>	under	under	professional and
15											<u>designated</u>	<u>designated</u>	5,000	5,000	business offices,
16											<u>landmark</u>	<u>landmark</u>	gsf * <u>#</u>	gsf* <u>#</u>	as defined in
17											<u>building.</u>	<u>building.</u>			890.70, above the
18											<u>P in</u>	<u>P in</u>			ground floor. In
19											<u>designated</u>	<u>designated</u>			the C-3-R District,
20											<u>landmark</u>	<u>landmark</u>			in addition to the
21											<u>buildings.</u>	<u>buildings.</u> .			criteria set forth in
22															Section 303,
23															approval shall be
24															given upon a
25															determination that

	-														
1															the use will not
2															detract from the
3															district's primary
4															function as an
5															area for
6															comparison
7															shopper retailing
8															and direct
9															consumer
10															services.
11	Ρ	Ρ	С	С		С	С	Ρ	Ρ	Ρ	NP <u>,</u>	NP <u>,</u>	Р	Р	(d) Other
12												<u>unless in a</u>	under	under	professional and
13												<u>designated</u>		5,000	business offices,
14											landmark	landmark	gsf* <u>#</u>	gsf * <u>#</u>	as defined in
15											<u>building.</u>	<u>building.</u>			890.70, at or
16											<u>P in</u>	<u>P in</u>			below the ground
17											<u>designated</u>	<u>designated</u>			floor.
18											<u>landmark</u>	<u>landmark</u>			
19											<u>buildings.</u>	<u>buildings.</u>			
20	-	-	-		-	-	-	-	-	-	₽	₽	_	_	(e) Offices in
21											1	1			designated
22															landmark buildings.
23															
24															* See Ordinance 99-

			-											
1													8 <u>Subject to</u>	
2													limitations of	pf
3													Section 121.	<u>8</u>
4	<u> </u>		•			•			•	<u>.</u>		8		
5		<u>SEC</u>	. 227	<u>. ОТ</u>	HER	R USI	E <u>S</u> .			1		0		
6	C-	<u>C-</u>	C-	C-	C-	C-	М	M-	Ρ	Р	Ρ	Р		
7	3-	<u>3-</u>	3-	3-	3-	м	-1	2	D	D	D	D		
8	0	<u>0</u>	R	G	s				R-	R-	R-	R-		
9		<u>(S</u>							1-	1-	1-	2		
10		D)							G	D	В			
11														
12					Р	Р	Ρ	Ρ	Р	Ρ	Ρ	Ρ	(a) Greenhouse.	
13	Ρ	<u>P</u>	Ρ	Ρ	Ρ	Р	Ρ	Ρ	Ρ	Ρ	Ρ	Ρ	(b) Urban Agriculture.	
14				с	с	Р	Р	Р	Р		Ρ	Р	(c) Mortuary establishment,	
15													including retail	
16													establishments that	
17													predominantly sell or offer	
18													for sale caskets,	
19													tombstones, or other	
20													funerary goods.	
21	_		_					_						
22	Ρ	<u>P</u>	Ρ	Ρ	Ρ	Ρ	Ρ	Ρ	С	С	С	С	(d) Public structure or use of	
23													a nonindustrial character,	
24													when in conformity with the	
25													General Plan. Such structure	

1 2 3 4													or use shall not include a storage yard, incinerator, machine shop, garage or similar use.
5 6 7 8 9 10 11 12	С	<u>C</u>	С	Ρ	Ρ	Ρ	Ρ	Ρ	Ρ	Ρ	С	Ρ	 (e) Utility installation, excluding Internet Services Exchange (see Section 227(r)); public service facility, excluding service yard; provided that operating requirements necessitate location within the district.
 13 14 15 16 17 18 19 20 21 22 	С	<u>C</u>	С	С	С	С	С	С	С	С		С	(f) Public transportation facility, whether public or privately owned or operated, when in conformity with the General Plan, and which does not require approval of the Board of Supervisors under other provisions of law, and which includes:
23 24													(1) Off-street passenger terminal facilities for mass

				n	r	n	n					1	
1													transportation of a single or
2													combined modes including
3													but not limited to aircraft,
4													ferries, fixed-rail vehicles
5													and buses when such facility
6													is not commonly defined as
7													a boarding platform, bus
8													stop, transit shelter or similar
9													ancillary feature of a transit
10													system; and
11													(2) Landing field for aircraft.
12		G	0						_	5			
13	С	<u>C</u>	С	С	С	С	Ρ	Ρ	Ρ	Ρ		Ρ	(g) Public transportation
14													facility, when in conformity
15													with the General Plan, other
16													than as required in (f) of this
17													Section or as in Sections
18													223 and 226 of this Code.
19	Р	<u>P</u>	Р	Р	Ρ	Р	Р	Р	Р	Р	С	Р	(h) Commercial wireless
20													transmitting, receiving or
21													relay facility, including
22													towers, antennae, and
23													related equipment for the
24													transmission, reception, or
25													,,,,

1							nalass of an dia states initian an
2							relay of radio, television, or
							other electronic signals
3							where:
4							(1) No portion of such facility
5							exceeds a height of 25 feet
6							above the roof line of the
7							building on the premises or
8							above the ground if there is
9							no building, or 25 feet above
10							_
11							the height limit applicable to
12							the subject site under Article
13							2.5 of this Code, whichever
14	 		 				is the lesser height; and
15							(2) Such facility, if closer
16							than 1,000 feet to any R
17							District (except for those R
18							Districts entirely surrounded
19							by a C-3, M or a combination
20							of C-3 and M Districts), does
21							not include a parabolic
22							antenna with a diameter in
23							excess of three meters or a
24							composite diameter or
25							antennae in excess of six

			1	1	1	İ			1				
1													meters. (See also Section
2													204.3.)
3	<u> </u>												
4	С	<u>C</u>	С	С	С	С	С	С	С	С	С	С	(i) Commercial wireless
													transmitting, receiving or
5													relay facility, as described in
6													Subsection 227(h) above,
7													where:
8													
9													(1) Any portion of such
10													facility exceeds a height of
11													25 feet above the roof line of
12													the building on the premises
13													or above the ground if there
14													is no building, or 25 feet
15													above the height limit
16													applicable to the subject site
17													under Article 2.5 of this
18													Code, whichever is the
19													lesser height; or
20													(2) Such facility, if closer
21													than 1,000 feet to any R
22													District (except for those R
23													Districts entirely surrounded
24													by a C-3, M or combination

				r		r			r			1	
1													of C-3 and M Districts),
2													includes a parabolic antenna
3													with a diameter in excess of
4													three meters or a composite
5													diameter of antennae in
6													excess of six meters. (See
7													also Section 204.3.)
8	Р	<u>P</u>	Р	Р	Р	Р	Р	Р	Р	Р	Р	Р	(j) Sale or lease sign, as
9	1	<u>1</u>	1	1	1	•	1	•		1	1	1	defined and regulated by
10													Article 6 of this Code.
11													
12	Ρ	<u>P</u>	Ρ	Р	Ρ	Ρ	Ρ	Ρ					(k) General advertising sign,
13													as defined and regulated by
14													Article 6 of this Code.
15	Ρ	<u>P</u>	Ρ	Р	Ρ	Р	Ρ	Р	Р	Ρ	Ρ	Ρ	(I) Access driveway to
16													property in any C or M
17													District.
18						С	с	С	C#	С	С	с	(m) Planned Unit
19						0	0	0	0#	#	#	#	Development, as defined
20										π	π	π	and regulated by Section
21													304 and other applicable
22													
23													provisions of this Code.
24								Ρ					(n) Any use that is permitted
25													as a principal use in any

		1	1	1	1	1	1			-		r	
1													other C, M, or PDR District
2													without limitation as to
3													enclosure within a building,
4													wall or fence.
5				1	1								(o) Temporary uses, as
6													
7	0	- 0-		~~~~	205	TUD							specified in and regulated by
8	SE	= 5E		ON2	205	IHR	00	GH 2	205.2				Sections 205 through 205.2
9													of this Code. (*See Section
10			1	0	1	0	1						212(a).)
11	Ρ	<u>P</u>	Ρ	Р	Р	Р	Ρ	Р	P#	P#	P#	P#	(p) Arts activities.
12									#	#	#	#	
13							Р	Р				Р	(q) Waterborne commerce,
14													navigation, fisheries and
15													recreation, and industrial,
16													commercial and other
17													operations directly related to
18													the conduct of waterborne
19													
													commerce, navigation,
20													fisheries or recreation on
21													property subject to public
22													trust.
23	С	<u>C</u>	С	с	С	С	С	С	С	С	С	С	(r) Internet Services
24													Exchange as defined in
25													5

1													Section 209.6(c).
2	Ρ	<u>P</u>	Ρ	Р	Р	Р	Р	Р	Ρ	Р	Р	Р	(s) Fringe financial services,
3									un	un	un	un	as defined in Section
4									de	de	de	de	249.35, and subject to the
5									r	r	r	r	restrictions set forth in
6									2,	5,			
7											2,	2,	Section 249.35, including,
8									50	00	50		but not limited to, that no
9									0	0	0	0	new fringe financial service
10									gsf	gs	gs	gs	shall be located within a 1/4
11									ре	f	f	f	miles of an existing fringe
									r	ре	ре	ре	financial service.
12									lot;	r	r	r	
13									С	lot	lot	lot	
14									ab	;	•	an	
15									ov	, C	, an	d	
16													
17									е	ab	d	su	
18										ov	su	bj	
19										е	bj	ec	
20											ec	t	
21											t	to	
											to	со	
22											со	ntr	
23											ntr	ol	
24											ol	s	
25													

1											s	of	
2											of	Se	
3											Se	c.	
4											C.	12	
5											12	1.	
6											1.	8	
7											8		
8	N	NA	N	N	NA	NA	N	NA	Р	Р	N	N	(t) Small Enterprise
9		<u></u>							•	•			
10	A		A	A			A				Ρ	Ρ	Workspace (S.E.W.). An
11													S.E.W. is a single building
													that is comprised of discrete
12													workspace units which are
13													independently accessed
14													from building common areas.
15													(1) The S.E.W. building must
16													meet the following additional
17													requirements:
18													(A) Each unit may contain
19													only uses principally or
20													conditionally permitted in the
21													subject zoning district, or
22													office uses (as defined in
23													
24													Section 890.70);
25													(B) Any retail uses are

		 r		-			
1							subject to any per parcel
2							size controls of the subject
3							zoning district;
4							(C) No residential uses shall
5							be permitted;
6							(D) Fifty percent of the units
7							in the building must contain
8							no more than 500 gross
9							square feet each, while the
10							remaining fifty percent of the
11							units in the building must
12							contain no more than 2,500
13							gross square feet each; an
14							exception to this rule applies
15							for larger PDR spaces on the
16							ground floor, as described in
17							subsection (E) below
18							(E) An S.E.W. building may
19							contain units larger than
20							2,500 square feet on the
21							ground floor as long as each
22							such unit contains a principal
23							PDR use. For the purposes
24							of this Section, a PDR use is



1	 	 	 	 		 r	
1							one identified in Sections
2							220, 222, 223, 224, 225,
3							226, 227(a), 227(b), and
4							227(p) of this Code. Such
5							PDR units may be
6							independently accessible
7							from the street.
8							(F) After the issuance of any
9							certificate of occupancy or
10							completion for the building,
11							any merger, subdivision,
12							expansion, or other change
13							in gross floor area of any
14							unit shall be permitted only
15							as long as the provisions of
16							this subsection (D) and (E)
17							are met. To facilitate review
18							of any such project, all such
19							applications will be referred
20							to the Planning Department,
21							and applicants are required
22							to submit full building plans,
23							not just the unit(s) subject to
24							the change in floor area.

I									-				
1													(2) S.E.W. units may be
2													established only in new
3													buildings or in buildings for
4													which a first certificate of
5													occupancy or completion
6													was issued after the effective
7													date of this Section.
8													(3) Where permitted, S.E.W.
9													Buildings are exempt from
10													the controls in Sec. 230
11													limiting demolition of
12													industrial buildings.
13	N	NA	N	N	NA	NA	N	NA	P.	Ρ.	N	N	(u) Integrated PDR, as
14	A	1 11 1	A	A			A		su	su	P	P	defined in Sec. 890.49.
15	Ā		Ā	A			A				Г	Г	denned in Sec. 690.49.
16									bje	bj			
17									ct	ес			
18									to	t			
19									CO	to			
20									ntr	со			
21									ols	ntr			
22									in	ol			
23									Se	S			
24									C.	in			
-										Se			

	<u> </u>			l .	I	1						r	
1									0.	C.			
2									49	89			
3										0.			
4										49			
5	С	<u>C</u>	с	с	с	с	С	С			С	С	(v) Tobacco Paraphernalia
6	0	<u> </u>	Ŭ			Ũ	•	U			0	Ŭ	Establishments, defined as
7													retail uses where more than
8													10% of the square footage of
9													occupied floor area, as
10													defined in Section 102.10, or
11													more than 10 linear feet of
12													
13													display area projected to the
14													floor, whichever is less, is
15													dedicated to the sale,
16													distribution, delivery,
17													furnishing or marketing of
18													Tobacco Paraphernalia from
19													one person to another. <i>For</i>
20													purposes of Sections 719,
20													719.1, 786, 723 and 723.1 of
													this Code, Tobacco
22													Paraphernalia Establishments
23													shall mean retail uses where
24													Tobacco Paraphernalia is sold,
25													_

 	 _	 	1			
						distributed, delivered, furnished
						or marketed from one person to
						another. "Tobacco
						Paraphernalia" means
						paraphernalia, devices, or
						instruments that are designed
						or manufactured for the
						smoking, ingesting, inhaling, or
						otherwise introducing into the
						body of tobacco, products
						prepared from tobacco, or
						controlled substances as
						defined in California Health
						and Safety Code Sections 11054
						<i>et seq.</i> "Tobacco
						Paraphernalia" does not
						include lighters, matches,
						cigarette holders, any device
						used to store or preserve
						tobacco, tobacco, cigarettes,
						cigarette papers, cigars, or
						any other preparation of
						tobacco that is permitted by
						existing law. Medical

1								Cannabis Dispensaries, as
2								defined in Section 3201(f)
3								<u>3301(f)</u> of the San Francisco
4								Health Code, are not
5								Tobacco Paraphernalia
6								Establishments.
7	I	<u> </u>		II				[# Dwellings are not
8								permitted as part of any
9								Planned Unit Development
10								in these districts.]
11								
12								[*See Section 212(a)]

14

SEC. 235. SPECIAL USE DISTRICTS.

15 In addition to the use districts that are established by Section 201 of this Code, there shall 16 also be in the City such special use districts as are established in this Section and Sections 17 236 through 249.5 249.66, in order to carry out further the purposes of this Code. The 18 designations, locations and boundaries of these special use districts shall be as provided in 19 Sections 236 through 249.5 249.66, and as shown on the Zoning Map referred to in Section 105 20 of this Code, subject to the provisions of Section 105. The original of the numbered sectional 21 maps of the Zoning Map for Special Use Districts referred to in Sections 236 through 249.5 is on file 22 with the Clerk of the Board of Supervisors under File No. 191 67-2. and No. 273.80. In any special 23 use district the provisions of the applicable use district established by Section 201 shall 24 prevail, except as specifically provided in Sections 236 through 249.5249.66.

25

2 SEC. 249.5. NORTH OF MARKET RESIDENTIAL SPECIAL USE DISTRICT.

3 . . .

1

4 (c) **Controls.** The following zoning controls are applicable in the North of Market
5 Residential Special Use District. Certain controls are set forth in other Sections of this Code
6 and are referenced herein.

7 (1) Conditional Use Criteria. In making determinations on applications for
8 conditional use authorizations required for uses located within the North of Market Residential
9 Special Use District, the *City*-Planning Commission shall consider the purposes as set forth in
10 Subsection (b) above, in addition to the criteria of Section 303(c) of this Code.

(2) Notwithstanding the provisions of Section 209.8 of this Code, commercial
establishments shall be limited to the ground floor and the first basement floor, except that
such establishments may be permitted on the second story as a conditional use if authorized
pursuant to Section 303 and Section 249.5(c)(1) of this Code.

15 (3) Garment shops that meet the qualifications set forth in Section 236(a) may be

16 *permitted on the ground floor and first basement floor as a conditional use if authorized pursuant to*

17 Section 303 and Section 249.5(c)(1) of this Code.

(<u>3</u>4) The following uses are not permitted: (A) A hotel, inn, hostel or motel; and
(B) massage establishments which are not incidental to the institutional uses permitted in
Sections 217(a) through (d) of the Planning Code or are not incidental to a health club,
gymnasium or other facility with a regular membership or other facility which is used primarily
for instruction and training in body building, exercising, reducing, sports, dancing or other
similar physical activities.

(<u>4</u>5) In the portion of the area designated as Subarea No. 1 of the North of
 Market Residential Special Use District, as shown on Section Map 1SUb of the Zoning Map,

the density ratio shall be one dwelling unit for each 125 square feet of lot area; in Subarea No.
2, as shown on Section Map 1SUb of the Zoning Map, the density ratio shall be one dwelling
unit for each 200 feet of lot area. The double density provisions of Section 209.1(m) shall not
result in greater density than that permitted in an RC-4 District.

5

6

(<u>5</u>6) *Off-street parking requirements may be modified by the City Planning Commission,* <u>There are no minimum parking requirements in this Special Use District</u>, as provided in Section

- 7 161(h) of this Code.
- 8 ($\underline{67}$) A bulk district "T" shall apply pursuant to the provisions of Section 270,
- 9 Table 270 of this Code.
- 10 (<u>7</u>8) Special exceptions to the 80-foot base height limit in height and bulk
- districts 80-120-T and 80-130-T may be granted pursuant to the provisions of Section 263.7 of
- 12 this Code.
- 13 (<u>89</u>) Building setbacks are required in this district pursuant to Section 132.2;
- 14 provisions for exceptions are also set forth in Section 132.2 of this Code.
- 15 (<u>9</u>10) Exceptions to the rear yard requirements for an RC-4 District may be granted pursuant
- 16 to Section $\frac{134(f)}{134(g)}$ of this Code.

. . .

17

18 SEC. 249.23. FOURTH AND FREELON STREETS SPECIAL USE DISTRICT.

19

There shall be a special use district known as the Fourth Street, Freelon Street, Zoe Street and Welsh Street, as designated on Sectional Map No. 1SU of the Zoning Map of the City and County of San Francisco. The following controls shall apply within this Special Use District.

- 23
- 24
- 25

Supervisor Chu BOARD OF SUPERVISORS

. . .

(f) Sunlight and Dwelling Unit Exposure Requirements. The Planning Commission
 may grant an exception to Section 135(g)(2) and Section 140 of this Code pursuant to
 Subsection (*i*)(*j*) of this Section <u>249.23</u>.

4

5 SEC. 249.33 VAN NESS & MARKET DOWNTOWN RESIDENTIAL SPECIAL USE 6 DISTRICT.

7 ...

8 (b) Use Controls.

9 (1) **Non-residential uses.** For newly-constructed buildings or additions which 10 exceed 20 percent or more of an existing structure's gross floor area, non-residential uses are 11 not permitted above the 4th story, and at least two occupied square feet of residential use 12 shall be provided for each occupied square foot of non-residential use. In order to 13 accommodate local government office uses near City Hall, publicly-owned or leased buildings 14 or lots are exempted from the requirements of this subsection.

(2) Residential Density. There shall be no density limit for residential uses by
lot area, but by the applicable requirements and limitations elsewhere in this Code, including
but not limited to height, bulk, setbacks, open space, and exposure, as well as by the Market
& Octavia Area Plan Fundamental Principals for Design, other applicable design guidelines,
applicable elements and area plans of the General Plan, and design review by the Planning
Department. The limitations of Section 215 shall not apply.

(3) Residential Affordable Housing Program. All projects in this district
shall be subject to all the terms of Section 415 and following of the Inclusionary Affordable
Housing Program. *Not withstanding Notwithstanding* the foregoing, projects within the Van Ness
and Market Downtown Residential Special Use District shall at a minimum fulfill the
requirements to the levels specified in this section. Should Section 415 require greater

1 contributions to the affordable housing program, those requirements shall supercede this 2 section. Proposed exceptions to these requirements due to hardships associated with 3 construction type, specifically heights above 120 feet, are not applicable in this Special Use 4 District because parcels are receiving an up zoning through increased density and benefits 5 through the general transformation of the district to a transit oriented neighborhood with a 6 mixed use character. Requirements and administration of this program shall follow the 7 conditions outlined in Section 415 of the Planning Code unless otherwise specified in this 8 section.

9 (A) Payment of Affordable Housing Fee. Except as provided in
10 Section 415.5(g), all development projects subject to Section 415 et seq. in the Van Ness
11 Market Special Use District shall be required to pay an Affordable Housing Fee under Section
12 415.5 equivalent to 20 percent of the number of units in the principal project.

(B) Alternatives to Payment of Affordable Housing Fee. If a project
 sponsor both qualifies for and chooses to meet the requirements through an Alternative to the
 Program, the project sponsor may choose one of the Alternatives in Section 415.5(g).

(i) On Site Housing Requirements and Benefits. For projects
that qualify for and choose to fulfill the requirements of Section 415 through the provision of
onsite housing, the Planning Department shall require that 15% of all units constructed on the
project site shall be affordable to qualifying households so that a project applicant must
construct .15 times the total number of units produced in the principal project. If the total
number of units is not a whole number, the project applicant shall round up to the nearest
whole number for any portion of .5 or above.

23 (ii) Compliance Through Off-Site Housing Development. For
 24 projects that qualify for and choose to fulfill the requirements of Section 415 through the
 25 provision of off-site housing, the Planning Department shall require that 20% of all units

constructed on the project site shall be affordable to qualifying households so that a project
applicant must construct .20 times the total number of units produced in the principal project.
If the total number of units is not a whole number, the project applicant shall round up to the
nearest whole number for any portion of .5 or above.

5 (4)**Open Space Provider.** The off-site open space permitted by this Section 6 may be provided individually by the project sponsor or jointly by the project sponsor and other 7 project sponsors, provided that each square foot of jointly developed open space may count 8 toward only one sponsor's requirement. With the approval of the Planning Commission, a 9 public or private agency may develop and maintain the open space, provided that (i) the 10 project sponsor or sponsors pay for the cost of development of the number of square feet the 11 project sponsor is required to provide, (ii) provision satisfactory to the Commission is made for 12 the continued maintenance of the open space for the actual lifetime of the building giving rise 13 to the open space requirement, and (iii) the Commission finds that there is reasonable 14 assurance that the open space to be developed by such agency will be developed and open 15 for use by the time the building, the open space requirement of which is being met by the 16 payment, is ready for occupancy.

17 (A) Off-Site Provision of Required Open Space. Up to 40 percent of
18 usable open space required by Sections 135 and 138 may be provided off-site if it is within the
19 SUD or within 900 feet of the project site and meets the standards described below for
20 publicly accessible open space described below.

- 21
- 22

(B) **Publicly-Accessible Open Space Standards.**

Open space must be of one or more of the following types:

(i) An unenclosed park or garden at street grade or following the
 natural topography, including improvements to hillsides or other unimproved public areas

25 according to the Market & Octavia Area Plan;

(C)

1	(ii)	An unenclosed plaza at street grade, with seating areas and
2	landscaping and no more than	10 percent of the floor area devoted to food or beverage
3	service;	
4	(iii)	An unenclosed pedestrian pathway that meets the minimum
5	standards described in Sectior	n 827(g)(3)(A) - (E);
6	(iv)	A terrace or roof garden with landscaping;
7	(v)	Streetscape improvements with landscaping and pedestrian
8	amenities that result in addition	nal space beyond the pre-existing sidewalk width and conform
9	to the Market & Octavia Area I	Plan, such as sidewalk widening or building setbacks; and
10	(vi)	Streetscape improvements with landscaping and pedestrian
11	amenities on alleyways from b	uilding face to building face, beyond basic street tree planting or
12	street lighting as otherwise rec	uired by this Code, in accordance with the Market & Octavia
13	Area Plan.	
14	(D) Op	en space must meet the following standards:
15	(i)	Be in such locations and provide such ingress and egress as
16	will make the area convenient,	safe, secure and easily accessible to the general public;
17	(ii)	Be appropriately landscaped;
18	(iii)	Be protected from uncomfortable winds;
19	(iv)	Incorporate ample seating and, if appropriate, access to
20	limited amounts of food and be	everage service, which will enhance public use of the area;
21	(v)	Be well signed and accessible to the public during daylight
22	hours;	
23	(vi)	Be well lighted if the area is of the type requiring artificial
24	illumination;	
25	ر بنان	Be designed to enhance user safety and security;
20	(vii	be designed to enhance doer survey and secondry,

(viii) Be of sufficient size to be attractive and practical for its

2 intended use; and

1

3

(ix) Have access to drinking water and toilets if feasible.

4 (E) **Maintenance.** Open spaces shall be maintained at no public 5 expense, except as might be provided for by any community facilities district that may be 6 formed. The owner of the property on which the open space is located shall maintain it by 7 keeping the area clean and free of litter and keeping in a healthy state any plant material that 8 is provided. Conditions intended to assure continued maintenance of the open space for the 9 actual lifetime of the building giving rise to the open space requirement may be imposed in 10 accordance with the provisions of Section 309.1.

(F) Informational Plaque. Prior to issuance of a permit of occupancy,
a plaque of no less than 24 inches by 36 inches in size shall be placed in a publicly
conspicuous location outside the building at street level, or at the site of any publiclyaccessible open space, identifying said open space feature and its location, stating the right of
the public to use the space and the hours of use, describing its principal required features
(e.g., number of seats, availability of food service) and stating the name and address of the
owner or owner's agent responsible for maintenance.

(G) The Zoning Administrator shall have authority to require a property
owner to hold harmless the City and County of San Francisco, its officers, agents and
employees, from any damage or injury caused by the design, construction or maintenance of
open space, and to require the owner or owners or subsequent owner or owners of the
property to be solely liable for any damage or loss occasioned by any act or neglect in respect
to the design, construction or maintenance of the open space.

24 (5) Lot Coverage. The rear yard requirements of Section 134 shall not apply.
25 Lot coverage is limited to 80 percent at all residential levels except on levels in which all

residential units face onto a public right-of-way. The unbuilt portion of the lot shall be open to
the sky except for those obstructions permitted in yards per Section 136(c). Exceptions to the
20 percent open area may be granted pursuant to the procedures of Section 309 for
conversions of existing non-residential structures where it is determined that provision of 20
percent open area would require partial demolition of the existing non-residential structure.

6

(6) Floor Area Ratio.

(A) The maximum FAR allowed, except as allowed in this Section, shall
be that described in Section 123(c), provided that it shall not be greater than 9:1. The
definition of Gross Floor Area shall be that in Section 102.9 as of the date of approval of this
Ordinance, and shall include all residential uses. The provisions of Section 124(g) shall not
apply in this special use district.

(B) Floor Area Bonus Permitted for Public Improvements or In-lieu
 Contributions to the Van Ness and Market Neighborhood Infrastructure Fund and In lieu
 Contributions to the Citywide Affordable Housing Fund.

(i) The gross floor area of a structure or structures on a lot may
exceed the maximum ratio described in Section 123(c) through participation in the Van Ness
and Market Affordable Housing and Neighborhood Infrastructure Program, according to the
procedures described below in subsection (b)(7) in Section 424.

(ii) Notwithstanding the provisions of Sections 127 and 128
projects in this Special Use District are not eligible to acquire Transferable Development
Rights from a Transfer Lot or Lots pursuant to the provisions of Sections 127- 128 for that
increment of FAR above the base FAR limit in Section 124 up to the maximum FAR described
in Section 123(c). Instead, a project may pay to the City's Citywide Affordable Housing Fund
thirty dollars (\$30) per additional gross square foot for that increment of FAR above the base
FAR limit in Section 124 up to the maximum FAR described in Section 123(c). Any monies

1	deposited into the Citywide Affordable Housing Fund shall be administered as provided for in
2	Section 315 et seq.
3	
4	SEC. 249.52. TREASURE ISLAND/YERBA BUENA ISLAND SPECIAL USE DISTRICT.
5	
6	•••
7	(e) Development Controls. Development and uses of property within this Special Use
8	District shall be regulated by the controls contained herein and in the Design for Development,
9	provided, however, that if there is any inconsistency between this Special Use District and the
10	Design for Development, this Special Use District shall control.
11	
12	
13	(6) Building Standards.
14	
15	(A) Building Height. The applicable height limits for this Special Use
16	District shall be as set forth on Sectional Map HT14 of the Zoning Maps of the City and
17	County of San Francisco. As more particularly described on Section Map HT14, underlying
18	height zones range from 25 feet to 125 feet on Treasure Island and 35 feet to 75 feet on
19	Yerba Buena Island. "Flex Height Zones" have been established on Treasure Island to allow
20	for the flexibility in locating tall buildings within the overall built form of the island, and range
21	from 240 feet to 450 feet. The Flex Height Zones allow for a variety of building types to be
22	built up to the indicated maximum height for their zone as long as they conform to the relevant
23	applicable Standards for Bulk, Massing and Tower Separation as described herein, and
24	Figure 6, Bulk and Massing Controls Matrix. The location of tall buildings in relation to each
25	other and to the lower buildings is controlled by the building separation requirements set forth

1	in subsection (<u>d)(5)(B) (e)(6)(B</u>), Tower Separation, below. Height shall be measured and
2	regulated as provided in the Design for Development and not as provided in Article 2.5.
3	
4	
5	SEC. 249.54. EXECUTIVE PARK SPECIAL USE DISTRICT.
6	
7	
8	(c) Controls. The Planning Code provisions for the underlying use district shall control
9	except as provided below.
10	
11	(1) Executive Park Design Guidelines. In addition to the Planning Code
12	provisions, developments in the SUD shall comply with the Executive Park Subarea Plan of
13	the Bayview Hunters Point Area Plan of the General Plan, approved by the Board of
14	Supervisors by Ordinance No. <u>143-11</u> , on file with the Clerk of the Board of Supervisors in File
15	No. 110624 and the Executive Park Design Guidelines as established by Planning
16	Commission Resolution 18352, on file with the Clerk of the Board of Supervisors in File No.
17	110626 and incorporated into this Section by this reference. The Executive Park Design
18	Guidelines also are on file with the Planning Department in File No. 2006.0422EMUTZ.
19	
20	
21	SEC. 249.60. MISSION ALCOHOLIC BEVERAGE SPECIAL USE DISTRICT.
22	
23	(c) Exceptions.
24	
25	
	Supervisor Chu BOARD OF SUPERVISORS Page 97

(1) Bona Fide Eating Place. A Restaurant Use, as defined in Section 790.69,
 <u>790.91</u>, operating as a Bona Fide Eating Place, as defined in Section 790.142, shall be
 permitted to serve alcoholic beverages in this special use district.

4

4 (2)Non-Profit Theaters. A non-profit theater shall be permitted to serve 5 alcoholic beverages in this special use district. A "non-profit theater" shall mean a building or 6 part of a building intended to be used for the specific purposes of presenting any act, play, 7 revue, pantomime, scene, song, dance act, or song and dance act, conducted or participated 8 in by one or more persons, whether or not such person or persons are compensated for such 9 performance, and which is exempted from payment of income tax under Section 23701d of 10 the California Revenue and Taxation Code and Section 501(c)(3) of the Internal Revenue 11 Code of the United States. A "non-profit theater" does not include any dance hall as defined in 12 Section 1060 1022 of the San Francisco Police Code, billiard parlor, pool hall, bowling alley, or 13 adult entertainment business as defined in Planning Code Section 790.36.

14 (3) Bowling Alleys. A bowling alley shall be permitted to serve alcoholic
15 beverages along with any Restaurant use which is functionally and/or physically integrated
16 with such bowling alley.

17 (4)Single Screen Movie Theatres. A single screen movie theatre shall be 18 permitted to serve alcoholic beverages, provided that (1) such use is defined as a movie 19 theater in Planning Code Section 790.64 and contains only a single screen and auditorium, 20 (2) only beer and wine are offered for consumption, and (3) such beer and wine are: (i) only 21 consumed on the premises and primarily in the main theater auditorium, (ii) only sold to and 22 consumed by ticketholders and only immediately before and during performances, and (iii) 23 only offered in conjunction with the screening of films and not as an independent element of 24 the establishment that is unrelated to the viewing of films.

(d) Fringe Financial Services. In addition to all other applicable controls set forth in
 this Code, properties in the Mission Alcoholic Beverage Special Use Subdistrict are within the
 Fringe Financial Service Restricted Use District established by Section 249.35 and are subject
 to the controls and exemptions set forth in Section 249.35.

- 5 SEC. 249.63. 17TH AND RHODE ISLAND STREET GROCERY STORE SPECIAL USE
 6 SUBDISTRICT.
- 7 *In order to facilitate the development of a neighborhood grocery store at 17th and Rhode Island*
- 8 *Street in the Potrero Hill neighborhood, in an area that does not have a proliferation of off-sale Type*
- 9 20 or Type 21 liquor establishments and previously was zoned M-1 (which permitted liquor stores as a
- 10 *principal permitted use), there shall be a 17th and Rhode Island Street Grocery Store Special Use*
- 11 Subdistrict, applicable to the NC-3 zoned block bounded by 17th Street, Rhode Island Street, Mariposa
- 12 Street and Kansas Street (Assessor's Block 3978, Lot 1). The following provisions shall apply within the
- 13 Special Use Subdistrict:
- 14 (a) One off-sale Type 20 and Type 21 liquor store, as defined by Section 790.55 of this Code, is
- 15 *permitted as a conditional use on the first or second story, provided that it is operated as an integral*
- 16 *element of a grocery store of not less than 30,000 gross square feet.*
- 17 (b) Nighttime Entertainment, as defined by 102.17 of this Code, shall not be permitted.
- 18

19 SEC. 249.65. BAYSHORE BOULEVARD HOME IMPROVEMENT SPECIAL USE

20 **DISTRICT.**

- 21 ...
- (c) Controls. The following controls shall apply in the Bayshore Boulevard Home
 Improvement Special Use District:
- 24
- 25

1	(1)	A reta	ail sales and personal service use as defined in Section 218 of this				
2	Code shall be per	mitted i	egardless of the use size limitations in Sections 218 (<i>b</i>) through (d) ,				
3	however the use size controls set forth in Section 121.6 and 121.8 shall continue to apply.						
4	(2) Establishment of any of the following uses shall require Conditional Use						
5	Authorization und	er Secti	on 303 of this Code:				
6		(A)	a formula retail use as defined in Section 703.3(b) of this Code that				
7	is 10,000 square feet or larger;						
8		(B)	a liquor store as defined in Section 790.55 of this Code;				
9		(C)	a drive up facility as defined in Section 790.30 of this Code;				
10		(D)	an adult entertainment establishment as defined in Section 221(k)				
11	of this Code;						
12		(E)	an automotive use as defined in Section 223 of this Code; and				
13		(F)	a fringe financial service as defined in Section 249.35 of this Code.				
14	(3)	No of	f-street parking spaces shall be required. The maximum permitted				
15	number of access	ory off-	street parking spaces shall be that which would apply to accessory				
16	off-street parking	for a PI	DR-2 District absent this Special Use District.				
17	(4)	The fo	ollowing projects shall be consistent with the policies and guidelines				
18	of the "Bayshore	Bouleva	rd Home Improvement District Design Guidelines" as adopted by the				
19	Planning Commis	sion an	d amended from time to time:				
20		(A)	New construction; or				
21		(B)	An increase in gross floor area of more than 25 percent.				
22	(5)	The p	rovisions set forth in Section $\frac{231A}{230}$ of this Code, which relate to				
23	demolition of <i>indu</i>	strial bu	<i>ildings in PDR districts, PDR buildings,</i> . shall not apply.				
24	(6)	The r	equirements for street trees set forth in Section 428 of this Code shall				
25	apply.						

(7) Formula retail uses as defined in Section 703.3(b) of this Code that are
 10,000 square feet or larger shall be subject to the Redevelopment Agency's Bayview

- 3 Hunters Point "Employment and Contracting Policy."
- 4

. . .

5 SEC. 270. BULK LIMITS: MEASUREMENT.

(a) The limits upon the bulk of buildings and structures shall be as stated in this Section
and in Sections 271 and 272. The terms "height," "plan dimensions," "length" and "diagonal
dimensions" shall be as defined in this Code. In each height and bulk district, the maximum
plan dimensions shall be as specified in the following table, at all horizontal cross-sections
above the height indicated.

11	TABLE 270 BULK LIMITS			
12		Height Above	Maximum Plan Dim	ensions
13		Which Maximum	(in feet)	
14	District Symbol on Zoning Map	Dimensions Apply (in feet)	Length	Diagonal Dimension
15	А	40	110	125
16	В	50	110	125
17	С	80	110	125
18	D	40	110	140
19	E	65	110	140
20	F	80	110	140
21	G	80	170	200
	Н	100	170	200
22	I	150	170	200
23	J	40	250	300
24	К	60	250	300
25	L	80	250	300

1	Μ	100	250	300			
2	Ν	40	50	100			
3	R	This table not applic	cable. But see Sectio	on 270(e).			
	R-2	This table not applic	cable. But see Sectio	on 270(f).			
4	V		110	140			
5	V	* At setback height	established pursuant	t to Section 253.2.			
6	OS	See Section 290.					
7	S	This table not applicable. But see Section 270(d).					
8	Т	At setback height	110	125			
9		established pursuant to					
10		Section 132.2, but no higher than 80					
11		feet.					
12	Х	This table not applic	cable. But see Sectio	on 260(a)(3).			
13	ТВ	This table not applic	cable. But see Sectio	on 263.18.			
-	СР	This table not applic	cable. But see Sectio	on 263.24.			
14	HP	This table not applic	cable. But see Sectio	on 263.25.			
15 16	PM	This table not applicable. But see Section <u>249.46-249.64</u> Parkmerced Special Use District.					
17	ТІ	This table not applicable. But see Section 263.26.					
17	EP	This table not applic	cable. But see Sectio	on 263.27.			

SEC. 303. CONDITIONAL USES.

20

(a) General. The *City* Planning Commission shall hear and make determinations

regarding applications for the authorization of conditional uses in the specific situations in

- which such authorization is provided for elsewhere in this Code. The procedures for
- conditional uses shall be as specified in this Section and in Sections 306 through 306.6,
- except that Planned Unit Developments shall in addition be subject to Section 304, medical
- institutions and post-secondary educational institutions shall in addition be subject to the

1 institutional master plan requirements of Section 304.5, and conditional use and Planned Unit 2 Development applications filed pursuant to Article 7, or otherwise required by this Code for 3 uses or features in Neighborhood Commercial Districts, and conditional use applications 4 within South of Market Districts, shall be subject to the provisions set forth in Sections 316 5 through 316.8 of this Code, in lieu of those provided for in Sections 306.2 and 306.3 of this 6 Code, with respect to scheduling and notice of hearings, and in addition to those provided for 7 in Sections 306.4 and 306.5 of this Code, with respect to conduct of hearings and 8 reconsideration.

9

. . .

(c) Determination. After its hearing on the application, or upon the recommendation
 of the Director of Planning if the application is filed pursuant to Sections 316 through 316.8 of
 this Code and no hearing is required, the *City* Planning Commission shall approve the
 application and authorize a conditional use if the facts presented are such to establish:

14 (1) That the proposed use or feature, at the size and intensity contemplated
15 and at the proposed location, will provide a development that is necessary or desirable for,
16 and compatible with, the neighborhood or the community:

17 (A) In Neighborhood Commercial Districts, if the proposed use is to be
18 located at a location in which the square footage exceeds the limitations found in Planning
19 Code § 121.2(a) or 121.2(b), the following shall be considered:

(i) The intensity of activity in the district is not such that allowing
 the larger use will be likely to foreclose the location of other needed neighborhood-servicing
 uses in the area; and

(ii) The proposed use will serve the neighborhood, in whole or in
 significant part, and the nature of the use requires a larger size in order to function; and

(iii) The building in which the use is to be located is designed in
 discrete elements which respect the scale of development in the district; and

3 (2) That such use or feature as proposed will not be detrimental to the health,
4 safety, convenience or general welfare of persons residing or working in the vicinity, or
5 injurious to property, improvements or potential development in the vicinity, with respect to
6 aspects including but not limited to the following:

7 (A) The nature of the proposed site, including its size and shape, and
8 the proposed size, shape and arrangement of structures;

9 (B) The accessibility and traffic patterns for persons and vehicles, the 10 type and volume of such traffic, and the adequacy of proposed off-street parking and loading 11 and of proposed alternatives to off-street parking, including provisions of car-share parking 12 spaces, as defined in Section 166 of this Code.

13 (C) The safeguards afforded to prevent noxious or offensive emissions
14 such as noise, glare, dust and odor;

(D) Treatment given, as appropriate, to such aspects as landscaping,
screening, open spaces, parking and loading areas, service areas, lighting and signs; and
(3) That such use or feature as proposed will comply with the applicable
provisions of this Code and will not adversely affect the *Master Plan General Plan*; and
(4) With respect to applications filed pursuant to Article 7 of this Code, that
such use or feature as proposed will provide development that is in conformity with the stated

21 purpose of the applicable Neighborhood Commercial District, *as set forth in zoning control*

- 22 category .1 of Sections 710 through 729 of this Code; and
- (5) (A) <u>With respect to applications filed pursuant to Article 7, Section 703.2(a), for a</u>
 <u>movie theater use as defined in Planning Code Section 790.64, an Adult Entertainment use as defined</u>
- 25

1	in Planning Code Section 790.36, or Other Entertainment uses as defined in Planning Code Section							
2	790.38, that such use or feature will:							
3	(i) Not be located within 1,000 feet of another such use, if the							
4	proposed use or feature is included in zoning category an Adult Entertainment Use, as defined by							
5	Section 790.36 of this Code; and/or							
6	(ii) Not be open between two a.m. and six a.m.; and							
7	(iii) Not use electronic amplification between midnight and six							
8	a.m.; and							
9	(iv) Be adequately soundproofed or insulated for noise and							
10	operated so that incidental noise shall not be audible beyond the premises or in other sections							
11	of the building and fixed-source equipment noise shall not exceed the decibel levels specified							
12	in the San Francisco Noise Control Ordinance.							
13	(B) Notwithstanding the above, the <i>City</i> Planning Commission may							
14	authorize a conditional use which does not satisfy the criteria set forth in (5)(A)(ii) and/or							
15	(5)(A)(iii) above, if facts presented are such to establish that the use will be operated in such a							
16	way as to minimize disruption to residences in and around the district with respect to noise							
17	and crowd control.							
18	(C) The action of the Planning Commission approving a conditional use							
19	does not take effect until the appeal period is over or while the approval is under appeal.							
20	(6) With respect to applications for live/work units in RH, RM and RTO							
21	Districts filed pursuant to Section 209.9(f) or 209.9(h) of this Code, that:							
22	(A) Each live/work unit is within a building envelope in existence on the							
23	effective date of Ordinance No. 412-88 (effective October 10, 1988) and also within a portion							
24	of the building which lawfully contains at the time of application a nonconforming,							
25	nonresidential use;							

(B) There shall be no more than one live/work unit for each 1,000 gross
 square feet of floor area devoted to live/work units within the subject structure; and

3 (C) The project sponsor will provide any off-street parking, in addition
4 to that otherwise required by this Code, needed to satisfy the reasonably anticipated auto
5 usage by residents of and visitors to the project.

Such action of the *City* Planning Commission, in either approving or disapproving the
application, shall be final except upon the filing of a valid appeal to the Board of Supervisors
as provided in Section 308.1.

9 (d) **Conditions.** When considering an application for a conditional use as provided 10 herein with respect to applications for development of "dwellings" as defined in Chapter 87 of 11 the San Francisco Administrative Code, the Commission shall comply with that Chapter which 12 requires, among other things, that the Commission not base any decision regarding the 13 development of "dwellings" in which "protected class" members are likely to reside on 14 information which may be discriminatory to any member of a "protected class" (as all such 15 terms are defined in Chapter 87 of the San Francisco Administrative Code). In addition, when 16 authorizing a conditional use as provided herein, the *City* Planning Commission, or the Board 17 of Supervisors on appeal, shall prescribe such additional conditions, beyond those specified in 18 this Code, as are in its opinion necessary to secure the objectives of the Code. Once any 19 portion of the conditional use authorization is utilized, all such conditions pertaining to such 20 authorization shall become immediately operative. The violation of any condition so imposed 21 shall constitute a violation of this Code and may constitute grounds for revocation of the 22 conditional use authorization. Such conditions may include time limits for exercise of the 23 conditional use authorization; otherwise, any exercise of such authorization must commence 24 within a reasonable time.

(e) Modification of Conditions. Authorization of a change in any condition
 previously imposed in the authorization of a conditional use shall be subject to the same
 procedures as a new conditional use. Such procedures shall also apply to applications for
 modification or waiver of conditions set forth in prior stipulations and covenants relative
 thereto continued in effect by the provisions of Section 174 of this Code.

6 (f) **Conditional Use Abatement.** The Planning Commission may consider the 7 possible revocation of a conditional use or the possible modification of or placement of 8 additional conditions on a conditional use when the Planning Commission determines, based 9 upon substantial evidence, that the applicant for the conditional use had submitted false or 10 misleading information in the application process that could have reasonably had a substantial 11 effect upon the decision of the Commission or the conditional use is not in compliance with a 12 condition of approval, is in violation of law if the violation is within the subject matter 13 jurisdiction of the Planning Commission or operates in such a manner as to create hazardous, 14 noxious or offensive conditions enumerated in Section 202(c) if the violation is within the 15 subject matter jurisdiction of the Planning Commission and these circumstances have not 16 been abated through administrative action of the Director, the Zoning Administrator or other 17 City authority. Such consideration shall be the subject of a public hearing before the Planning 18 Commission but no fee shall be required of the applicant or the subject conditional use 19 operator.

(1) The Director of Planning or the Planning Commission may seek a public
hearing on conditional use abatement when the Director or Commission has substantial
evidence submitted within one year of the effective date of the Conditional Use authorization
that the applicant for the conditional use had submitted false or misleading information in the
application process that could have reasonably had a substantial effect upon the decision of
the Commission or substantial evidence of a violation of conditions of approval, a violation of

law, or operation which creates hazardous, noxious or offensive conditions enumerated in
 Section 202(c).

3 (2) The notice for the public hearing on a conditional use abatement shall be 4 subject to the notification procedure as described in Sections 306.3 and 306.8 except that 5 notice to the property owner and the operator of the subject establishment or use shall be 6 mailed by regular and certified mail.

7 In considering a conditional use revocation, the Commission shall consider (3) 8 whether and how the false or misleading information submitted by the applicant could have 9 reasonably had a substantial effect upon the decision of the Commission, or the Board of 10 Supervisors on appeal, to authorize the conditional use, substantial evidence of how any 11 required condition has been violated or not implemented or how the conditional use is in 12 violation of the law if the violation is within the subject matter jurisdiction of the Planning Commission or operates in such a manner as to create hazardous, noxious or offensive 13 14 conditions enumerated in Section 202(c) if the violation is within the subject matter jurisdiction 15 of the Planning Commission. As an alternative to revocation, the Commission may consider 16 how the use can be required to meet the law or the conditions of approval, how the 17 hazardous, noxious or offensive conditions can be abated, or how the criteria of Section 18 303(c) can be met by modifying existing conditions or by adding new conditions which could remedy a violation. 19

(4) Appeals. A decision by the Planning Commission to revoke a conditional
use, to modify conditions or to place additional conditions on a conditional use or a decision
by the Planning Commission refusing to revoke or amend a conditional use, may be appealed
to the Board of Supervisors within 30 days after the date of action by the Planning
Commission pursuant to the provisions of Section 308.1(b) The Board of Supervisors may
disapprove the action of the Planning Commission in an abatement matter by the same vote

necessary to overturn the Commission's approval or denial of a conditional use. The Planning
Commission's action on a conditional use abatement issue shall take effect when the appeal
period is over or, upon appeal, when there is final action on the appeal.

4 (5) **Reconsideration.** The decision by the Planning Commission with regards 5 to a conditional use abatement issue or by the Board of Supervisors on appeal shall be final 6 and not subject to reconsideration within a period of one year from the effective date of final 7 action upon the earlier abatement proceeding, unless the Director of Planning determines 8 that:

9 (A) There is substantial new evidence of a new conditional use
10 abatement issue that is significantly different than the issue previously considered by the
11 Planning Commission; or

12 (B) There is substantial new evidence about the same conditional use 13 abatement issue considered in the earlier abatement proceeding, this new evidence was not 14 or could not be reasonably available at the time of the earlier abatement proceeding, and that 15 new evidence indicates that the Commission's decision in the earlier proceeding has ha not 16 been implemented within a reasonable time or raises significant new issues not previously 17 considered by the Planning Commission. The decision of the Director of Planning regarding 18 the sufficiency and adequacy of evidence to allow the reconsideration of a conditional use 19 abatement issue within a period of one year from the effective date of final action on the 20 earlier abatement proceeding shall be final.

21

(g) Hotels and Motels.

(1) With respect to applications for development of tourist hotels and motels,
the Planning Commission shall consider, in addition to the criteria set forth in Subsections (c)
and (d) above:

25

1 (A) The impact of the employees of the hotel or motel on the demand 2 in the City for housing, public transit, childcare, and other social services. To the extent 3 relevant, the Commission shall also consider the seasonal and part-time nature of 4 employment in the hotel or motel; The measures that will be taken by the project sponsor to employ 5 (B) 6 residents of San Francisco in order to minimize increased demand for regional transportation; 7 and 8 (C) The market demand for a hotel or motel of the type proposed. 9 (2)Notwithstanding the provisions of <u>Sub-sections</u> Subsection (g)(1) above, the 10 Planning Commission shall not consider the impact of the employees of a proposed hotel or 11 motel project on the demand in the City for housing where:

- 12 (A) The proposed project would be located on property under the13 jurisdiction of the San Francisco Port Commission; and
- (B) The sponsor of the proposed project has been granted exclusive
 rights to propose the project by the San Francisco Port Commission prior to June 1, 1991.

16 (3)Notwithstanding the provisions of Subsection (g)(1) above, with respect to 17 the conversion of residential units to tourist hotel or motel use pursuant to an application filed 18 on or before June 1, 1990 under the provisions of Chapter 41 of the San Francisco 19 Administrative Code, the Planning Commission shall not consider the criteria contained in 20 Subsection (g)(1) above; provided, however, that the Planning Commission shall consider the 21 criteria contained in Subsection (g)(1) at a separate public hearing if the applicant applies for 22 a permit for new construction or alteration where the cost of such construction or alteration 23 exceeds \$100,000. Furthermore, no change in classification from principal permitted use to 24 conditional use in Section 216(b)(i) of this Code shall apply to hotels or motels that have filed

applications on or before June 1, 1990 to convert residential units to tourist units pursuant to
 Chapter 41 of the San Francisco Administrative Code.

3

. . .

4

(i) Formula Retail Uses.

5 (1) **Formula Retail Use.** A formula retail use is hereby defined as a type of 6 retail sales activity or retail sales establishment which has eleven or more other retail sales 7 establishments located in the United States. In addition to the eleven establishments, the 8 business maintains two or more of the following features: a standardized array of 9 merchandise, a standardized facade, a standardized decor and color scheme,-*a* uniform 10 apparel, standardized signage, a trademark or a servicemark.

(A) Standardized array of merchandise shall be defined as 50% or
 more of in-stock merchandise from a single distributor bearing uniform markings.

(B) Trademark shall be defined as a word, phrase, symbol or design, or
a combination of words, phrases, symbols or designs that identifies and distinguishes the
source of the goods from one party from those of others.

16 (C) Servicemark shall be defined as word, phrase, symbol or design, or
17 a combination of words, phrases, symbols or designs that identifies and distinguishes the
18 source of a service from one party from those of others.

(D) Decor shall be defined as the style of interior furnishings, which
 may include but is not limited to, style of furniture, wall coverings or permanent fixtures.

(E) Color Scheme shall be defined as selection of colors used
 throughout, such as on the furnishings, permanent fixtures, and wall coverings, or as used on
 the facade.

24 (F) (f) Facade shall be defined as the face or front of a building,
 25 including awnings, looking onto a street or an open space.

1 Uniform Apparel shall be defined as standardized items of $(G) \left(\frac{g}{g} \right)$ 2 clothing including but not limited to standardized aprons, pants, shirts, smocks or dresses, 3 hat, and pins (other than name tags) as well as standardized colors of clothing. 4 (H) (*h*) Signage shall be defined as business sign pursuant to Section 602.3 of the Planning Code. 5 6 (2) "Retail Sales Activity or Retail Sales Establishment." For the purposes of 7 subsection (i), a retail sales activity or retail sales establishment shall include the following 8 uses, as defined in Article 7 and Article 8 of this Code: "Bar," "Drive-up Facility," "Eating and 9 Drinking Use," "Liquor Store," "Sales and Service, Other Retail," "Restaurant," "Limited-10 Restaurant," "Take-Out Food," "Sales and Service, Retail," "Service, Financial," "Movie 11 Theater," and "Amusement and Game Arcade." 12 **Conditional Use Criteria.** With regard to a conditional use authorization (3)13 application for a formula retail use, the Planning Commission shall consider, in addition to the 14 criteria set forth in Subsection (c) above: 15 (A) The existing concentrations of formula retail uses within the district. (B) The availability of other similar retail uses within the district. 16 17 (C) The compatibility of the proposed formula retail use with the 18 existing architectural and aesthetic character of the district. 19 (D) The existing retail vacancy rates within the district. 20 (E) The existing mix of Citywide-serving retail uses and neighborhood-21 serving retail uses within the district. 22 Conditional Use Authorization Required. A Conditional Use (4) 23 Authorization shall be required for a formula retail use in the following zoning districts unless 24 explicitly exempted: (A) All Neighborhood Commercial Districts in Article 7; 25

1	(B) All Mixed Use-General Districts in Article 8 Section 840;
2	(C) All Urban Mixed Use Districts in Article 8 Section 843;
3	(D) RC-3 and RC-4 zoned parcels along Van Ness Avenue;
4	(D) All Residential-Commercial Districts as defined in Section 206.3;
5	(E) Japantown Special Use District as defined in Section 249.31;
6	(F) Chinatown Community Business District as defined in Section 810
7	Section 810.1;
8	(G) Chinatown Residential/Neighborhood Commercial District as
9	defined in Section 812.1;
10	(H) Western SoMa Planning Area Special Use District as defined in
11	802.5 . <u>823;</u>
12	(I) <u>Residential Transit-Oriented Districts as defined in 206.4 and 206.5;</u>
13	(J) Limited Conforming Use /Non-Conforming Use in RH-RM-RTO and RED
14	<u>Districts.</u>
15	(5) Formula Retail Uses Not Permitted. Formula Retail Uses are not
16	permitted in the following zoning districts:
17	(A) Hayes-Gough Neighborhood Commercial Transit District;
18	(B) North Beach Neighborhood Commercial District;
19	(C) Chinatown Visitor Retail District;
20	(D) Upper Fillmore District does not permit Formula Retail uses which are also
21	Restaurant or Limited-Restaurant uses as defined in Section 790.90 and 790.91;
22	(E) Broadway Neighborhood Commercial District does not permit Formula
23	Retail uses which are also Restaurant or Limited-Restaurant uses as defined in Section 790.90 and
24	<u>790.91;</u>
25	

1	(F) Mission Street Formula Retail Restaurant Subdistrict does not permit
2	Formula Retail uses which are also Restaurant or Limited-Restaurant uses as defined in Section 790.90
3	and 790.91;
4	(G) Geary Boulevard Formula Retail Pet Supply Store and Formula Retail
5	Eating and Drinking Subdistrict does not permit Formula Retail uses that are also either a Retail Pet
6	Supply Store or an Eating and Drinking use as set forth in Section 781.4;
7	(H) Taraval Street Restaurant Subdistrict does not permit Formula Retail uses
8	which are also Restaurant or Limited-Restaurant uses as defined in Section 790.90 and 790.91;
9	(6) Neighborhood Commercial Notification and Design Review. Any
10	building permit application for a "formula retail use" as defined in this section and located
11	within a Neighborhood Commercial District in Article 7 shall be subject to the Neighborhood
12	Commercial Notification and Design Review Procedures of Section 312 of this Code.
13	(7) Change in Use. A change from one formula retail use to another requires a
14	new Conditional Use Authorization, whether or not a Conditional Use Authorization would
15	otherwise be required by the particular change in use in question. This Conditional Use
16	Authorization requirement also applies in changes from one Formula Retail operator to
17	another within the same use category. A new Conditional Use Authorization shall not apply to
18	a change in a formula use retailer that meets the following criteria:
19	(A) the formula use operation remains the same in terms of its size,
20	function and general merchandise offering as determined by the Zoning Administrator, and
21	(B) the change in the formula retail use operator is the result of the
22	business being purchased by another formula retail operator who will retain all components of
23	the existing retailer and make minor alterations to the establishment(s) such as signage and
24	branding.
25	

25

The new operator shall comply with all conditions of approval previously imposed on the
existing operator, including but not limited to signage programs and hours of operation; and
shall conduct the operation generally in the same manner and offer essentially the same
services and/or type of merchandise; or seek and be granted a new Conditional Use
Authorization.

6 (8) **Determination of Formula Retail Use.** In those areas in which 7 "formula retail uses" are prohibited, any building permit application determined by the City to 8 be for a "formula retail use" that does not identify the use as a "formula retail use" is 9 incomplete and cannot be processed until the omission is corrected. Any building permit 10 approved that is determined by the City to have been, at the time of application, for a "formula 11 retail use" that did not identify the use as a "formula retail use" is subject to revocation at any 12 time. If the City determines that a building permit application or building permit subject to this Section of the Code is for a "formula retail use," the building permit application or holder bears 13 14 the burden of proving to the City that the proposed or existing use is not a "formula retail use." 15 (i) Large-Scale Retail Uses. With respect to applications for the establishment of 16 large-scale retail uses under Section 121.6, in addition to the criteria set forth in Subsections

17 (c) and (d) above, the Commission shall consider the following:

18 (<u>1</u> A) The extent to which the retail use's parking is planned in a manner that
 19 creates or maintains active street frontage patterns;

20 (<u>2</u> B) The extent to which the retail use is a component of a mixed-use project
 21 or is designed in a manner that encourages mixed-use building opportunities;

(<u>3</u> C) This <u>The</u> shift in traffic patterns that may result from drawing traffic to the
 location of the proposed use; and

24 $(\underline{4} \ \underline{D})$ The impact that the employees at the proposed use will have on the 25 demand in the City for housing, public transit, childcare, and other social services.

1

(k) Movie Theater Uses.

2 (1)With respect to a change in use or demolition of a movie theater use as 3 set forth in Sections 221.1, 703.2(b)(1)(B)(ii), 803.2(b)(21)(B)(iii) or 803.3(b)(1)(B)(ii), in 4 addition to the criteria set forth in Subsections (c) and (d) above, the Commission shall make 5 the following findings: 6 (A) Preservation of a movie theater use is no longer economically 7 viable and cannot effect a reasonable economic return to the property owner; 8 (i) For purposes of defining "reasonable economic return," the 9 Planning Commission shall be guided by the criteria for "fair return on investment" as set forth 10 in Section 228.4(a). 11 (B) The change in use or demolition of the movie theater use will not 12 undermine the economic diversity and vitality of the surrounding Neighborhood Commercial 13 District: and 14 (C) The resulting project will preserve the architectural integrity of 15 important historic features of the movie theater use affected. 16 **(I) Relocation of Existing General Advertising Signs pursuant to a General** Advertising Sign Company Relocation Agreement. 17 18 (1)Before the Planning Commission may consider an application for a 19 conditional use to relocate an existing lawfully permitted general advertising sign as 20 authorized by Section 611 of this Code, the applicant sign company must have: 21 (A) Obtained a current Relocation Agreement approved by the Board 22 of Supervisors under Section 2.21 of the San Francisco Administrative Code that covers the 23 sign or signs proposed to be relocated; and 24 Submitted to the Department a current sign inventory, site map, (B) 25 and the other information required under Section 604.2 of this Code; and

(C) Obtained the written consent to the relocation of the sign from the
 owner of the property upon which the existing sign structure is erected.

3 (D) Obtained a permit to demolish the sign structure at the existing4 location.

5 (2) The Department, in its discretion, may review in a single conditional use 6 application all signs proposed for relocation by a general advertising company or may require 7 that one or more of the signs proposed for relocation be considered in a separate application 8 or applications. Prior to the Commission's public hearing on the application, the Department 9 shall have verified the completeness and accuracy of the general advertising sign company's 10 sign inventory.

- (3) Only one sign may be erected in a new location, which shall be the same
 square footage or less than the existing sign proposed to be relocated. In no event may the
 square footage of several existing signs be aggregated in order to erect a new sign with
 greater square footage; provided however the square footage of one or more existing signs may be
 disaggregated in order to erect multiple smaller signs with lesser total square footage.
 (4) In addition to applicable criteria set forth in subsection (c) above, the
- Planning Commission shall consider the size and visibility of the signs proposed to be located
 as well as the following factors in determining whether to approve or disapprove a proposed
 relocation:
- 20 (A) The factors set forth in this subsection (A) shall weigh in favor of
 21 the Commission's approval of the proposed relocation site:
- (i) The sign or signs proposed for relocation are lawfully existing
 but are not in conformity with the sign regulations that existed prior to the adoption of
 Proposition G on March 5, 2002.
- 25

1 (ii) The sign or signs proposed for relocation are on a City list, if 2 any, of priorities for sign removal or signs preferred for relocation. 3 (iii) The sign or signs proposed for relocation are within, 4 adjacent to, or visible from property under the jurisdiction of the San Francisco Port 5 Commission, the San Francisco Unified School District, or the San Francisco Recreation and 6 Park Commission. 7 (iv) The sign or signs proposed for relocation are within, 8 adjacent to, or visible from an Historic District or conservation district designated in Article 10 9 or Article 11 of the Planning Code. 10 The sign or signs proposed for relocation are within, adjacent (v) 11 to, or visible from a zoning district where general advertising signs are prohibited. 12 (vi) The sign or signs proposed for relocation are within, 13 adjacent to, or visible from a designated view corridor. 14 (B) The factors set forth in this Subsection (B) shall weigh against the 15 Commission's approval of the proposed relocation: 16 (i) The sign or signs proposed for relocation are or will be 17 obstructed, partially obstructed, or removed from public view by another structure or by 18 landscaping. 19 (ii) The proposed relocation site is adjacent to or visible from 20 property under the jurisdiction of the San Francisco Port Commission, the San Francisco 21 Unified School District, or the San Francisco Recreation and Park Commission. 22 (iii) The proposed relocation site is adjacent to or visible from an 23 Historic District or conservation district designated in Article 10 or Article 11 of the Planning 24 Code. 25

1 (iv) The proposed relocation site is within, adjacent to, or visible 2 from a zoning district where general advertising signs are prohibited. 3 The proposed relocation site is within, adjacent to, or visible (v) 4 from a designated view corridor. 5 There is significant neighborhood opposition to the proposed (vi) 6 relocation site. 7 In no event may the Commission approve a relocation where: (5) (A) 8 The sign or signs proposed for relocation have been erected, 9 placed, replaced, reconstructed, or relocated on the property, or intensified in illumination or 10 other aspect, or expanded in area or in any dimension in violation of Article 6 of this Code or 11 without a permit having been duly issued *therefore*; or 12 (B) The proposed relocation site is not a lawful location under Planning 13 Code Section 611(c)(2); or 14 (C) The sign in its new location would exceed the size, height or 15 dimensions, or increase the illumination or other intensity of the sign at its former location; or 16 (D) The sign in its new location would not comply with the Code requirements for that location as set forth in Article 6 of this Code; or 17 18 (E) The sign has been removed from its former location; or (F) 19 The owner of the property upon which the existing sign structure is 20 erected has not consented in writing to the relocation of the sign. 21 The Planning Commission may adopt additional criteria for relocation of (6)general advertising signs that do not conflict with this Section 303(I) or Section 611 of this 22 23 Code. 24 **General Grocery Store Uses.** (m) 25

1 (1)With respect to a change in use or demolition of general grocery store use 2 as set forth in Sections 218.2, 703.2(b)(1)(B)(iii), 803.2(b)(1)(B)(iv) or 803.3 (b)(1)(B)(iii) which 3 use exceeds 5,000 gross square feet, in addition to the criteria set forth in Subsections (c) and 4 (d) above, the Commission shall make the following findings: 5 (A) Preservation of a general grocery store use is no longer 6 economically viable and cannot effect a reasonable economic return to the property owner. 7 The Commission may disregard the above finding if it finds that the change in use or 8 replacement structure in the case of demolition will contain a general grocery store that is of a 9 sufficient size to serve the shopping needs of nearby residents and offers comparable 10 services to the former general grocery store. 11 For purposes of defining "reasonable economic return," the (i) 12 Planning Commission shall be guided by the criteria for "fair return on investment" as set forth 13 in Section 228.4(a). 14 (B) The change in use or demolition of the general grocery store use 15 will not undermine the economic diversity and vitality of the surrounding neighborhood. 16 (n) Tobacco Paraphernalia Establishments. 17 (1)With respect to a Tobacco Paraphernalia Establishment, as set forth 18 defined in Section 227(v) of this Code, in addition to the criteria set forth in Subsections (c) and (d) above, the Commission shall make the following findings: 19 20 (A) The concentration of such establishments in the particular zoning 21 district for which they are proposed does not appear to contribute directly to peace, health, 22 safety, and general welfare problems, including drug use, drug sales, drug trafficking, other 23 crimes associated with drug use, loitering, and littering, as well as traffic circulation, parking, 24 and noise problems on the district's public streets and lots; 25

(B) The concentration of such establishments in the particular zoning
 district for which they are proposed does not appear to adversely impact the health, safety,
 and welfare of residents of nearby areas, including fear for the safety of children, elderly and
 disabled residents, and visitors to San Francisco; and

5 (C) The proposed establishment is compatible with the existing6 character of the particular district for which it is proposed.

7

(0)

Massage Establishments.

8 (1) With respect to Massage Establishments *that are subject to Conditional Use*9 *authorization*, as defined in Sections 218.1, 790.60, and 890.60 of this Code, in addition to the
10 criteria set forth in Subsection (c) above, the Commission shall make the following findings:

(A) Whether the applicant has obtained, and maintains in good
 standing, a permit for a Massage Establishment from the Department of Public Health
 pursuant to Section 1908 of the San Francisco Health Code;

14 (B) Whether the use's facade is transparent and open to the public. 15 Permanent transparency and openness are preferable. Elements that lend openness and 16 transparency to a facade include: i) active street frontage of at least 25' in length where 75% 17 of that length is devoted to entrances to commercially used space or windows at the 18 pedestrian eye-level; ii) windows that use clear, untinted glass, except for decorative or architectural accent; iii) any decorative railings or decorative grille work, other than wire mesh, 19 20 which is placed in front of or behind such windows, should be at least 75 percent open to 21 perpendicular view and no more than six feet in height above grade;

(C) Whether the use includes pedestrian-oriented lighting. Well lit
 establishments where lighting is installed and maintained along all public rights-of-way
 adjacent to the building with the massage use during the post-sunset hours of the massage
 use are encouraged:

(D) Whether the use is reasonably oriented to facilitate public access.
 Barriers that make entrance to the use more difficult than to an average service-provider in
 the area are to be strongly discouraged. These include (but are not limited to) foyers equipped
 with double doors that can be opened only from the inside and security cameras.

5

. . .

. . .

6

SEC. 304. PLANNED UNIT DEVELOPMENTS.

7 In districts other than C-3, the Eastern Neighborhoods Mixed Use Districts, the DTR 8 Districts, or the South of Market Mixed Use Districts, the Planning Commission may authorize 9 as conditional uses, in accordance with the provisions of Section 303, Planned Unit 10 Developments subject to the further requirements and procedures of this Section. After review 11 of any proposed development, the Planning Commission may authorize such development as 12 submitted or may modify, alter, adjust or amend the plan before authorization, and in 13 authorizing it may prescribe other conditions as provided in Section 303(d). The development 14 as authorized shall be subject to all conditions so imposed and shall be excepted from other 15 provisions of this Code only to the extent specified in the authorization.

16

(d) Criteria and Limitations. The proposed development must meet the criteria
applicable to conditional uses as stated in Section 303(c) and elsewhere in this Code. In
addition, it shall:

20 (1) Affirmatively promote applicable objectives and policies of the General21 Plan;

(2) Provide off-street parking adequate for the occupancy proposed;

(3) Provide open space usable by the occupants and, where appropriate, by
the general public, at least equal to the open spaces required by this Code;

25

22

1 (4)Be limited in dwelling unit density to less than the density that would be 2 allowed by Article 2 of this Code for a district permitting a greater density, so that the Planned 3 Unit Development will not be substantially equivalent to a reclassification of property;

4

In R Districts, include commercial uses only to the extent that such uses (5)5 are necessary to serve residents of the immediate vicinity, subject to the limitations for NC-1 6 Districts under this Code, and in RTO Districts include commercial uses only according to the 7 provisions of Section 230 of this Code;

8 (6)Under no circumstances be excepted from any height limit established by 9 Article 2.5 of this Code, unless such exception is explicitly authorized by the terms of this 10 Code. In the absence of such an explicit authorization, exceptions from the provisions of this 11 Code with respect to height shall be confined to minor deviations from the provisions for 12 measurement of height in Sections 260 and 261 of this Code, and no such deviation shall 13 depart from the purposes or intent of those sections;

14 (7)In NC Districts, be limited in gross floor area to that allowed under the floor 15 area ratio limit permitted for the district in Section 124 and Article 7 of this Code;

16 (8)In NC Districts, not violate the use limitations by story set forth in Article 7 17 of this Code; and

18 (9) In RTO and NCT Districts, include the extension of adjacent alleys or 19 streets onto or through the site, and/or the creation of new publicly-accessible streets or alleys 20 through the site as appropriate, in order to break down the scale of the site, continue the 21 surrounding existing pattern of block size, streets and alleys, and foster beneficial pedestrian 22 and vehicular circulation.

23

24

(10)Provide street trees as per the requirements of Section $\frac{143(i)}{138.1}$ of the Code.

25

1 (11)Provide landscaping and permeable surfaces in any required setbacks in 2 accordance with Section 132 (g) and (h).

3

. . .

4 SEC. 307. OTHER POWERS AND DUTIES OF THE ZONING ADMINISTRATOR.

5 In addition to those specified in Sections 302 through 306, and Sections 316 through 316.8 6 316.6 of this Code, the Zoning Administrator shall have the following powers and duties in 7 administration and enforcement of this Code. The duties described in this Section shall be 8 performed under the general supervision of the Director of Planning, who shall be kept 9 informed of the actions of the Zoning Administrator.

10

11 SEC. 309. PERMIT REVIEW IN C-3 DISTRICTS.

12 The provisions and procedures set forth in this Section shall govern the review of project 13 authorization and building and site permit applications for (1) the construction or substantial 14 alteration of structures in C-3 Districts, (2) the granting of exceptions to certain requirements 15 of this Code where the provisions of this Section are invoked, and (3) the approval of open 16 space and streetscape requirements of the Planning Code. When any action authorized by 17 this Section is taken, any determination with respect to the proposed project required or 18 authorized pursuant to CEQA may also be considered. This Section shall not require additional review in connection with a site or building permit application if review hereunder 19 20 was completed with respect to the same proposed structure or alteration in connection with a 21 project authorization application pursuant to Section 322.

- 22 **Exceptions.** Exceptions to the following provisions of this Code may be granted (a) 23 as provided in the code sections referred to below:
- 24

25

(1)Exceptions to the setback and rear vard requirements as permitted in Sections 132.1 and 134(d):

1 (2)Exceptions to the ground-level wind current requirements as permitted in 2 Section 148: 3 (3) Exceptions to the sunlight to public sidewalk requirement as permitted in 4 Section 146: 5 (4) Exceptions to the limitation on residential accessory parking as permitted 6 in Section 151.1(e); 7 Exceptions to the limitation on curb cuts for parking access as permitted in (5) 8 Section 155(r); 9 (6)Exceptions to the limitations on above-grade residential accessory parking 10 as permitted in Section 155(s); 11 Exceptions to the freight loading and service vehicle space requirements (7)as permitted in Section $\frac{161(h)}{161(i)}$; 12 13 (8)Exceptions to the off-street tour bus loading space requirements as 14 permitted in Section 162; 15 (9)Exceptions to the height limits for vertical extensions as permitted in 16 Section 260(b)(1)(G) and for upper tower extensions as permitted in Section 263.7; 17 (10)Exceptions to the height limits in the 80-130F and 80-130X Height and 18 Bulk Districts as permitted in Section 263.6 and in the 200-400S Height and Bulk District as permitted in Section 263.8; 19 20 (11)Exceptions to the bulk requirements as permitted in Sections 270 and 21 272. 22 (b) **Design Review.** In addition to the requirements set forth in this Code, additional 23 design requirements and limitations (hereafter referred to as modifications) may be imposed 24 on the following aspects of a proposed project, through the imposition of conditions, in order 25 to achieve the objectives and policies of the *Master General* Plan or the purposes of this Code:

(1) Building siting, orientation, massing and facade treatment, including
 proportion, scale, setbacks, materials, cornice, parapet and fenestration treatment, and design
 of building tops;

4 (2) Aspects of the project affecting views and view corridors, shadowing of
5 sidewalks and open spaces, openness of the street to the sky, ground-level wind current, and
6 maintenance of predominant streetwalls in the immediate vicinity;

7 (3) Aspects of the project affecting parking, traffic circulation and transit
8 operation and loading points;

9

(4) Aspects of the project affecting its energy consumption;

10 (5) Aspects of the project related to pedestrian activity, such as placement of 11 entrances, street scale, visual richness, location of retail uses, and pedestrian circulation, and 12 location and design of open space features;

(6) Aspects of the project affecting public spaces adjacent to the project, such
as the location and type of street trees and landscaping, sidewalk paving material, and the
design and location of street furniture as required by Section 138.1;

16 (7) Aspects of the project relating to quality of the living environment of
 17 residential units, including housing unit size and the provisions of open space for residents;

18 (8) Aspects of the design of the project which have significant adverse
19 environmental consequences;

(9) Aspects of the project that affect its compliance with the provisions of
 Sections 1109(c), 1111.2(c), 1111.6(c), and 1113 regarding new construction and alterations
 in conservation districts;

(10) Other aspects of the project for which modifications are justified because
of its unique or unusual location, environment, topography or other circumstances.

25 ...

1

(e) Hearing and Determination of Applications for Exceptions.

- 2 (1) Hearing. The Planning Commission shall hold a public hearing on an
 3 application for an exception as provided in Subsection (a).
- ٨

4 (2) **Notice of Hearing.** Notice of such hearing shall be mailed not less than 5 10 days prior to the date of the hearing to the project applicant, to property owners within 300 6 feet of the project that is the subject of the application, using for this purpose the names and 7 addresses as shown on the citywide Assessment Roll in the Assessor's Office, and to any 8 person who has requested such notice. The notice shall state that the written 9 recommendation of the Director of Planning regarding the request for an exception will be 10 available for public review at the office of the Planning Department.

(3) Decision and Appeal. The <u>Planning</u> Commission may, after public hearing and after making appropriate findings, approve, disapprove or approve subject to conditions, the application for an exception. The decision of the Planning Commission may be appealed to the Board of Appeals by any person aggrieved within 15 days after the date of the decision by filing a written notice of appeal with that Body, setting forth wherein it is alleged that there was an error in the interpretation of the provisions of this Code or abuse of discretion on the part of the Planning Commission.

(4) Decision on Appeal. Upon the hearing of an appeal, the Board of
Appeals may, subject to the same limitations as are placed on the Planning Commission by
Charter or by this Code, approve, disapprove or modify the decision appealed from. If the
determination of the Board differs from that of the Commission it shall, in a written decision,
specify the error in interpretation or abuse of discretion on the part of the Commission and
shall specify in the findings, as part of the written decision, the facts relied upon in arriving at
its determination.

25

(f) Administrative Approval of Design Review.

1 (1)Recommendations. If the Director of Planning determines that 2 modifications through the imposition of conditions are warranted as provided in Subsection 3 (b), or that the open space requirements or the streetscape requirements of the Planning 4 Code have not been complied with, the matter shall be scheduled for hearing before the 5 Planning Commission. If the Director determines that the open space and streetscape 6 requirements of the Planning Code have been complied with and the applicant does not 7 oppose the imposition of conditions which the Director has determined are warranted, the 8 applicant may waive the right to a hearing before the *Planning* Commission in writing and 9 agree to the conditions. The Zoning Administrator shall provide notice of the proposed 10 approval of the application according to the notice given for applications governed by 11 Subsection (d), so that any person seeking additional modifications or objecting to the open 12 space or streetscape requirements determination may make such a request for Planning 13 Commission review as provided in Subsection (g). If no request is made within 10 days of 14 such notice, the Zoning Administrator shall approve the application subject to the conditions. 15 (2)**Notice.** If the proposed application will be heard by the Planning

Commission, notice of such hearing shall be mailed not less than 10 days prior to the hearing to the project applicant, to property owners immediately adjacent to the site of the application using for this purpose the names and addresses as shown on the citywide Assessment Roll in the Assessor's Office, and to any person who has requested such notice. The notice shall state that the Director's written recommendation will be available for public review at the Planning Department.

(3) Commission Action. The Planning Commission may, after public hearing
 and after making appropriate findings, approve, disapprove or approve subject to conditions
 applications considered pursuant to Subsection (b) or for compliance with the open space and
 streetscape requirements of the Planning Code.

1

(g) Planning Commission Review Upon Request.

2 (1)**Requests.** Within 10 days after notice of the proposed approval has been 3 given, as provided in Subsection (d), any person may request in writing that the Planning 4 Commission impose additional modifications on the project as provided in Subsection (b) or 5 consider the application for compliance with the open space and streetscape requirements of 6 the Planning Code. The written request shall state why additional modifications should be 7 imposed notwithstanding its compliance with the requirements of this Code and shall identify 8 the policies or objectives that would be promoted by the imposition of conditions, or shall state 9 why the open space and streetscape requirements have not been complied with.

10 (2)**Commission Consideration.** The Planning Commission shall consider at 11 a public hearing each written request for additional modifications and for consideration of the 12 open space and streetscape requirements of the Planning Code compliance and may, by 13 majority vote, direct that a hearing be conducted to consider such modifications or 14 compliance, which hearing may be conducted at the same meeting that the written request is 15 considered and decided. Notice of such hearing shall be mailed to the project applicant, to 16 property owners immediately adjacent to the site of the application using for this purpose the 17 names and addresses as shown on the Citywide Assessment Roll in the Assessor's Office, to 18 any person who has requested such notice, and to any person who has submitted a request 19 for additional requirements. In determining whether to conduct such a hearing, the *Planning* 20 Commission shall determine whether, based upon a review of the project, reasonable grounds 21 exist justifying a public hearing in order to consider the proposed additional modifications and 22 the open space and streetscape requirements of the Planning Code compliance.

(3) Commission Action. If the <u>*Planning*</u> Commission determines to conduct a
 hearing to consider the imposition of additional modifications or the open space and
 streetscape requirements compliance, it may, after such hearing and after making appropriate

findings, approve, disapprove, or approve subject to conditions the building or site permit or
project authorization application. If the <u>*Planning*</u> Commission determines not to conduct a
hearing, the Zoning Administrator shall approve the application subject to any conditions
imposed by the Director of Planning to which the applicant has consented.

Mandatory Planning Commission Hearing for Projects Over 50,000 Square 5 (h) 6 Feet of Gross Floor Area or Over 75 Feet in Height. The Planning Commission shall hold a 7 public hearing not otherwise required by this Section on all building and site permit and 8 Section 309 applications for projects which will result in a net addition of more than 50,000 9 square feet of gross floor area of space or which will result in a building that is greater than 75 10 feet in height. Notice of such hearing shall be mailed not less than 10 days prior to the date of 11 the hearing to the project applicant, to property owners immediately adjacent to the site of the 12 application using for this purpose the names and addresses as shown on the citywide 13 Assessment Roll in the Assessor's Office, and to any person who has requested such notice.

(i) Imposition of Conditions, General. If, pursuant to the provisions of this Section,
the *City* Planning Commission determines that conditions should be imposed on the approval
of a building or site permit application, or Section 309 application and the applicant agrees to
comply, the *Planning* Commission may approve the application subject to those conditions,
and if the applicant refuses to so agree, the *Planning* Commission may disapprove the

19 application.

. . .

20

21 SEC. 309.2. PERMIT REVIEW IN THE EXECUTIVE PARK SPECIAL USE DISTRICT.

22

The provisions and procedures set forth in Section 309.1, applicable in Downtown Residential Districts, shall also apply in the Executive Park Special Use District (SUD) to achieve the objectives and policies of the General Plan and the purposes of this Code, including but not

1	limited to Section 249.54 and Section 263.27, except that Section 309.2(a) and (b) shall apply
2	instead of the provisions in Section 309.1(a) and (b), the provisions of Section 309.1(c) are
3	modified as provided in Section 309.2(c) and Section 309.1(e) is inapplicable in the SUD.
4	(a) Design Review.
5	(1) In addition to the standard permit review process, the design of projects for
6	all new construction shall be subject to design review and approval by Department staff. A
7	detailed design review will be initiated by Department staff working with the project sponsor, at
8	the time an application for Section 309.2 review or building permit is filed, and may take place
9	in advance of filing a building permit application. This comprehensive review shall resolve
10	issues related to the project's design, including the following:
11	(A) Overall building massing and scale;
12	(B) Architectural treatments, facade design and building materials;
13	(C) The design of lower floors, including building setback areas,
14	townhouse-style units and entries, and parking and loading access;
15	(D) The provision of required open space, both on- and off-site;
16	(E) Streetscape and other public improvements, including tree planting,
17	street furniture, and lighting and adherence to all relevant regulations, plans and guidelines;
18	(F) Circulation, including streets, alleys and mid-block pedestrian
19	pathways.
20	(2) For review of projects that include retail space as specified in Planning Code
21	Section 281 218 of 10,000 gross square feet or more, the Planning Commission shall consider
22	the criteria in Section 121.2(a)(1)-(3).
23	(3) Other changes necessary to bring a project into conformance with the
24	Executive Park Subarea Plan of the Bayview Hunters Point Area Plan, approved by the Board
25	of Supervisors on July 12, 2011, the Executive Park Design Guidelines, approved by the

Planning Commission by Resolution No. 18352 and incorporated by this reference into this
Section, and other elements and area plans of the General Plan. If the project sponsor
opposes project modifications and conditions recommended by the Director of Planning
pursuant to the design review, the Director shall prepare a report of recommended
modifications which shall be presented to the Planning Commission for a hearing pursuant to
Subsection (c) and which shall be available to the public upon mail notification of said hearing.
...

8 SEC. 312. PERMIT REVIEW PROCEDURES FOR ALL NC, *RED*, AND EASTERN 9 NEIGHBORHOODS MIXED USE DISTRICTS.

(a) Purpose. The purpose of this Section is to establish procedures for reviewing
building permit applications for lots in NC, <u>*RED*</u>, and Eastern Neighborhoods Mixed Use
Districts in order to determine compatibility of the proposal with the neighborhood and for
providing notice to property owners, occupants and residents neighboring the site of the
proposed project and to interested neighborhood organizations, so that concerns about a
project may be identified and resolved during the review of the permit.

16 (b) Applicability. Except as indicated herein, all building permit applications for 17 demolition, new construction, changes in use to a formula retail use as defined in Section 18 703.3 of this Code or alterations which expand the exterior dimensions of a building shall be subject to the notification and review procedures required by Subsection 312(d). Subsection 19 20 312(f) regarding demolition permits and approval of replacement structures shall apply to all 21 NC, RED, and Eastern Neighborhoods Mixed Use Districts. For the purposes of this Section, 22 addition to a building of the features listed in Section 136(c)(1) through 136(c)(24) and 23 136(c)(26) shall not be subject to notification under this Section.

(c) Changes of Use. In NC Districts, all building permit applications for a change of
use to a bar, as defined in Section 790.22, a liquor store, as defined in Section 790.55, a

1 walkup facility, as defined in Section 790.140, other large institutions, as defined in Section 2 790.50, other small institutions, as defined in Section 790.51, limited restaurant Limited 3 Restaurant, as defined in Section 790.90, a Restaurant, as defined in Section 790.91, a 4 massage establishment, as defined in Section 790.60, an outdoor activity, as defined in 5 Section 790.70, an adult or other entertainment use, as defined in Sections 790.36 and 6 790.38, or a fringe financial service use, as defined in Section 790.111, shall be subject to the 7 provisions of Subsection 312(d); provided, however, that a change of use from a Restaurant 8 to a Limited-Restaurant shall not be subject to the provisions of Subsection 312(d). In all RED 9 and Eastern Neighborhoods Mixed Use Districts all building permit applications for a change of 10 use from any one land use category to another land use category shall be subject to the provisions of Subsection 312(d). In addition, any accessory massage use in the Ocean 11 12 Avenue Neighborhood Commercial Transit District shall be subject to the provisions of 13 Subsection 312(d).

For the purposes of this Subsection, "land use category" shall mean those categories used to organize the individual land uses which appear in the use tables in Article 8, immediately preceding a group of individual land uses, and include the following: residential use, institutional use, retail sales and service use, assembly, recreation and entertainment use, office use, motor vehicle services use, industrial home and business service use, or other use.

20 ...

(g) Wireless Telecommunications Services Facility as Accessory Use, Notification
and Review Required. Building permit applications for new construction of a wireless
telecommunications services facility as an accessory use under Article 7 or 8 of the Planning
Code in all NC, *RED*, or Eastern Neighborhoods Mixed Use Districts shall be subject to the
notification and review procedures required by this Section.

1 SEC. 350. FEES, GENERAL.

2 ...

3

(g) Fee Adjustments.

- 4 (1) The Controller will annually adjust the fee amounts specified in Sections
- 5 $351 \underline{350} \underline{350} \underline{358}(d), (e), (f), (g), (h), (i) and Section 352(b), (d), (e), (g), (i), (j), (k), (l), (m), and Section$
- 6 353(a), (c), (d), and Section 355(a), (2), (3), (4), (5), (6), (7)(b), (c), (d), (e), and Section 356(c), (d),
- 7 (e), and Section 357 and Section 358 (a), (b), (c), (d) by the two-year average consumer price
- 8 index (CPI) change for the San Francisco/San Jose Primary Metropolitan Statistical Area

9 (PMSA). For a listing of the Department's current fees inclusive of annual indexing for inflation,

- 10 <u>reference the Schedule of Application Fees available on the Department website.</u>
- 11

12

13

17

18

SEC. 352. COMMISSION AND ZONING ADMINISTRATOR HEARING APPLICATIONS. (a) Conditional Use (Section 303), Planned Unit Development (Section 304).

- The initial fee amount is not to exceed 50% of the construction cost. <u>A \$111 surcharge shall be</u>
- *added to the fees for a conditional use or planned unit development to compensate the City for the costs*
- *of appeals to the Board of Supervisors.* 16

. . .

[Table omitted; no changes to Table]

- (n) *Conditional Use* Appeals to the Board of Supervisors:
- 19 (1) <u>The fee for appeals shall be \$521.00, plus any inflation indexing as described in</u>
 20

<u>Section 350(g)</u> \$500.00 for the appellant of a <u>conditional used authorization</u> <u>decision by the Planning</u> 21

- Commission as described in Section 308.1 or certain disapproval actions by the Historic Preservation
- 22 <u>Commission as described in Sections 1004.4, 1006, and 1006.7, decision</u> to the Board of
- 23 Supervisors; provided, however, that the fee shall be waived if the appeal is filed by a
- 24 neighborhood organization that: (1) has been in existence for 24 months prior to the appeal

25

1 filing date, (2) is on the Planning Department's neighborhood organization notification list, and 2 (3) can demonstrate to the Planning Director or his/her designee that the organization is 3 substantially affected by the proposed project.

4 Such fees shall be used to defray the cost of an appeal to the Planning (2)5 Department. At the time of filing an appeal, the Clerk of the Board of Supervisors shall collect 6 such fee and forward the fee amount to the Planning Department.

7

8

SEC. 355. PERMIT APPLICATIONS.

(a) Building permit applications for a change in use or alteration of an existing 9 building, to be collected by Central Permit Bureau; provided, however, that the fees charged 10 for Planning Department approval over-the-counter for the replacement of windows, roofs, 11 siding, and doors shall be reduced to ¹/₂ the fee set forth below. The Planning Department 12 initial fee amount shall not to exceed 50% of the construction cost; notwithstanding the 13 foregoing, - *applications* Applications for permit revisions are excluded from this limitation. 14 [Table omitted; no changes to table] 15 (1) Application with Verified Violations of this Code: The Planning Department 16 shall charge \$1,153.00 as an inspection fee for monitoring code violation abatements. 17 (2) Back-Check Fee for Permit Revisions: \$208.00 for the initial fee, plus time 18 and materials as set forth in Section 350(c), to be collected at time of permit issuance. 19 (3) Shadow Impact Fee for New Construction or Alteration Exceeding 40 Feet in 20 Height (Section 295): Additional \$477.00 plus time and materials as set forth in Section 21 350(c). 22 (4) Public Notification Fee for Projects Requiring Public Notice Pursuant to 23 Section 311: \$49.00, plus \$3.26 per envelope (subject to increase based on envelope and 24 postage costs). The City's reprographics department will print and mail public notices. 25

(5) Public Notification Fee for Projects Requiring Public Notice Pursuant to
 Section 312: \$49.00, plus \$1.13 per envelope (subject to increase based on envelope and
 postage costs). The City's reprographics department will print and mail public notices.
 (6) For projects with a construction cost of \$100,000,000.00 or more, the
 applicant shall be charged the permit fee for a project with a \$100,000,000.00 construction
 cost.

7 (7) Permits for solar panels and over-the-counter permits for solar equipment
8 installation shall be \$140.00 per permit.

9

. . .

10 SEC. 415.5. AFFORDABLE HOUSING FEE.

Except as provided in Section 415.5(g), all development projects subject to this Program
 shall be required to pay an Affordable Housing Fee subject to the following requirements:

(a) **Payment of a Fee.** Payment of a fee to the Development Collection Unit at DBI
for deposit into the Citywide Affordable Housing Fund for the purposes of that Fund.

(b) Amount of Fee. The amount of the fee which may be paid by the project sponsor
subject to this Program shall be determined by MOH utilizing the following factors:

17 (1) The number of units equivalent to the applicable percentage of the number 18 of units in the principal project. The applicable percentage shall be 20 percent or the 19 percentage that applied to the project if the project is subject to the requirements of an earlier 20 version of this Program due to the date it submitted its application. For the purposes of this 21 Section, the City shall calculate the fee using the direct fractional result of the total number of 22 units multiplied by the applicable percentage, rather than rounding up the resulting figure as 23 required by Section 415.6 $\frac{5}{(a)}$.

(2) The affordability gap using data on the cost of construction of residential
 housing from the "San Francisco Sensitivity Analysis Summary Report: Inclusionary Housing

Program" prepared by Keyser Marston Associates, Inc. in August 2006 for the Maximum
 Annual Rent or Maximum Purchase Price for the equivalent unit sizes. The Department and
 MOH shall update the technical report from time to time as they deem appropriate in order to
 ensure that the affordability gap remains current.

5 (3)Commencing on January 1, 2012, no later than January 1 of each year, 6 MOH shall adjust the fee. No later than November 1 of each year, MOH shall provide the 7 Planning Department, DBI, and the Controller with information on the adjustment to the fee so 8 that it can be included in the Planning Department's and DBI's website notice of the fee 9 adjustments and the Controller's Annual Citywide Development Fee and Development Impact 10 Requirements Report described in Section 409(b). MOH is authorized to develop an appropriate methodology for indexing the fee, based on adjustments in the costs of 11 12 constructing housing and in the price of housing in San Francisco. The method of indexing 13 shall be published in the Procedures Manual.

14

. . .

15 SEC. 416.3. APPLICATION OF AFFORDABLE HOUSING FEE REQUIREMENT.

The requirements of Sections 415.1 through 415.9 shall apply in the Market and Octavia
 Plan Area and the Upper Market NCD in addition to the following additional affordable housing
 requirement:

(a) Amount of Fee: All development projects that have not received Department or
 Commission approval as of the effective date of May 30, 2008 and that are subject to the
 Residential Inclusionary Affordable Housing Program shall pay an additional affordable
 housing fee per the fee schedule in Table 416.3A.
 TABLE 416.3A
 AFFORDABLE HOUSING FEE SCHEDULE IN THE MARKET AND OCTAVIA PROGRAM

25

AREA

1		Van Ness and Market		
2		Special Use District	NCT	RTO
3 4 5	Net addition of residential use or change of use to residential use	\$7.20/gross square foot	\$3.60/gross square foot	\$0.00/gross square foot
6 7 8 9	Replacement of, or change of use from, non-residential to residential use	\$3.80/gross square foot	\$0.20/gross square foot	\$0.00/gross square foot
10 11	Replacement of, or change of use from, PDR to residential use	\$5.50/gross square foot	\$1.90/gross square foot	\$0.00/gross square foot

12

419.1. FINDINGS.

. . .

14

13

A. (a) Need for New Housing and Other Land Uses. San Francisco is experiencing a 15 severe shortage of housing available to people at all income levels. In addition, San Francisco 16 has an ongoing affordable housing crisis. Many future San Francisco workers will be earning 17 below 80% of the area's median income, and even those earning moderate or middle 18 incomes, above the City's median, are likely to need assistance to continue to live in San 19 Francisco. In 2007, the median income for a family of four in the city was about \$86,000. Yet 20 median home prices suggest that nearly twice that income is needed to be able to a dwelling 21 suitable for a family that size. Only an estimated 10% of households in the city can afford a 22 median-priced home. 23

24

25

The Association of Bay Area Governments' (ABAG) Regional Housing Needs Determination (RHND) forecasts that San Francisco must produce over 31,000 new units in the next five years, or over 6,000 new units of housing annually, to meet projected needs. At least 60%, or over 18,000, of these new units should be available to households of very low, low, and moderate incomes. With land in short supply in the City, it is increasingly clear that the City's formerly industrial areas offer a critical source of land where this great need for housing, particularly affordable housing, can be partially addressed.

8

B. (b) Target Area For New Housing. San Francisco's Housing Element establishes 9 the Eastern Neighborhoods as a target area for development of new housing to meet San 10 Francisco's identified housing targets. The release of some of the area's formerly industrial 11 lands, no longer needed to meet current industrial or PDR needs, offers an opportunity to 12 achieve higher affordability, and meet a greater range of need. The Mission, Showplace 13 Square - Potrero Hill, East SoMa and Central Waterfront Area Plans of the General Plan 14 (Eastern Neighborhoods Plans) thereby call for creation of new zoning intended specifically to 15 meet San Francisco's housing needs, through higher affordability requirements and through 16 greater flexibility in the way those requirements can be met. 17

New affordable units are currently funded through a variety of sources, including inclusionary housing and in lieu fees leveraged by new market rate residential development pursuant to Sections 413 and 415; as well as City, State, and federal funding. Using these existing sources, the Planning Department projects that approximately 1,000 to 1,500 new units of affordable housing will be developed in the Eastern Neighborhoods.

Recognizing that this number of affordable units is not sufficient, the Plans call for further
 measures beyond the existing inclusionary requirements and Citywide funding, including new

funding sources for affordable housing programs such as an impact fee; and new zoning
districts in formerly industrial areas which require deeper affordability.

3

4

C. (c) Requirements for New Development To Contribute Towards Housing

Objectives. A key policy goal of the Eastern Neighborhoods Plans is to provide a significant amount of new housing affordable to low, moderate and middle income families and individuals, along with "complete neighborhoods" that provide appropriate amenities for these new residents. The Plans obligate all new development within the Eastern Neighborhoods to contribute towards these goals, by providing a contribution towards affordable housing needs and by paying for a reasonable share of their impact on the neighborhood's infrastructure.
 They further require new development in transitioning formerly industrial areas to contribute a higher share towards the City's exponentially high affordability needs.

To address the full range of housing needs of all income categories, including low, moderate
 and middle income families and individuals, the Plans provide programs which address all of
 these income levels, as follows:

16

12

(1) Low: Current housing programs funded by federal and State funds, private 17 equity raised through Low-Income Housing Tax Credits, and local funds such as inclusionary 18 in-lieu and Jobs-Housing Linkage fees and run by MOH and the San Francisco 19 Redevelopment Agency fund affordable housing primarily at very low and low income levels, 20 to households making below 80% of the area median income; but due to the low supply and 21 high costs of land in the City, are at a disadvantage for sites upon which to provide such 22 housing. An alternative to the city's Inclusionary Housing Program will allow developers to 23 dedicate sites for very low and low income level units. 24

25

(2) Moderate: The City's Inclusionary Housing Program funds affordable
 housing primarily at the moderate income levels through on-site provision of below-market
 rate units, to households making between 80% and 120% of the San Francisco median
 income. Continuation and expansion of the Inclusionary Housing Program will allow provision
 of these moderate income units to increase.

(3) Middle: The City has no current programs to fund affordable housing to
 those at "middle" income levels, below the 200% area median income level estimated to be
 required to purchase market rate housing yet above the 120% threshold required for the City's
 Inclusionary Housing Program. An alternative to the city's Inclusionary Housing Program will
 allow developers to provide "middle" income level units.

12 The Eastern Neighborhoods Plans structure requirements and fees by tiers to ensure 13 feasibility. This feasibility amount remains below the nexus established in the Residential 14 Nexus Analysis, April 2007, on file with the Planning Department. Within these districts, new 15 development of market-rate housing will be required to meet affordable housing requirements 16 above the City's ordinary affordable housing requirements for Residential and Live/Work 17 Development Projects (Section 415), as described in Sections 419A.2 419A.419.2-419.4 These 18 housing requirements may be met through increased inclusionary requirements under the 19 City's traditional Inclusionary Program, or through alternative methods contained herein. 20

21 SEC. 419.5. ALTERNATIVES TO THE INCLUSIONARY HOUSING COMPONENT.

22

6

(b) Rental Incentive. Qualified rental housing projects, as defined in Section 419A.2(g),
 419.2(a)(1) are allowed a reduction in their inclusionary housing requirements as follows:

25

. . .

1	(1) If the rental housing project chooses to meets its inclusionary housing
2	requirements through on-site construction, off-site construction, or an in-lieu fee, then the
3	project is entitled to a 3% reduction in the requirements specified above in subsection (a).
4	(2) If the rental housing project chooses to meet its inclusionary housing
5	requirements through the land dedication option for projects less than 30,000 square feet,
6	then the project is entitled to a 5% reduction in the requirements specified above in the
7	subsection (b)(2).
8	(3) In addition, a rental housing project shall receive a fee waiver from the
9	Eastern Neighborhood Public Benefit Fee as set forth in Section 427.3 in the amount of \$1.00
10	per gross square foot.
11	(4) No rental incentive shall be provided for project that chooses the land
12	dedication alternative for projects over 30,000 square feet.
13	
14	SEC. 423.3. APPLICATION OF EASTERN NEIGHBORHOODS INFRASTRUCTURE
15	IMPACT FEE.
16	
17	(c) Fee Calculation for the Eastern Neighborhoods Infrastructure Impact Fee.
18	For development projects for which the Eastern Neighborhoods Infrastructure Impact Fee is
19	applicable:
20	(1) Any net addition of gross square feet shall pay per the Fee Schedule in
21	Table 423.3A. and
22	(2) Any replacement of gross square feet or change of use shall pay per the
23	Fee Schedule in Table 423.3B.
24	
25	
	Supervisor Chu BOARD OF SUPERVISORS Page 142

1 2 FE	TABLE 423.3A FEE SCHEDULE FOR NET ADDITIONS OF GROSS SQUARE FEET IN THE EASTERN							
3	3 NEIGHBORHOODS PROGRAM PLAN AREAS							
4	Tier (<i>per Sec</i>.		Residential		Non-residential		<u>Net TIDF</u>	
5	4 23.3(a)) (per Sec.							
6	<u>423.2(a))</u>							
7	1		\$8/gsf	B/gsf \$6/gsf			<u>\$10/gsf</u>	
8 9	2		\$12/gsf		\$10/gsf		<u>\$10/gsf</u>	
10	3		\$16/gsf		\$14/gsf		<u>\$10/gsf</u>	
11				TABLI	E 423.3B			
12 FEE	E SCHEDU	LE FOR F	REPLACEM	IENT OF	USE OR CI	HANGE O	F USE IN 1	THE EASTERN
13			NEIGHB	ORHOOD	S PROGR	AM AREA		
14						PDR to Non-		
15 (<i>per Sec</i>	4 22.3(a))	Resident	ntial or Resider		ntial			residential
16		Non-resi	dential; or					
		Non-resi	dential to					
18 Non-res		Non-resi	dential					
19 201 \$0		\$0		\$2/gsf		\$5/gsf		\$3/gsf
		\$0	\$2/gsf		\$9/gsf		\$7/gsf	
22 3 \$0		\$0		\$2/gsf		\$13/gsf		\$11/gsf
23 24 25 Proje					Communi tide commu			d Fee Credits. the City. In

such a case, the City may enter into an In-Kind Improvements Agreement with the sponsor
and issue a fee waiver for the Eastern Neighborhoods Infrastructure Impact Fee from the
Planning Commission, subject to the following rules and requirements:

4 (1)Approval criteria. The City shall not enter into an In-Kind Agreement 5 unless the proposed in-kind improvements meet an identified community need as analyzed in 6 the Eastern Neighborhoods Community Improvements Program and where they substitute for 7 improvements that could be provided by the Eastern Neighborhoods Community Improvements 8 Public Benefits Fund (as described in Section 423.5). The City may reject in-kind improvements 9 if they are not consistent with the priorities identified in the Eastern Neighborhoods Area Plans 10 (Central Waterfront, East SoMa, Mission, and Showplace Square/Potrero Hill), by the 11 Interagency Plan Implementation Committee (see Section 36 of the Administrative Code), the 12 Eastern Neighborhoods Citizens Advisory Committee, or other prioritization processes related 13 to Eastern Neighborhoods Citizens community improvements programming. No physical 14 improvement or provision of space otherwise required by the Planning Code or any other City 15 Code shall be eligible for consideration as part of this In-Kind Improvements Agreement.

16 (2)**Valuation.** The Director of Planning shall determine the appropriate value of the proposed in-kind improvements. For the purposes of calculating the total value, the 17 18 project sponsor shall provide the Planning Department with a cost estimate for the proposed 19 in-kind improvement(s) from two independent sources or, if relevant, real estate appraisers. If 20 the City has completed a detailed site-specific cost estimate for a planned improvement this 21 may serve as one of the cost estimates provided it is indexed to current cost of construction. 22 Content of the In-Kind Improvements Agreement. The In-Kind (3)23 Improvements Agreement shall include at least the following items:

24 (<u>A</u> *i*) A description of the type and timeline of the proposed in-kind
25 improvements.

(<u>B</u> ii) The appropriate value of the proposed in-kind improvement, as
 determined in subsection (2) above.

3 (<u>C</u> *iii*) The legal remedies in the case of failure by the project sponsor
4 to provide the in-kind improvements according to the specified timeline and terms in the
5 agreement. Such remedies shall include the method by which the City will calculate accrued
6 interest.

7 (4) Approval Process. The Planning Commission must approve the material 8 terms of an In-Kind Agreement. Prior to the parties executing the Agreement, the City 9 Attorney must approve the agreement as to form and to substance. The Director of Planning 10 is authorized to execute the Agreement on behalf of the City. If the Planning Commission 11 approves the In-Kind Agreement, it shall waive the amount of the Eastern Neighborhoods 12 Infrastructure Impact Fee by the value of the proposed In-Kind Improvements Agreement as 13 determined by the Director of Planning. No credit shall be made for land value unless 14 ownership of the land is transferred to the City or a permanent public easement is granted, the 15 acceptance of which is at the sole discretion of the City. The maximum value of the In-Kind 16 Improvements Agreement shall not exceed the required Eastern Neighborhoods Infrastructure Impact Fee. 17

18 (5) Administrative Costs. Project sponsors that pursue an In-Kind
19 Improvements Agreement will be billed time and materials for any administrative costs that the
20 Planning Department or any other City entity incurs in negotiating, drafting, and monitoring
21 compliance with the In-Kind Improvements Agreement.

22

23 SEC. 423.5. THE EASTERN NEIGHBORHOODS PUBLIC BENEFITS FUND.

(a) There is hereby established a separate fund set aside for a special purpose entitled
the Eastern Neighborhoods Public Benefits Fund ("Fund"). All monies collected by the

Supervisor Chu BOARD OF SUPERVISORS

. . .

Development Fee Collection Unit at DBI pursuant to Section 423.3(*be*) shall be deposited in a
 special fund maintained by the Controller. The receipts in the Fund to be used solely to fund
 Public Benefits subject to the conditions of this Section.

- 4 (b) Expenditures from the Fund shall be recommended by the Planning Commission,5 and administered by the Board of Supervisors.
- 6 (1) All monies deposited in the Fund shall be used to design, engineer, acquire, 7 and develop and improve public open space and recreational facilities; transit, streetscape 8 and public realm improvements; and community facilities including child care and library 9 materials, as defined in the Eastern Neighborhoods Nexus Studies; or housing preservation 10 and development within the Eastern Neighborhoods Plan Area. Funds may be used for 11 childcare facilities that are not publicly owned or "publicly-accessible." Funds generated for 12 'library resources' should be used for materials in branches that directly service Eastern 13 Neighborhoods residents. Monies from the Fund may be used by the Planning Commission to 14 commission economic analyses for the purpose of revising the fee, and/or to complete an 15 updated nexus study to demonstrate the relationship between development and the need for 16 public facilities if this is deemed necessary.
- 17 (2) Funds may be used for administration and accounting of fund assets, for 18 additional studies as detailed in the Eastern Neighborhoods Public Benefits Program 19 Document, and to defend the Community Stabilization fee against legal challenge, including 20 the legal costs and attorney's fees incurred in the defense. Administration of this fund includes 21 time and materials associated with reporting requirements, facilitating the Eastern 22 Neighborhoods Citizens Advisory Committee meetings, and maintenance of the fund. All 23 interest earned on this account shall be credited to the Eastern Neighborhoods Public 24 Benefits Fund.
- 25

(c) Funds shall be deposited into specific accounts according to the improvement type
 for which they were collected. Funds from a specific account may be used towards a different
 improvement type, provided said account or fund is reimbursed over a five-year period of fee
 collection. Funds shall be allocated to accounts by improvement type as described below:

- 5 (1) Funds collected from all zoning districts in the Eastern Neighborhoods
 6 Program Area, excluding Designated Affordable Housing Zones shall be allocated to accounts
 7 by improvement type according to Table 423.5.
- 8 (2) Funds collected in designated affordable housing zones (Mission NCT and 9 MUR (as defined in 401), shall be allocated to accounts by improvement type as described in 10 Table 423.5A. The revenue devoted to affordable housing preservation and development shall 11 be deposited into a specific amount to be held by the Mayor's Office of Housing.
- A. All funds collected from projects in the Mission NCT that are
 earmarked for affordable housing preservation and development shall be expended on
 housing programs and projects within the Mission Area Plan boundaries.
- B. All funds collected from projects in the MUR that are earmarked for
 affordable housing preservation and development shall be expended on housing programs
 and projects shall be expended within the boundaries of 5th to 10th Streets/Howard to
 Harrison Streets.
- C. Collectively, the first \$10 million in housing fees collected between the
 two Designated Affordable Housing Zones shall be utilized for the acquisition and
 rehabilitation of existing housing.
- (3) All funds are supported by the Eastern Neighborhoods Nexus Studies, San
 Francisco Planning Department, Case No. 2004.0160, and monitored according to the
 Eastern Neighborhoods Area Plans Monitoring Program required by the Administrative Code
 Section 10E and detailed by separate resolution.

mprovement Type	Residential	Non-residential
Open space and recreational facilities	50%	7%
Fransit, streetscape and public realm mprovements	42%	90%
Community facilities (child care and ibrary materials)	8%	3%
<u>23.6A.423.5A</u> T BREAKDOWN OF EASTERN NEI BY IMPROVEMENT TYPE FOR DI		
mprovement Type	Residential	Non-residential
Affordable housing preservation and development	75%	n/a
Open space and recreational facilities	13%	7%
Transit, streetscape and public realm	10%	90%
mprovements		
	2%	3%
mprovements Community facilities (child care and	2%	3%
mprovements Community facilities (child care and ibrary materials)		
mprovements Community facilities (child care and		
mprovements Community facilities (child care and ibrary materials) EC. 424.6.2. APPLICATION OF TRAN		
mprovements Community facilities (child care and ibrary materials) EEC. 424.6.2. APPLICATION OF TRAN EE.	SIT CENTER DISTR	ICT OPEN SPACE IMP
mprovements Community facilities (child care and ibrary materials) EEC. 424.6.2. APPLICATION OF TRAN EE.	SIT CENTER DISTR	ICT OPEN SPACE IMP

a fee waiver for the Transit Center District Open Space Impact Fee from the Planning
 Commission, subject to the following rules and requirements:

3 (1) Approval Criteria. The City shall not enter into an In-Kind Agreement unless 4 the proposed in-kind improvements meet an identified community need as analyzed in the 5 Transit Center District Plan Implementation Program Document and where they substitute for 6 improvements that could be provided by the Transit Center District Open Space Fund (as 7 described in Section 424.6.4). The City may reject in-kind improvements if they are not 8 consistent with the priorities identified in the Transit Center District Plan, by the Interagency 9 Plan Implementation Committee (see Chapter 36 of the Administrative Code), or other 10 prioritization processes related to Transit Center District improvements programming. No 11 physical improvement or provision of space otherwise required by the Planning Code or any 12 other City Code shall be eligible for consideration as part of this In-Kind Improvements 13 Agreement.

For a development project on Assessor's Block 3720 Lot 009, an In-Kind Agreement may be approved which credits the project for public open space improvements constructed by either the sponsor of the development project or by the Transbay Joint Powers Authority, in accordance with the Transit Center District Plan Implementation Program Document.

(2) Valuation. The Director of Planning shall determine the appropriate value of
the proposed in-kind improvements. For the purposes of calculating the total value, the project
sponsor shall provide the Planning Department with a cost estimate for the proposed in-kind
improvement(s) from two independent sources or, if relevant, real estate appraisers. A
detailed site-specific cost estimate for a planned improvement prepared by the City or the
Transbay Joint Powers Authority may satisfy the requirement for cost estimates provided that
the estimate is indexed to current cost of construction.

25

(3) Content of the In-Kind Improvements Agreement. The In-Kind Improvements

1 Agreement shall include at least the following items:

2	(i) (A) A description of the type and timeline of the proposed in-kind
3	improvements.
4	(iii) (B) The appropriate value of the proposed in-kind improvement, as
5	determined in subsection (2) above.
6	(iii) (C) The legal remedies in the case of failure by the project sponsor to
7	provide the in-kind improvements according to the specified timeline and terms in the
8	agreement. Such remedies shall include the method by which the City will calculate accrued
9	interest.
10	
11	
12	SEC. 429.3. IMPOSITION OF PUBLIC ART FEE REQUIREMENT.
13	
14	
15	(d) Options to Fulfill Requirements.
16	(1) Non-Residential Development Projects. Non-residential buildings with
17	public open space requirements greater than 1,499 square feet but less than 3,000 square
18	feet that provide ground floor open space shall comply with Section 429.3 by providing on-site
19	public art of a value equivalent to the Public Art Fee; provided, however, that if the required
20	Public Art Fee exceeds \$500,000, only on-site public art valued at \$500,000 is required to be
21	provided on-site. Non-residential buildings with public open space requirements greater than
22	or equal to 3,000 square feet that provide ground floor open space shall comply with Section
23	429.3 by providing on-site public art of a value equivalent to the Public Art Fee; provided,
24	however, that if the required Public Art Fee exceeds \$750,000, only on-site public art valued
25	

1 at \$750,000 is required to be provided on-site. In any case where the Public Art Fee 2 requirement exceeds the amount required on-site, prior to issuance of a building or site permit 3 the project sponsor shall elect one of the following options to fulfill any requirements imposed 4 as a condition of approval and to notify the Arts Commission and the Department of their 5 choice: (a) to expend the remainder of the Public Art Fee on-site, or (b) to deposit the remainder of the 6 Public Art Fee into the Public Artwork Trust Fund established in Section 10.100-29 of the San 7 Francisco Administrative Code for the purposes set forth therein and in Section 429.5(b), including the 8 creation, installation, exhibition, conservation, preservation, and restoration of works of public art and 9 for capital improvements to non profit arts facilities ("In-Lieu Fee for Public Artwork Trust") within 10 the C-3 District or within a half mile of the boundary of the C-3 District or, if the project is within 11 another zoning district, within a half mile of the project boundary, or (c) to expend a portion of the remainder on-site and deposit the rest into the Public Artwork Trust Fund. 12 13 (A) to expend the remainder of the Public Art Fee on-site, or 14 (B) to deposit the remainder of the Public Art Fee into the Public Artwork Trust 15 Fund established in Section 10.100-29 of the San Francisco Administrative Code for the purposes set 16 forth therein and in Section 429.5(b), including the creation, installation, exhibition, conservation, 17 preservation, and restoration of works of public art and for capital improvements to non-profit arts 18 facilities ("In-Lieu Fee for Public Artwork Trust") within the C-3 District or within a half mile of the 19 boundary of the C-3 District or, if the project is within another zoning district, within a half mile of the 20 project boundary, or 21 (*C*) to expend a portion of the remainder on-site and deposit the rest into the 22 Public Artwork Trust Fund. 23 As provided in Section 402, the project sponsor shall pay the fee to the Development Fee Collection Unit at DBI. 24

(2) Residential Development Projects. Prior to issuance of a building or site
 permit for a residential development project subject to the requirements of Section 429.1 *et seq.*, the sponsor shall elect one of the options listed below to fulfill any requirements imposed
 as a condition of approval and to notify the Arts Commission and the Department of their
 choice of the following:

6 (A)(i) Option to Use 100% of Public Art Fee to Provide On-Site Public
7 Artwork. Unless otherwise provided below, the project sponsor may elect to provide on-site
8 public art of a value at least equivalent to the Public Art Fee.

9 (B)(iii) Option to Contribute 100% of Public Art Fee Amount to Public 10 Artwork Trust Fund. Effective on the effective date of Ordinance No. 62-12 for a project that 11 has not received its first construction document, and except as provided herein, the project 12 sponsor may pay the Public Art Fee for deposit in the Public Artwork Trust Fund established 13 in Section 10.100-29 of the San Francisco Administrative Code for the purposes set forth 14 therein and in Section 429.5(b), including the creation, installation, exhibition, conservation, 15 preservation, and restoration of works of public art and for capital improvements to nonprofit 16 arts facilities ("In-Lieu Fee for Public Artwork Trust") within the C-3 District or within a half mile 17 of the boundary of the C-3 District or, if the project is within another zoning district, within a 18 half mile of the project boundary. As provided in Section 402, the project sponsor shall pay the 19 fee to the Development Fee Collection Unit at DBI.

20 (C)(iiii)Option to Expend a Portion of the Public Art Fee Amount to 21 On-Site Public Artwork and the Remainder to the Public Artwork Trust Fund. Effective 22 on the effective date of Ordinance No. 62-12 a project that has not received its first 23 construction document may elect to expend a portion of the Public Art Fee for the acquisition 24 of On-Site Public Artwork that shall be subject to the requirements of subsection (d)(2)(a)(1)25 above regarding On-Site Public Artwork, and deposit the remaining balance of the Public Art

1	Fee into the Public Artwork Trust Fund. As provided in Section 402, the project sponsor shall
2	pay the fee to the Development Fee Collection Unit at DBI.
3	
4	
5	SEC. 429.5. ARTS COMMISSION PUBLIC ARTWORK TRUST FUND.
6	
7	(b) With the above objective, through a competitive public process the Public Artwork
8	Trust Fund shall be overseen by the Arts Commission and used to fund:
9	(1) (i) the creation, installation, and exhibition of temporary and permanent
10	public works of art in the public realm and within the C-3 District or within a half mile of the
11	boundary of the C-3 District or, if the project is within another zoning district, within a half mile
12	of the project boundary;
13	(2) (ii) the conservation, preservation, and restoration, but not maintenance of
14	temporary and permanent public works of art in the public realm and within the C-3 District or
15	within a half mile of the boundary of the C-3 District or, if the project is within another zoning
16	district, within a half mile of the project boundary;
17	(3) (iii) distribution of funds to San Francisco nonprofit arts entities and artists to
18	fund temporary public art projects, performance, film and video screenings, and capital
19	improvements for publicly accessible cultural facilities within the C-3 District or within a half
20	mile of the boundary of the C-3 District or, if the project is within another zoning district, within
21	a half mile of the project boundary; and
22	(4) (iv) the reasonable administrative expenses of the Arts Commission staff in
23	connection with administering compliance with the requirements of this Section on a time and
24	
25	

materials basis for managing projects funded through the Public Artworks Trust, not to exceed
 20% of the costs for any one project.

3 (c) The Arts Commission shall administer and expend the Public Artwork Trust Fund,
4 and shall have the authority to prescribe rules and regulations governing the Fund that are
5 consistent with this Section.

6

7 SEC. 606. RESIDENTIAL DISTRICTS.

. . .

8 Signs in R Districts, other than those signs exempted by Section 603 of this Code, shall
9 conform to the following provisions:

10

(b) Signs for Uses Permitted in R Districts. The following types of signs, subject to
the limitations prescribed for them, shall be the only signs permitted for uses authorized as
principal or conditional uses in R Districts, except that signs for any commercial
establishments so authorized in RC Districts shall be subject to the limitations of Paragraph
(c)(3) below.

16 (1) One nonilluminated or indirectly illuminated nameplate for each street 17 frontage of the lot, not exceeding a height of 12 feet, and having an area not exceeding one 18 square foot in RH Districts or two square feet in RM or RED Districts.

19 (2) One identifying sign for each street frontage of the lot, not exceeding a
20 height of 12 feet, and meeting the following additional requirements:

(A) In RH Districts: nonilluminated or indirectly illuminated only;
 maximum area 12 square feet;

(B) In *RM-1 <u>RM</u>* or RED Districts: maximum area eight square feet if
 directly illuminated, and 20 square feet if nonilluminated or indirectly illuminated.

1 (C) In RTO Districts: nonilluminated or indirectly illuminated only; 2 maximum area 12 square feet; signage related to commercial uses permitted under Sections 3 209.8(e) and 230 is regulated according to the provisions described in Section 230.

4

(3)One temporary nonilluminated or indirectly illuminated sale or lease sign 5 for each street frontage of the total parcel involved, not exceeding a height of 24 feet if 6 freestanding and not above the roofline if attached to a building, and having an area not 7 exceeding six square feet for each lot or for each 3,000 square feet in such total parcel, 8 whichever ratio permits the larger area, provided that no such sign shall exceed 50 square 9 feet in area and any such sign exceeding 18 square feet in area shall be set back at least 25 10 feet from all street property lines. Any sale or lease sign shall be removed within seven days 11 following removal of the property from the market.

12 (4)Temporary nonilluminated signs of persons and firms connected with work 13 on buildings under actual construction or alteration, giving their names and information 14 pertinent to the project, not exceeding a height of 12 feet, with the combined area of all such 15 signs not to exceed 10 square feet for each street frontage of the project.

16

. . .

SEC. 607 COMMERCIAL AND INDUSTRIAL DISTRICTS. 17

18 Signs in C, M, and PDR Districts, other than those signs exempted by Section 603 of this 19 Code, shall conform to the following provisions:

20 (a) General Advertising Signs. No general advertising sign shall be permitted in 21 any C-1 District or within 200 feet of the park known as Union Square and visible from said 22 park, except that a replacement sign of the same size or smaller, of the same type as defined 23 in this Code or as interpreted by the Zoning Administrator, and at the same approximate 24 location as an existing sign would be allowed within 200 feet of said park provided that the sign is otherwise permitted by the Planning Code, would cast no additional shadow upon 25

1 Union Square, has no intensification of lighting as determined by the Zoning Administrator,

2 and is not internally lighted or backlighted. Use of neon is not precluded by this provision.

- 3 Temporary general advertising signs determined by the Zoning Administrator to be at
- 4 pedestrian level and less than 50 square feet in size are not precluded by this provision.
- 5 (b) **Roof Signs.** Roof signs shall be permitted in all C, M and PDR Districts other 6 than C-1 only if Subsections (1) through (3) below are satisfied; except that a roof sign that is 7 designated historic pursuant to Section*s <u>303</u> and* <u>608.14</u> of this Code may be permitted without 8 regard to Subsections (1) through (3) below:
- 9

10

(1) The sign does not extend more than 25 feet above the roofline of the building on or over which the sign is placed; and

11 (2) All parts of the sign are within 25 feet of, and the sign is mounted at not 12 more than a 45-degree angle from, a wall of a building the roofline of which is at least as high 13 as the top of the sign; and

14 (3) Such wall forms a complete backdrop for the sign, as the sign is viewed
15 from all points from which the sign is legible from a public street or alley.

16

. . .

17 (d) Moving Parts. No sign shall have or consist of any moving, rotating, or otherwise
18 physically animated part (as distinguished from lights that give the appearance of animation
19 by flashing, blinking or fluctuating), except as follows:

20 (1) Moving or rotating or otherwise physically animated parts may be used for
21 the rotation of barber poles and the indication of time of day and temperature.

22 (2) In the case of a general advertising sign in C-2, C-3, C-M, M-1, M-2, and

23 PDR Districts, *except for signs located within 200 feet of the park known as Union Square and visible*

24 *from said park* and signs located so as to be primarily viewed by persons traveling on any

25 portion of a freeway, moving or otherwise physically animated parts may be used if such parts

do not exceed a velocity of one complete cycle in a four-second period where such parts
constitute less than 30 percent of the area of the sign or if, where such parts constitute a
greater area of the sign, they do not exceed a velocity of one complete cycle in a four-second
period and are stationary at least half of each eight-second period; except that signs
designated historic pursuant to Section *s 303 and* 608.14 of this Code may have such moving
features otherwise prohibited for signs located so as to be primarily viewed by persons
traveling on any portion of a freeway.

8 (3) Notwithstanding the type of signs permissible under Subparagraph (d), a
9 video sign is prohibited.

10 (4) Notwithstanding the type of signs permissible under Subparagraph (d)(2),
11 a sign that rotates is prohibited.

12

. . .

13

23

(g) Height and Extension Above Roofline.

(1) Signs Attached to Buildings. Except as provided in Section 260 for
historic signs in historic districts, no sign attached to a building shall extend or be located
above the roofline of the building to which it is attached; except that up to ½ the area of a
business sign attached to the street wall of a building may extend above the roofline, up to the
maximum height permitted for freestanding signs in the same district or 10 feet above the
roofline, whichever is the lesser. In addition, no sign attached to a building shall under any
circumstances exceed the following maximum heights:

- 21 In C-1: 40 feet;
- 22 In C-3: 100 feet;
 - In all other C<u>, and M, and Districts</u> <u>PDR Districts</u>: 60 feet.

The 100-foot height limitation stated herein shall not apply to the modification or replacement of any currently existing wall signs so long as such modified or replacement sign

1 is generally in the same location and not larger in surface area and projection than existing 2 signs being modified or replaced. Such signs may contain letters, numbers, a logo, service 3 mark and/or trademark and may be nonilluminated or indirectly illuminated.

4 (2)Freestanding Signs. The maximum height for freestanding signs shall be 5 as follows:

6	In C-1: 24 feet;
7	In C-2: 36 feet;
8	In all other C, M, and PDR Districts: 40 feet
9	

10

11 SEC. 608.13. RINCON HILL AREA.

12 Within the boundaries of the Rincon Hill Downtown Residential Mixed Use District set forth

13 in Section 249.1 of the City Planning Code and as designated on Sectional Map 1SUb of the Zoning

14 Map, 827 and generally bounded by Folsom Street, The Embarcadero, Bryant Street, and

15 Essex Street, notwithstanding any other provisions of this Code, the existing signs and/or sign

16 towers may be changed, modified or replaced provided that all the following criteria are met:

17 (a) Such changed, modified or replacement sign is in the same general location as 18 the existing signage;

The total area and height of the changed, modified or replacement sign is not 19 (b) 20 increased from the total area and height of the existing sign or sign tower;

21 (c) Such sign or sign tower may contain letters, numbers, a logo, service mark 22 and/or trademark, and may be nonilluminated, or directly or indirectly illuminated;

23 (d) Such sign or sign tower may only reflect the identity of the owner or a tenant of 24 the building, including a parent corporation, subsidiary and/or affiliate of the owner or of the 25 tenant.

1

2

13

SEC. 702.1. NEIGHBORHOOD COMMERCIAL USE DISTRICTS.

3 (a) The following districts are established for the purpose of implementing the 4 Commerce and Industry element and other elements of the General Plan, according to the objective and policies stated therein. Description and Purpose Statements outline the main 5 6 functions of each Neighborhood Commercial (NC) District in the Zoning Plan for San 7 Francisco, supplementing the statements of purpose contained in Section 101 of this Code. 8 The description and purpose statements and land use controls applicable to each of 9 the general and individual area districts are set forth in Sections 710.1 through 784 of this Code 10 for each district class. The boundaries of the various Neighborhood Commercial Districts are shown on the Zoning Map referred to in Sections 105 and 106 of this Code, subject to the 11 12 provisions of that Section.

Neighborhood Commercial General Area Districts Section 14 Number 15 NC-1 - Neighborhood Commercial Cluster District § 710 16 NC-2 - Small-Scale Neighborhood Commercial District § 711 17 NC-3 - Moderate-Scale Neighborhood Commercial District § 712 § 713 NC-S - Neighborhood Commercial Shopping Center District 18 NCT-1 Neighborhood Commercial Transit Cluster District <u>§ 733A</u> 19 <u>§ 734</u> NCT-2 Small Scale Neighborhood Commercial Transit District 20 <u>§ 731</u> NCT-3 - Moderate-Scale Neighborhood Commercial Transit District 21 Named Neighborhood Commercial Individual Area Districts Section 22 Number 23 § 714 **Broadway Neighborhood Commercial District** § 715 Castro Street Neighborhood Commercial District 24 Inner Clement Street Neighborhood Commercial District § 716 25

1	Outer Clement Street Neighborhood Commercial District	§ 717
2	Upper Fillmore Street Neighborhood Commercial District	§ 718
3	Haight Street Neighborhood Commercial District	§ 719
	Hayes-Gough Neighborhood Commercial Transit District	§ 720
4	Upper Market Street Neighborhood Commercial District	§ 721
5	North Beach Neighborhood Commercial District	§ 722
6	Polk Street Neighborhood Commercial District	§ 723
7	Sacramento Street Neighborhood Commercial District	§ 724
8	Union Street Neighborhood Commercial District	§ 725
9	Valencia Street Neighborhood Commercial District	§ 726
0	24th Street-Mission Neighborhood Commercial District	§ 727
1	24th Street-Noe Valley Neighborhood Commercial District	§ 728
	West Portal Avenue Neighborhood Commercial District	§ 729
2	Inner Sunset Neighborhood Commercial District	§ 730
3	Upper Market Street Neighborhood Commercial Transit District	§ 732
4	SoMa Neighborhood Commercial Transit District	735
5	Mission Street Neighborhood Commercial Transit District	736
6	Ocean Avenue Neighborhood Commercial Transit District	737
7	Noriega Street Neighborhood Commercial District	§ <u>739.1</u>
8	Irving Street Neighborhood Commercial District	§ 735 § <u>740.1</u>
	Taraval Street Neighborhood Commercial District	§ 736 § <u>741.1</u>
9	Judah Street Neighborhood Commercial District	§ 737 § <u>742.1</u>
20		

- (b) The following districts are Neighborhood Commercial Transit (NCT) Districts,
 including both general area districts and individual area districts identified by street or area
 name. These districts are a subset of the Neighborhood Commercial (NC) Districts.
- 24
- 25

Neighborhood Commercial Transit Districts Section Number

Number

2 <u>Mission Street Neighborhood Commercial Transit District</u> § 736Ocean Avenue Neighborhood Commercial Transit District§ 737	
Ocean Avenue Neighborhood Commercial Transit District 8 737	
3 Ocean Avenue Neignoornoou Commercial Transit District 9757	
Glen Park Neighborhood Commercial Transit District § 738	

NCT Districts are transit-oriented moderate- to high-density mixed-use neighborhoods 5 of varying scale concentrated near transit services. The NCT Districts are mixed use districts 6 that support neighborhood-serving commercial uses on lower floors and housing above. 7 These districts are well-served by public transit and aim to maximize residential and 8 commercial opportunities on or near major transit services. The district's form can be either 9 linear along transit-priority corridors, concentric around transit stations, or broader areas 10 where transit services criss-cross the neighborhood. Housing density is limited not by lot area, 11 but by the regulations on the built envelope of buildings, including height, bulk, setbacks, and 12 lot coverage, and standards for residential uses, including open space and exposure, and 13 urban design guidelines. Residential parking is not required and generally limited. Commercial 14 establishments are discouraged or prohibited from building accessory off-street parking in 15 order to preserve the pedestrian-oriented character of the district and prevent attracting auto 16 traffic. There are prohibitions on access (i.e. driveways, garage entries) to off-street parking 17 and loading on critical stretches of commercial and transit streets to preserve and enhance 18 the pedestrian-oriented character and transit function.

- 19
- 20 21

SEC. 702.3. NEIGHBORHOOD COMMERCIAL RESTRICTED USE SUBDISTRICTS.

In addition to the Neighborhood Commercial Use Districts established by Section 702.1 of this Code, certain Neighborhood Commercial Special Use Districts are established for the purpose of controlling the expansion of certain kinds of uses which if uncontrolled may adversely affect the character of certain Neighborhood Commercial Districts.

The purposes and provisions set forth in Sections 781.1 through 781.6, *and Sections 783* <u>786, and Sections 249.35-249.99</u> of this Code shall apply respectively within these districts. The
 boundaries of the districts are as shown on the Zoning Map as referred to in Section 105 of

4 this Code, subject to the provisions of that Section.

5	Neighborhood Commercial Restricted Use Subdistricts	Section Number
6	Taraval Street Restaurant Subdistrict	§ 781.1
7 8	Irving Street Restaurant Subdistrict	§ 781.2
9	Ocean Avenue Fast Food Subdistrict	§ 781.3
10	Geary Boulevard Formula Retail Pet Supply Store and Formula Retail Eating and Drinking Subdistrict	§ 781.4
11 12	Mission Street Formula Retail Restaurant Subdistrict	§ 781.5
13	North Beach Financial Service, Limited Financial Service, and	§ 781.6
14	Business or Professional Service Subdistrict	
15	Chestnut Street Financial	§ 781.7
16 17	Haight Street Alcohol Restricted Use District	§ 781.9
18	Divisadero Street Alcohol Restricted Use District	§ 783
19	Lower Haight Street Alcohol Restricted Use District	§ 784
20	Excelsior Alcohol Special Use District	§ 785
21 22	Lower Haight Tobacco Paraphernalia Restricted Use District	§ 786
23	Fringe Financial Service Restricted Use District	<u>§ 249.35</u>
24	Mission Alcohol Restricted Use District	<u>§ 249.60 (formerly</u> <u>781.8)</u>

-

1

2

3

4

5

6

7

8

SEC. 702.4. SPECIAL USE DISTRICTS.

In addition to the Neighborhood Commercial Use Districts and Neighborhood Commercial Special Use Districts established by Sections 702.1 and 702.2 of this Code, certain special use districts established in *Section 235 236 through 249.9 of* this Code are located within certain Neighborhood Commercial District boundaries. The designations, locations, and boundaries of the special use districts are as provided below.

Special Use Districts	Section Number
Fringe Financial Service Restricted Use District	§ 249.35
Third Street Special Use District	§ 249.14
Mission Alcohol Restricted Use District	§ 249.60 (formerly 781.8)
17th – Rhode Island Street Special Use District	§ 249.61 (formerly
	781.10)
Third Street Alcohol Restricted Use District	§ 249.62 (formerly 782)
Geary Boulevard/Divisadero Street Special Use District	§ 249.13
California Street & Presidio Avenue Community Central Special	§ 249.21
Use District	
Japantown Special Use District	§ 249.31
Fulton Street Grocery Store Special Use District	§ 249.35
Upper Market Special Sign District	§ 608.10

1 SEC. 703.2. USES PERMITTED IN NEIGHBORHOOD COMMERCIAL DISTRICTS.

A use is the specific purpose for which a property or building is used, occupied, maintained, or
leased. Whether or not a use is permitted in a specific district is set forth or summarized and
cross-referenced in <u>Article 7 Sections 710.1 through 730.95 o</u>f this Code for each district class.
...

6 (b) **Use Limitations.** The uses permitted in Neighborhood Commercial Districts are 7 either principal, conditional, accessory, or temporary uses as stated in this Section, and 8 include those uses set forth or summarized and cross-referenced in the zoning control 9 categories as listed in *paragraph (a) in Sections 710.1 through 737.1 of* this Code for each district 10 class.

11 (1) Permitted Uses. All permitted uses shall be conducted within an enclosed 12 building in Neighborhood Commercial Districts, unless otherwise specifically allowed in this 13 Code. Exceptions from this requirement are: uses which, when located outside of a building, 14 qualify as an outdoor activity area, as defined in Section 790.70 of this Code; accessory off-15 street parking and loading and other uses listed below which function primarily as open-air 16 uses, or which may be appropriate if located on an open lot, outside a building, or within a 17 partially enclosed building, subject to other limitations of this Article 7 and other sections of this Code. 18

19

20

21

22

23

No.	Zoning Control Category
.56	Automobile Parking
.57	Automotive Gas Station
.58	Automotive Service Station
.60	Automotive Wash
.61	Automobile Sale or Rental

25

24

Supervisor Chu BOARD OF SUPERVISORS

Page 165 1/28/2013

.81 Other Institutions, Large (selected) 1 .83 Public Use (selected) 2 .95 Community Residential Parking 3 If there are two or more uses in a structure and none is classified below under Section 4 703.2(b)(1)(C) of this Code as accessory, then each of these uses will be considered 5 separately as independent principal, conditional or temporary uses. 6 (A) Principal Uses. Principal uses are permitted as of right in a 7 Neighborhood Commercial District, when so indicated in Sections 710.1 through 737.1 [of this 8 Code-for each district class. 9 (B) Conditional Uses. Conditional uses are permitted in a Neighborhood 10 Commercial District when authorized by the Planning Commission; whether a use is 11 conditional in a given district is indicated in this Code. Sections 710.10 through 737.1. 12 Conditional uses are subject to the provisions set forth in Sections 178, 179, 303, and 316 13 through 316.6 of this Code. 14 (i) An establishment which sells beer or wine with motor vehicle 15 fuel is a conditional use, and shall be governed by Section 229. 16 (ii) Notwithstanding any other provision of this Article, a change in 17 use or demolition of a movie theater use, as set forth in Section 790.64, shall require 18 conditional use authorization. This Subsection shall not authorize a change in use if the new 19 use or uses are otherwise prohibited. 20 (iii) Notwithstanding any other provision of this Article, a change in 21 use or demolition of a general grocery store use, as defined in Section 790.102(a), which use 22 exceeds 5,000 gross square feet shall require conditional use authorization. This Subsection 23 shall not authorize a change in use if the new use or uses are otherwise prohibited. 24 25

(iv) Large-Scale Urban Agriculture, as defined in Section 102.35(b), shall require conditional
 use authorization.

3 (C) Accessory Uses. Except as prohibited in Section 728 and subject to 4 the limitations set forth below and in Sections 204.1 (Accessory Uses for Dwelling Units in R and NC Districts), 204.4 (Dwelling Units Accessory to Other Uses), and 204.5 (Parking and 5 6 Loading as Accessory Uses) of this Code, a related minor use which is either necessary to the 7 operation or enjoyment of a lawful principal use or conditional use, or is appropriate, incidental 8 and subordinate to any such use, shall be permitted as an accessory use when located on the 9 same lot. Any use which does not qualify as an accessory use shall be classified as a 10 principal or conditional use, unless it qualifies as a temporary use under Sections 205 through 11 205.4 of this Code. 12 No use will be considered accessory to a permitted principal or conditional use which involves 13 or requires any of the following: 14 (i) The use of more than 1/3 of the total floor area occupied by 15 such use and the principal or conditional use to which it is accessory, except in the case of 16 accessory off-street parking and loading and accessory wholesaling, manufacturing or 17 processing of foods, goods, or commodities; 18 (ii) Any Bar or Restaurant, or any other retail establishment which serves liquor for consumption on-site; 19 20 (iii) Any Take-Out Food use, as defined in Section 790.122, except 21 for a Take-Out Food use which occupies 1/3 of the total floor area or up to 500 s/f whichever 22 is more restrictive in a general grocery or specialty grocery store. This Take-Out Food use 23 includes the area devoted to food preparation and service and excludes storage and waiting 24 areas:

1 (iv) Any Take-Out Food use, as defined in Section 790.122, except 2 for a Take-Out Food use operating as a minor and incidental use within a Restaurant or 3 Limited-Restaurant use; 4 (v) The wholesaling, manufacturing or processing of foods, goods, 5 or commodities on the premises of an establishment which does not also use or provide for 6 retail sale of such foods, goods or commodities at the same location where such wholesaling, 7 manufacturing or processing takes place. 8 (vi) Any retail liquor sales, as defined in Section 790.55, except for 9 beer, wine, and/or liquor sales for the consumption off the premises with a State of California 10 Alcoholic Beverage Control ("ABC") Board License type 20 (off-sale beer and wine) or type 21 11 (off-sale general) which occupy less that 15% of the gross square footage of the 12 establishment (including all areas devoted to the display and sale of alcoholic beverages) in a 13 general grocery store or specialty grocery store, or Limited-Restaurant use (ABC license type 14 20 only). 15 (vii) Medical Cannabis Dispensaries as defined in 790.141. 16 The foregoing rules shall not prohibit take-out food activity which operates in conjunction with 17 a Limited-Restaurant or a Restaurant. A Limited-Restaurant or a Restaurant, by definition, 18 includes take-out food as an accessory and necessary part of its operation. 19 (*viii*)(*viii*) Any other entertainment use, as defined in Section 20 790.38, except for one that involves a Limited Live Performance Permit as set forth in Police 21 Code Section 1060 et seq. 22 (D) Temporary Uses. Temporary uses are permitted uses, subject to the 23 provisions set forth in Section 205 of this Code. 24 (2) Not Permitted Uses. 25

1 (A) Uses which are not specifically listed in this Article are not permitted 2 unless they gualify as a nonconforming use pursuant to Sections 180 through 186.1 of this 3 Code or are determined by the Zoning Administrator to be permitted uses in accordance with 4 Section 307(a) of this Code. 5 (B) No use, even though listed as a permitted use, shall be permitted in a 6 Neighborhood Commercial District which, by reason of its nature or manner of operation, 7 creates conditions that are hazardous, noxious, or offensive through the emission of odor, 8 fumes, smoke, cinders, dust, gas, vibration, glare, refuse, water-carried waste, or excessive 9 noise. 10 (C) The establishment of a use that sells alcoholic beverages, other than 11 beer and wine, concurrent with motor vehicle fuel is prohibited, and shall be governed by 12 Section 229. Except in the SoMa NCT, where these uses are permitted accessory uses. 13 14 SEC. 703.3. FORMULA RETAIL USES. Findings. 15 (a) 16 (1)San Francisco is a city of diverse and distinct neighborhoods identified in large part by the character of their commercial areas. 17 18 (2)San Francisco needs to protect its vibrant small business sector and 19 create a supportive environment for new small business innovations. One of the eight Priority 20 Policies of the City's General Plan resolves that "existing neighborhood-serving retail uses be 21 preserved and enhanced and future opportunities for resident employment in and ownership 22 of such businesses enhances." 23 (3)Retail uses are the land uses most critical to the success of the City's 24 commercial districts. 25

(4) Formula retail businesses are increasing in number in San Francisco, as
 they are in cities and towns across the country.

3 (5) Money earned by independent businesses is more likely to circulate within
4 the local neighborhood and City economy than the money earned by formula retail businesses
5 which often have corporate offices and vendors located outside of San Francisco.

6 (6) Formula retail businesses can have a competitive advantage over 7 independent operators because they are typically better capitalized and can absorb larger 8 startup costs, pay more for lease space, and commit to longer lease contracts. This can put 9 pressure on existing businesses and potentially price out new startup independent 10 businesses.

(7) San Francisco is one of a very few major urban centers in the State in
which housing, shops, work places, schools, parks and civic facilities intimately co-exist to
create strong identifiable neighborhoods. The neighborhood streets invite walking and
bicycling and the City's mix of architecture contributes to a strong sense of neighborhood
community within the larger City community.

16 (8) Notwithstanding the marketability of a retailer's goods or services or the 17 visual attractiveness of the storefront, the standardized architecture, color schemes, decor 18 and signage of many formula retail businesses can detract from the distinctive character of 19 certain Neighborhood Commercial Districts.

(9) The increase of formula retail businesses in the City's neighborhood
commercial areas, if not monitored and regulated, will hamper the City's goal of a diverse
retail base with distinct neighborhood retailing personalities comprised of a mix of businesses.
Specifically, the unregulated and unmonitored establishment of additional formula retail uses
may unduly limit or eliminate business establishment opportunities for smaller or mediumsized businesses, many of which tend to be non-traditional or unique, and unduly skew the

mix of businesses towards national retailers in lieu of local or regional retailers, thereby
 decreasing the diversity of merchandise available to residents and visitors and the diversity of
 purveyors of merchandise.

4 (10) If, in the future, neighborhoods determine that the needs of their
5 Neighborhood Commercial Districts are better served by eliminating the notice requirements
6 for proposed formula retail uses, by converting formula retail uses into conditional uses in their
7 district, or by prohibiting formula retail uses in their district, they can propose legislation to do
8 so.

9 (b) **Formula Retail Use.** Formula retail use is hereby defined as a type of retail sales 10 activity or retail sales establishment which, along with eleven or more other retail sales 11 establishments located in the United States, maintains two or more of the following features: a 12 standardized array of merchandise, a standardized facade, a standardized decor and color 13 scheme, a uniform apparel, standardized signage, a trademark or a servicemark.

14 (1) Standardized array of merchandise shall be defined as 50% or more of in 15 stock merchandise from a single distributor bearing uniform markings.

16 (2) Trademark shall be defined as a word, phrase, symbol or design, or a 17 combination of words, phrases, symbols or designs that identifies and distinguishes the 18 source of the goods from one party from those of others.

(3) Servicemark shall be defined as word, phrase, symbol or design, or a
combination of words, phrases, symbols or designs that identifies and distinguishes the
source of a service from one party from those of others.

(4) Decor shall be defined as the style of interior finishings, which may include
but is not limited to, style of furniture, wallcoverings or permanent fixtures.

24 (5) Color Scheme shall be defined as selection of colors used throughout,

such as on the furnishings, permanent fixtures, and wallcoverings, or as used on the facade.

(6) Facade shall be defined as the face or front of a building, including
 awnings, looking onto a street or an open space.

- 3 (7) Uniform Apparel shall be defined as standardized items of clothing
 4 including but not limited to standardized aprons, pants, shirts, smocks or dresses, hat, and
 5 pins (other than name tags) as well as standardized colors of clothing.
 - 6 (8) Signage shall be defined as business sign pursuant to Section 602.3 of
 7 the Planning Code.
- 8

9

. . .

(d) Formula Retail Uses Permitted. Any use permitted in *a Neighborhood*

Commercial District_in certain districts defined in Section 303(i)(5.A), which is *all also* a "formula
 retail use" as defined in this Section, is hereby permitted.

12 (e) **Formula Retail Use Prohibited.** Notwithstanding subsection (d), *any use*

13 permitted in the Hayes-Gough Neighborhood Commercial District, or the North Beach Neighborhood

14 *Commercial District, which is also a "formula retail use" as defined in this Section, is hereby*

15 prohibited. Any Restaurant, Limited-Restaurant permitted in the Upper Fillmore or Broadway

16 *Neighborhood Commercial District which is also a "formula retail use"* <u>certain districts may prohibit</u>

17 *formula retail uses or a subset of formula retail uses as described in this* Section <u>303(i)(5)</u> *is hereby*

- 18 *prohibited*.
- 19 (f) **Conditional Uses.** Notwithstanding subsections (d) or (e), *any use permitted in the*
- 20 Haight Street Neighborhood Commercial District, the Japantown Special Use District as defined in
- 21 Section 249.31, or in the Small-Scale Neighborhood Commercial District along Divisadero Street,
- 22 *bounded by Haight Street to the south and Turk Street to the north (Block 1128, Lot 20, Block 1129,*
- 23 Lots 93 106, Block 1153, Lots 1 4, 6, and 21 22 Block 1154, Lots 13 17B and 35 40, Block 1155,
- 24 Lots 16 21, Lots 23, 24, and 36 38, Block 1156, Lots 4 6, 8, 38 and 40 41, Block 1179, Lots 1 -
- 25 1C, 27, and 28, Block 1180, Lots 12 17, Block 1181, Lots 14 9, Block 1182, Lots 2 6, 8, 22 23, 30

	,, .,,,	IS I - IIA, DIOCK 1213, L e	ots 8 - 16, Block 1216, Lots 5, 1 and 17		
- 18, Block	1217, Lots 20 - 29, Block 12	18, Lots 1 - 8, 29, 32, and	l 50, Block 1237, Lots 1 - 7, Block		
1238, Lots	21 - 27, Block 1239, Lot 27, .	Block 1240, Lot 1), or in	the Neighborhood Commercial		
Cluster Di	stricts located at Cole and Ca	url Streets (Block 1267, L	ot 9, Block 1268, Lots 26, 27, 28 and		
29, Block I	271, Lots 24, 24A, 24B, 25 a	nd 26, Block 1272, Lots 1	1, 2, 3, 4, and 5, Block 1278, Lot 22),		
and at Parnassus and Stanyan Streets (Block 1276, Lot 21) a Conditional Use Authorization shall be					
required for a formula retail use in the zoning districts listed in Section 303(i)(4) unless explicitly					
exempted.					
which is al	so a "formula retail use" as a	lefined in this Section, is a	hereby permitted only as a conditional		
use. Additi	onal criteria to be used by	the Planning Commiss	ion when considering granting		
conditiona	al use permits to formula re	tail uses in these distri	cts are listed in Section 303(i).		
	SEC. 710. NEIGHBORHO	OD COMMERCIAL CI	USTER DISTRICT NC-1		
	ZO	NING CONTROL TAB	LE		
	ZO	NING CONTROL TAB	LE NC-1		
No.	ZOI Zoning Category	NING CONTROL TAB			
			NC-1		
	Zoning Category		NC-1		
BUILDIN	Zoning Category		NC-1		
BUILDIN 710.13	Zoning Category G STANDARDS	§ References	NC-1 Controls		
BUILDIN	Zoning Category G STANDARDS	§ References	NC-1 Controls		
BUILDIN 710.13	Zoning Category G STANDARDS	§ References	NC-1 Controls		
BUILDIN 710.13 	Zoning Category G STANDARDS Street Frontage	§ References § 145.1	NC-1 Controls Required § NC-1		

-60, Block 1201, Lots 1 - 4, 8 - 10, 39 - 54 and 57 - 61, Block 1202, Lots 2A, 2B, 2J and 7, Block 1203,

Supervisor Chu BOARD OF SUPERVISORS

	Amusement Ga Arcade (Mecha		§ 790.04 <u>§</u>790.4			
710.69B	Amusement De					
			•	<u>, ,</u> ,		
SEC. 711.	SMALL-SCALE N	NEIGHBOR	HOOD COMMERCI	AL DISTRIC	<u>T NC-2</u>	
ZONING C	ONTROL TABLE	-				
				NC-2		
No.	Zoning Catego	ory	§ References	Controls		
BUILDING	STANDARDS					
711.13	Street Frontage	e	§ <u>145.1</u>	Required §		
				NC-2		
No.	Zoning Categ	ory	§ References	Controls by Story		
			•			
RETAIL S	ALES AND SER	/ICE				
711.54	Massage Estal	blishment	§ 790.60,	C <u>#</u>		
			§ 1900 Health Code			
711.69B	Amusement G					
711.69B	Amusement G Arcade (Mecha Amusement De	anical	Health Code			
711.69B	Arcade (Mecha	anical	Health Code			
711.69B	Arcade (Mecha	anical	Health Code			
711.69B	Arcade (Mecha Amusement De	anical evices)	Health Code	DISTRICTS		
711.69B Article 7 Code	Arcade (Mecha Amusement De	anical evices)	Health Code <i>§ 790.04</i> – <u><i>§790.4</i></u>	DISTRICTS		

	i	1							
1	<u></u>								
2	<u>§ 711.54</u>	<u>§ 790.60,</u> <u>§ 1900</u> <u>MASSAGE ES</u>		<u>STABLISHMENT</u>					
3		Health Code	Contr	ols. Massage shall ge	enerally be s	ubject to Con	ditional		
4				ation. Certain excepti	•	-			
5				for massage are described in §790.60(c). When considering					
6				on for a conditional use permit pursuant to this subsection.					
7				v	* *				
8				ning Commission shall consider, in addition to the criteria Section 303(c), the additional criteria described in §303(o).					
9			usieu în sech	on sos(c), the uautilo		uescribed in s	<u>505(0).</u>		
10									
11	SEC. 712. MODERATE-SCALE NEIGHBORHOOD COMMERCIAL DISTRICT NC-3								
12	ZONING CONTROL TABLE								
13		_			NC-3				
14	No.	Zoning Category		§ References	Controls				
15	BUILDING STANDARDS								
16		Street Frontage		§ <u>145.1</u>	Require	d			
17	712.13								
18									
19		1			NC-3				
20	No.	Zoning Category		§ References	Controls by Story				
20									
21	RETAIL SALES AND SERVICE								
22				§ 790.60, § 1900	C <u>#</u>	C <u>#</u>			
24	712.54	Massage Establishment		Health Code					
25	712.69B	Amusement Game		<u>§ 790.04 §790.4</u>	С				
20									

	Arcade (Mec Amusement					
SPECIFIC PROVISIONS FOR NC-3 DISTRICTS						
Article 7	Other					
Code Section	Code Section	Zoning Con	trols			
<u></u>						
<u>§ 712.54</u>	<u>§ 790.60,</u> <u>§ 1900</u>	<u>MASSAGE ES</u>	<u>STABLISHMENT</u>			
	Health Code	Controls. Massage Establishments shall generally be subject				
		<u>Conditional U</u>	nditional Use authorization. Certain exceptions to the Conditional			
		<u>Use requirem</u>	ent for massage are	described in §7	790.60(c). W	<u>'hen</u>
		<u>considering a</u>	n application for a c	onditional use	permit pursi	uant to
		subsection, th	e Planning Commiss	sion shall consi	der, in addit	tion to
		<u>criteria listed</u>	in Section 303(c), th	ne additional cr	iteria descri	ibed in
		<u>§303(o).</u>				
		<u></u>				
SEC. 713. NEIGHBORHOOD COMMERCIAL SHOPPING CENTER DISTRICT NC-S						
		ZONIN	G CONTROL TAB	LE		
				NC-S		
No.	Zoning Category		§ References	Controls		

713.13	Street Frontage		§ <u>145.1</u>	Required	I		
				§ 145.1			
				NC-S			
No.	Zoning Cate	gory	§ References	Controls by Story			
RETAIL SA	LES AND SEF	RVICE					
713.54	Massage Establishment		§ 790.60, § 1900	C <u>#</u>	C <u>#</u>		
			Health Code				
713.69B	Amusement Game		§ 790.04 – <u>§790.4</u>	С			
					· · · ·		
•••							
SPECIFIC PROVISIONS FOR NC-S DISTRICTS							
Article 7	Other						
Section	Section	Zoning Con	trols				
<u>§ 713.54</u>	<u>§ 790.60,</u>						
	<u>§ 1900</u> Health Code	Contra	rala Maaaaa dallaan mille ka miliatta Candidan d				
	Use authorization. Certain exceptions to the Conditional Use						
			-				
		_					
		listed in Section	on 303(c), the additiond	al criteria d	escribed in §303(o).		
	713.13 No. RETAIL SAI 713.54 713.69B Article 7 Code Section	713.13 Street Fronta No. Zoning Cate No. Zoning Cate RETAIL SALES AND SEF 713.54 Massage Est 713.69B Amusement of Arcade (Mech Article 7 Other Code Section § 713.54 § 790.60, § 1900	713.13 Street Frontage Zoning Category No. Zoning Category RETAIL SALES AND SERVICE 713.54 Massage Establishment 713.69B Amusement Game Arcade (Mechanical Amusement Devices) SPECIFIC PROVI Article 7 Other Code Section Section Zoning Com § 790.60, § 1900 MASSAGE ES Lealth Code § 713.54 § 790.60, § 1900 Health Code Control Use authoriza requirement fe an application	713.13 Street Frontage § 145.1 No. Zoning Category § References No. Zoning Category § References RETAIL SALES AND SERVICE 713.54 Massage Establishment § 790.60, § 1900 713.69B Amusement Game Arcade (Mechanical Amusement Devices) § 790.04-§790.4 SPECIFIC PROVISIONS FOR NC-S D Article 7 Code Section Article 7 Code Section Other Code Section Zoning Controls \$ 713.54 § 790.60, § 1900 MASSAGE ESTABLISHMENT \$ 1900 Health Code Use authorization. Certain exception requirement for massage are describ an application for a conditional use p the Planning Commission shall construction	713.13 Street Frontage § 145.1 Required \$145.1 No. Zoning Category § References NC-S No. Zoning Category § References Controls RETAIL SALES AND SERVICE 713.54 Massage Establishment § 790.60, § 1900 C# 713.69B Amusement Game Arcade (Mechanical Amusement Devices) § 790.04-§790.4 C C SPECIFIC PROVISIONS FOR NC-S DISTRICTS Article 7 Code Section Other Code S713.54 § 790.60, § 1900 MASSAGE ESTABLISHMENT (Controls) MASSAGE ESTABLISHMENT (Controls)		

1 SEC. 714.1. BROADWAY NEIGHBORHOOD COMMERCIAL DISTRICT.

2 The Broadway Neighborhood Commercial District, located in the northeast quadrant of 3 San Francisco, extends along Broadway from *west east* of Columbus Avenue to Osgood Place. 4 It is part of a larger commercial area which includes North Beach to the north, Chinatown to 5 the south and west, and Jackson Square to the southeast. Broadway's fame and popularity as 6 a Citywide and regional entertainment district is derived from a concentration of nightclubs, 7 music halls, adult theaters, bars, and restaurants between Grant Avenue and Montgomery 8 Street. These places attract locals and visitors alike, mainly in the evening and late-night 9 hours. In addition to the entertainment and some retail businesses, Broadway contains many 10 upper-story residential hotels. Due to its proximity to downtown, there is strong pressure to 11 develop upper-story offices.

12 The Broadway District controls are designed to encourage development that is compatible 13 with the existing moderate building scale and mixed-use character, and maintain the district's 14 balance of entertainment uses, restaurants, and small-scale retail stores. New buildings 15 exceeding 40 feet in height will be carefully reviewed and rear yards at residential levels are 16 protected. Most commercial uses in new buildings are permitted at the first two stories. 17 Neighborhood-serving businesses are strongly encouraged. In order to protect the livability of 18 the area, limitations apply to new fast-food restaurants and adult entertainment uses at the 19 first and second stories, as well as late-night activity. Financial services are allowed on the 20 ground story subject to certain limitations. Nonretail offices are prohibited in order to prevent 21 encroachment of the adjoining downtown office uses. Due to the high traffic volume on 22 Broadway, most automobile and drive-up uses are prohibited in order to prevent further traffic 23 congestion. Parking garages are permitted if their ingress and egress do not disrupt the traffic 24 flow on Broadway.

1	Housing development in new buildings is encouraged above the second story. Existing						
2	housing is protected by limitations on demolitions and upper-story conversions.						
3	SEC. 714 BROADWAY NEIGHBORHOOD-COMMERCIAL DISTRICT						
4	ZONING CONTROL TABLE						
5							
6					Broadway		
7	No.	Zoning Cate	gory	§ References	Controls		
8	BUILDING	STANDARDS					
9							
10	714.13	Street Frontage		§ <u>145.1</u>	Requirec § 145.1	Required § 145.1	
11					Broadway		
12	No.	Zoning Category		§ References	Controls by Story		
13							
14	RETAIL SA	LES AND SER	VICE				
15	714.54	_Massage Establishment		§ 790.60,	C <u>#</u>	C <u>#</u>	
16				§ 1900 Health Code			
17	714.69B	Amusement (<u>§ 790.04 §790.4</u>	С		
18			Arcade (Mechanical Amusement Devices)				
19							
20	•••						
21	SPECIFIC P			NAY NEIGHBORHO		IERCIAL DI	STRICT
22	Article 7 Code	Other Code					
23	Section	Section	Zoning Cor	ntrols			
24	· · · ·		-				
25							

1	<u>§ 714.54</u>	<u>§ 790.60,</u>	MASSAGE ESTABLISHMENT
2		<u>§ 1900</u> <u>Health Code</u>	Controla Magagoo shall ocurrally be subject to Conditional
3			<u>Controls.</u> Massage shall generally be subject to Conditional
4			<u>Use authorization. Certain exceptions to the Conditional Use</u>
5			<u>requirement for massage are described in §790.60(c). When considering</u>
6			an application for a conditional use permit pursuant to this subsection,
7			the Planning Commission shall consider, in addition to the criteria
8			listed in Section 303(c), the additional criteria described in §303(o).
9			(1) the proposed garage opening/addition of off-street parking will
10	§ 722.94 714.94	§§ 150, 153- 157,	not cause the "removal" or "conversion of residential unit," as
11	<u>/////</u>	159- 160,	those terms are defined in Section 317 of this Code;
12		204.5	
13			(2) the proposed garage opening/addition of off-street parking will
14			not substantially decrease the livability of a dwelling unit without
15			increasing the floor area in a commensurate amount;
16			(3) the building has not had two or more "no-fault" evictions, as
17			defined in 37.9(a)(7)-(13) of the San Francisco Administrative
18			Code, with each eviction associated with a separate unit(s) within
19			the past ten years,
20			
21			(4) the garage would not front on a public right-of-way narrower
22			than 41 feet, and
23			(5) the proposed garage/addition of off-street parking installation
24			is consistent with the Priority Policies of Section 101.1 of this
25		1	

	ZONIN	IG CONTROL TABL	_E Castro	Stract	
No.	Zoning Category	§ References	Castro		
	STANDARDS	3 1010101000			
715.13	Street Frontage	§ <u>145.1</u>	Require § 145.1	ed	
COMMER	CIAL AND INSTITUTIONAL	STANDARDS AND	D USES		
· · · · 715.21 · · · ·	Use Size [Non-Residential]	§ 790.130	<i>C<u>#</u> 2,00</i> to 3,999	999 sq. ft.; 9 <i>sq. ft. <u>C 2,</u></i> 9 sq. ft.; 00 sq. ft. &	
			Castro		
No.	Zoning Category	§ References	Contro	Is by Stor	у
RETAIL S	ALES AND SERVICE		u.		
 715.54	Massage Establishment	§ 790.60, § 1900 Health Code	C <u>#</u>	C <u>#</u>	
 715.69B	Amusement Game Arcade (Mechanical Amusement Devices)	§ 790.04 <u>§790.4</u>			

1	Code Section	Code Section				
2	<u></u>		<u>MASSAGE ES</u>	<u>STABLISHMENT</u>		
3	<u>§ 715.54</u>	<u>§ 790.60,</u>	Contr	ols. Massage shall ger	arally be sui	hight to Conditional
4	<u></u>	<u>§ 1900</u> <u>Health Code</u>			·	-
5				ution. Certain exceptio		
6				-		50(c). When considering
7			an application	n for a conditional use	permit pursu	uant to this subsection,
8			the Planning	Commission shall cons	ider, in addi	tion to the criteria
9			<u>listed in Secti</u>	on 303(c), the addition	al criteria de	escribed in §303(o).
10						
11	SEC. 71	6. INNER CLE	MENT STRE	ET NEIGHBORHOO	D COMME	RCIAL DISTRICT
12				G CONTROL TABL		
13					Inner Cle	ement
14	No.	Zoning Cate	egory	§ References	Controls	
15	BUILDING	STANDARDS		•		
16					Required	
17	716.13	Street Fronta	age	<u>§ 145.1</u>	§ 145.1	
18					Inner Cle	ement
19						
19	No.	Zoning Cate	egory	§ References	Controls	by Story
20	No. 	Zoning Cate	egory	§ References	Controls	by Story
		Zoning Cate		§ References	Controls	by Story
20				§ 790.60,	Controls	by Story
20 21	 RETAIL SA		RVICE	-	Controls C <u>#</u>	by Story C <u>#</u>
20 21 22	 RETAIL SA	LES AND SEI	RVICE	§ 790.60, § 1900		

1	716.69B	Amusement Game Arcade (Mechanical		§ 790.04–<u>§</u>790.4			
2		Amusement					
3							
4							
5		SPECIFIC PROVISIONS FOR INNER CLEMENT					
6		NE	IGHBORHOO	DD COMMERCIAL DI	STRICT		
7	Article 7	Other					
8	Code Section	Code Section	Zoning Con	trols			
9	§ 716.41	§ 790.22	INNER CLE	MENT STREET LIQU		SES FOR	BARS
10			Boundaries	: Applicable to the Inne	er Clemen [.]	t Street	
11			Boundaries: Applicable to the Inner Clement Street Neighborhood Commercial District				
12			Controls:				
13				o allow wine and/or be	or hars to	seek an Al	BC license
14				at wine and beer (but			
15							
16			-	on the premises, a bar		-	
17				hitted as a conditional		C	
18				e criteria set forth in S	Section 303	3, the Planr	ning
19			Commission				
20			(1) The bar f	unction is operated as	a wine an	d beer bar	with an
21			ABC license	type 42, which may in	clude incic	lental food	services;
22			and				
23			(2) The estat	olishment maintains or	nly an ABC	license ty	pe 42.
23 24			Other ABC li	cense types, except th	nose that a	re included	d within
			the definition	of a Restaurant pursu	uant to § 7 9	90.61 <u>790.9</u>	<u>1</u> , are not
25							

No. BUILDING 717.13 	Zoning Cate STANDARDS Street Fronta	egory	§ References	E Outer Clement Controls Required § 145.1
BUILDING 717.13	STANDARDS	egory	§ References	Outer Clement Controls Required
BUILDING	STANDARDS	egory	§ References	Outer Clement Controls Required
BUILDING	-	egory		Outer Clement
	-	egory		Outer Clement
No	Zoning Cate			Outer Clement
	1	Lorini		
		ZONINO	G CONTROL TABL	
SEC. 71	7. OUTER CLE	EMENT STRE	ET NEIGHBORHO	OD COMMERCIAL DISTRICT
		listed in Section	on 303(c), the addition	nal criteria described in §303(o).
		<u>the Planning (</u>	Commission shall cons	sider, in addition to the criteria
		an application	<u>ı for a conditional use</u>	permit pursuant to this subsection,
		<u>requirement fo</u>	or massage are descri	bed in §790.60(c). When considering
			• •	ons to the Conditional Use
	<u>§ 1900</u> <u>Health Code</u>	Contro	ols. Massage shall ge	nerally be subject to Conditional
<u>§ 716.54</u>	<u>§ 790.60,</u>	MASSAGE ES	STABLISHMENT	
			criteria for any leng	0 17 7
				ment no longer comply with any
				Commission may consider vious conditional use
				f a conditional use authorization
			those uses subject	

1							
2	717.69B	Amusement		§ 790.04 ±- <u>790.4</u>			
3		Arcade (Med Amusement					
4		<u> </u>		•	•	•	
5		SPECIFIC P		FOR THE OUTER C	LEMENT S	TREET	
6	NEIGHBORHOOD COMMERCIAL DISTRICT						
7	Article 7	Other					
8	Code Section	Code Section	Zoning Con	trols			
9							
0	§ 717.68	§ 249.35		GE FINANCIAL SER	VICE RES	IRICIEDU	15E
1			DISTRICT (F	,			
2				The FFSRUD and i			
3				, the <i>Outtor</i> <u>Outer</u> CI	ement Stree	et Neighboi	hood
4			Commercial	District.			
5			Controls: W	ithin the FFSRUD ar	nd its 1/4 m	ile buffer, fr	inge
6			financial serv	rices are NP pursuar	nt to Sectior	n 249.35. C	outside the
7			FFSRUD and	d its 1/4 mile buffer,	fringe finand	cial service	s are P
8			subject to the	e restrictions set fort	h in Subsec	tion 249.35	5(c)(3).
9							
0	SEC. 71	8. UPPER FILI	LMORE STRE				STRICT
1			ZONING	G CONTROL TABLE	Ξ		
2					Upper Fi	llmore	
3	No.	Zoning Cate		§ References	Controls		
4	BUILDING	STANDARDS					
5							
	Supervisor Chu						

718.13	Street Front	age	§ <u>145.1</u>	Required		
				§ 145.1		
				Upper Fi	Ilmore Stre	et
No.	Zoning Cat	egory	§ References	Controls	by Story	
RETAIL S	ALES AND SE	RVICE				
718.54	Massage Es	stablishment	§ 790.60,	C <u>#</u>		
			§ 1900 Health Code			
718.69B	Amusement	Game	<u>§ 790.04 §790.4</u>			
	Arcade (Me Amusement					
					<u> </u>	
	SPECIFI		IS FOR UPPER FIL	LMORE ST	REET	
	N	EIGHBORHO	OD COMMERCIAL	DISTRICT		
Article 7	Other					
Code Section	Code Section	Zoning Cor	ntrols			
_ / Z						
714.43	§ 790.90		LMORE FORMULA		STAURANT	AND
714.44	§ 790.91	LIMITED-RE	ESTAURANT USES			

25

710 10		Doundarias	Linner Filmere N	
<u>718.43</u>			: Upper Fillmore N	
<u>718.44</u>				taurant and Limited-Restaurant
		Uses are NF	D.	
<u>§ 718.54</u>	<u>§ 790.60,</u> <u>§ 1900</u>	MASSAGE E	ESTABLISHMENT	
	<u>Health Code</u>	Contr	ols Massaga shall	generally be subject to Conditional
			-	tions to the Conditional Use
		<u>requirement f</u>	f <u>or massage are desc</u>	ribed in §790.60(c). When consider
		<u>an applicatio</u>	n for a conditional u	se permit pursuant to this subsection
<u></u>		<u>the Planning</u>	Commission shall co	onsider, in addition to the criteria
		<u>listed in Secti</u>	ion 303(c), the additi	onal criteria described in §303(o).
S	EC. 719. HAIGH			COMMERCIAL DISTRICT
S	EC. 719. HAIGH		IEIGHBORHOOD G CONTROL TAB	LE
S No.		ZONIN		
No.	EC. 719. HAIGH Zoning Cate	ZONIN egory	G CONTROL TAB	LE Haight Street
No.	Zoning Cate	ZONIN egory	G CONTROL TAB	LE Haight Street
No. BUILDING	Zoning Cate	ZONIN egory	G CONTROL TAB	LE Haight Street Controls
No. BUILDING	Zoning Cate	ZONIN egory	G CONTROL TAB	LE Haight Street
No. BUILDING	Zoning Cate	ZONIN egory	G CONTROL TAB	LE Haight Street Controls
No. BUILDING 719.13 	Zoning Cate G STANDARDS Street Fronta	ZONIN egory	G CONTROL TAB	LE Haight Street Controls Required \$145.1 Haight Street
No. BUILDIN 719.13	Zoning Cate	ZONIN egory	G CONTROL TAB	LE Haight Street Controls
No. BUILDING 719.13 No.	Zoning Cate G STANDARDS Street Fronta	ZONIN egory	G CONTROL TAB	LE Haight Street Controls Required \$145.1 Haight Street

				§ 790.60,	C <u>#</u>		
1				§ 1900			
2	719.54	Massage Est	ablishment	Health Code			
3							
4	719.69B	Amusement		§ 790.04 _ <u>§790.4</u>			
5		Arcade (Mec Amusement					
6				1	N		
7							
8		SPE	CIFIC PROVI	ISIONS FOR HAIGH	IT STREET		
9		NE	IGHBORHOO	DD COMMERCIAL I	DISTRICT		
10	Article 7	Other					
11	Code Section	Code Section	Zoning Con	trols			
12	<u></u>	<u>§ 790.60,</u>		<u>STABLISHMENT</u>			
13	§ 719.54	<u>§ 1900</u> Health Code					
14	<u>, , , , , , , , , , , , , , , , , , , </u>	<u></u>	<u>Contro</u>	ols. Massage shall ger	<u>ierally be sub</u>	pject to Cond	<u>ditional</u>
15			<u>Use authoriza</u>	ution. Certain exception	ons to the Con	ditional Use	<u>e</u>
16			<u>requirement f</u>	or massage are descrit	bed in <u>§</u> 790.6	0(c). When (<u>considering</u>
17			an application	n for a conditional use	permit pursu	antto this su	ubsection,
18			the Planning	Commission shall cons	sider, in addit	ion to the cr	<u>riteria</u>
19			listed in Section	on 303(c), the addition	al criteria de	<u>scribed in §</u>	<u>303(o).</u>
20		<u> </u>	I				
21	SEC. 72	20. HAYES-GC	UGH NEIGH	BORHOOD COMM		ANSIT DIS	TRICT
22			ZONIN	G CONTROL TABLI	Ξ		
23					Hayes-Go	bugh	
24	No.	Zoning Cate	gory	§ References	Controls		
25	BUILDING	STANDARDS					

1				
2	720.13	Street Frontage	<u>§ 145.1</u>	Required <u>§ <u>145.1</u></u>
3 4 5	720.13a	Street Frontage, Above- Grade Parking Setback and Active Uses	<u>§ 145.1</u>	Minimum 25 feet on ground floor, 15 feet on floors above § 145.1(c), (c)
5 6 7 8	720.13b	Street Frontage, Required Ground Floor Commercial	<u>§ 145.4</u>	Hayes Street; <i>Octavia Street, from Fell to</i> Hayes Streets portions of <u>Octavia Street</u> § 145.1(d), (e)
9 10 11	720.13c	Street Frontage, Parking and Loading Access Restrictions	<u>§ 155(r)</u>	NP: <u>portions of</u> Hayes Street <u>and Octavia Street, § <u>155</u>(r)</u>
12				Hayes-Gough Clement
13	No.	Zoning Category	§ References	Controls by Story
14 15	 RETAIL SAI	LES AND SERVICE		
16 17	720.54	_Massage Establishment	§ 790.60, § 1900 Health Code	C <u>#</u>
18 19	720.69B	Amusement Game Arcade (Mechanical Amusement Devices)	§ 790.04 – <u>§790.4</u>	
20				· · · ·
21			ISIONS FOR HAYES	COUCH
22				
23		NEIGHBORHOO	DD COMMERCIAL DI	STRICT
24				
25				

1 2	Article 7 Code Section	Other Code Section	Zoning Con	trols	
3	<u>§ 720.54</u>	<u>§ 790.60,</u>	MASSAGE E	<u>STABLISHMENT</u>	
4		<u>§ 1900</u> Health Code	Contra		n an lla ha an hia at ta Can ditian al
5					nerally be subject to Conditional
6				_	ons to the Conditional Use
7				-	bed in §790.60(c). When considering
8			an application	n for a conditional use	permit pursuant to this subsection,
9	<u></u>		the Planning	Commission shall con	sider, in addition to the criteria
10			listed in Section	on 303(c), the addition	nal criteria described in §303(o).
13 14	-		ZONING	G CONTROL TABL	E. Upper Market Street
15	No.	Zoning Cate	gory	§ References	Controls
16	BUILDING	STANDARDS			
17 18	721.13	Street Fronta	ige	§ <u>145.1</u>	Required § 145.1
19	721.13a	Street Fronta Grade Parkir	ng Setback	§ <u>145.1</u>	Minimum 25 feet on ground floor, 15 feet on floors above
20	704.40	and Active U		0.145.4	<u>§ 145.1(c), (e)</u>
21 22	721.13b	Street Fronta Required Gro Commercial		§ <u>145.4</u>	Market Street <u>§ <u>145.4</u></u>
23 24	721.13c	Street Fronta and Loading restrictions	• •	§ <u>155(r)</u>	§ <i>155(r)</i> NP: Market Street
25	No.	Zoning Cate	gory	§ References	Upper Market Street

1					Contro	ls by Story
2		•		•	•	
3	RETAIL SA	LES AND SEF	RVICE			
4	721.54	Massage Est	ablishment	§ 790.60, § 1900	C <u>#</u>	C <u>#</u>
5				Health Code		
6	721.69B	Amusement Arcade (Mec		§ 790.04 <u>§</u>790.4		
7		Amusement				
8						
9		SPECIEI		NS FOR UPPER MA		RFFT
10					_	
11		NE	IGHBORHOG		DISTRICT	
12	Article 7 Code	Other Code				
13	Section	Section	Zoning Con	trols		
14						
15	§ 721.44	§ 790.91				
16			UPPER MA	RKET STREET LIQU	JOR LICE	NSES FOR
17			RESTAURA	NTS		
18			Boundaries	: Applicable to the ϵ	astro <u>Uppe</u>	e <u>r Market</u> Street
19			Neighborhoo	od Commercial Distri	ct.	
20			Controls: A	Restaurant Use ma	y only add	ABC license types 47,
21						d level if, in addition to
22						nning Commission finds
23						Fide Eating Place, as
24			defined in Se	ection 790.142 of thi	s Code. Sl	hould a restaurant fail
25						

1					
1			to operate a	as a Bona Fide Eatir	ng Place for any length of time, the
2			conditional	use authorization sh	all be subject to immediate
3			revocation.		
4	<u>§ 721.54</u>	<u>§ 790.60,</u>	MASSAGE	<u>ESTABLISHMENT</u>	
5		<u>§ 1900</u> <u>Health Code</u>			
6					enerally be subject to Conditional
7			<u>Use authoriz</u>	zation. Certain except	ions to the Conditional Use
8			<u>requirement</u>	for massage are descr	ribed in §790.60(c). When considering
9			an application	on for a conditional us	e permit pursuant to this subsection,
10	<u></u>		<u>the Planning</u>	g Commission shall co	nsider, in addition to the criteria
11			<u>listed in Sec</u>	tion 303(c), the addition	onal criteria described in §303(o).
12			I		
13	S	FC. 722. NORT			OMMERCIAL DISTRICT
14	-				
				NG CONTROL TAB	LE
15					LE North Beach
15 16	No.	Zoning Cate		§ References	
		Zoning Cate	egory		North Beach
16 17		_	egory		North Beach
16 17 18	BUILDING	_	egory		North Beach Controls Required
16 17 18 19	BUILDING	STANDARDS	egory	§ References	North Beach Controls
16 17 18 19 20	BUILDING	STANDARDS	egory	§ References	North Beach Controls Required
16 17 18 19 20 21	BUILDING	STANDARDS	egory age	§ References	North Beach Controls Required § 145.1
16 17 18 19 20 21 22	BUILDING 722.13 	Street Fronta	egory age	§ References	North Beach Controls Required § 145.1 North Beach
16 17 18 19 20 21 22 23	BUILDING 722.13 No.	Street Fronta	egory	§ References	North Beach Controls Required § 145.1 North Beach
16 17 18 19 20 21 22	BUILDING 722.13 No.	Street Fronta	egory	§ References	North Beach Controls Required § 145.1 North Beach

1	722.40	Other Retail	Sales and	<u>§ 790.102</u>	<u>₽ # </u> <u>P</u>	<u>₽ # </u> <u>P</u>	
2		[Not Listed Below]					
3							
4	722.54	Massage Est	ablishment	<u>§ 790.60,</u>	C <u>#</u>		
5				<u>§ 1900</u> <u>Health Code</u>			
6	722.69B	Amusement		§ 790.04 <u>§790.4</u>			
7		Arcade (Mec Amusement					
8				-	0		
9							
10		SPE	ECIFIC PROV	ISIONS FOR NORTH	BEACH		
11		NE	IGHBORHOO	DD COMMERCIAL DI	STRICT		
12	Article 7	Other					
13	Code Section	Code Section	Zoning Con	trols			
14			NORTH BEA	ACH SPECIAL USE D	ISTRICT		
15	§ 722.43	§ <u>780.3</u>	Boundaries	: North Beach NCD.			
16 17	§ 722.44		Controls: R	estaurants and Limite	d-Restaura	ants as defi	ned in
18			Sections 790).90 and 790.91 of this	s Code and	d Bars as d	efined in
19			Section 780.	22	mitted as a	a conditiona	al use on
20			the first story	if, in addition to the c	riteria set f	forth in Sec	tion 303,
21			the Planning	Commission finds that	at the Rest	aurant, Lim	nited-
22			Restaurant,	or Bar does not occup	y:		
23			(1) a space t	hat is currently or was	last occup	pied by a B	asic
24			Neighborhoo	od Sale or Service, as	defined in	Section 78	0.3(b), or
25			by a permitte	ed principal use under	Section 72	22 (North B	Beach

1			Controls); or					
2			(2) a vacant	space last occupied b	by a nonconforming use or a			
3			permitted co	ermitted conditional use under Section 722 (North Beach				
4			Controls) tha	t has been discontinu	ied or abandoned pursuant to			
5			Section 186.	1(d) or Section 178(d) of this Code.			
6	<u></u>							
7	<u>§ 722.54</u>	<u>§ 790.60,</u>	MASSAGE ES	TABLISHMENT				
8		<u>§ 1900</u> Health Code						
9			<u>Contro</u>	ols. Massage shall gene	erally be subject to Conditional			
10			<u>Use authoriza</u>	e authorization. Certain exceptions to the Conditional Use				
11			<u>requirement fo</u>	quirement for massage are described in §790.60(c). When considering				
12			an application	application for a conditional use permit pursuant to this subsection,				
13			the Planning (e Planning Commission shall consider, in addition to the criteria				
14			<u>listed in Sectio</u>	ection 303(c), the additional criteria described in §303(o).				
15								
16	05							
17	35	C. 723. PULP			IMERCIAL DISTRICT			
18			ZONING	G CONTROL TABLE				
	No	Zowing Coto		6 Deferences	Polk Street			
19	No.	Zoning Cate	egory	§ References	Controls			
20		STANDARDS						
21								
22	723.13	Street Fronta	age	§ <u>145.1</u>	Required			
23					§ 145.1			
24					Polk Street			
25	No.	Zoning Cate	gory	§ References	Controls by Story			

1							
2	RETAIL SALES AND SERVICE						
3							
4	723.54	Massage Establishment	§ 790.60,	C <u>#</u>			
5			§ 1900 Health Code				
6							
7	723.69B	Amusement Game	§ 790.04 _§790.4				
8		Arcade (Mechanical Amusement Devices)					
9	L		<u> </u>	<u> </u>			

10 ...

11 SPECIFIC PROVISIONS FOR POLK STREET NEIGHBORHOOD COMMERCIAL DISTRICT

12 13	Article 7 Code Section	Other Code Section	Zoning Controls
14			
15	§ 723.54	§ 790.60,	MASSACE ESTADI ISHMENT
16	<u>§ 723.34</u>	<u>§ 790.00,</u> <u>§ 1900</u>	<u>MASSAGE ESTABLISHMENT</u>
17		<u>Health Code</u>	Controls. Massage shall generally be subject to Conditional
18			Use authorization. Certain exceptions to the Conditional Use
19			requirement for massage are described in §790.60(c). When considering
20			an application for a conditional use permit pursuant to this subsection,
21			the Planning Commission shall consider, in addition to the criteria
22			listed in Section 303(c), the additional criteria described in §303(o).
23	• • •		

- 24
- 25

1

SEC. 724. SACRAMENTO STREET NEIGHBORHOOD COMMERCIAL DISTRICT

		ZONIN	G CC	NTROL TABLE		1		
						Sacra	imento S	street
No.		Zoning Category		§ References	Controls			
BUILDIN	G STAI	NDARDS				1		
724.13		Street Frontage		§ <u>145.1</u>	Required § 145.1		.1	
No.		Zoning Category		§ References	Union Street			
					Controls by Stor		tory	
						0		
RETAIL	SALES	AND SERVICE						
724.69B		Amusement Game		§ 790.04				
		Arcade (Mechanica	I	<u>§ 790.4</u>				
		Amusement Device	s)					
		•		•		1	<u> </u>	
SI	EC. 725	. UNION STREET N	EIGH	BORHOOD COMM	ERCI	AL DIS	TRICT	
		ZONIN	G CC	NTROL TABLE				
					Unic	on Stre	et	
No.	Zoni	ng Category	§ Re	ferences	Con	trols		
BUILDING								1

1								1
2				0.145.1	Paguirad			
3	725.13	Street Frontage		§ <u>145.1</u>	Required			
					<u>§ 145.</u>	<u>+</u>		
4	No.	Zoning Cate	gory	§ References	Union Street			
5 6					Controls by Story			
7	RETAIL SAL	LES AND SEF	VICE		<u> </u>		<u> </u>	
-								
8			0	<u>§ 790.04</u>				
9	725.69B	Amusement	Game	<i>y</i> 7 70.04				
10		Arcade (Mec	hanical	<u>§ 790.4</u>				
11		Amusement	Devices)					
12		SPECI	FIC PROVIS	SIONS FOR THE UNION S	STREE	т		
13				OD COMMERCIAL DIST		-		
14	Article 7	Other						
15	Code Section	Code Section	Zoning Co	ntrols				
16	§ 725.44	§ 790.91	UNION ST	REET RESTAURANTS				
17					Stroot	Noight	orboor	4
18				s: Applicable to the Union	Sileei	neight		
19			Commercia					
20			Applicabili	ty: The following controls	apply t	o new i	uses as	s well to
21			significant a	alterations, modifications, a	and inte	ensifica	itions o	f
			existing use	es pursuant to § 178(c) of	the Pla	nning (Code.	
22			Controls:	The Planning Commission	may a	pprove	a Rest	aurant
23			if, in additio	n to meeting the criteria so	et forth	in Sec	tion 30	3, the
24				ocated on the ground floor,				
25					,	,		,

1			Commissior	n finds that an additio	nal restaurant would not result in			
2			a net total o	of more than 44 Restaurants in the Union Street				
3			Neighborho	ood Commercial District. The Planning Department				
4			shall apply A	Article 7 zoning controls for Union Street <i>Full-Service</i>				
5			Restaurants	s to conditional use authorizations required by				
6			Planning Co	de § 178, including t	out not limited to significant			
7			alterations,	modifications, and in	tensifications of use.			
8								
9								
10	SEC. 726.	VALENCIA S		HBORHOOD COM	MERCIAL TRANSIT DISTRICT			
11			ZONIN	G CONTROL TABLE	E			
12		1						
12					Valencia Street			
12	No.	Zoning Cate	gory	§ References	Valencia Street Controls			
	_	Zoning Cate	gory	§ References				
13	_		gory	§ References				
13 14 15 16	BUILDING			§ References				
13 14 15 16 17	BUILDING	STANDARDS Street Fronta Street Fronta	ge ge, Above-		Controls Required § 145.1 Minimum 25 feet on ground			
13 14 15 16 17 18	BUILDING 3	STANDARDS Street Fronta	ge ge, Above- ig Setback	§ <u>145.1</u>	Controls Required § 145.1			
13 14 15 16 17 18 19	BUILDING 3	STANDARDS Street Fronta Street Fronta Grade Parkin and Active Us Street Fronta	ge ge, Above- ig Setback ses ge,	§ <u>145.1</u>	Controls Required § 145.1 Minimum 25 feet on ground floor, 15 feet on floors above § 145.1 Requirements apply. See			
13 14 15 16 17 18 19 20	BUILDING 3	Street Fronta Street Fronta Grade Parkin and Active Us	ge ge, Above- ig Setback ses ge,	§ <u>145.1</u> § 145.1	Controls Required § 145.1 Minimum 25 feet on ground floor, 15 feet on floors above § 145.1			
13 14 15 16 17 18 19 20 21	BUILDING 3	STANDARDS Street Fronta Grade Parkin and Active Us Street Fronta Required Gro Commercial Street Fronta	ge ge, Above- g Setback ses ge, pund Floor ge, Parking	§ <u>145.1</u> § 145.1	Controls Required § 145.1 Minimum 25 feet on ground floor, 15 feet on floors above § 145.1 Requirements apply. See Portions of Valencia Street, 16th Street, and 22nd Street § 145.4 Requirements apply. See § 145.4 Requirements apply. See § 145.4			
13 14 15 16 17 18 19 20 21 22	BUILDING 3	Street Fronta Street Fronta Grade Parkin and Active Us Street Fronta Required Gro Commercial	ge ge, Above- g Setback ses ge, pund Floor ge, Parking	§ <u>145.1</u> § 145.1 § 145.4	Controls Required § 145.1 Minimum 25 feet on ground floor, 15 feet on floors above § 145.1 Requirements apply. See Portions of Valencia Street, 16th Street, and 22nd Street § 145.4			
 13 14 15 16 17 18 19 20 21 22 23 	BUILDING 3	STANDARDS Street Fronta Grade Parkin and Active Us Street Fronta Required Gro Commercial Street Fronta and Loading	ge ge, Above- g Setback ses ge, pund Floor ge, Parking	§ <u>145.1</u> § 145.1 § 145.4	Controls Required § 145.1 Minimum 25 feet on ground floor, 15 feet on floors above § 145.1 Requirements apply. See Portions of Valencia Street, 16th Street, and 22nd Street § 145.4 Requirements apply. See § 145.4 Requirements apply. See § 145.4			
13 14 15 16 17 18 19 20 21 22	BUILDING 3	STANDARDS Street Fronta Grade Parkin and Active Us Street Fronta Required Gro Commercial Street Fronta and Loading	ge ge, Above- g Setback ses ge, pund Floor ge, Parking	§ <u>145.1</u> § 145.1 § 145.4	Controls Required § 145.1 Minimum 25 feet on ground floor, 15 feet on floors above § 145.1 Requirements apply. See Portions of Valencia Street, 16th Street, and 22nd Street § 145.4 Requirements apply. See § 145.4 Requirements apply. See § 145.4			

				Valencia Street Transit Controls by Story	
No.	Zoning Cate	egory	§ References		
RETAIL S		RVICE			
726.54	Massage Es	Massage Establishment		C <u>#</u>	C <u>#</u>
726.69B	Amusement		§ 790.04		
	Arcade (Mec Amusement		<u>§ 790.4</u>		
				N	
	SPECIEIC	PPOVISION	S FOR VALENCIA	STREET 7	PANSIT
	NE	GHBORHO	OD COMMERCIAL	_ DISTRICT	
Article 7	Other				
Code Section	Code Section	Zoning Cor	ntrols		
	§ 790.60,	MASSAGE	ESTABLISHMENT		
<u>§ 726.54</u>		MASSAUL L	STADLISTIMENT		
<u>§ 726.54</u>	<u>§ 1900</u> <u>§ 1900</u> <u>Health Code</u>				
<u>§ 726.54</u>	<u>§ 1900</u>	<u>Contr</u>	r ols. Massage shall s		·
<u>§ 726.54</u>	<u>§ 1900</u>	<u>Contr</u> <u>Use authorize</u>	ols. Massage shall <u>s</u> ation. Certain excep	tions to the C	Conditional Use
<u>§ 726.54</u>	<u>§ 1900</u>	<u>Contr</u> <u>Use authorize</u> <u>requirement f</u>	ols. Massage shall s ation. Certain excep for massage are desc	tions to the (Conditional Use
<u>§ 726.54</u>	<u>§ 1900</u>	<u>Contr</u> <u>Use authoriza</u> <u>requirement f</u> <u>an applicatio</u>	ols. Massage shall <u>s</u> ation. Certain excep	tions to the (ribed in §79 se permit pu	Conditional Use 0.60(c). When cons rsuant to this subse

SEC. 7	727. 24TH STREET – MISSI		OOD COMMERCIAL TRANSIT
			24th Street – Mission Transit
No.	Zoning Category	§ References	Controls
BUILDING	STANDARDS		
 731.13 <u>727.13</u>	Street Frontage	§ <u>145.1</u>	Required § 145.1
727.13a	Street Frontage, Above- Grade Parking Setback and Active Uses	§ 145.1	Minimum 25 feet on ground floor, 15 feet on floors above <u>§ 145.1</u>
727.13b	Street Frontage, Required Ground Floor Commercial	§ 145.4	Requirements apply Sec § 145.4
727.13c	Street Frontage, Parking and Loading access restrictions	§ 155(r)	Requirements apply. Se § 155(r)
			24 th Street Mission Trans
No.	Zoning Category	§ References	Controls by Story
RETAIL S	ALES AND SERVICE		

1 2 3	727.54	Massage Est	tablishment	§ 790.60, § 1900 Health Code	C <u>#</u>		
4 5	727.69B	Amusement Game Arcade (Mechanical Amusement Devices)		§ 790.04 <u>§ 790.4</u>			
6 7							
8							
9		SPECIFIC P	ROVISIONS	FOR 24 th STREET	MISSION T	RANSIT	
10		NE	IGHBORHO	OD COMMERCIAL	DISTRICT		
11 12	Article 7 Code Section	Other Code Section	Zoning Con	strole			
 13 14 15 16 17 18 19 20 21 22 23 	<u>§ 727.54</u>	<u>§ 790.60,</u> <u>§ 1900</u> <u>Health Code</u>	<u>MASSAGE E</u> <u>Contr</u> <u>Use authoriza</u> <u>requirement f</u> <u>an application</u> <u>the Planning</u> <u>listed in Secti</u>	<u>STABLISHMENT</u> <u>ols. Massage shall g</u> <u>ation. Certain except</u> for massage are desc <u>n for a conditional u</u> <u>Commission shall co</u> <u>fon 303(c), the additi</u>	tions to the Co ribed in §790. se permit purs nsider, in add onal criteria d	nditional Us 60(c). When uant to this s ition to the c escribed in s	<u>e</u> considering ubsection, riteria 3303(o).
24 25	Supervisor Chu	<u>241H SIREE</u>	<u>I – NOE VA</u>	LLEY NEIGHBOR	HOOD COMI	<u>MERCIAL L</u>	<u>JISTRICT.</u>

BOARD OF SUPERVISORS

1 The 24th Street – Noe Valley Neighborhood Commercial District is situated along 24th 2 Street between Chattanooga and Diamond in the Noe Valley neighborhood of central San 3 Francisco. This daytime-oriented, multi-purpose commercial district provides a mixture of 4 convenience and comparison shopping goods and services to a predominantly local market 5 area. It contains primarily retail sales and personal services at the street level, some office 6 uses on the second story, and residential use almost exclusively on the third and upper 7 stories.

8 The 24th Street – Noe Valley District controls are designed to allow for development that is 9 compatible with the existing small-scale, mixed-use neighborhood commercial character and 10 surrounding residential area. The small scale of new buildings and neighborhood-serving uses 11 is encouraged and rear yard open space corridors at all levels are protected. Most commercial 12 uses are directed to the ground story and limited at the second story of new buildings. In order 13 to maintain the variety and mix of retail sales and services along the commercial strip and to 14 control the problems of traffic, congestion, noise and late-night activity, certain potentially 15 troublesome commercial uses are regulated. Additional large fast food restaurants are prohibited, 16 other eating Eating and drinking establishments require conditional use authorization, and 17 ground-story entertainment and financial service uses are restricted to and at the ground 18 story. Prohibitions on drive-up and most automobile uses help prevent additional traffic and 19 parking congestion.

Housing development in new buildings is encouraged above the ground story. Existing housing units are protected by prohibitions on upper-story conversions and limitations on demolitions.

23

24 SEC. 728. 24TH STREET – NOE VALLEY NEIGHBORHOOD COMMERCIAL DISTRICT 25 ZONING CONTROL TABLE

				reet Noe Valle
No.	Zoning Category	§ References	Contro	S
BUILDING				
728.13	Street Frontage	§ <u>145.1</u>	Require <u>§ 145.1</u>	ed
			-	
				reet Noe Valle
No.	Zoning Category	§ References	Contro	ls by Story
RETAIL S	ALES AND SERVICE			
728.40	Other Retail Sales and Services [Not Listed Below]	§ 790.102	₽ P#	€ C#
728.41	Bar	§ 790.22	С	
728.43	Limited-Restaurant	§ 790.90	P#	
728.54	_Massage Establishment	§ 790.60,	C <u>#</u>	
728.54	_Massage Establishment	§ 790.60, § 1900 Health Code	C <u>#</u>	
		§ 1900 Health Code	C <u>#</u>	
	Amusement Game Arcade (Mechanical	§ 1900 Health Code § 790.04	C <u>#</u>	
 728.69B	Amusement Game	§ 1900 Health Code	C <u>#</u>	
728.54 728.69B 	Amusement Game Arcade (Mechanical	§ 1900 Health Code § 790.04	C <u>#</u>	
 728.69B 	Amusement Game Arcade (Mechanical	§ 1900 Health Code <i>§ 790.04</i> <u>§ 790.4</u>		

NEIGHBORHOOD COMMERCIAL DISTRICT

2	Article 7	Other	
3	Code Section	Code Section	Zoning Controls
4	§ 728.40	§	24TH STREET – NOE VALLEY SPECIALTY RETAIL USES
5	<u>§728.43</u>	703.2(b)(1)(C <u>§ 703.3</u> ; §	Neighborhood Commercial District. The controls shall not apply
6		790.102(b) and (n)	to NC-1 Districts or nonconforming uses within 1/4 mile of this District asset forth in Code §§ 710.10 and 186.
7			Controls: Formula Retail Limited-Restaurants are NP.
8	<u>§ 728.54</u>	<u>§ 790.60,</u>	MASSAGE ESTABLISHMENT
9		<u>§ 1900</u> Health Code	
10			Controls. Massage shall generally be subject to Conditional
11			Use authorization. Certain exceptions to the Conditional Use
12			requirement for massage are described in §790.60(c). When
13			considering an application for a conditional use permit pursuant to
14			this subsection, the Planning Commission shall consider, in addition
15			to the criteria listed in Section 303(c), the additional criteria
16			described in §303(o).
17			
18	SEC. 729.1.	WEST PORT	AL AVENUE NEIGHBORHOOD COMMERCIAL DISTRICT.
19	Locate	d in the south	western part of the City, the West Portal Avenue Neighborhood
20	Commercial [District stretche	es for three long blocks along West Portal Avenue from Ulloa
21	Street to 15th	Avenue and e	extends one block east along Ulloa Street from the Twin Peaks
22	Tunnel entrar	nce to Claremo	ont Boulevard. West Portal Avenue provides a selection of goods

- ²³ and services for customers coming mainly from the surrounding west of Twin Peaks and
- ²⁴ Sunset single-family residential neighborhoods. The lively, small-scale retail frontage is
- 25

1

interrupted at several locations by large-scale financial institutions which take up a large
 amount of commercial ground-story frontage. More than half of the number of medical,
 professional and business offices are located at the ground level. Except for one three-movie
 theater complex, West Portal offers no entertainment uses and its restaurants are mainly
 family-oriented.

6 The West Portal Avenue District controls are designed to preserve the existing family-7 oriented, village character of West Portal Avenue. The building standards limit building heights 8 to 26 feet and two stories and maintain the existing pattern of rear yards at the ground level 9 and above. The height, bulk and design of new development, especially on large lots, should 10 respect the small-scale character of the district and its surrounding residential neighborhoods. 11 Lot mergers creating large lots are discouraged. Individual nonresidential uses require 12 conditional use permits above 2,500 square feet and are restricted to 4,000 square feet as an absolute limit to conform with the existing small use sizes in the district. 13

14 Special controls on commercial uses are designed to protect the existing mix of 15 ground-story retail uses and prevent further intensification and congestion in the district. No 16 new financial services are permitted. Because the district and surrounding neighborhoods are 17 well served by the existing number of eating and drinking establishments, new bars, restaurants and take-out food generally are discouraged: any proposed new establishment 18 19 should be carefully reviewed to ensure that it is neighborhood-serving and family-oriented, 20 and will not involve high-volume take-out food or generate traffic, parking, or litter problems. 21 Large fast-food restaurants and small self-service restaurants are prohibited. Medical, business or 22 professional services are permitted at the first two stories, but additional ground-story 23 locations are to be closely monitored to ensure that the current balance between retail and 24 office uses is maintained. Existing service stations are encouraged to continue operating, but 25 changes in their size, operation, or location are subject to review. Other automotive uses are

prohibited. The neighborhood-oriented, retail character of the district is further protected by
 prohibiting hotels and nonretail uses. The daytime orientation of the district is maintained by

prohibitions of entertainment uses and late-night commercial operating hours.
 Housing development is limited. Existing residential units are protected by limitations

on demolition and prohibition of upper-story conversions; new construction is to be carefully
reviewed to ensure appropriate scale, design and compatibility with adjacent development.

- 7
- 8
- 9

SEC. 729. WEST PORTAL AVENUE NEIGHBORHOOD COMMERCIAL DISTRICT ZONING CONTROL TABLE

			West Portal Avenue		
No.	Zoning Category	§ References	Controls		
BUILDING	STANDARDS	-			
729.13	Street Frontage	§ <u>145.1</u>	Required		
			§ 145.1		
			West Portal Avenue		
No.	Zoning Category	§ References	Controls by Story		
RETAIL SA	LES AND SERVICE				
729.69B	Amusement Game Arcade	§ 790.04			
	(Mechanical Amusement	<u>§ 790.4</u>			
	ł				

	Devices)		
S	EC. 730. INNER SUNSE	T NEIGHBORHOOD COM	MMERCIAL DISTRICT
-		NING CONTROL TABLE	
			Inner Sunset
No.	Zoning Category	§ References	Controls
730.1 - <u>730.1</u>	0 Height and Bulk Limit	§§ 102.12, 105, 106, - 252, 260, 261.1, 27 271	
			, , ,
730.13	Street Frontage	§ <u>145.1</u>	Required <u>§ 145.1</u>
			<u>x 1 13.1</u>
		AL STANDARDS AND U	
730.2 <u>730.2</u>	<u>0</u> Floor Area Ratio	§§ 102.9, 102.11, 12	3 1.8 to 1 § 124(a) (b)
<u>RETAIL SA</u>	LES AND SERVICES		
No.	Zoning Category	§ References	Inner Sunset
			Controls by Stor
	Massage Establishr	nent § 790.60,	C <u>#</u>
730.54	INIASSAYE ESTADIISTI	§ 1900 § 1900 Health Code	

25

Supervisor Chu BOARD OF SUPERVISORS

		1						
1								
2	730.69B	Amuseme		§ 790.04				
3		· · ·	lechanical ent Devices)	<u>§ 790.4</u>				
4		70 1 1		0.700.400				
5		. <u>70</u> Administra		§ 790.106		_		
6	730.8-<u>730</u>	. <u>80</u> Hospital o Center	or Medical	§ 790.44				
7								
8	DESIDEN		ARDS AND US	250				
9	730.9	Residentia		§ 790.88	Р	Р	Р	
10	130.5	ILESIGEIIII		3790.00	Г	Ē	F	
11		SPI		SIONS FOR INNER SU	JNSET			
12		NE	IGHBORHOO	D COMMERCIAL DIST	TRICT			
13			1					
14	Article 7 Code	Other Code						
	Section	Section	Zoning Cont	rols				
15	<u>§ 730.54</u>	<u>§ 790.60,</u> <u>§ 1900</u>	MASSAGE ES	<u>TABLISHMENT</u>				
16		<u>§ 1900</u> <u>Health Code</u>	Control	I. M	11. h	4 - C	:4:1	
17				ls. Massage shall genera				
18			<u>Use authorizat</u>	ion. Certain exceptions to	o the Conditic	onal Use		
19			<u>requirement fo</u>	r massage are described i	<u>in §790.60(c).</u>	When c	<u>onsidering</u>	
20			an application	for a conditional use per	<u>mit pursuant t</u>	to this su	<u>bsection,</u>	
21			<u>the Planning C</u>	Commission shall consider	r, in addition t	to the cri	<u>teria</u>	
22			listed in Section 303(c), the additional criteria described in §303(o).					
23	§ 730.68	§ 249.35	Fringe financie	al services are P subject t	o the restrictions and the second s	ons set f	orth in	
23 24	§ 730.68	§ 249.35		al services are P subject t , including, but not limite		Ū		

-							
1		set	t forth in S	ubsection 249.35(c)(3).			
2		FR	<u>RINGE FIN</u>	NANCIAL SERVICE RE	STRICTED USE DISTRICT		
3		<u>(F</u>)	(FFSRUD)				
4		<u>Bo</u>	oundaries:	The FFSRUD and its 1	/4 mile buffer includes, but is not		
5		lim	<u>iited to, th</u>	e Inner Sunset Neighbo	rhood Commercial District.		
6		<u>Co</u>	ontrols: Wi	thin the FFSRUD and i	ts 1/4 mile buffer, fringe financial		
7		<u>ser</u>	rvices are .	NP pursuant to Section	249.35. Outside the FFSRUD and		
8		its	1/4 mile b	uffer, fringe financial s	ervices are P subject to the		
9		res	strictions s	et forth in Subsection 2	49.35(c)(3).		
10 10		<u> </u>		-			
11	SEC 731	MODERATE-SC			MERCIAL TRANSIT DISTRICT		
12	320.731.			NING CONTROL TA			
4.0			101-3 20	NING CONTROL TA	DLC		
13					NCT-3		
13 14	No.	Zoning Catego	ry	§ References	NCT-3 Controls		
		Zoning Catego	ry	§ References			
14			ry	§ References			
14 15				§ References			
14 15 16	BUILDING S	Street Frontage	, Above-		Controls Required § 145.1 Minimum 25 feet on		
14 15 16 17	BUILDING S	STANDARDS Street Frontage	, Above- Setback	§ <u>145.1</u>	Controls Required § 145.1 Minimum 25 feet on ground floor, 15 feet on floors above		
14 15 16 17 18 19	BUILDING S	Street Frontage Street Frontage Grade Parking S and Active Uses	, Above- Setback	§ <u>145.1</u> § <u>145.1</u>	Controls Required § 145.1 Minimum 25 feet on ground floor, 15 feet on floors above § 145. (c), (c)		
14 15 16 17 18 19 20	BUILDING S	Street Frontage Street Frontage Grade Parking S and Active Uses Street Frontage	, Above- Setback	§ <u>145.1</u>	Controls Required § 145.1 Minimum 25 feet on ground floor, 15 feet on floors above		
14 15 16 17 18 19 20 21	BUILDING S	Street Frontage Street Frontage Grade Parking S and Active Uses	, Above- Setback	§ <u>145.1</u> § <u>145.1</u>	Controls Required § 145.1 Minimum 25 feet on ground floor, 15 feet on floors above § 145. (c), (c) Market Street, Church		
14 15 16 17 18 19 20 21 21 22	BUILDING S	Street Frontage Street Frontage Grade Parking S and Active Uses Street Frontage Required Groun Commercial Street Frontage	, Above- Setback s nd Floor	§ <u>145.1</u> § <u>145.1</u>	Controls Required § 145.1 Minimum 25 feet on ground floor, 15 feet on floors above § 145. (c), (e) Market Street, Church Street § 145.1(d) § 155(r)		
14 15 16 17 18 19 20 21 22 23	BUILDING S	Street Frontage Street Frontage Grade Parking S and Active Uses Street Frontage Required Groun Commercial	, Above- Setback ad Floor	§ <u>145.1</u> § <u>145.1</u> § <u>145.4</u>	ControlsRequired $\frac{\$ 145.1}{\$ 145.1}$ Minimum 25 feet on ground floor, 15 feet on floors above $\frac{\$ 145. (c), (e)}{\$ 145. (c), (e)}$ Market Street, Church Street $\frac{\$ 145.1(d)}{\$ 155(r)}$ NP: Market Street, Church Street, Church Street, Mission		
14 15 16 17 18 19 20 21 21 22	BUILDING S	Street Frontage Street Frontage Grade Parking S and Active Uses Street Frontage Required Groun Commercial Street Frontage Parking and Loa	, Above- Setback ad Floor	§ <u>145.1</u> § <u>145.1</u> § <u>145.4</u>	ControlsRequired $\frac{\$ 145.1}{145.1}$ Minimum 25 feet on ground floor, 15 feet on floors above $\frac{\$ 145. (c), (c)}{\$ 145. (c), (c)}$ Market Street, Church Street $\frac{\$ 145.1(d)}{\$ 155(r)}$ $\frac{\$ 155(r)}{\text{NP: Market Street, }}$		

				Hai	ght Street	
			l	NCT- 3	}	
No.	Zoning Cate	egory	§ References	Contro	Controls by Story	
RETAIL S	ALES AND SE	RVICE				
731.54	Massage Es	tablishment	§ 790.60, § 1900	C <u>#</u>	C <u>#</u>	
			Health Code			
731.68	Fringe Finand	cial Services	§ 790.11 <u>§</u> 790.111	P <u>#</u>	P <u>#</u>	P <u>#</u>
731.69B	<u>Amusement G</u> (Mechanical A		§ 790.04 <u>§</u> 790.4			
	<u>Devices)</u>	<u>Intitisement</u>				
	SPF	CIFIC PROV	ISIONS FOR NCT-3		TS	
Article 7 Code	Other Code					
Section	Section	Zoning Cor	ntrols			
	<u>§ 790.60,</u>	MASSAGE E	<u>STABLISHMENT</u>			
<u>§ 731.54</u>	<u>§ 1900</u> Health Code					
	<u>Incum couc</u>	<u>Conti</u>	rols. Massage shall ger	<u>ierally be</u>	<u>subject to C</u>	<u>Conditional</u>
		<u>Use authoriz</u>	ation. Certain exceptio	ns to the (<u>Conditional</u>	Use
		<i>requirement</i>	for massage are describ	bed in §79	0.60(c). Wh	en consider

1		an application	for a conditional use	normit nurguant to this subscation				
2 3		an application for a conditional use permit pursuant to this subsect the Planning Commission shall consider, in addition to the criteria						
4		listed in Section 303(c), the additional criteria described in §303(o).						
5	<u>SEC</u>	. 732. PACIFIC AVENUE N	IEIGHBORHOOD C	OMMERCIAL DISTRICT				
7	ZONING CONTROL TABLE							
8				Pacific Avenue				
9	No.	Zoning Category	§ References	Controls				
10	BUILDING S	STANDARDS						
11 12			e 145 1	Required <u>§ <i>145.1</i></u>				
13	732.13	Street Frontage	§ <u>145.1</u>					
14								
15 16				Pacific Avenue				
17	No.	Zoning Category	§ References	Controls by Story				
18	732.38	Residential Conversion	§ 790.84	C				
19								
20	RETAIL SA	LES AND SERVICES						
21				P#				
22 23	732.68	Fringe Financial Services	§ 790.111					
24								

25

100120	Loading	204.5, <u>§§ 152,</u> 161(b)	gross floor area is less than 10,000 sq. ft.		
733.23	Off-Street Fright Freight	§§ 150, 153 - 155,	Generally, none required if		
• • •					
COMMERC	IAL AND INSTITUTIONAL	STANDARDS AND U	JSES		
	and Loading access restrictions		NP: Market Street, Church Street		
733.13c	Street Frontage, Parking	<u>§ 155(r)</u>	§ 155(r)		
133.130	Street Frontage, Required Ground Floor Commercial	<u>§ 145.4</u>	Market Street; Church Street <u>§ 145.4(d)</u>		
733.13b	and Active Uses	8 145 A	§ 145.1(c), (c)		
100.108	Street Frontage, Above- Grade Parking Setback	<u>§ 145.1</u>	Minimum 25 feet on ground floor, 15 feet on floors above		
733.13a	Street Frontage Above	8 1 4 5 1	§ 145.1 Minimum 25 foot on ground		
733.13	Street Frontage	<u>- § 145.1</u>	Required		
•••					
BUILDING	STANDARDS	1.			
No.	Zoning Category	§ References	Controls		
		ONING CONTROL T	ABLE Upper Market NCT		
<u>SEC. 7</u>			DD COMMERCIAL TRANSIT		
	Amusement Devices)				
732.69B	Amusement Game Arcade (Mechanical	§ 790.04 <u>§</u> 790.4			

25

1									
2	RETAIL SALES AND SERVICE								
3						-	-		
4	733.44	Restaurant		§ 790.91	€ C#				
5									
6	733.54	Massage Est	ablishment	§ 790.60,	C <u>#</u>	C <u>#</u>			
7				§ 1900 Health Code					
8	733.68	Fringe Finan	cial Services	§ 790.111	P <u>#</u>				
9	733.69B	Amusement		§ 790.04 <u>§</u> 790.4					
10		Arcade (Mec Amusement							
11							<u> </u>		
12									
13		SPECIFIC PR	OVISIONS FO	OR UPPER MARKE	T NEIGHB	ORHOOD			
14			COMMERC	IAL TRANSIT DIST	RICT				
15	Article 7	Other							
16	Code Section	Code Section	Zoning Con	trols					
17				<u> </u>					
18	§ 733.54	§ 790.60,	MASSAGE ES	STABLISHMENT					
19	<u>8755.5+</u>	<u>§ 1900</u>	MINDDINGL LD						
20		<u>Health Code</u>	<u>Contro</u>	ols. Massage shall gen	erally be su	bject to Con	<u>nditional</u>		
21			<u>Use authoriza</u>	tion. Certain exceptio	ns to the Co	nditional Us	<u>se</u>		
22			<u>requirement fo</u>	or massage are describ	oed in §790.	60(c). When	<u>considering</u>		
23			an application	n for a conditional use	permit purs	uant to this s	subsection,		
24			the Planning	Commission shall cons	ider, in add	ition to the c	<u>eriteria</u>		
25									

		NCT-1
Zoning Category	§ References	Controls
NDARDS	•	
Street Frontage	<u>§ 145.1</u>	Required § 145.1
Street Frontage, Above- Grade Parking Setback and Active Uses	<u>§ 145.1</u>	Minimum 25 feet ground floor, 15 f on floors above § 145.1
Street Frontage, Required Ground Floor Commercial	<u>§ 145.4</u>	<u>Portions of</u> Genev Avenue, § 145.4
Street Frontage, Parking and Loading access restrictions	<u>§ 155(r)</u>	<u>§ 155(r)</u> NP: Gene Avenue
	NDARDS Street Frontage Street Frontage, Above- Grade Parking Setback and Active Uses Street Frontage, Required Ground Floor Commercial Street Frontage, Parking and Loading access	NDARDS Street Frontage § 145.1 Street Frontage, Above- Grade Parking Setback and Active Uses § 145.1 Street Frontage, Required Ground Floor Commercial § 145.4 Street Frontage, Parking and Loading access § 155(r) and Loading access

1	733.26 -733A.2	26			C if no	ot recess	sed §
2					145.2(b)	
3							
4							
5	No.	Zoning C	Category	§ References	NCT-1	I	
6 7					Contro	ols by St	tory
8				§ 790.118	1st	2nd	3rd+
9 10	<u>Non-Retail Sa</u> Retail Sales an		<u>s</u>				
11							
12	733A.69B	Amusem	nent Game	§ 790.04 <u>§</u> 790.4			
13		<u>Arcade (</u>	<u>Mechanical</u>				
14		Amusem	nent Devices)				
15 16							
17	Auticle 7		CIFIC PROVISIO	NS FOR NCT-1 DISTRICT	S		
18	Article 7 Code Section	Other Code Section	Zoning Control	S			
19							
20	§ 733A.68	§ 249.35					
21			FRINGE F	FINANCIAL SERVICE RESTR	ICTED	USE DIS	TRICT
22			(FFSRUD)				
23			Boundaries: The I	FFSRUD and its 1/4 mile buffe	er inclue	les, but i	s not
24			limited to, the NC	T-1 Neighborhood Commercie	al Distri	ct.	
25	P	-	-				

F								
1			Controls: Within the FFSRUD and its 1/4 mile buffer, fringe financial					
2			services are NP pursuant to Section 249.35. Outside the FFSRUD and					
3			its 1/4 mile buffer ,	fringe financial serv	ices are P s	ubject to tl	ie	
4			restrictions set for	th in Subsection 249.	35(c)(3).			
5								
6								
7	<u>SEC. 7</u>	<u>34.1. NCT</u>				IMERCIA	<u>L</u>	
8			TRANS	<u>IT DISTRICT</u> .	NCT-2			
9	No.	Zoning (Category	§ References	Controls	s		
10	BUILDING STA		outegoly	3 11010101005	Control	<u> </u>		
11	734.13	Street Frontage		§ § 145.1 , <i>145.4</i>	Require	Required §§ 145.1, 145.4		
12	734.13a		ontage, Above-	§ 145.1	Minimum 25 feet on ground			
13		Grade Pa and Activ	arking Setback ve Uses		floor, 15 feet on floors above § 145.1			
14	734.13b	Street Fr		§ 145.4	Requirements apply Portions		Portions	
15		Commer	d Ground Floor cial		<u>of</u> Geneva Avenue; <u>Portions o</u>			
16					<u>22nd Street §145.4</u>			
17	734.13c		ontage, Parking ding access	§ 155(r)	Requirements apply <u>NP: Geneva Avenue</u> § 155(r) <u>NP: Portions of Geneva</u> Avenue; Portions of 22nd			
18		restrictio						
19					<u>Street.</u>	<u>i ornons oj</u>	<u>22na</u>	
20					NCT-2			
21	No.	Zoning	Category	§ References	Controls by Story		y	
22				§ 790.118	1st	2nd	3rd+	
23	734.37	Resident	tial Conversion	§ 790.84	С	С		
24 25	734.38	Resident	tial Demolition	§ 790.86	С	С	С	
20				•			0	

1	731.39 - <u>734.3</u>	<u>9</u> Re	esident	tial Division	§ 207.8	Р	Р	Р
2	Non-Retail Se	ales and Services						
3	Retail Sales	and Se	ervices	6				
4 5 6 7	734.40	Se		etail Sales and [Not Listed	§ 790.102	Ρ#		
8 9 10	734.54	Ma	assage	e Establishment	§ 790.60, § 1900 Health Code	C <u>#</u>		
11 12 13 14	734.69B	Arc	cade (nent Game Mechanical nent Devices)	§ 790.04- <u>§790.4</u>			
15			SPEC	IFIC PROVISIO	NS FOR NCT-2 DIS	TRICTS		
17	Article 7 Code Section	Other Code Sectior	n	Zoning Controls	S			
 18 19 20 21 22 23 24 	<u>§ 734.54</u>	<u>§ 790.60</u> <u>§ 1900</u> <u>Health (</u>	<u>Code</u>	Use authorization. requirement for m an application for	BLISHMENT Massage shall general Certain exceptions to assage are described i a conditional use perr mission shall consider	o the Condi in §790.60(nit pursuar	itional Use (c). When c nt to this su	onsidering bsection,
25								

1			<u>listed in Secti</u>	on 303(c), the additio	nal criteria described in §303(o).	
2	§ 734.68	<u> </u>	FRINCE FIN	ANCIAL SERVICE R	ESTRICTED USE DISTRICT	
3					Lormered out District	
4			(FFSRUD)			
5			Boundaries: T	<i>The FFSRUD and its</i>	1/4 mile buffer includes, but is not	<u>.</u>
6			limited to, the	NCT-2 Neighborhoo	d Commercial District.	
7			Controls: Wit	thin the FFSRUD and	its 1/4 mile buffer, fringe financia	ıl
8			services are N	VP pursuant to Section	1249.35. Outside the FFSRUD an	ld
9			its 1/4 mile bi	uffer, fringe financial	services are P subject to the	
10			restrictions se	et forth in Subsection	249.35(c)(3).	
11	L	•	•			
12	SF	C 735 SOMA		HOOD COMMERC	AL TRANSIT DISTRICT	
12	02					
13			ZONIN	G CONTROL TABL	F	
13 14			ZONIN	G CONTROL TABL	E SoMa-NCT	
14	No.	Zoning Cate		G CONTROL TABL		
14 15		Zoning Cate	egory		SoMa-NCT	
14 15 16		•	egory		SoMa-NCT	
14 15 16 17 18	BUILDING S	STANDARDS	egory age age, Above- ng Setback	§ References	SoMa-NCT Controls	
14 15 16 17 18 19 20	BUILDING \$	STANDARDS Street Fronta Street Fronta Grade Parkir	egory age age, Above- ng Setback Ises age,	§ References <u>∲</u> § 145.1, <u>145.4</u>	SoMa-NCT Controls Required <u>\$\$ 145.1, 145.4</u> Minimum 25 feet on ground floor, 15 feet on floors above	е
14 15 16 17 18 19 20 21 22	BUILDING \$ 735.13 735.13a	Street Fronta Street Fronta Grade Parkir and Active U Street Fronta Required Gro	egory age age, Above- ng Setback lses age, ound Floor age, Parking	§ References <u>∲§</u> 145.1, <u>145.4</u> § <u>145.1</u>	SoMa-NCT Controls Required <u>\$\$ 145.1, 145.4</u> Minimum 25 feet on ground floor, 15 feet on floors above <u>\$ 145.1</u>	е
 14 15 16 17 18 19 20 21 22 23 	BUILDING \$ 735.13 735.13a 735.13b	Street Fronta Street Fronta Grade Parkir and Active U Street Fronta Required Gro Commercial Street Fronta and Loading	egory age age, Above- ng Setback lses age, ound Floor age, Parking	§ References [§] 145.1, 145.4 [§] 145.1 [§] 145.1 [§] 145.4 [§] 145	SoMa-NCT Controls Required <u>\$\$ 145.1, 145.4</u> Minimum 25 feet on ground floor, 15 feet on floors above <u>\$ 145.1</u> <i>Requirements apply_Sixth Street</i>	е
14 15 16 17 18 19 20 21 22	BUILDING \$ 735.13 735.13a 735.13b	Street Fronta Street Fronta Grade Parkir and Active U Street Fronta Required Gro Commercial Street Fronta and Loading	egory age age, Above- ng Setback lses age, ound Floor age, Parking access	§ References [§] 145.1, 145.4 [§] 145.1 [§] 145.1 [§] 145.4 [§] 145	SoMa-NCT Controls Required <u>\$\$ 145.1, 145.4</u> Minimum 25 feet on ground floor, 15 feet on floors above <u>\$ 145.1</u> <i>Requirements apply_Sixth Street</i> Requirements apply Requirements apply	е

Code Section Code Section Zoning Controls § 735.54 § 790.60, § 1900 Health Code MASSAGE ESTABLISHMENT Controls. Massage shall generally be subject to Conditional Use authorization. Certain exceptions to the Conditional Use requirement for massage are described in §790.60(c). When consider an application for a conditional use permit pursuant to this subsection the Planning Commission shall consider, in addition to the criteria listed in Section 303(c), the additional criteria described in §303(o).	735.54	Massage Es	ablishment	§ 790.60, § 1900 Health Code	C <u>#</u>		
Article 7 Code Section Other Code Section Zoning Controls § 735.54 § 790.60, § 1900 Health Code MASSAGE ESTABLISHMENT Controls. Massage shall generally be subject to Conditional Use authorization. Certain exceptions to the Conditional Use requirement for massage are described in §790.60(c). When consider an application for a conditional use permit pursuant to this subsection the Planning Commission shall consider, in addition to the criteria listed in Section 303(c), the additional criteria described in §303(o). § 735.68 § 249.35 FRINGE FINANCIAL SERVICE RESTRICTED USE DISTRICT (FFSRUD) Boundaries: The FFSRUD and its 1/4 mile buffer includes, but is not limited to, the SoMa Neighborhood Commercial District. Controls: Within the FFSRUD and its 1/4 mile buffer, fringe financia services are NP pursuant to Section 249.35. Outside the FFSRUD an its 1/4 mile buffer, fringe financial services are P subject to the	735.69B	Arcade (Mec	hanical	§ 790.04 <u>§</u> 790.4			
Code Section Code Section Zoning Controls § 735.54 § 790.60, § 1900 Health Code MASSAGE ESTABLISHMENT Controls. Massage shall generally be subject to Conditional Use authorization. Certain exceptions to the Conditional Use requirement for massage are described in §790.60(c). When consider an application for a conditional use permit pursuant to this subsection the Planning Commission shall consider, in addition to the criteria listed in Section 303(c), the additional criteria described in §303(o). § 735.68 § 249.35 FRINGE FINANCIAL SERVICE RESTRICTED USE DISTRICT (FFSRUD) Boundaries: The FFSRUD and its 1/4 mile buffer includes, but is not limited to, the SoMa Neighborhood Commercial District. Controls: Within the FFSRUD and its 1/4 mile buffer, fringe financia services are NP pursuant to Section 249.35. Outside the FFSRUD and its 1/4 mile buffer, fringe financial services are NP pursuant to Section 249.35. Outside the FFSRUD and its 1/4 mile buffer, fringe financial services are NP pursuant to Section 249.35. Outside the FFSRUD and its 1/4 mile buffer, fringe financial services are P subject to the		SPECI		ONS FOR SOMA N		CTS	
§ 1900 Health Code Controls. Massage shall generally be subject to Conditional Use authorization. Certain exceptions to the Conditional Use requirement for massage are described in §790.60(c). When consider an application for a conditional use permit pursuant to this subsection the Planning Commission shall consider, in addition to the criteria listed in Section 303(c), the additional criteria described in §303(o). § 735.68 § 249.35 FRINGE FINANCIAL SERVICE RESTRICTED USE DISTRICT (FFSRUD) Boundaries: The FFSRUD and its 1/4 mile buffer includes, but is not limited to, the SoMa Neighborhood Commercial District. Controls: Within the FFSRUD and its 1/4 mile buffer, fringe financial services are NP pursuant to Section 249.35. Outside the FFSRUD and its 1/4 mile buffer, fringe financial services are P subject to the	Article 7 Code Section	Code	Zoning Cor	ntrols			
(FFSRUD) Boundaries: The FFSRUD and its 1/4 mile buffer includes, but is not limited to, the SoMa Neighborhood Commercial District. Controls: Within the FFSRUD and its 1/4 mile buffer, fringe financial services are NP pursuant to Section 249.35. Outside the FFSRUD and its 1/4 mile buffer, fringe financial services are P subject to the	<u>§ 735.54</u>	<u>§ 1900</u>	<u>Contr</u> <u>Use authoriza</u> <u>requirement f</u> an applicatio <u>the Planning</u>	ols. Massage shall g ation. Certain except for massage are desc n for a conditional us Commission shall co	tions to the C ribed in §790 se permit pur nsider, in add	onditional U. 9.60(c). When suant to this dition to the c	<u>se</u> consider subsectio criteria
	§ 735.68	§ 249.35	(FFSRUD) Boundaries: ' limited to, the Controls: Wit services are l its 1/4 mile b	<i>The FFSRUD and its</i> 2 SoMa Neighborhoo thin the FFSRUD and NP pursuant to Section uffer, fringe financial	1/4 mile bufj d Commercia d its 1/4 mile on 249.35. Ou services are	^f er includes, l il District. buffer, fringe ttside the FFS P subject to	but is not : financia SRUD an

No.	Zoning Cate	gory	§ References	Contro	Controls		
BUILDING	STANDARDS						
736.13	Street Fronta	age	<u>§ 145.1</u>	Require	ed <u>§ 145.1</u>		
736.13a	Street Fronta Grade Parkir and Active U	ng Setback	g Setback floor, 15 feet on floor				
736.13b	Street Fronta Required Gro Commercial	•				· ·	
736.13c	Street Fronta and Loading restrictions		<u>§ 155(r)</u>		NP along Mission St. § 155(r)		
				Missio	Mission Street NCT		
No.	Zoning Cate	gory	§ References	Controls by Story			
RETAIL S	ALES AND SEI	RVICE	-				
736.54	Massage Est	tablishment	§ 790.60, § 1900 Health Code	C <u>#</u>	C <u>#</u>		
736.69B	Amusement Arcade (Mec Amusement	hanical	§ 790.04 <u>§</u> 790.4	С			
	SPECIF	IC PROVISIO	ONS FOR MISSION	NCT DIST	RICT		
Article 7 Code Section	Other Code Section	Zoning Cor	ntrols				
<u> </u>	<u>§ 790.60,</u>	MASSAGE E	ESTABLISHMENT				
	<u>§ 1900</u> <u>Health Code</u>		ols. Massage shall g	·	·	<u>tional</u>	
			ation. Certain excepti				
		<u>requirement</u> j	for massage are descr	ibed in §790).60(c). When co	onsidering	

1		an application for a conditional use permit pursuant to this subsection,
2		the Planning Commission shall consider, in addition to the criteria
3		listed in Section 303(c), the additional criteria described in §303(o).
4		<u> </u>

5

6

SEC. 737.1. OCEAN AVENUE NEIGHBORHOOD COMMERCIAL TRANSIT DISTRICT.

The Ocean Avenue Neighborhood Commercial Transit District is located on Ocean 7 Avenue from Phelan to Manor Avenues. Ocean Avenue is a multi-purpose transit-oriented 8 small-scale commercial district that is modeled on the NCT-2 District. Ocean Avenue was 9 developed as a streetcar-oriented commercial district in the 1920s and continues to serve this 10 function, with the K-line streetcar on Ocean Avenue. Numerous other bus lines serve the 11 area, especially the eastern end, where the Phelan Loop serves as a major bus terminus. The 12 eastern end of the district is anchored by the main City College campus at Phelan and direct 13 linkages to the Balboa Park BART/MUNI rail station a couple blocks to the east, which serves 14 as the southernmost San Francisco station for BART and the terminus of the J, K, and M 15 streetcar lines. Because of the immediate proximity of the BART/MUNI station the district has 16 quick and easy transit access to downtown. 17

The Ocean Avenue NCT District is mixed use, transitioning from a predominantly one-18 and two-story retail district to include neighborhood-serving commercial uses on lower floors 19 and housing above. Housing density is limited not by lot area, but by the regulations on the 20 built envelope of buildings, including height, bulk, setbacks, and lot coverage, and standards 21 for residential uses, including open space and exposure, and urban design guidelines. Access 22 (i.e. driveways, garage entries) to off-street parking and loading is generally prohibited on 23 Ocean Avenue to preserve and enhance the pedestrian-oriented character and transit 24 function of the street. Residential and commercial parking are not required. 25

1	The (Dcean Avenue NCT District	is intended to provide	convenience goods and		
2	services to the surrounding neighborhoods as well as limited comparison shopping goods for					
3	a wider mar	ket. The range of compariso	n goods and services	offered is varied and ofte	n	
4	includes spe	ecialty retail stores, restaura	nts, and neighborhood	I-serving offices. Building	s may	
5	range in hei	ght, with height limits genera	ally allowing up to four	or five stories. Lots are		
6	generally sn	nall to medium in size and lo	t consolidation is proh	ibited to preserve the fine	e grain	
7	character of	the district, unless the cons	olidation creates a cor	mer parcel that enables o	off-	
8	street parkir	ng to be accessed from a sid	le street.			
9	Rear	yard requirements above the	e ground story and at	residential levels preserv	e open	
10	space corric	lors of interior blocks.				
11	Com	mercial uses are required at	the ground level and p	permitted at the second s	story.	
12	Large Fast F	ood uses are not permitted.				
13	Hous	ing development in new buil	dings is encouraged a	bove the ground story. E	xisting	
14	residential u	nits are protected by limitation	ons on demolition and	upper-story conversions		
15						
16	SEC. 73	7. OCEAN AVENUE NEIGH	HBORHOOD COMME	RCIAL TRANSIT DISTR	ІСТ	
17		ZONIN	G CONTROL TABLE			
18				Ocean Avenue NCT		
19	No.	Zoning Category	§ References	Controls		
20	BUILDING	STANDARDS	T			
21	737.13	Street Frontage	<u>§ 145.1</u>	Required § 145.1		
22	737.13a	Street Frontage, Above- Grade Parking Setback and Active Uses	<u>§ 145.1</u>	Minimum 25 feet on gro floor, 15 feet on floors a $\frac{\$ 145.1(c)}{}$		
23	737.13b	Street Frontage,	§ 145.4	Portions of Ocean Avenu	ie \$	
24		Required Ground Floor Commercial	<u> 22</u>	145.4	- 0	
25		Commercial				

737.13c	Street Frontage, Pa and Loading acces	-	<u>§ 155(r)</u>	§ 155(r)	NP: Ocea	n Avenue
	restrictions					
				Ocean	Avenue N	СТ
No.	Zoning Category		§ References	Contro	ls by Stor	у
			§ 790.118	1st	2nd	3rd+
737.38	Residential Conver	rsion	§ 790.84	Р		
737.39	Residential Demoli	ition	§ 790.86	С	С	с
737.39a	Residential Division	n	§ 207.8	Р	Р	Р
Non-Retail	Sales and Services		•	1		
	and Services					
737.40	Other Retail Sales	and	§ 790.102	P #		
	Services [Not Liste	ed				
	Below]					
737.54	Massage Establish	nment	§ 790.60, § 1900 Health Code	C <u>#</u>		
737.69B	Amusement Game Arcade (Mechanica Amusement Device	al	§ 790.04- § 790.4			
	SPECIFIC PROVIS	SIONS	FOR OCEAN AVEN		DISTRICT	
Article 7 Code Section	Other Code Section Zonii	ng Cor	ntrols			
<u>§ 737.54</u>		_	ESTABLISHMENT			

2				ation. Certain exceptions to	ly be subject to Conditional
3				-	n §790.60(c). When considering
4				-	
5					nit pursuant to this subsection,
-				Commission shall consider,	
6			<u>listed in Sect</u>	ion 303(c), the additional cr	<u>iteria described in §303(o).</u>
7	§ 737.68	§ 249.35	FRINGE FIN	IANCIAL SERVICE RESTR	ICTED USE DISTRICT
8			(FFSRUD)		
9			,		
10					ile buffer includes, but is not
11			<i>limited to, th</i>	e Ocean Avenue NCT Neigh	borhood Commercial District.
12			Controls: Wi	thin the FFSRUD and its 1/	4 mile buffer, fringe financial
13			services are l	NP pursuant to Section 249.	35. Outside the FFSRUD and
14			its 1/4 mile b	uffer, fringe financial servic	es are P subject to the
15			restrictions s	et forth in Subsection 249.3	5(c)(3).
16			-		
17	SEC.	738. GLEN P	ARK NEIGHE	ORHOOD COMMERCIA	L TRANSIT DISTRICT
18			_	G CONTROL TABLE	
			20111		Glen Park NCT
19	No.	Zoning Ca	ategory	§ References	Controls
20	BUILDING	STANDARD	S		1
21 22	738.10	Height and	Bulk Limit	§§ 102.12, 105, 106, 250 - 252, 260, 261.1,	4 5 X & 35 X 30-X & 40-
23				270, 271	X <u>; additional 5' height</u>
24					allowed for ground floor
- ·	1				active uses in 30-X and

					<u> </u>		i
1					<u>40-X;</u>	See Zor	ning Map
2	738.13	Street Frontage	<u>§ 145.1</u>		Requ	uired	
3					<u>§ 145</u>		
4	738.13a	Street Frontage, Above-	§ 145.1		y 145	.1	
5	750.158	Grade Parking Setback	<u>x 1+5.1</u>		Minir	num 25 f	eet on
6		and Active Uses			grou	nd floor, ?	15 feet on
7					floors	s above	
8					§ 145	.1(c)	
9	738.13b	Street Frontage,	<u>§ 145.4</u>		<u>Glen</u>	Park § 14	5.4
10		Required Ground Floor Commercial				-	Diamond
11					-	, i i i i i i i i i i i i i i i i i i i	ery Street
12	738.13c	Street Frontage,	<u>§ 155(r)</u>		Olice		ery Otreet
13	730.130	Parking and Loading	<u>x 155(1)</u>		§ <i>155(r)</i> NP:		
14		access restrictions			Requi	i red along	-Diamond
					Stree	et, Chene	ry Street
15							
16				Gle	n Par	k NCT	
17	No.	Zoning Category	§ References	Cor	ntrols	by Story	1
18	RETAIL SA	LES AND SERVICE					
19	738.42	Full-Service Restaurant	§ 790.92	₽			
20 21	738.43	<i>Large Fast Food <u>Limited</u></i> Restaurant	§ 790.90	<u>P</u>			
22	738.44	<i>Small Self Service</i> Restaurant	§ 790.91	Р			
23	738.54	_Massage Establishment	§ 790.60, § 1900	C <u>#</u>			
24	7 20.6 7		Health Code			C	
25	738.67	Video Store	§ 790.135	E		\boldsymbol{c}	

738.6	<u>9</u> A	Self-Service Sp	pecialty Food	§ 790.93	₽			
738.6	69B	Amusement Arcade (Mec Amusement	hanical	§ 790.04 -§ <u>790.4</u>				
				I S FOR GLEN PA		STRICT		
Article Code Sectio		Other Code Section	Zoning Con	trols				
<u>ş 738</u>	<u>2.54</u>	<u>§ 790.60,</u> <u>§ 1900</u> <u>Health Code</u>		<u>STABLISHMENT</u> ols. Massage shall	generally be .	subject to Co	nditional	
			<u>Use authoriza</u>	ution. Certain excep	tions to the C	Conditional L	lse	
			<u>requirement f</u>	or massage are desc	ribed in §79	0.60(c). When	n considering	
			an application for a conditional use permit pursuant to this sub				subsection,	
			the Planning	Commission shall co	onsider, in aa	r, in addition to the criteria		
			<u>listed in Section</u>	on 303(c), the addit	onal criteria	described in	<u>§303(o).</u>	
SEC. 740. IRVING STREET NEIGHBORHOOD COMMERCIAL DISTRICT								
			ZON	ING CONTROL 1	ABLE			
		· · · ·						
SPECIFIC PROVISIONS FOR IRVING STREET								
		NE	IGHBORHO		_ DISTRICT			
	ticle 7	Other		7	Controlo			
	Code	Code		Zoning	Controls			

1	Section	Section	
2			
3	§ 740.43	§ 703.3	Restaurants and Limited-Restaurants are P; Formula Retail
4	8 740 44		Restaurants and Formula Retail Limited-Restaurants are NP.
5	§ 740.44		
6	§ 740.43	§ 781.2	IRVING STREET RESTAURANT SUBDISTRICT
7	U	Ū	
8	§ 740.44	<u>§ 703.3</u>	Boundaries: Applicable <u>to</u> only for the portion of the Irving Street
9			NC-2 <u>Neighborhood Commercial</u> District between 19th and 27th
10			Avenues as mapped on Sectional Map SU05.
11			Controls: Restaurants are <u>P</u> C; Formula Retail restaurants and
12			Limited-Restaurant are NP.
13			
14			
15	<u>SEC. 780.3. N</u>	ORTH BEA	ACH SPECIAL USE DISTRICT.
16	In order to pres	serve and n	naintain the mix and variety of neighborhood-serving retail sales and
17			e which supplies commodities or offers personal services to
18	•		and nearby neighborhoods, there shall be a North Beach Special
19			the North Beach Neighborhood Commercial District, as designated
20			01 of the Zoning Maps. The following provisions shall apply within
21	such district:		or the Zoning Maps. The following provisions shall apply within
22			
23	(a) Rest	taurants as	defined in Section 790.91 of this Code and Bars as defined in
24	Section 780.22	- 790.22 of	this Code may be permitted as a conditional use on the ground level
25			

if, in addition to the criteria set forth in Section 303, the Planning Commission finds that the
 Restaurant or Bar does not occupy:

- 3 (1) a space that is currently or was last occupied by a Basic Neighborhood Sale
 4 or Service, as defined in Section 780.3(b), or by a permitted principal use under Section 722
 5 (North Beach Controls); or
- 6 (2) a vacant space last occupied by a nonconforming use or a permitted
 7 conditional use under Section 722 (North Beach Controls) that has been discontinued or
 8 abandoned pursuant to Section 186.1(d) or Section 178(d) of this Code.
- 9

25

. . .

10 SEC. 781.1. TARAVAL STREET RESTAURANT SUBDISTRICT.

- In order to preserve the mix and variety of goods and services provided to the Sunset 11 12 and Parkside neighborhoods and City residents, prevent further proliferation of restaurant 13 uses and prevent further aggravation of parking and traffic congestion in this district, there 14 shall be a Taraval Street Restaurant Subdistrict, generally applicable for the NC-1-zoned 15 portion of Taraval Street located between 40th and 41st Avenues and between 45th and 47th 16 Avenues, and for the NC-2-zoned portion of Taraval Street located between 12th and 36th 17 Avenues, as designated on Sectional Maps 55U and GSU SU05 and SU06 of the Zoning Map. 18 The following provisions shall apply within such subdistrict: 19 (a) Restaurants and Limited-Restaurants, as defined in Sections 790.90 and 790.91 of 20 this Code, are permitted as conditional uses on the first story and below. 21 (b) Restaurants and Limited-Restaurants also defined as formula retail, as defined in 22 Section 703.3 of this Code, shall not be permitted in this subdistrict. 23 (c) The provisions of Sections 180 through 186.1 of this Code shall govern Restaurants 24 and Limited-Restaurants also defined as formula retail, which existed lawfully at the effective
 - Supervisor Chu BOARD OF SUPERVISORS

date of this Code in this subdistrict.

1 SEC. 781.5. MISSION STREET FORMULA RETAIL RESTAURANT SUBDISTRICT.

2 In order to preserve the mix and variety of goods and services provided to the Mission 3 neighborhood and City residents and prevent further proliferation of formula retail restaurant 4 uses, there shall be a Mission Street Formula Retail Restaurant Subdistrict, generally 5 applicable for the NC-3-zoned portion of Mission Street between 14th and Randall Streets, as designated on Sectional Map 7SU of the Zoning Map. The following provisions shall apply 6 7 within such subdistrict: 8 (a) A Limited-Restaurant use, as defined by Planning Code Section 790.90, and a Restaurant Use, as defined by Planning Code Section 790.91, that are also Formula Retail 9 10 Uses, as defined in Planning Code Section 703.3, shall not be permitted in this subdistrict. 11 (b) The provisions of Sections 180 through 186.1 of this Code shall govern Formula 12 Retail Limited-Restaurants and Restaurants which existed lawfully at the effective date of this 13 Code in this subdistrict. 14 SEC. 786. LOWER HAIGHT STREET TOBACCO PARAPHERNALIA RESTRICTED USE 15 DISTRICT. 16 (a) Findings. There are an unusually large number of Tobacco Paraphernalia Establishments, as 17 defined in Section 227(v), in the Neighborhood Commercial Districts located generally along lower 18 Haight Street - specifically, the Small-Scale Neighborhood Commercial District located generally 19 along Haight Street at Divisadero Street; the Neighborhood Commercial District located generally 20 along Haight Street at Scott Street; the Neighborhood Commercial District located generally along 21 Haight Street at Pierce Street; and the Small-Scale Neighborhood Commercial District located 22 generally along Haight Street at and between Steiner and Webster Streets. The existence of this 23 inordinate number of Tobacco Paraphernalia Establishments appears to contribute directly to 24 numerous peace, health, safety, and general welfare problems in the area, including drug use, drug 25 sales, drug trafficking, other crimes associated with drug use, loitering, and littering, as well as traffic

1	circulation, parking and noise problems on public streets and neighborhood lots. The existence of such
2	problems creates serious impacts on the health, safety, and welfare of residents of nearby areas,
3	including fear for the safety of children, elderly residents and visitors to the area. These problems also
4	contribute to the deterioration of the neighborhood and concomitant devaluation of property and
5	destruction of community values and quality of life, and discourage more desirable and needed
6	commercial uses in the area.
7	
8	order to preserve the residential character and the neighborhood-serving commercial uses of the area,
9	and to alleviate the problems associated with the inordinate number of Tobacco Paraphernalia
10	Establishments in the area, the Lower Haight Street Tobacco Paraphernalia Restricted Use District
11	(Lower Haight Street Tobacco Paraphernalia RUD) is hereby established for the following:
12	(1) Properties in the Small-Scale Neighborhood Commercial District located generally along
13	Haight Street at Divisadero Street;
14	(2) Properties in the Neighborhood Commercial Cluster District located generally along
15	Haight Street at Scott Street;
16	(3) Properties in the Neighborhood Commercial Cluster District located generally along
17	Haight Street at Pierce Street;
18	(4) Properties in the Small-Scale Neighborhood Commercial District located generally along
19	Haight Street at and between Steiner and Webster Streets.
20	- The above Neighborhood Commercial Cluster Districts and Small-Scale Neighborhood Commercial
21	Districts are designated on Zoning Use and District Map ZN 07 of the Zoning Map of the City and
22	County of San Francisco. Block and lot numbers for the properties included in these districts are on file
23	with the Clerk of the Board of Supervisors in File No. , and are incorporated herein by reference. The
24	Lower Haight Street Tobacco Paraphernalia RUD is designated on Special Use District Map SU 07 of
25	the Zoning Map of the City and County of San Francisco.

- 1 -(c) Controls.
- 2 (1) No new Tobacco Paraphernalia Establishments shall be permitted in the Lower Haight
 3 Street Tobacco Paraphernalia RUD.
- 4 (2) The prohibition on Tobacco Paraphernalia Establishments shall not be interpreted to
 5 prohibit temporary uses, as described in Planning Code Section 205.1 to 205.3.
- 6 <u>(3) Continuation of Existing Tobacco Paraphernalia Establishments. In the Lower Haight</u>
- 7 Street Tobacco Paraphernalia RUD, any Tobacco Paraphernalia Establishment in existence as to the
- 8 *effective date of this Ordinance may continue its operations in accordance with Planning Code section*
- 9 180 through 186.2, subject to the following provisions:
- (A) For purposes of this Section, the period for discontinuance for Tobacco Paraphernalia
 Establishments shall be eighteen (18) months, as provided in Section 186.1(d).
- 12 (B) A break in continuous operations shall not be interpreted to include the following: a
- 13 *change in ownership; or to the re-establishment or repair of a Tobacco Paraphernalia Establishment*
- 14 *on the same lot after destruction or damage due to fire, riot, insurrection or act of God; provided,*
- 15 *however, that there is no expansion or significant change in mode or character of the enterprise which*
- 16 *intensifies the area devoted to selling Tobacco Paraphernalia.*
- 17 *(d) Definitions: The following definitions shall apply to this Section 786.*
- 18 (1) "Tobacco Paraphernalia" shall mean, in accordance with Section 277(v) and 790.123 of
- 19 *this Code, paraphernalia, devices, or instruments that are designed or manufactured for the smoking,*
- 20 *ingesting, inhaling, or otherwise introducing into the body of tobacco, products prepared from tobacco,*
- 21 *or controlled substances as defined in California Health and Safety Code Sections 11054 et seq.*
- 22 *"Tobacco Paraphernalia" does not include lighters, matches, cigarette holders, any device used to*
- 23 store or preserve tobacco, tobacco, cigarettes, cigarette papers, cigars, or any other preparation of
- 24 tobacco that is permitted by existing law. Medical Cannabis Dispensaries, as defined in Section 3201(f)
- 25 of the San Francisco Health Code, are not Tobacco Paraphernalia Establishments.
 - Supervisor Chu BOARD OF SUPERVISORS

- 1 (2) A "Tobacco Paraphernalia Establishment" shall mean, in accordance with Sections 227(v)
- 2 *and 790.123 of this Code, a retail use where Tobacco Paraphernalia is sold, distributed, delivered,*
- 3 *furnished or marketed from one person to another.*
- 4 *(d)* Sunset Provision. This Section 786 shall be repealed three years after its initial effective date
- 5 *unless the Board of Supervisors, on or before that date, extends or re-enacts it.*
- 6 SEC. 790.22. BAR.
- A retail use which provides on-site alcoholic beverage sales for drinking on the
 premises, including bars serving beer, wine and/or liquor to the customer where no person
 under 21 years of age is admitted (with Alcoholic Beverage Control [ABC] license types 42,
 48, or 61) and drinking establishments serving liquor (with ABC licenses 42 or 60) in
 conjunction with other uses which admit minors, such as restaurants, movie theaters, and
- 12 other entertainment. <u>*This use must comply with the controls set forth in Section 703.5.*</u>
- 13

14 SEC. 790.55. LIQUOR STORE.

A retail use which sells beer, wine, or distilled spirits to a customer in an open or closed
container for consumption off the premises and which needs a State of California Alcoholic
Beverage Control Board License type 20 (off-sale beer and wine) or type 21 (off-sale general)
This classification shall not include retail uses that:

- 19 (\underline{a} +) are \underline{both} ($\underline{1}$ \underline{a}) classified as a general grocery store use as set forth in Section 20 790.102(a), \underline{or} a specialty grocery store use as set forth in Section 790.102(b), and ($\underline{2}$ \underline{b}) have 21 a gross floor area devoted to alcoholic beverages that is within the accessory use limits set 22 forth in Section 703.2(b)(1)(C)(vi); or
- 23 (<u>*b*</u> 2) have <u>both</u> (<u>1</u> a) a use size as defined in Section 790.130 of this Code of greater 24 than 10,000 gross square feet and (<u>2</u> b) a gross floor area devoted to alcoholic beverages 25

that is within accessory use limits as set forth in Section 204.2 or 703.2(b)(1)(c) of this Code,
depending on the zoning district in which the use is located.

3 (c) For purposes of Planning Code Sections 249.5, 781.8, 781.9, 782, 783, and 784, 4 the retail uses explicitly exempted from this definition as set forth above shall only apply to 5 general grocery and specialty grocery stores that exceed 5,000s/f in size, *shall that do* not: 6 (1 a) sell any malt beverage with an alcohol content greater than 5.7% by 7 volume; any wine with an alcohol content of greater than 15% by volume, except for "dinner 8 wines" that have been aged two years or more and maintained in a corked bottle; or any 9 distilled spirits in container sizes smaller than 600 ml; 10 (2 b) devote more than 15% of the gross square footage of the establishment to 11 the display and sale of alcoholic beverages; and 12 (3 e) sell single servings of beer in container sizes 24 oz. or smaller. 13 14 SEC. 790.60. MASSAGE ESTABLISHMENT. 15 A retail use as defined in Section 1900 of the Health Code, except a use that is a sole 16 proprietorship, as defined in California Business and Professions Code Section 4612(b)(1), and where 17 the sole proprietor is certified pursuant to the California Business and Professions Code Section 4600 18 et sea., or one that employs or uses only persons certified by the state's Massage Therapy Organization, 19 pursuant to the California Business and Professions Code Section 4600 et seq., provided that the 20 massage establishment has first obtained a permit from the Department of Public Health pursuant to 21 Section 1908 of the San Francisco Health Code, and provided that: 22 (a) The massage use is accessory to a principal use, if the massage use is accessed by the 23 principal use and: (1) the principal use is a dwelling unit and the massage use conforms to the 24 requirements of Section 204.1, for accessory uses for dwelling units in R or NC districts; or (2) the 25

1	principal use is a tourist hotel as defined in Section 790.46 of this Code, that contains 100 or more							
2	rooms, a large institution as defined in Section 790.50 of this Code, or a hospital or medical center, as							
3	defined in Section 790.44 of this Code, or							
4	(b) the only massage service provided is chair massage, such service is visible to the public, and							
5	customers are fully-clothed at all times.							
6	(c) If the massage use does not meet the requirements of (a) or (b), above, then the massage use							
7	shall obtain a conditional use permit from the Planning Commission, pursuant to Section 303 of this							
8	<i>Code.</i> When considering an application for a conditional use permit pursuant to this subsection, the							
9	Planning Commission shall consider, in addition to the criteria listed in Section 303(c), the following							
10	criteria:							
11	criteriu.							
12	(1) Whether the applicant has obtained, and maintains in good standing, a permit for a							
13	Massage Establishment from the Department of Public Health pursuant to Section 1908 of the San							
14	Francisco Health Code;							
15	(2) Whether the use's facade is transparent and open to the public. Permanent transparency and							
16	openness are preferable. Elements that lend openness and transparency to a facade include: i) active							
17	street frontage of at least 25' in length where 75% of that length is devoted to entrances to							
18	commercially used space or windows at the pedestrian eye-level; ii) windows that use clear, untinted							
19	glass, except for decorative or architectural accent; iii) any decorative railings or decorative grille							
20	work, other than wire mesh, which is placed in front of or behind such windows, should be at least 75							
21	percent open to perpendicular view and no more than six feet in height above grade;							
22	(3) Whether the use includes pedestrian-oriented lighting. Well lit establishments where lighting							
23	is installed and maintained along all public rights-of-way adjacent to the building with the massage use							
24	during the post-sunset hours of the massage use are encouraged;							
25								

1	(4) Whether the use is reasonably oriented to facilitate public access. Barriers that make							
2	entrance to the use more difficult than to an average service-provider in the area are to be strongly							
3	discouraged. These include (but are not limited to) foyers equipped with double doors that can be							
4	opened only from the inside and security cameras.							
5	(d) Nothing herein shall preclude the Board of Supervisors from adopting more restrictive							
6	provisions for Massage Establishments, or prohibiting Massage Establishments in specific areas of the							
7	City.							
8	(a) Definition Massace establishments are defined by Section 1000 of the San Engraises							
9	(a) Definition. Massage establishments are defined by Section 1900 of the San Francisco							
10	Health Code. The massage establishment shall first obtain a permit from the Department of Public							
11	Health pursuant to Section 1908 of the San Francisco Health Code.							
12	(b) Controls. Massage establishments shall generally be subject to Conditional Use							
	authorization. Certain exceptions to the Conditional Use requirement for accessory use massage are							
13	described in subsection (c) below. When considering an application for a conditional use permit							
14	pursuant to this subsection, the Planning Commission shall consider, in addition to the criteria listed in							
15	Section 303(c), the additional criteria described in Section 303(o).							
16								
17	(c) Exceptions. Certain exceptions would allow a massage use to be "permitted" without a							
18	Conditional Use authorization including:							
19	(1) Certain Accessory Use Massage, provided that the massage use is accessory to a							
20	principal use; the massage use is accessed by the principal use; and							
21								
22	(A) the principal use is a dwelling unit and the massage use conforms to the							
23	requirements of Section 204.1, for accessory uses for dwelling units in R or NC districts; or							
24	(B) the principal use is a tourist hotel as defined in Section 790.46 of this							
25	Code, that contains 100 or more rooms,							
20								

1	(C) the principal use is a large institution as defined in Section 790.50 of this
2	<u>Code, or</u>
3	(D) the principal use is a hospital or medical center, as defined in Section 790.44
4	of this Code.
5	(2) Chair Massage. The only massage service provided is chair massage, such service
6	is visible to the public, and customers are fully-clothed at all times.
7	
8	(3) California State Certification. State certified massage establishments, as defined by
9	Section 1900 of the San Francisco Health Code, that is a sole proprietorship, as defined in California
10	Business and Professions Code Section 4612(b)(1), and where the sole proprietor is certified pursuant
11	to the California Business and Professions Code Section 4600 et seq., or one that employs or uses only
12	persons certified by the state's Massage Therapy Organization, pursuant to the California Business and
13	Professions Code Section 4600 et seq., shall be regulated as a "Medical Service" use as defined by
14	Section 790.114 or 890.114 provided that the massage establishment has first obtained a permit from
15	the Department of Public Health pursuant to Section 1908 of the San Francisco Health Code.
16	(d) Enforcement. Any massage establishment or exempted massage use found to be operating,
17	conducted or maintained contrary to the provisions of this Code shall be found to be operating in
18	violation of this Code and will be subject to enforcement as provided in Section 176. No application or
19	building permit to establish a massage establishment or exempted massage use will be accepted within
20	one year after the subject property if found operating in violation of the provisions of this Code.
21	SEC. 790.90. LIMITED-RESTAURANT.
22	(a) A retail eating and/or drinking use which serves <i>ready-to-eat</i> foods and/or drinks to
23	customers for consumption on or off the premises, that may or may not have seating. It may
24	
25	

include wholesaling, manufacturing, or processing of foods, goods, or commodities on the
 premises as an accessory use as set forth in Section 703.2(b)(1)(C)(v).

- (b) It includes, but is not limited to, specialty foods provided by bakeries, delicatessens,
 and confectioneries meeting the above characteristics but is distinct from a Restaurant, as
 defined in Section 790.91, and a Bar, as defined in Section 790.22. It may also operate as a
 Take-Out Food use as defined in Section 790.122.
- (c) It shall not provide on-site beer and/or wine sales for consumption on the premises,
 but may provide off-site beer and/or wine sales for consumption off the premises with a
 California Alcoholic Beverage Control Board License type 20 (off-sale beer and wine) within
 the accessory use limits as set forth in Section 703.2(b)(1)(C)(vi). *This use must comply with the controls set forth in Section 703.5.*
- 12

13 SEC. 790.91. RESTAURANT.

14 A retail eating or eating and drinking use which serves *prepared, ready-to-eat cooked* foods to 15 customers for consumption on or off the premises and which has seating. It may have a 16 Take-Out Food use as defined by Planning Code Section 790.122 as a minor and incidental 17 use. It may provide on-site beer, wine, and/or liquor sales for drinking on the premises (with 18 ABC licenses 41, 47, 59, or 75); however, if it does so it shall be required to operate as a Bona Fide Eating Place as defined in Section 790.142. It is distinct and separate from the 19 20 Limited-Restaurant definition, as defined in Sections 790.90 of this Code. *This use must comply* 21 with the controls set forth in section 703.5.

22

23 SEC. 790.123. TOBACCO PARAPHERNALIA ESTABLISHMENT

- A Tobacco Paraphernalia Establishment shall be, as established in Section 227(v) of this
- code, a retail use where more than 10% of the square footage of occupied floor area, as

1 defined in Section 102.10, or more than 10 linear feet of display area projected to the floor, 2 whichever is less, is dedicated to the sale, distribution, delivery, furnishing or marketing of 3 Tobacco Paraphernalia from one person to another. For purposes of Sections 719, 719.1, 4 786, 723 and 723.1 of this Code, Tobacco Paraphernalia Establishments shall mean retail 5 uses where Tobacco Paraphernalia is sold, distributed, delivered, furnished or marketed from 6 one person to another. "Tobacco Paraphernalia" means paraphernalia, devices, or 7 instruments that are designed or manufactured for the smoking, ingesting, inhaling, or 8 otherwise introducing into the body of tobacco, products prepared from tobacco, or controlled 9 substances as defined in California Health and Safety Code Sections 11054 et seq. "Tobacco 10 Paraphernalia" does not include lighters, matches, cigarette holders, any device used to store 11 or preserve tobacco, tobacco, cigarettes, cigarette papers, cigars, or any other preparation of 12 tobacco that is permitted by existing law. Medical Cannabis Dispensaries, as defined in 13 Section 3201(f) 3301(f) of the San Francisco Health Code, are not Tobacco Paraphernalia 14 Establishments. 15 SEC. 802.2. SPECIAL USE DISTRICTS. 16 Portions of the area covered by this Article are also subject to the provisions of Section 235 17

18

19 SEC. 803.2. USES PERMITTED IN CHINATOWN MIXED USE DISTRICTS.

- 20
- 21 (b) **Use Limitations.** Uses in Chinatown Mixed Use Districts are either permitted,
- 22 conditional, accessory, temporary, or are not permitted.
- 23 (1) **Permitted Uses.** All permitted uses in Chinatown Mixed Use Districts shall 24 be conducted within an enclosed building, unless otherwise specifically allowed in this Code. 25

236 of this Code.

. . .

1 Exceptions from this requirement are: accessory off-street parking and loading; uses which, 2 when located outside of a building, gualify as an outdoor activity area, as defined in Section 3 890.71 of this Code; as Neighborhood Agriculture, as defined in Section 102.35; and uses 4 which by their nature are to be conducted in an open lot or outside a building, as described in 5 Sections 890 through 890.140 of this Code. If there are two or more uses in a structure and 6 none is classified under Section 803.2(b)(1)(C) of this Code as accessory, then each of these 7 uses will be considered separately as an independent permitted, conditional, temporary or not 8 permitted use.

9 (A) Principal Uses. Principal uses are permitted as of right in a
10 Chinatown Mixed Use District, when so indicated in Sections 810.1 through 812.96 of this
11 Code for each district class.

12 (B) Conditional Uses. Conditional uses are permitted in a Chinatown 13 Mixed Use District when authorized by the Planning Commission; whether a use is conditional 14 in a given district is indicated in Sections 810 through 812. Conditional uses are subject to the 15 provisions set forth in Section 303 of this Code. In the case of formula retail uses, the 16 provisions of Planning Code Section 303(i) shall apply. 17 (i) An establishment which sells beer and wine with motor vehicle 18 fuel is a conditional use, and shall be governed by Section 229. 19 (ii) Any use or feature which lawfully existed and was permitted as 20 a principal or conditional use on the effective date of these controls which is not otherwise 21 nonconforming or noncomplying as defined in Section 180 of this Code, and which use or 22 feature is not permitted under this Article is deemed to be a permitted conditional use subject 23 to the provisions of this Code. 24 (iii) Notwithstanding any other provision of this Article, a change in 25 use or demolition of a movie theater use, as set forth in Section 890.64, shall require

conditional use authorization. This Subsection shall not authorize a change in use if the new
 use or uses are otherwise prohibited.

(iv) Notwithstanding any other provision of this Article, a change in
use or demolition of a general grocery store use, as set forth in Section 890.102(a) and as
further defined in Section 790.102(a), which use exceeds 5,000 gross square feet shall
require conditional use authorization. This Subsection shall not authorize a change in use if
the new use or uses are otherwise prohibited.

8 (v) Installing a garage in an existing residential building of four or
9 more units requires a mandatory discretionary review hearing by the Planning Commission;
10 Section 311 notice is required for a building of less than four units. In approving installation of
11 the garage, the Planning Commission shall find that:

12 (<u>a.</u> 1) the proposed garage opening/addition of off-street
 13 parking will not cause the "removal" or "conversion of residential unit," as those terms are
 14 defined in Section 317 of this Code;

(b. 2) the proposed garage opening/addition of off-street
 parking will not substantially decrease the livability of a dwelling unit without increasing the
 floor area in a commensurate amount;

18 (<u>c.</u> 3) the building has not had two or more "no-fault"
 19 evictions, as defined in Section 37.9(a)(7) - (13) of the San Francisco Administrative Code,

20 with each eviction associated with a separate unit(s) within the past ten years, and

(<u>d.</u> 4) the proposed garage/addition of off-street parking

installation is consistent with the Priority Policies of Section 101.1 of this Code.

23 Prior to the Planning Commission hearing, or prior to issuance of notification under Section

24 311(c)(2) of this Code, the Planning Department shall require a signed affidavit by the project

sponsor attesting to <u>*a.*, *b.*, (1), (2),</u> and <u>*c*. (3)</u> above, which the Department shall independently

Supervisor Chu BOARD OF SUPERVISORS

21

verify. The Department shall also have made a determination that the project complies with <u>*d*.</u>
 (4) above.

3 (vi)(v) Large-Scale Urban Agriculture, as defined in Section
 4 102.35(b), shall require conditional use authorization.

5 (C) Accessory Uses. Subject to the limitations set forth below and in 6 Sections 204.1 (Accessory Uses for Dwelling Units in R Districts) and 204.5 (Parking and 7 Loading as Accessory Uses) of this Code, a related minor use which is either necessary to the 8 operation or enjoyment of a lawful principal use or conditional use or is appropriate, incidental 9 and subordinate to any such use, shall be permitted in Chinatown Mixed Use Districts as an 10 accessory use when located on the same lot. Any use not qualified as an accessory use shall 11 only be allowed as a principal or conditional use, unless it qualifies as a temporary use under 12 Sections 205 through 205.2 of this Code. 13 No use in a Chinatown Mixed Use District will be considered accessory to a principal use 14 which involves or requires any of the following: 15 (i) The use of more than 1/3 of the total floor area occupied by both 16 the accessory use and the principal use to which it is accessory, combined, except in the case 17 of accessory off-street parking; 18 (ii) Any bar or restaurant, or any other retail establishment which serves liquor for consumption on-site; 19 20 (iii) Any take-out food use, except for a take-out food use which 21 occupies 100 square feet or less (including the area devoted to food preparation and service 22 and excluding storage and waiting areas) in a retail grocery or specialty food store; 23 (iv) The wholesaling, manufacturing or processing of foods, goods, 24 or commodities on the premises of an establishment which does not also provide for primarily 25

1 retail sale of such foods, goods or commodities at the same location where such wholesaling, 2 manufacturing or processing takes place. 3 (v) Medical Cannabis Dispensaries as defined in 890.133. 4 (vi)(v) Any other entertainment use, as defined in Section 890.37, 5 except for one that involves a Limited Live Performance Permit as set forth in Police Code 6 Section 1060 et seq. 7 No part of this subsection (C) shall prohibit take-out food activity which 8 operates in conjunction with a fast-food restaurant. A fast-food restaurant, by definition, 9 includes take-out food as an accessory and necessary part of its operation. 10 (D) **Temporary Uses.** Uses not otherwise permitted are permitted in 11 Chinatown Mixed Use Districts to the extent authorized by Sections 205, 205.1 or 205.2 of this 12 Code. 13 (2) Not Permitted Uses. 14 (A) Uses which are not listed in this Article are not permitted in a 15 Chinatown Mixed Use District unless determined by the Zoning Administrator to be permitted 16 uses in accordance with Section 307(a) of this Code. 17 (B) No use, even though listed as a permitted use or otherwise allowed, 18 shall be permitted in a Chinatown Mixed Use District which, by reason of its nature or manner 19 of operation, creates conditions that are hazardous, noxious, or offensive through the 20 emission of odor, fumes, smoke, cinders, dust, gas, vibration, glare, refuse, water-carried 21 waste, or excessive noise. 22 (C) The establishment of a use that sells alcoholic beverages, other than 23 beer and wine, concurrent with motor vehicle fuel is prohibited, and shall be governed by 24 Section 229.

25

(D) No off-street parking garage installations or new curb cuts are
 permitted on the alleyways in the Chinatown Mixed-Use Districts.

3

4 SEC. 803.3. USES PERMITTED IN EASTERN NEIGHBORHOODS MIXED USE DISTRICTS 5 AND SOUTH OF MARKET USE MIXED USE DISTRICTS.

6 (a) Use Categories. A use is the specified purpose for which a property or building is
7 used, occupied, maintained, or leased. Whether or not a use is permitted in a specific Eastern
8 Neighborhood Mixed Use District and South of Market Mixed Use District is generally set
9 forth, summarized or cross-referenced in Sections 813.3 through 818 and 840 through 843 of
10 this Code for each district class.

(b) Use Limitations. Uses in Eastern Neighborhood Mixed Use Districts and South of
 Market Mixed Use Districts are either permitted, conditional, accessory, temporary or are not
 permitted.

(1) Permitted Uses. If there are two or more uses in a structure, any use not
 classified below under Section 803.3(b)(1)(C) of this Code as accessory will be considered
 separately as an independent permitted, conditional, temporary or not permitted use.

(A) Principal Uses. Principal uses are permitted as of right in an Eastern
Neighborhood Mixed Use District and South of Market Mixed Use District, when so indicated
in Sections 813 through 818 and 840 through 843 of this Code for the district. Additional
requirements and conditions may be placed on particular uses as provided pursuant to
Section 803.5 through 803.9 and other applicable provisions of this Code.

(B) Conditional Uses. Conditional uses are permitted in an Eastern
 Neighborhood Mixed Use District and South of Market Mixed Use District, when authorized by
 the Planning Commission; whether a use is conditional in a given district is generally indicated
 in Sections 813 through 818 and 840 through 843 of this Code. Conditional uses are subject

to the applicable provisions set forth in Sections 178, 179, 263.11, 303, 316, and 803.5
through 803.9 of this Code.

- 3 (i) An establishment which sells beer or wine with motor vehicle
 4 fuel is a conditional use, and shall be governed by Section 229.
- (ii) Notwithstanding any other provision of this Article, a change in
 use or demolition of a movie theater use, as set forth in Section 890.64, shall require
 conditional use authorization. This Section shall not authorize a change in use if the new use
 or uses are otherwise prohibited.
- 9 (iii) Notwithstanding any other provision of this Article, a change in
 10 use or demolition of a general grocery store use, as set forth in Section 890.102(a) and as
 11 further defined in Section 790.102(a), shall require conditional use authorization. This
 12 Subsection shall not authorize a change in use if the new use or uses are otherwise
 13 prohibited.
- (iv) Large-Scale Urban Agriculture, as defined in Section
 102.35(b), shall require conditional use authorization.
- 16 (C) Accessory Uses. Subject to the limitations set forth below and in Sections 204.1 (Accessory Uses for Dwelling Units in R and NC Districts), 204.2 (Accessory 17 18 Uses for Uses Other Than Dwellings in R Districts): 204.4 (Dwelling Units Accessory to Other Uses), and 204.5 (Parking and Loading as Accessory Uses) of this Code, an accessory use is 19 20 a related minor use which is either necessary to the operation or enjoyment of a lawful 21 principal use or conditional use, or is appropriate, incidental and subordinate to any such use, 22 and shall be permitted as an accessory use in an Eastern Neighborhoods Mixed Use District 23 and South of Market Mixed Use District. In order to accommodate a principal use which is 24 carried out by one business in multiple locations within the same general area, such 25 accessory use need not be located in the same structure or lot as its principal use provided

1 that (1) the accessory use is located within 1,000 feet of the principal use; and (2) the multiple 2 locations existed on April 6, 1990 (the effective date of this amendment). Accessory uses to 3 non-office uses (as defined in Section 890.70) may occupy space which is non-contiguous or 4 on a different story as the principal use so long as the accessory use is located in the same 5 building as the principal use and complies with all other restrictions applicable to such 6 accessory uses. Any use which does not qualify as an accessory use shall be classified as a 7 principal use. No use will be considered accessory to a principal use which involves or requires any of the 8 9 following: 10 (i) The use of more than one-third of the total occupied floor area 11 which is occupied by both the accessory use and principal use to which it is accessory, 12 combined, except in the case of accessory off-street parking or loading which shall be subject 13 to the provisions of Sections 151, 156 and 157 of this Code; 14 (ii) A hotel, motel, inn, hostel, adult entertainment, massage 15 establishment, large fast food restaurant, or movie theater use in a RED, SPD, RSD, SLR, 16 SLI, SSO, DTR, MUG, MUR, MUO, or UMU District; 17 (iii) Any take-out food use, except for a take-out food use which 18 occupies 100 square feet or less (including the area devoted to food preparation and service 19 and excluding storage and waiting areas) in a restaurant, bar, catering establishment, bakery, 20 retail grocery or specialty food store. 21 (iv) Any sign not conforming to the limitations of Section 22 607.2(f)(3). 23 (v) Medical Cannabis Dispensaries as defined in 890.133. 24 (vi)(v) Any nighttime entertainment use, as defined in Section 102.17; provided, however, that 25 a Limited Live Performance Permit as set forth in Police Code Section 1060 et seq. is allowed Supervisor Chu

BOARD OF SUPERVISORS

1	in any District except for (a) an SLI District that is included in the Western SoMa Planning
2	Area Special Use District or (b) an RED, RSD, SLR, MUR, or MUG District.
3	(D) Temporary Uses. Temporary uses not otherwise permitted are
4	permitted in Eastern Neighborhoods Mixed Use Districts and South of Market Mixed Use
5	Districts to the extent authorized by Sections 205 through 205.3 of this Code.
6	
7	SEC. 803.6. FORMULA RETAIL USES IN THE MUG DISTRICT, UMU DISTRICT,
8	CHINATOWN MIXED USE DISTRICTS, AND IN THE WESTERN SOMA PLANNING AREA
9	SPECIAL USE DISTRICT.
10	(a) Findings.
11	(1) San Francisco is a city of diverse and distinct neighborhoods identified in
12	large part by the character of their commercial areas.
13	(2) San Francisco needs to protect its vibrant small business sector and create a
14	supportive environment for new small business innovations. One of the eight Priority Policies
15	of the City's General Plan resolves that "existing neighborhood-serving retail uses be
16	preserved and enhanced and future opportunities for resident employment in and ownership
17	of such businesses enhanced."
18	(3) Retail uses are the land uses most critical to the success of the City's
19	commercial districts.
20	(4) Formula retail businesses are increasing in number in San Francisco, as
21	they are in cities and towns across the country.
22	(5) Money earned by independent businesses is more likely to circulate within
23	the local neighborhood and City economy than the money earned by formula retail businesses
24	which often have corporate offices and vendors located outside of San Francisco.
25	

(6) Formula retail businesses can have a competitive advantage over
 independent operators because they are typically better capitalized and can absorb larger
 startup costs, pay more for lease space, and commit to longer lease contracts. This can put
 pressure on existing businesses and potentially price out new startup independent
 businesses.

6 (7) San Francisco is one of a very few major urban centers in the state in which 7 housing, shops, work places, schools, parks and civic facilities intimately co-exist to create 8 strong identifiable neighborhoods. The neighborhood streets invite walking and bicycling and 9 the City's mix of architecture contributes to a strong sense of neighborhood community within 10 the larger City community.

(8) Notwithstanding the marketability of a retailer's goods or services or the
visual attractiveness of the storefront, the standardized architecture, color schemes, decor
and signage of many formula retail businesses can detract from the distinctive character of
certain neighborhood commercial and mixed use districts.

15 (9) The increase of formula retail businesses in the City's neighborhood 16 commercial and mixed use areas, if not monitored and regulated, will hamper the City's goal 17 of a diverse retail base with distinct neighborhood retailing personalities comprised of a mix of 18 businesses. Specifically, the unregulated and unmonitored establishment of additional formula 19 retail uses may unduly limit or eliminate business establishment opportunities for smaller or 20 medium-sized businesses, many of which tend to be non-traditional or unique, and unduly 21 skew the mix of businesses towards national retailers in lieu of local or regional retailers, 22 thereby decreasing the diversity of merchandise available to residents and visitors and the 23 diversity of purveyors of merchandise.

25

24

Supervisor Chu BOARD OF SUPERVISORS

(b) Formula Retail Uses.

1 (1) Formula Retail Uses Permitted as a Conditional Use. Formula retail uses 2 are permitted in the MUG District, UMU District, Western SoMA Planning Area Special Use 3 District, the Chinatown Community Business District and the Chinatown Residential 4 Neighborhood Commercial District only as a conditional use. When considering an application for a conditional use permit under this Section, the Planning Commission shall consider the 5 6 criteria defined in Section 303(i) of this Code. 7 (2) Formula Retail Uses Prohibited. The establishment of new formula retail 8 uses in the Chinatown Visitor Retail District is prohibited. The establishment of new 9 Restaurant or Limited-Restaurant uses that are also defined as formula retail in any 10 Chinatown Mixed Use Districts is prohibited. 11 12 SEC. 803.7. PERMIT REVIEW PROCEDURES IN THE WESTERN SOMA PLANNING 13 AREA SPECIAL USE DISTRICT ESTABLISHED PURSUANT TO SECTION 823 OF THIS 14 CODE. 15 All building permit applications for demolition, new construction, alterations which expand the 16 exterior dimensions of a building, or changes in use to a formula retail use as defined in 17 Section 803.6 of this Code, a bar as defined in Section 890.22 790.22, a walk-up facility as 18 defined in Section 890.140, other institution as defined in Section 890.50, a full-service 19 restaurant as defined in Section 890.92, a large fast-food restaurant as defined in Section 890.91, a 20 small fast-food restaurant as defined in Section 890.90, a limited restaurant as defined in Section 21 790.90, a restaurant as defined in Section 790.91, a massage establishment as defined in Section 22 890.60, an outdoor activity area as defined in Section 890.71, or an adult or other 23 entertainment use as defined in Sections 890.36 and 890.37, respectively, shall be subject to 24 the notification and review procedures required by Section 312 of this Code.

25

1 SEC. 803.9. COMMERCIAL USES IN MIXED USE DISTRICTS.

2

. . .

3

11

(h) Vertical Controls for Office Uses.

4 (1) **Purpose.** In order to preserve ground floor space for production, distribution,
5 and repair uses and to allow the preservation and enhancement of a diverse mix of land uses,
6 including limited amounts of office space on upper stories, additional vertical zoning controls
7 shall govern office uses as set forth in this Section.

- 8 (2) Applicability. This Section shall apply to all office uses in the MUG and
 9 UMU Districts, where permitted.
- 10 (3) **Definitions.** Office use shall be as defined in Section 890.70 of this Code.
 - (4) Controls.

12 (A) Designated Office Story or Stories. Office uses are not permitted 13 on the ground floor, except as specified in Sections 840.65A and 843.65A. Office uses may 14 be permitted on stories above the ground floor if they are designated as office stories. On any 15 designated office story, office uses are permitted, subject to any applicable use size 16 limitations. On any story not designated as an office story, office uses are not permitted. 17 When an office use is permitted on the ground floor per Sections 840.065A-840.65A and 18 843.65A, it shall not be considered a designated office story for the purposes of Subsection *D* 19 (h)(4)(D) below.

(B) Timing of designation. In the case of new construction, any
designated office story or stories shall be established prior to the issuance of a first building
permit or along with any associated Planning Commission action, whichever occurs first. In
the case of buildings that were constructed prior to the effective date of this Section, any such
story or stories shall be designated prior to the issuance of any building permit for new or

25

1 expanded office uses or along with any associated Planning Commission action, whichever 2 occurs first.

3 (C) **Recordation of designation.** Notice of the designation of office 4 stories shall be recorded as a restriction on the deed of the property along with plans clearly 5 depicting the designated story or stories in relation to the balance of the building. A 6 designated office story may only be re-allocated when the designated office story is first 7 returned to a permitted non-office use and associated building modifications to the designated 8 office story are verified by the Zoning Administrator.

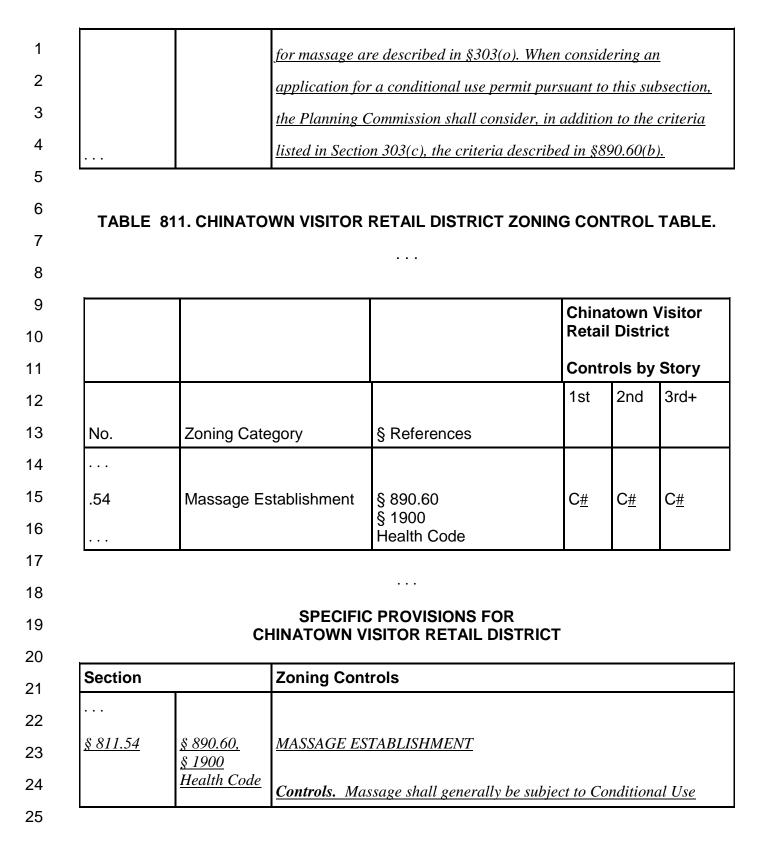
9 (D) Maximum Number of Designated Stories. The maximum number of 10 designated office stories shall correspond to the total number of stories in a given building, as 11 set forth in the table below. The designation of a particular story shall apply to the total floor 12 area of that story and no partial designation, split designation, or other such subdivision of 13 designated floors shall be permitted. For the purposes of the following table, the total number 14 of stories in a given building shall be counted from grade level at curb and shall exclude any 15 basements or below-grade stories.

16

Table 803.9(h) 17 Maximum Number of 18 Total Number of Stories **Designated Office Stories** 19 0 stories (office use NP) 1-story 20 2 - 4 stories 1-story 21 22 5 - 7 stories 2-stories 23 8 or more stories 3-stories 24

25

1	(E) For projects with multiple buildings, consolidation of permitted office										
2	stories may be permitted, pursuant to the controls set forth in 329(d)(8).										
3											
4	TABLE. 810. CHINATOWN COMMUNITY BUSINESS DISTRICT										
5	ZONING CONTROL TABLE.										
6											
7											
8						Chinatown Community					
9						ness D					
10					1st	2nd	3rd+				
11	No.	Zoning Cate	egory	§ References							
12											
13	.54	Massage Es	stablishment	§ 890.60	C <u>#</u>	C <u>#</u>	C <u>#</u>				
14				§ 1900 Health Code							
15											
16											
17		CHINA		C PROVISIONS FOR MUNITY BUSINESS							
18	Quation		7								
19	Section		Zoning Cont	Irois							
20		8 000 60									
21	<u>§ 810.54</u>	<u>§ 890.60,</u> <u>§ 1900</u>	<u>MASSAGE ESTABLISHMENT</u>								
22		<u>Health Code</u>									
23			Controls. Massage shall generally be subject to Conditional Use								
24	authorization. Certain exceptions to the Conditional Use requirement										
25											



			r a conditional use permit	-		
			Commission shall consider			
		<u>890.60(b).</u>	on 505(c), the chierta dest	endeu in _S .	<u>505(0) u</u>	<u>ina</u>
		<u></u>				
TABLE	812. CHINAT		FIAL NEIGHBORHOOD	COMME	RCIAL	DIS
		ZONING	CONTROL TABLE.			
					atown dential	
				Neig	hborho mercia	bod
						/ ວເ
			1		trols by	
No.	Zoning C	ategory	§ References	Cont 1st	2nd	
No.	Zoning C	ategory	§ References		-	
No. .45	Zoning C Take-Ou		§ References § <u>890.122</u> 790.122		-	
				1st	-	
• • • •	Take-Ou			1st	-	3r

Section		Zoning Controls		
•••				
812.54	<u>§ 890.60,</u>	<u>MASSAGE ES</u>	<u>STABLISHMENT</u>	
	<u>§ 1900</u>	Controls Ma	ssage shall generally be	e subject to Conditional Use
	<u>Health Code</u>			the Conditional Use requireme
			_	_
		_	re described in §303(o).	-
			-	nit pursuant to this subsection,
		_		der, in addition to the criteria
			on 303(c), the criteria de	escribed in 303(0) and
		<u>§890.60(b).</u>		
	TABLE 815. R	SD – RESIDE	NTIAL/SERVICE MIX	ED USE DISTRICT
	TABLE 815. R		NTIAL/SERVICE MIX CONTROL TABLE.	
•••	TABLE 815. R			Residential/Service
	TABLE 815. R			Residential/Service
	TABLE 815. R	ZONING		Residential/Service Mixed Use Districts
		ZONING	CONTROL TABLE.	Residential/Service Mixed Use Districts
No.	Zoning Cate	ZONING	CONTROL TABLE.	Residential/Service Mixed Use Districts
No. 815.34A	Zoning Cate	ZONING	CONTROL TABLE. § References § 890.60 § 1900	Residential/Service Mixed Use Districts Controls
No.	Zoning Cate	ZONING	CONTROL TABLE. § References § 890.60	Residential/Service Mixed Use Districts Controls
No. 815.34A	Zoning Cate	ZONING	CONTROL TABLE. § References § 890.60 § 1900	Residential/Service Mixed Use Districts Controls
No. 815.34A	Zoning Cate	ZONING egory stablishment	CONTROL TABLE. § References § 890.60 § 1900 Health Code	Residential/Service Mixed Use Districts Controls C#

1	Section		Zoning Controls
2	Section		Zoning Controls
3			
4	§ 815.34A	§ 890.60,	Only those businesses that can demonstrate to the satisfaction of the
5		§ 1900	Planning Commission that massage services are provided in
6		Health	conjunction with full service spa services are authorized to provide
7		Code	massage services
8			
9			<u>MASSAGE ESTABLISHMENT</u>
10			Controls. Massage shall generally be subject to Conditional Use
11			authorization. Only those businesses that can demonstrate to the
12			satisfaction of the Planning Commission that massage services are
13			provided in conjunction with full-service spa services are authorized
14			to provide massage services.
15			
16			<u>Certain exceptions to the Conditional Use authorization for massage</u>
17			are described in § 303(o). When considering an application for a
18			conditional use permit pursuant to this subsection, the Planning
19			Commission shall consider, in addition to the criteria listed in Section
20			303(c), the criteria described in §303(o) and 890.60(b).
21			
22	<u>SEC. 823. WE</u>	ESTERN SOM	IA PLANNING AREA SPECIAL USE DISTRICT.
23			
24			
25			
	Supervisor Chu		

1	(a) The Western SoMa Planning Area Special Use District, as shown on Section Maps
2	1SU, 7SU, and 8SU of the Zoning Map, is governed buy by Sections 80-3.6 and 803.7 of this
3	Code, and Board of Supervisors Resolution No. 731-04.
4	
5	
6	SEC. 825. DTR - DOWNTOWN RESIDENTIAL DISTRICTS.
7	
8	(c) Use. A use is the specified purpose for which a property or building is used, occupied,
9	maintained, or leased. Uses in Downtown Residential Districts are either permitted, conditional,
10	accessory, temporary or are not permitted. If there are two or more uses in a structure, any use not
11	classified in Section 825(c)(1)(C) of this Code as accessory will be considered separately as an
12	independent permitted, conditional, temporary or not permitted use.
13	(1) Permitted Uses.
14	(A) Principal Uses. All uses are permitted as principal uses as of right in a
15	Downtown Residential district unless otherwise indicated as a Conditional Use or Not Permitted in
16	this Section 825 of this Code or any other Section governing an individual DTR District. Additional
17	requirements and conditions may be placed on particular uses as provided pursuant to Section 803.5
18	and other applicable provisions of this Code.
19	(B) Conditional Uses. Conditional uses are permitted in a Downtown
20	Residential district, when authorized by the Planning Commission; whether a use is conditional in a
21	given district is indicated in the Section of this Code governing the individual DTR District.
22	Conditional uses are subject to the applicable provisions set forth in Sections 178, 179, 263.11, 303,
23	<u>316, and 803.5 of this Code.</u>
24	
25	

1	(i) Notwithstanding any other provision of this Article, a change in use or
2	demolition of a movie theater use, as set forth in Section 890.64, shall require conditional use
3	authorization. This Section shall not authorize a change in use if the new use or uses are otherwise
4	prohibited.
5	(C) Accessory Uses. Subject to the limitations set forth below, in Section 151.1,
6	and elsewhere in this Code, an accessory use is a related minor use which is either necessary to the
7	operation or enjoyment of a lawful principal use or conditional use, or is appropriate, incidental and
8	subordinate to any such use, and shall be permitted as an accessory use in a Downtown Residential
9	district. In order to accommodate a principal use which is carried out by one business in multiple
10	locations within the same general area, such accessory use need not be located in the same structure or
11	lot as its principal use provided that (1) the accessory use is located within 1,000 feet of the principal
12	use, (2) the multiple locations existed on the effective date of this amendment; and (3) the existence of
13	the multiple locations is acknowledged in writing by the Zoning Administrator within 60 days after the
14	effective date of this amendment. Any use, which does not qualify as an accessory use, shall be
15	classified as a principal use. No use will be considered accessory to a principal use, which involves or
16	requires any of the following:
17	(i) The use of more than one-third of the total occupied floor area which
18	is occupied by both the accessory use and principal use to which it is accessory, combined, except in
19	the case of accessory off-street parking or loading which shall be subject to the provisions of Sections
20	<u>151, 151.1, 156 and 157 of this Code;</u>
21	(ii) Nighttime entertainment, massage establishment, or movie theater
22	<u>use;</u>
23	(iii) Any sign not conforming to the limitations of Section 607.2(f)(3).
24	(D) Temporary Uses. Temporary uses not otherwise permitted are permitted in
25	Downtown Residential districts to the extent authorized by Sections 205 through 205.4 of this Code.

1	(E) Prohibited Uses.
2	(i) Uses which are specifically listed as Not Permitted (NP) in any
3	Section governing an individual DTR District are not permitted. The use provisions of an individual
4	DTR District shall apply in case of conflict with use limitations in Section 825. Signs not specifically
5	permitted in Article 6 are not permitted.
6	(ii) No use, even though listed as a permitted use or otherwise allowed,
7	shall be permitted in a Downtown Residential district which, by reason of its nature or manner of
8	operation, creates conditions that are hazardous, noxious, or offensive through the emission of odor,
9	fumes, smoke, cinders, dust, gas, vibration, glare, refuse, water-carried waste, or excessive noise.
10	(iii) The establishment of a use that sells alcoholic beverages, other than
11	beer and wine, concurrent with motor vehicle fuel is prohibited, and shall be governed by Section 229.
12	(2) Residential Use Controls.
13	Unless otherwise specified in a Section governing an individual DTR district, the following residential
14	use controls shall apply:
15	(A) Required Residential to Non-Residential Use Ratio. For newly constructed
16	buildings or additions which exceed 20 percent or more of an existing structure's gross floor area, at
17	least six occupiable square feet of residential use shall be provided for each occupiable square foot of
18	non-residential use, excluding accessory parking, on any lot legally existing. Hotels, inns, or hostels as
19	defined under Section 209.2(d) and (e), time-share or fractional-ownership condominiums, and
20	lawfully existing live/work units shall be considered as non-residential uses for the purpose of this
21	section, and do not satisfy the residential requirement. Exemption from the required use ratio for
22	building additions of less than 20 percent may not be granted for any single lot if such an exemption
23	would increase the total square footage of the building to an amount 20 percent greater than existed on
24	the lot since the adoption of this Section.

25

1	(B) For newly constructed buildings or additions, which exceed 20 percent or
2	more of an existing structure's gross floor area, all building area above 85 feet in height shall be
3	devoted to residential use.
4	(C) Residential Density. There shall be no density limit for residential uses in
5	Downtown Residential districts. The provisions of Sections 207 through 208 related to residential
6	density shall not apply.
7	(d) Reduction of Ground Level Wind Currents.
8	(1) Requirement. New buildings and additions to existing buildings shall be shaped, or
9	other wind-baffling measures shall be adopted, so that the developments will not cause ground-level
10	wind currents to exceed, more than 10 percent of the time year-round, between 7:00 a.m. and 6:00
11	p.m., the comfort level of 11 m.p.h. equivalent wind speed in areas of substantial pedestrian use and
12	seven m.p.h. equivalent wind speed in public seating areas. The term "equivalent wind speed" shall
13	mean an hourly mean wind speed adjusted to incorporate the effects of gustiness or turbulence on
14	pedestrians.
15	(2) When preexisting ambient wind speeds exceed the comfort level, or when a proposed
16	building or addition may cause ambient wind speeds to exceed the comfort level, the building shall be
17	designed to reduce the ambient wind speeds to meet the requirements.
18	(3) Exception. The Zoning Administrator may allow the building or addition to add to
19	the amount of time the comfort level is exceeded by the least practical amount if (i) it can be shown that
20	a building or addition cannot be shaped and other wind-baffling measures cannot be adopted to meet
21	the foregoing requirements without creating an unattractive and ungainly building form and without
22	unduly restricting the development potential of the building site in question, and (ii) the Zoning
23	Administrator concludes that, because of the limited amount by which the comfort level is exceeded, the
24	addition is insubstantial. The Zoning Administrator shall not grant an exception, and, no building or
25	

	(4) Procedures. Procedures an	<u>id methods for implemen</u>	sting this Section shall be
	the Francisco and al Danian Office		<u>uing mis section shuti be</u>
	ne Environmental Review Office	r of the Planning Depar	<u>tment.</u>
ABLE 82	7. RINCON HILL DOWNTOW	N RESIDENTIAL MIX	ED USE DISTRICT (R
	ZONING	CONTROL TABLE.	
on-Reside	ential Standards and Uses		
			Rincon Hill Downtown
			Residential Mix Use District Zor
		1	
No.	Zoning Category	§ References	Controls
•••			
.35	Massage Establishment	§ 890.60 § 1900	C <u>#</u>
• • •		Health Code	
• •			
	<u>SPECIFI</u>	<u>C PROVISIONS FOR</u>	
	<u>RINCON HILL DOWNT</u>	<u>'OWN RESIDENTIAL</u>	<u>MIXED USE</u>
Section	Zoning Contr	<u>rols</u>	
<u>§ 827.35</u>	<u>§ 1900</u>	<u>STABLISHMENT</u>	
	<u>Health Code</u>		

		authorization.	Certain exceptions to	the Conditional Use requirement
		<u>for massage a</u>	re described in §303(o)When considering an
		application fo	r a conditional use per	mit pursuant to this subsection,
		the Planning	Commission shall cons	ider, in addition to the criteria
		listed in Section	on 303(c), the criteria	lescribed in § 303(o) and
		<u>890.60(b).</u>		
	<u>TABLE 8</u>		EACH DOWNTOWN E DISTRICT (SB-DT	
			CONTROL TABLE.	
		ZUNING	CONTROL TABLE.	
lon-Resi	dential Standar	ds and Uses		
				South Beach Downtown Residential District Zoning
No.	Zoning Cat	egory	§ References	Controls
•••				
.35	Massage E	stablishment		C <u>#</u>
•••			§ 1900 Health Code	
	<u>SOUTH</u>		<u>C PROVISIONS FOR NTOWN RESIDENTI</u>	
<u>Section</u>		Zoning Contr	ols	

1	<u>§ 829.35</u>	<u>§ 890.60,</u> <u>§ 1900</u>	<u>MASSAGE ESTABLISHMENT</u>		
2		Health Code			
3			Controls. Massage shall generally be subject to Conditional Use		
4			authorization. Certain exceptions to the Conditional Use requirement		
5			for massage are described in §303(o)When considering an		
6			application for a conditional use permit pursuant to this subsection,		
7			the Planning Commission shall consider, in addition to the criteria		
8			listed in Section 303(c), the criteria described in §303(o) and		
9			<u>890.60(b).</u>		
10					
11	<u>SEC. 890.60.</u>	MASSAGE E	ESTABLISHMENT.		
12	(a) The m	assage use is a	ccessory to a principal use, if the massage use is accessed by the		
13	principal use at	nd: (1) the prin	cipal use is a dwelling unit and the massage use conforms to the		
14	requirements of	f Section 204.1,	for accessory uses for dwelling units in R or NC districts; or (2) the		
15	principal use is	a tourist hotel	as defined in Section 790.46 of this Code, that contains 100 or more		
16	rooms, a large i	institution as de	efined in Section 790.50 of this Code, or a hospital or medical center, as		
17	defined in Section 790.44 of this Code, or				
18	-(b) the on	ly massage ser v	vice provided is chair massage, such service is visible to the public, and		
19	customers are f	fully clothed at	all times.		
20					
21	-(c) If the r	nassage use do	es not meet the requirements of (a) or (b), above, then the massage use		
22	shall obtain a c	onditional use	permit from the Planning Commission, pursuant to Section 303 of this		
23			plication for a conditional use permit pursuant to this subsection, the		
24			nsider, in addition to the criteria listed in Section 303(c), the following		
25	criteria:				

1	(1) Whether the applicant has obtained, and maintains in good standing, a permit for a
2	Massage Establishment from the Department of Public Health pursuant to Section 1908 of the San
3	Francisco Health Code;
4	(2) Whether the use's facade is transparent and open to the public. Permanent transparency
5	and openness are preferable. Elements that lend openness and transparency to a facade include: i)
6	active street frontage of at least 25' in length where 75% of that length is devoted to entrances to
7	commercially used space or windows at the pedestrian eye-level; ii) windows that use clear, untinted
8	glass, except for decorative or architectural accent; iii) any decorative railings or decorative grille
9	work, other than wire mesh, which is placed in front of or behind such windows, should be at least 75
10	percent open to perpendicular view and no more than six feet in height above grade;
11	(3) Whether the use includes pedestrian-oriented lighting. Well lit establishments where
12	lighting is installed and maintained along all public rights-of-way adjacent to the building with the
13	massage use during the post-sunset hours of the massage use are encouraged;
14	(4) Whether the use is reasonably oriented to facilitate public access. Barriers that make
15	entrance to the use more difficult than to an average service-provider in the area are to be strongly
16	discouraged. These include (but are not limited to) foyers equipped with double doors that can be
17	opened only from the inside and security cameras.
18	
19	(d) Nothing herein shall preclude the Board of Supervisors from adopting more restrictive
20	provisions for Massage Establishments, or prohibiting Massage Establishments in specific areas of the
21	City.
22	(a) Definition. Massage establishments are defined by Section 1900 of the San Francisco
23	Health Code; provided that the massage establishment has first obtained a permit from the Department
24	of Public Health pursuant to Section 1908 of the San Francisco Health Code.
25	

1	(b) Controls. Massage establishments shall generally be subject to Conditional Use
2	authorization. Certain exceptions to the Conditional Use for accessory use massage are described in
3	subsection (c) below. When considering an application for a conditional use permit pursuant to this
4	subsection, the Planning Commission shall consider, in addition to the criteria listed in Section 303(c),
5	the additional criteria described in Section 303(o).
6	(c) Exceptions. Certain exceptions would allow a massage use to be "permitted" without a
7	Conditional Use authorization including:
8	(1) Certain Accessory Use Massage and provided that the massage use is accessory to a
9	
10	principal use; the massage use is accessed by the principal use; and
11	(A) the principal use is a dwelling unit and the massage use conforms to the
12	requirements of Section 204.1, for accessory uses for dwelling units in R or NC districts; or
13	(B) the principal use is a tourist hotel as defined in Section 790.46 of this
14	Code, that contains 100 or more rooms,
15	(C) the principal use is a large institution as defined in Section 790.50 of this
16	<u>Code, or</u>
17	
18	(D) the principal use is a hospital or medical center, as defined in Section 790.44
19	of this Code.
20	(2) Chair Massage. The only massage service provided is chair massage, such service
21	is visible to the public, and customers are fully-clothed at all times.
22	(3) California State Certification. State certified massage establishments, as defined by
23	Section 1900 of the San Francisco Health Code, that is a sole proprietorship, as defined in California
24	Business and Professions Code Section 4612(b)(1), and where the sole proprietor is certified pursuant
25	to the California Business and Professions Code Section 4600 et seq., or one that employs or uses only
	Supervisor Chu

1 persons certified by the state's Massage Therapy Organization, pursuant to the California Business and

2 <u>Professions Code Section 4600 et seq., shall be regulated as a "Medical Service" use as defined by</u>

3 <u>Section 790.114 or 890.114 provided that the massage establishment has first obtained a permit from</u>

- 4 *the Department of Public Health pursuant to Section 1908 of the San Francisco Health Code.*
- 5

6

(d) **Enforcement.** Any massage establishment or exempted massage use found to be operating conducted or maintained contrary to the provisions of this Code shall be found to be operating in

7 *violation of the Code and will be subject to enforcement as provided in Section 176. No application or*

8 *building permit to establish a massage establishment or exempted massage use will be accepted within*

- 9 <u>one year after the subject property if found operating in violation of the provisions of this Code.</u>
- 10

11

SEC. 890.123. TOBACCO PARAPHERNALIA ESTABLISHMENT

A Tobacco Paraphernalia Establishment shall be, as established in Section 227(v) of this 12 Code, a retail use where more than 10% of the square footage of occupied floor area, as 13 defined in Section 102.10, or more than 10 linear feet of display area projected to the floor, 14 whichever is less, is dedicated to the sale, distribution, delivery, furnishing or marketing of 15 Tobacco Paraphernalia from one person to another. "Tobacco Paraphernalia" means 16 paraphernalia, devices, or instruments that are designed or manufactured for the smoking, 17 ingesting, inhaling, or otherwise introducing into the body of tobacco, products prepared from 18 tobacco, or controlled substances as defined in California Health and Safety Code Sections 19 11054 et seq. "Tobacco Paraphernalia" does not include lighters, matches, cigarette holders, 20 any device used to store or preserve tobacco, tobacco, cigarettes, cigarette papers, cigars, or 21 any other preparation of tobacco that is permitted by existing law. Medical Cannabis 22 Dispensaries, as defined in Section $\frac{3201(f)}{3301(f)}$ of the San Francisco Health Code, are not 23 Tobacco Paraphernalia Establishments.

- 24
- 25

1 SEC. 890.124. TRADE SHOP.

A retail service use which provides custom-crafted goods and/or services for sale directly to the consumer, reserving some storefront space for display and retail service; if conducted within an enclosed building having no openings other than fixed windows or exits required by law located within 50 feet of any R District. A trade shop includes, but is not limited to:

6 (a) Repair of personal apparel, accessories, household goods, appliances, furniture
7 and similar items, but excluding repair of motor vehicles and structures;

- 8 (b) Upholstery services;
- 9 (c) Carpentry;

(d) Printing of a minor processing nature, including multicopy and blueprinting
 services and printing of pamphlets, brochures, resumes and small reports, but excluding
 printing of books, magazines or newspapers;

13 (e) Tailoring; and

14 (f) Other artisan craft uses, including fine arts uses.

15 (g) Within the South of Market Districts, arts activities falling within Section 102.2
 16 shall not be considered trade shops.

17 (g) (h) Within South of Market and Eastern Neighborhoods Mixed Use Districts, this use 18 shall include the offices of building, plumbing, electrical, painting, masonry, roofing, furnace or 19 pest control contractors and storage of incidental equipment and supplies used by them, if 20 located entirely within an enclosed building having no openings other than fixed windows or 21 exits required by law within 50 feet of an R District. No processing of building materials, such 22 as mixing of concrete or heating of asphalt shall be conducted on the premises. Parking, 23 loading and unloading of all vehicles used by the contractor shall be located entirely within the 24 building containing the use.

25

1	(i) Within the Chinatown Mixed Use Districts, it does not include any shop which uses a					
2	single machine of more than five horsepower capacity, or a shop in which the mechanical					
3	equipment, together with related floor space used primarily by the operators of such					
4	equipment, occ	cupies in the age	gregate more tha	an 1/3 of the tota	I gross floor are	a of the use. A
5	trade shop is distinct from light manufacturing, as defined in Section 890.54(a) of this Code.					
6						
7	<u>SEC. 911. MIS</u>	SION BAY NEI	<u>GHBORHOOD (</u>	COMMERCIAL S	SHOPPING CEM	<u>NTER</u>
8	DISTRICT (MB	<u>-CN-S).</u>				
9	The MB-CN-S	Districts are loca	ated at the north	west corner of 3	rd and 16th Stre	et and the
10	northeast corne	er of 3rd and Ma	ariposa Streets. 1	They are intende	ed to provide reta	ail goods and
11	services for car	r-oriented shopp	pers from a wide	market area as	well as from Mis	sion Bay.
12	Although nonre	sidential uses a	are not limited as	to story, the dis	tricts are expect	ed to contain
13	one story to two	o story buildings	s (one being a su	permarket) with	a substantial ar	nount of off-
14	street parking a	above or adjacer	nt to the building	. Residential use	e is permitted in	both locations.
15	Light industrial uses are permitted in the 3rd and Mariposa location as a conditional use.					
16	Live/work units are permitted in the 3rd and 16th Streets location.					
17			TABLES 90	, ,		
18	MISSION BAY NEIGHBORHOOD COMMERCIAL DISTRICTS (MB-NC-2, MB-NC-3 and MB-CN-S) CONTROL TABLES					
19						
20			• •	••		
21	NONRESIDEN	TIAL USES				
22		Zoning		§ 909	§ 910	§ 911
23	No.	Category	§ References	MB-NC-2	MB-NC-3	MB-NC-S
24	•••					
25	.52	Full-Service	<u>§ 790.92</u>	₽	₽	

		<i>Restauran</i>		_					
.53		Large Fas Food Lim		§ 790.90	<u>С Р</u>	Р		Ρ	
		Restaura							
.54		Small Self	<u>.</u>	§ 790.91	Р	Р		Ρ	
		<i>Service</i> Restaura	nt						
		1							
SEC	. 916. MI	SSION BAY		N SPACE DI	STRICTS.				
	••••				BLE 916				
	N/II	SSION BAY		N SPACE DI		3-0 <u>8)</u> CO		TARI	F
	111					2 00,00			
No.		Z	oning	Category	§ Referen	ces	§ 91	<mark>6</mark> ME	3-OS
•••								Controls	
			'ervice l	vice, Small Sel Restaurant <u>Restaurant,</u> int	€ § 790.92 7 790.91	<u>90.90,</u>	Ρ		
<u>TFM</u>	PORARY	LAND USH	CON	TROLS					
	-	LAND USE		TROLS					
In ore	der of exp	iration date		FROLS			I		
In ore	der of exp			FROLS					
In ore	der of exp	iration date		FROLS			File		
In ore Statu:	der of exp	iration date		FROLS			File Number		<i>Legislation</i>
In ora Statu: Expi	der of exp s as of Aug ration	iration date gust 1, 2002 Subject		FROLS	n uses in the N	lission			Legislation Res. 841-01

1		Chavez Street, Potrero Avenue and the Central Freeway,			
2		in the Valencia Street Neighborhood Commercial			
3		District, in the 24th Street Neighborhood Commercial			
4		District, on Mission Street from 15th Street to Cesar			
5		Chavez Street Zoned NC-3, and in the NEMIZ			
6	2/1/2003	Interim controls regulating certain industrially-zoned	011373	Res. 63-02	
7	2/1/2005	properties on Third Street between Islais Creek and Paul	011575	Res. 05-02	
8		Street			
9		Sireei	<u> </u>		
10	3/9/2003	Visitacion Valley interim controls extension	020207	Res. 101-02	
11	7/7/2003	Interim controls regulating, amending, and extending	020916	Res. 500-02	
12		certain uses in the Mission District.			
13					
14	NOTE: Legis	lation adopted by the Board of Supervisors and the City Plan	ning Commissi	on concerning	
15	interim land i	use controls may be obtained from the Planning Department	at 1660 <u>1650 </u>N	Hission Street,	
16	<u>Suite #400, San Francisco, California 94103.</u>				
17					
18	Section	on 3. The San Francisco Planning Code is hereby ame	nded by repla	icing the	
19	existing graphics in Section 134(c)(4), 144, 261, 263.20 and 270 with the new graphics				
20	below.				
21	SEC.	134. REAR YARDS, R, NC, C, SPD, M, MUG, MUO,	MUR, UMU, F	RSD, SLR,	
22	SLI AND SS	SO DISTRICTS.			
23					
24					
25					
	Supervisor Chu				

1 (c) Reduction of Requirements in RH-2, RH-3, RTO, RTO-M, RM-1 and RM-2 2 Districts. The rear yard requirement stated in Paragraph (a)(2) above, for RH-2, RH-3, RTO, 3 RTO-M, RM-1 and RM-2 Districts, and as stated in Paragraph (a)(1) above, for single room 4 occupancy buildings located in either the South of Market Mixed Use or Eastern 5 Neighborhoods Mixed Use Districts not exceeding a height of 65 feet, shall be reduced in 6 specific situations as described in this Subsection (c), based upon conditions on adjacent lots. 7 Except for those SRO buildings referenced above in this paragraph whose rear yard can be 8 reduced in the circumstances described in Subsection (c) to a 15-foot minimum, under no 9 circumstances, shall the minimum rear yard be thus reduced to less than a depth equal to 25 10 percent of the total depth of the lot on which the building is situated, or to less than 15 feet, 11 whichever is greater.

12 (1)General Rule. In such districts, the forward edge of the required rear yard 13 shall be reduced to a line on the subject lot, parallel to the rear lot line of such lot, which is an 14 average between the depths of the rear building walls of the two adjacent buildings. Except for 15 single room occupancy buildings in the South of Market Mixed Use Districts, in any case in 16 which a rear vard requirement is thus reduced, the last 10 feet of building depth thus 17 permitted on the subject lot shall be limited to a height of 30 feet, measured as prescribed by 18 Section 260 of this Code, or to such lesser height as may be established by Section 261 of this Code. 19

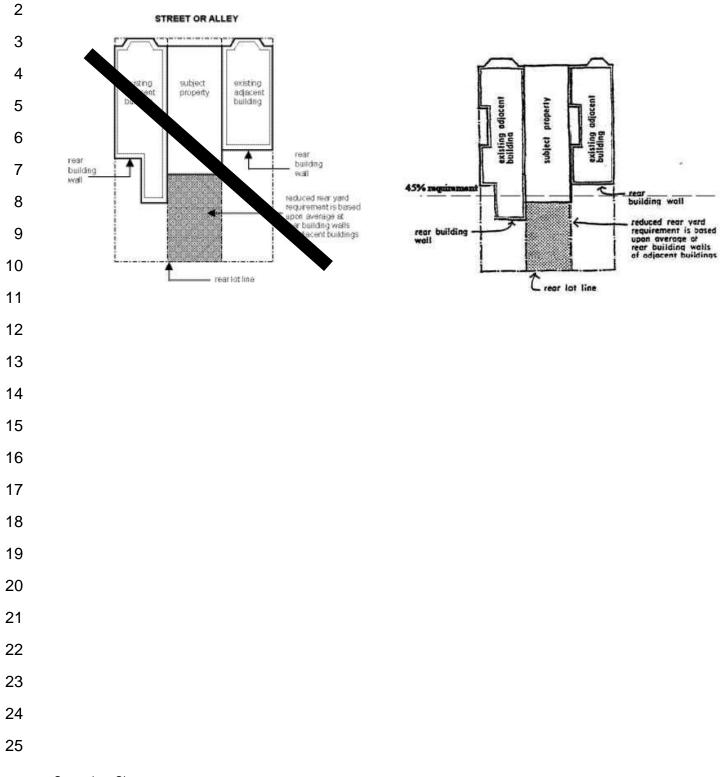
(2) Alternative Method of Averaging. If, under the rule stated in Paragraph
(c)(1) above, a reduction in the required rear yard is permitted, the reduction may alternatively
be averaged in an irregular manner; provided that the area of the resulting reduction shall be
no more than the product of the width of the subject lot along the line established by
Paragraph (c)(1) above times the reduction in depth of rear yard permitted by Paragraph
(c)(1); and provided further that all portions of the open area on the part of the lot to which the

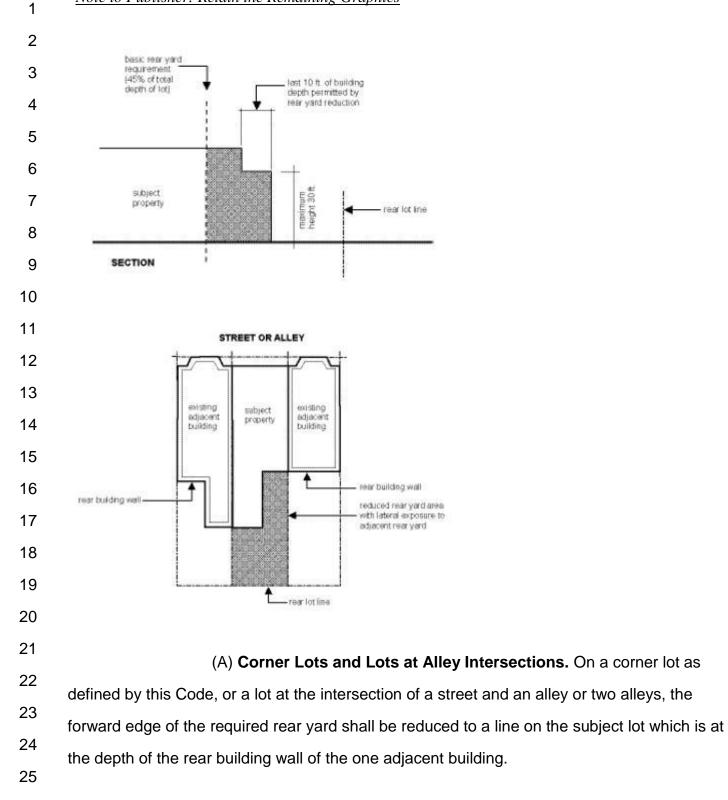
rear yard reduction applies shall be directly exposed laterally to the open area behind the
 adjacent building having the lesser depth of its rear building wall.

3 (3)Method of Measurement. For purposes of this Subsection (c), an "adjacent 4 building" shall mean a building on a lot adjoining the subject lot along a side lot line. In all 5 cases the location of the rear building wall of an adjacent building shall be taken as the line of 6 greatest depth of any portion of the adjacent building which occupies at least 1/2 the width 7 between the side lot lines of the lot on which such adjacent building is located, and which has 8 a height of at least 20 feet above grade, or two stories, whichever is less, excluding all 9 permitted obstructions listed for rear yards in Section 136 of this Code. Where a lot adjoining 10 the subject lot is vacant, or contains no dwelling or group housing structure, or is located in an 11 RH-1(D), RH-1, RH-1(S), RM-3, RM-4, RC, RED, SPD, RSD, SLR, SLI, SSO, NC, C, M or P 12 District, such adjoining lot shall, for purposes of the calculations in this Subsection (c), be 13 considered to have an adjacent building upon it whose rear building wall is at a depth equal to 14 75 percent of the total depth of the subject lot.

(4) Applicability to Special Lot Situations. In the following special lot situations,
the general rule stated in Paragraph (c)(1) above shall be applied as provided in this
Paragraph (c)(4), and the required rear yard shall be reduced if conditions on the adjacent lot
or lots so indicate and if all other requirements of this Section 134 are met.

- 19
- 20
- 21
- 22
- 23
- 24
- 25





Note to Publisher: Retain the Remaining Graphics

(B) Lots Abutting Properties with Buildings that Front on Another

2 Street or Alley. In the case of any lot that abuts along one of its side lot lines upon a lot with a 3 building that fronts on another street or alley, the lot on which it so abuts shall be disregarded, 4 and the forward edge of the required rear yard shall be reduced to a line on the subject lot 5 which is at the depth of the rear building wall of the one adjacent building fronting on the same 6 street or alley. In the case of any lot that abuts along both its side lot lines upon lots with 7 buildings that front on another street or alley, both lots on which it so abuts shall be 8 disregarded, and the minimum rear yard depth for the subject lot shall be equal to 25 percent 9 of the total depth of the subject lot, or 15 feet, whichever is greater.

10

1

(C) Through Lots Abutting Properties that Contain Two Buildings.

11 Where a lot is a through lot having both its front and its rear lot line along streets, alleys, or a 12 street and an alley, and both adjoining lots are also through lots, each containing two 13 dwellings or group housing structures that front at opposite ends of the lot, the subject through 14 lot may also have two buildings according to such established pattern, each fronting at one 15 end of the lot, provided all the other requirements of this Code are met. In such cases the rear 16 yard required by this Section 134 for the subject lot shall be located in the central portion of 17 the lot, between the two buildings on such lot, and the depth of the rear wall of each building 18 from the street or alley on which it fronts shall be established by the average of the depths of 19 the rear building walls of the adjacent buildings fronting on that street or alley. In no case, 20 however, shall the total minimum rear yard for the subject lot be thus reduced to less than a 21 depth equal to 25 percent of the total depth of the subject lot, or to less than 15 feet, 22 whichever is greater. Furthermore, in all cases in which this Subparagraph (c)(4)(C) is 23 applied, the requirements of Section 132 of this Code for front setback areas shall be 24 applicable along both street or alley frontages of the subject through lot.

25

[Note to publisher: Existing graphics are omitted here and remain unchanged.]

1

SEC. 144. STREET FRONTAGES IN RH, RTO, RTO-M, AND RM DISTRICTS.

(a) Purpose. This Section is enacted to assure that in RH, RM, RTO and RTO-M
Districts the ground story of dwellings as viewed from the street is compatible with the scale
and character of the existing street frontage, visually interesting and attractive in relation to
the pattern of the neighborhood, and so designed that adequate areas are provided for front
landscaping, street trees and on-street parking between driveways. The design of ground
story frontages subject to this Section shall also be reviewed for consistency with applicable
design guidelines, including the Ground Floor Residential Design Guidelines.

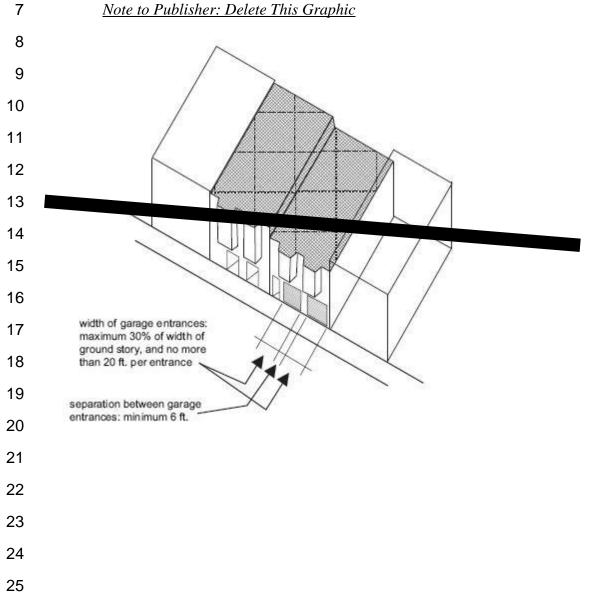
9

(b) Controls.

10 (1)Entrances to Off-Street Parking. Except as otherwise provided herein, in 11 the case of every dwelling in such districts no more than one-third of the width of the ground 12 story along the front lot line, or along a street side lot line, or along a building wall that is set 13 back from any such lot line, shall be devoted to entrances to off-street parking, except that in 14 no event shall a lot be limited by this requirement to a single such entrance of less than ten 15 feet in width, or to a single such entrance of less than 8 feet in RTO and RTO-M districts. In 16 addition, no entrance to off-street parking on any lot shall be wider than 20 feet, and where 17 two or more separate entrances are provided there shall be a minimum separation between 18 such entrances of six feet. Lots in RTO and RTO-M districts are limited to a total of 20 feet per 19 block frontage devoted to entrances to off-street parking. Street-facing garage structures and 20 garage doors may not extend closer to the street than a primary building facade unless the 21 garage structure and garage door are consistent with the features listed in Section 136 of this 22 Code. Entrances to off-street parking shall be located at least six feet from a lot corner located 23 at the intersection of two public rights-of-way.

- 24
- 25

(A) Exceptions. The requirements of this Subsection (1) shall not be
applicable where the lot has an upward or downward slope from the front lot line to the
forward edge of the required rear yard, along the centerline of the building, of more than 20
percent; or where the lot depth and the requirements of this Code for dimensions, areas and
open spaces are such that the permitted building depth is less than 40 feet in an RH-2 District
or less than 65 feet in an RH or RM District.



1	<u>Note to 1 uousner. Insert This Oraphic</u>
2	\sim
3	
4	
5	
6	
7	
8	
9	
10	width of garage entrances: maximum of 1/3 of width of ground story and no more than
11	20 feet per entrance
12	separation between garage
13	
14	
15	
16	
17	(2) Features To Be Provided. In the case of every dwelling in such districts,
18	no less than one-third of the width of the ground story along the front lot line, along a street
19	side lot line, and along a building wall that is set back from any such lot line, shall be devoted
20	to windows, entrances for dwelling units, landscaping, and other architectural features that
21	provide visual relief and interest for the street frontage.
22	(3) Parking Setback. In RTO and RTO-M districts off-street parking is not
23	permitted on the ground floor within the first 20 feet of building depth from any facade facing a
24	street at least 30 feet in width, unless such parking occupies the space otherwise used as the
25	

Note to Publisher: Insert This Graphic

1 drive-aisle or driveway (such as in cases of tandem parking). All off-street parking along these

2 frontages must be wrapped with dwelling units, entrances to dwelling units, commercial uses

3 where permitted, and other uses (other than storage) and building features that generate

- 4 activity or pedestrian interest.
- 5 **S**

SEC. 261. ADDITIONAL HEIGHT LIMITS APPLICABLE TO CERTAIN USE DISTRICTS.

6 (a) General. Notwithstanding any other height limit established by this Article 2.5 to
7 the contrary, the height of dwellings in certain use districts established by Article 2 of this
8 Code shall be further limited by this Section 261. The measurement of such height shall be as
9 prescribed by Section 260.

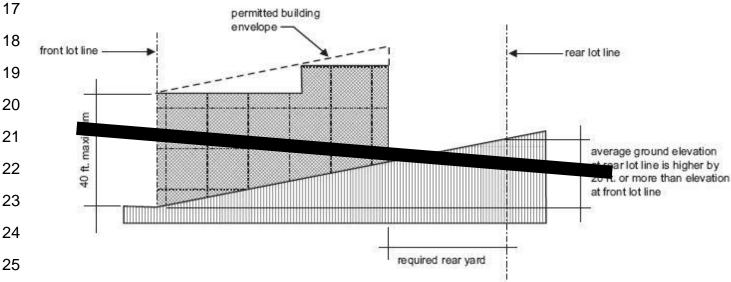
10

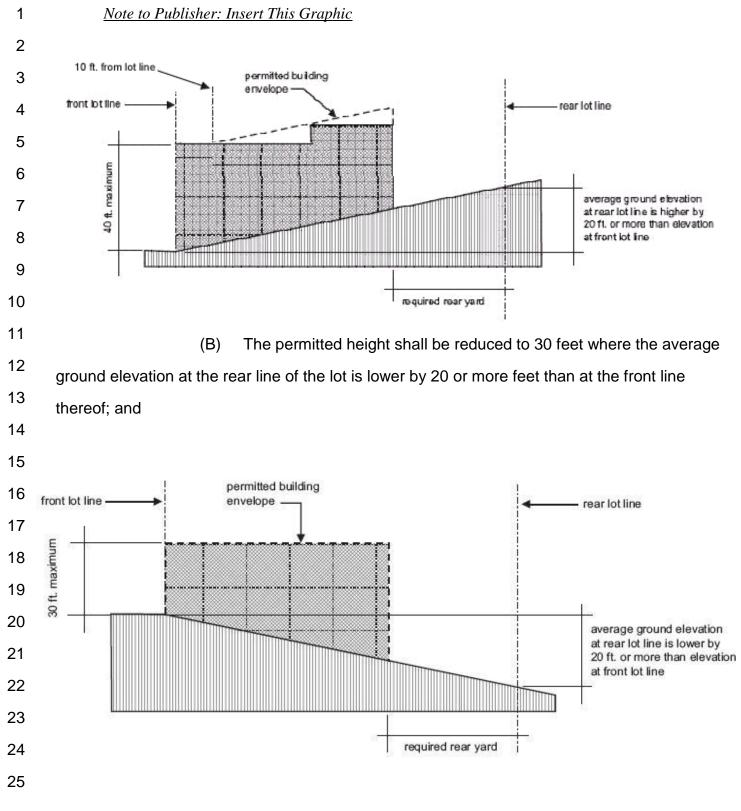
(b) Height Limits Applicable to the Entire Property.

- (1) No portion of a dwelling in any RH-1(D), RH-1 or RH-1(S) District shall
 exceed a height of 35 feet, except that:
- (A) The permitted height shall be increased to 40 feet, <u>as measured at</u>
 <u>curb per Section 102.12</u>, where the average ground elevation at the rear line of the lot is higher
 by 20 or more feet than at the front line thereof;



Note to Publisher: Delete This Graphic





1 (C) The permitted height shall be reduced to 25 feet where the average 2 ground elevation at the rear line of the lot is lower by 40 or more feet than at the front line 3 thereof.

4 (2) No portion of a dwelling in any RH-2 District shall exceed a height of 40
5 feet, except that the permitted height shall be reduced to 35 feet where the average ground
6 elevation at the rear line of the lot is lower by 20 or more feet than at the front line thereof.
7

8 SEC. 263.20. SPECIAL HEIGHT EXCEPTION: ADDITIONAL FIVE FEET HEIGHT FOR

9 GROUND FLOOR USES IN NCT 30-X, 40-X AND 50-X HEIGHT AND BULK DISTRICTS, IN

10 NC-2 AND NC-3 DESIGNATED PARCELS FRONTING MISSION STREET, FROM SILVER

11 AVENUE TO THE DALY CITY BORDER, AND IN SPECIFIED NC-1 DESIGNATED

12 PARCELS AND IN SPECIFIED NC DISTRICTS.

13 (a) Intent. In order to encourage generous ground floor ceiling heights for 14 commercial and other active uses, encourage additional light and air into ground floor spaces, 15 allow for walk-up ground floor residential uses to be raised slightly from sidewalk level for 16 privacy and usability of front stoops, and create better building frontage on the public street, 17 up to an additional 5' of height is allowed along major streets in NCT districts, or in specific 18 NC-3, NC-2, or NC-1 districts listed below, for buildings that feature either higher ground floor ceilings for non-residential uses or ground floor residential units (that have direct walk-up 19 20 access from the sidewalk) raised up from sidewalk level.

- (b) Applicability. The special height exception described in this section shall only
 apply to projects that meet all of the following criteria:
- (1) project is located in a 30-X, 40-X or 50-X Height and Bulk District as
 designated on the Zoning Map;
- 25 (2) project is located:

1	(A) in an NCT district as designated on the Zoning Map;				
2	(B) in the Upper Market Street NCD;				
3	(C) a NC-2 or NC-3 designated parcel fronting Mission Street, from				
4	Silver Avenue to the Daly City border;				
5	(D) on a NC-1 designated parcel within the boundaries of Sargent				
6	Street to Orizaba Avenue to Lobos Street to Plymouth Avenue to Farallones Street to San				
7	Jose Avenue to Alemany Boulevard to 19th Avenue to Randolph Street to Monticello Street				
8	and back to Sargent Street; or				
9	(E) on a NC-1 designated parcel within the boundaries of Sargent Street				
10	to Orizaba Avenue to Lobos Street to Plymouth Avenue to Farallones Street to San Jose				
11	Avenue to Alemany Boulevard to 19th Avenue to Randolph Street to Monticello Street and				
12	back to Sargent Street; or				
13	(F) on a NC-3 designated parcel fronting on Geary Boulevard from				
14	Masonic Avenue to 28th Avenue, except for parcels on the north side of Geary Boulevard				
15	between Palm Avenue and Parker Avenue;				
16	(G) on a parcel zoned NC-1 or NC-2 with a commercial use on the				
17	ground floor on Noriega Street west of 19th Avenue;				
18	(H) on a parcel zoned NC-1 or NC-2 with a commercial use on the ground				
19	floor on Irving Street west of 19th Avenue;				
20	(I) on a parcel zoned NC-1 or NC-2 with a commercial use on the ground				
21	floor on Taraval Street west of 19th Avenue;				
22	(J) on a parcel zoned NC-1 or NC-2 with a commercial use on the ground				
23	floor on Judah Street west of 19th Avenue;				
24	(3) project features ground floor commercial space or other active use as				
25	defined by Section 145.1(b)(2) with clear ceiling heights in excess of ten feet from sidewalk				
	Supervisor Chu				

grade, or in the case of residential uses, such walk-up residential units are raised up from
 sidewalk level;

- 3 (4) said ground floor commercial space, active use, or walk-up residential use
 4 is primarily oriented along a right-of-way wider than 40 feet;
- 5

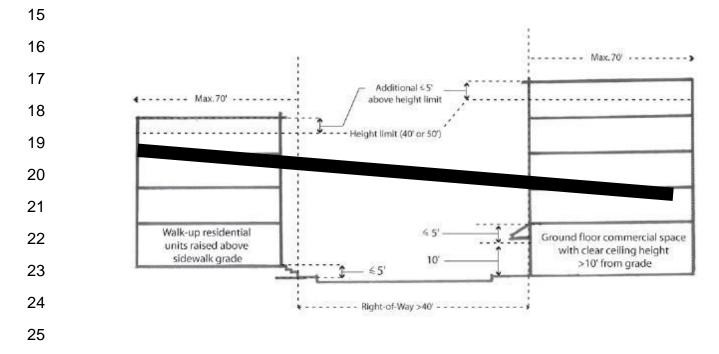
6

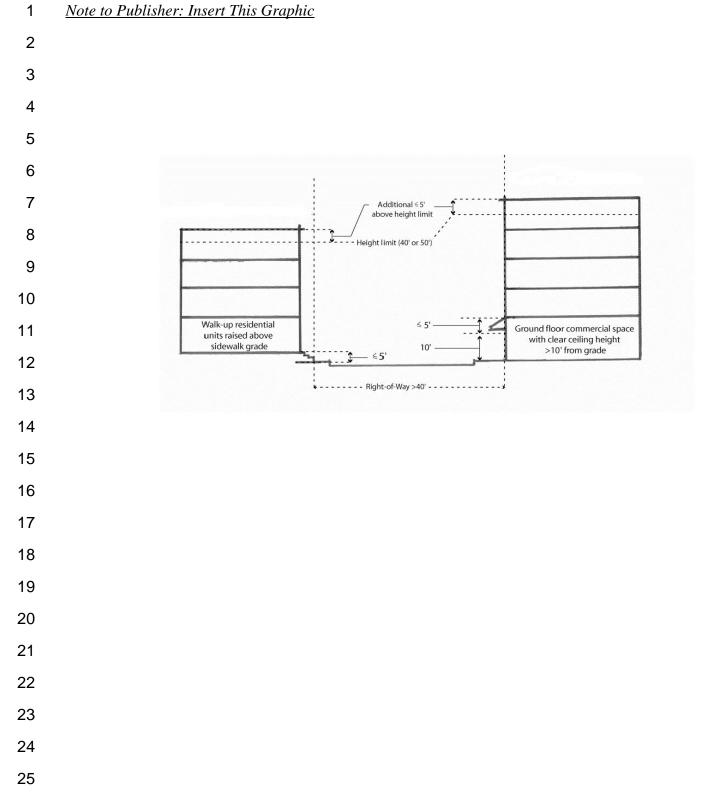
(5) said ground floor commercial space or active use occupies at least 50% of the project's ground floor area; and

7 (6) except for projects located in NCT districts, the project sponsor has
8 conclusively demonstrated that the additional 5' increment allowed through Section 263.20
9 would not add new shadow to any public open spaces.

10 (c) One additional foot of height, up to a total of five feet, shall be permitted above 11 the designated height limit for each additional foot of ground floor clear ceiling height in 12 excess of 10 feet from sidewalk grade, or in the case of residential units, for each foot the unit 13 is raised above sidewalk grade.

14 <u>Note to Publisher: Delete This Graphic</u>





1 SEC. 270. BULK LIMITS: MEASUREMENT.

(a) The limits upon the bulk of buildings and structures shall be as stated in this
Section and in Sections 271 and 272. The terms "height," "plan dimensions," "length" and
"diagonal dimensions" shall be as defined in this Code. In each height and bulk district, the
maximum plan dimensions shall be as specified in the following table, at all horizontal crosssections above the height indicated.

7	TABLE 270					
8	BULK LIMITS					
9 10 11		Height Above Which Maximum	Maximum Plan Dim (in feet)	ensions		
12 13	District Symbol on Zoning Map	Dimensions Apply (in feet)	Length	Diagonal Dimension		
14	A	40	110	125		
15 16	В	50	110	125		
17	С	80	110	125		
18	D	40	110	140		
19	E	65	110	140		
20 21	F	80	110	140		
22	G	80	170	200		
23	н	100	170	200		
24 25	1	150	170	200		

1	J	40	250	300
2	к	60	250	300
3 4	L	80	250	300
5	M	100	250	300
6	N	40	50	100
7	R		cable. But see Section	
8		This table not applic	able. Dui see Secul	<i>iii 270(e)</i> .
9	R-2	This table not applic	cable. But see Section	on 270(f).
10	V		110	140
11	V	* At setback height	established pursuan	t to Section 253.2.
12			·	
13	OS	See Section 290.		
14	S	This table not applic	cable. But see Section	on 270(d).
15 16	Т	At setback height	110	125
17		established		
18		pursuant to		
19		Section 132.2, but		
20		no higher than 80		
21		feet.		
22	х	This table not applic	cable. But see Section	on 260(a)(3).
23	ТВ	This table not applic	cable. But see Sectio	on 263.18.
24	СР	This table not applic	cable. But see Sectio	on 263.24.
25	<u> </u>			

1	F	IP	This table not applicable. But see Section 263.25.		
2		PM	This table not applicable. But see Section 249.46 1 249.64		
3	ľ		Parkmerced Special Use District.		
4					
5	Т	1	This table not applicable. But see Section 263.26.		
6	E	P	This table not applicable. But see Section 263.27.		
7					
8	(6	e) Rincon Hill a	nd South Beach. In Bulk District R (Rincon Hill and South Beach		
9	DTR Dis	stricts), bulk limitati	ons are as follows:		
10		(1) There a	are no bulk limits below the podium height as described in Section		
11	263.19,	except for the lot c	overage limitations and setback requirements described in		
12	Sections	s 825 and 827.			
13		(2) Tower	Bulk and Spacing. All portions of structures above the podium		
14	height a	s described in Sec	tion 263.19 shall meet the following bulk limitations, as illustrated in		
15	Chart C				
16		(A)	Buildings between the podium height limit and 240 feet in height		
17	may not	exceed a plan len	gth of 90 feet and a diagonal dimension of 120 square feet.		
18		(B)	Buildings between 241 and 300 feet in height may not exceed a		
19	plan len	gth of 100 feet and	a diagonal dimension of 125 feet, and may not exceed a maximum		
20	average floor area of 8,500 gross square feet.				
21		(C)	Buildings between 301 and 350 feet in height may not exceed a		
22	plan len	gth of 115 feet and	a diagonal dimension of 145 feet. They may not exceed a		
23	maximu	m average floor ar	e of 9,000 <i>toss gross</i> square feet.		
24		-			

(D) Buildings between 351 and 550 feet in height may not exceed a
 plan length of 115 feet and a diagonal dimension of 145 feet. They may not exceed a
 maximum average floor area of 10,000 gross square feet.

4 (E) To allow variety in the articulation of towers, the floor plates of
5 individual floors may exceed the maximums described above by as much as 5 percent,
6 provided the maximum average floor plate is met.

7 (F) To encourage tower sculpting, the gross floor area of the top one-8 third of the tower shall be reduced by 10 percent from the maximum floor plates described in 9 (A) - (D) above, unless the overall tower floor plate is reduced by an equal or greater volume. 10 (G) In order to provide adequate sunlight and air to streets and open 11 spaces, a minimum distance of 115 feet must be preserved between all structures above 110 12 feet in height at all levels above 110 feet in height. Spacing shall be measured horizontally 13 from the outside surface of the exterior wall of the subject building to the nearest point on the 14 closest structure above 110 feet in height. Any project that is permitted pursuant to the 15 exception described in Section 270(e)(3) shall not be considered for the purposes of 16 measuring tower spacing pursuant to this Section.

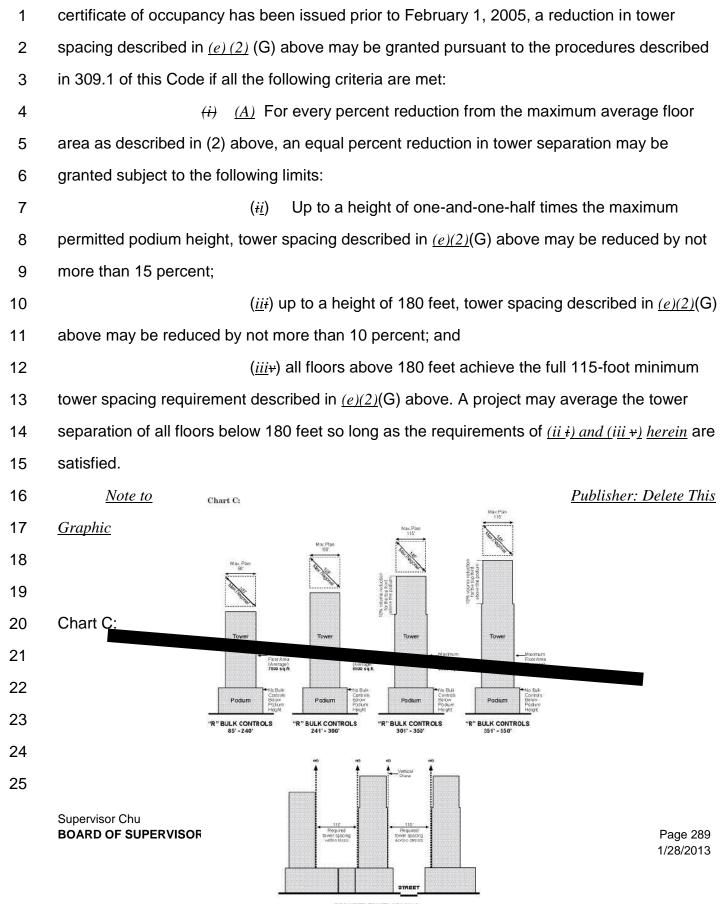
17 (H) The procedures for granting special exceptions to bulk limits
18 described in Section 271 shall not apply; exceptions may be granted pursuant to Sections
19 270(e)(3) and 270(e)(4).

20 (I) Additional setback, lot coverage, and design requirements for the
 21 DTR Districts are described in Sections 825 and 827.

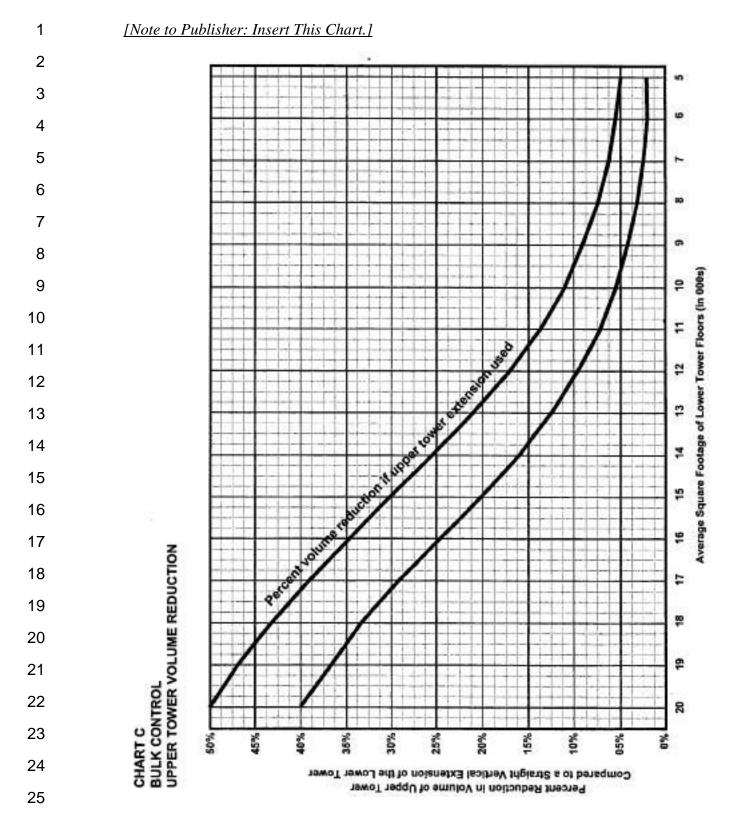
(3) Exceptions to tower spacing and upper tower sculpting requirements in
Rincon Hill DTR. An exception to the 115 feet tower spacing requirement and the upper tower
sculpting requirement described in (e) (2) (F) and (G) above may be granted to a project only
on Block 3747 on a lot formed by the merger of part or all of Lots 001E, 002 and 006,

pursuant to the procedures described in 309.1 of this Code provided that projects meet the
 following criteria:

3 (A) Applications for environmental review and conditional use (i)4 related to a building above 85 feet in height on the subject lot have been filed with the 5 Department prior to March 1, 2003 and February 1, 2005, respectively; 6 (ii) (B) Given the 115 tower spacing requirement described in (F) 7 above, the existence of an adjacent building greater than 85 feet in height precludes the 8 development of a tower on the subject lot; 9 (iii) (C) The subject lot has a total area of no less than 35,000 square 10 feet: 11 The proposed project is primarily residential and has an area of $\frac{(iv)}{(D)}$ 12 no more than 528,000 gross square feet; 13 (v) (E) The proposed project conforms to all other controls described or 14 referenced in Section 827 and any other controls in this Code related to the Rincon Hill DTR 15 District. 16 For the purposes of subsection (iv) above, the term "gross (vi) (F) square feet" shall be the sum of the gross areas of all floors of a building or buildings above 17 18 street grade measured from the exterior faces of exterior walls or from the center lines of walls 19 separating two buildings, excluding area below street grade. Where columns are outside and 20 separated from an exterior wall (curtain wall) which encloses the building space or are 21 otherwise so arranged that the curtain wall is clearly separated from the structural members, 22 the exterior face of the curtain wall shall be the line of measurement, and the area of the 23 columns themselves at each floor shall also be counted. 24 Allowance for limited reduction in spacing from existing towers in (4)25 **Rincon Hill DTR.** To allow limited variation in tower placement from towers for which a



REQUIRED TOWER SPACING IN "R" BULK DISTRICTS



Supervisor Chu BOARD OF SUPERVISORS

Page 290 1/28/2013

(f) Van Ness and Market Downtown Residential Special Use District. In Bulk
 District R-2 (Van Ness and Market Downtown Special Use District), bulk limitations are as
 follows:

4 (1) Tower Bulk and Spacing. In height districts 120/200-R-2, 120/300-R-2,
5 120/320-R-2, and 120/400-R-2, there are no bulk limitations below 120 feet in 7 height, and
6 structures above 120 feet in height shall meet the bulk limitations described in subsection
7 (e)(2)(A)-(F). In height district 85/250-R-2 there are no bulk limitations below 85 feet in height,
8 and structures above 85 feet in height shall meet the bulk limitations described in subsections
9 (e)(2)(A) - (F).

10 (2) In order to provide adequate sunlight and air to streets and open spaces, a 11 minimum distance of 115 feet must be preserved between all structures above 120 feet in 12 height at all levels above 120 feet in height. Spacing shall be measured horizontally from the 13 outside surface of the exterior wall of the subject building to the nearest point on the closest 14 structure above 120 feet in height.

- 15 (3) No exceptions shall be permitted. The procedures for granting special
 16 exceptions to bulk limits described in Section 272 shall not apply.
- 17

Section 4. The San Francisco Administrative Code is hereby amended by amending Subsection 31.22 to read as follows:

- 20 SEC. 31.22. BASIC FEES.
- 21

(a) The Planning Department shall charge the following basic fees to applicants for
 projects located outside of recently adopted Plan Areas (adopted after July 1, 2005) that do
 not require one or more of the following, which will be initiated through the adoption of an Area

25

1	Plan: Code amendments for the height or bulk district and General Plan amendments, as
2	specified in Section 31.21 above:
3	
4	(1) For an initial study of a project excluding use of special expertise or technical
5	assistance, as described in Section 31.23 below, the initial fee shall be:
6	Where the total estimated construction cost as defined by the San Francisco Building Code is
7	between \$0 and \$9,999: \$1,092;
8 9	Where said total estimated construction cost is \$10,000 or more, but less than \$200,000:
10	\$4,249 PLUS 2.066% of the cost over \$10,000;
11	Where said total estimated construction cost is \$200,000 or more, but less than \$1,000,000:
12 13	\$8,251 PLUS 1.562% of the cost over \$200,000;
14	Where said total estimated construction cost is \$1,000,000 or more, but less than
15	\$10,000,000: \$20,987 PLUS 1.311% of the cost over \$1,000,000;
16	Where said total estimated construction cost is \$10,000,000 or more, but less than
17	\$30,000,000: \$141,220 PLUS 0.404% of the cost over \$10,000,000;
18	
19	Where said total estimated construction cost is \$30,000,000 or more, but less than
20	\$50,000,000: \$ 223,531 PLUS 0.152% of the cost over \$30,000,000;
21	Where said total estimated construction cost is \$50,000,000 or more, but less than
22	\$100,000,000: \$254,453 PLUS 0.037% of the cost over \$50,000,000;
23	
24	
25	

Where said total estimated construction cost is \$100,000,000 or more: \$272,962 PLUS
 0.016% of the cost over \$100,000,000.

An applicant proposing major revisions to a project application that has been inactive for more than six months and is assigned shall submit a new application. An applicant proposing significant revisions to a project which has not been assigned and for which an application is on file with the Planning Department shall be charged time and materials to cover the full costs in excess of the initial fee paid.

9 (2) For preparation of an environmental impact report excluding use of special
 10 expertise or technical assistance, as described in Section 31.23 below, the initial fee shall be:

11

3

- Where the total estimated construction cost as defined in the San Francisco Building Code is between \$0 to \$199,999: \$24,255;
- Where said total estimated construction cost is \$200,000 or more, but less than \$1,000,000:
 \$24,255 PLUS 0.596% of the cost over \$200,000;

16

- 17 Where said total estimated construction cost is \$1,000,000 or more, but less than
- 18 \$10,000,000: \$29,248 PLUS 0.404% of the cost over \$1,000,000;

Where said total estimated construction cost is \$10,000,000 or more, but less than
\$30,000,000: \$66,289 PLUS 0.165% of the cost over \$10,000,000;

21

- 22 Where said total estimated construction cost is \$30,000,000 or more, but less than
- 23 \$50,000,000: \$100,041 PLUS 0.045% of the cost over \$30,000,000;
- 24
- 25

1 Where said total construction cost is \$50,000,000 or more, but less than \$100,000,000:

2 \$109,240 PLUS 0.045% of the cost over \$50,000,000;

Where said total estimated construction cost is \$100,000,000 or more: \$132,433 PLUS 0.016% of the cost over \$100,000,000.

An applicant proposing major revisions to a project application that has been inactive for more
 than six months and is assigned shall submit a new application. An applicant proposing
 significant revisions to a project which has not been assigned and for which an application is
 on file with the Planning Department shall be charged time and materials to cover the full
 costs in excess of the initial fee paid.

11

3

(3) For an appeal to the Planning Commission: The fee shall be \$500.00 to the 12 appellant; provided, however, that the fee shall be waived if the appeal is filed by a 13 neighborhood organization that: (a) has been in existence for 24 months prior to the appeal 14 filing date, (b) is on the Planning Department's neighborhood organization notification list, and 15 (c) can demonstrate to the Planning Director or his/her designee that the organization is 16 affected by the proposed project. An exemption from paying this appeal fee may be granted 17 when the requestor's income is not enough to pay for the fee without affecting their abilities to 18 pay for the necessities of life, provided that the person seeking the exemption demonstrates 19 to the Planning Director or his/her designee that they are substantially affected by the 20 proposed project. 21

(4) For an appeal to the Board of Supervisors of environmental determinations,
 including the certification of an EIR, a negative declaration, or determination of a categorical
 exemption, the fee shall be \$500.00 to the appellant; provided, however, that the fee shall be
 waived if the appeal is filed by a neighborhood organization that: (a) has been in existence for

1 24 months prior to the appeal filing date, (b) is on the Planning Department's neighborhood 2 organization notification list, and (c) can demonstrate to the Planning Director or his/her 3 designee that the organization is affected by the proposed project. Fees shall be used to 4 defray the cost of appeal for the Planning Department. Such fee shall be refunded to the 5 appellant in the event the Planning Department rescinds its determination or the Board of 6 Supervisors remands or rejects the environmental impact report, negative declaration, or 7 determination of a categorical exemption to the Planning Commission for revisions based on 8 issues related to the adequacy and accuracy of the environmental determination. An 9 exemption from paying this appeal fee may be granted when the requestor's income is not 10 enough to pay for the fee without affecting their ability to pay for the necessities of life, 11 provided that the person seeking the exemption demonstrates to the Clerk of the Board of 12 Supervisors or his/her designee that they are substantially affected by the proposed project. 13 (5) For preparation of an addendum to an environmental impact report that has 14 previously been certified, pursuant to Section 15164 of the State CEQA Guidelines: or 15 reevaluation of a modified project for which a negative declaration has been prepared: 16 \$22,844 plus time and materials as set forth in Subsection (b)(2). 17 (6) For preparation of a supplement to a draft or certified final environmental 18 impact report: One-half of the fee that would be required for a full environmental impact report on the same project, as set forth in Paragraph (2) above, plus time and materials as set forth 19 20 in Subsection (b)(2). 21 (7) (a - A) For preparation of a Certificate of Exemption from Environmental

22 Review determining that a project is categorically exempt, statutorily exempt,

23 ministerial/nonphysical, an emergency, or a planning and feasibility study: \$291 for

24 applications that require only a stamp, \$5,697 as an initial fee for applications that require an

Exemption Certificate, plus time and materials as set forth in Subsection (b)(2).

1	(b-B) For preparation of a Class 32 Certificate of Exemption from
2	Environmental Review determining that a project is categorically exempt, the initial fee shall
3	be:
4	Where the total estimated construction cost as defined by the San Francisco Building Code is
5	between \$0 and \$9,999: \$10,476;
6	Where said total estimated construction cost is \$10,000 or more, but less than \$200,000:
7	
8	\$10,476 PLUS 0.182% of the cost over \$10,000;
9	Where said total estimated construction cost is \$200,000 or more, but less than \$1,000,000:
10	\$10,822 PLUS 0.172% of the cost over \$200,000;
11	
12	Where said total estimated construction cost is \$1,000,000 or more, but less than
13	\$10,000,000: \$12,201 PLUS 0.053% of the cost over \$1,000,000;
14	Where said total estimated construction cost is \$10,000,000 or more: \$16,978 PLUS 0.386%
15	of the cost over \$10,000,000.
16	
17	(8) For preparation of an exemption that requires review of historical resource
18	issues only, the following fees apply. For a determination of whether a property is an historical
19	resource under CEQA, the fee is \$2,387. For a determination of whether a project would
20	result in a substantial adverse change in the significance of an historical resource, the fee is
21	\$3,310.
22	(9) For preparation of a letter of exemption from environmental review: \$291,
23	plus time and materials as set forth in Subsection (b)(2).
24	
25	

1 (10) For review of a categorical exemption prepared by another City Agency, 2 such as the Municipal Transportation Agency or the Public Utilities Commission: \$245, plus 3 time and materials as set forth in Subsection (b)(2).

4

(11) For reactivating an application that the Environmental Review Officer has 5 deemed withdrawn due to inactivity and the passage of time, subject to the approval of the 6 Environmental Review Officer and within six months of the date the application was deemed 7 withdrawn: \$237 plus time and materials to cover any additional staff costs.

(12) Monitoring Conditions of Approval and Mitigation Monitoring: Upon adoption 8 9 of conditions of approval and/or mitigation measures which the Environmental Review Officer 10 determines require active monitoring, the fee shall be \$1,153, as an initial fee, plus time and 11 materials as set forth in Section 31.22(b).

12

A \$111 surcharge shall be added to the fees in Section 31.22(a) to compensate the City for the costs of 13 appeals to the Board of Supervisors. 14

15

(b) Payment.

16 (1) The fee specified in Subsection (a)(1) shall be paid to the Planning 17 Department at the time of the filing of the environmental evaluation application, and where an 18 environmental impact report is determined to be required, the fee specified in Subsection 19 (a)(2) shall be paid at the time the Notice of Preparation is prepared, except as specified 20 below. However, the Director of Planning or his/her designee may authorize phased collection 21 of the fee for a project whose work is projected to span more than one fiscal year. A 22 nonrefundable processing fee of \$53 is required to set-up any installment payment plan for all 23 application fees. The balance of phased payments must be paid in full one week in advance 24

25

of the first scheduled public hearing before the Planning Commission in consider the project
or before any Environmental Impact Report is published.

- 3 (2) The Planning Department shall charge the applicant for any time and
 4 material costs incurred in excess of the initial fee charged if required to recover the
 5 Department's costs for providing services. Provided, however, that where a different limitation
 6 on time and materials is set forth elsewhere in this section, then that limitation shall prevail.
- (3) <u>Fee Adjustments.</u> The Controller will annually adjust the <u>project application</u>
 fee amounts specified in Section 31.22(a)(1), (2), (5), (7), (8), (9), (10), (11), and (12), Section
 31.22(b)(1) and (6), and Section 31.22 (c), Section 31.23(d) and Section 31.23.1(a) and (b) by the
 two-year average consumer price index (CPI) change for the San Francisco/San Jose Primary
 Metropolitan Statistical Area (PMSA). For a listing of the Department's current fees inclusive of
 <u>annual indexing for inflation, reference the Schedule of Application Fees available on the Planning</u>
 Department website.

14 (4)Any fraternal, charitable, benevolent or any other nonprofit organization, 15 that is exempt from taxation under the Internal Revenue laws of the United States and the 16 Revenue and Taxation Code of the State of California as a bona fide fraternal, charitable, 17 benevolent or other nonprofit organization, or public entity that submits an application for the 18 development of residential units or dwellings all of which are affordable to low and moderate income households, as defined by the United State Housing and Urban Development 19 20 Department, for a time period that is consistent with the policy of the Mayor's Office of 21 Housing and the San Francisco Redevelopment Agency may defer payment of the fees 22 specified herein, with the exception of the fees payable pursuant to Section 31.22(a)(3) and 23 (4) and Section 31.22(a)(11) herein, until the time of issuance of the building permit, before 24 the building permit is released to the applicant; or (2) within one year of the date of completion 25 of the environmental review document, whichever is sooner. This exemption shall apply

notwithstanding the inclusion in the development of other nonprofit ancillary or accessory
 uses.

3 (5) An exemption from paying the full fees set forth in Section 31.22(a) (3) and 4 (4) herein may be granted when the requestor's income is not enough to pay the fee without 5 affecting his or her ability to pay for the necessities of life, provided that the person seeking 6 the exemption demonstrates to the Director of Planning or his/her designee that he or she is 7 substantially affected by the proposed project.

8 (6) Exceptions to the payment provisions noted above may be made when the 9 Director of Planning or his/her designee has authorized phased collection of the fee for a 10 project whose work is projected to span more than one fiscal year. A nonrefundable 11 processing fee of \$53 is required to set-up any installment payment plan for all application 12 fees. The balance of phased payments must be paid in full one week in advance of the first 13 scheduled public hearing before the Planning Commission to consider the project or before 14 any Environmental Impact Report is published.

15

Section 5. Effective Date. This ordinance shall become effective 30 days from the date ofpassage.

18

Section 6. This section is uncodified. In enacting this Ordinance, the Board intends to amendonly those words, phrases, paragraphs, subsections, sections, articles, numbers, punctuation,

- 21 //
- 22 //
- 23 //

//

- 24
- 25

1	charts, diagrams, or any other constituent part of the Planning Code that are explicitly shown
2	in this legislation as additions, deletions, Board amendment additions, and Board amendment
3	deletions in accordance with the "Note" that appears under the official title of the legislation.
4	
5	APPROVED AS TO FORM:
6	DENNIS J. HERRERA, City Attorney
7	B <i>u</i> :
8	By: KATE HERRMANN STACY Deputy City Attorney
9	Deputy City Attomey
10	
11	
12	
13	
14	
15	
16	
17	
18	
19	
20	
21	
22	
23	
24	
25	