#### City and County of San Francisco

# San Francisco Department of Public Works

Office of the Director

1 Dr. Carlton B. Goodlett Place, City Hall, Room 348 San Francisco, CA 94102

(415) 554-6920 www.sfdpw.org



Edwin M. Lee, Mayor Mohammed Nuru, Director



	п		-	
-		Œ	- 1	

Angela Calvillo, Clerk of the Board of Supervisors

FROM:

Mohammed Nuru, Director of Public Works Man

DATE:

November 6, 2013

SUBJECT:

Apply, Accept, and Expend State Grant

**GRANT TITLE:** 

**Urban Greening for Sustainable Communities Grant** 

Attached please find the original and 4 copies of each of the following:

Proposed grant resolution; original signed by DPW

☑ Grant information form, including disability checklist

☑ Grant budget

☑ Grant application

## **Special Timeline Requirements:**

Departmental representative to receive a copy of the adopted resolution:

Name: Rachel Alonso (rachel.alonso@sfdpw.org)

Phone: 415-554-4890

Interoffice Mail Address: DPW Director's Office, City Hall, room 340

Certified copy required

□Yes

☑ No



Accept and Expend State Grant – Urban Greening for Sustainable Communities Grant Program Page 2

#### **Urban Greening for Sustainable Communities Grant Program**

#### Summary

DPW proposes to use \$17,861 in state grant funds for the 'Grey 2 Green' School Project at Bret Harte Elementary School, located in Bayview Hunters Point. The grant will fund conversion of impervious concrete into permeable landscaping, as well as the planting of street trees.

#### Background

On behalf of the State of California's Strategic Growth Council (SGC), the Urban Greening for Sustainable Communities Program grants funds for urban greening plans and projects in urban areas that provide multiple benefits, including but not limited to: a decrease in air and water pollution, a reduction in the consumption of natural resources and energy, an increase in the reliability of local water supplies, or an increased adaptability to climate change. The goal is for these greening projects to incrementally create more viable and sustainable communities throughout the State.

Through collaborative efforts at various levels of government and community stakeholders, urban greening plays an important role in creating sustainable communities. Therefore, in order to demonstrate a project's capacity for meeting these statewide goals, the SGC is seeking written support, to be included as part of the application, from entities with jurisdiction over the project.

#### Project Selection

Bret Harte Elementary was selected in order to address multiple environmental justice issues stemming from the school's proximity to two power plants as well as Candlestick Park and its associated foot traffic, garbage, and vandalism. In addition to contributing to carbon sequestration and storm water management through the removal of concrete, installation of landscaping, and additional street trees, the project will also tie to the curriculum of Bret Harte's school garden program, as well as provide training for SF Conservation Corpsmembers.

The grant will use \$17,861 to fund construction and plant establishment, as well as associated project management and permitting activities.

For questions, please contact Rachel Alonso, DPW Analyst, at 415-554-4890.



	1	
	2	
	3	
	4	
	5	
	6	i
	7	
	8	
	9	
1	0	
1	1	
1	2	
1	3	
1	4	
1	5	
	6	
1	7	

1
2
3
4
5
6

18

19

20 21

22 23

24

25

Department of Public Works

**BOARD OF SUPERVISORS** 

[Apply, Accept, and Expend State Grant – Urban Greening for Sustainable Communities - \$17,861]

Resolution approving an application for and authorizing the Department of Public Works to accept and expend a grant in the amount of \$17,861 from the California Strategic Growth Council's Urban Greening for Sustainable Communities Grant Program to landscape and green Bret Harte Elementary School.

WHEREAS, The passage of the Safe Drinking Water, Water Quality and Supply, Flood Control, River and Coastal Protection Bond Act of 2006 (Proposition 84) authorized the Legislature and Governor of the State of California to appropriate funds for urban greening projects that reduce energy consumption, conserve water, improve air and water quality, and provide other community benefits; and

WHEREAS, The California Strategic Growth Council (SGC) has responsibility for the administration of the Proposition 84-funded grant program Urban Greening for Sustainable Communities, and the establishment of necessary procedures for said administration; and

WHEREAS, Said procedures established by the SGC require a resolution certifying the approval of applications from the applicants' governing board(s) before submission of applications to the State of California; and

WHEREAS, The Department of Public Works (DPW), if selected, will enter into agreements with the State to carry out the Bret Harte Elementary School Greening Project using \$17,861 in Urban Greening for Sustainable Communities grant funds; and

WHEREAS, The grant does not require an ASO amendment; and WHEREAS, The grant does not feature a matching requirement; and WHEREAS, The grant terms prohibit including indirect costs in the grant budget; and WHEREAS, The construction work will be completed by September 2014; now, therefore, be it

RESOLVED, That the Board of Supervisors approves the filing of an application for the Bret Harte Elementary School Greening Project; and, be it

FURTHER RESOLVED, That the Department of Public Works (DPW) understands the assurances and certification in the application; and, be it

FURTHER RESOLVED, That DPW will operate and maintain the project consistent with the land tenure requirements of the granting agency; and, be it

FURTHER RESOLVED, That DPW will comply with the provisions of Section 1771.5 of the State Labor Code regarding payment of prevailing wages on projects awarded Proposition 84 Funds; and, be it

FURTHER RESOLVED, That, if applicable, the project will comply with any laws and regulations including, but not limited to, legal requirements for building codes, health and safety codes, disabled access laws, environmental laws and, that prior to commencement of construction, all applicable permits will have been obtained; and, be it

FURTHER RESOLVED, That DPW will work towards the Governor's State Planning Priorities intended to promote equity, strengthen the economy, protect the environment, and promote public health and safety as included in Government Code Section 65041.1; and, be it

FURTHER RESOLVED, That DPW is authorized to accept and expend \$17,861 through SGC's Urban Greening for Sustainable Communities Program; and, be it

FURTHER RESOLVED, That the Board of Supervisors hereby waives inclusion of indirect costs in the grant budget; and, be it

FURTHER RESOLVED, That the Director of Public Works or his or her designee is authorized to conduct all negotiations, execute and submit all documents including, but not

1	limited to applications, agreements, payment	requests and so on, v	which may be necessary for
2	the completion of the aforementioned project.		
3			
4			
5			
6		*	
7			
8	Recommended:	Approved: _	
9	-11/1/1		Mayor
10			
11	Mohammed Nuru	Approved: _	
12	Director of Public Works		Controller
13			
14			
15			
16			
17			
18			
19			
20			
21			
22			
23			
24			
25			

Page 3 1/22/2014

Department of Public Works **BOARD OF SUPERVISORS** 

File Number:	
(Provided by	Clerk of Board of Supervisors)

#### **Grant Ordinance Information Form**

(Effective May 2011)

Purpose: Accompanies proposed Board of Supervisors ordinances authorizing a Department to accept and expend grant funds.

The following describes the grant referred to in the accompanying ordinance:

- 1. Grant Title: Urban Greening for Sustainable Communities Grant
- 2. Department: Public Works
- 3. Contact Person: Rachel Alonso

Telephone: 415.554.4890

4. Grant Approval Status (check one):

[] Approved by funding agency

[X] Not yet approved

5. Amount of Grant Funding Approved or Applied for: \$17,861

Grant Codes:

Grant Code	Project
PWSG02	Bret Harte Elementary 'Grey to Green' Project

- 6a. Matching Funds Required: none
- b. Source(s) of matching funds (if applicable): N/A
- 7a. Grant Source Agency: State of California Strategic Growth Council
  - b. Grant Pass-Through Agency (if applicable): California Natural Resources Agency
- 8. Proposed Grant Project Summary:

To convert impervious concrete into permeable landscape and plant street trees, reducing storm water run-off and improving local ecology around an elementary school in Bayview Hunters Point. The project will also tie to the curriculum of the school garden program, as well as provide training for SF Conservation Corpsmembers.

9. Grant Project Schedule, as allowed in approval documents, or as proposed:

Start-Date: 3/1/2014

End-Date: 8/31/2014

- 10. Number of new positions created and funded: 0
- 11. Explain the disposition of employees once the grant ends? N/A
- 12a. Amount budgeted for contractual services: \$13,572.95

- b. Will contractual services be put out to bid? No, the Department of Public Works will modify an existing contract with the SF Conservation Corps.
  c. If so, will contract services help to further the goals of the Department's Local Business Enterprise (LBE) requirements? N/A
  d. Is this likely to be a one-time or ongoing request for contracting out? N/A
  13a. Does the budget include indirect costs? [] Yes [X] No
  b1. If yes, how much? N/A
  b2. How was the amount calculated? N/A
  c. If no, why are indirect costs not included? [] To maximize use of grant funds on direct services [] Other (please explain):
  - c2. If no indirect costs are included, what would have been the indirect costs? \$375.55
- 14. Any other significant grant requirements or comments: in order to demonstrate a project's capacity for meeting the funder's statewide goals, the Strategic Growth Council is seeking written support, to be included as part of the application, from entities with jurisdiction over the project.

**Disability Access Checklist***	
15. This Grant is intended for activities at (check all that apply):	
[X ] Existing Site(s) [ ] Existing Structure(s) [ ] Existing Program(s) or Service(s) [ ] Rehabilitated Site(s) [ ] New Site(s) [ ] New Structure(s)	
16. The Departmental ADA Coordinator or the Mayor's Office on Disability have reviewed the proposal and concluded that the project as proposed will be in compliance with the Americans with Disabilities Act and a other Federal, State and local access laws and regulations and will allow the full inclusion of persons with disabilities, or will require unreasonable hardship exceptions, as described in the comments section:	
Comments:	
Departmental ADA Coordinator or Mayor's Office of Disability Reviewer:	
Kevin Jensen	
(Name)	
Disability Access Coordinator (Title)	
Date Reviewed: 11/6/2013 (Signature Required)	
Overall Department Head or Designee Approval:	
Mohammed Nuru (Name)	
Director, Department of Public Works  (Title)	
Date Reviewed: W6/13 (Signature Required)	

Bret Harte Elementary School 'Grey 2 Green' Project								
<b>Urban Greening for Sustainable Communities Grant B</b>	udget							
<u>Sources</u>		<u>Amount</u>						
Urban Greening for Sustainable Communities Grant	\$	17,861						
SFDPW In-Kind	\$	4,077						
San Francisco Conservation Corps In-Kind	\$	4,499						
TOTAL COST	\$	26,436						
<u>Uses</u>		<u>Amount</u>						
Project Management	\$	8,548						
Construction	\$	17,888						
TOTAL COST	\$	26,436						

#### City and County of San Francisco



Edwin M. Lee, Mayor Mohammed Nuru, Director San Francisco Department of Public Works

Office of the Deputy Director & City Engineer, Fuad Sweiss
Bureau of Street Use and Mapping
1155 Market Street, 3rd Floor
San Francisco, CA 94103
(415) 554-5810 www.sfdpw.org



Jerry Sanguinetti, Manager

October 18, 2013

Urban Greening for Sustainable Communities Program c/o The California Natural Resources Agency Attn: Bonds and Grants Unit 1416 Ninth Street, Suite 1311 Sacramento, CA 95814 October 18, 2013

Dear Strategic Growth Council Award Committee Members,

Thank you for the opportunity to submit a full proposal for our Grey2Green Schools project. Prior to preparing this proposal, we contacted Polly Escovedo, Program Manager (Strategic Growth Council) to discuss a possible change in our school partner (originally Leona M. Harvard- The International School) for this project. This was necessary because, on further investigation, we determined that Leona M. Harvard did not participate in an active school garden program as the school was a transitional kindergarten facility, not an elementary school, so that planting and maintenance support could not be part of the school garden curriculum for students. This was essential to the long term success of this project.

Ms. Escovedo advised that in order to submit this proposal, we would need to find a school in the same area (Hunters Point/Bayview District), that would serve the same community and provide the same multiple benefits. We are confident we have succeeded in these goals with our selection of Bret Harte Elementary School, which fits all of these criteria.

The original project concept was to convert impervious concrete into permeable landscape, reducing storm water run-off and improving local ecology. Plants would be predominately California natives, and street trees would be planted. The project would support collaboration with the San Francisco Conservation Corpsmembers to remove concrete, and work with the School Garden project to replace and maintain the landscape in a public right of way area. The garden design, soil preparation, planting and maintenance would be coordinated by the project manager working closely with the Education Outside Garden Coordinator and DPW (please see letters of support) to meet the project requirements. The Department of Public Works (DPW)



and the City and County of San Francisco Public Utilities Commission (PUC) will provide technical advice and support, and permit fees as needed.

All these elements will remain the same in the newly proposed project location, at Bret Harte Elementary School. DPW is the lead agency, has jurisdiction over the public right of way and will seek a maintenance agreement with the school if this project is funded. The plan has been expanded to remove concrete pavers restricting the growth of 5 mature trees (adjacent to the street side school pickup/drop-off area), and will replace 2 trees in empty wells, all at curbside. In addition, we will focus on landscaping a plot of land approximately 9' x 45' adjacent to the public right of way with native plants, directly in front of the school.

The new project will contribute to carbon sequestration and storm water management through the removal of concrete, installation of landscaping and additional trees, but will require a slight budget increase (17%) to accomplish our goals. It will tie to the curriculum of the school garden program, and provide training for SF Conservation Corpsmembers, which will allow future generations to develop an interest and understanding in the importance of street trees, increased permeability and how both contribute to carbon sequestration and climate action.

Bret Harte Elementary is in an area of the city that is severely disadvantaged, has one of the highest poverty rates in San Francisco and suffers from proximity to two power plants, and is one of the most industrial neighborhoods in the City. The school is next to Candlestick Park, and this area is severely impacted by foot traffic, garbage and vandalism during the sport event season.

We hope you support this change in venue and this project. Thank you for your consideration, and please contact me if I can provide any additional information.

Sincerely,

Jerry Sanguinetti

Bureau Manager

DPW | Department of Public Works Bureau of Street Use and Mapping



APPENDIX J - APPLICATION FORM - IF INVITED TO APPLY, complete and submit Application Form (will be posted on the SCG and Agency websites) ONLINE. Do NOT submit copies of Application Forms that were not submitted electronically – unless specifically told to do so by the Agency.

APPLICANT (Agency and address - including zip)		Grant Am	ount Requested: \$	17,861.00				
		Estimate	Date of Completion August 2014					
Check all that apply:			Total Project Cost:	\$ 26,436.00				
Non-Profit								
City	X	(including	State Grant, other fund	s and In-Kind donations)				
County	X	County		Nearest City to Project				
JPA		San Fra	ncisco	San Francisco				
Special District		Denie et A	ddress 1025 Cilms	n Ave., San Francisco, CA 9412				
Applying for targeted Disadvantaged communities Grant		Project A	duress 1035 Gillia	TI Ave., Sali Flancisco, CA 9412				
Project Name		Nearest C	ross Street	Griffith				
Grey2Green School Project – Bret Harte Elementary		Senate Di	strict No. 11	Assembly District No. 19				
Applicant's Representative Authorized in Resolution								
lame: Mohammed Nuru	•	Title:	Director of Public Wo	orks				
Phone: (415) 554-6919		Email Add	ress: mohammed.nu	ru@sfdpw.org				
Person with Day to Day Responsibility for Project (if different from		Authorized	Representative)					
Name: Carla Short		Title:	Deputy Bureau Ma	anager				
Phone: (415) 554-5349		Email Add	ress: carla.short@sf	dpw.org				
Brief Description of Project			Latitude	Longitude				
(Summarize major activities to be funded by this Grant)			37.718°N	122.389°W				
ees and replace 2 trees in empty wells, all at curbside. We will fundscaping a plot of land approximately 9' x 45' adjacent to the p	ocus o	""	dinates Determined Usi (See next page	ng: Topozone.com for instructions and choices)				
rees and replace 2 trees in empty wells, all at curbside. We will fundscaping a plot of land approximately 9' x 45' adjacent to the p f way with native plants, directly in front of the school.	ocus o	ight	(See next page					
ees and replace 2 trees in empty wells, all at curbside. We will fundscaping a plot of land approximately 9' x 45' adjacent to the p f way with native plants, directly in front of the school.	ocus o	ight Proje	(See next page	for instructions and choices) he quantity (to nearest 0.1 unit) on all				
ees and replace 2 trees in empty wells, all at curbside. We will fundscaping a plot of land approximately 9' x 45' adjacent to the p f way with native plants, directly in front of the school.  STATUTORY REQUIREMENTS - check all that apply to your project  Uses Natural Systems or Uses Systems that Mimic Natural Systems	ocus o	ight Proje	(See next page	ne quantitity (to nearest 0.1 unit) on all apply to your Project				
ees and replace 2 trees in empty wells, all at curbside. We will fundscaping a plot of land approximately 9' x 45' adjacent to the p f way with native plants, directly in front of the school.  STATUTORY REQUIREMENTS - check all that apply to your project  Uses Natural Systems or Uses Systems that Mimic Natural Systems	ocus o	ight Proje	(See next page oct Data: Please enter the illowing measures that a Acres of Habitat to b	ne quantitity (to nearest 0.1 unit) on all apply to your Project				
ees and replace 2 trees in empty wells, all at curbside. We will fundscaping a plot of land approximately 9' x 45' adjacent to the promoted with native plants, directly in front of the school.  TATUTORY REQUIREMENTS - check all that apply to your project  Uses Natural Systems or Uses Systems that Mimic Natural Systems  Creates, Enhances or Expands Community Green Spaces	ocus o	ight Proje	(See next page oct Data: Please enter the Illowing measures that a Acres of Habitat to be Acres of Green/Oper	for instructions and choices) the quantity (to nearest 0.1 unit) on all apply to your Project  a Acquired				
ses and replace 2 trees in empty wells, all at curbside. We will for indscaping a plot of land approximately 9' x 45' adjacent to the plants with native plants, directly in front of the school.  TATUTORY REQUIREMENTS - check all that apply to your project  Uses Natural Systems or Uses Systems that Mimic Natural System  Creates, Enhances or Expands Community Green Spaces  rovides the Following Multiple Benefits	ocus o	Projethe fo	(See next page enter the control of	ne quantity (to nearest 0.1 unit) on all apply to your Project  e Acquired in Space to be Acquired				
ees and replace 2 trees in empty wells, all at curbside. We will for indscaping a plot of land approximately 9' x 45' adjacent to the process with native plants, directly in front of the school.  TATUTORY REQUIREMENTS - check all that apply to your project  Uses Natural Systems or Uses Systems that Mimic Natural Systems  Creates, Enhances or Expands Community Green Spaces  Trovides the Following Multiple Benefits	ocus o	Project the fo	(See next page etct Data: Please enter the company of the company	ne quantity (to nearest 0.1 unit) on all apply to your Project  e Acquired  n Space to be Acquired  to be Restored/Enhanced/Managed				
ees and replace 2 trees in empty wells, all at curbside. We will for indscaping a plot of land approximately 9' x 45' adjacent to the process with native plants, directly in front of the school.  ITATUTORY REQUIREMENTS - check all that apply to your project  Uses Natural Systems or Uses Systems that Mimic Natural Systems  Creates, Enhances or Expands Community Green Spaces  Trovides the Following Multiple Benefits  Decreases Air and Water Pollution	ocus o	Project the fo	(See next page act Data: Please enter to Illowing measures that a Acres of Habitat to be Acres Green/Oper Acres Green Space to Acres of Habitat to be Acres of Invasive Spe	ne quantity (to nearest 0.1 unit) on all apply to your Project  e Acquired  n Space to be Acquired  to be Restored/Enhanced/Managed  c Created/Enhanced/Restored				
ees and replace 2 trees in empty wells, all at curbside. We will fundscaping a plot of land approximately 9' x 45' adjacent to the p f way with native plants, directly in front of the school.  STATUTORY REQUIREMENTS - check all that apply to your project  Uses Natural Systems or Uses Systems that Mimic Natural Systems  Creates, Enhances or Expands Community Green Spaces  Provides the Following Multiple Benefits  Decreases Air and Water Pollution  Reduces the Consumption of Natural Resources and Energy	ocus o	Project the fo	(See next page  ct Data: Please enter the state of the st	the quantity (to nearest 0.1 unit) on all apply to your Project  e Acquired  n Space to be Acquired  be Restored/Enhanced/Managed  c Created/Enhanced/Restored  excises to be Eradicated/Treated  be Created/Preserved				
ees and replace 2 trees in empty wells, all at curbside. We will fundscaping a plot of land approximately 9' x 45' adjacent to the p f way with native plants, directly in front of the school.  STATUTORY REQUIREMENTS - check all that apply to your project  Uses Natural Systems or Uses Systems that Mimic Natural Systems  Creates, Enhances or Expands Community Green Spaces  Provides the Following Multiple Benefits  Decreases Air and Water Pollution  Reduces the Consumption of Natural Resources and Energy  Increases the Reliability of Local Water Supplies  Increases Adaptability to Climate Change	ocus o	Projethe for .01	(See next page of CE Data: Please enter the control of CE Data: Please enter the cont	the quantitity (to nearest 0.1 unit) on all apply to your Project  e Acquired  n Space to be Acquired  to be Restored/Enhanced/Managed  c Created/Enhanced/Restored  accies to be Eradicated/Treated  to be Created/Preserved  atter to be Captured  Community Garden to be Created or				
ees and replace 2 trees in empty wells, all at curbside. We will fundscaping a plot of land approximately 9' x 45' adjacent to the p f way with native plants, directly in front of the school.  STATUTORY REQUIREMENTS - check all that apply to your project  Uses Natural Systems or Uses Systems that Mimic Natural Systems  Creates, Enhances or Expands Community Green Spaces  Provides the Following Multiple Benefits  Decreases Air and Water Pollution  Reduces the Consumption of Natural Resources and Energy  Increases the Reliability of Local Water Supplies  Increases Adaptability to Climate Change  List Other Multiple Benefits not identified above: Helps to managestormwater	ocus o	Projethe for .01	(See next page act Data: Please enter to allowing measures that a Acres of Habitat to be Acres Green Space to Acres of Habitat to be Acres of Invasive Spaces of Wetland to be Acre Feet of Stormw Acres of Park and/or Enhanced Miles of Recreation To	ne quantity (to nearest 0.1 unit) on all apply to your Project e Acquired n Space to be Acquired to be Restored/Enhanced/Managed e Created/Enhanced/Restored ecies to be Eradicated/Treated to be Created/Preserved atter to be Captured Community Garden to be Created or				
ees and replace 2 trees in empty wells, all at curbside. We will fundscaping a plot of land approximately 9' x 45' adjacent to the p f way with native plants, directly in front of the school.  STATUTORY REQUIREMENTS - check all that apply to your project  Uses Natural Systems or Uses Systems that Mimic Natural System  Creates, Enhances or Expands Community Green Spaces  Provides the Following Multiple Benefits  Decreases Air and Water Pollution  Reduces the Consumption of Natural Resources and Energy  Increases the Reliability of Local Water Supplies  Increases Adaptability to Climate Change  List Other Multiple Benefits not identified above: Helps to manages stormwater	ocus o	Projethe for .01	(See next page  ct Data: Please enter ti illowing measures that a  Acres of Habitat to be Acres of Green/Oper Acres Green Space te Acres of Invasive Spaces of Wetland to be Acres of Wetland to be Acres of Park and/or of Enhanced Miles of Recreation To Metric Watt Hours (M	the quantitity (to nearest 0.1 unit) on all apply to your Project  e Acquired  n Space to be Acquired  to be Restored/Enhanced/Managed  c Created/Enhanced/Restored  accies to be Eradicated/Treated  to be Created/Preserved  atter to be Captured  Community Garden to be Created or				
ees and replace 2 trees in empty wells, all at curbside. We will fundscaping a plot of land approximately 9' x 45' adjacent to the p f way with native plants, directly in front of the school.  STATUTORY REQUIREMENTS - check all that apply to your project  Uses Natural Systems or Uses Systems that Mimic Natural Systems  Creates, Enhances or Expands Community Green Spaces  Provides the Following Multiple Benefits  Decreases Air and Water Pollution  Reduces the Consumption of Natural Resources and Energy  Increases the Reliability of Local Water Supplies  Increases Adaptability to Climate Change  List Other Multiple Benefits not identified above: Helps to managestormwater  USES Interagency Cooperation and Integration  Uses Existing Public Lands and Facilitates Use of Public Resources	ocus o ublic ri	Projethe for .01	(See next page oct Data: Please enter ti illowing measures that a Acres of Habitat to b Acres of Green/Oper Acres Green Space to Acres of Habitat to be Acres of Invasive Spi Acres of Wetland to to Acres of Park and/or of Enhanced Miles of Recreation To Metric Watt Hours (Miles to be planted	ne quantity (to nearest 0.1 unit) on all apply to your Project e Acquired n Space to be Acquired to be Restored/Enhanced/Managed e Created/Enhanced/Restored ecies to be Eradicated/Treated to be Created/Preserved atter to be Captured Community Garden to be Created or				
ees and replace 2 trees in empty wells, all at curbside. We will fundscaping a plot of land approximately 9' x 45' adjacent to the p f way with native plants, directly in front of the school.  STATUTORY REQUIREMENTS - check all that apply to your project  Uses Natural Systems or Uses Systems that Mimic Natural Systems  Creates, Enhances or Expands Community Green Spaces  Provides the Following Multiple Benefits  Decreases Air and Water Pollution  Reduces the Consumption of Natural Resources and Energy  Increases the Reliability of Local Water Supplies  Increases Adaptability to Climate Change  List Other Multiple Benefits not identified above: Helps to manage stormwater  Uses Interagency Cooperation and Integration	ocus o ublic ri	Projethe for .01	(See next page oct Data: Please enter ti illowing measures that a Acres of Habitat to b Acres of Green/Oper Acres Green Space to Acres of Habitat to be Acres of Invasive Spi Acres of Wetland to to Acres of Park and/or of Enhanced Miles of Recreation To Metric Watt Hours (Miles to be planted	the quantity (to nearest 0.1 unit) on all apply to your Project  e Acquired  n Space to be Acquired  to be Restored/Enhanced/Managed  c Created/Enhanced/Restored  excise to be Eradicated/Treated  to be Created/Preserved  atter to be Captured  Community Garden to be Created or  rail to be Created/Enhanced  WH) Usage to be Reduced				
ses and replace 2 trees in empty wells, all at curbside. We will for indicaping a plot of land approximately 9' x 45' adjacent to the provided way with native plants, directly in front of the school.  TATUTORY REQUIREMENTS - check all that apply to your project  Uses Natural Systems or Uses Systems that Mimic Natural Systems  Creates, Enhances or Expands Community Green Spaces  rovides the Following Multiple Benefits  Decreases Air and Water Pollution  Reduces the Consumption of Natural Resources and Energy  Increases the Reliability of Local Water Supplies  Increases Adaptability to Climate Change  List Other Multiple Benefits not identified above: Helps to manage stormwater  RBAN GREENING PRIORITIES  Uses Interagency Cooperation and Integration  Uses Existing Public Lands and Facilitates Use of Public Resources Investments, including Schools  Is Proposed by an Economically Disadvantaged Community	ocus o ublic ri	Projethe for .01	(See next page act Data: Please enter the control of the control o	the quantity (to nearest 0.1 unit) on all apply to your Project  e Acquired  n Space to be Acquired  to be Restored/Enhanced/Managed  c Created/Enhanced/Restored  excise to be Eradicated/Treated  to be Created/Preserved  atter to be Captured  Community Garden to be Created or  rail to be Created/Enhanced  WH) Usage to be Reduced				
ees and replace 2 trees in empty wells, all at curbside. We will fundscaping a plot of land approximately 9' x 45' adjacent to the p f way with native plants, directly in front of the school.  STATUTORY REQUIREMENTS - check all that apply to your project  Uses Natural Systems or Uses Systems that Mimic Natural System  Creates, Enhances or Expands Community Green Spaces  Provides the Following Multiple Benefits  Decreases Air and Water Pollution  Reduces the Consumption of Natural Resources and Energy  Increases the Reliability of Local Water Supplies  Increases Adaptability to Climate Change  List Other Multiple Benefits not identified above: Helps to manages stormwater  Uses Interagency Cooperation and Integration  Uses Existing Public Lands and Facilitates Use of Public Resources investments, including Schools  Is Proposed by an Economically Disadvantaged Community  Improves Public Health	ocus o ublic ri	Projethe for .01	(See next page  oct Data: Please enter ti illowing measures that a  Acres of Habitat to be Acres of Green/Oper Acres Green Space te Acres of Invasive Spaces of Wetland to te Acres of Park and/or te Enhanced Miles of Recreation Ti Metric Watt Hours (Mi Trees to be planted Miligrams per Liter (Mi Other:	the quantitity (to nearest 0.1 unit) on all apply to your Project  e Acquired  n Space to be Acquired  to be Restored/Enhanced/Managed  c Created/Enhanced/Restored  excise to be Eradicated/Treated  to be Created/Preserved  atter to be Captured  Community Garden to be Created or  rail to be Created/Enhanced  WH) Usage to be Reduced				
rees and replace 2 trees in empty wells, all at curbside. We will fundscaping a plot of land approximately 9' x 45' adjacent to the p f way with native plants, directly in front of the school.  STATUTORY REQUIREMENTS - check all that apply to your project  Uses Natural Systems or Uses Systems that Mimic Natural Systems  Creates, Enhances or Expands Community Green Spaces  Provides the Following Multiple Benefits  Decreases Air and Water Pollution  Reduces the Consumption of Natural Resources and Energy  Increases the Reliability of Local Water Supplies  Increases Adaptability to Climate Change  List Other Multiple Benefits not identified above: Helps to manages stormwater  JRBAN GREENING PRIORITIES  Uses Interagency Cooperation and Integration  Uses Existing Public Lands and Facilitates Use of Public Resources Investments, including Schools  Is Proposed by an Economically Disadvantaged Community  Improves Public Health  Is Innovative or Unique	ocus o ublic ri	Projethe for .01	(See next page oct Data: Please enter to illowing measures that a Acres of Habitat to be Acres of Green/Oper Acres Green Space to Acres of Invasive Spaces of Wetland to be Acres of Wetland to be Acres of Park and/or of Enhanced Miles of Recreation To Metric Watt Hours (Modernic Wat	the quantity (to nearest 0.1 unit) on all apply to your Project  e Acquired  n Space to be Acquired  to be Restored/Enhanced/Managed  c Created/Enhanced/Restored  excise to be Eradicated/Treated  to be Created/Preserved  atter to be Captured  Community Garden to be Created or  rail to be Created/Enhanced  WH) Usage to be Reduced				
Creates, Enhances or Expands Community Green Spaces  Provides the Following Multiple Benefits  Decreases Air and Water Pollution  Reduces the Consumption of Natural Resources and Energy  Increases the Reliability of Local Water Supplies  Increases Adaptability to Climate Change  List Other Multiple Benefits not identified above: Helps to managestormwater  URBAN GREENING PRIORITIES  Uses Interagency Cooperation and Integration  Uses Existing Public Lands and Facilitates Use of Public Resources Investments, including Schools  Is Proposed by an Economically Disadvantaged Community  Improves Public Health	ocus o ublic ri	Projethe for .01	(See next page oct Data: Please enter the control of the control o	the quantitity (to nearest 0.1 unit) on all apply to your Project  e Acquired  n Space to be Acquired  to be Restored/Enhanced/Managed  c Created/Enhanced/Restored  excise to be Eradicated/Treated  to be Captured  Community Garden to be Created or  rail to be Created/Enhanced  WH) Usage to be Reduced				
rees and replace 2 trees in empty wells, all at curbside. We will found approximately 9' x 45' adjacent to the profession of land approximately 9' x 45' adjacent to the profession of land approximately 9' x 45' adjacent to the profession of land approximately 9' x 45' adjacent to the profession of land approximately 9' x 45' adjacent to the profession of land approximately 9' x 45' adjacent to the profession of land approximately 9' x 45' adjacent to the profession of land approximately 9' x 45' adjacent to the profession of land approximately 9' x 45' adjacent to the provide state of land approximately 9' x 45' adjacent to the provide	ocus o ublic ri	Projethe for .01	(See next page oct Data: Please enter the control of the control o	the quantitity (to nearest 0.1 unit) on all apply to your Project  e Acquired  n Space to be Acquired  to be Restored/Enhanced/Managed  c Created/Enhanced/Restored  excise to be Eradicated/Treated  to be Captured  Community Garden to be Created or  rail to be Created/Enhanced  WH) Usage to be Reduced				
ees and replace 2 trees in empty wells, all at curbside. We will fundscaping a plot of land approximately 9' x 45' adjacent to the p f way with native plants, directly in front of the school.  STATUTORY REQUIREMENTS - check all that apply to your project  Uses Natural Systems or Uses Systems that Mimic Natural Systems  Creates, Enhances or Expands Community Green Spaces  Provides the Following Multiple Benefits  Decreases Air and Water Pollution  Reduces the Consumption of Natural Resources and Energy  Increases the Reliability of Local Water Supplies  Increases Adaptability to Climate Change  List Other Multiple Benefits not identified above: Helps to managestormwater  USEAN GREENING PRIORITIES  Uses Interagency Cooperation and Integration  Uses Existing Public Lands and Facilitates Use of Public Resources Investments, including Schools  Is Proposed by an Economically Disadvantaged Community  Improves Public Health  Is Innovative or Unique  Is Proposed by a Community Vulnerable to Climate Change	ocus o public ri	Projethe for .01	(See next page oct Data: Please enter the control of the control o	the quantitity (to nearest 0.1 unit) on all apply to your Project  e Acquired  n Space to be Acquired  to be Restored/Enhanced/Managed  c Created/Enhanced/Restored  excise to be Eradicated/Treated  to be Captured  Community Garden to be Created or  rail to be Created/Enhanced  WH) Usage to be Reduced				

#### 1. PROJECT SUMMARY STATEMENT and PROJECT COST SUMMARY

Summarize the purpose and objectives of the proposed project, <u>including the extent of public access</u>. The statement should not exceed 200 words and should be suitable for use in a database or brochure.

Bret Harte Elementary is in Bayview Hunters Point, a severely disadvantaged community with proximity to two power plants, in one of the most industrial neighborhoods in the City. The school is next to Candlestick Park, and this area is severely impacted environmentally during the sport event season.

The project objective is to convert impervious concrete into permeable landscape, reducing storm water run-off and improving local ecology. Plants would be predominately California natives, and street trees would be planted. The plan is to remove concrete pavers restricting the growth of 5 mature trees, and replace 2 trees in empty wells, all at curbside. We will focus on landscaping a plot of land approximately 9' x 45' adjacent to the public right of way with native plants, directly in front of the school.

The project is in the public right of way adjacent to Bret Harte Elementary School and will serve as an educational model to allow the public to understanding the importance of street trees, increased permeability and how they contribute to carbon sequestration and climate action, though integrated signage, and the presence of school and community members who will be engaged with the planting, care and maintenance of this project.

Sample Project Categories	Requested Grant Funds		Fui	Kind nding urces	Tota	l Cost
Project Management/Non-						
Construction	\$	3,588.00	\$	4,260.00	\$	7,848.00
Planning, Design, & Permitting	\$	700.00		0	\$	700.00
Implementation/Construction	\$	12,388.00		0	\$	12,388.00
Plant Establishment	\$	1,185.00	\$	600.00	\$	1,785.00
Land Acquisition Contingency		0		0		0
Other		0	\$	3,715.00	\$	3,715.00
Total (cannot exceed total project						
cost)	\$	17,861.00	\$	8,575.00	\$	26,436.00

#### **Project Questions:**

1. Describe Project in Detail and explain how it meets criteria creating, enhancing or expanding community green spaces:

#### Location

The new project site is Bret Harte Elementary (BHE) School, 1035 Gilman Avenue, San Francisco, CA, 94124 in the BayView Hunters Point (BVHP) neighborhood located in the southeast sector of San Francisco. Historically an African American community, Bayview Hunters Point is a main thoroughfare serving disadvantaged communities located adjacent to and within one mile of the project area. Access to recreational areas (parks, natural spaces, community gardens) is lower in BVHP and there are fewer trees per acre in BVHP compared to the rest of the City. <sup>1</sup>

#### Creating, enhancing or expanding community green spaces:

SFCC will remove 14 concrete flags hindering the growth of 5 established trees and plant climate appropriate trees in two empty tree wells in the public access walkway area in front of Bret Harte Elementary (BHE) School, 1035 Gilman Avenue, San Francisco, CA, 94124 in the Bayview neighborhood. The San Francisco Conservation Corps will be hired by the Department of Public Works (DPW) to provide nine Corpsmembers for a 5 day period to remove concrete flags and sod from the site, allowing volunteers, staff and DPW project members to install and mulch areas of California native plants to mimic natural ecology. The project mimics natural systems by using native and climate adapted exotic plants to create micro-habitats, and to mimic the natural forest ecosystem through understory plantings. The project removes impervious surfaces, and allows rainwater to flow back into the ground,

In addition, native plants, shrubs and ground cover will be planted in a 9' x 45' area on the other side of the public walkway that will be cleared of existing stones, rocks and rubbish by SFCC, and planted by DPW and BHE volunteers and staff. Planting beds will receive organic soil, and native plants and shrubs will be planted next to the building. Additional street trees will be added, beautifying the school site, sequestering carbon, slowing rainwater and cleaning the air (reducing on a permanent basis greenhouse gas emissions consistent with the California Global Warming Solutions Act of 2006 (Division 25.5 (commencing with Section 38500) of the Health and Safety Code). Signage describing the garden and the partnership that created it will be installed.

The project creates community green spaces, because the plantings are all located in public right-of-way, accessible to the entire community. In addition, the project creates these spaces around schools, and will work with school children to both create and maintain these gardens. Bret Harte Elementary School is located on the same block as

<sup>&</sup>lt;sup>1</sup> San Francisco Healthy Homes Project: Community Health Status Assessment, Office of Policy and Planning (2006), p. 2

the main entrance to Candlestick Park Stadium. This public throughway is utilized by thousands of visitors during football season. Most stadiums are located in economically deprived, former urban renewal areas, enterprise zones, or industrial areas. Building a stadium in these types of locations is often cheaper (land cost) and more expedient. They are placed in what were Urban Renewal areas because the land was available. Unfortunately, in this instance, the impact on the surrounding neighborhood includes traffic congestion 9creating higher than average pollution) and excessive trash, as well as wear and tear on areas adjacent to walkways.

At Bret Harte School, children are surrounded by caring adults who provide academic and enrichment programs suited to fit their needs. The school community is proud of its increased parent involvement, community support, and balanced instructional and enrichment programs. SFUSD has a robust sustainability program that incorporates the twin goals of promoting student ecoliteracy while reducing the District's environmental footprint. Led by Principal Jeanne M Dowd, students and school volunteers will participate in the planting of the site, as well as the long term maintenance of the site through the schools garden program. During the school year, they will work with Education Outside staff to provide maintenance and school volunteers will water and maintain the work areas during the summer months. Hence, the project will be in compliance with Labor Code Section 1771.5 regarding the labor compliance program and prevailing wages will not be an issue.

#### **Poverty**

Over the years, poverty and crime have plagued the community. In the 1980s, BVHP was devastated by the proliferation of crack and semi-automatic weapons. Today, the socio-economic and health indicators of BVHP residents are among the most depressed in the nation. According to the *SMART Data System*, the mean Community Disadvantage Index for the total census tracts in BVHP is 9, with half of the census tracts (5) scoring a 10.<sup>2</sup>

#### **Toxic Waste**

In 1974, the naval shipyard closed leaving many formerly working and middle-class BVHP residents unemployed. The shipyard that once served as an abundant source of employment and middle/working class income was designated as a Superfund site. In fact, there are two Superfund sites along with 325 other *toxic sites and a high proportion of the City's brownfield sites* within this densely populated community. In addition to our site being adjacent to the Oakland Coliseum Sports Complex which creates significant pollution from cars on game days, portions of the area are in close proximity to designated truck routes. Research has shown that living next to busy roadways is associated with increased respiratory disease, poorer lung function in children, compared to populations living further from high traffic areas.<sup>3</sup>

<sup>&</sup>lt;sup>2</sup> http://hunterspointfamily.org/who-we-are/our-history/

<sup>&</sup>lt;sup>3</sup> Air Pollution from Truck Traffic and Lung Function in Children Living Near Motorways, B. Brunekreef et al, Epidemiology. May 1997; 8(3):298-303.

#### **Area Demographics & Statistics**

According to the 2000 U.S. Census, Bayview Hunters Point's population is approximately 50% African American (compared to 7.6% citywide) 27.6% Pacific Islander (mostly Samoan and Tongan), 16.7% Latina/Hispanic, 5.4% White, and .3% Native American. The community is *severely disadvantaged*, has *one of the highest poverty rates in San Francisco*, with 30% of families earning less that \$10,000 per year, and a median household income of \$29,640 annually, less than 60% of the statewide annual median household income), as compared to \$65,000 for white San Franciscans and a \$55,221 average citywide. An overwhelming 72% of the African Americans in Bayview Hunters Point have incomes below the federal poverty level.

#### **School Demographics & Statistics**

261 students attend Bret Harte Elementary, and 85% receive free school lunches. The school demographic is represented by the chart below:

STUDENT	<u>ETH</u>	<u>INIC F</u>	REPR	<u>ESEN</u>	ITATION by GRADE LEVEL							(% = Percent)			
T	otal	L	OW	AA	C	J	K	Al	F (	ONW	DS	M/F			
Nui	mber	%	%	%	%	%	%	%	%	%	%	%			
Kgn	46	15.2	0.0	67.4	0.0	0.0	0.0	2.2	2.2	10.9	2.2	63.0/ 37.0			
Grade 01	46	30.4	2.2	43.5	0.0	0.0	0.0	4.3	0.0	15.2	4.3	54.3/45.7			
Grade 02	40	32.5	0.0	47.5	0.0	0.0	0.0	0.0	2.5	15.0	2.5	50.0/ 50.0			
Grade 03	42	28.6	0.0	52.4	0.0	0.0	0.0	0.0	0.0	19.0	0.0	57.1/42.9			
Grade 04	46	32.6	0.0	45.7	0.0	0.0	0.0	2.2	0.0	15.2	4.3	54.3/45.7			
Grade 05	41	24.4	0.0	46.3	0.0	0.0	0.0	2.4	2.4	24.4	0.0	48.8/ 51.2			
Total % Total #	261	27.2		50.6 132	0.0	0.0	0.0	1.9 5	1.1 3	16.5 43		54.8/ 45.2 143/ 118			
ι οιαι π	201	7.1		الك	U	U	U	3	J	TO	U	170/ 110			

#### 2. How was site project prioritized or selected

This project site was chosen because of its adjacency to toxic areas, and because it is owned and maintained by the SFUSD, and also located in one of the neighborhoods with the least amount of canopy cover in the City. We also wanted to work with a school site that would be successful, and therefore chose a school site with an existing garden program so that the project would have an ongoing maintenance and education component. Education Outside (formerly SF Green Schoolyard Alliance) engages students, teachers, families, and communities in the process of transforming urban asphalt schoolyards into models of hands-on, 21st century learning of environmental sustainability, and innovation. In collaboration with the San Francisco Unified School

<sup>4</sup> http://hunterspointfamily.org/who-we-are/our-history/

District, the Corps for Education Outside staff delivers standards-based, outdoor science education to Bret Harte's elementary school students.

We chose this site so that the kids in this school could still have the opportunity to both beautify their surroundings, as well as learn about the importance of the ecosystem. This neighborhood also suffers from proximity to two power plants, and is one of the most industrial neighborhoods in the City. We chose the site to help mitigate those conditions.

#### 3. Project Provides Multiple Benefits

The project provides environmental benefits, social benefits, and educational benefits.

A) Decrease in air and water pollution: It will decrease air pollution through the planting of new trees, and the preservation and improved growing conditions of 5 existing trees. The trees will trap fine particulate matter from the air, sequester carbon and provide better and safer walking conditions for school children. Mature trees provide more environmental services than younger, smaller trees. By creating more growing space for the existing trees, the project will allow them to become more mature and provide greater environmental benefits. By adding additional street trees, we will sequester additional carbon, and mitigate more air pollution.

#### B) Other:

Social: The students and neighbors of the school will benefit from the beautification of the site. The project also engages and educates the school kids about ecology, environmental stewardship and climate change. The project contributes to the well being of the kids by giving them access to natural space and systems, creating "biophilia", by nurturing a positive relationship with their natural surroundings, in an otherwise very industrial location.

Educational: Working with a historically economically disadvantaged community, the Grey2Green School Garden Program will also mirror the strategic goals of the Environmental Justice team at SF Environment. In support of the Grey2Green School Garden Program, SF Environment will offer the Bret Harte students a free, school-wide "Stop Litter" Assembly. This assembly will support the long-term health of the new proposed pollinator and sidewalk gardens by ensuring that students learn the importance of stopping litter. The assembly will call attention to the new gardens proposed, highlighting the environmental as well as social benefits of litter-free organic gardens. This project also provides members of the San Francisco Conservation Corps, with job skills and environmental training through service work to the Bayview/Hunter's Point community.

#### 4. Project consistent with State's Planning Priorities

The project is investing in an existing elementary school, and the broader community. Because the project is accessible to the whole community, since it is located in the

public right-of-way, the beautification as well as the environmental benefits will be accessible to the community as a whole. This neighborhood is slated for substantial infill development and improving the existing community will make it a more desirable location for additional infill development. Communities with tree lined streets experience fewer quality of life crimes, and less violent crime than communities with fewer trees. This project will help improve the quality of life for the entire neighborhood through the air quality benefits and the aesthetic improvements.

#### 5. Describe how the project is consistent with any regional plan (CARLA)

The project is consistent with the California EPA San Francisco Bay Regional Water Quality Control Board's Municipal Stormwater management program. The project will remove impervious concrete, plant native and climate appropriate plants, and plant additional street trees, all of which contribute to slowing the rate of stormwater, and capturing more stormwater and allowing it to infiltrate into the ground before it hits the combined sewer system.

#### 6. Project Reduces Greenhouse Gas Emissions

Both the tree planting and the planting of CA native and climate appropriate plants contribute directly to the absorption of carbon, the absorption of other greenhouse gases, as well as air quality through trapping of fine particulate matter.

7. How did you determine the impact of your project on GCG emissions?

We used the National Tree Benefit Calculator: (<a href="http://www.treebenefits.com/calculator/treeinfor.cfm?zip=94124&city=SAN%20FRANCISCO&state=CA&climatezone=Northern%20California%20Coast">http://www.treebenefits.com/calculator/treeinfor.cfm?zip=94124&city=SAN%20FRANCISCO&state=CA&climatezone=Northern%20California%20Coast</a>)

Two new Weeping Bottlebrush will intercept 484 gallons of stormwater runoff this year. Urban stormwater runoff (or "non-point source pollution") washes chemicals (oil, gasoline, salts, etc.) and litter from surfaces such as roadways and parking lots into streams, wetlands, rivers and oceans. The more impervious the surface (e.g., concrete, asphalt, rooftops), the more quickly pollutants are washed into our community waterways. Drinking water, aquatic life and the health of our entire ecosystem can be adversely affected by this process. Trees act as mini-reservoirs, controlling runoff at the source. Trees reduce runoff by:

- Intercepting and holding rain on leaves, branches and bark
- Increasing infiltration and storage of rainwater through the tree's root system
- Reducing soil erosion by slowing rainfall before it strikes the soil

This year the two new weeping bottlebrush tree will reduce atmospheric carbon by 60 pounds.

Trees can have an impact by reducing atmospheric carbon in two primary ways:

They sequester ("lock up") CO2 in their roots, trunks, stems and leaves while they grow, and in wood products after they are harvested.

Trees near buildings can reduce heating and air conditioning demands, thereby reducing emissions associated with power production.

Each 6 inch New Zealand Christmas tree provides overall benefits of: \$20 every year, for a total of \$100 annually for the five trees for which the project will preserve and improve growing conditions. While some functional benefits of trees are well documented, others are difficult to quantify (e.g., human social and communal health). Trees' specific geography, climate, and interactions with humans and infrastructure is highly variable and makes precise calculations that much more difficult. Given these complexities, the results presented here should be considered initial approximations—a general accounting of the benefits produced by urban street-side plantings. Benefits of trees do not account for the costs associated with trees' long-term care and maintenance. If each tree is cared for and grows to 11 inches, it will provide \$41 in annual benefits.

Each 6 inch New Zealand Christmas tree will intercept 303 gallons of stormwater runoff this year, for a total of 1515 gallons.

This year each 6 inch New Zealand Christmas tree will reduce atmospheric carbon by 38 pounds, for a total of 190 pounds of carbon reduction.

#### 8. Are there available green space or vegetation (free) assessments available in your community? If yes, please describe:

There are no free assessments available in this community.

#### **SGC Urban Greening Priorities and Objectives**

#### Interagency Cooperation and Integration/Collaboration

- 1. This project engages multiple agencies and partnerships. The Department of Public Works is the lead agency but will work very closely with the San Francisco Unified School District the collaboration will include the school programs, building on the curriculum to incorporate the garden project into the curriculum, and direct engagement of the students. 2. The San Francisco Public Utilities Commission serves as a technical advisor on maximizing the stormwater management performance of the gardens, and the San Francisco Department of the Environment will fold composting and benefits of the garden into their well established and ongoing engagement with the schools through the anti-litter and zero waste programs. 3. In addition to these City agencies, the project will work with the San Francisco Conservation Corps (SFCC), to provide job training and an opportunity to earn while learning to 6-10 disadvantaged youth from the community who are in corpsmember in training in the SFCC program. 4. Corpsmembers will acquire and practice essential job skills, working in crews under
- the direction of professional supervisors to remove concrete, insert landfill and

accomplish planting. Education Outside will work with SFUSD staff to maintain the landscaping and tree plantings. Because the project will work directly with the school kids, it has a direct impact on the school community and benefits the school not only through beautification, but also through the curriculum development and ongoing care and maintenance.

# <u>Uses Existing Public Lands and Facilitates Use of Public Resources and Investments including Schools</u>

The project is not an acquisition. The site uses public right-of way, which makes it accessible to the school as well as the broader community. The SFCC and DPW will provide substantial in-kind contributions, as detailed in the project budget.

#### Project is proposed by a Disadvantaged Community

1. The project site is located in one of the most disadvantaged communities in the City and County of San Francisco, although it does not technically meet the criteria to be formally recognized as disadvantaged by the State, the community is **severely disadvantaged**, and has **one of the highest poverty rates in San Francisco**, with 30% of families earning less that \$10,000 per year, and a median household income of \$29,640 annually, less than 60% of the statewide annual median household income. 2. The project will expand access to a space that has been destroyed by trash and heavy foot traffic caused by game traffic to Candlestick Park, adjacent to the school. 3. The collaboration has brought together the school students and staff, the SFCC, DPW and community volunteers to be engaged in the project planning and budgeting for the project.

#### **Program Objectives**

- 1. The following benefits will be achieved:
  - Project Improves Public/Community Health

Research suggests that humans have a biophillic relationship with nature. Providing access to nature through the planting of trees and plants will contribute to the health and well being of the community.

2. Specific health benefits will be achieved as the trees and plants will take up fine particulate matter, improving the air quality of the community.

#### Project is Innovative and/or Creative

- 1. This project is innovative because it not only creates a beautiful new landscape for the school, but also teaches the kids about the environment, ecology and stewardship.
- 2. We wanted all collaborators to benefit from the project, and worked "out of the box" to engage low income corps members who will participate in the installation. Not only will corpsmembers gain job skills through the demolition, soil preparation and planting, but they well also gain environmental training through the project. 3. We believe the project

could be used as a model for many elementary schools with school gardening programs because of the educational and community engagement aspects, which are common to similar school programs. 4. Because we are also partnering with SFEs ongoing school symposia, we will ensure student engagement and long term stewardship.

#### Communities More Vulnerable to Climate Change

The San Francisco Bay Area has not yet been identified as a locale with impacts.

#### Addresses an Environmental Justice Issue

The Bayview Hunters Point (BVHP) neighborhood is one of the most disadvantaged and most industrial in the City, and has one of the lowest tree canopy covers (estimated at just 6.7%) in the City. (SF Planning Department, 2012) 1. The project is small in scale, but will bring additional trees, shrubs and plants to this severely under-resourced community. 2. BVHP has one of the smallest canopies in the City. 3. The project is fully accessible to the public, as it is entirely located in the public right-of-way. This ensures that in addition to the school children who will directly benefit from the project through their participation, maintenance and stewardship, the neighborhood as a whole will get to enjoy the benefits of the project. 4. The project attempts to equalize access to green space in an area that has historically not seen restitution equal to the amount of pollution created by industry and power plants.

#### **Project Readiness**

### City of San Francisco Department of Public Works (DPW's) Role

- 1. If funded, the San Francisco Department of Public Works will enter into a MOU with the San Francisco Conservation Corps, which will take about one month. While waiting for an executed contract, DPW, SFCC & SFUSD will schedule a pre-construction meeting and DPW will issue a permit for the sidewalk landscaping project. Bret Harte Elementary has requested that paver removal, soil replacement and planting be scheduled after the close of the school year, so the project will be implemented in July, 2014. We anticipate completion of SFCC's work in five days. The project coordinator will organize planting crews from volunteers available through Bret Harte Elementary, DPW and local community groups. Planting by volunteers under the direction of the project manager will be completed during the latter part of July. Based on these factors, it will take approximately seven months from the contract award from your office to project completion.
- 2. Specific *Performance Measure Standards* will be established when funding becomes available. In general we agree that each organization will apply its performance standards in their area of responsibility to complete the project.
- 3. a)Preliminary design plans including plant palette is attached; b) This is not a development project, hence, we do not trigger CEQA; c) All permits are under the jurisdiction of DPW, hence will be provided; d) Agreements are attached; e)This is not an acquisition project, hence, sales data information is not required.

5. All sources of funding are included in the attached budget.

#### **Organizational Capacity**


1. DPW is the City agency responsible for permitting sidewalk landscaping in the public right-of-way. We have issued over 700 permits for this type of work, in addition to completing similar projects in partnership with the San Francisco Botanical Garden Society, that were the model for this project. DPW also maintains trees and landscapes throughout San Francisco and is the agency with Jurisdiction over the public right-of-way in the City and County of San Francisco.

SFCC is highly qualified to implement the proposed project. SFCC has implemented over 100 community greening projects since our inception. SFCC provides comprehensive workforce development services and education to at-risk young adults since 1983. Community greening projects reflect our mission to develop young people while providing service to the community. Projects have included landscaping, landscape construction, installing pavers, ornamental fencing, decomposed granite pathways and trellises; building and renovating community gardens by working with resident and neighborhood/community groups and developing garden plots; installing compost bins and teaching residents about proper composting methods; non-native plant removal and planting of native plants; beautifying median areas; installing weed cloth and planting drought-tolerant plants. We have partnered with hundreds of non-profit agencies and many City Departments. The unduplicated number of San Francisco residents who have benefited from these projects is well over 100,000.We have received outstanding feedback from project sponsors, partners, funders, community members and CMS on these projects.

- 2. We are working directly with the school community to keep them informed and involved, the school staff will reach out to the surrounding community to inform and engage them.
- 3. If funded, the DPW will seek an agreement with Education Outside (EO) and the school to provide maintenance as part of the "outdoor classroom" activities. EO has experience maintaining similar landscape projects, and the EO staff is paid for by the school or the district. The Bret Harte Elementary School Principal expects to have continued funding to support this position beyond the grant timeline.
- 4. DPW will seek an agreement with Education Outside (EO) and the school to provide planting as part of the "outdoor classroom" activities. EO has experience planting similar landscape projects, and the EO staff is paid for by the school or the district. The Bret Harte Elementary School Principal expects to have continued funding to support this position beyond the grant timeline.
- 5. The best way to protect the project is to have the engagement of the students and community, which we do have.
- 6. We have carefully planned all expenses, estimated all labor cost and partners are committed to insuring completion of project successfully. All partners have extensive

experience in implementing this type of project, will draw from other resources as needed, and will collaborate to solve any contingency needs.

# MOSAIC WALL



SCALE 1/8" = 1'

1035 GILMAN AVE.

N

COREOPSIS GIGANTEA 5 × 5gal.

ZI MIMULUS GUTTATUS 13 × 1 gal.

3 ACHELLIA MILLEFOLIUM 12 × 1 gal.


HIS ERIGONUM LATIFOZIUM 7 × 1 gal.

MIMULUS AURANTIACUS 8 × 1 gal.

PHACELIA CALIFORNICA 5 × 1 gal.

FRIGERON GLAUCUS 6 Flats of 24

BARMERIA MARITIMA ALBA 7 × 1 gal.



SAMPLE TREE WELL (X7)

ARMERIA MARITIMA ALBA 6x 1gal

ERIGERON GLAUCUS I Flat

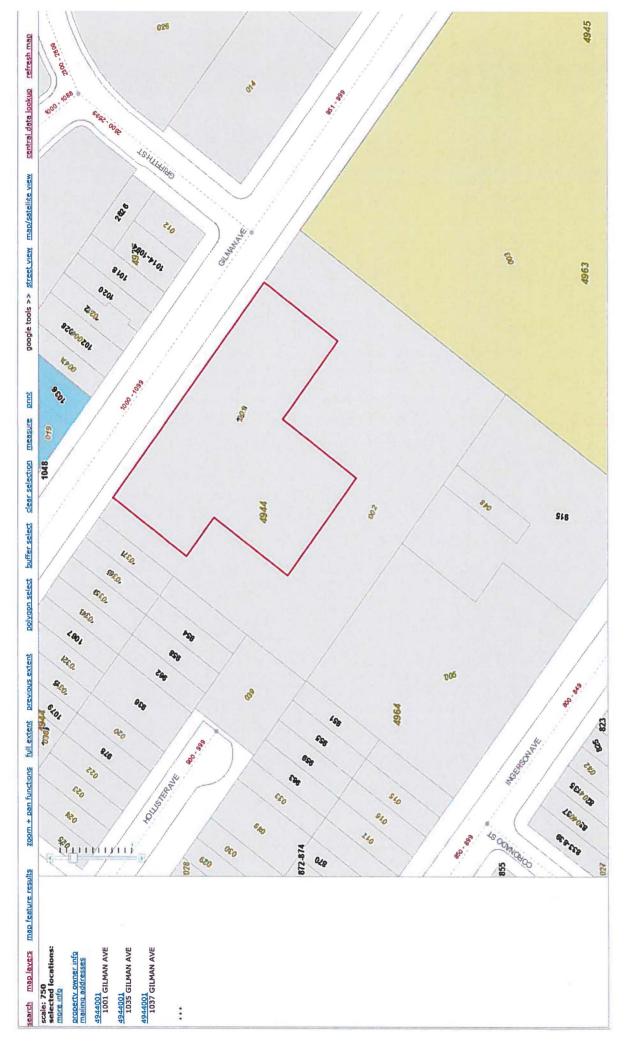
FESTUCA Idahoensis Siskiyou Blue!

6 x 1 9a1

Grey2Green: Bret Harte Elementary School Project	A collaboration between San Francisco Department of Public Works ( DPW); San Francisco Conservation Corps (SFCC), and San Francisco Unified School District (SFUSD) with Education Outside (EO) and San Francisco Public Utilities Commission (PUC)													
				Unit of	Quantity				Named Funding	Named Funding				
PROJECT ELEMENT			Jnit Price	Measure	Total	Amour	II	Prop 84	Source 1	Source 2	In-K	ind Value	In-Kind Source	
1 Project Management Costs	10 :	T &	20.00		00.00	* 700	00.1					700.00		
SFCC Field Project Manager	Project development	\$		hour	20.00					-	\$	780.00		
SFCC Corpsmember Training	Project Development	\$		hour		\$ 2,593	_				\$	2,593.50		
SFCC Grant Coordinator	Project development	\$		hour	20.00			Pine III			\$	625.00		
DPW Urban Forestry Grant Coordinator	Planting palette/design	\$		hour	5.00			-			\$	261.75	SFDP	
Permits	Permits/CEQA	\$		1	1.00		.00							
DPW Grey2Green Project	Program Manager	\$	39.00	hour	92.00	\$ 3,588	.00							
Subtotal Project Management (24% of grant)								\$ 4,288.00			\$	4,260.25		
2 Site Preparation	4													
a) Saw cut tree wells (5) from 3x3 to 3x9 (90sq ft)	SFCC Supervisor (1)	\$	39.00	hour	24.00	\$ 936	.00	\$ 936.00						
and the second s	SFCC Corpsmember (9)	S	39.00	hour	19.50		.50						1	
b) Removal of concrete (1.5 cubic yards), Aggr. Base														
material (1.5 CY)	SFCC Supervisor (1)	S	39.00	hour	7.00	\$ 273	.00	\$ 273.00						
construction of the second	SFCC Corpsmember (9)	S	39.00	hour	166.50	\$ 6,493								
c) Rental Storage Container, Deluxe		1												
Toilet -2 months		\$	725.00	each	1.00	\$ 725	.00	\$ 725.00						
d) Dump run or dirt box		\$	1,200.00	each		\$ 1,200								
Rental Equipment - 14" Concrete Saw														
Cutter(\$720/month + delivery and tax), 14" Concrete	-												1	
blades(4@\$80ea), Electric jack hammer, chisel bit, moil													1	
point bit and fuel		\$	2,000.00	each	1.00	\$ 2,000	.00	\$ 2,000.00						
Subtotal Site Preparation								\$ 12,388.00						
3 Materials	Trees	\$	300.00	tree	2.00	\$ 600	.00				\$	600.00	SFDP	
Planting Material	Native plants	\$	500.00	plant	assorted	\$ 500	.00							
Organic soil for plants (\$35/yd +del)	Soil	\$	200.00	Cubic Yards	2.50		.00							
Organic soil for treewells (\$35/yd +del)	Soil	\$	165.00	Cubic Yards	2.00		.00							
Signage	Printing/materials	\$		1	1.00	-	.00				-			
PT borders around tree wells 2x4x12	Materials	\$	22.85	tree	7.00	\$ 159	.95	\$ 160.00						
Subtotal Materials							100	\$ 1,185.00			\$	600.00		
4 Other								0						
	Hazard Insurance	\$	500.00	prorated		\$ 500	.00	0			\$	500.00	SFC	
Volunteers, SFDPW staff	Planting	\$	3,000.00	assorted		\$ 3,000	.00				\$	3,000.00	PW/Voluntee	
	Permit Fees	\$	215.00	ea		\$ 215	.00	0			\$	215.00	SFDP	
Subtotal Other											\$	3,715.00		
Continuous		-			+									
5 Contingency (not to exceed 10% of Grant)	Contingency	-						0						
	Contingency	-						The second secon						
Subtotal Task 5								0					-	
Subtotal	k	1												
DUDIOIAI	Grand Total						_	\$ 17,861.00	Spirit Comments of the Owner,			8.575.25		

Land Acquisition Form - Attachment 8 -

Not applicable (not a Land Acquisition project)



Assessor's Parcel Map - Attachment 9





PROJECT TIMELINE	GREY2GREEN SCHOOL PROJECT: BRET HARTE ELEMENTARY	Attachment 11
PROJECT TIMELINE	June 12 dreek 30000L PROJECT. Dret HARTE ELEMENTART	Allacillicit

Aug 2013	DPW receives go- ahead to submit; project change proposed to The Strategic Growth Council Program Manager		
Aug- Sept 2013	Planning meetings with San Francisco Conservation Corps, Education Outside and Bret Harte Elementary School Principal / staff		
October 2013	Proposal developed and input received from Project partners; letters of support provided		
	· Proposal Submitted for Review		
Jan 2014	State sends grant agreement and materials for project grant administration to grantee.		
March - May 2014	· Grantee commences preliminary work (planning, design, permitting, CEQA, etc.) on the project and submits requests		
	for reimbursements		
	· Grantee submits final site plan, timeline and cost/budget estimate (as applicable) for State review prior to commencing		
	Grantee posts signs acknowledging source of funds		
May - June 2014	DPW / SFUSD /SFCC/EO create parameters, performance measures, and outcomes for the project		
July 2014	San Francisco Conservation Corps commences concrete removal work on the project; prepares tree wells for planting		
22	DPW submits payment requests for reimbursement of eligible project expenditures		
August 2014	DPW Project Coordinator works with school volunteers to commence planting		
September 2014	Education Outside commences maintenance: weekly watering/monthly weeding for project with School Gardening		
(continuing)	program students		

Property Data Sheet - Attachment 12 - Not applicable (not a development project)

Adequate Site Control/Land Tenure – Attachment 13 – Not applicable (project site is within the public right-of-way, and DPW has jurisdiction over the public right-of-way)

Operations and Maintenance – Attachment 14 – included in DPW letter of support in Attachment 20

#### APPENDIX O - PROJECT PERMIT/APPROVAL STATUS

List is not all inclusive. It is Grantee's responsibility to comply with all applicable permits.

Permitting Agency	Type of Requirement	Required ?	Applied ?	Acquired ?	Date Anticipated
State Agencies:					
California Department of Fish and Game	Streambed Alteration Agreement Permit (Section 1600)				
California Department of Fish and Game	Incidental Take Permit				
CalTrans	Encroachment Permit				
Coastal Commission	Coastal Development Permit				
Coastal Commission	Letter of Consistency				
Regional Water Quality Control Board	401 Water Quality Certification or Waste Discharge Requirement				
State Water Resources Control Board	Water Rights Permit				
State Water Resources Control Board	General Industrial Storm Water Permit				
Central Valley Flood Protection Board	Permission to Encroach on Waterways within Designated Floodways				
State Lands Commission	Permit required if using State owned property				
State Office of Historic Preservation	Cultural Resources-Submission of findings to State Historic Preservation Officer (National Historic Preservation Act, Section 106)				
Federal Agencies					
U.S. Fish and Wildlife Service (USFWS)	Section 7 consultation if federal nexus (see ACOE), or Section 10 Permit				
U.S. Army Corps of Engineers (ACOE)	Clean Water Act, Section 404 Permit, will consult w/USFWS & NMFS Section 7				
U.S. Army Corps of Engineers	Rivers and Harbors Act, Section 10 Permit				
U.S. Coast Guard / U.S. Army Corps of Engineers	Rivers and Harbors Act, Section 9 Permit				
U.S. National Resources Conservation Service	Consultation				
National Marine Fisheries Service (NMFS)	Section 7 consultation if federal nexus see ACOE, or Section 10 Permit				
Local and Regional Planning Agencies					
City/County	Grading Permit LANDSCAPE				funding
City/County	Environmental Health PERMIT Department				,
San Francisco Bay Conservation and Development Commission	Any relevant permit				
Tahoe Regional Planning Agency	Any relevant permit				
Local Resource Conservation District	Consultation				
Flood Control Districts	Floodway & Hydrological				

Willing Seller Letter – Attachment 16 – Not applicable

Att	ac	hme	nt 1	7	
FII	F	NO	DR	ΔΕ	т

# Grey2Green School Project: Bret Harte Elementary RESOLUTION NO. DRAFT

1	[Apply for funds for Bret Harte Elementary School Greening and Green Connections: Oakdale Avenue – not to exceed \$993,659]
3	Resolution approving applications for grant funds for the Urban Greening Grant
4	Program under the Safe Drinking Water, Water Quality and Supply, Flood Control, River
5 6	and Coastal Protection Bond Act of 2006, in an amount not to exceed \$993,659.
7 8	WHEREAS, The Legislature and Governor of the State of California have provided
	funds for the program shown above; and
9	WHEREAS, The Strategic Growth Council has been delegated the responsibility for the
10	administration of this grant program, establishing necessary procedures; and
11	WHEREAS, Said procedures established by the Strategic Growth Council require a
12	resolution certifying the approval of applications by the Applicants governing board before
13	submission of said applications to the State; and
14	WHEREAS, The applicants (the Department of Public Works and the Planning
15	Department), if selected, will enter into agreements with the State of California to carry out the
16	Project; now, therefore, be it
17	RESOLVED, That the Board of Supervisors approves the filing of applications for Bret
18	Harte Elementary School Greening and Green Connections: Oakdale Avenue; and, be it
19	FURTHER RESOLVED, That the Department of Public Works and the Planning
20	Department understand the assurances and certification in the application; and, be it
21	FURTHER RESOLVED, That the Department of Public Works and the Planning
22	Department will comply with the provisions of Section 1771.5 of the State Labor Code

regarding payment of prevailing wages on projects awarded Proposition 84 Funds; and, be it

Supervisor Malia Cohen
BOARD OF SUPERVISORS

23

24

25

Page 1 10/21/2013

1	FURTHER RESOLVED, That, if applicable, the projects will comply with any laws and					
2	regulations including, but not limited to, legal requirements for building codes, health and					
3	safety codes, disabled access laws, environmental laws and, that prior to commencement of					
4	construction, all applicable permits will have been obtained; and, be it					
5	FURTHER RESOLVED, That the Department of Public Works and the Planning					
6	Department will work towards the Governor's State Planning Priorities intended to promote					
7	equity, strengthen the economy, protect the environment, and promote public health and					
8	safety as included in Government Code Section 65041.1, and, be it					
9	FURTHER RESOLVED, That the Director of Public Works and the Director of					
10	Planning, or designees, are appointed as agent to conduct all negotiations, execute and					
11	submit all documents including, but not limited to applications, agreements, payment requests					
12	and so on, which r	nay be necessary for the completion of the aforementioned projects.				
13						
14						
15						
16						
17		This resolution and the City's required support documents will be submitted to the Clerk of the Board on				
18		November 5. The Resolution will be scheduled for introduction to the Board of Supervisors on November				
19		19. It will be reviewed by the Budget and Finance Committee on November 27. It will return to the full				
20		Board for final approval on December 10. It takes approximately two weeks for the Mayor to sign the				
21		approved resolution and for the document to be recorded by the Clerk of the Board. A copy of the approved				
22		Resolution should be available by December 24.				
23						

24

25

Eligibility for Nonprofit Applicants – Attachment 18 – Not applicable, lead applicant is City and County of San Francisco

Disadvantaged Community – Attachment 19 – not applicable

# City and County of San Francisco

# San Francisco Department of Public Works

Office of the Deputy Director & City Engineer, Fuad Sweiss
Bureau of Street Use and Mapping
1155 Market Street, 3rd Floor
San Francisco, CA 94103
(415) 554-5810 www.sfdpw.org



Edwin M. Lee, Mayor Mohammed Nuru, Director



Jerry Sanguinetti, Manager

Date: October 18, 2013

To: Urban Greening Grant Program

c/o California Natural Resources Agency

From: Jerry Sanguinetti

Bureau Manager

Department of Public Works Bureau of Street Use and Mapping

Re:

Bret Harte Elementary School

DPW/SFCC/ Education Outside Urban Greening Grant proposal

To Whom It May Concern:

I am pleased to submit this letter in support of the proposed project, and as the Lead Agency and the agency responsible for issuing the necessary permits to complete this exciting initiative, I look forward to working with all the partners to .

We fully commit to the broad objectives of the SGC goals and the State's planning priorities:

- 1) Interagency Cooperation and Integration/Collaboration with the Department of Public Works, the San Francisco Conservation Corps and the Education Outside Corps to plan, excavate, plant and maintain this project.
- 2) Project is proposed by an economically disadvantaged community: Bret Harte Elementary has a population of 261 students of which 85% receive free school lunches. The school demographic is primarily African American (50.1%).
- 3) Students will participate in the planting of the site, as well as the long term maintenance of the site through the schools garden program, which is headed by Education Outside Corps Members.
- 4) Closeness to nature, of which trees form an important part, is a significant influence on human health. We anticipate several health benefits associated with this project:
  - Improved mental health (e.g., social networking, overall well being)
  - Increased physical activity (effects on obesity, diabetes, heart disease, etc.)
  - Increased access to locally grown/sustainable food sources
  - · Increased access to nature



- 5) We also support the collaboration with San Francisco Conservation Corps and Education Outside Corps Members because they hire/train local disadvantaged youth.
- 6) This project serves an area of high density population, with more air and/or water pollution than surrounding communities.
- 7) If funded, the Department of Public Works will seek an agreement with Education Outdoor and the school to provide maintenance as part of the "OUTDOOR CLASSROOM" activities.

Please don't hesitate to contact me with questions.

incerely,

Jerry Sanguinetti

Bureau Manager





Date: October 20, 2013

To: Urban Greening Grant Program

c/o California Natural Resources Agency

From: Ann Cochrane, Executive Director

San Francisco Conservation Corps

241 Fifth Street

San Francisco, CA. 94103

Re: Bret Harte Elementary School

DPW/SFCC/ Education Outside - Urban Greening Grant proposal

### To Whom It May Concern:

I am pleased to submit this letter in support of the proposed project. SFCC has been an active participant in the planning, design and proposed implementation of this project.

We fully commit to the broad objectives of the Strategic Growth Council (SGC) goals and the State's planning priorities that include:

1) An Interagency Cooperation and Integration/Collaboration with the Department of Public Works (DPW), Bret Harte Elementary School (SFUSD) and the Education Outside Corps to plan, excavate, plant and maintain this project.

- 2) Support of a project that is proposed by an economically disadvantaged community: Bret Harte Elementary has a population of 261 students of which 85% receive free school lunches.
- 3) A new project site that was chosen because it is owned and maintained by the SFUSD, and is located in one of the neighborhoods with the least amount of canopy cover in the City. The project creates these spaces around Bret Harte Elementary, and engages school children to both create and maintain these gardens, creating a community green space project with plantings that are all located in public right-of-way, accessible to the entire community.
- 4) A project that promotes closeness to nature, in which trees form an important part, creating a significant influence on human health. We anticipate several additional health benefits associated with this project:
  - Improved mental health (e.g., social networking, overall well-being)
  - Increased physical activity (effects on obesity, diabetes, heart disease)
  - Increased access to locally grown/sustainable food sources
- 5) The DPW/Bret Harte Elementary School collaboration to implement and maintain planted area with Education Outside because they share our mission to expand job-training opportunities for economically disadvantaged young adults.
- 6) This project because it serves an area of high density population, with more air and/or water pollution than surrounding communities. There are two Superfund sites and 325 other *toxic sites* within this densely populated community.

On behalf of the San Francisco Conservation Corps, I fully endorse this proposal. Please feel free to contact me at <u>acochrane@sfcc.org</u> or by phone: 415-928-7322, extension 302 and fax: (415) 928-7330, should you have any questions.

Ann Cochrane

Sincerely,

**Executive Director** 





Date: October 11, 2013

To: Urban Greening Grant Program

c/o California Natural Resources Agency

From: Arden Bucklin-Sporer- Executive Director- Education Outside

Nik Kaestner- Director of Sustainability- SFUSD

Re: Grey2Green School Sidewalk Garden Program @ Bret Harte Elementary School

SFDPW/SFCC/Education Outside Urban Greening Grant proposal

Dear Sirs,

Education Outside and The SFUSD Sustainability Department write in collaborative support of the Grey2Green School Sidewalk Garden Proposal at Bret Harte Elementary School. This specific site project proposal is in line with the San Francisco Unified School District's sustainability goals and is a Corps site for Education Outside.

Education Outside supports 22 Elementary schools with a full-time, benefitted Corps member in all districts of San Francisco. Our organization strives to place Corps members in low-income communities. (85% of the 261 students receive free lunches).

The Grey2Green School Sidewalk will add to the school's outdoor classroom by removing over 100 square feet of cement in the school's sidewalk, planting two trees and adding an over 250 square feet of CA Native plantings.

Bret Harte students will participate in the planting of all the CA Native plants, learning about life cycles, water cycles and resource conservation. We eagerly support this mutually beneficial garden proposal.

We anticipate several health and social benefits associated with this project:

- Improved mental health (e.g., social networking, overall well being)
- Increased physical activity (effects on obesity, diabetes, heart disease, etc.)
- Increased appreciation of nature, creatures and plants.

We also support the collaboration with San Francisco Conservation Corps and Education Outside Corps Members.

Please feel free to contact me with questions.

Sincerely,

Arden Bucklin-Sporer Executive Director Education Outside Nik Kaestner

Director of Sustainability

Mh Koest

**SFUSD** 





1035 Gilman Avenue San Francisco, CA 94124 (415) 330-1520 fax (415) 330-1555

October 8, 2013

To: Urban Greening Grant Program

c/o California Natural Resources Agency

From: Jeanne M. Dowd, Principal

**Bret Harte Elementary School** 

1035 Gilman Avenue San Francisco, CA. 94124

Re: Bret H

**Bret Harte Elementary School** 

DPW/SFCC/ Education Outside Corps Urban Greening Grant proposal

#### To Whom It May Concern:

I am pleased to submit this letter in support of the proposed project, and have been a willing participant on behalf of Bret Harte Elementary in the planning, design and/or implementation.

We fully commit to the broad objectives of the SGC goals and the State's planning priorities:

- 1) Interagency Cooperation and Integration/Collaboration with the Department of Public Works, the San Francisco Conservation Corps and the Education Outside Corps to plan, excavate, plant and maintain this project.
- 2) Project is proposed by an economically disadvantaged community: Bret Harte Elementary has a population of 261 students of which 85% receive free school lunches. The school demographic is primarily African American (50.1%).
- Students will participate in the planting of the site, as well as the long term maintenance
  of the site through the schools garden program, which is headed by Education Outside
  Corps Members.

- 4) Closeness to nature, of which trees form an important part, is a significant influence on human health. We anticipate several health benefits associated with this project:
  - Improved mental health (e.g., social networking, overall well being)
  - Increased physical activity (effects on obesity, diabetes, heart disease, etc.)
  - Increased access to locally grown/sustainable food sources
  - Increased access to nature
- 5) We also support the collaboration with San Francisco Conservation Corps and Education Outside Corps Members because they hire/train local disadvantaged youth.
- 6) This project serves an area of high density population, with more air and/or water pollution than surrounding communities.

Please don't hesitate to contact me with questions.


Sincerely,

Jeanne M. Dowd, Principal Bret Harte Elementary School

1035 Gilman Avenue

San Francisco, CA. 94124

Phone: (415) 330-1520 Fax: (415) 330-1555



# SF Environment Kids

October 10, 2013

Urban Greening Grant Program c/o California Natural Resources Agency To:

Grey2Green School Sidewalk Garden Program at Bret Harte Elementary School Re:

SFDPW/SFCC/Education Outside Urban Greening Grant proposal

To Whom It May Concern:

We are writing in support of the Grey2Green School Sidewalk Garden Program at Bret Harte Elementary School. This specific site project proposal is in line with the San Francisco Department of the Environment's strategic programmatic goals, specifically supporting Youth Education and Urban Forestry in San Francisco.

Since the project proposes to remove more than 100 square feet of concrete it also will improve the ability of our combined sewer system to properly clean San Francisco's wastewater. Additionally, this project serves the Bayview Neighborhood of San Francisco, a community with greater exposures to air and water pollution than surrounding communities.

85% of Bret Harte Elementary School's 261 students receive free school lunches. Working with a historically economically disadvantaged community, the Grey2Green School Garden Program will also mirror the strategic goals of our Environmental Justice team at SF Environment.

In support of the Grey2Green School Garden Program, SF Environment will offer the Bret Harte students a free, school-wide "Stop Litter" Assembly. This assembly will support the long-term health of the new proposed pollinator and sidewalk gardens by ensuring that students learn the importance of stopping litter. The assembly will call attention to the new gardens proposed, highlighting the environmental as well as social benefits of litter-free organic gardens.

Since this proposal demonstrates a collaboration with San Francisco Conservation Corps and Education Outside Corps Members, SFUSD and SFDPW, it's a natural fit for our School Education Program to support the Grey2Green School Sidewalk Garden Program.

All the best,

Tamar Hurwitz **Tamar Hurwitz** 

**Environmental Education Manager** 

ED LEE

Mayor

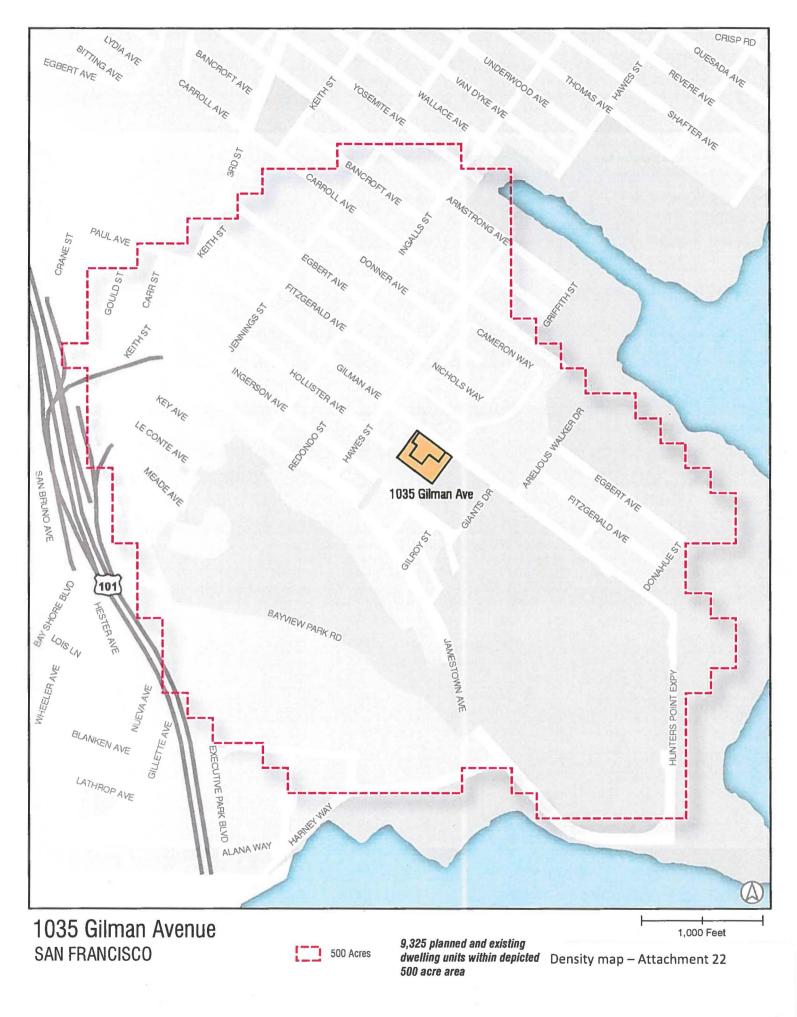
Director

MELANIE NUTTER

San Francisco Tel (415) 355-3700 Fax: (415) 554-6393



Environmental Compliance – Attachment 21 – not applicable (project does not trigger CEQA)



Sea Level Rise – Attachment 23 – not applicable