SURVEYORS STATEMENT

This map was prepared by me or under my direction and is based upon a field survey in accordance with the requirements of the Subdivision Map Act and Local Ordinance at the request of the City and County of San Francisco Office of Economic and Workforce Development in June 2013. I hereby state that all of the monuments shown are of the character and occupy the positions indicated or that they will be set in those positions within one year of the recordation of this map and that the monuments will be sufficient to enable the survey to be retraced, and that this Final Map substantially conforms to the approved or conditionally approved Tentative Map, if any.

By: W. Date: 7 William E. Blackwell Jr., P.L.S. No.8251 C License expires : December 31, 2015.

CITY AND COUNTY SURVEYOR'S STATEMENT

I hereby state that I have examined this map; That the subdivision as shown is substantially the same as it appeared on the Tentative Map, if any, and any approved alterations thereof; That all provisions of the California Subdivision Map Act and any local ordinance applicable at the time of approval of the Tentative Map have been complied with; And that I am satisfied that this map is technically correct.

Bruce R. Storrs, City and County Surveyor
City and County of San Francisco

By: Brue St

Bruce R. Storrs. P.L.S. 6914

NO. 6914
EXP. 09-30-15

CLERK'S STATEMENT

I Angela Calvillo, Clerk of the Board of Supervisors of the City and County of San Francisco, State of California, do hereby state that said Board of Supervisors by its motion No. ______, adopted , 2014, approved this map entitled,

"Final Map No. 7639A".

In testimony whereof, I have hereunto subscribed my hand and

By:_____Date:_

caused the seal of the office to be affixed.

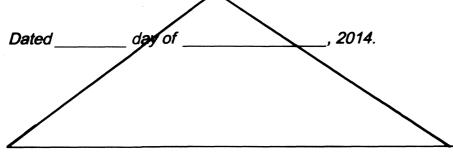
Clerk of the Board of Supervisors City and County of San Francisco State State of California

BASIS OF SURVEY

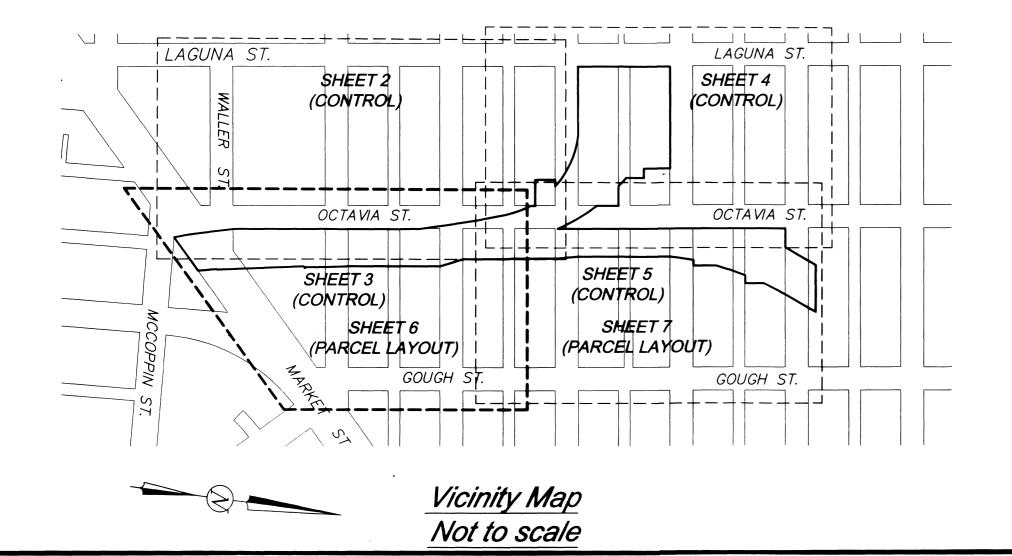
City and County of San Francisco Monument Map No. 26, on file in the Office of the County Surveyor, City and County of San Francisco was used as the Basis of of this survey.

TAX STATEMENT

I Angela Calvillo, Clerk of the Board of Supervisors of the City and County of San Francisco, State of California, do nereby state that the subdivider has filed a statement with the Treasurer and Tax Collector of the City and County of San Francisco, showing that according to the records of his or her office there are no liens against this subdivision or any part thereof for unpaid State, County, Municipal or Local taxes, or special assessments collected as taxes.



Clerk of the Board of Supervisors City and County of San Francisco State of California



OWNERS ACKNOWLEDGEMENT

STATE OF CALIFORNIA

County of San Francisco

on 4-9-14 before me, Kathleen V. Bianchi

who proved to me on the basis of satisfactory evidence to be the person(s) whose name(s) is/are subscribed to the within instrument and acknowledged to me that ha/she/they executed the same in his/her/their authorized capacity(ies), and that by his/her/their signature(s) on the instrument the person(s), or entity upon behalf which the person(s) acted, executed the instrument.

I certify under PENALTY OF PERJURY under the laws of the State of California that the foregoing paragraph is true and correct.

WITNESS my hand and official seal.

Signature of Notary Public

Notary Public, State of CA Commission No.: 2039314

My commission expires: 9-24-17

County of principal place of business: San Francisco

APPROVALS

This map is ap	proved this 151H 182461	_ day of	MAL	, 20
by order No	102761	_·		
By:		Date:		
Mohammed N	II			

APPROVED AS TO FORM

State of California

Dennis J. Herrera, City Attorney

City and County of San Francisco

By: ______
Deputy City Attorney
City and County of San Francisco

BOARD OF SUPERVISOR'S APPROVAL

Director of Public Works and Advisory Agency

On	, 2014, the Board of Supervisor's of the
City and County of	San Francisco approved and passed Motion No.
•	, a copy of which is on file in the Office of the
Board of Supervisor	r's in File No.

GENERAL NOTES

- (1) All distances within this drawing are based on the U.S. survey foot and decimals thereof.
- (2) Record distances = measured distances, unless otherwise noted.
- (3) All city monuments shown hereon must be protected per State Land Surveyors' Act and City and County of San Francisco Standard Specifications Section 107.09. Please call Surveys at (415) 554-5827to report any monuments in danger of destruction or removal.
- (4) Unless otherwise noted, all angles shown are right angles.
- (5) Measured distances between monument lines and right-of-way lines are based on field locations of survey points set by previous surveys and by building possession lines.

OWNERS STATEMENT

We hereby state that we are the owners of and holders of security interest or have some right, title, or interest in and to the real property included within the subdivision shown upon this map; That we are the only persons whose consent is necessary to pass a clear title to said real property; That we hereby consent to making and recording of said map as shown within the distinctive borderline.

In witness whereof, we the undersigned, have caused the statements to be executed.

OWNERS:

The CITY AND COUNTY OF SAN FRANCISCO, CALIFORNIA.

John Updike

Director of Real Estate

City and County of San Francisco, California.

RECORDER'S STATEMENT

Filed for reco	ord this day of		, 2014,
At	minutes past	<i>M.,</i>	
in Book	of Survey Maps, at Pages		
State of Cali	ficial Records of the City of the fity of the formia, at the request of the fire and the fitter and fitter	he City and County o	•
By:		Date:	
County Reco	order unty of San Francisco		

NOTE: THIS MAP SUPERCEDES RECORD OF SURVEY No. 5957

(Recorded in Book DD of Survey Maps , pages 100-110, on January 12, 2011)

THIS MAP DOES NOT CONFER ANY DEVELOPMENTAL RIGHTS TO ANY REAL PROPERTY SHOWN HEREON.

FINAL MAP No. 7639A

Being portions of that certain real property in the City and County of San Francisco as described in Director's Deed (Quitclaim) G890032 recorded January 16, 2001 in the Office of the Assessor-Recorder of the City and County of San Francisco.

City and County of San Francisco



California March 2014

Office of the City and County Surveyor

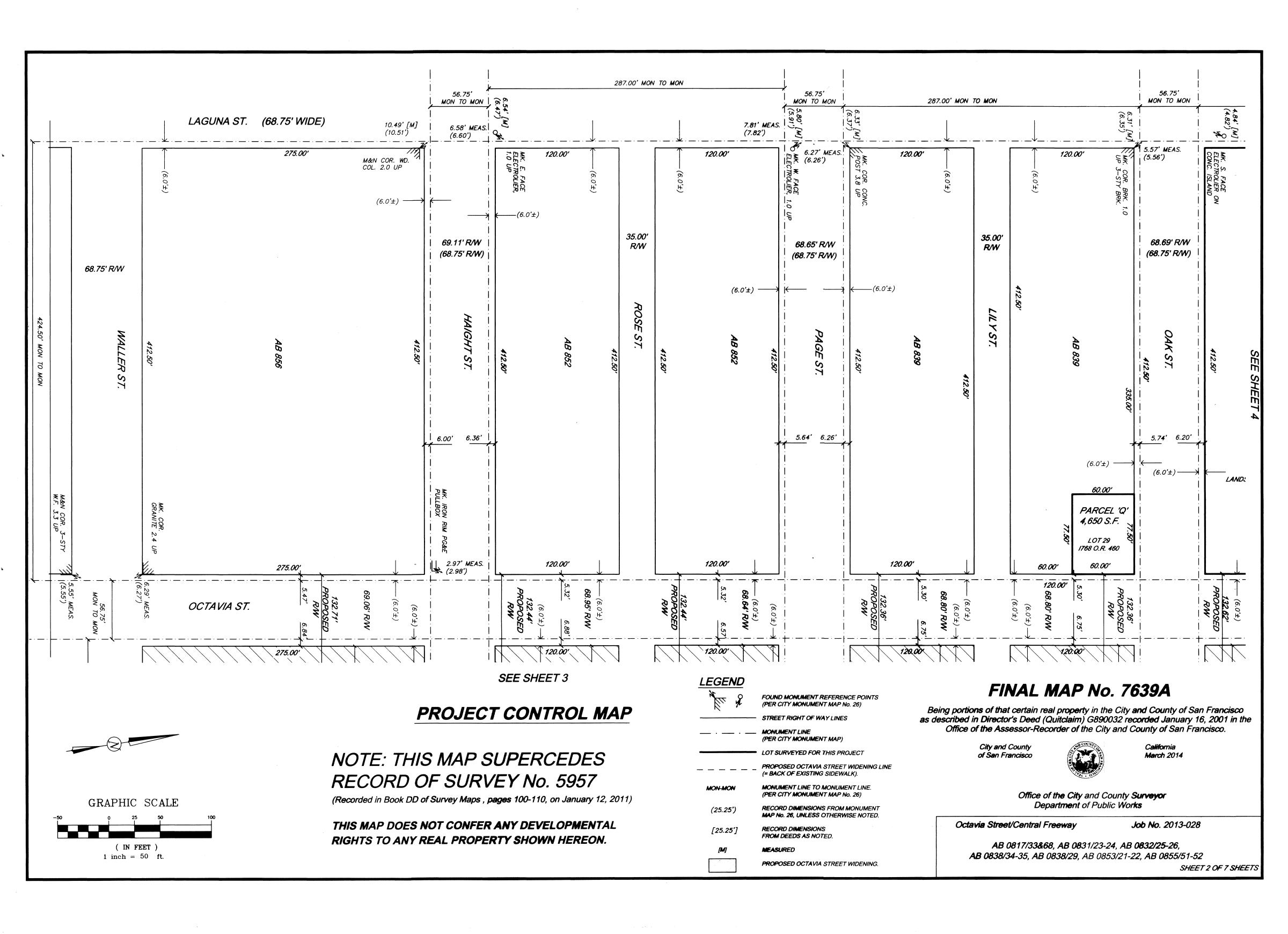
Department of Public Works

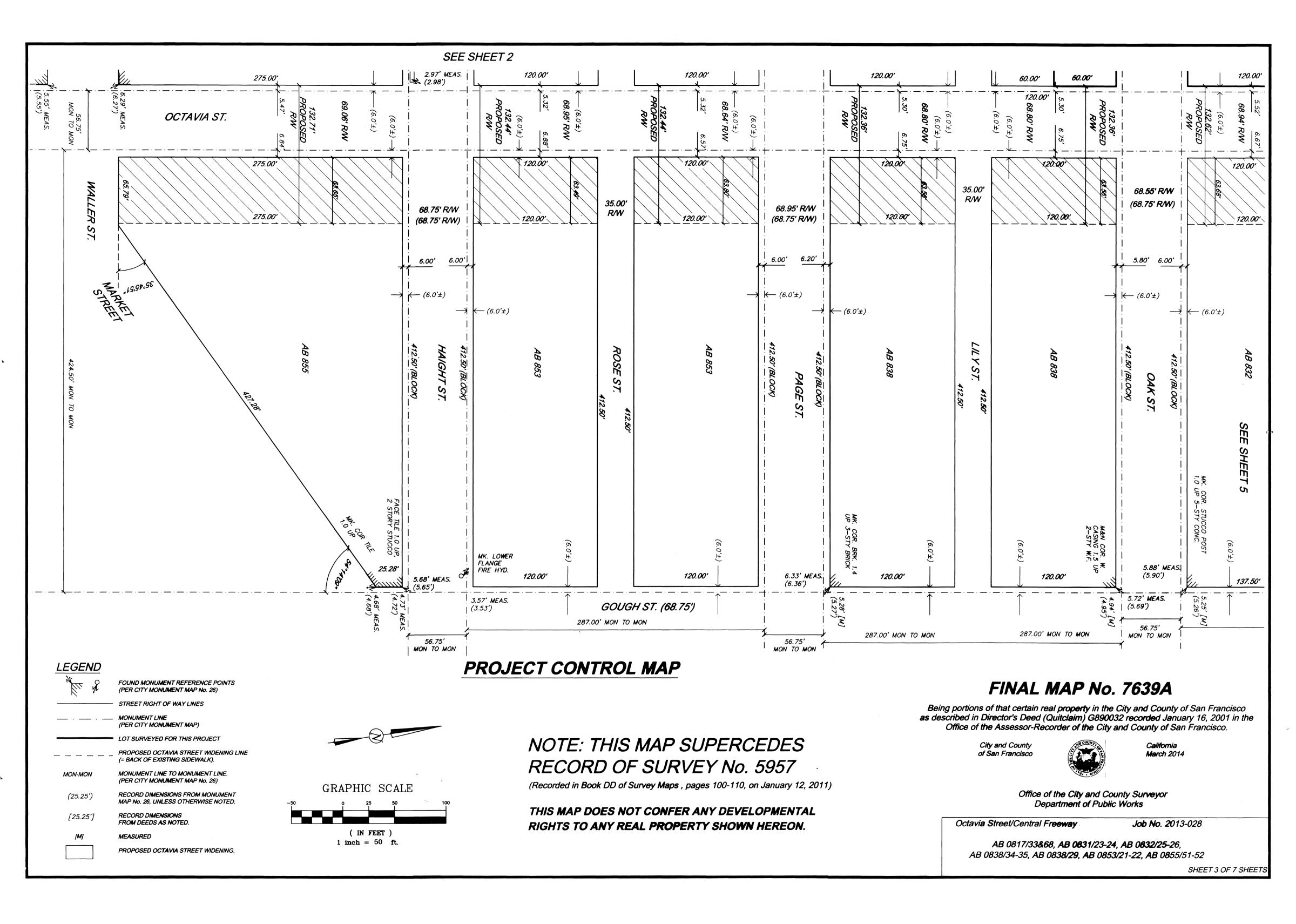
Octavia Street/Central Freeway

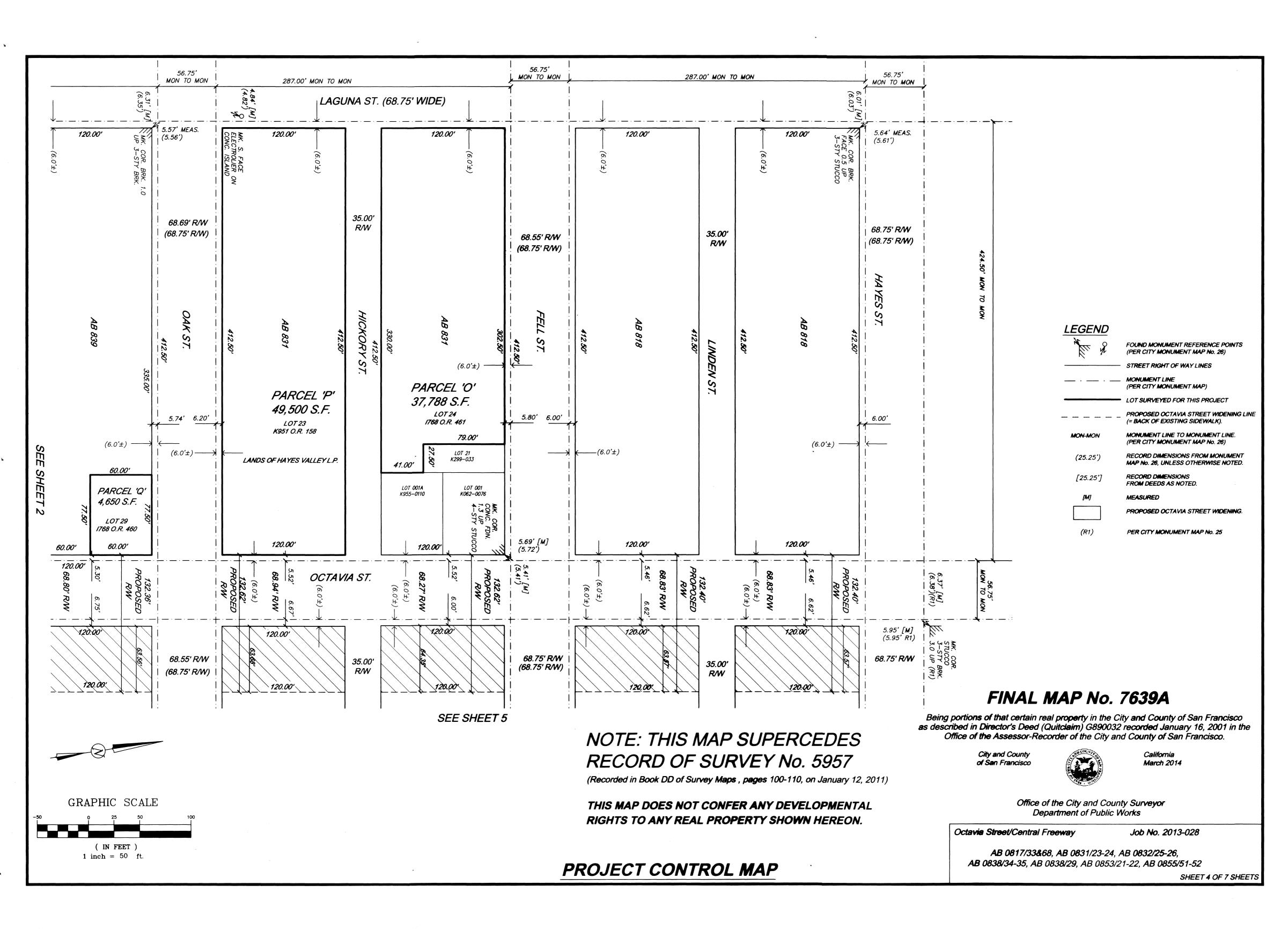
Job No. 2013-028

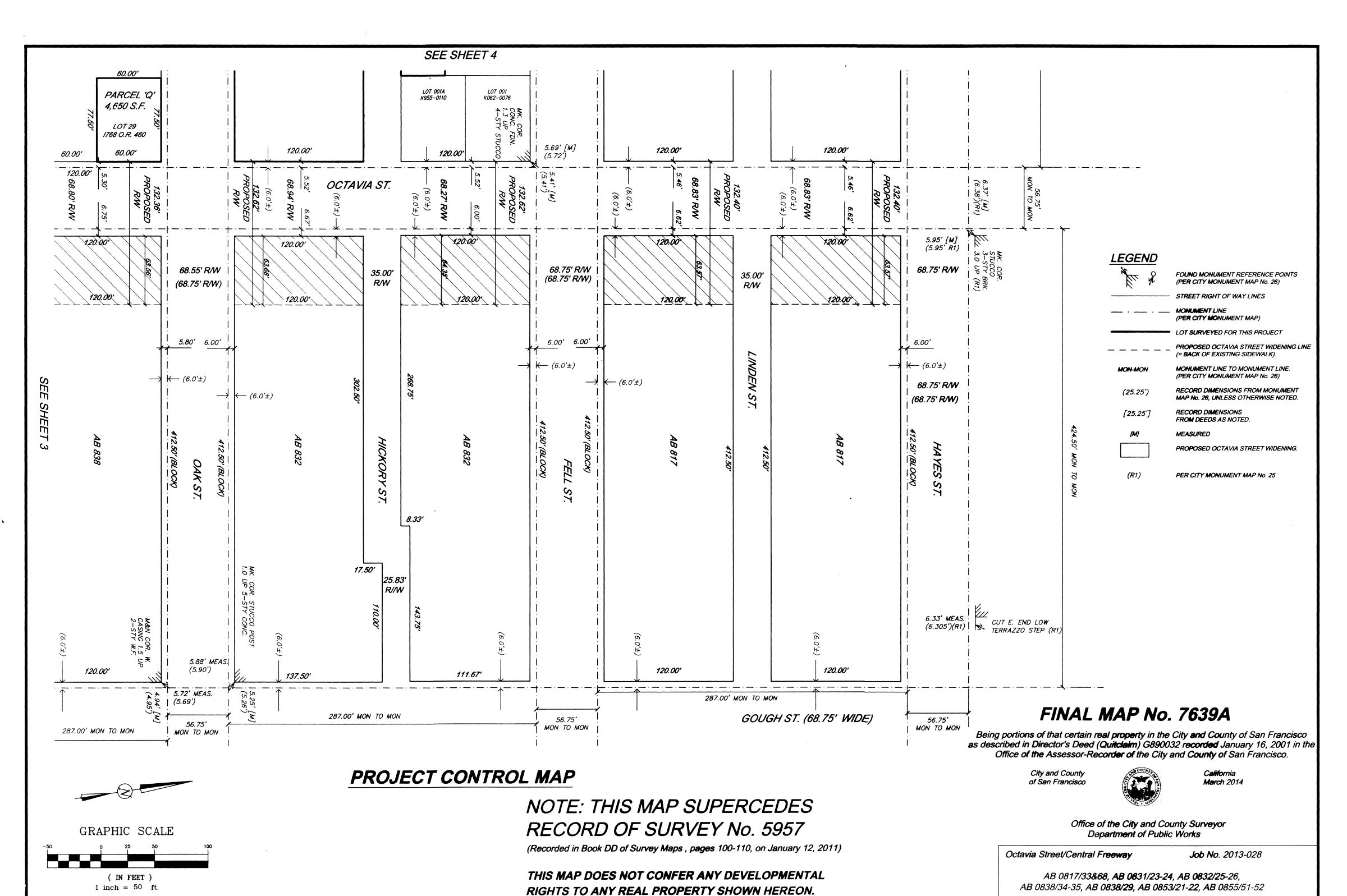
AB 0817/33&68, AB 0831/23-24, AB 0832/25-26, AB 0838/34-35, AB 0838/29, AB 0853/21-22, AB 0855/51-52

SHEET 1 OF 7 SHEETS









SHEET 5 OF 7 SHEETS

