FILE NO. 140844

AMENDED IN BOARD 11/4/2014

ORDINANCE NO.

- 1 [Planning Code Formula Retail and Large-Scale Retail Controls]
- 2

3 Ordinance amending the Planning Code to amend the definition of Formula Retail to 4 include businesses that have <u>1119</u> or more outlets worldwide; expand the applicability 5 of Formula Retail controls to other types of uses; require Conditional Use authorization 6 for Formula Retail establishments in the C-3-G district with facades facing Market Street, between 6th Street and the intersection of Market Street, 12th Street and 7 8 Franklin Street; provide a method for calculating the concentration of formula retail 9 establishments in a certain area; require Planning Department staff to recommend 10 disapproval of new formula retail in the Upper Market Neighborhood Commercial 11 District based on concentration of existing Formula Retail; delete the requirement for 12 Conditional Use authorization when a Formula Retail establishment changes operator 13 but remains the same size and use category; define intensification and abandonment 14 for Formula Retail uses; require Formula Retail uses to comply with performance guidelines; amend the Conditional Use criteria for Large-Scale Retail Uses, and for 15 16 Formula Retail uses of 20,000 gross square feet or greater except for General and 17 Specialty Grocery stores, to require an economic impact study and establish new fees 18 for said study; require 30 days' public notice for conditional use hearings on proposed 19 Formula Retail uses; amend Neighborhood Commercial Districts that required Conditional Use for Financial and Limited Financial Services to principally permit 20 21 Financial and Limited Financial Services except in the Castro Street Neighborhood 22 Commercial District, Upper Market Neighborhood Commercial Transit District, and 24th Street - Noe Valley Neighborhood Commercial District; delete the Conditional Use 23 24 requirement for Walk-Up Facilities that are not set back 3 feet; and correct various 25 Code provisions to ensure accuracy of cross-references; and adopting findings,

1	including environmental findings, Planning Code, Section 302 findings, and findings of
2	consistency with the General Plan, and the eight priority policies of Planning Code,
3	Section 101.1.
4	
5	NOTE: Unchanged Code text and uncodified text are in plain Arial font.
6	Additions to Codes are in <u>single-underline italics Times New Roman font</u> . Deletions to Codes are in <u>strikethrough italics Times New Roman font</u> .
7	Board amendment additions are in <u>double-underlined Arial font</u> . Board amendment deletions are in strikethrough Arial font.
8	Asterisks (* * * *) indicate the omission of unchanged Code subsections or parts of tables.
9	
10	Be it ordained by the People of the City and County of San Francisco:
11	Section 1. Findings.
12	(a) The Planning Department has determined that the actions contemplated in this
13	ordinance comply with the California Environmental Quality Act (California Public Resources
14	Code Sections 21000 et seq.). Said determination is on file with the Clerk of the Board of
15	Supervisors in File No. 140844 and is incorporated herein by reference. The Board of
16	Supervisors hereby affirms this determination.
17	(b) On July 7, 2014, the Planning Commission, in Resolution No. 19193, adopted
18	findings that the actions contemplated in this ordinance are consistent, on balance, with the
19	City's General Plan and eight priority policies of Planning Code Section 101.1. The Board
20	adopts these findings as its own. A copy of said Resolution is on file with the Clerk of the
21	Board of Supervisors in File No. 140844, and is incorporated herein by reference.
22	(c) Pursuant to Planning Code Section 302, this Board finds that this Planning Code
23	Amendment will serve the public necessity, convenience, and welfare for the reasons set forth
24	in Planning Commission Resolution No. 19193 and the Board incorporates such reasons
25	herein by reference.

1	Section 2. The Planning Code is hereby amended by moving Subsection 303(i) to new
2	Section 303.1 and amending those provisions to read as follows, and revising Section 303 to
3	read as follows:
4	Section 303. CONDITIONAL USES.
5	* * * *
6	(i) Formula Retail Uses. See Section 303.1 for Formula Retail uses.
7	(1) Formula Retail Use. A formula retail use is hereby defined as a type of retail sales
8	activity or retail sales establishment which has eleven or more other retail sales establishments located
9	in the United States. In addition to the eleven establishments, the business maintains two or more of the
10	following features: a standardized array of merchandise, a standardized facade, a standardized decor
11	and color scheme, uniform apparel, standardized signage, a trademark or a servicemark.
12	(A) Standardized array of merchandise shall be defined as 50% or more of in-
13	stock merchandise from a single distributor bearing uniform markings.
14	(B) Trademark shall be defined as a word, phrase, symbol or design, or a
15	combination of words, phrases, symbols or designs that identifies and distinguishes the source of the
16	goods from one party from those of others.
17	(C) Servicemark shall be defined as word, phrase, symbol or design, or a
18	combination of words, phrases, symbols or designs that identifies and distinguishes the source of a
19	service from one party from those of others.
20	(D) Decor shall be defined as the style of interior furnishings, which may
21	include but is not limited to, style of furniture, wall coverings or permanent fixtures.
22	(E) Color Scheme shall be defined as selection of colors used throughout, such
23	as on the furnishings, permanent fixtures, and wall coverings, or as used on the facade.
24	(F) Facade shall be defined as the face or front of a building, including
25	awnings, looking onto a street or an open space.

1	(G) Uniform Apparel shall be defined as standardized items of clothing
2	including but not limited to standardized aprons, pants, shirts, smocks or dresses, hat, and pins (other
3	than name tags) as well as standardized colors of clothing.
4	(H) Signage shall be defined as business sign pursuant to Section 602.3 of the
5	Planning Code.
6	(2) "Retail Sales Activity or Retail Sales Establishment." For the purposes of
7	subsection (i), a retail sales activity or retail sales establishment shall include the following uses, as
8	defined in Article 7 and Article 8 of this Code: "Bar," "Drive-up Facility," "Eating and Drinking Use,"
9	"Liquor Store," "Sales and Service, Other Retail," "Restaurant," "Limited-Restaurant," "Take-Out
10	Food," "Sales and Service, Retail," "Service, Financial," "Movie Theater," and "Amusement and Game
11	Arcade."
12	(3) Conditional Use Criteria. With regard to a conditional use authorization
13	application for a formula retail use, the Planning Commission shall consider, in addition to the criteria
14	set forth in Subsection (c) above:
15	(A) The existing concentrations of formula retail uses within the district.
16	(B) The availability of other similar retail uses within the district.
17	(C) The compatibility of the proposed formula retail use with the existing
18	architectural and aesthetic character of the district.
19	(D) The existing retail vacancy rates within the district.
20	(E) The existing mix of Citywide-serving retail uses and neighborhood -
21	serving retail uses within the district.
22	(4) Conditional Use Authorization Required. A Conditional Use Authorization shall be
23	required for a Formula Retail use in the following zoning districts unless explicitly exempted:
24	(A) All Neighborhood Commercial Districts in Article 7;
25	(B) All Mixed Use-General Districts in Section 840;

1	(C) All Urban Mixed Use Districts in Section 843;
2	(D) All Residential-Commercial Districts as defined in Section 206.3;
3	(E) Japantown Special Use District as defined in Section 249.31;
4	(F) Chinatown Community Business District as defined in Section 810.1;
5	(G) Chinatown Residential/Neighborhood Commercial District as defined in 812.1;
6	(H) Western SoMa Planning Area Special Use District as defined in 823;
7	(I) Residential Transit-Oriented Districts as defined in 206.4 and 206.5;
8	(J) Limited Conforming Use/Non-Conforming Use in RH-RM-RTO and RED
9	<del>Districts.</del>
10	(K) Third Street Formula Retail Restricted Use District, as defined in Section 786.
11	(5) Formula Retail Uses Not Permitted. Formula Retail Uses are not permitted in the
12	following zoning districts:
13	(A) Hayes-Gough Neighborhood Commercial Transit District;
14	(B) North Beach Neighborhood Commercial District;
15	(C) Chinatown Visitor Retail District;
16	(D) Upper Fillmore District does not permit Formula Retail uses that are also
17	Restaurant or Limited-Restaurant uses as defined in Section 790.90 and 790.91;
18	(E) Broadway Neighborhood Commercial District does not permit Formula Retail
19	uses that are also Restaurant or Limited-Restaurant uses as defined in Section 790.90 and 790.91;
20	(F) Mission Street Formula Retail Restaurant Subdistrict does not permit Formula
21	Retail uses that are also Restaurant or Limited-Restaurant uses as defined in Section 790.90 and
22	<del>790.91;</del>
23	(G) Geary Boulevard Formula Retail Pet Supply Store and Formula Retail Eating
24	and Drinking Subdistrict does not permit Formula Retail uses that are also either a Retail Pet Supply
25	Store or an Eating and Drinking use as set forth in Section 781.4;

1	(H) Taraval Street Restaurant Subdistrict does not permit Formula Retail uses that
2	are also Restaurant or Limited-Restaurant uses as defined in Section 790.90 and 790.91;
3	(6) Neighborhood Commercial Notification and Design Review. Any building permit
4	application for a "formula retail use" as defined in this section and located within a Neighborhood
5	Commercial District in Article 7 shall be subject to the Neighborhood Commercial Notification and
6	Design Review Procedures of Section 312 of this Code.
7	(7) Change in Use. A change from one formula retail use to another requires a new
8	Conditional Use Authorization, whether or not a Conditional Use Authorization would otherwise be
9	required by the particular change in use in question. This Conditional Use Authorization requirement
10	also applies to changes from Formula Retail operator to another within the same use category. A new
11	Conditional Use Authorization shall not apply to a change in a formula use retailer that meets the
12	following criteria:
13	(A) the formula use operation remains the same in terms of its size, function and
14	general merchandise offering as determined by the Zoning Administrator, and
15	(B) the change in the formula retail use operator is the result of the business being
16	purchased by another formula retail operator who will retain all components of the existing retailer,
17	including but not limited to the signage for the premises, the name of the premises and the general
18	merchandise offered on the premises.
19	The new operator shall comply with all conditions of approval previously imposed on the
20	existing operator, including but not limited to signage programs and hours of operation; and shall
21	conduct the operation generally in the same manner and offer essentially the same services and/or type
22	of merchandise; or seek and be granted a new Conditional Use Authorization.
23	(8) Determination of Formula Retail Use. In those areas in which "formula retail uses
24	are prohibited, any building permit application determined by the City to be for a "formula retail use"
25	that does not identify the use as a "formula retail use" is incomplete and cannot be processed until the

1 omission is corrected. Any building permit approved that is determined by the City to have been, at the 2 time of application, for a "formula retail use" that did not identify the use as a "formula retail use" is 3 subject to revocation at any time. If the City determines that a building permit application or building permit subject to this Section of the Code is for a "formula retail use", the building permit application 4 5 or holder bears the burden of proving to the City that the proposed or existing use is not a "formula 6 retail use". 7 (ii) Large-Scale Retail Uses. With respect to applications for the establishment of 8 large-scale retail uses under Section 121.6, except for General or Specialty Grocery stores as defined in Articles 2, 7 and 8, in addition to the criteria set forth in Subsections (c) and (d) 9 above, the Commission shall consider the following: 10 (1) The extent to which the retail use's parking is planned in a manner that 11 12 creates or maintains active street frontage patterns; 13 (2) The extent to which the retail use is a component of a mixed-use project or 14 is designed in a manner that encourages mixed-use building opportunities; 15 (3) The shift in traffic patterns that may result from drawing traffic to the 16 location of the proposed use; and 17 (4) The impact that the employees at the proposed use will have on the 18 demand in the City for housing, public transit childcare, and other social services.; and 19 (5) An economic impact study. The Planning Department shall prepare an economic 20 impact study using qualified <u>eCity staff or shall select a consultant from a pool of pre-qualified</u> 21 consultants to prepare the economic impact study required by this <u>S</u>subsection. The analysis, in the 22 form of a study, shall be considered by the Planning Commission in its review of the application. The 23 applicant shall bear the cost of paying the consultant for his or her work preparing the economic impact study, and any necessary documents prepared as part of that study. The applicant shall also 24 25 pay an administrative fee to compensate Planning Department and City staff for its time reviewing the

1 study, as set forth in Section 359 of this Code. The study shall evaluate the potential economic impact 2 of the applicant's proposed project, including: 3 (A) Employment Analysis. The report shall include the following employment 4 information: a projection of both construction-related and permanent employment generated by the proposed project,: an analysis of whether the proposed project will result in a net increase or 5 6 decrease in permanent employment in the impact area; and a discussion of whether the employer 7 of the proposed project will pay a living wage, inclusive of non-salary benefits expected to be provided, 8 relative to San Francisco's cost of living. 9 (B) Fiscal Impact. The report shall itemize public revenue created by the proposed project and public services needed because of the proposed project, relative to net fiscal 10 impacts to the General Fund. The impacts to the City's public facilities and infrastructure shallshould 11 12 be estimated using the  $\underline{C}$  ity's current assumptions in existing nexus studies (including area plan, 13 transit, open space in-lieu fee and other impact fees), and should account for any contributions the 14 proposed project would make through such impact fee payments. 15 (*C*) Leakage Analysis Study. This portion of the report shall be twofold: both quantitative and qualitative. The quantitative portion shall provide an analysis of whether the 16 17 proposed project will result in a net increase or decrease in the capture of spending by area residents 18 on items that would otherwise be purchased outside the area. The area to be studied for potential 19 economic impacts of the proposed project shall be determined by the City in consultation with the 20 expert conducting the study as different sizes of study areas would be pertinent depending on a 21 multitude of factors, including but not limited to, size and type of the proposed store. This quantitative 22 leakage analysis should be paired with a qualitative assessment of whether the proposed use would 23 complement existing merchandise selection in the area by adding greater variety of merchandise, bolstering the strength of an existing retail cluster, or matching evolving consumer preferences. 24 25

1

<u>\* \* \* \*</u>

•	
2	<u>(j</u> k)_Movie Theater Uses.
3	(1) With respect to a change in use or demolition of a movie theater use as set
4	forth in Sections 221.1, 703.2(b)(1)(B)(ii), 803.2(b)(1)(B)(iii) or 803.3(b)(1)(B)(ii), in addition to
5	the criteria set forth in Subsections (c) and (d) above, the Commission shall make the
6	following findings:
7	(A) Preservation of a movie theater use is no longer economically viable
8	and cannot effect a reasonable economic return to the property owner;
9	(i) For purposes of defining "reasonable economic return," the
10	Planning Commission shall be guided by the criteria for "fair return on investment" as set forth
11	in Section 228.4(a).
12	(B) The change in use or demolition of the movie theater use will not
13	undermine the economic diversity and vitality of the surrounding Neighborhood Commercial
14	District; and
15	(C) The resulting project will preserve the architectural integrity of
16	important historic features of the movie theater use affected.
17	( <u>k</u> l) Relocation of Existing General Advertising Signs pursuant to a General
18	Advertising Sign Company Relocation Agreement.
19	(1) Before the Planning Commission may consider an application for a
20	conditional use to relocate an existing lawfully permitted general advertising sign as
21	authorized by Section 611 of this Code, the applicant sign company must have:
22	(A) Obtained a current Relocation Agreement approved by the Board of
23	Supervisors under Section 2.21 of the San Francisco Administrative Code that covers the sign
24	or signs proposed to be relocated; and
25	

(B) Submitted to the Department a current sign inventory, site map, and
 the other information required under Section 604.2 of this Code; and

- 3 (C) Obtained the written consent to the relocation of the sign from the
  4 owner of the property upon which the existing sign structure is erected.
- 5 (D) Obtained a permit to demolish the sign structure at the existing6 location.

(2) The Department, in its discretion, may review in a single conditional use
application all signs proposed for relocation by a general advertising company or may require
that one or more of the signs proposed for relocation be considered in a separate application
or applications. Prior to the Commission's public hearing on the application, the Department
shall have verified the completeness and accuracy of the general advertising sign company's
sign inventory.

13 (3) Only one sign may be erected in a new location, which shall be the same 14 square footage or less than the existing sign proposed to be relocated. In no event may the 15 square footage of several existing signs be aggregated in order to erect a new sign with 16 greater square footage; provided however the square footage of one or more existing signs 17 may be disaggregated in order to erect multiple smaller signs with lesser total square footage. 18 (4) In addition to applicable criteria set forth in subsection (c) above, the Planning Commission shall consider the size and visibility of the signs proposed to be located 19 20 as well as the following factors in determining whether to approve or disapprove a proposed 21 relocation:

- (A) The factors set forth in this subsection (A) shall weigh in favor of the
  Commission's approval of the proposed relocation site:
- 24
- 25

1 (i) The sign or signs proposed for relocation are lawfully existing 2 but are not in conformity with the sign regulations that existed prior to the adoption of 3 Proposition G on March 5, 2002. (ii) The sign or signs proposed for relocation are on a City list, if 4 5 any, of priorities for sign removal or signs preferred for relocation. 6 (iii) The sign or signs proposed for relocation are within, adjacent 7 to, or visible from property under the jurisdiction of the San Francisco Port Commission, the 8 San Francisco Unified School District, or the San Francisco Recreation and Park Commission. 9 (iv) The sign or signs proposed for relocation are within, adjacent 10 to, or visible from an Historic District or conservation district designated in Article 10 or Article 11 12 11 of the Planning Code. 13 (v) The sign or signs proposed for relocation are within, adjacent to, or visible from a zoning district where general advertising signs are prohibited. 14 15 (vi) The sign or signs proposed for relocation are within, adjacent to, or visible from a designated view corridor. 16 17 (B) The factors set forth in this Subsection (B) shall weigh against the 18 Commission's approval of the proposed relocation: 19 (i) The sign or signs proposed for relocation are or will be 20 obstructed, partially obstructed, or removed from public view by another structure or by 21 landscaping. (ii) The proposed relocation site is adjacent to or visible from 22 23 property under the jurisdiction of the San Francisco Port Commission, the San Francisco 24 Unified School District, or the San Francisco Recreation and Park Commission. 25

1	(iii) The proposed relocation site is adjacent to or visible from an
2	Historic District or conservation district designated in Article 10 or Article 11 of the Planning
3	Code.
4	(iv) The proposed relocation site is within, adjacent to, or visible
5	from a zoning district where general advertising signs are prohibited.
6	(v) The proposed relocation site is within, adjacent to, or visible
7	from a designated view corridor.
8	(vi) There is significant neighborhood opposition to the proposed
9	relocation site.
10	(5) In no event may the Commission approve a relocation where:
11	(A) The sign or signs proposed for relocation have been erected, placed,
12	replaced, reconstructed, or relocated on the property, or intensified in illumination or other
13	aspect, or expanded in area or in any dimension in violation of Article 6 of this Code or without
14	a permit having been duly issued; or
15	(B) The proposed relocation site is not a lawful location under Planning
16	Code Section 611(c)(2); or
17	(C) The sign in its new location would exceed the size, height or
18	dimensions, or increase the illumination or other intensity of the sign at its former location; or
19	(D) The sign in its new location would not comply with the Code
20	requirements for that location as set forth in Article 6 of this Code; or
21	(E) The sign has been removed from its former location; or
22	(F) The owner of the property upon which the existing sign structure is
23	erected has not consented in writing to the relocation of the sign.
24	
25	

1 (6) The Planning Commission may adopt additional criteria for relocation of 2 general advertising signs that do not conflict with this Section 303(I) or Section 611 of this 3 Code. (Im) General Grocery Store Uses. 4 (1) With respect to a change in use or demolition of general grocery store use 5 6 as set forth in Sections 218.2, 703.2(b)(1)(B)(iii), 803.2(b)(1)(B)(iv) or 803.3 (b)(1)(B)(iii) which 7 use exceeds 5,000 gross square feet, in addition to the criteria set forth in Subsections (c) and 8 (d) above, the Commission shall make the following findings: 9 (A) Preservation of a general grocery store use is no longer economically viable and cannot effect a reasonable economic return to the property owner. The 10 Commission may disregard the above finding if it finds that the change in use or replacement 11 12 structure in the case of demolition will contain a general grocery store that is of a sufficient 13 size to serve the shopping needs of nearby residents and offers comparable services to the 14 former general grocery store. 15 (i) For purposes of defining "reasonable economic return," the Planning Commission shall be guided by the criteria for "fair return on investment" as set forth 16 in Section 228.4(a). 17 18 (B) The change in use or demolition of the general grocery store use will 19 not undermine the economic diversity and vitality of the surrounding neighborhood. 20 (<u>m</u>n) Tobacco Paraphernalia Establishments. 21 (1) With respect to a Tobacco Paraphernalia Establishment, as defined in Section 227(v) of this Code, in addition to the criteria set forth in Subsections (c) and (d) 22 23 above, the Commission shall make the following findings: (A) The concentration of such establishments in the particular zoning 24 district for which they are proposed does not appear to contribute directly to peace, health, 25

safety, and general welfare problems, including drug use, drug sales, drug trafficking, other
crimes associated with drug use, loitering, and littering, as well as traffic circulation, parking,
and noise problems on the district's public streets and lots;

4 (B) The concentration of such establishments in the particular zoning
5 district for which they are proposed does not appear to adversely impact the health, safety,
6 and welfare of residents of nearby areas, including fear for the safety of children, elderly and

7 disabled residents, and visitors to San Francisco; and

- 8 (C) The proposed establishment is compatible with the existing character9 of the particular district for which it is proposed.
- 10

### (<u>n</u>e) Massage Establishments.

(1) With respect to Massage Establishments that are subject to Conditional Use
 authorization, as defined in Sections 218.1, 790.60, and 890.60 of this Code, in addition to the
 criteria set forth in Subsection (c) above, the Commission shall make the following findings:

(A) Whether the applicant has obtained, and maintains in good standing,
a permit for a Massage Establishment from the Department of Public Health pursuant to
Section 1908 of the San Francisco Health Code;

(B) Whether the use's facade is transparent and open to the public.
 Permanent transparency and openness are preferable. Elements that lend openness and

19 transparency to a facade include:

(i) active street frontage of at least 25' in length where 75% of that
 length is devoted to entrances to commercially used space or windows at the pedestrian eye level;

- 23 (ii) windows that use clear, untinted glass, except for decorative or
  24 architectural accent;
- 25

(iii) any decorative railings or decorative grille work, other than
 wire mesh, which is placed in front of or behind such windows, should be at least 75 percent
 open to perpendicular view and no more than six feet in height above grade;

4 (C) Whether the use includes pedestrian-oriented lighting. Well lit
5 establishments where lighting is installed and maintained along all public rights-of-way
6 adjacent to the building with the massage use during the post-sunset hours of the massage
7 use are encouraged:

8 (D) Whether the use is reasonably oriented to facilitate public access. 9 Barriers that make entrance to the use more difficult than to an average service-provider in 10 the area are to be strongly discouraged. These include (but are not limited to) foyers equipped 11 with double doors that can be opened only from the inside and security cameras.

12

## (op) Eating and Drinking Uses.

(1) Conditional Use Criteria. With regard to a conditional use authorization
 application for a Restaurant, Limited-Restaurant and Bar uses in Neighborhood Commercial
 Districts or Mixed Use Districts, the Planning Commission shall consider, in addition to the
 criteria set forth in Subsection (c) above:

(A) The, the existing concentration of eating and drinking uses in the
 area. Such concentration should not exceed 25% of the total commercial frontage as
 measured in linear feet within the immediate area of the subject site. For the purposes of this
 Section of the Code, the immediate area shall be defined as all properties located within 300'
 of the subject property and also located within the same zoning district.

22

# 23 <u>SEC. 303.1. FORMULA RETAIL USES.</u>

- 24 (a) **Findings**.
- 25

1	(1) San Francisco is a city of diverse and distinct neighborhoods identified in large part
2	by the character of their commercial areas.
3	(2) One of the eight Priority Policies of the City's General Plan resolves that "existing
4	neighborhood-serving retail uses be preserved and enhanced and future opportunities for resident
5	employment in and ownership of such businesses enhanced."
6	(3) Retail uses are the land uses most critical to the success of the City's commercial
7	<u>districts.</u>
8	(4) Formula Retail businesses are increasing in number in San Francisco, as they are
9	in cities and towns across the country.
10	(5) San Francisco is one of a very few major urban centers in the State in which
11	housing, shops, work places, schools, parks and civic facilities intimately co-exist to create strong
12	identifiable neighborhoods. The neighborhood streets invite walking and bicycling and the City's mix of
13	architecture contributes to a strong sense of neighborhood community within the larger City
14	<u>community.</u>
15	(6) Notwithstanding the marketability of a retailer's goods or services or the visual
16	attractiveness of the storefront, the standardized architecture, color schemes, decor and signage of
17	many Formula Retail businesses can detract from the distinctive character and aesthetics of certain
18	Neighborhood Commercial Districts.
19	(7) The increase of Formula Retail businesses in the City's neighborhood commercial
20	areas, if not monitored and regulated, will hamper the City's goal of a diverse retail base with distinct
21	neighborhood retailing personalities comprised of a mix of businesses. Specifically, the unregulated
22	and unmonitored establishment of additional Formula Retail uses may unduly limit or eliminate
23	business establishment opportunities for smaller or medium-sized businesses, many of which tend to be
24	non-traditional or unique, and unduly skew the mix of businesses towards formula retailers in lieu of
25	

- 1 <u>unique or start-up retailers, thereby decreasing the diversity of merchandise available to residents and</u>
- 2 <u>visitors and the diversity of purveyors of merchandise.</u>
- 3 (8) If, in the future, neighborhoods determine that the needs of their Neighborhood
- 4 <u>Commercial Districts are better served by eliminating the notice requirements for proposed Formula</u>
- 5 <u>Retail uses, by converting Formula Retail uses into conditional uses in their district, or by prohibiting</u>
- 6 *Formula Retail uses in their district, they can propose legislation to do so.*
- 7 (9) Neighborhood Commercial Districts are intended to preserve the unique qualities of
- 8 *a district while also serving the daily needs of residents living in the immediate neighborhood; however*
- 9 <u>community members have reported loss of daily needs uses due to inundation of formula retailers that</u>
- 10 *target larger citywide or regional audiences. The City strives to ensure that goods and services that*
- 11 *residents require for daily living are available within walking distance and at an affordable price.*
- 12 *Establishments that serve daily needs and formula retail establishments are neither mutually exclusive*
- 13 *nor completely overlapping.*
- 14 (10) The San Francisco retail brokers' study of 28 <u>PN</u>eighborhood <u>Commercial</u>
- 15 <u>dDistricts conducted in 2014 found that the healthiest and most viable retail environments offer a mix</u>
- 16 of retailers who vary in size and offerings; including a mix of conventional and cutting edge retailers as
- 17 *well as established players and newcomers.*
- 18 (11) Formula retailers are establishments with multiple locations and standardized
- 19 *features or a recognizable appearance. Recognition is dependent upon the repetition of the same*
- 20 *characteristics of one store in multiple locations. The sameness of Formula Retail outlets, while*
- 21 providing clear branding for consumers, counters the general direction of certain land use controls and
- 22 General Plan Policies which value unique community character and therefore need controls, in certain
- 23 *areas, to maintain neighborhood individuality.*
- 24 (12) The homogenizing effect of Formula Retail, based on its reliance on standardized
- 25 <u>branding, is greater if the size of the Formula Retail use, in number of locations or size of use or</u>

1	branded elements, is larger. The increased level of homogeneity distracts from San Francisco's unique
2	neighborhoods, which thrive on a high level of surprise and interest maintained by a balanced mix of
3	uses and services, both independent and standardized.
4	(13) Due to the distinct impact that Formula Retail uses have on a neighborhood, these
5	uses are the evaluated for concentration as well as compatibility within a neighborhood. As
6	neighborhoods naturally evolve over time, changes and intensifications of Formula Retail uses should
7	also be re-evaluated for concentration and compatibility within a neighborhood.
8	(14) According to an average of ten studies done by the firm Civic Economics and
9	published by the American Independent Business Alliance in October of 2012, spending by independent
10	retailers generated 3.7 times more direct local spending than that of Formula Retail chains.
11	(15) Money earned by independent businesses is more likely to circulate within the
12	local neighborhood and City economy than the money earned by Formula Retail businesses which
13	often have corporate offices and vendors located outside of San Francisco.
14	(16) According to a 2014 <u>Ss</u> tudy by the San Francisco Office of Economic Analysis
15	(OEA) report "Expanding Formula Retail Controls: Economic Impact Report" the uniqueness of San
16	Francisco's neighborhoods is based on a combination of unique visual characteristics and a sense of
17	community fostered by small merchants and resident relationships. A Formula Retail establishment is
18	determined by its recognizable look which is repeated at every location, therefore, detracting from the
19	unique community character.
20	(17) The OEA Report found that in general, chain stores charge lower prices and
21	provide affordable goods, but may spend less within the local economy, and can be unpopular with
22	some residents because they can be seen to diminish the character of the neighborhood. At the same
23	time, this OEA Report found that excessively limiting chain stores can reduce commercial rents and
24	raise vacancy rates.

25

1	(18) Through a 2014 study commissioned by the Planning Department, titled "San
2	Francisco Formula Retail Economic Analysis," staff and consultants conducted one-on-one interviews
3	and worked with small groups including independent retailers, small business owners, merchants
4	associations, formula retailers, commercial brokers, neighborhood representatives and other
5	stakeholders. The Study found that landlords often perceive a benefit in renting to large established
6	<u>chains, which landlords believe typically have better credit and can sign longer leases than local,</u>
7	independent retailers, lowering the risk that the tenant will be unable to pay its rent. The existing land
8	use controls for Formula Retail may create a disincentive for formula retailers to locate where the
9	formula retail controls apply.
10	(b) <b>Definition.</b> A Formula Retail use is hereby defined as a type of retail sales or service
11	<u>activity or retail sales or service establishment that has nineteeneleven or more other retail sales</u>
12	establishments in operation, or with local land use or permit entitlements already approved, located
13	anywhere in the world. In addition to the nineteen <u>eleven</u> establishments either in operation or with
14	local land use or permit entitlements approved for operation, the business maintains two or more of the
15	following features: a standardized array of merchandise, a standardized facade, a standardized decor
16	and color scheme, uniform apparel, standardized signage, a trademark or a servicemark.
17	(1) Standardized array of merchandise shall be defined as 50% or more of in-stock
18	merchandise from a single distributor bearing uniform markings.
19	(2) Trademark shall be defined as a word, phrase, symbol or design, or a combination
20	of words, phrases, symbols or designs that identifies and distinguishes the source of the goods from one
21	party from those of others.
22	(3) Servicemark shall be defined as word, phrase, symbol or design, or a combination
23	of words, phrases, symbols or designs that identifies and distinguishes the source of a service from one
24	party from those of others.
<u> </u>	

25

1	(4) Decor shall be defined as the style of interior furnishings, which may include but is
2	not limited to, style of furniture, wall coverings or permanent fixtures.
3	(5) Color Scheme shall be defined as selection of colors used throughout, such as on the
4	furnishings, permanent fixtures, and wall coverings, or as used on the facade.
5	(6) Facade shall be defined as the face or front of a building, including awnings,
6	looking onto a street or an open space.
7	(7) Uniform Apparel shall be defined as standardized items of clothing including but
8	not limited to standardized aprons, pants, shirts, smocks or dresses, hat <u>s</u> , and pins (other than name
9	tags) as well as standardized colors of clothing.
10	(8) Signage shall be defined as business sign pursuant to Section 602.3 of the Planning
11	<u>Code.</u>
12	(c) ''Retail Sales or Service Activity or Retail Sales or Service Establishment.'' For the
13	purposes of this Section 303.1, a retail sales or service activity or retail sales or service establishment
14	shall include the following uses whether functioning as a principal or accessory use, as defined in
15	Articles 1, 2, 7, and 8 of this Code:
16	(1) Bar;
17	(2) Drive-up Facility;
18	(3) Eating and Drinking Use;
19	(4) Liquor Store;
20	(5) Sales and Service, Other Retail;
21	(6) Restaurant;
22	(7) Limited-Restaurant;
23	(8) Take-Out Food;
24	(9) Sales and Service, Retail;
25	(10) Service, Financial;

1	(11) Movie Theater;
2	(12) Amusement and Game Arcade;
3	(13) Service, Limited Financial, except single automated teller machines at the street
4	front that meet the Commission's adopted Performance-Based Design Guidelines and automated teller
5	machines located within another use that are not visible from the street;
6	(14) Service, Business or Professional;
7	(1 <u>4</u> 5) Service, Fringe Financial;-
8	(1 <u>5</u> 6) Tobacco Paraphernalia Establishment;
9	(167) Massage Establishment; and
10	(1 <u>7</u> 8) Service, Personal.
11	(d) Conditional Use Criteria. With regard to a conditional use authorization application for a
12	Formula Retail use, the Planning Commission shall consider, in addition to the criteria set forth in
13	Section 303, the criteria below and the Performance-Based Design Guidelines adopted by the Planning
14	Commission to implement the criteria below.
15	(1) The existing concentrations of Formula Retail uses within the district and within the
16	vicinity of the proposed project. To determine the existing concentration, the Planning
17	Commission shall consider the percentage of the total linear street frontage within a 300-foot
18	radius or a quarter of a mile radius, at the Planning Department's discretion, from the subject
19	property that is occupied by Formula Retail and non-Formula Retail businesses. The
20	Department's review shall include all parcels that are wholly or partially located within the 300-
21	foot radius or quarter-mile radius. If the subject property is a corner parcel, the 300-foot
22	radius or quarter mile radius shall include all corner parcels at the subject intersection. For
23	each property, the Planning Department shall divide the total linear frontage of the lot facing a
24	public-right of way by the number of storefronts, and then calculate the percentage of the total
25	

1	linear frontage for Formula Retail and non-Formula Retail. Half percentage points shall be
2	rounded up.
3	For the Upper Market Street Neighborhood Commercial District only, if the application
4	would bring the formula retail concentration within a 300-foot radius to a concentration of 20%
5	or above, Planning Department staff shall recommend disapproval of the application to the
6	Planning Commission. If the application would not bring the formula retail concentration
7	within the 300-foot radius to a concentration of 20% or above, Planning Department staff shall
8	assess the application according to all the other criteria listed in this Subsection 303.1(d), and
9	recommend approval or disapproval to the Planning Commission, according to its discretion
10	and professional judgment. In either case, the Planning Commission may approve or reject
11	the application, considering all the criteria listed in this Subsection 303.1(d).
12	(2) The availability of other similar retail uses within the district and within the vicinity
13	of the proposed project.
14	(3) The compatibility of the proposed Formula Retail use with the existing architectural
15	and aesthetic character of the district.
16	(4) The existing retail vacancy rates within the district and within the vicinity of the
17	proposed project.
18	(5) The existing mix of Citywide-serving retail uses and daily needs-serving retail uses
19	within the district and within the vicinity of the proposed project.
20	(6) Additional relevant data and analysis set forth in the Performance-Based Design
21	Guidelines adopted by the Planning Commission.
22	(7) For Formula Retail uses of 20,000 gross square feet or more, except for
23	General or Specialty Grocery stores as defined in Articles 2, 7 and 8 of this Code, If required
24	by Section 303(ji) for Large Retail Uses, preparation the contents of an economic impact study
25	prepared pursuant to Section 303(i) of this Code.

1	(8) Notwithstanding anything to the contrary contained in Planning Code Article 6
2	limiting the Planning Department's and Planning Commission's discretion to review signs, the
3	Planning Department and Planning Commission may review and exercise discretion to require
4	changes in the time, place and manner of the proposed signage for the proposed Formula Retail use,
5	applying the Performance-Based Design Guidelines.
6	(e) Conditional Use Authorization Required. A Conditional Use Authorization shall be
7	required for a Formula Retail use in the following zoning districts unless explicitly exempted:
8	(1) All Neighborhood Commercial Districts in Article 7;
9	(2) All Mixed Use-General Districts in Section 840;
10	(3) All Urban Mixed Use Districts in Section 843;
11	(4) All Residential-Commercial Districts as defined in Section 206.3;
12	(5) Japantown Special Use District as defined in Section 249.31;
13	(6) Chinatown Community Business District as defined in Section 810.1;
14	(7) Chinatown Residential/Neighborhood Commercial District as defined in 812.1;
15	(8) Western SoMa Planning Area Special Use District as defined in 823;
16	(9) Residential Transit-Oriented Districts as defined in 206.4 and 206.5;
17	(10) Limited Conforming Use/Non-Conforming Use in RH-RM-RTO and RED
18	<u>Districts;</u>
19	(11) Third Street Formula Retail Restricted Use District, as defined in Section 786;
20	(12) The C-3-G District with frontage on Market Street, between $6^{th}$ Street and the
21	intersection of Market Street, 12th Street and Franklin Street.
22	(f) Formula Retail Uses Not Permitted. Formula Retail uses are not permitted in the following
23	zoning districts:
24	(1) Hayes-Gough Neighborhood Commercial Transit District;
25	(2) North Beach Neighborhood Commercial District;

1	(3) Chinatown Visitor Retail District;
2	(4) Upper Fillmore District does not permit Formula Retail uses that are also
3	<u>Restaurant or Limited-Restaurant uses as defined in Sections</u> 790.90 and 790.91;
4	(5) Broadway Neighborhood Commercial District does not permit Formula Retail uses
5	<u>that are also Restaurant or Limited-Restaurant uses as defined in Sections 790.90 and 790.91;</u>
6	(6) Mission Street Formula Retail Restaurant Subdistrict does not permit Formula
7	<u>Retail uses that are also Restaurant or Limited-Restaurant uses as defined in Section§ 790.90 and</u>
8	<u>790.91;</u>
9	(7) Geary Boulevard Formula Retail Pet Supply Store and Formula Retail Eating and
10	Drinking Subdistrict does not permit Formula Retail uses that are also either a Retail Pet Supply Store
11	or an Eating and Drinking use as set forth in Section 781.4;
12	(8) Taraval Street Restaurant Subdistrict does not permit Formula Retail uses that are
13	also Restaurant or Limited-Restaurant uses as defined in Section <u>s</u> 790.90 and 790.91;
14	(9) Chinatown Mixed Use District <u>s</u> does not permit Formula Retail uses that are also
15	<u>Restaurant or Limited-Restaurant uses as defined in Section</u> <u>S</u> 790.90 and 790.91.
16	(g) Neighborhood Notification and Design Review. Any application for a Formula Retail use
17	<u>as defined in this section shall be subject to the notification and review procedures of Subsections</u>
18	312(d) and (e) of this Code. A conditional use hearing on an application for a Formula Retail
19	use may not be held less than 30 calendar days after the date of mailed notice.
20	(h) Determination of Formula Retail Use. In those areas in which Formula Retail uses are
21	prohibited or subject to the provisions of Subsections 303.1(d) or (e), any application for an
22	entitlement or determination determined by the City to be for a Formula Retail use that does not
23	identify the use as a Formula Retail use is incomplete and cannot be processed until the omission is
24	corrected. Any entitlement approved or determination made that is determined by the City to have been,
25	at the time of application, for a Formula Retail use that did not identify the use as a Formula Retail use

1	is subject to revocation at any time. If the City determines that an entitlement or determination, or an
2	application for the same, is for a Formula Retail use, the applicant or holder of the entitlement bears
3	the burden of proving to the City that the proposed or existing use is not a Formula Retail use.
4	(i) Performance-Based Design Guidelines. All new, enlarged, intensified or non-intensified
5	Formula Retail uses or establishments must comply with the Commission's adopted Performance-
6	Based Design Guidelines for Formula Retail, as directed by the Planning Department and Planning
7	<u>Commission.</u>
8	(j) Change of Use. Changes of Formula Retail establishments are generally described below,
9	except that a change of a Formula Retail use that is also a nonconforming use pursuant to Section 182
10	is prohibited. In all other instances, changes of Formula Retail establishments from one use category to
11	another, including a change from one use to another within the sub-categories of uses set forth in
12	Planning Code Section 790.102 and Section 890.102, require a new Conditional Use authorization as a
13	new Formula Retail use. Changes of Formula Retail owner or operator within the same use category
14	that are determined to be an enlargement or intensification of use pursuant to Subsection 178(c) are
15	required to obtain Conditional Use authorization and shall meet the Commission's adopted
16	Performance-Based Design Guidelines for Formula Retail. In cases determined not to be an
17	enlargement or intensification of use, the Performance-Based Design Guidelines for Formula Retail
18	may be applied and approved administratively by the Planning Department, unless the applicant
19	requests a Conditional Use Hearing at the Planning Commission. The applicant shall also pay an
20	administrative fee to compensate Planning Department and City staff for its time reviewing the project
21	under this ssubsection, as set forth in Section 360 of this Code.
22	(k) Accessory uses. Conditional use authorization shall be required for all accessory uses
23	within those use categories subject to Formula Retail controls as defined in this Section (303.1), except
24	for the following:

25

1	(1) Single automated teller machines falling within the definition of Limited Financial
2	Services that are located at the street front that meet the Commission's adopted Performance-Based
3	Design Guidelines for automated teller machines;
4	(2) Automated teller machines located within another use that are not visible from the
5	<u>street;</u>
6	(3) Vending machines that do not exceed 15 feet of street frontage or occupy more than
7	200 square feet of area facing a public right of way.
8	
9	Section 3. The Planning Code is hereby amended by revising Subsection 178 to read
10	as follows:
11	SEC. 178. CONDITIONAL USES.
12	The following provisions shall apply to conditional uses:
13	(a) <b>Definition</b> . For the purposes of this Section, a permitted conditional use shall refer
14	to:
15	(1) Any use or feature authorized as a conditional use pursuant to Article 3 of
16	this Code, provided that such use or feature was established within the time limits specified as
17	a condition of authorization or, if no time limit was specified, within a reasonable time from the
18	date of authorization; or
19	(2) Any use or feature which is classified as a conditional use in the district in
20	which it is located and which lawfully existed either on the effective date of this Code, or on
21	the effective date of any amendment imposing new conditional use requirements upon such
22	use or feature; or
23	(3) Any use deemed to be a permitted conditional use pursuant to Section 179
24	of this Code.
25	

(b) Continuation. Except as provided for temporary uses in Section 205 of this Code,
and except where time limits are otherwise specified as a condition of authorization, any
permitted conditional use may continue in the form in which it was authorized, or in the form in
which it lawfully existed either on the effective date of this Code or the effective date of any
amendment imposing new conditional use requirements upon such use or feature, unless
otherwise provided in this Section or in Article 2 of this Code.

7

#### (c) Enlargements or Alteration.

8 <u>(1)</u> A permitted conditional use may not be significantly altered, enlarged, or 9 intensified, except upon approval of a new conditional use application pursuant to the 10 provisions of Article 3 of this Code.

11 (2) With regard to an Internet Services Exchange as defined in Section 12 209.6(c), any physical alteration which will enlarge or expand the building for the purpose of 13 intensifying the use shall be deemed to be significant under this <u>sS</u>ection, and any increase in 14 the size of electrical service to the building which will require a permit from the Department of 15 Building Inspection shall be deemed to be significant under this <u>sS</u>ection.

- 16 <u>(3)</u> With regard to Formula Retail uses, a change of owner or operator of a Formula
- 17 <u>Retail establishment is determined to be an intensification of use and a new Conditional Use</u>
- 18 *authorization shall be required if one or more of the following occurs:*
- 19 <u>(A)(1)</u> Change of use category, including a change from one use to another
- 20 *within the sub-categories of uses set forth in Planning Code Section 790.102 and Section 890.102;*
- 21 <u>(B)(2)</u> Expansion of use size;
- 22 (C)(3) Change to a Formula Retail establishment that has more locations than
- 23 *the existing Formula Retail establishment*, which results in an increase in visual homogeneity;
- 24
- 25

1 (D)(4) Installation of a commercial kitchen, including but not limited to: ovens, 2 open ranges or stoves, fryers, oven hoods or kitchen ventilation systems, heating stations, steam tables 3 or cabinets, cold food storage, increased food preparation areas or self-service drink dispensers-: (E)(5) A pre-existing Formula Retail use that had not previously been 4 5 authorized via a Conditional Use from the Commission. 6 (d) **Abandonment**. A permitted conditional use which is discontinued for a period of 7 three years, or otherwise abandoned, shall not be restored, except upon approval of a new 8 conditional use application pursuant to the provisions of Article 3 of this Code. For purposes of 9 this Subsection, the period of nonuse for a permitted conditional use to be deemed discontinued in the North Beach, Castro Street Neighborhood Commercial Districts, and the 10 Jackson Square Special Use District shall be eighteen (18) months, except that in the North 11 12 Beach Neighborhood Commercial District, the period of nonuse for a Restaurant use, as 13 defined in Section 790.91, to be deemed discontinued shall be three years. 14 A permitted conditional Formula Retail use which is discontinued for a period of 18 months, or otherwise abandoned, shall not be restored, except upon approval of a new conditional use application 15 16 pursuant to Article 3 of this Code.

- (e) Changes in Use. The following provisions shall apply to permitted conditional uses
  with respect to changes in use, *except as further limited by the change of use procedures for Formula Retail uses set forth in Section 303.1 of this Code*:
  (1) A permitted conditional use may be changed to another use listed in Articles
  2, 7 or 8 of this Code as a principal use for the district in which it is located and the new use
  may thereafter be continued as a permitted principal use.
  (2) A permitted conditional use may be changed to another use listed in Articles
- 2, 7 or 8 of this Code as a conditional use for the district in which the property is located,
- 25

subject to the other applicable provisions of this Code, only upon approval of a new
 conditional use application, pursuant to the provisions of Article 3 of this Code.

(3) A permitted conditional use may not be changed to another use not
permitted or prohibited by Articles 2, 7 or 8 of this Code. If a permitted conditional use has
been wrongfully changed to another use in violation of the foregoing provisions and the
violation is not immediately corrected when required by the Zoning Administrator, the wrongful
change shall be deemed to be a discontinuance or abandonment of the permitted conditional
use.

9 (4) Once a permitted conditional use has been changed to a principal use 10 permitted in the district in which the property is located, or brought closer in any other manner 11 to conformity with the use limitations of this Code, the use of the property may not thereafter 12 be returned to its former permitted conditional use status, except upon approval of a new 13 conditional use application pursuant to the provisions of Article 3 of this Code.

(5) In the North Beach Neighborhood Commercial District, any use that exceeds
the use size provisions of Section 121.2(a) or 121.2(b) may be changed to a new use only
upon approval of a new conditional use application. The Commission's approval of such
conditional use application shall explicitly address the use size findings of Section 303(c).

(6) In the Castro Street Neighborhood Commercial District, any use that
exceeds the use size provisions of Section 121.2(a), but is smaller than the maximum use
size limit of Section 121.2(b), may be changed to a new use only upon approval of a new
conditional use application. The Commission's approval of such conditional use application
shall explicitly address the use size findings of Section 303(c).

(f) Notwithstanding the foregoing provisions of this Section 178, a structure occupied
by a permitted conditional use that is damaged or destroyed by fire, or other calamity, or by
Act of God, or by the public enemy, may be restored to its former condition and use without

the approval of a new conditional use application, provided that such restoration is permitted
by the Building Code, and is started within 18 months and diligently pursued to completion.
Except as provided in Subsection (g) below, no structure occupied by a permitted conditional
use that is voluntarily razed or required by law to be razed by the owner thereof may
thereafter be restored except upon approval of a new conditional use application pursuant to
the provisions of Article 3 of this Code.

7 (g) None of the provisions of this Section 178 shall be construed to prevent any 8 measures of construction, alteration or demolition necessary to correct the unsafe or 9 dangerous condition of any structure, other feature, or part thereof, where such condition has been declared unsafe or dangerous by the Superintendent of the Bureau of Building 10 Inspection or the Chief of the Bureau of Fire Prevention and Public Safety, and where the 11 12 proposed measures have been declared necessary, by such official, to correct the said 13 condition; provided, however, that only such work as is absolutely necessary to correct the unsafe or dangerous condition may be performed pursuant to this Section. 14

15

Section 4. The Planning Code is hereby amended by revising Sections 182, 183 and
17 186.1 to read as follows:

#### 18 SEC. 182. NONCONFORMING USES: CHANGES OF USE.

The following provisions shall apply to nonconforming uses with respect to changes ofuse:

(a) A nonconforming use shall not be changed or modified so as to increase the
degree of nonconformity under the use limitations of this Code, with respect to the type of use
or its intensity except as provided in Section 181 for nighttime entertainment activities within
the RSD, MUG, MUR, or SLR Districts. The degree of nonconformity shall be deemed to be
increased if the new or modified use is less widely permitted by the use districts of the City

1 than the nonconforming use existing immediately prior thereto. *For purposes of this* <u>Section</u>,

2 *intensification of a Formula Retail use as defined in* <u>sS</u>*ection 178(c) is determined to be a change or* 

- 3 *modification that increases the degree of nonconformity of the use.*
- (b) Except as limited in this Subsection, a nonconforming use may be reduced in size,
  extent or intensity, or changed to a use that is more widely permitted by the use districts of the
  City than the existing use, subject to the other applicable provisions of this Code. Except as
  otherwise provided herein, the new use shall still be classified as a nonconforming use.
- 8 (1) A nonconforming use in a Residential District (other than a Residential-9 Commercial Combined District), which use is located more than <sup>1</sup>/<sub>4</sub> mile from the nearest Individual Area Neighborhood Commercial District or Restricted Use Subdistrict described in 10 11 Article 7 of this Code, may change to another use which is permitted as a principal use at the 12 first story and below in an NC-1 District, or it may change to another use which is permitted as 13 a conditional use at the first story and below in an NC-1 District only upon approval of a 14 conditional use application pursuant to the provisions of Article 3 of this Code. If the 15 nonconforming use is seeking <u>a</u> to change in use to a retail sales activity or retail sales 16 establishment which is also a *F*formula *R*retail use, as defined in Section 703.3303.1 of this 17 Code, it shall comply with the provisions of Section 703.3303.1 of this Code. The 18 nonconforming use shall comply with other building standards and use limitations of NC-1 19 Districts, as set forth in Sections 710.10 through 710.95 of this Code.

If the nonconforming use is located within ¼ mile from any Individual Area
Neighborhood Commercial District or Restricted Use Subdistrict described in Article 7 of this
Code, the nonconforming use may change to another use which is permitted as a principal
use at the first story and below in an NC-1 District and in the Individual Area Neighborhood
Commercial District or Restricted Use Subdistrict or Districts within ¼ mile of the use, or it
may change to another use which is permitted as a conditional use at the first story and below

1 in an NC-1 District and in the Individual Area Neighborhood Commercial District or Districts 2 within 1/4 mile of the use only upon approval of a conditional use application pursuant to the 3 provisions of Article 3 of this Code. If the nonconforming use is seeking to change in use to a retail sales activity or retail sales establishment which is also a Fformula Rretail use, as 4 5 defined in Section 703.3303.1 of this Code, it shall comply with the provisions of Section 6 703.3 303.1 of this Code. The nonconforming use shall comply with other building standards 7 and use limitations of NC-1 Districts and any Individual Area NC District or Districts located 8 within 1/4 mile of the use, as set forth in Article 7 of this Code.

- 9 (2) A nonconforming use in a Residential-Commercial Combined District may
  10 be changed to another use listed in Articles 2 or 7 of this Code as a principal use for the
  11 district in which the existing use would first be permitted as a principal or conditional use.
- (3) A nonconforming use in a Neighborhood Commercial District may be
  changed to another use as provided in Subsections (c) and (d) below or as provided in
  Section 186.1 of this Code.
- (4) A nonconforming use in any district other than a Residential, Downtown
  Residential, or Neighborhood Commercial District may be changed to another use listed in
  Articles 2 or 7 of this Code as a principal use for the district in which the existing use would
  first be permitted as a principal use.
- (5) A nonconforming use in any South of Market Mixed Use District may not be
  changed to an office, retail, bar, restaurant, nighttime entertainment, adult entertainment,
  hotel, motel, inn, hostel, or movie theater use in any district where such use is otherwise not
  permitted or conditional, except as provided in Subsection (f) below.
- (c) A nonconforming use may be changed to a use listed in Articles 2 or 7 of this Code
  as a conditional use for the district in which the property is located, subject to the other
  applicable provisions of this Code, without the necessity of specific authorization by the City

Planning Commission except where major work on a structure is involved, and the new use
 may thereafter be continued as a permitted conditional use, subject to the limitation of Section
 178(b) of this Code.

(d) A nonconforming use may be changed to a use listed in Articles 2, 7 or 8 of this
Code as a principal use for the district in which the property is located, subject to the other
applicable provisions of this Code, and the new use may thereafter be continued as a
permitted principal use.

8 (e) A nonconforming use in an R District subject to termination under the provisions of 9 Section 185 of this Code may be converted to a dwelling unit without regard to the requirements of this Code with respect to dwelling unit density under Article 2, dimensions, 10 areas and open space under Article 1.2, or off-street parking under Article 1.5, provided the 11 12 nonconforming use is eliminated by such conversion, provided further that the structure is not 13 enlarged, extended or moved to another location, and provided further that the requirements 14 of the Building Code, the Housing Code and other applicable portions of the Municipal Code 15 are met.

- (f) Once a nonconforming use has been changed to a principal or conditional use
  permitted in the district in which the property is located, or brought closer in any other manner
  to conformity with the use limitations of this Code, the use of the property may not thereafter
  be returned to its former nonconforming status, except that:
- 20 (1) Any area which is used as a live/work unit shall be allowed to return to its
  21 former nonconforming status.
- (2) Within any South of Market Mixed Use District, any area occupied by a
   nonconforming office use which is changed to an arts, home and/or business service use
   falling within zoning categories 102.2 or 816.42 through 816.47 or a wholesale, storage or
- 25

light manufacturing use falling within zoning categories 816.64 through 816.67 shall be
 allowed to return to its former nonconforming office use.

(3) Upon restoration of a previous nonconforming use as permitted by
Subsection (1) or (2) above, any modification, enlargement, extension, or change of use, from
circumstances which last lawfully existed prior to the creation of the live/work unit, or prior to
the change from office use, shall be subject to the provisions of this Article, and the restored
nonconforming use shall be considered to have existed continuously since its original
establishment, prior to the live/work unit or change to office use, for purposes of this Article.

9 (g) If a nonconforming use has been wrongfully changed to another use in violation of 10 any of the foregoing provisions, and the violation is not immediately corrected when required 11 by the Zoning Administrator, the wrongful change shall be deemed to be a discontinuance or 12 abandonment of the nonconforming use under Section 183 of this Code.

13 (h) If a nonconforming use is a Formula Retail use in a District that prohibits Formula Retail

14 *uses, the Formula Retail use is deemed abandoned if it is discontinued for a period of 18 months or* 

- 15 *more, or otherwise abandoned. The Formula Retail use shall not be restored.*
- 16 (1) Change of one nonconforming Formula Retail use to another Formula Retail use
- 17 *that is determined to not be an enlargement or intensification of use, as defined in Subsection 178(c), is*
- 18 *subject to the Commission's adopted Performance-Based Design Guidelines for Formula Retail, which*
- 19 <u>may be applied and approved administratively by the Planning Department. Non-conformance with the</u>
- 20 <u>Performance-Based Design Guidelines for Formula Retail as required by the Department may result in</u>
- 21 <u>termination of the nonconforming Formula Retail use.</u>
- 22 (2) Change of one nonconforming Formula Retail use to another Formula Retail use
- 23 that is determined to be an enlargement or intensification of use, as defined in Subsection 178(c), is not

24 <u>permitted.</u>

25

#### 1 SEC. 183. NONCONFORMING USES: DISCONTINUANCE AND ABANDONMENT.

- (a) Discontinuance and Abandonment of a Nonconforming Use, Generally. Whenever a
   nonconforming use has been changed to a conforming use, or discontinued for a continuous
   period of three years, or whenever there is otherwise evident a clear intent on the part of the
   owner to abandon a nonconforming use, such use shall not after being so changed,
- 6 discontinued or abandoned be reestablished, and the use of the property thereafter shall be in
- 7 conformity with the use limitations of this Code for the district in which the property is located.
- 8 Where no enclosed building is involved, discontinuance of a nonconforming use for a period
- 9 of six months shall constitute abandonment. Where a massage establishment is
- 10 nonconforming for the reason that it is within 1,000 feet of another such establishment under
- 11 Section 218.1 of this Code or because it is no longer permitted within the district,
- discontinuance for a continuous period of three months or change to a conforming use shall
   constitute abandonment.
- 14 (b) Discontinuance or Abandonment of a Nonconforming Formula Retail Use.
- 15 *Notwithstanding subsection (a) of this Section, when a nonconforming Formula Retail use has been*
- 16 *<u>changed to a conforming use or discontinued for a period of 18 months, or whenever there is otherwise</u>*
- 17 *evident a clear intent on the part of the owner to abandon a nonconforming Formula Retail use, such*
- 18 *use shall not be reestablished after being so changed, discontinued or abandoned, and the use of the*
- *property thereafter shall be in conformity with the use limitations of this Code for the district in which*the property is located.
- 21

## 22 SEC. 186.1. EXEMPTION OF NONCONFORMING USES IN NEIGHBORHOOD

- 23 COMMERCIAL DISTRICTS.
- The purpose of this Section is to provide for the further continuance in NC Districts of nonconforming uses created by adoption of Ordinance No. 69-87, as herein described, and

subsequent ordinances that change the uses allowed in NC Districts, which are beneficial to,
 or can be accommodated within the neighborhood commercial areas in which they are
 located.

It is hereby found and declared that certain uses which traditionally have been 4 5 permitted to locate in neighborhood commercial areas can be beneficial to a neighborhood 6 commercial area in small or limited numbers, but which if allowed to proliferate, can disrupt 7 the balanced mix of neighborhood-serving retail stores and services. It is further found and 8 declared that in order to prevent undesirable over concentrations of such uses, the 9 establishment of additional such uses shall be prohibited pursuant to controls governing uses in NC Districts. At the same time, however, it is desirable to provide for the further 10 11 continuance, expansion, enlargement, alteration, changes, discontinuance, and relocation of 12 such existing uses, which are nonconforming as a result of zoning controls governing uses in 13 NC Districts.

The following provisions shall govern with respect to nonconforming uses and features located in Neighborhood Commercial Districts to the extent that there is a conflict between the provisions of this Section and other Sections contained in this Article 1.7.

(a) Expansion. A nonconforming use may expand: (1) in floor area as provided in
Subsection (b) below, but may not expand beyond the lot which it occupies, nor may the
boundaries of such lot be expanded for purposes of expanding the use; nor may the use
expand upward above the story or stories which it lawfully occupies, except as provided in
Section 186.2 below.

22

#### (b) Enlargements or Alteration.

(1) A nonconforming use may not be significantly altered; enlarged or
intensified, except upon approval of a conditional use application pursuant to the provisions
of Article 3 of this Code, provided that the use not have or result in a greater height, bulk or

1 floor area ratio, less required rear yard or open space, or less required off-street parking

2 space or loading space than permissible under the limitations set forth in this Code for the

3 district or districts in which such use is located.

4

(2) A nonconforming use may expand to include public sidewalk space provided 5 that such space is only occupied with tables and chairs as permitted by this Municipal Code.

6 (3) No existing use or structure which fails to meet the requirements of this 7 Code in any manner as described above in this Subsection (b) shall be constructed. 8 reconstructed, enlarged, altered or relocated so as to increase the discrepancy, or to create a

9 new discrepancy, at any level of the structure, between existing conditions on the lot and the required standards for new construction set forth in this Code. 10

(c) Changes in Use. A nonconforming use may be changed to another use or feature 11 12 as described below.

13 (1) A nonconforming use may be changed to a use listed in Article 7 of this 14 Code as a principal use for the district in which the property is located, and the new use may 15 thereafter be continued as a permitted principal use.

16 (2) A nonconforming use may be changed to a use listed in Article 7 of this 17 Code as a conditional use for the district in which the use is located, only upon approval of a 18 conditional use application pursuant to the provisions of Article 3 of this Code, and the new 19 use may thereafter be continued as a permitted conditional use, subject to the provisions of 20 Section 178 of this Code.

(3) A nonconforming use may be changed to a use which is not permitted in 21 that Neighborhood Commercial District as described below, only upon approval of a 22 23 conditional use application, pursuant to the provisions of Article 3 of this Code:

(A) Any use described in zoning categories .41, .43 or .44, as defined in 24 Sections 790.22, 790.90 and 790.91, respectively, may change to another use described in 25

1 zoning categories .41 or .44, even though such other use is not permitted in that

2 Neighborhood Commercial District, unless such other use is located in an Alcohol Restricted

3 Use Subdistrict and is prohibited by the provisions governing that Alcohol Restricted Use

4 Subdistrict.

(B) Any use described in zoning categories .51, .52 or .53, as defined in
Sections 790.114, 790.116 and 790.108 respectively, may change to another use described in
zoning categories .51, .52 or .53, even though such other use is not permitted in that
Neighborhood Commercial District.

9 (C) Any use described in zoning categories .57, .58 or .59, as defined in 10 Sections 790.14, 790.17 and 790.15 respectively, may be demolished and reconstructed as 11 the same use or may change to another use described in zoning categories .57, .58 or .59,

12 even though such other use is not permitted in that Neighborhood Commercial District.

13 The new use shall still be classified as a nonconforming use.

The changes in use described in this <u>Subsection</u>Paragraph (3) shall include remodeling activities involving the demolition and replacement of structures which result in a change of use.

(D) With regard to Formula Retail uses, a change of owner or operator of a
 Formula Retail establishment is determined to be an intensification of use and a new Conditional Use

19 *authorization shall be required* as provided in Section 178(c) of this Code.if one or more of the

20 following occur:

21 (i) Change of use category, including a change from one use to

22 another within the sub-categories of uses set forth in Planning Code Section 790.102 and

- 23 Section 890.102;
- 24 (ii) Expansion of use size;
- 25

1	(iii) Change to a Formula Retail establishment that has more
2	locations than the existing Formula Retail establishment, which results in an increase in visual
3	homogeneity;
4	(iv) Installation of a commercial kitchen, including but not limited
5	to: ovens, open ranges or stoves, fryers, oven hoods or kitchen ventilation systems, heating
6	stations, steam tables or cabinets, cold food storage, increased food preparation areas or self-
7	service drink dispensers;
8	(v) A pre-existing Formula Retail use which had not previously
9	been authorized via a Conditional Use from the Commission.
10	(4) In the North Beach Neighborhood Commercial District, any use that exceeds
11	the use size provisions of Section 121.2(a) or 121.2(b) may be changed to a new use only
12	upon the approval of a new conditional use application. The Commission's approval of such
13	conditional use application shall explicitly address the use size findings of Section 303(c). In
14	the North Beach Neighborhood Commercial District, a nonconforming use cannot be changed
15	to any use which is not a permitted use under Section 722 (North Beach Controls).
16	(5) In the Castro Street Neighborhood Commercial District, any use in this
17	district that exceeds the maximum use size limit of Section 121.2(b), may be not changed to a
18	new use. The only method for changing a nonconforming use identified in this Subsection is to
19	reduce the nonconforming use:
20	(A) to a conforming use size or
21	(B) to a size specified in Subsection 121.2(a) pursuant to conditional use
22	authorization.
23	Notwithstanding the above, any use in this District that exceeds the maximum use size
24	limit of Section 121.2(b) and is categorized in the Other Retail Sales and Services zoning
25	classification, as defined in Section 790.102, may change to another use category

1 enumerated in Section 790.102 as long as the use size is not increased and the Commission 2 approves a conditional use application for such change. The Commission's approval of such 3 conditional use application shall explicitly address the use size findings of Section 303(c).

(d) **Discontinuance.** A nonconforming use which is discontinued for a period of three 4 5 years, or otherwise abandoned or changed to another use which is listed in Article 7 of this 6 Code as a principal or conditional use for the district in which the use is located shall not be 7 reestablished. For purposes of this Subsection, the period of nonuse for a nonconforming use 8 to be deemed discontinued in the North Beach and Castro Street Neighborhood Commercial 9 Districts, and in the Haight Street Neighborhood Commercial District, the Lower Haight Street Tobacco Paraphernalia Restricted Use Subdistrict, and the Polk Street Neighborhood 10 Commercial District for Tobacco Paraphernalia Establishments, as defined in Sections\_227(v) 11 12 and 790.123 of this Code, only, shall be eighteen (18) months, except in the North Beach 13 Neighborhood Commercial District, the period of non-use for a Restaurant use, as defined in 14 Section 790.91, to be deemed discontinued shall be three years. For Formula Retail uses in any 15 District that prohibits or requires Conditional Use authorization for Formula Retail uses, the period of 16 non-use to be deemed discontinued is 18 months.

17 (e) **Relocation.** A nonconforming use in a Neighborhood Commercial District may be 18 reestablished at another location within that Neighborhood Commercial District only upon approval of a new conditional use application pursuant to the provisions of Article 3 of this 19 20 Code, provided that the following conditions are met:

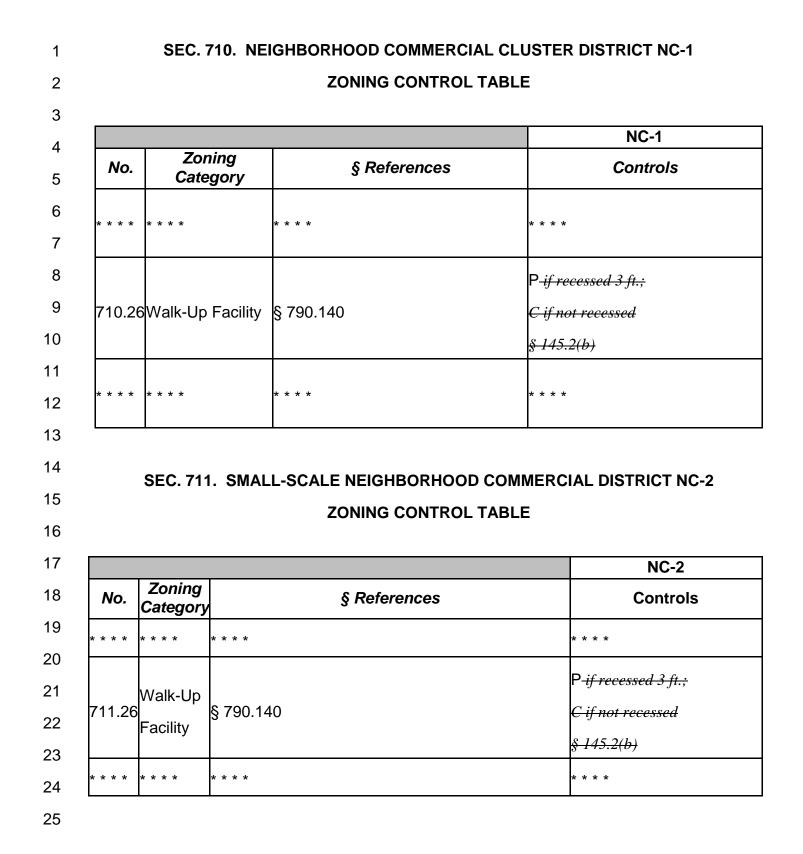
21

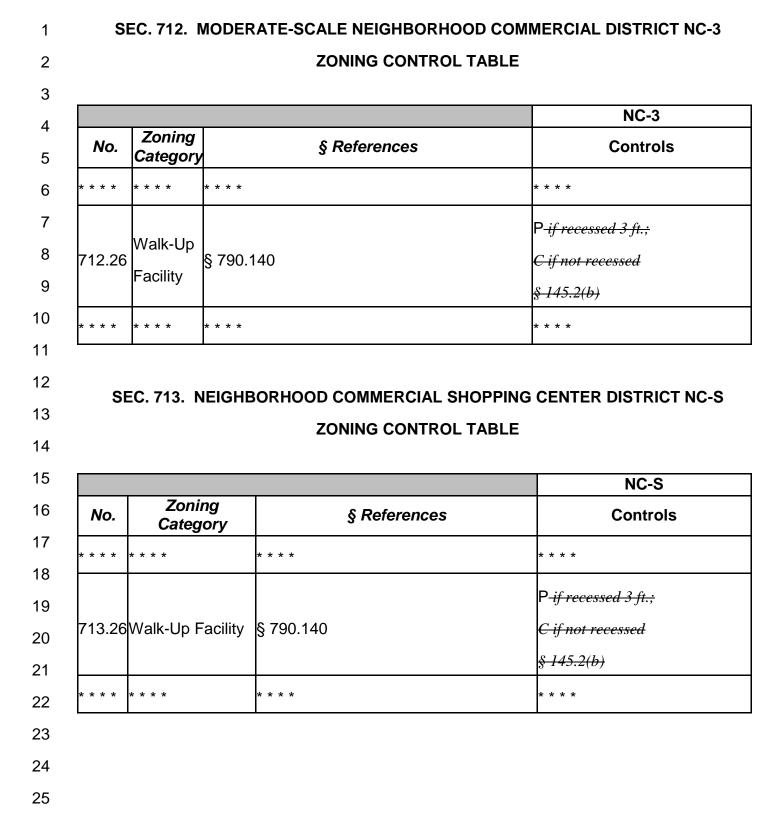
(1) The original premises shall not be occupied by an establishment of the same type of use as the relocating use unless by another establishment that is relocating from 22 23 within the district; and

(2) No final permits to operate the relocated use at the new premises are 24 granted prior to the issuance of a certificate of final completion of any work to the original 25

premises which is required as conditions attached to the approval of the conditional use
 application; and

3	(3) Deed restrictions are recorded for the original premises in the Official
4	Records of the City and County of San Francisco, which restrictions prohibit for the duration of
5	the Code sections prohibiting the use for the district in which the use is located, the
6	establishment and operation of a new use of the same type of use as the relocated use,
7	unless such new use is relocating from within the district.
8	
9	Section 5. The Planning Code is hereby amended by revising Sections 710, 711, 712, 713,
10	714, 715, 716, 717, 718, 719, 720, 721, 723, 724, 725, 726, 727, 728, 729, 730, 731,
11	732,733, 733A, 734, 735, 736, 737, 738, 739, 740, 741, 742, and 745 and Tables 743 and
12	744 to read as follows:
13	
14	
15	
16	
17	
18	
19	
20	
21	
22	
23	
24	
25	





## SEC. 714. BROADWAY NEIGHBORHOOD COMMERCIAL DISTRICT **ZONING CONTROL TABLE** Broadway § Zoning Category References No. Controls

\* \* \* \*

§ 790.140 *C if not recessed* 

<u>§ 145.2(b)</u>

P<del>\_if\_recessed 3\_ft.;</del>

\* \* \* \*

No.	Zoning	§	Proodu	(2)/	
NO.	Category	References	Broadw	ay	
			Control	s by Story	,
		§ 790.118	1st	2nd	3rd-
* * * *	* * * *	* * * *	* * * *	* * * *	* * * *
714.49	Financial Service	§ 790.110	<u> </u>		
	Limited Financial				
714.50	Service	§ 790.112	<u> <i>C<u>P</u></i></u>		
* * * *	* * * *	* * * *	* * * *	* * * *	* * * *

21

1

2

3

4

5

6

7

8

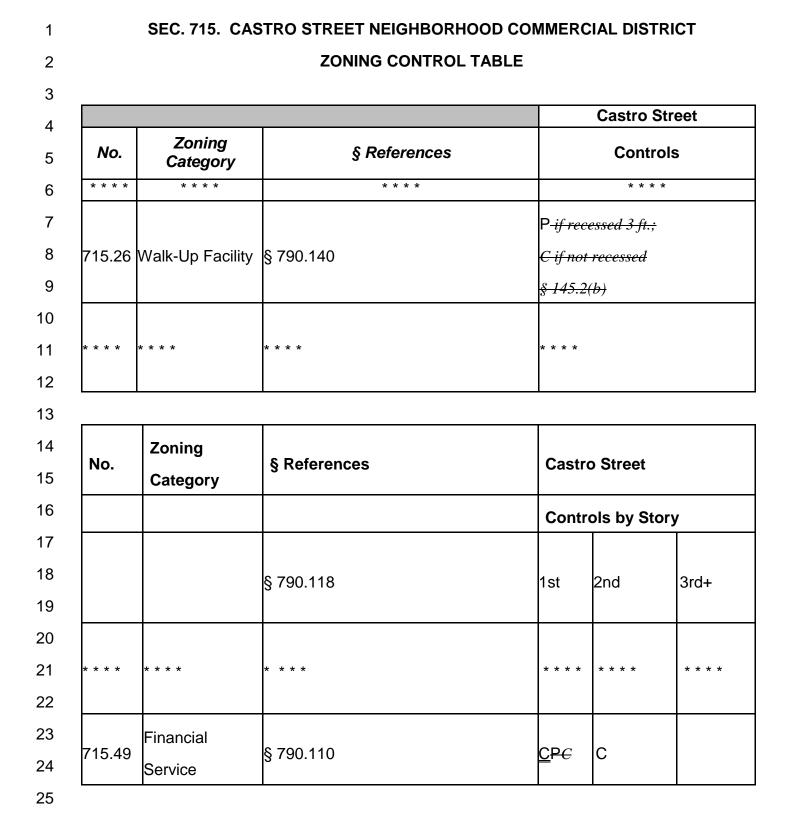
\* \* \* \*

714.26 Walk-Up Facility

\* \* \* \*

- 22
- 23
- 24

25



	Limited					
715.50	Financial	§ 790.112		<u>С</u> Р <i>С</i>		
	Service					
* * * *	* * * *	* * * *		* * * *	* * * *	* * * *
_						
SI	EC. 716. INNER (			COMM	ERCIAL	_ DISTRIC
		ZONING CONTR				
		-		Inn	ner Clen	nent Stree
No.	Zoning Category	§ Reference	S		Con	trols
* * * *	* * * *	* * * *			* *	* *
716.2 6	Walk-Up Facility	§ 790.140			essed 3 fi recessed (b)	
* * * *	* * * *	* * * *			* *	* *
No.	Zoning Categ	ory§ References	Castro	o Stree	t	
			Contro	ols by S	tory	
		§ 790.118	1st	2	nd	3rd+

	Limited Financ	ial				
716.5	50 Service	§ 790.112	<u>P</u> C			
* * * *	* * * *	* * * *	* * * *	* * * *	* * * *	*
-						
S	EC. 717. OUTER (			COMMERCIA	LDISTR	
				Inner Clei	ment Str	eet
No.	Zoning Category	§ Referen	ces	Cor	ntrols	
* * * *	* * * *	* * * *		* :	* * *	
717.2 6	Walk-Up Facility	§ 790.140	•	<del>- if recessed 3 j</del> C if not recessed § 145.2(b)	f <del>t.;</del> <del>d</del>	
* * * *	* * * *	* * * *		* :	* * *	
No.	Zoning Categor	y § References		Cas	tro Stree	et
				Con	trols by	Stor
		§ 790.118		1st	2nd	3rd-
* * * *	* * * *	* * * *		* * *	* * * * *	* * *
717.4	9 Financial Service	§ 790.110		<u>P</u> C		
		6 700 440				1

§ 790.112

Supervisor Mar BOARD OF SUPERVISORS

25

717.50 Limited Financial

<u>P</u>C

*** **** **** ****
SEC. 718. UPPER FILLMORE STREET NEIGHBORHOOD COMMERCIAL DI ZONING CONTROL TABLE
Upper Fillmore Street
o. Zoning Seferences Controls
* * * * * * * * * * * * * * * * * * * *
8.2 Walk-Up Facility § 790.140 P <del>if recessed 3 ft.;</del> C if not recessed
<u>§ 145.2(b)</u> ** * ** * ***
Zoning § Upper Fillmere Street
Category References Opper Finniore Street
Controls by Story           § 790.118         1st         2nd         3rd+
* * * * * * * * * * * * * * * * * * * *
8.49 Financial § 790.110 PC
Limited 8.50Financial § 790.112 <u>PC</u> Service
aa maaa maaa maaa maaa
** *** *** **** ****
****
***

1 SEC. 719. HAIGHT STREET NEIGHBORHOOD COMMERCIAL DISTRICT **ZONING CONTROL TABLE** 2 3 **Haight Street** Zoning No. § References Controls 4 Category \* \* \* \* \* \* \* \* \* \* \* \* \* \* \* \* 5 P if recessed 3 ft.; 719.26 Walk-Up Facility § 790.140 C if not recessed 6 <u> 145.2(b)</u> \* \* \* \* \* \* \* \* \* \* 7 8 SEC. 720. HAYES-GOUGH NEIGHBORHOOD COMMERCIAL TRANSIT DISTRICT 9 **ZONING CONTROL TABLE** 10 11 Hayes-Gough Transit Controls 12 No. Zoning Category § References \* \* \* \* \* \* \* \* \* \* \* \* \* \* 13 P-*if recessed 3 ft.;* 720.26 Walk-Up Facility § 790.140 C if not recessed 14 <u> 145.2(b)</u> \* \* \* \* \* \* \* \* \* 15 16 SEC. 721. UPPER MARKET STREET NEIGHBORHOOD COMMERCIAL DISTRICT 17 **ZONING CONTROL TABLE** 18 19 **Upper Market Street** § No. Zoning Category Controls 20 References \* \* \* \* \* \* \* \* \* \* \* \* \* \* \* 21 P-if-recessed 3-ft.; 721.26 Walk-Up Facility § 790.140 C if not recessed 22 <u>§ ľ45.2(b)</u> \* \* \* \* \* \* \* \* \* 23 24

Supervisor Mar BOARD OF SUPERVISORS

No.	Zoning Category	§ References	Upper M	larket Stre	et
			Contro	ls by Story	V
		§ 790.118	1st	2nd	3rd-
* * * *	* * * *	* * * *	* * * *	* * * *	* * * *
721.49	9 Financial Service	§ 790.110	<u>P</u> C	С	
* * * *	* * * *	* * * *	* * * *	* * * *	* * * *

# SEC. 723. POLK STREET NEIGHBORHOOD COMMERCIAL DISTRICT

### **ZONING CONTROL TABLE**

			Polk Street
No.	Zoning Category	§ References	Controls
* * * *	* * * *	* * * *	* * * *
723.26	Walk-Up Facility	§ 790.140	P- <i>if recessed 3 f</i> C if not recessed <del>&amp; 145.2(b)</del>
* * * *	* * * *	* * * *	* * * *

1	No.	Zoning Category	§ References	Polk St	reet	
				Contro	ols by St	ory
5			§ 790.118	1st	2nd	3rd+
	* * * *	* * * *	* * * *	* * * *	* * * *	* * * *
	723.4 9	Financial Service	§ 790.110	<u>P</u> C	С	
	* * * *	* * * *	* * * *	* * * *	* * * *	* * * *

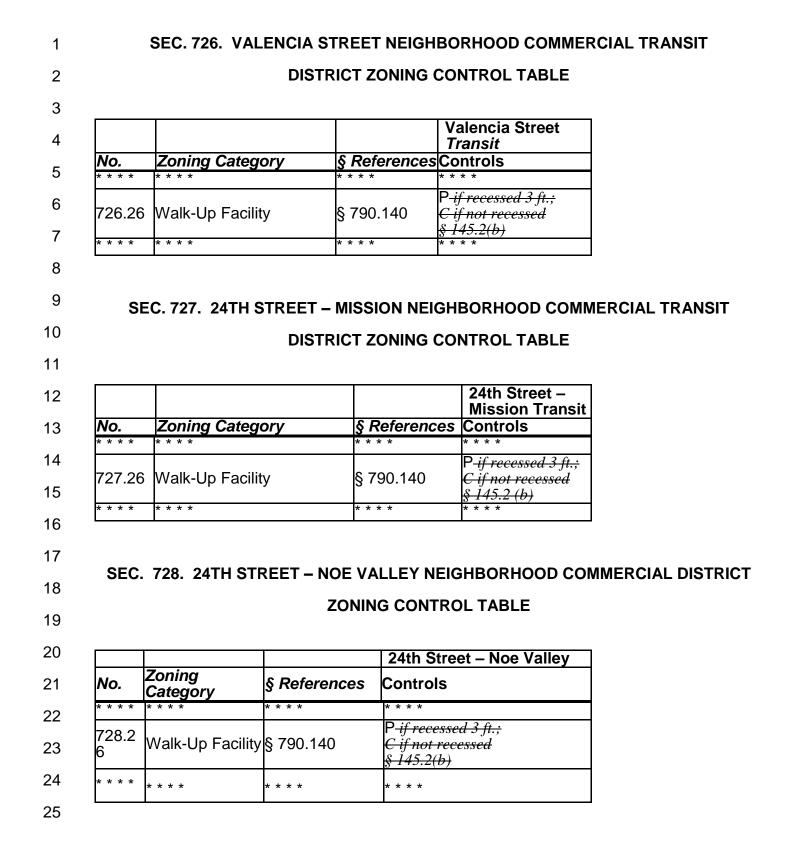
## SEC. 724. SACRAMENTO STREET NEIGHBORHOOD COMMERCIAL DISTRICT

## 

**ZONING CONTROL TABLE** 

21	No.	Zoning Category	§ References	Sacramento Street Controls
22			* * * *	* * * *
23 24	724.26	Walk-Up Facility	§ 790.140	P <del>if recessed 3 ft.;</del> C if not recessed & 145 2(b)
	* * * *	* * * *	* * * *	<del>\$ 145.2(0)</del> * * * *

lo.	Zoning Category	§ Refe	rences			o Stree	
				Cont	rols b	y Story	/
		§ 790.1	18	1st		2nd	3rd+
* * * *	* * * *	* * * *		* * * *		* * * *	* * * *
724.49	Financial Service	§ 790.1	110	<u>P</u> C			
724.50	Limited Financial Service	§ 790.1	112	<u>P</u> C			
* * * *	* * * *	* * * *		* * * *		* * * *	* * * *
			ZONIN	G CON	_		
					Ur	nion Str	eet
No.	Zoning Cat	egory	§ Refer	ences		ntrols	
		cility	§ 790.14	40	P <del>-if</del> C-if	recessed not rece 15.2(b)	
725.26					<del>814</del>	-5.2(0)	
/ 23.20	* * * *		* * * *		<del>§ 14</del> * * *		
* * * * No	* * * * Zoning Category	§ Refe	* * * * rences	Union	* * *	* *	
* * * * No	Zoning	§ Refe			stree	* *	/
* * * * No.	Zoning Category	§ 790.1	rences	Conti 1st	stree	et by Story 2nd	3rd+
* * * * No.	Zoning Category	-	rences	Cont	stree	et by Story	
* * * * No.	Zoning Category	§ 790.1	rences	Conti 1st	stree	et by Story 2nd	3rd+



	Zoning Category	§ Refere	ences	24th Stre	et – Noe V	alley
				Controls	s by Story	
		§ 790.11		1st	2nd	3rd+
* * * *	* * * *	* * * *		* * * *	* * * *	* * * *
728.49	Financial Service	§ 790.11	0	<u>С</u> Р-С		
728.50	Limited Financial Service	§ 790.11	2	<u>С</u> Р <i>С</i>		
* * *	* * * *	* * * *		* * * *	* * * *	* * * *
			ZON	ING CON	TROL TAE	BLE
					West Porta	al Avenu
lo.	Zoning Cat	ogory	Ş	C	ontrols	
0.	Loning Out	egory	Refe	rences		
* * * *	* * * *	* * * *	* * *	*		
* * * * 729.26	•	* * * *	+ * * P-if- 40 <del>C-if-</del>	recessed 3 recessed 3 not recessed 5.2(b)	<del>ft.;</del>	
729.26 * * * *	Walk-Up Facility	* * * * § 790.14 * * * *	* * * 40 <del>C if § 14</del>	* recessed 3 not recess 5.2(b) *	<del>ft.;</del>	пие
729.26 * * * *	Walk-Up Facility	\$ 790.14	40 <del>C if</del> § 14 * * *	recessed 3 not recessed 5.2(b) * s West F	<del>_ft.;</del> e <del>d</del> Portal Avei ols by Sto	ry
729.20 * * * * <b>No.</b>	Walk-Up Facility * * * *	\$ 790.14 \$ 790.14 * * * * <b>\$</b> <b>Refe</b> \$ 79	40 <del>C if</del> § <u>14</u> * * *	recessed 3 not recessed 5.2(b) * S West F Contr 1st	<del>_ft.;</del> ed Portal Avei ols by Sto [2nd	ry 1   3rd-
* * * *	Walk-Up Facility * * * * Zoning Category	\$ 790.14 \$ 790.14 * * * * <b>\$ Refe</b> \$ 79 * * *	0.112	recessed 3 not recessed 5.2(b) * s West F	<del>_ft.;</del> e <del>d</del> Portal Avei ols by Sto	ry 1 3rd- * * * *

1 SEC. 730. INNER SUNSET NEIGHBORHOOD COMMERCIAL DISTRICT **ZONING CONTROL TABLE** 2 3 Inner Sunset 4 No. Zoning Category Controls § References \* \* \* \* \* \* \* \* \* \* \* \* \* \* \* \* 5 P-if recessed 3 ft.; 6 Walk-Up Facility 730.26 § 790.140 C if not recessed <u>§ ľ45.2(b)</u> 7 \* \* \* \* \* \* \* \* \* \* \* \* \* \* 8 9 SEC. 731. MODERATE-SCALE NEIGHBORHOOD COMMERCIAL TRANSIT DISTRICT 10 NCT-3 ZONING CONTROL TABLE 11 12 NCT-3 Zoning 13 No. § References Controls Category \* \* \* \* \* \* \* 14 P-if-recessed 3-ft.; 731.26 Walk-Up Facility 15 § 790.140 C if not recessed <u>§ ľ45.2(b)</u> 16 \* \* \* \* \* \* \* \* \* \* \* \* 17 18 SEC. 732. PACIFIC AVENUE NEIGHBORHOOD COMMERCIAL DISTRICT 19 **ZONING CONTROL TABLE** 20 Pacific Avenue § References Controls No. **Zoning Category** 21 \* \* \* \* \* \* \* \* \* \* \* \* \* \* \* 22 P-if-recessed 3 ft.; 23 732.26 Walk-Up Facility § 790.140 C if not recessed <u>§ 145.2(b)</u> 24 \* \* \* \* \* \* \* \* \* \* \* \* \* \* \* 25

1	No.	Zoning Category	§Referen ces	Pacific Avenue		
1				Contro	ols by S	Story
2			§ 790.118	1st	2nd	3rd+
3	* * * *	* * * *	* * * *	* * * *	* * * *	* * * *
4	732.49	Financial Service	§ 790.110	<u>P</u> C		
5	* * * *	* * * *	* * * *	* * * *	* * * *	* * * *

# 7 8

9

## SEC. 733. UPPER MARKET STREET NEIGHBORHOOD COMMERCIAL TRANSIT

## **DISTRICT ZONING CONTROL TABLE**

No.	Zoning Category	§ References	Upper Market Street Transit Controls
* * * *	* * * *	* * * *	* * * *
733.26	Walk-Up Facility	§ 790.140	P- <i>if recesse</i> ft.; C if not recessed § 145.2(b)
* * * *	* * * *	* * * *	* * * *

1

No.	Zoning Category	§ References	Upper Mar	ket Street Transi
			Controls I	by Story
		§ 790.118	1st	2nd 3rd+
* * * *	* * * *	* * * *	* * * *	* * * * * * * * *
733.49	Financial Service	§ 790.110	<u>С</u> Р <i>С</i>	с -
	* * * *	* * * *	* * * *	* * * * * * * * *

24

## SEC. 733A. NEIGHBORHOOD COMMERCIAL TRANSIT CLUSTER DISTRICT NCT-1

**ZONING CONTROL TABLE** 

			NCT-1
No.	Zoning Category	§ Referenc es	Controls
* * * *	* * * *	* * * *	* * * *
733A.26	Walk-Up Facility	§ 790.140	P <del>if recessed 3 ft.;</del> <del>C if not recessed</del>
* * * *	* * * *	* * * *	* * * *

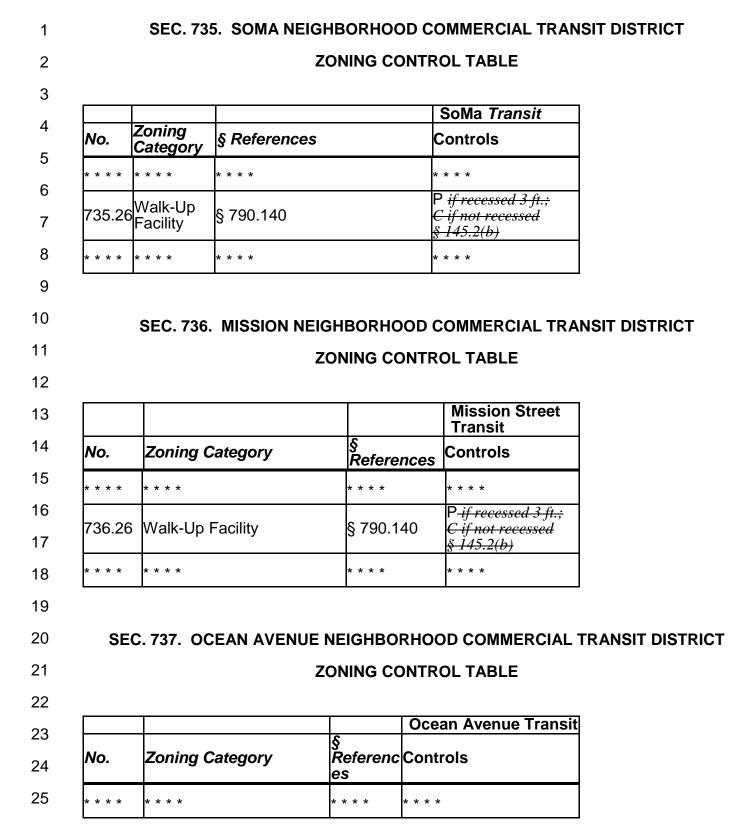
#### SEC. 734. SMALL-SCALE NEIGHBORHOOD COMMERCIAL TRANSIT DISTRICT NCT-2

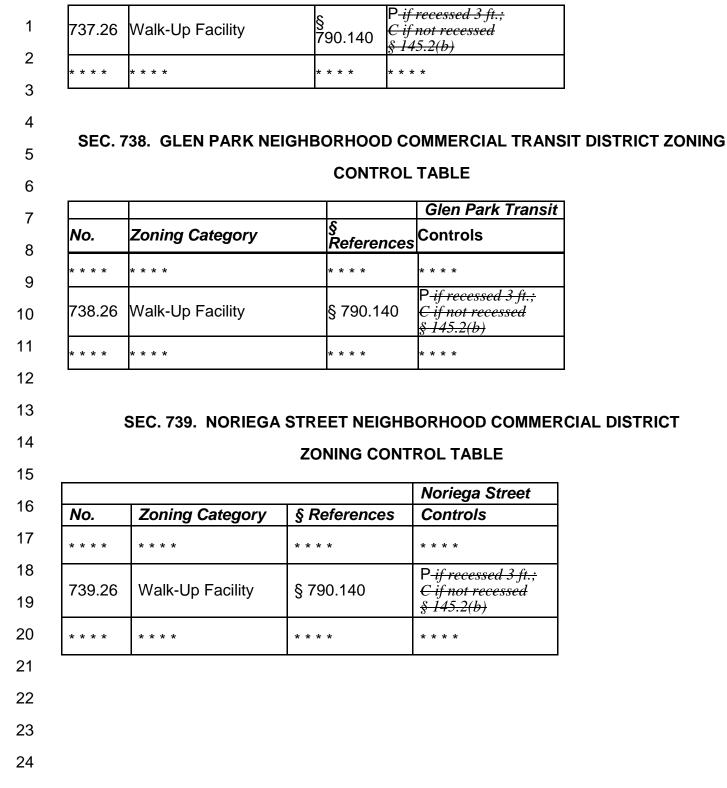
**ZONING CONTROL TABLE** 

No.	Zoning Category	§ References	NCT-2 Controls
* * * *	* * * *	* * * *	* * * *
734.26	Walk-Up Facility	§ 790.140	P <del>if recessed 3 ft</del> C if not recessed <del>§ 145.2(b)</del>
* * * *	* * * *	* * * *	* * * *

- . .

- \_\_\_





2

9

10

11

## SEC. 740. IRVING STREET NEIGHBORHOOD COMMERCIAL DISTRICT

- 3 Irving Street Zoning Category No. § References **Controls** 4 \* \* \* \* \* \* \* \* \* \* \* \* \* \* \* \* 5 P-*if recessed 3 ft.;* 6 Walk-Up Facility 740.26 § 790.140 C if not recessed <u>§ 145.2(b)</u> 7 \* \* \* \* \* \* \* \* \* \* \* \* \* \* \* \* 8
- ZONING CONTROL TABLE

### SEC. 741. TARAVAL STREET NEIGHBORHOOD COMMERCIAL DISTRICT

#### ZONING CONTROL TABLE

			Taraval Street
No.	Zoning Category	§ References	Controls
* * * *	* * * *	* * * *	* * * *
741.26	Walk-Up Facility	§ 790.140	P-if recessed 3 ft.; C if not recessed § 145.2(b) )
* * * *	* * * *	* * * *	* * * *

18

19

20

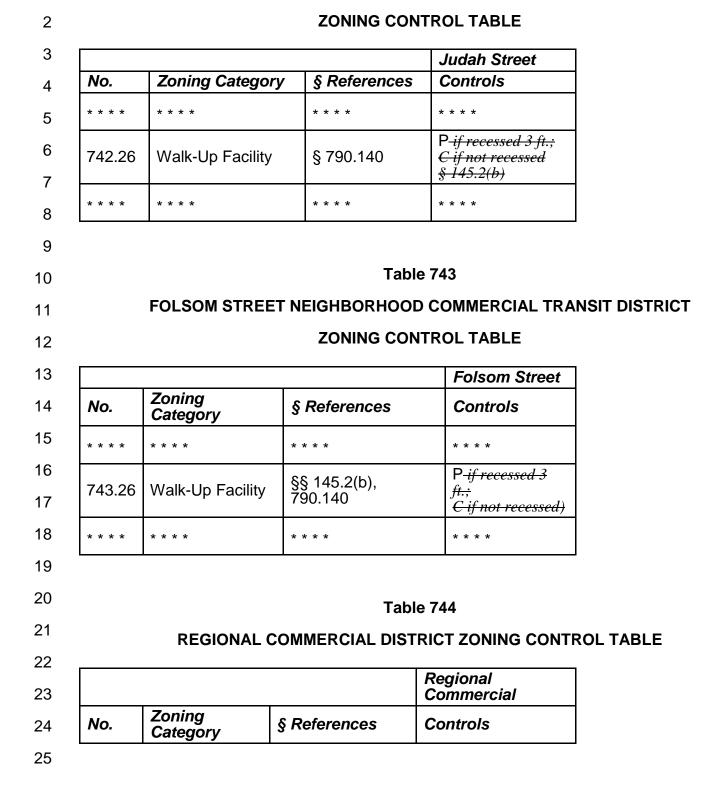
21

22

23

24

### SEC. 742. JUDAH STREET NEIGHBORHOOD COMMERCIAL DISTRICT



Supervisor Mar BOARD OF SUPERVISORS

1	* * * *	* * * *	* * * *	* * * *
2	744.26	Walk-Up Facility	§§ 145.2(b), 790.140	P <del>if recessed 3 ft.;</del> <del>Cif not recessed</del>
3	* * * *	* * * *	* * * *	* * * *
4				

6

7

## SEC. 745. EXCELSIOR OUTER MISSION STREET NEIGHBORHOOD COMMERCIAL DISTRICT ZONING CONTROL TABLE

			Excelsior Outer Mission Street
No.	Zoning Category	§ References	Controls
* * * *	* * * *	* * * *	* * * *
745.26	Walk-Up Facility	§§ 145.2(b), 790.140	P- <i>if recessed 3 ft.;</i> C if not recessed
* * * *	* * * *	* * * *	* * * *

14

15 Section 6. The Planning Code is hereby amended by revising Section 145.2 to read as

16 follows:

## 17 SEC. 145.2. OUTDOOR ACTIVITY AREAS AND WALK-UP FACILITIES IN NC DISTRICTS.

The following provisions governing outdoor activity areas *and walk-up facilities* shall
apply in NC Districts.

*(a) Outdoor Activity Areas.* In order to provide for limited commercial outdoor activity
 areas, which promote active street life, but do not detract from the livability of surrounding
 uses, outdoor activity areas, as defined in Section 790.70 of this Code, in NC Districts shall be
 regulated below, except in the Outer Clement Street Neighborhood Commercial District,
 where outdoor activity areas shall be a principal permitted use if they existed prior to 1985.

These provisions shall not apply to those uses excepted from the requirement for location in
 an enclosed building, as set forth in Section 703.2(b) of this Code.

3 (a) (1) An outdoor activity area operated by a commercial use is permitted as a
4 principal use if located outside a building and contiguous to the front property line of the lot on
5 which the commercial use is located.

In NC-S Districts, an outdoor activity area is permitted as a principal use if located
within the boundaries of the property and in front of the primary facades which contain
customer entrances and if it does not obstruct pedestrian traffic flow between store entrances
and parking facilities.

10 (b) (2) An outdoor activity area which does not comply with the provisions of
 11 Paragraph 1 of this Subsection is permitted as a conditional use, subject to the provisions set
 12 forth in Sections 316 through 316.8 of this Code.

In addition to the criteria of Section 303(c) of this Code, the City Planning Commission
shall find that:

15 (1)—(A) The nature of the activity operated in the outdoor activity area is
 16 compatible with surrounding uses;

17 (2) (B) The operation and design of the outdoor activity area does not 18 significantly disturb the privacy or affect the livability of adjoining or surrounding residences; 19 (3) - (C)The hours of operation of the activity operated in the outdoor 20 activity area are limited so that the activity does not disrupt the viability of surrounding uses. (b) Walk-up Facilities. In order to maintain free flows of pedestrian circulation in the 21 Neighborhood Commercial Districts, walk-up facilities, as defined in Section 790.140 of this Code, 22 23 shall be regulated in all NC Districts as provided below: 24 - (1) A walk-up facility operated by a commercial use is permitted as a principal use if:

25

1	(A) Recessed at least three feet from the property line of the lot on which the commercial use is
2	located; and
3	(B) Where a vehicular circulation area or parking area separates the building from the property
4	line, the walk-up facility is designed and located so that the users of the facility do not impede
5	pedestrian circulation on the lot nor create conflicts between pedestrian and vehicular circulation
6	flows; or
7	(C) The proposed walk-up facility is located on a block frontage which is totally in a
8	Neighborhood Commercial District.
9	(2) A walk-up facility which does not comply with the provisions of Paragraph 1 of this Subsection
10	is permitted only upon approval of a conditional use application pursuant to the provisions set forth in
11	Sections 316 through 316.8 of this Code.
12	
13	Section 7. The Planning Code is hereby amended by moving the provisions in Section
14	703.3 to new Section 303.1 and revising those provisions, and amending Section 703.3 to
15	read as follows:
16	SEC. 703.3. FORMULA RETAIL USES.
17	(a) The Formula Retail controls set forth in Section 303.1 of this Code apply to all
18	Neighborhood Commercial Districts in Article 7 of this Code. (a) Findings. The findings for
19	Formula Retail controls are set forth in Section 303.1.
20	(1) San Francisco is a city of diverse and distinct neighborhoods identified in large part
21	by the character of their commercial areas.
22	(2) San Francisco needs to protect its vibrant small business sector and create a
23	supportive environment for new small business innovations. One of the eight Priority Policies of the
24	City's General Plan resolves that "existing neighborhood-serving retail uses be preserved and
25	

1	enhanced and future opportunities for resident employment in and ownership of such businesses
2	enhanced."
3	(3) Retail uses are the land uses most critical to the success of the City's commercial
4	<del>districts.</del>
5	(4) Formula retail businesses are increasing in number in San Francisco, as they are in
6	cities and towns across the country.
7	(5) Money earned by independent businesses is more likely to circulate within the local
8	neighborhood and City economy than the money earned by formula retail businesses which often have
9	corporate offices and vendors located outside of San Francisco.
10	(6) Formula retail businesses can have a competitive advantage over independent
11	operators because they are typically better capitalized and can absorb larger startup costs, pay more
12	for lease space, and commit to longer lease contracts. This can put pressure on existing businesses and
13	potentially price out new startup independent businesses.
14	(7) San Francisco is one of a very few major urban centers in the State in which
15	housing, shops, work places, schools, parks and civic facilities intimately co-exist to create strong
16	identifiable neighborhoods. The neighborhood streets invite walking and bicycling and the City's mix of
17	architecture contributes to a strong sense of neighborhood community within the larger City
18	community.
19	(8) Notwithstanding the marketability of a retailer's goods or services or the visual
20	attractiveness of the storefront, the standardized architecture, color schemes, decor and signage of
21	many formula retail businesses can detract from the distinctive character of certain Neighborhood
22	Commercial Districts.
23	(9) The increase of formula retail businesses in the City's neighborhood commercial
24	areas, if not monitored and regulated, will hamper the City's goal of a diverse retail base with distinct
25	neighborhood retailing personalities comprised of a mix of businesses. Specifically, the unregulated

1	and unmonitored establishment of additional formula retail uses may unduly limit or eliminate business
2	establishment opportunities for smaller or medium-sized businesses, many of which tend to be non-
3	traditional or unique, and unduly skew the mix of businesses towards national retailers in lieu of local
4	or regional retailers, thereby decreasing the diversity of merchandise available to residents and
5	visitors and the diversity of purveyors of merchandise.
6	(10) If, in the future, neighborhoods determine that the needs of their Neighborhood
7	Commercial Districts are better served by eliminating the notice requirements for proposed formula
8	retail uses, by converting formula retail uses into conditional uses in their district, or by prohibiting
9	formula retail uses in their district, they can propose legislation to do so.
10	(b) Formula Retail Use. Formula retail use is hereby defined in Section 303.1. as a type
11	of retail sales activity or retail sales establishment which, along with eleven or more other retail sales
12	establishments located, maintains two or more of the following features: a standardized array of
13	merchandise, a standardized facade, a standardized decor and color scheme, a uniform apparel,
14	standardized signage, a trademark or a servicemark.
15	(1) Standardized array of merchandise shall be defined as 50% or more of in-stock
16	merchandise from a single distributor bearing uniform markings.
17	(2) Trademark shall be defined as a word, phrase, symbol or design, or a combination
18	of words, phrases, symbols or designs that identifies and distinguishes the source of the goods from one
19	party from those of others.
20	(3) Servicemark shall be defined as word, phrase, symbol or design, or a combination
21	of words, phrases, symbols or designs that identifies and distinguishes the source of a service from one
22	party from those of others.
23	(4) Decor shall be defined as the style of interior finishings, which may include but is
24	not limited to, style of furniture, wallcoverings or permanent fixtures.
25	

1	(5) Color Scheme shall be defined as selection of colors used throughout, such as on
2	the furnishings, permanent fixtures, and wallcoverings, or as used on the facade.
3	(6) Facade shall be defined as the face or front of a building, including awnings,
4	looking onto a street or an open space.
5	(7) Uniform Apparel shall be defined as standardized items of clothing including but
6	not limited to standardized aprons, pants, shirts, smocks or dresses, hat, and pins (other than name
7	tags) as well as standardized colors of clothing.
8	(8) Signage shall be defined as business sign pursuant to Section 602.3 of the Planning
9	Code.
10	(c) "Retail Sales Activity or Retail Sales Establishment" shall include the uses defined in Section
11	<del>303(i)(2) of this Code.</del>
12	(d) Formula Retail Uses Permitted. Any use permitted in certain districts defined in Section
13	303(i)(5)(A), which is also a "formula retail use" as defined in this Seciton, is hereby permitted.
14	(b) Formula Retail Uses Permitted. Any use permitted in a Neighborhood Commercial
15	District that is a "Formula Retail use" as defined in Section 303.1 of this Code is hereby
16	permitted.
17	(e) Formula Retail Use Prohibited. Notwithstanding subsection (d), certain districts may
18	prohibit formula retail uses or a subset of formula retail uses as described in Section 303(i)(5).
19	(f) Conditional Uses. Notwithstanding subsections (d) or (e), a Conditional Use Authorization
20	shall be required for a formula retail use in the zoning districts listed in Section 303(i)(4) unless
21	explicitly exempted. Additional criteria to be used by the Planning Commission when considering
22	granting conditional use permits to formula retail uses in these districts are listed in Section 303(i).
23	(g) Neighborhood Commercial Notification and Design Review. After the effective date of this
24	Ordinance, any building permit application for a use permitted in a Neighborhood Commercial
25	

1	District which is also a "formula retail use" as defined in this section shall be subject to the
2	Neighborhood Commercial Notification and Design Review Procedures of Section 312 of this Code.
3	(h) Discretionary Review Guidelines. The Planning Commission shall develop and adopt
4	guidelines which it shall employ when considering any request for discretionary review made pursuant
5	to this Section. These guidelines shall include but are not limited to consideration of the following
6	factors:
7	(1) Existing concentrations of formula retail uses within the Neighborhood Commercial
8	<del>District.</del>
9	(2) Availability of other similar retail uses within the Neighborhood Commercial
10	<del>District.</del>
11	(3) Compatibility of the proposed formula retail use with the existing architectural and
12	aesthetic character of the Neighborhood Commercial District.
13	(4) Existing retail vacancy rates within the Neighborhood Commercial District.
14	(5) Existing mix of Citywide-serving retail uses and neighborhood-serving retail uses
15	within the Neighborhood Commercial District.
16	(i) Determination of Formula Retail Use. After the effective date of this Ordinance, in those
17	areas in which "formula retail uses" are prohibited, any building permit application determined by the
18	City to be for a "formula retail use" that does not identify the use as a "formula retail use" is
19	incomplete and cannot be processed until the omission is corrected. Any building permit approved
20	after the effective date of this Ordinance that is determined by the City to have been, at the time of
21	application, for a "formula retail use" that did not identify the use as a "formula retail use" is subject
22	to revocation at any time.
23	After the effective date of this Ordinance, in those areas in which "formula retail uses" are
24	subject to the Neighborhood Commercial Notification and Design Review provisions of subsection (g),
25	any building permit application determined by the City to be for a "formula retail use" that does not

1	identify the use as a "formula retail use" is incomplete and cannot be processed until the omission is
2	corrected. After the effective date of this Ordinance, any building permit approved that is determined
3	by the City to be for a "formula retail use" that does not identify the use as a "formula retail use" must
4	complete the Neighborhood Commercial Notification and Design Review required in subsection (g).
5	If the City determines that a building permit application or building permit subject to this
6	Section of the Code is for a "formula retail use," the building permit applicant or holder bears the
7	burden of proving to the City that the proposed or existing use is not a "formula retail use."
8	
9	Section 8. The Planning Code is hereby amended by revising Section 703.4 to read as
10	<u>follows:</u>
11	SEC. 703.4. CONDITIONAL USE AUTHORIZATION FOR FORMULA RETAIL USES.
12	(a) This Ordinance shall be known as the Small Business Protection Act.
13	(b) Notwithstanding Section 703.3( <u>b</u> d) and except for Section <u>303.1(f)</u> 703.3(e),
14	establishment of a formula retail use, as defined in Section 303.1703.3, in any Neighborhood
15	Commercial District, as identified in Article 7, shall require conditional use authorization
16	pursuant to the criteria of Sections 303(c) and 303.1(i) and be subject to the terms of Sections
17	<del>703.3<u>303.1(g</u>)</del> and ( <u>h</u> i).
18	(c) Nothing herein shall preclude the Board of Supervisors from adopting more
19	restrictive provisions for conditional use authorization of formula retail use or prohibiting
20	formula retail use in any Neighborhood Commercial District.
21	
22	Section 89. The Planning Code is hereby amended by moving the provisions in
23	Section 803.6 to new Section 303.1 and revising those provisions, and revising Section 803.6
24	to read as follows:

1	SEC. 803.6. FORMULA RETAIL USES IN <u>ARTICLE 8 DISTRICTS THE MUG</u>
2	DISTRICT, UMU DISTRICT, CHINATOWN MIXED USE DISTRICTS AND IN THE WESTERN
3	SOMA SPECIAL USE DISTRICT.
4	The Formula Retail controls set forth in Section 303.1 of this Code apply to Article 8
5	Districts. (a) Findings. The findings for Formula Retail controls are set forth in Section 303.1.
6	(1) San Francisco is a city of diverse and distinct neighborhoods identified in large part by
7	the character of their commercial areas.
8	(2) San Francisco needs to protect its vibrant small business sector and create a
9	supportive environment for new small business innovations. One of the eight Priority Policies of the
10	City's General Plan resolves that "existing neighborhood-serving retail uses be preserved and
11	enhanced and future opportunities for resident employment in and ownership of such businesses
12	enhanced."
13	(3) Retail uses are the land uses most critical to the success of the City's commercial
14	<del>districts.</del>
15	(4) Formula retail businesses are increasing in number in San Francisco, as they are in
16	cities and towns across the country.
17	— (5) Money earned by independent businesses is more likely to circulate within the local
18	neighborhood and City economy than the money earned by formula retail businesses which often have
19	corporate offices and vendors located outside of San Francisco.
20	<u>(6) Formula retail businesses can have a competitive advantage over independent</u>
21	operators because they are typically better capitalized and can absorb larger startup costs, pay more
22	for lease space, and commit to longer lease contracts. This can put pressure on existing businesses and
23	potentially price out new startup independent businesses.
24	— (7) San Francisco is one of a very few major urban centers in the State in which housing,
25	shops, work places, schools, parks and civic facilities intimately co-exist to create strong identifiable

architecture contributes to a strong sense of neighborhood community within the larger City 2 3 community. (8) Notwithstanding the marketability of a retailer's goods or services or the visual 4 attractiveness of the storefront, the standardized architecture, color schemes, decor and signage of 5 6 many formula retail businesses can detract from the distinctive character of certain neighborhood 7 commercial and mixed use districts. 8 (9) The increase of formula retail businesses in the City's neighborhood commercial areas, 9 if not monitored and regulated, will hamper the City's goal of a diverse retail base with distinct neighborhood retailing personalities comprised of a mix of businesses. Specifically, the unregulated 10 and unmonitored establishment of additional formula retail uses may unduly limit or eliminate business 11 12 establishment opportunities for smaller or medium-sized businesses, many of which tend to be non-13 traditional or unique, and unduly skew the mix of businesses towards national retailers in lieu of local or regional retailers, thereby decreasing the diversity of merchandise available to residents and 14 15 visitors and the diversity of purveyors of merchandise. (b) Formula Retail Uses. 16 (1) Formula Retail Uses Permitted as a Conditional Use. Section 303.1 sets 17 18 forth the requirements for conditional use authorization for Formula Retail uses within Article 8 districts. are permitted in the MUG District, UMU District, Western SoMA Special Use District, the 19 20 Chinatown Community Business District and the Chinatown Residential Neighborhood Commercial 21 District only as a conditional use. When considering an application for a conditional use permit under this Section, the Planning Commission shall consider the criteria defined in Section 303(i) of this Code. 22 23 (2) Formula Retail Uses Prohibited. The establishment of new Formula Retail uses within Article 8 districts may be prohibited, as set forth in Section 303.1. in the Chinatown 24

neighborhoods. The neighborhood streets invite walking and bicycling and the City's mix of

25

1

1 Visitor Retail District is prohibited. The establishment of new Restaurant or Lim	<del>ited-Restaurant uses</del>
---	---------------------------------

- 2 that are also defined as formula retail in any Chinatown Mixed Use Districts is prohibited.
- 3 (c) Formula Retail Use Defined. Formula retail use is hereby defined in Section 303.1.
   4 *as a type of retail sales activity or retail sales establishment which, along with eleven or more other*
- 5 retail sales establishments located in the United States, maintains two or more of the following
- 6 *features: a standardized array of merchandise, a standardized façade, a standardized décor and color*
- 7 scheme, a uniform apparel, standardized signage, a trademark or a servicemark.
- 8 (1) Standardized array of merchandise shall be defined as 50% or more of in-stock
   9 merchandise from a single distributor bearing uniform markings.
- 10 (2) Trademark shall be defined as a word, phrase, symbol or design, or a combination
- 11 *of words, phrases, symbols or designs that identifies and distinguishes the source of the goods from one*
- 12 *party from those of others.*
- 13 (3) Servicemark shall be defined as word, phrase, symbol or design, or a combination
   14 of words, phrases, symbols or designs that identifies and distinguishes the source of a service from one
   15 party from those of others.

#### 16 *(4) Decor shall be defined as the style of interior finishings, which may include but is*

- 17 *not limited to, style of furniture, wallcoverings or permanent fixtures.*
- 18 (5) Color Scheme shall be defined as selection of colors used throughout, such as on
   19 the furnishings, permanent fixtures, and wallcoverings, or as used on the facade.
- 20 (6) Facade shall be defined as the face or front of a building, including awnings,
- 21 *looking onto a street or an open space.*
- 22 (7) Uniform Apparel shall be defined as standardized items of clothing including but
- 23 *not limited to standardized aprons, pants, shirts, smocks or dresses, hat, and pins (other than name)*
- 24 *tags) as well as standardized colors of clothing.*
- 25

1	(8) Signage shall be defined as business sign pursuant to Section 602.3 of the Planning
2	<del>Code.</del>
3	(9) "Retail Sales Activity or Retail Sales Establishment" shall include the uses defined
4	<i>in Section 303(i)(2).</i>
5	(d) Determination of Formula Retail Use. Section 303.1 establishes the process for
6	correcting omissions on any application for an entitlement, permit or other action determined
7	by the City to be a Formula Retail use that does not identify the use as a Formula Retail use.
8	If the City determines that a building permit application or building permit subject to this section of the
9	Code is for a "formula retail use," the building permit applicant or holder bears the burden of proving
10	to the City that the proposed or existing use is not a "formula retail use."
11	(e) <b>Permit Application Processing.</b> After the effective date of this ordinance, any building
12	permit application determined by the City to be for a "formula retail use" that does not identify the use
13	as a "formula retail use" is incomplete and cannot be processed until the omission is corrected.
14	
15	Section <u>910</u> . The Planning Code is amended by revising Section 350 <del>(g)</del> to read as
16	follows:
17	SEC. 350. FEES, GENERAL
18	Fees shall be imposed in order to compensate the Planning Department for the cost of
19	processing applications and for the development and revision of land use controls. Fees shall
20	be charged and collected as indicated for each class of application, permit, filing request or
21	activity listed in Sections 351 through <u>358360</u> below.
22	* * * *
23	(g) Fee Adjustments.
24	(1) The Controller will annually adjust the fee amounts specified in Sections 350-
25	358360 by the two-year average consumer price index (CPI) change for the San

1	Fra	nci	sco/	/Sar	n Jo	se l	Prim	nary	Me	tropc	olitan	Sta	tisti	cal Area (PMSA). For a listing of the
2	Dep	part	me	nt's	cur	rent	fee	s in	clus	sive o	f anr	nual	ind	exing for inflation, reference the Schedule of
3	Арр	olica	atio	n Fe	es	ava	ilab	le o	n th	e De	partn	nen	t we	bsite.
4			* * *	* *										
5														
6			Sec	ctior	ո <del>1</del> 6	9 <u>11</u> .	Th	e Pl	ann	ing C	Code	is a	imei	nded by adding new Sections 359 and 360 to
7	rea	d a	s fo	llow	s:									
8	<u>SE</u>	C. 3	<u>59.</u>	EC	ON	OMI	IC II	MP.	A <i>CT</i>	STU	DYF	OR	LA	RGE SCALE RETAIL USE.
9			The	e fee	to i	revie	ew a	n ec	onoi	mic in	npact	stu	dy, a	s required by Section 303( <del>ji</del> ), shall be \$3,500.00,
10	<u>plus</u>	s an	y ad	lditi	onal	l tim	e an	d m	ateri	ials a	s set f	forth	ı in S	Section 350.
11														
12	<u>SE</u>	C. 3	60.	PE	<u>RF(</u>	ORM	IAN	CE	REV	VIEW	FOF	<u> </u>	ORN.	IULA RETAIL USE.
13			The	e fee	to j	prov	ide j	perfe	orm	ance i	reviev	v for	r Fo	rmula Retail uses as required by Section 303.1
14	<u>sha</u>	ll be	e the	e sta	nda	rd b	uildi	ing p	perm	it fee	, plus	tim	e an	d materials as set forth in Section 350(c).
15														
16			Sec	ctior	<del>11</del> ו	<u>-12</u> .	Th	e Pl	ann	ing C	code	is a	imei	nded by revising Section 209.8 to read as
17	follo	ows	5:											
18	SE	C. 2	209.	8. C	ON	ИМЕ	ERC	IAL	ES	ТАВ	LISH	ME	NTS	S IN R DISTRICTS.
19	RH		RH											
20	-1		-1			RM				RTO				
21	(D)	-1	(S)		-3	-1	-2	-3	-4		-M	-3	-4	
22														SEC. 209.8. COMMERCIAL
23														ESTABLISHMENTS.
24												Ρ	Ρ	(a) Except for massage establishments as
25														noted in Section 218.1, retail, personal

Supervisor Mar BOARD OF SUPERVISORS

	 	-	 	 			-	
1								service or other commercial establishment
2								is permitted as a principal use on the
3								ground floor or below of a building if
4								permitted as a principal use on the ground
5								floor in an NC-3 District, unless otherwise
6								specified in this Code.
7								(b) Except for massage establishments
8								as noted in Section 218.1, retail, personal
9								service or other commercial establishment
10								is permitted as a conditional use on the
11						С	С	ground floor or below of a building if
12								permitted as a conditional use on the
13								ground floor in an NC-3 District, unless
14								otherwise specified in this Code.
15								(c) Except for massage establishments
16								as noted in Section 218.1, retail, personal
17								service or other commercial establishment
18								is permitted as a conditional use above the
19						С	С	ground floor of a building if permitted as a
20								principal or conditional use on the ground
21								floor in an NC-3 District, unless otherwise
22								specified in this Code.
23		1						(d) Formula Retail Use, as defined in
24						С	С	Section $\frac{703.3(b)}{303.1}$ of this Code.
25		1				<u> </u>	1	

								1	1	T	1	-	1	1
1														(e) Any use meeting the standards and
2								Ρ	Р	Р	Р			limitations set forth in Section 231: Limited
3														Corner Commercial Uses in RTO Districts.
4														(f) Non-residential use exceeding 6,000
5												С	С	gross square feet.
6														(g) Liquor Store on the ground floor, as
7												Р	Р	defined in Section 790.55 of this Code,
8														unless otherwise specified in this Code.
9														(h) Drive-up Facility, as defined in
10														Section 790.30 of this Code.
11														(i) Walk-up Facility, as defined in Section
12														790.140 of this Code, <i>is permitted as a</i>
13												Ρ	Ρ	principle use on the ground floor if recessed 3
14														<i>feet; requires a conditional use if not recessed</i> .
15														(j) Outdoor Activity Area, as defined in
16												Р	Р	Section 790.70 of this Code, if in front;
17														requires a conditional use if elsewhere.
18								l				l	1	<u> </u>
19			Sec	tion	1 <u>12</u>	13.	Th	e P	lanr	nina (	Code	is a	me	nded by revising Section 212 to read as
20	follo					<u> </u>								
21				ΑΓ	DDI.	τιο	ΝΑΙ	R	EQI	JIRE	MEN	тs	FO	R USES IN CERTAIN C AND M DISTRICTS.
22														nitted uses indicated in Sections 215 through
23	227						-							ts contained in this Section 212.
24	/	511			J.						90			
25														

(a) Uses in Enclosed Buildings. In C-2 Districts, all permitted uses, and all storage, 1 2 servicing, fabricating, processing or repair uses accessory thereto, shall be conducted within 3 enclosed buildings, with the exceptions of: (1) Those uses indicated by an asterisk (\*) in the column for the district; 4 5 Accessory off-street parking and loading areas where permitted; 6 Accessory outdoor dining areas where permitted; 7 (4) Accessory recreation areas where permitted; and, (5) Mobile Food Facilities as defined in Section 102.34. 8 9 (b) **Drive-up Facilities.** In C-3 Districts, a Drive-up Facility, as defined in Section 790.30 of this Code, shall not be permitted. 10 (c) Required Ground-floor Commercial Frontage in C-3 Districts. 11 (1) **Purpose.** The purpose of this section is to assure continuity of retail and 12 13 consumer service uses in the C-3-R District, and in other important commercial streets in C-3 14 Districts. (2) Applicability. 15 16 (A) In the C-3-R District, along any block frontage that is entirely within 17 such district or partly in such district and partly in the C-3-O District, where such block 18 frontage faces a street 40 feet or more in width: (B) On building frontages facing Destination Alleyways, as defined in the 19 20 Downtown Streetscape Plan; (C) Along any street frontage facing Market Street in all C-3 Districts 21 except the Van Ness and Market Downtown Residential Special Use District. 22 23 (3) Controls. (A) Ground Story. Permitted uses listed in Sections 218 and 221 shall 24 be located facing such street in the ground story of any building. At least 1/2 the total width of 25

any new or reconstructed building, parallel to and facing such street, shall be devoted at the
 ground story to entrances, show windows or other displays of such uses.

- (B) All Levels. All other permitted uses shall be located either on stories
  above or below the ground story or at a distance of not less than 20 feet behind each street
  frontage at the ground story. No more than 1/3 the width of any lot, parallel to and facing such
  street, shall be devoted to entrances to such other permitted uses.
- 7 (d) Hazardous, Noxious, or Offensive Uses Prohibited. No use listed as permitted
  8 in any C District or M-1 District shall include any use that is hazardous, noxious or offensive
  9 for reasons described in Section 202(c) of this Code.
- 10 (e) Formula Retail Uses. Formula Retail uses, as defined in Section 303.1, with frontage on
- 11 <u>Market Street between 6<sup>th</sup> Street and the intersection of Market Street and the intersection of Market</u>
- 12 <u>Street, 12<sup>th</sup> Street and Franklin Street, are subject to Conditional Use authorization as specified in</u>
- 13 <u>Sections 303 and 303.1.</u>
- 14
- 15 Section <u>1314</u>. The Planning Code is amended by revising Section 218 to read as 16 follows:
- 17 SEC. 218. RETAIL SALES AND PERSONAL SERVICES.

.,		-	•	•				/				-		
18 19	C- 2	3-	C-3- O (SD)	3-	C-3- G	C- 3-S	C- M	M-1	M-2	PDR-1-G	PDR-1-D	PDR- 1-B	PDR-2	
20														SEC. 218.
21														RETAIL SALES
22														AND PERSONAL
23														SERVICES.
24														The uses
25														specified in this

		1	r	1		1	r —	<u>г</u>				1		
1														Section shall not
2														include any use
3														first specifically
4														listed in a
5														subsequent
6														Section of this
7														Code.
8											P, under			
9										P, under	5,000 gsf per lot; C			(a) Retail business or
10										2,500 gsf per lot; C	above for			personal service
11										above for	Grocery stores, as			establishment.
12										stores, as	defined in Section			*Subject to the limitations of
13										defined in Section	790.102 (a) and			Section <u>121.6 and</u> 121.8
14										790.102 (a) and	Health			
15										Health club,	club, fitness,		P, under 2,500	<u>#C for the</u> <u>establishment of</u>
16	Ρ	Ρ	Р	Р	P <u>,</u> #	Ρ	Ρ	Ρ	Р	gymna-	gymna- sium, or		gsf per lot*#	<u>new Formula Retail</u> use, as described in
17										sium, or exercise	exercise	90.		Section 303.1, with
18										facility when	facility when			<u>frontage on Market</u> <u>Street between 6<sup>th</sup></u>
19										equipment	including equip-			<u>Street and the</u> intersection of
20										for weight-	ment and space for			Market Street and the intersection of
21										111111111111111111111111111111111111111	weight-			Market Street, 12 <sup>th</sup>
22										vascular activities	lifting and cardio-			<u>Street and Franklin</u> <u>Street.</u>
23											vascular activities			
24	I	I	1	1	1	1	<u>ı</u>	1	L	<u> </u>	1	I	I	

## 25

Supervisor Mar BOARD OF SUPERVISORS

## Section 1415. The Planning Code is amended by revising Section 219 to read as

## 2 follows:

1

## 3 **SEC. 219. OFFICES.**

5	_		_												
4	C- 1	-С- 2	C- 3- 3-	C-3- O(SD)	C- 3- R	C- 3-	C- 3- S	C- M	M- 1	М- 2	PDR-1-G	PDR-1-D	PDR- 1-B	PDR- 2	
5			0	( )	к	G	5								SEC. 219. OFFICES.
6											NP, unless	NP, unless			(a) Professional and
7											in a	in a			business offices, as
1											designated	designated			defined in 890.70, not
8	Ρ	Ρ	Ρ	Р	<b>₽</b> #	Ρ	Ρ	Ρ	Ρ	Ρ	landmark	landmark building. P in	P*#	P*#	more than 5,000 gross square feet in
9											designated	designated			size and offering on-
											landmark	landmark			site services to the
10											buildings.	buildings.			general public.
11											NP, unless	NP, unless			(b) Professional and
12											in a designated	in a designated			business offices, as defined in 890.70,
12				_	_	_	_		_	_	landmark	landmark			larger than 5,000
13	P	Ρ	Ρ	Р	C <u></u> #	Ρ	Ρ	Ρ	Ρ	Ρ		building. P in			gross square feet in
14											designated	designated			size and offering on-
14											landmark	landmark			site services to the
15											buildings.	buildings.			general public.
16															(c) Other professional and business offices,
															as defined in 890.70,
17															above the ground
18											NP, unless	NP, unless			floor. In the C-3-R
19											in a	in a			District, in addition to the criteria set forth in
19											designated	designated	Р	Р	Section 303, approval
20	Ρ	Ρ	Ρ	Р	C <u>#</u>	Ρ	Ρ	Ρ	Ρ	Ρ	landmark	landmark building. P in	under 5 000		shall be given upon a
21											designated	designated			determination that the use will not detract
22											landmark	landmark			from the district's
22											buildings.	buildings.			primary function as
23															an area for
24															comparison shopper retailing and direct
05															consumer services.
25	L				•									I	

1 2 3 4 5	Ρ	Р	С	С	<u>#</u>	с	с	Р	Р	Р	NP, unless in a designated landmark building. P in designated landmark buildings.	-	5,000	(d) Other professional and business offices, as defined in 890.70 at or below the ground floor.
6														Subject to limitations of Section 121.8.
7														<u>#C for the establishment</u> of new Formula Retail
8														use, as described in Section 303.1, with
9														<u>frontage on Market</u> Street between 6 <sup>th</sup> Street
10														and the intersection of Market Street and the
11														intersection of Market
12														Street, 12 <sup>th</sup> Street and <u>Franklin Street.</u>
13											•			

Section 45<u>16</u>. Effective Date. This ordinance shall become effective 30 days after
 enactment. Enactment occurs when the Mayor signs the ordinance, the Mayor returns the
 ordinance unsigned or does not sign the ordinance within ten days of receiving it, or the Board
 of Supervisors overrides the Mayor's veto of the ordinance. <u>This ordinance shall not apply to</u>
 <u>any complete application for a proposed Formula Retail use that was submitted to the City</u>
 <u>Planning Department on or before October 24, 2014.</u>

20

Section <u>4617</u>. Scope of Ordinance. In enacting this ordinance, the Board of
 Supervisors intends to amend only those words, phrases, paragraphs, subsections, sections,
 articles, numbers, punctuation marks, charts, diagrams, or any other constituent parts of the
 Municipal Code that are explicitly shown in this ordinance as additions, deletions, Board

25

Supervisor Mar BOARD OF SUPERVISORS

1	amendment additions, and Board amendment deletions in accordance with the "Note" that
-	

- 2 appears under the official title of the ordinance.
- 3

7

- <u>Section 18. The Municipal Code is hereby amended to revise the following Sections by</u>
   <u>revising citations to provisions of the Planning Code to correspond to the Planning Code</u>
   amendments shown in this ordinance:
- <u>Code</u> **Section** Planning Number of **Replacement** 8 Code Times Citation **Section Planning** 9 Cited Code <u>Therein</u> **Citation** 10 Appears 11 Planning <u> 710 – Table</u> <u>145.2(a)</u> 1 <u>145.2</u> 12 145.2 Planning 711 - Table 145.2(a) 1 712 - Table 1 13 Planning 145.2(a) 145.2 713 - Table 1 <u>145.2</u> **Planning** <u>145.2(a)</u> 14 1 Planning <u>714 - Table</u> <u>145.2(a)</u> <u>145.2</u> 145.2 Planning 715 - Table 145.2(a) 15 145.2 Planning 716 - Table 145.2(a) 16 <u>Planning</u> 145.2 717 - Table 145.2(a) 145.2(a) 145.2 Planning 718 - Table 17 145.2 Planning 719 - Table 145.2(a) 145.2(a) 145.2 18 Planning <u>720 - Table</u> Planning <u>721 - Table</u> <u>145.2(a)</u> 145.2 19 Planning 722 - Table 145.2(a) 145.2 723 - Table 145.2 Planning 145.2(a) 20 **Planning** 724 - Table 145.2(a) 145.2 21 145.2 Planning 725 - Table 145.2(a) 145.2 Planning <u>726 - Table</u> 145.2(a) 22 <u>727 - Table</u> 145.2(a) 145.2 Planning 23 **Planning** <u>728 - Table</u> <u>145.2(a)</u> <u>145.2</u> Planning <u>729 - Table</u> <u>145.2(a)</u> 145.2 24 730 - Table 145.2 Planning 145.2(a) Planning 731 - Table 145.2(a) 145.2 25

1	<u>Planning</u> Planning	<u>732 - Table</u> <u>733 - Table</u>	<u>145.2(a)</u> 145.2(a)	<u>1</u> 1	<u>145.2</u> 145.2
2	Planning	<u> 733A - Table</u>	<u>145.2(a)</u>	<u><u> </u></u>	145.2
3	<u>Planning</u> <u>Planning</u>	<u>734 - Table</u> <u>735 - Table</u>	<u>145.2(a)</u> <u>145.2(a)</u>	<u>1</u> <u>1</u>	<u>145.2</u> <u>145.2</u>
4	<u>Planning</u> Planning	<u>736 - Table</u> <u>737 - Table</u>	<u>145.2(a)</u> <u>145.2(a)</u>	<u>1</u>	<u>145.2</u> 145.2
5	Planning	<u> 738 - Table</u>	<u>145.2(a)</u>	<u><u> </u></u>	145.2
6	<u>Planning</u> Planning	<u>739 - Table</u> <u>740 - Table</u>	<u>145.2(a)</u> <u>145.2(a)</u>	<u>1</u> 1	<u>145.2</u> 145.2
7	Planning	<u>741 - Table</u>	<u>145.2(a)</u>	<u>1</u>	<u>145.2</u>
8	<u>Planning</u> <u>Planning</u>	<u>742 - Table</u> <u>743 - Table</u>	<u>145.2(a)</u> <u>145.2(a)</u>	<u>_</u>	<u>145.2</u> <u>145.2</u>
9	<u>Planning</u> Planning	<u>744 - Table</u> <u>745 - Table</u>	<u>145.2(a)</u> <u>145.2(a)</u>	<u>1</u> 1	<u>145.2</u> 145.2
10	Planning	<u>844 -Table</u>	<u>145.2(a)</u>	<u><u> </u></u>	<u>145.2</u>
11	<u>Planning</u> Planning	<u>845 - Table</u> <u>846 - Table</u>	<u>145.2(a)</u> <u>145.2(a)</u>	<u>1</u> 1	<u>145.2</u> 145.2
12	<u>Planning</u> Planning	<u>847 - Table</u> <u>909, 910, 911 - Tables</u>	<u>145.2(a)</u> 145.2(a)	<u>1</u>	<u>145.2</u> 145.2
13	<u>Planning</u>	<u>909, 910, 911 - Tables</u>	<u>145.2(b)</u>	<u>⊥</u>	<u>Delete</u>
14	<u>Planning</u> Administrative	<u>786(d)</u> 59.3	<u>303(i)</u> <u>303(i)</u>	<u>1</u> 1	<u>303.1</u> <u>303.1</u>
15	Public Works	<u>184.86.1(a)</u>	<u>303(i)</u>	<u>1</u>	303.1
16	<u>Planning</u> <u>Planning</u>	<u>803.2(b)(1)(B)</u> <u>234.1(c)(5)</u>	<u>303(i)</u> <u>303(i)</u>		<u>303.1</u> <u>303.1</u>
17	<u>Planning</u> <u>Planning</u>	<u>243(c)(9)(K)</u> <u>786(c)</u>	<u>303(i)</u> 303(i)(1)	<u>1</u> 1	<u>303.1</u> <u>303.1</u>
18	Planning	<u>786(e)</u>	<u>303(i)(3)</u>	<u> </u>	<u>303.1</u>
19	Public Works	<u>184.86.1(a)(1)</u>	<u>303(i)(4) and</u> <u>(5)</u>		<u>303.1</u>
20	<u>Planning</u> Planning	<u>604(h)</u> <u>303(l)(6)</u>	<u>303(I)</u> <u>303(I)</u>	<u>1</u> <u>1</u>	<u>303(k)</u> <u>303(k)</u>
21	Planning	711 - Specific Provisions	<u>303(o)</u>	<u>1</u>	<u>303(n)</u>
22	<u>Planning</u>	<u>Table</u> 712 - Specific Provisions	<u>303(o)</u>	<u>1</u>	<u>303(n)</u>
23	Planning	<u>Table</u> 713 - Specific Provisions	<u>303(o)</u>	<u>1</u>	<u>303(n)</u>
24	Planning	<u>Table</u> 714 - Specific Provisions	<u>303(o)</u>	_ <u>1</u>	<u>303(n)</u>
25		Table	<u>200(0/</u>	<b>≟</b>	<u>222(11)</u>

1	<u>Planning</u>	<u>715 - Specific Provisions</u> <u>Table</u>	<u>303(o)</u>	<u>1</u>	<u>303(n)</u>
2	<u>Planning</u>	<u>716 - Specific Provisions</u> Table	<u>303(o)</u>	<u>1</u>	<u>303(n)</u>
3	<u>Planning</u>	718 - Specific Provisions	<u>303(o)</u>	<u>1</u>	<u>303(n)</u>
4	Planning	<u>Table</u> <u>719 - Specific Provisions</u> Table	<u>303(o)</u>	<u>1</u>	<u>303(n)</u>
5	<u>Planning</u>	<u>Table</u> 720 - Specific Provisions	<u>303(o)</u>	<u>1</u>	<u>303(n)</u>
6	Planning	<u>Table</u> <u>721 - Specific Provisions</u> Table	<u>303(o)</u>	<u>1</u>	<u>303(n)</u>
7 8	<u>Planning</u>	<u>Table</u> <u>722 - Specific Provisions</u> Table	<u>303(o)</u>	<u>1</u>	<u>303(n)</u>
9	<u>Planning</u>	<u>Table</u> <u>723 - Specific Provisions</u>	<u>303(o)</u>	<u>1</u>	<u>303(n)</u>
10	<u>Planning</u>	<u>Table</u> <u>726 - Specific Provisions</u>	<u>303(o)</u>	<u>1</u>	<u>303(n)</u>
11	<u>Planning</u>	<u>Table</u> <u>727 - Specific Provisions</u>	<u>303(o)</u>	<u>1</u>	<u>303(n)</u>
12	<u>Planning</u>	<u>Table</u> <u>728 - Specific Provisions</u>	<u>303(o)</u>	<u>1</u>	<u>303(n)</u>
13	<u>Planning</u>	<u>Table</u> <u>730 - Specific Provisions</u>	<u>303(o)</u>	<u>1</u>	<u>303(n)</u>
14	<u>Planning</u>	<u>Table</u> <u>731 - Specific Provisions</u>	<u>303(o)</u>	<u>1</u>	<u>303(n)</u>
15 16	<u>Planning</u>	<u>Table</u> <u>733 - Specific Provisions</u>	<u>303(o)</u>	<u>1</u>	<u>303(n)</u>
17	<u>Planning</u>	<u>Table</u> <u>734 - Specific Provisions</u>	<u>303(o)</u>	<u>1</u>	<u>303(n)</u>
18	<u>Planning</u>	<u>Table</u> 735 - Specific Provisions	<u>303(o)</u>	<u>1</u>	<u>303(n)</u>
19	<u>Planning</u>	<u>Table</u> <u>736 - Specific Provisions</u>	<u>303(o)</u>	<u>1</u>	<u>303(n)</u>
20	<u>Planning</u>	<u>Table</u> <u>737 - Specific Provisions</u>	<u>303(o)</u>	<u>1</u>	<u>303(n)</u>
21	<u>Planning</u>	<u>Table</u> <u>738 - Specific Provisions</u>	<u>303(o)</u>	<u>1</u>	<u>303(n)</u>
22	<u>Planning</u>	<u>Table</u> <u>790.60(b)</u>	<u>303(o)</u>	<u>1</u>	<u>303(n)</u>
23	<u>Planning</u>	<u>810 - Specific Provisions</u> Table	<u>303(o)</u>	<u>1</u> <u>1</u>	<u>303(n)</u>
24	<u>Planning</u>	811 - Specific Provisions Table	<u>303(o)</u>	<u>1</u>	<u>303(n)</u>
25		<u> </u>			

1	<u>Planning</u>	<u>812 - Specific Provisions</u> Table	<u>303(o)</u>	<u>1</u>	<u>303(n)</u>
2	<u>Planning</u>	815 - Specific Provisions Table	<u>303(o)</u>	<u>2</u>	<u>303(n)</u>
3	<u>Planning</u>	827 - Specific Provisions	<u>303(o)</u>	<u>2</u>	<u>303(n)</u>
4	<u>Planning</u>	<u>Table</u> <u>829 - Specific Provisions</u> Table	<u>303(o)</u>	<u>2</u>	<u>303(n)</u>
5	Planning	<u>Table</u> <u>890.60(b)</u>	<u>303(o)</u>	<u>1</u> <u>1</u> <u>1</u> <u>1</u>	<u>303(n)</u>
6	<u>Planning</u>	<u>218.1(b)</u>	<u>303(o)</u>	<u>1</u>	<u>303(n)</u>
7	<u>Planning</u> Planning	218.1 Table	<u>303(o)</u> 702.2	<u>1</u>	<u>303(n)</u>
	<u>Planning</u>	<u>728 - Specific Provisions</u> Table	<u>703.3</u>	<u> </u>	<u>303.1</u>
8	<u>Planning</u>	739 - Specific Provisions	<u>703.3</u>	<u>2</u>	<u>303.1</u>
9	<u>Planning</u>	<u>Table</u> <u>740 - Specific Provisions</u>	<u>703.3</u>	<u>2</u>	<u>303.1</u>
10	Planning	<u>Table</u> 741 - Specific Provisions	<u>703.3</u>	<u>2</u>	<u>303.1</u>
11		Table	<u>100.0</u>		<u>000.1</u>
12	<u>Planning</u>	742 - Specific Provisions Table	<u>703.3</u>	<u>2</u>	<u>303.1</u>
13	<u>Planning</u>	<u>781.1(b)</u>	<u>703.3</u>	<u>1</u>	<u>303.1</u>
	<u>Planning</u>	<u>781.5(a)</u>	<u>703.3</u>	<u>1</u> <u>1</u> <u>1</u>	<u>303.1</u>
14	<u>Planning</u>	<u>786(a)(14)</u>	<u>703.3</u>		<u>303.1</u>
15	Planning	<u>182(b)(1)</u>	<u>703.3</u>	4 1 2 1 1 1	<u>303.1</u>
	<u>Planning</u>	<u>234.1(c)(5)</u>	<u>703.3</u>	<u>1</u>	<u>Delete</u>
16	<u>Planning</u>	<u>312(b)</u>	<u>703.3</u>	<u>1</u>	<u>303.1</u>
17	<u>Planning</u>	$\frac{781.4(a)}{781.4(a)}$	<u>703.3(b)</u>	2	<u>303.1</u>
	<u>Planning</u> Planning	<u>781.9(a)(3)(C)</u>	<u>703.3(b)</u>	<u>1</u> 1	<u>303.1</u>
18	<u>Planning</u> Planning	<u>186(c)</u> 200 8	<u>703.3(b)</u> <u>703.3(b)</u>	<u>_</u> 1	<u>303.1</u>
19	<u>Planning</u> <u>Planning</u>	<u>209.8</u> 231(e)	<u>703.3(b)</u> 703.3(b)	—	<u>303.1</u> <u>303.1</u>
	<u>Planning</u>	<u>249.31(b)(1)(iii)</u>	<u>703.3(b)</u>	<u>1</u> <u>1</u> <u>1</u>	<u>303.1</u>
20	Planning	<u>249.65(c)(2)(A)</u>	<u>703.3(b)</u>	± 1	<u>303.1</u>
21	Planning	<u>249.65(c)(7)</u>	<u>703.3(b)</u>		<u>303.1</u>
	Planning	<u>823(a)</u>	803.6	1	303.1
22	Planning	<u>823(c)(10)</u>	803.6	1	303.1
23	Planning	<u>840 Table</u>	<u>803.6</u>	1 1 1 1 1 1	<u>303.1</u>
	<u>Planning</u>	<u>841 Table</u>	<u>803.6</u>	<u>1</u>	<u>303.1</u>
24	<u>Planning</u>	<u>842 Table</u>	<u>803.6</u>		<u>303.1</u>
25	<u>Planning</u>	<u>843 Table</u>	<u>803.6</u>	<u>1</u>	<u>303.1</u>

1	<u>Planning</u> Planning	<u>844 Table</u> <u>845 Table</u>	<u>803.6</u> 803.6	<u>1</u> 1	<u>303.1</u> <u>303.1</u>
2	Planning	<u>846 Table</u>	803.6	<u> </u>	<u>303.1</u>
3	<u>Planning</u> <u>Planning</u>	<u>847 Table</u> <u>234.1(c)(5)</u>	<u>803.6</u> <u>803.6</u>	1 1 1 1 1	<u>303.1</u> <u>Delete</u>
4	<u>Planning</u>	<u>249.40(c)(3)</u>	<u>803.6</u>	<u>1</u>	<u>303.1</u>
5					
6					
7	At the direction of	of the City Attorney, the p	<u>ublisher of the Sa</u>	<u>n Francisco M</u>	<u>unicipal Codes shall</u>
8	correct any addit	tional cross-references to	the Planning Coo	le that require	correction due to the
9	amendment of th	ne Planning Code by this	<u>Ordinance.</u>		
10					
11	APPROVED AS DENNIS J. HER	TO FORM: RERA, City Attorney			
12					
13	By: VICTORI	A WONG			
14	Deputy C	ity Attorney			
15	n:\legana\as2014\13003	48\00969158.doc			
16					
17					
18					
19					
20					
21					
22					
23					
24					
_					

25