SUBSTITUTED 1/13/2015 ORDINANCE NO.

FILE NO. 141253

1	[Planning Code - Consolidate Definitions, Reorganize Article 2, and Make Other Nonsubstantive Changes to Update, Clarify, and Simplify Code Language]
2	Ordinance amonding the Planning Code to concell date definitions into Costion 102
3	Ordinance amending the Planning Code to consolidate definitions into Section 102,
4	reorganize Article 2 to create Zoning Control Tables, and make nonsubstantive
5	changes to various sections in Articles 1, 2, 3, 4, 6, 7, and 8, in order to update, clarify,
6	and simplify Code language; affirming the Planning Department's California
7	Environmental Quality Act determination; and making findings of consistency with the
8	General Plan, and the eight priority policies of Planning Code, Section 101.1.
9	NOTE: Unchanged Code text and uncodified text are in plain Arial font.
10	Additions to Codes are in single-underline italics Times New Roman font. Deletions to Codes are in strikethrough italics Times New Roman font.
11	Board amendment additions are in double-underlined Arial font. Board amendment deletions are in strikethrough Arial font.
12	Asterisks (* * * *) indicate the omission of unchanged Code subsections or parts of tables.
13	Do it and aired by the Doorle of the Oity and Ooverty of Oor Francisco.
14	Be it ordained by the People of the City and County of San Francisco:
15	Section 1. Findings.
16	(a) The Planning Department has determined that the actions contemplated in this
17	
18	ordinance comply with the California Environmental Quality Act (California Public Resources
19	Code Sections 21000, et seq.). The Board of Supervisors hereby affirms this determination.
20	Said determination is on file with the Clerk of the Board of Supervisors in File No. 141253 and
21	is incorporated herein by reference.
22	(b) On November 20, 2014, the Planning Commission, in Resolution No. 19280,
	adopted findings that the actions contemplated in this ordinance are consistent, on balance,
23	with the City's General Plan and eight priority policies of Planning Code Section 101.1. The
24	Board
25	

- adopts these findings as its own. A copy of said Resolution is on file with the Clerk of the Board of Supervisors in File No. 141253 and is incorporated herein by reference.
 - (c) Pursuant to Planning Code Section 302, this Board finds that these Planning Code amendments will serve the public necessity, convenience, and welfare for the reasons set forth in Planning Commission Resolution No. 19280 and the Board incorporates such reasons herein by reference.

Section 2. Article 1 of the Planning Code is hereby amended by adding Section 186.3, revising Sections 102 through 102.37, 121.9, 124, 127, 128, 136, 136.1, 145.1, 145.4, 151.1, 155, 156, 159, 168, 178, 179.1, 181, 182, 183, 184, 186.1, 187.1, and 187.2, and deleting Sections 121.5, 121.8, 136.2, 136.3, and 175.7, to read as follows:

SEC. 102. DEFINITIONS.

For the purposes of this Code, certain words and terms used herein are defined as set forth in this and the following sections. Additional definitions applicable to Article 7, Neighborhood Commercial Districts, and to Article 9, Mission Bay Districts, are set forth in Section 790. Additional definitions applicable only to Article 8, Mixed Use Districts, are set forth in Section 890. Additional definitions applicable only to the Bernal Heights Special Use District are set forth in Section 242. Additional definitions applicable only to Article 9, Mission Bay Districts, are set forth in Section 996. All words used in the present tense shall include the future. All words in the plural number shall include the singular number, and all words in the singular number shall include the plural number, unless the natural construction of the wording indicates otherwise. The word "shall" is mandatory and not directory. Whenever any of the following terms is used it shall mean the corresponding officer, department, board or

commission or its successor of the City and County of San Francisco, State of California,
herein referred to as the City: Assessor, Board of Supervisors, <u>Planning</u> Department of City
${\it Planning}, \ {\it Department} \ {\it of} \ {\it Public Works}, \ {\it Director} \ {\it of} \ {\it Planning}, \ {\it City} \ {\it Planning} \ {\it Commission}, \ {\it \underline{or}}$
Zoning Administrator. In each case, the term shall be deemed to include an employee of any
such officer or department of the City who is lawfully authorized to perform any duty or
exercise any power as a representative or agent of that officer or department.

 \boldsymbol{A}

Adjacent Building. Generally, a building on a lot adjoining the subject lot along a side lot line.

Adult Business. A Retail Sales and Service Use that includes the following: adult bookstore or adult video store, as defined by Section 791 of the Police Code; adult theater, as defined by Section 791 of the Police Code; and encounter studio, as defined by Section 1072.1 of the Police Code. Such use shall be located no less than 1,000 feet from another Adult Business use.

SEC. 102.35. Urban Agriculture. Urban Agriculture shall be defined as follows: A Use

Category that includes Neighborhood Agriculture, Large-Scale Urban Agriculture, and Greenhouse.

(b) Large-Scale Agriculture, Large-Scale Urban. An Agricultural Use that is characterized by $T_{\underline{t}}$ he use of land for the production of food or horticultural crops to be harvested, sold, or donated that occur: (1) (a) on a plot of land 1 one acre or larger or (2) (b) on smaller parcels that cannot meet the physical and operational standards for Neighborhood Agriculture. This use is subject to location and operational conditions outlined in Section 202.2(c) of this Code.

(a) Neighborhood Agriculture, Neighborhood. An Agricultural Use that occupies less than 4 one acre for the production of food or horticultural crops to be harvested, sold, or donated and complies with the controls and standards herein. The use includes, but is not limited to, home, kitchen, and roof gardens. Farms that qualify as Neighborhood Agricultural use may include, but are not limited to, community gardens, community-supported agriculture, market gardens, and private farms. Neighborhood Agricultural use may be principal or accessory use.

This use is subject to location and operational conditions outlined in Section 202.2(c) of this Code.

Agriculture, Urban.	Any	subgrouping	of A	gricultural	Uses to	hat i	ncludes	either	Neig	hborhe	ood
	•										
Agriculture or Large-Scale	Urbar	ı Agriculture.									

SEC. 102.1. Alley. A right-of-way, less than 30 feet in width, permanently dedicated to common and general use by the public.

Ambulance Service. See Service, Ambulance.

1

2

3

4

5

6

7

8

9

10

11

12

13

14

15

16

17

18

19

20

21

22

23

24

25

<u>Animal Hospital.</u> A Retail Sales and Service Use that provides medical care and accessory boarding services for animals, not including a Kennel.

SEC. 102.2. Arts Activities and Spaces. Arts activities shall A Retail Entertainment, Arts and Recreation Use that includes performance, exhibition (except exhibition of films), rehearsal, production, post-production and some schools of any of the following: Dance, music, dramatic art, film, video, graphic art, painting, drawing, sculpture, small-scale glassworks, ceramics, textiles, woodworking, photography, custom-made jewelry or apparel, and other visual, performance and sound arts and craft. It shall exclude accredited sSchools and accredited pPost-sSecondary eEducational iInstitutions as defined by 209.3(k), 217(h), 790.50(c) and 890.50(c). It shall include commercial arts and art-related business service uses including, but not limited to, recording and editing services, small-scale film and video developing and printing; titling; video and film libraries; special effects production; fashion and photo stylists; production, sale and rental of theatrical wardrobes; and studio property production and rental companies. Arts spaces shall include studios, workshops, galleries, museums, archives and theaters, and other similar spaces customarily used principally for arts activities, exclusive of a Movie #Theaters subject to Section 221(d), dance halls subject to Section 221(f), Amusement Enterprise, aAdult eEntertainment subject to Section 221(k) of this Code, and any other establishment where liquor is customarily served during performances.

Automobile Assembly. An Industrial Use that involves the assembly of parts for the purpose of manufacturing automobiles, trucks, buses, or motorcycles. This use is subject to operational and location restrictions outlined in Section 202.2(d) of this Code.

1	Automobile Wrecking. An Industrial Use that includes the storage of vehicles in not in
2	operational condition and/or sale of used automobile parts, or for the storage, dismantling, or
3	abandonment of junk, automobiles, trailers, machinery or parts thereof. This use is subject to
4	operational and location restrictions outlined in Section 202.2(d) of this Code.
5	Automobile Sale or Rental. A Retail Automotive Use that provides vehicle sales or rentals
6	within a building or on an open lot.
7	Automotive Repair. A Retail Automotive Use that provides any of the following automotive
8	repair services, when conducted within an enclosed building having no openings, other than fixed
9	windows or exits required by law, located within 50 feet of any R District: minor auto repair, engine
10	repair, rebuilding, or installation of power train components, reconditioning of badly worn or damaged
11	motor vehicles, collision service, or full body paint spraying. It may include other services for
12	automobiles including, but not limited to, accessory towing, if all towed vehicles stored on the premises
13	are limited to those vehicles that are to be repaired on the premises.
14	Automotive Service. A subgrouping of Retail Automotive Uses providing services for motor
15	vehicles that includes Automotive Gas Station, Automotive Service Station, Automotive Repair, and
16	Automotive Wash.
17	Automotive Service Station. A Retail Automotive Use that provides motor fuels and lubricating
18	oils directly into motor vehicles and minor auto repairs (excluding engine repair, rebuilding, or
19	installation of power train components, reconditioning of badly worn or damaged motor vehicles,
20	collision service, or full body paint spraying) and services that remain incidental to the principal sale
21	of motor fuel. Repairs shall be conducted within no more than three enclosed service bays in buildings
22	having no openings, other than fixed windows or exits required by law, located within 50 feet of any R
23	District. It may include other incidental services for automobiles including, but not limited to,

accessory towing, if the number of towing vehicles does not exceed one, and all towed vehicles stored

on the premises are limited to those vehicles that are to be repaired on the premises.

24

1	Automotive Use. A Commercial Use category that includes Automotive Repair, Ambulance
2	Services, Automobile Sale or Rental, Automotive Service Station, Automotive Wash, Gas Station, Parcel
3	Delivery Service, Private Parking Garage, Private Parking Lot, Public Parking Garage, Public
4	Parking Lot, Vehicle Storage Garage, Vehicle Storage Lot, and Vehicle Tow Service. All Automotive
5	Uses that have Vehicular Use Areas defined in this Section of the Code shall meet the screening
6	requirements for vehicular use areas in Section 142.
7	Automotive Use, Non-Retail. A subcategory of Automotive Use that includes Ambulance
8	Services, Parcel Delivery Service, Private Parking Garage, Private Parking Lot, and Vehicle Tow
9	<u>Service.</u>
10	Automotive Use, Retail. A subcategory of Automotive Use that includes Automotive Repair,
11	Automotive Sale or Rental, Automobile Service Station, Automotive Wash, Gas Station, Public Parking
12	Garage, Public Parking Lot, Vehicle Storage Garage, and Vehicle Storage Lot.
13	Automotive Wash. A Retail Automotive Use that provides cleaning and polishing of motor
14	vehicles, including self-service operations. This use is subject to the location and operational
15	restrictions in Section 202.2(e).
16	Awning. A light roof-like structure, supported entirely by the exterior wall of a building;
17	consisting of a fixed or movable frame covered with cloth, plastic, or metal; extending over doors,
18	windows, and/or show windows; with the purpose of providing protection from sun and rain and/or
19	embellishment of the façade; as further regulated in Section 3105 of the Building Code.
20	<u>B</u>
21	Bar. A Retail Sales and Service Use that provides on-site alcoholic beverage sales for drinking
22	on the premises, including bars serving beer, wine and/or liquor to the customer where no person
23	under 21 years of age is admitted (with Alcoholic Beverage Control [ABC] license types 23, 42, 48, or
24	61) and drinking establishments serving beer where minors are present (with ABC license types 42 or
25	60) in conjunction with other uses such as Movie Theaters and General Entertainment. Such businesses
	shall operate with the specified conditions in Section 202.2(a).

Page 6

Supervisor Wiener

BOARD OF SUPERVISORS

1	Basement. See Story.
2	SEC. 102.29. Bedroom. A room primarily used for "sleeping that meets the minimum
3	requirements room" as defined in the Building Code for sleeping rooms.
4	Board of Supervisors (Board). The Board of Supervisors of the City and County of San
5	<u>Francisco.</u>
6	Bona Fide Eating Place. A place that is regularly and in a bona fide manner used and keps
7	open for the service of meals to guests for compensation and that has suitable kitchen facilities
8	connected therewith, containing conveniences for cooking of an assortment of foods that may be
9	required for ordinary meals.
10	(a) "Meals" shall mean an assortment of foods commonly ordered at various hours of the day
11	for breakfast, lunch, or dinner. Incidental food service, comprised only of appetizers to accompany
12	drinks, is not considered a meal. Incidental, sporadic, or infrequent sales of meals or a mere offering of
13	meals without actual sales is not compliance.
14	(b) "Guests" shall mean persons who, during the hours when meals are regularly served
15	therein, come to a bona fide public eating place for the purpose of obtaining, and actually order and
16	obtain at such time, in good faith, a meal therein. Nothing in this section, however, shall be construed
17	to require that any food be sold or purchased with any beverage.
18	(c) Actual and substantial sales of meals are required, during the normal days and meal hours
19	that a bona fide public eating place is open, provided that "normal days of operation" shall mean a
20	minimum of five days a week and "normal hours" of operation for meal service shall mean
21	approximately 7:00 a.m. to 11:00 a.m. if open for breakfast; 11:00 a.m. to 2:00 p.m. if open for lunch,
22	or 5:00 p.m. to 10:00 p.m. if open for dinner.
23	(d) The premises must be equipped and maintained in good faith. This means the premises must
24	possess working refrigeration and cooking devices, pots, pans, utensils, table service, condiment
25	dispensers, menus, signs, and enough goods to make substantial meals. The premises must comply with

all regulations of the Department of Public Health.

1	(e) A minimum of 51 percent of the restaurant's gross receipts shall be from food sales prepared
2	and sold to guests on the premises. Records of the restaurant's gross receipts shall be provided to the
3	Department upon request.
4	(f) A "bona fide eating place" does not include an Adult Business as defined in this Section of
5	the Code.
6	SEC. 102.3. Building. Any structure having a roof supported by columns or walls.
7	<u>C</u>
8	Canopy. A light roof-like structure, supported by the exterior wall of a building and on columns
9	or wholly on columns, consisting of a fixed or movable frame covered with approved cloth, plastic or
10	metal, extending over entrance doorways only, with the purpose of providing protection from sun and
11	rain and/or embellishment of the façade, as further regulated in Section 3105 of the Building Code.
12	Cat Boarding. A Retail Sales and Service Use that provides boarding only for cats.
13	Catering. A Non-Retail Sales and Service Use that involves the preparation and delivery of
14	goods including the following items: food, beverages; balloons, flowers, plants, party decorations and
15	favors; or cigarettes/candy.
16	Chair/Foot Massage. See Massage, Chair/Foot.
17	Change of Use. A change of gross floor area from one category of use to another category of
18	use listed in the use table for the zoning district of the subject lot.
19	Child Care Facility. An Institutional Community Use defined in California Health and Safety
20	Code Section 1596.750 that provides less than 24-hour care for children by licensed personnel and
21	meets the open-space and other requirements of the State of California and other authorities.
22	City. The City and County of San Francisco.
23	Commercial Use. A land use with the sole or chief emphasis on making financial gain,
24	including but not limited to Agricultural Uses, Industrial Uses, Sales and Service Uses, Retail
25	Entertainment Uses, and Auto Uses.
	Commission. The San Francisco Planning Commission.

1	Community Faculty. An Institutional Community Use that includes community clubhouses.
2	neighborhood centers, community cultural centers, or other community facilities not publicly owned
3	but open for public use in which the chief activity is not carried on as a gainful business and whose
4	chief function is the gathering of persons from the immediate neighborhood in a structure for the
5	purposes of recreation, culture, social interaction, health care, or education other than Institutional
6	Uses as defined in this Section.
7	Community Facility, Private. An Institutional Community Use that includes a private lodge
8	private clubhouse, and private recreational facility other than a Community Facility as defined in this
9	section, and which is not operated as a gainful business.
10	Community Recycling Collection Center. A Utility and Infrastructure Use that collects, stores
11	or handles recyclable materials, including glass and glass bottles, newspaper, aluminum, paper and
12	paper products, plastic and other materials which may be processed and recovered, if within a
13	completely enclosed container or building, having no openings other than fixed windows or exits
14	required by law, provided that: (1) Flammable materials are collected and stored in metal containers,
15	and (2) Collection hours are limited to 9:00 a.m. to 7:00 p.m. daily. It does not include the storage
16	exchange, packing, disassembling or handling of junk, waste, used furniture and household equipment
17	used cars in operable condition, used or salvaged machinery, or salvaged house-wrecking and
18	structural steel materials and equipment.
19	Condition(s) of Approval. A condition or set of written conditions imposed by the Planning
20	Commission or another permit-approving or issuing City agency or appellate body to which a project
21	applicant agrees to adhere and fulfill when it receives approval for the construction of a developmen
22	project subject to this Article.
23	Corner Lot. See Lot, Corner.
24	SEC. 102.37. Cottage Food Operation. An Accessory Use to a dD welling dD it as
25	defined in Section 113758 of the California State Health and Safety Code.

SEC. 102.4. Court. Any space on a lot other than a yard which that, from a point not more than two feet above the floor line of the lowest story in the building on the lot in which there are windows from rooms abutting and served by the court, is open and unobstructed to the sky, except for obstructions permitted by this Code. An "outer court" is a court, one entire side or end of which is bounded by a front setback, a rear yard, a side yard, a front lot line, a street, or an alley. An "inner court" is any court that is not an outer court.

 \underline{D}

DBI. The San Francisco Department of Building Inspection or its successor.

Department. See Planning Department.

Development Impact Fee. A fee imposed on a development project as a condition of approval to mitigate the impacts of increased demand for public services, facilities, or housing caused by the development project that may or may not be an impact fee governed by the California Mitigation Fee Act (California Government Code Section 66000, et seq.).

Design Professional. A Non-Retail Sales and Service Use that provides professional design services to the general public or to other businesses and includes architectural, landscape architectural, engineering, interior design, and industrial design services. It does not include (1) the design services of graphic artists or other visual artists which are included in the definition of Arts Activities; or (2) the services of advertising agencies or other services which are included in the definition of Professional Service or Non-Retail Professional Service, Financial Service or Medical Service.

Director. The Director of the Planning Department or his or her designee.

SEC. 102.5. **District.** A portion of the territory of the City, as shown on the Zoning Map, within which certain regulations and requirements or various combinations thereof apply under the provisions of this Code. The term "district" shall include any use, special use, height and bulk, or special sign district. The classes of use districts are described in Section 201 of this Code.

1	Drive-Up Facility. A Use Characteristic that includes a structure designed for drive-to of
2	drive-through trade which provides service to patrons while in private motor vehicles, excluding
3	Automotive Gas Station, Automotive Service Station, Automotive Repair, and Automotive Wash.
4	DPW. The Department of Public Works or its successor.
5	SEC. 102.6. Dwelling. A building, or portion thereof, containing one or more $d\underline{D}$ welling
6	${\it u}{\it \underline{U}}$ nits. A "one-family dwelling" is a building containing exclusively a single ${\it d}{\it \underline{D}}$ welling ${\it u}{\it \underline{U}}$ nit. A
7	"two-family dwelling" is a building containing exclusively two $d\underline{D}$ welling $u\underline{U}$ nits. A "three-family
8	dwelling" is a building containing exclusively three $d\underline{D}$ welling $\underline{u}\underline{U}$ nits.
9	SEC. 102.7. Dwelling Unit. A Residential Use defined as a room or suite of two or more
10	rooms that is designed for, or is occupied by, one family doing its own cooking therein and
11	having only one kitchen. A housekeeping room as defined in the Housing Code shall be a
12	$d\underline{D}$ welling $\underline{u}\underline{U}$ nit for purposes of this Code. For the purposes of this Code, a $\underline{l}\underline{L}$ ive/ $\underline{w}\underline{W}$ ork \underline{u} Unit
13	as defined in <u>this</u> Section <u>102.13 of this Code</u> , shall not be considered a <u>dD</u> welling $\underline{u}\underline{U}$ nit.
14	\underline{E}
15	Eating and Drinking Use. A grouping of Retail Sales and Service Uses that provide food
16	and/or beverages for either on- or off-site food consumption including Bars, Restaurants, Limited
17	Restaurants, and Take-out Food. Eating and Drinking Uses are subject to the conditions in Section
18	<u>202.2(a).</u>
19	Entertainment. See also Entertainment, Arts and Recreation Use, General Entertainment
20	Limited Live Performance, Nighttime Entertainment, and Outdoor Entertainment.
21	Entertainment, General. A Retail Entertainment, Arts and Recreation Use that provide.
22	entertainment or leisure pursuits to the general public including billiard halls, bowling alleys, skating
23	rinks, min-golf and game arcades, when conducted within a completely enclosed building, and which is
24	adequately soundproofed or insulated so as to confine incidental noise to the premises.
25	SEC. 102.17. Nighttime Entertainment, Nighttime Uses. Nighttime entertainment uses shall

Retail Entertainment, Arts and Recreation Use that includes dance halls, discotheques, nightclubs,

1	private clubs, and other similar evening-oriented entertainment activities which require dance
2	hall keeper police permits or Place of Entertainment or Limited Live Performance police permits,
3	as defined in Section 1060 of the Police Code, which are not limited to non-amplified live
4	entertainment, including $\underline{r}\underline{R}$ estaurants and $\underline{b}\underline{B}$ ars which present such activities, but shall not
5	include any aArts Activity activities or space as defined in Section 102.2 of this Code, any theater
6	performance space which does not serve alcoholic beverages during performances, or any
7	temporary uses permitted pursuant to Sections 205 through 205.3 205.4 of this Code.
8	Entertainment, Outdoor. A Retail Entertainment, Arts and Recreation Use that includes
9	circuses, carnivals, or other amusement enterprises not conducted within a building, and conducted on
10	premises not less than 200 feet from any R District.
11	Entertainment, Arts and Recreation, Non-Commercial. A subcategory of Entertainment, Arts
12	and Recreation Uses that includes Open Recreation Area and Passive Outdoor Recreation.
13	Entertainment, Arts and Recreation, Retail. A subcategory of Entertainment, Arts and
14	Recreation Uses that includes Arts Activities, General Entertainment, Livery Stables, Movie Theater,
15	Nighttime Entertainment, Outdoor Entertainment, and Sports Stadium.
16	Entertainment, Arts and Recreation Use. A Use Category that includes Arts Activities,
17	General Entertainment, Livery Stables, Movie Theater, Nighttime Entertainment, Open Recreation
18	Area, Outdoor Entertainment, Passive Outdoor Recreation and Sports Stadiums. Adult Business is not
19	included in this definition, except for the purposes of Development Impact Fee Calculation as described
20	in Article Four.
21	\underline{F}
22	Façade. An entire exterior wall assembly including, but not limited to, all finishes and siding,
23	fenestration, doors, recesses, openings, bays, parapets, sheathing, and framing.
24	Façade, Front. The portion of the Façade fronting a right-of-way, or the portion of the Façade

most closely complying with that definition, as in the case of a flag lot. Where a lot has more than one

1	frontage on rights-of-way, all such frontages shall be considered Front Façades except where a faço	<u>ade</u>
2	meets the definition of "Rear Façade."	
_	meels the definition of Rear Facade.	

SEC. 102.22. Principal Façades, Principal. Exterior walls of a bB uilding that are adjacent to or front on a public street, park, or plaza.

Façade, Rear. That portion of the Façade facing the part of a lot that most closely complies with the applicable Planning Code rear yard requirements.

Fair Return on Investment. Where the property owner does not own the business, the before income tax total annual rent and other compensation received from the business for the lease of the land and buildings, less the expenses of the lessor, on a cash basis. Where the property owner also owns the business, the before income tax profit on the sale of all goods and services at the business on a cash basis; for an Automotive Service Station business, it shall include the sale of gasoline, less the cost of goods sold and operating costs.

SEC. 102.8. Family. A single and separate living unit, consisting of either: (a) $\Theta_{\underline{O}}$ ne person, or two or more persons related by blood, marriage or adoption or by legal guardianship pursuant to court order; plus necessary domestic servants and not more than three roomers or boarders; (b) or A a group of not more than five persons unrelated by blood, marriage or adoption, or such legal guardianship unless the group has the attributes of a family in that it (a) has control over its membership and composition; (b) purchases its food and prepares and consumes its meals collectively; and (c) determines its own rules or organization and utilization of the residential space it occupies. A group occupying group housing or a hotel, motel, or any other building or portion thereof other than a dDwelling, shall not be deemed to be a family.

SEC. 102.9. Floor Area, Gross. In dD istricts other than C-3, the sum of the gross areas of the several floors of a building or buildings, measured from the exterior faces of exterior walls or from the centerlines of walls separating two buildings. Where columns are outside and separated from an exterior wall (curtain wall) that encloses the building space or are otherwise so arranged that the curtain wall is clearly separate from the structural members,

the exterior face of the curtain wall shall be the line of measurement, and the area of the columns themselves at each floor shall also be counted.

In C-3 Districts and the Van Ness Special Use District, the sum of the gross areas of the several floors of a building or buildings, measured along the glass line at windows at a height of four feet above the finished floor and along a projected straight line parallel to the overall building wall plane connecting the ends of individual windows, provided, however, that such line shall not be inward of the interior face of the wall.

- (a) Except as specifically excluded in this definition, "gGross fFloor aArea" shall include, but not be limited to, the following:
- (1) Basement and cellar space, including tenants' storage areas and all other spaces except that used only for storage or services necessary to the operation or maintenance of the building itself;
- (2) Elevator shafts, stairwells, exit enclosures, and smoke-proof enclosures at each floor;
 - (3) Floor space in penthouses except as specifically excluded in this definition;
- (4) Attic space (whether or not a floor has been laid) capable of being made into habitable space;
 - (5) Floor space in balconies or mezzanines in the interior of the building;
- (6) Floor space in open or roofed porches, arcades, or exterior balconies, if such porch, arcade, or balcony is located above the ground floor or first floor of occupancy above basement or garage and is used as the primary access to the interior space it serves;
- (7) In districts other than C-3 Districts, floor space in accessory buildings, except for floor spaces used for accessory off-street parking or loading spaces as described in Section 204.5 of this Code, and driveways and maneuvering areas incidental thereto; and

- 1 (8) In C-3 Districts, any floor area dedicated to accessory or non-accessory 2 parking, except for bicyle parking, required off-street loading, and accessory parking as 3 specified in subsection (b)(7); and (9) Any other floor space not specifically excluded in this definition. 4 (b) "Gross *fF*loor *aA*rea" shall not include the following: 5 6 (1) Basement and cellar space used only for storage or services necessary to 7 the operation or maintenance of the building itself: 8 (2) Attic space not capable of being made into habitable space; 9 (3) Elevator or stair penthouses, accessory water tanks or cooling towers, and other mechanical equipment, appurtenances, and areas necessary to the operation or 10 maintenance of the building itself, if located at the top of the building or separated therefrom 11 12 only by other space not included in the gross floor area; (4) Mechanical equipment, appurtenances, and areas necessary to the 13 14
 - (4) Mechanical equipment, appurtenances, and areas necessary to the operation or maintenance of the building itself (i) (A) if located at an intermediate story of the building and forming a complete floor level; or (ii) (B) in C-3 Districts, if located on a number of intermediate stories occupying less than a full floor level, provided that the mechanical equipment, appurtenances, and areas are permanently separated from occupied floor areas and in aggregate area do not exceed the area of an average floor as determined by the Zoning Administrator;
 - (5) Outside stairs to the first floor of occupancy at the face of the building which the stairs serve, or fire escapes;
 - (6) In districts other than C-3 Districts, floor space used for accessory off-street parking and loading spaces as described in Section 204.5 of this Code and up to a maximum of 150 percent (150%) of the off-street accessory parking permitted by right in Sections 151 and 151.1 of this Code for C-3 Districts, and driveways and maneuvering areas incidental thereto;

15

16

17

18

19

20

21

22

23

24

- (7) In C-3 Districts, floor space dedicated to parking which does not exceed the amount principally permitted as accessory, and is located underground.
 - (8) Bicycle parking that meets the standards of Sections 155.1 through <u>155.4</u> 155.5 of this Code:
 - (9) Arcades, plazas, walkways, porches, breezeways, porticos and similar features (whether roofed or not), at or near street level, accessible to the general public and not substantially enclosed by exterior walls; and accessways to public transit lines, if open for use by the general public; all exclusive of areas devoted to sales, service, display, and other activities other than movement of persons;
 - (10) Balconies, porches, roof decks, terraces, courts and similar features, except those used for primary access as described in Paragraph (a)(6) above, provided that:
 - (A) If more than 70 percent of the perimeter of such an area is enclosed, either by building walls (exclusive of a railing or parapet not more than three feet eight inches high) or by such walls and interior lot lines, and the clear space is less than 15 feet in either dimension, the area shall not be excluded from gGross gGross
 - (B) If more than 70 percent of the perimeter of such an area is enclosed, either by building walls (exclusive of a railing or parapet not more than three feet eight inches high), or by such walls and interior lot lines, and the clear space is 15 feet or more in both dimensions: (H) (i) The area shall be excluded from gGross gGross gGross gGros gGros

addition, when the clear open area exceeds 625 square feet, a canopy, gazebo, or similar roofed structure without walls may cover up to 10 percent of such open space without being counted as gross floor area.

(C) If, however, 70 percent or less of the perimeter of such an area is enclosed by building walls (exclusive of a railing or parapet not more than three feet eight inches high) or by such walls and interior lot lines, and the open side or sides face on a yard, street or court whose dimensions satisfy the requirements of this Code and all other applicable codes for instances in which required windows face upon such yard, street, or court, the area may be roofed to the extent permitted by such codes in instances in which required windows are involved;

- (11) On lower, nonresidential floors, elevator shafts and other life-support systems serving exclusively the residential uses on the upper floors of a building;
- (12) One-third of that portion of a window bay conforming to the requirements of Section 136(d)(2) that extends beyond the plane formed by the face of the façade on either side of the bay, but not to exceed seven square feet per bay window as measured at each floor:
- (13) Ground floor area in the C-3-O, C-3-O(SD), C-3-S, C-3-S(SU), and C-3-G Districts devoted to building or pedestrian circulation and building service;
- (14) In the C-3-O, C-3-O(SD), C-3-S, C-3-S(SU), and C-3-G Districts, space devoted to personal services, restaurants, and retail sales of goods intended to meet the convenience shopping and service needs of downtown workers and residents, not to exceed 5,000 occupied square feet per use and, in total, not to exceed 75 percent of the area of the ground floor of the building plus the ground level, on-site open space. Said uses shall be located on the ground floor except that, in order to facilitate the creation of more spacious ground floor interior spaces, a portion of the said uses, in an amount to be determined pursuant to the provisions of Section 309, may be located on a mezzanine level;

1	(15) An interior space provided as an open space feature in accordance with the
2	requirements of Section 138;
3	(16) Floor area in C-3, South of Market Mixed Use Districts, and Eastern
4	Neighborhoods Mixed Use Districts devoted to child care facilities, provided that:
5	(A) Allowable indoor space is no less than 3,000 square feet and no more
6	than 6,000 square feet, and
7	(B) The facilities are made available rent free, and
8	(C) Adequate outdoor space is provided adjacent, or easily accessible, to
9	the facility. Spaces such as atriums, rooftops, or public parks may be used if they mee
10	licensing requirements for child care facilities, and
11	(D) The space is used for child care for the life of the building as long as
12	there is a demonstrated need. No change in use shall occur without a finding by the City
13	Planning Commission that there is a lack of need for child care and that the space will be
14	used for a facility described in Subsection 18-17 below dealing with cultural, educational
15	recreational, religious, or social service facilities;
16	(17) Floor area in C-3, South of Market Mixed Use Districts, and Eastern
17	Neighborhoods Mixed Use Districts permanently devoted to cultural, educational, recreational
18	religious, or social service facilities available to the general public at no cost or at a fee
19	covering actual operating expenses, provided that such facilities are:
20	(A) Owned and operated by a nonprofit corporation or institution; or
21	(B) Are made available rent free for occupancy only by nonprofi
22	corporations or institutions for such functions. Building area subject to this $\pm \underline{S}$ ubsection shall
23	be counted as $\theta \underline{O}$ ccupied $f\underline{F}$ loor $a\underline{A}$ rea, except as provided in Subsections 102.10 (a) through (f
24	in the definition for Floor Area, Occupied of this Code, for the purpose of calculating the freigh
25	loading requirements for the project;

1	(18) In the C-3-O(SD) District, space devoted to personal services, eating and
2	drinking uses, or retail sales of goods and that is located on the same level as the rooftop park
3	on the Transbay Transit Center and directly accessible thereto by a direct publicly-accessible
4	pedestrian connection meeting the standards of Section 138(j)(1); and
5	(19) In the C-3-O(SD) District, publicly-accessible space on any story above a
6	height of 600 feet devoted to public accommodation that offers extensive views, including
7	observation decks, sky lobbies, restaurants, bars, or other retail uses, as well as any elevators
8	or other vertical circulation dedicated exclusively to accessing or servicing such space. The
9	space must be open to the general public during normal business hours throughout the year,
10	and may charge a nominal fee for access.
11	SEC. 102.10. Floor Area, Occupied. Floor area devoted to, or capable of being
12	devoted to, a principal or conditional use and its accessory uses. For purposes of
13	computation, " $\underline{e}\underline{O}$ ccupied $\underline{f}\underline{F}$ loor $\underline{a}\underline{A}$ rea" shall consist of the $\underline{g}\underline{G}$ ross $\underline{f}\underline{F}$ loor $\underline{a}\underline{A}$ rea, as defined in
14	this Code, minus the following:
15	(a) Nonaccessory parking and loading spaces and driveways, and maneuvering areas
16	incidental thereto;
17	(b) Exterior walls of the building;
18	(c) Mechanical equipment, appurtenances, and areas necessary to the operation or
19	maintenance of the building itself, wherever located in the building;
20	(d) Restrooms and space for storage and services necessary to the operation and
21	maintenance of the building itself, wherever located in the building;
22	(e) Space in a retail store for store management, show windows, and dressing rooms,
23	and for incidental repairs, processing, packaging, and stockroom storage of merchandise for
24	sale on the premises; and

(f) Incidental storage space for the convenience of tenants.

1	SEC. 102.11. Floor Area Ratio. The ratio of the gG ross fF loor aA rea of all the buildings
2	on a lot to the area of the lot. In cases in which portions of the gross floor area of a building
3	project horizontally beyond the lot lines, all such projecting gross floor area shall also be
4	included in determining the floor area ratio.
5	Floor Area, Usable. Generally, the sum of the gross areas of the several floors of a building,
6	measured from the exterior walls or from the center lines of common walls separating two buildings.
7	See alternative definition for the Bernal Heights Special Use District.
8	Food, Fiber and Beverage Processing 1. An Industrial use that involves the processing of
9	food-stuffs, agricultural fibers, and beverages with a low potential for noxious fumes, noise and
10	nuisance to the surrounding area including but not limited to bottling plants, breweries, dairy products
11	plant, malt manufacturing or processing plant, fish curing, smoking, or drying, cereal manufacturing,
12	liquor distillery, manufacturing of felt or shoddy, processing of hair or products derived from hair,
13	pickles, sauerkraut, vinegar, yeast, soda or soda compounds, meat products, and fish oil. This use does
14	not include the processing of wood pulp, and is subject to the operating conditions outlined in Section
15	<u>202.2(d)</u>
16	Food Fiber and Beverage Processing 2. An Industrial Use that involves the processing of
17	food-stuffs, agricultural fibers, and beverages with a high potential for noxious fumes, noise and
18	nuisance to the surrounding area including but not limited to a flour mill, sugar refinery, and wool
19	pulling or scouring. This use does not include the processing of wood pulp, and is subject to the
20	operating conditions outlined in Section 202.2(d)
21	Formula Retail. A type of retail sales activity or retail sales establishment that has eleven or
22	more other retail sales establishments located in the United States. In addition to the eleven
23	establishments, the business maintains two or more of the following features: a standardized array of
24	merchandise, a standardized façade, a standardized decor and color scheme, a uniform apparel,
25	standardized signage, and/or a trademark or a servicemark.

1	(a) For the purposes of this definition, a retail sales activity or retail sales establishment shall
2	include the following uses as defined in this Section of this Code: "Bar," "Drive-up Facility," "Eating
3	and Drinking Use," "Liquor Store," "Sales and Service, Other Retail," "Restaurant," "Limited-
4	Restaurant," "Take-Out Food," "Sales and Service, Retail," "Service, Financial," and "Movie Theater,"
5	(b) Standardized array of merchandise shall be defined as 50 percent or more of in-stock
6	merchandise from a single distributor bearing uniform markings.
7	(c) Trademark shall be defined as a word, phrase, symbol, or design, or a combination of
8	words, phrases, symbols, or designs that identifies and distinguishes the source of the goods from one
9	party from those of others.
10	(d) Servicemark shall be defined as a word, phrase, symbol, or design, or a combination of
11	words, phrases, symbols, or designs that identifies and distinguishes the source of a service from one
12	party from those of others.
13	(e) Decor shall be defined as the style of interior furnishings, which may include, but is not
14	limited to, style of furniture, wall coverings or permanent fixtures.
15	(f) Color Scheme shall be defined as a selection of colors used throughout, such as on the
16	furnishings, permanent fixtures, and wall coverings, or as used on the façade.
17	(g) Façade shall be defined as the face or front of a building, including awnings, looking onto a
18	street or an open space.
19	(h) Uniform Apparel shall be defined as standardized items of clothing including, but not
20	limited to, standardized aprons, pants, shirts, smocks or dresses, hat, and pins (other than name tags)
21	as well as standardized colors of clothing.
22	(i) Signage shall be defined as a business sign pursuant to Section 602.3 of the Planning
23	<u>Code.</u>
24	\underline{G}
25	Gas Station. A Retail Automotive Use that provides motor fuels, lubricating oils, air, and water
	directly into motor vehicles and without providing automotive repair services, and which also includes

Page 21

Supervisor Wiener

BOARD OF SUPERVISORS

1	self-service operations that sell motor fuel only. This use is subject to the controls in Sections 202.2(b),
2	<u>187.1, and 228.</u>
3	General Entertainment. See Entertainment, General.
4	General Grocery. See Grocery, General.
5	Gift Store-Tourist Oriented. A Retail Sales and Service Use that involves the marketing of
6	small art goods, gifts, souvenirs, curios, or novelties to the public, particularly those who are visitors to
7	San Francisco rather than local residents.
8	Grain Elevator. An Industrial Use defined as a storage facility for grain that contains a bucket
9	elevator or a pneumatic conveyor that scoops up grain from a lower level and deposits it in a silo or
10	other storage facility. This use also covers the entire elevator complex including, but not limited to
11	receiving and testing offices, weighbridges, and storage facilities.
12	Greenhouse. An Agricultural use that involves the cultivation of plants inside a glass building.
13	This definition does not include accessory structures located in a required rear yard that comply with
14	Section 136(c)(22) of this Code.
15	Grocery, General. A Retail Sales and Services Use that:
16	(a) Offers a diverse variety of unrelated, non-complementary food and non-food commodities,
17	such as beverages, dairy, dry goods, fresh produce and other perishable items, frozen foods, household
18	products, and paper goods;
19	(b) May provide beer, wine, and/or liquor sales for consumption off the premises with a
20	California Alcoholic Beverage Control Board License type 20 (off-sale beer and wine) or type 21 (off-
21	sale general) within the accessory use limits as set forth in Section 703.2(b)(1)(C)(vi);
22	(c) Prepares minor amounts or no food on site for immediate consumption; and
23	(d) Markets the majority of its merchandise at retail prices.
24	(e) May have a Limited Restaurant use within the accessory use limits as set forth in Section
25	703.2(b)(1)(C)(iii).
	(f) Such businesses shall operate with the specified conditions in Section 703.5.

1	Grocery, Specialty. A Retail Sales and Services Use that:
2	(a) Offers specialty food products such as baked goods, pasta, cheese, confections, coffee, meat,
3	seafood, produce, artisanal goods, and other specialty food products, and may also offer additional
4	food and non-food commodities related or complementary to the specialty food products;
5	(b) May provide beer, wine, and/or liquor sales for consumption off the premises with a
6	California Alcoholic Beverage Control Board License type 20 (off-sale beer and wine) or type 21 (off-
7	sale general) within the accessory use limits as set forth in Section 703.2(b)(1)(C)(vi);
8	(c) Prepares minor amounts or no food on site for immediate consumption; and
9	(d) Markets the majority of its merchandise at retail prices.
10	(e) May provide Limited Restaurant services within the accessory use limits as set forth in
11	Section $703.2(b)(1)(C)(iii)$.
12	(f) Such businesses shall operate with the specified conditions in Section 703.5.
13	Gross Floor Area. See Floor Area, Gross
14	Group Housing. A Residential Use that provides lodging or both meals and lodging, without
15	individual cooking facilities, by prearrangement for a week or more at a time, in a space not defined by
16	this Code as a dwelling unit. Such group housing shall include, but not necessarily be limited to, a
17	Residential Hotel, boardinghouse, guesthouse, rooming house, lodging house, residence club,
18	commune, fraternity or sorority house, monastery, nunnery, convent, or ashram. It shall also include
19	group housing affiliated with and operated by a medical or educational institution, when not located on
20	the same lot as such institution, which shall meet the applicable provisions of Section 304.5 of this
21	Code concerning institutional master plans.
22	Gym. A Retail Sales and Service Use including a health club, fitness, gymnasium, or exercise
23	facility when including equipment and space for weight-lifting and cardiovascular activities.
24	<u>H</u>
25	Hazardous Waste Facility. An Industrial Use that includes any use involving the treatment,
	transfer, storage, resource recovery, disposal, or recycling of hazardous waste that is produced at an

Page 23

Supervisor Wiener

BOARD OF SUPERVISORS

off-site facility, but shall not include a facility that: (1) manages only used oil, used oil filters, latex
paint, antifreeze, small household batteries or lead acid batteries; or (2) establishes that it is not
required to obtain a hazardous waste facility permit from the State of California. The terms "hazardous
waste," "treatment," "transfer," "storage," "disposal," "off-site facility," and "used oil" as used herein
shall have the meaning given those terms in the California Health and Safety Code, Division 20,
Chapter 6.5, Articles 2 and 13, which are hereby incorporated by reference.

Health Service. See Service, Health.

Heavy Manufacturing. See Manufacturing, Heavy.

SEC. 102.12. Height (of a building or structure). The vertical distance by which a building or structure rises above a certain point of measurement. , which point shall be taken as indicated herein. For this purpose, the term "building" shall be deemed to include the term "structure." See Section 260 of this Code for how height is measured.

(a) In the case of either (b) or (c) below, such point shall be taken at the centerline of the building or, where the building steps laterally in relation to a street that is the basis for height measurement, separate points shall be taken at the centerline of each building step.

(b) Where the lot is level with or slopes downward from a street at the centerline of the building or building step, such point shall be taken at curb level on such a street. This point shall be used for height measurement only for a lot depth not extending beyond a line 100 feet from and parallel to such street, or beyond a line equidistant between such street and the street on the opposite side of the block, whichever depth is greater. Measurement of height for any portion of the lot extending beyond such line shall be considered in relation to the opposite (lower) end of the lot, and that portion shall be considered an upward sloping lot in accordance with Subsection (c) below, whether or not the lot also has frontage on a lower street.

(c) Where the lot slopes upward from a street at the centerline of the building or building step, such point shall be taken at curb level for purposes of measuring the height of the closest part of the building within 10 feet of the property line of such street; at every other cross-section of the building, at Supervisor Wiener

1	right angles to the centerline of the building or building step, such point shall be taken as the average
2	of the ground elevations at either side of the building or building step at that cross-section. The ground
3	elevations used shall be either existing elevations or the elevations resulting from new grading
4	operations encompassing an entire block. Elevations beneath the building shall be taken by projecting
5	a straight line between ground elevations at the exterior walls at either side of the entire building in the
6	same plane.
7	(d) Where the lot has frontage on two or more streets, the owner may choose the street or
8	streets from which the measurement of height is to be taken, within the scope of the rules stated above.
9	Where the height limits for buildings and structures are established by this Code, the upper
10	points to be taken for measurement of height shall be as prescribed in the provisions relating to such
11	height limits.
12	Homeless Shelter. Homeless Shelter means living and/or sleeping accommodations without any
13	fee to individuals and families who are homeless, as defined in the Federal Homeless Emergency
14	Assistance and Rapid Transition to Housing (HEARTH) Act of 2009 (S.896), as amended from time to
15	time. Homeless Shelters shall comply with the requirements of the Standards of Care for City Shelters

Horizontal Elements. All roof areas and all floor plates, except floor plates at or below grade.

contained in Administrative Code, Chapter 20, Article XIII, including the requirement for operational

<u>Hospital.</u> An Institutional Healthcare Use that includes a hospital, medical center, or other medical institution that provides facilities for inpatient and outpatient medical care and may also include medical offices, clinics, laboratories, and employee or student dormitories and other housing, operated by and affiliated with the institution, which institution has met the applicable provisions of Section 304.5 of this Code concerning institutional master plans.

Hotel. A Retail Sales and Services Use that provides tourist accommodations, including guest rooms or suites, which are intended or designed to be used, rented, or hired out to guests (transient visitors) intending to occupy the room for less than 32 consecutive days. This definition also applies to

16

17

18

19

20

21

22

23

24

25

standards in Section 20.404(d).

1	buildings containing six or more guest rooms designated and certified as tourist units, under Chapter
2	41 of the San Francisco Administrative Code. For purposes of this Code, a Hotel does not include
3	(except within the Bayshore-Hester Special Use District as provided for in Sections 713 and 780.2 of
4	this Code) a Motel, which contains guest rooms or suites that are independently accessible from the
5	outside, with garage or parking space located on the lot, and designed for, or occupied by, automobile-
6	traveling transient visitors. Hotels shall be designed to include all lobbies, offices, and internal
7	circulation to guest rooms and suites within and integral to the same enclosed building or buildings as
8	the guest rooms or suites.
9	Hotel, Residential. A Residential Use defined in Chapter 41 of the San Francisco
10	Administrative Code that contains one or more residential hotel units. A residential hotel unit is a guest

Administrative Code that contains one or more residential hotel units. A residential hotel unit is a guest room, as defined in Section 203.7 of Chapter XII, Part II, of the San Francisco Municipal Code (Housing Code), which had been occupied by a permanent resident on September 23, 1979, or any guest room designated as a residential unit pursuant to Sections 41.6 or 41.7 of Chapter 41 of the San Francisco Administrative Code. Residential hotels are further defined and regulated in the Residential Hotel Unit Conversion and Demolition Ordinance, Chapter 41, of the San Francisco Administrative Code.

Hours of Operation. The permitted hours during which any commercial establishment, not including automated teller machines, may be open for business. Other restrictions on the hours of operation of Movie Theaters, Adult Businesses, and Entertainment Uses, as defined in this Section of the Code, shall apply pursuant to provisions in Section 303(c)(5), when such uses are permitted as conditional uses. A Pharmacy may qualify for the exception to operate on a 24-hour basis provided in this Section the Code.

23 <u>I</u>

Industrial Use. A Use Category continuing the following uses: Automobile Wrecking,

Automobile Assembly, Food Fiber and Beverage Processing 1 and 2, Grain Elevator, Hazardous Waste

Facility, Junkyard, Livestock Processing 1 and 2, Heavy Manufacturing 1,2, and 3, Light

Supervisor Wiener

1	Manufacturing, Metal Working, Power Plant, Ship Yard, Storage Yard, Volatile Materials Storage, and
2	Truck Terminal.
3	Infrastructure. Open space and recreational facilities; public realms improvements such as
4	pedestrian improvements and streetscape improvements; public transit facilities; and community
5	facilities such as libraries, child care facilities, and community centers.
6	In-Kind Agreement. An agreement acceptable in form and substance to the City Attorney and
7	the Director of Planning, under which the project sponsor agrees to provide a specific set of community
8	improvements, at a specific phase of construction, in lieu of contribution to the relevant Fund.
9	In Lieu Fee. A fee paid by a project sponsor in lieu of complying with a requirement of this
10	Code and that is not a development impact fee governed by the Mitigation Fee Act.
11	Institutional Community Use. A subcategory of Institutional Uses that includes Child Care
12	Facility, Community Facility, Private Community Facility, Job Training, Philanthropic Administrative
13	Services, Religious Institution, Social Service or Philanthropic Facility, and Public Facility.
14	Institutional Education Use. A subcategory of Institutional Uses that includes Post-Secondary
15	Educational Institution, School, and Trade School.
16	Institutional Healthcare Use. A subcategory of Institutional Uses that includes Hospital,
17	Medical Cannabis Dispensary, and Residential Care Facility.
18	Institutional Use. A Use Category that includes Child Care Facility, Community Facility,
19	Private Community Facility, Hospital, Job Training, Medical Cannabis Dispensary, Philanthropic
20	Administrative Services, Religious Institution, Residential Care Facility, Social Service or
21	Philanthropic Facility, Post-Secondary Educational Institution, Public Facility, School, and Trade
22	<u>School.</u>
23	Interior Lot. See Lot, Interior.
24	Internet Service Exchange. A Utility and Infrastructure Use defined as a location that contains
25	any of the following uses (excluding Wireless Telecommunication Services Facility): switching
	equipment (whether wireline or wireless) that joins or connects occupants, customers, or subscribers to

Page 27

Supervisor Wiener

BOARD OF SUPERVISORS

1	enable customers or subscribers to transmit data, voice or video signals to each other; one or more
2	computer systems and related equipment used to build, maintain, or process data, voice or video
3	signals, and provide other data processing services; or a group of network servers.
4	\underline{J}
5	Jewelry Store. A Retail Sales and Service Use that primarily involves the sale of jewelry to the
6	general public. It may involve sales of precious stones, gems, precious metals, gold and silver, or
7	clocks and watches. Repair services or setting, custom design or manufacture of individual pieces of
8	jewelry may also be provided.
9	Job Training. A Institutional Community Use that provides job training and may also provide
10	vocational counseling and job referrals.
11	Junk Yard. An Industrial Use defined as an outdoor space where junk, waste, discarded or
12	salvaged materials are stored or handled, including house-wrecking yards, used lumber yards, and
13	places or yards for storage of salvaged house wrecking and structural steel materials and equipment,
14	excluding automobile wrecking operations, which is defined as a separate use in this Section of the
15	Code; yards or establishments for the sale, purchase, or storage of used cars or machinery in operable
16	condition; and the processing of used, discarded, or salvaged materials as part of a permitted
17	manufacturing operation in the same premises.
18	<u>K</u>
19	Kennel. A Retail Sales and Services Use where dogs are boarded for compensation, or are
20	cared for or trained for hire, or are kept for sale or bred for sale, where the care, breeding, or sale of
21	the dogs is the principal means of livelihood of the occupants of the premises.
22	\underline{L}
23	Laboratory. A Non-Retail Sales and Services Use intended or primarily suitable for scientific
24	research. The space requirements of uses within this category include specialized facilities and/or built
25	accommodations that distinguish the space from Office uses, Light Manufacturing, or Heavy
	Manufacturing. Examples of laboratories include the following:

Page 28

Supervisor Wiener

BOARD OF SUPERVISORS

1	(a) Chemistry, biochemistry, or analytical laboratory;
2	(b) Engineering laboratory;
3	(c) Development laboratory;
4	(d) Biological laboratories including those classified by the Centers for Disease Control (CDC)
5	and National Institutes of Health (NIH) as Biosafety level 1, Biosafety level 2, or Biosafety level 3;
6	(e) Animal facility or vivarium, including laboratories classified by the CDC/NIH as Animal
7	Biosafety level 1, Animal Biosafety level 2, or Animal Biosafety level 3;
8	(f) Support laboratory;
9	(g) Quality assurance/Quality control laboratory; and
10	(h) Core laboratory.
11	Large-Scale Urban Agriculture. See Agriculture, Large Scale Urban.
12	Licensed Child Care Facility. A child care facility that has been issued a valid license by the
13	California Department of Social Services pursuant to California Health and Safety Code Sections
14	1596.80-1596.875, 1596.95-1597.09, or 1597.30-1597.61.
15	Life Science. A Non-Retail Sales and Service Use that involves the integration of natural and
16	engineering sciences and advanced biological techniques using organisms, cells, and parts thereof for
17	products and services. This includes the creation of products and services used to analyze and detect
18	various illnesses, the design of products that cure illnesses, and/or the provision of capital goods and
19	services, machinery, instruments, software, and reagents related to research and production. Life
20	Science uses may utilize office, laboratory, light manufacturing, or other types of space. As a subset of
21	Life Science uses, Life Science laboratories typically include biological laboratories and animal
22	facilities or vivaria, as described in the Laboratory definition Subsections (d) and (e).
23	Light Manufacturing. See Manufacturing, Light.
24	Limited Live Performance. An Accessory Use as defined in Section 1060 of the Police Code
25	Limited Restaurant. See Restaurant, Limited.

Liquor Store. A Retail Sales and Service Use that sells beer, wine, or distilled spirits to a
customer in an open or closed container for consumption off the premises and that needs a State of
California Alcoholic Beverage Control Board License type 20 (off-sale beer and wine) or type 21 (off-
sale general) This classification shall not include retail uses that (1) are both (a) classified as a
General Grocery, a Specialty Grocery, or a Restaurant-Limited, and (b) have a gross floor area
devoted to alcoholic beverages that is within the applicable accessory use limits for the use district in
which it is located, and have both (a) a Non-residential Use Size of greater than 10,000 gross square
feet and (b) a gross floor area devoted to alcoholic beverages that is within accessory use limits as set
forth in Section 204.2 of this Code, depending on the zoning district in which the use is located. For
purposes of Planning Code Sections 249.5, 781.8, 781.9, 782, 783, and 784, the retail uses explicitly
exempted from this definition as set forth above shall only apply to General Grocery and Specialty
Grocery stores that exceed 5,000 square feet in size shall not: (a) sell any malt beverage with an
alcohol content greater than 5.7 percent by volume; any wine with an alcohol content of greater than
15 percent by volume, except for "dinner wines" that have been aged two years or more and maintained
in a corked bottle; or any distilled spirits in container sizes smaller than 600 milliliters; (b) devote
more than 15 percent of the gross square footage of the establishment to the display and sale of
alcoholic beverages; and (c) sell single servings of beer in container sizes 24 ounces or smaller.

<u>Livery Stable.</u> A Retail Entertainment, Arts and Recreation Use where horses and carriages are kept for hire and where stabling is provided. This use also includes horse riding academies.

Livestock Processing 1. An Industrial Use that involves the live storage, killing or dressing of poultry, rabbits or other small livestock, and/or the tanning or curing of raw hides or skins from an animal of any size. Direct sales to customers is permitted on site. This use is subject to the location and operating restrictions in Section 202.2(d).

Livestock Processing 2. An Industrial Use that involves the live storage, killing or dressing of cows, pigs, goats, and other large livestock and/or the tanning or curing of raw hides or skins from an

animal of any size. Direct sales to customers is permitted on site. This use is subject to the location and
 operating restrictions in Section 202.2(d).

Live/Work Project. A Housing Project containing more than one Live/Work Unit.

SEC. 102.13. Live/Work Unit. A live/work unit is hybrid Residential and PDR Use that is defined as a structure or portion of a structure combining a residential living space for a group of persons including not more than four adults in the same unit with an integrated work space principally used by one or more of the residents of that unit; provided, however, that no otherwise qualifying portion of a structure that contains a Group A occupancy under the Sam Francisco Building Code shall be considered a lLive/wWork #Unit. No City official, department, board, or commission shall issue or approve a building permit or other land use entitlement authorizing a new live/work unit as defined here, except as authorized as an accessory use under Section 204.4. Lawfully approved live/work units are subject to the provisions of Sections 181 and 317 of this Code.

<u>Long Term Housing.</u> Housing intended for occupancy by a person or persons for 32 <u>consecutive days or longer.</u>

SEC. 102.14. Lot. A parcel of land under one ownership that constitutes, or is to constitute, a complete and separate functional unit of development, and that does not extend beyond the property lines along streets or alleys. A lot as so defined generally consists of a single Assessor's lot, but in some cases consists of a combination of contiguous Assessor's lots or portions thereof where such combination is necessary to meet the requirements of this Code. In order to clarify the status of specific property as a lot under this Code, the Zoning Administrator may, consistent with the provisions of this Code, require such changes in the Assessor's records, placing of restrictions on the land records, and other actions as may be necessary to assure compliance with this Code. The definition of "lot" shall also be applicable to piers under the jurisdiction of the Port Commission.

1	SEC. 102.15. Lot, Corner. A lot bounded on two or more adjoining sides by streets that
2	intersect adjacent to such lot, provided that the angle of intersection of such streets along
3	such lot does not exceed 135 degrees. For the purposes of this Code, no $e\underline{C}$ orner $e\underline{L}$ ot shall
4	be considered wider or deeper than 125 feet, and the remainder of any lot involved shall be
5	considered to be an $i\underline{I}$ nterior $i\underline{L}$ ot. Whenever a $e\underline{C}$ orner $i\underline{L}$ ot is resubdivided, only that portion
6	which thereafter is bounded on adjoining sides by streets as herein described shall be a
7	$e\underline{C}$ orner $l\underline{L}$ ot.
8	SEC. 102.16. Lot, Interior. A lot other than a eC orner L ot.
9	Lot Size (Per Development). The permitted gross lot area for new construction or expansion of
10	existing development.
11	<u>M</u>
12	Mandatory Discretionary Review. A hearing before the Planning Commission that is required
13	by the Planning Code at which the Commission will determine whether to approve, modify, or
14	disapprove a permit application.
15	Manufacturing 1, Heavy. An Industrial Use having the potential of creating substantial noise
16	smoke, dust, vibration, and/or other environmental impacts or pollution, and including, but not limited
17	<u>to:</u>
18	(a) Concrete mixing, concrete products manufacture,
19	(b) Electric foundry or foundry for nonferrous metals
20	(c) Enameling, lacquering, wholesale paint mixing from previously prepared pigments and
21	<u>vehicles,</u>
22	(d) Woodworking mill, manufacture of woodfibre, sawdust or excelsior products not involving
23	chemical processing,
24	(e) Blast furnace, rolling mill, or smelter; and
25	(f) Ice manufacturing plant.
	This use is subject to the location and operation controls in Section 202.2(d)

1	Manufacturing 2, Heavy. An Industrial Use having the potential of creating substantial noise,
2	smoke, dust, vibration, and/or other environmental impacts or pollution, and including, but not limited
3	<u>to:</u>
4	(a) Production or refining of petroleum products.
5	(b) Rendering or reduction of fat, bones, or other animal material, where adequate provision is
6	made for the control of odors through the use of surface condensers and direct-flame afterburners or
7	equivalent equipment;
8	(c) Incineration of garbage, refuse, dead animals or parts thereof;
9	This use is subject to the controls in Section 202.2(d).
10	Manufacturing 3, Heavy. An Industrial Use having the potential of creating substantial noise,
11	smoke, dust, vibration, and/or other environmental impacts or pollution, and including, but not limited
12	<u>to:</u>
13	(a) Battery manufacture;
14	(b) Manufacture of corrosive acid or alkali, cement, gypsum, lime, plaster of Paris, explosive,
15	fertilizer, glue or gelatin from fish or animal refuse;
16	(c) Manufacture, refining, distillation, or treatment of any of the following: abrasives, acid
17	(noncorrosive), alcohol, ammonia, asbestos, asphalt, bleaching powder, candles (from tallow),
18	celluloid, chlorine, coal, coke, creosote, dextrine, disinfectant, dye, enamel, gas carbon or lampblack,
19	gas (acetylene or other inflammable), glucose, insecticide, lacquer, linoleum, matches, oilcloth, oil
20	paint, paper (or pulp), petroleum products, perfume, plastics, poison, potash, printing ink, refuse mash
21	or refuse grain, rubber (including balata or gutta-percha or crude or scrap rubber), shellac, shoe or
22	stove polish, soap, starch, tar, turpentine, or varnish.
23	(d) Foundry, structural iron or pipe works, boilermaking where riveting is involved, locomotive
24	works, roundhouse or railroad shop.
25	This use is subject to the location and operation controls in Section 202.2(d)

1	Manufacturing, Light. An Industrial Use that provides for the fabrication or production of
2	goods, by hand or machinery, for distribution to retailers or wholesalers for resale off the premises,
3	primarily involving the assembly, packaging, repairing, or processing of previously prepared
4	materials. Light manufacturing uses include production and custom activities usually involving
5	individual or special design, or handiwork, such as the following fabrication or production activities
6	defined by the Standard Industrial Classification Code Manual as light manufacturing uses:
7	(a) Food processing;
8	(b) Apparel and other garment products;
9	(c) Furniture and fixtures;
10	(d) Printing and publishing of books or newspapers;
11	(e) Leather products;
12	(f) Pottery;
13	(g) Glass-blowing;
14	(h) Commercial laundry, rug cleaning, and dry cleaning facility; or
15	(i) Measuring, analyzing, and controlling instruments; photographic, medical, and optical
16	goods; watches and clocks.
17	It shall not include Trade Shop or Heavy Manufacturing 1,2, or 3. This use is subject to the
18	location and operation controls in Section 202.2(d)
19	Maritime Use. A Use Characteristic defined as any use that requires access to or use of San
20	Francisco Bay waters in order to function or operate in the normal course of business including, but
21	not limited to, uses associated with waterborne commerce, navigation, fisheries, and recreation, and
22	industrial, commercial, and other operations directly related to the conduct of waterborne commerce,
23	navigation, fisheries, or recreation on property subject to public trust. Maritime Uses also includes
24	houseboats or residential uses on the water.
25	Marquee. A permanent roofed structure attached to and supported entirely by a building,

including any object or decoration attached to or part of said marquee, no part of which shall be used

Supervisor Wiener

1	for occupancy or storage, with the purpose of providing protection from sun and rain and/or
2	embellishment of the façade, as further regulated in Section 3106 of the Building Code.
3	Massage, Chair/Foot. A Retail Sales and Service Use where the only massage service provided
4	is chair or foot massage, such service is visible to the public, and customers are fully clothed at all
5	times.
6	Massage Establishment. A Retail Sales and Service Use defined by Sections 29.1 through
7	29.32 of the San Francisco Health Code, except a use that is a sole proprietorship, as defined in
8	California Business and Professions Code Section 4612(b)(1), and where the sole proprietor is
9	certified pursuant to the California Business and Professions Code Section 4600, et seq., or one that
10	employs or uses only persons certified by the State's Massage Therapy Organization, pursuant to the
11	California Business and Professions Code Section 4600, et seq., provided that the massage
12	establishment has first obtained a permit from the Department of Public Health pursuant to Section
13	29.2 of the San Francisco Health Code, and provided that:
14	(a) The massage use is accessory to a principal use, if the massage use is accessed by the
15	principal use and (1) the principal use is a dwelling unit and the massage use conforms to the
16	requirements of Section 204.1, for accessory uses for dwelling units in R or NC districts; or (2) the
17	principal use is a Tourist Hotel that contains 100 or more rooms or an Institutional Use as defined in
18	this Code; or
19	(b) The only massage service provided is chair massage, such service is visible to the public,
20	and customers are fully clothed at all times.
21	(c) If the massage use does not meet the requirements of (a) or (b), above, then the massage use
22	shall obtain a conditional use permit from the Planning Commission, pursuant to Section 303 of this
23	Code. When considering an application for a conditional use permit pursuant to this Subsection, the
24	Planning Commission shall consider, in addition to the criteria listed in Section 303(c), the criteria
25	outlined in Section 303(o).

1	Medical Cannabis Dispensary. An Institutional Healthcare Use defined in Section 3301(f) of
2	the San Francisco Health Code, which is permitted only if it meets the conditions listed in Section
3	<u>202.2(e).</u>
4	Metal Working. An Industrial use that includes metal working or blacksmith shop; excluding
5	presses of over 20 tons' capacity and machine-operated drop hammers. This use is subject to location
6	and operational controls in Section 202.2(d).
7	SEC. 102.34. Mobile Food Facility. A Mobile Food Facility shall be defined as Retail Sales
8	and Service Use as defined in Public Works Code Section 184.80. Mobile Food Facilities shall
9	comply with the good neighbor policies set forth in Public Works Code Section 184.94.
10	MOH. The Mayor's Office of Housing and Community Development or its successor.
11	Mortuary. A Retail Sales and Services Use that provides funeral services, funeral preparation,
12	or burial arrangements, including retail establishments that predominantly sell or offer for sale
13	caskets, tombstones, or other funerary goods. In RH, RM, RTO, and RC Districts only, this use includes
14	Columbarium use, which provides for the storage of cremated remains in niches.
15	Motel. A Retail Sales and Services Use that includes an auto court, motor lodge, tourist court,
16	or other facility similarly identified, contains rooms or suites of rooms, none with individual cooking
17	facilities, which are offered for compensation and are primarily for the accommodation of transient
18	guests traveling by automobile, and where each sleeping unit is independently accessible from the
19	outside. This use is subject to the controls listed in Section 202.2(a).
20	Movie Theater. A Retail Entertainment, Arts and Recreation Use that displays motion pictures,
21	videos, slides, or closed-circuit television pictures. This use does not include an adult theater, which is
22	regulated as an Adult Business. Removal of a Movie Theater is subject to the controls in Section 202.4.
23	MTA. The Municipal Transportation Agency or its successor.
24	MTA Director. The Director of MTA or his or her designee.
25	Municipal Railway (Muni). The public transit system owned by the City and under the
	jurisdiction of the MTA.

1	\underline{N}
2	Neighborhood Agriculture. See Agriculture, Neighborhood.
3	Neighborhood-Serving Business. A neighborhood-serving business cannot be defined by the
4	type of use, but rather by the characteristics of its customers, types of merchandise or service, its size,
5	trade area, and the number of similar establishments in other neighborhoods. The primary clientele of
6	a "neighborhood-serving business," by definition, is comprised of customers who live and/or work
7	<u>nearby.</u>
8	While a neighborhood-serving business may derive revenue from customers outside the
9	immediately surrounding neighborhood, it is not dependent on out-of-neighborhood clientele.
10	A neighborhood-serving use provides goods and/or services which are needed by residents and
11	workers in the immediate neighborhood to satisfy basic personal and household needs on a frequent
12	and recurring basis, and which if not available require trips outside of the neighborhood.
13	A use may be more or less neighborhood-serving depending upon its trade area. Uses that, due
14	to the nature of their products and service, tend to be more neighborhood-serving are those which sell
15	convenience items such as groceries, personal toiletries, magazines, and personal services such as
16	cleaners, laundromats, and film processing. Uses that tend to be less neighborhood-oriented are those
17	which sell more specialized, more expensive, less frequently purchased comparison goods such as
18	automobiles and furniture.
19	For many uses (such as stores selling apparel, household goods, and variety merchandise),
20	whether a business is neighborhood-serving depends on the size of the establishment: the larger the
21	use, the larger the trade area, hence the less neighborhood-oriented.
22	Whether a business is neighborhood-serving or not also depends in part on the number and

availability of other similar establishments in other neighborhoods: the more widespread the use, the

more likely that it is neighborhood-oriented.

23

24

1	Net Addition. The total amount of gross floor area defined in Planning Code Section 102
2	contained in a development project, less the gross floor area contained in any structure demolished or
3	retained as part of the proposed development project.
4	Nighttime Entertainment. See Entertainment, Nighttime.
5	Non-Auto Vehicle Sales or Rental. A Retail Sales and Service Use offering new or used
6	bicycles, scooters, motorcycles, boats, or other marine vehicles for sale, rent, or lease when conducted
7	entirely within an enclosed building.
8	Non-Commercial Entertainment and Recreation. See Entertainment and Recreation, Non-
9	<u>Commercial.</u>
10	Nonprofit Organization. An organization organized and operated for nonprofit purposes
11	within the provisions of California Revenue and Taxation Code Sections 23701-23710, inclusive, as
12	demonstrated by a written determination from the California Franchise Tax Board exempting the
13	organization from taxes under Revenue and Taxation Code Section 23701.
14	Non-Residential Use. Space within any structure or portion thereof intended or primarily
15	suitable for, or accessory to, occupancy by retail, office, commercial, or uses other than a Residential
16	Use as defined in this Section. For the purposes of Article 4, residential components of Institutional
17	Uses other than Religious Institutions shall be defined as a "residential use," and non-residential use
18	shall not include PDR and publicly owned and operated community facilities.
19	Non-Residential Use Size. The permitted gross floor area allowed each individual non-
20	residential use. Gross Floor Area is defined in this Section of the Code.
21	Non-Retail Use. A type of Commercial Use that involves the sale of goods or services to other
22	businesses rather than the end user, or that does not provide for direct sales to the general public on
23	site. Uses in this category include, but are not limited to, Non-Retail Sales and Service Uses and Non-
24	Retail Automotive Uses.
25	Notice of Special Restrictions. A document recorded with the San Francisco Recorder's Office
	for any unit subject to this Program detailing the sale and resale or rental restrictions and any

Supervisor Wiener

restrictions on purchaser or tenant income levels included as a Condition of Approval of the principal
 project relating to the unit.

3 <u>o</u>

Occupied Floor Area. See Floor Area, Occupied.

Office, General. A Non-Retail Sales and Service Use that includes space within a structure or portion thereof intended or primarily suitable for occupancy by persons or entities which perform, provide for their own benefit, or provide to others at that location, services including, but not limited to, the following: professional, banking, insurance, management, consulting, technical, sales, and design; and the non-accessory office functions of manufacturing and warehousing businesses, multimedia, software development, web design, electronic commerce, and information technology. This use shall exclude Non-Retail Professional Services as well as Retail Uses; repair; any business characterized by the physical transfer of tangible goods to customers on the premises; wholesale shipping, receiving and storage; and design showrooms or any other space intended and primarily suitable for display of goods.

Office Use. A grouping of uses that includes General Office, Retail Professional Services, and Non-Retail Professional Services. This use shall exclude: retail uses other than Retail Professional Services; repair; any business characterized by the physical transfer of tangible goods to customers on the premises; wholesale shipping, receiving and storage; and design showrooms or any other space intended and primarily suitable for display of goods.

SEC. 102.18. **One Ownership.** Ownership of a parcel or contiguous parcels of property or possession thereof under a contract to purchase by a person or persons, firm, corporation or partnership, individually, jointly, in common, or in any other manner whereby such property is under single or unified control. The term shall include condominium ownership. The term "owner" shall mean the person, firm, corporation or partnership exercising one ownership as herein defined.

1	Open Air Sales . A Commercial Use Characteristic generally categorized as a Retail Sales and
2	Service Use that involves open air sale of new and/or used merchandise, except vehicles, but including
3	agricultural products, crafts and/or art work.
4	Open Recreation Area. A Non-Commercial Entertainment, Arts and Recreation Use that is not
5	publicly owned which is not screened from public view, has no structures other than those necessary
6	and incidental to the open land use, is not operated as a gainful business, and is devoted to outdoor
7	recreation such as golf, tennis, or riding.
8	SEC. 102.19. Open Space, Required. Any front setbacks, side or rear yards, courts,
9	usable open space or other open area provided in order to meet the requirements of this
10	Code.
11	SEC. 102.20. Open Use. Any use of a lot that is not conducted within a $b\underline{B}$ uilding.
12	SEC. 102.32. Ornamental Fencing. A decorative metal fence shall be made of wrought
13	iron or fencing that gives the appearance of wrought-iron fencing, but expressly excludes
14	plastic-based materials, barbed wire, similar non-decorative fences as well as traditional
15	chain-link or woven wire fences. Chain-link or woven wire fences may be used if the fencing
16	visible from the public right-of-way is bordered by rails on the top and bottom and has well-
17	built columns that are at least 8" inches wide and are topped with caps. The columns shall be
18	spaced no more than 8-' feet apart.
19	Outdoor Activity Area. A Commercial Use characteristic defined as an area associated with a
20	legally established use, not including primary circulation space or any public street, located outside of
21	a building or in a courtyard, which is provided for the use or convenience of patrons of a commercial
22	establishment including, but not limited to, sitting, eating, drinking, dancing, and food-service
23	<u>activities.</u>
24	<u>P</u>
25	Parcel Delivery Service. See Service, Parcel Delivery.

1	Parking Garage, Private. A Non-Retail Automotive Use that provides temporary parking
2	accommodations for automobiles, trucks, vans, bicycles, or motorcycles in a garage not open to the
3	general public, without parking of recreational vehicles, mobile homes, boats, or other vehicles, or
4	storage of vehicles, goods, or equipment. Provisions regulating automobile parking are set forth in
5	Sections 155, 156, 157, and other provisions of Article 1.5 of this Code.
6	Parking Garage, Public. A Retail Automotive Use that provides temporary parking
7	accommodations for automobiles, trucks, vans, bicycles, or motorcycles in a garage open to the
8	general public, without parking of recreational vehicles, mobile homes, boats, or other vehicles, or
9	storage of vehicles, goods, or equipment. Provisions regulating automobile parking are set forth in
10	Sections 155, 156, 157, and other provisions of Article 1.5 of this Code.
11	Parking Lot, Private. A Non-Retail Automotive Use that provides temporary off-street parking
12	accommodations for private automobiles, trucks, vans, bicycles, or motorcycles on an open lot or lot
13	surrounded by a fence or wall not open to the general public, without parking of recreational vehicles,
14	motor homes, boats, or other vehicles, or storage of vehicles, goods, or equipment. Provisions
15	regulating automobile parking are set forth in Sections 155, 156, 157, and other provisions of Article
16	1.5 of this Code.
17	Parking Lot, Public. A Retail Automotive Use that provides temporary parking
18	accommodations for private automobiles, trucks, vans, bicycles, or motorcycles on an open lot or lot
19	surrounded by a fence or wall open to the general public, without parking of recreational vehicles,
20	motor homes, boats, or other vehicles, or storage of vehicles, goods, or equipment. Provisions
21	regulating automobile parking are set forth in Sections 155, 156, 157, and other provisions of Article
22	1.5 of this Code.
23	Passive Outdoor Recreation. A Non-Commercial Entertainment, Arts and Recreation Use
24	defined as an open space used for passive recreational purposes that is not publicly owned and is not
25	screened from public view, has no structures other than those necessary and incidental to the open land
	use is not served by vehicles other than normal maintenance equipment, and has no retail or wholesale

1	sales	on	the	premises.	Such	open	space	may	include,	but	not	necessarily	be	limited	to,	а	park,
2	playg	roui	nd, o	r est area	<u>l.</u>	•	•	•				,					•

PDR Use. See Production, Distribution, and Repair Use.

SEC. 102.33. Permeable Surfaces. Permeable surfaces are those that allow stormwater to infiltrate the underlying soils. Permeable surfaces shall include, but not be limited to, vegetative planting beds, porous asphalt, porous concrete, single-sized aggregate, open-jointed blocks, stone, pavers, or brick that are loose-set and without mortar. Permeable surfaces are required to be contained so neither sediment nor the permeable surface discharges off the site.

Pharmacy. A Retail Sales and Service Use in which the profession of pharmacy is practiced and where prescriptions are compounded and offered for sale. This Section shall not be construed to limit any qualifying pharmacy from offering other retail goods in addition to prescription pharmaceuticals. Pharmacies are subject to controls in Section 202.2(a).

Philanthropic Facility. See Social Service or Philanthropic Facility.

SEC. 102.21. Plan Dimensions. The linear horizontal dimensions of a building or structure, at a given level, between the outside surfaces of its exterior walls. The "length" of a building or structure is the greatest plan dimension parallel to an exterior wall or walls and is equivalent to the horizontal dimension of the corresponding elevation of the building or structure at that level. The "diagonal dimension" of a building or structure is the plan dimension between the two most separated points on the exterior walls.

<u>Planning Commission</u> (Commission). The San Francisco Planning Commission.

<u>Planning Department (Department).</u> The San Francisco Planning Department. For purposes of Article 4, may include the Planning Department's designee, including the Mayor's Office of Housing and other City agencies or departments.

<u>Post-Secondary Educational Institution.</u> An Institutional Education Use, public or private, that is certified by the Western Association of Schools and Colleges, provides educational services such

Page 42

as a college or university, and has met the applicable provisions of Section 304.5 of this Code

concerning institutional master plans. Such institution may include employee or student dormitories

and other housing operated by and affiliated with the institution. Such institution shall not have

industrial arts as its primary course of study.

Power Plant. A Industrial Use defined as a steam, fossil-fuel, or any other type of thermal power plant. A Power Plant shall mean each individual power generation unit capable of independent operation, but shall not include on-site power generation units less than ten megawatts in size. Intensification of a Power Plant use requires Conditional Use authorization per Section 178(c), and is subject to the controls in Section 202.2(d).

Principal Façades. See Façades, Principal.

Production, Distribution, and Repair (PDR) Use. A grouping of uses that includes, but is not limited, to all Industrial and Agricultural Uses, Ambulance Services, Animal Hospital, Automotive Service Station, Automotive Repair, Automotive Wash, Arts Activities, Business Services, Cat Boarding, Catering Service, Commercial Storage, Kennel, Motor Vehicle Tow Service, Livery Stable, Parcel Delivery Service, Public Utilities Yard, Storage Yard, Trade Office, Trade Shop, Wholesale Sales, and Wholesale Storage.

Public Facility. An Institutional Use that consists of publicly or privately owned use that provides public services to the community, whether conducted within a building or on an open lot, and which has operating requirements that necessitate location within the district and is in compliance with the General Plan, including civic structures (such as museums, post offices, administrative offices of government agencies), public libraries, police stations, and transportation facilities. Such use shall not include service yards, machine shops, garages, incinerators, and publicly operated parking in a garage or lot (Public Automobile Parking Garages and Lots). Public Transportation Facility. A Utility and Infrastructure Use involving passenger terminal facilities for mass transportation of a single or combined modes including, but not limited to, aircraft, ferries, fixed-rail vehicles and buses, whether public or privately owned or operated, when in conformity with the General Plan. In Districts where

1	such uses are permitted, conditional use authorization shall be required if the facility is: (a) an
2	Automotive Use, as defined in this Section; and (b) other than a boarding platform, bus stop, transit
3	shelter, or similar ancillary feature of a transit system; $or(c)$ a landing field for aircraft.
4	Public Utilities Yard. A Utility and Infrastructure Use that is defined as a service yard for
5	public utility, or public use of a similar character, if conducted entirely within an area completely
6	enclosed by a wall or concealing fence not less than six feet high.
7	<u>Q</u>
8	<u>None.</u>
9	<u>R</u>
10	Rear Façade. See Façade, Rear.
11	Recreation. See Entertainment and Recreation Use.
12	Religious Institution. An Institutional Community Use with a tax-exempt status as a religious
13	institution granted by the United States Government and that is used primarily for collective worship or
14	ritual or observance of common religious beliefs. Such institution may include, on the same lot, the
15	housing of persons who engage in supportive activity for the institution.
16	Replacement of Use. The total amount of Gross Floor Area, as defined in Section 102 of this
17	Code, to be demolished and reconstructed by a development project.
18	Required Open Space. See Open Space, Required.
19	Residential Building. Any structure containing one or more Residential Units as a principal
20	use, regardless of any other uses present in the building.
21	Residential Care Facility. An Institutional Healthcare Use providing lodging, board and care
22	for a period of 24 hours or more to persons in need of specialized aid by personnel licensed by the
23	State of California. Such facility shall display nothing on or near the facility that gives an outward
24	indication of the nature of the occupancy except for a sign as permitted by Article 6 of this Code, shall
25	not provide outpatient services, and shall be located in a structure which remains residential in
	character. Such facilities shall include, but not necessarily be limited to, a board and care home, family

Page 44

Supervisor Wiener

BOARD OF SUPERVISORS

1	care home, long-term nursery, orphanage, rest home or home for the treatment of addictive, contagious
2	or other diseases, or psychological disorders.
3	Residential Hotel. See Hotel, Residential.
4	Residential Unit. A legal conforming or non-conforming Dwelling Unit or a legal non-
5	conforming Live/Work Unit
6	Residential Use. A Use Category consisting of uses that provide housing for San Francisco
7	residents, rather than visitors, including Dwelling Units, Group Housing, Residential Hotels, and
8	Senior Housing, and for the purposes of Article 4 only any residential components of Institutional Uses.
9	Single Room Occupancy and Student Housing designations are consider characteristics of certain
10	Residential Uses.
11	Restaurant. A Retail Sales and Service Use that serves prepared, ready-to-eat cooked foods to
12	customers for consumption on or off the premises and which has seating. It may have a Take-Out Food
13	use as defined by Planning Code Section 790.122 as a minor and incidental use. It may provide on-site
14	beer, wine, and/or liquor sales for drinking on the premises (with ABC license types 41, 47, 49, 59, or
15	75); however, if it does so, it shall be required to operate as a Bona Fide Eating Place as defined in
16	Section 790.142. It is distinct and separate from a Limited-Restaurant. Such businesses shall operate
17	with the specified conditions in Section 202.2(a).
18	It shall not be required to operate within an enclosed building pursuant to Section 703.2(b)(1)
19	so long as it is also a Mobile Food Facility as defined in Section 102.34. Any associated outdoor
20	seating and/or dining area is subject to regulation as an Outdoor Activity Area as set forth elsewhere in
21	this Code.
22	Restaurant, Limited. A Retail Sales and Service Use that serves ready-to-eat foods and/or
23	drinks to customers for consumption on or off the premises, that may or may not have seating. It may
24	include wholesaling, manufacturing, or processing of foods, goods, or commodities on the premises as
25	an accessory use as set forth in Section $703.2(b)(1)(C)(v)$. It includes, but is not limited to, specialty
	foods provided by bakeries, delicatessens, and confectioneries meeting the above characteristics, but it

Page 45

Supervisor Wiener

BOARD OF SUPERVISORS

1	is distinct from a Restaurant, and a Bar. It may also operate as a Take-Out Food use. It shall not
2	provide on-site beer and/or wine sales for consumption on the premises, but may provide off-site beer
3	and/or wine sales for consumption off the premises with a California Alcoholic Beverage Control
4	Board License type 20 (off-sale beer and wine) within the accessory use limits as set forth in Section
5	703.2(b)(1)(C)(vi). Such businesses shall operate with the specified conditions in Section 202.2(a).
6	Retail Entertainment, Arts and Recreation. See Entertainment, Arts and Recreation, Retail.
7	Retail Sales and Service, General. A Retail Sales and Service Use that provides goods and/or
8	services to the general public and that is not listed as a separate Retail Sales and Service Use in this
9	Section of the Code.
10	Retail Use. A Commercial Use that includes uses that involve the sale of goods, typically in
11	small quantities, or services directly to the ultimate consumer or end user including, but not limited to,
12	Retail Sales and Service Uses, Commercial Entertainment, Arts and Recreation Uses, and Retail
13	Automotive Uses.
14	<u>S</u>
15	Sales and Services, Non-Retail. A Commercial Use category that includes uses that involve the
16	sale of goods or services to other businesses rather than the end user, or that does not provide for
17	direct sales to the consumer on site. Uses in this category include, but are not limited to: Business
18	Services, Catering, Laboratory, Life Science, Commercial Storage, Design Professional, Non-Retail
19	Professional Service, General Office, Wholesale Sales, Wholesale Storage, and Trade Office.
20	Sales and Services, Retail. A Commercial Use Category that includes uses that involve the sale
21	of goods, typically in small quantities, or services directly to the ultimate consumer or end user with
22	some space for retail service on site excluding Retail Entertainment Arts and Recreation, and Retail
23	Automobile Uses and including, but not limited to: Adult Business, Animal Hospital, Bar, Cat
24	Boarding, Fringe Financial Services, Tourist Oriented Gift Store, General Grocery Store, Specialty
25	Grocery Store, Gym, Hotel, Jewelry Store, Kennel, Liquor Store, Massage Establishment, Chair and
	Foot Massage, Mobile Food Facility, Mortuary (Columbarium), Non-Auto Sales, Pharmacy,
	Supervisor Wiener BOARD OF SUPERVISORS Page 46

1	Restaurant, Limited Restaurant, General Retail Sales and Service, Financial Services, Limited
2	Financial Services, Health Services, Motel, Personal Services, Retail Professional Services, Self-
3	Storage, Take-Out Food Facility, Tobacco Paraphernalia Store, and Trade Shop.
4	San Francisco. The City and County of San Francisco.
5	School. An Institution Educational Use, public or private, certified by the Western Association
6	of Schools and Colleges that provides educational instruction to students in kindergarten through
7	twelfth grade. Such institution may include employee or student dormitories and other housing
8	operated by and affiliated with the institution. This use is distinct and separate from a Post-Secondary
9	Educational Institution, which is defined under this Section of the Code.
10	Senior Housing. A Residential Use defined as dwellings that are specifically designed for and
11	occupied by senior citizens. Senior Housing is subject to the conditions listed in Section 202.2(h).
12	Service, Ambulance. A Non-Retail Automotive Use that provides medically related
13	transportation services.
14	Service, Business. A Non-Retail Sales and Service Use that provides the following kinds of
15	services to businesses and/or to the general public and does not fall under the definition of Office:
16	radio and television stations, newspaper bureaus, magazine and trade publication publishing,
17	microfilm recording, slide duplicating, bulk mail services, parcel shipping services, parcel labeling and
18	packaging services, messenger delivery/courier services, sign painting and lettering services, or
19	building maintenance services.
20	Service, Financial. A Retail Sales and Service Use that provides banking services and products
21	to the public, such as banks, savings and loans, and credit unions, when occupying more than 15 feet of
22	linear frontage or 200 square feet of gross floor area. Any applicant for a financial service use shall
23	provide the Planning Department with a true copy of the license issued to it by the State of California.
24	Service, Fringe Financial. A Retail Sales and Service Use that provides banking services and
25	products to the public and is owned or operated by a "check casher" as defined in California Civil
	Code Section 1789.31, as amended from time to time, or by a "licensee" as defined in California

Page 47

Supervisor Wiener

BOARD OF SUPERVISORS

1 Financial Code Section 23001(d), as amended from time to time. Any applicant for a fringe financial 2 service use shall provide the Department with a true copy of the license issued to it by the State of 3 California. A Nonprofit Fringe Financial Service shall mean a Fringe Financial Service that is 4 exempted from payment of income tax under Section 23701(d) of the California Revenue and Taxation 5 Code and Section 501(c)(3) of the Internal Revenue Code of the United States. Any such Nonprofit 6 Fringe Financial Service shall provide the Planning Department with a true copy(ies) of its income tax 7 documentation demonstrating its exemption from payment of income tax under State and Federal Law. 8 A new Fringe Financial Service, with the exception of a Nonprofit Fringe Financial Service, shall not 9 locate within one-quarter mile of an existing Fringe Financial Service. Service, Health. A Retail Sales and Service Use that provides medical and allied health 10 11 services to the individual by physicians, surgeons, dentists, podiatrists, psychologists, psychiatrists, 12 acupuncturists, chiropractors, or any other health-care professionals when licensed by a State-13 sanctioned Board overseeing the provision of medically oriented services. It includes a clinic, primarily providing outpatient care in medical, psychiatric, or other health services, and not part of a Hospital or 14 15 medical center, as defined by this Section of the Code. It also includes a massage establishment, as defined by Sections 29.1 through 29.32 of the Health Code, that is a sole proprietorship, as defined in 16 California Business and Professions Code Section 4612(b)(1), and where the sole proprietor is 17 18 certified pursuant to the California Business and Professions Code Section 4600, et seq., and one that 19 employs or uses only persons certified by the State's Massage Therapy Organization, pursuant to the

Service, Instructional. A Retail Sales and Service Use that includes instructional services not certified by the State Educational Agency, such as art, dance, exercise, martial arts, and music classes.

California Business and Professions Code Section 4600, et seq.

Service, Limited Financial. A Retail Sales and Service Use that provides banking services, when not occupying more than 15 feet of linear frontage or 200 square feet of gross floor area.

Automated teller machines, if installed within such a facility or on an exterior wall as a walk-up facility, are included in this category; however, these machines are not subject to the hours of

20

21

22

23

24

1	operation, as defined in this Section of the Code and as set forth in the respective zoning district. Any
2	applicant for a limited financial service use shall provide the Planning Department with a true copy of
3	the license issued to it by the State of California.
4	Service, Motor Vehicle Tow. A Non-Retail Automotive Use that provides vehicle towing
5	service, including accessory vehicle storage, when all tow trucks used and vehicles towed by the use
6	are parked or stored on the premises.
7	Service, Non-Retail Professional. A Non-Retail Sales and Service Office Use that provides
8	professional services to other businesses including, but not limited to, accounting, legal, consulting,
9	insurance, real estate brokerage, advertising agencies, public relations agencies, computer and data
10	processing services, employment agencies, management consultants and other similar consultants,
11	telephone message services, and travel services. This use may also provide services to the general
12	public but is not required to. This use shall not include research services of an industrial or scientific
13	nature in a commercial or medical laboratory, other than routine medical testing and analysis by a
14	health-care professional or hospital.
15	Service, Parcel Delivery. A Non-Retail Automotive Use limited to facilities for the unloading,
16	sorting, and reloading of local retail merchandise for home deliveries where the operation is conducted
17	entirely within a completely enclosed building, including garage facilities for local delivery trucks, but
18	excluding repair shop facilities. Where permitted in PDR Districts, this use is not required to be
19	operated within a completely enclosed building.
20	Service, Personal. A Retail Sales and Services Use that provides grooming services to the
21	individual, including salons, cosmetic services, tattoo parlors, and health spas, bathhouses, and steam
22	rooms. Personal Service does not include Massage Establishments or Gym, which are defined
23	separately in this Section.
24	Service, Philanthropic Administrative. An Institutional Community use that provides executive,
25	management, administrative, and clerical services and support related to philanthropic activities that

serve non-profit institutions and organizations; such philanthropic activities may include funding and

Supervisor Wiener

1	support of eductional, medical, environmental, cultural, and social services institutions and
2	organizations. Such uses:
3	(a) may not be located on the first story of buildings where the most recent prior use was any
4	use other than residential or office; and
5	(b) may be located in a single undivided space not physically separated from a residential use;
6	provided that:
7	(1) any Residential Conversion above the first story, associated with, or following
8	commencement of such use, shall be considered a conditional use requiring approval pursuant to
9	Section 703.2(b)(1)(B); and
10	(2) any loss of Dwelling Units described in Section 317 of this Code shall require
11	approval as provided in Section 317.
12	Service, Retail Professional. A Retail Sales and Service Use that provides to the general
13	public, general business, or professional services including, but not limited to, management, clerical,
14	accounting, legal, consulting, insurance, real estate brokerage, and travel services. It may provide
15	services to the business community, provided that it also provides services to the general public.
16	Otherwise, it shall be considered a Non-Retail Professional Service Use as defined in this Section of the
17	Planning Code.
18	This use does not include research service of an industrial or scientific nature in a commercial
19	or medical laboratory, other than routine medical testing and analysis by a health-care professional or
20	<u>hospital.</u>
21	Shipyard. An Industrial Use that includes the building and repairing of ships.
22	Single Room Occupancy (SRO) Unit. A Residential Use characteristic, defined as a Dwelling
23	Unit or Group Housing room consisting of no more than one occupied room with a maximum gross
24	floor area of 350 square feet and meeting the Housing Code's minimum floor area standards. The unit
25	may have a bathroom in addition to the occupied room. As a Dwelling Unit, it would have a cooking
	facility and bathroom. As a group housing room, it would share a kitchen with one or more other single

room occupancy unit/s in the same building and may also share a bathroom. A single room occupancy
building (or "SRO" building) is one that contains only SRO units and accessory living space.
Small Enterprise Workspace (S.E.W.). An S.E.W. is a use comprised of discrete workspace
units of limited size that are independently accessed from building common areas. S.E.W.'s are subject
to the controls listed in Section 202.2(g)
Social Service or Philanthropic Facility. An Institutional Community Use providing assistance
of a charitable or public service nature, and not of a profit-making or commercial nature.
SOMA. The area bounded by Market Street to the north, The Embarcadero to the east, King
Street to the south, and South Van Ness and Division Streets to the west.
Specialty Grocery. See Grocery, Specialty.
Sports Stadium. A Retail Entertainment, Arts and Recreation Use that includes any open-air
sports stadium or arena, if conducted on premises not less than 200 feet from any R District.
Storage, Commercial. A Non-Retail Sales and Service Use defined as a facility that stores
within an enclosed building: contractors' equipment, building materials, or goods or materials used by
other businesses at other locations. This use shall not include the storage of waste, salvaged materials,
automobiles, inflammable or highly combustible materials, and wholesale goods or commodities.
Storage, Self. A Retail Sales and Service Use defined as a facility that stores, within an
enclosed building, household and personal goods.
Storage, Volatile Materials. An Industrial Use defined as bulk storage of inflammable, highly
combustible, or explosive materials.
Storage, Wholesale. A Non-Retail Sales and Service Use defined as a facility that stores, within
an enclosed building, wholesale merchandise that is not accessory to a Wholesale Sales use. This use
includes cold storage facilities, but not storage of inflammables or hazardous materials, which is
covered under Hazardous Materials Storage.
Storage Yard. An Industrial Use involving the storage of building materials or lumber, stones

or monuments, livestock feed, or contractors' equipment, if conducted within an area enclosed by a

Supervisor Wiener

1	all or concealing fence not less than six feet high. This use does not include Vehicle Storage or a	\overline{a}
2	nzardous Waste Facility.	

SEC. 102.23. Story. That portion of a building, except a mezzanine as defined in the Building Code, included between the upper surface of any floor and the upper surface of the floor next above, except that the topmost story shall be that portion of a building included between the upper surface of the topmost floor and the ceiling or roof above.

Any mezzanine, or intermediate level, shall be considered part of a story constituted by another floor provided it is an open and integral part of the story or room of which it is a portion. There shall be only one such mezzanine per story and it shall have a minimum glazed or unglazed opening of 50 percent on the interior side of the room or story and an area not exceeding one-third of the floor area of the story or room in which it is located. Any mezzanine not meeting these criteria shall be considered a separate story.

(a) First Story. The highest building story with a floor level that is not more than six feet above grade at the centerline of the frontage of the lot where grade is defined.

(1) Grade. For purposes of this definition, "grade" is the point of elevation of the finished surface of the ground, paving, or sidewalk at the property line located along primary frontage, i.e., any street frontage between two consecutive streets or alleys where the total street frontage is entirely within an NC District. If the lot has more than one property line or no property line located along primary frontage, the Zoning Administrator shall choose the property line facing a street or alley where the grade is defined. In such situations, the Zoning Administrator shall favor streets that serve as major transportation routes, major or secondary thoroughfares, and streets along which other commercial districts are located. When the property line is five feet or more from the building frontage, grade shall be taken at the surface of the ground, paving, or sidewalk along the building frontage.

(2) Provisions in Section 260 of this Code shall apply in defining the point of measurement at grade, where the building steps laterally in relation to the street used to define grade.

(b) **Second Story.** The story above the first story.

1	(c) Third Story and Above. The story or stories above the second story and below the ceiling of
2	the topmost story of a building.
3	(d) Basement. Space located below the first story of a building when such space is of sufficient
4	floor to ceiling height for legal occupancy.
5	SEC. 102.24. STORY, GROUND. The lowest story of a building, other than a basement or
6	cellar as defined in the Building Code.
7	SEC. 102.25. Street. A right-of-way, 30 feet or more in width, permanently dedicated to
8	common and general use by the public, including any avenue, drive, boulevard, or similar
9	way, but not including any freeway or highway without a general right of access for abutting
10	properties.
11	SEC. 102. 27. Structural Alterations. Any change in the supporting members of a
12	$b\underline{B}$ uilding, such as bearing walls, columns, beams, or girders.
13	SEC. 102.26. Structure. Anything constructed or erected that requires fixed location on
14	the ground or attachment to something having fixed location on the ground.
15	SEC. 102.36. Student Housing. Student Housing is A Residential Use characteristic
16	defined as a living space for students of accredited $p\underline{P}$ ost- $s\underline{S}$ econdary Educational Institutions
17	that may take the form of $d\underline{D}$ welling $\underline{u}\underline{U}$ nits, $\underline{g}\underline{G}$ roup $\underline{h}\underline{H}$ ousing, or \underline{a} SRO \underline{Unit} and is owned,
18	operated, or otherwise controlled by an accredited Post-Secondary Educational Institution as
19	defined in Section 209.3(i) of this Code. Unless expressly provided for elsewhere in this Code,
20	the use of Student Housing is permitted where the form of housing is permitted in the
21	underlying Zoning District in which it is located. Student Housing may consist of all or part of a
22	building, and Student Housing owned, operated, or controlled by more than one $p\underline{P}$ ost-
23	$\pm \underline{S}$ econdary Educational Institution may be located in one building.
24	

T
_

6

7

8

9

10

11

12

13

14

15

16

17

18

19

20

21

22

23

24

25

2 **Take-Out Food.** Retail Sales and Service Use without seating that provides ready-to-eat food 3 to a high volume of customers, who carry out the food for off-premises consumption. It sells in 4 disposable wrappers or containers ready-to-eat food, which is prepared on the premises and generally 5 intended for immediate consumption off the premises.

It includes, but is not limited to, delicatessens, ice cream and cookie stores, and retail bakeries. It does not include retail grocery stores with accessory take-out food activity, as described in Section 703.2(b)(1)(C) of this Code, or retail uses that sell prepackaged or bulk ready-to-eat foods with no onsite food preparation area, such as confectionery or produce stores.

It may provide off-site beer, wine, and/or liquor sales for consumption off the premises (with ABC license 20 or 21).

Tobacco Paraphernalia Establishment. A Retail Sales and Service Use where more than 10 percent of the square footage of occupied floor area, as defined in Section 102, or more than 10 linear feet of display area projected to the floor, whichever is less, is dedicated to the sale, distribution, delivery, furnishing, or marketing of Tobacco Paraphernalia from one person to another. For purposes of Sections 719, 719.1, 786, 723, and 723.1 of this Code, Tobacco Paraphernalia Establishments shall mean retail uses where Tobacco Paraphernalia is sold, distributed, delivered, furnished, or marketed from one person to another. "Tobacco Paraphernalia" means paraphernalia, devices, or instruments that are designed or manufactured for the smoking, ingesting, inhaling, or otherwise introducing into the body of tobacco, products prepared from tobacco, or controlled substances as defined in California Health and Safety Code Sections 11054, et seq. "Tobacco Paraphernalia" does not include lighters, matches, cigarette holders, any device used to store or preserve tobacco, tobacco, cigarettes, cigarette papers, cigars, or any other preparation of tobacco that is permitted by existing law. Medical Cannabis Dispensaries, as defined in Section 3301(f) of the San Francisco Health Code, are not Tobacco

Paraphernalia Establishments.

1	Trade Offices. A Non-Retail Sales and Service Use that includes business offices of building,
2	plumbing, electrical, painting, roofing, furnace, or pest control contractors, if no storage of equipment
3	or items for wholesale use are located on site. It may also include incidental accessory storage of office
4	supplies and samples if located entirely within an enclosed building having no openings other than
5	fixed windows or exits required by law within 50 feet of an R District, and if the storage of equipment
6	and supplies does not occupy more than of the total gross floor area of the use. No processing of
7	building materials, such as mixing of concrete or heating of asphalt shall be conducted on the
8	premises. Parking, loading, and unloading of all vehicles used by the contractor shall be located
9	entirely within the building containing the use.
10	Trade School. An Institutional Education Use, public or private, where industrial arts is the
11	primary course of study. Such use is not required to submit an institutional master plan pursuant to
12	Section 304.5 of this Code.
13	Trade Shop. A Retail Sales and Service Use that provides custom-crafted goods and/or
14	services for sale directly to the consumer, reserving some storefront space for display and retain
15	service, subject to the conditions in Section 202.2. A trade shop includes, but is not limited to:
16	(a) Repair of personal apparel, accessories, household goods, appliances, furniture and similar
17	items, but excluding repair of motor vehicles and structures;
18	(b) Upholstery services;
19	(c) Carpentry;
20	(d) Printing of a minor processing nature, including multi-copy and blueprinting services and
21	printing of pamphlets, brochures, resumes, and small reports, but excluding printing of books,
22	magazines, or newspapers;
23	(e) Tailoring; and
24	(f) Other artisan craft uses, including fine arts uses. Arts Activities and Light Manufacturing
25	shall be considered distinct from Trade Shops.
	Treasurer. The Treasurer for the City and County of San Francisco.

1	Truck Terminal. An Industrial Use where trucks meet and transfer goods to each other for
2	shipment to other places.
3	\underline{U}
4	Urban Agriculture. See Agriculture, Urban.
5	SEC. 102.28. Use. The purpose for which land or a structure, or both, are legally
6	designed, constructed, arranged, or intended, or for which they are legally occupied or
7	maintained, let, or leased.
8	Use Size (Non-Residential). See Non-Residential Use Size.
9	Utility and Infrastructure. A Use Category that includes Community Recycling Center,
10	Internet Service Exchange, Public Transportation Facility, Public Utilities Yard, Wireless
11	Telecommunications Service (WTS) Facility, and Utility Installation.
12	Utility Installation. A Utility and Infrastructure Use that includes, but is not necessarily limited
13	to, water, gas, electric, transportation, or communications utilities, or public service facility, provided
14	that operating requirements necessitate placement at this location. This use does not include Wireless
15	Telelcommunication Facilities, or Public Transportation Facilities, as defined in this Section of the
16	<u>Code.</u>
17	\underline{V}
18	Vehicle Storage Garage. A Retail Automotive Use that provides for the storage of buses,
19	recreational vehicles, mobile homes, trailers, or boats and/or storage for more than 72 hours of other
20	vehicles in an enclosed structure. It shall not include rooftop storage. A Vehicle Storage Garage shall
21	comply with the street frontage requirements of the district in which it is located.
22	Vehicle Storage Lot. A Retail Automotive Use that provides for the storage of buses,
23	recreational vehicles, mobile homes, trailers, or boats and/or storage for more than 72 hours of other
24	vehicles on an open lot. It shall not include rooftop storage. Vehicle Storage Lots shall comply with the
25	Screening and Greening requirements of Section 142.

SEC. 102.31. Vehicular Use Areas. Vehicular use areas are defined as any An area of a lot
not located within any enclosed or partially enclosed structure and that is devoted to a use by
or for motor vehicles including parking (accessory or non-accessory); and $a\underline{A}$ utomotive $u\underline{U}$ ses
as defined in Section 223 that are not enclosed by a structure including, but not limited to,
storage of automobiles, trucks or other vehicles; gasoline stations; car washes; motor vehicle
repair shops; loading areas; and service areas. Vehicular use areas shall be subject to
landscaping and screening requirements of Section 142(b). under the following circumstances:
(a) Construction or installation of any vehicular use area;
(b) Existing vehicular use areas that are accessory to an existing principal use if the property
will add gross floor area equal to 20 percent or more of the gross floor area of the existing buildings
on the lot or 3,000 square feet, whichever is less;
(c) The repair, rehabilitation or expansion of any existing vehicular use are, if such change
would increase the number of existing parking spaces by 4 or more spaces; or
(d) The excavation and reconstruction of an existing vehicular use area if such excavation
involves the removal of 200 square feet or more of the asphalt, concrete or other pavement devoted to
vehicular use. This provision does not apply to resurfacing of pavement due to emergency work on
underground storage tanks, other emergency utility access, or in response to a public health and safety
action required by the local, state, or federal government.
\underline{W}
Waiver Agreement. An agreement acceptable in form and substance to the City Attorney and
the Planning Department under which the City agrees to waive all or a portion of the Community
Improvements Impact Fee.
Walk-Up Facility. A Use Characteristic defined as a structure designed for provision of
pedestrian-oriented services when located on an exterior building wall, including window service, self-

service operations, and automated bank teller machines (ATMs).

1	Wholesale Sales. A Non-Retail Sales and Service Use that exclusively provides goods or
2	commodities for resale or business use, including accessory storage. It shall not include a
3	nonaccessory storage warehouse.
4	SEC. 102.30. Width, of a Street or Alley. Unless specified elsewhere in this Code, the
5	width of a street or alley shall be the distance measured along a line that is perpendicular to
6	the centerline of that street or alley and extends from the mid-point of the front property line of
7	a given parcel to a front property line on the opposite side of that street or alley.
8	Wireless Telecommunication Services (WTS) Facility: A Utility and Infrastructure Use defined
9	as facility that sends and/or receives wireless radio frequency (RF) signals, AM/FM, microwave, or
10	electromagnetic waves, to provide transmission of voice, data, images or other information; including
11	but not limited to digital (previously "cellular") mobile phone service, personal communication service
12	and paging services.
13	Such facilities include, but are not limited to, directional (panel), omni-directional (whip) and
14	parabolic antennas, related electronic equipment, power sources, screening elements, supporting
15	equipment, towers and structures.
16	The term does not include mobile transmitting devices used by wireless service subscribers,
17	such as vehicle or hand held radios/telephones and their associated transmitting Antennas, nor does
18	this definition include facilities deemed exempt by Federal Communications Commission's Over The
19	Air Receiving Device (FCC OTARD) rules. A WTS Facility is also referred to as a "Personal Wireless
20	Services Facility."
21	<u>X, Y, Z</u>
22	<u>None.</u>
23	SEC. 121.5. DEVELOPMENT OF LARGE LOTS, RESIDENTIAL DISTRICTS.
24	In order to promote, protect, and maintain a scale of development which is appropriate to each
25	district and compatible with adjacent buildings, new construction or significant enlargement of existing

buildings on lots of the same size or larger than the square footage stated in the table below shall be permitted only as conditional uses subject to the provisions set forth in Sections 303 of this Code.

-District	Lot Size Limit
RTO, RTO M	10,000

In addition to the criteria of Section 303(c)(1) of this Code, the Planning Commission shall consider the extent to which the following criteria are met:

- (1) The mass and articulation of the proposed structures are compatible with the intended scale of the district.
- (2) For development sites greater than ½-acre, the extension of adjacent alleys or streets onto or through the site, and/or the creation of new publicly-accessible streets or alleys through the site as appropriate, in order to break down the scale of the site, continue the surrounding existing pattern of streets and alleys, and foster beneficial pedestrian and vehicular circulation.
- (3) The site plan, including the introduction of new streets and alleys, the provision of open space and landscaping, and the articulation and massing of buildings, is compatible with the goals and policies of the applicable Area Plan in the General Plan.

SEC. 121.8. USE SIZE LIMITS (NON-RESIDENTIAL), PDR-1-B AND PDR-2 DISTRICTS.

In order to preserve land and building space for light industrial activities, non-accessory retail and office uses that exceed the square footage stated in the table below shall not be permitted in PDR-1-B and PDR-2 Districts. The use area shall be measured as the occupied floor area of all retail or offices activities on a lot, as defined in the land use controls for PDR Districts in Section 218 (Retail Sales and Personal Services) and Section 219 (Offices) of this Code. Additionally, a cumulative use size maximum applies in PDR-1-B and PDR-2 Districts, such that the combined floor area of any and all uses permitted by Sections 218 and 219 may not exceed the limits stated in the table below for any given lot.

These use size maximum limits shall not apply to accessory uses, as defined in Section 204.3 of this Code.

-District	Cumulative Use Size Limit, All Uses per Section 218	Cumulative Use Size Limit, All Uses per Section 219	Total Size Maximum. All Uses per Sections 218 and 219 Combined
PDR 1-B	2,500 sq. ft.	5,000 sq. ft.	7,500 sq. ft.
PDR-2	2,500 sq. ft.	5,000 sq. ft.	5,000 sq. ft.

SEC. 121.9. SUBDIVISION OF LARGE LOTS, PDR DISTRICTS.

In order to promote, protect, and maintain viable space for a wide range of light industrial uses in PDR Districts, in furtherance of Objective 4 of the Commerce and Industry Element and Policies 1.5 and 8.1 of the Bayview Hunters Point Area Plan, any proposal to subdivide, resubdivide, or perform a lot line adjustment to a parcel that is equal to or greater than 10,000 square feet, into one or more smaller parcels, shall be permitted only with conditional use approval.

Additionally, all proposals for the subdivision, resubdivision, or lot line adjustments of parcels in PDR Districts shall be evaluated in consideration of the following criteria in order to further Objective 4 of the Commerce and Industry Element and Policies 1.5 and 8.1 of the Bayview Hunters Point Area Plan:

- $(\mathcal{L}\underline{a})$ The proposed parcelization will support light industrial activities in the district.
- $(2-\underline{b})$ If the resulting parcelization will require demolition of a structure, the demolition of the structure complies with the replacement requirement per Section 230.
- $(3-\underline{c})$ The uses proposed for the parcels, if any, comply with the cumulative use size limits <u>detailed in the PDR Zoning Control Table.</u> <u>per Section 121.8, and other requirements of this Code.</u>

SEC. 124. BASIC FLOOR AREA RATIO.

(a) Except as provided in Subsections (b), (c), (d), (e) and (l) of this Section, the basic floor area ratio limits specified in *Zoning Control Table for the district in which the lot is located the following table* shall apply to each building or development in the districts indicated.

TABLE 124

BASIC FLOOR AREA RATIO LIMITS

District	Basic Floor Area Ratio Limit
RH-1(D), RH-1, RH-1(S), RH-2, RH-3, RM-1, RM-2, RTO, RTO-M	1.8 to 1
RM-3	3.6 to 1
RM-4	4.8 to 1
RC-1, RC-2	1.8 to 1
RC-3	3.6 to 1
RC-4	4.8 to 1
RED, RED-MX	1.0 to 1
RSD, SPD	1.8 to 1
NC-1, NCT-1	
NC-S	
Inner Clement	1.8 to 1
Inner Sunset	
Outer Clement	

<i>Haight</i>	
North Beach	
Sacramento	
24th Street - Noe Valley	
West Portal	
NC-2, NCT-2, SoMa, Ocean Avenue	
Broadway	
Upper Fillmore	
Polk	
Valencia	2.5 to 1
24th Street-Mission	
Glen Park	
Folsom Street	
<i>RCD</i>	
Castro	
Hayes-Gough	
Upper Market	3.0 to 1
<i>Union</i>	
NC-3, NCT-3, Mission Street	3.6 to 1

1		The state of the s
1 2	SLR, SLI	2.5 to 1
3	SSO and in a 40 or 50 foot height district	3.0 to 1
4 5	SSO and in a 65 or 80 foot height district	4.0 to 1
6 7	SSO and in a 130 foot height district	4.5 to 1
8 9 10 11	MUG, MUO, MUR, UMU, WMUG, WMUO, SALI, PDR-1-B, PDR-1-D, PDR-1-G, and PDR-2 in a 40, 45, or 48 foot height district	3.0 to 1
13 14 15 16	MUG, MUO, MUR, UMU, WMUG, WMUO, SALI, PDR-1-B, PDR-1-D, PDR-1-G, and PDR-2 in a 50, 55, or 58 foot height district	4.0 to 1
18 19 20 21	MUG, MUO, MUR, UMU, WMUG, WMUO, SALI, PDR-1-B, PDR-1-D, PDR-1-G, and PDR-2 in a 65 or 68 foot height district	5.0 to 1
22232425	MUG, MUO, MUR, UMU, WMUG, WMUO, SALI, PDR-1-B, PDR-1-D, PDR-1-G, and PDR-2 in a 85 foot height	6.0 to 1

1	district	
2		
3	MUG, MUO, MUR, UMU, WMUG,	7.5 to 1
4	WMUO, SALI, PDR-1-B, PDR-1-D,	
5	PDR-1-G, and PDR-2 in a height district	
6	over 85 feet	

(b) In R, <u>RC</u>, NC, and Mixed Use Districts, the above floor area ratio limits shall not apply to dwellings or to other residential uses. In Chinatown Mixed Use Districts, the above floor area ratio limits shall not apply to institutions, and mezzanine commercial space shall not be calculated as part of the floor area ratio.

* * * *

(f) For buildings in C-3-G and C-3-S Districts, other than those designated as Significant or Contributory pursuant to Article 11 of this Code, additional square footage above that permitted by the base floor area ratio limits set forth above may be approved for construction of dwellings on the site of the building affordable for 20 years to households whose incomes are within 150 percent of the median income as defined herein, in accordance with the conditional use procedures and criteria as provided in Section 303 of this Code. For buildings in the C-3-G District designated as Significant or Contributory pursuant to Article 11 of this Code, additional square footage above that permitted by the base floor area ratio limits set forth above up to the **Gross** fFloor **aA**rea* of the existing building may be approved, in accordance with the conditional use procedures and criteria as provided in Section 303 of this Code, where: (i) (1) TDRs (as defined by Section 128(a)(5)) were transferred from the lot containing the Significant or Contributory building prior to the effective date of the amendment to Section 124(f) adding this paragraph when the floor area transferred was occupied by a non-profit corporation or institution meeting the requirements for exclusion from *G**ross** Ffloor**

Area calculation under Section 102.9(b)(15) of this Code; (ii) (2) the additional square footage includes only the amount necessary to accommodate dwelling units and/or group housing units that are affordable for not less than 50 years to households whose incomes are within 60 percent of the median income as defined herein together with any social, educational, and health service space accessory to such units; and (iii) (3) the proposed change in use to dwelling units and accessory space and any construction associated therewith, if it requires any alternation to the exterior or other character defining features of the Significant or Contributory Building, is undertaken pursuant to the duly approved Permit to Alter, pursuant to Section 1110; provided, however, that the procedures otherwise required for a Major Alteration as set forth in *Sections 1111.2-1111.6 1111.4 and 1111.5 and shall be deemed applicable to any such Permit to Alter.

(1) Any dwelling approved for construction under this provision shall be deemed a "designated unit" as defined below. Prior to the issuance by the Director of the Department of Building Inspection ("Director of Building Inspection") of a site or building permit to construct any designated unit subject to this Section, the permit applicant shall notify the Director of Planning and the Director of Property in writing whether the unit will be an owned or rental unit as defined in Section 401 of this Code.

(2) Within 60 days after the issuance by the Director of Building Inspection of a site or building permit for construction of any unit intended to be an owned unit, the Director of Planning shall notify the City Engineer in writing identifying the intended owned unit, and the Director of Property shall appraise the fair market value of such unit as of the date of the appraisal, applying accepted valuation methods, and deliver a written appraisal of the unit to the Director of Planning and the permit applicant. The permit applicant shall supply all information to the Director of Property necessary to appraise the unit, including all plans and specifications.

(3) Each designated unit shall be subject to the provisions of Section 413 of this
Code. For purposes of this Subsection and the application of Section 413 of this Code to
designated units constructed pursuant to this Subsection, the definitions set forth in Section
401 of this Code shall apply, with the exception of the following definitions, which shall
supersede the definitions of the terms set forth in Section 401:

- (A) "Base price" shall mean 3.25 times the median income for a family of four persons for the County of San Francisco as set forth in California Administrative Code Section 6932 on the date on which a housing unit is sold.
- (B) "Base rent" shall mean $\underline{0}$.45 times the median income for the County of San Francisco as set forth in California Administrative Code Section 6932 for a family of a size equivalent to the number of persons residing in a household renting a designated unit.
- (C) "Designated unit" shall mean a housing unit identified and reported to the Director by the sponsor of an office development project subject to this Subsection as a unit that shall be affordable to households of low or moderate income for 20 years.
- (D) "Household of low or moderate income" shall mean a household composed of one or more persons with a combined annual net income for all adult members which that does not exceed 150 percent of the qualifying limit for a median income family of a size equivalent to the number of persons residing in such household, as set forth for the County of San Francisco in California Administrative Code Section 6932.
- (E) "Sponsor" shall mean an applicant seeking approval for construction of a project subject to this Subsection and such applicants' successors and assigns.
- (g) The allowable gGross fFloor aArea on a lot which is the site of an unlawfully demolished building that is governed by the provisions of Article 11 shall be the gGross fFloor aArea of the demolished building for the period of time set forth in, and in accordance with the provisions of, Section 1114 1116 of this Code, but not to exceed the basic floor area permitted by this Section.

- (h) In calculating the permitted floor area of a new structure in a C-3 District, the lot on which an existing structure is located may not be included unless the existing structure and the new structure are made part of a single development complex, the existing structure is or is made architecturally compatible with the new structure, and, if the existing structure is in a Conservation District, the existing structure meets or is made to meet the standards of Section 1109(c), and the existing structure meets or is reinforced to meet the standards for seismic loads and forces of the 1975 Building Code. Determinations under this Paragraph shall be made in accordance with the provisions of Section 309.
- (i) In calculating allowable gross floor area on a preservation lot from which any TDRs have been transferred pursuant to Section 128, the amount allowed herein shall be decreased by the amount of gross floor area transferred.
- (j) Within any RSD, SPD, SLR, SLI or SSO District, $\underline{\mathit{HL}}$ ive/ $\underline{\mathit{wW}}$ ork $\underline{\mathit{wU}}$ nits constructed above the floor area ratio limits in pursuant to Section 102.9(b)(19) (Floor Area Ratio, subsection (b)(19)) of this Code shall be subject to the following conditions and standards:
- (1) Considering all \underline{dD} welling \underline{uU} nits and all \underline{tL} ive/ \underline{wW} ork \underline{uU} nits on the lot, existing and to be constructed, there shall be no more than one \underline{tL} ive/ \underline{wW} ork \underline{uU} nit and/or \underline{dD} welling \underline{uU} nit per 200 square feet of lot area, except that, for projects in the RSD District which will exceed 40 feet in height, and therefore are required to obtain conditional use approval, the allowable density for \underline{dD} welling \underline{uU} nits and \underline{tL} ive/ \underline{wW} ork \underline{uU} nits shall be established as part of the conditional use determination; and
- (2) The parking requirement for $\frac{dL}{dL}$ ive/ $\frac{dL}{dL}$ or $\frac{dL}{dL}$ in the subject to this subsection shall be equal to that required for dwelling units within the subject district.
- (k) For buildings in C-3-G and C-3-S Districts that are not designated as Significant or Contributory pursuant to Article 11 of this Code, additional square footage above that permitted by the base floor area ratio limits set forth above may be approved for construction of a project, or portion thereof, that constitutes a Student Housing project, as defined in

1	Section 102.36 of this Code. Such approval shall be subject to the conditional use procedures
2	and criteria in Section 303 of this Code.

(I) In the Cesar Chavez/Valencia Streets Medical Use Special Use District, as described in Section 249.68 of this Code, the basic floor area ratio limit shall be 2.6 to 1, subject to Conditional Use Authorization of a <u>hH</u>ospital, <u>medical center or other medical institution</u>.

SEC. 127. TRANSFER OF PERMITTED BASIC GROSS FLOOR AREA.

- (a) When Allowed. The maximum permitted <u>&G</u>ross <u>fF</u>loor <u>&A</u>rea for any building or development on a lot may be increased by transfer to such lot of basic <u>&G</u>ross <u>fF</u>loor <u>&A</u>rea that is permitted <u>in the Zoning Control Table for the district in which the lot is located under Section 124 of this Code</u> but unbuilt upon an adjacent lot <u>which that</u> is occupied by a<u>n</u> historical, architectural or aesthetic landmark that has been so designated by the Board of Supervisors pursuant to Article 10 of this Code. For the purposes of this Section, an "adjacent lot" is one <u>which that</u> either abuts for a distance not less than 25 feet along a side or rear lot line of the lot to which the basic gross floor area transfer is made (hereinafter referred to as the "transferee lot"), or would so abut for such a distance if not separated solely by a street or an alley.
- (b) Amount of TDR Available for Transfer. The maximum TDR available for transfer from a Transfer Lot consists of the difference between (1) the allowable gross floor area permitted on the Transfer Lot by Section 124 and (2) the gross floor area of the development located on the Transfer Lot.
- (c)Eligibility of Development Lots and Limitation on Use of TDR on Development Lots. TDR may be used to increase the allowable gGross fFloor aArea of a development on a Development Lot if the following requirements and restrictions are satisfied:
 - (1) Transfer of Development Rights shall be limited to the following:
 - (A) The Transfer Lot and the Development Lot are located in a C-3

Zoning District; or

1	(B) the Transfer Lot contains a Significant building and is located in the
2	South of Market Extended Preservation District, as set forth in Section 819, and the
3	Development Lot is located in a C-3 District; or

- (C) the Transfer Lot is in a P District adjacent to a C-3 District and meets the requirements established in subsection (a)(4) above and the Development Lot is located in a C-3 District; or
- (D) the Transfer Lot is located in any C-3 District and contains an individual landmark designated pursuant to Article 10 and the Development Lot is located in any C-3 District.
- (2) TDR may not be transferred for use on any lot on which is or has been located a Significant or Contributory building; provided that this restriction shall not apply if the designation of a building is changed to Unrated; nor shall it apply if the Historic Preservation Commission finds that the additional space resulting from the transfer of TDR is essential to make economically feasible the reinforcement of a Significant or Contributory building to meet the standards for seismic loads and forces of the Building Code, in which case TDR may be transferred for that purpose subject to the limitations of this Section and Article 11, including Section 1111.6. Any alteration shall be governed by the requirements of Sections 1111 to 1111.6.
- (3) Notwithstanding any other provision of this Section, development on a Development Lot is limited by the provisions of this Code, other than those on floor area ratio, governing the approval of projects, including the requirements relating to height, bulk, setback, sunlight access, and separation between towers, and any limitations imposed pursuant to Section 309 review applicable to the Development Lot. The total allowable gross floor area of a development on a Development Lot may not exceed the limitation imposed by Section 123(c).

- (d) Limitations. No transfer of permitted gross floor area shall serve to increase the total gross floor area permitted under this Code on the adjacent lot and the transferee lot taken together, either presently or prospectively. No building permit application shall be approved by the *Planning* Department of City Planning at any time, nor shall any building permit be issued by any City department at any time, if the result of such approval or issuance would be to increase the total permitted gGross fFloor aArea of both such lots taken together above such total as calculated on the basis of the floor area ratio limits prevailing at that time for such lots.
- (e) **Completed Transfers.** Any transfer of permitted gGross fFloor aArea completed prior to the effective date of this Section shall be effective notwithstanding the location of the transferee lot outside the C-3-O District and notwithstanding the aggregate transfer of more than ½ the gross floor area permitted on the adjacent lot under the basic floor area ratio limit, provided all other conditions of this Section have been met.
- (f) Restrictions on Transfer. Any restrictions or limitations imposed upon any lot by virtue of the transfer of gGross gFloor gGross gFloor gGross notwithstanding an amendment of this Section which removes authorization for such a transfer.

SEC. 128. TRANSFER OF DEVELOPMENT RIGHTS IN C-3 DISTRICTS.

(a) **Definitions.**

1

2

3

4

5

6

7

8

9

10

11

12

13

14

15

16

17

18

19

20

21

22

23

24

- (1) "Development Lot." A lot to which TDR may be transferred to increase the allowable gross floor area of development thereon beyond that otherwise permitted by Section 124 the Zoning Control Table for the district in which the lot is located.
 - (2) "Owner of Record." The owner or owners of record in fee.
- (3) "Preservation Lot." A parcel of land on which is either (A) a Significant or Contributory building (as designated pursuant to Article 11); or (B) a Category V Building that has complied with the eligibility requirement for transfer of TDR as set forth in Section Supervisor Wiener

- 1109(c); or (C) a structure designated an individual landmark pursuant to Article 10 of this Code. The boundaries of the Preservation Lot shall be the boundaries of the Assessor's lot on which the building is located at the time the ordinance or, as to Section 1109(c), resolution, making the designation is adopted, unless boundaries are otherwise specified in the ordinance.
- (4) "Transfer Lot." A Preservation Lot located in a C-3 District from which TDR may be transferred. A lot zoned P (public) may in no event be a Transfer Lot unless a building on that lot is (A) owned by the City and County of San Francisco; and (B) located in a P District adjacent to a C-3 District; and (C) designated as an individual landmark pursuant to Article 10 of this Code, designated as a Category I Significant Building pursuant to Article 11 of this Code, or listed on the National Register of Historic Places; and (D) the TDR proceeds are used to finance, in whole or in part, a project to rehabilitate and restore the building in accordance with the Secretary of Interior standards. For the purposes of Section 128(b), a lot zoned P which that satisfies the criteria of this subsection (4) to qualify as a "Transfer Lot" shall be deemed to have an allowable gross floor area of 7.5:1 under Section 124.
- (5) "Transferable Development Rights (TDR)." Units of gross floor area which that may be transferred, pursuant to the provisions of this Section and Article 11 of this Code, from a Transfer Lot to increase the allowable gross floor area of a development on a Development Lot.
 - (6) "Unit of TDR." One unit of TDR is one square foot of gross floor area.
- (b) **Amount of TDR Available for Transfer.** The maximum TDR available for transfer from a Transfer Lot consists of the difference between (1) the allowable gGross fFloor aArea permitted on the Transfer Lot by f the f the f to f the f the

25 * * *

SEC. 136. OBSTRUCTIONS OVER STREETS AND ALLEYS AND IN REQUIRED SETBACKS, YARDS, AND USABLE OPEN SPACE.

3					
4	and			Open	
5	40	Ks			
6	Streets Alleys	Setbacks	Yards	Usable Space	
7	Str	Se	۲a	Us Sp	
8					* * * *
9					(b) No obstruction shall be constructed, placed, or maintained
10					in any such required open area except as specified in this Section.
11					in any sacrification open area except as specified in this occiton.
12					(c) The permitted obstructions shall be as follows:
13					
14	Х	Х			
15	Α	Χ			* * * *
16					(12) <u>Awnings, Canopies, and</u> <u>Mm</u> arquees, <u>awnings and canopies</u>
17					in P, NC, C, M, MUG, MUO, MUR, UMU, RSD, SPD, SLR, SLI, DTR and
18					SSO districts, and for Limited Commercial Uses in Residential and
19					RTO Districts, as <u>defined in Section 102 and</u> regulated by the Building
20					Code, and as further limited in Section 136.1 and other provisions of
21					this Code;
22					* * * *

1

2

23

24

1	SEC. 136.1. AWNINGS, CANOPIES AND MARQUEES IN LIMITED COMMERCIAL USES,
2	NEIGHBORHOOD COMMERCIAL DISTRICTS, EASTERN NEIGHBORHOODS MIXED USE
3	AND SOUTH OF MARKET MIXED USE DISTRICTS.
4	In addition to the limitations of Section 136, especially Paragraph 136(c)(12), the
5	following provisions shall apply to <u>all Limited Commercial Uses, and in NC, Eastern Neighborhoods</u>
6	Mixed Use and South of Market Mixed Use Districts.
7	In Residential and Residential Enclave Districts, awnings are permitted only for Limited
8	Commercial Uses, as described in Section 186 of this Code, for Limited Commercial Uses permitted in

The addition or alteration of awnings, canopies, or marquees on a landmark site or in a historic district shall require a certificate of appropriateness; in accordance with Section 1006, et seq. of this Code. Signage on awnings, canopies, and marquees may be further regulated by Article 6 of this Code.

landmark buildings by Section 186.3, and for Limited Corner Commercial Uses as described in Section

231 of this Code. Canopies and marquees are not permitted.

(a) **Awnings.** Awnings, as defined in Section <u>102</u> <u>790.20</u> of this Code, shall be regulated <u>in Limited Commercial Uses, Neighborhood Commercial Districts, Eastern Neighborhoods</u>

<u>Mixed Use and South of Market Mixed Use Districts as set forth</u> below.

All portions of any permitted awning shall be not less than eight feet above the finished grade, excluding any valance <u>that which</u> shall not be less than seven feet above the finished grade. No portion of any awning shall be higher than the windowsill level of the lowest story (if any) exclusive of the ground story and mezzanine, <u>or extend above the bottom of a projecting upper-story window bay, or cover any belt cornice or horizontal molding,</u> provided that no such awning shall in any case exceed a height of 16 feet or the roofline of the building to which it is attached, whichever is lower. <u>Where external piers or columns define individual storefront bays, an awning may not cover such piers or columns.</u>

(1) Limited Commercial Uses and NC-1, NCT-1, and CRNC Districts. The horizontal projection of any awning shall not exceed four feet from the face of a building. The Supervisor Wiener

1	vertical distance from the top to the bottom of any awning shall not exceed four feet, including
2	any valance. Awnings for Commercial Uses in Residential and Residential Enclave Districts may be
3	located only along the building frontage dedicated to commercial use and may not extend above the
4	ground floor. Only awnings covered with cloth are permitted in the Residential Districts.

(2) All Other Neighborhood Commercial Districts, Eastern Neighborhoods Mixed Use and South of Market Mixed Use Districts. When the width of all awnings is 10 ten feet or less along the direction of the street, the horizontal projection of such awnings shall not exceed six feet from the face of any supporting building and the vertical distance from the top to the bottom of such awnings shall not exceed six feet, including any valance. When the width of all awnings exceeds ten 10 feet measured along the direction of the street, the horizontal projection of such awnings shall not exceed four feet from the face of the supporting building and the vertical distance from the top to the bottom of such awnings shall not exceed four feet, including any valance.

NOTE: These illustrations are diagrams showing maximum dimensions and are not design examples.

* * * *

- (b) **Canopies.** Canopies, as defined in Section <u>102</u> <u>790.26</u> of this Code, shall be regulated *in Limited Commercial Uses, Neighborhood Commercial Districts, Eastern Neighborhoods* <u>Mixed Use and South of Market Mixed Use Districts</u> <u>as set forth</u> below.
- (1) Limited Commercial Uses and NC-1, NCT-1, and CRNC Districts. No canopy shall be permitted in any Limited Commercial Use or in any NC-1, NCT-1, or CRNC District.
- (2) **All Other** Neighborhood Commercial Districts, Eastern Neighborhoods Mixed Use and South of Market Mixed Use Districts. The maximum width of any canopy shall be 10 feet. The horizontal projection of any canopy may extend to a point not closer than two feet from the curb. The outer column support shall be located in the outer one-third 1/3 of the Supervisor Wiener

sidewalk and shall be no less than four feet from the building face to ensure adequate clear
space along the sidewalk. The vertical distance from the top to the bottom of the canopy shall
not exceed an average of two feet, including any valance. The highest point of the canopy
shall not exceed a point four feet above the door opening or 16 feet, whichever is less. Al
portions of any canopy, excluding the column supports and excluding any valance $\frac{which}{tha}$
may be not less than seven feet above the finished grade, shall be not less than eight fee
above the finished grade. Canopies shall not be spaced closer than 20 feet from each other
measured from centerline to centerline.

NOTE: These illustrations are diagrams showing maximum dimensions and are not design examples.

* * * *

- (c) **Marquees.** Marquees, as defined in Section <u>102</u> 790.58 of this Code, shall be regulated <u>in Limited Commercial Uses</u>, <u>Neighborhood Commercial Districts</u>, <u>Eastern Neighborhoods</u>

 <u>Mixed Use and South of Market Mixed Use Districts</u> as set forth below.
- (1) Limited Commercial Uses and NC-1, <u>NCT-1</u>, <u>and CRNC</u> Districts. No marquee shall be permitted in any Limited Commercial Use or in any NC-1, <u>NCT-1</u>, <u>or CRNC</u> District.
- (2) All Other Neighborhood Commercial Districts, Eastern Neighborhoods Mixed Use and South of Market Mixed Use Districts. The vertical distance from the top to the bottom of any marquee shall not exceed three feet, and the horizontal projection shall not extend beyond a point not closer than two feet from the curb.
- (A) A marquee projecting more than 2/3 two-thirds of the distance from the property line to the curb line shall not exceed 10 feet or 50 percent of the length of the building along the direction of the street, whichever is less. All portions of such marquee shall be not less than 12 feet nor more than 16 feet in height above the finished grade, nor higher than the

windowsill level exclusive of the ground story and mezzanine. Each building frontage shall be
considered separately.

NOTE: These illustrations are diagrams showing maximum dimensions and are not design examples.

* * * *

(B) A marquee projecting less than <u>two-thirds 2/3</u>-of the distance from the property line to the curb line shall not exceed 25 feet or 50 percent of the length of the building along the direction of the street, whichever is less. All portions of such marquee shall be not less than 10 feet nor more than 16 feet above the finished grade, nor higher than the windowsill level or windows on the building fa*eç*ade on which the marquee is placed, exclusive of the ground story and mezzanine. Each building frontage shall be considered separately.

NOTE: These illustrations are diagrams showing maximum dimensions and are not design examples.

* * * *

(C) A marquee projecting less than four feet from the property line and not exceeding two feet in thickness may extend over the total length of the building along the direction of the street. All portions of such marquee shall not be less than 10 feet nor more than 16 feet above the finished grade, nor higher than the windowsill level or windows on the building faeçade on which the marquee is placed, exclusive of ground story and mezzanine. Each building frontage shall be considered separately.

NOTE: These illustrations are diagrams showing maximum dimensions and are not design examples.

24 ****

1	SEC. 136.2. OBSTRUCTIONS OVER STREETS AND ALLEYS AND IN REQUIRED SETBACKS,
2	YARDS, AND USABLE OPEN SPACE IN MIXED USED DISTRICTS.
3	In additional to the limitations of limitations of Section 136, especially Paragraph 136(c)(12),
4	the following provisions shall apply in Mixed Use Districts.
5	(a) Awnings. All portions of any permitted awning shall be not less than eight feet above the
6	finished grade, excluding any valance which shall not be less than seven feet above the finished grade.
7	No portion of any awning shall be higher than the windowsill level of the lowest story (if any), exclusive
8	of the ground story and mezzanine, provided that no such awning shall in any case exceed a height of
9	16 feet or the roofline of the building to which it is attached, whichever is lower.
10	(1) Chinatown Residential Neighborhood Commercial District. The horizontal
11	projection of any awning shall not exceed four feet from the face of a building. The vertical distance
12	from the top to the bottom of any awning shall not exceed four feet, including any valance.
13	(2) All Other Mixed Use Districts. When the width of all awnings is less than 10 feet
14	along the direction of the street, the horizontal projection of such awnings shall not exceed six feet from
15	the face of any supporting building and the vertical distance from the top to the bottom of such awnings
16	shall not exceed six feet, including any valance. When the width of all awnings exceeds 10 feet
17	measured along the direction of the street, the horizontal projection of such awnings shall not exceed
18	four feet from the face of the supporting building and the vertical distance from the top to the bottom of
19	such awnings shall not exceed four feet, including any valance.
20	(b) Canopies.
21	(1) Chinatown Residential Neighborhood Commercial District. No canopy shall be
22	permitted in any Residential Neighborhood Commercial District.
23	(2) All Other Mixed use Districts. The maximum width of any canopy shall be 10 feet.
24	The horizontal projection of any canopy may extend to a point two feet from the curb. The outer column
25	support shall be located in the outer 1/3 of the sidewalk and shall be no less than four feet from the

building face to ensure adequate clear space along the sidewalk. The vertical distance from the top to

1	the bottom of the canopy shall not exceed two feet, including any valance. All portions of any canopy,
2	excluding the column supports and excluding any valance which may be not less than seven feet above
3	the finished grade, shall be not less than eight feet above the finished grade. Canopies shall not be
4	spaced closer than twenty feet from each other, measured from centerline to centerline.
5	(c) Marquees.
6	(1) Chinatown Residential Neighborhood Commercial District. No marquee shall be
7	permitted in any Residential Neighborhood Commercial District.
8	(2) All Other Mixed Use Districts. The vertical distance from the top to the bottom of
9	any marquee shall not exceed three feet and the horizontal projection shall not extend beyond a point
10	two feet from the curb.
11	(A) A marquee projecting more than 2/3 of the distance from the property line to
12	the curb line shall not exceed 10 feet or 50 percent of the length of the building, along the direction of
13	the street, whichever is less. All portions of such marquee shall be not less than 12 feet nor more than
14	16 feet in height above the finished grade, nor higher than the windowsill level, exclusive of the ground
15	story and mezzanine. Each building frontage shall be considered separately.
16	(B) A marquee projecting less than 2/3 of the distance from the property line to
17	the curb line shall not exceed 25 feet or 50 percent of the length of the building along the direction of
18	the street, whichever is less. All portions of such marquee shall be not less than 10 feet nor more than
19	16 feet above the finished grade, nor higher than the windowsill level of windows on the building
20	facade on which the marquee is placed, exclusive of the ground story and mezzanine. A separate
21	building permit for a marquee shall be required for each building frontage.
22	SEC. 136.3. AWNINGS, CANOPIES AND MARQUEES IN THE NORTH OF MARKET
23	RESIDENTIAL SPECIAL USE DISTRICT.
24	(a) Awnings. Awnings, as defined in Section 790.20 of this Code, shall be permitted on the
25	ground story and second story, subject to the following regulations:

1	(1) All portions of any permitted awning shall be not less than eight feet above the
2	finished grade, excluding any valance which shall not be less than seven feet above the finished grade.
3	No portion of any awning shall be higher than the windowsill level of the story immediately above.
4	(2) When the width of all awnings on a single building is 10 feet or less along the
5	direction of the street, the horizontal projection of such awnings shall not exceed six feet from the face
6	of any supporting building and the vertical distance from the top to the bottom of such awnings shall
7	not exceed six feet, including any valance. When the width of all awnings on a single building exceeds
8	10 feet measured along the direction of the street, the horizontal projection of such awnings shall not
9	exceed four feet from the face of the supporting building and the vertical distance from the top to the
10	bottom of such awnings shall not exceed four feet, including any valance.
11	(b) Canopies. Canopies, as defined in Section 790.26 of this Code, shall be permitted, subject to
12	the following regulations:
13	(1) The maximum width of any canopy shall be 10 feet. The horizontal projection of any
14	canopy may extend to a line on the sidewalk not closer than two feet from the curb. The outer column
15	support shall be located in the outer 1/3 of the sidewalk. The vertical distance from the top to the
16	bottom of the canopy shall not exceed an average of two feet, including any valance. The highest point
17	of the canopy shall not exceed a point four feet above the door opening or 16 feet, whichever is less. All
18	portions of any canopy, excluding the column supports and excluding any valance which may be not
19	less than seven feet above the finished grade, shall not be less than eight feet above the finished grade.
20	(c) Marquees. Marquees, as defined in Section 790.58 of this Code, shall be permitted, subject
21	to the following regulations:
22	(1) The vertical distance from the top to the bottom of any marquee shall not exceed
23	three feet and the horizontal projection shall not extend beyond a line on the sidewalk not closer than
24	two feet from the curb.
25	(2) A marquee projecting more than of the distance from the property line to the curb
	shall not exceed 10 feet or 50 percent of the width of the building, along the direction of the street,

1	whichever is less. All portions of such marquee shall be not less than 12 feet nor more than 16 feet in
2	height above the finished grade, nor higher than the window-sill level of the floor immediately above.
3	Each building frontage shall be considered separately.
4	(3) A marquee projecting less than of the distance from the property line to the curb
5	shall not exceed 25 feet or 50 percent of the width of the building, along the direction of the street,
6	whichever is less. All portions of such marquee shall be not less than 10 feet nor more than 16 feet
7	above the finished grade, nor higher than the windowsill level of the floor immediately above. Each
8	building frontage shall be considered separately.
9	SEC. 145.1. STREET FRONTAGES IN NEIGHBORHOOD COMMERCIAL, RESIDENTIAL-
10	COMMERCIAL, COMMERCIAL, AND MIXED USE DISTRICTS.
11	(a) Purpose. The purpose of this Section is to preserve, enhance, and promote
12	attractive, clearly defined street frontages that are pedestrian-oriented, fine-grained, and
13	which are appropriate and compatible with the buildings and uses in Neighborhood
14	Commercial Districts, Commercial Districts, Residential-Commercial Districts, and Mixed Use
15	Districts.
16	(b) Definitions.
17	(1) Development lot. A "development lot" shall mean:
18	(A) Any lot containing a proposal for new construction,: or
19	(B) Building alterations which that would increase the gross square
20	footage of a structure by 20 percent or more,; or
21	(C) In a building containing parking, a change of more than 50 percent of
22	the building's gross floor area to or from residential uses, excluding residential accessory off-
23	street parking.
24	(2) Active use. An "active use" shall mean any principal, conditional, or
25	accessory use which that by its nature does not require non-transparent walls facing a public

street or involves the storage of goods or vehicles.

1	(A) Residential uses are considered active uses above the ground floor
2	on the ground floor, residential uses are considered active uses only if more than 50 percen-
3	of the linear residential street frontage at the ground level features walk-up dwelling units
4	which that provide direct, individual pedestrian access to a public sidewalk, and are consisten
5	with the Ground Floor Residential Design Guidelines, as adopted and periodically amended
6	by the Planning Commission.
7	(B) Spaces accessory to residential uses, such as fitness or community
8	rooms, are considered active uses only if they meet the intent of this section and have access
9	directly to the public sidewalk or street.
10	(C) Building lobbies are considered active uses, so long as they do no
11	exceed 40 feet or 25% percent of building frontage, whichever is larger.
12	(D) Public Uses defined described in Section 102 790.80 and 890.80 are
13	considered active uses except utility installations.
14	* * * *
15	SEC. 145.4 REQUIRED GROUND FLOOR COMMERCIAL USES.
16	(a) Purpose: To support active, pedestrian-oriented commercial uses on importan
17	commercial streets.
18	(b) Applicability. The requirements of this Section apply to the following stree
19	frontages.
20	(1) Folsom Street for the entirety of the Rincon Hill DTR and Folsom and Main
21	Residential/Commercial Special Use Districts, pursuant to Sections 827 and 249.1;
22	(2) The entirety of the C-3-R District, along any block frontage that is entirely within
23	such district or partly in such district and partly in the C-3-O District, where such block frontage faces
24	a street 40 feet or more in width Folsom Street for the entirety of the Folsom and Mair

Residential/Commercial Special Use District;

1	(3) Van Ness Avenue, in the Van Ness and Market Downtown Residential
2	Special Use District, from Fell Street to Market Street;
3	(4) South Van Ness Avenue, for the entirety of the Van Ness and Market
4	Downtown Residential Special Use District;
5	(5) Market Street, for the entirety of the <u>Upper Market NCT, NCT-3, and all C-3</u> Van
6	Ness and Market Downtown Residential Special Use Districts;
7	(6) Third 3rd Street, in the UMU districts for parcel frontages wholly contained
8	within 100 linear feet north or south of Mariposa Street or 100 linear feet north or south of 20th
9	Street;
10	(7) Fourth 4th Street, between Bryant and Townsend in the SLI and MUO
11	Districts;
12	(8) Hayes Street, for the entirety of the Hayes-Gough NCT;
13	(9) Octavia Boulevard, between Fell Street and Hayes Street, in the Hayes-
14	Gough NCT;
14 15	Gough NCT; (10) On building frontages facing Destination Alleyways, as defined in the Downtown
15	(10) On building frontages facing Destination Alleyways, as defined in the Downtown
15 16	(10) On building frontages facing Destination Alleyways, as defined in the Downtown Streetscape Plan, in all C-3 Market Street, for the entirety of the NCT-3, Upper Market NCD, and
15 16 17	(10) On building frontages facing Destination Alleyways, as defined in the Downtown Streetscape Plan, in all C-3 Market Street, for the entirety of the NCT-3, Upper Market NCD, and Upper Market NCT Districts;
15 16 17 18	(10) On building frontages facing Destination Alleyways, as defined in the Downtown Streetscape Plan, in all C-3 Market Street, for the entirety of the NCT-3, Upper Market NCD, and Upper Market NCT Districts; (11) Church Street, for the entirety of the NCT-3 and Upper Market NCT
15 16 17 18 19	(10) On building frontages facing Destination Alleyways, as defined in the Downtown Streetscape Plan, in all C-3 Market Street, for the entirety of the NCT-3, Upper Market NCD, and Upper Market NCT Districts; (11) Church Street, for the entirety of the NCT-3 and Upper Market NCT Districts;
15 16 17 18 19 20	(10) On building frontages facing Destination Alleyways, as defined in the Downtown Streetscape Plan, in all C-3 Market Street, for the entirety of the NCT-3, Upper Market NCD, and Upper Market NCT Districts; (11) Church Street, for the entirety of the NCT-3 and Upper Market NCT Districts; (12) 22nd Street, between Third 3rd Street and Minnesota Streets within the
15 16 17 18 19 20 21	(10) On building frontages facing Destination Alleyways, as defined in the Downtown Streetscape Plan, in all C-3 Market Street, for the entirety of the NCT-3, Upper Market NCD, and Upper Market NCT Districts; (11) Church Street, for the entirety of the NCT-3 and Upper Market NCT Districts; (12) 22nd Street, between Third 3rd Street and Minnesota Streets within the NCT-2 District;
15 16 17 18 19 20 21 22	(10) On building frontages facing Destination Alleyways, as defined in the Downtown Streetscape Plan, in all C-3 Market Street, for the entirety of the NCT-3, Upper Market NCD, and Upper Market NCT Districts; (11) Church Street, for the entirety of the NCT-3 and Upper Market NCT Districts; (12) 22nd Street, between Third 3rd Street and Minnesota Streets within the NCT-2 District; (13) Valencia Street, between 15th and 23rd Streets in the Valencia Street NCT
15 16 17 18 19 20 21 22 23	(10) On building frontages facing Destination Alleyways, as defined in the Downtown Streetscape Plan, in all C-3 Market Street, for the entirety of the NCT-3, Upper Market NCD, and Upper Market NCT Districts; (11) Church Street, for the entirety of the NCT-3 and Upper Market NCT Districts; (12) 22nd Street, between Third 3rd Street and Minnesota Streets within the NCT-2 District; (13) Valencia Street, between 15th and 23rd Streets in the Valencia Street NCT District;

Page 83

Supervisor Wiener

BOARD OF SUPERVISORS

1	(17) 22nd Street, between Valencia and Mission Streets;
2	(18) 6th Street for its entirety within the <u>C-3 and</u> SoMa NCT Districts;
3	(19) Ocean Avenue, for the entirety of the Ocean Avenue NCT District, except
4	on the north side of Ocean Avenue between Plymouth and Brighton Avenues;
5	(20) Geneva Avenue, between I-280 and Delano Avenue within the NCT-1 and
6	NCT-2 Districts;
7	(21) Fillmore Street, in the Fillmore Street NCD NC-3 District from Bush Street to
8	McAllister Street;
9	(22) Diamond Street, for the entirety of the Glen Park NCT District; and
10	(23) Chenery Street, for the entirety of the Glen Park NCT District.
11	(24) Geneva Avenue, between I-280 and Delano Avenue within the NCT-1 District.
12	(c) Definitions.
13	"Active commercial uses" shall include those uses specifically identified below in Table
14	145.4, and:
15	(1) Shall not include uses oriented to motor vehicles except for automobile sale
16	or rental where curb-cuts, garage doors, or loading access are not utilized or proposed, and
17	such sales or rental activity is entirely within an enclosed building and does not encroach on
18	surrounding sidewalks or open spaces;
19	(2) Shall include public uses except for utility installations; and
20	(3) Shall not include \underline{Rr} esidential \underline{Ce} are $\underline{Facilities}$ \underline{uses} as defined in Sections $\underline{102}$,
21	790.50, 790.51, and 890.50.
22	T. 1.1. 445.4
23	Table 145.4
24	Reference for
25	<u>Commercial</u> Neighborhood Reference for Mixed

Use Districts

<u>and</u>

Commercial

Use

1 <u>Re</u>	esidential-	Districts		
2 <u>C</u>	<u>ommercial</u>			
3 <u>D</u> i	<u>istricts</u>			
4 10	<u>02</u>	790.4	890.4	Amusement Game Arcade
5 <u>10</u>	<u>02</u>	790.6	890.6	Animal Hospital
6 <u>10</u> 7	<u>92</u>	790.12	890.13	Automobile Sale or Rental (see qualification, above)
8 10	<u>02</u>	790.22	790.22	Bar
9 0 1		N/A	890.23	Business Goods and Equipment Sales and Repair Service
2 <u>10</u>	<u>02</u>	<u>N/A</u>	<u>N/A</u>	Child Care Facility
3 <u>10</u>	<u>02</u>	<u>N/A</u>	<u>N/A</u>	Community Facility
4 <u>10</u>	<u>02</u>	790.34	790.34	Eating and Drinking Use
	<u>02</u>	790.38	890.37	Entertainment, Other
	<u>02</u>	N/A	890.39	Gift Store-Tourist Oriented
8	<u>//A</u>	790.50, 790.51	890.50	Institutions, Other(see qualification, above)
10	<u>02</u>	N/A	890.51	Jewelry Store
10	<u>02</u>	790.141	<u>890.133</u>	Medical Cannabis Dispensary
1	<u>02</u>	790.68	890.68	Neighborhood-Serving Business
	<u>92</u>	N/A	890.69	Non-Auto Vehicle Sales or Rental (see qualification, above)

<u> 102</u>	790.70	890.71	Outdoor Activity Area			
<u>102</u>	<u>N/A</u>	<u>N/A</u>	Post-Secondary Educational			
			Institution			
<u>102</u>	<u>N/A</u>	<u>N/A</u>	Public Facilities			
<u>N/A</u>	790.80	890.80	Public Use (see qualification,			
			above)			
<u>102</u>	<u>N/A</u>	<u>N/A</u>	Religious Institution			
<u>102</u>	790.90	790.90	Limited-Restaurant			
<u>102</u>	790.91	790.91	Restaurant			
<u>N/A</u>	790.102	890.102	Sales and Service <u>s</u> , Other			
			Retail			
<u>102</u>	790.104	890.104	Sales and Services, Retail			
<u>102</u>	<u>N/A</u>	<u>N/A</u>	<u>School</u>			
<u>102</u>	790.110	890.110	Service, Financial			
<u>102</u>	790.112	890.112	Service, Limited Financial			
<u>N/A</u>	790.114	890.114	Service, Medical			
<u>102</u>	<u>N/A</u>	<u>N/A</u>	Service, Health			
<u>102</u>	790.116	890.116	Service, Personal			
<u>102</u>	790.122	790.122	Take-Out Food			
<u>102</u>	790.123	890.123	Tobacco Paraphernalia			
			<u>Establishment</u>			
<u>102</u>	790.124	890.124	Trade Shop			
<u>102</u>	790.140	890.140	Walk-Up Facility			

* * * *

SEC. 151.1. SCHEDULE OF PERMITTED OFF-STREET PARKING SPACES IN SPECIFIED DISTRICTS.

(a) **Applicability.** This <u>sSubsection</u> shall apply to NCT, <u>RC</u>, RC, <u>Excelsior Outer Mission</u> NCD, RTO, Mixed Use, M-1, PDR-1-D, PDR-1-G, C-M, or and C-3 Districts, and to the Broadway, Excelsior-Outer Mission Street, Upper Market Street, and North Beach Neighborhood Commercial Districts.

Table 151.1 OFF-STREET PARKING PERMITTED AS ACCESSORY

	Number of Off-Street Car Parking Spaces or
Use or Activity	Space Devoted to Off-Street Car Parking
	Permitted
	P up to one car for each two dD welling dD welling dD welling dD its;
	C up to one car for each $d\underline{D}$ welling $d\underline{U}$ nit,
Dwelling # <u>U</u> nits in RH-DTR Districts	subject to the criteria and procedures of
	Section 151.1(e); NP above one space per
	unit.
Dwelling $\#\underline{U}$ nits in SB-DTR Districts, except	P up to one car for each four #Dwelling #Units;
as specified below	C up to 0.75 cars for each $d\underline{D}$ welling $u\underline{U}$ nit,
	subject to the criteria and procedures of
	Section 151.1(f); NP above 0.75 cars for each
	<i>d</i> <u>D</u> welling <i>⊭</i> <u>U</u> nit.
Dwelling $w\underline{U}$ nits in SB-DTR Districts with at	P up to one car for each four dD welling dD welling dD
least 2 bedrooms and at least 1,000 square	C up to one car for each dD welling dD welling dD

ı						
1	feet of occupied floor area	subject to the criteria and procedures of				
2		Section 151.1(f); NP above one space per unit.				
3	Dwelling Units in C-3 Districts	P up to one car for each two $d\underline{D}$ welling $u\underline{U}$ nits;				
4		C up to three cars for each four $d\underline{D}$ welling				
5		# \underline{U} nits, subject to the criteria and procedures				
6		of Section 151.1(f). NP above three cars for				
7		each four <i>d<u>D</u>welling #<u>U</u>nits.</i>				
8		P up to one car for each four dD welling dD welling dD its;				
9		C up to $\underline{0}$.5 cars for each $d\underline{D}$ welling $\underline{u}\underline{U}$ nit,				
10	Dwelling #Units in the Van Ness and Market	subject to the criteria and procedures of				
11	Downtown Residential Special Use District	Section 151.1(f); NP above two cars for each				
12		four <u>dD</u> welling <u>uU</u> nits.				
13	Dwelling $\#\underline{U}$ nits and SRO $\#\underline{U}$ nits in SLI,	P up to one car for each four <u>dD</u> welling <u>or SRO</u>				
14		# <u>U</u> nits; C up to 0.75 cars for each dwelling unit, subject to the criteria and conditions and				
15	SALI, SSO, MUG, WMUG, MUR, MUO,					
16	WMUO, and SPD Districts, except as	procedures of Section 151.1(g); NP above				
17	specified below	0.75 cars for each <u>dD</u> welling <u>or SRO</u> <u>#U</u> nit.				
18	D. allian Marks in Old OALL COO MILO	P up to one car for each four $d\underline{D}$ welling $d\underline{U}$ nits;				
19	Dwelling #Units in SLI, SALI, SSO, MUG,	C up to one car for each dD welling dD welling dD				
20	WMUG, MUR, MUO, WMUO, and SPD	subject to the criteria and conditions and				
21	Districts with at least 2 bedrooms and at	procedures of Section 151.1(g); NP above one				
22	least 1,000 square feet of occupied floor area	car for each <u>dD</u> welling <u>uU</u> nit.				
23	Dwelling # <u>U</u> nits and SRO # <u>U</u> nits in NCT, RC,	P up to one car for each two <u>dD</u> welling <u>or SRO</u>				
24	C-M, RSD, SLR, and Chinatown Mixed Use	# \underline{U} nits; C up to 0.75 cars for each dwelling				
25	Districts, and the Broadway, Upper Market	unit, subject to the criteria and procedures of				
	<u>Street,</u> and North Beach Neighborhood	Section 151.1(g); NP above 0.75 cars for each				

Commercial Districts, except as specified	<i>d</i> <u>D</u> welling <i>μ</i> <u>U</u> nit.
below	
Dwelling #Units in the Excelsior-Outer Mission NC and Glen Park and Ocean Avenue NCT Districts	P up to one car for each <u>Dwelling</u> # <u>U</u> nit; NP above.
* * * *	

* * * *

(f) **C-3 Districts.** In C-3 <u>and SB-DTR</u> Districts, any request for accessory parking, in excess of what is permitted by right in Table 151.1, shall be reviewed by the Planning Commission as a Conditional Use.

* * * *

(g) RC, RTO NC, *C-M*, and Mixed Use Districts, and the Broadway, Divisadero, Excelsior-Outer Mission, Fillmore, North Beach, and Upper Market Street Neighorhood Commercial Districts. In RTO, *RC*, NC, *C-M*, *South of Market* Mixed Use Districts, *and the Broadway, Divisadero, Excelsior-Outer Mission, Fillmore, North Beach, and Upper Market Street NCDs RED, RED MX, and WMUG*, any request for accessory parking in excess of what is principally permitted in Table 151.1, but which does not exceed the maximum amount stated in Table 151.1, shall be reviewed by the Planning Commission as a Conditional Use. In MUG, WMUG, MUR, MUO, RED, RED-MX, and SPD Districts, any project subject to Section 329 and that requests residential accessory parking in excess of that which is principally permitted in Table 151.1, but which does not exceed the maximum amount stated in Table 151.1, shall be reviewed by the Planning Commission according to the procedures of Section 329. Projects that are not subject to Section 329 shall be reviewed under the procedures detailed in *&*Subsection (h) below.

(1) In granting such Conditional Use or exception per Section 329 for parking in
excess of that principally permitted in Table 151.1, the Planning Commission shall make the
following affirmative findings according to the uses to which the proposed parking is
accessory:

5 ****

(C) Parking for Non-Residential Uses.

(i) Projects that provide more than 10 spaces for non-residential uses must dedicate 5% percent of these spaces, rounded down to the nearest whole number, to short-term, transient use by vehicles from certified car sharing organizations per Section 166, vanpool, rideshare, taxis, or other co-operative auto programs. These spaces shall not be used for long-term storage nor satisfy the requirement of Section 166, but rather to park them during trips to commercial uses. These spaces may be used by shuttle or delivery vehicles used to satisfy &Subsection (B).

- (ii) Retail uses larger than 20,000 square feet, including but not limited to grocery, hardware, furniture, consumer electronics, greenhouse or nursery, and appliance stores, which sell merchandise that is bulky or difficult to carry by hand or by public transit, shall offer, at minimal or no charge to its customers, door-to-door delivery service and/or shuttle service. This is encouraged, but not required, for retail uses less than 20,000 square feet.
 - (iii) Parking shall be limited to short-term use only.
- (iv) Parking shall be available to the general public at times when such parking is not needed to serve the use or uses to which it is accessory.

23 * * * *

SEC. 155. GENERAL STANDARDS AS TO LOCATION AND ARRANGEMENT OF OFF-STREET PARKING, FREIGHT LOADING AND SERVICE VEHICLE FACILITIES.

* * * *

1	(d) All off-street freight loading and service vehicle spaces in the C-3, C-M, DTR, MUO
2	WMUO, MUG, WMUG, MUR, and South of Market Mixed Use Districts shall be completely
3	enclosed and access from a public street or alley shall be provided by means of a private
4	service driveway, which is totally contained within the structure. Such a private service
5	driveway shall include adequate space to maneuver trucks and service vehicles into and out
6	of all provided spaces, and shall be designed so as to facilitate access to the subject property
7	while minimizing interference with street and sidewalk circulation. Any such private service
8	driveway shall be of adequate width to accommodate drive-in movement from the adjacent
9	curb or inside traffic lane but shall in no case exceed 30 feet. Notwithstanding the foregoing, i
10	an adjacent street or alley is determined by the Zoning Administrator to be primarily used for
11	building service, up to four off-street freight or loading spaces may be allowed to be
12	individually accessible directly from such a street or alley, pursuant to the provisions of
13	Section 309 in a C-3 District, the provisions of Section 307(g) in a South of Market Mixed Use
14	District, the provisions of Section 309.1 in a DTR District, the provisions of Section 329 for
15	projects subject to Section 329 in a MUO, WMUO, MUG, WMUG, or MUR District, or by
16	administrative decision of the Zoning Administrator for projects that are not subject to Section
17	329 in a MUO, WMUO, MUG, WMUG or MUR District.
40	* * * *

19

20

21

22

23

24

- (s) Off-Street Parking and Loading in C-3 Districts. In C-3 Districts, restrictions on the design and location of off-street parking and loading and access to off-street parking and loading are necessary to reduce their negative impacts on neighborhood quality and the pedestrian environment.
- (1) Ground floor or below-grade parking and street frontages with active uses.
- (A) All off-street parking in C-3 Districts (both as accessory and principal uses) shall be built no higher than the ground-level (up to a maximum ceiling height of 20 feet Supervisor Wiener

from grade) unless an exception to this requirement is granted in accordance with Section 309 and sSubsection 155(s)(2) or a conditional use is authorized in accordance with Section 303 and sSubsection 155(s)(3) below.

(B) Parking located at or above ground level shall conform to the street frontage requirements of Section 145.1(c), and shall be lined with active uses, as defined by Section 145.4 (\underline{d} e), to a depth of at least 25 feet along all ground-level street frontages, except for space allowed for parking and loading access, building egress, and access to mechanical systems.

(C) Parking allowed above the ground-level in accordance with an exception under Section 309 or a conditional use in accordance with Section 303 as authorized by &Subsections 155(s)(2) or 155(s)(3) shall be entirely screened from public rightsof-way in a manner that accentuates ground floor retail and other uses, minimizes louvers and other mechanical features and is in keeping with the overall massing and architectural vocabulary of the building's lower floors. So as not to preclude conversion of parking space to other uses in the future, parking allowed above the ground-level shall not be sloped and shall have a minimum clear ceiling height of nine feet.

1

2

3

4

5

6

7

8

9

10

11

12

13

14

15

16

17

18

19

20

21

22

23

24

25

(4) Parking and Loading Access.

(A) Width of openings. Any single development is limited to a total of two faecade openings of no more than 11 feet wide each or one opening of no more than 22 feet wide for access to off-street parking and one faeçade opening of no more than 15 feet wide for access to off-street loading. Shared openings for parking and loading are encouraged. The maximum permitted width of a shared parking and loading garage opening is 27 feet.

(B) Porte cocheres. Porte cocheres to accommodate passenger loading and unloading are not permitted except as part of a hotel, inn, or hostel use. For the purpose of this Section, a "porte cochere" is defined as an off-street driveway, either covered or 1 uncovered, for the purpose of passenger loading or unloading, situated between the ground

floor faeçade of the building and the sidewalk.

3 ****

2

6

7

8

9

10

11

12

13

14

15

16

17

18

19

20

21

22

23

24

4 SEC. 156. PARKING LOTS.

5 ****

(b) Conditional Use.

(1) Where parking lots are specified in Articles 2, or 7, or 8 of this Code as a use for which $e\underline{C}$ onditional $\underline{u}\underline{U}$ se approval is required in a certain district, such $e\underline{C}$ onditional $\underline{u}\underline{U}$ se approval shall be required only for such parking lots in such district as are not qualified as accessory uses under Section 204.5 of this Code. The provisions of this Section 156 shall, however, apply to all parking lots whether classified as accessory, principal, or conditional uses.

(2) (e) In considering any application for a eConditional #Use for a parking lot for a specific use or uses, where the amount of parking provided exceeds the amount classified as accessory parking in Section 204.5 of this Code, the Planning Commission shall consider the criteria set forth in Section 157.

* * * *

(f) No permanent parking lot shall be permitted in C-3 and NCT Districts; temporary parking lots may be approved as $e\underline{C}$ onditional $\underline{u}\underline{U}$ ses, except in the C-3-0(SD) District, pursuant to the provisions of Section 303 for a period not to exceed five years from the date of approval. No new parking lots may be approved in the C-3-0(SD) District, however $e\underline{C}$ onditional $\underline{u}\underline{U}$ se approval for a two-year extension of existing parking lots in the C-3-0(SD) District may be approved pursuant to this $\underline{s}\underline{s}$ ubsection provided that they meet the requirements of $\underline{s}\underline{S}$ ubsection (i).

25 * * * *

(h) Interior Landscaping and Street Trees.

1	(1) All permanent parking lots are required to provide + one tree per 5 five
2	parking spaces in a manner that is compliant with the applicable water use requirements of
3	Administrative Code Chapter 63 and a minimum of 20% percent permeable surface, as defined
4	by Section 102.33, Permeable Surfaces. The trees planted in compliance with this Section
5	shall result in canopy coverage of 50% percent of the parking lots' hardscape within 15 years
6	of the installations of these trees. Permeable surfaces and grading shall be coordinated so
7	that stormwater can infiltrate the surface in areas with less than 5% percent slope.
8	(2) All parking lots shall meet the street tree requirements specified in Section
9	138.1(c)(1).
10	(i) Extension of Existing Parking Lots in the C-3-O(SD) District. The conditions of
11	approval for the extension of an existing parking lot in the C-3-0(SD) District shall include the
12	following:
13	(1) a minimum of one parking space for car sharing vehicles meeting all of the
14	requirements in Section 166 for every 20 spaces in said lot;
15	(2) a minimum of two Class 2 bicycle parking spaces for every 50 linear feet of
16	frontage in a highly visible area on the property adjacent to a public sidewalk or $\frac{shall\ attain}{shall\ attain}$
17	approval <u>attained</u> from the appropriate City agencies to install such bicycle parking on a public
18	sidewalk on the same block;
19	(3) interior landscaping compliant with the requirements in $\pm \underline{S}$ ubsection (h)
20	above, provided that if a site permit has been approved by the Planning Department for
21	construction of a building on the subject lot that would replace the parking lot in less than two
22	years, the trees may be planted in movable planters and the lot need not provide permeable
23	surfaces described in £Subsection (h).

SEC. 159. REQUIRED OFF-STREET PARKING NOT ON THE SAME LOT AS THE STRUCTURE OR USE SERVED.

- (a) Required off-street parking spaces for one-family and two-family dwellings in R Districts shall be located on the same lot as the dwelling served, or in a *Private Automobile Parking Garage community garage* as *described defined* in Section 102 209.7(a) of this Code.
- (b) Required off-street parking spaces for all other dwellings shall be located on the same lot as the dwelling served, as an accessory use, or within a walking distance of 600 feet, as either a principal or a conditional use, depending upon the use provisions applicable to the district in which such parking is located.
- (c) Required off-street parking spaces for all uses other than dwellings shall be located on the same lot as the use served, as an accessory use, or within a walking distance of 800 feet, as either a principal or a conditional use, depending upon the use provisions applicable to the district in which such parking is located.
- (d) Walking distance for purposes of Subsections (b) and (c) above shall mean the distance from an outside entrance of a structure or use or part thereof, to each off-street parking space assigned to such structure or use or part thereof, along the shortest, most convenient pedestrian walkway open to the user or users of such off-street parking space.
- (e) In order to be credited toward the requirements of this Code, any off-street parking space located as above on a lot other than the lot on which the structure or use to be served is located must be available for the actual lifetime of the structure or use to be served. Such availability shall be assured either by ownership of both the lot containing the structure or use to be served and the lot containing the off-street parking space by at least one common owner, or by a lease or other instrument providing for the availability of the parking space for not less than the actual lifetime of the structure or use to be served; an attested copy of any such instrument shall be filed with the <u>Planning</u> Department of City <u>Planning</u> prior to approval by said Department of any building permit application affected by this arrangement for

provision of required off-street parking. In addition, in either case, a document in a form approved by the City Attorney shall be executed by the parties concerned, and by the Zoning Administrator, and recorded in the office of the County Recorder, serving as a notice of the restrictions under this Code applying to both the lot containing the structure or use to be served and to the lot containing the off-street parking space, by virtue of this arrangement for provision of required off-street parking.

SEC. 168. BABY DIAPER-CHANGING ACCOMMODATIONS REQUIRED.

(a) **Definitions.**

- (1) "Public_Serving Establishment." A Public-Serving Establishment shall be defined as:
- (A) a new <u>H</u>hospital, <u>Health Services Use</u> medical center, elinic providing outpatient care in medical, psychiatric or other healing areas, or a <u>S</u>social <u>S</u>service or <u>P</u>philanthropic <u>F</u>facility providing assistance of a charitable or public service nature as defined in Section <u>102</u> 217 of the Planning Code, or a new hospital or medical center as defined in Sections 790.44 and 890.44 of the Planning Code, for which a building permit is issued on or at least six months after the effective date of this Section, unless the building will not be accessible to the public;
- (B) a new <u>Retail Sales and personal Services use or assembly and Retail Eentertainment and Recreation</u> use as defined in Sections <u>102 218 and 221</u> of the Planning Code, that is 5,000 square feet or more in size for which a building permit is issued on or at least six months after the effective date of this Section, unless the building will not be accessible to the public and;
- (C) a new $\underline{a}\underline{A}$ musement $\underline{g}\underline{G}$ ame $\underline{a}\underline{A}$ rcade, $\underline{e}\underline{E}$ ating and $\underline{D}\underline{d}$ rinking use, $\underline{i}\underline{I}$ nstitution, $\underline{e}\underline{O}$ ther $\underline{i}\underline{L}$ arge, $\underline{i}\underline{I}$ nstitution, $\underline{e}\underline{O}$ ther $\underline{s}\underline{S}$ mall, $\underline{m}\underline{M}$ ovie $\underline{i}\underline{T}$ heater, $\underline{s}\underline{S}$ ales and $\underline{s}\underline{S}$ ervice, $\underline{e}\underline{O}$ ther $\underline{e}\underline{N}$ etail, or $\underline{s}\underline{S}$ ales and $\underline{s}\underline{S}$ ervice $\underline{e}\underline{N}$ etail use, as defined in Articles 7 and 8 of the Planning Code, that is 5,000 square feet or more in size for which a building permit is issued on or at

1	least six	k months	after	the	effective	date	of	this	Section,	unless	the	building	will	not	be
2	accessib	ole to the p	public	and											

- (D) a new library operated by the San Francisco Public Library, or a new, publicly accessible, facility operated by the Department of Recreation and Parks within the City for which final City approvals have been given on or at least six months after the effective date of this Section.
- (2) "Substantially Renovated." Any construction or renovation profict which that has an estimated cost of at least \$50,000.00 for which a building permit is issued, or, in the case of City-owned structures, for which final City approval is given, to any of the uses listed in Subsection (a)(1) above, which were existing as of the effective date of this Section, or which were completed on or at least six months after the effective date of this Section.
- (3) "Baby Diaper-Changing Accommodation." A safe, sanitary and convenient baby diaper-changing station, deck table or similar amenity which that is installed or placed in a separate, designated location in a Public-Serving Establishment subject to the provisions of this Section. Such accommodations may include, but are not limited to, stations, decks and tables in women's and men's restrooms or unisex/family restrooms.

* * * *

SEC. 175.7. EXEMPTIONS FROM APPLICATION OF AMENDMENTS IMPLEMENTING THE RINCON HILL DTR DISTRICT.

(a) Exemptions. The amendments to this Code contained in this Ordinance shall not apply to projects only on Block 3747, Lots 001E, 002 and 006 for which an application for environmental review and a conditional use application have been filed with the Planning Department prior to March 1, 2003 and February 1, 2005, respectively, provided that such projects shall comply with the progress requirements and approval revocation provisions of Planning Code Section 309.1(e) as set forth in this Ordinance. Provisions of this Code (including, without limitation, the Zoning Maps) that were applicable to such exempt projects prior to the effective date of this Ordinance shall remain in full Supervisor Wiener

1 force and effect with respect to such exempt projects including, without limitation, provisions of this 2 Code permitting conditional uses, variances, and other exceptions from the strict application of this 3 Code. SEC. 178. CONDITIONAL USES. 4 5 The following provisions shall apply to conditional uses: 6 (a) **Definition.** For the purposes of this Section, a permitted conditional use shall refer 7 to: 8 (1) Any use or feature authorized as a conditional use pursuant to Article 3 of 9 this Code, provided that such use or feature was established within the time limits specified as a eCondition of Approval authorization or, if no time limit was specified, within a reasonable 10 time from the date of authorization; or 11 12

- (2) Any use or feature which that is classified as a conditional use in the district in which it is located and which that lawfully existed either on the effective date of this Code, or on the effective date of any amendment imposing new conditional use requirements upon such use or feature; or
- (3) Any use deemed to be a permitted conditional use pursuant to Section 179 of this Code.
- (b) **Continuation.** Except as provided for temporary uses in Section 205 of this Code, and except where time limits are otherwise specified as a <u>eCondition</u> of <u>Approval authorization</u>, any permitted conditional use may continue in the form in which it was authorized, or in the form in which it lawfully existed either on the effective date of this Code or the effective date of any amendment imposing new conditional use requirements upon such use or feature, unless otherwise provided in this Section or in Article 2 of this Code.
- (c) **Enlargements**, or **Alteration**, or **Intensification**. A permitted conditional use may not be significantly altered, enlarged, or intensified, except upon approval of a new conditional use application pursuant to the provisions of Article 3 of this Code.

13

14

15

16

17

18

19

20

21

22

23

24

1	(1) Internet Services Exchange. With regard to an Internet Services Exchange as
2	defined in Section 102 209.6(c), any physical alteration which that will enlarge or expand the
3	building for the purpose of intensifying the use shall be deemed to be significant under this
4	section, and any increase in the size of electrical service to the building which that will require
5	a permit from the Department of Building Inspection shall be deemed to be significant under
6	this <u>s</u> Section.
7	(2) Power Plant. A Power Plant use, as defined in Section 102, shall, whether
8	nonconforming or conditionally permitted, require conditional use authorization in order to enlarge,
9	intensify, or extend the use if such changes would expand a power plant use, make it more permanent,
10	or substantially change the use. An intensification of use shall include the following changes, without
11	limitation and in addition to the criteria set forth in Article 1.7 of the Planning Code:
12	(A) An increase in output capability by more than 10 percent (either an increase
13	in capacity or increase in planned or permitted output per year);
14	(B) A change in type of fuel;
15	(C) A greater than 5 percent increase in the volume of monthly discharge of
16	waste water into the sewer or into the San Francisco Bay, or an increase in the temperature of existing
17	waste water discharges into the San Francisco Bay;
18	(D) Any increase greater than 5 percent in the emission rate or the total annual
19	tons of emission for particulate precursors, ozone precursors or greenhouse gases;
20	(E) A greater than 5 percent increase in the volume of regulated substances used
21	on site on a monthly basis, or in the volume of regulated substances stored on site or in the volume of
22	regulated substances transported to the site on a monthly basis; or
23	(F) Improvements to any power generation unit costing more than 25 percent of
24	the assessed value of the same unit prior to improvement.
25	(d) Abandonment. A permitted conditional use which is discontinued for a period of

three years, or otherwise abandoned, shall not be restored, except upon approval of a new

- conditional use application pursuant to the provisions of Article 3 of this Code. For purposes of this Subsection, the period of nonuse for a permitted conditional use to be deemed discontinued in the North Beach, Castro Street Neighborhood Commercial Districts, and the Jackson Square Special Use District shall be eighteen (18) months, except that in the North Beach Neighborhood Commercial District, the period of non use for a Restaurant use, as defined in Section 102 790.91, to be deemed discontinued shall be three years.
 - (e) **Changes in Use.** The following provisions shall apply to permitted conditional uses with respect to changes in use:
 - (1) A permitted conditional use may be changed to another use listed in <u>Section</u> <u>102</u> and Articles—2, 7 or 8 of this Code as a principal use for the district in which it is located and the new use may thereafter be continued as a permitted principal use.
 - (2) A permitted conditional use may be changed to another use listed in <u>Section</u> <u>102</u> and Articles 2, 7 or 8 of this Code as a conditional use for the district in which the property is located, subject to the other applicable provisions of this Code, only upon approval of a new conditional use application, pursuant to the provisions of Article 3 of this Code.
 - (3) A permitted conditional use may not be changed to another use not permitted or prohibited by *the Zoning Control Table for the district in which the lot is located*Articles 2, 7 or 8 of this Code. If a permitted conditional use has been wrongfully changed to another use in violation of the foregoing provisions and the violation is not immediately corrected when required by the Zoning Administrator, the wrongful change shall be deemed to be a discontinuance or abandonment of the permitted conditional use.
 - (4) Once a permitted conditional use has been changed to a principal use permitted in the district in which the property is located, or brought closer in any other manner to conformity with the use limitations of this Code, the use of the property may not thereafter be returned to its former permitted conditional use status, except upon approval of a new conditional use application pursuant to the provisions of Article 3 of this Code.

- (5) In the North Beach Neighborhood Commercial District, any use that exceeds the use size provisions of Section 121.2(a) or 121.2(b) may be changed to a new use only upon approval of a new conditional use application. The Commission's approval of such conditional use application shall explicitly address the use size findings of Section 303(c).
 - (6) In the Castro Street Neighborhood Commercial District, any use that exceeds the use size provisions of Section 121.2(a), but is smaller than the maximum use size limit of Section 121.2(b), may be changed to a new use only upon approval of a new conditional use application. The Commission's approval of such conditional use application shall explicitly address the use size findings of Section 303(c).
 - (f) Notwithstanding the foregoing provisions of this Section 178, a structure occupied by a permitted conditional use that is damaged or destroyed by fire, or other calamity, or by Act of God, or by the public enemy, may be restored to its former condition and use without the approval of a new conditional use application, provided that such restoration is permitted by the Building Code, and is started within 18 months and diligently pursued to completion. Except as provided in Subsection (g) below, no structure occupied by a permitted conditional use that is voluntarily razed or required by law to be razed by the owner thereof may thereafter be restored except upon approval of a new conditional use application pursuant to the provisions of Article 3 of this Code.
 - (g) None of the provisions of this Section 178 shall be construed to prevent any measures of construction, alteration or demolition necessary to correct the unsafe or dangerous condition of any structure, other feature, or part thereof, where such condition has been declared unsafe or dangerous by the *Superintendent Director* of the *Bureau Department* of Building Inspection or the Chief of the Bureau of Fire Prevention and Public Safety, and where the proposed measures have been declared necessary, by such official, to correct the said condition; provided, however, that only such work as is absolutely necessary to correct the unsafe or dangerous condition may be performed pursuant to this Section.

SEC. 179.1. LEGITIMIZATION OF USES LOCATED IN THE EASTERN NEIGHBORHOODS.

(a) **Intent.** As a result of the Eastern Neighborhoods Zoning Controls, certain land uses that were previously permitted, particularly office and housing, are no longer permitted. The purpose of this Section is to establish a time-limited program wherein existing uses that have operated without the benefit of required permits may seek those permits. Uses that could be "legitimized" under this Section are those uses which, under the current provisions of this Code and without this Section, could not otherwise seek the required permits.

(b) Applicability.

- (1) **Geography.** This Section shall apply only to property located in the Eastern Neighborhoods Mixed Use Districts, the SLI District, or any PDR District which is located within the boundaries of the Eastern Neighborhoods Project Area pursuant to Section <u>423.3</u> <u>327.2(j)</u>. This Section shall not apply to any Live/Work use as <u>set forth</u> <u>defined</u> in Section <u>102</u> <u>233</u>.
- (2) **Eligibility.** Any use that is the subject of an application under this Section shall be one that is determined by the Zoning Administrator as one which:
 - (A) exists as of the date of the application;
- (B) would have been principally permitted or permitted with <u>e</u>Conditional <u>#U</u>se authorization under provisions of the Planning Code that were effective on April 17, 2008;
 - (C) would not be permitted under current provisions of this Code;
- (D) is a land use that either:
- (1) (i) has been regularly operating or functioning on a continuous basis for no less than 2 years prior to the effective date of this Section; or

(2) (ii) has been functioning in the space since at least April 17, 2008, and
is associated with an organization, entity or enterprise which has been located in this space
on a continuous basis for no less than 2 years prior to the effective date of this Section:

- (E) is not accessory to any other use; and
- (F) is not discontinued and abandoned pursuant to the provisions of Section 183 that would otherwise apply to nonconforming uses.
- (3) **Sunset.** All applications for a determination of eligibility under Subsection (d) must be received by the Zoning Administrator on or before November 12, 2012. If the Planning Department fails to timely issue notice pursuant to Subsection (c), the Zoning Administrator may extend this termination date for an additional period of time not to exceed the number of days that the Department delayed in issuing the notice. An applicant who has received a determination of eligibility must submit to the Department all required application materials for legitimization within 90 days of the date of issuance of the determination of eligibility and diligently pursue the legitimization process until completion. For purposes of this section, "diligently pursue" shall mean timely responding to all requests for additional information from the Department or other City agency reviewing the matter and timely applying for and pursuing all permits and other approvals required to legitimize the use. Failure to do so may result in the Zoning Administrator's revocation of the legitimization letter.

19 * * * *

(e) **Determination of Eligibility.** The Zoning Administrator shall determine compliance with the criteria set forth in Subsection (b)(2), above, through a written decision. No less than 30 days prior to making a determination, the Zoning Administrator shall mail and post a notice of intent to render a determination as set forth below so that parties other than the applicant are afforded the opportunity to present information which may have bearing on the determination:

- (1) By mailing notice to owners within 300 feet of the property in question as set forth in Section 306.3(a)(2);
 - (2) by mailing notice to current tenants of the subject property using materials submitted pursuant to Section (d)(3), above;
 - (3) by mailing notice to all individuals or neighborhood organizations having made written request for notification for either (i) applications under this Section or (ii) specific properties or areas; and
 - (4) by posting a notice on the subject property as set forth in Section 306.8. (f) Application to Legitimize. Uses that are determined to be in compliance with the criteria of Subsection (b)(2), above, shall be governed as set forth below. Unless specifically stated by the Planning Commission in the case of a Conditional Use authorization, approval of any application under this Subsection shall be deemed to authorize all aspects of the use and portions of the structure housing the use under the Planning Code. Those portions of the use or structure that do not comply with current provisions of this Code shall be deemed nonconforming uses or noncomplying structures under Article 1.8 1.7 of this Code. Action under this Subsection in no way shall affect the applicability of relevant portions of the Building Code or other portions of the Municipal Code.
 - (1) Those uses which, under the provisions of this Code that were applicable on April 17, 2008, would have either: (i) required Conditional Use authorization pursuant to Section 303 or (ii) been principally permitted but required an allocation of office space of less than 50,000 gross square feet under the Annual Limit pursuant to Section 321(b)(4), may seek such authorization pursuant to all requirements of the applicable Section.
 - (2) Those uses which, under the provisions of this Code that were applicable on April 17, 2008, were principally permitted may seek a building permit in order to legally establish the use. Upon the Department's determination that the application is consistent with

1	the enabling Zoning Administrator's decision, the Planning Department shall approve such
2	permit.
3	(3) Those uses which, under the provisions of this Code that were applicable on
4	April 17, 2008, would have required an allocation of office space of 50,000 or more gross
5	square feet under the Annual Limit, may seek such authorization pursuant to the requirements
6	of Section 321; however, no application may be acted on by the Planning Commission until
7	the termination date of the application period set forth in Subsection (b)(3), above. After that
8	time, Planning Department staff shall take all reasonable steps to schedule pending eligible
9	applications for Planning Commission review based on the order in which a project's
10	determination of eligibility was issued. Nothing in this Section shall preclude the Director of
11	Planning, based on the demand for participation in this program, from limiting the number of
12	projects that appear before the Planning Commission in a given period of time.
13	(g) Fee Amount. Any use authorized under Subsection (f) above shall, in addition to
14	any applicable application fees, pay for the area being legitimized the following impact fees:
15	(1) If the use is legitimizing as office, (as defined in Sec. $\underline{102}$ $\underline{890.70}$)
16	(A) If the project is subject to the Transit Impact Development Fee (as
17	defined in Section 411), a \$2.00/gross square foot Transit Impact Development Fee.
18	(B) If the project is subject to the Jobs-Housing Linkage Fee (as defined
19	in Section 413), an \$8.50/gross square foot Jobs-Housing Linkage Fee.
20	(C) No Eastern Neighborhoods Impact Fees shall be charged.
21	(2) If the use is legitimizing as Integrated PDR, (as defined in Sec. 890.49)
22	(A) If the project is subject to the Transit Impact Development Fee (as defined in
23	Section 411), a \$2.00/gross square foot Transit Impact Development Fee.
24	(B) If the project is subject to the Jobs-Housing Linkage Fee (as defined in
25	Section 413), a \$4.00/gross square foot Jobs-Housing Linkage Fee.
	(C) No Eastern Neighborhoods Impact Fees shall be charged.

1	(32) If the use is legitimizing as $+R$ etail or Entertainment (as defined in Section 102)
2	Sec. 217) or entertainment (as defined in Sec. 313.1.16)
3	(A) If the project is subject to the Transit Impact Development Fee (as
4	defined in Section 411), a \$2.00/gross square foot Transit Impact Development Fee.
5	(B) If the project is subject to the Jobs-Housing Linkage Fee (as
6	described in Sec. 413), a \$7.20/gross square foot Jobs-Housing Linkage Fee.
7	(C) No Eastern Neighborhoods Impact Fees shall be charged.
8	(4) If the use is legitimized as any other use authorized under Subsection (f
9	above, the use shall pay the Jobs-Housing Linkage Fee and Transit Impact Development Fee
10	in the amount applicable as of January 18, 2009.
11	(h) Fee Payment. Fees shall be paid upon issuance of the first construction permit (as
12	defined in Sec. 401) or if an applicant has may elected to participate in a deferred paymen
13	program, as specified below:
14	(1) Prior to issuance by DBI of the first construction permit, at least 20% of
15	applicable fees are due. Henceforth, at least 20% of applicable fees are due by July 1st of
16	each subsequent calendar year, such that final payment must be made within four years o
17	receiving the first building or site permit.
18	(2) The applicant may elect to pay any outstanding balance at any time within
19	these four years.
20	(3) A Notice of Special Restrictions shall be placed on the title of the property
21	specifying that additional payment is required. This Notice of Special Restrictions shall be
22	released when payment is complete.
23	(4) All outstanding fees will be adjusted annually based on the cost of living as
24	defined by the Controller's Office.
25	(5) The Department may assess an additional fee for time and materials spen

implementing this deferred fee program.

(6) Failure to comply with the terms of the program and associated NSR as specified in this Subsection shall be deemed a violation of this Code and result in an enforcement action by the Department, which may include, referral to the Bureau of Delinquent Revenue and a lien on the subject property. Any enforcement action also may result in additional charges or penalties to cover the City's costs in the enforcement action, including, but not limited to City Attorney's fees.

SEC. 181. NONCONFORMING USES: ENLARGEMENTS, ALTERATIONS AND RECONSTRUCTION.

The following provisions shall apply to non-conforming uses with respect to enlargements, alterations and reconstruction:

(a) **Increases in Nonconformity.** A nonconforming use, and any structure occupied by such use, shall not be enlarged, intensified, extended, or moved to another location, with the exception of the construction of a mezzanine within a <u>#Live/#Work #Unit</u> and expansion of <u>#Dwelling #Units in PDR Districts</u>, unless the result will be elimination of the nonconforming use, except as provided below and in Section 186.1 of this Code. A nonconforming use shall not be extended to occupy additional space in a structure, or additional land outside a structure, or space in another structure, or to displace any other use, except as provided in Sections 182 and 186.1 of this Code.

* * * *

(c) Dwellings Nonconforming as to Density.

(1) A <u>dD</u>welling or other housing structure exceeding the permitted density of <u>dD</u>welling <u>#U</u>nits or other housing units set forth in <u>the Zoning Control Table for the district in which the lot is located</u> <u>Sections 207.5, 208, 209.1, 209.2, or 215 of this Code for the district in which it is located</u> shall be classified as a nonconforming use under Section 180 of this Code, but only to the extent that such <u>dD</u>welling or other housing structure exceeds the permitted density.

(2) In districts where a $d\underline{D}$ welling $d\underline{D}$ welling $d\underline{D}$ welling $d\underline{D}$ welling $d\underline{D}$ welling or other housing structure, consisting of those $d\underline{D}$ welling $d\underline{$

(3) No enlargements, alterations, or reconstruction shall be permitted under Subsection (c)(2) for any dD welling dD will if any tenant has been evicted pursuant to Administrative Code Sections 37.9(a)(9) through 37.9(a)(14) where the tenant was served with the notice of eviction after December 10, 2013 if the notice was served within ten (10) years prior to filing an application to enlarge, alter or reconstruct such *dD*welling or other housing unit. Additionally, no such enlargements, alterations, or reconstruction shall be permitted for any *dD*welling *uU*nit if any tenant has been evicted pursuant to Administrative Code Section 37.9(a)(8) where the tenant was served with a notice of eviction after December 10, 2013 if the notice was served within five (5) years prior to filing an application to enlarge, alter or reconstruct such &Dwelling or other housing unit. This Subsection (c)(3) shall not apply if the tenant was evicted under Section 37.9(a)(11) or 37.9(a)(14) and the applicant(s) either (A) have certified that the original tenant reoccupied the unit after the temporary eviction or (B) have submitted to the Planning Commission a declaration from the property owner or the tenant certifying that the property owner or the Rent Board notified the tenant of the tenant's right to reoccupy the unit after the temporary eviction and that the tenant chose not to reoccupy it.

(4) Any $d\underline{D}$ welling $d\underline{D}$ welling $d\underline{D}$ welling $d\underline{D}$ welling or other housing unit coming within the density limit shall not be affected by this Section 181. Except as provided in Sections 181(h) and 182(e), no $d\underline{D}$ welling or other housing structure exceeding the permitted density of $d\underline{D}$ welling $d\underline{D}$ well $d\underline{D}$ well

1

2

3

4

5

6

7

8

9

10

11

12

13

14

15

16

17

18

19

20

21

22

23

24

	2
	3
	4
	5
	6
	7
	8
	9
1	0
1	1
1	2
1	3
1	4
1	5
1	6
1	7
1	8
1	9
2	0
2	1
2	2
2	3
2	4

25

housing units therein, or to increase or create any other nonconformity with respect to the

#Dwelling #Unit or other housing unit density limitations identified in the Zoning Control Table for

the district in which the lot is located of Section 209.1 or Section 209.2.

* * * *

SEC. 182. NONCONFORMING USES: CHANGES OF USE.

The following provisions shall apply to nonconforming uses with respect to changes of use:

- (a) A nonconforming use shall not be changed or modified so as to increase the degree of nonconformity under the use limitations of this Code, with respect to the type of use or its intensity except as provided in Section 181 for $nNighttime\ eE$ ntertainment $uses\ activities\ within the RSD, MUG, MUR, or SLR Districts. The degree of nonconformity shall be deemed to be increased if the new or modified use is less widely permitted by the use districts of the City than the nonconforming use existing immediately prior thereto.$
- (b) Except as limited in this Subsection, a nonconforming use may be reduced in size, extent or intensity, or changed to a use that is more widely permitted by the use districts of the City than the existing use, subject to the other applicable provisions of this Code. Except as otherwise provided herein, the new use shall still be classified as a nonconforming use.
- (1) Nonconforming eC ommercial and iI ndustrial uses in a Residential or Residential Enclave District shall be subject to the requirements of Section 186.
- (2) A nonconforming use in a Neighborhood Commercial District may be changed to another use as provided in Subsections (c) and (d) below or as provided in Section 186.1 of this Code.
- (3) A nonconforming use in any South of Market Mixed Use District may not be changed to an Θ flice, Θ and Θ flice, Θ are Θ flice, Θ are Θ flice, Θ are Θ flice, Θ flit

 $e\underline{E}$ ntertainment, $h\underline{H}$ otel, $m\underline{M}$ otel, inn, hostel, or $m\underline{M}$ ovie \underline{t} heater use in any district where such use is otherwise not permitted or conditional, except as provided in Subsection (f) below.

(c) A nonconforming use may be changed to a use listed as a conditional use for the district in which the property is located, only upon approval of a *eC*onditional *#U*se application pursuant to the provisions of Article 3 of this Code, and the new use may thereafter be continued as a permitted conditional use, subject to the limitation of Section 178(b) of this Code.

* * * *

- (e) A nonconforming use may be converted to a <u>#D</u>welling <u>#U</u>nit and to two or more <u>#D</u>welling <u>#U</u>nits with <u>#C</u>onditional <u>#U</u>se authorization, <u>in a district where such use is principally permitted</u>, without regard to the requirements of this Code with respect to residential density or required off-street parking, and the Zoning Administrator may provide relief from certain other standards specified in Section 307(h) through the procedures of that Section, provided the nonconforming use is eliminated by such conversion, provided further that the structure is not enlarged, extended or moved to another location, and provided further that the requirements of the Building Code, the Housing Code and other applicable portions of the Municipal Code are met.
- (f) Once a nonconforming use has been changed to a principal or conditional use permitted in the district in which the property is located, or brought closer in any other manner to conformity with the use limitations of this Code, the use of the property may not thereafter be returned to its former nonconforming status, except that:

(1) Any area which is used as a live/work unit shall be allowed to return to its former nonconforming status.

(2) within Within any South of Market Mixed Use District, any area occupied by a nonconforming Θ of fice use which that is changed to an arts, home and/or business service use falling within the definition of an Arts Activity in Section 102 or zoning categories Θ 816.42

through 816.47 or a wholesale, storage, or light manufacturing use falling within zoning categories 816.64 through 816.67 shall be allowed to return to its former nonconforming Θ of fice use.

(3) Upon restoration of a previous nonconforming use as permitted by Subsection (1) or (2) above, any modification, enlargement, extension, or change of use, from circumstances which that last lawfully existed prior to the creation of the live/work unit, or prior to the change from office use, shall be subject to the provisions of this Article, and the restored nonconforming use shall be considered to have existed continuously since its original establishment, prior to the live/work unit or change to Θ office use, for purposes of this Article.

(g) If a nonconforming use has been wrongfully changed to another use in violation of any of the foregoing provisions, and the violation is not immediately corrected when required by the Zoning Administrator, the wrongful change shall be deemed to be a discontinuance or abandonment of the nonconforming use under Section 183 of this Code.

SEC. 183. NONCONFORMING USES: DISCONTINUANCE AND ABANDONMENT.

Whenever a nonconforming use has been changed to a conforming use, or discontinued for a continuous period of three years, or whenever there is otherwise evident a clear intent on the part of the owner to abandon a nonconforming use, such use shall not after being so changed, discontinued, or abandoned be reestablished, and the use of the property thereafter shall be in conformity with the use limitations of this Code for the district in which the property is located. Where no enclosed building is involved, discontinuance of a nonconforming use for a period of six months shall constitute abandonment. Where a <u>Massage Establishment massage establishment</u> is nonconforming for the reason that it is within 1,000 feet of another such establishment under <u>Section 218.1</u> of this Code or because it is no longer permitted within the district, discontinuance for a continuous period of three months or change to a conforming use shall constitute abandonment.

SEC. 184. SHORT-TERM CONTINUANCE OF CERTAIN NONCONFORMING USES.

The period of time during which the following nonconforming uses may continue or remain shall be limited to five years from the effective date of this Code (May 2, 1960), or of the amendment thereto which that caused the use to be nonconforming. Every such nonconforming use shall be completely eliminated within 90 days after the expiration of such period.

- (a) <u>A Parking Lot or any other Any</u> nonconforming commercial or industrial use of land where no enclosed building is involved in such use, except for permanent off-street <u>pParking tL</u>ots in the C-3-O, C-3-R, and C-3-G Districts existing on the effective date of Ordinance No. 414-85, provided that such lots are screened in the manner required by Section 156(e); <u>such permanent uses shall be eliminated no later than five years and 90 days from the effective date of an amendment to this Code that makes such permanent uses nonconforming.</u>
- (b) Any use of a type first permitted as a principal or conditional use in an NC, <u>RC</u>, C, or M District or in a Residential-Commercial Combined District, when occupying a building in an R District other than a Residential-Commercial Combined District that has an assessed valuation not in excess of \$500 on the effective date of this Code or such later date as the use becomes nonconforming, with the following exceptions:
- (1) Any lawful use in this category in a building having an assessed valuation of \$250 or more on the effective date of this Code, or such later date as the use becomes nonconforming, shall have a period of permitted continuance of 10 years from the date at which the property was placed in a residential zoning classification, if such a period of continuance produces an expiration date <u>that which</u> is later than the expiration date stated above; or
- (2) Any lawful use in this category that which is of a type first permitted in an NC-1 District; or of a type first permitted in any other district and supplying commodities at retail, or offering personal services, primarily to residents of the immediate vicinity; shall have a period of permitted continuance of 10 years from the effective date of this Code, or of the

1	amendment thereto $\underline{\textit{that}}$ $\underline{\textit{which}}$ caused the use to be nonconforming. After five years of such
2	period have elapsed, any use as described in this Paragraph (b)(2) shall, upon application, be
3	qualified for consideration by the City Planning Commission as a conditional use as regulated

4 in Section 303 of this Code.

5 SEC. 186.1. EXEMPTION OF NONCONFORMING USES IN NEIGHBORHOOD 6 COMMERCIAL DISTRICTS.

* * * *

- (c) **Changes in Use.** A nonconforming use may be changed to another use or feature as described below.
- (1) A nonconforming use may be changed to a use listed in Article 7 of this Code as a principal use for the district in which the property is located, and the new use may thereafter be continued as a permitted principal use.
- (2) A nonconforming use may be changed to a use listed in Article 7 of this Code as a conditional use for the district in which the use is located, only upon approval of a eConditional #Use application pursuant to the provisions of Article 3 of this Code, and the new use may thereafter be continued as a permitted conditional use, subject to the provisions of Section 178 of this Code.
- (3) A nonconforming use may be changed to a use which is not permitted in that Neighborhood Commercial District as described below, only upon approval of a $e\underline{C}$ onditional #Use application, pursuant to the provisions of Article 3 of this Code:
- (A) Any use described in zoning categories .41, .43, or .44, as defined in Sections 790.22, 790.90, and 790.91, respectively, may change to another use described in zoning categories .41 or .44, even though such other use is not permitted in that Neighborhood Commercial District, unless such other use is located in an Alcohol Restricted Use Subdistrict and is prohibited by the provisions governing that Alcohol Restricted Use Subdistrict.

1	(B) Any use described in zoning categories .51, .52, or .53, as defined in
2	Sections 790.114, 790.116, and 790.108 respectively, may change to another use described
3	in zoning categories .51, .52, or .53, even though such other use is not permitted in that
4	Neighborhood Commercial District.
5	(C) Any use described in zoning categories .57, .58, or .59, as defined in
6	Sections 790.14, 790.17, and 790.15 respectively, may be demolished and reconstructed as
7	the same use or may change to another use described in zoning categories .57, .58, or .59,
8	even though such other use is not permitted in that Neighborhood Commercial District.
9	The new use shall still be classified as a nonconforming use.
10	The changes in use described in this Paragraph 3 shall include remodeling activities
11	involving the demolition and replacement of structures \underline{that} \underline{which} result in a change of use.
12	(4) In the North Beach Neighborhood Commercial District, any use that exceeds
13	the use size provisions in the North Beach Zoning Control Table of Section 121.2(a) or 121.2(b)
14	may be changed to a new use only upon the approval of a new $e\underline{C}$ onditional $e\underline{U}$ se application.
15	The Commission's approval of such $e\underline{C}$ onditional $\underline{u}\underline{U}$ se application shall explicitly address the
16	use size findings of Section 303(c). In the North Beach Neighborhood Commercial District, a
17	nonconforming use cannot be changed to any use \underline{that} \underline{which} is not a permitted use under
18	Section 722 (North Beach Controls).
19	(5) In the Castro Street Neighborhood Commercial District, any use in this district
20	that exceeds the maximum use size limit of Section 121.2(b), may be not changed to a new
21	use. The only method for changing a nonconforming use identified in this Subsection is to
22	reduce the nonconforming use:
23	(A) to a conforming use size; or
24	(B) to a size specified in Subsection 121.2(a) pursuant to e Conditional

 $\underline{u}\underline{U}$ se authorization.

Notwithstanding the above, any use in this District that exceeds the maximum use size limit of Section 121.2(b) and is categorized in the Other Retail Sales and Services zoning classification, as defined in Section 790.102, may change to another use category enumerated in Section 790.102 as long as the use size is not increased and the Commission approves a eC onditional eC onditional eC onditional eC application shall explicitly address the use size findings of Section 303(c).

* * * *

186.3 NON-RESIDENTIAL USES IN LANDMARK BUILDINGS IN RH AND RM DISTRICTS.

Any use listed as a principal or conditional use permitted on the ground floor in an NC-1 District, when located in a structure on a landmark site designated pursuant to Article 10 of this Code, is permitted with Conditional Use authorization pursuant to Section 303 of this Code, provided that no conditional use shall be authorized under this provision unless (1) such authorization conforms to the applicable provisions of Section 303 of this Code, and (2) the specific use so authorized is essential to the feasibility of retaining and preserving the landmark.

SEC. 187.1. SERVICE STATIONS AND GASOLINE STATIONS AS LEGAL NONCONFORMING USES.

(a) As used in this Section, "automotive service station" shall mean an establishment that sells and dispenses gasoline and other motor fuels and lubricating fluids directly into motor vehicles and which may, in addition, provide the types of services specified in Section 223(f) and 223(g) of this Code.

(a)(b) Notwithstanding any other provision of this Code, an <u>a</u>Automotive <u>s</u>Service <u>s</u>Station <u>or an Automotive Gas Station as defined in Section 102 of this Code</u>, located in an <u>a</u> <u>an</u> R<u>esidential</u> district, and having legal nonconforming use status under the provisions of this Code on January 1, 1980, shall be regarded as a legal nonconforming use so long as the

station continues to sell and dispense gasoline and other motor fuels and lubricating fluids directly into motor vehicles.

 (\underline{b}) (e) An $\underline{*A}$ utomotive $\underline{*S}$ ervice $\underline{*S}$ tation regarded as a legal nonconforming use under Subsection (\underline{b}) (\underline{a}) of this Section may enlarge or intensify its current service station operations provided the station receives conditional use approval for such enlargement or intensification under Section 303 of this Code. Conditional $\underline{*u}$ se authorizations issued pursuant to this Section shall not contain termination dates.

(c) Parking for car-share vehicles, as defined in Section 166, is permitted as an accessory use, and the addition of car-share vehicle parking shall not constitute an enlargement or intensification of the use, as defined in Subsection (b) above.

SEC. 187.2. MECHANICAL CAR WASH FACILITIES ON NINETEENTH AVENUE.

(a) As used in this Section, "automotive service station" and "gasoline station" shall mean an establishment that sells and dispenses gasoline and other motor fuels and lubricating fluids directly into motor vehicles and which may, in addition, provide the types of services specified in Section 223(f) and 223(g) of this Code; provided that the limitation on automobile washing and polishing contained in Section 223(f)(6) shall not be interpreted as a limitation on the addition of a mechanical car wash as provided in this Section 187.2.

(b) As used in this Section, "mechanical car wash" shall mean an automotive wash facility, including the use of any mechanical cleaning device, the use of any mechanical conveyor blower device, or steam cleaning device, and may include washing and polishing performed by hand.

(a)(e) Notwithstanding any other provision of this Code, an mechanical Automotive—car wWash, as defined by Section 102 of this Code, is permitted as a conditional use on the same premises as an analytomotive service setation or Automotive general asservation, existing on the effective date of this Section Ordinance, and located on Nineteenth Avenue, starting at Lincoln Way and continuing south on Nineteenth Avenue to the southerly portion of Nineteenth Avenue to the intersection with Junipero Serra Boulevard, and continuing south along Supervisor Wiener

1	Junipero Serra Boulevard to the southern boundary of the City and County of San Francisco
2	provided:
3	(1) A vehicle storage and standing area is provided on the premises outside the
4	washing facilities of sufficient size to accommodate at least one-quarter of the hourly capacity
5	in vehicles of the facility;
6	(2) Noise from the facility complies with Article 29 of the San Francisco Police
7	Code and in no event shall noise from mechanical equipment exceed 65 dBA, as defined in
8	Article 29, from 7:00 a.m. to 10:00 p.m., or 60 dBA from 10:00 p.m. to 7:00 a.m., when
9	measured at any location on adjoining residential property;
10	(3) Automobile washing and drying occurs entirely within an enclosed building;
11	(4) Water use and reclamation meets criteria established by the Zoning
12	Administrator in consultation with staff from the San Francisco Public Utilities Commission;
13	(5) A traffic study demonstrates that the operation will not cause a new
14	significant impact on traffic on adjacent streets; and
15	(6) The facility is located on a lot equal to or greater than 12,000 square feet.
16	
17	
18	
19	
20	
21	
22	
23	
24	
25	

Section 3. Article 2 of the Planning Code is hereby amended by adding Sections 202.1, 202.2, 202.3, 210.2, 210.3, 210.3A, revising Sections 201, 202, 204, 204.1, 204.2, 204.3, 205.2, 205.4, 206 through 206.5 (renumbered as 209 through 209.4), 207, 207.1, 207.2, 207.6, 208, 210.2, 210.3, 210.4, 210.5, 210.6, 210.7, 210.8, 210.9, 210.10, 210.11, 218.2, 219.1, 221.1, 228, 229, 230, 233, 234 through 234.2 (renumbered as 211 through 211.2), 237, 238, 239, 240.1, 241, 243, 247, 248, 249.1, 249.5, 249.13, 249.14, 249.18, 249.21, 249.25, 249.31, 249.32, 249.33, 249.34, 249.35, 249.35B, 249.41, 249.42, 249.46, 249.54, 249.61, 249.65, 249.67, 253, 260, and 263.28, and deleting Sections 209 through 209.10, 210.1, 210.4, 212, 213, 215, 216, 217, 218, 218.1, 219, 220, 221, 222, 223, 224, 225, 226, 226.1, 227, and 249.20, to read as follows:

SEC. 201. CLASSES OF USE DISTRICTS.

In order to carry out the purposes and provisions of this Code, the City is hereby divided into the following classes of use districts:

Public Use Districts (P) (Defined in Sec. 234)		
Residential Districts(Defined in Sec. 206)		
RH-1(D)	Residential, House Districts, One-Family (Detached Dwellings) (Defined in Sec. 209.1 206.1)	
RH-1	Residential, House Districts, One-Family (Defined in Sec. 206.1)	
RH-1(S)	Residential, House Districts, One-Family with Minor Second Unit (Defined in Sec. 206.1)	
RH-2	Residential, House Districts, Two-Family (Defined in Sec. 206.1)	
RH-3	Residential, House Districts, Three-Family (Defined in Sec. 206.1)	

	RM-1	Residential, Mixed Districts, Low Density (Defined in Sec. 206.2)
	Residenti	ial Districts (Defined in Sec. <u>209.1</u> 206.1)
ļ 5	RH-1(D)	Residential, House Districts, One-Family (Detached Dwellings) (Defined in Sec. 209.1 206.1)
	RH-1	Residential, House Districts, One-Family (Defined in Sec. <u>209.1</u> 206.1)
))	RH-1(S)	Residential, House Districts, One-Family with Minor Second Unit (Defined in Sec. <u>209.1</u> <u>206.1</u>)
1 2 3	RH-2	Residential, House Districts, Two-Family (Defined in Sec. <u>209.1</u> 206.1)
4 5	RH-3	Residential, House Districts, Three-Family (Defined in Sec. <u>209.1</u> <u>206.1</u>)
6 7 8	RM-1	Residential, Mixed Districts, Low Density (Defined in Sec. <u>209.2</u> 206.2)
19 20 21 22 23 24 25	RM-2	Residential, Mixed Districts, Moderate Density (Defined in Sec. 209.2 206.2)
	RM-3	Residential, Mixed Districts, Medium Density (Defined in Sec. <u>209.2</u> 206.2)
	RM-4	Residential, Mixed Districts, High Density (Defined in Sec. <u>209.2</u> <u>206.2</u>)

1 2	RTO	Residential, Transit-Oriented Neighborhood Districts (Defined in Sec. 209.4 206.4)
3 4 5	RTO-M	Residential, Transit-Oriented – Mission Neighborhood Districts (Defined in Sec. <u>209.4</u> <u>206.5</u>)

	Residential-Commercial Districts (RC)
(Defined in Sec. <u>209.3</u> 206.3)	
RC-3	Residential-Commercial Districts, Medium Density (Defined in Sec. <u>209.3</u> 206.3)
RC-4	Residential-Commercial Districts, High Density (Defined in Sec. 209.3 206.3)

* * * *

	Commercial Districts (C) (Defined in Sec. 210)
C-2	Community Business Districts (Defined in Sec. 210.12)
C-M	Heavy Commercial Districts (Defined in Sec. 210.4)
C-3-O	Downtown Office District (Defined in Sec. 210.23)
C-3-O(SD)	Downtown Office Special Development District (Defined in Sec. 210.3)
C-3-R	Downtown Retail District (Defined in Sec. 210.23)
C-3-G	Downtown General Commercial District (Defined in Sec. 210.23)

C-3-S Downtown Support District (Defined in Sec. 210.23)

* * * *

SEC. 202. USES PERMITTED BY THIS CODE.

- (a) The use limitations of this Code shall be set forth in Articles 2, 6, 7, 8, and 9 for the use districts of the City, as established by Section₅ 201, 701, 801 and 902 of this Code and as shown on the Zoning Map referred to in Section 105 of this Code, subject to the provisions of Section 105. The uses permitted under this Code shall consist of the following:
- (1) Principal uses, permitted as of right in each established district where listed for that class of districts in Articles 2, 7, 8, and 9 as regulated herein and elsewhere in this Code.
- (2) Conditional uses, permitted in each established district when authorized by the *City* Planning Commission under Section 303 of this Code, where listed for that class of districts in Articles 2, 7, 8, and 9 and as regulated herein and elsewhere in this Code;.
- (3) Accessory uses for such permitted principal and conditional uses, as defined and regulated in Sections 204 through 204.5, Section 703.2(b)(1)(C), Section 803.3(b)(1)(C), Section 903(a)(3), and Section 986 of this Code. Any use not qualified under such sections as an accessory use shall be classified as a principal or conditional use.
- (b) Permitted uses shall include in each established district such uses not specifically listed in Articles 2, 7, or 8 of this Code as are from time to time determined by the Zoning Administrator to be permitted uses in accordance with Section 307(a) of this Code.
- (c) No use shall be permitted in any R District, C District, PDR-1 Districts, or M-1 District which by reason of its nature or manner of operation creates conditions that are hazardous, noxious or offensive through emission of odor, fumes, smoke, cinders, dust, gas, vibration, glare, refuse, water-carried waste, or excessive noise.

1	(d) Except as specifically provided herein to the contrary, the provisions of Articles 2,
2	7, 8, and 9 of this Code shall apply to all uses, properties, and developments, both public and
3	private, including those of the City and County of San Francisco.
4	202.1. ZONING CONTROL TABLES.
5	(a) All Districts that are provided for in Section 201 of this Code have a corresponding Zoning
6	Control Table that details basic development standards and use controls. Zoning Control Tables for R,
7	C, PDR, and M Districts are located in Article 2; Zoning Control tables for Neighborhood Commercial
8	Districts are located in Article 7; Zoning Control tables for Chinatown and Mixed Use Districts are
9	located in Article 8; and Zoning Control tables for Mission Bay Districts are located in Article 9.
10	Zoning Control Tables are intended to be used in conjunction with other relevant sections of the Code.
11	<u>Descriptions for Zoning Control Tables in Articles 7, 8, and 9 are located in the corresponding Article.</u>
12	Each of the Zoning Control Tables contains a brief summary of, and reference guide to, the specific
13	rules that appear elsewhere in this Planning Code. To the extent of any inconsistency between a Table
14	and the relevant governing sections, the latter shall control.
15	
16	(b) Zoning Control Tables in Article 2 are organized as follows:
17	(1) Building Standards: This section lists basic Code requirements that are specific to
18	that particular Zoning District and apply to all buildings in that District regardless of the proposed
19	<u>use.</u>
20	(2) Residential Standards and Uses: This section lists basic Code requirements for
21	Residential uses, permitted residential uses, and permitted densities for the subject District.
22	(3) Non-Residential Standards and Uses: This section lists basic Code requirements for
23	Non-Residential Uses and Non-residential use controls.
24	(c) The columns in the Zoning Control Tables in Article 2 are organized as follows:
25	(1) The first column in the Zoning Control Table, titled "Zoning Category," provides
	either the title of the listed requirement or the Use.

1	(2) The second column, titled "§ References," contains numbers of other sections in the
2	Planning Code, and other City Codes, in which additional control provisions, including exceptions and
3	definitions where pertinent, are contained. Any requirements in these sections pertinent to the zoning
4	district shall be followed.
5	(3) In the third and subsequent columns, the controls applicable to the various Districts
6	are indicated either directly, by reference to other Code Sections that contain the controls, or by
7	indicating when a specific requirement is required.
8	(d) The uses and features listed in the Zoning Control Tables in Articles 2, 7, 8, and 9 are
9	permitted in the Districts as indicated by the following symbols in the respective columns for each
10	<u>district:</u>
11	P: The use or project is permitted as a principal use in this district.
12	C: The use or project is subject to approval by the Planning Commission as a conditional use in
13	this district as provided in Section 303 of this Code.
14	DR. A Mandatory Discretionary Review hearing before the Planning Commission is required
15	before the Planning Department can approve the proposed use or project. Uses or projects subject to
16	Mandatory Discretionary Review may be disapproved or modified by the Planning Commission.
17	NA: This listing not applicable to this district.
18	NP or Blank Space: The use or project is not permitted in this district.
19	R: Required.
20	(1) Determinations as to the classification of uses not specifically listed shall be made in
21	the manner indicated in Sections 202 and 307(a) of this Code.
22	(2) References shall be made to Sections 204 through 204.5 for regulations pertaining to
23	accessory uses permitted for principal and conditional uses listed in Sections 206.1 through 206.4.
24	(3) Reference shall also be made to the other Articles of this Code containing provisions
25	relating to definitions, off-street parking and loading dimensions, areas and open spaces,

1	nonconforming uses, height and bulk districts, signs, historic preservation, and other factors affecting
2	the development and alteration of properties in these use Districts.
3	(4) Reference shall be made to Section 249.1 for provisions pertaining to uses in the
4	Folsom and Main Residential/Commercial Special Use District.
5	SEC 202.2. LOCATION AND OPERATING CONDITIONS.
6	(a) Retail Sales and Service Uses. The Retail Sales and Service Uses listed below shall be
7	subject to the corresponding conditions:
8	(1) Eating and Drinking Uses. Eating and Drinking Uses, as defined in Section 102,
9	shall be subject to the following conditions:
10	(A) The business operator shall maintain the main entrance to the building and
11	all sidewalks abutting the subject property in a clean and sanitary condition in compliance with the
12	Department of Public Works Street and Sidewalk Maintenance Standards. In addition, the operator
13	shall be responsible for daily monitoring of the sidewalk within a one-block radius of the subject
14	business to maintain the sidewalk free of paper or other litter associated with the business during
15	business hours, in accordance with Article 1, Section 34 of the San Francisco Police Code.
16	For information about compliance, contact the Bureau of Street Use and Mapping, Department
17	of Public Works.
18	(B) When located within an enclosed space, the premises shall be adequately
19	soundproofed or insulated for noise and operated so that incidental noise shall not be audible beyond
20	the premises or in other sections of the building, and fixed-source equipment noise shall not exceed the
21	decibel levels specified in the San Francisco Noise Control Ordinance.
22	For information about compliance of fixed mechanical objects such as rooftop air conditioning,
23	restaurant ventilation systems, and motors and compressors with acceptable noise levels, contact the
24	Environmental Health Section, Department of Public Health.
25	For information about compliance with construction noise requirements, contact the

Department of Building Inspection.

1	For information about compliance with the requirements for amplified sound, including music
2	and television, contact the Police Department.
3	(C) While it is inevitable that some low level of odor may be detectable to nearby
4	residents and passersby, appropriate odor control equipment shall be installed in conformance with the
5	approved plans and maintained to prevent any significant noxious or offensive odors from escaping the
6	premises.
7	For information about compliance with odor or other chemical air pollutant standards, contact
8	the Bay Area Air Quality Management District (BAAQMD) and Code Enforcement, Planning
9	Department.
10	(D) Garbage, recycling, and compost containers shall be kept within the
11	premises and hidden from public view, and placed outside only when being serviced by the disposal
12	company. Trash shall be contained and disposed of pursuant to garbage and recycling receptacles
13	guidelines set forth by the Department of Public Works.
14	For information about compliance, contact the Bureau of Street Use and Mapping, Department
15	of Public Works.
16	(2) Pharmacy. Notwithstanding anything to the contrary in this Code, a pharmacy may
17	operate on a 24-hour basis as a permitted use provided that the following conditions are met during
18	any period between 11:00 p.m. and 6:00 a.m. in which the pharmacy is open for business:
19	(A) A pharmacist licensed by the State of California in accordance with the
20	California Business and Professions Code is on duty on the premises;
21	(B) The pharmacy provides prescription drugs for retail sale; and
22	(C) The pharmacy provides adequate lighting and security for the safety of
23	customers, residents, and the adjoining property, including adequate lighting and security for any
24	parking facilities provided. Such lighting and security may not negatively impact neighborhood
25	<u>character.</u>

1	(3) Motel. The entrance to a motel must be within 200 feet of and immediately accessible
2	from a major thoroughfare as designated in the General Plan.
3	SEC. 229. ESTABLISHMENTS THAT SELL ALCOHOLIC BEVERAGES CONCURRENT WITH
4	MOTOR VEHICLE FUEL.
5	(b) Automotive Uses. The Automotive Uses listed below shall be subject to the
6	corresponding conditions:
7	$\frac{1}{2}$ (1) Prohibition on Sales of Distilled Liquor with Motor Vehicle Fuel. Any
8	establishment that retails motor vehicle fuel and provides retail sale of alcoholic beverages,
9	other than beer and wine, is prohibited.
10	$\overline{(b)}$ $\underline{(2)}$ Conditional Use Authorization Required for Establishments that Sell
11	Beer or Wine with Motor Vehicle Fuel. Any establishment that proposes to retail motor
12	vehicle fuel and provide retail sale of beer or wine shall require $e\underline{C}$ onditional $\underline{u}\underline{U}$ se
13	authorization. (1) The Planning Commission may deny authorization or grant e Conditional \underline{Use}
14	authorization to an applicant based upon the criteria set forth in Section 303(c) of this Code.
15	(2) (A) The Planning Commission shall include each of the following as
16	conditions applicable to establishments at which the concurrent sale of motor vehicle fuel and
17	beer or wine occurs:
18	$\frac{A}{A}$ (i) No beer or wine shall be displayed within five feet of the
19	cash register or the front door unless it is in a permanently affixed cooler;
20	$\overline{(B)}$ (ii) No advertisement of alcoholic beverages, including beer
21	and wine, shall be displayed at motor fuel islands;
22	(C) (iii) No sale of beer or wine shall be made from a drive-in
23	window;
24	(D) (iv) No display or sale of beer or wine shall be made from an
25	ice tub;

1	(E) <u>(v)</u> N	lo self-illuminated advertising for beer or wine shall be
2	located on buildings or windows;	
3	(F) <u>(vi)</u> E	Employees on duty between the hours of 10:00 p.m. and
4	2:00 a.m. who sell beer or wine shall	l be at least 21 years of age;
5	(G) <u>(vii)</u> [No alcoholic beverages, other than beer and wine, shall be
6	sold at any time;	
7	(H) <u>(viii)</u>	No beer or wine shall be sold for consumption on the
8	premises;	
9	(<u>I)</u> (<u>ix)</u> Th	ne permittee shall comply with all State statutes, rules, and
10	regulations relating to the sale, pure	chase, display, possession, and consumption of alcoholic
11	beverages;	
12	(J) (<u>x)</u> Th	e permittee shall comply with all local statutes, rules, and
13	regulations;	
14	$\frac{(K)}{(xi)}$	The permittee shall not operate the establishment in a
15	manner that presents a nuisance, as	s defined in California Civil Code Sections 3479 and 3480;
16	and	
17	(L) (xii) -	The City may impose sanctions, including suspension or
18	revocation of the eC onditional eE	e permit authorization, for violation of any of the terms or
19	conditions of the eC onditional eE se e	permit <u>authorization</u> .
20	(B) In acting or	any application for $e\underline{C}$ onditional $\underline{u}\underline{U}$ se authorization, the
21	Commission shall make written fir	dings and such findings shall be based on substantial
22	evidence in view of the whole record	I to justify the ultimate decision.
23	$\frac{(D)}{(C)}$ Where	the sale of beer, wine, or motor vehicle fuel are not
24	permitted or conditionally authorized	d uses, this Subsection shall not be construed to permit or
25	conditionally authorize such sales to	be conducted concurrently. Where the sale of beer and
	wine and motor vehicle fuel are pe	rmitted or conditionally authorized uses, this #Subsection

Page 127

Supervisor Wiener

BOARD OF SUPERVISORS

1	shall be construed to require eC onditional eC authorization to conduct such sales
2	concurrently.
3	$\underline{(c)}$ <u>(D)</u> Definitions. For purposes of \underline{this} <u>Subsection 202.2(b)(1) and (2)</u> <u>Section</u> ,
4	the following definitions shall apply:
5	$\overline{(I)}$ "Alcoholic beverages" shall be as defined in California
6	Business and Professions Code Section 23004;
7	(2) (ii) "Beer" and "wine" shall be as defined in California Business
8	and Professions Code Section 23006 and Section 23007, respectively;
9	(3) (iii) "Motor vehicle fuel" shall mean gasoline, other motor fuels,
10	and lubricating oil dispensed directly into motor vehicles; and
11	(4) (iv) "Establishment" shall include an arrangement where a lot
12	containing a business selling motor vehicle fuel provides direct access to another business
13	selling alcoholic beverages on the same or adjacent lot.
14	$\underline{(d)}$ $\underline{(E)}$ Application to Existing Uses. Any use lawfully selling motor
15	vehicle fuel and alcoholic beverages (as licensed by the State of California) and existing prior
16	to the effective date of this Section shall be subject to this <u>Subsection 202.2(b)</u> <u>Section</u> to the
17	extent allowable by Business and Professions Code Section 23790.
18	(3) Automotive Wash. Cleaning and polishing are required to be conducted within an
19	enclosed building having no openings, other than fixed windows or exits required by law located within
20	50 feet of any R District, and that has an off-street waiting and storage area outside the building which
21	accommodates at least one-quarter the hourly capacity in vehicles of the enclosed operations,
22	provided: (1) that incidental noise is reasonably confined to the premises by adequate soundproofing
23	or other device; and (2) that complete enclosure within a building may be required as a condition of
24	approval, notwithstanding any other provision of this Code; but the foregoing provisions shall not
25	preclude the imposition of any additional conditions pursuant to Section 303 of this Code.

1	(c) Agriculture Use. The Agricultural Uses listed below shall be subject to the corresponding
2	<u>conditions:</u>
3	SEC. 102.35 (c) Water Conservation.
4	(1) Agricultural Uses. Any plot of land that exceeds 1,000 square feet and is
5	newly established for Neighborhood Agriculture or Large-Scale Urban Agriculture shall comply
6	with the applicable water use requirements of Administrative Code Chapter 63. (2) Pursuant to
7	Section 63.6.2(b) of the Administrative Code, no permit for any site where the modified land
8	area exceeds 1,000 square feet shall be issued until the General Manager of the Public
9	Utilities Commission has approved the applicable landscape project documentation.
10	(2) Neighborhood Agriculture. Limited sales and donation of fresh food and/or
11	horticultural products grown on site may occur on otherwise vacant property, but such sales may not
12	occur within a Dwelling Unit. Food and/or horticultural products grown that are used for personal
13	consumption are not regulated. The following physical and operational standards shall apply to
14	Neighborhood Agriculture:
15	SEC. 102.35. (a) Neighborhood Agriculture.
16	*** * $\frac{(H)}{(A)}$ Compost areas must be setback at least 3 three feet from $d\underline{D}$ welling
17	$H\underline{U}$ nits and decks;
18	(2) (B) If the farmed area is enclosed by fencing, the fencing must be (A) (i)
19	wood fencing, (B) (ii) ΘO rnamental F encing as defined by Planning Code Section 102.32, or
20	(C) (ii) chain-link or woven wire fencing if over half of the fence area that borders a public
21	right-of-way will be covered by plant material or other vegetative screening within three years
22	of the fence installation;
23	(3) (C) Use of mechanized farm equipment is generally prohibited in rR esidential
24	$d\underline{D}$ istricts; provided, however, that during the initial preparation of the land, heavy equipment

may be used to prepare the land for aAgriculture use. Landscaping equipment designed for

household use shall be permitted;

1	(4) (D) Farm equipment shall be enclosed or otherwise screened from sight;
2	(5) (E) Sale of food and/or horticultural products from the use may occur
3	between the hours of 6:00 a.m. and 8:00 p.m.;
4	$\frac{(6)}{(F)}$ In all districts, sales, pick-ups, and donations of fresh food and
5	horticultural produces grown on site are permitted. In every district except "Residential
6	Districts," value-added products, where the primary ingredients are grown and produced on
7	site, are permitted.
8	(d) Industrial Uses. The Industrial and PDR uses listed below shall be subject the
9	corresponding conditions:
10	(1) Heavy Manufacturing 1, Metal Working and Food, Fiber, and Beverage
11	Processing 1 and 2. These uses are required to operate within a completely enclosed building, with no
12	opening, other than fixed windows or exits required by law, within 50 feet of any R District; No noise,
13	vibration, or unhealthful emissions shall extend beyond the premises of the use.
14	(2) Heavy Manufacturing 2, Junk Yard, Power Plant and Hazardous Waste Facilities.
14 15	(2) Heavy Manufacturing 2, Junk Yard, Power Plant and Hazardous Waste Facilities. These uses are required to operate within a completely enclosed building, with no opening, other than
15	These uses are required to operate within a completely enclosed building, with no opening, other than
15 16	These uses are required to operate within a completely enclosed building, with no opening, other than fixed windows or exits required by law, within 200 feet of any R or NC District; No noise, vibration, or
15 16 17	These uses are required to operate within a completely enclosed building, with no opening, other than fixed windows or exits required by law, within 200 feet of any R or NC District; No noise, vibration, or unhealthful emissions shall extend beyond the premises of the use.
15 16 17 18	These uses are required to operate within a completely enclosed building, with no opening, other than fixed windows or exits required by law, within 200 feet of any R or NC District; No noise, vibration, or unhealthful emissions shall extend beyond the premises of the use. (3) Heavy Manufacturing 3, Livestock Processing 1 &2, and Volatile Materials
15 16 17 18 19	These uses are required to operate within a completely enclosed building, with no opening, other than fixed windows or exits required by law, within 200 feet of any R or NC District; No noise, vibration, or unhealthful emissions shall extend beyond the premises of the use. (3) Heavy Manufacturing 3, Livestock Processing 1 &2, and Volatile Materials Storage. These uses are required to operate within a completely enclosed building, with no opening,
15 16 17 18 19 20	These uses are required to operate within a completely enclosed building, with no opening, other than fixed windows or exits required by law, within 200 feet of any R or NC District; No noise, vibration, or unhealthful emissions shall extend beyond the premises of the use. (3) Heavy Manufacturing 3, Livestock Processing 1 &2, and Volatile Materials Storage. These uses are required to operate within a completely enclosed building, with no opening, other than fixed windows or exits required by law, within 500 feet of any R District or NC District; No
15 16 17 18 19 20 21	These uses are required to operate within a completely enclosed building, with no opening, other than fixed windows or exits required by law, within 200 feet of any R or NC District; No noise, vibration, or unhealthful emissions shall extend beyond the premises of the use. (3) Heavy Manufacturing 3, Livestock Processing 1 &2, and Volatile Materials Storage. These uses are required to operate within a completely enclosed building, with no opening, other than fixed windows or exits required by law, within 500 feet of any R District or NC District; No noise, vibration, or unhealthful emissions shall extend beyond the premises of the use.
15 16 17 18 19 20 21 22	These uses are required to operate within a completely enclosed building, with no opening, other than fixed windows or exits required by law, within 200 feet of any R or NC District; No noise, vibration, or unhealthful emissions shall extend beyond the premises of the use. (3) Heavy Manufacturing 3, Livestock Processing 1 &2, and Volatile Materials Storage. These uses are required to operate within a completely enclosed building, with no opening, other than fixed windows or exits required by law, within 500 feet of any R District or NC District; No noise, vibration, or unhealthful emissions shall extend beyond the premises of the use. (4) Automobile Wrecking. Automobile Wrecking operations are subject to the following
15 16 17 18 19 20 21 22 23	These uses are required to operate within a completely enclosed building, with no opening, other than fixed windows or exits required by law, within 200 feet of any R or NC District; No noise, vibration, or unhealthful emissions shall extend beyond the premises of the use. (3) Heavy Manufacturing 3, Livestock Processing 1 &2, and Volatile Materials Storage. These uses are required to operate within a completely enclosed building, with no opening, other than fixed windows or exits required by law, within 500 feet of any R District or NC District; No noise, vibration, or unhealthful emissions shall extend beyond the premises of the use. (4) Automobile Wrecking. Automobile Wrecking operations are subject to the following operating conditions:

1	(B) The operation shall be clearly separated from adjacent properties and public
2	rights-of-way; and
3	(C) the operation be conducted not less than 500 feet from any R or NC District.
4	No automobile wrecking operation lawfully existing at the effective date hereof shall be continued more
5	than three years from said date unless a conditional use authorization for such operation has been
6	granted pursuant to this Code, provided, however, that no such automobile wrecking operation eligible
7	for governmental payments to assist relocation shall be continued more than one and one-half years
8	from said effective date unless a conditional use authorization for such operation has been granted
9	pursuant to this Code.
10	(5) Truck Terminal. A Truck Terminal Facility must be located not less than 200 feet
11	from any R District.
12	(e) Institutional Uses. The Institutional Uses listed below shall be subject to the corresponding
13	conditions:
14	(1) Medical Cannabis Dispensaries. Medical Cannabis Dispensaries are required to
15	meet all of the following conditions:
16	(A) Medical Cannabis Dispensary shall apply for a permit from the Department
17	of Public Health pursuant to Section 3304 of the San Francisco Health Code prior to submitting an
18	application to the Planning Department;
19	(B) If medical cannabis is smoked on the premises, the parcel containing the
20	medical cannabis dispensary shall not be located less than 1,000 feet from the parcel containing the
21	grounds of an elementary or secondary School, public or private, or a Public Facility, Community
22	Facility, or Private Community Facility that primarily serves persons under 18 years of age, unless not
23	required by State law and, regardless of whether medical cannabis is smoked on the premises, if the
24	dispensary was not in operation as of April 1, 2005, as defined in Subsection (i), it is located not less
25	than 1,000 feet from the parcel containing the grounds of an elementary or secondary school, public or
	private, if the dispensary was not in operation as of April 1, 2005, as defined in Subsection (i), it is Supervisor Wiener

BOARD OF SUPERVISORS

Page 131

1	located not less than 1,000 feet from the parcel containing the grounds of an elementary or secondary
2	school, public or private, or a community clubhouse that primarily serves persons under 18 years of
3	age, or a Public Facility or Community Facility that primarily serves persons under 18 years of age;
4	(C) If medical cannabis is smoked on the premises, the dispensary shall provide
5	adequate ventilation within the structure such that doors and/or windows are not left open for such
6	purposes resulting in odor emission from the premises;
7	(D) Regardless of whether medical cannabis is smoked on the premises, the
8	parcel containing the medical cannabis dispensary shall not be located on the same parcel as a facility
9	providing substance abuse services that is licensed or certified by the State of California or funded by
10	the Department of Public Health;
11	(E) Alcohol shall not be sold or distributed on the premises for on- or off-site
12	consumption;
13	(F) Upon acceptance of a complete application for a building permit for a
14	medical cannabis dispensary, the Planning Department shall cause a notice to be posted on the
15	proposed site and shall cause written notice to be sent via U.S. Mail to all owners and occupants of
16	properties within 300 feet of the subject lot in the same Assessor's Block and on the block face across
17	from the subject lot as well as to all individuals or groups that have made a written request for
18	notification regarding specific medical cannabis dispensaries;
19	(G) All building permit applications shall be held for a period of 30 calendar
20	days from the date of the mailed notice to allow review by residents, occupants, owners of
21	neighborhood properties, and neighborhood groups;
22	(H) After this 30-day period, the Planning Commission shall schedule a hearing
23	to consider whether to exercise its discretionary review powers over the building permit application for
24	a medical cannabis dispensary. The scheduling and the mailed notice for this hearing shall be
25	processed in accordance with Section 312(e) of this Code; and

1	(I) Any permit issued for a medical cannabis dispensary shall contain the
2	following statement in boldface type: "Issuance of this permit by the City and County of San Francisco
3	is not intended to and does not authorize the violation of State or Federal law."
4	(f) Residential Uses. The Residential uses listed below shall be subject to the corresponding
5	<u>conditions:</u>
6	(1) SEC. 102.6.1. Dwelling Specifically Designed for and Occupied by Senior Citizens.
7	Senior Housing.
8	(a) Definitions. In order to qualify as a "dwelling specifically designed for and occupied
9	by senior citizens," the following definitions shall apply and shall have the same meaning as
10	the definitions in California Civil Code Sections 51.2, 51.3, and 51.4, as amended from time to
11	time. These definitions shall apply as shall all of the other provisions of Civil Code Sections
12	51.2, 51.3, and 51.4. Any development specifically designed for and occupied by senior
13	citizens must also be consistent with the Fair Housing Act, 42 U.S.C. §§ 3601-3631 and the
14	Fair Employment and Housing Act, California Government Code Sections 12900-12996.
15	(A) "Designed to meet the physical and social needs of senior citizens"
16	shall mean a development that meets the requirements of Civil Code Section 51.2(d), is
17	constructed on or after January 1, 2001, and includes all of the following elements:
18	$\overline{(1)}$ (i) Entryways, walkways, and hallways in the common areas of
19	the development, and doorways and paths of access to and within the housing units, shall be
20	as wide as required by current laws applicable to new multifamily housing construction for
21	provision of access to persons using a standard-width wheelchair.
22	(2) (ii) Walkways and hallways in the common areas of the
23	development shall be equipped with standard height railings or grab bars to assist persons
24	who have difficulty with walking.
25	(3) (iii) Walkways and hallways in the common areas shall have
	lighting conditions that are of sufficient brightness to assist persons who have difficulty seeing.

1	(4) (iv) Access to all common areas and housing units within the
2	development shall be provided without use of stairs, either by means of an elevator or sloped
3	walking ramps.
4	$\overline{(5)}$ (\overline{v}) The development shall be designed to encourage social
5	contact by providing at least one common room and at least some common open space.
6	(6) (vi) Refuse collection shall be provided in a manner that
7	requires a minimum of physical exertion by residents.
8	(7) (vii) The development shall comply with all other applicable
9	requirements for access and design imposed by law including, but not limited to, the Fair
10	Housing Act (42 U.S.C. Sec. 3601, et seq.), the Americans with Disabilities Act (42 U.S.C
11	Sec. 12101, et seq.), and the regulations promulgated at Title 24 of the California Code of
12	Regulations that relate to access for persons with disabilities or handicaps. Nothing in this
13	section shall be construed to limit or reduce any right or obligation applicable under those
14	laws.
15	(B) "Qualifying Resident" or "Senior Citizen" means a person 62 years of
16	age or older, or 55 years of age or older in a senior citizen housing development.
17	(C) "Senior Citizen Housing Development" means a residentia
18	development developed, substantially rehabilitated, or substantially renovated for senior
19	citizens that has at least 35 dwelling units. Any senior citizen housing development that is
20	required to obtain a public report under Section 11010 of the Business and Professions Code
21	and that submits its application for a public report_after July 1, 2001, shall be required to have
22	been issued a public report as a senior citizen housing development under Section 11010.05
23	of the Business and Professions Code. No housing development constructed prior to January
24	1, 1985, shall fail to qualify as a senior citizen housing development because it was no
25	originally developed or put to use or occupancy by senior citizens.

$\underline{(b)}$ $\underline{(D)}$ Requirements: In order to qualify as a dwelling specifically
designed for and occupied by senior citizens for purposes of Section 209.1, the proposed
project must meet all of the following conditions:

(1) (i) **Design and construction:** The project must be designed to meet the physical and social needs of senior citizens as defined herein.

(2) (ii) Occupancy: Each proposed dwelling unit must be initially put to use by senior citizens and shall be limited to the occupancy of senior citizens or other qualifying residents under Civil Code Section 51.3 for the actual lifetime of the building, regardless of whether the units will be owner-occupied or renter-occupied. The project must meet all of the requirements of Civil Code Section 51.3 including, but not limited to, the requirement that the covenants, conditions, and restrictions shall set forth limitations on occupancy, residency, and use based on age. Any such limitation shall not be more exclusive than to require that one person in residence in each dwelling unit may be required to be a senior citizen and that each other resident in the same dwelling unit may be required to be a qualified permanent resident as defined in Civil Code Section 51.3(b), a permitted health care resident as defined in Civil Code Section 51.3(b), or a person under 55 years of age whose occupancy is permitted under Civil Code Section 51.3 or Section 51.4(b). That limitation may be less exclusive but shall at least require that the persons commencing any occupancy of a dwelling unit include a senior citizen who intends to reside in the unit as his or her primary residence on a permanent basis. The application of the rules set forth in this Section and in State law may result over time in less than all of the dwellings being actually occupied by a senior citizen.

(3) (iii) **Inclusionary Housing Requirements:** If the project must meet the requirements of the Residential Inclusionary Affordable Housing Program, Planning Code Sections 415 et seq., the inclusionary units must be constructed on site and, like the other units in the project, will be limited to occupancy as stated above.

1

2

3

4

5

6

7

8

9

10

11

12

13

14

15

16

17

18

19

20

21

22

23

24

(4) (iv) Location: The proposed project must be within a $\frac{1}{4}$ of a
mile from a NCD-2 (Small-Scale Neighborhood Commercial District) zoned area or higher,
including named neighborhood commercial districts, and must be located in an area with
adequate access to services, including but not limited to transit, shopping, and medical
facilities;

(5) (v) **Recording:** The project sponsor must record a Notice of Special Restriction with the Assessor-Recorder that states all of the above restrictions and any other conditions that the Planning Commission or Department places on the property; and (6) (vi) Covenants, Conditions, and Restrictions: If the property will be condominiumized, the project sponsor must provide the Planning Department with a copy of the Covenants, Conditions, and Restrictions ("CC&R") that will be filed with the State.

(7) As provided for in Section 209.1(m), a proposed project that meets all of the requirements under this Section may be principally permitted. As provided for in Section 209.1(o), for a proposed project that meets all of the requirements under this section, except for subsection (4), a Conditional Use Authorization is required.

(8) (E) Density: For the purpose of qualifying for and receiving additional density at a density ratio or number of dwelling units not exceeding twice the number of dwelling units otherwise permitted, the project sponsor shall enter into a contract with the City acknowledging that the additional density received under Section 209.1(m) or (o) is a form of assistance specified in California Government Code Sections 65915 et seq. for purposes of Civil Code Section 1954.52(b) of the Costa-Hawkins Rental Housing Act. All such contracts must be reviewed and approved by the Mayor's Office of Housing and approved as to form by the City Attorney. All contracts that involve 100 percent % affordable housing projects in the residential portion shall be executed by the Director of the Mayor's Office of Housing. Any contract that involves less than 100 percent % affordable housing in the residential portion,

1	may be executed by either the Director of the Mayor's Office of Housing or, after review and
2	comment by the Mayor's Office of Housing, the Planning Director.
3	(g) Other Uses. The uses listed below are subject to the corresponding controls:
4	(1) Small Enterprise Workspace (S.E.W). S.E.W.'s are subject to the following
5	<u>conditions:</u>
6	(A) A S.E.W. building must meet the following requirements:
7	(i) Each unit may contain only uses principally or conditionally permitted
8	in the subject zoning district, or office uses (as defined in Section 890.70);
9	(ii) Any non-accessory retail uses are subject to any per parcel size
10	controls of the subject zoning district;
11	(iii) No residential uses shall be permitted;
12	(iv) Each of the units in the building must contain no more than 1,500
13	gross square feet each; an exception to this rule applies for larger PDR spaces on the ground floor, as
14	described in subsection (E) below
15	(v) An S.E.W. building may contain units larger than 1,500 square feet on
16	the ground floor as long as each such unit contains a principal PDR use. For the purposes of this
17	Section, a PDR use is defined in Section 102 of this Code. Such PDR units may be independently
18	accessible from the street.
19	(vi) After the issuance of any certificate of occupancy or completion for
20	the building, any merger, subdivision, expansion, or other change in gross floor area of any unit shall
21	be permitted only as long as the provisions of this subsection (D) and (E) are met.
22	(B) S.E.W. units may be established only in new buildings or in buildings for
23	which a first certificate of occupancy or completion was issued after January 19, 2009.
24	(C) Where permitted, S.E.W. Buildings are exempt from the controls in Sec. 230
25	limiting demolition of industrial buildings.

(D) S.E.W. projects shall provide a PDR Business Plan in accordance with the
requirements of Section 219.1(c)(9).
(E) In considering the approval of a S.E.W. project, the Planning Commission
should consider the likely viability of the new PDR space that the development creates, as influenced by
such facts as the content of the project sponsor's PDR Business Plan and whether the project sponsor
has the commitments of established PDR tenants and/or a demonstrated relationship with
organizations established in the PDR community.
SEC. 218.2 202.3. LIMITATION ON CHANGE IN USE OR DEMOLITION OF GENERAL
GROCERY STORE USE.
Notwithstanding any other provision of this Article, a change in use or demolition of a
gGeneral gG rocery gS tore use, gG eneral gG rocery gG eneral gG rocery gG eneral gG rocery gG eneral gG rocery gG eneral gG ene
defined in Section 790.102, which use exceeds 5,000 gross square feet shall require
$e\underline{C}$ onditional $\underline{u}\underline{U}$ se authorization pursuant to Section 303 $\underline{of\ this\ Code}$. This Section shall not
authorize a change in use if the new use or uses are otherwise prohibited.
SEC. <u>202.4.</u> <u>221.1</u> LIMITATION ON CHANGE IN USE OR DEMOLITION OF MOVIE
THEATER USE.
Notwithstanding any other provision of this Article, a change in use or demolition of a
Movie Theater use, as $\frac{set\ forth}{defined}$ in Section $\frac{221(d)}{102}$ shall require Conditional Use
authorization pursuant to Section 303, including the specific conditions in that Section for
conversion of such a use. This Section shall not authorize a change in use if the new use or
uses are otherwise prohibited.
SEC. <u>202.5</u> <u>228</u> CONVERSION OF AUTOMOTIVE SERVICE STATIONS.
* * * *
(b) Definitions. Whenever used in this Section, unless a different meaning clearly

appears from the context:

(1) "Automotive Service Station" or "service station" shall mean a retail automotive service use *which provides motor fuels and lubricating fluids directly into motor vehicles* and performs minor auto repairs and services which remain incidental to the principal sale of motor fuel, as defined in Sections 102 790.17 and 890.18 of this Code.

* * * *

(c) Limitation on Conversions.

- (1) No owner of a property used as an Automotive Service Station shall change the use of the property to a different type of use without first applying for and receiving either a eConditional #Use authorization from the Planning Commission or a conversion determination from the Zoning Administrator. Such authorizations shall be in addition to any other permit or authorization required for a proposed service station conversion under any applicable City, State, or Federal law or regulation. Automotive Service Stations that front on Primary Transit Streets or Citywide Pedestrian Network Streets, as designated in the General Plan, shall be exempt from the conversion limitations of this Section. The procedures for service station conversion applications shall be as described in Sections 306 and 306.1 of this Code for conditional use and variance actions.
- (2) Either the Planning Commission or the Zoning Administrator shall determine at a public hearing whether an applicant is entitled to convert the service station, depending on the grounds on which the permit is sought. The Planning Commission shall make $e\underline{C}$ onditional $\underline{u}\underline{U}$ se authorization determinations based on the criteria set forth in Subsection (d). The Zoning Administrator shall make service station conversion determinations under the grounds set forth in Subsection (e). An applicant may, but need not, apply to the Planning Commission for a $e\underline{C}$ onditional $\underline{u}\underline{U}$ se authorization pursuant to Subsection (d) and apply to the Zoning Administrator for a conversion authorization pursuant to Subsection (e), provided that if either one approves the application at the first hearing held on it, no hearing shall be necessary before the other. The procedures for service station conversion hearings shall be

1	as described in Sections 306 through 306.5 and 306.8 of this Code for conditional use action
2	(Planning Commission hearings) and variance action.
3	(d) Criteria for Planning Commission Conditional Use Authorization. In acting on
4	any application for $e\underline{C}$ onditional $\underline{u}\underline{U}$ se authorization for conversion, the Commission shall
5	consider the following criteria in lieu of the criteria set forth in Section 303(c) of this Code.
6	* * * *
7	(3) In making determinations under Subsection (1)(B), the Planning Commission
8	shall consider the following factors:
9	(A) If the proposed use is a $+R$ esidential use, the total number of units to
10	be provided and the number of those units that are affordable units;
11	(B) If the proposed new use is a eC ommercial use, the types of goods
12	and services to be offered and the availability of comparable products and services in the
13	vicinity;
14	(C) The importance of the street on which the service station fronts to
15	walking, cycling, and public transit, and the impact of automobile access and egress to the
16	service station and of the proposed new uses and structures on the safety and comfort of
17	pedestrians, cyclists, and transit riders;
18	(D) The relative environmental dangers posed by the current and
19	proposed uses including, but not limited to, the quality and character of waste generated,
20	noxious or offensive emissions, fire and explosion hazards and noise, and whether the service
21	station conversion would facilitate the cleanup of existing contamination at the property;
22	(E) The relative employment opportunities offered by the service station
23	and the proposed new use;
24	(F) The relative amount of taxes or other revenues to be received by the
25	City or other governmental bodies from service station use and the proposed new use;

1	(G) The compatibility of the existing service station and of the proposed
2	new use or structure with the General Plan and area plan urban design policies and the street
3	frontage standards of this Code; and
4	(H) Whether the service station use and the proposed use are permitted
5	principal uses, conditional uses, or nonconforming uses.
6	(e) Criteria for Zoning Administrator Conversion Determination. The Zoning
7	Administrator shall approve the application and authorize the service station conversion if the
8	Zoning Administrator determines from the facts presented that the owner of the subject
9	property is not earning a $f\underline{F}$ air $f\underline{R}$ eturn on $f\underline{I}$ investment, $f\underline{I}$ is $f\underline{I}$ in $f\underline{I}$ investment, $f\underline{I}$ is $f\underline{I}$ investment, $f\underline{I}$ is $f\underline{I}$ investment, $f\underline{I}$
10	shall bear the burden of proving that the owner is not earning a $f\underline{F}$ air $f\underline{R}$ eturn on $f\underline{I}$ investment.
11	(1) Application. A property owner's application under this Section shall be
12	signed by the owner or an authorized representative of the owner and, under penalty of
13	perjury, declared to contain true and correct information. The application shall be
14	accompanied by:
15	(A) An independent appraisal of the property stating its value;
16	(B) A written statement from an independent Certified Public Accountant
17	summarizing the applicant's financial records, including the property appraisal and stating the
18	return on investment calculated pursuant to this Section 102;
19	(C) A certified statement from the Certified Public Accountant identifying
20	the owner of the property and the owner of the service station business; and
21	(D) Such other financial information as the Zoning Administrator may
22	reasonably determine is necessary to make the determination provided for in this Section.
23	(2) Rebuttable Presumption. There shall be a rebuttable presumption that the
24	property owner is earning a $f\underline{F}$ air $f\underline{R}$ eturn on $f\underline{I}$ investment if the property owner has earned at
25	least a 9 nine percent return on the property owner's total investment in the property for the

24-month period immediately preceding the filing of the application, or in the case of a service

station business that ceased operations after October 12, 1989, for the 24-month period immediately preceding the date the service station ceased operations. The property owner may rebut this presumption by offering evidence demonstrating that because of special facts regarding his or her property the property owner is not earning a $f\underline{F}$ air $f\underline{R}$ eturn on $f\underline{R}$ neutron or that because of special demonstrated circumstances the applicant would not earn a fair return on investment from service station use during that 12-month period after the filing of the service station conversion application.

* * * *

SEC. 202.6 233 LIVE/WORK UNITS.

No City official, department, board or commission shall issue or approve a building permit or other land use entitlement authorizing a new Live/Work Unit, as defined in Section 102.13 of this Code, except as authorized as an accessory use under Section 204.4. Lawfully approved Live/Work Units are subject to the nonconforming use provisions of Section 181 of this Code.

SEC. <u>202.7.</u> <u>230</u> DEMOLITION OF INDUSTRIAL BUILDINGS IN PDR DISTRICTS, REPLACEMENT REQUIREMENTS.

- (a) In order to preserve the existing stock of buildings suitable for industrial activities and to create new viable space for *iI*ndustrial *Uses operations*, as defined in Section 102, in PDR Districts, an industrial building that is not unsound and is proposed for demolition must be replaced by a new building that complies with the criteria set forth below:
- (1) If the building proposed for demolition represents greater than 0.4 FAR, then the replacement building shall include at least one square foot of $i\underline{I}$ ndustrial $u\underline{U}$ se for each square foot of $i\underline{I}$ ndustrial $u\underline{U}$ se in the building proposed for demolition.
- (2) If the building proposed for demolition represents 0.4 FAR or less, then the replacement building shall include at least two square feet of $i\underline{I}$ ndustrial $u\underline{U}$ se for each square foot of $i\underline{I}$ ndustrial $u\underline{U}$ se in the building proposed for demolition.

(b) Definitions.	For	the	purpose	of	this	$\underline{s}\underline{S}$ ubsection,	the	following	definitions	shal
apply:										

- (1) Unsound shall refer to buildings in which rehabilitation would cost fifty 50 percent (50%) or more to construct a comparable building.
- (2) For purposes of this section, industrial use shall refer to any legally authorized use of a building or portion of a building that is included in Planning Code Sections 220, 222, 223, 224, 225, 226, 227(a), 227(b), 227(c), 227(t), and 227(u).
- (3) An industrial building shall mean any building containing any $i\underline{I}$ ndustrial $u\underline{U}$ se. SEC. 204. ACCESSORY USES, GENERAL.

Subject to the limitations set forth in this Code, and especially as specified in Sections 204.1 through 204.5, a related minor use which that is either (a) necessary to the operation or enjoyment of a lawful principal use or conditional use, or (b) appropriate, incidental, and subordinate to any such use;; and (c) in the case of Internet Services Exchange as defined in Section $102, \frac{209.6(c)}{c}$ which use does not exceed 25,000 gross square feet of floor area or use more than two megawatts of back-up power generators, shall be permitted as an accessory use when located on the same lot; provided, however, that in the Outer Clement Neighborhood Commercial District the storage of materials for a commercial use shall be permitted as an accessory use if the storage occurred prior to 1985, if it is within 200 feet of the use to which it is accessory, if it is accessible to the principal permitted use without the use of a public sidewalk or other public right-of-way, and if the provision of storage would not conflict with the provisions of Section 145.1 relating to street frontage in N-C Districts. In PDR Districts, accessory uses to non-Oeffice uses (as defined in Section 102-890.70) may occupy space whichthat is non-contiguous or on a different story as the principal use so long as the accessory use is located in the same building as the principal use and complies with all other restrictions applicable to such accessory uses.

SEC. 204.1. ACCESSORY USES FOR DWELLINGS IN R OR NC ALL DISTRICTS.

1

2

3

4

5

6

7

8

9

10

11

12

13

14

15

16

17

18

19

20

21

22

23

24

1	(ij) A Medical Cannabis Dispensary as defined in Section 102 209.3(k) and 217(k) of this
2	Code.
3	Provided, however, that Subsection (hi) of this Section shall not exclude the
4	maintenance within a $d\underline{D}$ welling $u\underline{U}$ nit of the office of a professional person who resides
5	therein, if accessible only from within the dwelling unit; and provided, further, that Subsection
6	(gh) shall not exclude the display of signs permitted by Article 6 of this Code.
7	SEC. 204.2. ACCESSORY USES FOR USES OTHER THAN DWELLINGS IN
8	RESIDENTIAL DISTRICTS.
9	No use shall be permitted as an accessory use to a use other than a dwelling in any
10	Residential District that which involves or requires any of the following:
11	(a) The use of more than one-fourth of the total floor area occupied by such use and
12	the principal or conditional use to which it is accessory, except in the case of accessory off-
13	street parking and loading;
14	(b) The use of show windows or window displays or advertising to attract customers or
15	clients, except for an identifying sign and regulated in Article 6 of this Code; or
16	(c) The conduct of any activity of a profit-making or commercial nature, except as an
17	integral part of the permitted principal or conditional use where such activity is expressly
18	permitted by the Zoning Control Table for the district Sections 209.1 through 209.9 of this Code; or
19	(d) A Medical Cannabis Dispensary as defined in Section <u>102</u> 209.3(k) and 217(k) of this
20	Code.
21	SEC. 204.3. ACCESSORY USES $\underline{FOR\ USES\ OTHER\ THAN\ DWELLINGS}$ IN C, RC, M, AND
22	PDR DISTRICTS.
23	* * * *
24	(b) PDR and M Districts. No use shall be permitted as an accessory use to a lawful
25	principal or conditional use in any PDR or M District that which involves or requires the use of

more than one-third (1/3) of the total floor area occupied by such use and the principal or

conditional use to which it is accessory, except in the case of accessory retail, off-street

parking, and loading. Multiple PDR uses within a single building or development may combine

their accessory retail allotment into one or more shared retail spaces, provided that the total

allotment of accessory retail space per use does not exceed what otherwise would be

permitted by this Section.

SEC. 205.2. TEMPORARY USES: ONE- OR TWO-YEAR LIMIT.

A temporary use may be authorized for a period not to exceed two years for any of the following uses:

- (a) Temporary structures and uses incidental to the construction of a group of buildings on the same or adjacent premises;
- (b) Rental or sales office incidental to a new residential development, not including the conduct of a general real estate business; provided, that it be located within the development, and in a temporary structure or part of a dwelling. A temporary use may be authorized for a period not to exceed one year (including any extensions) for the following year.
- (c) In any M-1 or M-2 District, an \underline{aA} utomobile \underline{wW} recking \underline{use} operation covered by \underline{as} $\underline{defined\ in}$ Section $\underline{102}\ 225(p)$ of this Code, provided, if the operation would be a conditional use in the district in question, that the Zoning Administrator determines the operation will meet within 90 days of commencing operation all conditions applicable to such use in that district.

SEC. 205.4. TEMPORARY USES: INTERMITTENT ACTIVITIES.

An intermittent activity is an outdoor use which, while occasional, occurs with some routine or regularity. Intermittent activities include, but are not limited to, the following uses: mobile food facilities, farmers markets, and open-air craft markets. Such uses typically require additional authorization(s) from other City Departments. An intermittent activity may be authorized as a temporary use for a period not to exceed one year.

(a) In all Districts other than RH, RM, RED, and RTO Districts an intermittent activity is permissible if it satisfies all of the following conditions:

1	(1) It shall not be located within a $\underline{B}b$ uilding as defined in Section $\underline{102}$ $\underline{102.3}$ of this
2	Code.
3	(2) It shall not be located on the property for more than either: (i) six (6) calendar
4	days for longer than 12 hours per day in any seven 7-day period; or (ii) three (3) calendar days
5	for longer than 24 hours per day in any $seven$ 7-day period. At the time of application, the
6	applicant shall designate in writing which of the foregoing options shall apply to the activity.
7	No changes shall be made during the authorization period without first filing a new application.
8	(A) The time periods referenced in Subsection (a)(2) each constitute
9	complete calendar days and apply without regard to whether the activity is open to the public
10	or whether the activity is located on the subject property for consecutive days.
11	(B) Days of unused authorization cannot be stored or credited, and any
12	portion of a day that the intermittent activity is located at the subject property shall count
13	toward the 12-hour or the 24-hour limit of Subsection (a)(2).
14	(C) This Subsection (a)(2) shall not apply to any $m\underline{M}$ obile $f\underline{F}$ ood $f\underline{F}$ acility
15	located within a Public (P) District that together with any directly adjoining P District(s)
16	contains more than one (1) acre.
17	(3) It shall be open for business only during the hours of operation permitted as a
18	principal use for the District in which it is located, if any such hourly limits exist.
19	(4) If located in a District that is subject to any of the neighborhood notification
20	requirements as set forth in Section 312 of this Code, notification pursuant to Section 312 shall
21	be required as follows:
22	(A) Notification shall be required if the vending space, as defined below,
23	would exceed 300 square feet.
24	(B) Notification shall be required if any portion of the vending space would
25	be located within 50 feet of an RH, RM, RED, or RTO District. Distances to RH, RM, RED,

and RTO Districts shall be measured from the extreme perimeter of any vending space to the nearest property line of any parcel which is partially or wholly so zoned.

(C) For purposes of this Section, "Vending Space" shall be defined as the entire area within a single rectangular perimeter formed by extending lines around the extreme limits of all carts, vehicles, tables, chairs, or other equipment associated with all intermittent activities located on the parcel.

(D) Notwithstanding Subsections (4)(A) and (B) above, and in order to eliminate redundant notification, notification shall not be required for the resumption of an intermittent activity or the extension of time for an intermittent activity when all of the following criteria are met: (i) an intermittent activity is currently authorized on the property or has been authorized on the property within the 12 months immediately preceding the filing of an application for resumption or extension; (ii) the existing or recent intermittent activity lawfully exceeds or exceeded the thresholds of Subsections (4)(A) and/or (B), above, and was the subject of neighborhood notice under Section 312 at the time of its establishment; and (iii) the intermittent activity would not further exceed the thresholds of Subsections (4)(A) and/or (B), above.

(b) An intermittent activity is allowed in a RH, RM, RED, and RTO District only if it: (1) satisfies all the conditions set forth in Subsection (a): and (2) is located on a parcel that contains or is part of a <u>Hospital medical institution</u>, as defined in Section <u>102–209.3(a)</u>, or a <u>pPost-sSecondary eEducational iInstitution</u>, as defined in Section <u>102–209.3(i)</u>. An intermittent activity authorized under this Subsection shall not operate between the hours of 10:00 p.m. to 7:00 a.m.

<u>SEC 206.</u> (RESERVED).

SEC. 207. DENSITY OF DWELLING UNITS IN R DISTRICTS.

The density of dwelling units permitted in the various *R*-Districts shall be as set forth in *the Zoning Control Table for the district in which the lot is located Sections 207.1, 207.2, 207.5 and 209.1 of this Code*. The term "*dD*welling *#U*nit" is defined in Section 102-102.7 of this Code.

SEC. 207.1. RULES FOR CALCULATION OF DWELLING UNIT DENSITIES.

In districts that establish a maximum dwelling unit density, the following rules shall apply in the calculation of dwelling unit densities under this Code:

- (a) The entire amount of lot area per $d\underline{D}$ welling $d\underline{D}$ well $d\underline{D}$ w
- (b) Where permitted by this Code, two or more of the dwelling and other housing uses specified in the Code may be located on a single lot, either in one structure or in separate structures, provided that the specified density limits are not exceeded by the total of such combined uses. Where $d\underline{D}$ welling $d\underline{D}$ welling $d\underline{D}$ inits and $d\underline{D}$ roup $d\underline{D}$ are combined, the maximum permitted density for $d\underline{D}$ welling $d\underline{D}$ well $d\underline{D$
- (c) Where any portion of a lot is narrower than five feet, such a portion shall not be counted as part of the lot area for purposes of calculating the permitted dwelling density.
- (d) No private right-of-way used as the principal vehicular access to two or more lots shall be counted as part of the lot area of any such lot for purposes of calculating the permitted dwelling unit density.
- (e) Where a lot is divided by a use district boundary line, the dwelling unit density limit for each district shall be applied to the portion of the lot in that district, and none of the $d\underline{D}$ welling $\underline{u}\underline{U}$ nits attributable to the district permitting the greater density shall be located in the district permitting the lesser density.

(f) For projects that are not located in any RH-1 or RH-2 zoning district, or are not seeking and receiving a density bonus under the provisions of California Government Code Section 65915, where 20 percent or more of the dDwelling #Units on-site are "Affordable" Units," the on-site Affordable Units shall not count towards the calculation of dwelling unit density. This Planning Code Section does not provide exceptions to any other Planning Code requirements such as height or bulk. For purposes of Section 207.1, "Affordable Units" shall be defined as meeting (1) the criteria of Section 406(b); (2) the requirements of Section 415 et seq. for on-site units; or (3) restricted units in a project using California Debt Limit Allocation Committee (CDLAC) tax-exempt bond financing and 4 percent tax credits under the Tax Credit Allocation Committee (TCAC). If a project sponsor proposes to provide "Affordable Units" that are not restricted by any other program, in order to receive the benefit of the additional density permitted under this Subsection (f) or Subsection (g), the project sponsor shall elect and the Planning Department and MOHCD shall be authorized to enforce, restricting the units as affordable under Planning Code Section 415.6 up to a maximum of 20 percent of the units in the principal project. The project sponsor shall make such election through the procedures described in Section 415.5(g) including submitting an Affidavit of Compliance indicating the project sponsor's election to pursue the benefits of Subsection (f) or (g) and committing to 20% on-site units restricted under Section 415.6 prior to approval by the Planning Commission or Planning Department staff. If a project sponsor obtains the exemption from the density calculation for Affordable Units provided in this subsection, the exemption shall be recorded against the property. Any later request to decrease the number of Affordable Units shall require the project to go back to the Planning Commission or Planning Department, whichever entity approved the project as a whole.

(g) In RTO Districts, on-site dD welling dD welling

1

2

3

4

5

6

7

8

9

10

11

12

13

14

15

16

17

18

19

20

21

22

23

24

(h) Double Density for Senior Housing in RH, RM, and RC Districts.	Senior	Housing,	as
defined in and meeting all the criteria and conditions defined in Section 102 of the	is Code,	is permitt	ed
up to twice the dwelling unit density otherwise permitted for the District.		_	

Projects in RC Districts or within one-quarter of a mile from an RC or NC-2 (Small-Scale Neighborhood Commercial District) zoned area or higher, including named Neighborhood Commercial Districts, and located in an area with adequate access to services including but not limited to transit, shopping, and medical facilities, shall be principally permitted. Projects in RH and RM Districts located more than one-quarter of a mile from an RC or NCD-2 (Small-Scale Neighborhood Commercial District) zoned area or higher, including named Neighborhood Commercial Districts, shall require Conditional Use authorization.

SEC. 207.2. SECOND UNITS.

(a) Second units, as defined and referred to in Government Code Section 65852.2, are precluded in RH-1(D) and RH-1 zoned areas, except <u>for</u> <u>where second units are currently</u> <u>permitted under Section 209.1(m) or (n) for</u> units designed for and occupied by senior citizens <u>("Senior Housing" as defined by Section 102)</u> and except as may hereafter be permitted by later amendments to this Code governing second units.

* * * *

(15) There are no large districts suitable for the provision of second units, but instead there are small subareas which must be reviewed on a case-by-case basis with community participation in the review process. A case-by-case review is needed in order to determine those areas of the City where the traffic congestion problems described above would be least likely to occur and where second units may therefore be permitted without adverse impact to the public. Furthermore:

(A) The Planning Code presently permits a secondary unit in all single-family homes in RH-1(S) (House, One-Family with Minor Second Unit), RH-2 (House, Two-Family) and RH-3 (House, Three-Family) Districts no matter what the lot size. Second units in Supervisor Wiener

1	single-family homes are permitted in all other multifamily residential districts (all RM and RC
2	Districts), depending on the size of the lot.

- (B) The Planning Code Section 209.1(c) permits the mapping of the RH-1(S) (House, One-Family with Minor Second Unit) District. These RH-1(S) Zoning Districts provide for a two-family dwelling with the second dwelling limited to 600 square feet of net floor area. The second unit remains subordinate to the owner's unit and the structures retain the appearance of single-family dwellings. The RH-1(S) Zoning District has been mapped in four areas of the City. Additional mapping of the RH-1(S) Zoning District may be used to legalize existing secondary units in single-family homes and to increase the number of secondary units.
- (C) Dwellings specifically designed for and occupied by senior citizens ("Senior Housing") are presently permitted at a density ratio or number of dDwelling #Units not exceeding twice the number of dDwelling dUnits otherwise permitted as a principal use in the district by the $\frac{City}{N}$ Planning Code $\frac{Section 209.1(m) and (n)}{N}$.

* * * * 15

3

4

5

6

7

8

9

10

11

12

13

14

16

17

19

20

21

22

23

24

25

SEC. 207.6. REQUIRED MINIMUM DWELLING UNIT MIX IN RTO, RCD, NCT, DTR, AND EASTERN NEIGHBORHOODS MIXED USE DISTRICTS.

18

(b) Applicability.

- (1) This Section shall apply in the RTO, RCD, NCT, DTR, and Eastern Neighborhoods Mixed Use Districts.
- (2) This Section shall apply to all applications for building permits and/or Planning Commission entitlements *that which* propose the creation of five or more *dD*welling μU nits.
 - (3) This Section does not apply to buildings for which 100 percent of the residential uses are: $gGroup \ hHousing$, $dDwelling \ hU$ nits that which are provided at below Supervisor Wiener

- 1 market rates pursuant to Section 406(b)(1) of this Code, Single Room Occupancy (SRO) Units,
- 2 Student Housing (as defined in Sec. 102.36), (all as defined in Section 102 of this Code) or housing
- 3 specifically and permanently designated for seniors or persons with physical disabilities.

4 ****

SEC. 208. DENSITY LIMITATIONS FOR GROUP HOUSING.

Except for single room occupancy units in the South of Market Mixed Use Districts, the density limitations for gGroup hHousing, as described in Sections $\underline{102}$ $\underline{209.2(a)}$, $\underline{(b)}$, \underline{and} $\underline{(c)}$, 790.88(b) and 890.88(b) of this Code, shall be as follows:

(a) The maximum number of <u>bB</u>edrooms on each <u>lL</u>ot shall be as specified in the <u>Zoning Control Table following</u> table for the <u>dD</u>istrict in which the <u>lL</u>ot is located, except that in RTO, RTO-M, RCD, UMU, MUG, WMUG, MUR, MUO, WMUO, RED, RED-MX, SPD, DTR, and all NCT <u>dD</u>istricts the density of <u>gG</u>roup <u>hH</u>ousing shall not be limited by lot area, and except that for <u>lL</u>ots in NC Districts, the group housing density shall not exceed the number of <u>bB</u>edrooms permitted in the nearest Residential District provided that the maximum density not be less than the amount permitted by the ratio specified for the NC District in which the lot is located.

Table 208 MAXIMUM DENSITY FOR GROUP HOUSING

District	Minimum Number of Square Feet of Lot Area for Each Bedroom
RH-2	415
RH-3, RM-1, RC-1	275
RM-2, RC-2	210
RM-3, RC-3	140
RM-4, RC-4	70

-	-
NC-1	275
NC-2	-
NC-S	
	-
Inner Sunset	-
Sacramento Street	-
West Portal Avenue	
	_
-	-
NC 3	210
NC S	-
Castro Street	-
Inner Clement Street	
	-
Outer Clement Street	-
Upper Fillmore Street	-
Haight Street	
	-
Union Street	-
24th Street Noe Valley	-
-	1.10
	140
Upper Market Street	-
	NC-2 NC-S Inner Sunset Sacramento Street West Portal Avenue - NC-3 NC-S Castro Street Inner Clement Street Outer Clement Street Upper Fillmore Street Haight Street

North Beach	-
Polk Street	-
-	-
Chinatown Community Business	70
Chinatown Residential	-
Neighborhood Commercial	-
Chinatown Visitor Retail	-
-	-
RSD, SLR, SLI and SSO	70

- (b) For purposes of calculating the maximum density for $g\underline{G}$ roup $h\underline{H}$ ousing as set forth herein in this Section 208, the number of $b\underline{B}$ edrooms on a $l\underline{L}$ ot shall in no case be considered to be less than one $b\underline{B}$ edroom for each two beds. Where the actual number of beds exceeds an average of two beds for each $b\underline{B}$ edroom, each two beds shall be considered equivalent to one $b\underline{B}$ edroom.
- (c) The rules for calculation of dwelling unit densities set forth in Section 207.1 shall also apply in calculation of the density limitations for gGroup hHousing, except that in NC Districts, any remaining fraction of one-half 1/2 or more of the maximum amount of lot area per hBedroom shall be adjusted upward to the next higher whole number of hBedrooms.
- (d) The group housing density in all RTO Districts and all NCT Districts, as listed in Section 702.1(b), shall not be limited by lot area, but by the applicable requirements and limitations elsewhere in this Code, including but not limited to height, bulk, setbacks, open space, and exposure, as well as by the Residential Design Guidelines in RTO <u>dD</u>istricts, other

1	applicable design guidelines, applicable elements and area plans of the General Plan, and
2	design review by the Planning Department.
3	SEC. <u>209.</u> 206. DESCRIPTION AND PURPOSE OF RESIDENTIAL <u>AND RESIDENTIAL</u>
4	<u>COMMERCIAL</u> DISTRICTS.
5	The following statements of description and purpose outline the main functions of the
6	Residential and Residential-Commercial (Residential) Districts in the zoning plan for Sar
7	Francisco, supplementing the statements of purpose contained in Section 101 of this Code.
8	$\underline{(a)}$ Purpose. These \underline{dD} istricts are established for purposes of implementing the
9	Residence element and other elements of the General Plan, according to the objectives
10	principles, and policies stated therein. Among these purposes are the following:
11	$\frac{(a)}{a}$ (1) Preservation, improvement, and maintenance of the existing housing
12	stock through protection of neighborhood environments and encouragement of sound
13	ownership practices and rehabilitation efforts;
14	(b) (2) Recognition and protection of the architectural characteristics and
15	densities of existing residential areas;
16	(c) (3) Maximizing of housing choice by assuring the availability of quality owner
17	and rental housing of various kinds, suitable for a whole range of household types, lifestyles
18	and economic levels;
19	$\frac{d}{d}$ Encouragement of residential development that will meet outstanding
20	community needs, provide adequate indoor and outdoor spaces for its occupants, and relate
21	well to the character and scale of existing neighborhoods and structures; and
22	(e) (5) Promotion of balanced and convenient neighborhoods having appropriate
23	public improvements and services, suitable nonresidential activities that are compatible with
24	housing and meet the needs of residents, and other amenities that contribute to the livability

of residential areas.

1	Additional purposes for Eastern Neighborhoods and South of Market Mixed Use Districts are listed in
2	Article 8 of this Code.

(b) Uses and Features Permitted in Residential and Residential-Commercial Districts. The uses and features permitted in Residential and Residential-Commercial Districts are listed in the Zoning Control Tables in Sections 209.1 through 209.4

SEC. 209.1. 206.1 RH (RESIDENTIAL, HOUSE) DISTRICTS.

These <u>dD</u>istricts are intended to recognize, protect, conserve, and enhance areas characterized by dwellings in the form of houses, usually with one, two, or three units with separate entrances, and limited scale in terms of building width and height. Such areas tend to have similarity of building styles and predominantly contain large units suitable for family occupancy, considerable open space, and limited nonresidential uses. The RH Districts are composed of five separate classes of districts, as follows:

RH-1(D) Districts: One-Family (Detached Dwellings). These <u>dDistricts</u> are characterized by lots of greater width and area than in other parts of the City, and by single-family houses with side yards. The structures are relatively large, but rarely exceed 35 feet in height. Ground level open space and landscaping at the front and rear are usually abundant. Much of the development has been in sizable tracts with similarities of building style and narrow streets following the contours of hills. In some cases, private covenants have controlled the nature of development and helped to maintain the street areas.

RH-1 Districts: One-Family. These <u>d</u>-pistricts are occupied almost entirely by single-family houses on lots 25 feet in width, without side yards. Floor sizes and building styles vary, but tend to be uniform within tracts developed in distinct time periods. Though built on separate lots, the structures have the appearance of small-scale row housing, rarely exceeding 35 feet in height. Front setbacks are common, and ground level open space is generous. In most cases, the single-family character of these <u>d</u>Districts has been maintained for a considerable time.

RH-1(S) Districts: One-Family with Minor Second Unit. These <u>dD</u>istricts are similar in character to RH-1 Districts, except that a small second dwelling unit has been installed in many structures, usually by conversion of a ground-story space formerly part of the main unit or devoted to storage. The second unit remains subordinate to the owner's unit and may house one or two persons related to the owner or be rented to others. Despite these conversions, the structures retain the appearance of single-family dwellings.

RH-2 Districts: Two-Family. These $d\underline{D}$ istricts are devoted to one-family and two-family houses, with the latter commonly consisting of two large flats, one occupied by the owner and the other available for rental. Structures are finely scaled and usually do not exceed 25 feet in width or 40 feet in height. Building styles are often more varied than in single-family areas, but certain streets and tracts are quite uniform. Considerable ground-level open space is available, and it frequently is private for each unit. The $d\underline{D}$ istricts may have easy access to shopping facilities and transit lines. In some cases, $g\underline{C}$ roup $h\underline{H}$ ousing and institutions are found in these areas, although nonresidential uses tend to be quite limited.

RH-3 Districts: Three-Family. These <u>dDistricts</u> have many similarities to RH-2 Districts, but structures with three units are common in addition to one-family and two-family houses. The predominant form is large flats rather than apartments, with lots 25 feet wide, a fine or moderate scale, and separate entrances for each unit. Building styles tend to be varied but complementary to one another. Outdoor space is available at ground level, and also on decks and balconies for individual units. Nonresidential uses are more common in these areas than in RH-2 Districts.

ZONING	CONTROL	TARIE	FOR	RH	DISTRICT

<u>Table 209.1</u>

2	ZONING CONTROL TABLE FOR RH DISTRICTS						
3	Zoning Category	<u>§</u> <u>References</u>	<u>RH-1 (D)</u>	<u>RH-1</u>	<u>RH-</u> <u>1(S)</u>	<u>RH-2</u>	<u>RH-3</u>
4	BUILDING STANDA	RDS					
5	Massing and Setbacks	•					
6	Height and Bulk Limits.	§§ 102, 105,	Buildings ma	y not be taller	than 35	Buildings	Varies,
7		106, 250-252, 253, 260,	feet. Per § 26	1 the height ling increased base	nit may be	may not be taller than	<u>but</u> generally
8		261, 270, 271. See also	slope of the le		ea on me	40 feet. Per § 261 the	40 feet
9		Height and Bulk District				height limit may be	
10		<u>Maps</u>				decreased based on the	
11						slope of the	
12	<u>Front Setback</u>	<u>§§ 130, 131,</u> <u>132</u>				t properties or if n front setback i	
13		132		-		required setbac	
14			<u>inan 13 jeei.</u>				
	<u>Rear Yard</u>	<u> §§ 130, 134</u>	25% of lot de than 15 feet	pth, but in no c	<u>case less</u>	45% of lot de average of ac	-
15						neighbors. If no less than 2	
16						feet, whichev greater.	<u>er is</u>
17	Side Yard	<u>§§130, 133</u>	Required for lots 28	Not Required	!	1	
18			<u>feet and</u> wider.				
19			Width of side				
20			<u>setback</u>				
21		0.211	<u>depends on</u> <u>width of lot.</u>		. ~		
22	Residential Design Guidelines	<u>§311</u>		at have been a <u>p</u>		ines. Other desine Planning Con	-
23	Street Frontage and P	ublic Realm					
24	Front Setback	§ 132	Required. At	least 50% of F	Front Setback	k shall be perme	able so as
25	Landscaping and Permeability Requirements		to increase st		ltration and	20% of Front Se	

Streetscape and Pedestrian Improvements (Street Trees)	<u>§138.1</u>	<u>Required</u>					
Street Frontage Requirements	<u>§ 144</u>		§ 144 applies generally. Additional requirements apply to Limited Commercial Uses, as specified in § 186.				
Street Frontage, Parking and Loading access restrictions	<u>§ 155(r)</u>	As specified in § 155(r)					
Parking Lot	<u>§ 156</u>	<u>P</u>	<u>P</u>	<u>P</u>	<u>P</u>	<u>P</u>	
<u>Miscellaneous</u>							
Large project review	<u>§ 253</u>	C required for projects over 40 feet in height.					
Planned Unit Development	<u>§ 304</u>	<u>C</u>	<u>C</u>	<u>C</u>	<u>C</u>	<u>C</u>	
Awning	<u>§ 136</u>	<u>P(1)</u>	<u>P(1)</u>	<u>P(1)</u>	<u>P(1)</u>	<u>P(1)</u>	
Canopy or Marquee	<u>§ 136</u>	<u>NP</u>	<u>NP</u>	<u>NP</u>	<u>NP</u>	<u>NP</u>	
<u>Signs</u>	<u>§ 606</u>	As permitted by Section § 606					

Zoning Category	§ References	<u>RH-1 (D)</u>	<u>RH-1</u>	<u>RH-1(S)</u>	<u>RH-2</u>	<u>RH-3</u>		
RESIDENTIAL STANDARDS AND USES Development Standards								
Development Standard	<u> </u>	I	T	I		I		
Usable Open Space [Per Dwelling Unit]	<u>\$\$ 135, 136</u>	At least 300 square feet if private, and 400 square feet if common.	At least 300 square feet if private, and 400 square feet if common.	At least 300 square feet for the first unit and 100 for the minor second unit if private, and 400 square feet for the first unit and 133 square feet for the second unit if common.	At least 125 square feet if private, and 166 square feet if common.	At least 100 square feet if private, and 133 square feet if common.		
Parking Requirements	<u>§§ 151, 161</u>	Generally, a minimum of one space for every dwelling unit required. Certain exceptions permitted per §161.						
Residential Conversion, Demolition, or Merger	<u>§ 317</u>	Loss of 1-2 u	nits Mandatory	DR/Loss of 3	or more units	<u>C</u>		

2 3 4 5 6 7 8 9 10 11
4 5 6 7 8 9 10
5 6 7 8 9 10
6 7 8 9 10 11
7 8 9 10 11
8 9 10 11
9 10 11
10 11
11
12
13
14
15
16
17
18
19
20
21
22
23
24

~:								
<u>Use Characteristics</u>								
Single Room Occupancy	<u>§ 102</u>	<u>P</u>	<u>P</u>	<u>P</u>	<u>P</u>	<u>P</u>		
Student Housing	<u>§ 102</u>	<u>P</u>	<u>P</u>	<u>P</u>	<u>P</u>	<u>P</u>		
Residential Uses								
Residential Density, Dwelling Units	<u>\$ 207</u>	One unit per lot.	P up to one unit per lot. C up to one unit per 3,000 square feet of lot area, with no more than three units per lot.	P up to two units per lot, if the second unit is 600 sq. ft. or less. C up to one unit per 3,000 square feet of lot area, with no more than three units per lot.	P up to two units per lot. C up to one unit per 1,500 square feet of lot area.	P up to three units per lot. C up to one unit per 1,000 square feet of lot area.		
<u>Senior Housing</u>	<u>§§ 102.</u> <u>202.2(f)</u>	P up to twice the number of dwelling units otherwise permitted as a principal use in the district and meeting all the requirements of § 202.2(f)(1). C up to twice the number of dwelling units otherwise permitted as a principal use in the district and meeting all requirements of Section § 202.2(f)(1) except for §202.2(f)(1)(D)(iv), related to location.						
Residential Density, Group Housing	<u>\$ 208</u>	<u>NP</u>	<u>NP</u>	<u>NP</u>	C, up to one bedroom for every 415 square feet of lot area.	C, up to one bedroom for every 275 square feet of lot area.		
<u>Homeless Shelter</u>	§§102, 208	<u>NP</u>	<u>NP</u>	<u>NP</u>	<u>C</u>	<u>C</u>		

Zoning Category	§Reference	RH-1 (D)	<u>RH-1</u>	RH-1(S)	<u>RH-2</u>	<u>RH-3</u>	
	<u>s</u>						
NON-RESIDENTIAL	<u>STANDARD</u>	<u>S AND USE</u>	<u>ES</u>				
Development Standards							
Floor Area Ratio	<u>§§ 102 123,</u> <u>124</u>	1.8 to 1	1.8 to 1	<u>1.8 to 1</u>	1.8 to 1	1.8 to 1	

Off-Street Parking,	<u>§§ 150, 151,</u> <u>161</u>	_	Required. Number of spaces determined by use per § 151. Certain exceptions permitted per § 161.					
<u>Limited Commercial Uses</u>	<u>§§ 186, 186.3</u>	Continuing nonconforming uses are permitted, subject to the requirements of § 186. Limited Commercial Uses may be conditionally permitted in historic buildings subject to § 186.3						
Agricultural Use Cate	gory							
Agricultural Uses*	<u>§§ 102,</u> 202.2(c)	<u>C</u>	<u>C</u>	<u>C</u>	<u>C</u>	<u>C</u>		
<u>Agriculture,</u> <u>Neighborhood</u>	<u>§§ 102,</u> <u>202.2(c)</u>	<u>P</u>	<u>P</u>	<u>P</u>	<u>P</u>	<u>P</u>		
Automotive Use Categ	<u>ory</u>							
<u>Automotive Uses*</u>	<u>§ 102</u>	<u>NP</u>	<u>NP</u>	<u>NP</u>	<u>NP</u>	<u>NP</u>		
Parking Garage, Private	<u>§ 102</u>	<u>C</u>	<u>C</u>	<u>C</u>	<u>C</u>	<u>C</u>		
Entertainment, Arts a	nd Recreation	Use Cate	gory					
Entertainment, Arts and Recreation Uses*	<u>§ 102</u>	<u>NP</u>	<u>NP</u>	<u>NP</u>	<u>NP</u>	<u>NP</u>		
Open Recreation Area	<u>§ 102</u>	<u>C</u>	<u>C</u>	<u>C</u>	<u>C</u>	<u>C</u>		
Passive Outdoor	<u>§ 102</u>	<u>P</u>	<u>P</u>	<u>P</u>	<u>P</u>	<u>P</u>		
<u>Recreation</u>								
Industrial Use Catego		1						
<u>Industrial Uses *</u>	<u>§102</u>	<u>NP</u>	<u>NP</u>	<u>NP</u>	<u>NP</u>	<u>NP</u>		
Institutional Use Cate								
<u>Institutional Uses*</u>	<u>§ 102</u>	<u>NP</u>	<u>NP</u>	<u>NP</u>	<u>NP</u>	<u>NP</u>		
<u>Child Care Facility</u>	<u>§ 102</u>	<u>P(2)</u>	<u>P(2)</u>	<u>P(2)</u>	<u>P(2)</u>	<u>P(2)</u>		
Community Facility	<u>§ 102</u>	<u>C</u>	<u>C</u>	<u>C</u>	<u>C</u>	<u>C</u>		
<u>Hospital</u>	<u>§ 102</u>	<u>C</u>	<u>C</u>	<u>C</u>	<u>C</u>	<u>C</u>		
<u>Post-Secondary Ed.</u> <u>Institution</u>	<u>§ 102</u>	<u>C</u>	<u>C</u>	<u>C</u>	<u>C</u>	<u>C</u>		
<u>Public Facilities</u>	<u>§ 102</u>	<u>P</u>	<u>P</u>	<u>P</u>	<u>P</u>	<u>P</u>		
Religious Institution	<u>§ 102</u>	<u>C</u>	<u>C</u>	<u>C</u>	<u>C</u>	<u>C</u>		
Residential Care Facility	<u>§ 102</u>	<u>P(3)</u>	<u>P(3)</u>	<u>P(3)</u>	<u>P(3)</u>	<u>P(3)</u>		
<u>School</u>	<u>§ 102</u>	<u>C</u>	<u>C</u>	<u>C</u>	<u>C</u>	<u>C</u>		
Sales and Service Cate	egory							
Retail Sales and Service Uses*	<u>§ 102</u>	<u>NP</u>	<u>NP</u>	<u>NP</u>	<u>NP</u>	<u>NP</u>		
<u>Hotel</u>	<u>§ 102</u>	<u>NP</u>	<u>NP</u>	<u>NP</u>	<u>C(4)</u>	<u>C(4)</u>		
Mobile Food Facility	<u>§ 102</u>	<u>P(5)</u>	<u>P(5)</u>	<u>P(5)</u>	<u>P(5)</u>	<u>P(5)</u>		
<u>Mortuary</u>	<u>§ 102</u>	<u>C(6)</u>	<u>C(6)</u>	<u>C(6)</u>	<u>C(6)</u>	<u>C(6)</u>		
Non-Retail Sales and Service*	<u>§ 102</u>	<u>NP</u>	<u>NP</u>	<u>NP</u>	<u>NP</u>	<u>NP</u>		

	1	
	2	
	3	
	4	
	5	
	6	
	7	
	8	
	9	
1	0	
1	1	
1	2	
1	3	
1	4	
1	5	
	6	
1	7	
1	8	
1	9	
2	0	
2	1	
2	2	
2	3	
_		

25

Utility and	<u>§ 102</u>	<u>NP</u>	<u>NP</u>	<u>NP</u>	<u>NP</u>	<u>NP</u>
<u>Infrastructure*</u>						
Internet Service	<u>§ 102</u>	<u>C</u>	<u>C</u>	<u>C</u>	<u>C</u>	<u>C</u>
<u>Exchange</u>						
<u>Utility Installation</u>	<u>§ 102</u>	<u>C</u>	<u>C</u>	<u>C</u>	<u>C</u>	<u>C</u>
<u>Wireless</u>	<u>§ 102</u>	<u>C</u>	<u>C</u>	<u>C</u>	<u>C</u>	<u>C</u>
Telecommunication						
Services Facility						

^{*} Not listed below

SEC. 209.2. 206.2. RM (RESIDENTIAL, MIXED) DISTRICTS.

These $d\underline{D}$ istricts are intended to recognize, protect, conserve, and enhance areas characterized by a mixture of houses and apartment buildings, covering a range of densities and building forms according to the individual district designations. Despite the range of densities and building sizes, most structures are of a scale that respects the traditional lot patterns, open spaces, and articulation of façades typical of San Francisco neighborhoods. These $d\underline{D}$ istricts provide unit sizes and types suitable for a variety of households, and contain supporting nonresidential uses. The RM Districts are composed of four separate classes of districts, as follows:

RM-1 Districts: Low Density. These <u>dDistricts</u> contain a mixture of the dwelling types found in RH Districts, but in addition have a significant number of apartment buildings that broaden the range of unit sizes and the variety of structures. A pattern of 25-foot to 35-foot building widths is retained, however, and structures rarely exceed 40 feet in height. The overall density of units remains low; buildings are moderately scaled and segmented, and units or groups of units have separate entrances. Outdoor space tends to be available at ground and upper levels regardless of the age and form of structures. Shopping facilities and

⁽¹⁾ P for Limited Commercial Uses per § 136.1(a) only; otherwise NP.

⁽²⁾ C required for 15 or more children.

⁽³⁾ C required for 7 or more persons.

⁽⁴⁾ C for 5 or fewer guest rooms or suites of rooms; NP for 6 or more guest rooms.

⁽⁵⁾ Use must be located on a parcel that contains a Hospital or a Post-Secondary Educational Institution, additional operating restrictions apply.

⁽⁶⁾ Must be located on a landmark site, and where the site is within a Height and Bulk District of 40 feet or less, and where a columbarium use has lawfully and continuously operated since the time of designation.

transit lines may be found within a short distance of these districts. Nonresidential uses are often present to provide for the needs of residents.

RM-2 Districts: Moderate Density. These <u>#Districts are generally similar to RM-1</u> Districts, but the overall density of units is greater and the mixture of building types and unit sizes is more pronounced. Building widths and scales remain moderate, and considerable outdoor space is still available. The unit density permitted requires careful design of new structures in order to provide adequate amenities for the residents. Where nonresidential uses are present, they tend to offer services for wider areas than in RM-1 Districts.

RM-3 Districts: Medium Density. These #Districts have some smaller structures, but are predominantly devoted to apartment buildings of 6, 8, 10, or more units. Most of these districts are close to downtown and have been developed in this manner for some time. The units vary in size, but tend to be smaller than in RM-1 and RM-2 Districts. Many buildings exceed 40 feet in height, and in some cases additional buildings over that height may be accommodated without disruption of the district character. Although lots and buildings wider than 25 or 35 feet are common, the scale often remains moderate through sensitive façade design and segmentation. Open spaces are smaller, but decks and balconies are used to advantage for many units. Supporting nonresidential uses are often found in these areas.

RM-4 Districts: High Density. These <u>dDistricts</u> are devoted almost exclusively to apartment buildings of high density, usually with smaller units, close to downtown. Buildings over 40 feet in height are very common, and other tall buildings may be accommodated in some instances. Despite the intensity of development, distinct building styles and moderation of façades are still to be sought in new development, as are open areas for the residents. Group housing is especially common in these districts, as well as supporting nonresidential uses.

<u>Table 209.2</u>

2 ZONING CONTROL TABLE FOR RM DISTRICTS

Zoning Category	§ References	<u>RM-1</u>	<u>RM-2</u>	<u>RM-3</u>	<u>RM-4</u>		
BUILDING STANDARI	<u>OS</u>						
Massing and Setbacks							
<u>Height and Bulk Limits</u>	\$\\ \frac{\\$\\$ 102, 105,}{106, 250-252,} \\ \frac{260, 261, 270,}{271}	Varies, See Height and Bulk Map and referenced sections					
<u>Front Setback</u>	§§ 130, 131, 132	Based on average of adjacent properties or if subject property has a Legislated Setback. When front setback is based on adjacent properties, in no case shall the required setback be greater than 15 feet.					
<u>Rear Yard</u>	<u>§§ 130, 134</u>	45% of lot depth or average of adjacent neighbors. If averaged, no less than 25% of lot depth, but in no case less than 15 feet lot depth or 15 feet, whichever is greater.					
<u>Side Yard</u>	<u>§§ 130, 133</u>	Not Required					
<u>Residential Design</u> <u>Guidelines</u>	<u>§311</u>	Subject to the Residential Design Guidelines. Other design guidelines that have been approved by the Planning Commission may also apply.					
Street Frontage and Pub	lic Realm						
Front Setback Landscaping and Permeability Requirements	<u>§ 132</u>	increase storm-	Front Setback s water infiltration ed and devoted to	n and 20% of Fro			
Streetscape and Pedestrian Improvements (Street Trees)	<u>§138.1</u>	<u>Required</u>					
Street Frontage Requirements	<u>§ 144</u>	§ 144 applies generally. Additional requirements apply to Limited Commercial Uses, as specified in § 186.					
Moderation of Building Frontage	<u>§ 144.1</u>	Stepping of the front of the buildings required when lot width is greater than 35 feet.					
Street Frontage, Parking and Loading access restrictions	<u>§ 155(r)</u>	As specified in	<u>§ 155(r)</u>				

Large project review	<u>§ 253</u>	C required for buildings over 50 feet in height					
	0.204				T ~		
<u>Planned Unit Development</u>	<u>§ 304</u>	<u>C</u>	<u>C</u>	<u>C</u>	<u>C</u>		
<u>Awning</u>	<u>§ 136</u>	<u>P(1)</u>	<u>P (1)</u>	<u>P (1)</u>	<u>P (1)</u>		
Canopy or Marquee	<u>§ 136</u>	<u>NP</u>	<u>NP</u>	<u>NP</u>	<u>NP</u>		
<u>Signs</u>	<u>§ 606</u>	As permitted by	Section § 606				

5	
6	Z
7	R
8	
9	$\frac{\underline{U}}{\underline{D}}$
10	
11	
12	
13	<u>P</u>
14	
15	<u>R</u>
16	L
17	<u>S</u>
18	R
19	<u>R</u>
20	
21	<u>S</u>
22	

Zoning Category	§ References	<u>RM-1</u>	<u>RM-2</u>	<u>RM-3</u>	<u>RM-4</u>		
RESIDENTIAL STAND	ARDS AND US	ES					
Development Standards							
Usable Open Space [Per Dwelling Unit]	§§ 135, 136	At least 100 square feet if private, and 133 square feet per dwelling unit if common	At least 80 square feet if private, and 106 square feet per dwelling unit if common	At least 60 square feet if private and 80 square feet per dwelling unit if common	At least 36 square feet if private, and 48 square feet per dwelling unit if common		
Parking Requirements	<u>§§ 151, 161</u>	Generally one space for every dwelling unit minimum. Certain exceptions permitted per §161.					
Residential Conversion, Demolition, or Merger	<u>§ 317</u>	Loss of 1-2 uni	ts mandatory DR	Loss of 3 or mor	<u>re C</u>		
<u>Use Characteristics</u>							
Single Room Occupancy	<u>§ 102</u>	<u>P</u>	<u>P</u>	<u>P</u>	<u>P</u>		
Student Housing	<u>§ 102</u>	<u>P</u>	<u>P</u>	<u>P</u>	<u>P</u>		
Residential Uses							
Residential Density, Dwelling Units	<u>§ 207</u>	Up to one unit per 800 square feet of lot area.	Up to one unit per 600 square feet of lot area.	Up to one unit per 400 square feet of lot area.	Up to one unit per 200 square feet of lot area.		
Senior Housing	§§ 102, 202.2(f)	P up to twice the number of dwelling units otherwise permitted as a principal use in the district and meeting all the requirements of § 202.2(f)(1). C up to twice the number of dwelling units otherwise permitted as a principal use in the district and meeting all requirements of Section § 202.2(f)(1) except for § 202.2(f)(1)(D)(iv), related to location.					

1 2 3	Residential Density, Group Housing	<u>§ 208</u>	P (7), Up to one bedroom for every 275 square feet of lot area.	P(7), Up to one bedroom for every 210 square feet of lot area.	P(7), Up to one bedroom for every 140 square feet of lot area.		
	Homeless Shelter	§§102, 208	<u>P</u>	<u>P</u>	<u>P</u>		
4	-		1	I	1		
5	Zoning Category	§ References	<u>RM-1</u>	<u>RM-2</u>	<u>RM-3</u>		
6	NON-RESIDENTIAL S	TANDARDS AN	D USES				
7	<u>Development Standards</u>						
8	<u>Floor Area Ratio</u>	<u>§§ 102, 123, 124</u>	1.8 to 1	1.8 to 1	3.6 to 1		
9	Off-Street Parking,	<u>§§ 150, 151, 161</u>		nber of spaces de ions permitted pe	termined by use pr § 161.		
11	<u>Limited Corner Commercial</u> <u>Uses</u>	<u>§ 231</u>	<u>NP</u>	<u>NP</u>	<u>P</u>		
12 13	Limited Commercial Uses	<u>§§ 186, 186.3</u>	Continuing nonconforming uses are permitted, so requirements of § 186. Limited Commercial Uses conditionally permitted in historic buildings subj				
13	Agricultural Use Catego	Pu Pu					
14	Agricultural Uses*	§§ 102, 202.2(c)	<u>C</u>	<u>C</u>	<u>C</u>		
4.5	Agriculture, Neighborhood	§§ 102, 202.2(c)	<u>P</u>	<u>P</u>	<u>P</u>		
15	Automotive Use Categor	<u> </u>					
16	Automotive Uses*	<u>§ 102</u>	<u>NP</u>	<u>NP</u>	<u>NP</u>		
	Parking Garage, Private	§ 102	<u>C</u>	<u>C</u>	<u>C</u>		

Development Standards					
	1	l		1	1
Floor Area Ratio	<u>§§ 102, 123, 124</u>	<u>1.8 to 1</u>	<u>1.8 to 1</u>	3.6 to 1	4.8 to 1
Off-Street Parking,	<u>§§ 150, 151, 161</u>	Required. Nun	nber of spaces de	termined by use	per § 151.
		Certain except	ions permitted pe	<u>er § 161.</u>	
Limited Corner Commercial	<u>§ 231</u>	<u>NP</u>	<u>NP</u>	<u>P</u>	<u>P</u>
<u>Uses</u>					
<u>Limited Commercial Uses</u>	<u>§§ 186, 186.3</u>			are permitted, s	
				Commercial Use. ric buildings sub	
		<u>conamonany p</u>	erminea in nisio.	ric buildings subj	jeci io § 180.5.
Agricultural Use Catego	ry				
Agricultural Uses*	§§ 102, 202.2(c)	<u>C</u>	<u>C</u>	<u>C</u>	<u>C</u>
Agriculture, Neighborhood	§§ 102, 202.2(c)	<u>P</u>	<u>P</u>	<u>P</u>	<u>P</u>
Automotive Use Categor	<u>y</u>				
<u>Automotive Uses*</u>	<u>§ 102</u>	<u>NP</u>	<u>NP</u>	<u>NP</u>	<u>NP</u>
Parking Garage, Private	<u>§ 102</u>	<u>C</u>	<u>C</u>	<u>C</u>	<u>C</u>
Entertainment, Arts and	Recreation Use	Category			
	0.102	WD	WD	WD	l v D
Entertainment, Arts and Recreation Uses*	<u>§ 102</u>	<u>NP</u>	<u>NP</u>	<u>NP</u>	<u>NP</u>
Open Recreation Area	§ 102	<u>C</u>	<u>C</u>	<u>C</u>	<u>C</u>
Passive Outdoor Recreation	§ 102	<u>P</u>	<u>P</u>	<u>P</u>	<u>P</u>
Industrial Use Category	3.102		<u> </u>	<u> </u>	
Industrial Uses *	<u>§ 102</u>	<u>NP</u>	<u>NP</u>	<u>NP</u>	<u>NP</u>
Institutional Use Catego	ry				
Institutional Uses*	<u>§ 102</u>	<u>NP</u>	<u>NP</u>	<u>NP</u>	<u>NP</u>
Child Care Facility	<u>§ 102</u>	<u>P(2)</u>	<u>P(2)</u>	<u>P(2)</u>	<u>P(2)</u>
Community Facility	<u>§ 102</u>	<u>C</u>	<u>C</u>	<u>C</u>	<u>C</u>
<u>Hospital</u>	<u>§ 102</u>	<u>C</u>	<u>C</u>	<u>C</u>	<u>C</u>
Post-Secondary Ed.	<u>§ 102</u>	<u>C</u>	<u>C</u>	<u>C</u>	<u>C</u>
<u>Institution</u>					
Public Facilities	<u>§ 102</u>	<u>P</u>	<u>P</u>	<u>P</u>	<u>P</u>
Religious Institution	<u>§ 102</u>	<u>C</u>	<u>C</u>	<u>C</u>	<u>C</u>

18

19

20

21

22

23

24

25

<u>P(7), Up to</u> <u>one bedroom</u>

for every 70 square feet of

<u>lot area.</u>

<u>RM-4</u>

<u>P</u>

Residential Care Facility	<u>§ 102</u>	<u>P(3)</u>	<u>P(3)</u>	<u>P(3)</u>	<u>P(3)</u>
<u>School</u>	<u>§ 102</u>	<u>C</u>	<u>C</u>	<u>C</u>	<u>C</u>
Sales and Service Catego	<u>ory</u>				
Retail Sales and Service	<u>§ 102</u>	<u>NP</u>	<u>NP</u>	<u>NP</u>	<u>NP</u>
<u>Uses*</u>					
<u>Hotel</u>	<u>§ 102</u>	<u>C(4)</u>	<u>C(4)</u>	<u>C(4)</u>	<u>C(4)</u>
Mobile Food Facility	<u>§ 102</u>	<u>P(5)</u>	<u>P(5)</u>	<u>P(5)</u>	<u>P(5)</u>
<u>Mortuary</u>	<u>§ 102</u>	<u>C(6)</u>	<u>C(6)</u>	<u>C(6)</u>	<u>C(6)</u>
Non-Retail Sales and	<u>§ 102</u>	<u>NP</u>	<u>NP</u>	<u>NP</u>	<u>NP</u>
Service*					
Utility and Infrastructure	e Use Category				
Utility and Infrastructure*	<u>§ 102</u>	<u>NP</u>	<u>NP</u>	<u>NP</u>	<u>NP</u>
Internet Service Exchange	<u>§ 102</u>	<u>C</u>	<u>C</u>	<u>C</u>	<u>C</u>
<u>Utility Installation</u>	<u>§ 102</u>	<u>C</u>	<u>C</u>	<u>C</u>	<u>C</u>
Wireless Telecommunication	<u>§ 102</u>	<u>C</u>	<u>C</u>	<u>C</u>	<u>C</u>
Services Facility					

^{*} Not listed below.

- (1) P for Limited Commercial Uses per §136.1(a) only, otherwise NP.
- 11 (2) C required for 15 or more children.
 - (3) C required for 7 or more persons.
 - (4) C for 5 or fewer guest rooms or suites of rooms; NP for 6 or more guest rooms.
- (5) Use must be located on a parcel that contains a Hospital or a Post-Secondary Educational Institution, additional operating restrictions apply.
 - (6) Must be located on a landmark site, and where the site is within a Height and Bulk District of 40 feet or less, and where a columbarium use has lawfully and continuously operated since the time of designation.
 - (7) C required if the Group Housing is affiliated with and operated by a Hospital or an Institutional Educational Use as defined in Section 102.

SEC. <u>209.3.</u> 206.3 RC (RESIDENTIAL-COMMERCIAL) DISTRICTS.

These $d\underline{D}$ istricts are intended to recognize, protect, conserve, and enhance areas characterized by structures combining f esidential uses with neighborhood-serving f ecommercial uses. The predominant f esidential uses are preserved, while provision is made for supporting f ecommercial uses, usually in or below the ground story, that meet the frequent needs of nearby residents without generating excessive vehicular traffic. The compact, walkable, transit-oriented and mixed-use nature of these f ecognized by no offstreet parking requirements. The RC Districts are composed of two separate districts, as follows:

RC-3 Districts: Medium Density. These $d\underline{D}$ istricts provide for a mixture of medium-density $d\underline{D}$ wellings similar to those in RM-3 Districts, with supporting $e\underline{C}$ ommercial uses. Open spaces are required for $d\underline{D}$ wellings in the same manner as in RM-3 Districts, except that rear yards need not be at ground level and front setback areas are not required.

RC-4 Districts: High Density. These $d\underline{D}$ istricts provide for a mixture of high-density $d\underline{D}$ wellings similar to those in RM-4 Districts with supporting $e\underline{C}$ ommercial uses. Open spaces are required for $d\underline{D}$ wellings in the same manner as in RM-4 Districts, except that rear yards need not be at ground level and front setback areas are not required.

<u>Table 209.3</u> **ZONING CONTROL TABLE FOR RESIDENTIAL-COMMERCIAL DISTRICTS**

Zoning Category	§ References	<u>RC-3</u>	<u>RC-4</u>
BUILDING STANDARDS			
Massing and Setbacks			
Height and Bulk Limits	<u>\$\\$ 102, 105,</u> <u>106, 122, 250—</u> <u>252, 260, 261,</u> <u>270, 271.</u>	Varied. See also Height and Bu	<u>llk District Maps</u>
Upper Floor Setbacks	§§ 132.2, 253.2	Upper floor setbacks may be red Market Residential SUD (§ 132. (§ 253.2)	
Front and Side Yard Setback	<u>§§ 130,132, 133</u>	Not Required	
Rear Yard	<u>§§ 130, 134</u>	Required at first residential leve depth, but in no case less than 1	
Residential Design Guidelines	<u>§311</u>	Subject to the Residential Desig guidelines that have been appro Commission may also apply.	-
Street Frontage and Public	<u>Realm</u>		
Streetscape and Pedestrian Improvements (Street Trees)	<u>§138.1</u>	<u>Required</u>	
Street Frontage Requirements	<u>§ 145.1</u>	Required as specified in Section	<u>§ 145.1</u>

Street Frontage, Parking and Loading access restrictions	<u>§ 155(r)</u>	As specified in § 155(r)	As specified in § 155(r). Curb cuts are NP on The Embarcadero between King and Jefferson Streets, and on Broadway between Mason and The Embarcadero.
<u>Miscellaneous</u>			
Large project review-Buildings over 50 feet in height	<u>§ 253</u>	<u>C</u>	C Additional conditions apply in the North of Market Residential SUD (§ 132.2) and the Van Ness SUD (§ 253.2)
Planned Unit Development	<u>§ 304</u>	<u>C</u>	<u>C</u>
Awning, Canopy and Marquee	<u>§ 136</u>	<u>P</u>	<u>P</u>
Signs	<u>§ 607.1</u>	<u>Per § 607.1</u>	<u>Per § 607.1</u>

Zoning Category	§ References	<u>RC-3</u>	<u>RC-4</u>				
RESIDENTIAL STANDAR	DS AND USES						
Development Standards	<u>Development Standards</u>						
<u>Usable Open Space [Per Dwelling Unit]</u>	<u>§§ 135, 136</u>	At least 60 square feet if private, and 80 square feet per dwelling unit if common.	At least 36 square feet if private, and 48 square feet per dwelling unit if common.				
Parking Requirements	<u>§ 151.1</u>	None Required. Up to one space for every two units permitted, and up to three spaces for every four units permitted with Conditional Use per § 151.1.					
Residential Conversion, Demolition, or Merger	<u>§ 317</u>	Loss of 2 units or fewer DR/Loss of 3 or more C					
Use Characteristics							
Single Room Occupancy	<u>§ 102</u>	<u>P</u>	<u>P</u>				
Student Housing	<u>§ 102</u>	<u>P</u>	<u>P</u>				
Residential Uses							
Residential Density, Dwelling Units	<u>§ 207</u>	Up to one unit per 400 square feet of lot area.	Up to one unit per 200 square feet of lot area. No density limits in the Van Ness SUD (§ 243).				

Senior Hous	<u>ing</u>	§§ 102, 202.2(f)	P up to twice the number of dwe permitted as a principal use in the requirements of § 202.2(f)(1 of dwelling units otherwise permithe district and meeting all requipolation.	he district and meeting all). C up to twice the number nitted as a principal use in irements of Section §
Residential I Housing	<u>Density, Group</u>	<u>§ 208</u>	Up to one bedroom for every 140 square feet of lot area.	Up to one bedroom for every 70 square feet of lot area.
<u>Homeless Sh</u>	<u>nelter</u>	<u>§§102, 208</u>	<u>P</u>	<u>P</u>

Zoning Category	§ References	<u>RC-3</u>	<u>RC-4</u>
NON-RESIDENTIAL STA	NDARDS AND	<u>USES</u>	
Development Standards			
Floor Area Ratio	§§ 102, 123, 124	3.6 to 1	4.8 to 1. Other FAR controls apply in the Van Ness SUD; § 143(c)(1).
Off-Street Parking	<u>§ 151.1</u>	None Required. Up to one space permitted, and up to 3 spaces fo with Conditional Use per § 151.	r every four units permitted
Non-Residential Use Size Limits	§§ 102, 121.6 (c)	P if less than 6,000 square feet; larger. NP if greater than 120,0	
Ground Floor Ceiling Height	§ 145.1(c)(4)	Minimum floor-to-floor height grade except in 40-foot and 50- buildings shall have a minimum feet.	foot height districts, where
Use Characteristics			
Drive-Up Facility	<u>§ 102</u>	<u>NP</u>	<u>NP</u>
<u>Formula Retail</u>	§§ 102, 303.1	<u>C</u>	<u>C</u>
<u>Open Air Sales</u>	<u>§ 102</u>	<u>NP</u>	<u>NP</u>
Outdoor Activity Area Walk-up Facility	<u>§ 102</u> <u>§ 102</u>	<u>P(2)</u> <u>P(1)</u>	<u>P(2)</u> <u>P(1)</u>
Waterborne Commerce	<u>§ 102</u>	<u>NP</u>	<u>NP</u>
Agricultural Use Category			
Agricultural Uses*	§§ 102, 202.2(c)	<u>C</u>	<u>C</u>
Agriculture, Neighborhood	§§ 102, 202.2(c)	<u>P</u>	<u>P</u>
Automotive Use Category			
Automotive Uses*	§§ 102, 202.2(b)	<u>C</u>	<u>C</u>
Parking Lot, Private	<u>§ 102</u>	<u>NP</u>	<u>NP</u>
Parking Lot, Public	<u>§ 102</u>	<u>NP</u>	<u>NP</u>
Service, Motor Vehicle Tow	<u>§ 102</u>	<u>NP</u>	<u>NP</u>

Service, Parcel Delivery	<u>§ 102</u>	<u>NP</u>	<u>NP</u>
Vehicle Storage Garage	<u>§ 102</u>	<u>NP</u>	<u>NP</u>
<u>Vehicle Storage Lot</u>	<u>§ 102</u>	<u>NP</u>	<u>NP</u>
Entertainment, Arts and R	ecreation Use Ca	tegor <u>y</u>	
Entertainment, Arts and	<u>§ 102</u>	<u>P</u>	<u>P</u>
<u>Recreation Uses*</u> Entertainment, Outdoor	§ 102	NP	NP
Livery Stable	§ 102 § 102	NP	NP NP
Sports Stadium	§ 102	NP	NP NP
*	<u>§ 102</u>	<u>IVF</u>	<u>IVF</u>
Industrial Use Category	e 102	ND	ND
Industrial Uses*	<u>§ 102</u>	NP	<u>NP</u>
Institutional Use Category		T ~	
<u>Institutional Uses*</u>	<u>§ 102</u>	<u>C</u>	<u>C</u>
<u>Child Care Facility</u>	<u>§ 102</u>	<u>P(3)</u>	<u>P(3)</u>
Medical Cannabis Dispensary	§§ 102, 202.2(e)	<u>P</u>	<u>P</u>
<u>Philanthropic Admin. Services</u>	<u>§ 102</u>	<u>NP</u>	<u>NP</u>
<u>Public Facilities</u>	<u>§ 102</u>	<u>P</u>	<u>P</u>
Residential Care Facility	<u>§ 102</u>	<u>P(4)</u>	<u>P(4)</u>
<u>Trade School</u>	<u>§ 102</u>	<u>NP</u>	<u>NP</u>
Sales and Service Use Cate			
Retail Sales and Service Uses*	§§ 102, 202.2(a)	<u>P(5)</u>	<u>P(5)</u>
<u>Adult Business</u>	<u>§ 102</u>	<u>NP</u>	<u>NP</u>
<u>Cat Boarding</u>	<u>§ 102</u>	<u>NP</u>	<u>NP</u>
<u>Hotel</u>	<u>§ 102</u>	<u>C</u>	<u>C</u>
<u>Kennel</u>	<u>§ 102</u>	<u>NP</u>	<u>NP</u>
Mobile Food Facility	<u>§ 102</u>	<u>P</u>	<u>P</u>
<u>Mortuary</u>	<u>§ 102</u>	<u>C(6)</u>	<u>C(6)</u>
<u>Motel</u>	§§ 102, 202.2(a)	<u>NP</u>	<u>NP</u>
Storage, Self	<u>§ 102</u>	<u>C</u>	<u>C</u>
Tobacco Paraphernalia Store	<u>§ 102</u>	<u>C(7)</u>	<u>C(7)</u>
Non-Retail Sales and Service*	<u>§ 102</u>	<u>NP</u>	<u>NP</u>
Design Professional	<u>§ 102</u>	<u>P</u>	<u>P</u>
Utility and Infrastructure \	Use Category		
Utility and Infrastructure*	<u>§ 102</u>	<u>NP</u>	<u>NP</u>
Internet Service Exchange	<u>§ 102</u>	<u>C</u>	<u>C</u>
Utility Installation	<u>§ 102</u>	<u>C</u>	<u>C</u>
Wireless Telecommunications Service Facility	<u>§ 102</u>	<u>C</u>	<u>C</u>

^{*} Not listed below.

⁽¹⁾ C required if not recessed 3 feet

⁽²⁾ P if in front; C if elsewhere.

⁽³⁾ C required for 15 or more children.

⁽⁴⁾ C required for 7 or more persons.

⁽⁵⁾ C required if located on the second floor. NP above second floor.

⁽⁶⁾ Must be located on a landmark site, and where the site is within a Height and Bulk District of 40 feet or less. Supervisor Wiener

SEC. 209.4. 206.4 RTO (Residential Transit Oriented) DISTRICTS. These dDistricts are intended to recognize, protect, conserve, and enhance areas characterized by a mixture of houses and apartment buildings, covering a range of densities and building forms. RTO and RTO-M Districts are composed of multi-family moderate-density areas, primarily areas formerly designated RM and RH-3, and are well served within short walking distance, generally less than one-quarter mile, of transit and neighborhood commercial areas. Transit available on nearby streets is frequent and/or provides multiple lines serving different parts of the City or region. Limited small-scale neighborhood-oriented retail and services is common and permitted throughout the neighborhood on eCorner pareels Lots only to provide goods and services to residents within walking distance, but the districts are otherwise residential. Only retail compatible with housing, generally those permitted in NC-1 Districts, is permitted and auto-oriented uses are not permitted. Hours of operation are restricted and off-street parking is not permitted for these very locally-oriented uses.

A fine-grain pattern of 25-foot to 35-foot building widths is prevalent, and structures typically range from two to five stories in height. While some one- and two-family structures are present, the character of the <code>dD</code>istrict is primarily of structures with three or more units of a range of sizes and types suitable for a variety of households. Buildings are moderately scaled and segmented, and units or groups of units have separate entrances directly from the street. The overall residential density is regulated by the permitted and required height, bulk, setbacks, and open space of each parcel, along with residential design guidelines. Because of the high availability of transit service and the proximity of retail and services within walking distance, many households do not own cars; it is common that not every <code>dD</code>welling <code>#U</code>nit has a parking space and overall off-street residential parking is limited. Open space is provided on site, in the form of rear yards, decks, balconies, roof-decks, and courtyards, and is augmented by nearby public parks, plazas, and enhanced streetscapes.

SEC. 206.5. RTO-M (Residential Transit-Oriented-Mission Neighborhood) District.

This district is intended to recognize, protect, conserve, and enhance areas characterized by a mixture of houses and apartment buildings, covering a range of densities and building forms, in the Mission District. The RTO-M district is composed of multi-family moderate-density areas, primarily areas formerly designated RM and RH-3, and are well served within short walking distance, generally less than one-quarter mile, of transit and neighborhood commercial areas. Transit available on nearby Mission Street is frequent and/or provides multiple lines serving different parts of the city or region. Limited small-scale neighborhood-oriented retail and services is common and permitted throughout the neighborhood on corner parcels only to provide goods and services to residents within walking distance, but the districts are otherwise residential. Only retail compatible with housing, generally those permitted in NC-1 Districts, is permitted and auto-oriented uses are not permitted. Hours of operation are restricted and off street parking is not permitted for these very locally-oriented uses.

A fine grain pattern of 25-foot to 35 foot building widths is prevalent, and structures typically range from two to five stories in height. While some one—and two family structures are present, the character of the district is primarily of structures with three or more units of a range of sizes and types suitable for a variety of households. Buildings are moderately scaled and segmented, and units or groups of units have separate entrances directly from the street. The overall residential density is regulated by the permitted and required height, bulk, setbacks, and open space of each parcel, along with residential design guidelines. Because of the high availability of transit service and the proximity of retail and services within walking distance, many households do not own cars; it is common that not every dwelling unit has a parking space, and overall off-street residential parking is limited. Open space is provided on site, in the form of rear yards, decks, balconies, roof-decks, and courtyards, and is augmented by nearby public parks, plazas, and enhanced streetscapes.

Table 209.4

ZONING CONTROL TABLE FOR RTO DISTRICTS

Zoning Category	§ References	<u>RTO</u>	RTO-M
BUILDING STANDARDS			
Massing and Setbacks			
Height and Bulk Limits	<u>§§ 102, 105, 106,</u> <u>250—252, 260,</u>	Varies, See Heig	ht and Bulk Map and referenced sections
	<u>261, 270, 271.</u>	D	
<u>Front Building Setback</u>	<u>§ 132</u>	subject property	l on average of adjacent properties or if has a Legislated Setback. When front on adjacent properties, in no case shall
		the required seth	ack be greater than 15 feet.
<u>Rear Yard</u>	<u>§§ 130, 134</u>		or average of adjacent neighbors. If s than 25% of lot depth or 15 feet,
G. 1. V 1	0.122		w.c
Side Yard Regidential Degion Cuidelines	<u>§ 133</u>	Not Required	aidential Degion Cuid-live - Oder
Residential Design Guidelines	<u>§311</u>	design guideline	sidential Design Guidelines. Other s that have been approved by the ssion may also apply.
Street Frontage and Public	<u>Realm</u>		
Front Setback Landscaping and	<u>§ 132</u>		st 50% of Front Setback shall be
<u>Permeability Requirements</u>		_	to increase storm-water infiltration and tback shall be unpaved and devoted to
		plant material.	wack shan ve unpavea ana aevoiea io
Streetscape and Pedestrian	<u>§138.1</u>	<u>Required</u>	
<u>Improvements (Street Trees)</u>			
Street Frontage Requirements	§§ 144, 186, 231		4 apply to residential frontages.
		per §§ 186 and 2	ols apply to Limited Commercial Uses 231.
Street Frontage, Parking and	<u>§ 155(r)</u>		155(r) certain streets and districts are
Loading access restrictions			<u>"active commercial uses". In RTO</u> ts are restricted on Transit Preferential,
		Citywide Pedestrian Network, Neighborhood Commercia Streets or official City bicycle routes or bicycle lanes.	
<u>Miscellaneous</u>			
Large project review	<u>§ 121.5</u>	New buildings or significant enlargement of existing	
			of 10,000 sq. ft. or larger requires C. s-of-way may be required for sites larger
	§ 121.7	Merger of lots creating a lot greater than 5,000 square	
Restriction of Lot Mergers			
Restriction of Lot Mergers		feet requires Con	nditional Use authorization.

Awning	<u>§§ 136, 136.1</u>	<u>P(6)</u>	<u>P(6)</u>
Canopy or Marquee	<u>§§ 136, 136.1</u>	<u>NP</u>	<u>NP</u>
Signs	<u>§ 606</u>	As permitted by Section §	<u>606</u>

Zoning Category	§ References	RTO	RTO-M
RESIDENTIAL STANDA	RDS AND USES		
Development Standards			
<u>Usable Open Space [Per Dwelling Unit]</u>	<u>§§ 135, 136</u>	At least 100 square feet in per dwelling unit if comm	f private, and 133 square feet non.
Parking Requirements	<u>§§ 151, 161</u>	None required. Maximum	n permitted per § 151.1.
Residential Conversion, Demolition, or Merger	<u>§ 317</u>	<u>C</u>	<u>C</u>
Dwelling Unit Division	<u>§ 207.8</u>	<u>P</u>	<u>P</u>
Required Dwelling Unit Mix	<u>§ 207.6</u>	No less than 40 percent of the total number of proposed dwelling units shall contain at least two bedrooms; or no less than 30 percent of the total number of proposed dwelling units shall contain at least three bedrooms.	No less than 40 percent of the total number of proposed dwelling units shall contain at least two bedrooms; or no less than 30 percent of the total number of proposed dwelling units shall contain at least three bedrooms.
<u>Use Characteristics</u>			
Single Room Occupancy	<u>§ 102</u>	<u>P</u>	<u>P</u>
Student Housing	<u>§ 102</u>	<u>P</u>	<u>P</u>
Residential Uses			
Residential Density, Dwelling Units	<u>§ 207</u>	P up to one unit per 600 square feet of lot area. C above, per criteria of \$207(a)	No density limit. Density is regulated by the permitted height and bulk, and required setbacks, exposure, and open space of each parcel, along with Residential Design Guidelines.
Supervisor Wiener	<u>\$\$ 102, 202.2(f)</u>	P up to twice the number of dwelling units otherwise permitted as a principal use in the district; C, density not limited by lot area, but by the applicable requirements and limitations elsewhere in this Code, including but not limited to height, bulk, setbacks, open	No density limit. Density is regulated by the permitted height and bulk, and required setbacks, exposure, and open space of each parcel, along with Residential Design Guidelines.

Supervisor Wiener

1			space, exposure, unit mix, and relevant	
2			<u>design guidelines.</u>	
3				
4				
5				
6	Residential Density, Group Housing	<u>§ 208</u>	height and bulk, and requ	s regulated by the permitted ired setbacks, exposure, and , along with Residential Design
7			Guidelines.	, anong , and residential Design
8	<u>Homeless Shelter</u>	<u>§§102, 208</u>	<u>P</u>	<u>P</u>
9		0.7.4	200	DEC 14
	Zoning Category	& References	pTO	$PTO_{-}M$

Zoning Category	§ References	<u>RTO</u>	RTO-M				
NON-RESIDENTIAL STAN	DARDS AND US	ES					
Development Standards							
<u>Floor Area Ratio</u>	<u>§§ 102.9, 102.11,</u> <u>123, 124</u>	1.8 to 1	1.8 to 1				
Off-Street Parking	<u>§§ 150, 151, 161</u>	None required. Maximum	n permitted per § 151. 1.				
Limited Corner Commercial Uses	<u>§ 231</u>	<u>P</u>	<u>P</u>				
Limited Commercial Uses	<u>\$\$ 186, 209</u>	S.§ 186, 209 Continuing nonconforming uses are perm the requirements of § 186. Limited Comm be conditionally permitted in historic buil § 186.3.					
Agricultural Use Category							
Agricultural Uses*	§§ 102, 202.2(c)	<u>C</u>	<u>C</u>				
Agriculture, Neighborhood	§§ 102, 202.2(c)	<u>P</u>	<u>P</u>				
Automotive Use Category							
Automotive Uses*	<u>§ 102</u>	<u>NP</u>	<u>NP</u>				
Parking Garage, Private	<u>§ 102</u>	<u>C</u>	<u>C</u>				
Entertainment, Arts and Rec	reation Use Categ	<u>ory</u>					
Entertainment, Arts and Recreation Uses*	<u>§ 102</u>	<u>NP</u>	<u>NP</u>				
Open Recreation Area	<u>§ 102</u>	<u>C</u>	<u>C</u>				
Passive Outdoor Recreation	<u>§ 102</u>	<u>P</u>	<u>P</u>				
Industrial Use Category							
Industrial Uses *	<u>§ 102</u>	<u>NP</u>	<u>NP</u>				
Institutional Use Category							
Institutional Uses*	<u>§ 102</u>	<u>NP</u>	<u>NP</u>				
Child Care Facility	<u>§ 102</u>	<u>P(2)</u>	<u>P(2)</u>				
Community Facility	<u>§ 102</u>	<u>C</u>	<u>C</u>				

<u>Hospital</u>	<u>§ 102</u>	<u>C</u>	<u>C</u>
Post-Secondary Ed. Institution	<u>§ 102</u>	<u>C</u>	<u>C</u>
Public Facilities	<u>§ 102</u>	<u>P</u>	<u>P</u>
Religious Institution	<u>§ 102</u>	<u>C</u>	<u>C</u>
Residential Care Facility	<u>§ 102</u>	<u>P(3)</u>	<u>P(3)</u>
<u>School</u>	<u>§ 102</u>	<u>C</u>	<u>C</u>
Sales and Service Category			
Retail Sales and Service Uses*	<u>§ 102</u>	<u>NP</u>	<u>NP</u>
<u>Hotel</u>	<u>§ 102</u>	<u>C(4)</u>	<u>C(4)</u>
Mobile Food Facility	<u>§ 102</u>	<u>P(5)</u>	<u>P(5)</u>
<u>Mortuary</u>	<u>§ 102</u>	<u>C(6)</u>	<u>C(6)</u>
Non-Retail Sales and Service*	<u>§ 102</u>	<u>NP</u>	<u>NP</u>
Utility and Infrastructure Us	e Category		
<u>Utility and Infrastructure*</u>	<u>§ 102</u>	<u>NP</u>	<u>NP</u>
Internet Service Exchange	<u>§ 102</u>	<u>C</u>	<u>C</u>
<u>Utility Installation</u>	<u>§ 102</u>	<u>C</u>	<u>C</u>
Wireless Telecommunications	<u>§ 102</u>	<u>C</u>	<u>C</u>
Service Facility			
* Not listed below		-	-
(1) P for Limited Commercial Uses per 6	136(a) and Limited Corn	er Commercial Uses ner 8221	otherwise NP
(2) C for 15 or more children.	riso(a) and cirriled Corri	ei Commerciai Oses per §231	, OUIGIWISE IVI .
	Post-Secondary Ed. Institution Public Facilities Religious Institution Residential Care Facility School Sales and Service Category Retail Sales and Service Uses* Hotel Mobile Food Facility Mortuary Non-Retail Sales and Service* Utility and Infrastructure Us Utility and Infrastructure* Internet Service Exchange Utility Installation Wireless Telecommunications Service Facility * Not listed below (1) P for Limited Commercial Uses per \$	Post-Secondary Ed. Institution Public Facilities Religious Institution Residential Care Facility School Sales and Service Category Retail Sales and Service Uses* Hotel Mobile Food Facility Non-Retail Sales and Service* S 102 Wireless Telecommunications Service Facility * Not listed below (1) P for Limited Commercial Uses per § 136(a) and Limited Cornel	Post-Secondary Ed. Institution

14

15

16

17

18

19

20

21

22

23

24

25

(2) C for 15 or more children.
(3) C required for 7 or more persons.

(4) C for 5 or fewer guest rooms or suites of rooms; NP for 6 or more guest rooms

(5) Use must be located on a parcel that contains a Hospital or a Post-Secondary Educational Institution, additional operating restrictions apply.

(6) Must be located on a landmark site, and where the site is within a Height and Bulk District of 40 feet or less, and where a columbarium use has lawfully and continuously operated since the time of designation.

SEC. 209. USES PERMITTED IN R DISTRICTS.

(a) The uses listed in Sections 209.1 through 209.9 are permitted in R Districts as indicated by the following symbols in the respective columns for each district:

Permitted as a principal use in this district.

Subject to approval by the City Planning Commission as a conditional use in this district as provided in Section 303 of this Code.

NA: This listing not applicable to this district, as the same use is listed subsequently for the District with fewer restrictions.

Blank Space: Not permitted in this district.

(b) The Section titles are intended only as an aid to use of this Code and are not binding as to interpretation of these Sections. Uses listed in this table shall not include any use specifically listed elsewhere in the table.

(c) Determinations as to the classification of uses not specifically listed shall be made in the manner indicated in Sections 202 and 307(a) of this Code.

(d) References should be made to Sections 204 through 204.5 for regulations pertaining to accessory uses permitted for principal and conditional uses listed in Sections 209.1 through 209.9.

(e) Reference should also be made to the other Articles of this Code containing provisions relating to definitions, off-street parking and loading dimensions, areas and open spaces, nonconforming uses, height and bulk districts, signs, historic preservation, and other factors affecting the development and alteration of properties in these use Districts.

(f) Reference should be made to Section 249.1 for provisions pertaining to uses in the Folsom and Main Residential/Commercial Special Use District.

SEC. 209.1. DWELLINGS.

RH	RH RH	₽ RH	₹ ₽	R	R	R	RT	RT	R	R	RC	R	
1	-	<i>1</i>	<i>¥ M</i>	M	M	M	0	o	\boldsymbol{C}	\boldsymbol{c}	,	C = 1	
(D)	1(S)	-2	3 -1	-2	3	4	$\frac{O}{2}$	<u>-M</u>	1	2	-3	C-4	

															SEC. 209.1. DWELLINGS.
															(a) One-family dwelling having side
₽	NA	NA	NA	<i>NA</i>	NA	NA	NA	NA	NA	NA	<i>NA</i>	NA	NA	NA	yards as required by Section 133 of this
															Code.
	<u>P</u>	₽	₽	₽	<u>P</u>	₽	P	P	₽	₽	₽	₽	₽	₽	(b) Other one-family dwelling.
		₽	NA.	NA	NA.	NA	NA.	NA	NA.	NA	NA	NA	NA	NA	(c) Two family dwelling with the

	ı	ı	1	1	ı		1	1	I	1			1	1	T
1															second dwelling unit limited to 600
2															square feet of net floor area.
3			₽	P	₽	₽	₽	₽	₽	₽	₽	P	₽	₽	(d) Other two family dwelling.
4				P	P	P	P	₽	₽	₽	P	P	₽	₽	(e) Three-family dwelling.
5															(f) Dwelling at a density ratio up to
6															one dwelling unit for each 3,000 square
7															
8	\boldsymbol{C}	\boldsymbol{c}	NA	NA	NA	NA	NA	NA	NA	NA	NA	NA	NA	NA	feet of lot area, but no more than three
9															dwelling units per lot, if authorized as a
10															conditional use by the City Planning
11			<u> </u>												Commission.
12															(g) Dwelling at a density ratio up to
13															one dwelling unit for each 1,500 square
14			\overline{C}	NA	NΛ	NA	NA	NA	NA.	NA	NA	NA	NA	NA	feet of lot area, if authorized as a
15															conditional use by the City Planning
16															Commission.
17															(h) Dwelling at a density ratio up to
18															one dwelling unit for each 1,000 square
19				ϵ	NA	NA	NA	NA	NA	NA	NA	NA	NA	NA	feet of lot area, if authorized as a
20															conditional use by the City Planning
21															Commission.
22															(i) Dwelling at a density ratio not
23					₽	NA	NA	NA.	NA	NA.	₽	NA	NA	NA	exceeding one dwelling unit for each
24															800 square feet of lot area.
25															
20						₽	NA	NA.	₽	<u>P</u>		P	NA	NA	(j) Dwelling at a density ratio not
															exceeding one dwelling unit for each

	_														,	
1																600 square feet of lot area.
2																(k) Dwelling at a density ratio not
3								P	NA	\overline{C}	₽			₽	NA.	exceeding one dwelling unit for each
4																400 square feet of lot area.
5																- (l) Dwelling at a density ratio not
6																exceeding one dwelling unit for each
7																200 square feet of lot area; provided,
8																that for purposes of this calculation a
9																dwelling unit in these districts
10									P	\overline{C}	₽				₽	containing no more than 500 square
11																feet of net floor area and consisting of
12																not more than one habitable room in
13																addition to a kitchen and a bathroom
14																may be counted as equal to 34 of a
15																
16																dwelling unit.
17																(m) Dwelling specifically designed for
18																and occupied by senior citizens, as
19																defined in Section 102.6.1 and meeting
20	₽	₽	₽	P	₽	P	₽	₽	P	₽	₽	₽	₽	₽	<u>P</u>	all of the requirements of that Section,
21																at a density ratio or number of dwelling
22																units not exceeding twice the number of
23																dwelling units otherwise permitted
24																above as a principal use in the district.
25										ϵ	₽					(n) Dwelling at a density not limited by
-																lot area, but by the applicable

		1		1	1	1					1	_	1	1	_		
1																	requirements and limitations elsewhere
2																	in this Code, including but not limited
3																	to height, bulk, setbacks, open space,
4																	exposure, and unit mix, as well as by
5																	the Residential Design Guidelines and
6																	other applicable design guidelines,
7																	applicable elements and area plans of
8																	the General Plan, and design review by
9																	the Planning Department. In lieu of the
10																	conditions of Section 303, the Planning
11																	Commission shall affirmatively find all
12																	of the following: (1) the proposed
13																	project has a physical design and
14																	articulation compatible with the
15																	character of surrounding structures, (2)
16																	that the proposed accessory parking
17																	does not exceed that amount principally
18																	permitted under Section 151.1 without
19																	Conditional Use, and (3) the project
20																	meets all the minimum Code
21																	requirements without variance for
22																	usable open space, exposure, rear yards
23																	and setbacks.
24																	(o) Dwelling specifically designed for
25	ϵ	\overline{C}	ϵ	C	C	\boldsymbol{c}	C	C	ϵ	\overline{C}	ϵ	ϵ	C	ϵ	•	\mathcal{G}	and occupied by senior citizens, as
																	defined in Section 102.6.1 and meeting

1 all of the requirements of that Section 2 except for 102.6.1(b)(4) related to 3 location, at a density ratio or number of 4 dwelling units not exceeding twice the 5 number of dwelling units otherwise 6 permitted above as a principal use in 7 the district. 8 SEC. 209.2. OTHER HOUSING. 9 *RTORCRCRCRC* 10 RTO-2 -3 M $\frac{1}{2} \frac{3}{3}$ 11 (D)12 13 SEC. 209.2. OTHER HOUSING. 14 (a) Group housing, boarding: Providing 15 lodging or both meals and lodging, without 16 individual cooking facilities, by 17 prearrangement for a week or more at a time 18 and housing six or more persons in a space 19 not defined by this Code as a dwelling unit. ₽ P P20 CC₽ ₽ ₽ ₽ ₽ ₽ Such group housing shall include but not 21 necessarily be limited to a boardinghouse, 22 guesthouse, rooming house, lodging house, 23

24

25

residence club, commune, fraternity and

sorority house but shall not include group

housing for religious orders or group


i			1	1	1	1	1	1	1	1	1	1	1	T
1														housing for medical and educational
2														institutions, whether on a separate lot or part
3														of an institution, as defined and regulated by
4														this Code. The density limitations for group
5														housing, by district, shall be as set forth in
6														Section 208 of this Code.
7														(b) Group housing, religious orders:
8														Providing lodging or both meals and
9														lodging, without individual cooking facilities,
10														by prearrangement for a week or more at a
11														time and housing six or more persons in a
12														space not defined by this Code as a dwelling
13														unit, where such housing is for members of a
14														religious order calling for collective work or
15		C	ϵ	₽	₽	₽	<u>P</u>	₽	₽	<u>P</u>	₽	₽	₽	worship and is not defined as, or on the same
16														lot as, a religious institution as defined and
17														regulated by Section 209.3(j) of this Code.
18														Such housing shall include but not
19														necessarily be limited to a monastery,
20														nunnery, convent and ashram. The density
21														limitations for group housing, by district,
22														shall be as set forth in Section 208 of this
23														Code.
24														
25		ϵ	ϵ	ϵ	\boldsymbol{c}	C	ϵ	(c) Group housing, medical and educational						
														institutions: Providing lodging or both meals

								l	I	I		Π		
1														and lodging, without individual cooking
2														facilities, by prearrangement for a week or
3														more at a time and housing six or more
4														persons in a space not defined by this Code
5														as a dwelling unit, where such facility is
6														affiliated with and operated by a medical or
7														educational institution as defined and
8														regulated by Sections 209.3(a), (g), (h) and
9														(i) of this Code but not located on the same
10														lot as such institution and not used for
11														inpatient care. Such housing shall meet the
12														applicable provisions of Section 304.5 of this
13														Code concerning institutional master plans.
14														The density limitations for group housing, by
15														district, shall be as set forth in Section 208 of
16														this Code.
17														(d) Hotel, inn or hostel containing no more
18														than five rooms or suites of rooms, none with
19														individual cooking facilities, which are
20														offered for compensation and are primarily
21		ϵ	\overline{C}	\overline{C}	\overline{C}	\overline{C}	\overline{C}	C	C	\overline{C}	C	\overline{C}	\overline{C}	for the accommodation of transient overnight
22														guests. A hotel, inn or hostel shall not
23														include a motel as defined and regulated by
24														Section 216(c) of this Code.
25											_		_	
										\overline{C}	\overline{C}	ϵ	ϵ	(e) Hotel, inn or hostel as specified in

1															Subsection 209.2(d) above but with six or
2															more guestrooms or suites.
3	SEC. 20	9.3	.	VS7	T T	<i>UTI</i>	ON.	S.							
4	RR														
5	<i>H H</i>				R										
6		R R	R _R	R		RR	R								
7	H H	HM	MM	M		CC	C								
8		- -	- -	- <i>0</i>	┟┝	\vdash	H								
9	# 2 D S	3 1	2 3	4	1 М	23	4								
10))														
11	<u> </u>				<u> </u>	<u> </u>	<u> </u>								
12								SEC	7. 20	9.3	INS	STIT	<i>UI</i>	T/(ONS.
13		\dagger			H		H								
14															nter or other medical institution which includes
15											•				outpatient medical care and may also include
16	CCCC	CC	CC	CC	CC	CC		med	ical -	offi	ces,	clini	cs,	la	boratories, and employee or student dormitories
17								and	othe	er k	iousi	ng,	ope	ra	ted by and affiliated with the institution, which
18							i	insti	tutio	n l	ias n	iet tl	ie e	ip į	plicable provisions of Section 304.5 of this Code
19								conc	erni	ng	insti	tutio	nal	m	naster plans.
20							((b)	Resi	ide	ntial	-car	e f	ac	ility providing lodging, board and care for a
							$\left \ \right _i$	peri c	od oj	f 2 -	1 ho	ırs c	r n	10 i	re to six or fewer persons in need of specialized
21								aid .	bу р	ers	onne	el lic	ens	iec	l by the State of California. Such facility shall
22	PPPP	PP	PP	PP	PI	p_{p}									er the facility which gives an outward indication
23															vancy except for a sign as permitted by Article 6
24															
25							'	o j th	us C	ode	e, sh	all n	ot p)r(ovide outpatient services and shall be located in

a structure which remains residential in character. Such facilities shall

1 include but not necessarily be limited to a board and care home, family 2 care home, long-term nursery, orphanage, rest home or home for the 3 treatment of addictive, contagious or other diseases or psychological 4 disorders. 5 (c) Residential care facility meeting all applicable requirements 6 Subsection 209.3(b) above but providing lodging, board and care as 7 specified therein to seven or more persons. 8 (d) Social service or philanthropic facility providing assistance of a 9 charitable or public service nature and not of a profitmaking or CCC10 commercial nature. (With respect to RC Districts, see also Section 11 209.9(d). 12 (e) Child care facility providing less than 24-hour care for 14 or fewer 13 <u>PPPPPPPPPPP</u> children by licensed personnel and meeting the open space and other 14 requirements of the State of California and other authorities. 15 (f) Child-care facility providing less than 24-hour care for 15 or more 16 children by licensed personnel and meeting the open-space and other 17 aaaaaaaaaaaa requirements of the State of California and other authorities. (With 18 respect to RC Districts, see also Section 209.9(d).) 19 (g) Elementary school, either public or private. Such institution may 20 include employee or student dormitories and other housing operated by 21 and affiliated with the institution. (With respect to RC Districts, see also 22 Section 209.9(d).) 23 (h) Secondary school, either public or private, other than a school 24 having industrial arts as its primary course of study. Such institution may 25 include employee or student dormitories and other housing operated by



	 -
1	California or funded by the Department of Public Health;
2	3. no alcohol is sold or distributed on the premises for on or off-site
3	consumption;
4	4. if medical cannabis is smoked on the premises the dispensary shall
5	provide adequate ventilation within the structure such that the doors and
6	windows are not left open for such purposes, resulting in odor emission
7	from the premises;
8	5. in addition to these requirements, an MCD must meet all of the
9	requirements in Article 33 of the San Francisco Health Code.
10	(b) Application and Referral Process. The Department of Public
11	Health is the lead agency for regulating MCDs. Final City permits are
12	issued by the Department of Public Health. No dispensary may open
13	without final authorization from the Department of Public Health. The
14	Planning Department will review an application for a Medical Cannabis
15	Dispensary only upon receipt of (1) a valid referral from the Department
16	of Public Health pursuant to DPH Code Section 3304 and 3305; (2)
17	supplemental application materials designated by the Planning
18	Department; and (3) a building permit application.
19	(c) Notice. Once the Department has determined that the application is
20	complete, a 30-day notice of application shall be mailed to owners and
21	occupants within a 300 foot radius of the subject property. Notice shall be
22	posted on the project site for no less than 30 days.
23	(d) Hearing. A Mandatory Discretionary Review hearing will be
24	scheduled at the Planning Commission, which may choose to exercise its
25	discretionary review powers and disapprove, modify, or approve the
	dispensary.

20

21

22

23

24

25

(e) Signage. Signage for the medical cannabis dispensary shall be limited to one wall sign not to exceed ten square feet in area, and one identifying sign not to exceed two square feet in area; such signs shall not be directly illuminated. Any wall sign, or the identifying sign if the medical cannabis dispensary has no exterior wall sign, shall include the following language: "Only individuals with legally recognized Medical Cannabis Identification Cards or a verifiable, written recommendation from a physician for medical cannabis may obtain cannabis from medical cannabis dispensaries." The required text shall be a minimum of two inches (f) If an MCD closes for a duration longer than 18 months or if the MCD's license is revoked by DPH pursuant to Health Code Section 3315, the MCD will be considered abandoned and any Planning Commission authorization for the parcel shall be null and void. (g) Any permit issued for a medical cannabis dispensary shall contain the following statement in bold-face type: "Issuance of this permit by the City and County of San Francisco is not intended to and does not authorize the violation of State or Federal law."

SEC. 209.4. COMMUNITY FACILITIES.

R		R													
H	R	H		R	R	R	R			R	R	R	R	R	
- 1	H	- 1	H	H	M	M	M		R T		ϵ	ϵ	ϵ	ϵ	
(- 1	(- 2	3	- 1	- 2	3	4	0		- 1	- 2	3	4	
<i>D</i>		<u>S</u>								M					

14

15

16

17

18

19

20

SEC. 209.4. COMMUNITY FACILITIES.

(a) Community clubhouse, neighborhood center, community cultural center or other community facility not publicly owned but open for public use, in which the chief activity is not carried on as a gainful business and whose chief function is the gathering of persons from the immediate neighborhood in a structure for the purposes of recreation, culture, social interaction or education other than that regulated by Section 209.3 of this Code. (With respect to RC Districts, see also Section 209.9(d).)

(b) Private lodge, private clubhouse, private recreational facility or community facility other than as specified in Subsection 209.4(a) above, and which is not operated as a gainful business. (With respect to RC Districts, see also Section 209.9(d).)

SEC. 209.5. OPEN RECREATION AND URBAN AGRICULTURE.

R		R								R				
<i>H</i> -		H	R	R		R	R	R	R	T	R	R	R	R
1	H	-1	Ħ	Ħ	M	M	M	M	Ŧ	0	<i>C</i> -	C-	C	<i>C</i> -
(Đ	-	(S	-2	-3	-	-2	-3	-4	o	1	1	2	1	4
)	1)			1					M			3	

21 22

23

24

25

C|C|C|C|C|C|C|C|C|P|P|P|P

SEC. 209.5. OPEN RECREATION AND URBAN AGRICULTURE.

(a) Open recreation area not publicly owned which is not screened from public view, has no structures other than those

1
2
3
4
5
6
7
8
9
10
11
12
13
14
15
16
17
18
19
20
21
22
23
24

															necessary and incidental to the open land use, is not operated as a gainful business and is devoted to outdoor recreation such as golf, tennis or riding. (b) Open space used for passive recreational purposes which is not publicly owned and is not screened from public view, has no structures other than those necessary and incidental to the
₽	₽	₽	₽	₽	₽	₽	₽	₽	₽	₽	₽	₽	₽	₽	open land use, is not served by vehicles other than normal
															maintenance equipment, and has no retail or wholesale sales on
															the premises. Such open space may include but not necessarily
															be limited to a park, playground, rest area.
ϵ	(c) Greenhouse.														
₽	₽	₽	₽	₽	₽	₽	₽	₽	P	₽	₽	₽	₽	₽	—(d)—Neighborhood Agriculture.
ϵ	(e) Large-Scale Urban Agriculture.														

														SEC. 209.6. PUBLIC FACILITIES AND UTILITIES.
														(a) Public structure or use of a nonindustrial character, when in
₽	P	P	D J	P	P	P	P	P	D I	<u>p</u> į	D	P	P	conformity with the Master Plan. Such structure or use shall not include a
														storage yard, incinerator, machine shop, garage or similar use.
														(b) Utility installation, including but not necessarily limited to water,
	\sim		36			<								gas, electric, transportation or communications utilities, or public service
t	C				C	U		- 1		- (_		C	facility, except as stated in Section 209.6(c), provided that operating
														requirements necessitate placement at this location.
														(c) Utility Installation that is an Internet Services Exchange defined as a
														location that contains any of the following uses (excluding any
														commercial wireless transmitting, receiving or relay facility described in
	\mathcal{C}					\sim								Sections 227(h) and 227(i)): switching equipment (whether wireline or
C	C				C	U		- 1	<u> </u>	_	_		C	wireless) that joins or connects occupants, customers or subscribers to
														enable customers or subscribers to transmit data, voice or video signals to
														each other; one or more computer systems and related equipment used to
														build, maintain or process data, voice or video signals and provide other

1									a	lata	pre	ee:	ssin	g se	ervi	ces; or a group of network servers.
2	SE	<i>C.</i> 2	2 <i>09</i> .	.7.	VE	H	CLI	E S	TO.	RA (GE	AN	D.	1 <i>C</i> (CES	S S.
3	RH	R	RH				R	R	R	R	RT	R		R	R	
4	1	H	-1		RH	M-	M	<i>M</i> -	<i>M</i> -	Ŧ	<i>0</i> -		RC	<i>C</i> -(<u>C-</u>	
5	(D)) <u>1</u>	(S)	-2	-3	1	-2	3	4	0	M	<u>1</u>	-2	3 -	4	
6							ı			<u> </u>				<u> </u>		
7																SEC. 209.7. VEHICLE STORAGE AND
8																ACCESS.
9																
10																(a) Community garage, confined to the storage of
11	ϵ	ϵ	ϵ	\overline{C}	ϵ	ϵ	C	C	C	NF	NP	C	C	\boldsymbol{c}	\boldsymbol{c}	private passenger automobiles of residents of the
12																immediate vicinity, and meeting the requirements of
13																Article 1.5 of this Code.
14																(b) Shared community garage, confined to the
15																storage of private passenger automobiles of
16	N7.4	37 4	NA.	374	37 4	\\\\\\\\\\\\\\\\\\\\\\\\\\\\\\\\\\\\\\	7.7.4	37 4	7.7.4	C	ϵ	NA	374	374	N7 A	residents of the immediate vicinity, and meeting the
17	/V/1	/V/1	./V/1	/ / / 1	/V/1	1/V/1	/ V/1	/V/1	./V/1	C	E	/ V /1	/ V/1	/V/1	/V/1	siting and design requirements of Section 155(r)
18																and 144., and the car share requirements of Section
19																166.
20																(c) Access driveway to property in C or M
21																District, or to property in an R District in which the
																permitted dwelling unit density is greater than that
22	ϵ	\overline{C}	ϵ	\overline{C}	\overline{C}	ϵ	\overline{C}	\overline{C}	ϵ	C	ϵ	₽	P	P	P	permitted in the district where the driveway is
23																located, provided that a solid fence, solid wall, or
24																compact evergreen hedge, not less than six feet in
25																
]]]				height, is maintained along such driveway to

1 screen it from any adjoining lot in any R District. 2 Such driveway shall meet the applicable 3 requirements of Article 1.5 of this Code. 4 (d) Off street parking facility to serve a use 5 permitted in any R District, when such parking is 6 not classified as accessory parking for such use, 7 under the provisions of Section 204.5 of this Code, 8 in terms of its location and amount. Such parking 9 shall meet, where applicable, the requirements of 10 Section 156 for parking lots, Section 159 for 11 parking not on the same lot as the building or use 12 Cserved, and the other provisions of Article 1.5 of \boldsymbol{C} ϵ ϵ ϵ \boldsymbol{C} \boldsymbol{C} 13 this Code. In considering any application for a 14 conditional use for such parking where the amount 15 of parking provided exceeds the amount classified 16 as accessory parking in Section 204.5, the Planning 17 Commission shall consider the criteria set forth in 18 Section 157 of this Code. In RTO Districts, such 19 parking shall also be subject to criteria and 20 requirements of Sections 158.1, 144, and 155(r). 21 (e) Off-street car share parking spaces for car 22 \boldsymbol{p} ₽ sharing vehicles, whether required or not, meeting 23 the standards of Section 166. 24

SEC. 209.8. COMMERCIAL ESTABLISHMENTS IN R DISTRICTS.

RH RHRH RHRHRMRMRMRTORTORCRC

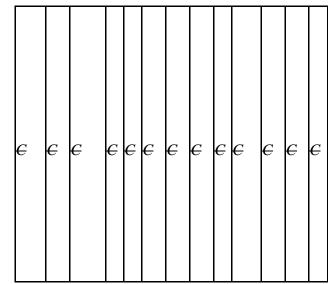
1	1 1	1 2	-3	1	2	3	4	M	3	4	
2	$\overline{(D)}$	(S)									
3											
4											SEC.209.8. COMMERCIAL ESTABLISHMENTS.
5											(a) Except for massage establishments as noted in
6											Section 218.1, retail, personal service or other
7											commercial establishment is permitted as a principal
8									P	₽	
9									1	ı	
10											permitted as a principal use on the ground floor in
11											an NC-3 District, unless otherwise specified in this
12											Code.
13											(b) Except for massage establishments as noted in
14											Section 218.1, retail, personal service or other
15											commercial establishment is permitted as a
16									ϵ	ϵ	conditional use on the ground floor or below of a
17											building if permitted as a conditional use on the
18											ground floor in an NC-3 District, unless otherwise
19											specified in this Code.
20											(c) Except for massage establishments as noted in
21											Section 218.1, retail, personal service or other
											commercial establishment is permitted as a
22											·
23									ϵ	ϵ	
24											if permitted as a principal or conditional use on the
25											ground floor in an NC 3 District, unless otherwise
											specified in this Code.

	1					1	T			
								ϵ	ϵ	(d) Formula Retail Use, as defined in Section 703.3(b) of this Code.
				₽	₽	₽	₽			—(e)—Any use meeting the standards and limitations set forth in Section 231: Limited Corner Commercial Uses in RTO Districts.
								ϵ	ϵ	(f) Non residential use exceeding 6,000 gross square feet.
								₽	₽	(g) Liquor Store on the ground floor, as defined in Section 790.55 of this Code, unless otherwise specified in this Code.
										(h) Drive-up Facility, as defined in Section 790.30 of this Code.
								₽	₽	(i) Walk-up Facility, as defined in Section 790.140 of this Code, is permitted as a principle use on the ground floor if recessed 3 feet; requires a conditional use if not recessed.
								₽	₽	(j) Outdoor Activity Area, as defined in Section 790.70 of this Code, if in front; requires a conditional use if elsewhere.

SEC. 209.9. OTHER USES.

RH		RH										R
_1	RH	_1	RH	RH	<i>RM</i>	RM	<i>RM</i>		$DT \cap$	<i>RTO</i>	RC	C_{-}
	-1	1	2	3	1	_2	_3	4	NI O	-M	3	
(D))	(S)										4

		т -	1	т —			г -	_	Т	ı	_	т —	1	
1														SEC. 209.9. OTHER USES.
2	₽	₽	₽	D	D	<u>P</u>	D	D	₽	D	₽	₽	₽	(a) Sale or lease sign, as defined and regulated by
3	<i>F</i>	F	F	F	F	F	F	F	F	F	F	F	F	Article 6 of this Code.
4														(b) Planned Unit Development, as defined and
5	ϵ	ϵ	ϵ	ϵ	ϵ	ϵ	ϵ	ϵ	ϵ	ϵ	ϵ	ϵ	ϵ	regulated by Section 304 and other applicable
6														provisions of this Code.
7														-(c) Temporary uses, as specified in and regulated
8 9	SEE	SE	CTIO	NS	-20	1 5 T.	HR(9U(GH	205	.2			by Sections 205 through 205.2 of this Code.
10														(d) Any use as specified in, and regulated by,
11														Sections 209.3(d), (f), (g), (h), (j); 209.4(a), (b); or
12												P	P	209.5(c) of this Code, when located in or below the
13														ground story of a building and not above the ground
14														story.
15														(e) Any use listed as a principal or conditional use
16														permitted on the ground floor in an NC-1 District,
17														when located in a structure on a landmark site
18														designated pursuant to Article 10 of this Code,
19	C	C	C	C	C	C	C	C	\overline{C}	C	C			provided that no Conditional Use shall be authorized
20	ϵ	ϵ	ϵ	ϵ	U	t	\overline{C}	\overline{C}	E	E	ϵ			under this provision unless (1) such authorization
21														conforms to the applicable provisions of Section 303
22														of this Code and (2) the specific use so authorized is
23														essential to the feasibility of retaining and preserving
24														the landmark.
25	_											_	_	-(g) Arts activities except those uses subject to
												₽	₽	Sections 209.3(d) or (h).



(h) Mortuary and columbarium uses located on a landmark site, and where the site is within a Height and Bulk District of 40 feet or less, and where a columbarium use has lawfully and continuously operated since the time of designation.

"Columbarium use" shall be defined as a use which provides for the storage of cremated remains in niches.

SEC. 209.10. RESERVED.

SEC. 210.1. C-1 DISTRICTS: NEIGHBORHOOD SHOPPING.

These districts are intended for the supplying of retail goods and personal services at convenient locations to meet the frequent and recurring needs of nearby residents. These districts are usually surrounded by residential areas of relatively low density of development, often in outlying areas of the City, and the size and use of commercial buildings in these districts are intended to be consistent with those residential densities. Close concentrations of complementary commercial uses are encouraged, with minimum interruption by open uses and nonretail enterprises.

210.2. 210.1. C-2 DISTRICTS: COMMUNITY BUSINESS.

These districts serve several functions. On a larger scale than the C-1 Districts, tThey provide convenience goods and services to tResidential areas of the City, both in outlying sections and in closer-in, more densely built communities. In addition, some C-2 Districts provide comparison shopping goods and services on a general or specialized basis to a Citywide or a regional market area, complementing the main area for such types of trade in downtown San Francisco. The extent of these districts varies from smaller clusters of stores to larger concentrated areas, including both shopping centers and strip developments along major thoroughfares, and in each case the character and intensity of commercial development Supervisor Wiener

are intended to be consistent with the character of other uses in the adjacent areas. In C-2 Districts, the emphasis is upon compatible retail uses, but a wider variety of goods and services is included to suit the longer-term needs of customers and greater latitude is given for the provision of automobile-oriented uses.

<u>Table 210.1</u>

ZONING CONTROL TABLE FOR C-2 DISTRICTS

Zoning Category	§ References	<u>C-2</u>
BUILDING STANDARDS		
Massing and Setbacks		
Height and Bulk Limits	\$\\\\\\\\\\\\\\\\\\\\\\\\\\\\\\\\\\\\\	Generally 40-X. Additional Height Limits of § 261 apply. See Height and Bulk District Maps
Floor Area Ratio	<u>\$\$ 102.9, 102.11, 123,</u> <u>124</u>	Basic FAR limit is 3.6 to 1. For a lot that is nearer to an RM-4 or RC-4 District than to any other R District, the FAR is 4.8 to 1 For a lot that is nearer to a C-3 District than to any R District the FAR is 10.0 to 1. FAR in the Waterfront and Washington-Broadway Special Use Districts is 5 to 1.
Front, Rear, and Side Setbacks	§§ 132, 130,133, 134	See Residential Standards
Street Frontage and Public	Realm	
<u>Streetscape and Pedestrian</u> <u>Improvements (Street Trees)</u>	<u>§138.1</u>	Required
Street Frontage Requirements	§ 145.1	Required as specified in Section § 145.1
Required Ground Floor Commercial	<u>§ 145.4</u>	As specified in § 145.4, certain streets and districts are required to have "active commercial uses"
Parking and Loading access restrictions	<u>§ 155(r)</u>	As specified in § 155(r), certain streets and districts have additional restrictions on vehicular access in addition to general standards.
Artworks and Recognition of Artists and Architects	<u>§ 429</u>	Required, except for those on Blocks 4991 (Executive Park) and 7295 (Stonestown Galleria Mall).
<u>Miscellaneous</u>		
Uses in Enclosed Buildings	<u>n/a</u>	All permitted uses, and all storage, servicing, fabricating, processing or repair uses accessory thereto, shall be conducted within enclosed buildings, with the exception of accessory off-street parking and loading areas where permitted; accessory outdoor dining areas where permitted; accessory recreation areas where permitted; and as indicated

Supervisor Wiener

		in the use chart below
Large Project Review	n/a	<u>n/a</u>
Planned Unit Development	§ 304	C
Awning Canopy or Marquee	§ 136	<u>C</u>
		1 A
<u>Signs</u>	<u>§ 607</u>	As permitted by Section § 607

Zoning Category	§ References	<u>C-2</u>
RESIDENTIAL STANDAR	DS AND USES	
Development Standards		
Usable Open Space for dwelling units and group housing	<u>§ 135</u>	Same as for the R District establishing the dwelling unit density ratio for the property. Group housing requirement is 1/3 the amount required for a dwelling unit
Residential Parking Requirements	§§ 151, 161	Generally one space per dwelling unit. Exceptions permitted in the Waterfront Special Use Districts per § 161. None required in the Washington-Broadway Special Use District.
Rear Yard Setback	<u>§§ 130, 134</u>	25% of the total depth lot depth, but in no case less than 15 feet. Rear yards shall be provided at the lowest story containing a dwelling unit, and at each succeeding level or story of the building.
Residential Conversion, Demolition, or Merger	<u>§ 317</u>	Loss of 2 units or fewer DR/Loss of 3 or more C
Use Characteristics		
Single Room Occupancy	<u>§ 102</u>	<u>P</u>
Student Housing	<u>§ 102</u>	<u>P</u>
Residential Uses		
Residential Density, Dwelling Units	<u>§ 207</u>	P at a density ratio not exceeding the number of dwelling units permitted in the nearest R District, with the distance to such R District measured from the midpoint of the front lot line or from a point directly across the street therefrom, whichever permits the greater density; provided, that the maximum density ratio shall in no case be less than one unit for each 800 square feet of lot area. NP above.
Senior Housing	§§102, 202.2(f)	P up to twice the number of dwelling units otherwise permitted as a principal use in the district and meeting all the requirements of § 202.2(f)(1). C up to twice the number of dwelling units otherwise permitted as a principal use in the district and meeting all requirements of Section § 202.2(f)(1) except for § 202.2(f)(1)(D)(iv), related to location.

<u>Residential Density, Group</u> <u>Housing</u>	<u>§ 208</u>	P at a density ratio not exceeding the maximum density permitted for group housing in the nearest R District, with the distance to such R District measured from the midpoint of the front lot line or from a point directly across the street therefrom, whichever permits the greater density; provided, that the maximum density ratio shall in no case be less than one bedroom for each 275 square feet of lot area. NP above.
<u>Homeless Shelter</u>	<u>§§102, 208</u>	<u>P</u>

Zoning Category	§ References	<u>C-2</u>
NON-RESIDENTIAL STA	NDARDS AND US	ES
Development Standards		
Off-Street Parking	<u>§§ 150, 151, 161</u>	As required by § 151. Certain exceptions permitted by § 161. None required in the Washington-Broadway Special Use District.
<u>Use Size Limits</u>	<u>§ 121.6</u>	<u>C required for single Retail Use greater than 50,000 gross</u> <u>square feet. NP above 120,000 gross square feet</u>
Ground Floor Ceiling Height	§ 145.1(c)(4)	Minimum floor-to-floor height of 14 feet, as measured from grade except in 40-foot and 50-foot height districts, where buildings shall have a minimum floor-to-floor height of 10 feet.
Commercial Use Character	<u>ristics</u>	
<u>Drive-up Facility</u>	<u>§ 102</u>	<u>P</u>
<u>Formula Retail</u>	<u>§102</u>	<u>P</u>
Open Air Sales	<u>§ 102</u>	<u>NP</u>
Outdoor Activity Area	<u>§ 102</u>	<u>P</u>
<u>Walk-up Facility</u>	<u>§ 102</u>	<u>P(1)</u>
<u>Waterborne Commerce</u>	<u>§ 102</u>	<u>P</u>
Agricultural Use Category		
Agricultural Uses*	§§ 102, 202.2(c)	<u>P(3)</u>
Automotive Use Category		
<u>Automotive Repair</u>	<u>§ 102</u>	<u>NP</u>
<u>Automotive Sale/Rental</u>	<u>§ 102</u>	<u>P(4)</u>
<u>Automotive Service Station</u>	§§ 102, 202.2(b)	<u>P(3)</u>
<u>Automotive Wash</u>	§§ 102, 202.2(b)	<u>C(3)</u>
Gas Station	§§ 102, 202.2(b), 187.1, 228	<u>P</u>
Parking Garage, Private	<u>§ 102</u>	<u>P</u>
Parking Garage, Public	<u>§ 102</u>	<u>C</u>
Parking Lot, Private	<u>§§ 102, 142, 156</u>	<u>P(3)</u>
Parking Lot, Public	§§ 102, 142, 156	<u>P(3)</u>
Service, Motor Vehicle Tow	<u>§ 102</u>	<u>NP</u>
Service, Parcel Delivery	<u>§ 102</u>	<u>C</u>
Services, Ambulance	<u>§ 102</u>	<u>C</u>
<u>Vehicle Storage Garage</u>	<u>§ 102</u>	NP
<u>Vehicle Storage Lot</u>	<u>§§ 102, 142</u>	<u>NP</u>

	Entertainment, Arts and Re	creation Use Catego	ry
1	Entertainment and Recreation	§ 102	<u>P</u>
2	<u>Uses*</u>		
۷	Entertainment, Outdoor	<u>§ 102</u>	<u>NP</u>
3	<u>Livery Stable</u>	<u>§ 102</u>	<u>NP</u>
Ū	Open Recreation Area	<u>§ 102</u>	<u>P(3)</u>
4	Sports Stadium	<u>§ 102</u>	<u>NP</u>
_	Industrial Use Category		
5	Industrial Uses*	<u>§102</u>	<u>NP</u>
6	Institutional Use Category		
J	<u>Institutional Uses*</u>	<u>§§ 102, 202.2(e)</u>	<u>P</u>
7	<u>Hospital</u>	<u>§ 102</u>	<u>C</u>
	<u>Trade School</u>	<u>§ 102</u>	<u>NP</u>
8	Sales and Service Use Cates	gory	
•	Retail Sales and Service Uses*	§§ 102, 202.2(a)	<u>P</u>
9	<u>Animal Hospital</u>	<u>§ 102</u>	<u>C</u>
10	<u>Hotel</u>	<u>§ 102</u>	<u>C</u>
10	<u>Kennel</u>	<u>§ 102</u>	<u>NP</u>
11	Massage Establishment	<u>§ 102</u>	<u>C</u>
	Mobile Food Facility	<u>§ 102</u>	<u>P(3)</u>
12	<u>Mortuary</u>	<u>§ 102</u>	<u>C</u>
	<u>Motel</u>	§§ 102, 202.2(a)	<u>C</u>
13			
4.4	Storage, Self	<u>§ 102</u>	<u>C</u>
14	Tobacco Paraphernalia Store	<u>§ 102</u>	<u>C</u>
15	Non-Retail Sales and Service*	<u>§ 102</u>	<u>P</u>
13	<u>Laboratory</u>	<u>§ 102</u>	<u>NP</u>
16	<u>Life Science</u>	<u>§ 102</u>	<u>NP</u>
. •	Storage, Commercial	<u>§ 102</u>	<u>NP</u>
17	Storage, Wholesale	<u>§ 102</u>	<u>NP</u>
	<u>Wholesale Sales</u>	<u>§ 102</u>	<u>NP</u>
18	Utility and Infrastructure U		
40	Community Recycling Center	<u>§ 102</u>	<u>C</u>
19	Internet Service Exchange	<u>§ 102</u>	<u>C</u>
20	<u>Power Plant</u>	<u>§ 102</u>	<u>NP</u>
20	<u>Public Transportation Facility</u>	<u>§ 102</u>	<u>C(3)</u>
21	Public Utilities Yard	§ 102	NP
	Utility Installation	§ 102 § 102	<u>P(3)</u>
22	Wireless Telecommunications	<u>§ 102</u>	<u>P(2)</u>
00	Service Facility	<u>x 102</u>	112/
23	* Not listed below	ı	

^{*} Not listed below

⁽¹⁾ C required if not recessed 3 feet

⁽²⁾ C required if taller than 25 feet above roof, grade or height limit (depending on site) or if within 1000 feet of an R District and includes a parabolic antenna with a diameter in excess of three meters or a composite diameter of antennae in excess of six meters. See definition in 102 for more information.

⁽³⁾Not required to be in an enclosed building.

⁽⁴⁾ Allowed to operate on an open lot, but C required if operated on open lot.

SEC. <u>210.2.</u> 210.3 C-3 DISTRICTS: DOWNTOWN COMMERCIAL.

Downtown San Francisco, a center for City, regional, national, and international commerce, is composed of four separate districts, as follows:

C-3-O District: Downtown Office. This district, playing a leading national role in finance, corporate headquarters, and service industries, and serving as an employment center for the region, consists primarily of high-quality office development. The intensity of building development is the greatest in the City, resulting in a notable skyline symbolizing the area's strength and vitality. The district is served by City and regional transit reaching its central portions and by automobile parking at peripheral locations. Intensity and compactness permit face-to-face business contacts to be made conveniently by travel on foot. Office development is supported by some related retail and service uses within the area, with inappropriate uses excluded in order to conserve the supply of land in the core and its expansion areas for further development of major office buildings.

C-3-O(SD) District: Downtown Office Special Development. This area south of Market Street and east of Third Street comprises the southern side of the core central business district, and is similar to and generally indistinguishable from the C-3-O District in terms of uses and character. The area is centered on the Transbay Transit Center. This district permits densities that exceed those in the C-3-O district and contains the tallest height limits in the City, reflecting its unparalleled public transportation access and geographically central position in the downtown.

C-3-R District: Downtown Retail. This <u>#District</u> is a regional center for comparison shopper retailing and direct consumer services. It covers a compact area with a distinctive urban character, consists of uses with cumulative customer attraction and compatibility, and is easily traversed by foot. Like the adjacent Downtown Office District, this district is well-served by City and regional transit, with automobile parking best located at its periphery. Within the <u>#District</u>, continuity of retail and consumer service uses is emphasized, with encouragement

of pedestrian interest and amenities and minimization of conflicts between shoppers and motor vehicles. A further merging of this <u>dD</u>istrict with adjacent, related districts is anticipated, partially through development of buildings that combine retailing with other functions.

C-3-G District: Downtown General Commercial. This <u>dDistrict</u> covers the western portions of downtown and is composed of a variety of uses: Retail, offices, hotels, entertainment, clubs and institutions, and high-density residential. Many of these uses have a Citywide or regional function, although the intensity of development is lower here than in the downtown core area. As in the case of other downtown districts, no off-street parking is required for individual commercial buildings. In the vicinity of Market Street, the configuration of this <u>dDistrict</u> reflects easy accessibility by rapid transit.

C-3-S District: Downtown Support. This $d\underline{D}$ istrict encompasses Yerba Buena Gardens, which includes San Francisco's Convention Center, hotels, museums and cultural facilities, housing, retail, and offices arranged around public gardens and plazas. The $d\underline{D}$ istrict continues to accommodate important supporting functions such as wholesaling, printing, building services, and secondary office space. It also contains unique housing resources. The $d\underline{D}$ istrict is within walking distance of rapid transit on Market Street, and is served by transit lines on Third, Fourth, Mission and Folsom streets.

<u>Table 210.2</u> ZONING CONTROL TABLE FOR C-3 DISTRICTS

	backs and Streetwall iculation	<u>§ 132.1</u>	and street widt	floor setback red h. Building setb	acks may be req		
			less in width a	nd on Market Str	<u>eet.</u>		
Bas	sic Floor Area Ratio	<u>§§ 102, 123,</u> <u>124</u>	9.0 to 1	6.0 to 1	6.0 to 1	6.0 to 1	5.0 to 1
En	and Boan and Cido	§§130, 132,	Coo Doni donti a	l Standards belo			
	ont, Rear, and Side backs	133, 134	<u>See Kesiaemia</u>	i Standaras veto	<u>w</u>		
Sur	n Access Planes	<u>§ 146</u>	Buildings local per §146	ted on certain str	reets are require	d to provide su	n access planes
Str	reet Frontage and P	ublic Realm					
	vately Owned Public en Space	<u>§ 138</u>	area equal to 2	the constructing 20% or more of a ricts except C-3-	n existing buildi	ing. Ratio of PC	
			Required, Side	ewalk paving, as	set for in the Do	owntown Streets	scape Plan is
<u>Do</u> <u>Pla</u>	wntown Streetscape un	<u>§ 138.1</u>	required with a	iny new construction of an existing built	ction; or the add		
	eet Frontage quirements	<u>§ 145.1</u>	Required as sp	ecified in Section	n § 145.1		
Gre	eet Frontage, Required ound Floor mmercial	<u>§ 145.4</u>	As specified in "active comme	§ 145.4, certain rcial uses"	streets and distr	icts are require	ed to have
and	eet Frontage, Parking d Loading access trictions	<u>§ 155(r)</u>	restrictions on Districts curb	§ 155(r) certain vehicular access cuts are restricte hborhood Comm	s in addition to g d on Transit Pre	eneral standar eferential, Cityv	ds. In C-3 vide Pedestrian
	works and Recognition Artists and Architects	<u>§ 429</u>		recognition of an for additions of fing, per § 429.		-	•
Mi	<u>iscellaneous</u>						
	rge project review	<u>§ 309</u>	As required by	<u>§ 309</u>			
	<u>nned Unit</u> velopment	<u>§ 304</u>	<u>NP</u>	<u>NP</u>	<u>NP</u>	<u>NP</u>	<u>NP</u>
Aw	nings, Canopy or	<u>§ 136</u>	<u>P</u>	<u>P</u>	<u>P</u>	<u>P</u>	<u>P</u>
	<u>rquee</u>						

Zoning Category	<u>§</u>	<u>C-3-O</u>	<u>C-3-O-S</u>	<u>C-3-R</u>	<u>C-3-G</u>	<u>C-3-S</u>
	References					
RESIDENTIAL STAN	IDARDS ANI) USES				

Development Standar	<u>ds</u>						
<u>Usable Open Space [Per</u>	<u>§§ 135, 136</u>	At least 36 squ	At least 36 square feet if private, and 48 square feet per dwelling unit if				
<u>Dwelling Unit]</u>		common.	<u>common.</u>				
Residential Parking	<u>§§ 151, 161</u>		l. P up to one spo			per unit,	
Requirements		subject to the	criteria of Sectio	n 151.1(f). NP a	<u>bove.</u>		
Rear Yard Setback	<u>§§ 130, 134</u>		al depth lot dept				
			ng a dwelling un	it and each succe	eeding story. Ex	<u>ceptions are</u>	
		permitted by §					
Residential Conversion,	<u>§ 317</u>	Loss of 1-2 un	its mandatory D	R/Loss of 3 or m	ore units C		
<u>Demolition, or Merger</u>							
<u>Use Characteristics</u>	8 102	T p	n			T n	
Single Room Occupancy	<u>§ 102</u>	<u>P</u>	<u>P</u>	<u>P</u>	<u>P</u>	<u>P</u>	
Student Housing	<u>§ 102</u>	<u>P</u>	<u>P</u>	<u>P</u>	<u>P</u>	<u>P</u>	
	·						
Residential Uses							
Residential Density,	<u>§ 207</u>		it. Density is reg				
<u>Dwelling Units</u>		required setbacks, exposure, and open space of each development lot.					
Senior Housing	<u>§§ 102,</u>	No density limit. Density is regulated by the permitted height and bulk, and					
	202.2(f)		ecks, exposure, a				
			<u>velopment meets</u> 02.2(f)(1)(D)(iv),			2.2(f)(1),	
		<u>except for § 20</u>)2.2(J)(1)(D)(iv),	retatea to tocat	<u>on.</u>		
Residential Density,	<u>§ 208</u>		it. Density is reg				
Group Housing		<u>required setba</u>	cks, exposure, a	<u>nd open space oj</u>	<u>each developme</u>	ent lot.	
<u>Homeless Shelter</u>	<u>§§102, 208</u>	<u>P</u>	<u>P</u>	<u>P</u>	<u>P</u>	<u>P</u>	
Zoning Category	<u>§</u>	<u>C-3-0</u>	C-3-O-S	C-3-R	<u>C-3-G</u>	C-3-S	
	References						
NON-RESIDENTIAL	L STANDARL	OS AND USES					
Development Standar	<u>ds</u>						
Off-Street Parking,	<u>§§ 150, 151,</u>	None Required	d. Maximums se	t in Planning Co	de Section 151.1		
Use Size Limits	<u>§ 121.6</u>	C required for	· single retail use	e over 90,000 gra	oss square feet.	Single Retail	
			of 120,000 gros		-		
			tockkeeping Unit			5% of its total	
		sales floor area to the sale of non-taxable merchandise are NP					

	<u>References</u>								
NON-RESIDENTIAL STANDARDS AND USES									
Development Standards									
Off-Street Parking,	<u>§§ 150, 151,</u>	None Required	l. Maximums set	in Planning Coa	le Section 151.1				
<u>Use Size Limits</u>	<u>§ 121.6</u>	C required for single retail use over 90,000 gross square feet. Single Retail Uses in excess of 120,000 gross square feet that sell groceries; contain more than 20,000 Stockkeeping Units (SKUs); and devote more than 5% of its total sales floor area to the sale of non-taxable merchandise are NP							
Ground Floor Ceiling Heights	§ 145.1(c)(4)	Required minir	num floor-to-floo	or height of 14 fe	et, as measured f	from grade			
Commercial Use Char	acteristics								
<u>Drive-up Facility</u>	<u>§ 102</u>	<u>NP</u>	<u>NP</u>	<u>NP</u>	<u>NP</u>	<u>NP</u>			
	_								

Supervisor Wiener

24

25

4	<u>Formula Retail</u>	<u>§§102, 303.1</u>	<u>P</u>	<u>P</u>	<u>P</u>	<u>P(7)</u>	<u>P</u>			
1	<u>Open Air Sales</u>	<u>§ 102</u>	<u>P</u>	<u>P</u>	<u>P</u>	<u>P</u>	<u>P</u>			
2	Outdoor Activity Area	<u>§ 102</u>	<u>P</u>	<u>P</u>	<u>P</u>	<u>P</u>	<u>P</u>			
۷	Walk-up Facility	<u>§ 102</u>	<u>P(1)</u>	<u>P(1)</u>	<u>P(1)</u>	<u>P(1)</u>	<u>P(1)</u>			
3	<u>Waterborne Commerce</u>	<u>§ 102</u>	<u>NP</u>	<u>NP</u>	<u>NP</u>	<u>NP</u>	<u>NP</u>			
Ū	Agricultural Use Category									
4	Agricultural Uses*	§§ 102, 202.2(c)	<u>P</u>	<u>P</u>	<u>P</u>	<u>P</u>	<u>P</u>			
5	<u>Greenhouse</u>	§§ 102, 202.2(c)	<u>NP</u>	<u>NP</u>	<u>NP</u>	<u>NP</u>	<u>P</u>			
6	Automotive Use Categ		•							
	Automotive Repair	<u>§ 102</u>	<u>NP</u>	<u>NP</u>	<u>NP</u>	<u>NP</u>	<u>P</u>			
7	Automotive Sale/Rental	<u>§ 102</u>	<u>P(5)</u>	<u>P(5)</u>	<u>P(5)</u>	<u>P(4)</u>	<u>P(4)</u>			
8	<u>Automotive Service</u> Station	<u>§§ 102,</u> 202.2(b)	<u>NP</u>	<u>NP</u>	<u>NP</u>	<u>P</u>	<u>P</u>			
9	Automotive Wash	§§ 102, 202.2(b)	<u>NP</u>	<u>NP</u>	<u>NP</u>	<u>C</u>	<u>C</u>			
10	Gas Station	§§ 102, 202.2(b), 187.1, 228	<u>NP</u>	<u>NP</u>	<u>NP</u>	<u>P</u>	<u>P</u>			
11	Parking Garage, Private	<u>§ 102</u>	<u>C</u>	<u>C</u>	<u>C</u>	<u>C</u>	<u>C</u>			
	Parking Garage, Public	§ 102	<u>C</u>	<u>C</u>	<u>C</u>	<u>C</u>	<u>C</u>			
12	Parking Lot, Private	<u>§§ 102, 142,</u> 156	<u>NP</u>	<u>NP</u>	<u>NP</u>	<u>NP</u>	<u>C</u>			
13 14	Parking Lot, Public	§§ 102, 142, 156	<u>NP</u>	<u>NP</u>	<u>NP</u>	<u>NP</u>	<u>C</u>			
15	Service, Motor Vehicle Tow	<u>§ 102</u>	<u>NP</u>	<u>NP</u>	<u>NP</u>	<u>NP</u>	<u>NP</u>			
4.0	Service, Parcel Delivery	<u>§ 102</u>	<u>C</u>	<u>C</u>	<u>C</u>	<u>C</u>	<u>P</u>			
16	Services, Ambulance	<u>§ 102</u>	<u>NP</u>	<u>NP</u>	<u>NP</u>	<u>C</u>	<u>P</u>			
17	Vehicle Storage Garage	<u>§ 102</u>	<u>NP</u>	<u>NP</u>	<u>NP</u>	<u>C</u>	<u>P</u>			
17	Vehicle Storage Lot	<u>§§ 102, 142</u>	<u>NP</u>	<u>NP</u>	<u>NP</u>	<u>NP</u>	<u>C</u>			
18	Entertainment, Arts an	nd Recreation	Use Category	,						
19	Entertainment Arts and Recreation Uses*	<u>§ 102</u>	<u>P</u>	<u>P</u>	<u>P</u>	<u>P</u>	<u>P</u>			
	Entertainment, Outdoor	<u>§ 102</u>	<u>NP</u>	<u>NP</u>	<u>NP</u>	<u>NP</u>	<u>C</u>			
20	<u>Livery Stable</u>	<u>§ 102</u>	<u>NP</u>	<u>NP</u>	<u>NP</u>	<u>NP</u>	<u>NP</u>			
	Open Recreation Area	<u>§ 102</u>	<u>NP</u>	<u>NP</u>	<u>NP</u>	<u>P</u>	<u>P</u>			
21	<u>Sports Stadium</u>	<u>§ 102</u>	<u>NP</u>	<u>NP</u>	<u>NP</u>	<u>NP</u>	<u>C</u>			
22	Industrial Use Catego	<u>ry</u>								
22	Industrial Uses*	<u>§ 102</u>	<u>NP</u>	<u>NP</u>	<u>NP</u>	<u>NP</u>	<u>NP</u>			
23	Manufacturing, Light	<u>§ 102</u>	<u>P</u>	<u>P</u>	<u>P</u>	<u>P</u>	<u>P</u>			
0	Institutional Use Cate	gory								
24	<u>Institutional Uses*</u>	<u>§§ 102,</u> 202.2(e)	<u>P</u>	<u>P</u>	<u>P</u>	<u>P</u>	<u>P</u>			
25	Child Care Facility	§ 102	<u>P</u>	<u>P</u>	<u>P</u>	<u>P</u>	<u>C</u>			
	<u>Hospital</u>	<u>§ 102</u>	<u>C</u>	<u>C</u>	<u>C</u>	<u>C</u>	<u>C</u>			
	Residential Care Facility	§ 102	<u>P</u>	<u>P</u>	<u>P</u>	<u>P</u>	<u>C</u>			
		1	<u> </u>	1 -	1 -	<u>. – </u>	ı —			

<u>Trade School</u>	<u>§ 102</u>	<u>NP</u>	<u>NP</u>	<u>NP</u>	<u>P</u>	<u>P</u>
Sales and Service Use	e Category					
Retail Sales and Service	§§ 102,	<u>P</u>	<u>P</u>	<u>P</u>	<u>P</u>	<u>P</u>
<u>Uses*</u>	202.2(a)		_	_	_	
Animal Hospital	<u>§ 102</u>	<u>NP</u>	<u>NP</u>	<u>NP</u>	<u>C</u>	<u>C</u>
<u>Hotel</u>	<u>§ 102</u>	<u>C</u>	<u>C</u>	<u>C</u>	<u>C</u>	<u>C</u>
<u>Kennel</u>	<u>§ 102</u>	<u>NP</u>	<u>NP</u>	<u>NP</u>	<u>NP</u>	<u>NP</u>
Massage Establishment	<u>§ 102</u>	<u>C</u>	<u>C</u>	<u>C</u>	<u>C</u>	<u>C</u>
<u>Mortuary</u>	<u>§ 102</u>	<u>NP</u>	<u>NP</u>	<u>NP</u>	<u>C</u>	<u>C</u>
<u>Motel</u>	§§ 102, 202.2(a)	<u>NP</u>	<u>NP</u>	<u>NP</u>	<u>C</u>	<u>C</u>
Storage, Self	<u>§ 102</u>	<u>NP</u>	<u>NP</u>	<u>C</u>	<u>C</u>	<u>P</u>
Tobacco Paraphernalia	<u>§ 102</u>	<u>C</u>	<u>C</u>	<u>C</u>	<u>C</u>	<u>C</u>
<u>Store</u>						
Non-Retail Sales and Service*	<u>§ 102</u>	<u>P(2)</u>	<u>P(2)</u>	<u>P(3)</u>	<u>P(2)</u>	<u>P(2)</u>
<u>Catering</u>	<u>§ 102</u>	<u>P</u>	<u>P</u>	<u>P</u>	<u>P</u>	<u>P</u>
<u>Design Professional</u>	<u>§ 102</u>	<u>P</u>	<u>P</u>	<u>P(3)</u>	<u>P</u>	<u>P</u>
<u>Laboratory</u>	<u>§ 102</u>	<u>P</u>	<u>P</u>	<u>P</u>	<u>P</u>	<u>P</u>
<u>Life Science</u>	<u>§ 102</u>	<u>P</u>	<u>P</u>	<u>P</u>	<u>P</u>	<u>P</u>
Storage, Commercial	<u>§ 102</u>	<u>NP</u>	<u>NP</u>	<u>NP</u>	<u>NP</u>	<u>NP</u>
Storage, Wholesale	<u>§ 102</u>	<u>NP</u>	<u>NP</u>	<u>NP</u>	<u>NP</u>	<u>P</u>
Wholesale Sales	<u>§ 102</u>	<u>P</u>	<u>P</u>	<u>P</u>	<u>P</u>	<u>P</u>
Utility and Infrastruc	ture Use Cat	egory				<u> </u>
<u>Utility and</u> <u>Infrastructure*</u>	<u>§ 102</u>	<u>NP</u>	<u>NP</u>	<u>NP</u>	<u>NP</u>	<u>NP</u>
<u>Internet Service</u> <u>Exchange</u>	<u>§ 102</u>	<u>C</u>	<u>C</u>	<u>C</u>	<u>C</u>	<u>C</u>
Public Transportation Facility	<u>§ 102</u>	<u>C</u>	<u>C</u>	<u>C</u>	<u>C</u>	<u>C</u>
<u>Utility Instillation</u>	<u>§ 102</u>	<u>C</u>	<u>C</u>	<u>C</u>	<u>P</u>	<u>P</u>
Wireless Telecommunications Service Facility	<u>§ 102</u>	<u>P(6)</u>	<u>P(6)</u>	<u>P(6)</u>	<u>P(6)</u>	<u>P(6)</u>

^{*} Not listed below

⁽¹⁾ C required if not recessed 3 feet

⁽²⁾C is required if at or below the ground floor

⁽³⁾P if located on the ground floor and offers on-site services to the general public. NP on the ground floor if it does not provide onsite services to the general public. C is required if the use is larger than 5,000 gross square feet in size or located above the ground floor. In the C-3-R District, in addition to the criteria set forth in Section 303, approval shall be given upon a determination that the use will not detract from the District's primary function as an area for comparison shopper retailing and direct consumer services.

⁽⁴⁾ C Required if operated on an open lot

⁽⁵⁾ Required to be in an enclosed building, NP if operated on open lot

(7) C required for Formula Retail on properties in the C-3-G District with frontage on Market Street, between 6th Street and the intersection of Market Street, 12th Street and Franklin Street.

4

5

6

7

8

9

10

11

12

13

14

15

16

17

18

19

20

21

22

23

24

25

SEC. 210.7 210.3. PDR DISTRICTS: PURPOSE

These *dD*istricts provide space for a wide variety of PDR (production, distribution, and repair) and other non-residential activities in districts where these uses are free from inherent economic and operational competition and conflicts with housing, large office developments, and large-scale retail, which are not permitted in these districts. Other uses that share operational characteristics with PDR uses are permitted in these districts, as they require large flexible spaces and prefer separation from intensive housing districts. PDR-zoned land is also an important reservoir of space in San Francisco for new and evolving industry and activity types that cannot be foreseen today and cannot practically function or compete for space in a typical downtown office or neighborhood commercial environment. Business and activities allowed in PDR Districts generally share a need for flexible operating space that features large open interior spaces, high ceilings, freight loading docks and elevators, floors capable of bearing heavy loads, and large (often uncovered exterior) storage areas. These uses are often not ideally compatible with housing for operational reasons, including the need for significant trucking and delivery activities, 24-hour operation, and emission of noise, odors, and vibrations. Importantly, PDR uses are limited in the amount of rent they can afford relative to office, retail, and residential uses, yet are important sectors of the City's economy.

SEC. 210.8. PDR-1-B District.: Light Industrial Buffer. The intent of this $d\underline{D}$ istrict is to create a buffer area between residential neighborhoods and light industrial areas, primarily in the Bayview Hunters Point neighborhood. Thus, this $d\underline{D}$ istrict prohibits residential uses and limits $d\underline{D}$ iffice, $d\underline{P}$ etail, and $d\underline{P}$ institutional uses. Generally, all other uses are permitted. This zone allows for less intensive production, distribution, and repair activities that will not compromise

1 the quality of life of nearby residents. These uses generate less external noise, odors, and 2 vibrations and engage in fewer trucking activities than those permitted in PDR-2 districts. 3 Uses in this *dD*istrict are generally conducted completely within enclosed structures. Smallscale rRetail and red Office uses are permitted, as are other activities that may serve well to 4 buffer existing residential neighborhoods from areas of concentrated industrial operations. In 5 6 considering any new land use not contemplated in this District, the Zoning Administrator shall 7 take into account the intent of this District as expressed in this Section and in the General 8 Plan. 9 SEC. 210.9. PDR-1-D: Design. The intention of this $d\underline{D}$ istrict is to retain and encourage lessintensive production, distribution, and repair businesses, especially the existing clusters of 10 11 design-related businesses. Thus, this dDistrict prohibits $\neq R$ esidential uses and θO ffice uses, and 12 limits, *Retail and *Institutional uses. Additionally, this *#District prohibits heavy industrial uses, 13 which generate external noise, odors, and vibrations and engage in frequent trucking 14 activities. Generally, all other uses are permitted. In considering any new land use not 15 contemplated in this District, the Zoning Administrator shall take into account the intent of this 16 District as expressed in this Section and in the General Plan. 17 SEC. 210.10. PDR-1-G: General. The intention of this &District is to retain and encourage 18 existing production, distribution, and repair activities and promote new business formation. Thus, this dDistrict prohibits ℓR esidential and dDffice uses, and limits ℓR etail and dDistrict prohibits ℓR esidential and dDffice uses, and limits ℓR etail and dDistrict prohibits dDistrict prohib 19 20 uses. Additionally, this $d\underline{D}$ istrict allows for more intensive production, distribution, and repair 21 activities than PDR-1-B and PDR-1-D but less intensive than PDR-2. Generally, all other uses 22 are permitted. In considering any new land use not contemplated in this District, the Zoning 23 Administrator shall take into account the intent of this District as expressed in this Section and in the General Plan. 24

SEC. 210.11. PDR-2: Core Production, Distribution, and Repair. The intent of this &District

is to encourage the introduction, intensification, and protection of a wide range of light and

contemporary industrial activities. Thus, this *dD*istrict, prohibits new housing, large office developments, large-scale retail, and the heaviest of industrial uses, such as incinerators. Generally, all other uses are permitted. The conservation of existing flexible industrial buildings is also encouraged. This These dDistricts permits certain non-industrial, nonresidential uses, including small-scale rRetail and rROffice, and similar uses that would not create conflicts with the primary industrial uses or are compatible with the operational characteristics of businesses in the area. Light industrial uses in these this dDistricts may be conducted entirely within an enclosed structure, partly within enclosed structures, or some functions may occur entirely in open areas. These uses may require trucking activity multiple times per day, including trucks with up to 18 wheels or more, and occurring at any time of the day or night. As part of their daily operations, PDR activities in these areas may emit noises, vibrations, odors, and other emissions, as permitted by law. Within the requirements of local, state, and federal health and safety regulations, and within the stipulation of this eCode, which may impose additional use size maximums and minimum distance requirements on certain activities, raw materials used for production, manufacturing, repair, storage, research, and distribution may be stored on site and may include chemical, biological, and other hazardous, explosive, or flammable materials. In considering any new land use not contemplated in this District, the Zoning Administrator shall take into account the intent of this District as expressed in this Section and in the General Plan.

<u>Table 210.3</u> **ZONING CONTROL TABLE FOR PDR DISTRICTS**

	§ References	<i>PDR-1-</i>	<i>PDR-1-</i>	<i>PDR-1-</i>	<i>PDR-2</i>
		<u>B</u>	<u>D</u>	<u>G</u>	
BUILDING STANDARDS					
Massing and Setbacks					
Height and Bulk Limits.	<u>§§ 102, 105,</u>	Varies. See	Height and B	Bulk Map.	
	<u>106, 132.1, 250-</u>				
	<u>252, 260, 270,</u>				

Supervisor Wiener **BOARD OF SUPERVISORS**

1

2

3

4

5

6

7

8

9

10

11

12

13

14

15

16

17

18

19

20

21

22

23

24

	<u>271.</u>					
Floor Area Ratio	§§ 102,123, 124			8-foot height a		
				<u>R-foot height a</u>		
				<u>t height distri</u> , or 7.5 to 1 in		
		district over	_	, 01 7.3 to 1 th	<u>i a neigni</u>	
Front, Rear, and Side Setbacks	§§ 130, 132,	Not Require				
Trem, New, and side services	133, 134	1101 Itequire	<u> </u>			
Street Frontage and Public Realm						
Streetscape and Pedestrian	<u>§ 138.1</u>	<u>Required</u>				
<u>Improvements (Street Trees)</u>						
<u>Ground Floor Standards</u>	<u>§ 145.5</u>	Ground floor spaces with a minimum of 17 feet				
	0.145.4	floor-to-floo			7	
Street Frontage, Required Ground Floor Commercial	<u>§ 145.4</u>	As specified in § 145.4, certain streets and districts are required to have "active				
Commercial		commercial	_	iave active		
Street Frontage, Parking and Loading	§ 155(r)	·	l in § 155(r)			
access restrictions	3 155(1)	115 Specifica	v v v 3 155(1)			
Artworks and Recognition of Artists and	<u>§ 429</u>	Not Require	<u>ed</u>			
<u>Architects</u>						
<u>Miscellaneous</u>						
Large Lot Subdivision	<u>§ 121.9</u>			ing, or perfort		
				<u>el that is equa</u>		
				<u>ire feet, into o</u>	<u>ne or</u>	
	,		er parcels req	,	/	
Large Project Review	<u>n/a</u>	<u>n/a</u>	<u>n/a</u>	<u>n/a</u>	<u>n/a</u>	
Planned Unit Development*	§ 304	<u>C</u>	<u>C</u>	<u>C</u>	<u>C</u>	
Awnings, Canopy or Marquee	<u>§§ 136, 136.1</u>	<u>P</u>	<u>P</u>	<u>P</u>	<u>P</u>	
<u>Signs</u>	<u>§ 607</u>	As permitte	d by Section §	<u> 607</u>		

^{*} Residential Uses are not permitted

Zoning Category	§ References	<i>PDR-1-</i>	<i>PDR-1-</i>	<i>PDR-1-</i>	<i>PDR-2</i>				
		<u>B</u>	<u>D</u>	<u>G</u>					
RESIDENTIAL STANDARDS &USES									
		_	_	_					
Development Standards									
Usable Open Space [Per Dwelling Unit]	<u>§§ 135, 136</u>	<u>N/A</u>	<u>N/A</u>	<u>N/A</u>	<u>N/A</u>				
Residential Parking Requirements	<u>§§ 151.1, 161</u>	<u>N/A</u>	<u>N/A</u>	<u>N/A</u>	<u>N/A</u>				
Residential Conversion, Demolition, or	§ 317	Loss of 1-2	units mandat	ory DR/Loss o	of 3 or				
<u>Merger</u>		more units	<u>C</u>						
<u>Use Characteristics</u>									
Single Room Occupancy	<u>§ 102</u>	<u>NP</u>	<u>NP</u>	<u>NP</u>	<u>NP</u>				
Student Housing	<u>§ 102</u>	<u>NP</u>	<u>NP</u>	<u>NP</u>	<u>NP</u>				
Residential Uses	·								
Dwelling Units	<u>§ 102</u>	<u>NP</u>	<u>NP</u>	<u>NP</u>	<u>NP</u>				
Senior Housing	§§ 102, 202.2(f)	<u>NP</u>	<u>NP</u>	<u>NP</u>	<u>NP</u>				

Group Housing	<u>§ 208</u>	<u>NP</u>	<u>NP</u>	<u>NP</u>	<u>NP</u>
<u>Homeless Shelter</u>	<u>§§102, 208</u>	<u>NP</u>	<u>NP</u>	<u>NP</u>	<u>NP</u>
	1	T	1	1	
Zoning Category	§ References	<u>PDR-1-</u>	<u>PDR-1-</u>	<u>PDR-1-</u>	<u>PDR-2</u>
		<u>B</u>	<u>D</u>	<u>G</u>	
NON-RESIDENTIAL USES & ST	<u>ANDARDS</u>				
<u>Development Standards</u>		I	T		I
Off-Street Parking	<u> §§ 150, 151,</u> <u>151.1</u>	Parking	None Requi Maximums		<u>Parking</u>
	<u>131.1</u>	<u>required</u> <u>per</u>	Planning Co		<u>required</u> per
		<u>Section</u>	<u>151.1</u>	out Seemen	<u>Section</u>
		<u>151.</u>			<u>151.</u>
Use Size Limits for Retail Sales and	§ 210.3(a)	See Chart	5,000	2,500	See
Service Uses		210.3A	gross	gross	Chart
			<u>square</u>	<u>square feet</u>	<u>210.3A</u>
			<u>feet per</u>	per lot, see	
			<u>lot, see</u> <u>reference</u>	<u>reference</u> (9) below	
			(10) below	(9) below	
Use Size Limits for Non-Retail Sales and	§ 210.3(a)	See Chart	n/a	<u>n/a</u>	<u>See</u>
<u>Service Uses</u>		<u>210.3A</u>			<u>Chart</u>
					<u>210.3A</u>
PDR Building Replacement	<u>§ 230</u>			nousing PDR	
		in Section 2	ires replacement PDR buildings as		s specified
Commercial Use Characteristics		in Section 2	<u>30</u>		
Drive-up Facility	<u>§ 102</u>	<u>P</u>	<u>P</u>	<u>P</u>	<u>P</u>
Formula Retail	§§ 102, 303.1,			<u>P</u>	P(17)
		<u>P(17)</u>	<u>P</u>	<u>P</u>	I(I/)
	<u>786</u>				
	<u>786</u> <u>§ 102</u>	<u>P</u>	<u>P</u>	<u>P</u>	<u>P</u>
Open Air Sales Outdoor Activity Area	786 § 102 § 102	<u>P</u> <u>P</u>	<u>P</u> <u>P</u>	<u>P</u> <u>P</u>	<u>P</u> <u>P</u>
Outdoor Activity Area Small Enterprise Workspace	786 § 102 § 102 § 8 102, 202.2(g)	<u>P</u> <u>P</u> <u>NP</u>	<u>P</u> <u>P</u> <u>P</u>	<u>P</u> <u>P</u> <u>P</u>	<u>P</u> <u>P</u> <u>NP</u>
Outdoor Activity Area Small Enterprise Workspace Walk-up Facility	786 § 102 § 102 §§ 102, 202.2(g) § 102	<u>P</u> <u>P</u> <u>NP</u> <u>P</u>	<u>P</u> <u>P</u> <u>P</u> <u>P</u>	<u>P</u> <u>P</u> <u>P</u> <u>P</u>	<u>P</u> <u>P</u> <u>NP</u> <u>P</u>
Outdoor Activity Area Small Enterprise Workspace Walk-up Facility Waterborne Commerce	786 § 102 § 102 § 8 102, 202.2(g)	<u>P</u> <u>P</u> <u>NP</u>	<u>P</u> <u>P</u> <u>P</u>	<u>P</u> <u>P</u> <u>P</u>	<u>P</u> <u>P</u> <u>NP</u>
Outdoor Activity Area Small Enterprise Workspace Walk-up Facility Waterborne Commerce Agricultural Use Category	786 § 102 § 102 §§ 102, 202.2(g) § 102 § 102	P P NP P NP	P	P	<u>P</u> <u>P</u> <u>NP</u> <u>P</u> <u>P</u>
Outdoor Activity Area Small Enterprise Workspace Walk-up Facility Waterborne Commerce Agricultural Use Category Agricultural Uses*	786 § 102 § 102 §§ 102, 202.2(g) § 102	<u>P</u> <u>P</u> <u>NP</u> <u>P</u>	<u>P</u> <u>P</u> <u>P</u> <u>P</u>	<u>P</u> <u>P</u> <u>P</u> <u>P</u>	<u>P</u> <u>P</u> <u>NP</u> <u>P</u>
Outdoor Activity Area Small Enterprise Workspace Walk-up Facility Waterborne Commerce Agricultural Use Category Agricultural Uses* Automotive Use Category	786 \$ 102 \$ 102 \$\$ 102, 202.2(g) \$ 102 \$ 102 \$ 102	P	P	P	P
Outdoor Activity Area Small Enterprise Workspace Walk-up Facility Waterborne Commerce Agricultural Use Category Agricultural Uses* Automotive Use Category	786 \$ 102 \$ 102 \$ 102, 202.2(g) \$ 102 \$ 102 \$ 102 \$ 102 \$ 102, 202.2(c)	P P NP P NP	P	P	<u>P</u> <u>P</u> <u>NP</u> <u>P</u> <u>P</u>
Outdoor Activity Area Small Enterprise Workspace Walk-up Facility Waterborne Commerce Agricultural Use Category Agricultural Uses* Automotive Use Category Automotive Uses*	786 \$ 102 \$ 102 \$\$ 102, 202.2(g) \$ 102 \$ 102 \$ 102 \$ 102, 202.2(c) \$\$ 102, 202.2(b, 142)	P	P	P	<u>P</u> <u>P</u> <u>P</u> <u>P</u> <u>P</u> <u>P</u> <u>P</u> <u>P</u>
Outdoor Activity Area Small Enterprise Workspace Walk-up Facility Waterborne Commerce Agricultural Use Category	786 \$ 102 \$ 102 \$ 102, 202.2(g) \$ 102 \$ 102 \$ 102 \$ 102 \$ 102, 202.2(c)	P P NP P NP P NP P(3)	P	P	<u>P</u>
Outdoor Activity Area Small Enterprise Workspace Walk-up Facility Waterborne Commerce Agricultural Use Category Agricultural Uses* Automotive Use Category Automotive Uses* Automotive Repair Automotive Sale/Rental	786 \$ 102 \$ 102 \$ 102, 202.2(g) \$ 102 \$ 102 \$ 102, 202.2(c) \$ 102, 202.2(b, 142) \$ 102	P P NP P NP P NP P(3) P	P P P P NP P P P P P(4)	P	<u>P</u>
Outdoor Activity Area Small Enterprise Workspace Walk-up Facility Waterborne Commerce Agricultural Use Category Agricultural Uses* Automotive Use Category Automotive Uses* Automotive Repair	786 \$ 102 \$ 102 \$ 102, 202.2(g) \$ 102 \$ 102 \$ 102, 202.2(c) \$ \$ 102, 202.2(b, 142) \$ 102 \$ 102 \$ 102	P P NP P NP P NP P(3)	P P P P NP P P	P	<u>P</u>
Outdoor Activity Area Small Enterprise Workspace Walk-up Facility Waterborne Commerce Agricultural Use Category Agricultural Uses* Automotive Use Category Automotive Uses* Automotive Repair Automotive Sale/Rental Automotive Service Station	786 \$ 102	P	P P P P NP P P P P P P P P P P P P P P P P P P P	P	P P
Outdoor Activity Area Small Enterprise Workspace Walk-up Facility Waterborne Commerce Agricultural Use Category Agricultural Uses* Automotive Use Category Automotive Uses* Automotive Repair Automotive Sale/Rental Automotive Wash Gas Station	786 \$ 102	P	P P P P NP P <	P	P P
Outdoor Activity Area Small Enterprise Workspace Walk-up Facility Waterborne Commerce Agricultural Use Category Agricultural Uses* Automotive Use Category Automotive Uses* Automotive Repair Automotive Sale/Rental Automotive Service Station Automotive Wash Gas Station Parking Garage, Private	786 \$ 102	P	P P P P NP P P P(4) P P P C	P	P P P P P P P P P P P P P P P P P C
Outdoor Activity Area Small Enterprise Workspace Walk-up Facility Waterborne Commerce Agricultural Use Category Agricultural Uses* Automotive Use Category Automotive Uses* Automotive Repair Automotive Sale/Rental Automotive Wash Gas Station	786 \$ 102	P	P P P P NP P <	P	P P

Supervisor Wiener

	Parking Lot, Public	§§ 102, 142, 156	<u>C</u>	<u>NP</u>	<u>C</u>	<u>C</u>
1	Service, Motor Vehicle Tow	<u>§ 102</u>	<u>P</u>	<u>P</u>	<u>P</u>	<u>P</u>
2	Entertainment and Recreation Use	Category				
2	Entertainment and Recreation Uses*	§ 102	<u>P</u>	<u>P</u>	<u>P</u>	<u>P</u>
3	Entertainment, General	<u>§ 102</u>	<u>P(5)</u>	<u>P</u>	<u>P</u>	<u>P</u>
O	Entertainment, Nighttime	<u>§ 102</u>	<u>P(5)</u>	<u>P</u>	<u>P</u>	<u>P</u>
4	Entertainment, Outdoor	<u>§ 102</u>	<u>NP</u>	<u>P</u>	<u>P</u>	<u>P</u>
	<u>Livery Stable</u>	<u>§ 102</u>	<u>NP</u>	<u>P</u>	<u>P</u>	<u>P</u>
5	<u>Movie Theater</u>	§ 102, 202.4	<u>P(6)</u>	<u>P(6)</u>	<u>P(6)</u>	<u>P(6)</u>
•	Sports Stadium	<u>§ 102</u>	<u>NP</u>	<u>C</u>	<u>C</u>	<u>C</u>
6	Industrial Use Category					
7	<u>Auto Wrecking</u>	§§ 102, 202.2(d)	<u>NP</u>	<u>NP</u>	<u>NP</u>	<u>C</u>
•	<u>Automobile Assembly</u>	§§ 102, 202.2(d)	<u>NP</u>	<u>C</u>	<u>C</u>	<u>P</u>
8	Food Fiber and Beverage Processing 1	§§ 102, 202.2(d)	<u>NP</u>	<u>P</u>	<u>P</u>	<u>P</u>
	Food Fiber and Beverage Processing 2	§§ 102, 202.2(d)	<u>NP</u>	<u>C</u>	<u>C</u>	<u>C</u>
9	<u>Grain Elevator</u>	§§ 102, 202.2(d)	<u>NP</u>	<u>P</u>	<u>NP</u>	<u>P</u>
4.0	<u>Hazardous Waste Facility</u>	§§ 102, 202.2(d)	<u>NP</u>	<u>NP</u>	<u>NP</u>	<u>C</u>
10	<u>Junkyard</u>	§§ 102, 202.2(d)	<u>NP</u>	<u>NP</u>	<u>NP</u>	<u>P</u>
11	<u>Livestock Processing 1</u>	§§ 102, 202.2(d)	<u>NP</u>	<u>NP</u>	<u>NP</u>	<u>C</u>
1.1	<u>Livestock Processing 2</u>	§§ 102, 202.2(d)	<u>NP</u>	<u>NP</u>	<u>NP</u>	<u>NP</u>
12	Manufacturing 1, Heavy	§§ 102, 202.2(d)	<u>NP</u>	<u>C</u>	<u>C</u>	<u>C</u>
	Manufacturing 2 Heavy	§§ 102,202.2(d)	<u>NP</u>	<u>NP</u>	<u>C</u>	<u>C</u>
13	Manufacturing 3, Heavy	§§ 102, 202.2(d)	<u>NP</u>	<u>NP</u>	<u>NP</u>	<u>C</u>
	Manufacturing, Light	§§ 102, 202.2(d)	<u>P(5)</u>	<u>P</u>	<u>P</u>	<u>P</u>
14	Ship Yard	§§ 102, 202.2(d)	<u>NP</u>	<u>NP</u>	<u>NP</u>	<u>C</u>
4.5	Metal Workshop	§§ 102, 202.2(d)	<u>NP</u>	<u>P</u>	<u>P</u>	<u>P</u>
15	Storage Yard	§§ 102, 202.2(d)	<u>P(5)</u>	<u>P</u>	<u>P</u>	<u>P</u>
16	Storage, Volatile Materials	§§ 102, 202.2(d)	<u>NP</u>	<u>NP</u>	<u>NP</u>	<u>C</u>
10	Truck Terminal	§§ 102, 202.2(d)	<u>NP</u>	<u>P</u>	<u>P</u>	<u>P</u>
17	Institutional Use Category	0.102	N/D		ND	l ND
	Child Care Facility	<u>§ 102</u>	<u>NP</u>	<u>P</u>	<u>NP</u>	<u>NP</u>
18	Community Facility	<u>§ 102</u>	<u>P</u>	<u>P</u>	<u>P</u>	<u>P</u>
40	Community Facility, Private	<u>§ 102</u>	<u>P</u>	<u>P</u>	<u>P</u>	<u>P</u>
19	Hospital	§ 102 § 102	<u>NP</u>	<u>NP</u>	<u>NP</u>	<u>NP</u>
20	Job Training Medical Councilio Dispenses		<u>P(7)</u>	<u>P(7)</u>	<u>P(7)</u>	<u>P(7)</u>
20	Medical Cannabis Dispensary Philanthropic Admin. Services	§§ 102, 202.2(e) § 102	NP NP	NP NP	NP NP	NP NP
21	Post-Secondary Ed. Institution	§ 102 § 102	<u>NF</u> <u>P(7)</u>	P(7)	NP NP	NP NP
	Public Facilities	§ 102 § 102	<u>F(7)</u> <u>C</u>	<u>F(7)</u> <u>C</u>	<u>NF</u> <u>C</u>	<u>NF</u> <u>C</u>
22	Religious Institution	§ 102 § 102	<u>P(7)</u>	<u>P(7)</u>	<u>C</u> <u>P(7)</u>	<u>C</u> <u>P(7)</u>
00	Residential Care	§ 102 § 102	<u>P(7)</u> <u>NP</u>	<u>NP</u>	<u>NP</u>	<u>NP</u>
23	School	§ 102	<u>P(7)</u>	<u>P(7)</u>	<u>NP</u>	NP NP
24	Social Service or Philanthropic Facility	§ 102 § 102	<u>P(5)</u>	<u>P(8)</u>	<u>P(8)</u>	P(5)
4	Trade School	§ 102	P(7)	P(7)	P(7)	$\frac{P(3)}{P(7)}$
25	Sales and Service Use Category	<u>n</u>	<u> </u>	-111	- 1//	1 -1//
	Retail Sales and Service Uses*	§§ 102, 202.2(a)	<u>P(1)</u>	<u>P(10)</u>	<u>P(9)</u>	<u>P(1)</u>
	Adult Business	§ 102 § 102	NP	<u>P</u>	<u>P</u>	<u>P</u>
	Supervisor Wiener	<u>X 102</u>	111			<u> </u>

	Animal Hospital	<u>§ 102</u>	<u>P</u>	<u>P</u>	<u>P</u>	<u>P</u>
1	Cat Boarding	<u>§ 102</u>	<u>P</u>	<u>P</u>	<u>P</u>	<u>P</u>
2	Grocery Store, General	§§ 102, 202.3	<u>P(1)</u>	<u>P(13)</u>	<u>P(12)</u>	<u>P(1)</u>
2	<u>Gym</u>	<u>§ 102</u>	<u>P(1)</u>	<u>P(13)</u>	<u>P(12)</u>	<u>P(1)</u>
3	<u>Hotel</u>	<u>§ 102</u>	<u>NP</u>	<u>NP</u>	<u>NP</u>	<u>NP</u>
O	<u>Kennel</u>	<u>§ 102</u>	<u>NP</u>	<u>P</u>	<u>P</u>	<u>P</u>
4	Massage Establishment	<u>§ 102</u>	<u>C</u>	<u>C</u>	<u>C</u>	<u>C</u>
	Massage, Foot/Chair	<u>§ 102</u>	<u>P</u>	<u>P</u>	<u>P</u>	<u>P</u>
5	<u>Mortuary</u>	<u>§ 102</u>	<u>P</u>	<u>NP</u>	<u>P</u>	<u>P</u>
•	<u>Motel</u>	§§ 102, 202.2(a)	<u>NP</u>	<u>NP</u>	<u>NP</u>	<u>NP</u>
6	<u>Services, Health</u>	<u>§ 102</u>	<u>P(3)</u>	<u>P(8)</u>	<u>P(8)</u>	<u>P(5)</u>
7	Storage, Self	<u>§ 102</u>	<u>NP</u>	<u>NP</u>	<u>NP</u>	<u>NP</u>
,	<u>Trade Shop</u>	<u>§ 102</u>	<u>P(11)</u>	<u>P</u>	<u>P</u>	<u>P</u>
8	Non-Retail Sales and Service*	<u>§ 102</u>	<u>P(2)</u>	<u>NP(14)</u>	<u>NP(14)</u>	<u>P(2)</u>
O	<u>Catering</u>	<u>§ 102</u>	<u>P(5)</u>	<u>P</u>	<u>P</u>	<u>P</u>
9	<u>Laboratory</u>	<u>§ 102</u>	<u>P(16)</u>	<u>P</u>	<u>P</u>	<u>P</u>
	<u>Life Science</u>	<u>§ 102</u>	<u>NP</u>	<u>NP</u>	<u>NP</u>	<u>NP</u>
10	<u>Services, Business</u>	<u>§ 102</u>	<u>P</u>	<u>P</u>	<u>P</u>	<u>P</u>
	Storage, Commercial	<u>§ 102</u>	<u>P(5)</u>	<u>P</u>	<u>P</u>	<u>P</u>
11						
12	Storage, Wholesale	<u>§ 102</u>	<u>P(5)</u>	<u>P</u>	<u>P</u>	<u>P</u>
12	Trade Office	<u>§ 102</u>	<u>P</u>	<u>P</u>	<u>P</u>	<u>P</u>
13	Wholesale Sales	<u>§ 102</u>	<u>P(5)</u>	<u>P</u>	<u>P</u>	<u>P</u>
.0	Utility and Infrastructure Use Categ					
14	Community Recycling Center	<u>§ 102</u>	<u>NP</u>	<u>NP</u>	<u>P</u>	<u>P</u>
	Internet Service Exchange	<u>§ 102</u>	<u>C</u>	<u>C</u>	<u>C</u>	<u>C</u>
15	<u>Power Plant</u>	<u>§ 102</u>	<u>NP</u>	<u>NP</u>	<u>C</u>	<u>C</u>
4.0	Public Transportation Facility	<u>§ 102</u>	<u>NP</u>	<u>C</u>	<u>C</u>	<u>C</u>
16	Public Utilities Yard	<u>§ 102</u>	<u>P(5)</u>	<u>P</u>	<u>P</u>	<u>P</u>
17	<u>Utility Instillation</u>	<u>§ 102</u>	<u>C</u>	<u>P</u>	<u>P</u>	<u>P</u>
1 /	Wireless Telecommunications Facility	<u>§ 102</u>	<u>C</u>	<u>P(15)</u>	<u>P(15)</u>	<u>P(15)</u>

18 * not listed below

20

(1) See Chart 210.3A

9 <u>(2) See Chart 210.3A</u>

- (3) NP above 7,500 Gross Square Feet
 - (4) Required to be in an enclosed building, NP if operated on open lot
- 21 (5) NP above 5000 Gross Square Feet
 - (6) More than 3 screens NP
- 22 (7) NP above 20,000 Gross Square Feet. Housing is not permitted
 - (8) C if above 5,000 Gross Square Feet
- 23 (9) In this District, all uses with this reference number are limited to a cumulative total of 2,500 Gross Square Feet per lot
- 24 (10) In this District, all uses with this reference number are limited to a cumulative total of 5,000 Gross Square Feet per lot
- 25 (11) Printing shop and newspaper publication limited to 5,000 Gross Square Feet
 - (12)C required if larger than 2,500 Gross Square Feet per lot; Gyms greater than 2,500 Gross Square Feet must include equipment and space for weight-lifting and cardio-vascular activities.
 - (13)C required if larger than 5,000 Gross Square Feet per lot; Gyms greater than 5,000 Gross Square Feet must Supervisor Wiener

	include equipment and space for weight- lifting and cardio- vascular activities.
1	(14) NP unless in a designated landmark; P in A designated landmark.
_	(15) C required if taller than 25 feet above roof, grade or height limit depending on site or if within 1000 feet of
2	an R District and includes a parabolic antenna with a diameter in excess of three meters or a composite diameter
	of antennae in excess of six meters. See definition in 102 for more information.
3	(16) NP Above 2500 Gross Square Feet
	(17) C required for properties within the Third Street Formula Retail Restricted Use District (§786), which
4	includes properties fronting Third Street between Williams Avenue and Paul Street.

SEC. 210.3A

In order to preserve land and building space for light industrial activities, non-accessory retail and office uses that exceed the square footage stated in the table below shall not be permitted in PDR-1-B and PDR-2 Districts. The use area shall be measured as the occupied floor area of all retail or offices activities on a lot that have a (1) or (2) in the respective zoning district's use control column in Table 210.3 (Zoning Control Table for PDR Districts). Additionally, a cumulative use size maximum applies in PDR-1-B and PDR-2 Districts, such that the combined floor area of any and all uses permitted by Table 210.3 with a (1) or (2) in the respective zoning district's use control column may not exceed the limits stated in the table below for any given lot.

These use size maximum limits shall not apply to accessory uses, as defined in Section 204.3 of this Code.

Table 210.3A

<u>District</u>	Limit, All Uses in Chart 210 3 followed by a (1)		Total Size Maximum. All Uses in Chart 210.3 followed by a (1) or (2) Combined
<u>PDR-1-B</u>	2,500 sq. ft.	5,000 sq. ft.	7,500 sq. ft.
PDR-2	<u>2,500 sq. ft.</u>	5,000 sq. ft.	<u>5,000 sq. ft.</u>

SEC. 210.4. C-M DISTRICTS: HEAVY COMMERCIAL.

These districts provide a limited supply of land for certain heavy commercial uses not permitted in other commercial districts. There is an emphasis upon wholesaling and business services, and some

1	light manufacturing and processing are also permitted though limited in most cases to less than an
2	entire building. In recognition of the potentially adverse effects of these heavy uses and the proximity of
3	these districts to residential and other commercial areas, standards are imposed as to enclosure within
4	buildings and screening of outdoor uses.
5	SEC. 212. ADDITIONAL REQUIREMENTS FOR USES IN CERTAIN C AND M DISTRICTS.
6	In the following C and M Districts, the permitted uses indicated in Sections 215 through 227
7	shall be subject to the additional requirements contained in this Section 212.
8	(a) Uses in Enclosed Buildings. In C-2 Districts, all permitted uses, and all storage,
9	servicing, fabricating, processing or repair uses accessory thereto, shall be conducted within enclosed
10	buildings, with the exceptions of:
11	(1) Those uses indicated by an asterisk (*) in the column for the district;
12	(2) Accessory off-street parking and loading areas where permitted;
13	(3) Accessory outdoor dining areas where permitted;
14	(4) Accessory recreation areas where permitted; and,
15	(5) Mobile Food Facilities as defined in Section 102.34.
16	(b) Drive-up Facilities. In C-3 Districts, a Drive-up Facility, as defined in Section 790.30 of
17	this Code, shall not be permitted.
18	(c) Required Ground-floor Commercial Frontage in C-3 Districts.
19	(1) Purpose. The purpose of this section is to assure continuity of retail and consumer
20	service uses in the C-3-R District, and in other important commercial streets in C-3 Districts.
21	(2) Applicability.
22	(A) In the C-3-R District, along any block frontage that is entirely within such
23	district or partly in such district and partly in the C-3-O District, where such block frontage faces a
24	street 40 feet or more in width;
25	(B) On building frontages facing Destination Alleyways, as defined in the

Downtown Streetscape Plan;

1	(C) Along any street frontage facing Market Street in all C-3 Districts except
2	the Van Ness and Market Downtown Residential Special Use District.
3	(3) Controls.
4	(A) Ground Story. Permitted uses listed in Sections 218 and 221 shall be
5	located facing such street in the ground story of any building. At least 1/2 the total width of any new or
6	reconstructed building, parallel to and facing such street, shall be devoted at the ground story to
7	entrances, show windows or other displays of such uses.
8	(B) All Levels. All other permitted uses shall be located either on stories above
9	or below the ground story or at a distance of not less than 20 feet behind each street frontage at the
10	ground story. No more than 1/3 the width of any lot, parallel to and facing such street, shall be devoted
11	to entrances to such other permitted uses.
12	(d) Hazardous, Noxious, or Offensive Uses Prohibited. No use listed as permitted in any C
13	District or M-1 District shall include any use that is hazardous, noxious or offensive for reasons
14	described in Section 202(c) of this Code.
15	SEC. 213. USES PERMITTED IN C, M, AND PDR DISTRICTS.
16	(a) The uses listed in Sections 215 through 227 are permitted in C, M, and PDR Districts as
17	indicated by the following symbols in the respective columns for each district:
18	P: Permitted as a principal use in this district.
19	C: Subject to approval by the City Planning Commission as a conditional use in this district
20	as provided in Section 303 of this Code.
21	NA: This listing not applicable to this district, as the same use is listed subsequently for the
22	district with fewer restrictions.
23	Blank Space: Not permitted in this district.
24	(b) The Section titles are intended only as an aid to use of this Code and are not binding as to
25	interpretation of these Sections. In general, but not in all cases, uses that are more widely permitted in
	C, M, and PDR Districts are listed in earlier Sections. Uses listed in an earlier Section shall not

Page 219

Supervisor Wiener

BOARD OF SUPERVISORS

- (c) Determinations as to the classification of uses not specifically listed shall be made in the manner indicated in Sections 202 and 307(a) of this Code.
- (d) Reference should be made to Sections 204 through 204.5 for regulations pertaining to accessory uses permitted for principal and conditional uses listed in Sections 215 through 227.
- (e) Reference should also be made to the other Articles of this Code containing provisions relating to definitions, off-street parking and loading, dimensions, areas and open spaces, nonconforming uses, height and bulk districts, signs, historic preservation, and other factors affecting the development and alteration of properties in these use districts.

SEC. 210.5. 210.4. M Districts: Industrial

SEC. 210.4. M-1 Districts: Light Industrial. These are one of two types of districts providing land for industrial development. In general, the M-1 Districts are more suitable for smaller industries dependent upon truck transportation, while the M-2 Districts are more suitable for larger industries served by rail and water transportation and by large utility lines. In M-1 Districts, most industries are permitted, but some with particularly noxious characteristics are excluded. The permitted industries have certain requirements as to enclosure, screening, and minimum distance from Residential Districts.

SEC. 210.6. M-2 Districts: Heavy Industrial. These <u>dDistricts</u> are the least restricted as to use and are located at the eastern edge of the City, separated from residential and commercial areas. The heavier industries are permitted, with fewer requirements as to screening and enclosure than in M-1 Districts, but many of these uses are permitted only as conditional uses or at a considerable distance from Residential Districts. Most of the land zoned M-2 is controlled by the Port of San Francisco.

Table 210.4

ZONING CONTROL TABLE FOR M DISTRICTS

•	3	
	_	

Zoning Category	§ References	<u>M-1</u>	<u>M-2</u>				
BUILDING STANDARDS							
Massing and Setbacks	Massing and Setbacks						
Height and Bulk Limits. (See Height and Bulk Map for specific property information)	<u>\$\$ 102, 105, 106, 250—</u> <u>252, 260, 261, 270, 271.</u>	Varies. See Height and Bulk District Maps					
Front, Rear, and Side Setbacks	§ § 130, 132, 133, 134	See Residential Standards					
Street Frontage and Public	Realm						
Streetscape and Pedestrian Improvements	<u>§138.1</u>	<u>Required</u>					
Street Frontage Requirements	<u>§ 145.1</u>	Not Required					
Street Frontage, Required Ground Floor Commercial	<u>§ 145.4</u>	As specified in § 145.4, certain streets and districts are required to have "active commercial uses"					
Ground Floor Standards	<u>§145.5</u>	Ground floor spaces with a minimum clear ceiling height of 15 feet required.					
Street Frontage, Parking and Loading access restrictions	<u>§ 155(r)</u>	As specified in § 155(r)					
Artworks and Recognition of Artists and Architects	<u>§ 429</u>	Not required					
<u>Miscellaneous</u>	<u>'</u>	,					
<u>Large project review</u>	<u>§§ 121.5, 253</u>	<u>none</u>					
<u>Planned Unit Development</u>	<u>§ 304</u>	<u>C</u>	<u>C</u>				
Awnings, Canopy or Marquee	<u>§§ 136, 136.1</u>	<u>P</u>	<u>P</u>				
<u>Signs</u>	<u>§ 607</u>	As permitted by Section § 607	7 -				

1	9
2	0

Zoning Category	§ References	<u>M-1</u>	<u>M-2</u>
RESIDENTIAL STANDAL	RDS &USES		
<u>Development Standards</u>			
Usable Open Space [Per Dwelling Unit]	<u>§§ 135, 136</u>	At least 36 square feet if priva dwelling unit if public.	te, and 48 square feet per
Residential Parking Requirements	<u>§§ 151, 161</u>	None required. P up to one speto three spaces for every four	
<u>Rear Yard Setback</u>	<u>§ § 130, 134</u>	25 percent of the total depth loth than 15 feet.	ot depth, but in no case less

1	Residential Conversion, <u>Demolition, or Merger</u>	<u>§ 317</u>	Loss of 1-2 units mandatory DR/Loss of 3 or more units C		
2	Use Characteristics				
3	Single Room Occupancy	<u>§ 102</u>	<u>P</u>	<u>P</u>	
	Student Housing	<u>§ 102</u>	<u>P</u>	<u>P</u>	
4	<u>Residential Uses</u>				
5	Residential Density, Dwelling Units	<u>§ 207</u>	C at a density ratio not exceed units permitted in the nearest	R District, with the distance	
6			to such R District measured fr lot line or from a point directl		
7			whichever permits the greater maximum density ratio shall i	n no case be less than one	
8			unit for each 800 feet of lot area. Any remaining fraction of one-half or more of the minimum amount of lot area per		
9			dwelling unit shall be adjusted whole number of dwelling uni		
10	Senior Housing	<u>§ 102</u>	<u>NP</u>	<u>NP</u>	
11					
12	Residential Density, Group	<u>§ 208</u>	C at a density ratio not exceed	ling the maximum density	
13	<u>Housing</u>		permitted for group housing in the distance to such R District		
14			of the front lot line or from a point directly across the street therefrom, whichever permits the greater density; provided		
15			that the maximum density shall in no case be less than one		
			bedroom per 275 square feet of lot area. Any remaining fraction of one-half or more of the minimum amount of lot		
16			area per dwelling unit shall be adjusted upward to the next higher whole number of dwelling units. NP above.		
17					
18	<u>Homeless Shelter</u>	<u>\$§102, 208</u>	<u>P</u>	<u>P</u>	
19	Zoning Category	§ References	M-1	M-2	

Zoning Category	§ References	<u>M-1</u>	<u>M-2</u>				
NON-RESIDENTIAL STAR	NON-RESIDENTIAL STANDARDS & USES						
Development Standards							
Floor Area Ratio	§§ 102.9, 102.11, 123, 124	<u>5 to 1</u>	<u>5 to 1</u>				
Off-Street Parking, Non- Residential	<u>§§ 150, 151,</u>	None Required. Maximums set in Planning Code Section 151.1	Minimum parking required per Section 151.				
Commercial Use Characteristics							
<u>Drive-up Facility</u>	<u>§102</u>	<u>C</u>	<u>C</u>				
<u>Formula Retail</u>	<u>§§102, 303.1, 786</u>	<u>P(2)</u>	<u>P(2)</u>				
<u>Open Air Sales</u>	<u>§102</u>	<u>P</u>	<u>P</u>				

Outdoor Activity Area	<u>§102</u>	<u> P</u>	<u> P</u>			
Walk-up Facility	<u>§102</u>	<u>P</u>	<u>P</u>			
Waterborne Commerce	§102	P	<u> </u>			
Agricultural Use Category	Agricultural Use Category					
Agricultural Uses*	§§102, 202.2(c)	<u>P</u>	<u>P</u>			
Automotive Use Category						
Automotive Uses*	§§102, 202.2(b)	<u>P</u>	<u>P</u>			
Parking Garage, Private	<u>§102</u>	<u>C</u>	<u>-</u> <u>C</u>			
Parking Garage, Public	§102	<u>C</u>	<u> </u>			
Parking Lot, Public	§102, 142, 156	<u>C</u>	<u>C</u>			
Entertainment and Recreati		<u> </u>				
Entertainment and Recreation	§102	<u>P</u>	<u>P</u>			
Uses*	3202		-			
Industrial Use Category						
Auto Wrecking	§§102, 202.2(d)	<u>C</u>	<u>C</u>			
Automobile Assembly	§§102, 202.2(d)	<u>P</u>	<u>P</u>			
Food ,Fiber and Beverage Processing 1	<u>§§102, 202.2(d)</u>	<u>P</u>	<u>P</u>			
Food ,Fiber and Beverage Processing 2	§§102, 202.2(d)	<u>NP</u>	<u>P</u>			
Grain Elevator	§§102, 202.2(d)	NP	<u>P</u>			
Hazardous Waste Facility	§§102, 202.2(d)	NP	<u>C</u>			
Junkyard	§§102, 202.2(d)	<u>NP</u>	<u> </u>			
Livestock Processing 1	§§102, 202.2(d)	<u>P</u>	<u> </u>			
Livestock Processing 2	§§102, 202.2(d)	NP	<u> </u>			
Manufacturing 1, Heavy	§§102, 202.2(d)	<u>P</u>	<u> </u>			
Manufacturing 2 Heavy	§§102, 202.2(d)	<u>C</u>	<u> </u>			
Manufacturing 3, Heavy	§§102, 202.2(d)	<u>NP</u>	<u>P</u>			
Manufacturing, Light	§§102, 202.2(d)	<u>P</u>	<u>P</u>			
Metal Workshop	§§102, 202.2(d)	<u>P</u>	<u>P</u>			
Ship Yard	§§102, 202.2(d)	<u>NP</u>	<u>P</u>			
Storage Yard	§§102, 202.2(d)	<u>P</u>	<u>P</u>			
Storage, Volatile Materials	§§102, 202.2(d)	<u>NP</u>	<u>C</u>			
<u>Truck Terminal</u>	§§102, 202.2(d)	<u>C</u>	<u>C</u>			
Institutional Use Category	<u> </u>					
Institutional Uses*	<u>§102</u>	<u>P</u>	<u>P</u>			
Child Care Facility	<u>§102</u>	<u>P</u>	<u>NP</u>			
Hospital	<u>§102</u>	<u>C</u>	<u>NP</u>			
Medical Cannabis Dispensary	§102, §202.2(g)	<u>NP</u>	<u>NP</u>			
Post-Secondary Ed. Institution	<u>§102</u>	<u>P</u>	<u>NP</u>			
Residential Care Facility	<u>§102</u>	<u>P</u>	<u>NP</u>			
<u>School</u>	<u>§102</u>	<u>P</u>	<u>NP</u>			
Sales and Service Use Cate	<u>gory</u>					
Retail Sales and Service Uses*	§102 §202.2(a)	<u>P</u>	<u>P</u>			
<u>Hotel</u>	<u>§102</u>	<u>C</u>	<u>C</u>			
Massage Establishment	<u>§102</u>	<u>C</u>	<u>C</u>			

<u>Motel</u>	<u>§102 §202.2(a)</u>	<u>C</u>	<u>C</u>
Non-Retail Sales and Service*	<u>§102</u>	<u>P</u>	<u>P</u>
Utility and Infrastructure U.	se Category		
<u>Utility and Infrastructure*</u>	<u>§102</u>	<u>P</u>	<u>P</u>
Internet Service Exchange	<u>§102</u>	<u>C</u>	<u>C</u>
Public Transportation Facility	<u>§102</u>	<u>C</u>	<u>C</u>
Wireless Telecommunication	<u>§102</u>	<u>P(1)</u>	<u>P(1)</u>
<u>Facility</u>			
* not listed below			

(1) C required if taller than 25 feet above roof, grade or height limit depending on site or if within 1000 feet of an R District and includes a parabolic antenna with a diameter in excess of three meters or a composite diameter of antennae in excess of six meters. See definition in 102 for more information.

(2) C required for properties within the Third Street Formula Retail Restricted Use District (§786), which includes properties fronting Third Street between Williams Avenue and Paul Street.

SEC. <u>234. 211.</u> P (*Public*) Districts.

(a) In addition to the use districts otherwise established by this Code, there shall also be in the City a Public Use District herein referred to as a "P District," to apply to land that is owned by a governmental agency and in some form of public use, including open space.

(b) The purpose of designating such land as a P District on the Zoning Map is to relate the Zoning Map to actual land use and to the <u>Master General</u> Plan with respect to such land. Any lot in a P District may be occupied by a principal use listed in Section <u>211.1</u> <u>234.1</u>, or by a conditional use listed in Section <u>211.2</u> <u>234.2</u>, subject to applicable regulations of this Code. <u>Principal uses not identified under Sections 211.1 and 211.2</u> <u>of this Code are not permitted in any P District including the limitations of Section 290 for OS (Open Space) Districts; provided, however, that on any lot in a P District, which lot is within 1/4 mile of the nearest NC-1 or Inividual Area Neighborhood Commercial District as decribed in Article 7 of this Code, no accessory nonpublic use shall be permitted, unless such use or feature complies with the controls which are applicable in any NC-1 or Individual Area Neighborhood Commercial District or Restricted Use Subdistrict located within 1/4 mile of the lot, excluding the provisions of zoning category .83, as defined in Section 790.80 of Article 7.</u>

1	SEC. 234.1. 211.1. PRINCIPAL USES PERMITTED, P DISTRICTS.
2	The following uses are principally permitted in all P Districts when found to be in conformity
3	with the General Plan:
4	(a) Structures and uses of governmental agencies not subject to regulation by this
5	Code.
6	(b) Public structures and uses of the City and County of San Francisco, and of other
7	governmental agencies that are subject to regulation by this Code, including Neighborhood
8	Agriculture, as defined in <i>Planning Code</i> Section 102.35 of this Code; and,
9	(c) aAccessory nonpublic uses, which in P Districts may or may not be related to the
10	principal use, provided that they meet the following standards:
11	(1) If the accessory nonpublic use is located on a lot with an OS Height and Bulk
12	designation per Section 290 of this Code, it shall occupy a de minimis amount of space so that it does
13	not detract from the lot's principal or exclusive purpose as open space. In no case may accessory
14	nonpublic uses occupy more than 1/3 of the total lot area occupied by the principle use;
15	(2) If the accessory nonpublic use is located on a lot without an OS Height and Bulk
16	designation, it shall not occupy more than 1/3 of the total occupied floor area of the principle use;
17	(3) If the accessory nonpublic use is located within 1/4 mile of a Restricted Use
18	Subdistrict listed in Article 2 or 7, then no use prohibited in such Subdistrict may be permitted as an
19	accessory nonpublic use;
20	(4) The accessory nonpublic use is principally permitted within the closest non-
21	Residential District. The closest non-Residential district is defined as the non-Residential zoning
22	district that is the shortest distance between any area occupied by the accessory nonpublic use and a
23	parcel with a non-Residential zoning designation. If there is more than one non-Residential district that
24	meets this definition, the more permissive zoning district shall apply; and,
25	(5) The proposed Accessory use is not a Formula Retail use as defined in Section 102 of

this Code.

1	(d) Neighborhood Agriculture, as defined in Section 102 of this Code;
2	(e) City Plazas, as defined in Section 94.1 of the Administrative Code.
3	(f) Any temporary use identified in Sections 205 et seq. of this Code, regardless of the zoning
4	district specified in that Section but subject to the time limits specified in that Section for such
5	temporary use;
6	(g) Any temporary use not considered in Subsection (f) above for which an enabling action is
7	taken by either the Board of Supervisors, the Recreation and Parks Commission, the Municipal
8	Transportation Agency Board of Directors, or other City Board or Commission with jurisdiction over
9	the property. Temporary uses authorized under this Subsection (g) shall be:
10	(A) Limited to a renewable period of no more than three years as approved by the
11	Zoning Administrator, and
12	(B) Be of a nature such that the property on which the temporary use is located can be
13	readily returned to the state in which it existed immediately prior to the commencement of the
14	temporary use.
15	when in conformity with the Master Plan and the provisions of other applicable codes, laws,
16	ordinances and regulations; provided, however, that on any lot in a P District, which lot is within 1/4
17	mile of the nearest NC-1 or Individual Area Neighborhood Commercial District or Restricted Use
18	Subdistrict described in Article 7 of this Code, no accessory nonpublic use shall be permitted, unless
19	such use or feature complies with the controls which are applicable in any NC-1 or Individual Area
20	Neighborhood Commercial District located within 1/4 mile of the lot, excluding the provisions of zoning
21	category .82, as defined in Section 790.80 of this Code.
22	SEC. 234.2. 211.2. CONDITIONAL USES, P DISTRICTS.
23	The following uses shall require Conditional Use authorization from be subject to approval
24	by the City Planning Commission, as provided in Section 303 of this Code, unless otherwise

permitted under Section 211.1 of this Code:

1	(a) For any P District, Social Service and Philanthropic Facility, Child Care Facility, School,
2	Post-Secondary Educational Institution, Religious Institution, Community Facility, Open Recreation
3	Area, Passive Outdoor Recreation and Neighborhood Agriculture as defined in Section 102 of this
4	<u>Code.</u> Those uses listed in Sections 209.3(d), (e), (f), (g), (h), (i), (j); 209.4(a); 209.5(a); 209.5(b);
5	209.5(d) if the use does not comply with the performance and operational standards as defined by
6	Section 102.35(a); 209.5(e); 209.6(b); 209.6(c); 209.9(c); and 234.2(c) and (d) of this Code.
7	Additionally, Neighborhood Agriculture, as defined in Section 102 of this Code, if it does not comply
8	with the performance and operational standards contained in Section 202.2(c.)
9	(b) For P Districts located within the right-of-way of any State or federal highway:
10	(1) Parking lot or garage uses when: (A) adjacent to any Eastern Neighborhoods Mixed
11	Use Districts, or the South of Market Mixed Use District, or (B) within the Market and Octavia Plan
12	<u>Area.</u>
13	With respect to any lot in a P District, which lot is within 1/4 mile of the nearest NC-1 or
14	Individual Area Neighborhood Commercial District as described in Article 7 of this Code, no accessory
15	nonpublic use shall be permitted, unless such use or feature complies with the controls which are
16	applicable in any NC-1 or Individual Area Neighborhood Commercial District or Restricted Use
17	Subdistrict located within 1/4 mile of the lot, excluding the provisions of zoning category .82, as defined
18	in Section 790.80 of Article 7.
19	(c) Parking lot or garage uses listed in Sections 890.7 through 890.12 of this Code when
20	located within any P district within the Eastern Neighborhoods Mixed Use District, the South of Market
21	Mixed Use District, the Market and Octavia Plan Area, and within the right-of-way of any State or
22	federal highway.
23	(d) In any P District which is within the Eastern Neighborhoods Mixed Use District and the
24	South of Market Mixed Use District, if the use is located within the right-of-way of any State or federal
25	highway, the following uses: (1) (2) Retail and personal service uses primarily meeting the

1	needs of commuters on nearby streets and highways or persons who work or live nearby,
2	provided that:
3	(A) The space is on the ground floor of a publicly-accessible parking
4	garage;
5	(B) The total gross floor area per establishment does not exceed 2,500
6	square feet;
7	(C) The space fronts on a major thoroughfare; and
8	(D) The building $facade$ $facade$ incorporates sufficient fenestration and
9	lighting to create an attractive urban design and pedestrian-oriented scale.
10	(c) Additionally, on property with a P District designation that the City and County of San
11	Francisco owns, any use not otherwise principally permitted in a P district as set forth in Section 234.1
12	of this Code shall be permitted with conditional use authorization, except for:
13	(1) Residential uses;
14	(2) Any use first permitted in a M-2 District; and
15	(3) Formal Retail uses where the subject P zoned lot is within 1/4 of a mile of a zoning
16	district that prohibits Formula Retail.
17	(2) Open-air sale of new or used merchandise, except vehicles, located within a publicly-
18	accessible parking lot, provided that:
19	(A) The sale of goods and the presence of any booths or other accessory appurtenances
20	are limited to weekend and/or holiday daytime hours;
21	(B) Sufficient numbers of publicly-accessible toilets and trash receptacles are provided
22	on-site and are adequately maintained; and
23	(C) The site and vicinity are maintained free of trash and debris.
24	
25	SEC. 215. DWELLINGS.
	CCCCCCCCCCCCCCCCCCCCCCCCCCCCCCCCCCCC

1230) 3 O 3 R 3 G	G 3 S M 1 2R 1 GR 1 DR 1R
	(SD)	

1

2

4 5

6 7 8

9

12 13

11

15 16

17

 \boldsymbol{p}

 \boldsymbol{p}

₽

 \boldsymbol{p}

₽

C

 $C \mid C$

14

18 19

202122

23 24

25

SEC. 215. DWELLINGS.

(a) Dwelling at a density ratio not exceeding the number of dwelling units permitted in the nearest R District, with the distance to such R District measured from the midpoint of the front lot line or from a point directly across the street therefrom, whichever permits the greater density; provided, that the maximum density ratio in a C-1, C-2, M-1 or M-2 District shall in no case be less than for an RM-1 District, the maximum density ratio in a C-3 or C-M District shall in no case be less than for an RM-4 District, and the maximum density ratio in a C-3 District shall in no case be less than one dwelling unit for each 125 square feet of lot area. The rules for calculation of dwelling unit densities set forth in Section 207.1 of this Code shall apply in C and M Districts, except that any remaining fraction of 1/2 or more of the minimum amount of lot area per dwelling unit shall be adjusted upward to the next higher whole number of dwelling units.

€	E	€	€				(b) Dwelling at a density ratio greater than that set forth in Subsection (a), to be determined by the City Planning Commission pursuant to Section 303(c) of this Code.
	₽						(c) Dwelling at a density ratio not limited by lot area.
			4	€ €	C		(d) Mobile home park for house trailers, motor homes, campers and similar vehicles or structures used for dwelling purposes. Each vehicle or structure in any such park shall be regulated by this Code in the same manner as a dwelling unit.

SEC. 216. OTHER HOUSING.

eee c.	3-0C C	C C A	4MPDF	PDRPDR	PDR	
1-2-3-O(SI	O) 3-R-3-C	5-3-S-M	1 2 1 G	7-D-1	-2	

											SEC. 215. DWELLINGS.
₽	₽₽	₽	₽	<u>P</u>	<u>P</u>	₽	ϵ	€			(a) Dwelling at a density ratio not exceeding the number of dwelling units permitted in the nearest R District, with the distance to such R District measured from the midpoint of the front lot line or from a point
											directly across the street therefrom, whichever permits the greater density;

		ı	ī		1	r	, ,	-	Т		ī	
1												provided, that the maximum density ratio in a
2												C-1, C-2, M-1 or M-2 District shall in no
3												case be less than for an RM-1 District, the
4												maximum density ratio in a C-3 or C-M
5												District shall in no case be less than for an
6												RM-4 District, and the maximum density ratio
7												in a C-3 District shall in no case be less than
8												one dwelling unit for each 125 square feet of
9												lot area. The rules for calculation of dwelling
10												unit densities set forth in Section 207.1 of this
11												Code shall apply in C and M Districts, except
12												that any remaining fraction of ½ or more of
13												the minimum amount of lot area per dwelling
14												unit shall be adjusted upward to the next
15												higher whole number of dwelling units.
16												(b) Dwelling at a density ratio greater
17												than that set forth in Subsection (a), to be
18		ϵ		ϵ	C	ϵ						determined by the City Planning Commission
19												pursuant to Section 303(c) of this Code.
20												(c) Dwelling at a density ratio not limited
21			₽									by lot area.
22												(d) Mobile home park for house trailers,
23												motor homes, campers and similar vehicles
24							C	$C \mid \epsilon$				or structures used for dwelling purposes.
25												Each vehicle or structure in any such park
	டட				<u> </u>	<u> </u>						Buch remote of silveture in any such park

1														shall be regulated by this Code in the same
2														manner as a dwelling unit.
3	SE(C. 21	7. <i>INS</i>	TIT	U TI	ONS.								
4	$\epsilon\epsilon$	$\frac{C}{C}$	C-3-0	\overline{C}	\overline{c}	\overline{C}	\overline{C}	M	M	PD	PDI	PL	RPD	
5	<u>-1-2</u>	2- <i>3-6</i>	(SD)	-3-R	-3-C	; -3-S	- <i>M</i>	1-1	-2	R-1-G	-1-E	1-	B R-2	
6														
7														SEC. 217. INSTITUTIONS.
8														(a) Hospital, medical center or other
9														medical institution which includes facilities
10														V
11														for inpatient or outpatient medical care and
12														may also include medical offices, clinics,
13	CC	C	C	ϵ	\overline{C}	\overline{C}	\overline{C}	C						laboratories, and employee or student
14														dormitories and other housing, operated by
15														and affiliated with the institution, which
16														institution has met the applicable provisions
17														of Section 304.5 of this Code concerning
18														institutional master plans.
19														(b) Residential care facility providing
20														lodging, board and care for a period of 24
21														hours or more to persons in need of
22	PP	$_{I\!\!\!\!D}$	₽	₽	₽	ϵ	₽	$_{D}$						specialized aid by personnel licensed by the
23	ı ı	T		-			<i>T</i>	<i>T</i>						State of California. Such facilities shall
24														include but not necessarily be limited to a
25														board and care home, family care home, long
-														term nursery, orphanage, rest home or home

	П			<u> </u>										
1														for the treatment of addictive, contagious or
2														other diseases or psychological disorders.
3											₽			
4											unde			
5										₽	r	₽	₽	
6										under		und	un	(c) Clinic primarily providing outpatient
7	P	D	D	₽	₽	₽	₽	D	D	5,000		er	der	care in medical, psychiatric or other healing
8	P	۲	ľ	F	P	₽	P	P	P			7,50	<i>5,0</i>	arts and not a part of a medical institution as
9										gsf, C		o	00	specified in Subsection 217(a) above.
										above		sf	sf	
10											abov			
11											e			
12											₽			
13											unde			
14										<u>P</u>	r	₽	P	
15										under		und	un	(d) Social service or philanthropic facility
16	ח	ח	ח	D	D	P	₽	D	ח			er	der	
17	P	۲	P	₽	<u>P</u>	₽	/	P	P	5,000		5,00	5,0	
18										gsf, C	gsf,	o	00	service nature.
19										above		sf	sf	
											abov	2)	~)	
20											ϵ			
21														(e) Child-care facility providing less than
22														24-hour care for children by licensed
23	$_{I\!\!\!P}$	P	<u>P</u>	₽	<u>P</u>	₽	\overline{C}	P	P		P			personnel and meeting the open-space and
24	1		1	ľ	4	4		<u>'</u>	u I		1			
25														other requirements of the State of California
														and other authorities.

				1	1		1					1	
1										<u>P</u>	<u>P</u>		
2										unde	und		
3										r	er		(f) Elementary school, either public or
4										20,0	20,0		private. Such institution may include
5	₽	P	₽	₽	₽	₽	₽	₽	₽	00	00		employee or student dormitories and other
6										gsf if	sf if		housing operated by and affiliated with the
7										no	no		institution.
8										hous	hou		
9										ing	sing		
10										₽	₽		
11										unde	und		
12										r	er		(g) Secondary school, either public or
13										20,0	20,0		private, other than a school having industrial
14	₽	₽	₽	₽	₽	₽	₽	P	P	00	00		arts as its primary course of study. Such
15										sf if	sf if		institution may include employee or student
16										no	no		dormitories and other housing operated by
17										hous	hou		and affiliated with the institution.
18										ing	sing		
19										₽	₽		(h) Postsecondary educational institution
20										unde	und		for the purposes of academic, professional,
21											er		business or fine-arts education, which is
22	₽	₽	P	P	₽	₽	₽	₽	₽		20,0		required to submit an institutional master
23		-									20,0 00		plan pursuant to Section 304.5 of this Code.
24											sf if		Such institution may include employee or
25											no no		student dormitories and other housing
	Ш									,,,			similarity and other mousting

1				1	1	1	ı			-		-		,	
1											ho	ous	hou		operated by and affiliated with the institution.
2											ing	8	sing		Such institution shall not have industrial arts
3															as its primary course of study.
4														₽	
5														un	
6										₽	₽			der	
7										une		ide	und	20,	
8										20,	00			00	
9										θ				θ	(i) Secondary or postsecondary
10							₽	₽	₽	<u>e</u> sf	— <i>if</i>)	00	sf	educational institution, other than as specified
11										no	sf	if.		if	in Subsection 217(g) and (h) above.
12										hoi				no	
13										ng			hou	ho	
14											ing	8	sing	usi	
15														ng	
16														<u>P</u>	
17										P	P	į	P	un	
18										une		ide	und	der	
19										20,	r	į	er	20,	<u>(j) Church or other religious institution.</u>
20										$\left[\begin{array}{c} - \\ \theta \end{array}\right]$	20),0	20,0	20,	Such institution may include, on the same lot,
21	P	P	P	₽	<u>P</u>	P	₽	P	P	₽ sf	00	7	00	θ	the housing of persons who engage in
22										no	sf	if	sf if	s f	supportive activity for the institution.
23										hoi	no	•	no	if	suppositive activity for the institution.
24											_	us	hou	ŋ no	
25										ng	ing	8	sing		
														no	

1										;	
2										usi	
		+						+		ng	
3											(k) Medical cannabis dispensary as defined
4											by Section 3301(f) of the San Francisco
5											Health Code.
6											(a) Requirements. MCDs must meet the
7											following requirements:
8											1. the parcel containing the MCD
9											cannot located within 1,000 feet from a parcel
10											containing:
11											
12											a. a public or private elementary or
13											secondary school and
											b. a community facility and/or
14	PP	\underline{P}	₽	₽	₽	₽	₽				recreation center that primarily serves
15			ĺ				1				persons under 18 years of age; and
16											2. the MCD is not located on the same
17											parcel as a facility providing substance abuse
18											services that is licensed or certified by the
19											State of California or funded by the
20											Department of Public Health;
21											3. no alcohol is sold or distributed on
22											
23											the premises for on or off site consumption;
											4. if medical cannabis is smoked on the
24											premises the dispensary shall provide
25											adequate ventilation within the structure such
											that the doors and windows are not left open

1					for such purposes, resulting in odor emission
2					from the premises;
3					5. in addition to these requirements, an
4					MCD must meet all of the requirements in
5					Article 33 of the San Francisco Health Code.
6					— (b) Application and Referral Process.
7					The Department of Public Health is the lead
8					agency for regulating MCDs. Final City
9					permits are issued by the Department of
10					Public Health. No dispensary may open
11					without final authorization from the
12					Department of Public Health. The Planning
13					Department will review an application for a
14					Medical Cannabis Dispensary only upon
15					receipt of (1) a valid referral from the
16					Department of Public Health pursuant to
17					DPH Code Section 3304 and 3305; (2)
18					supplemental application materials
19					designated by the Planning Department; and
20					(3) a building permit application.
21					(c) Notice. Once the Department has
22					determined that the application is complete, a
23					30 day notice of application shall be mailed
24					to owners and occupants within a 300 foot
25					radius of the subject property. Notice shall be
					posted on the project site for no less than 30
					posicu on me project sue jor no tess mun so

	 				1	1	
1							days.
2							(d) Hearing. A Mandatory Discretionary
3							Review hearing will be scheduled at the
4							Planning Commission, which may choose to
5							exercise its discretionary review powers and
6							disapprove, modify, or approve the
7							dispensary.
8							(e) Signage. Signage for the medical
9							cannabis dispensary shall be limited to one
10							wall sign not to exceed ten square feet in area,
11							and one identifying sign not to exceed two
12							square feet in area; such signs shall not be
13							directly illuminated. Any wall sign, or the
14							identifying sign if the medical cannabis
15							dispensary has no exterior wall sign, shall
16							include the following language: "Only
17							individuals with legally recognized Medical
18							Cannabis Identification Cards or a verifiable,
19							written recommendation from a physician for
20							medical cannabis may obtain cannabis from
21							medical cannabis dispensaries." The required
22							text shall be a minimum of two inches in
23							height.
24							— (f) If an MCD closes for a duration
25							longer than 18 months or if the MCD's license
							is revoked by DPH pursuant to Health Code

				-			-		ı	ı	1	1	
1												Sectio	n 3315, the MCD will be considered
2												abana	loned and any Planning Commission
3												autho	rization for the parcel shall be null and
4												void.	
5												(8) Any permit issued for a medical
6												canna	bis dispensary shall contain the
7												follow	ring statement in bold-face type:
8												"Issua	unce of this permit by the City and
9												Count	ty of San Francisco is not intended to
10												and d	oes not authorize the violation of State
11												or Fee	deral law."
12	SE	EC.	218. I	RETA	IL S	LES	AN	ID I	PERSO	NAL :	SERVIC	EES.	
13		ϵ	ϵ		ϵ			MA	4				
14	ϵ	3	3	ϵ	3	ϵ	ϵ		PDR	PDR	PDR	PDR	
15	2	θ	O(SD)	-3-R	G	3 S	<u>-M</u>	12	-1-G	-1-D	-1-B	-2	
16	<u> </u>					<u> </u>	<u> </u>	1 1		<u> </u>			
17													SEC. 218. RETAIL SALES AND
18													PERSONAL SERVICES.
19	H					+							
20													The uses specified in this Section
21													shall not include any use first
22													specifically listed in a subsequent
23	\parallel				-								Section of this Code.
24									₽	₽	₽	₽	(a) Retail business or personal
25	₽	<u>D</u>	₽	₽	₽	₽	₽	PF	under	unde	under	under	service establishment.
									2,500	r	2,500	2,500	Service estate visitinetui

r	-	1						
1				gsf	5,00	gsf	gsf per	
2				per	0 gsf		lot*#	
3				lot; C	per			
4				above	lot;			
5				for	ϵ			
6				Grocer	abov			
7				y	e for			
8				stores,	Groc			
9				as	ery			
10				define	store			
11				d in	s, as			
12				Sectio				
13					ed in			
14				790.10	Secti			
15				2	on			
16				(a) and	790.			
17				Health				
18				club,	(a)			
19				fitness,	and			
20				gymna				
21					th			
22				sium,	club,			
23					fitnes			
24				exercis	S,			
25					gymn			
				facility	a-			

_							
1			when	sium,			
2			includi	Or			
3			ng	exerc			
4			equip	ise			
5			ment	facili			
6			and	ty			
7			space	when			
8			for	inclu			
9			weight	ding			
10			-	equi			
11			lifting	p-			
12			and	ment			
13			cardio	and			
14			-	spac			
15			vascul	e for			
16			ar	weig			
17			activiti	ht-			
18			es	liftin			
19				Ê			
20				and			
21				cardi			
22				o-			
23				vasc			
24				ular			
25				activ			
				ities			

											*Subject to the limitations of Section 121.8.
- -	€ -2			С- 3-С					PDR 1	PDR 2	
											SEC. 218.1. MASSAGE ESTABLISHMENTS.
₽	₽	₽	₽	₽	₽	₽	₽	₽	₽	₽	Certain Accessory Massage as defined above in 218.1(c)(1).
₽	₽	₽	₽	₽	₽	P	₽	₽	₽	₽	Chair Massage as defined above in 218.1(c)(2).
ϵ	€	€	ϵ	€	€	ϵ	ϵ	ϵ	ϵ	ϵ	All other massage. If the massage use does not meet the definition of California State Certification per 218.1(c)(3) or the requirements of 218.1(c)(1) or 218.1(c)(2), above, then the massage use shall obtain a conditional use permit from the Planning Commission, pursuant to Section 303(c), and the additional criteria described in Sections 303(o) and 218.1(b) of this Code.

SEC. 218.1. MASSAGE ESTABLISHMENTS.

- (a) Definition. Massage establishments are defined by Section 1900 of the San Francisco

 Health Code. Any massage establishment shall have first obtained a permit from the Department of

 Public Health pursuant to Section 1908 of the San Francisco Health Code.
- (b) Controls. Massage establishments shall generally be subject to Conditional Use authorization. Certain exceptions to the Conditional Use for accessory use massage are described in subsection (c) below. When considering an application for a conditional use permit pursuant to this subsection, the Planning Commission shall consider, in addition to the criteria listed in Section 303(c), the additional criteria described in Section 303(o).

1	(c) Exceptions. Certain exceptions would allow a massage use to be "permitted" without a
2	Conditional Use authorization including:
3	(1) Certain Accessory Use Massage, provided that the massage use is accessory to a
4	principal use and the massage use is accessed by the principal use; and
5	(A) the principal use is a dwelling unit and the massage use conforms to the
6	requirements of Section 204.1, for accessory uses for dwelling units in R or NC districts; or
7	(B) the principal use is a tourist hotel, as defined in Section 790.46 of this
8	Code, that contains 100 or more rooms.
9	(C) the principal use is a large institution as defined in Section 790.50 of this
10	Code, or
11	(D) the principal use is a hospital or medical center, as defined in Section
12	790.44 of this Code.
13	(2) Chair Massage. The only massage service provided is chair massage, such service
14	is visible to the public, and customers are fully-clothed at all times.
15	(3) California State Certification. A State certified massage establishment, as defined
16	by Section 1900 of the San Francisco Health Code, that is a sole proprietorship, as defined in
17	California Business and Professions Code Section 4612(b)(1), and where the sole proprietor is
18	certified pursuant to the California Business and Professions Code Section 4600 et seq., or one that
19	employs or uses only persons certified by the state's Massage Therapy Organization, pursuant to the
20	California Business and Professions Code Section 4600 et seq., shall be regulated as a "Medical
21	Service" use as defined by Section 790.114 or 890.114 provided that the massage establishment has
22	first obtained a permit from the Department of Public Health pursuant to Section 1908 of the San
23	Francisco Health Code.
24	(d) Enforcement. Any massage establishment or exempted massage use found to be operating,
25	conducted or maintained contrary to the provisions of this Code shall be found to be operating in
	violation of the Code and will be subject to enforcement as provided in Section 176. No application or

- building permit to establish a massage establishment or exempted massage use will be accepted within 1
- one year after the subject property if found operating in violation of the provisions of this Code. 2

SEC. 219. OFFICES.

3	SEC. 219. OFFICES.		
4			
5			
6	c3 ccc		
7	CCCMM		
8	- - 3 0 3 3 - - - - - - - - - - - - - - - - -	PDR 2	
9	1 2 - 1 - 1 - M1 2 - 1 - 1 - 1 - 1 - 1 - 1 - 1 - 1 - 1	<i>-</i> ₿	
10			
11			
12			
13			SEC. 219. OFFICES.
14	NP, NP,		
15			
16			
17			
18			(a) Professional and business offices, as defined
19			in 890.70, not more than 5,000 gross square feet in
20	PPPPPPPPPPPPPPPPPPPPPPPPPPPPPPPPPPPPPP	<u>P*#</u>	size and offering on-site services to the general
21			public.
22	desig-desig-		-
23			
24			
25			

		T	ī		_	Т	T			1	1		
1									build-	build-			
2									ings.	ings.			
3									NP,	NP,			
4									unless i n	unless in			
5									a desig	a desig			
6										nated			
7										land			
8									mark	mark			(b) Professional and business offices, as defined
9									build-	build			in 890.70, larger than 5,000 gross square feet in
10	PI	P	₽	C_{I}	PĮ	2∦	P	_	ing. P in	ing. P in			size and offering on site services to the general
11									desig-	desig-			public.
12									nated	nated			
13										land			
14										mark			
15									build-	build			
16													
17		t								ings.			
18									NP,	NP,			(c) Other professional and business offices, as
19										unless in			defined in 890.70, above the ground floor. In the
20									a desig-	a desig-	₽	₽	C-3-R District, in addition to the criteria set forth
21									nated	nated	under	under	in Section 303, approval shall be given upon a
	PĮ	P	₽	C_{I}	P	2 1	P	P	land-	land-		5,000	determination that the use will not detract from the
22									mark	mark	gsf *#		district's primary function as an area for
23									build-	build-	83 / 77	δυ / //	
24									ing. P in	ing. P in			comparison shopper retailing and direct consumer .
25									desig-	desig-			services.

		т	_				1				
1							nated	nated			
2							land	land			
3							mark	mark			
4							build-	build-			
5							ings.	ings.			
6							NP,	NP,			
7							unless in	unless in			
8							a desig	a desig			
9							nated	nated			
10							land	land			
11							mark	mark	₽	₽	
12							build	build-	under	under	(d) Other professional and business offices, as
13	PP	$C\epsilon$		C	\mathcal{P}	PH	ing. P in	ing. P in	5,000	5,000	defined in 890.70, at or below the ground floor.
14							desig-	desig-	gsf*#	gsf *#	
15							nated	nated			
16							land	land			
17							mark	mark			
18							build-	build-			
19							ings.	ings.			
20											Subject to limitations of Section 121.8
21								•			

SEC. 219.1. ALLOWANCE FOR USES TO SUPPORT THE DEVELOPMENT OF NEW PDR SPACE IN THE PDR-1-D AND PDR-1-G DISTRICTS.

* * * *

22

23

24

25

(c) **Controls.** The Planning Commission may permit, per the procedures described below in Subsection (d), non-PDR uses on the subject lot pursuant to the following provisions:

1 ****

(2) For purposes of this Subsection, every square foot of Small Enterprise Workspace, as defined in Section <u>102</u> <u>227(t)</u>, shall count as 0.5 square feet of PDR space and 0.5 square feet of non-PDR space as specified in Subsection (3) below.

* * * :

SEC. 220. LAUNDERING, CLEANING AND PRESSING.

	<u>p</u>
	P P
C 3 0 3 3 3 3 1 1 1 2	PDR
2	$\begin{vmatrix} \frac{1}{4} & B \\ \frac{1}{4} & -1 \end{vmatrix}$

														. SEC. 220. LAUNDERING, CLEANING AND PRESSING.
P	<u>P</u>	₽	₽	₽	P	₽	₽	P	₽	₽	P	₽	₽	(a) Automatic laundry, as defined in Part II, Chapter V (Health Code) of the San Francisco Municipal Code.
1	P	₽	P	₽	₽	₽	₽	NA	<i>NA</i>	P	P	₽	₽	(b) Establishment for hand-ironing only, not employing more than five persons.
P	VA.	NA.	NA.	NA.	NA	.NA	NA	NA	NA	P	P	P under 2,500 gsf	₽	(c) Dry cleaning establishment, including pressing and other miscellaneous processing of clothes, where no portion of a building occupied by such use shall have any ventilating flue, exhaust pipe or other opening except fixed windows and exits required by law within 50 feet of any lot

Supervisor Wiener

	П	Т	Т	Ţ							Т		П	
1														in any R District, and where:
2														— (1) The establishment has only a central cleaning unit
3														with a rated load factor of no more than 40 pounds and
4														operated by employees of the establishment; or
5			T											(2) The dry cleaning is done by the customer using
6														self-service cleaning units or equivalent equipment, where
7														
8														the total number of units does not exceed eight and their
9			+								+			total aggregate capacity does not exceed 40 cubic feet; or
10														— (3) The establishment is a combination of the two
11														foregoing types, with a central cleaning unit with a rated
														load factor of no more than 40 pounds, and no more than
12														four self service units the aggregate capacity of which shall
13														not exceed 20 cubic feet.
14														(d) Dry-cleaning establishment, including pressing and
15 16												₽		other miscellaneous processing of clothes, where no
17		, ,			P	₽	₽	ח	3.7.A	NΛ		under	, n	portion of a building occupied by such use shall have any
18	P	P	1	_	r	ľ	P	P	/ V / 1	/V/1	PP	2,500	P	ventilating flue, exhaust pipe or other opening except fixed
19												gsf		windows and exits required by law within 50 feet of any lot
20														in any R District, and where:
21														(1) The establishment has only a central cleaning unit
22														with a rated load factor of no more than 60 pounds and
														operated by employees of the establishment; or
23	\parallel		\dagger	1							\dagger		\parallel	
24														(2) The dry cleaning is done by the customer using
25														self service cleaning units or equivalent equipment where
														the total number of units does not exceed 16 and their total

									aggregate capacity does not exceed 80 cubic feet; or (3) The establishment is a combination of the two foregoing types, with a central cleaning unit with a rated load factor of no more than 60 pounds, and no more than eight self service units the aggregate capacity of which shall not exceed 40 cubic feet.
			₽	₽	₽	P	P under 2,500 gsf P	P	(e) Steam laundry, when conducted within a completely enclosed building; provided, that no part of a building so occupied shall have any opening, other than fixed windows or exits required by law, within 50 feet of any R District. (f) Cleaning or dyeing plant, when conducted within a
			₽	₽	₽	P	# under 2,500 88f	₽	completely enclosed building; provided, that no part of a building so occupied shall have any opening, other than fixed windows or exits required by law, within 50 feet of any R District.
			₽	₽	P		P under 2,500 gsf	P	—(g) Bag, carpet or rug cleaning, when conducted within a completely enclosed building; provided, that no part of a building so occupied shall have any opening, other than fixed windows or exits required by law, within 50 feet of any R District

SEC. 221. ASSEMBLY AND ENTERTAINMENT.

1				<i>O</i>			S	7						
3				S										
4				D										
5				/										
6		<u> </u>	ΙI	1		П								
7														SEC. 221. ASSEMBLY AND
8														ENTERTAINMENT.
9	₽	₽	P	P	P	P	P	₽	₽	₽	₽	₽	₽	-(a) Clubhouse.
10	₽	₽	PI) P	P	P	₽	₽	₽	₽	₽	₽	₽	(b) Lodge building.
11	₽	₽	PI) D	P	$oldsymbol{p}$	P	₽	₽	₽	₽	₽	₽	—(c) Meeting hall.
12			7	1	_									
13										P if no	P if no	P if no	P if no	
14		₽	PI) P	P	₽	₽	₽	₽				more	(d) Theater, except as specified under
15										than 3	than 3	than 3	than 3	Subsection (k), below.
16										screens	screens	screens	screens	
17	₽	P	PI	P	P	P	P	₽	₽	₽	₽	₽	₽	(e) Recreation building.
18														(f) Amusement enterprise, including
19														billiard hall, dance hall, nightclub, other
20														nighttime entertainment activities as
21												₽		defined in Section 102.17, bowling alley,
22		₽	p_{I}	o p	P	P	₽	₽	₽	₽	<u>P</u>		<u>p</u>	skating rink, shooting gallery, when
23			֓֓֟֟֓֓֟֟֓֓֓֓֟֟֓֓֓֓֟֟֓֓֓֟֟֓֓֓֟֟֓֓֓֟֟֓֓	ĺ	Í	֓֞֞֜֜֞֜֜֓֓֓֓֓֓֓֓֓֟֜֟֓֓֓֓֓֓֓֓֓֓֡	-	ſ				5,000 sf		conducted within a completely enclosed
24												2,000 sg		building; provided, (1) that incidental
25														noise is reasonably confined to the
														premises by adequate soundproofing or

	_		_	_	_								
1													other device, and (2) that no portion of a
2													building occupied by such use shall have
3													any opening, other than fixed windows and
4													exits required by law, within 50 feet of any
5													R District.
6													(g) Private noncommercial recreational
7	P^*	P^*		Į	P	₽	₽	₽	<u>P</u>	₽	₽	₽	open use.
8													(h) Amusement park, and related
9													commercial amusement enterprises not
10													conducted in completely enclosed
11													buildings; provided, that the use lawfully
12													existed at the effective date of this Code, or
13		P^*				NΑ	NΑ	NΑ	<u>P</u>	₽		P	is so located that (1) the premises are not
14						. 17.1	1 17 1	72					less than 200 feet from any R District, and
15													(2) the aggregate area in the same or
16													adjoining blocks occupied by existing
17													amusement enterprises is in excess of five
18													acres.
19			+							1			
20						_						_	— (i) Commercial open-air sports stadium
21					ϵ	P	₽	₽	ϵ	ϵ		ϵ	or arena, if conducted on premises not less
22	\vdash	_								1			than 200 feet from any R District.
23													-(j) Circus, carnival, or other amusement
24					C	P	₽	₽	₽	<u>P</u>		₽	enterprise not conducted within a building,
25													if conducted on premises not less than 200
													feet from any R District.

1			(k) Adult entertainment enterprise, so
2			specified in (i), (ii) and (iii) below,
3			provided that the use is so located that the
4	PPPPPPPPPPPPPPPPPPPPPPPPPPPPPPPPPPPPPP	P	premises upon which it is conducted are
5			not less than 1,000 feet from the premises
6			of any other adult entertainment
7			enterprise:
8			— (i) Adult bookstore, as defined by
9			Section 791 of Part II, Chapter VIII of the
10			San Francisco Municipal Code (Police
11			Code);
12			— (ii) Adult theater, as defined by
13			Section 791 of Part II, Chapter VIII of the
14			San Francisco Municipal Code (Police
15			Code);
16			1
17			(iii) Encounter studios, as defined by
18			Section 1072.1 of Part II, Chapter VIII of
19			the San Francisco Municipal Code (Police
20			Code). [See Section 212(a)]
21	SEC. 222. HOME AND BUSINESS S	EKVICES.	
	//. 1/ 1/ 1/ 1		

		11,	17	٦,			١,	\ -		
		Ю	Ю	К	1		ŀ	P		P
1	\sim	11				1/	$\lambda \lambda T$	תו	l	ת
۲		П	_	\vdash		IV.	ML			P
									PDR-	1_
		IJ.		۔ ا ۔ ا			1_			
┡	l-	13	13	33	} -	⊩ ŀ	- IA	R		R
		П		ΓΓ			Γ.			Γ,
									B	
1,	h				1.	7	ച			
Ħ	2	Н-	-	トト	/VI	1	┵┝	Ε.		_
		46	\mathbf{R}	GS	7		1	1		2
		YΥ	η`	\cup_{Σ}	'l		14	1		_

23

24

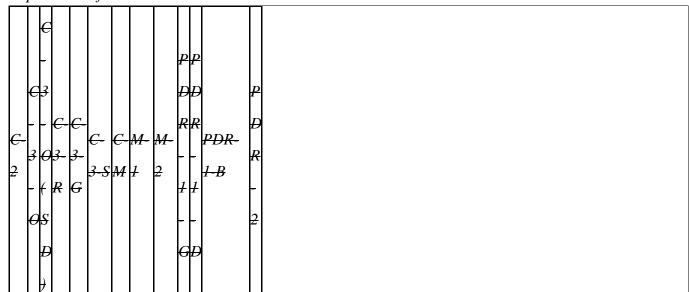
1			
2			
3			
4			
5			
6			SEC. 222. HOME AND BUSINESS SERVICES.
7			The term "shop" as used in this section shall include only the
8			establishments of artisans dealing at retail directly with the consumer
9			and concerned primarily with custom trade.
10	PPPPPPPPPPPPPPPPPPPPPPPPPPPPPPPPPPPPPP	P	(a) Household repair shop.
11		₽	(b) Interior decorating shop.
12		, D	
13		P	—(c) Upholstering shop.
14	PPPPPPPPPPPPPPPPPPPPPPPPPPPPPPPPPPPPPP	P	(d) Sign painting shop.
15	P PPPPPP P	P	(e) Carpenter shop.
16			(f) Office of a building, plumbing, electrical, painting, roofing,
17			furnace or pest control contractor, including storage of incidental
18	P PPPPPPP	₽	equipment and supplies entirely within the same building, where
19			provision is also made entirely within the structure for parking, loading
20			and unloading of all vehicles used. (See also Section 225.)
21	P		
22			
23		P	(g) Catering establishment.
24	8.5f		
25	<u> </u>	₽	(h) Printing shop.

1	
2	
3	
4	
5	
6	
7	
8	
9	
10	$PPPPPPPPP$ $\frac{P}{5,000}$
11	
12	PPPPPPPPPPPPPPPPPPPPPPPPPPPPPPPPPPPP
13	трррррррр — (к) Haraware stores and contractor supply operations.

SEC. 223. AUTOMOTIVE.

- All automotive uses that have vehicular use areas defined in Section 102.31 shall meet the screening

16 requirements for vehicular use areas in Section 142.



1													SEC. 223. AUTOMOTIVE.
2	₽	D	DI	₽₽	D	D	D	₽	D	D	D	D	(a) Sale or rental of new or used automobiles, when
3		1	r - r		1	_	<i>T</i>	<i>T</i>	1	1	-	<i>T</i>	conducted entirely within an enclosed building.
4	P			₽	P	P	P	P	D	D	${m heta}$	₽	(b) Sale or rental of new or used trucks, when conducted
5						1	1	1			1	•	entirely within an enclosed building.
6	C^*			ϵ	ϵ	₽	₽	₽	₽		₽	₽	(c) Lot for sale or rental of new or used automobiles.
8	C^*			ϵ	ϵ	P	₽	₽	₽		₽	P	(d) Lot for sale or rental of new or used trucks.
9	C^*			C	C	₽	₽	₽	₽		₽	₽	(e) Sale or rental of new or used automobile trailers.
10													(f) Automobile service station for the sale and dispensing of
11													gasoline, other motor fuels and lubricating oil directly into motor
12	NA.			NA	NA	NA	NΑ	NA	p	P	<u>P</u>	P	vehicles. The following activities shall be permitted at such a
13	, ,,,			, ,,,	77.1	72.1	72.3	72.1			_		service station if normally conducted entirely within an enclosed
14													building having no openings other than fixed windows or exits
15													required by law within 50 feet of any R District:
16													(1) The sale and dispensing of greases and brake fluids,
17													including motor vehicle lubrication; and the sale or installation
18													of tires, batteries and other accessories;
19													— (2) Miscellaneous minor servicing and adjusting, which may
20													include brakes, electrical equipment, fan belt, headlamps,
21													sparkplugs, air filter, distributor points, carburctor, and
22													generator charging rate;
23													(3) Installation of lamp globes, sparkplugs, oil filter or
24													filtering element, windshield wiper blades and motors, radiator
25													hose (without removal of radiator or water pump), battery cables

1										and fan belt;
2										——————————————————————————————————————
3										(5) The installation and servicing of smog control devices;
4										and
5		T								— — (6) Automobile washing and polishing of an incidental
6										nature, when performed primarily by hand and not including the
7										use of any mechanical conveyor blower or steam cleaning
8										device.
9		\parallel								- (g) Automobile service station as described above, with the
10										
11	p*		₽	₽	D	₽	D	D	P P	following minor automobile repairs permitted therewith is P conducted entirely within an enclosed building having no
12					<i>T</i>	<i>T</i>	<i>T</i>	7		
13										openings other than fixed windows or exits required by law
14		+								within 50 feet on any R District:
15										(1) Tuneup, including the repair or replacement of
16		\perp								distributors, sparkplugs and carburetors;
17										— (2) Brake repair;
18										— (3) Shock absorber replacement;
19										— (4) Muffler exchange, with no open flame or torch;
20										— (5) Wheel balancing and alignment;
21										(6) Wheel bearing and seals replacement;
22										
23		+								(7) Replacement of universal joints;
24										(8) Radiator mounting and dismounting, with repairs done
25		\dashv	-					\dashv		elsewhere;
										— (9) Clutch adjustments;

		П	I		1	1	Т		T	П		T	Т	
1														— (10) Repair or replacement of water pumps;
2														— (11) Repair or replacement of generators, alternators and
3														voltage regulators;
4														— (12) Repair or replacement of starters;
5														
6			+									ŀ		— (13) Repair or replacement of fuel pumps;
7														(14) Such other repairs as may be designated by the Chief of
8														the San Francisco Fire Department as minor repairs under
9														Paragraph 8.09(a)(5)(o) of Part II, Chapter IV (Fire Code) of the
10														San Francisco Municipal Code.
11														-(h) Repair garage for minor automobile repairs, limited to
12														those repairs and other activities permitted at an automobile
13											₽			service station as described above, and in addition the following
	₽			₽	<u>P</u>	P	₽	P	P		under	P	2	minor automobile repairs; all such repairs and other activities
14											7,500			shall be conducted entirely within an enclosed building having
15											gsf			no openings other than fixed windows or exits required by law
16														
17			-						+	H				within 50 feet of any R District.
18														(1) Body and fender repair limited to replacement of parts
19														and spot paint spraying; and
20														(2) Removal and replacement of engines, transmissions and
21														differentials, with repairs to these components done elsewhere.
22											₽			(i) Repair garage for the following major automobile repairs,
23											under			if conducted entirely within an enclosed building having no
24					₽		₽	₽	₽	P	5,000	₽		openings other than fixed windows or exits required by law
25											gsf			within 50 feet of any R District:
										Ľ	0°J			The state of the s

					1	1	T					
1												— (1) Internal engine repair or rebuilding;
2												(2) Repair or rebuilding of transmissions, differentials or
3												radiators;
4												(3) Reconditioning of badly worn or damaged motor
5												vehicles or trailers;
6												— (4) Collision service, including body, frame or fender
7												straightening or repair; and
8										+		
9		\perp								\perp		— (5) Full body paint spraying.
10												(j) Automobile wash, when providing on the premises a
11	<u>C*</u>			\mathcal{C}	C	C	$_{D}$	D	\boldsymbol{p}	<u> </u>	D	reservoir of vehicle storage and standing area, outside the
12				C				1	1		1	washing facilities, equal to at least 1/4 the hourly capacity in
13												vehicles of such facilities; provided,
14												(1) that incidental noise is reasonably confined to the
15												premises by adequate soundproofing or other device, and
16												— (2) that complete enclosure within a building may be
17												required as a condition of approval, notwithstanding any other
18												provision of this Code; but the foregoing provisions shall not
19												preclude the imposition of any additional conditions pursuant to
20												Section 303 of this Code.
21												(k) Tire recapping, if conducted on premises not less than 200
22					₽	₽	₽	₽	₽		₽	feet from any R District.
23		\parallel								\dag		(l) Parking lot, as regulated in Sections 155, 156 and 157 and
24	P^*				ϵ	P	₽	₽	C	ϵ	ϵ	other provisions of Article 1.5 of this Code.
25		$oxed{+}$					<u> </u>		H	$oxed{+}$		·
	₽	CC	C	C	C	₽	₽	P	C	CC	C	(m) Storage garage open to the public for passenger

							П				
											automobiles, as regulated in Sections 155, 156 and 157 and other
											provisions of Article 1.5 of this Code, where such storage garage
											is not a public building requiring approval by the Board
											Supervisors under other provisions of law and is complete
Ш											enclosed.
											(n) Storage garage open to the public for passeng
											automobiles, as regulated in Sections 155, 156 and 157 and oth
C* C		C	C	D	₽	D	C		C		provisions of Article 1.5 of this Code, where such storage gara
			U	r-	r-	1		•	U	U	is not a public building requiring approval by the Board
											Supervisors under other provisions of law and is not complete
											enclosed.
											(o) Storage garage open to the public for passeng
											automobiles, as regulated in Sections 155, 156 and 157 and other
$P^* _{P}$	P	₽	<u>P</u>	₽	₽	P	P	₽	P	P	provisions of Article 1.5 of this Code, where such storage gara
											is a public building requiring approval by the Board
											Supervisors under other provisions of law.
											(p) Major (nonaccessory) parking garage not open to
D G		<i>a</i>	<u> </u>	_		_			G.		public, as defined in Section 158 and as regulated therein and
₽ €	C	C	ϵ	₽	₽	P	C		C	C	Sections 155 and 157 and other provisions of Article 1.5 of the
											Code.
	Ī										(q) Parcel delivery service, limited to facilities for
											unloading, sorting and reloading of local retail merchandise
e ee	C	\overline{C}	NA	NA	NA	NA	P	P		P	home deliveries, where the operation is conducted entirely with
											a completely enclosed building; including garage facilities j
1 1	1										local delivery trucks, but excluding repair shop facilities.

			P	P	₽	₽	₽	P	₽	(r) Parcel delivery service, not subject to the above limitations.
ϵ		ϵ	₽	₽	₽	₽	₽	₽	₽	(s) Ambulance service.
		ϵ	P	₽	₽	₽	₽	P	P	(t) Storage garage for commercial passenger vehicles and light delivery trucks.
			C	₽	₽	₽	₽	₽₽	₽	(u) Storage yard for commercial vehicles or trucks, if conducted within an area completely enclosed by a wall or concealing fence not less than six feet high.
					ϵ	ϵ	₽	P	₽	(v) Truck terminal facility, if located not less than 200 feet from any R District.

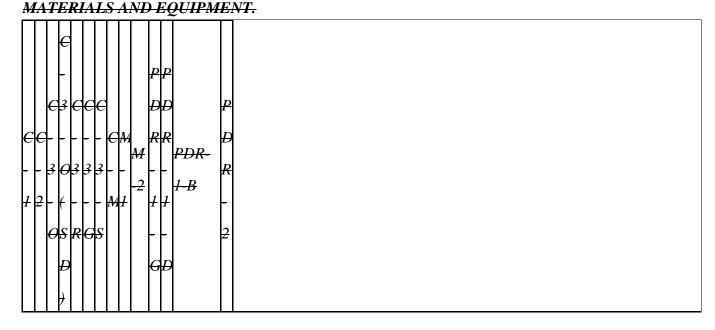
SEC. 224. ANIMAL SERVICES.



										SEC. 224. ANIMAL SERVICES.
	7				\int_{L}	D	D	DI	D D	(a) Animal hospital or clinic, if conducted entirely within an enclose
					~ I		Γ		r	building; not including a commercial kennel as specified below.
_		. —	١.	,. —						

(b) Animal hospital or clinic, if conducted on premises not less than 200 feet from any R District. (c) Commercial kennel, if conducted on premises not less than 200 feet from any R District. A "commercial kennel" shall mean any commercial or business premises or other premises where dogs are boarded for compensation, or are cared for or trained for hire, or are kept for sale or bred for sale, where the care, breeding or sale of the dogs is the principal means of livelihood of the occupants of the premises. (d) Riding academy or livery stable, if conducted on premises not less than pppp200 feet from any R District. (e) Cat boarding.

SEC. 225. WHOLESALING, STORAGE, DISTRIBUTION AND OPEN-AIR HANDLING OF



1	
2	
3	CCPPPPP -(a) Storage building for household goods.
4	
5	
6	PPPPPPPP 5,000 enclosed building, not including a storage warehouse.
7	gsf
8	
9	
10	
11	
12	
13	$\left[\begin{array}{c ccccccccccccccccccccccccccccccccccc$
14	conducted not less than 500 feet from any R or NC District.
15	(e) Bulk storage of explosives, if conducted not less than 500 feet
16	$\left \begin{array}{c c} & & & \\ & & & \\ & & & \\ \end{array}\right $
17	
18	
19	
20	law, within 50 feet of any R District.
21	$\begin{array}{ c c c c c c c c c c c c c c c c c c c$
22	$\left \begin{array}{c cccccccccccccccccccccccccccccccccc$
23	off street parking of all vehicles used and all operations including
24	
25	building. (See also Section 226.)

		-	 			1				
1								<u>P</u>		
2				D	P	D	P	under	D	(i) Lot for sale of new or used merchandise, not including any use
3					Γ	<i>T</i>		5,000	T	first specifically listed below.
4	Ш							gsf		
5								₽		
6				.	D	D		under		(j) Service yard for public utility, or public use of a similar
7				Ρ	<u>P</u>	₽	PI	5,000	₽	character, if conducted entirely within an area completely enclosed by
8								gsf		a wall or concealing fence not less than six feet high.
9	Ш							₽		
10								under		(k) Contractor's storage yard or yard for rental of contractors'
11					₽	₽	P		P	equipment if conducted within an area enclosed by a wall or
12								gsf		concealing fence not less than six feet high.
13	H							P		
14								ľ		(l) Yard for storage or sale of building materials or lumber,
15					P	₽	P		P	livestock feed, or coal, if conducted within an area enclosed by a wall
16								5,000		or concealing fence not less than six feet high.
17	H		$\frac{1}{1}$	_				gsf		
18					P	₽	Pl	2	₽	(m) Stone or monument yard, if conducted within an area enclosed
19	Ш									by a wall or a concealing fence not less than six feet high.
20										(n) Storage within a completely enclosed building of junk, waste,
21					P	<u>P</u>			₽	secondhand, discarded or salvaged materials, excluding automobile
22					-	<i>T</i>			<i>T</i>	wrecking operations as defined in this Section 225; and if conducted
23	Ш									not less than 200 feet from any R or NC District.
24	\prod									(o) Junkyard, if located not less than 200 feet from any R or NC
25	$\ \ $					₽			₽	District. Junkyard shall mean an outdoor space where junk, waste,
	$\ \ $									discarded or salvaged materials are stored or handled, including
	ш		 					-		

	 		_				
1							house-wrecking yards, used lumber yards and places or yards for
2							storage of salvaged house wrecking and structural steel materials and
3							equipment; excluding automobile wrecking operations as defined in
4							this Section 225, yards or establishments for the sale, purchase or
5							storage of used cars or machinery in operable condition, and the
6							processing of used, discarded or salvaged materials as part of a
7							permitted manufacturing operation in the same premises.
8							(p) Automobile wrecking operation; provided, (1) that there shall
9							be sufficient working space on the property to permit proper
10							functioning of the operation without use of any public right of way for
11							storage of inoperable vehicles or parts, (2) that the operation shall be
12							clearly separated from adjacent properties and public rights of way,
13							and (3) that the operation be conducted not less than 500 feet from any
14							R or NC District. No automobile wrecking operation lawfully existing
15							at the effective date hereof shall be continued more than three years
16			ϵ	ϵ		C	from said date unless a conditional use authorization for such
17							operation has been granted pursuant to this Code; provided, however,
18							that no such automobile wrecking operation eligible for governmental
19							payments to assist relocation shall be continued more than 1½ years
20							from said effective date unless a conditional use authorization for such
21							operation has been granted pursuant to this Code. The term
22							"automobile wrecking operation" as used herein shall mean the
23							disassembling, dismantling, junking or "wrecking" of motor vehicles of
24							any type, or the storage of such vehicles not in operable condition.
25				ϵ		C	(q) Hazardous waste facility, when conducted not less than 200 feet

from any R or NC District, which shall mean all contiguous land and structures, other appurtenances and improvements on the land used for treatment, transfer, storage, resource recovery, disposal or recycling of hazardous waste that is produced at an off-site facility, but shall not include a facility that: (1) manages only used oil, used oil filters, latex paint, antifreeze, small household batteries or lead acid batteries; or (2) establishes that it is not required to obtain a hazardous waste facility permit from the State of California. The terms "hazardous waste," "treatment," "transfer," "storage," "disposal," "off-site facility," and "used oil" as used herein shall have the meaning given those terms in the California Health and Safety Code, Division 20, Chapter 6.5, Articles 2 and 13, which are hereby incorporated by reference.

SEC. 226. MANUFACTURING AND PROCESSING.

$\begin{array}{c ccccccccccccccccccccccccccccccccccc$	- PDR- -2
---	-------------------------

									1	T	
1					A	A			under		the assembly, packaging, repairing or processing
2									5,000 gsf		of previously prepared materials, which are
3											conducted within a building but do not occupy the
4											ground story of any building; provided:
5											(1) That no part of a building so occupied
6											shall have any opening, other than fixed windows
7											and exits required by law, within 50 feet of any R
8											District;
9	T										— (2) That the mechanical equipment required
10											for such uses, together with related floor space
11											used primarily by the operators of such
12											equipment, shall not in the aggregate occupy
13											more than ¼ of the gross floor area of the
14											building in which the uses are located; and
15				Ħ							— (3) That no machine shall be used that has
16											more than five horsepower capacity.
17	+			H	1						
18											(b) Light manufacturing which occupies not
19											more than ½ the ground story of the building and
20									<u>P</u>		involves or requires no machine that has more
21				PI	№ 2	N	₽	₽	under	₽	than five horsepower capacity, if conducted
22					A	A			5,000 gsf		entirely within an enclosed building; provided,
23											that no part of a building so occupied shall have
24											any opening, other than fixed windows and exits
25	\parallel	igert	\bot	\coprod		-					required by law, within 20 feet of any R District.
				₽Į	Ŋ	N	<u>P</u>	₽	<u>P</u>	₽	-(c) Light food-processing for delicatessen,

1								A	A		
2											
2											
4											
5											
6											
7								₽	₽	<u>P</u>	₽
8											
9											
10		P	₽	P	P	P	P	P	P	<u>P</u>	₽
11											
12											
13		₽	₽	₽	P	P	P	₽	P		
14											
15							_	n	_		
16							μ	P	μ		
17											
18											
19											
20								P	₽	ϵ	ϵ
21											
22											
23											
24											
25											

under

 \boldsymbol{P}

 \boldsymbol{p}

under

under

2,500 gsf

5.000 gsf

 \boldsymbol{p}

₽

C

C

5,000 gsf

catering or restaurant supply, if conducted entirely within an enclosed building; provided, that no part of a building so occupied shall have any opening, other than fixed windows or exits required by law, within 20 feet of any R District.

- -(d) Light manufacturing, not including any use first specifically listed below.
- (e) Industrial or chemical research or testing laboratory, not involving any danger of explosions.
- (f) Life Science laboratory (as defined in Sections 890.52 and 890.53).
- (g) Battery manufacture, if conducted on premises not less than 200 feet from any R District.
- (h) Any of the following uses, when conducted within a completely enclosed building; provided, that no part of a building so occupied shall have any opening, other than fixed windows or exits required by law, within 50 feet of any R District:
- (1) Automobile assembling.
- (2) Bottling plant, brewery, dairy products plant, malt manufacturing or processing or malt products plant;

I	Т	ПТ	Т	Т	T	П	1	1			1		
1													— (3)—Ice manufacturing plant;
2													— (4) Concrete mixing, concrete products
3													manufacture;
4													(5) Electric foundry or foundry for
5													nonferrous metals;
6													
7													(6) Metal working or blacksmith shop;
8													excluding presses of over 20 tons' capacity and
9				_	-			_					machine operated drophammers.
10													(7) Enameling, lacquering, wholesale paint
11													mixing from previously prepared pigments and
12													vehicles;
13													— (8) Woodworking mill, manufacture of
14													wood-fibre, sawdust or excelsior products not
15													involving chemical processing.
16													(i) Manufacture of cereals, distilled liquors,
17													felt or shoddy, hair or hair products, pickles,
18													sauerkraut, vinegar, yeast, soda or soda
19								PC		ϵ		\overline{C}	compounds, structural clay products, meat
20													products, not including any use first specifically
21													listed below.
								D.C.		C		C	
22		H		+				PC		ϵ		ϵ	-(j) Flour mill.
23	_	ig	4	\perp				PC		ϵ		ϵ	-(k) Sugar refinery.
24								PC		ϵ		ϵ	-(l) Wool pulling or scouring.
25								cc	_	ϵ		ϵ	—(m) Blast furnace, rolling mill, smelter.

1 2 3 4				ϵ		ϵ	-(n) Manufacture of corrosive acid or alkali, cement, gypsum, lime, plaster of paris, explosive, fertilizer, glue or gelatine from fish or animal refuse.
5 6				CC		ϵ	-(o) Production or refining of petroleum products.
7			F	<u> </u>		ϵ	(p) Steam power plant.
8				₽		C	-(q) Shipyard.
9 10 11 12 13			PF	N A		ϵ	(r) Live storage, killing or dressing of poultry or rabbits for retail sale on the premises, if conducted on premises not less than 200 feet from any R District.
14 15 16				₽		ϵ	(s) Live storage, killing or dressing of poultry or rabbits, if conducted on premises not less than 200 feet from any R District, without limitation as to nature of sale.
18				ϵ			(t) Stockyard, livestock feed yard, abattoir.
19 20 21 22 23			€	E CC		€	(u) Rendering or reduction of fat, bones or other animal material, where adequate provision is made for the control of odors through the use of surface condensers and direct-flame afterburners or equivalent equipment.
24 25				C			(v) Incineration of garbage, refuse, dead animals or parts thereof.

1		
2	$egin{array}{ c c c c c c c c c c c c c c c c c c c$	
3		
4		
5		
6		
7		
8		
9		
10		
11		
12		
13		
14		
15		
16		
17		
18		_
19		_
20		
21		
22		
23	SEC. 226.1. CONDITIONAL USE CRITERIA	F

(w) The following uses, when conducted not less than 500 feet from any R or NC District:

(1) Manufacture, refining, distillation or treatment of any of the following: abrasives, acid (noncorrosive), alcohol, ammonia, asbestos, asphalt, bleaching powder, candles (from tallow), celluloid, chlorine, coal, coke, creosote, dextrine, disinfectant, dye, enamel, gas carbon lampblack, gas (acetylene or other inflammable), glucose, insecticide, lacquer, linoleum, matches, oilcloth, oil paint, paper (or pulp), perfume, plastics, poison, potash, printing ink, refuse mash or refuse grain, rubber (including balata or gutta percha or crude or scrap rubber), shellac, shoe or stove polish, soap, starch, tar, turpentine, varnish; Curing, smoking or manufacture of fish oil; (3) Tanning or curing of raw hides or skins; (4) Foundry, structural iron or pipe works,

boilermaking where riveting is involved,

locomotive works, roundhouse or railroad shop.

SEC. 226.1. CONDITIONAL USE CRITERIA FOR POWER PLANTS.

(a) Applicability. These controls shall apply to all power plants in M-1 and M-2 Zones.

(b) Prior Nonconforming Uses. Consistent with Article 1.7 of the Planning Code, nonconforming power plant uses shall require conditional use authorization in order to enlarge, Supervisor Wiener

24

1	intensify, or extend the use if such changes would expand a power plant use, make it more permanent
2	or substantially change the use. An intensification of use shall include the following changes, withou
3	limitation and in addition to the criteria set forth in Article 1.7 of the Planning Code:
4	(1) An increase in output capability by more than 10% (either an increase in capacity
5	or increase in planned or permitted output per year);
6	(2) A change in type of fuel;
7	(3) A greater than five percent increase in the volume of monthly discharge of waste
8	water into the sewer or into the San Francisco Bay, or an increase in the temperature of existing waste
9	water discharges into the San Francisco Bay;
10	(4) Any increase greater than five percent in the emission rate or the total annual ton
11	of emission for particulate precursors, ozone precursors or greenhouse gases;
12	(5) A greater than five percent increase in the volume of regulated substances used on
13	site on a monthly basis, or in the volume of regulated substances stored on-site or in the volume of
14	regulated substances transported to the site on a monthly basis; or
15	(6) Improvements to any power generation unit costing more than 25 percent of the
16	assessed value of the same unit prior to improvement.
17	(c) Criteria. In acting on any application for conditional use authorization for a power plan
18	under Section 226(p), the Commission shall consider the conditional use authorization requirements se
19	forth in Article 3 of the Planning Code and, in addition, shall only approve an application for a
20	conditional use authorization if facts are presented to establish that, on the basis of the record before
21	the Commission:
22	(1) The benefits to the City's energy system resulting from the energy generated by the
23	proposed power plant cannot be obtained in a reasonable time from a technically and economically
24	feasible power plant and/or energy conservation project that would have materially fewer potentia

environmental impacts considering, but not limited to, the following: (a) emissions of criteria air

pollutants and greenhouse gas emissions; (b) stormwater and wastewater discharges; and (c) noise and vibration impacts.

(2) A newly proposed power plant use would not directly and adversely impact existing or reasonably foreseeable adjoining land uses, or, as applied to a prior nonconforming use, the extension of the power plant use or the increase in intensity of the use would not result in increased direct and adverse impacts on existing or reasonably foreseeable adjoining land uses; and

(3) Granting conditional use authorization would not reasonably be expected to leave known contamination in place in such a way that would prolong or increase public health risks associated with such contamination at levels inconsistent with a risk-based remediation consistent with the proposed power plant use; and

(4) Granting conditional use authorization would not reasonably be expected to preclude future redevelopment and reuse of the property for non-power plant uses.

(d) Written Findings. The Planning Commission shall make detailed written findings explaining the basis for its decision under this Section.

(e) Severability. In the event that a court or agency of competent jurisdiction holds that federal or state law, rule or regulation invalidates any clause, sentence, paragraph of this Section or the application thereof to any person or circumstances, it is intended that the court or agency sever such clause, sentence, paragraph or section so that the remainder of this Section shall remain in effect.

SEC. 227. OTHER USES.

DEC. 227.	OTHER US	_,			
C-3-C-3-3-3-3-4-2-0-0-R	- 3- C- C- 3-SM	<i>M</i> −1	PDR	<i>PDR-1-B</i>	PDR-2

1			S												
2			Ł												
3)												
4															
5	p*	<u>P*</u>					₽	<u>P</u>	₽	₽	P	₽	<u>P</u>	<u>P</u>	(a) Greenhouse.
6	P^*	P^*	<u>P</u>	₽	₽	₽	₽	<u>P</u>	₽	₽	<u>P</u>	<u>P</u>	<u>P</u>	<u>P</u>	(b) Urban Agriculture.
7															(c) Mortuary establishment,
8															including retail establishments that
9		ϵ				ϵ	ϵ	P	₽	₽	₽		<u>P</u>	<u>P</u>	predominantly sell or offer for sale
10															caskets, tombstones, or other funerary
11															goods.
12															
13															(d) Public structure or use of a
14															nonindustrial character, when in
15	₽	P	₽	₽	P	₽	P	₽	₽	₽	ϵ	ϵ	ϵ	ϵ	conformity with the General Plan.
16															Such structure or use shall not include
17															a storage yard, incinerator, machine
18															shop, garage or similar use.
19															-(e) Utility installation, excluding
20															Internet Services Exchange (see
21	p*	P^*	C	\overline{C}	\overline{C}	₽	P	<u>P</u>	₽	₽	₽	₽	ϵ	<u>P</u>	Section 227(r)); public service facility,
22															excluding service yard; provided that
23															operating requirements necessitate
24															location within the district.
25				6			6			6					(f) Public transportation facility,
	C *	C^*	E	\overline{C}	C	ϵ	C	E	ϵ	C	$\frac{C}{C}$	ϵ		ϵ	whether public or privately owned or

	í		ı	i	i	ı	ı	1	i	ı	ı	1					İ
1																	operated, when in conformity with the
2																	General Plan, and which does not
3																	require approval of the Board of
4																	Supervisors under other provisions of
5																	law, and which includes:
6																	— (1) Off-street passenger terminal
7																	facilities for mass transportation of a
8																	single or combined modes including
9																	but not limited to aircraft, ferries,
10																	fixed-rail vehicles and buses when
11																	such facility is not commonly defined
12																	as a boarding platform, bus stop,
13																	transit shelter or similar ancillary
14																	feature of a transit system; and
15																	— (2) Landing field for aircraft.
16																	
17																	(g) Public transportation facility,
18																	when in conformity with the General
19	C^*	<i>C</i> *	ϵ	ϵ	ϵ	ϵ	ϵ	ϵ	₽	P	₽	P				P	Plan, other than as required in (f) of
20																	this Section or as in Sections 223 and
21																	226 of this Code.
22																	(h) Commercial wireless
23																	transmitting, receiving or relay
24	₽	₽	₽	₽	₽	₽	₽	P	₽	₽	₽	₽	4	\mathcal{C}	ŀ	<u>P</u>	facility, including towers, antennae,
25																	and related equipment for the
																	transmission, reception, or relay of

		ı	ī		ī	i			ı		i						1
1																	radio, television, or other electronic
2																	signals where:
3																	— (1) No portion of such facility
4																	exceeds a height of 25 feet above the
5																	roof line of the building on the
6																	premises or above the ground if there
7																	is no building, or 25 feet above the
8																	height limit applicable to the subject
9																	site under Article 2.5 of this Code,
10																	whichever is the lesser height; and
11																	(2) Such facility, if closer than
12																	1,000 feet to any R District (except for
13																	those R Districts entirely surrounded
14																	by a C 3, M or a combination of C 3
15																	and M Districts), does not include a
16																	parabolic antenna with a diameter in
17																	excess of three meters or a composite
18																	diameter or antennae in excess of six
19																	meters. (See also Section 204.3.)
20																	(i) Commercial wireless
21																	transmitting, receiving or relay
22	$\boldsymbol{\epsilon}$	\overline{C}	ϵ	ϵ	\overline{C}	ϵ	\overline{C}	$\frac{C}{C}$	\overline{C}	\overline{C}	ϵ	ϵ	ϵ	7	H	ϵ	facility, as described in Subsection
23																	227(h) above, where:
24																	— (1) Any portion of such facility
25																	exceeds a height of 25 feet above the
	I	I	I	I	I	I	I	I	I	l	I	J	I		J		I

								1			i	1	Ī	Ī	
1															roof line of the building on the
2															premises or above the ground if there
3															is no building, or 25 feet above the
4															height limit applicable to the subject
5															site under Article 2.5 of this Code,
6															whichever is the lesser height; or
7															(2) Such facility, if closer than
8															1,000 feet to any R District (except for
9															those R Districts entirely surrounded
10															by a C-3, M or combination of C-3
11															and M Districts), includes a parabolic
12															antenna with a diameter in excess of
13															three meters or a composite diameter
14															of antennae in excess of six meters.
15															(See also Section 204.3.)
16															(j) Sale or lease sign, as defined
17	P^*	<u>P*</u>	₽	₽	₽	₽	₽	₽	₽	₽	₽	₽	₽	₽	and regulated by Article 6 of this
18															Code.
19															(k) General advertising sign, as
20		<u> </u>	<u>P</u>	P	<u>P</u>	D	₽	D.	P	₽					defined and regulated by Article 6 of
21		1	μ	1	1	1	1	1	1						this Code.
22															
23	P^*	<u>P*</u>	₽	₽	₽	₽	₽	₽	₽	₽	₽	₽	₽	₽	(l) Access driveway to property in
24															any C or M District.
25	ϵ	ϵ						C	ϵ	ϵ	<i>C</i> #	<i>C</i> #	<i>C</i> #	<i>C</i> #	—(m) Planned Unit Development, as
															defined and regulated by Section 304

fence. (o) Temporary uses, as specified is and regulated by Sections 205 through 205.2 SEE SECTIONS 205 THROUGH 205.2 P P P P P P P P P P P P P P P P P P P	1 2 3 4 5									₽						and other applicable provisions of this Code. (n) Any use that is permitted as a principal use in any other C, M, or PDR District without limitation as to
SEE SECTIONS 205 THROUGH 205.2 SEE SECTIONS 205 THROUGH 205.2 P P P P P P P P P P P P P P P P P P P	_															enclosure within a building, wall or
9 10 SEE SECTIONS 205 THROUGH 205.2 11 12 13 14 15 16 17 18 19 20 21 20 20 21 20 20 20 20 20 20 20 20 20 20 20 20 20	_															fence.
10 SEE SECTIONS 205 THROUGH 205.2 205.2 of this Code. (*See Section 212(a)) 12 PPPPPPPPPPPPPPPPPPPPPPPPPPPPPPPPP																(o) Temporary uses, as specified in
205.2 of this Code. (*See Section 212(a).) 212(a).) p p p p p p p p p p p p p p p p p p p	CE	7F S	SEC	TIC	MC	204	5 <i>T</i> 1	UR/		СH	205.2	<u>.</u>				and regulated by Sections 205 through
12 P P P P P P P P P P P P P P P P P			LC	110	110	200	, 11	11(<i>J11</i>	203.2					205.2 of this Code. (*See Section
13 14 15 16 17 18 19 20 21 CCCCCCCCCCCCCCCCCCCCCCCCCCCCCCCCC		ı	1		T			1								212(a).)
14 15 16 17 18 19 20 21 22 21 22 21 22 21 22 21 22 21 22 21 22 21 22 21 22 21 22 21 22 21 22 21 22 21 22 22	₽	₽	₽	₽	₽	₽	₽	₽	₽	₽	P ##	<i>P##</i>	<i>P##</i>		P ##	(p) Arts activities.
15 16 17 18 19 20 21 21 22 21 22 22 21 22 22 22 23 24 25 26 26 27 28 28 28 29 20 20 20 20 20 20 20 20 20 20 20 20 20																(q) Waterborne commerce,
16 17 18 19 20 21 22 21 CCCCCCCCCCCCCCCCCCCCCCCCCCC																navigation, fisheries and recreation,
P P P P P P P P P P																and industrial, commercial and other
18 19 20 21 22 CCCCCCCCCCCCCCCCCCCCCCCCCCCCCC		₽							₽	₽					₽	operations directly related to the
19 20 21 22 CCCCCCCCCCCCCCCCCCCCCCCCCCCCCC																conduct of waterborne commerce,
20 21 $C C C C C C C C C C C C C C C C C C C $																navigation, fisheries or recreation on
$\begin{array}{c ccccccccccccccccccccccccccccccccccc$																property subject to public trust.
22 $defined in Section 209.6(c)$.																(r) Internet Services Exchange as
		ϵ	$\frac{C}{C}$	$\frac{C}{C}$	$\frac{C}{C}$	$\frac{C}{C}$	C	C	\mathcal{C}	$\frac{C}{C}$	C	C	C		€	defined in Section 209.6(c).
											₽	P	P		P	(s) Fringe financial services, as
20	24										unde	under	under		under	defined in Section 249.35, and subject
	P	₽	P	₽	P	₽	₽	₽	₽					- gs/	2,500	to the restrictions set forth in Section
	.5										2,50	gsf	per	lot;	gsf per	249.35, including, but not limited to,

1										0 gsf	per	and	lot and	that no new fringe financial service
2												subject to	subject	shall be located within a ¼ miles of an
3										lot;	ϵ	controls of	to	existing fringe financial service.
4										ϵ	above	Sec. 121.8	controls	
5										abov			of Sec.	
6										e			121.8	
7														(t) Small Enterprise Workspace
8														(S.E.W.). An S.E.W. is a single
9														building that is comprised of discrete
10														workspace units which are
11														independently accessed from building
12														common areas.
13														— (1) The S.E.W. building must
14														meet the following additional
15														requirements:
16														(A) Each unit may contain only
17	NA N	ANA	NA	NA	NA	NA	NA	NA	NA	₽	P	NP	NP	uses principally or conditionally
18														permitted in the subject zoning district,
19														or office uses (as defined in Section
20														890.70);
21														——————————————————————————————————————
22														to any per parcel size controls of the
23														subject zoning district;
24														—— (C) No residential uses shall be
25														permitted;
	Super	visor \	Vien	er										(D) Fifty percent of the units in

	 	 	 ī		
1					the building must contain no more
2					than 500 gross square feet each, while
3					the remaining fifty percent of the units
4					in the building must contain no more
5					than 2,500 gross square feet each; an
6					exception to this rule applies for
7					larger PDR spaces on the ground
8					floor, as described in subsection (E)
9					below
10					(E) An S.E.W. building may
11					contain units larger than 2,500 square
12					feet on the ground floor as long as
13					each such unit contains a principal
14					PDR use. For the purposes of this
15					Section, a PDR use is one identified in
16					Sections 220, 222, 223, 224, 225, 226,
17					227(a), 227(b), and 227(p) of this
18					Code. Such PDR units may be
19					independently accessible from the
20					street.
21					(F) After the issuance of any
22					certificate of occupancy or completion
23					for the building, any merger,
24					subdivision, expansion, or other
25					change in gross floor area of any unit
					shall be permitted only as long as the

	1 1	ı	1				I	ı	I			l	ı		
1															provisions of this subsection (D) and
2															(E) are met. To facilitate review of any
3															such project, all such applications will
4															be referred to the Planning
5															Department, and applicants are
6															required to submit full building plans,
7															not just the unit(s) subject to the
8															change in floor area.
9															— (2) S.E.W. units may be
10															established only in new buildings or in
11															buildings for which a first certificate
12															of occupancy or completion was
13															issued after the effective date of this
14															Section.
15															(3) Where permitted, S.E.W.
16															Buildings are exempt from the controls
17															in Sec. 230 limiting demolition of
18															industrial buildings.
19										₽	₽				
20											subje				
21										ect	ct to				
22											contr				(u) Integrated PDR, as defined in
23	NA	VA NA	1 <i>NA</i>	NA	NA	NA	NA	VA A	<i>∖</i> A			N₽	N	P	Sec. 890.49.
24										rols					566. 690.49.
25											890.4				
										sec.	ο σο. τ Δ				
	Supe	 ervisor	 Wier	l ner					İ	o cc.	ľ l	l	I		

1	of any Planned Unit Development in
2	these districts.]
3	{*See Section 212(a)}
4	

SEC. 237. AUTOMOTIVE SPECIAL USE DISTRICT.

In order to provide for a major automotive area with a citywide and regional market, there shall be an Automotive Special Use District as designated on Sectional Map No. 2-SU02 of the Zoning Map of the City and County of San Francisco. The following provisions shall apply within such special use district:

(a) Wholesaling of automotive parts and any <u>A</u>automotive <u>U</u>use, <u>as defined in Section 102</u> <u>listed in Section 223</u> of this Code when connected with and incidental to the sale of new or used automobiles, shall be permitted as principal uses. In addition, any <u>A</u>automotive <u>U</u>use <u>listed in Section 223</u> that is not connected with and incidental to the sale of automobiles, and not otherwise permitted, may be permitted as a conditional use by the <u>City</u> Planning Commission under Section 303 of this Code.

SEC. 238. NOB HILL SPECIAL USE DISTRICT.

In order to provide for an established area with a unique combination of uses and a special identity, there shall be a Nob Hill Special Use District as designated on Sectional Map No. *I*-SU*01* of the Zoning Map *of the City and County of San Francisco*. The following provisions shall apply within such special use district:

- (a) A <u>hH</u>otel, inn or hostel, as defined in <u>Section 102</u> <u>described in Section 209.2(e)</u> of this Code, may be permitted by the <u>City</u> Planning Commission as a conditional use under Section 303 of this Code.
- (b) In connection with any permitted principal or conditional use located in such $\underline{s}\underline{S}$ pecial $\underline{u}\underline{U}$ se $\underline{d}\underline{D}$ istrict, incidental commercial uses may be permitted by the \underline{Ciry} -Planning Supervisor Wiener

BOARD OF SUPERVISORS

- 1 Commission as a conditional use under Section 303 of this Code, if designed primarily for occupants of and visitors to the use to which they are incidental, accessible to the general public only from within the building, and not identified outside the building by means of any sign or signs.
 - (c) A <u>Private Community Facility</u> private lodge, private clubhouse, private recreational facility or community facility other than as specified in <u>Planning Code Subsection 209.4(a)</u> of as defined in <u>Section 102 of</u> this Code, and <u>that which</u> is not operated as a gainful (for-profit) business may be permitted by the Planning Commission as a conditional use under Section 303 of this Code.
 - (d) Eating and <u>aD</u>rinking uses as defined in Section <u>102</u> <u>790.34</u> of this Code, with the exception of <u>Eating and Drinking uses that are also defined as Formula Retail large fast food restaurants as defined in Section 790.90 of this Code, may be permitted by the Planning Commission as a conditional use under Section 303 of this Code. The limitations on design, accessibility, and identification set forth in Subsection (b) above shall not apply to such uses hereby permitted.</u>
 - (e) Signage for principal permitted uses or for $e\underline{E}$ ating and $d\underline{D}$ rinking uses within the Nob Hill Special Use District shall be limited as per $\underline{Planning\ Code}$. Section 606 $\underline{of\ this\ Code}$ with the exception that projecting signs in the form of sign copy on canopies and awnings shall be permitted for $e\underline{E}$ ating and $d\underline{D}$ rinking uses in lieu of wall signs unless otherwise limited as a condition of approval of a conditional use authorization.
 - (f) The various uses provided for in Subsections 238(a) through 238(e) above are not permitted in any portion of a building \underline{that} \underline{which} is devoted to a \underline{dD} welling \underline{uU} nit or to \underline{gG} roup \underline{hH} ousing as defined in Section $\underline{102}$ $\underline{209.2(a)}$ of this Code.
 - (g) Awnings, canopies, and marquees, as regulated in Section 136.3 of this Code, shall be permitted in the Nob Hill Special Use District.

SEC. 239. WASHINGTON-BROADWAY SPECIAL USE DISTRICT.

In order to provide for certain areas with special traffic and parking considerations, many existing buildings of small scale and established character \underline{that} which have been and will be retained and converted, and certain wholesaling activities carried on with distinct benefit to the \underline{eC} ity, there shall be \underline{a} two Washington-Broadway Special Use District, as designated on Sectional Map No. $\underline{+SU01}^*$ of the Zoning Map \underline{of} the City and County of San Francisco. The following provisions shall apply:

- (a) **Required Parking.** No parking is required for any use, as provided in Section 161(d) of this Code.
- (b) <u>Drive-up Facilities</u> <u>Drive-in uses</u>. Drive-up <u>Ff</u>acilities, as defined in Section <u>102</u> 890.30 of this Code, are not permitted.
- (c) **Parking lots**. A <u>Public Auto pParking ILot, or a Public Auto Parking Garage</u>, shall not be permitted as a permanent use, <u>and shall A Public Auto Parking Lot may</u> be permitted as a temporary use for up to five years only upon approval by the Planning Commission as a conditional use under Section 303 of this Code.
- (d) **Parking Pricing.** The parking pricing requirements of Section 155(g) shall apply within the district.

SEC. 240.1. WATERFRONT SPECIAL USE DISTRICT NO. 1.

The following provisions shall apply within Waterfront Special Use District No. 1:

(a) Maritime Uses and Related Accessory Uses Related to Maritime Uses. Maritime uses within Waterfront Special Use District No. 1 include those uses that require access to or use of San Francisco Bay waters in order to function or operate in the normal course of business, including but not limited to those uses associated with waterborne commerce, navigation, fisheries and recreation, and industrial, commercial and other operations directly related to the conduct of waterborne commerce, navigation, fisheries and recreation. A related minor use that which is identified as an acceptable, existing, or interim land use in the Waterfront Land Use Plan adopted by the Port Supervisor Wiener

Commission and <u>that</u> <u>which</u> is either necessary to the operation or enjoyment of a <u>mMaritime</u> <u>thuse, as defined in Section 102 of this Code</u>, or is appropriate, incidental, and subordinate to any such use, shall be permitted as an accessory use when located on the same lot, provided that the use does not involve the use of more than <u>one-third</u> <u>1//3</u> of the site area occupied by such use and the principal or conditional use to which it is accessory, except in the case of accessory off-street parking and loading.

(b) Principal uses shall include:

- (1) Maritime #<u>U</u>ses as defined <u>in Section 102 of this Code</u> above in paragraph (a) shall be permitted as principal uses;
- (2) Any use *that which* is listed in *the this* Code as a permitted use in the district established by Section 201 applicable to the particular property involved shall be permitted as a principal use if the use is identified as an acceptable, existing, or interim land use in the Waterfront Land Use Plan adopted by the Port Commission.
- (c) Conditional uses shall include any use that which is listed in the this Code as a conditional use in the district established by Section 201 applicable to the particular property involved, provided that the use is identified as an acceptable, existing, or interim land use in the Waterfront Land Use Plan adopted by the Port Commission. The specific use or uses requiring a conditional use within a project, and not the project in its entirety, shall be subject to the provisions set forth in Section 303 and Article 3.5 of this Code and Subsection (d), below.
- (d) Any use, other than <u>mMaritime uUses</u> <u>defined described</u> in <u>Section 102 of this Code</u> <u>Subsection (b)(1) of this Section</u>, <u>that which</u> is listed in this Code as a permitted use or conditional use in the use district established by Section 201 applicable to the particular property involved, that involves (1) new construction or (2) substantial exterior alterations visible from the street or other major public site, excluding minor changes including but not limited to maintenance, alterations, and repairs involving replacing features with similar features or

- (3) Provision to the extent feasible, along the sea wall and along the perimeters of piers or platforms, of public access and of open spaces available for public use and suitable for viewing purposes or water-oriented recreation;
- (4) Limitation of water coverage in the Northern Waterfront area from the Hyde Street Pier to Pier 46 so as not to exceed the degree of coverage by piers as existing at the effective date of this Section:
- (5) Construction of new piers or platforms so that the water's edge shall be maintained at the sea wall where feasible;
- (6) Provision or maintenance of view corridors along streets into the Bay, and of panoramic views, in accordance with the view policies of the Northeastern Waterfront Plan, a part of the General Plan; and
- (7) Development over the water generally on piers or platforms rather than on fill.

16

17

18

19

20

21

22

23

24

- (f) Off-street parking requirements may be modified by the Planning Department and Planning Commission, as provided in Section 161(f) of this Code.
- (g) The basic floor area ratio limit shall be 5.0 to 1 to the extent provided in Section 124(e) of this Code. To calculate the floor area ratio on piers under the jurisdiction of the Port Commission, all building permit applications shall include a map of the lot or lease area with precise boundaries showing its location on the pier under consideration. The proposed lot shall be reviewed and approved as part of the building permit and be the basis for further alterations or expansions of the structure.

SEC. 241. DOLORES HEIGHTS SPECIAL USE DISTRICT.

In order to preserve and provide for an established area with a unique character and balance of built and natural environment, with public and private view corridors and panoramas, to conserve existing buildings, plant materials and planted spaces, to prevent unreasonable obstruction of view and light by buildings or plant materials, and to encourage development in context and scale with established character and landscape, there shall be a Dolores Heights Special Use District as designated on Sectional Map No. 7 SU07 of the Zoning Map of the City and County of San Francisco. In this dDistrict, all provisions of the City Planning Code applicable in RH-1 Districts shall continue to apply except that rear yard and height limit provisions of this Section 241 shall be substituted for rear yard and height limit provisions found elsewhere in this Code.

- (a) The minimum rear yard depth shall be equal to 45 percent of the total depth of the lot on which building is situated, but in no case shall the rear yard be less than 25 feet deep.
- (b) No portion of a building shall exceed a height of 35 feet above the existing grade of the lot, with the intent that the building shall be contained within an envelope that slopes upward or downward with the slope of the property. The "height of a building" for purposes of this Section, shall be measured in the manner described in Section 260 102.12 of the City

- *Planning this* Code, whether the lot being measured slopes upward or downward from the street.
 - (c) Variances may be granted from the rear yard and height limit provisions in Paragraphs (a) and (b) above in accordance with procedures specified in Section 305 of *this* the City Planning Code provided that no such variance shall permit a building to have a height in excess of that otherwise permitted in an RH-1 District.

SEC. 243. VAN NESS SPECIAL USE DISTRICT.

- (a) **General.** A Special Use District entitled the Van Ness Special Use District, the boundaries of which are shown on Sectional Map No. SU02 of the Zoning Map <u>of the City and County of San Francisco</u>, is hereby established for the purposes set forth below.
- (b) **Purposes.** In order to implement the objectives and policies of the Van Ness Avenue Area Plan, a part of the General Plan, which includes (i) (1) creation of a mix of residential and commercial uses on the boulevard, (ii) (2) preservation and enhancement of the pedestrian environment, ((iii) (3) encouragement of the retention and appropriate alteration of architecturally and historically significant and contributory buildings, (iv) (4) conservation of the existing housing stock, (v) (5) enhancement of the visual and urban design quality of the street, and (vi) (6) the establishment of an area appropriate for a medical center use (the "Van Ness Medical Use Subdistrict") to support citywide and regional health care at the transit nexus of Van Ness Avenue and Geary Boulevard, the following controls are imposed in the Van Ness Special Use District.
- (c) **Controls.** All provisions of the *City*-Planning Code applicable to an RC-4 District shall apply except as otherwise provided in this Section.
- (1) **Basic Floor Area Ratio.** The basic floor area ratio limit shall be 7.0 to 1 in the 130-foot height district and at the hospital site within the Van Ness Medical Use Subdistrict, and 4.8:1 in the 80-foot height district. These limits shall apply to dwellings notwithstanding Section 124(b) of this Code, including floor space used for nonaccessory off-

- street parking, driveways, and maneuvering areas. The floor area ratio may be increased to
- 2 up to 7.5:1 for a medical office building if located within the Van Ness Medical Use Subdistrict.
- *respectively*. The provisions allowing a floor area premium set forth in Section 125(a) shall not

For definitions of fFloor

5 apply in the Van Ness Special Use District.

- (2) **Housing Density.** The restrictions on density set forth in *the Zoning Control Tables Sections 207, 207.1, 208, 209.1 and 209.2 of this Code* shall not apply.
- (3) **Height and Bulk Restrictions.** See Height and Bulk Map No. HT02. See Section 270 of this Code for bulk limits. However, medical centers within the Van Ness Medical Use Subdistrict subject to otherwise applicable standards for bulk limits per Sections 270 and 271(c)(2) shall be permitted to exceed such standards to allow for unique massing and volume required for medical facilities, if authorized as a Conditional Use pursuant to Section 303 of this Code, in lieu of findings otherwise required under Section 271 of this Code.
- (4) **Awnings, Canopies**, and Marquees. Medical centers within the Van Ness Medical Use Subdistrict subject to otherwise applicable standards for awnings per Section 136.1 of this Code shall be permitted to exceed such standards to allow for coverage of patient drop-off and entry areas.
- (5) Medical Centers within the Van Ness Medical Use Subdistrict subject to otherwise applicable standards for obstructions over streets or alleys per <u>*Section 136(c)(1)(B)</u> of this Code shall be permitted to exceed such standards for vertical dimensions and horizontal projections for architectural features to provide visual interest, achieve appropriate articulation of building fa<u>e</u><u>c</u>ades, and reduce pedestrian level wind currents.
- (6) **Rear Yards.** The requirements of this Code applicable to rear yards may be modified or waived by the Zoning Administrator pursuant to Section 307(g) if all of the following conditions are met:

(A)	The interior block	k open space	formed by	the rear y	ards of	abutting
properties will not be ad	versely affected; a	nd				

- (B) A comparable amount of usable open space is provided elsewhere on the lot or within the development where it is more accessible to residents; and
- (C) The access of light and air to abutting properties will not be significantly impeded.

This provision shall be administered pursuant to the procedures *that which* are applicable to variances, as set forth in Sections 306.1 through 306.5 and 308.2 of this Code.

(7) **Required Setbacks.** Setbacks for buildings exceeding a height of 50 feet shall be regulated as provided in Section 253.2 of this Code.

(8) Limitation of Nonresidential Uses.

structures, nonresidential uses shall only be permitted if the ratio between the amount of net additional occupied floor area for residential uses, as defined in this paragraph below, to the amount of occupied floor area for nonresidential uses in excess of the occupied floor area of structures existing on the site at the time the project is approved is 3 to 1 or greater. In additions to existing structures that which exceed 20 percent of the gross floor area of the existing structure, nonresidential uses shall be permitted in the addition in excess of 20 percent only if the ratio between the amount of occupied floor area for residential use, as defined in this paragraph below, to the area of occupied floor area for nonresidential use is 3 to 1 or greater. This residential use ratio shall not apply to development sites in the Van Ness Special Use District that which have less than 60 feet of street frontage on Van Ness Avenue and have no street frontage other than the Van Ness Avenue frontage. For purposes of this Section, "nonresidential uses" shall mean any use not defined as a Residential Use in Section 102 and principally or conditionally permitted in the Van Ness Special Use District. except Dwelling Uses

1 (B)	Reduction of Ratio of Residential Uses for A	Affordable Housing
-----	----	--	--------------------

The Planning Commission may modify the Van Ness Special Use District residential to nonresidential use ratio between Golden Gate Avenue and California Street as a conditional use in one of the following ways:

(i) **In-Lieu Fee.** By conditional use, the developer may elect to fulfill the obligation to build housing by paying an in-lieu fee to the Affordable Housing Fund as provided in Section 413 of this Code. No more than a 50 percent reduction of the required housing for a specific project can be fulfilled by paying an in-lieu fee. Use of these funds shall provide affordable housing within 2,000 feet of the Van Ness Special Use District. The in-lieu fee shall be determined by the following formula:

11 (1) (Lot Area x FAR)/4) x 3 =

12 Residential SQ. FT.

13 Requirement

14 (2) Residential SQ. FT.

Requirement - Residential SQ.

16 FT. Developed = LOSS

17 (3) LOSS x \$15 = In-Lieu Fee

18

19

20

21

22

23

24

25

15

2

3

4

5

6

7

8

9

10

developer may reduce up to 50 percent of the required amount of on-site housing by maintaining a portion of that housing as permanently affordable for the life of the project. Affordable units shall be managed by a nonprofit housing agency through a duly executed agreement between the project sponsor, the nonprofit agency, and the Planning Department. The mix of affordable units retained in the project shall conform to the overall dwelling unit size mix of the project. The portion of retained residential that which shall be affordable will be determined by calculating the number of market rate units that which could be subsidized by

the amount of "in-lieu fee" calculated in Paragraph (i) above. The number of square feet of affordable housing shall be calculated in the following manner:

3 (1) In-Lieu Fee Square Feet of 4 Affordable Housing \$30/square foot =5 Retained in the subsidy 6 **Project**

7

8

9

10

11

12

13

14

15

16

17

18

19

20

21

22

23

24

25

Affordability and Fee Calculations. The Department shall report annually to the Planning Commission on the activity and utilization of Section $243(\underline{ac})(8)(B)$. Based on an evaluation of this report, the Planning Commission may initiate a modification or deletion of Section $243(\underline{ac})(8)(B)$. The dollar amounts used in the calculation for Paragraphs (i) and (ii) of this Subsection shall be subject to annual adjustments in accord with Section 413.6(1) of this Code. Affordability shall be defined by rents or sale prices affordable by households with no more than 80 percent of median income standards developed by HUD.

(iv) If the <u>Planning</u> Commission finds that taking into consideration projects constructed since the effective date of the Van Ness Special Use District and the housing development potential remaining in the District the overall objective of adding a substantial increment of new housing on Van Ness Avenue will not be significantly compromised, the Commission may by conditional use modify the 3:1 housing ratio or may modify the rules regarding the timing and location of linked projects if in addition to Section 303(c) standards of this Code it finds that:

(1) The project is to provide space for expansion of an established business from an adjacent site (for this purpose two sites separated by an alley shall be deemed to be adjacent); or,

2	medical, cultural, or social service use meeting an important public need which cannot
3	reasonably be met elsewhere in the area; and
4	(3) Housing cannot reasonably be included in the project
5	referred to in (1) and (2) above.
6	The Commission shall consider the feasibility of requiring the project to be constructed
7	in such a manner that it can support the addition of housing at some later time.
8	(C) Off-Site Provision of Required Residential Space. For the
9	purpose of calculating the 3 to 1 ratio between residential and nonresidential use, two or more
10	projects for new construction within the Van Ness Special Use District may be considered and
11	approved together as linked projects. The requirements of Paragraph (A) above may be
12	satisfied if the aggregate amount of occupied floor area for residential use in two or more
13	linked projects is at least three times greater than the aggregate amount of occupied floor
14	area for nonresidential use.
15	(i) Those building permit applicants who wish to link two or more
16	projects for the purpose of meeting the 3 to 1 residential to nonresidential ratio shall file with
17	the Planning Department a statement of intent identifying the applications covering the
18	projects that are to be considered and approved together;
19	(ii) When the Planning Department approves an application for a
20	project containing only nonresidential use and the project is linked to one or more other
21	projects pursuant to the statement of intent filed with the Department, it shall include as a
22	condition of approval a requirement prohibiting the project sponsor from commencing any
23	work on the site until the Zoning Administrator issues a written determination that such work

may proceed. The Zoning Administrator shall not issue such a determination until those

permits authorizing the projects containing residential use have been issued and foundations

(2) The project is to provide space for an institutional, hotel,

have been completed at each such site;

24

25

1

(iii) If a permit for a project containing nonresidential use expires
because of delays in the completion of foundations for linked projects containing residentia
uses, new permits may be approved for the nonresidential project within three years of such
expiration without regard to the 3 to 1 residential ratio requirement if a Temporary Certificate
of Occupancy or a Permit of Occupancy has been issued for each project containing
residential use;

(iv) No building or portion of a building approved as a linked project that contains residential use required to meet the 3 to 1 residential to nonresidential ratio requirement shall be used for any nonresidential purposes; provided, however, that this restriction shall no longer apply if 50 percent or more of the non-residential occupied floor area in the linked projects has been converted to residential use, or has been demolished, or has been destroyed by fire or other act of God;

(v) The Zoning Administrator shall impose as a condition of approval of a permit authorizing the residential uses of linked projects the requirement that the owner record in the land records of the property a notice of restrictions, approved as to form by the Zoning Administrator, placed on the use of the property by this Section.

(D) **Nonconforming Uses.** A use which existed lawfully at the effective date of this Section and which fails to conform to the use limitation of Section $243(\underline{dc})(8)(A)$ above, shall be considered a nonconforming use and subject to the provisions of Sections 180 through 188 of this Code, including the provisions of Section 182 regarding change of use, except as follows:

(i) In calculating the cost of structural alterations pursuant to Section 181(b)(4), the cost of reinforcing the building to meet the standards for seismic loads and forces of the 1975 Building Code shall not be included; and

(ii) Notwithstanding the provisions of Section 181(b), the structure occupied by the nonconforming use may be enlarged by an amount equal to 20 percent of the gross floor area of the existing structure.

(E) **Demolitions.** All demolitions of buildings containing residential use and all conversions from residential uses to nonresidential uses above the ground floor shall be permitted only if authorized as a conditional use under Section 303 of this Code, unless the Director of the Department of Building Inspection or the Chief of the Bureau of Fire Prevention and Public Safety determines that the building is unsafe or dangerous and that demolition is the only feasible means to secure the public safety. When considering whether to grant a conditional use permit for the demolition or conversion, in lieu of the criteria set forth in *Planning Code* Section 303 of this Code, consideration shall be given to the adverse impact on the public health, safety and general welfare of the loss of housing stock in the dDistrict and to any unreasonable hardship to the applicant if the permit is denied. The definition of residential use shall be as set forth in Section 243(dc)(8)(A), but shall not include any guest room in a building classified as a residential hotel subject to the Residential Hotel Unit Conversion and Demolition Ordinance.

A eConditional #Use permit authorization shall not be required if the demolition permit is sought in order to comply with a court order directing or permitting the owner to demolish a building because it is unsafe. No person shall be permitted to construct anything on the site of a demolished building subject to such an order for a period of two years unless (a) the proposal is for at least the same number and size of dwelling units and guest rooms and the same amount of nonresidential floor area as that which was demolished or (b) the applicant requests and is granted an exemption from this requirement on the ground that the applicant has demonstrated that (1) the need for demolition did not arise because of the deliberate or unreasonable neglect of the maintenance of the building, or that (2) the restrictions would

1	cause undue hardship to the property owner or that (3) the restrictions would leave the
2	property without any substantial remaining market value or reasonable use.
3	(9) Residential Parking. Projects with parking which exceeds the
4	amount permitted in Section 151.1 for an RC District shall be permitted if:
5	(A) the project was approved prior to the effective date of this Ordinance No. <u>232-14</u> ;
6	(B) the project builds no more parking than the amount approved; and
7	(C) the project proceeds to construction within three years of the effective date of this
8	Ordinance No. <u>232-14</u> .
9	(10) Medical Center Parking. Notwithstanding any contrary provision of
10	this Code, the maximum parking provisions for the Van Ness Medical Use Subdistrict shall not
11	exceed the lesser of 990 spaces or 125% percent of the minimum number of spaces required
12	by Code in the aggregate for the Cathedral Hill Campus which, for purposes of this
13	₅Subsection, shall be the Van Ness Medical Use District and Assessor's Block 0690, Lot 016,
14	located at 1375 Sutter Street. Any parking sought up to this maximum but that exceeds the
15	parking provisions outlined elsewhere in this Code may only be granted by the Planning
16	Commission as a Conditional Use $A\underline{a}$ uthorization.
17	(11) Medical Center Loading. Loading standards for medical centers
18	within the Van Ness Medical Use Subdistrict applicable under Section 154(b) of this Code may
19	be reduced from the required minimum dimensions through a Conditional Use $A\underline{a}$ uthorization,
20	provided that the dimensions provided will be sufficient to meet the reasonably foreseeable
21	loading demands associated with the proposed facility
22	(12) Adult Entertainment <u>Businesses</u> <u>Enterprises.</u> <u>Adult Businesses per</u>
23	Section 102 of this Code The uses described in Section 221(k) of this Code are not permitted.
24	(13) Entertainment Uses. Nighttime Entertainment and Arts Activities, as
25	defined in Section 102 Other Entertainment Uses as defined in Section 790.38 of this Code shall

require notification as set forth in Section 312 of this Code.

(14) **Medical Center Street Frontages.** If authorized as a Conditional Use under Section 303 of this Code, a medical center within the Van Ness Medical Use Subdistrict may deviate from the street frontage requirements of Section 145.1 of this Code, so long as the Planning Commission finds that the proposed street frontages otherwise achieve the intended purposes of Section 145.1 to "preserve, enhance and promote attractive, clearly defined street frontages that are pedestrian-oriented, fine-grained, and which are appropriate and compatible with the buildings and uses" in the surrounding areas.

(15) Reduction of Ground Level Wind Currents.

- (A) New buildings and additions to existing buildings shall be shaped, or other wind baffling measures shall be adopted, so that the development will not cause year-round ground level wind currents to exceed, more than 10 percent of the time, between 7:00 a.m. and 6:00 p.m., the comfort level of 11 m.p.h. equivalent wind speed in areas of pedestrian use and seven m.p.h. equivalent wind speed in public seating areas. When pre-existing ambient wind speeds exceed the comfort levels specified above, the building shall be designed to reduce the ambient wind speeds in efforts to meet the goals of this requirement.
- (B) An exception to this requirement may be permitted but only if and to the extent that the project sponsor demonstrates that the building or addition cannot be shaped or wind baffling measures cannot be adopted without unduly restricting the development potential of the building site in question.
- (i) The exception may permit the building or addition to increase the time that the comfort level is exceeded, but only to the extent necessary to avoid undue restriction of the development potential of the site.
- (ii) Notwithstanding the above, no exception shall be allowed and no building or addition shall be permitted that causes equivalent wind speeds to reach or exceed the hazard level of 26 m.p.h. for a single hour of the year.

(C) For the purposes of this Section, the term "equivalent wind speed
shall mean an hourly wind speed adjusted to incorporate the effects of gustiness or turbulence
on pedestrians.

(d) Van Ness Medical Use Subdistrict - Conditional Use for Medical Center.

Within the Van Ness Medical Use Subdistrict, the boundaries of which are shown on Sectional Map No. SU02 of the Zoning Map, medical facilities affiliated with the same institution, separated only by a street or alley, shall be considered a single medical center for purposes of this section.

(+) The "Van Ness Medical Use Subdistrict" shall be defined as the area shown on Sectional Map No. SU02, to provide medical services by a licensed medical provider. The purpose of the Subdistrict is to allow for the development of a seismically compliant medical facility with unique design requirements not otherwise permitted within the Van Ness Special Use District. To the extent provided in Section 243, deviations from the controls of Section 243 shall be permitted in the Subdistrict relating to bulk, FAR, parking, loading, projections and obstructions over streets and alleys, and street frontage due to the unique requirements of new medical centers.

SEC. 247. DOWNTOWN SUPPORT SPECIAL USE DISTRICT.

- (a) **Purpose.** In order to provide that a certain area within the C-3-S District be able to be developed for *hH*otel use with an increased basic floor area ratio of 7.5 to 1, there shall be a "Downtown Support Special Use District" (also referred to as the "C-3-S (SU) District") as designated on *Zoning Sectional* Map *SU0*1 of the Zoning Map. Development at densities above the basic floor area ratio of 7.5:1 in this special use district will not be permitted.
- (b) **Requirements.** The basic and maximum floor area ratio of the C-3-S (SU) District, after purchase of all market-rate, available TDR within the C-3-S District, shall be 7.5:1. Where there are fewer square feet of TDR within the C-3-S District available than the Planning Commission determines is required for a project, the Planning Commission may, as

part of a Section 309 review, authorize a project sponsor to make a monetary contribution towards the preservation of a Landmark building within the C-3 area in an amount to be determined by the Commission. For purposes of this Section 247, the C-3 area shall include any C-3 District and any P District adjacent thereto. All other provisions of this Code applicable to the C-3-S District shall apply in the C-3-S (SU) District.

SEC. 248. TRANSIT CENTER C-3-O(SD) COMMERCIAL SPECIAL USE DISTRICT.

A Special Use District entitled the "Transit Center C-3-O(SD) Commercial Special Use District" is hereby established for a portion of the C-3-O(SD) district in the downtown area around the Transbay Transit Center within the City and County of San Francisco, the boundaries of which are designated on Sectional Map No. # SU<u>01</u> of the Zoning Map# of the City and County of San Francisco. The following provisions shall apply within the Special Use District:

13 ****

(b) Definitions-of "Commercial Use."

(1) "Commercial Use" shall mean any use other <u>than a Residential Use, as defined</u> <u>in Section 102 of this Code</u>, than dwellings and other housing uses permitted in the underlying zoning district, and shall include any permitted or conditional use described in Sections 217 through 226 and shall also include hotel uses permitted as conditional uses per Sections 216(b) and 303(g).

(c) Controls.

- (1) All new development on lots larger than 15,000 square feet in the Special Use District shall include not less than 2 gross square feet of principally or conditionally permitted commercial uses for every 1 gross square foot of dwellings or other housing uses.
- (d) **Exceptions.** Exceptions to the controls in <u>s</u>Subsection (c) may be granted by the Planning Commission according to the procedures in Section 309 only if the Commission makes one of the following affirmative findings:

- (1) That the development consists of multiple buildings on a single lot or adjacent lots that are entitled as a single development project pursuant to Section 309, and that commercial uses account for greater than 50% percent of the project's aggregate total gross floor area for all buildings and where the project sponsor demonstrates that it is infeasible or impractical to construct commercial uses on the footprint of the portion of the site dedicated to dwellings and/or other housing uses due to the size and configuration of that portion of the lot; or
- (2) That the footprint of the portion of the site dedicated to dwellings and/or other housing uses is less than 15,000 square feet and the lot contains existing buildings which are to be retained.

SEC. 249.1. FOLSOM AND MAIN RESIDENTIAL/COMMERCIAL SPECIAL USE DISTRICT.

- (a) **Purpose.** In order to convert an under-utilized and outmoded industrial area to a unique residential neighborhood close to downtown which will contribute significantly to the City's housing supply, create tapered residential buildings, provide an appropriate mixture of retail sales and personal services to support new residential development, provide a buffer of office and parking use between the bridge and freeway ramps and the housing sites, and allow the existing industrial, service and office uses to remain, there shall be the Folsom and Main Residential/Commercial Special Use District as designated on Sectional Map <u>No.</u> #SU<u>01</u> of the Zoning Map <u>of the City and County of San Francisco</u>.
- (b) **Controls.** The following zoning controls are applicable in the Residential/Commercial Special Use District.

(1) Reduction of Ground-Level Wind Currents.

(A) **Requirement.** New buildings and additions to existing buildings shall be shaped, or other wind-baffling measures shall be adopted, so that the developments will not cause ground-level wind currents to exceed, more than 10 percent of the time year-round,

between 7:00 a.m. and 6:00 p.m., the comfort level of 11 m.p.h. equivalent wind speed in areas of substantial pedestrian use and seven m.p.h. equivalent wind speed in public seating areas. The term "equivalent wind speed" shall mean an hourly mean wind speed adjusted to incorporate the effects of gustiness or turbulence on pedestrians.

When preexisting ambient wind speeds exceed the comfort level, or when a proposed building or addition may cause ambient wind speeds to exceed the comfort level, the building shall be designed to reduce the ambient wind speeds to meet the requirements. The provisions of this Section 249.1(b)(3) shall not apply to any buildings or additions to existing buildings for which a draft EIR has been published prior to January 1, 1985.

(B) **Exception.** The Zoning Administrator may allow the building or addition to add to the amount of time the comfort level is exceeded by the least practical amount if (1) it can be shown that a building or addition cannot be shaped and other wind-baffling measures cannot be adopted to meet the foregoing requirements without creating an unattractive and ungainly building form and without unduly restricting the development potential of the building site in question, and (2) it is concluded that, because of the limited amount by which the comfort level is exceeded, the limited location in which the comfort level is exceeded, or the limited time during which the comfort level is exceeded, the addition is insubstantial.

The Zoning Administrator shall not grant an exception and no building or addition shall be permitted that causes equivalent wind speeds to reach or exceed the hazard level of 26 miles per hour for a single hour of the year.

(C) **Procedures.** Procedures and methodologies for implementing this Section shall be specified by the Office of Environmental Review of the Planning Department.

(2) **Uses.**

(A) Permitted uses are (i) those listed in Sections 209.1 and 209.2 of this Code and (ii) those permitted in an RC-4 District, plus the uses listed in §Subsection (e)(1)(B)

- (B) The use provisions applicable to an RC-4 District shall be applicable to the "Residential/Commercial" Subdistrict with the following modifications or additions:
- (i) all uses <u>defined as Institutional uses</u> <u>listed</u> under Section <u>102</u> 209.3
 ("Institutions") shall be permitted as of right as principal uses;
 - (ii) all uses listed under Section 209.4 ("Community Facilities") shall be permitted as of right as principal uses;
 - (ii) (iii) <u>Utility Installation uses, utility uses listed defined</u> in Section <u>102</u> 209.6, shall be permitted as conditional uses, with such utility uses to include telecommunications and internet communication co-location, web-hosting and other similar facilities, provided such uses are primarily conducted within enclosed buildings;
 - (iii) (iv) Automotive uses, as defined in Section 102 in lieu of Section 209.7, automotive uses shall be those permitted in Section 223(a), Section 223(m) (except that such use shall be permitted as a principal use for only five (5) years after the construction of the building, after which a eC onditional eC authorization shall be required, and eC and eC onditional eC authorization shall be required.

1	Parking Lots, as defined in Section 102 of this Code Section 223(p) (except that such parking lot shall
2	be a conditional use limited to two years per each conditional use authorization);
3	(iv) (v) Section 209.8 shall not be applicable; Planned Unit
4	Developments, Arts Activities, and Mortuaries, as defined in Code Section 102, are not permitted.
5	(v) (vi) all Retail Sales and Service uses listed in Section 218, as defined
6	in Section 102 of this Code, shall be permitted as of right as principal uses;
7	(vi) (vii) Office Uses all uses listed in Section 219(c) shall be permitted
8	as of right above the ground floor or below the ground floor, and all office uses listed in Section
9	219(c) shall require conditional use authorization be permitted on the ground floor as conditional
10	uses;
11	(vii) (viii) Trade Shops and Catering uses all uses listed in Section 222
12	shall be permitted as of right above or below the ground <i>floor level</i> , and shall <i>require be</i>
13	eC onditional eV se e eV authorization at the ground eV eV eV eV eV eV eV eV
14	(viii) (ix) Movie Theaters, Nighttime Entertainment and General
15	Entertainment all-uses listed in Section 221(a)-(f) shall be permitted as of right as principal uses;
16	(ix) (x) Animal Hospital all uses listed in Section 224(a) shall be
17	permitted as conditional uses;
18	(x) (xi) Wholesale Establishment all uses listed in Section 225(b) shall
19	be permitted as of right as principal uses;
20	(xi) (xii) Light Manufacturing all uses listed in Section 226(a) shall be
21	permitted as of right as principal uses;
22	$\underline{(xiii)}$ $\underline{(xiii)}$ $\underline{commercial\ w}\underline{W}$ ireless \underline{fF} acilities $\underline{as\ per\ Section\ 227(h)\ or\ (i)}$
23	shall be permitted as conditional uses;
24	(xiii) (xiv) Internet Service Exchanges all uses listed in Section 227(r)
25	shall be permitted as of right as principal uses.

	(C) A nonco	onforming	use	may	be	changed	to	any	equally	or	more
conforming use witl	nout providina	the 6 to 1	ratio	of rec	uire	d resident	ial s	space) .		

(D) No use, even though listed as a permitted use or otherwise allowed, shall be permitted in the Residential/Commercial Subdistrict which, by reason of its nature or manner of operation, creates conditions that are hazardous, noxious, or offensive through the emission of odor, fumes, smoke, cinders, dust, gas, vibration, glare, refuse, water-carried waste, or excessive noise.

(3) **Density.**

- (A) **Residential Density.** There shall be no density limit for residential uses in the Residential/Commercial Subdistrict. The provisions of Sections 207.1 and 208 related to residential density shall not apply.
- (B) **Non-residential Density.** There shall be a density limit for non-residential uses, which shall be measured as a Floor Area Ratio (FAR), as defined by Section 102.9, 102.10, 102.11 and 124 102 of this Code. The maximum nonresidential FAR for newly constructed buildings or additions of 20 twenty percent (20%) or more of an existing building shall be 0.75. Otherwise the FAR for the Residential/Commercial Subdistrict shall be five-to-one 5 to 1. The provisions of Section 123, 124, 125 and 127 relating to Floor Area Ratio shall apply.
- (C) Area used for parking for $e\underline{C}$ ommercial uses or \underline{rR} esidential uses including parking permitted as of right or by conditional use shall not be considered as commercial FAR.

(4) Open Space.

(A) Open space shall be provided at the ratio of thirty-six net square feet of open space for each $d\underline{D}$ welling $d\underline{D}$ with a ratio of 1.33 of common usable open space that may be substituted for private; open space shall be provided at the ratio of one square foot of open space per 50 square feet of gross floor area for all other uses.

1	(B) The open space requirement for $\frac{1}{2}$ esidential use may be met by
2	providing one or more of the following types of open space: private usable open space as set
3	forth below; common open space, including an unenclosed park or plaza at grade or above, or
4	an enclosed or partly enclosed pool or a health club, accessible to residents and guests of
5	residents and not to the general public, and "publicly accessible open space" as set forth in
6	C)(i) below. Where any publicly accessible open space is used to satisfy the open space
7	requirements for both $\#R$ esidential and non-residential use, the open space area must be of
8	an area at least equal to the sum of the separate open space requirements to be satisfied by
9	that open space. Up to $\frac{forty}{40}$ percent $\frac{40\%}{0}$ of the open space requirement for residential
10	uses may be met by providing private open spaces, provided that any such private open
11	space counted toward a portion of the open space requirement has a minimum area of 36
12	square feet, with a minimum dimension of four feet in any direction.
13	(C) The open space requirement for non-residential uses shall be met by
14	providing "publicly accessible open space," which is defined as open space situated in such
15	locations and which provides such ingress and egress as will make the area accessible to the

- е general public and which is open to the public daily for at least twelve daylight hours.
- (i) Publicly accessible open space. One or more of the following types of open space shall satisfy the definition of publicly accessible open space:
 - (AA) An unenclosed park or garden at grade or above;
- (BB) An unenclosed plaza with seating areas and landscaping and no more than 10 ten percent (10%) of the floor area devoted to food or beverage service;
- (CC) An enclosed pedestrian pathway, which extends through the building, which is accessed from a public street at grade, which is landscaped and has access to natural light and ventilation, and in which retail space may face the pedestrian

17

18

19

20

21

22

23

24

1	path inside the building provided that no more than 20 twenty percent (20%) of the floor area
2	of the required open space may be devoted to seating areas within the pedestrian path;
3	(DD) A sun terrace or solarium with landscaping;
4	(EE) Sidewalk widening following a regular pattern or
5	setbacks;
6	(FF) A recreation facility on the roof of a parking garage;
7	(GG) An unenclosed pedestrian street that traverses a
8	large block in an east-west direction;
9	(HH) A publicly-accessible area with a scenic overlook;
10	(II) A publicly-accessible area within 900 feet of the site;
11	(JJ) Streetscapes on surrounding streets, as approved by
12	the Planning Department; or
13	(KK) Other similar open space features as more particularly
14	defined in the Recreation and Open Space Section of the Rincon Hill Plan, a part of the
15	General Plan. If a sidewalk widening is used to meet the open space requirement, the
16	Planning Commission shall require approval of the open space proposal by the Department of
17	Public Works prior to Planning Commission approval of the project.
18	(ii) The required publicly accessible open space shall, as
19	determined by the Zoning Administrator:
20	(AA) Be in such locations and provide such ingress and
21	egress as will make the area convenient, safe, secure and easily accessible to the genera
22	public;
23	(BB) Be appropriately landscaped;
24	(CC) Be accessible to public water and toilet facilities;
25	(DD) Be protected from uncomfortable winds;

1	(EE) Incorporate ample seating and, if appropriate,
2	access to limited amounts of food and beverage service, which will enhance public use of the
3	area;
4	(FF) Be well signed and accessible to the public during
5	daylight hours;
6	(GG) Have adequate access to sunlight if sunlight access
7	is appropriate to the type of area;
8	(HH) Be well lighted if the area is of the type requiring
9	artificial illumination;
10	(II) Be designed to enhance user safety and security;
11	(JJ) Be of sufficient size to be attractive and practical for
12	its intended use; and
13	(KK) The owner of the property on which the open space is
14	located shall maintain it by keeping the area clean and free of litter and keeping in a healthy
15	state any plant material that is provided. The Zoning Administrator shall have authority to
16	require a property owner to hold harmless the City and County of San Francisco, its officers,
17	agents and employees, from any damage or injury caused by the design, construction or
18	maintenance of open space, and to require the owner or owners or subsequent owner or
19	owners of the property to be solely liable for any damage or loss occasioned by an act or
20	neglect in respect to the design, construction or maintenance of the open space.
21	(D) The provisions of Section 135 concerning usable open space shall
22	not apply.
23	(5) Parking Requirements. Parking requirements in the Special Use District
24	shall be those of a Downtown Residential (DTR) District, as defined in Section 151.1 of this
25	<i>e<u>C</u></i> ode.

1	(A) Ground floor retail space (including personal service and
2	restaurants) and space devoted to building and pedestrian circulation is required along the
3	street frontage for a minimum of 50 fifty percent (50%) of the street frontage; exceptions to this
4	standard may be granted administratively by the Zoning Administrator if (s)he deems the
5	exception to provide a more attractive, usable and visually interesting pedestrian streetscape.
6	(B) Uses along a street frontage at grade level shall be visually
7	interesting and attractive to pedestrians. Curb cuts shall be minimized. No parking ingress or
8	egress shall be permitted that would disrupt or delay transit service.
9	(7) Site Coverage. There shall be no limit on site coverage. One hundred
10	percent (100%) site coverage shall be permitted.
11	(8) Dwelling Unit Exposure. In light of the high-density nature of the
12	Residential/Commercial Subdistrict, the dwelling unit exposure requirements of Section 140
13	shall not apply.
14	(9) Height and Tower Separation Standards.
15	(A) There shall be an 85-foot maximum height for the podium/base of a
16	building.
17	(B) There shall be an overall height limit of 400 feet in the
18	Residential/Commercial Subdistrict.
19	(C) There shall be a 50 foot minimum tower height differential between
20	towers on the same development site.
21	(D) In the Residential/Commercial Subdistrict, there shall be a minimum
22	82 1/2 foot separation between towers.
23	(E) All space above the 200-foot height level shall be devoted to
24	residential use.
25	(10) Bulk Standards. The Residential/Commercial Subdistrict shall be subject

to "W" Bulk District controls, as follows:

1	(A) Base (0 - 85 feet): Unlimited. The site coverage limitations of Section
2	249.1(b)(1) shall not apply.
3	(B) (i) Buildings over 85 in height, but less than 300 feet in height,
4	shall be limited to a maximum plan length of 100 feet and a maximum diagonal length of 125
5	feet.
6	(ii) Buildings over 300 feet in height shall not exceed a maximum
7	plan length of 115 feet and a maximum diagonal length of 145 feet.
8	(iii) Minor increases in Plan length for the purposes of improved
9	design may be approved pursuant to Section 271.
10	(C) A 10% percent volume reduction is required for the upper tower of any
11	building that is 300 feet in height or taller. The upper tower is defined as the top one-third
12	portion of a free standing tower; for a tower that sits atop a podium or base, the upper tower is
13	defined as the top one-third of the height of the tower as measured from the top of the podium
14	or base.
15	(D) Folsom Street Setback: Above the 85 foot base, at least 50%
16	percent of the entire Folsom Street frontage shall be set back a minimum of 121/2 feet. No
17	setback will be required for any portion of the frontage occupied by a tower with a height in
18	excess of 85 feet, unless that tower or towers occupies more than 50% percent of the total
19	Folsom Street frontage.
20	(E) The floor plates on either tower shall not exceed an average of
21	11,000 gross square feet over the entire tower.
22	SEC. 249.5. NORTH OF MARKET RESIDENTIAL SPECIAL USE DISTRICT.

Use District," which includes RC-4 and P Use Districts, the boundaries of which are shown on Sectional Map No. <u>1SUb SU01</u> of the Zoning Map <u>of the City and County of San Francisco</u>, is hereby established for the purposes set forth below.

(a) General. A special use district entitled the "North of Market Residential Special

Supervisor Wiener

23

24

1	*	*	*	*	

- (c) **Controls.** The following zoning controls are applicable in the North of Market Residential Special Use District. Certain controls are set forth in other Sections of this Code and are referenced herein.
- (1) **Conditional Use Criteria.** In making determinations on applications for eC onditional uV se authorizations required for uses located within the North of Market Residential Special Use District, the Planning Commission shall consider the purposes as set forth in Subsection (b) above, in addition to the criteria of Section 303(c) of this Code.
- (2) Notwithstanding <u>the Zoning Control Table for RC Districts found in Section 209.3</u> <u>provisions of Section 209.8</u> of this Code, commercial establishments shall be limited to the ground floor and the first basement floor, except that such establishments may be permitted on the second story as a conditional use if authorized pursuant to Section 303 and Section 249.5(c)(1) of this Code.
 - (3) The following uses are not permitted:
 - (A) A *Hh*otel, *inn*, *hostel* or *Mm*otel; and
- (B) <u>M</u>massage <u>E</u>establishments which are not incidental to <u>Hospitals</u>, <u>Residential Care Facilities</u>, <u>Health Services</u>, <u>and Social Service or Philanthropic Facility uses</u> <u>the institutional uses permitted in Sections 217(a) through (d) of the Planning Code</u> or are not incidental to a health club, gymnasium or other facility with a regular membership or other facility which is used primarily for instruction and training in body building, exercising, reducing, sports, dancing or other similar physical activities.
- (4) In the portion of the area designated as Subarea No. 1 of the North of Market Residential Special Use District, as shown on Section Map <u>1SUb No. SU01</u> of the Zoning Map, the density ratio shall be one dwelling unit for each 125 square feet of lot area; in Subarea No. 2, as shown on Section Map <u>1SUb No. SU01</u> of the Zoning Map, the density ratio shall be one dwelling unit for each 200 feet of lot area. The double density provision for

3	(5) There are no minimum parking requirements in this Special Use District, as
4	provided in Section 161(h) of this Code.
5	(6) A bulk district "T" shall apply pursuant to the provisions of Section 270,
6	Table 270 of this Code.
7	$\underline{(6)}$ (7)- Special exceptions to the 80-foot base height limit in height and bulk
8	districts 80-120-T and 80-130-T may be granted pursuant to the provisions of Section 263.7 of
9	this Code.
10	(7) (8) Building setbacks are required in this district pursuant to Section 132.2;
11	provisions for exceptions are also set forth in Section 132.2 of this Code.
12	(8) (9) Exceptions to the rear yard requirements for an RC-4 District may be
13	granted pursuant to Section 134(g) of this Code.
14	(10) Awnings, Ccanopies and Mmarquees, as defined in Sections 102 790.20, 790.26
15	and 790.58 of this Code, and further regulated by the Building Code and Sections 249.5(c)(12), 136.2
16	and 607.4 of this Code are permitted.
17	(11) Signs located in the RC-4 portion of this district shall be regulated as provided in
18	Section 607.4 of this Code.
19	(9) (12) All provisions of the $City$ Planning Code applicable in an RC-4 Use
20	District shall apply within that portion of the district zoned RC-4, except as specifically
21	provided above. All provisions of the City Planning Code applicable in a P Use District shall
22	apply within that portion of the district zoned P, except as specifically provided above.
23	(10) (13) All demolitions of buildings containing residential units shall be
24	permitted only if authorized as a conditional use under Section 303 of this Code, unless the
25	Director of the Department of Building Inspection or the Chief of the Bureau of Fire Prevention
	and Public Safety determines that the building is unsafe or dangerous and that demolition is
	Supervisor Wiener

Page 311

Senior Housing, as defined in Section 102, of Section 209.1(m) shall not result in greater density

1

2

than that permitted in an RC-4 District.

BOARD OF SUPERVISORS

the only feasible means to secure the public safety. When considering whether to grant a
conditional use permit for the demolition, in lieu of the criteria set forth in City Planning Code
Section 303(c), consideration shall be given to the purposes of the North of Market
Residential Special Use District set forth in Section 249.5(b), above, to the adverse impact or
the public health, safety and general welfare due to the loss of existing housing stock in the
district and to any unreasonable hardship to the applicant if the permit is denied. Demolition of
residential hotel units shall also comply with the provisions of the Residential Hotel Ordinance.

- (d) **Liquor Establishments.** In addition to all other applicable controls set forth in this Code, Liquor Establishments in the North of Market Residential Special Use District shall be subject to the controls set forth in this Section.
- (1) No Off-Sale Liquor Establishments shall be permitted in the North of Market Residential Special Use District.
- (2) An Off-Sale Liquor Establishment lawfully existing in the North of Market Residential Special Use District and selling alcoholic beverages as licensed by the State of California prior to the effective date of this legislation may continue operation only under the following conditions, as provided by California Business and Professions Code Section 23790:
- (A) The premises shall retain the same type of retail liquor license within a license classification; and
- (B) The licensed premises shall be operated continuously without substantial change in mode or character of operation.
- (3) The prohibition on Off-Sale Liquor Establishments shall not be interpreted to prohibit the following, provided that the type of California liquor license does not change, the location of the establishment does not change, and the square footage used for the display and sale of alcoholic beverages does not increase:
- (A) A change in ownership of an Off-Sale Liquor Establishment or an owner-to-owner transfer of a California liquor license; or

1	(B)	Re-establishment, restoration or repair of an existing Off-Sale Liquor
2	Establishment on the sa	ame lot after total or partial destruction or damage due to fire, riot,
3	insurrection, toxic accide	ent or act of God; or
4	(C)	Temporary closure of an existing Off-Sale Liquor Establishment for
5	not more than ninety (90) days for repair, renovation or remodeling.
6	(4) The p	rohibition on Off-Sale Liquor Establishments shall not be interpreted
7	to prohibit the following:	
8	(A)	Temporary uses, as described in Planning Code Section 205.1; or
9	(B)	Establishment of an Off-Sale Liquor Establishment if application for
10	such Off-Sale Liquor E	stablishment is on file with the California Department of Alcoholic
11	Beverage Control prior to	the effective date of this legislation; or
12	(C)	Re-location of an existing Off-Sale Liquor Establishment in the North
13	of Market Residential S	Special Use District to another location within the North of Market
14	Residential Special Use	e District with conditional use authorization from the $\frac{City}{C}$ Planning
15	Commission, provided to	hat (i) the type of California liquor license does not, change, (ii) the
16	square footage used for	the display and sale of alcoholic beverages does not increase, and
17	(iii) the original premises	shall not be occupied by an Off-Sale Liquor Establishment unless by
18	another Off-Sale Liquor	Establishment that is also relocating from within the North of Market
19	Residential Special Use	e District. Any such conditional use authorization shall include a
20	requirement that the es	stablishment comes with the "Good Neighbor Policies" set forth in
21	Subsection (d)(6) below;	or
22	(D)	A change in liquor license from a Type 21 (Off-Sale General) to a
23	Type 20 (Off-Sale Beer	and Wine), provided that the square footage used for the display and
24	sale of alcoholic beverag	ges does not increase.

(5) The prohibition on Off-Sale Liquor Establishments shall be interpreted to

prohibit the transfer of any California Alcoholic Beverage Control Board off-sale liquor license

- from a location outside of the North of Market Residential Special Use District to a location within the North of Market Residential Special Use District or the issuance of any original California Alcoholic Beverage Control Board off-sale liquor license for a location within the North of Market Residential Special Use District.
 - (6) The following "Good Neighbor Policies" shall apply to all Liquor Establishments in the North of Market Residential Special Use District in order to maintain the safety and cleanliness of the premises and vicinity:
 - (A) Employees of the establishment shall walk a 100-foot radius from the premises some time between 30 minutes after closing time and 8:00 a.m. the following morning, and shall pick up and dispose of any discarded beverage containers and other trash left by patrons;
 - (B) The establishment shall provide outside lighting in a manner sufficient to illuminate street and sidewalk areas and adjacent parking, as appropriate to maintain security, without disturbing area residences;
 - (C) No alcoholic beverages shall be consumed on any outdoor property adjacent to the establishment and which is under the control of the establishment, excepting those areas of the property that are enclosed and not visible from the sidewalk. are intended for patron services, are supervised by the establishment, and are not located adjacent to any sidewalk areas;
 - (D) No more than 33 percent of the square footage of the windows and clear doors of the establishment shall bear advertising or signage of any sort, and all advertising and signage shall be placed and maintained in a manner that ensures that law enforcement personnel have a clear and unobstructed view of the interior of the premises, including the area in which the cash registers are maintained, from the exterior public sidewalk or entrance to the premises. This requirement shall not apply to premises where

1	there are no windows, or where existing windows are located at a height that precludes a view
2	of the interior of the premises to a person standing outside the premises;
3	(E) No person under the age of 21 shall sell or package alcoholic
4	beverages;
5	(F) Employees of the establishment shall regularly police the area under
6	the control of the establishment in an effort to prevent the loitering of persons about the
7	premises; and
8	(G) The establishment shall promptly remove any graffiti from the
9	exterior of the premises.
10	(7) For purposes of this Section, the following definitions shall apply:
11	(A) "Liquor Establishment" shall mean any enterprise selling alcoholic
12	beverages pursuant to a California Alcoholic Beverage Control Board license.
13	(B) "Off-Sale Liquor Establishment" shall mean <u>a Liquor Store</u> , as <u>defined</u>
14	in Section 102 any establishment that is defined in Section 790.55 of this Code.
15	(C) "Alcoholic Beverages" shall mean "alcoholic beverages," as defined
16	by California Business and Professions Code Sections 23004 and 23025;
17	(D) "Sell" or "Sale" shall mean and include any retail transaction
18	whereby, for any consideration, an alcoholic beverage is transferred from one person to
19	another.
20	* * * *
21	SEC. 249.13. GEARY BOULEVARD/DIVISADERO STREET SPECIAL USE DISTRICT.
22	(a) General. A Special Use District entitled the Divisadero Street/Geary Boulevard

Special Use District, consisting of Lots 5, 5A, 6, 7, 8, 9, 9A, 10, 11 and 12 of Assessor's Block 1079 is hereby established for the purposes set forth below.

(b) **Purposes.** The following controls, imposed in the Geary Boulevard/Divisadero

Street Special Use District, will advance the policies of the Commerce and Industry Element Supervisor Wiener

BOARD OF SUPERVISORS

23

24

- (c) **Controls.** The specific controls set forth herein shall apply only to the development of out-patient facilities affiliated with and operated by a health maintenance organization solely for the benefit of its members. Any development which does not meet the purposes set forth herein shall be governed by the underlying zoning controls.
- (1) **Design Review By Planning Commission.** An applicant submitting an application for a proposed development and use pursuant to this Section shall be required to submit an application for design review by the Planning Commission. The design review application may be submitted concurrently with or before a building permit application.
- (2) **Fees.** In addition to the building permit review fee set forth in Section 352, the project sponsor shall pay a fee of fifteen thousand dollars (\$15,000.00) per application to compensate the *Department of City* Planning *Department* for compliance with this Section.
- (3) **Principal Permitted Uses.** Ground floor uses shall be limited to those set forth for NC-3 Districts. Upper floor uses shall be limited to out-patient facilities, including physicians' offices needed to providing preventive health-care, and accessory administrative uses affiliated with and operated by a health maintenance organization, provided however that the accessory administrative use shall not occupy more than 15% percent of the floor area subject to the floor area ratio. For the purposes of interpreting "out-patient facilities" under this section, such facilities shall not be deemed an office use subject to the provisions of Sections 309 through 325 et seq.
- (4) Basic Floor Area Ratio. The basic floor area ratio shall be six (6) to one
 (1). The <u>definitions for provisions of Sections 102.9 and 102.10 defining gG</u>ross <u>fF</u>loor <u>Aarea and Occupied Floor Area in Section 102 of this Code</u> shall be used for calculating the floor area ratio.

1	In addition to the floor area excluded from the floor area ratio calculation set forth in the
2	definitions for Gross Floor Area (Subsections Sections 102.9 (b)(1) through 102.9(14) inclusive),
3	and Occupied Floor Area Section 102.10, dwelling units and other residential uses as defined in
4	this Section 249.13 ordinance shall be exempted from the floor area calculation.

- (5) **Dwelling Unit Density and Residential Use.** The dwelling unit density shall be governed by the underlying zoning classification as set forth in *the Zoning Control Table for the district in which the lot is located Sections 207, 207.1, 209.1 and 209.2 of this Code.* For the purposes of this section, residential use shall include rooms or beds used by out-patients receiving medical treatment at the health maintenance organization, including but not limited to patients receiving treatment at the AIDS infusion center, or receiving chemo-therapy treatment, regardless of the length of stay of such out-patients.
- (6) **Height And Bulk Restrictions.** The applicable Height and Bulk for this Special Use District shall be 105-X.
- (7) **Rear Yards.** The requirements of this Code applicable to rear yards and applicable to dwelling units or other residential use may be modified by the Planning Commission as part of the design review, if all of the following conditions are met:
- (A) The interior block open space formed by the rear yards of the abutting properties will not be adversely affected;
- (B) A comparable amount of usable open space is provided elsewhere on the lot or within the development where it is more accessible to the residents; and
- (C) The access to light and air for abutting properties will not be significantly impeded.
- (8) **Required Setbacks.** The Planning Commission may impose a side setback of up to 15 feet above the building height of 65 feet if it determines that this requirement is necessary to achieve a superior architectural design.

(9) **Demolitions.** Demolition of any building containing residential uses and any conversion from residential to non-residential uses above the ground floor shall be permitted provided that the notice and relocation assistance provisions of Chapter 37 of the San Francisco Administrative Code (The San Francisco Residential Rent Arbitration and Stabilization Ordinance) are met.

If the Commission determines, during its design review, that the public benefits to be gained do not outweigh the adverse impacts from the demolition of the residential units, the Commission may impose conditions to reduce such adverse impact. The conditions may require that the applicant pay to the City Controller the sum of one hundred thousand dollars (\$100,000.00) to mitigate the loss of housing units. Said amount paid to the City shall thereafter be used exclusively for the development of housing affordable to individuals or households with income not to exceed 80% percent of the median income of the San Francisco Standard Metropolitan Areas as defined by HUD.

- (10) **Parking.** One (1) off-street parking space for every 500 square feet of occupied floor area of out-patient facility space and accessory use space shall be provided. The provisions of Section 151 of this Code shall govern off-street parking requirements for all other allowable uses in this Special Use District. The Planning Commission may reduce the off-street parking requirement if it finds that all or part of the off-street parking requirement is provided by existing off-street parking serving the health maintenance organization, and that such off-street parking is located within one block of the Special Use District.
- (11) **Appeal.** The decision of the Planning Commission may be appealed to the Board of *Permit* Appeals within fifteen (15) days after action by the Planning Commission on the design review application. The procedure for appeal shall be as described in Section 308.2. The decision of the Planning Commission, or that of the Board of *Permit* Appeals on appeal shall constitute a final determination on all land use and Planning Code issues, except for review by a court of competent jurisdiction. Review by the Board of *Permit* Appeals on the

issuance of a building or site permit for a proposed structure for this Special Use District shall be limited to issues arising out of the San Francisco Building Code, Health Code and Fire Code.

SEC. 249.14. THIRD STREET SPECIAL USE DISTRICT.

(a) **Purpose.** There shall be a special use district known as the Third Street Special Use District, as designated on Sectional Map No. *10*SU*10* of the Zoning Map of the City and County of San Francisco, encompassing the commercially and industrially zoned property fronting Third Street from *Cesar Chavez Army* Street to Meade Avenue. The purpose of this special use district is to enhance the social and economic vitality of Third Street as the primary neighborhood commercial district for the Bayview Hunters Points area and encourage a healthier mix of essential neighborhood-serving retail uses and by allowing for drive-up facilities as a conditional use.

(b) Controls.

4

5

6

7

8

9

10

11

12

13

14

15

16

17

18

19

20

21

22

23

- (1) A <u>Restaurant or a Limited Restaurant</u>, as defined in <u>Section 102 of this Code</u>, <u>large</u> fast food restaurant or a small self-service restaurant may have a drive-up facility only with conditional use authorization by the City Planning Commission. In addition to the conditional use criteria set forth in Section 303, the Commission shall find that:
- (A) The restaurant does not form a part of any continuous retail frontage (defined for purposes of this <u>s</u>Subsection as two or more buildings which contain commercial uses and which have a continuous faeçade line at street level unbroken by any driveway, alley or walkway having a width greater than five feet;
 - (B) The restaurant is located on a lot that:
 - (i) Adjoins three city streets,
- (ii) Is not within 500 foot walking distance of an elementary or
- 25 secondary school; and

(C) The restaurant has sufficient off-street queuing space for at least
eight cars and has off-street parking as required in Article 1.5 of this Code; and
(D) The proposed building massing and site planning is designed to
complement the urban character of the street and respect pedestrian access along Third
Street; and
(E) To the extent feasible, the project provides for additional residential
development and/or other land use activities on the site.
SEC. 249.18. NORTHEAST CHINA BASIN SPECIAL USE DISTRICT.
A Special Use District entitled the "Northeast China Basin Special Use District," the
boundaries of which are shown on the Zoning Map, is hereby established for the purposes set
forth below. The following provisions shall apply within the Northeast China Basin Special Use
District:
* * * *
(b) Controls.

- (1) **General.** The provisions of the M-2 use district established by Section 201 of this Code shall prevail except as provided in paragraphs (2) through (4) below.
- **Conditional Uses.** An open-air ballpark with a maximum seating capacity of 45,000, Sports Stadium as defined in Section 102 of this Code assembly and entertainment uses under Section 221 of this Code, with associated parking, and various uses accessory to or related to ballpark and assembly and entertainment uses, including sports clubs, restaurants, and retail shops, shall all be permitted as conditional uses.
- Parking. In recognition of the public transit anticipated to be available to serve a ballpark in the proposed location, in recognition of the large supply of parking in the vicinity, much of which can be made available for ballpark use in the evening and on weekends, and in recognition of the availability of approximately 5,000 off-site parking spaces near the ballpark during the first five years of the ballpark's operation, there shall be no

16

17

18

19

20

21

22

23

24

25

1	minimum requirement for off-street parking spaces for the uses permitted in the Northeast
2	China Basin Special Use District. This provision supersedes the parking requirements set
3	forth in Section 151 of this Code applicable to the permitted uses set forth herein.

(4) **Architectural Design.** In recognition of the prominence of the location and vital importance of the uses described in <u>*Subsection</u> (b)(2) above, such uses shall be subject to conditional use review and approval by the <u>City</u> Planning Commission. A conditional use may be authorized by the <u>City</u> Planning Commission if the facts presented are such to establish that the architectural design of the structure is appropriate for its intended use, location and civic purpose. This criterion shall be in lieu of the criteria set forth in Section 303(c)(1) through (4) of this Code.

SEC. 249.20. SCOTT STREET SENIOR HOUSING SPECIAL USE DISTRICT.

In order to provide for housing for seniors, there shall be a Scott Street Senior Housing Special Use District, consisting of Lots 15, 18, 19, 22, 29A, 29B, 38 and 40 of Assessor's Block 681, as designated on Sectional Map 2SU of the Zoning Map. The following provisions shall apply within such special use district:

(a) Any developer of housing who (i) agrees to construct at least 50 percent of the total dwelling units of a housing development for occupancy by at least one person 62 years of age or older, and (ii) intends and operates 100 percent of the housing development for occupancy by persons 55 years or older, shall be entitled to a density bonus upon approval by the Planning Commission as a conditional use under Section 303 of this Code. Section 249.20(a)(ii) means that the housing development has at least 80 percent of the total occupied dwelling units occupied by at least one person 55 years of age or older and adheres to policies which demonstrate an intent to house older persons.

(b) For purposes of this Section, the following definitions shall apply:

(1) "Density bonus" shall mean:

(A) A density increase of up to 34 dwelling units in addition to the number of dwelling units otherwise allowable in the underlying districts; provided that:

1	(i) All density bonus units shall be seniors units; and
2	(ii) Cooking facilities in all density bonus units shall be limited to
3	microwave ovens, refrigerators and full-sized sinks.
4	(B) The relocation, within a housing project in the special use district, of any
5	portion of the maximum allowable residential density, including the density bonus provided under
6	Subsection (b)(1)(A), between the area of the project site zoned NC-3 and the area of the project site
7	zoned RH-3.
8	(2) "Housing development" shall mean 35 or more dwelling units.
9	(c) In this special use district, all applicable provisions of the Planning Code shall continue
10	to apply, except as otherwise provided in this Section 249.20.
11	(d) In this special use district, a modification to or exception from otherwise applicable
12	requirements of this Code may be appropriate in order to further the goal of creating senior housing. A
13	conditional use approval for a development subject to this Section may modify or grant the following
14	exceptions from or modifications to the requirements of this Code, if the facts presented are such as to
15	establish that the modification or exception satisfies the criteria of Subsections 303(c)(1) through
16	303(c)(3) of this Code;
17	(1) A modification of or exception to the front setback requirements of Section 132 of
18	this Code;
19	(2) A modification of or exception to the rear yard requirements of Section 134 of this
20	Code;
21	(3) A modification of or exception to the unit exposure requirements of Section 140 of
22	this Code:
23	(4) A modification of or exception to the parking requirements of Section 151 of this
24	Code;
25	(5) A modification of or exception to the off-street loading requirements of Section
	152 of this Code;

1	(6) A modification of or exception to the use limitations of Section 209 of this Code to
2	permit office (including but not limited to social service) uses in the RH-3 area;
3	(7) A modification of or exception to the height limitations of Section 260(b)(1)(B) of
4	this Code pertaining to elevator penthouses; and
5	(8) A modification of or exception to the open space requirements of Section 135 of
6	this Code.
7	(e) In evaluating a conditional use application to grant a density bonus or exceptions to the
8	Planning Code pursuant to this Section, the Planning Commission shall consider the extent to which
9	the dwelling units of a proposed housing development would be affordable.
10	(f) The controls of this Section shall remain in effect until December 31, 2005.
11	SEC. 249.21. CALIFORNIA STREET AND PRESIDIO AVENUE - COMMUNITY CENTER
12	SPECIAL USE DISTRICT.
13	A Special Use District entitled the "California Street and Presidio Avenue - Community
14	Center Special Use District" (also referred to as the "California-Presidio Special Use District")
15	the boundaries of which are shown on Sectional Map No. 3SU03 of the Zoning Map of the City
16	and County of San Francisco, is hereby established for the purposes set forth below.
17	(a) Purposes. <u>The purpose of this Special Use District is </u> Tto provide for the development
18	of a Community Facility, Child Care Facility, School, Post-Secondary Educational Institution
19	Religious Institution, Social Service or Philanthropic Facility or a Residential Care Facility or Other
20	Institution, Large, on a site that is currently split-zoned, which will serve both the immediate
21	neighborhood and the larger San Francisco community, with related educational, cultural,
22	social and recreational uses, including, but not limited to, retail sales, eating and drinking

(b) Controls. All provisions of the Planning Code currently applicable to the RM-1

District and Sacramento Street Neighborhood Commercial District ("Sacramento NCD")

facilities and parking.

23

24

- portions of the California-Presidio Special Use District shall continue to apply to those portions of the site, except as otherwise provided in this Section 249.21.
 - (1) **Permitted Uses.** The following uses (including, without limitation, all uses which are principal permitted uses in RM-1 and Sacramento NCD Districts) shall be permitted as principal uses in this Special Use District:

Community Facility, Child Care Facility, School, Post-Secondary Educational Institution, Religious Institution, Social Service or Philanthropic Facility or a Residential Care Facility or Other *Institutions, Large*, which may include, but are not limited to, theatre, auditorium, performance, and meeting space, classrooms, art activities, including but not limited to, dance and music studios, health club, fitness center and related uses, including, but not limited to, aerobics and cardiovascular areas, gymnasium, pools, spa and other uses incidental thereto, social services, youth and day camp, teen programs, $e\underline{E}$ ating and $d\underline{D}$ rinking uses (as defined in Section 102 790.34 of this Code, with the exception of Eating and Drinking uses that are also defined as Formula Retail large fast-food restaurants as defined in Section 790.90 of this Code), Arts Activities, Nighttime Entertainment other entertainment uses (as defined in Section 790.38 of this Code), on-site catering, child-care, retail, roof top recreation (including, but not limited to, basketball courts, play structures and other related uses), rooftop garden and parking. Such uses shall not be limited by story and may serve both the immediate neighborhood and the larger San Francisco community. The permitted hours of operation of commercial establishments shall be from 5 a.m. to 12 a.m.; any extended hours will require conditional use authorization pursuant to &Subsection (b)(2) hereunder.

- (2) **Conditional Uses.** The Planning Commission may authorize the following uses within the California-Presidio Special Use District as a conditional use in accordance with the requirements of Section 303 of this Code:
- (A) (i) Any principally permitted use under Subsection (b)(1) above where the total floor area exceeds 130,000 gross square feet of floor area, excluding all parking and Supervisor Wiener

3

4

5

6

7

8

9

10

11

12

13

14

15

16

17

18

19

20

21

22

23

24

1	loading areas, including driveways and maneuvering areas incidental thereto, located entirely
2	below curb level at the center line of the building along its California Street frontage.
3	$\underline{(B)}$ (ii) Any use not authorized as a principal permitted use in Subsection
4	(b)(1) which is allowed as a conditional use in either the RM-1 or Sacramento NCD Districts.
5	(3) Conditional Use and Architectural Design Review by Planning
6	Commission. Any application for any new structure, or significant enlargement of any existing
7	structure to house a use permitted within the California-Presidio Special Use District shall be
8	subject to conditional use review and approval by the Planning Commission in accordance
9	with the requirements in this $\pm \underline{S}$ ubsection (b)(3). The Planning Commission shall approve such
10	application if it finds that the proposed project:
11	$\underline{(A)}$ (i) Meets the height, bulk, floor area limitation, parking standards and
12	other standards or requirements of the California-Presidio Special Use District set forth below,
13	(B) (ii) Is consistent with the Priority Policies set forth in Planning Code
14	Section 101.1, and
15	$\underline{(C)}$ (iii) With respect to the architectural design that:
16	$\underline{(i)}$ (a) The mass and fa $\underline{e}\underline{c}$ ade of the proposed structure are
17	compatible with the existing scale of the underlying RM-1 and Sacramento NCD Districts,
18	$\underline{(ii)}$ (b) The \underline{facade} $\underline{façade}$ of the proposed structure is compatible
19	with design features of other non-residential faeçades and contributes to the positive visual
20	quality of the underlying RM-1 and Sacramento NCD Districts,
21	(iii) (c) The treatment of screening, service areas, lighting and
22	general signage program is compatible with non-residential buildings in the area or with the
23	design and purposes of the proposed project, and
24	(iv) (d) The building is designed in discrete elements which
25	respect the scale of development in the neighborhood.

The criteria in this Subsection (b)(3) shall be in lieu of the criteria set forth in Sections 303(c), Section 121.1 (Development of Large Lots, Neighborhood Commercial Districts) and Section 121.2 (Use Size Limits (Non-Residential), Neighborhood Commercial Districts) and Section 253 (Review of Proposed Buildings and Structures Exceeding a Height of 40 Feet in R Districts) of this Code. In making determinations on applications for conditional use authorization within the California-Presidio Special Use District, the Planning Commission shall consider the purposes set forth in Subsection (a) above, in addition to any other criteria to be applied hereunder.

- (4) **Floor Area Ratio.** The floor area ratio limit shall be 2.5 to 1, provided, however, that the limit shall not apply to floor area used for off-street parking and loading and for driveways and maneuvering areas incidental thereto, where such parking and loading is located entirely below curb level as measured from the property line at the center point of the building along its California Street frontage.
- (5) **Height and Bulk Restrictions.** The applicable Height and Bulk for this Special Use District shall be 65-X.
- (6) **Required Setbacks Site Coverage.** The provisions of Sections 132, 134, and 136 of this Code governing setbacks shall not apply.
- (7) **Parking.** The off-street parking requirement may be modified by the Planning Commission pursuant to the procedures for granting eConditional #Use authorization set forth in Section 303 of this Code. In acting upon any application for a modification of parking requirements the Planning Commission shall consider the criteria set forth below in lieu of the criteria set forth in Section 303, or elsewhere in the Code, and shall grant the modification if it finds that:
- (A) (i) Modification of the parking requirement is justified by the reasonable anticipated auto usage by visitors of the project, including, without limitation, taking into consideration appropriate link factors due to multiple uses of programs and

facilities, the normal hours of operation of such uses, programs and facilities and other factor	ſS
applicable to the proposed uses; or	

(B) (ii) Modification of the parking requirement will not be detrimental to the health, safety, convenience or general welfare of persons residing or working in the vicinity of the project. In making such finding, the Planning Commission may, among other things, take into consideration (A) (i) the proposed project's net effect on parking demand as compared to the parking demand that is not currently being met because of the absence of off-street parking associated with existing uses, and (B) (ii) whether the parking proposed for the project will decrease the deficiency that currently exists with respect to the parking that would normally be required under the Planning Code for the existing structures and uses.

Notwithstanding any other provisions of the Planning Code, parking may be made available to nearby residents, businesses and the general public for use as short-term or evening parking when not utilized by the uses authorized hereunder to which such parking is otherwise accessory.

- (8) **Demolitions.** The demolition of all buildings in this California-Presidio Special Use District containing residential uses shall be authorized pursuant to the procedures for granting authorization set forth in Section 303 of this Code, provided that the notice and relocation assistance provisions of Chapter 37 of the San Francisco Administrative Code (the San Francisco Residential Rent Stabilization and Arbitration Ordinance) are met. In considering whether to grant a conditional use permit for demolition, in lieu of the criteria set forth in Section 303, consideration shall be given to:
- (A) (i) The purposes of this California-Presidio Special Use District set forth in Subsection (a), above;
- (B) (ii) The adverse impact on the public health, safety and welfare due to the loss of existing housing stock in the underlying RM-1 and Sacramento NCD Districts, and

$\underline{(C)}$ (iii) The	hardship	to t	the	applicant	if	the	permit	is	denied	or	а
particular mitigation or condition is	required.										

Conditional Use authorization for demolition of the building at 3272 California Street shall be subject to such conditions, if any, as the Planning Commission may reasonably require.

(9) **Signs.** Except as provided herein, signage shall be regulated as provided in Article 6 of this Code, subject to review in accordance with the criteria set forth in Subsection (b)(3) herein.

(A) (i) Signs for Businesses or Other Authorized Uses.

(i) A. Window Signs. Window signs shall be permitted. The total area of all window signs shall not exceed 1/3 the area of the window on or in which the signs are located. Such signs may be non-illuminated, indirectly illuminated or directly illuminated.

(iii) B. Wall Signs. One wall sign per business or authorized use which fronts and opens on the street is permitted, provided that for a business or authorized use located at the street intersection that fronts on two streets two wall signs shall be permitted. The area of a wall sign shall not exceed 50 square feet and the height of the wall sign shall not exceed 20 feet. The wall sign may be non-illuminated, indirectly illuminated or directly illuminated.

(iii) C. Projecting Signs. One projecting sign per business or authorized use that fronts and opens on the street is permitted, provided that for a business or use located at the street intersection that fronts on two streets two signs shall be permitted. In no case shall more than five such projecting signs be permitted within this California-Presidio Special Use District. The area of the projecting signs shall not exceed 32 square feet and the height shall not exceed 30 feet. Projecting signs may be non-illuminated, indirectly illuminated, or directly illuminated.

(iv) D. Signs on Awnings. One awning or marquee per business
or authorized use which fronts and opens on the street shall be permitted, provided that for a
business or use located at a street intersection which fronts on two streets two awnings or
marquees may be permitted. The area of the sign copy on such marquee shall not exceed 40
square feet and may be non-illuminated or indirectly illuminated.

Only one wall sign, awning sign, or projecting sign as described in this Subsection is permitted for each business or authorized use fronting on a street, provided that for a business or use at the intersection fronting on two streets, any two of such signs is permitted.

(B) (ii) **Projecting Signs (Banner Type).** Up to four banner-type projecting signs adjacent to the main entrance are permitted. The area of these projecting signs shall not exceed 32 square feet and the height shall not exceed 50 feet. Such signs shall be non-illuminated or indirectly illuminated non-fluttering fixed banner types (principally used to celebrate holidays or announce events).

(C) (iii) **Identifying Sign.** One project name identifying sign above the main entrance to the building shall be permitted and the area of the identifying sign shall not exceed 200 square feet and 40 feet in height. The identifying sign may be non-illuminated or indirectly illuminated.

(D) (iv) **Directly Illuminated Wall Sign.** A directly illuminated digitally programmable sign or signs attached to the building faeçade at or around the corner of the building at California Street and Presidio Avenue to display announcements about community center events, programs and related matters consistent with the purposes and uses of the project is permitted.

SEC. 249.25. JACKSON SQUARE SPECIAL USE DISTRICT.

In order to provide for the protection and enhancement of specialty retail and antique store uses in the Jackson Square area, there shall be established the Jackson Square Special Use District as designated on Sectional Map No. SU01 of the Zoning Map. The boundaries of this

- #Special #Use #District shall be coterminous with the boundaries of the Jackson Square Historic District as established by Appendix B to Article 10 of this Code and further described in Section 3 of that Appendix, and shall also include Lot 4 of Block 195. The following provisions shall apply within the Jackson Square Special Use District:
 - (a) **Purposes.** These controls are intended to protect and enhance the unique retail character of the $\pm \underline{S}$ pecial $\pm \underline{U}$ se $\pm \underline{D}$ istrict. All decisions of the Planning Commission and Department for the establishment of ground floor use shall be guided by the following factors:
 - (1) Continuation and enhancement of existing ground floor retail uses are of critical importance to the character of the District and displacement of such uses should be discouraged;
 - (2) Attraction and retention of similar new retail establishments that conform with the character of this District should be encouraged; and
 - (3) Uses that greatly intensify the density of employment have a negative impact on the provision of neighborhood services, traffic circulation, and limited on- and off-street parking.

(b) Controls.

(1) **General.** The provisions of the C-2 use district as established in Section 210.2 and applicable provisions of the Washington-Broadway Special Use District (Section 239), and the Chinatown Community Business District (Section 810.1), shall prevail except as provided in paragraphs (2) and (3) below.

(2) Conditional Uses.

(A) Office $\underline{U}_{\#}$ ses $\underline{and}_{\#}$ Business Services and Institutional Uses as set forth in Sections 102 of this Code 219(a), (b), (c), and (d), and Sections 890.70 and 890.111, and all institutional uses set forth in Sections 217 and 890.50, at the ground floor are subject to \underline{e}_{C} Onditional \underline{u}_{U} se authorization pursuant to Section 303 of this Code, provided, however, that building lobbies, entrances, and exits to and from the basement, ground floor, or upper floors,

1	and other reasonably-sized common areas at the ground floor shall be permitted without
2	$e\underline{C}$ onditional $\underline{u}\underline{U}$ se authorization. In addition to the findings required under Section 303(c) for
3	$e\underline{C}$ onditional $\underline{u}\underline{U}$ se authorization, the Commission shall make the following findings:
4	(i) The use shall be necessary to preserve the historic resource
5	and no other use can be demonstrated to preserve the historic resource.
6	(ii) The use shall be compatible with, and shall enhance, the
7	unique retail character of the District.
8	(B) Subsection (b)(2)(\underline{Aa}) shall not apply to any use that fronts Pacific
9	Street.
10	(3) Prohibited Uses. Adult <u>Businesses</u> entertainment enterprises, as defined in
11	Section <u>102</u> of this Code, 221(k) are prohibited.
12	SEC. 249.31. JAPANTOWN SPECIAL USE DISTRICT.
13	A Special Use District entitled "Japantown Special Use District," the boundaries of
14	which are shown on Sectional Map No. 2SU02 of the Zoning Map of the City and County of
15	San Francisco is hereby established for the purposes set forth below.
16	* * * *
17	(b) Controls. The following provisions, in addition to all other applicable provisions of
18	the Planning Code, shall apply within such Special Use District:
19	(1) Conditional Use Authorization. The following activities, if not otherwise
20	prohibited, shall require $e\underline{C}$ onditional $w\underline{U}$ se authorization from the Planning Commission
21	pursuant to Section 303.
22	$\underline{(A)}$ (i) Use Size. The establishment of a new use or any change in use
23	in excess of 4,000 gross square feet.
24	(B) (ii) Merger. The merger of one or more existing uses into a use in
25	excess of 2.500 gross square feet.

1	(iii) Formula Retail. The establishment of any formula retail use, as defined in
2	Section 703.3(b).
3	(2) For any use subject to conditional use authorization and for any activity tha
4	the Planning Commission considers under its discretionary review power, the Planning
5	Commission shall make the following additional findings:
6	$\underline{(A)}$ (i) The use is not incompatible with the cultural and historic integrity
7	neighborhood character, development pattern, and design aesthetic of the Special Use
8	District; and
9	$\underline{(B)}$ (ii) The use supports one or more of the purposes for establishing
10	the Japantown Special Use District.
11	(3) Notice. Any change in use or establishment of a new use in the
12	neighborhood commercial zones within this Special Use District shall require notice pursuan
13	to section 312 and shall include the following: a posted notice.
14	(i) Posted Notice. Posted notice shall be in locations that the Zoning Administrato
15	designates. Said locations shall be easily visible to members of the public and shall be
16	posted, at a minimum, on Geary Boulevard, Post Street, and Webster Street, Fillmore Street
17	or Laguna Street.
18	SEC. 249.32. LAGUNA, HAIGHT, BUCHANAN AND HERMANN STREETS SPECIAL USE
19	DISTRICT.
20	(a) Purpose. In order to facilitate the development of a mixed-use project including
21	affordable and market-rate rental and ownership dwelling units, affordable senior dwelling
22	units welcoming to the lesbian, gay, bisexual and transgender (LGBT) senior community
23	community facilities, open space and retail services generally consistent with the policies of
24	the Market and Octavia Area Plan, approved by the Board of Supervisors on October 24
25	2007 (the "Area Plan"), there shall be the Laguna, Haight, Buchanan and. Hermann Streets

Special Use District, applicable to the two RM-3 and NC-3 zoned blocks bounded by Laguna,

- Haight, Buchanan and Hermann Streets, consisting of Assessor's Blocks 857 and portions of Assessor's Block 870. The following provisions shall apply within the Special Use District:
- (b) **Applicability.** The provisions of this Special Use District shall only apply to projects which require conditional use authorization under Section 303 of this Code. In considering the appropriateness of conditional use authorization within the Special Use District, the Commission shall, in addition to the factors required by Section 303, consider the following factors:
- (1) **Parking.** Consistent with the Area Plan, there shall be no minimum number of off-street parking spaces required for any use within the Special Use District. There shall be no more than 0.75 off-street parking space per unit, including dwelling units, senior dwelling units, which parking spaces may be located anywhere in the Special Use District. In addition, up to 51 replacement parking spaces may be provided in the Special Use District for the existing dental clinic located on Assessor's Block 870, Lot 3, provided that 15 of such spaces should be subject to a parking rate structure to encourage short-term use, and that the Project Sponsor AF Evans, or its successor, should use good faith efforts to agree with the owner of the dental clinic that any after tax revenue from such parking spaces should be used to support the indoor community facility; and provided that the owner of the dental clinic, within five years from the effective date of this ordinance, submits a plan consistent with *Planning Code* Section 304.5 of this Code, for reuse of the dental clinic. The minimum number of parking spaces required for any commercial or community facility use set forth in Section 151 of this Code shall instead be the maximum number of spaces that can be provided for such commercial and community facility uses.
- (2) **Off-Street Parking Standards.** The off-street parking standards for both residential and non-residential parking spaces set forth in the Area Plan shall be generally applied, including that: (i) (A) that no more than 20 feet per block frontage of any building may be devoted to off-street parking ingress and egress, and such ingress and egress is not

located on a Transit Preferential Street, Citywide Pedestrian Network or designated Neighborhood Commercial Street where an alternative frontage exists; (B) (ii) that off-street parking at or above the ground floor be set back at least 25 feet from any street exceeding a width of 30 feet and that active uses be provided along such street frontages within the required setback; (C) (iii) that vehicle movement on or around the project does not unduly impact pedestrian spaces or movement, transit service, bicycle movement, or the overall traffic movement in the district; (D) (iv) that accommodating off-street parking does not degrade the overall urban design quality of the project; (E) $\frac{(v)}{that}$ parking does not diminish the quality and viability of existing or planned streetscape enhancements; (F) (vi) that for residential projects of 50 units or more, all residential accessory parking in excess of 0.5 spaces per unit is stored and accessed by mechanical stackers or lifts, valet, or other spaceefficient means that reduces space used for parking and maneuvering, maximizes other uses, and discourages the use of vehicles for commuting for daily errands; (G) $\frac{(vii)}{that}$ projects that provide 10 or more spaces for non-residential uses dedicate 5% percent of those spaces, rounded down, to short-term, transient use by vehicles from certified car sharing organizations per Section 166, vanpool, rideshare, taxis, or other co-operative auto programs; (H) (viii) that retail uses larger than 20,000 square feet which sell merchandise that is bulky or difficult to carry by hand or by public transit offer door-to-door delivery services and/or shuttle service; (I) (ix) that car-share parking spaces be offered in at least the minimum amounts set forth in Planning Code 166; (\underline{J}) (x) that accessory non-residential parking spaces be available to the general public from the hours of 7:00 p.m. to 7:00 a.m. Monday through Friday, and at all times on Saturday and Sunday; and (K) (xi) that parking spaces be leased or sold separately from the rental or purchase price of units.

(3) **Loading.** The minimum number of loading spaces required for any use as set forth in Section 152 of this Code shall instead be the maximum number of spaces that can be provided.

1

2

3

4

5

6

7

8

9

10

11

12

13

14

15

16

17

18

19

20

21

22

23

24

(4) **Residential Density.** The base residential density limits of the underlying

Impact Fees or In-Kind Provision of Community Infrastructure. The

zoning as set forth in the Zoning Control Table for the district in which the lot is located Sections 209

and 712 shall apply. For a project that exceeds those base density limits through a Section 304

planned unit development authorization, the policy of the Area Plan that 40% percent of on-site

Planning Commission shall consider imposition of a community infrastructure impact fees or

accept in lieu the in kind provision of community infrastructure improvements generally

consistent with the priorities set forth in the Area Plan, including publicly accessible open

space in excess of the residential open space requirements of this Code and an indoor

community facility, of a value comparable to the Area Plan policies. In the event the Planning

Commission does not accept in lieu the in kind provision of publicly accessible open space in

excess of the residential open space requirements of this Code or an indoor community

facility, such in kind open space and community facilities shall not otherwise be required to be

provided by a project in the Special Use District. Should impact fees, rather than in kind

provision of infrastructure improvements, be provided in whole or part, such fees shall be

deposited in the Market & Octavia Community Improvements Fund as proposed to be

established by the Area Plan. Fees deposited in the Market & Octavia Community

Improvements Fund, as proposed to be established by the Area Plan, may be used to support

a project in the Special Use District proposed to be affordable to households of low- or

moderate-income meet or exceed 35 thirty-five percent (35%) of the total number of dD welling

#Units in the project, the proposed amendments to Section 315.4(a)(1)(A), which can be

found in Board of Supervisors File Nos. 071156 and 080255, imposing an additional

affordable housing fee in the Market and Octavia Plan Area, shall not apply.

(c) Affordable Housing. Should the percentage of family and senior dwelling units in

family units be two or more bedroom units shall apply.

- 3
- 4
- 5 6
- 7 8
- 9
- 10 11
- 12
- 13
- 14
- 15
- 16
- 17
- 18
- 19 20
- 21 22
- 23
- 24
- 25
- Supervisor Wiener **BOARD OF SUPERVISORS**

the indoor community facility.

- (d) **Waller Street.** The project sponsor shall gain approval for the use of Waller Street from the Board of Supervisors prior to issuance of a building or site permit.
- (e) **Expiration.** If a site or building permit has not been issued and construction commenced on the mixed-use project described above, the provisions of this Special Use District shall expire five years from the effective date of this legislation.

SEC. 249.33. VAN NESS & MARKET DOWNTOWN RESIDENTIAL SPECIAL USE DISTRICT.

(a) **Purpose.** There shall be a Van Ness & Market Downtown Residential Special Use District, which is comprised of the parcels zoned C-3-G in the Market Octavia Better Neighborhoods Plan area, and whose boundaries are designated on Sectional Map Nos. 2SU02 and 7SU07 of the Zoning Map of the City and County of San Francisco. This 4District is generally comprised of parcels focused at the intersections of Van Ness Avenue at Market Street and South Van Ness Avenue at Mission Street, along with parcels on both sides of Market and Mission Streets between 10th and 12th Streets. This &District is intended to be a transit-oriented, high-density, mixed-use neighborhood with a significant residential presence. This area is encouraged to transition from largely a back-office and warehouse support function to downtown into a more cohesive downtown residential district, and serves as a transition zone to the lower scale residential and neighborhood commercial areas to the west of the C-3. A notable amount of large citywide commercial and office activity will remain in the area, including government offices supporting the Civic Center and City Hall. This area was initially identified in the Downtown Plan of the General Plan as an area to encourage housing adjacent to the downtown. As part of the city's Better Neighborhoods Program, this concept was fully articulated in the Market and Octavia Area Plan, and is described therein.

(b) Use Controls.

(1) **Non-residential Uses.** For newly-constructed buildings or additions which exceed 20 percent or more of an existing structure's gross floor area, non-residential uses are

1

2

3

4

5

6

7

8

9

10

11

12

13

14

15

16

17

18

19

20

21

22

23

24

- not permitted above the 4th fourth story, and at least two occupied square feet of residential use shall be provided for each occupied square foot of non-residential use. In order to accommodate local government office uses near City Hall, publicly-owned or leased buildings or lots are exempted from the requirements of this &Subsection.
 - (2) **Residential Density.** There shall be no density limit for residential uses by lot area, but by the applicable requirements and limitations elsewhere in this Code, including but not limited to height, bulk, setbacks, open space, and exposure, as well as by the Market & Octavia Area Plan Fundamental Principals for Design, other applicable design guidelines, applicable elements and area plans of the General Plan, and design review by the Planning Department. The limitations <u>set forth in the Zoning Control Table for the district in which the lot is located of Section 215</u> shall not apply.
 - (3) **Residential Affordable Housing Program.** All projects in this \$\delta \textstyle{D} \text{istrict}\$ shall be subject to all the terms of Section 415 and following of the Inclusionary Affordable Housing Program. Notwithstanding the foregoing, projects within the Van Ness and Market Downtown Residential Special Use District shall at a minimum fulfill the requirements to the levels specified in this section. Should Section 415 require greater contributions to the affordable housing program, those requirements shall supercede this section. Proposed exceptions to these requirements due to hardships associated with construction type, specifically heights above 120 feet, are not applicable in this Special Use District because parcels are receiving an up zoning through increased density and benefits through the general transformation of the district to a transit oriented neighborhood with a mixed use character. Requirements and administration of this program shall follow the conditions outlined in Section 415 of *the Planning this** Code unless otherwise specified in this *Section*.
 - (A) Payment of Affordable Housing Fee. Except as provided in Section 415.5(g) of this Code, all development projects subject to Section 415 et seq. in the

Van Ness Market Special Use District shall be required to pay an Affordable Housing Fee 2 under Section 415.5 equivalent to 20 percent of the number of units in the principal project.

(B) Alternatives to Payment of Affordable Housing Fee. If a project sponsor both qualifies for and chooses to meet the requirements through an Alternative to the Program, the project sponsor may choose one of the Alternatives in Section 415.5(g).

(i) On Site Housing Requirements and Benefits. For projects that qualify for and choose to fulfill the requirements of Section 415 through the provision of onsite housing, the Planning Department shall require that 12% percent of all units constructed on the project site shall be affordable to qualifying households so that a project applicant must construct .12 times the total number of units produced in the principal project. If the total number of units is not a whole number, the project applicant shall round up to the nearest whole number for any portion of .5 or above.

(ii) Compliance Through Off-Site Housing Development. For projects that qualify for and choose to fulfill the requirements of Section 415 through the provision of off-site housing, the Planning Department shall require that 20% percent of all units constructed on the project site shall be affordable to qualifying households so that a project applicant must construct .20 times the total number of units produced in the principal project. If the total number of units is not a whole number, the project applicant shall round up to the nearest whole number for any portion of .5 or above.

(4) **Open Space Provider.** The off-site open space permitted by this Section may be provided individually by the project sponsor or jointly by the project sponsor and other project sponsors, provided that each square foot of jointly developed open space may count toward only one sponsor's requirement. With the approval of the Planning Commission, a public or private agency may develop and maintain the open space, provided that (A) (i) the project sponsor or sponsors pay for the cost of development of the number of square feet the project sponsor is required to provide, (B) (ii) provision satisfactory to the Commission is

1

3

4

5

6

7

8

9

10

11

12

13

14

15

16

17

18

19

20

21

22

23

24

1	made for the continued maintenance of the open space for the actual lifetime of the building
2	giving rise to the open space requirement, and $\underline{(C)}$ (iii) the Commission finds that there is
3	reasonable assurance that the open space to be developed by such agency will be developed
4	and open for use by the time the building, the open space requirement of which is being me
5	by the payment, is ready for occupancy.
6	(A) Off-Site Provision of Required Open Space. Up to 40 percent o
7	usable open space required by Sections 135 and 138 may be provided off-site if it is within the
8	SUD or within 900 feet of the project site and meets the standards described below for
9	publicly accessible open space described below.
10	(B) Publicly-Accessible Open Space Standards.
11	(C) Open space must be of one or more of the following types:
12	(i) An unenclosed park or garden at street grade or following the
13	natural topography, including improvements to hillsides or other unimproved public areas
14	according to the Market & Octavia Area Plan;
15	(ii) An unenclosed plaza at street grade, with seating areas and
16	landscaping and no more than 10 percent of the floor area devoted to food or beverage
17	service;
18	(iii) An unenclosed pedestrian pathway that meets the minimum
19	standards described in Section 827(g)(3)(A) - (E) of this Code;
20	(iv) A terrace or roof garden with landscaping;
21	(v) Streetscape improvements with landscaping and pedestriar
22	amenities that result in additional space beyond the pre-existing sidewalk width and conform
23	to the Market & Octavia Area Plan, such as sidewalk widening or building setbacks; and
24	(vi) Streetscape improvements with landscaping and pedestriar

amenities on alleyways from building face to building face, beyond basic street tree planting or

1	street lighting as otherwise required by this Code, in accordance with the Market & Octavia
2	Area Plan.
3	(D) Open space must meet the following standards:
4	(i) Be in such locations and provide such ingress and egress as
5	will make the area convenient, safe, secure and easily accessible to the general public;
6	(ii) Be appropriately landscaped;
7	(iii) Be protected from uncomfortable winds;
8	(iv) Incorporate ample seating and, if appropriate, access to
9	limited amounts of food and beverage service, which will enhance public use of the area;
10	(v) Be well signed and accessible to the public during daylight
1	hours;
12	(vi) Be well lighted if the area is of the type requiring artificial
13	illumination;
14	(vii) Be designed to enhance user safety and security;
15	(viii) Be of sufficient size to be attractive and practical for its
16	intended use; and
17	(ix) Have access to drinking water and toilets if feasible.
18	(E) Maintenance. Open spaces shall be maintained at no public
19	expense, except as might be provided for by any community facilities district that may be
20	formed. The owner of the property on which the open space is located shall maintain it by
21	keeping the area clean and free of litter and keeping in a healthy state any plant material that
22	is provided. Conditions intended to assure continued maintenance of the open space for the
23	actual lifetime of the building giving rise to the open space requirement may be imposed in
24	accordance with the provisions of Section 309.1 of this Code.
25	(F) Informational Plaque. Prior to issuance of a permit of occupancy, a

plaque of no less than 24 inches by 36 inches in size shall be placed in a publicly conspicuous

- location outside the building at street level, or at the site of any publicly-accessible open space, identifying said open space feature and its location, stating the right of the public to use the space and the hours of use, describing its principal required features (e.g., number of seats, availability of food service) and stating the name and address of the owner or owner's agent responsible for maintenance.
- (G) The Zoning Administrator shall have authority to require a property owner to hold harmless the City and County of San Francisco, its officers, agents and employees, from any damage or injury caused by the design, construction or maintenance of open space, and to require the owner or owners or subsequent owner or owners of the property to be solely liable for any damage or loss occasioned by any act or neglect in respect to the design, construction or maintenance of the open space.
- (5) Lot Coverage. The rear yard requirements of Section 134 <u>of this Code</u> shall not apply. Lot coverage is limited to 80 percent at all residential levels except on levels in which all residential units face onto a public right-of-way. The unbuilt portion of the lot shall be open to the sky except for those obstructions permitted in yards per Section 136(c) <u>of this</u> <u>Code</u>. Exceptions to the 20 percent open area may be granted pursuant to the procedures of Section 309 for conversions of existing non-residential structures where it is determined that provision of 20 percent open area would require partial demolition of the existing non-residential structure.

(6) Floor Area Ratio.

(A) The maximum FAR allowed, except as allowed in this Section, shall be that described in Section $123(\underbrace{c_c})$, provided that it shall not be greater than 9:1. The definition of Gross Floor Area shall be that in Section 102.9 as of the date of approval of this $\underbrace{Section\ 249.33\ Ordinance}$, and shall include all \underline{rR} esidential uses. The provisions of Section 124(g) of this Code shall not apply in this special use district.

(B) Floor Area Bonus Permitted for Public Improvements or In-lieu
Contributions to the Van Ness and Market Neighborhood Infrastructure Fund and Ir
lieu Contributions to the Citywide Affordable Housing Fund.

(i) The gross floor area of a structure or structures on a lot may exceed the maximum ratio described in Section 123(c) of this Code through participation in the Van Ness and Market Affordable Housing and Neighborhood Infrastructure Program, according to the procedures described in Section 424.

(ii) Notwithstanding the provisions of Sections 127 and 128 of this Code, projects in this Special Use District are not eligible to acquire Transferable Development Rights from a Transfer Lot or Lots pursuant to the provisions of Sections 127 and - 128 for that increment of FAR above the base FAR limit in Section 124 up to the maximum FAR described in Section 123(c). Instead, a project may pay to the City's Citywide Affordable Housing Fund thirty dollars (\$30) per additional gross square foot for that increment of FAR above the base FAR limit in Section 124 up to the maximum FAR described in Section 123(c). Any monies deposited into the Citywide Affordable Housing Fund shall be administered as provided for in Section 415 et seq.

SEC. 249.34. TRINITY PLAZA SPECIAL USE DISTRICT.

In order to give effect to the Development Agreement for the Trinity Plaza Development Project, there shall be the Trinity Plaza Special Use District consisting of Assessor's Block 3702, Lots 039, 051, 052, and 053 and a portion of former Jessie Street between Seventh and Eighth Streets, as designated on Sectional Map *No. ISU01* of the Zoning Map of the City and County of San Francisco.

- (a) **Special Controls.** The following controls shall apply within this Special Use District:
- (1) **Floor Area Ratio.** The floor area ratio limits set forth in Sections 123 and 124 *of this Code* for C-3-G Districts shall not apply to *dD*wellings and other residential uses.

1	(2) Residential Density. The maximum density ratio for dwelling units in C-3-G
2	Districts set forth in Section 215 shall not apply.
3	(3) Shadows on Public Sidewalks. The requirement regarding sunlight to
4	public sidewalks set forth in Section 146 shall not apply.
5	(3) (4) Exposure of Dwelling Units. Exceptions to the provisions of Section
6	140 of this Code regarding dwelling unit exposure to open areas may be granted through the
7	process set forth in Section 309 in lieu of the process set forth in Section 305. An exception to
8	the provisions of Section 140 shall only be granted upon a determination that the proposed
9	design provides adequate access to air and light consistent with the intent of Section 140.
10	(b) The Development Agreement for the Trinity Plaza Development Project. This
11	Special Use District is further subject to the restrictions and controls set forth in the
12	Development Agreement for the Trinity Plaza Development Project, recorded against the
13	property, as amended from time to time.
14	SEC. 249.35. FRINGE FINANCIAL SERVICE RESTRICTED USE DISTRICT.
15	* * * *
16	(b) Establishment of the Fringe Financial Service Restricted Use District. In
17	order to preserve the residential character and the neighborhood-serving commercial uses of
18	the following defined areas, a noncontiguous Fringe Financial Service Restricted Use District
19	(Fringe Financial Service RUD) is hereby established for the following properties:
20	(1) <u>Properties in NC-1 and NCT-3 Districts, and in the Broadway (Sec. 714), Castro</u>
21	Street (Sec. 715), Inner Clement Street (Sec. 716), Outer Clement Street (Sec. 717), Excelsior Outer
22	Mission Street (Sec. 745), Fillmore Street (Sec. 747), Upper Fillmore Street (Sec. 718), Haight Street
23	(See 710) Unner Market Street (See 721) Unner Market Street NCT (See 722) Mission Street (See
	(Sec. 719), Upper Market Street (Sec. 721), Upper Market Street NCT (Sec. 733), Mission Street (Sec.

(Sec. 730), 24th Street - Mission (Sec. 727), 24th Street - Noe Valley (Sec. 728), Union Street (Sec.

1	725), Valencia Street (Sec. 726), and West Portal Avenue (Sec. 729) Neighborhood Commercial
2	<u>Districts;</u>
3	(2) Properties in the Mission Alcoholic Beverage Special Use District, as
4	described in Section 249.60 of this Code and as designated on Sectional Maps SU07 and
5	SU08 of the Zoning Map of the City and County of San Francisco;
6	(3) (2) Properties in the North of Market Residential Special Use District, as
7	described in Section 249.5 of this Code and as designated on Zoning Maps Numbers SU01
8	and SU02;
9	(4) (3) Properties in the Divisadero Street (Section 783), Haight Street (Section
10	781.9) and Third Street (Section 782) Alcohol Restricted Use Districts, as described in Section 783 of
11	this Code and as designated on Zoning Maps Numbers SU02 and SU07 of the Zoning Map of the City
12	and County of San Francisco and the Excelsior Outer Mission Neighborhood Commercial District, as
13	described in Section 745 of this Code and as designated on Zoning Map ZN08 of the Zoning Map of the
14	City and County of San Francisco;
15	(4) Properties in the Third Street Alcohol Restricted Use District, as described in
16	Section 249.62 of this Code and as designated on Sectional Map SU10 of the Zoning Map of the City
17	and County of San Francisco; and
18	(5) Properties in the Haight Street Alcohol Restricted Use Subdistrict, as described in
19	Section 781.9 of this Code and as designated on Zoning Maps Numbers SU06 and SU07 of the Zoning
20	Map of the City and County of San Francisco.
21	* * * *
22	(f) Definitions: The following definitions shall apply to this Section 249.35.
23	(1) A-"Ffringe Ffinancial Secrvice" as defined in Section 102 of this Code shall mean
24	a retail use that provides banking services and products to the public and is owned or operated by a
25	"check casher" as defined in California Civil Code section 1789.31, as amended from time to time, or

- by a "licensee" as defined in California Financial Code section 23001(d), as amended from time to 2 time.
 - (2) A "nonprofit fringe financial service" shall mean a *fF* ringe *fF* inancial *sS* ervice that is exempted from payment of income tax under Section 23701(d) of the California Revenue and Taxation Code and Section 501(c)(3) of the Internal Revenue Code of the United States. Any such nonprofit $f\underline{F}$ ringe $f\underline{F}$ inancial $f\underline{S}$ ervice shall provide the Planning Department with a true copy(ies) of its income tax documentation demonstrating its exemption from payment of income tax under State and Federal Law.
 - (g) The Planning Department shall maintain information regarding the location of existing fFringe fFinancial fFringe Financial fFringe Financial Service Restricted Use District, which information shall be presumed accurate. An applicant for a new fFringe fFinancial fService use may submit information to the Department to demonstrate that an existing fringe financial service use has closed or is otherwise not located within a *one-quarter* ¼ mile of the location of the proposed new *fF*ringe *fF*inancial *sS*ervice use.

SEC. 249.35B. DESIGN AND DEVELOPMENT SPECIAL USE DISTRICT.

In recognition of existing large parcels where a limitation on office square footage per lot would be proportionally inappropriate, to accommodate office space for activities that require space outside of downtown, to provide affordable office space to small firms and organizations which may be engaged in incubator businesses and microenterprises, and to accommodate office space in relation to the agglomeration of internal, telecommunications and related utility uses in the immediate area, there shall be a Design and Development Special Use District applied to certain portions of the South Basin area west of Third Street, and to parcels on Third Street near the intersections of Cargo Way, Custer Avenue, Davidson Avenue, Evans Avenue, and Egbert Avenue, as shown on Sectional Map 10 SU of the Zoning Map. The following provisions shall apply within such special use district:

1

3

4

5

6

7

8

9

10

11

12

13

14

15

16

17

18

19

20

21

22

23

24

1	(a) Except as described below, the specific use definitions and controls for PDR-
2	and PDR-2 Districts, as detailed in the District's Zoning Control Table Sections 213-277 of this
3	Code, shall apply to lots within this Design and Development SUD, including the accessory
4	use provisions contained in Section 204.3 of this Code.

- (b) Any <u>θOffice</u> use is permitted, limited to a floor area ratio of 0.25 of gross floor area to 1 square foot of lot area notwithstanding the office use size limitations of the PDR-2 District. In no case shall office use be limited to less than the size allowed in a PDR-2 District <u>as detailed in the District's Zoning Control Table</u> <u>under Planning Code Section 219</u>; nor shall it exceed a total of 50,000 square feet of gross floor area per lot.
- (c) An Θ Office use above the amount permitted in Section 249.35B(b) of this Code is permitted provided that it shall be limited to the following activities:
- (1) design activities, including but not limited to architectural, graphic, interior, product, and industrial design;
 - (2) $b\underline{B}$ usiness $\underline{s}\underline{S}$ ervice as defined in $\underline{Planning\ Code}$ Section $\underline{102}\ 890.111\ of\ this$ \underline{Code} ;
 - (3) ancillary office activities related to internet, telecommunications, electronic networking or data storage service and maintenance;
 - (4) digital media and arts.
 - (d) For all Θ fice use square footage greater than the amount permitted under 249.35B(b), a Notice of Special Restriction shall be executed by the Zoning Administrator and recorded in the Office of the County Recorder, specifying that the office activities are limited to the uses permitted under Planning Code Section 249.35B(c).
 - (e) For all Θ fice use square footage greater than the amount permitted under 249.35B(b) of this Code, each individual business shall be limited to 5,000 square feet of gross floor area.
 - (f) Off-street parking spaces shall be provided in the minimum amounts as follows:

1	(1) for ΘO ffice uses permitted under Section 249.35B(b), according to Table
2	151 of this Code;
3	(2) for office uses permitted under Section 249.35B(c), 1 space for every
4	2,500 square feet of occupied floor area.
5	SEC. 249.41. 901 BUSH STREET SPECIAL USE DISTRICT.
6	(a) In order to facilitate development of the 901 Bush Project in a manner consistent
7	with City policies and neighborhood character, there shall be the 901 Bush Special Use
8	District consisting of Assessor's Block 0282, Lot 001 as designated on the Zoning Map of the
9	City and County of San Francisco and generally bounded by Bush Street to the north, Taylor
10	Street to the East, and Assessor's Block 0282 Lots 017 and 022 to the west and south
11	respectively.
12	(b) All the applicable provisions of the Planning Code for RC-4 Districts shall apply
13	within this Special Use District except for the following:
14	(1) Residential Density. The maximum density ratio for $d\underline{D}$ welling $d\underline{D}$ with in
15	RC-4 Districts as set forth in RC Zoning Control Table Section 209.1 shall not apply. Density in
16	the Special Use District shall not exceed one $d\underline{D}$ welling $d\underline{D}$ nit for each 120 square feet of low
17	area.
18	(2) Rear Yard. The rear yard requirements established by Section 134 of this
19	Code shall not apply. The rear yard depth shall be 9% percent of total lot depth.
20	(3) Open Space. The dimensional requirements for useable open space

(4) Off-Street Parking. The off-street parking requirements established by Section 151 shall not apply. No off-street parking is required in the Special Use District.

established by Section 135(g) of this Code shall not apply.

(5) **Affordable Housing.** Notwithstanding the terms of Sections 415 *et seq.*; of this Code, and due to the unique circumstances of the site, the existing building, and the property's history; the existing residential project within this Special Use District shall contain Supervisor Wiener

21

22

23

24

- five (5) on-site inclusionary affordable housing units that meet all other requirements of Sections 415 *et seq.*
- (c) The terms of this Special Use District shall apply only to the existing building on the subject lot and all successor lots or units that may be created though a subdivision. Any demolition, new construction, or building additions within this Special Use District shall be subject to all applicable terms of the Planning Code in effect at the time of the demolition, new construction, or building addition.

SEC. 249.42. INDIA BASIN INDUSTRIAL PARK SPECIAL USE DISTRICT.

In order to provide continued enhancement and protection of certain retail, office, and social service uses in the India Basin Industrial Park area, and to generally retain setback requirements previously required under the India Basin Industrial Park Redevelopment Plan, there shall be an India Basin Industrial Park Special Use District, the boundaries of which are shown on Sectional Map <u>Nos.</u> &SU<u>08</u> and <u>10</u>SU<u>10</u> of the Zoning Map <u>of the City and County of San Francisco</u>. The following provisions shall apply within this Special Use District:

- (a) Parcels in close proximity to Third Street. Parcels numbers 5203/035, 5203/043, 5203/083, 5203/084, 5211/028-054, 5235/012, 5235/015, 5242/001, 5242/002, 5242/007 and 5242/031, are subject to the provisions of the PDR-2 District except as provided below:
- (1) 1. Office Uses. Office uses, as defined in Planning Code Section 102 within the meaning of Section 219 shall not be subject to the use size limits for Θ flice uses in the PDR-2 District set forth in the PDR Zoning Control Table Section 219 and the non-residential use size limits in the PDR-2 District set forth in the PDR Zoning Control Table, Section 121.8, however, a new or expanded Θ flice use is not permitted if the total amount of Θ flice use on one of the parcels designated above would exceed 50,000 gross square feet.
- (2) 2. Retail uses. Retail <u>Sales and Service</u> uses <u>as defined in Section 102</u> within the meaning of Section 218 shall not be subject to the use size limits for rR etail uses in the PDR-Supervisor Wiener

BOARD OF SUPERVISORS

- 2 District set forth in <u>the PDR Zoning Control Table Section 218</u> and the non-residential use size limits for the PDR-2 District set forth in <u>the PDR Zoning Control Table Section 121.8</u>, however, any individual new or expanded <u>#Retail</u> use that contains a gross floor area greater than 5,999 square feet shall require Conditional Use authorization pursuant to Section 303 and must comply with the criteria of Sections 121.2(a)(1) through (3) of this Code.
 - in within the meaning of Section 102 217(d) shall not be subject to the use-size limit for the PDR-2 District set forth in the PDR Zoning Control Table Section 217(d). Child-eCare facilities as defined in Section 102 within the meaning of Section 217(e) shall be principally permitted. Health Service uses, as defined in Section 102 of this Code, Clinics primarily providing outpatient care in medical, psychiatric or other healing arts shall be principally permitted if the gross floor area of such facility is less than 7,000 square feet. Such clinics may be affiliated with a medical institution, which institution has met the applicable provisions of Section 304.5 of this Code concerning institutional master plans. Health Service uses Clinics primarily providing outpatient care in medical, psychiatric or other healing art with a gross floor area equal to or greater than 7,000 square feet, whether or not affiliated with a Hospital medical institution, which institution has met the applicable provisions of Section 304.5 of this Code concerning institution has met the applicable provisions of Section 304.5 of this Code concerning institutional master plans, shall require eConditional #Use authorization pursuant to Section 303.
 - (4) 4. **Off-Street Parking.** The minimum off-street parking requirements set forth in Section 151 of this Code shall not apply. However, for the purpose of determining the maximum amount of parking allowed as an accessory use under Section 204.5, the amount of parking required by this Code shall be the amount set forth in Section 151.
 - (b) **Front setbacks.** All parcels within this Special Use District shall provide landscaped front setbacks at depths and along frontages identified in this Subsection. The intent is to maintain and reinforce existing landscaped front setbacks, including the landscaped berms, India Basin Industrial Park signs, and tree hedges. Such setbacks shall be completely and

appropriately landscaped and shall remain unpaved and devoted to plant material, excepting reasonable space necessary for ingress and egress to properties. Except as set forth in this Subsection for corner properties, only those permitted obstructions identified in Section 132(f) shall be permitted within such front setback. Corner properties with frontage along more than one street identified below shall provide the required setback along all applicable frontages with two exceptions: (1) the required setback along each frontage may be reduced to the depth of the front setback of an existing building on an adjacent lot along the same frontage, provided that the adjacent building occupies at least half of the width of the adjacent lot, and (2) building elements may extend into portions of the required setback, resulting in an irregular setback, provided that the total area of the resulting setback along each frontage is at least equal to the total area of the setback that would otherwise be required. The required front setbacks are as follows:

- 1. (1) Third Street, east side, north of Burke Avenue, 10 feet.
- 14 2. (2) Third Street, east side, south of Burke Avenue, 15 feet.
 - 3. (3) Evans Avenue, north side, 15 feet.
 - 4. (4) Evans Avenue, south side between Third Street and Mendell Street, 15 feet.
 - 5. (5) Cargo Way, south side, 15 feet.

SEC. 249.46. VETERANS COMMON SPECIAL USE DISTRICT.

In order to facilitate the development of the Veterans Commons Project for homeless veterans, that shall be a *special use district known as the* Veterans Commons Special Use District, consisting of Assessor's Block No. 3513, Lot No. 07, at the street location address 150 Otis Street, and as designated on *Sheet Sectional Map No.* SU07 of the Zoning Map of the City and County of San Francisco. The following provisions shall apply within the Veterans Common Special Use District:

(a) Construction of Affordable Housing Project. The property in the Veterans Commons Special Use District may be converted from public institutional special to a Supervisor Wiener

1	residential housing project with attendant meeting rooms, community kitchens and ancillary
2	services, and property management offices.

- (b) **Controls.** Notwithstanding any other provisions of this Code, the following controls shall govern uses in this Special Use District:
- 5 (1) This Special Use District shall permit uses consistent with the RTO (Residential Transit Oriented) subject to the exceptions listed below:
- 7 (A) **Rear Yard.** The rear yard requirements under Section 134 shall not apply.
- 9 (B) **Usable Open Space.** The usable open space requirements under 10 Section 135(d) shall not apply.
 - (C) **Sunlight and Dwelling Unit Exposure.** The sunlight and dwelling unit exposure requirements of Section 140 shall not apply to any west facing units.
- (D) Section 155.2 Bicycle Parking. Bicycle parking requirements under
 Section 155.2 shall not apply.
 - (E) **Section 207.6 Dwelling Unit Mix.** The two-bedroom unit requirements under Section 207.6 shall not apply.
 - (2) **Density.** Notwithstanding the density requirements <u>in the Zoning Control Table</u> <u>for the district in which the lot is located</u> <u>of Section 209</u>, the Special Use District shall allow up to 76 dwelling units (or a ratio of no less than 89.41 sq. ft./dwelling) in a single building.
 - (3) **On-site Social Services.** The area dedicated to on-site social services/special service provision shall be no greater than 6,300 sq. ft. and shall be located in or below the ground story.

SEC. 249.54. EXECUTIVE PARK SPECIAL USE DISTRICT.

(a) **General.** A Special Use District entitled the Executive Park Special Use District is hereby established for Assessor's Block 4991, Lots 024, 061, 065, 074, 075, 078, 085 and 086 and Assessor's Block 5076, Lots 012 and 013, generally bounded by Harney Way on the Supervisor Wiener

3

4

11

12

15

16

17

18

19

20

21

22

23

24

- south, Highway 101 on the west, Executive Park Boulevard North on the north and Executive Park Boulevard East on the east, and is set forth in Sectional Map <u>No.</u> SU10 of the Zoning Map of the City and County of San Francisco.
 - Purpose. The purpose of the Executive Park Special Use District (SUD) is to (b) accommodate and encourage medium to high density, mixed-use, predominately residential development at the location of an existing office park. The new mixed-use development is envisioned to tie together the new development with existing and approved residential development north and east of the SUD, along with long-established neighborhoods to the west. The SUD provides controls tailored to Executive Park's unique circumstances: the existing area does not feature a fine-grained street and block pattern typical of San Francisco residential development adequate to serve the access, circulation and open space needs of the envisioned urban residential and mixed use neighborhood. Also, some portions of the area may become part of dedicated public right-of-way as a result of the anticipated future widening of Harney Way and redesign of on-ramps and off-ramps to Highway 101 at Alana Way and Harney Way. The SUD anticipates a new mixed-use, predominately residential neighborhood, with a fine-grained block and street pattern and new open space, and provides for the transfer of buildable density from portions of the area that may become part of dedicated public right-of-way to other parts of the area, among other provisions.
 - (c) **Controls.** The Planning Code provisions for the underlying use district shall control except as provided below.
 - (1) **Executive Park Design Guidelines.** In addition to the Planning Code provisions, developments in the SUD shall comply with the Executive Park Subarea Plan of the Bayview Hunters Point Area Plan of the General Plan, approved by the Board of Supervisors by Ordinance No. 143-11, on file with the Clerk of the Board of Supervisors in File No. 110624 and the Executive Park Design Guidelines as established by Planning Commission Resolution 18352, on file with the Clerk of the Board of Supervisors in File No.

2

3

4

5

6

7

8

9

10

11

12

13

14

15

16

17

18

19

20

21

22

23

24

1	110626 and incorporated into this Section by this reference. The Executive Park Design
2	Guidelines also are on file with the Planning Department in File No. 2006.0422EMUTZ.

(2) **Uses.**

- (A) Retail Sales and Service U+ses as defined in under Planning Code Section 102 218 are principally permitted at street level throughout the SUD when individual establishments are less than 10,000 square feet of gross floor area. Retail establishments equal to or greater than 10,000 square feet of gross floor area require Permit Design Review under Planning Code Section 309.2 of this Code. Tenant spaces that are expanded to be 10,000 square feet or greater after initial approval will require addition review under Planning Code Section 309.2.
- (B) Ground floor retail is required at the two southern corners of the intersection of Executive Park Boulevard North and Thomas Mellon Circle. (Portions of Block 4991, Lots 085 and 086). For each corner, retail frontage is required for a minimum of 100 feet along Executive Park Boulevard North and 50 feet along Thomas Mellon Circle.
- (C) Child-]eCare facilities <u>as defined in Section 102 of this Code</u> under Section 209.3(f) are principally permitted.
- (D) Community f acilities f and f acilities f and f are principally permitted.
 - (E) Non-accessory parking is not permitted.
- (3) Required Residential to Non-Residential Use Ratio. Non-residential uses are limited to one occupiable square foot for every six occupiable square feet of residential use.

(4) Density Transfer.

(A) In accordance with the provisions of this <u>sSubsection</u>, (i) the density allowed on Block 4991, Lots 024, 061, 065 and 078, and Block 5076, Lots 012 and 013, may be transferred to any other lot within the SUD north of Alana Way or north of the Supervisor Wiener

proposed Harney Way setback line and (ii) if the portion of Assessor's Block 4991, Lot 085 south of the Harney setback line becomes its own lot through a subdivision action, the new lot south of the setback line may transfer its density to any other lot north of Alana Way or north of the Harney setback line pursuant to the procedures described in this &Subsection. The Blocks and Lots in the SUD and the location of the proposed Harney Way setback line are shown on the map in Figure 249.54(A). In addition, a detailed description of the Harney Way setback line is on file with the Clerk of the Board of Supervisors in File No. 110625 and incorporated into this Section by this reference.

[Figure 249.54(A) is not shown but is not to be deleted.]

- (B) To transfer density, a Notice of Special Restriction ("NSR") must be recorded against lots that both provide and receive the density transfer. Prior to recording a NSR for a density transfer, the Planning Department must have verified that the density transfer proposed is authorized by this #Subsection. The NSR shall explicitly state the square footage of the providing lot, and the maximum number of residential units and the maximum gross square footage of non-residential uses that are being forgone on the providing lot and transferred to the receiving lot or lots. If density is being distributed between more than one lot, the NSR shall explicitly state how much density each lot is receiving. The NSR must also explicitly state that by transferring density, the providing lot is foregoing all rights to develop on the providing lot the number of units and amount of non-residential square footage transferred. In all cases, lots receiving density transfers will continue to be subject to all relevant controls and guidelines notwithstanding new maximum allowed density. The NSR memorializing the transfer must be approved as to form by the City Attorney.
 - (5) **Family Size Units.** Section 207.6 applies to lots within the SUD.
- (6) Harney Way Setback. No building shall be built on the southern side of the Harney setback line as shown on Figure 249.54(A) and described in the detailed description of the Harney Way setback line on file with the Clerk of the Board of Supervisors

- in File No. 110625. Residential and non-residential densities that would have otherwise been allowed south of the setback line may be applied to other portions of the lot or transferred to other lots within the SUD pursuant to Section 249.54(c)(4).
- (7) **Site Coverage.** Rear yard provisions of Planning Code Section 134 do not apply. The maximum site coverage of any building is 75 percent of the site area as measured at the grade level of the building's main pedestrian entry and at each succeeding level or story of the building. The site area used to create new publicly accessible streets, will be credited toward the area required to be unbuilt when calculating the site coverage. The location of proposed new publicly accessible streets and resulting new formulated blocks are shown in Figure 249.54(B).

[Figure 249.54(B) is not shown but is not to be deleted.]

- (8) **Open Space.** For all residential uses, 75 square feet of open space is required per dwelling unit. All residential open space must meet the provisions described in Section 135, except where modified through Design Review under Section 309.2. Open space requirements may be met with the following types of open space: "private usable open space" as defined in Section 135(a) of this Code, and "publicly accessible open space" as defined in Section 135(h) and (i) of this Code, except that in the case of new publicly accessible streets, "publicly accessible open space" does not include the curb-to-curb area that is open to vehicles and includes only the sidewalk area. At least 36 square feet of open space per dwelling unit must be provided on-site. Exceptions to this requirement may be sought through the Section 309.2 approval process. For purposes of this Section "on-site" means the area within the new formulated blocks shown in Figure 249.54(B). On-site includes setback area, but not areas used to create new publicly accessible streets.
- (9) **Obstructions.** Provisions in the Executive Park Design Guidelines shall be used in-lieu of Planning Code Section 136 in determining allowable obstructions.

(10) Off-Street Parking. The minimum off-street parking requirements s
forth in Section 151 shall not apply. However, for the purpose of determining the maximu
amount of parking allowed as an accessory use under Section 204.5, the amount of parking
required by this Code shall be the amount specified in Section 151 for the use or activity.

- of the floor of the main pedestrian entrance to the building, with exceptions for (A) parking ingress and egress, and (B) parking spaces dedicated to car sharing, vanpools, and handicap accessible parking spaces. Notwithstanding the above, for sloping lots, building floor dedicated to parking may be partially above grade, if fully wrapped with active uses as defined by Planning Code Section 145.1.
- (12) **Off-street Loading.** Off-street loading pursuant to Section 152 through 152.2 is not required. There is no limit to the number of allowed loading spaces as long as loading facilities meet the Executive Park Design Guidelines.
- (13) **Car Sharing.** The car sharing provisions of Planning Code Section 166 shall apply to lots within the SUD.
- (14) **Signs.** Sign controls for NC-2 Districts shall apply to the SUD in-lieu of sign controls for the underlying use district.
 - (15) Streetscape and Other Infrastructure Improvements.
- (A) General Requirements For New Publicly Accessible Streets and Improvements to Existing Streets. For each building or phase of development, all bordering streets, including proposed new publicly accessible streets as shown on Figure 249.54(B), shall be fully improved for the entire width of the right-of-way consistent with the Executive Park Subarea Plan and the Executive Park Design Guidelines. If a proposed building or phase does not directly connect with Thomas Mellon Drive, Executive Park Boulevard West, Executive Park Boulevard North or Executive Park Boulevard East, construction of the building or phase must also include right-of-way improvements leading to

at least one of these streets. Said improvements must be completed and operational prior to the issuance of the first certificate of occupancy, whether temporary or final ("the time of occupancy"), as required by the conditions of approval for each building or phase of development.

Space. To provide adequate public open space, the Executive Park Subarea Plan and Executive Park Design Guidelines identify three new public open space areas in the SUD as shown in Figure 249.54(B). For any building or phase of development that is immediately adjacent to any of the three identified open spaces in the SUD as shown in Figure 249.54(B), the construction of the open space shall be completed to the satisfaction of the City prior to the issuance of any temporary or final certificate of occupancy. This requirement applies to the first such building or phase of development adjacent to the open space.

(C) Planning Commission approval of a building or phase under Section 309.2 shall incorporate conditions for each building or phase that clearly identifies which portions of the publicly accessible streets and open space in Figure 249.54(B) will be constructed pursuant to Subsections (A) and (B) above.

The Planning Commission may make exceptions to these General Requirements in formulating the related conditions of approval in extraordinary circumstances, such as but not limited to: (1) a subject right-of-way or open space is wholly or partially on a property under different ownership; or (2) strict adherence to the delivery schedule pursuant to the General Requirements would require a portion of a newly constructed right-of-way or open space to be demolished and reconstructed within two years given construction phasing.

In making such exceptions, the Planning Commission shall include conditions that will assure either of the following: (1) that the delivery of open space or right-of-way improvements otherwise generally required at the time of occupancy be delivered no more than two years after said occupancy as guaranteed by a letter of credit acceptable to the City

- Attorney's Office or other instrument providing a similar level of guarantee acceptable to the
 City Attorney's Office; or (2) delivery of other public improvements as described in the
 Executive Park Subarea Plan of equal or greater value at the time of occupancy of the related
 build or phase of development.
 - (D) Street improvements must comply with any applicable provisions of the San Francisco Charter or Municipal Code and adopted implementing regulations, including, without limitation, those contained in the City's Subdivision Code and Public Works Code regarding street lighting, sidewalk paving, storm-water management, landscaping and design of public structures.
 - (E) Conditions of approval of a building or phase within the SUD shall require the abutting property owner or owners to hold harmless the City and County of San Francisco, its officers, agents, and employees, from any damage or injury caused by reason of the design, construction or maintenance of the improvements, and shall require the owner(s) and their successors and assigns of the respective property to be solely liable for any damage or loss occasioned by any act.
 - (F) Project Sponsors shall apply for all required permits for changes to the legislated sidewalk widths and street improvements and pay all required fees.

SEC. 249.61. 17TH AND RHODE ISLAND STREET GROCERY STORE SPECIAL USE SUBDISTRICT.

In order to facilitate the development of a neighborhood grocery store at 17th and Rhode Island Street in the Potrero Hill neighborhood, in an area that does not have a proliferation of off-sale Type 20 or Type 21 liquor establishments and previously was zoned M-1 (which permitted liquor stores as a principal permitted use), there shall be a 17th and Rhode Island Street Grocery Store Special Use Subdistrict, applicable to the NC-3 zoned block bounded by 17th Street, Rhode Island Street, Mariposa Street and Kansas Street

- 1 (Assessor's Block 3978, Lot 1). The following provisions shall apply within the Special Use 2 Subdistrict:
 - (a) One off-sale Type 20 and Type 21 liquor store, as defined by Section <u>102</u>-790.55 of this Code, is permitted as a conditional use on the first or second story, provided that it is operated as an integral element of a grocery store of not less than 30,000 gross square feet.
 - (b) Nighttime Entertainment, as defined by <u>Section</u> 102.<u>17</u> of this Code, shall not be permitted.

SEC. 249.65. BAYSHORE BOULEVARD HOME IMPROVEMENT SPECIAL USE DISTRICT.

(a) **General.** A Special Use District entitled the Bayshore Boulevard Home Improvement Special Use District, the boundaries of which are designated on Sectional Maps SU08 and SU10 of the Zoning Map of the City and County of San Francisco, is hereby established for the purposes set forth below. The Bayshore Boulevard Home Improvement Special Use District consists of properties on lots fronting Bayshore Boulevard from Jerrold Avenue south to the 1-280 Freeway, the west side of Loomis Street from Jerrold Avenue south to the 1-280 Freeway, Oakdale Avenue from Loomis Street to Bayshore Boulevard, Marengo Street from Bayshore Boulevard to Waterloo Street and the west side of Boutwell Street from Industrial Street south to the 1-280 Freeway, and also include some lots on Cortland Avenue; the blocks and lots included in the Bayshore Boulevard Home Improvement Special Use District are designated in amendments to Sectional Maps SU08 and SU010 of the Zoning Map of the City and County of San Francisco.

(c) **Controls.** The following controls shall apply in the Bayshore Boulevard Home Improvement Special Use District:

1	(1)	Α <u>*</u> <u>R</u> 6	etail <u>S</u> $ ilde{s}$ ales and $ ilde{p}\underline{P}$ ersona $ ilde{s}\underline{S}$ ervice use as defined in Section <u> 102</u> 2 18			
2	of this Code shall be permitted regardless of the use size limitations in the PDR Zoning Control					
3	Table Sections 218, however the use size controls set forth in Section 121.6 and 121.8 shall					
4	continue to apply.					
5	(2)	Estal	blishment of any of the following uses shall require Conditional Use			
6	Authorization unde	under Section 303 of this Code:				
7		(A)	a $f\underline{F}$ ormula $f\underline{R}$ etail use as defined in Section 102 703.3(b) of this			
8	Code that is 10,000 square feet or larger;					
9		(B)	a_ <u>#L</u> iquor <u>*S</u> tore as defined in Section <u>102</u> -790.55 of this Code;			
10		(C)	a $d\underline{D}$ rive \underline{U}_{H} p $f\underline{F}$ acility as defined in Section $\underline{102}$ $\underline{790.30}$ of this Code;			
11		(D)	an $a\underline{A}$ dult Business $entertainment$ establishment as defined in			
12	Section <u>102</u> 221(k) of this Code;					
13		(E)	an $a\underline{A}$ utomotive use as defined in Section $\underline{102}$ - $\underline{223}$ of this Code; and			
14		(F)	a $f\underline{F}$ ringe $f\underline{F}$ inancial $f\underline{S}$ ervice as defined in Section $\underline{102}$ $\underline{249.35}$ of this			
15	Code.					
16	(3)	No c	off-street parking spaces shall be required. The maximum permitted			
17	number of accessory off-street parking spaces shall be that which would apply to accessory					
18	off-street parking for a PDR-2 District absent this Special Use District.					
19	(4)	The f	following projects shall be consistent with the policies and guidelines			
20	of the "Bayshore Boulevard Home Improvement District Design Guidelines" as adopted by the					
21	Planning Commission and amended from time to time:					
22		(A)	New construction; or			
23		(B)	An increase in gross floor area of more than 25 percent.			
24	(5)	The	provisions set forth in Section 230 of this Code, which relate to			
25	demolition of industrial buildings in PDR districts, shall not apply.					

2	арріу.
3	(7) Formula retail uses as defined in Section 703.3(b) of this Code that are
4	10,000 square feet or larger shall be subject to the Redevelopment Agency's Bayview
5	Hunters Point "Employment and Contracting Policy."
6	* * * *
7	SEC. 249.67. ART & DESIGN EDUCATIONAL SPECIAL USE DISTRICT.
8	(a) Purpose. The Art & Design Educational Special Use District is intended to
9	facilitate the continued operation of the California College of the Arts campus at 1111 Eighth
10	Street, which is characterized by instruction in industrial arts and/or fine arts, while providing
11	an appropriate regulatory scheme for a potential phased expansion of the campus in the
12	future.
13	(b) Geography. The boundaries of the Art & Design Educational Special Use District
14	are shown on Sectional Map No. SU08 of the Zoning Map. The area includes Parcel numbers
15	3808/004, 3820/002, 3913/002, and 3913/003.
16	(c) Controls. All provisions of the Planning Code currently applicable shall continue
17	to apply, including but not limited to the provisions of the PDR-1-D zoning district, except as
18	otherwise provided in this Section.
19	(1) Postsecondary Educational Institutional Uses. Postsecondary
20	educational institutional uses are exempted from use size limitations and shall be permitted as

of right. Postsecondary educational institutional uses for the purposes of academic,

professional, business or fine-arts education shall have an institutional master plan

Student Housing. Student #Housing, as defined by Section 102.36 of this

considered by the Planning Commission pursuant to Section 304.5 of this Code.

Code, is permitted subject to the following requirements:

The requirements for street trees set forth in Section 428 of this Code shall

(2)

1

21

22

23

24

25

(6)

1	$\underline{(A)} \ (i)$	For any housing proje	ect within this S	Special Use	District, the
2	standards for development pr	oject review, entitlemer	nt process, and	impact fees	of the UMU
3	District shall apply.				

- (B) (ii) The total number of beds on all parcels within the Special Use District shall not exceed 750. The number of beds per parcel is not limited, but will be determined by the regulations on the built envelope of buildings, including height, bulk, setbacks, and lot coverage.
- (3) **Temporary Structures.** The Zoning Administrator may authorize a temporary structure without a public hearing provided that the structure is occupied by a use that is permitted by right or is a use authorized by this Section 249.67.
- SEC. 253. REVIEW OF PROPOSED BUILDINGS AND STRUCTURES EXCEEDING A HEIGHT OF 40 FEET IN RH DISTRICTS, OR MORE THAN 50 FEET IN RM AND RC DISTRICTS.
- (a) Notwithstanding any other provision of this Code to the contrary, in any RH, RM, or RC District, established by the use district provisions of Article 2 of this Code, wherever a height limit of more than 40 feet in a RH District, or more than 50 feet in a RM or RC District, is prescribed by the height and bulk district in which the property is located, any building or structure exceeding 40 feet in height in a RH District, or 50 feet in height in a RM or RC District, shall be permitted only upon approval by the Planning Commission according to the procedures for conditional use approval in Section 303 of this Code; provided, however, that a building over 40 feet in height in a RM or RC District with more than 50 feet of street frontage on the front *facade façade* is subject to the conditional use requirement.

(b) <u>Commission review of proposals.</u>

(1) In reviewing any such proposal for a building or structure exceeding 40 feet in height in a RH District, 50 feet in height in a RM or RC District, or 40 feet in a RM or RC District where the street frontage of the building is more than 50 feet the Planning Supervisor Wiener

- Commission shall consider the expressed purposes of this Code, of the RH, RM, or RC Districts, and of the height and bulk districts, set forth in Sections 101, 206 through 206.3 209.1, 209.2 209.3, and 251 hereof, as well as the criteria stated in Section 303(c) of this Code and the objectives, policies and principles of the *Master General* Plan, and may permit a height of such building or structure up to but not exceeding the height limit prescribed by the height and bulk district in which the property is located.
 - (2) (1) On narrow streets and alleys. In reviewing a proposal for a building exceeding 50 feet in RM and RC districts, the Planning Commission may require that the permitted bulk and required setbacks of a building be arranged to maintain appropriate scale on and maximize sunlight to narrow streets (rights-of-way 40 feet in width or narrower) and alleys.

SEC. 260. HEIGHT LIMITS: MEASUREMENT.

- (a) **Method of Measurement.** The limits upon the height of buildings and structures shall be as specified on the Zoning Map. In the measurement of height for purposes of such limits, the following rules shall be applicable:
- (1) The point above which such measurements shall be taken shall be as specified *in the definition of "height" in this Code as follows*.
- (A) In the case of either (B) or (C) below, such point shall be taken at the centerline of the building or, where the building steps laterally in relation to a street that is the basis for height measurement, separate points shall be taken at the centerline of each building step.
- (B) Where the lot is level with or slopes downward from a street at the centerline of the building or building step, such point shall be taken at curb level on such a street. This point shall be used for height measurement only for a lot depth not extending beyond a line 100 feet from and parallel to such street, or beyond a line equidistant between such street and the street on the opposite side of the block, whichever depth is greater. Measurement of height for any portion of the lot extending beyond such line shall be considered in relation to the opposite (lower) end of the lot, and Supervisor Wiener

1	hat portion shall be considered an upward sloping lot in accordance with Subsection (C) be	elow,
2	whether or not the lot also has frontage on a lower street.	
_	vneiner of noi ine ioi aiso nas frontage on a tower street.	

(C) Where the lot slopes upward from a street at the centerline of the building or building step, such point shall be taken at curb level for purposes of measuring the height of the closest part of the building within 10 feet of the property line of such street; at every other cross-section of the building, at right angles to the centerline of the building or building step, such point shall be taken as the average of the ground elevations at either side of the building or building step at that cross-section. The ground elevations used shall be either existing elevations or the elevations resulting from new grading operations encompassing an entire block. Elevations beneath the building shall be taken by projecting a straight line between ground elevations at the exterior walls at either side of the entire building in the same plane.

(D) Where the lot has frontage on two or more streets, the owner may choose the street or streets from which the measurement of height is to be taken, within the scope of the rules stated above.

Where the height limits for buildings and structures are established by this Code, the upper points to be taken for measurement of height shall be as prescribed in the provisions relating to such height limits.

(2) The upper point to which such measurement shall be taken shall be the highest point on the finished roof in the case of a flat roof, and the average height of the rise in the case of a pitched or stepped roof, or similarly sculptured roof form, or any higher point of a feature not exempted under Subsection (b) below. For any building taller than 550 feet in height in the S-2 Bulk District, the height of the building shall be measured at the upper point of all features of the building and exempted features in such cases shall be limited to only those permitted in £Subsection (b)(1)(M) and which are permitted by the Planning Commission according to the procedures of Section 309.

(3) In cases where the height limit is 65 feet or less and a street from which height measurements are made slopes laterally along the lot, or the ground slopes laterally on a lot that also slopes upward from the street, there shall be a maximum width for the portion of the building or structure that may be measured from a single point at curb or ground level, according to the definition of "height," as specified in the following table. These requirements shall not apply to any property to which the bulk limitations in Section 270 of this Code are applicable.

TABLE 260 HEIGHT MEASUREMENT ON LATERAL SLOPES WHERE HEIGHT LIMIT IS 65 FEET OR LESS

Average Slope of Curb or Ground From Which Height is Measured	Maximum Width for Portion of Building that May Be Measured from a Single Point
5 percent or less	No requirement
More than 5 percent but no more than 15 percent	65 feet
More than 15 percent but no more than 20 percent	55 feet
More than 20 percent but no more than 25 percent	45 feet
More than 25 percent	35 feet

[NOTE: Diagram not shown but not to be deleted.]

(b) **Exemptions.** In addition to other height exceptions permitted by this Code, the features listed in this Subsection shall be exempt from the height limits established by this Code, in an amount up to but not exceeding that which is specified.

* * * *

1	(2) The following features shall be exempt, without regard to their horizontal
2	area, provided the limitations indicated for each are observed:
3	(A) Railings, parapets and catwalks, with a maximum height of four feet.
4	(B) Open railings, catwalks and fire escapes required by law, wherever
5	situated.
6	(C) Unroofed recreation facilities with open fencing, including tennis and
7	basketball courts at roof level, swimming pools with a maximum height of four feet and play
8	equipment with a maximum height of 10 feet.
9	(D) Unenclosed seating areas limited to tables, chairs and benches, and
10	related windscreens, lattices and sunshades with a maximum height of 10 feet.
11	(E) Landscaping, with a maximum height of four feet for all features
12	other than plant materials.
13	(F) Short-term parking of passenger automobiles, without additional
14	structures or equipment other than trellises or similar overhead screening for such
15	automobiles with a maximum height of eight feet.
16	(G) Amusement parks, carnivals and circuses, where otherwise
17	permitted as temporary uses.
18	(H) Flagpoles and flags, clothes poles and clotheslines, and
19	weathervanes.
20	(I) Radio and television antennae where permitted as accessory uses
21	and towers and antennae for transmission, reception, or relay of radio, television or other
22	electronic signals, where permitted as principal or conditional uses, subject to the limitations in
23	the definition for Wireless Facilities in Section 102 of this Code and the Zoning Control Table for the
24	district in which the Lot is located of Subsections 227(h) and (i) of this Code and limitations imposed
25	by the <i>City</i> Planning Commission.

1 Warning and navigation signals and beacons, light standards and similar 2 devices, not including any sign regulated by this Code. 3 (K) Public monuments owned by government agencies. (L) Cranes, scaffolding and batch plants erected temporarily at active 4 5 construction sites. 6 Structures and equipment necessary for the operation of industrial plants, 7 transportation facilities, public utilities and government installations, where otherwise 8 permitted by this Code and where such structures and equipment do not contain separate 9 floors, not including towers and antennae for transmission, reception, or relay of radio, television, or other electronic signals where permitted as principal or conditional uses by this 10 Code. 11 12 (N) Buildings, structures and equipment of the San Francisco Port 13 Commission, where not subject to this Code due to provisions of the San Francisco Charter or State law. 14 Additional building height, up to a height of five feet above the otherwise 15 applicable height limit, where the uppermost floor of the building is to be occupied solely by 16 17 live/work units located within a South of Market District. 18 (P) Enclosed recreational facilities up to a height of 10 feet above the otherwise applicable height limit when located within a 65-U Height and Bulk District and either an MUO 19 20 or SSO District, and only then when authorized by the Planning Commission as a conditional 21 use pursuant to Sections 303 and 316 of this Code, provided that the project is designed in 22 such a way as to reduce the apparent mass of the structure above a base 50 foot building 23 height.

(Q) Historic signs within an historic sign district permitted pursuant to Sections

302, 303 and 608.14 of this Code.

24

25

(J)

(R) In the Eastern Neighborhoods Mixed Use Districts, enclosed utility sheds of
not more than 100 square feet, exclusively for the storage of landscaping and gardening
equipment for adjacent rooftop landscaping, with a maximum height of 8 feet above the
otherwise applicable height limit.

SEC. 263.28. SPECIAL EXCEPTIONS: SALI DISTRICTS IN THE 40-55-X HEIGHT AND BULK DISTRICT.

- (a) **Purpose.** Arts activities are encouraged in the Western SoMa Planning Area Special Use District, and especially in the SALI District. Therefore, additional development potential is provided in the SALI District when additional space is provided for the exclusive use of arts activities.
- (b) **Applicability.** This Section shall apply to all properties zoned SALI and a Height and Bulk district of 40-55-X.

(c) Controls.

- (1) Additional Height Permitted. In SALI Districts in the 40-55-X Height and Bulk District, buildings are limited to a maximum height of 40 feet unless all of the following criteria are met, in which case they may extend to a maximum height of 55 feet:
- (A) At least one <u>*S</u>tory of the <u>*B</u>uilding, as defined in Section 102.<u>23</u>, located on the <u>First ground</u> <u>*S</u>tory or above, as defined in Section 102.<u>24 under the definition for Story</u>, is designated for the exclusive use of Arts Activities, as defined in Section 102.<u>2</u>. If the <u>First Story ground floor</u> is designed for the use of Arts Activities, it shall also be permitted to contain lobbies, egress, building services, and other features necessary for the operation of the building and permitted uses elsewhere in the building.
- (B) Any such story dedicated to arts activities pursuant to £Subsections (2) and (3) below, regardless of its location within the building, shall have a minimum floor-to-floor height of 15 feet.

1	
2	that
3	260(
4	build
5	first.

(2) **Timing of Designation.** In the case of the new construction of a building that extends beyond 40 feet in height, exclusive of permitted obstructions under Section 260(b), any designated arts activity story shall be established prior to the issuance of a first building permit or along with any associated Planning Commission action, whichever occurs first. In the case of buildings that were constructed prior to the effective date of this Section that would be expanded such that they would extend beyond 40 feet in height, exclusive of permitted obstructions under Section 260(b), any such story shall be designated prior to the issuance of any building permit or along with any associated Planning Commission action,

(3) Recordation of Designation. Notice of the designation of the arts activities story shall be recorded as a restriction on the deed of the property along with plans clearly depicting the designated story in relation to the balance of the building. A designated arts activity story may be re-designated to a different story within the same building only if the newly designated story meets the minimum criteria listed above. Such re-designation shall follow all required procedures listed in this Section for the initial designation of an arts activities story. In no case may the designated arts activity story be converted to a use other than arts activity without complete removal of all portions of the building that extend above 40 feet in height, exclusive of permitted obstructions under Section 260(b).

Section 4. Article 3 of the Planning Code is hereby amended by amending Sections 303, 304.5, 307, 309.2, 320, and 342.1, to read as follows:

22 SEC. 303. CONDITIONAL USES.

* * * *

(c) **Determination.** After its hearing on the application, or upon the recommendation of the Director of Planning if the application is filed pursuant to Sections 316 through 316.8 of

whichever occurs first.

1	this Code and no hearing is required, the Planning Commission shall approve the application
2	and authorize a conditional use if the facts presented are such to establish <i>that</i> :
3	(1) $That tT$ he proposed use or feature, at the size and intensity contemplated and
4	at the proposed location, will provide a development that is necessary or desirable for, and
5	compatible with, the neighborhood or the community.÷
6	$\underline{(A)}$ If In Neighborhood Commercial Districts, if the proposed use is to be
7	located at a location in which the square footage exceeds the Non-Residential Use Size limitations
8	for the district in which the use is located found in Planning Code Section 121.2(a) or 121.2(b), the
9	following shall be considered:
10	$\underline{(A)}$ (i) The intensity of activity in the district is not such that
11	allowing the larger use will be likely to foreclose the location of other needed neighborhood-
12	servicing uses in the area; and
13	$\underline{(B)}$ (ii) The proposed use will serve the neighborhood, in whole or
14	in significant part, and the nature of the use requires a larger size in order to function; and
15	$\underline{(C)}$ (iii) The building in which the use is to be located is designed
16	in discrete elements which respect the scale of development in the district; and
17	(2) That sSuch use or feature as proposed will not be detrimental to the health,
18	safety, convenience or general welfare of persons residing or working in the vicinity, or
19	injurious to property, improvements or potential development in the vicinity, with respect to
20	aspects including but not limited to the following:
21	(A) The nature of the proposed site, including its size and shape, and the
22	proposed size, shape and arrangement of structures;
23	(B) The accessibility and traffic patterns for persons and vehicles, the

type and volume of such traffic, and the adequacy of proposed off-street parking and loading

and of proposed alternatives to off-street parking, including provisions of car-share parking

24

25

spaces, as defined in Section 166 of this Code.

1	(C) The safeguards afforded to prevent noxious or offensive emissions
2	such as noise, glare, dust and odor;
3	(D) Treatment given, as appropriate, to such aspects as landscaping,
4	screening, open spaces, parking and loading areas, service areas, lighting and signs; and
5	(3) $That$ $sSuch$ use or feature as proposed will comply with the applicable
6	provisions of this Code and will not adversely affect the General Plan; and
7	(4) With respect to applications filed pursuant to Article 7 of this Code, that sSuch use
8	or feature as proposed will provide development that is in conformity with the stated purpose
9	of the applicable Neighborhood Commercial Use District; and
10	(5) The use or feature satisfies any criteria specific to the use or feature in Subsections
11	(g), et seq. of this Section. (A) With respect to applications filed pursuant to Article 7, Section 703.2(a),
12	for a movie theater use as defined in Planning Code Section 790.64, an Adult Entertainment use as
13	defined in Planning Code Section 790.36, or Other Entertainment uses as defined in Planning Code
14	Section 790.38, that such use or feature will:
15	(i) Not be located within 1,000 feet of another such use, if the proposed
16	use or feature is an Adult Entertainment Use, as defined by Section 790.36 of this Code; and/or
17	(ii) Not be open between two a.m. and six a.m.; and
18	(iii) Not use electronic amplification between midnight and six a.m.;
19	and
20	(iv) Be adequately soundproofed or insulated for noise and operated so
21	that incidental noise shall not be audible beyond the premises or in other sections of the building and
22	fixed-source equipment noise shall not exceed the decibel levels specified in the San Francisco Noise
23	Control Ordinance.
24	(B) Notwithstanding the above, the Planning Commission may authorize a
25	conditional use which does not satisfy the criteria set forth in (5)(A)(ii) and/or (5)(A)(iii) above, if facts

1	presented are such to establish that the use will be operated in such a way as to minimize disruption to
2	residences in and around the district with respect to noise and crowd control.
3	(C) The action of the Planning Commission approving a conditional use does
4	not take effect until the appeal period is over or while the approval is under appeal.
5	(6) With respect to applications for live/work units in RH, RM and RTO Districts filed
6	pursuant to Section 209.9(f) or 209.9(h) of this Code, that:
7	(A) Each live/work unit is within a building envelope in existence on the
8	effective date of Ordinance No. 412-88 (effective October 10, 1988) and also within a portion of the
9	building which lawfully contains at the time of application a nonconforming, nonresidential use;
10	(B) There shall be no more than one live/work unit for each 1,000 gross
11	square feet of floor area devoted to live/work units within the subject structure; and
12	(C) The project sponsor will provide any off-street parking, in addition to that
13	otherwise required by this Code, needed to satisfy the reasonably anticipated auto usage by residents of
14	and visitors to the project.
15	Such action of the Planning Commission, in either approving or disapproving the application, shall be
16	final except upon the filing of a valid appeal to the Board of Supervisors as provided in Section 308.1.
17	* * * *
18	(f) Conditional Use Abatement. The Planning Commission may consider the
19	possible revocation of a conditional use or the possible modification of or placement or
20	additional conditions on a conditional use when the Planning Commission determines, based
21	upon substantial evidence, that the applicant for the conditional use had submitted false of
22	misleading information in the application process that could have reasonably had a substantia

effect upon the decision of the Commission or the conditional use is not in compliance with a

condition of approval, is in violation of law if the violation is within the subject matter

jurisdiction of the Planning Commission, or operates in such a manner as to create

hazardous, noxious or offensive conditions enumerated in Section 202(c) if the violation is

23

24

- within the subject matter jurisdiction of the Planning Commission and these circumstances have not been abated through administrative action of the Director, the Zoning Administrator or other City authority. Such consideration shall be the subject of a public hearing before the Planning Commission but no fee shall be required of the applicant or the subject conditional use operator.
- (1) <u>Public Hearing.</u> The Director of Planning or the Planning Commission may seek a public hearing on conditional use abatement when the Director or Commission has substantial evidence submitted within one year of the effective date of the Conditional Use authorization that the applicant for the conditional use had submitted false or misleading information in the application process that could have reasonably had a substantial effect upon the decision of the Commission or substantial evidence of a violation of conditions of approval, a violation of law, or operation which creates hazardous, noxious or offensive conditions enumerated in Section 202(c).
- (2) <u>Notification.</u> The notice for the public hearing on a conditional use abatement shall be subject to the notification procedure *as* described in Sections 306.3 and 306.8 except that notice to the property owner and the operator of the subject establishment or use shall be mailed by regular and certified mail.
- (3) <u>Consideration.</u> In considering a conditional use revocation, the Commission shall consider whether and how the false or misleading information submitted by the applicant could have reasonably had a substantial effect upon the decision of the Commission, or the Board of Supervisors on appeal, to authorize the conditional use, substantial evidence of how any required condition has been violated or not implemented or how the conditional use is in violation of the law if the violation is within the subject matter jurisdiction of the Planning Commission or operates in such a manner as to create hazardous, noxious or offensive conditions enumerated in Section 202(c) if the violation is within the subject matter jurisdiction of the Planning Commission. As an alternative to revocation, the Commission may consider

- how the use can be required to meet the law or the conditions of approval, how the hazardous, noxious or offensive conditions can be abated, or how the criteria of Section 303(c) can be met by modifying existing conditions or by adding new conditions which could remedy a violation.
 - (4) **Appeals.** A decision by the Planning Commission to revoke a conditional use, to modify conditions or to place additional conditions on a conditional use or a decision by the Planning Commission refusing to revoke or amend a conditional use, may be appealed to the Board of Supervisors within 30 days after the date of action by the Planning Commission pursuant to the provisions of Section 308.1(b). The Board of Supervisors may disapprove the action of the Planning Commission in an abatement matter by the same vote necessary to overturn the Commission's approval or denial of a conditional use. The Planning Commission's action on a conditional use abatement issue shall take effect when the appeal period is over or, upon appeal, when there is final action on the appeal.
 - (5) **Reconsideration.** The decision by the Planning Commission with regards to a conditional use abatement issue or by the Board of Supervisors on appeal shall be final and not subject to reconsideration within a period of one year from the effective date of final action upon the earlier abatement proceeding, unless the Director of Planning determines that:
 - (A) There is substantial new evidence of a new conditional use abatement issue that is significantly different than the issue previously considered by the Planning Commission; or
 - (B) There is substantial new evidence about the same conditional use abatement issue considered in the earlier abatement proceeding, this new evidence was not or could not be reasonably available at the time of the earlier abatement proceeding, and that new evidence indicates that the Commission's decision in the earlier proceeding has not been implemented within a reasonable time or raises significant new issues not previously

1	considered by the Planning Commission. The decision of the Director of Planning regarding
2	the sufficiency and adequacy of evidence to allow the reconsideration of a conditional use
3	abatement issue within a period of one year from the effective date of final action on the
4	earlier abatement proceeding shall be final.
5	(g) Hotels and Motels. (1) With respect to applications for development of tourist
6	hotels and motels, the Planning Commission shall consider, in addition to the criteria set forth
7	in Subsections (c) and (d) above:
8	(1) (A) The impact of the employees of the hotel or motel on the demand in
9	the City for housing, public transit, child-care, and other social services. To the extent
10	relevant, the Commission shall also consider the seasonal and part-time nature of
11	employment in the hotel or motel;
12	(2) (B) The measures that will be taken by the project sponsor to employ
13	residents of San Francisco in order to minimize increased demand for regional transportation;
14	(3) (C) The market demand for a hotel or motel of the type proposed; and
15	(4) (D) In the Transit Center C-3-O(SD) Commercial Special Use District, the
16	opportunity for commercial growth in the Special Use District and whether the proposed hotel,
17	considered with other hotels and non-commercial uses approved or proposed for major
18	development sites in the Special Use District since its adoption would substantially reduce the
19	capacity to accommodate dense, transit-oriented job growth in the District.
20	(2) Notwithstanding the provisions of Subsection (g)(1) above, the Planning
21	Commission shall not consider the impact of the employees of a proposed hotel or motel project on the
22	demand in the City for housing where:
23	(A) The proposed project would be located on property under the jurisdiction
24	of the San Francisco Port Commission; and
25	(B) The sponsor of the proposed project has been granted exclusive rights to

propose the project by the San Francisco Port Commission prior to June 1, 1991.

(3) Notwithstanding the provisions of Subsection (g)(1) above, with respect to the conversion of residential units to tourist hotel or motel use pursuant to an application filed on or before June 1, 1990 under the provisions of Chapter 41 of the San Francisco Administrative Code, the Planning Commission shall not consider the criteria contained in Subsection (g)(1) above; provided, however, that the Planning Commission shall consider the criteria contained in Subsection (g)(1)(B) at a separate public hearing if the applicant applies for a permit for new construction or alteration where the cost of such construction or alteration exceeds \$100,000. Furthermore, no change in classification from principal permitted use to conditional use in Section 216(b)(i) of this Code shall apply to hotels or motels that have filed applications on or before June 1, 1990 to convert residential units to tourist units pursuant to Chapter 41 of the San Francisco Administrative Code.

(h) Internet Services Exchange.

- (1) With respect to application for development of Internet Services Exchange as defined in Section $\underline{102}$, $\underline{209.6(c)}$, the Planning Commission shall, in addition to the criteria set forth in Subsection (c) above, find that:
- (A) The intensity of the use at this location and in the surrounding neighborhood is not such that allowing the use will likely foreclose the location of other needed neighborhood-serving uses in the area;
- (B) The building in which the use is located is designed in discrete elements, which respect the scale of development in adjacent blocks, particularly any existing residential uses;
- (C) Rooftop equipment on the building in which the use is located is screened appropriately.
- (D) The back-up power system for the proposed use will comply with all applicable <u>fF</u>ederal, <u>sS</u>tate, regional, and local air pollution controls.
- (E) Fixed-source equipment noise does not exceed the decibel levels specified in the San Francisco Noise Control Ordinance.

- (F) The building is designed to minimize energy consumption, such as through the use of energy-efficient technology, including without limitation, heating, ventilating and air conditioning systems, lighting controls, natural ventilation and recapturing waste heat, and as such commercially available technology evolves;
- (G) The project sponsor has examined the feasibility of supplying and, to the extent feasible, will supply all or a portion of the building's power needs through on-site power generation, such as through the use of fuel cells or co-generation;
- (H) The project sponsor shall have submitted design capacity and projected power use of the building as part of the conditional use application; and
- Services Exchange, the project sponsor shall submit to the Planning Department on an annual basis power use statements for the previous twelve-month period as provided by all suppliers of utilities and shall submit a written annual report to the Department of Environment and the Planning Department which shall state: (a) the annual energy consumption and fuel consumption of all tenants and occupants of the Internet Services Exchange; (b) the number of all diesel generators located at the site and the hours of usage, including usage for testing purposes; (c) evidence that diesel generators at the site are in compliance with all applicable local, regional, *State, and *Federal permits, regulations and laws; and (d) such other information as the Planning Commission may require.
- (3) The Planning Department shall have the following responsibilities regarding Internet Services Exchanges:
- (A) Upon the effective date of the requirement of a $e\underline{C}$ onditional $\underline{u}\underline{U}$ se \underline{permit} $\underline{authorization}$ for an Internet Services Exchange, the Planning Department shall notify property owners of all existing Internet Services Exchanges that the use has been reclassified as a conditional use;

(B) Upon the effective date of the requirement of a eConditional #Use permit authorization for an Internet Services Exchange, the Planning Department shall submit to the Board of Supervisors and to the Director of the Department of Building Inspection a written report covering all existing Internet Services Exchanges and those Internet Services Exchanges seeking to obtain a eConditional #Use permit authorization, which report shall state the address, assessor's block and lot, zoning classification, square footage of the Internet Services Exchange constructed or to be constructed, a list of permits previously issued by the Planning and/or Building Inspection Departments concerning the Internet Services Exchange, the date of issuance of such permits, and the status of any outstanding requests for permits from the Planning and/or Building Inspection Departments concerning Internet Services Exchange; and

(C) Within three years from the effective date of the requirement of a eConditional #Use permit authorization for an Internet Services Exchange, the Planning Department, in consultation with the Department of Environment, shall submit to the Board of Supervisors a written report, which report shall contain the Planning Commission's evaluation of the effectiveness of the conditions imposed on Internet Services Exchanges, and whether it recommends additional or modified conditions to reduce energy and fuel consumption, limit air pollutant emissions, and enhance the compatibility of industrial uses, such as Internet Services Exchanges, located near or in residential or commercial districts.

20 * * * *

(j) Change in Use or Demolition of Movie Theater Uses.

(1) With respect to a change in use or demolition of a <u>mM</u>ovie <u>tTheater</u> use as <u>set forth</u> <u>defined</u> in Sections <u>102 221.1</u>, 703.2(b)(1)(B)(ii), 803.2(b)(1)(B)(iii) or 803.3(b)(1)(B)(ii), in addition to the criteria set forth in Subsections (c) and (d) above, the Commission shall make the following findings:

1	(A) Preservation of a $m\underline{M}$ ovie $t\underline{T}$ heater use is no longer economically
2	viable and cannot effect a reasonable economic return to the property owner .;
3	(i) For purposes of defining "reasonable economic return," the
4	Planning Commission shall be guided by the criteria for Fair Return on Investment "fair return or
5	investment" as set forth in Section 102 228.4(a).; and
6	(B) The change in use or demolition of the $m\underline{M}$ ovie $\underline{t}\underline{T}$ heater use will no
7	undermine the economic diversity and vitality of the surrounding Neighborhood Commercia
8	District; and
9	(C) The resulting project will preserve the architectural integrity o
10	important historic features of the movie theater use affected.
11	* * * *
12	(I) Change in Use or Demolition of General Grocery Store Uses.
13	(1) With respect to a change in use or demolition of gG eneral gG rocery gG to gG
14	use as set forth defined in Sections 102 218.2, 703.2(b)(1)(B)(iii), 803.2(b)(1)(B)(iv) or 803.3
15	(b)(1)(B)(iii) of this Code which use exceeds 5,000 gross square feet, in addition to the criteria
16	set forth in Subsections (c) and (d) above, the Commission shall make the following findings:
17	(A) Preservation of a gG eneral gG rocery gS tore use is no longe
18	economically viable and cannot effect a reasonable economic return to the property owner
19	The Commission may disregard the above finding if it finds that the change in use of
20	replacement structure in the case of demolition will contain a general grocery store that is of a
21	sufficient size to serve the shopping needs of nearby residents and offers comparable
22	services to the former general grocery store.
23	(i) For purposes of defining "reasonable economic return," the Planning
24	Commission shall be guided by the criteria for Fair Return on Investment "fFair-rReturn or
25	iInvestment" as set forth in Section 102 228.4(a).; and

(B) The change in use or demolition of the gG eneral gG rocery gG tore use will not undermine the economic diversity and vitality of the surrounding neighborhood.

(m) Tobacco Paraphernalia Establishments.

- (1) With respect to a Tobacco Paraphernalia Establishment, as defined in Section $\underline{102}$ $\underline{227(v)}$ of this Code, in addition to the criteria set forth in Subsections (c) and (d) above, the Commission shall make the following findings:
- (A) The concentration of such establishments in the particular zoning district for which they are proposed does not appear to contribute directly to peace, health, safety, and general welfare problems, including drug use, drug sales, drug trafficking, other crimes associated with drug use, loitering, and littering, as well as traffic circulation, parking, and noise problems on the district's public streets and lots;
- (B) The concentration of such establishments in the particular zoning district for which they are proposed does not appear to adversely impact the health, safety, and welfare of residents of nearby areas, including fear for the safety of children, elderly and disabled residents, and visitors to San Francisco; and
- (C) The proposed establishment is compatible with the existing character of the particular district for which it is proposed.

(n) Massage Establishments.

- (1) With respect to Massage Establishments that are subject to Conditional Use authorization, as defined in Sections <u>102</u> <u>218.1</u>, 790.60, and 890.60 of this Code, in addition to the criteria set forth in Subsection (c) above, the Commission shall make the following findings:
- (A) Whether the applicant has obtained, and maintains in good standing, a permit for a Massage Establishment from the Department of Public Health pursuant to Section 1908 of the San Francisco Health Code;

2	public. Permanent transparency and openness are preferable. Elements that lend openness
3	and transparency to a faeçade include:
4	(i) active street frontage of at least 25' feet in length where 75%
5	percent of that length is devoted to entrances to commercially used space or windows at the
6	pedestrian eye-level;
7	(ii) windows that use clear, untinted glass, except for decorative
8	or architectural accent;
9	(iii) any decorative railings or decorative grille work, other than
10	wire mesh, which is placed in front of or behind such windows, should be at least 75 percent
11	open to perpendicular view and no more than six feet in height above grade;
12	(C) Whether the use includes pedestrian-oriented lighting. Well lit
13	establishments where lighting is installed and maintained along all public rights-of-way
14	adjacent to the building with the massage use during the post-sunset hours of the massage
15	use are encouraged:
16	(D) Whether the use is reasonably oriented to facilitate public access.
17	Barriers that make entrance to the use more difficult than to an average service-provider in
18	the area are to be strongly discouraged. These include (but are not limited to) foyers equipped
19	with double doors that can be opened only from the inside and security cameras.
20	(o) Eating and Drinking Uses. (1) Conditional Use Criteria. With regard to a
21	$e\underline{C}$ onditional $\underline{u}\underline{U}$ se authorization application for a Restaurant, Limited-Restaurant and Bar uses
22	in Neighborhood Commercial Districts or Mixed Use Districts, the Planning Commission shall
23	consider, in addition to the criteria set forth in Subsection (c) above, : (A) The the existing
24	concentration of eating and drinking uses in the area. Such concentration should not exceed
25	25% percent of the total commercial frontage as measured in linear feet within the immediate

area of the subject site. For the purposes of this Section of the Code, the immediate area shall

Whether the use's *facade facade* is transparent and open to the

(B)

1

1	be defined as all properties located within 300' of the subject property and also located within
2	the same zoning district.
3	(p) Adult Business and Other Entertainment Uses.
4	(1) With respect to conditional use authorization applications for Adult Business and
5	Other Entertainment uses, such use or feature shall:
6	(A) If the use is an Adult Business, it shall not be located within 1,000 feet of
7	another such use; and/or
8	(B) Not be open between two a.m. and six a.m; and
9	(C) Not use electronic amplification between midnight and six a.m.; and
10	(D) Be adequately soundproofed or insulated for noise and operated so that
11	incidental noise shall not be audible beyond the premises or in other sections of the building and fixed-
12	source equipment noise shall not exceed the decibel levels specified in the San Francisco Noise Control
13	Ordinance.
14	(2) Notwithstanding the above, the Planning Commission may authorize a conditional
15	use which does not satisfy the criteria set forth in $(q)(1)(B)$ and/or $(q)(1)(C)$ above, if facts presented
16	are such to establish that the use will be operated in such a way as to minimize disruption to residences
17	in and around the district with respect to noise and crowd control.
18	(3) The action of the Planning Commission approving a conditional use does not take
19	effect until the appeal period is over or while the approval is under appeal.
20	(q) Power Plants. The controls of this Subsection shall apply to all Power Plants in M-1, M-2,
21	and PDR-1-G, and PDR-2 Districts, including any intensification of a Power Plants as described in
22	Section $178(c)(2)$.
23	(1) Criteria. In acting on any application for Conditional Use authorization for a Power
24	Plant, the Commission shall consider the conditional use authorization requirements set forth in
25	Subsection (c) above and, in addition, shall only approve an application for a Conditional Use
	authorization if facts are presented to establish that, on the basis of the record before the Commission:

Page 382

Supervisor Wiener

BOARD OF SUPERVISORS

1	(A) The benefits to the City's energy system resulting from the energy generated
2	by the proposed power plant cannot be obtained in a reasonable time from a technically and
3	economically feasible power plant and/or energy conservation project that would have materially fewer
4	potential environmental impacts considering, but not limited to, the following: (i) Emissions of criteria
5	air pollutants and greenhouse gas emissions; (ii) Storm-water and wastewater discharges; and (iii)
6	noise and vibration impacts.
7	(B) A newly proposed Power Plant use would not directly and adversely impact
8	existing or reasonably foreseeable adjoining land uses, or, as applied to a prior nonconforming use,
9	the extension of the power plant use or the increase in intensity of the use would not result in increased
10	direct and adverse impacts on existing or reasonably foreseeable adjoining land uses; and
11	(C) Granting Conditional Use authorization would not reasonably be expected
12	to leave known contamination in place in such a way that would prolong or increase public health risks
13	associated with such contamination at levels inconsistent with a risk-based remediation consistent with
14	the proposed power plant use; and
15	(D) Granting Conditional Use authorization would not reasonably be expected
16	to preclude future redevelopment and reuse of the property for non-power plant uses.
17	(2) Written Findings. The Planning Commission shall make detailed written findings
18	explaining the basis for its decision under this Section.
19	(3) Severability. In the event that a court or agency of competent jurisdiction holds that
20	Federal or State law, rule, or regulation invalidates any clause, sentence, paragraph of this Section or
21	the application thereof to any person or circumstances, it is intended that the court or agency sever
22	such clause, sentence, paragraph or section so that the remainder of this Section shall remain in effect.
23	SEC. 304.5. INSTITUTIONAL MASTER PLANS.
24	* * * *
25	(b) When Required. Each $\underline{Hospital}$ $\underline{medical institution}$ and each \underline{pP} ost- \underline{sAS} econdary
	eEducational iInstitution in the City and County of San Francisco (for the purposes of this Section
	Supervisor Wiener

Page 383

BOARD OF SUPERVISORS

collectively referred to as "institution(s)"), including Geroup Hhousing affiliated with and operated by any such institution, as described in Sections 209.2(c), 209.3(a) and (i), 216(a), and 217(a) and (h) of this Code, shall have on file with the Planning Department a current institutional master plan describing the existing and anticipated future development of that institution as provided in Subsection (c) below. Medical and educational institutions of less than 50,000 square feet or medical and educational institutions of less than 100,000 square feet in the C-3 district may submit an Abbreviated Institutional Master Plan as described in Subsection (d) below.

Thereafter, at intervals of two years, each such institution shall file an Update with the Planning Department describing the current status of its institutional master plan. The requirements for an update are provided in Subsection (f) below.

The Zoning Administrator shall be notified whenever the following occur to determine whether a new Institutional Master Plan or an Update shall be required: there are significant revisions to the information contained in the Institutional Master Plan; or 10 years have passed since the last Institutional Master Plan was submitted and heard by the Planning Commission (as described by Subsection (e) below). Significant revisions may include plans to construct new facilities that were not previously discussed in the Institutional Master Plan, plans to demolish existing facilities that were not discussed in the Institutional Master Plan, closure of an existing unit, opening of a new unit, change in use of an existing unit or inpatient facility, an increase in the institutions size by 10,000 square feet or 25% of total square footage (whichever is less), or significant changes in use of existing facilities that were not discussed in the Institutional Master Plan.

SEC. 307. OTHER POWERS AND DUTIES OF THE ZONING ADMINISTRATOR.

In addition to those specified in Sections 302 through 306, and Sections 316 through 316.6 of this Code, the Zoning Administrator shall have the following powers and duties in administration and enforcement of this Code. The duties described in this Section shall be Supervisor Wiener

performed under the general supervision of the Director of Planning, who shall be kept informed of the actions of the Zoning Administrator.

3 ****

(j) Conversion from Student Housing to Non-Student Residential Use. If a residential project no longer qualifies as Student Housing as defined in Planning Code Section 102.36, the Zoning Administrator may allow the conversion of the Student Housing to any permitted residential use in the zoning district in which the Student Housing is located upon determination that the converted Student Housing has complied with any applicable Inclusionary Affordable Housing Requirements as outlined in Planning Code Section 415.3(c)(5)(C)(iii), and that all other Planning Code requirements applicable to that residential use have been met or modified through appropriate procedures.

SEC. 309.2. PERMIT REVIEW IN THE EXECUTIVE PARK SPECIAL USE DISTRICT.

The provisions and procedures set forth in Section 309.1, applicable in Downtown Residential Districts, shall also apply in the Executive Park Special Use District (SUD) to achieve the objectives and policies of the General Plan and the purposes of this Code, including but not limited to Section 249.54 and Section 263.27, except that Section 309.2(a) and (b) shall apply instead of the provisions in Section 309.1(a) and (b), the provisions of Section 309.1(c) are modified as provided in Section 309.2(c) and Section 309.1(e) is inapplicable in the SUD.

(a) **Design Review.**

(1) In addition to the standard permit review process, the design of projects for all new construction shall be subject to design review and approval by Department staff. A detailed design review will be initiated by Department staff working with the project sponsor, at the time an application for Section 309.2 review or building permit is filed, and may take place in advance of filing a building permit application. This comprehensive review shall resolve issues related to the project's design, including the following:

1	(A) Overall building massing and scale;
2	(B) Architectural treatments, faeçade design and building materials;
3	(C) The design of lower floors, including building setback areas,
4	townhouse-style units and entries, and parking and loading access;
5	(D) The provision of required open space, both on- and off-site;
6	(E) Streetscape and other public improvements, including tree planting,
7	street furniture, and lighting and adherence to all relevant regulations, plans and guidelines;
8	(F) Circulation, including streets, alleys and mid-block pedestrian
9	pathways.
10	(2) For review of projects that include retail space for Retail Sales and Service
11	uses as defined specified in Planning Code Section 102 218 of 10,000 gross square feet or more,
12	the Planning Commission shall consider the criteria in Section 121.2(a)(1)-(3).
13	(3) Other changes necessary to bring a project into conformance with the
14	Executive Park Subarea Plan of the Bayview Hunters Point Area Plan, approved by the Board
15	of Supervisors on July 12, 2011, the Executive Park Design Guidelines, approved by the
16	Planning Commission by Resolution No. 18352 and incorporated by this reference into this
17	Section, and other elements and area plans of the General Plan. If the project sponsor
18	opposes project modifications and conditions recommended by the Director of Planning
19	pursuant to the design review, the Director shall prepare a report of recommended
20	modifications which shall be presented to the Planning Commission for a hearing pursuant to
21	Subsection (c) and which shall be available to the public upon mail notification of said hearing.
22	* * * *
23	SEC. 317. LOSS OF DWELLING UNITS THROUGH MERGER, CONVERSION, AND
24	DEMOLITION

(a) **Findings.** San Francisco faces a continuing shortage of affordable housing. There is a high ratio of rental to ownership tenure among the City's residents. The General Supervisor Wiener

- Plan recognizes that existing housing is the greatest stock of rental and financially accessible residential units, and is a resource in need of protection. Therefore, a public hearing will be held prior to approval of any permit that would remove existing housing, with certain exceptions, as described below. The Planning Commission shall develop a Code Implementation Document setting forth procedures and regulations for the implementation of this Section 317 as provided further below. The Zoning Administrator shall modify economic criteria related to property values and construction costs in the Implementation Document as warranted by changing economic conditions to meet the intent of this Section.
- (b) **Definitions.** For the purposes of this Section 317, the terms below shall be defined as follows:
- Residential Unit or the change of occupancy (as defined and regulated by the Building Code), or the change of use (as defined and regulated by the Planning Code), of any Residential Use or Live-Work Unit to a non-residential use. The change of occupancy from a <u>#D</u>welling <u>#U</u>nit, <u>#G</u>roup <u>#H</u>ousing, or SRO to Student Housing is also considered a conversion of a Residential Unit. Notwithstanding the foregoing, the change of use or occupancy of a <u>#D</u>welling <u>#U</u>nit, <u>#G</u>roup <u>#H</u>ousing, or SRO to Student Housing is not considered a conversion of a Residential Unit if the <u>#D</u>welling <u>#U</u>nit, <u>#G</u>roup <u>#H</u>ousing or SRO will be Student Housing owned, operated or otherwise controlled by a not for profit <u>#P</u>ost-<u>#S</u>econdary Educational Institution and
 - (A) it was built by the post-secondary Educational Institution;
 - (B) it is in a convent, monastery, or similar religious order facility;
- (C) it is on an adjoining lot (i.e., sharing the same lot line) to the $p\underline{P}$ ost- $\underline{s}\underline{S}$ econdary Educational Institution, so long as the lot has been owned by the $\underline{p}\underline{P}$ ost- $\underline{s}\underline{S}$ econdary Educational Institution for at least ten years as of the effective date of Ordinance 188-12; or

(D) as of August 10, 2010, it was owned, operated or otherwise
controlled by a <u>PPost-sSecondary Educational Institution</u> that had an Institutional Master Plan
on file with the Planning Commission, and where the occupancy by those other than students
at that date was less than 20% of the total occupants. For purposes of determining
occupancy, the $p\underline{P}$ ost- $s\underline{S}$ econdary Educational Institution shall present to the Planning
Department verified information regarding its rental or lease of units as of that date.
(2) "Residential Demolition" shall mean any of the following:

- (A) Any work on a Residential Building for which the Department of Building Inspection determines that an application for a demolition permit is required, or
- (B) A major alteration of a Residential Building that proposes the Removal of more than 50% of the sum of the Front Facade and Rear Facade and also proposes the Removal of more than 65% of the sum of all exterior walls, measured in lineal feet at the foundation level, or
- (C) A major alteration of a Residential Building that proposes the Removal of more than 50% of the Vertical Envelope Elements and more than 50% of the Horizontal Elements of the existing building, as measured in square feet of actual surface area.
- (D) The Planning Commission may reduce the above numerical elements of the criteria in Subsections (b)(2)(B) and (b)(2)(C), by up to 20% of their values should it deem that adjustment is necessary to implement the intent of this Section 317, to conserve existing sound housing and preserve affordable housing.
- (3) "Façade" Facade is defined in Section 102 of this Code shall mean an entire exterior wall assembly, including but not limited to all finishes and siding, fenestration, doors, recesses, openings, bays, parapets, sheathing and framing.
- (4) "Front <u>Façade</u> <u>Facade</u>" <u>is defined in Section 102 of this Code.</u> <u>shall mean the</u> <u>portion of the Façade Facade fronting a right-of-way, or the portion of the Facade most closely</u> Supervisor Wiener

- complying with that definition, as in the case of a flag lot. Where a lot has more than one frontage on rights-of-way. all such frontages shall be considered Front Facades except where a facade meets the definition of "Rear Facade."
 - (5) "Horizontal Elements" shall mean all roof areas and all floor plates, except floor plates at or below grade.
 - (6) "Mandatory Discretionary Review" *is defined in Section 102 of this Code shall mean a hearing before the Planning Commission that is required by this Section 317 at which the Commission will determine whether to approve, modify or disapprove a permit application*.
 - (7) "Residential Merger" shall mean the combining of two or more legal Residential Units, resulting in a decrease in the number of Residential Units within a building, or the enlargement of one or more existing units while substantially reducing the size of others by more than 25% of their original floor area, even if the number of units is not reduced. The Planning Commission may reduce the numerical element of this criterion by up to 20% of its value should it deem that adjustment is necessary to implement the intent of this Section 317, to conserve existing housing and preserve affordable housing.
 - (8) "Rear <u>Façade</u> <u>Facade</u>" <u>is defined in Section 102 of this Code</u> <u>shall mean that</u> <u>portion of the Facade facing the part of a lot that most closely complies with the applicable Planning Code rear yard requirements</u>.
 - (9) "Removal" shall mean, with reference to a wall, roof or floor structure, its dismantling, its relocation or its alteration of the exterior function by construction of a new building element exterior to it. Where a portion of an exterior wall is removed, any remaining wall with a height less than the Building Code requirement for legal head room shall be considered demolished. Where exterior elements of a building are removed and replaced for repair or maintenance, in like materials, with no increase in the extent of the element or volume of the building, such replacement shall not be considered Removal for the purposes of

1	this Section. The foregoing does not supersede any requirements for or restrictions or
2	noncomplying structures and their reconstruction as governed by Article 1.7 of this Code.

- (10) "Removal" shall mean, with reference to a Residential Unit, its Conversion, Demolition, or Merger.
- (11) "Residential Building" <u>is defined in Section 102 of this Code</u> shall be mean any structure containing one or more Residential Uses or Live-Work Units as a principal use, regardless of any other uses present in the building.
- (12) "Residential Unit" shall mean a legal conforming or nonconforming $d\underline{D}$ welling $\underline{u}\underline{U}$ nit $\underline{as\ defined\ in\ Planning\ Code\ Section\ 102.7}$, or a legal nonconforming Live/Work Unit $\underline{as\ defined\ in\ Planning\ Code\ Section\ 102.13}$, or Group Housing, which are defined in $\underline{Planning\ Code\ Section\ 102}$ of this Code $\underline{209.2(a),\ (b),\ and\ (c)}$; provided, however, this definition shall not include a Residential Unit in a Residential Hotel, as defined and regulated by Chapter 41 of the San Francisco Administrative Code.
- (13) "Vertical Envelope Elements" shall mean all exterior walls that provide weather and thermal barriers between the interior and exterior of the building, or that provide structural support to other elements of the building envelope.

* * * *

SEC. 320. OFFICE DEVELOPMENT; DEFINITIONS.

When used in Sections 320, 321, 322 and 323, the following terms shall each have the meaning indicated. *See also Section 102*.

21 ****

(f) "Office space" shall mean space within a structure intended or primarily suitable for occupancy by persons or entities which perform for their own benefit or provide to others services at that location, including but not limited to professional, banking, insurance, management, consulting, technical, sales and design, or the office functions of manufacturing and warehousing businesses, but shall exclude the following: Retail use; repair; any business

1	characterized by the physical transfer of tangible goods to customers on the premises;
2	wholesale shipping, receiving and storage; any facility, other than physicians' or other
3	individuals' offices and uses accessory thereto, customarily used for furnishing medical
4	services, and design showcases or any other space intended and primarily suitable for display
5	of goods. This definition shall include all uses encompassed within Section $\frac{219}{102}$ of this
6	Code.
7	SEC. 342.1. DEFINITIONS.
8	As used in these Sections 342 to 342.10, the following terms shall have the following
9	meanings:
10	(a) "Medical Use" shall mean a use as defined in Sections 790.114, 790.44, 890.114,
11	890.44, 209.3(a), 217(a) and (c) of the this Planning Code or a Hospital or Health Service use as
12	defined in Section 102 of this Code, excluding any housing operated by a medical provider or
13	any massage use.
14	
15	Section 5. Article 4 of the Planning Code is hereby amended by amending Sections
16	401, 411.13, 415.3, and 417.2, to read as follows:
17	SEC. 401. DEFINITIONS.
18	In addition to the specific definitions set forth elsewhere in this Article, the following
19	definitions shall govern interpretation of this Article:
20	* * * *
21	"Board" or "Board of Supervisors." As defined in Section 102. The Board of Supervisors of
22	the City and County of San Francisco.
23	"Change of Use." As defined in Section 102. A change of gross floor area from one category of
24	use to another category of use listed in the use table for the zoning district of the subject lot.
25	"Childcare facility." As defined in Section 102. A child-care facility as defined in California

Health and Safety Code Section 1596.750.

1	"Child-care provider." A provider as defined in California Health and Safety Code
2	Section 1596.791.
3	"City" or "San Francisco." As defined in Section 102. The City and County of San Francisco.
4	"Commission" or "Planning Commission." <u>As defined in Section 102</u> . The San Francisco
5	Planning Commission.
6	"Community apartment." As defined in San Francisco Subdivision Code Section
7	1308(b).
8	"Community facilities." <u>As defined in Section 102</u> . All uses as defined under Section 209.4(a)
9	and 209.3(d) of this Code.
10	"Condition(s) of approval." or "conditions of approval." As defined in Section 102. A condition
11	or set of written conditions imposed by the Planning Commission or another permit-approving or
12	issuing City agency or appellate body to which a project applicant agrees to adhere and fulfill when it
13	receives approval for the construction of a development project subject to this Article.
14	"Condominium." As defined in California Civil Code Section 783.
15	"Cultural/Institution/Education (CIE)." An economic activity category subject to the TIDF
16	that includes, but is not limited to, <u>S</u> schools <u>and Post-Secondary Educational Institutions</u> , as
17	$\frac{defined\ in\ Sections\ 209.3(g),\ (h),\ and\ (i)\ and\ 217(f)-(i)\ of\ this\ Code}{this\ Code};\ e\underline{C}$ hild $e\underline{C}e$ are $f\underline{F}$ acilities as
18	defined in Sections 209.3(e) and (f); museums and zoos considered Public Facilities; and
19	$e\underline{C}$ ommunity $f\underline{F}$ acilities $\underline{and\ Private\ Community\ Facilities}$, as defined in Sections $\underline{209.4\ and\ 221(a)}$
20	(c) 102 of this Code.
21	"DBI." As defined in Section 102. The San Francisco Department of Building Inspection or its
22	successor.
23	* * * *
24	"Department" or "Planning Department." As defined in Section 102. The San Francisco
25	Planning Department or the Planning Department's designee, including the Mayor's Office of Housing
	and other City agencies or departments.

1	* * * *
2	"Development impact fee." As defined in Section 102. A fee imposed on a development project
3	as a condition of approval to mitigate the impacts of increased demand for public services, facilities or
4	housing caused by the development project that may or may not be an impact fee governed by the
5	California Mitigation Fee Act (California Government Code Section 66000 et seq.).
6	* * * *
7	"Director." As defined in Section 102. The Director of Planning or his or her designee.
8	"Director of Transportation." The Director of Transportation of the MTA or his or her
9	designee(s).
10	"DPW." As defined in Section 102. The Department of Public Works, or its successor.
11	* * * *
12	"Entertainment use." For the purposes of this Section shall mean Sspace within a structure
13	or portion thereof intended or primarily suitable for or accessory to the operation of Nighttime
13	
14	Entertainment, General Entertainment, Adult Businesses, and Movie Theater uses as defined in
	Entertainment, General Entertainment, Adult Businesses, and Movie Theater uses as defined in Section 102 defined in San Francisco Planning Code Sections 102.17 (Nighttime Entertainment),
14	
14 15	Section 102 defined in San Francisco Planning Code Sections 102.17 (Nighttime Entertainment),
14 15 16	Section 102 defined in San Francisco Planning Code Sections 102.17 (Nighttime Entertainment), 790.38 and 890.37 (Other Entertainment), 790.36 and 890.36 (Adult Entertainment), 790.64 and
14 15 16 17	Section 102 defined in San Francisco Planning Code Sections 102.17 (Nighttime Entertainment), 790.38 and 890.37 (Other Entertainment), 790.36 and 890.36 (Adult Entertainment), 790.64 and 890.64 (Movie Theater), and 790.4 and 890.4 (Amusement Arcade), regardless of the zoning district
14 15 16 17 18	<u>Section 102</u> <u>defined in San Francisco Planning Code Sections 102.17 (Nighttime Entertainment),</u> 790.38 and 890.37 (Other Entertainment), 790.36 and 890.36 (Adult Entertainment), 790.64 and 890.64 (Movie Theater), and 790.4 and 890.4 (Amusement Arcade), regardless of the zoning district that the use is located in.
14 15 16 17 18 19	Section 102 defined in San Francisco Planning Code Sections 102.17 (Nighttime Entertainment), 790.38 and 890.37 (Other Entertainment), 790.36 and 890.36 (Adult Entertainment), 790.64 and 890.64 (Movie Theater), and 790.4 and 890.4 (Amusement Arcade), regardless of the zoning district that the use is located in. * * * *
14 15 16 17 18 19 20	Section 102 defined in San Francisco Planning Code Sections 102.17 (Nighttime Entertainment), 790.38 and 890.37 (Other Entertainment), 790.36 and 890.36 (Adult Entertainment), 790.64 and 890.64 (Movie Theater), and 790.4 and 890.4 (Amusement Arcade), regardless of the zoning district that the use is located in. **** "Gross floor area." The total area of each floor within the building's exterior walls, as
14 15 16 17 18 19 20 21	Section 102 defined in San Francisco Planning Code Sections 102.17 (Nighttime Entertainment), 790.38 and 890.37 (Other Entertainment), 790.36 and 890.36 (Adult Entertainment), 790.64 and 890.64 (Movie Theater), and 790.4 and 890.4 (Amusement Arcade), regardless of the zoning district that the use is located in. **** "Gross floor area." The total area of each floor within the building's exterior walls, as defined in Section 102.9 of this Code, except that for the purposes of determining the
14 15 16 17 18 19 20 21 22	Section 102 defined in San Francisco Planning Code Sections 102.17 (Nighttime Entertainment), 790.38 and 890.37 (Other Entertainment), 790.36 and 890.36 (Adult Entertainment), 790.64 and 890.64 (Movie Theater), and 790.4 and 890.4 (Amusement Areade), regardless of the zoning district that the use is located in. **** "Gross floor area." The total area of each floor within the building's exterior walls, as defined in Section 102.9 of this Code, except that for the purposes of determining the applicability of the TIDF, the exclusion from this definition set forth in Subsection Section
14 15 16 17 18 19 20 21 22 23	Section 102 defined in San Francisco Planning Code Sections 102.17 (Nighttime Entertainment), 790.38 and 890.37 (Other Entertainment), 790.36 and 890.36 (Adult Entertainment), 790.64 and 890.64 (Movie Theater), and 790.4 and 890.4 (Amusement Arcade), regardless of the zoning district that the use is located in. **** "Gross floor area." The total area of each floor within the building's exterior walls, as defined in Section 102.9 of this Code, except that for the purposes of determining the applicability of the TIDF, the exclusion from this definition set forth in Subsection Section 102.9 (b)(12) of the definition of Gross Floor Area shall not apply.

Page 393

Supervisor Wiener

BOARD OF SUPERVISORS

1	Code Sections 102 790.46 and 890.46, regardless of the zoning district that the use is located
2	in.
3	* * * *
4	"In-Kind Agreement." As defined in Section 102. An agreement acceptable in form and
5	substance to the City Attorney and the Director of Planning, under which the project sponsor agrees to
6	provide a specific set of community improvements, at a specific phase of construction, in lieu of
7	contribution to the relevant Fund.
8	"Infrastructure." Open space and recreational facilities; public realms improvements
9	such as pedestrian improvements and streetscape improvements; public transit facilities; and
10	community facilities such as libraries, child care facilities, and community centers.
11	"In lieu fee." As defined in Code Section 102. A fee paid by a project sponsor in lieu o
12	complying with a requirement of this Code and that is not a development impact fee governed by the
13	Mitigation Fee Act.
14	"Institutional use." Space within a structure or portion thereof intended or primarily
15	suitable for or accessory to the operation of an Institutional use as defined in Code Section 102
16	uses contained in San Francisco Planning Code Section 217 and 890.50, regardless of the zoning
17	district that the use is located in.
18	"Integrated PDR use." Space within a structure or portion thereof intended or primarily suitable
19	for or accessory to the operation of Integrated PDR Uses as uses defined in San Francisco Planning
20	Code Section 890.49, regardless of the zoning district that the use is located in.
21	* * * *
22	"Licensed Child-eCare fFacility." As defined in Section 102. A child-care facility which has
23	been issued a valid license by the California Department of Social Services pursuant to California
24	Health and Safety Code Sections 1596.80-1596.875, 1596.95-1597.09, or 1597.30-1597.61.

1	"Long term housing." <u>As defined in Section 102.</u> Housing intended for occupancy by a person
2	or persons for 32 consecutive days or longer.
3	* * * *
4	"Net addition." As defined in e Section 102. The total amount of gross floor area defined in
5	Planning Code Section 102.9 contained in a development project, less the gross floor area contained in
6	any structure demolished or retained as part of the proposed development project.
7	* * * *
8	"Non-residential use." As defined in Section 102. Space within any structure or portion thereo;
9	intended or primarily suitable for or accessory to occupancy by retail, office, commercial, or other
10	non-residential uses defined in Section 209.3, 209.8, 217, 218, 219, 221, and 227 of this Code, except
11	uses 227(a), (b), and (p), regardless of the zoning district that the use is located in; except that
12	residential components of uses defined in Section 209.3(a)-(c) and (g)-(i) shall be defined as a
13	"residential use" for purposes of this Article. For the purposes of this Article, non-residential use shall
14	not include PDR and publicly owned and operated community facilities.
15	"Notice of Special Restrictions." As defined in Section 102. A document recorded with the
16	San Francisco Recorder's Office for any unit subject to the Inclusionary Housing Program detailing
17	the sale and resale or rental restrictions and any restrictions on purchaser or tenant income levels
18	included as a Condition of Approval of the principal project relating to the unit.
19	"Office use." As defined in Section 102. Space within a structure or portion thereof intended or
20	primarily suitable for or accessory to the operation of uses defined in San Francisco Planning Code
21	Section 890.70, regardless of the zoning district that the use is located in.
22	* * * *
23	"PDR use." As defined in Section 102. An economic activity category under the TIDF that
24	includes, but is not limited to, uses defined in San Francisco Planning Code Sections 220, 222, 223,
25	224, 225, 226, 227(a), 227(b), and 227(p), regardless of the zoning district that the use is located in.

* * * *

1	"Residential use." <u>As defined in Section 102.</u> Space within any structure or portion thereof
2	intended or primarily suitable for or accessory to occupancy by uses defined in San Francisco
3	Planning Code Sections 209.1, 790.88, and 890.88, as relevant for the subject zoning district, or
4	containing group housing as defined in Section 209.2(a)-(c) of this Code and any residential
5	components of institutional uses as defined in Section 209.3(a)-(c) and (g)-(i) of this Code.
6	"Retail/entertainment." An economic activity category under the TIDF that includes, but
7	is not limited to, a retail use; an entertainment use; and massage establishments, as defined
8	in Section <u>102</u> 218.1 of this Code.
9	"Retail use." For the purposes of this Section, space Space within any structure or portion
10	thereof intended or primarily suitable for or accessory to the operation of uses contained in
11	San Francisco Planning Code Section 218-the definition of Retail Sales and Services in Section 102,
12	excluding any use that is also considered a PDR Use per Section 102, regardless of the zoning
13	district that the use is located in.
14	* * *
15	"Small Enterprise Workspace use." As defined in Section 102. Space within a structure or
16	portion thereof intended or primarily suitable for or accessory to the operation of uses defined in San
17	Francisco Planning Code Section 227(t), regardless of the zoning district that the use is located in.
18	* * * *
19	"Student Housing." As defined in <i>Planning Code</i> Section 102.36.
20	* * * *
21	"Use." As defined in Section 102. The purpose for which land or a structure, or both, are
22	legally designed, constructed, arranged, or intended, or for which they are legally occupied or
23	maintained, let or leased.
24	* * * *
25	"Visitor services." An economic activity category under the TIDF that includes, but is not
	limited to, <u>H</u> hotel use; <u>M</u> motel use, <u>as defined in Section 102 of this Code</u> <u>216(c) and (d)</u> ; and time-

Page 396

Supervisor Wiener

BOARD OF SUPERVISORS

1	share projects, as defined in Section 11003.5(a) of the California Business and Professions
2	Code.
3	* * * *
4	SEC. 411.3. APPLICATION OF TIDF.
5	(a) Application. Except as provided in Subsections (1) and (2) below, the TIDF shall
6	be payable with respect to any new development in the City for which a building or site permit
7	is issued on or after September 4, 2004. In reviewing whether a development project is
8	subject to the TIDF, the project shall be considered in its entirety. A sponsor shall not seek
9	multiple applications for building permits to evade paying the TIDF for a single development
10	project.
11	(1) The TIDF shall not be payable on new development, or any portion thereof,
12	for which a TIDF has been paid, in full or in part, under the prior TIDF Ordinance (former
13	Chapter 38 of the Administrative Code as amended through June 30, 2010), except where
14	(A) gG ross gG quare gF eet of use is being added to the building; or
15	(B) the TIDF rate for the new development is in an economic activity
16	category with a higher fee rate than the current rate for the economic activity category under
17	which the TIDF was originally paid, as set forth in Section 411.3(e).
18	(2) No TIDF shall be payable on the following types of new development.
19	* * * *
20	(F) The following types of new developments, except to the extent that
21	any such new development is also captured under a more specific use under this Code that is
22	not otherwise exempt:
23	(i) Public <u>Facility</u> , <u>facilities/utilities-Internet Service Exchange and</u>
24	Utility Installation uses, as defined in Section 102 209.6 of this Code, except that this exclusion
25	shall not apply to new development on property owned by a private person or entity and
	leased to the City;

1	(ii) <u>Agricultural and Non-Commercial Entertainment and Recreation</u>
2	uses Open recreation/horticulture, as defined in Section 102 209.5 of this Code, including private
3	noncommercial recreation open use, as referred to in Section 221(g) of this Code;
4	(iii) <u>Private and Public Auto Parking Garages and Lots Vehicle</u>
5	storage and access, as defined in Section 102 209.7 of this Code;
6	(iv) Automotive services, which includes Public and Private Parking
7	Lots, Public and Private Parking Garages, Parcel Delivery Services, Ambulance Services, Vehicle
8	Storage Lots and Garages, and Truck Terminals as defined in Section 102 223(1)-(v)-of this Code,
9	that are in a new development, where the project sponsor has met the deadline established in
10	Section 411.3(a)(3);
11	(v) Wholesale \underline{S} storage \underline{of} materials and equipment, as defined in
12	Section $\underline{102}$ $\underline{225}$ of this Code, where the project sponsor has met the deadline established in
13	Section 411.3(a)(3);
14	(vi) Mortuary, Public Facility, Utility Installation, Public Transport
15	Facility, Wireless Telecommunication Facility, Temporary Uses, Waterborne Commerce, and Internet
15 16	Facility, Wireless Telecommunication Facility, Temporary Uses, Waterborne Commerce, and Internet Service Exchange Uses as defined in Section 102 of this Code, as well as Any use that is permitted as a
16	Service Exchange Uses as defined in Section 102 of this Code, as well as Any use that is permitted as a
16 17	Service Exchange Uses as defined in Section 102 of this Code, as well as Any use that is permitted as a principal use in any other C, M, or PDR District without limitation as to enclosure within a building.
16 17 18	Service Exchange Uses as defined in Section 102 of this Code, as well as Any use that is permitted as a principal use in any other C, M, or PDR District without limitation as to enclosure within a building. wall or fence. Other Uses, as defined in Section 227(c)-(l), (n)-(o), and (q)-(r) of this Code;
16 17 18 19	Service Exchange Uses as defined in Section 102 of this Code, as well as Any use that is permitted as a principal use in any other C, M, or PDR District without limitation as to enclosure within a building, wall or fence. Other Uses, as defined in Section 227(c)-(l), (n) (o), and (q)-(r) of this Code; (3) The exclusions from TIDF set forth in Section 411.3(a)(2)(F)(iv) and (v)
16 17 18 19 20	Service Exchange Uses as defined in Section 102 of this Code, as well as Any use that is permitted as a principal use in any other C, M, or PDR District without limitation as to enclosure within a building, wall or fence. Other Uses, as defined in Section 227(c)-(l), (n) (o), and (q)-(r) of this Code; (3) The exclusions from TIDF set forth in Section 411.3(a)(2)(F)(iv) and (v) (automotive services and #Wholesale *Storage of materials and equipment) shall only apply
16 17 18 19 20 21	Service Exchange Uses as defined in Section 102 of this Code, as well as Any use that is permitted as a principal use in any other C, M, or PDR District without limitation as to enclosure within a building, wall or fence. Other Uses, as defined in Section 227(c) (l), (n) (o), and (q) (r) of this Code; (3) The exclusions from TIDF set forth in Section 411.3(a)(2)(F)(iv) and (v) (automotive services and **Wholesale *Storage of materials and equipment) shall only apply where a project sponsor for a new development has filed an application for environmental
16 17 18 19 20 21 22	Service Exchange Uses as defined in Section 102 of this Code, as well as Any use that is permitted as a principal use in any other C, M, or PDR District without limitation as to enclosure within a building, wall or fence. Other Uses, as defined in Section 227(c) (l), (n) (o), and (q) (r) of this Code; (3) The exclusions from TIDF set forth in Section 411.3(a)(2)(F)(iv) and (v) (automotive services and **Wholesale *Storage of materials and equipment*) shall only apply where a project sponsor for a new development has filed an application for environmental evaluation, a categorical exemption or a preliminary project assessment for the project on or
16 17 18 19 20 21 22 23	Service Exchange Uses as defined in Section 102 of this Code, as well as Any use that is permitted as a principal use in any other C, M, or PDR District without limitation as to enclosure within a building, wall or fence. Other Uses, as defined in Section 227(c)-(l), (n)-(o), and (q)-(r) of this Code; (3) The exclusions from TIDF set forth in Section 411.3(a)(2)(F)(iv) and (v) (automotive services and **W*holesale **S*torage of materials and equipment*) shall only apply where a project sponsor for a new development has filed an application for environmental evaluation, a categorical exemption or a preliminary project assessment for the project on or before the effective date of Ordinance No. 18-14, or, for new development subject to a

Page 398

Supervisor Wiener

BOARD OF SUPERVISORS

- County of San Francisco documentation comparable to that required for an application for environmental evaluation, a categorical exemption or a preliminary project assessment for the project, on or before the effective date of Ordinance No. 18-14.
 - (b) **Timing of Payment.** Except for those Integrated PDR projects subject to Section 328 of this Code, the <u>The</u> TIDF shall be paid prior to issuance of the first construction document, with an option for the project sponsor to defer payment until prior to issuance of the first certificate of occupancy upon agreeing to pay a deferral surcharge in accordance with Section 107A.13 of the San Francisco Building Code. Under no circumstances may any City official or agency, including the Port of San Francisco, issue a certificate of final completion and occupancy for any new development subject to the TIDF until the TIDF has been paid.

11 ****

- (d) **Credits.** When determining the number of gross square feet of use to which the TIDF applies, the Department shall provide the following credits:
- (1) **Prior Use Credits.** There shall be a credit for prior uses eliminated on the site. The credit shall be calculated according to the following formula:
- (A) There shall be a credit for the number of gross square feet of use being eliminated by the new development, multiplied by an adjustment factor to reflect the difference in the fee rate of the use being added and the use being eliminated. The adjustment factor shall be determined by the Department as follows:
- (i) The adjustment factor shall be a fraction, the numerator of which shall be the fee rate which the Department shall determine, in consultation with the MTA, if necessary, applies to the economic activity category in the most recent calculation of the TIDF Schedule approved by the Board or Supervisors for the prior use being eliminated by the project.

1	(ii) The denominator of the fraction shall be the fee rate for the
2	use being added, as set forth in the most recent calculation of the TIDF Schedule approved by
3	the Board of Supervisors.
4	(B) A credit for a prior use may be given only if the prior use was active
5	on the site within five years before the date of the application for a building or site permit for
6	the proposed use.
7	(C) As of September 4, 2004, no sponsor shall be entitled to a refund
8	of the TIDF on a building for which the fee was paid under the former Chapter 38 of the San
9	Francisco Administrative Code.
10	(D) Notwithstanding the foregoing, the adjustment factor shall not
11	exceed one.
12	(2) Policy Credits. Development projects that meet the criteria outlined in
13	Subsection 411.3(d)(2)(B) may receive Policy Credits, subject to the following limitations:
14	(A) Limit on Available Policy Credits. When making a determination
15	under this Article for the amount of TIDF owed, the Department shall allocate available Policy
16	Credits, described in Section 411.3(d)(2)(B), as follows:
17	(i) No development project shall receive a Policy Credit under
18	Section 411.3(d)(2)(B) if the total amount of credits received by development projects under
19	that section would exceed 3% of the total anticipated TIDF revenue for the current Fiscal
20	Year. To the extent Policy Credits allowed in any Fiscal Year are not allocated, the
21	unallocated amount shall be carried over to the next Fiscal Year. The amount to be carried
22	over to the next Fiscal Year shall be calculated based upon 3% of the sum of the actual TIDF
23	revenues collected during the current Fiscal Year and the total amount of policy credits
24	granted during the current Fiscal Year.

(ii)

exceed 100% of the total TIDF that would otherwise be due.

25

In no event shall the Policy Credits for a single development

1	(B) The Planning Department shall maintain and shall make available
2	on the Planning Department's website, a list showing:
3	(i) All development projects receiving Policy Credits under
4	Section 411.3(d)(2)(C) of this Article, and, if applicable, the date(s) of approval and the
5	issuance of any building or site permit;
6	(ii) The total amount of Policy Credits received with respect to
7	each listed development project;
8	(iii) Any Policy Credits allocated to a development project the
9	site permit for which is modified, cancelled, revoked, or has expired;
10	(iv) Such other information as the Department may determine is
11	appropriate.
12	(C) Available Policy Credits. The following development projects may
13	receive Policy Credits, subject to the limitations set forth in Section 411.3(d)(2)(A):
14	(i) Small Businesses. Businesses that either occupy or expand
15	any preexisting non-residential space, provided that: (a) the gross square footage of such
16	non-residential space is not greater than 5,000 square feet, and (b) the business is not
17	formula retail, as defined in this Code. Only the gross square footage dedicated to such
18	business shall be eligible for the Policy Credit.
19	(ii) Reduced Parking Developments. In zoning districts that set
20	a parking maximum, development projects that provide a lower number, or ratio, of off-street
21	parking than permitted on an as-of-right basis without conditional use authorization in Table
22	151.1 of this Code. The credit shall be determined by the Department as follows:
23	Max. More than 60% or 75% or Allowed in 50% but more but more but
24	Planning 50% of less than less than 90% of
25	Code Table Max. or 60% of 75% of 90% of Max. or 151.1 less Max. Max. more

80%

50%

20%

0%

TIDF Credit 90%

5

11

12

13

14

15

16

17

18

19

_	
_	
3	- (

(D) **Process for Allocation of Policy Credits.** The Policy Credits described in this Section shall be allocated to qualifying development projects by the Zoning Administrator at the moment their first entitlement is approved by the Planning Commission or the Planning Department. In addition, the following considerations shall apply:

6 (i) If a development project is modified for any reason after it is 7 first approved, and such modification would result in a potential increase in the amount of 8 Policy Credits allocated to it, the development project shall maintain the credits allocated on 9 the list described in Section 411.3(d)(2)(B)(A)(ν). Any additional credit may only be allocated 10 at the time such modification is approved, subject to the limits of Section 411.3(d)(2)(A)(i).

(ii) If a development project is modified for any reason after it is first approved, and such modification would result in a potential decrease in the amount of Policy Credits allocated to it, the remainder Policy Credits shall become available for other qualifying development projects during the approval period on account of such a modification.

(iii) The maximum amount of Policy Credits available for the approval period shall be increased by the amount of Policy Credits allocated to a development project for which an issued site or building permit has been finally cancelled or revoked, or has expired, with the irrevocable effect of preventing construction of the development.

(3) **Limitation.** In no event shall the combined Policy Credits and Prior Use Credits for a single development exceed 100% of the total TIDF that would otherwise be due.

21

22

23

24

25

20

1 ****

SEC. 415.3. APPLICATION.

(a) Notwithstanding any other provision to the contrary in this Code, Section 415.1 *et seq.* shall apply to any housing project that consists of ten or more units where an individual project or a phased project is to be undertaken and where the total undertaking comprises a project with ten or more units, even if the development is on separate but adjacent lots; and

1	(1) Does not require Commission approval as a Conditional Use
2	Aauthorization or Planned Unit Development;
3	(2) Requires Commission approval as a Conditional Use Authorization or
4	Planned Unit Development;
5	(3) Consists of $l\underline{L}ive/w\underline{W}ork \underline{w}\underline{U}$ nits as defined by Section 102.13 of this Code;
6	or
7	(4) Requires Commission approval of replacement housing destroyed by
8	earthquake, fire or natural disaster only where the destroyed housing included units restricted
9	under the Inclusionary Affordable Housing Program or the City's predecessor inclusionary
10	housing policy, condominium conversion requirements, or other affordable housing program.
11	* * * *
12	(c) Section 415.1 et seq., the Inclusionary Housing Program, shall not apply to:
13	(1) That portion of a housing project located on property owned by the United
14	States or any of its agencies or leased by the United States or any of its agencies for a period
15	in excess of 50 years, with the exception of such property not used exclusively for a
16	governmental purpose;
17	(2) That portion of a housing project located on property owned by the State
18	of California or any of its agencies, with the exception of such property not used exclusively

- (3)That portion of a housing project located on property under the jurisdiction of the San Francisco Redevelopment Agency or the Port of San Francisco where the application of Section 415.1 et seq. is prohibited by California or local law.
- (4) A 100% percent affordable housing project in which rents are controlled or regulated by any government unit, agency or authority, excepting those unsubsidized and/or unassisted units which are insured by the United States Department of Housing and Urban

for a governmental or educational purpose; or

19

20

21

22

23

24

1	Development. The Mayor's Office of Housing must represent to the Planning Commission of
2	Planning Department that the project meets this requirement

- (A) **Restrictions.** If a project sponsor takes advantage of this subsection, all of the rules and regulations of the programs or recorded documents guaranteeing the affordability of the units shall govern the units and the requirements of this Program shall not apply.
- (B) **Conditions.** In order to qualify for this provision, the project sponsor must record an NSR against the property that provides that, in the event of foreclosure or for any other reason, the project no longer qualifies as a project meeting the requirements of <u>sSubsection</u> (4) the project will either:
- (i) pay the Affordable Housing Fee plus interest from the date the project received its first construction document for the project if no affordable units were ever provided or, if affordable units were provided and occupied, then the Affordable Housing Fee with no interest is due on the date the units were no longer occupied by qualifying households; or
- (ii) provide the required number of on-site affordable units required at time of original project approval and that those units shall be subject to all of the requirements of this Program.
- (C) In the event that there is a foreclosure or other event triggering the requirements of <u>sSubsection</u> (B) above, the project sponsor shall record a new NSR specifying the manner <u>it-in</u> which it complies with this Program, including but not limited to any specific units restricted as affordable under (B)(ii). The new NSR shall provide that the units must comply with all of the requirements of this Program.
 - (5) A Student Housing project that meets all of the following criteria:
- (A) The building or space conversion does not result in loss or conversion of existing housing, including but not limited to rental housing and dwelling units;

1	(B) An institutional master plan (IMP) pursuant to Section 304.5 is on
2	file with the Planning Department prior to the issuance of any building permit or alteration
3	permit in connection with the creation of the Student Housing project, and, in addition to the
4	requirements of Section 304.5, such IMP shall describe:
5	(i) to the extent such information is available, the type and
6	location of housing used by its students;
7	(ii) any plans for the provision of Student Housing; and
8	(iii) the Educational Institution's need for student housing to
9	support its program; and (iv) the percentage of its students, on an average annual basis, that
10	receive some form of need-based assistance as described in (113B).
11	(C) The Mayor's Office of Housing (MOH) is authorized to monitor this
12	program. MOH shall develop a monitoring form and annual monitoring fee to be paid by the
13	owner of the real property or the $p\underline{P}$ ost- $s\underline{S}$ econdary Educational Institution or $\underline{Religious}$
14	Institutions, as defined in Section $\underline{102}$ $\underline{209.3(j)}$ of this Code. The owner of the real property and
15	each $p\underline{P}$ ost- \underline{sS} econdary Educational Institution or Institutions shall agree to submit annual
16	documentation to the Mayor's Office of Housing (MOH) and the Planning Department, on or
17	before December 31 of each year, that addresses the following:
18	(i) Evidence that the <u>pPost-sSecondary Educational Institution</u>
19	continues to own or otherwise control the Student Housing project under a master lease or
20	other contractual agreement with at least a 5 year term, including a certificate from the owner
21	of the real property and the $p\underline{P}$ ost- $s\underline{S}$ econdary Educational Institution attaching a true and
22	complete copy of the master lease or other contractual agreement (financial information may
23	be redacted) and certifying that the lease or contract has not otherwise been amended or

of students in good standing enrolled at least half time or more in the post-secondary

(ii)

terminated; and

24

25

Evidence, on an average annualized basis, of the percentage

Educational Institution or Institutions who are occupying the beds or accessory living space in the Student Housing project; and

(iii) The owner of the real property records a Notice of Special Restrictions (NSR) against fee title to the real property on which the Student Housing is located that states the following:

- The <u>pPost-sSe</u>condary Educational Institution, or the owner of the real property on its behalf, must file a statement with the Department if it intends to terminate the Student Housing project at least 60 days before it terminates such use ("statement of termination");
- The Student Housing project becomes subject to the Inclusionary Housing Ordinance requirements applicable to Housing Projects other than Qualified Housing Projects if (1) a post-secondary Educational Institution files a statement of termination with the Department and another <u>pPost-sSecondary</u> Educational Institution or Institutions have not been substituted or obligated to meet the requirements of this section; or (2) the owner of the real property or the post-secondary Educational Institution fails to file a statement of termination and fails to meet the requirements for a Student Housing project, then within not more than one year of a Notice Of Violation issued by the Planning Department;
- If units in a Student Housing project become subject to the Inclusionary Housing Ordinance then the owner of those units shall (1) pay the Affordable Housing Fee plus interest from the date the project received its first construction document for the project if there is no evidence the Project ever qualified as Student Housing or, if Student Housing was provided and occupied, then the Affordable Housing Fee with no interest is due on the date the units were no longer occupied by qualifying households and interest would accrue from that date if the fee is not paid; or (2) provide the required number of on-site affordable units required at time of original project approval and that those units shall be subject to all of the requirements of this Program. In this event, the owner of the real property shall record a new

1	NSR providing that the designated units must comply with all of the requirements of this
2	Program.
3	- The <u>pP</u> ost-s <u>S</u> econdary Educational Institution is required to report annually

- The <u>PPost-sSecondary</u> Educational Institution is required to report annually as required in <u>sSubsection</u> (C) above;
- The City may commence legal action against the owner and/or Ppost
 Secondary Educational Institution to enforce the NSR and the terms of Article IV of the

 Planning Code and Planning Code Section 415 et seq. if it determines that the project no

 longer meets the requirements for a Student Housing project; and
 - The Student Housing project may be inspected by any City employee to determine its status as a Student Housing project and its compliance with this Section at any time upon at least 24 hours' prior notice to the owner of the real property or to the master lessee.
 - (d) For projects that have received a first site or building permit prior to the effective date of Section 415.1 *et seq.*, the requirements in effect prior to the effective date of Section 415.1 *et seq.* shall apply.
 - (e) In November, 2012 the voters amended the Charter by adopting Proposition C "The Affordable Housing Trust Fund and Housing Production Incentives" which is, in part, codified as Charter Section 16.110 ("Proposition C"). To the extent that there is any inconsistency between the provisions of Proposition C and Sections 415 *et seq.* or any other Planning Code provisions, the provisions of Proposition C shall control.

21 SEC. 417.2. DEFINITIONS.

- 22 See Section 401 of this Article.
- 23 "Gross <u>sSquare <u>fF</u>ootage" shall have the meaning set forth in Section 102.9.</u>
- 24 "Eastern Neighborhood Controls" shall have the meaning set forth in Section 175.6(c)(1).
- 25 Application.

4

9

10

11

12

13

14

15

16

17

18

19

1	(1) No sign shall project beyond a street property line or legislated setback line,
8	or into a required front setback area.
9	(2) No sign shall have or consist of any moving, rotating or otherwise animated
10	part, or (if permitted to be illuminated) any flashing, blinking, fluctuating or otherwise animated
11	light.
12	(3) No roof sign, wind sign, or general advertising sign shall be permitted.
13	(4) No sign shall extend above the roofline of a building to which it is attached,
14	or above a height of 12 feet.
15	(b) Signs for Uses Permitted in Residential and Residential Enclave Districts. The
16	following types of signs, subject to the limitations prescribed for them, shall be the only signs
17	permitted for uses authorized as principal or conditional uses in R and RED Districts, except
18	that signs for any commercial establishments so authorized in RC Districts shall be subject to
19	the limitations of Paragraph (c) (3) below.
20	(1) One nonilluminated or indirectly illuminated nameplate for each street
21	frontage of the lot, not exceeding a height of 12 feet, and having an area not exceeding one
22	square foot in RH Districts or two square feet in RM or RED Districts.
23	(2) One identifying sign for each street frontage of the lot, not exceeding a
24	height of 12 feet, and meeting the following additional requirements:
25	(A) In RH Districts: nonilluminated or indirectly illuminated only;
	maximum area 12 square feet; Supervisor Wiener BOARD OF SUPERVISORS Page 408

Section 6. Article 6 of the Planning Code is hereby amended by amending Sections

Signs in Residential and Residential Enclave Districts, other than those signs exempted by

606 and 607.1, and deleting Sections 607.3, 607.4, and 608.10, to read as follows:

Section 603 of this Code, shall conform to the following provisions:

(a) General Provisions for All Signs.

SEC. 606. RESIDENTIAL DISTRICTS.

1

2

3

4

5

6

1	(B) In RM, RTO or RED Districts: maximum area eight square feet if
2	directly illuminated, and 20 square feet if nonilluminated or indirectly illuminated.

- (C) In RTO Districts: nonilluminated or indirectly illuminated only; maximum area 12 square feet; signage related to commercial uses permitted under Sections 209.8(e) and 230 is regulated according to the provisions described in Section 230.
- (3) <u>Sale or Lease Signs.</u> One temporary nonilluminated or indirectly illuminated sale or lease sign for each street frontage of the total parcel involved, not exceeding a height of 24 feet if freestanding and not above the roofline if attached to a building, and having an area not exceeding six square feet for each lot or for each 3,000 square feet in such total parcel, whichever ratio permits the larger area, provided that no such sign shall exceed 50 square feet in area and any such sign exceeding 18 square feet in area shall be set back at least 25 feet from all street property lines. Any sale or lease sign shall be removed within seven days following removal of the property from the market.
- (4) <u>Construction Signs</u>. Temporary nonilluminated signs of persons and firms connected with work on buildings under actual construction or alteration, giving their names and information pertinent to the project, not exceeding a height of 12 feet, with the combined area of all such signs not to exceed 10 square feet for each street frontage of the project.
- (c) <u>Business Signs for Limited Commercial Uses.</u> For Limited Commercial Uses, as <u>described in Section 186 of this Code</u>, and for Limited Corner Commercial Uses, as permitted by <u>Section 231</u>, the following controls shall apply:
- (1) Wall Signs. One wall sign is permitted for each street frontage occupied by the use, placed flat against the wall that faces such street and not located above the ground floor. Such sign shall not exceed an area of one square foot for each linear foot of street frontage occupied by the building or part thereof that is devoted to the commercial use or 50 square feet per street frontage, whichever is less. Any such sign may be nonilluminated or indirectly illuminated.

1	(2) Window Signs. Window signs, limited to signs painted or similarly applied directly
2	on the surface of the window glass, are permitted. The total area of all window signs, as defined in
3	Section 602.1(b), shall not exceed one-quarter the area of the window on which the signs are located.
4	Such signs may be nonilluminated or indirectly illuminated.
5	(3) Projecting Signs. The number of projecting signs shall not exceed one per business.
6	The area of such sign, as defined in Section 602.1(a), shall not exceed six square feet. The height of
7	such sign shall not exceed 14 feet, or the height of the lowest residential windowsill above the
8	commercial use, whichever is lower. No part of the sign shall project more than 75 percent of the
9	horizontal distance from the street property line to the curbline, or four feet, whichever is less. Any
10	such sign may be nonilluminated or indirectly illuminated.
11	(4) Signs on Awnings. Sign copy may be located on permitted awnings in lieu of wall
12	signs and projecting signs. The area of such sign copy as defined in Section 602.1(c) shall not exceed
13	20 square feet per business. Such sign copy may be nonilluminated or indirectly illuminated.
14	(5) Illumination. Any illumination permitted for signs covered by this Subsection (c)
15	shall be extinguished at all times when the commercial use is not open for business.
16	(d) Signs for Other Nonconforming Uses. Signs for any use in an R District which is
17	nonconforming under the provisions of Sections 180 through 187 of this Code, or which is given
18	conditional use status under said sections, shall be subject to the provisions of this Subsection (c),
19	except that any such use that would first be permitted as either a principal or a conditional use in some
20	other R District under Article 2 of this Code, other than an RC District, shall be subject to the
21	provisions of Subsection 606(b) above. Any illumination permitted for signs covered by this
22	Subsection $\frac{(c)}{(d)}$ shall be extinguished at all times when the nonconforming use is not open
23	for business.
24	(1) Automobile Service Stations. The following business signs are permitted
25	for an automobile service station. Any such signs may be nonilluminated or indirectly or

directly illuminated. *Directly illuminated signs may be illuminated only during open business hours.*

(A) A maximum of two oil company signs, which shall not extend more
than 10 feet above the roofline if attached to a building, or exceed a height of 24 feet if
freestanding. The area of any such sign shall not exceed 180 square feet, and along each
street frontage all parts of such a sign or signs that are within 10 feet of the street property line
shall not exceed 80 square feet in area. The areas of other permanent and temporary signs
as covered in Subparagraph $606(e)(d)(1)(B)$ below shall not be included in the calculation of
the areas specified in this Subparagraph.

- (B) Other Permanent and Temporary Signs Customarily Incidental to the Service Station Business. No such sign shall extend above the roofline if attached to a building, or exceed a height of 12 feet if freestanding. The area of such signs shall not exceed 20 square feet for each such sign or a total of 80 square feet for all such signs on the premises.
- (2) **Open Land Uses.** If there is no building with more than 50 square feet of floor area involved in the use, one business sign is permitted for each street frontage occupied by such use, not exceeding a height of 12 feet and having an area not exceeding one square foot for each foot of such street frontage. The total area of all signs for such a use shall not exceed 50 square feet. Any such sign may be nonilluminated or indirectly illuminated.
- (3) **Other Uses.** For a use not listed in *Subsections Paragraph* 606(c)(1) or 606(c)(2)(d) above, one business sign is permitted for each street frontage occupied by the use, placed flat against the wall that faces such street and not located above the ground floor. Such sign shall not exceed an area of <u>one</u> two square feet for each foot of street frontage occupied by the building or part thereof that is devoted to the nonconforming use. The total area of all signs for such a use shall not exceed 100 square feet. Any such sign may be nonilluminated or indirectly illuminated. *In RM, RED and RC Districts, any such sign may be*

SEC. 607.1. NEIGHBORHOOD COMMERCIAL AND RESIDENTIAL-COMMERCIAL DISTRICTS.

Signs located in Neighborhood Commercial Districts shall be regulated as provided herein, except for those signs which are exempted by Section 603 of this Code or as more specifically regulated in a Special Sign District under Sections 608 et seq. In the event of conflict between the provisions of Section 607.1 and other provisions of Article 6, the provisions of Section 607.1 shall prevail in Neighborhood Commercial <u>and Residential-Commercial</u> Districts, provided, however, that with respect to properties also located in the Upper Market Special Sign District, the provisions of Section 608.16 of this Code shall prevail.

In each such Special Sign District, signs, other than those signs exempted by Section 603 of this Code, shall be subject to the special controls in Sections 608.1 through 608.16, respectively, in addition to all other or, if so expressly specified in those Sections in lieu of other applicable sign provisions of this Code. In the event of inconsistency with any other provision of Article 6, the most restrictive provision shall prevail unless this Code specifically provides otherwise.

- (a) **Purposes and Findings.** In addition to the purposes stated in Sections 101 and 601 of this Code, the following purposes apply to Neighborhood Commercial <u>and Residential-Commercial</u> Districts. These purposes constitute findings that form a basis for regulations and provide guidance for their application.
- (1) As Neighborhood Commercial <u>and Residential-Commercial</u> Districts change, they need to maintain their attractiveness to <u>residents</u>, customers and potential new businesses alike. Physical amenities and a pleasant appearance will profit both existing and new enterprises.
- (2) The character of signs and other features projecting from buildings is an important part of the visual appeal of a street and the general quality and economic stability of the area. Opportunities exist to relate these signs and projections more effectively to street

- design and building design. These regulations establish a framework that will contribute toward a coherent appearance of Neighborhood Commercial <u>and Residential-Commercial</u>

 Districts.
 - (3) Neighborhood Commercial <u>and Residential-Commercial</u> Districts are typically mixed use areas with commercial units on the ground or lower stories and residential uses on upper stories. Although signs <u>and other advertising devices</u> are essential to a vital commercial district, they should not be allowed to interfere with or diminish the livability of residential units within a Neighborhood Commercial District or in adjacent residential districts.
 - (4) The scale of most Neighborhood Commercial <u>and Residential-Commercial</u> Districts as characterized by building height, bulk, and appearance, and the width of streets and sidewalks differs from that of other commercial and industrial districts. Sign sizes should relate and be compatible with the surrounding district scale.
 - (b) **Signs or Sign Features Not Permitted in NC** <u>and RC</u> **Districts.** Roof signs as defined in Section 602.16 of this Code, wind signs as defined in Section 602.22 of this Code, and signs on canopies, as defined in Section 136.1(b) of this Code, are not permitted in NC <u>and RC</u> Districts. No sign shall have or consist of any moving, rotating, or otherwise physically animated part, or lights that give the appearance of animation by flashing, blinking, or fluctuating, except as permitted by Section 607.1(i) of this Code. In addition, all signs or sign features not otherwise specifically regulated in this Section 607.1 shall be prohibited.
 - (c) **Identifying Signs.** Identifying signs, as defined in Section 602.10, shall be permitted in all Neighborhood Commercial <u>and Residential-Commercial</u> Districts subject to the limits set forth below.
 - (1) One sign per lot shall be permitted and such sign shall not exceed 20 square feet in area. The sign may be a freestanding sign, if the building is recessed from the street property line, or may be a wall sign or a projecting sign. The existence of a freestanding identifying sign shall preclude the erection of a freestanding business sign on the same lot. A

- wall or projecting sign shall be mounted on the first-story level; a freestanding sign shall not exceed 15 feet in height. Such sign may be nonilluminated, indirectly illuminated, or directly illuminated.
 - (2) One sign identifying a shopping center or shopping mall shall be permitted subject to the conditions in Paragraph (1), but shall not exceed 30 square feet in area. Any sign identifying a permitted use listed in zoning categories .40 through .70 in Section 703.2(a) in an NC District shall be considered a business sign and subject to Section 607.1(f) of this Code. Such signs may be nonilluminated, indirectly illuminated, or directly illuminated during the hours of operation of the businesses in the shopping center or shopping mall.
 - (d) **Nameplates.** One nameplate, as defined in Section 602.12 of this Code, not exceeding an area of two square feet, shall be permitted for each noncommercial use in NC Districts.
 - (e) **General Advertising Signs.** General advertising signs, as defined in Section 602.7, shall, where permitted by the zoning controls for the individual NC districts, conform to the requirements of this subsection—are not permitted in Neighborhood Commercial and Residential—Commercial Districts, except in the Inner Sunset Neighborhood Commercial District where they are not permitted, as provided for below. In NC Districts where such signs are permitted, general advertising signs may be either a wall sign or freestanding, provided that the surface of any freestanding sign shall be parallel to and within three feet of an adjacent building wall. In either case, the building wall shall form a complete backdrop for the sign, as the sign is viewed from all points from a street or alley from which it is legible. No general advertising sign shall be permitted to cover part or all of any windows. Any extension of the copy beyond the rectangular perimeter of the sign shall be included in the calculation of the sign, as defined in Section 602.1(a) of this Code.
 - (1) NC-2, NCT-2, NC-S, and named NC and NCT Districts. No more than one general advertising sign shall be permitted per lot or in NC-S Districts, per district. Such sign shall not

exceed 72 square	feet in c	area nor	exceed .	12 feet	in height.	Such sign	n may	be either	nonillum	inated or
indirectly illumin	ated.									

- (2) NC-3 and NCT-3 Districts. No more than one general advertising sign not exceeding 300 square feet or two general advertising signs of 72 square feet each shall be permitted per lot. The height of any such sign shall not exceed 24 feet, or the height of the wall to which it is attached, or the height of the lowest of any residential windowsills on the wall to which it is attached, whichever is lower, if a wall sign, or the adjacent wall or the top of the adjacent wall if a freestanding sign, whichever is lower.
- (A) NC-3 and NCT-3 Districts. Signs may be either nonilluminated or indirectly illuminated.

11 ****

- (h) **Special Sign Districts.** Additional controls apply to certain Neighborhood Commercial *and Residential-Commercial* Districts that are designated as Special Sign Districts. Special Sign Districts are described within Sections 608.1 through 608.11 of this Code and with the exception of Sections 608.1, 608.2 and 608.11, their designations, locations and boundaries are provided on Sectional Map SSD of the Zoning Map of the City and County of San Francisco.
- (i) **Restrictions on Illumination.** Signs in Neighborhood Commercial *and Residential-Commercial* Districts shall not have nor consist of any flashing, blinking, fluctuating or otherwise animated light except those moving or rotating or otherwise physically animated parts used for rotation of barber poles and the indication of time of day and temperature, and in the following special districts, all specifically designated as "Special Districts for Sign Illumination" on Sectional Map SSD of the Zoning Map of the City and County of San Francisco.
- (1) **Broadway Neighborhood Commercial District.** Along the main commercial frontage of Broadway between west of Columbus Avenue and Osgood Place.

1	(2) NC-3. NC-3 District along Lombard Street from Van Ness Avenue to
2	Broderick Street.
3	(3) Notwithstanding the type of signs permissible under subparagraph (i), a
4	video sign is prohibited in the districts described in subparagraphs (1) and (2).
5	(j) Other Sign Requirements. Within Neighborhood Commercial and Residential-
6	Commercial Districts, the following additional requirements shall apply:
7	(1) Public Areas. No sign shall be placed upon any public street, alley, sidewalk, public
8	plaza or right-of-way, or in any portion of a transit system, except such projecting signs as are
9	otherwise permitted by this Code and signs, structures, and features as are specifically approved by the
10	appropriate public authorities under applicable laws and regulations not inconsistent with this Code
11	and under such conditions as may be imposed by such authorities.
12	(2) Maintenance. Every sign pertaining to an active establishment shall be adequately
13	maintained in its appearance. When the activity for which the business sign has been posted has ceased
14	operation for more than 90 days within the Chinatown Mixed Use Districts, all signs pertaining to that
15	business activity shall be removed after that time.
16	(3) (1) Temporary Signs. The provisions of Section 607.1(g) of this Code shall
17	apply.
18	(4) (2) Special Standards for Automotive Gas and Service Stations. The
19	provisions of Section 607.1(f)(4) of this Code shall apply.
20	SEC. 607.3. VAN NESS SPECIAL SIGN DISTRICT.
21	(a) General. Signs located within the Van Ness Special Use District, with the exception of the
22	Civic Center Special Sign District as shown in Sectional Map SSD, shall be regulated by the provisions
23	of Article 6 and those set forth below, except for those signs which are exempt pursuant to Section 603.
24	In the event of conflict between the provisions of this Section and those of Article 6, the provisions of
25	this Section shall prevail in the Van Ness Special Use District.

1	(b) Purposes. In addition to the purposes stated in Sections 101 and 601 of this Code, the
2	following purposes apply to the Van Ness Special Use District. These purposes constitute findings that
3	form a basis for regulations and provide guidance for their application.
4	(1) As Van Ness Avenue changes from an automotive oriented area to a mixed-use,
5	predominantly residential district, it needs to maintain its attractiveness to business customers and
6	residents alike. Physical amenities and a pleasant appearance will benefit both existing and new
7	enterprises.
8	(2) The character of signs and other features projecting from buildings is an important
9	part of the visual appeal of a street and the general quality and economic stability of the area.
10	Opportunities exist to relate these signs and projections more effectively to street design and building
11	design. These regulations establish a framework that will contribute toward a coherent appearance of
12	the Van Ness Special Use District.
13	(3) The Van Ness Special Use District is intended to be a mixed-use area with
14	commercial units on the ground or lower stories and residential uses on upper stories. Although signs
15	and other advertising devices are essential to a vital commercial district, they should not be allowed to
16	interfere with or diminish the livability of residential units within the Van Ness Special Use District or
17	in adjacent residential districts.
18	(4) The scale of the Van Ness Special Use District as characterized by building height,
19	bulk, and appearance, and by the width of streets and sidewalks, differs from that of other commercial
20	and industrial districts. Sign sizes should relate and be compatible with the surrounding district scale.
21	(c) Controls.
22	(1) Signs or Sign Features Not Permitted in the Van Ness Special Use District. Rooj
23	signs as defined in Section 602.16 are not permitted.
24	(2) Identifying Signs. Identifying signs, as defined in Section 602.10, shall be permitted
25	in the Van Ness Special Use District subject to the limits set forth below.

(A) An identifying sign shall not exceed 20 square feet in area. The sign may be
a wall sign or a projecting sign. A wall sign or projecting sign shall be mounted at or below the level of
the lowest residential windowsill or 25 feet, whichever is lower. Such sign may be nonilluminated,
indirectly illuminated, or directly illuminated. For the purposes of this Section, "wall signs" shall be
defined as signs placed flat against a building wall with its copy parallel to the wall to which it is
attached and not protruding more than the thickness of the sign cabinet.

(B) One name plate, as defined in Section 602.12, not exceeding an area of six square feet, shall be permitted for each resident and occupant of the building.

(3) General Advertising Signs. General advertising signs, as defined in Section 602.7, shall be permitted in the Van Ness Special Use Districts as provided below. General advertising signs may be either a wall sign or a freestanding sign, provided that the surface of any freestanding sign shall be parallel to and within three feet of an adjacent building wall. The building wall shall form a complete backdrop for the wall sign, as the sign is viewed from those points on a street or alley from which it is legible. Signs painted directly on a building wall shall be considered general advertising signs for the purposes of this Section. No general advertising sign shall be permitted to cover part or all of any window. No more than one general advertising sign of 300 square feet or two general advertising signs of 72 square feet each shall be permitted per lot. The height of any such sign shall not exceed 36 feet, or the height of the wall to which it is attached or before which it is placed, or the height of the lowest residential windowsill located on the wall to which the sign is attached or before which it is placed, whichever is lowest. Signs may be either non illuminated, directly or indirectly illuminated. All general advertising signs shall conform to the provisions of Section 5408 of the California Business and Professions Code, including the requirement that no advertising display shall be placed within 100 feet from another advertising display on the same side of Van Ness Avenue.

(4) Business Signs. Business signs, as defined in Section 602.3, shall be permitted subject to the following restrictions:

1	(A) Window Signs. The total area of any window sign, as defined in Section
2	602.1(b), shall not exceed 1/3 the area of the window on or in which the sign is located. Such signs may
3	be nonilluminated, indirectly illuminated, or directly illuminated. For purposes of this Section,
4	"window signs" shall be defined as signs placed directly on the surface of the glass inside the building.
5	(B) Wall Signs. The area of any wall sign shall not exceed three square feet per
6	foot of street frontage occupied by the building on which the sign is located. The height of any wall sign
7	shall not exceed 45 feet, or the height of the wall to which it is attached, or the height of the lowest of
8	any residential windowsill on the wall to which the sign is attached, whichever is lower. Such signs may
9	be nonilluminated, indirectly, or directly illuminated.
10	(C) Projecting Signs. The area of any projecting sign shall not exceed 36 square
11	feet. The height of the sign shall not exceed 24 feet, or the height of the wall to which it is attached, or
12	the height of the lowest of any residential windowsill on the wall to which the sign is attached,
13	whichever is lowest. No part of the sign shall project more than six feet from the property line. Such
14	signs may be nonilluminated, indirectly, or directly illuminated.
15	(D) Signs on Awnings and Marquees. Sign copy may be located on permitted
16	awnings and marquees in lieu of projecting signs. The area of such sign copy shall not exceed 60
17	square feet. Such sign copy may be nonilluminated, indirectly illuminated or directly illuminated.
18	(E) Freestanding Signs and Sign Towers. Freestanding signs and sign towers
19	shall not be permitted in the Van Ness Special Sign District except as provided in Section 606(c)(1).
20	(F) Automotive Gas and Service Stations. For automotive gas and service
21	stations, only the following signs are permitted:
22	(i) A maximum of two oil company signs, which shall not extend more
23	than 10 feet above the roof line if attached to a building, or exceed 24 feet in height if freestanding. The
24	area of any such sign shall not exceed 180 square feet. Along each street frontage, all parts of such a
25	sign or signs that are within 10 feet of the street property line shall not exceed 80 square feet in area.
	No such sign shall project more than five feet beyond any property line. The areas of other permanent

1	and temporary signs as covered in Subparagraph (ii) below shall not be included in the calculation of
2	the areas specified in this Subsection.
3	(ii) Other permanent and temporary signs customarily incidental to the
4	service station business, not to exceed 30 square feet in area for each such sign or a total of 180 square
5	feet for all such signs on the premises. No such sign shall extend above the roof line if attached to a
6	building, or in any case project beyond any street property line or building setback line.
7	(5) Temporary Signs. Temporary signs permitted in the Van Ness Special Use Distric
8	are sale or lease signs as defined in Section 602.17 and construction signs giving the names of person
9	and firms connected with work on buildings under actual construction or alteration and information
10	pertinent to the project. One sign per lot not exceeding 50 square feet shall be permitted and conform
11	to all regulations as set forth in Section 607(f). All temporary signs shall be promptly removed upon
12	removal of the property from the market or completion of the construction activity.
13	(6) Maintenance and Removal of Signs. Every business and identifying sign shall be
14	adequately maintained in its appearance, or else removed or obscured. When the business, service
15	industry, use or activity for which a business sign or identifying sign has been erected has ceased
16	operation on the premises, all such signs pertaining to such establishment shall be removed o
17	obscured within 180 days.
18	(7) Additional Controls. Additional sign controls apply to certain areas of the Van Nes
19	Special Use District designated as Special Sign Districts. Special Sign Districts are described within
20	Sections 608.1 through 608.11 of this Code and, with the exception of Sections 608.1, 608.2 and

608.11, their designations, locations and boundaries are provided on Sectional Map SSD of the Zoning

have all required permits but which do not comply with the controls for new signs established in

Section 607.3 of this Code shall be permitted to remain as nonconforming uses and shall be permitted

(8) Automotive sales and service signs within the Automotive Special Use District which

Map of the City and County of San Francisco.

21

22

23

24

	to modify the signage text to describe new automobile ownerships and dedictships that may becar from
2	time to time.
3	(d) Landmark Buildings. Notwithstanding any other provision of this Code to the contrary,
4	any sign which is presently located upon or was once located upon a structure within the Van Ness
5	Special Use District which is designated a landmark under Section 1004 may be replaced and/or
6	restored subject to the limits set forth below.
7	(1) The sign may not exceed the size, shape and number of the sign(s) being replaced
8	and/or restored.
9	(2) The sign may be a wall, projecting, or freestanding sign.
10	(3) The height of the sign may not exceed 80 feet from the sidewalk elevation.
11	(4) The sign must be in the same location of the sign being replaced and/or restored.
12	(5) The sign may not be located on the roof.
13	(6) The sign may not cover or partially block any window.
14	(7) The light of the sign may not be flashing, intermittent, or moving.
15	(8) The features of the sign including size, shape and illumination must be reviewed and
16	approved in accordance with the procedures for the application of a Certificate of Appropriateness
17	under Section 1006 of this Code and subject to the discretion of the City Planning Commission. Both
18	the Landmark Preservation Advisory Board and the City Planning Commission have the authority to
19	modify any features of the sign in order to preserve the historical nature of the building.
20	SEC. 607.4. NORTH OF MARKET RESIDENTIAL SPECIAL USE DISTRICT.
21	Signs located in the RC-4 portion of the North of Market Residential Special Use District shall
22	be regulated as provided herein, except for those signs which are exempted by Section 603 of this Code.
23	(a) Business Signs. Business signs, as defined in Section 602.3, shall be permitted subject to
24	the regulations set forth below:

(1) Window Signs. The total area of all window signs, as defined in Section 602.1(b),
shall not exceed 1/3 of the area of the window on or in which the signs are located. Such signs may be
nonilluminated, indirectly illuminated, or directly illuminated.

- (2) Wall Signs. The area of all wall signs shall not exceed three square feet per foot of street frontage occupied by the use measured along the wall to which the signs are attached, or 150 square feet for each street frontage, whichever is less. The height of any wall sign shall not exceed 24 feet, or the height of the wall to which it is attached, or the height of the lowest of any residential windowsill on the wall to which the sign is attached, whichever is lower. Such signs may be nonilluminated, indirectly, or directly illuminated.
- (3) Projecting Signs. The number of projecting signs shall not exceed one per business. The area of such sign, as defined in Section 602.1(a), shall not exceed 32 square feet. The height of the sign shall not exceed 24 feet, or the height of the wall to which it is attached, or the height of the lowest of any residential windowsill on the wall to which the sign is attached, whichever is lower. No part of the sign shall project more than 75 percent of the horizontal distance from the street property line to the curbline, or six feet, six inches, whichever is less. Such signs may be nonilluminated, indirectly, or directly illuminated.
- (4) Sign Copy on Awnings and Marquees. Sign copy may be located on permitted awnings or marquees in lieu of projecting signs. The area of such sign copy, as defined in Section 602.1(c), shall not exceed 40 square feet. Such sign copy may be nonilluminated, or indirectly illuminated.
- (5) Freestanding Signs and Sign Towers. With the exception of automotive service station signs, which are permitted subject to the provisions of Section 606(c)(1) of this Code, one freestanding sign or sign tower per lot shall be permitted in lieu of a projecting sign if the building or buildings are recessed from the street property line. The existence of a freestanding business sign shall preclude the erection of a freestanding identifying sign on the same lot. The area of such freestanding sign or sign tower, as defined in Section 602.1(a), shall not exceed 30 square feet, nor shall the height Supervisor Wiener

1	of the sign exceed 24 feet. No part of the sign shall project more than 13 percent of the nortzontal
2	distance from the street property line to the curbline, or six feet, whichever is less. Such signs may be
3	nonilluminated or indirectly illuminated, or during business hours, may be directly illuminated.
4	(b) Nameplates. One nameplate, as defined in Section 602.12 of this Code, not exceeding an
5	area of two square feet, shall be permitted for each non-commercial use.
6	(c) Identifying Signs. Identifying signs, as defined in Section 602.10, shall be permitted subject
7	to the following regulations:
8	(1) One sign per lot shall be permitted and such sign shall not exceed 20 square feet in
9	area. The sign may be a freestanding sign, if the building is recessed from the street property line, or
10	may be a wall sign or a projecting sign. The existence of a freestanding identifying sign shall preclude
11	the erection of a freestanding business sign on the same lot. A wall or projecting sign shall be mounted
12	on the first-story level; a freestanding sign shall not exceed 15 feet in height. Such sign may be
13	nonilluminated, indirectly illuminated, or directly illuminated.
14	(d) Signs or Sign Features Not Permitted in the North of Market Residential Special Use
15	District. Roof signs as defined in Section 602.16 of this Code, wind signs as defined in Section 602.22
16	of this Code and general advertising signs as defined in Section 602.7 are not permitted. In addition, no
17	sign shall have or consist of any moving, rotating, or otherwise physically animated part or any lights
18	that give the appearance of animation by flashing, blinking or fluctuating. All signs or sign features not
19	otherwise specifically regulated in this Section shall be prohibited.
20	SEC. 608.10. ON AND NEAR MARKET STREET FROM THE CENTRAL SKYWAY OVERPASS
21	TO DIAMOND STREET.
22	There shall be a special sign district known as the Upper Market Special Sign District in the
23	vicinity of Market Street from the Central Skyway overpass to Diamond Street as designated on
24	Sectional Map SSD of the Zoning Map of the City and County of San Francisco. The original copy of

said Sectional Map with this Special Sign District indicated thereon is on file with the Clerk of the

1	Board of Supervisors under File No. 324-76-2. With respect to said Special Sign District, the following
2	regulations shall apply:
3	(a) Purposes and Findings. In addition to the purposes stated in Sections 101 and 601 of this

(a) Purposes and Findings. In addition to the purposes stated in Sections 101 and 601 of this Code, the following purposes apply to the Upper Market Special Sign District. These purposes constitute findings that form a basis for these regulations and provide guidance for their application.

(1) In November 1962, the electorate of San Francisco voted approval of an investment in a City and regional rapid transit system that will runs_beneath Market Street, including a city subway along Upper Market. In June 1968, the electorate approved a bonded indebtedness of \$24,500,000, including payment for reconstruction and improvement of Market Street from the Central Skyway overpass to the vicinity of Castro Street. The street is being rebuilt at public expense, with special paving, furnishings and landscaping. When rebuilt, this portion of Market Street will have heavy concentrations of pedestrians, and will increase in importance as a_transit and shopping corridor. It is a purpose of the Upper Market Special Sign District to further this public endeavor.

(2) As the street is rebuilt, the area is attracting and will continue to attract investments, development and design efforts in reliance upon the promise of a street of high quality. Both existing and new enterprises will be strengthened by the high standards of their environment and by the joint efforts of owners and business people.

(3) The character of signs along the street and of other features projecting from buildings is especially significant to street appearance and to the general quality and economic stability of the area. Opportunities exist to relate these signs and projections more effectively to the street design and to the design of buildings, and it is a purpose of these regulations to set a framework that will contribute toward those ends.

(4) The standards established by these regulations are reasonable standards related to the unique nature of the Upper Market area and to its present and future needs. Where removal or alteration of existing signs is required, the periods for removal or alteration allow adequate time for amortization of the signs, consistent with other improvements along the street. The removal or Supervisor Wiener

1	alteration will	help to	promote	<i>equality</i>	among	establishments,	adding	greater	-significance	to	the
2	improvement ef	forts.									

(5) The standards established by these regulations are deemed to be minimum requirements, forming a basic framework for development and remodeling. They are not intended in any way to preclude further design refinement or review by individuals or duly constituted organizations which might consider more restrictive requirements as to any aspects limited herein, or as to additional aspects such as materials, color, graphics, types of representation, relationship of signs to one another and to architectural features, or the general quality of design. It is anticipated that private efforts along such lines will and should be made for the further improvement of the Upper Market area.

(b) General Advertising Signs. Except as specified in Subsection 608.10(f) below:

- (1) No general advertising sign shall be permitted at any location within said Special Sign District; and
- (2) No general advertising sign shall be located within 200 feet of said Special Sign District, if any portion of a face of such sign would be visible from any point on a street, alley or plaza within the Special Sign District.
- (c) Roof Signs. Notwithstanding the exceptions stated in Subsection 607(b) of this Code, no roof sign shall be permitted within said Special Sign District.

(d) **Projection of Signs and Other Features.** Within said Special Sign District:

- (1) No projection shall exceed a horizontal distance of six feet beyond any street property line. This limitation shall apply to signs and to all other features including but not limited to marquees, awnings and canopies, with the sole exception of flagpoles for flags of any nation or political subdivision.
- (2) Projecting signs for each establishment shall be limited to one sign on each street frontage occupied by the establishment, in addition to any signs that are placed flat upon or otherwise integrated in the design of marquees and awnings.

1	(e) Height and Extension Above Koojiine. Within said Special Sign District, all of the
2	following limitations shall apply:
3	(1) Notwithstanding the exceptions stated in Subsection 607(g) of this Code, no sign
4	attached to a building shall extend or be located above the roofline of the building to which it is
5	attached.
6	(2) A projecting sign attached to a building with lettering or other inscription arranged
7	in a vertical manner shall have a maximum height of 50 feet or the roofline of the building to which it is
8	attached, whichever is the lesser.
9	(3) Except as provided in Paragraph 608.10(e)(5) below, all other signs attached to e
10	building shall be located no higher than the windowsill level of the lowest story (if any) that has e
11	window or windows on the building facade on which the signs are placed, exclusive of the ground story
12	and mezzanine, provided that no such sign shall in any case exceed a height of 50 feet or the roofline of
13	the building to which it is attached, whichever is the lesser.
14	(4) In addition, except as provided in Paragraph 608.10(e)(5) below, uniformity of
15	height shall be maintained in both the upper and lower edges of signs placed flat upon or essentially
16	parallel to each facade of a single building.
17	(5) As to the requirements of Paragraphs 608.10(e)(3) and (4) above, deviation from
18	the requirements may be permitted to the extent an alternative placement of signs is made necessary by
19	the location of arches, entrances and other architectural features, as determined by the Zoning
20	Administrator, or for the purpose of installing special lighting effects and temporary holiday
21	decorations.
22	(6) The maximum height for freestanding signs shall be 24 feet.
23	(f) Public Areas. No sign or other structure or feature shall be placed upon any public street
24	alley or public plaza, or in any portion of a transit system, except such signs, structures and features as
25	are specifically approved by the appropriate public authorities under applicable laws and regulations

not inconsistent with this Code and under such conditions as may be imposed by such authorities.

1	o the extent an alternative placement of signs is made necessary by the location of arches, entrances
2	and other architectural features, as determined by the Zoning Administrator, or for the purpose of
3	installing special lighting effects and temporary holiday decorations.
4	(6) The maximum height for freestanding signs shall be 24 feet.
5	(f) Public Areas. No sign or other structure or feature shall be placed upon any public street,
6	alley or public plaza, or in any portion of a transit system, except such signs, structures and features as
7	are specifically approved by the appropriate public authorities under applicable laws and regulations
8	not inconsistent with this Code and under such conditions as may be imposed by such authorities.
9	
10	Section 7. Article 7 of the Planning Code is hereby amended by adding Section 701.3
11	and amending Section 799, to read as follows:
12	SEC. 701.3. REFERENCES TO ARTICLES 1 & 2 (TEMPORARY).
13	Articles 1 and 2 of this Code are in the process of a significant reorganization. As a result,
14	some references to Articles 1 and 2 have not yet been modified. The following references in this
15	Section of the Code are amended as follows:
16	102.8 shall refer to Section 102, Family
17	102.9 shall refer to Section 102, Gross Floor Area Ratio
18	102.10 shall refer to Section 102, Occupied Floor Area
19	102.11 shall refer to Section 102, Floor Area Ratio
20	102.12, shall refer to Section 102, Height (of a building)
21	102.18, shall refer to Section 102, One Ownership
22	102.35(a), shall refer to Section 102, Neighborhood Agriculture
23	102.35 (b) shall refer to Section 102, Large Scale Urban Agriculture.
24	Any other discrepancy between an Article 1 or 2 references in this Section of the Code and the
25	actual or intended reference shall be arbitrated by the Zoning Administrator on a case-by-case basis.

SEC. 799. OTHER APPLICABLE SECTIONS OF THE PLANNING CODE.

1	Reference should be made to other sections which also apply to Neighborhood	
2	Commercial Districts. These sections and their titles are listed below.	
3	* * * *	
4	General Provisions	
5	Section 101	Purposes
6	Section 101.1	General Plan Consistency and Implementation
7	Section 109	Severability
8	Definitions	
9	Sections 102-102.25	Definitions
10	* * * *	
11	Uses	
12	Section 201	Classes of Use Districts
13	Section 202	Uses Permitted by This Code
14	<u>Section 202.1</u>	Zoning Control Tables
15	Section 202.2	Operating Conditions
16	Section 202.3	Limitation on Change in Use or Demolition of General Grocery Store Use
17	Section 202.4	Limitation on Change in Use or Demolition of Movie Theater Use
18	Section 202.5	Conversion of Automotive Service Stations
19	Section 202.6	<u>Live/Work Units</u>
20	Section 203	Effect on Certain Public Services
21	Section 204	Accessory Uses, General
22	Section 204.1	Accessory Uses for Dwellings in All R and NC Districts
23	Section 204.4	Dwelling Units Accessory to Other Uses
24	Section 204.5	Parking and Loading as Accessory Uses
25	Section 205	Temporary Uses, General
	Section 205.1	Temporary Uses, Sixty-day Limit
	Supervisor Wiener BOARD OF SUPERVISORS	Page 428

1	Section 205.2	Temporary Uses, Two-year Limit
2	Section 207.1	Rules for Calculation of Dwelling Unit Densities
3	Section 207.4	Density of Dwelling Units in Neighborhood Commercial Districts
4	Section 208	Density Limitations for Group Housing
5	Section <u>211</u> 234	P (Public) Districts
6	Section <u>211.1</u> <u>234.1</u>	Principal Uses Permitted, P Districts
7	Section <u>211.2</u> <u>234.2</u>	Conditional Uses, P Districts
8	Section 235	Special Use Districts
9	* * * *	
10	Section 8. Article 8	of the Planning Code is hereby amended by adding Section 801.2
11	and amending Sections 803	s.5 and 899, to read as follows:
12	SEC. 801.2. REFERENCES	TO ARTICLES 1 & 2 (TEMPORARY).
13	Articles 1 and 2 of this	Code are in the process of a significant reorganization. As a result, some
14	references to Articles 1 and 2	have not yet been modified. The following references in this Section of
15	the Code are amended as follo	<u>ws:</u>
16	102.8 shall refer to Sec	tion 102, Family
17	102.9 shall refer to Sec	tion 102, Gross Floor Area Ratio
18	102.10 shall refer to Se	ection 102, Occupied Floor Area
19	102.11 shall refer to Se	ection 102, Floor Area Ratio
20	102.12, shall refer to S	ection 102, Height (of a building)
21	102.18, shall refer to S	ection 102, One Ownership
22	102.35(a), shall refer to	o Section 102, Neighborhood Agriculture
23	<u>102.35 (b) shall refer to</u>	Section 102, Large Scale Urban Agriculture.
24	209.5(a) & (b) shall rej	fer to Section 102, Entertainment and Recreation, Non-Commercial
25	209.9(f) and (g) shall r	efer to Section 102, Live/Work Unit
	221(c) shall refer to Se	ction 102, Community Facility

1	221(d) shall refer to Section 102, Arts Activities.		
2	221(f) shall refer to Section 102, Entertainment, General		
3	224 shall refer to Section 102, Animal Hospital, Cat Boarding, and Kennel		
4	225 shall refer to Section 102, Storage Yard, Wholesale Sales, and Wholesale Storage		
5	226 shall refer to Section 102, Industrial Use		
6	227(a) shall refer to Section 102, Greenhouse.		
7	227(c) shall refer to Section 102, Mortuary		
8	227(h) shall refer to Section 102, Commercial Wireless Telecommunication Facility		
9	Any other discrepancy between an Article 1 or 2 references in this Section of the Code and the		
10	actual or intended reference shall be arbitrated by the Zoning Administrator on a case-by-case basis.		
11	SEC. 803.5. GOOD NEIGHBOR POLICIES GOVERNING USES IN MIXED USE		
12	DISTRICTS.		
13	(a) Eating and Drinking Uses Bars and Restaurants in the Eastern Neighborhoods Mixed		
14	Use Districts and South of Market Mixed Use Districts. Within the Eastern Neighborhoods Mixed		
15	Use Districts and South of Market Mixed Use Districts, the Operating Conditions of Section 202.2(a)		
16	shall apply to all Eating and Drinking Uses. bars and restaurants, permitted pursuant to Sections 813		
17	through 818, and 840 through 843 of this Code, shall not be allowed except on conditions which, in the		
18	judgment of the City agency, board or commission which last exercises jurisdiction to apply this Code		
19	to a proposed such use, are reasonably calculated to insure that:		
20	(1) the quiet, safety and cleanliness of the premises and its adjacent area are		
21	maintained;		
22	(2) adequate off-street parking is provided, for which purpose the agency, board or		
23	commission may require parking in excess of that required under the provisions of Section 150(c) of		
24	this Code and may include participation in a South of Market Parking Management Program if and		
25	when such a program exists ;		
	(3) proper and adequate storage and disposal of debris and garbage is provided;		

1	(4) noise and o	dors are contained within the premises so as not to be a nuisance to	
2	neighbors; and		
3	(5) sufficient toilet facilities are made accessible to patrons, including persons waiting		
4	to enter the establishment.		
5	* * * *		
6	SEC. 899. OTHER APPLIC	CABLE SECTIONS OF THE PLANNING CODE.	
7	Certain sections of the Plan	ning Code in Articles other than this Article also apply to Mixed	
8	Use Districts. Such sections	s and their titles are listed below. The following listing is set forth	
9	for convenience; in the ever	nt of any omission of a provision, that provision shall nevertheless	
10	still apply.		
11	General Provisions		
12	Section 101	Purposes	
13	Section 101.1	General Plan Consistency and Implementation	
14	Section 109	Severability	
15	Definitions		
16	Sections 102-102.28	Definitions	
17	* * * *		
18	Parking		
19	Section 150	Off-Street Parking and Loading Requirements	
20	Section 151. <u>1</u>	Schedule of Permitted Required Off-Street Parking Spaces in	
21	Section 131 <u>.1</u>	Specified Districts	
22	Section 152	Schedule of Required Off-Street Freight Loading Spaces	
23	Section 153	Rules for Calculation of Required Spaces	
24	Section 154	Minimum Dimensions for Required Off-Street Parking and Loading	
25	Section 194	Spaces	
	Section 155	General Standards as to Location and Arrangement of Off-Street	
	Supervisor Wiener BOARD OF SUPERVISORS	Page 431	

1		Parking and Loading Spaces
2	Sections 155.1 to 155.5	Bicycle Parking Requirements
3	Section 156	Parking Lots
4	Caption 457	Conditional Use Applications for Parking Exceeding Accessory
5	Section 157	Amounts
6		
7	Section 159	Required Off-Street Parking Not on the Same Lot as Structure or
8		Use Served
9	Section 160	Collective Provision and Joint Use of Required Off-Street Parking
10	Section 161	Exemptions from Off-Street Parking, Freight Loading
11	Section 163	Transportation Management Programs
12	* * * *	
13	Uses	
14	Section 201	Classes of Use Districts
15	Section 202	Uses Permitted By This Code
16	<u>Section 202.1</u>	Zoning Control Tables
17	<u>Section 202.2</u>	Operating Conditions
18	Section 202.3	Limitation on Change in Use or Demolition of General Grocery Store
19	Section 202.5	<u>Use</u>
20	<u>Section 202.4</u>	Limitation on Change in Use or Demolition of Movie Theater Use
21	<u>Section 202.5</u>	Conversion of Automotive Service Stations
22	<u>Section 202.6</u>	<u>Live/Work Units</u>
23	Section 203	Effect on Certain Public Services
24	Section 204	Accessory Uses, General
25	<u>Section 204.1</u>	Accessory Uses for Dwellings in All Districts
	Section 204.4	Dwelling Units Accessory to Other Uses
	Supervisor Wiener BOARD OF SUPERVISORS	Page 432

1	Section 204.5	Parking and Loading as Accessory Uses
2	Sections 205-205.3	Temporary Uses
3	Section 207.1	Rules for Calculation of Dwelling Unit Densities
4	Section 207.5	Density of Dwelling Units in Mixed Use Districts
5	Section 208	Density Limitations for Group Housing
6	Section 233	Live/Work Units
7	Section <u>211.2</u> 234.2	Conditional Uses, P Districts
8	Section 235	Special Use Districts
9	* * * *	
10		
11	Section 9. Effective	e Date. This ordinance shall become effective 30 days after
12	enactment. Enactment occ	curs when the Mayor signs the ordinance, the Mayor returns the
13	ordinance unsigned or doe	es not sign the ordinance within ten days of receiving it, or the Board
14	of Supervisors overrides the	ne Mayor's veto of the ordinance.
15	Section 10. Scope	of Ordinance. In enacting this ordinance, the Board of Supervisors
16	intends to amend only thos	se words, phrases, paragraphs, subsections, sections, articles,
17	numbers, punctuation mar	ks, charts, diagrams, or any other constituent parts of the Municipal
18		
19		
20		
21		
22		
23		
24		
25		

1	Code that are explicitly shown in this ordinance as additions, deletions, Board amendment
2	additions, and Board amendment deletions in accordance with the "Note" that appears under
3	the official title of the ordinance.
4	
5	APPROVED AS TO FORM:
6	DENNIS J. HERRERA, City Attorney
7	By:
8	JUDITH A. BOYAJIAN Deputy City Attorney
9	n:\legana\as2015\1400338\00983317.docx
10	
11	
12	
13	
14	
15	
16	
17	
18	
19	
20	
21	
22	
23	
24	
25	