FILE NO. 141253

AMENDED IN BOARD 2/3/15 ORDINANCE NO.

1	[Planning Code - Consolidate Definitions, Reorganize Article 2, and Make Other Nonsubstantive Changes to Update, Clarify, and Simplify Code Language]
2	
3	Ordinance amending the Planning Code to consolidate definitions into Section 102,
4	reorganize Article 2 to create Zoning Control Tables, and make nonsubstantive
5	changes to various sections in Articles 1, 2, 3, 4, 6, 7 and 8 in order to update, clarify,
6	and simplify Code language; affirming the Planning Department's California
7	Environmental Quality Act determination and making findings of consistency with the
8	General Plan and the eight priority policies of Planning Code Section 101.1.
9	NOTE: Unchanged Code text and uncodified text are in plain Arial font. Additions to Codes are in <i>single-underline italics Times New Roman font</i> .
10	Deletions to Codes are in <u>strikethrough italics Times New Roman font</u> . Board amendment additions are in <u>double-underlined Arial font</u> .
11	Board amendment deletions are in strikethrough Arial font. Asterisks (* * * *) indicate the omission of unchanged Code
12	subsections or parts of tables.
13	
14	Be it ordained by the People of the City and County of San Francisco:
15	
16	Section 1. Findings.
17	(a) The Planning Department has determined that the actions contemplated in this
18	ordinance comply with the California Environmental Quality Act (California Public Resources
19	Code Sections 21000, et seq.). The Board of Supervisors hereby affirms this determination.
20	Said determination is on file with the Clerk of the Board of Supervisors in File No. 141253 and
21	is incorporated herein by reference.
22	(b) On November 20, 2014, the Planning Commission, in Resolution No. 19280,
23	adopted findings that the actions contemplated in this ordinance are consistent, on balance,
24	with the City's General Plan and eight priority policies of Planning Code Section 101.1. The
25	

Board adopts these findings as its own. A copy of said Resolution is on file with the Clerk of
 the Board of Supervisors in File No. 141253 and is incorporated herein by reference.

3 (c) Pursuant to Planning Code Section 302, this Board finds that these Planning Code
4 amendments will serve the public necessity, convenience, and welfare for the reasons set
5 forth in Planning Commission Resolution No. 19280 and the Board incorporates such reasons
6 herein by reference.

Section 2. Article 1 of the Planning Code is hereby amended by adding Section 186.3,
revising Sections 102 through 102.37, 121.9, 124, 127, 128, 136, 136.1, 145.1, 145.4, 151.1,
155, 156, 159, 168, 178, 179.1, 181, 182, 183, 184, 186.1, 187.1, and 187.2, and deleting
Sections 121.5, 121.8, 136.2, 136.3, and 175.7, to read as follows:

11 SEC. 102. DEFINITIONS.

12 For the purposes of this Code, certain words and terms used herein are defined as set 13 forth in this and the following sections. Additional definitions applicable to Article 7, 14 Neighborhood Commercial Districts, and to Article 9, Mission Bay Districts, are set forth in Section 790. Additional definitions applicable only to Article 8, Mixed Use Districts, are set 15 forth in Section 890. Additional definitions applicable only to the Bernal Heights Special Use 16 17 District are set forth in Section 242. Additional definitions applicable only to Article 9, Mission 18 Bay Districts, are set forth in Section 996. All words used in the present tense shall include the 19 future. All words in the plural number shall include the singular number, and all words in the 20 singular number shall include the plural number, unless the natural construction of the 21 wording indicates otherwise. The word "shall" is mandatory and not directory. Whenever any 22 of the following terms is used it shall mean the corresponding officer, department, board or

- 23
- 24
- 25

commission <u>or its successor</u> of the City and County of San Francisco, State of California, herein
referred to as the City: Assessor, Board of Supervisors, <u>Planning</u> Department <u>of City Planning</u>,
Department of Public Works, Director of Planning, <u>City</u> Planning Commission, <u>or</u> Zoning
Administrator. In each case, the term shall be deemed to include an employee of any such
officer or department of the City who is lawfully authorized to perform any duty or exercise any
power as a representative or agent of that officer or department.

7 <u>A</u>

8 <u>Adjacent Building.</u> Generally, a building on a lot adjoining the subject lot along a side lot line.
 9 <u>Adult Business.</u> A Retail Sales and Service Use that includes the following: adult bookstore or
 10 <u>adult video store, as defined by Section 791 of the Police Code; adult theater, as defined by Section 791</u>

11 of the Police Code; and encounter studio, as defined by Section 1072.1 of the Police Code. Such use

12 *shall be located no less than 1,000 feet from another Adult Business use.*

- 13 SEC. 102.35. Urban <u>Agriculture</u>. Urban Agriculture shall be defined as follows: <u>A Use</u>
 14 <u>Category that includes Neighborhood Agriculture, Large-Scale Urban Agriculture, and Greenhouse.</u>
- 15 (b) Large-Scale Agriculture, Large-Scale Urban. An Agricultural Use that is characterized by

16 $T_{\underline{t}}$ he use of land for the production of food or horticultural crops to be harvested, sold, or 17 donated that occur: (1) (a) on a plot of land $t_{\underline{one}}$ acre or larger or (2) (b) on smaller parcels

that cannot meet the physical and operational standards for Neighborhood Agriculture. <u>This</u>

- 19 *use is subject to location and operational conditions outlined in Section 202.2(c) of this Code.*
- 20 (a) Neighborhood <u>Agriculture, Neighborhood.</u> A<u>n Agricultural</u> Use that occupies less than
 21 <u>I one</u> acre for the production of food or horticultural crops to be harvested, sold, or donated
 22 and complies with the controls and standards herein. The use includes, but is not limited to,
 23
- 24
- 25

1 home, kitchen, and roof gardens. Farms that qualify as Neighborhood Agricultural use may 2 include, but are not limited to, community gardens, community-supported agriculture, market

3 gardens, and private farms. Neighborhood Agricultural use may be principal or accessory use.

- *This use is subject to location and operational conditions outlined in Section 202.2(c) of this Code.* 4
- 5 Agriculture, Urban. Any subgrouping of Agricultural Uses that includes either Neighborhood 6 Agriculture or Large-Scale Urban Agriculture.
- 7 SEC. 102.1. Alley. A right-of-way, less than 30 feet in width, permanently dedicated to 8 common and general use by the public.
- 9 Ambulance Service. See Service, Ambulance.
- Animal Hospital. A Retail Sales and Service Use that provides medical care and accessory 10 11 boarding services for animals, not including a Kennel.
- 12 SEC. 102.2. Arts Activities and Spaces. Arts activities shall A Retail Entertainment, Arts 13 and Recreation Use that includes performance, exhibition (except exhibition of films), rehearsal, production, post-production and some schools of any of the following: Dance, music, dramatic 14 15 art, film, video, graphic art, painting, drawing, sculpture, small-scale glassworks, ceramics, textiles, woodworking, photography, custom-made jewelry or apparel, and other visual, 16 17 performance and sound arts and craft. It shall exclude accredited +Schools and accredited 18 *pP*ost-sSecondary *eE*ducational *iInstitutions* as defined by 209.3(k), 217(h), 790.50(c) and $\frac{890.50(c)}{10}$. It shall include commercial arts and art-related business service uses including, but 19 20 not limited to, recording and editing services, small-scale film and video developing and 21 printing; titling; video and film libraries; special effects production; fashion and photo stylists; 22 production, sale and rental of theatrical wardrobes; and studio property production and rental 23
- 24
- 25

companies. Arts spaces shall include studios, workshops, *galleries, museums,* archives and
 theaters, and other similar spaces customarily used principally for arts activities, exclusive of <u>a</u>
 <u>Movie</u> *tTh*eaters subject to Section 221(d), dance halls subject to Section 221(f), <u>Amusement</u>
 <u>Enterprise, aA</u>dult <u>eE</u>ntertainment <u>subject to Section 221(k) of this Code</u>, and any other
 establishment where liquor is customarily served during performances.

- 6 <u>Automobile Assembly.</u> An Industrial Use that involves the assembly of parts for the purpose of 7 <u>manufacturing automobiles, trucks, buses, or motorcycles. This use is subject to operational and</u>
- 8 *location restrictions outlined in Section 202.2(d) of this Code.*
- 9 <u>Automobile Wrecking</u>. An Industrial Use that includes the storage of vehicles in not in

10 operational condition and/or sale of used automobile parts, or for the storage, dismantling, or

11 <u>abandonment of junk, automobiles, trailers, machinery or parts thereof. This use is subject to</u>

12 *operational and location restrictions outlined in Section 202.2(d) of this Code.*

- *Automobile Sale or Rental.* A Retail Automotive Use that provides vehicle sales or rentals
 within a building or on an open lot.
- 15 <u>Automotive Repair.</u> A Retail Automotive Use that provides any of the following automotive
- 16 <u>repair services, when conducted within an enclosed building having no openings, other than fixed</u>
- 17 <u>windows or exits required by law, located within 50 feet of any R District: minor auto repair, engine</u>
- 18 <u>repair, rebuilding, or installation of power train components, reconditioning of badly worn or damaged</u>
- 19 motor vehicles, collision service, or full body paint spraying. It may include other services for
- 20 *automobiles including, but not limited to, accessory towing, if all towed vehicles stored on the premises*
- 21 *are limited to those vehicles that are to be repaired on the premises.*
- 22
- 23
- 24
- 24
- 25

1	Automotive Service. A subgrouping of Retail Automotive Uses providing services for motor
2	vehicles that includes Automotive Gas Station, Automotive Service Station, Automotive Repair, and
3	Automotive Wash.
4	Automotive Service Station. A Retail Automotive Use that provides motor fuels and lubricating
5	oils directly into motor vehicles and minor auto repairs (excluding engine repair, rebuilding, or
6	installation of power train components, reconditioning of badly worn or damaged motor vehicles,
7	collision service, or full body paint spraying) and services that remain incidental to the principal sale
8	of motor fuel. Repairs shall be conducted within no more than three enclosed service bays in buildings
9	having no openings, other than fixed windows or exits required by law, located within 50 feet of any R
10	District. It may include other incidental services for automobiles including, but not limited to,
11	accessory towing, if the number of towing vehicles does not exceed one, and all towed vehicles stored
12	on the premises are limited to those vehicles that are to be repaired on the premises.
13	Automotive Use. A Commercial Use category that includes Automotive Repair, Ambulance
14	Services, Automobile Sale or Rental, Automotive Service Station, Automotive Wash, Gas Station, Parcel
15	Delivery Service, Private Parking Garage, Private Parking Lot, Public Parking Garage, Public
16	Parking Lot, Vehicle Storage Garage, Vehicle Storage Lot , and Vehicle Tow Service. All Automotive
17	Uses that have Vehicular Use Areas defined in this Section of the Code shall meet the screening
18	requirements for vehicular use areas in Section 142.
19	Automotive Use, Non-Retail. A subcategory of Automotive Use that includes Ambulance
20	Services, Parcel Delivery Service, Private Parking Garage, Private Parking Lot, and Vehicle Tow
21	<u>Service.</u>
22	
23	
24	
25	

1	Automotive Use, Retail. A subcategory of Automotive Use that includes Automotive Repair,
2	Automotive Sale or Rental, Automobile Service Station, Automotive Wash, Gas Station, Public Parking
3	Garage, Public Parking Lot, Vehicle Storage Garage, and Vehicle Storage Lot.
4	Automotive Wash. A Retail Automotive Use that provides cleaning and polishing of motor
5	vehicles, including self-service operations. This use is subject to the location and operational
6	restrictions in Section 202.2(e).
7	Awning. A light roof-like structure, supported entirely by the exterior wall of a building;
8	consisting of a fixed or movable frame covered with cloth, plastic, or metal; extending over doors,
9	windows, and/or show windows; with the purpose of providing protection from sun and rain and/or
10	embellishment of the façade; as further regulated in Section 3105 of the Building Code.
11	<u>B</u>
12	Bar. A Retail Sales and Service Use that provides on-site alcoholic beverage sales for drinking
13	on the premises, including bars serving beer, wine and/or liquor to the customer where no person
14	under 21 years of age is admitted (with Alcoholic Beverage Control [ABC] license types 23, 42, 48, or
15	61) and drinking establishments serving beer where minors are present (with ABC license types 42 or
16	60) in conjunction with other uses such as Movie Theaters and General Entertainment. Such businesses
17	shall operate with the specified conditions in Section 202.2(a).
18	Basement. See Story.
19	SEC. 102.29. Bedroom. A room primarily used for "sleeping that meets the minimum
20	requirements room" as defined in the Building Code for sleeping rooms.
21	Board of Supervisors (Board). The Board of Supervisors of the City and County of San
22	<u>Francisco.</u>
23	
24	
25	

1	Bona Fide Eating Place. A place that is regularly and in a bona fide manner used and kept
2	open for the service of meals to guests for compensation and that has suitable kitchen facilities
3	connected therewith, containing conveniences for cooking of an assortment of foods that may be
4	required for ordinary meals.
5	(a) "Meals" shall mean an assortment of foods commonly ordered at various hours of the day
6	for breakfast, lunch, or dinner. Incidental food service, comprised only of appetizers to accompany
7	drinks, is not considered a meal. Incidental, sporadic, or infrequent sales of meals or a mere offering of
8	meals without actual sales is not compliance.
9	(b) "Guests" shall mean persons who, during the hours when meals are regularly served
10	therein, come to a bona fide public eating place for the purpose of obtaining, and actually order and
11	obtain at such time, in good faith, a meal therein. Nothing in this section, however, shall be construed
12	to require that any food be sold or purchased with any beverage.
13	(c) Actual and substantial sales of meals are required, during the normal days and meal hours
14	that a bona fide public eating place is open, provided that "normal days of operation" shall mean a
15	minimum of five days a week and "normal hours" of operation for meal service shall mean
16	approximately 7:00 a.m. to 11:00 a.m. if open for breakfast; 11:00 a.m. to 2:00 p.m. if open for lunch;
17	or 5:00 p.m. to 10:00 p.m. if open for dinner.
18	(d) The premises must be equipped and maintained in good faith. This means the premises must
19	possess working refrigeration and cooking devices, pots, pans, utensils, table service, condiment
20	dispensers, menus, signs, and enough goods to make substantial meals. The premises must comply with
21	all regulations of the Department of Public Health.
22	
23	
24	
25	

1	(e) A minimum of 51 percent of the restaurant's gross receipts shall be from food sales prepared
2	and sold to guests on the premises. Records of the restaurant's gross receipts shall be provided to the
3	Department upon request.
4	(f) A "bona fide eating place" does not include an Adult Business as defined in this Section of
5	the Code.
6	SEC. 102.3. Building. Any structure having a roof supported by columns or walls.
7	<u>C</u>
8	Canopy. A light roof-like structure, supported by the exterior wall of a building and on
9	columns or wholly on columns, consisting of a fixed or movable frame covered with approved cloth,
10	plastic or metal, extending over entrance doorways only, with the purpose of providing protection from
11	sun and rain and/or embellishment of the façade, as further regulated in Section 3105 of the Building
12	<u>Code.</u>
13	Cat Boarding. A Retail Sales and Service Use that provides boarding only for cats.
14	Catering. A Non-Retail Sales and Service Use that involves the preparation and delivery of
15	goods including the following items: food, beverages; balloons, flowers, plants, party decorations and
16	favors; or cigarettes/candy.
17	Chair/Foot Massage. See Massage, Chair/Foot.
18	Change of Use. A change of gross floor area from one category of use to another
19	category of use listed in the use table for the zoning district of the subject lot.
20	Child Care Facility. An Institutional Community Use defined in California Health and Safety
21	Code Section 1596.750 that provides less than 24-hour care for children by licensed personnel and
22	meets the open-space and other requirements of the State of California and other authorities.
23	
24	
25	

1	City. The City and County of San Francisco.
2	Commercial Use. A land use with the sole or chief emphasis on making financial gain,
3	including but not limited to Agricultural Uses, Industrial Uses, Sales and Service Uses, Retail
4	Entertainment Uses, and Auto Uses.
5	Commission. The San Francisco Planning Commission.
6	Community Facility. An Institutional Community Use that includes community clubhouses,
7	neighborhood centers, community cultural centers, or other community facilities not publicly owned
8	but open for public use in which the chief activity is not carried on as a gainful business and whose
9	chief function is the gathering of persons from the immediate neighborhood in a structure for the
10	purposes of recreation, culture, social interaction, health care, or education other than Institutional
11	Uses as defined in this Section.
12	Community Facility, Private. An Institutional Community Use that includes a private lodge,
13	private clubhouse, and private recreational facility other than a Community Facility as defined in this
14	section, and which is not operated as a gainful business.
15	Community Recycling Collection Center. A Utility and Infrastructure Use that collects, stores,
16	or handles recyclable materials, including glass and glass bottles, newspaper, aluminum, paper and
17	paper products, plastic and other materials which may be processed and recovered, if within a
18	completely enclosed container or building, having no openings other than fixed windows or exits
19	required by law, provided that: (1) Flammable materials are collected and stored in metal containers;
20	and (2) Collection hours are limited to 9:00 a.m. to 7:00 p.m. daily. It does not include the storage,
21	<u>exchange, packing, disassembling or handling of junk, waste, used furniture and household equipment,</u>
22	
23	
24	
25	

<u>used cars in operable condition, used or salvaged machinery, or salvaged house-wrecking and</u>
 structural steel materials and equipment.

- *Condition(s) of Approval.* A condition or set of written conditions imposed by the Planning
 Commission or another permit-approving or issuing City agency or appellate body to which a project applicant agrees to adhere and fulfill when it receives approval for the construction of a development
- 6 *project subject to this Article.*
- 7 <u>Corner Lot.</u> See Lot, Corner.

8 SEC. 102.37. Cottage Food Operation. An Accessory Use to a <u>dD</u>welling <u>#U</u>nit as
 9 defined in Section 113758 of the California State Health and Safety Code.

10 SEC. 102.4. Court. Any space on a lot other than a yard *which that*, from a point not 11 more than two feet above the floor line of the lowest story in the building on the lot in which 12 there are windows from rooms abutting and served by the court, is open and unobstructed to 13 the sky, except for obstructions permitted by this Code. An "outer court" is a court, one entire 14 side or end of which is bounded by a front setback, a rear yard, a side yard, a front lot line, a 15 street, or an alley. An "inner court" is any court that is not an outer court.

16 <u>D</u>

17 *DBI.* The San Francisco Department of Building Inspection or its successor.

- 18 *Department.* See Planning Department.
- 19 *Development Impact Fee.* A fee imposed on a development project as a condition of approval
- 20 to mitigate the impacts of increased demand for public services, facilities, or housing caused by the
- 21 <u>development project that may or may not be an impact fee governed by the California Mitigation Fee</u>
- 22 Act (California Government Code Section 66000, et seq.).
- 23
- 24

25

1	Design Professional. A Non-Retail Sales and Service Use that provides professional design
2	services to the general public or to other businesses and includes architectural, landscape
3	architectural, engineering, interior design, and industrial design services. It does not include (1) the
4	design services of graphic artists or other visual artists which are included in the definition of Arts
5	Activities; or (2) the services of advertising agencies or other services which are included in the
6	definition of Professional Service or Non-Retail Professional Service, Financial Service or Medical
7	<u>Service.</u>
8	Director. The Director of the Planning Department or his or her designee.
9	SEC. 102.5. District. A portion of the territory of the City, as shown on the Zoning Map,
10	within which certain regulations and requirements or various combinations thereof apply under
11	the provisions of this Code. The term "district" shall include any use, special use, height and
12	bulk, or special sign district. The classes of use districts are described in Section 201 of this
13	Code.
14	Drive-Up Facility. A Use Characteristic that includes a structure designed for drive-to or
15	drive-through trade which provides service to patrons while in private motor vehicles, excluding
16	Automotive Gas Station, Automotive Service Station, Automotive Repair, and Automotive Wash.
17	DPW. The Department of Public Works or its successor.
18	SEC. 102.6. Dwelling. A building, or portion thereof, containing one or more <u>dD</u> welling
19	μU nits. A "one-family dwelling" is a building containing exclusively a single dD welling μU nit. A
20	"two-family dwelling" is a building containing exclusively two dD welling HD is a "three-family
21	dwelling" is a building containing exclusively three dD welling H nits.
22	
23	
24	
25	

1	SEC. 102.7. Dwelling Unit. A <u>Residential Use defined as a</u> room or suite of two or more
2	rooms that is designed for, or is occupied by, one family doing its own cooking therein and
3	having only one kitchen. A housekeeping room as defined in the Housing Code shall be a
4	$d\underline{D}$ welling \underline{W} nit for purposes of this Code. For the purposes of this Code, a $l\underline{L}$ ive/ \underline{W} ork uUnit,
5	as defined in <u>this</u> Section 102.13 of this Code , shall not be considered a <u>dD</u> welling <u>#U</u> nit.
6	<u>E</u>
7	Eating and Drinking Use. A grouping of Retail Sales and Service Uses that provide food
8	and/or beverages for either on- or off-site food consumption including Bars, Restaurants, Limited-
9	Restaurants, and Take-out Food. Eating and Drinking Uses are subject to the conditions in Section
10	<u>202.2(a).</u>
11	Entertainment. See also Entertainment, Arts and Recreation Use, General Entertainment,
12	Limited Live Performance, Nighttime Entertainment, and Outdoor Entertainment.
13	Entertainment, General. A Retail Entertainment, Arts and Recreation Use that provides
14	entertainment or leisure pursuits to the general public including billiard halls, bowling alleys, skating
15	rinks, min-golf and game arcades, when conducted within a completely enclosed building, and which is
16	adequately soundproofed or insulated so as to confine incidental noise to the premises.
17	SEC. 102.17. Nighttime Entertainment, Nighttime Uses. Nighttime entertainment uses shall <u>A</u>
18	<u>Retail Entertainment, Arts and Recreation Use that includes</u> dance halls, discotheques, nightclubs,
19	private clubs, and other similar evening-oriented entertainment activities which require dance
20	hall keeper police permits or Place of Entertainment or Limited Live Performance police permits,
21	as defined in Section 1060 of the Police Code, which are not limited to non-amplified live
22	entertainment, including $\underline{*R}$ estaurants and \underline{bB} ars which present such activities, but shall not
23	
24	
25	

include any <u>aA</u>rts <u>Activity</u> activities or space as defined in Section 102.2 of this Code</u>, any theater
 performance space which does not serve alcoholic beverages during performances, or any
 temporary uses permitted pursuant to Sections 205 through <u>205.3</u> <u>205.4</u> of this Code.

- 4 Entertainment, Outdoor. A Retail Entertainment, Arts and Recreation Use that includes
- 5 <u>circuses</u>, carnivals, or other amusement enterprises not conducted within a building, and conducted on
- 6 premises not less than 200 feet from any R District.
- *Entertainment, Arts and Recreation, Non-Commercial.* A subcategory of Entertainment, Arts
 and Recreation Uses that includes Open Recreation Area and Passive Outdoor Recreation.
- 9 Entertainment, Arts and Recreation, Retail. A subcategory of Entertainment, Arts and
- 10 <u>Recreation Uses that includes Arts Activities, General Entertainment, Livery Stables, Movie Theater,</u>
- 11 <u>Nighttime Entertainment, Outdoor Entertainment, and Sports Stadium.</u>
- 12 Entertainment, Arts and Recreation Use. A Use Category that includes Arts Activities,
- 13 <u>General Entertainment, Livery Stables, Movie Theater, Nighttime Entertainment, Open Recreation</u>
- 14 Area, Outdoor Entertainment, Passive Outdoor Recreation and Sports Stadiums. Adult Business is not
- 15 *included in this definition, except for the purposes of Development Impact Fee Calculation as described*
- 16 *in Article Four.*
- 17 <u>F</u>
- Façade. An entire exterior wall assembly including, but not limited to, all finishes and siding,
 fenestration, doors, recesses, openings, bays, parapets, sheathing, and framing.
- 20 *Façade, Front.* The portion of the Façade fronting a right-of-way, or the portion of the Façade
- 21 *most closely complying with that definition, as in the case of a flag lot. Where a lot has more than one*
- 22
- 23
- 24
-
- 25

- 1 *frontage on rights-of-way. all such frontages shall be considered Front Façades except where a façade*
- 2 <u>meets the definition of "Rear Façade."</u>
- 3 SEC. 102.22. Principal Façades, <u>Principal.</u> Exterior walls of a <u>b</u>aulding that are
 4 adjacent to or front on a public street, park, or plaza.
- *Façade, Rear.* That portion of the Façade facing the part of a lot that most closely complies
 with the applicable Planning Code rear yard requirements.
- 7 Fair Return on Investment. Where the property owner does not own the business, the before 8 income tax total annual rent and other compensation received from the business for the lease of the 9 land and buildings, less the expenses of the lessor, on a cash basis. Where the property owner also owns the business, the before income tax profit on the sale of all goods and services at the business on 10 11 a cash basis; for an Automotive Service Station business, it shall include the sale of gasoline, less the 12 cost of goods sold and operating costs. 13 SEC. 102.8. Family. A single and separate living unit, consisting of either: (a) Oone 14 person, or two or more persons related by blood, marriage or adoption or by legal 15 guardianship pursuant to court order; plus necessary domestic servants and not more than

16 three roomers or boarders; (b) or A a group of not more than five persons unrelated by blood,

17 marriage or adoption, or such legal guardianship <u>unless the group has the attributes of a family in</u>

18 *that it (a) has control over its membership and composition; (b) purchases its food and prepares and*

19 *consumes its meals collectively; and (c) determines its own rules or organization and utilization of the*

20 <u>residential space it occupies.</u> A group occupying group housing or a hotel, motel, or any other

21 building or portion thereof other than a *dDwelling*, shall not be deemed to be a family.

22

- 23
- 24
- ∠4
- 25

1 SEC. 102.9. Floor Area, Gross. In *dD*istricts other than C-3, the sum of the gross 2 areas of the several floors of a building or buildings, measured from the exterior faces of 3 exterior walls or from the centerlines of walls separating two buildings. Where columns are 4 outside and separated from an exterior wall (curtain wall) that encloses the building space or 5 are otherwise so arranged that the curtain wall is clearly separate from the structural 6 members, the exterior face of the curtain wall shall be the line of measurement, and the area 7 of the columns themselves at each floor shall also be counted.

8 In C-3 Districts and the Van Ness Special Use District, the sum of the gross areas of 9 the several floors of a building or buildings, measured along the glass line at windows at a 10 height of four feet above the finished floor and along a projected straight line parallel to the 11 overall building wall plane connecting the ends of individual windows, provided, however, that 12 such line shall not be inward of the interior face of the wall.

(a) Except as specifically excluded in this definition, "<u>\$G</u>ross <u>fF</u>loor <u>aA</u>rea" shall include,
but not be limited to, the following:

(1) Basement and cellar space, including tenants' storage areas and all other
spaces except that used only for storage or services necessary to the operation or
maintenance of the building itself;

18 (2) Elevator shafts, stairwells, exit enclosures, and smoke-proof enclosures at
19 each floor;

20

(3) Floor space in penthouses except as specifically excluded in this definition;

(4) Attic space (whether or not a floor has been laid) capable of being made into
habitable space;

- 23
- 24

25

1

(5) Floor space in balconies or mezzanines in the interior of the building;

- 2 (6) Floor space in open or roofed porches, arcades, or exterior balconies, if such
 3 porch, arcade, or balcony is located above the ground floor or first floor of occupancy above
 4 basement or garage and is used as the primary access to the interior space it serves;
- 5 (7) In districts other than C-3 Districts, floor space in accessory buildings, except 6 for floor spaces used for accessory off-street parking or loading spaces as described in 7 Section 204.5 of this Code, and driveways and maneuvering areas incidental thereto; and
- 8 (8) In C-3 Districts, any floor area dedicated to accessory or non-accessory
 9 parking, except for bicyle parking, required off-street loading, and accessory parking as
 10 specified in subsection (b)(7); and
- 11

(9) Any other floor space not specifically excluded in this definition.

- 12 (b) "Gross <u>fF</u>loor <u>aA</u>rea" shall not include the following:
- (1) Basement and cellar space used only for storage or services necessary to
 the operation or maintenance of the building itself;
- 15

(2) Attic space not capable of being made into habitable space;

(3) Elevator or stair penthouses, accessory water tanks or cooling towers, and
 other mechanical equipment, appurtenances, and areas necessary to the operation or
 maintenance of the building itself, if located at the top of the building or separated therefrom
 only by other space not included in the gross floor area;

- 20 (4) Mechanical equipment, appurtenances, and areas necessary to the 21 operation or maintenance of the building itself (*i*) (*A*) if located at an intermediate story of the 22 building and forming a complete floor level; or (*ii*) (*B*) in C-3 Districts, if located on a number of
- 23
- 24
- 25

intermediate stories occupying less than a full floor level, provided that the mechanical
equipment, appurtenances, and areas are permanently separated from occupied floor areas
and in aggregate area do not exceed the area of an average floor as determined by the
Zoning Administrator;

5

6

(5) Outside stairs to the first floor of occupancy at the face of the building which the stairs serve, or fire escapes;

(6) In districts other than C-3 Districts, floor space used for accessory off-street
parking and loading spaces as described in Section 204.5 of this Code and up to a maximum
of 150 percent (150%) of the off-street accessory parking permitted by right in Sections 151
and 151.1 of this Code for C-3 Districts, and driveways and maneuvering areas incidental
thereto;

12 (7) In C-3 Districts, floor space dedicated to parking which does not exceed the
13 amount principally permitted as accessory, and is located underground.

14 (8) Bicycle parking that meets the standards of Sections 155.1 through <u>155.4</u>
15 155.5 of this Code;

(9) Arcades, plazas, walkways, porches, breezeways, porticos and similar
features (whether roofed or not), at or near street level, accessible to the general public and
not substantially enclosed by exterior walls; and accessways to public transit lines, if open for
use by the general public; all exclusive of areas devoted to sales, service, display, and other
activities other than movement of persons;

(10) Balconies, porches, roof decks, terraces, courts and similar features, except
 those used for primary access as described in Paragraph (a)(6) above, provided that:

23

24

25

1 (A) If more than 70 percent of the perimeter of such an area is enclosed, 2 either by building walls (exclusive of a railing or parapet not more than three feet eight inches 3 high) or by such walls and interior lot lines, and the clear space is less than 15 feet in either 4 dimension, the area shall not be excluded from gGross fFloor aArea unless it is fully open to 5 the sky (except for roof eaves, cornices, or belt courses that project not more than two feet 6 from the face of the building wall).

7 (B) If more than 70 percent of the perimeter of such an area is enclosed, 8 either by building walls (exclusive of a railing or parapet not more than three feet eight inches 9 high), or by such walls and interior lot lines, and the clear space is 15 feet or more in both dimensions: (1) (i) The area shall be excluded from gGross fF for aArea if it is fully open to the 10 sky (except for roof eaves, cornices, or belt courses that project no more than two feet from 11 12 the face of the building wall); and (2) (ii) The area may have roofed areas along its perimeter 13 which are also excluded from gGross fFloor aArea if the minimum clear open space between14 any such roof and the opposite wall or roof (whichever is closer) is maintained at 15 feet (with 15 the above exceptions) and the roofed area does not exceed 10 feet in depth; (3) (iii) In 16 addition, when the clear open area exceeds 625 square feet, a canopy, gazebo, or similar 17 roofed structure without walls may cover up to 10 percent of such open space without being 18 counted as gross floor area.

(C) If, however, 70 percent or less of the perimeter of such an area is 19 20 enclosed by building walls (exclusive of a railing or parapet not more than three feet eight 21 inches high) or by such walls and interior lot lines, and the open side or sides face on a yard, street or court whose dimensions satisfy the requirements of this Code and all other 22 23

- 24
- 25

applicable codes for instances in which required windows face upon such yard, street, or
 court, the area may be roofed to the extent permitted by such codes in instances in which
 required windows are involved;

4 (11) On lower, nonresidential floors, elevator shafts and other life-support 5 systems serving exclusively the residential uses on the upper floors of a building;

6 (12) One-third of that portion of a window bay conforming to the requirements of 7 Section 136(d)(2) that extends beyond the plane formed by the face of the façade on either 8 side of the bay, but not to exceed seven square feet per bay window as measured at each 9 floor;

(13) Ground floor area in the C-3-O, C-3-O(SD), C-3-S, C-3-S(SU), and C-3-G
 Districts devoted to building or pedestrian circulation and building service;

12 (14) In the C-3-O, C-3-O(SD), C-3-S, C-3-S(SU), and C-3-G Districts, space 13 devoted to personal services, restaurants, and retail sales of goods intended to meet the 14 convenience shopping and service needs of downtown workers and residents, not to exceed 15 5,000 occupied square feet per use and, in total, not to exceed 75 percent of the area of the 16 ground floor of the building plus the ground level, on-site open space. Said uses shall be 17 located on the ground floor except that, in order to facilitate the creation of more spacious 18 ground floor interior spaces, a portion of the said uses, in an amount to be determined pursuant to the provisions of Section 309, may be located on a mezzanine level; 19

(15) An interior space provided as an open space feature in accordance with the
 requirements of Section 138;

22

23

24

27

25

1 (16) Floor area in C-3, South of Market Mixed Use Districts, and Eastern 2 Neighborhoods Mixed Use Districts devoted to child care facilities, provided that: 3 (A) Allowable indoor space is no less than 3,000 square feet and no more 4 than 6,000 square feet, and 5 (B) The facilities are made available rent free, and 6 (C) Adequate outdoor space is provided adjacent, or easily accessible, to 7 the facility. Spaces such as atriums, rooftops, or public parks may be used if they meet 8 licensing requirements for child care facilities, and 9 (D) The space is used for child care for the life of the building as long as there is a demonstrated need. No change in use shall occur without a finding by the City 10 Planning Commission that there is a lack of need for child care and that the space will be 11 used for a facility described in Subsection <u>18-17</u> below dealing with cultural, educational, 12 13 recreational, religious, or social service facilities; 14 (17) Floor area in C-3, South of Market Mixed Use Districts, and Eastern 15 Neighborhoods Mixed Use Districts permanently devoted to cultural, educational, recreational, religious, or social service facilities available to the general public at no cost or at a fee 16 17 covering actual operating expenses, provided that such facilities are: 18 (A) Owned and operated by a nonprofit corporation or institution; or 19 (B) Are made available rent free for occupancy only by nonprofit 20 corporations or institutions for such functions. Building area subject to this <u>s</u>ubsection shall 21 be counted as θO ccupied f Floor aArea, except as provided in Subsections $\frac{102.10}{(a)}$ through 22 23 24 25

(f) *in the definition for Floor Area, Occupied of this Code*, for the purpose of calculating the freight
 loading requirements for the project;

(18) In the C-3-O(SD) District, space devoted to personal services, eating and
drinking uses, or retail sales of goods and that is located on the same level as the rooftop park
on the Transbay Transit Center and directly accessible thereto by a direct publicly-accessible
pedestrian connection meeting the standards of Section 138(j)(1); and

(19) In the C-3-O(SD) District, publicly-accessible space on any story above a
height of 600 feet devoted to public accommodation that offers extensive views, including
observation decks, sky lobbies, restaurants, bars, or other retail uses, as well as any elevators
or other vertical circulation dedicated exclusively to accessing or servicing such space. The
space must be open to the general public during normal business hours throughout the year,
and may charge a nominal fee for access.

- 13 SEC. 102.10. Floor Area, Occupied. Floor area devoted to, or capable of being 14 devoted to, a principal or conditional use and its accessory uses. For purposes of 15 computation, " ΘO ccupied <u>*fF*</u>loor <u>*a*A</u>rea" shall consist of the <u>*g*G</u>ross <u>*fF*</u>loor <u>*a*A</u>rea, as defined in 16 this Code, minus the following:
- 17 (a) Nonaccessory parking and loading spaces and driveways, and maneuvering areas18 incidental thereto;
- 19 (b) Exterior walls of the building;

(c) Mechanical equipment, appurtenances, and areas necessary to the operation or
 maintenance of the building itself, wherever located in the building;

- 22
- 23
- 24
- .
- 25

(d) Restrooms and space for storage and services necessary to the operation and
 maintenance of the building itself, wherever located in the building;

_

3 (e) Space in a retail store for store management, show windows, and dressing rooms,
4 and for incidental repairs, processing, packaging, and stockroom storage of merchandise for
5 sale on the premises; and

6

(f) Incidental storage space for the convenience of tenants.

7 SEC. 102.11. Floor Area Ratio. The ratio of the gGross fFloor aArea of all the buildings 8 on a lot to the area of the lot. In cases in which portions of the gross floor area of a building 9 project horizontally beyond the lot lines, all such projecting gross floor area shall also be 10 included in determining the floor area ratio.

- Floor Area, Usable. Generally, the sum of the gross areas of the several floors of a building,
 measured from the exterior walls or from the center lines of common walls separating two buildings.
 See alternative definition for the Bernal Heights Special Use District.
- 14 Food, Fiber and Beverage Processing 1. An Industrial use that involves the processing of
- 15 <u>food-stuffs, agricultural fibers, and beverages with a low potential for noxious fumes, noise and</u>

16 *<u>nuisance to the surrounding area including but not limited to bottling plants, breweries, dairy products</u>*

- 17 *plant, malt manufacturing or processing plant, fish curing, smoking, or drying, cereal manufacturing,*
- 18 *liquor distillery, manufacturing of felt or shoddy, processing of hair or products derived from hair,*
- 19 *pickles, sauerkraut, vinegar, yeast, soda or soda compounds, meat products, and fish oil. This use does*
- 20 not include the processing of wood pulp, and is subject to the operating conditions outlined in Section
- 21 <u>202.2(d)</u>
- 22
- 23
- 24
- ~ '
- 25

1 Food Fiber and Beverage Processing 2. An Industrial Use that involves the processing of 2 food-stuffs, agricultural fibers, and beverages with a high potential for noxious fumes, noise and 3 nuisance to the surrounding area including but not limited to a flour mill, sugar refinery, and wool 4 pulling or scouring. This use does not include the processing of wood pulp, and is subject to the 5 operating conditions outlined in Section 202.2(d) Formula Retail. Formula Retail shall have the meaning set forth in Section 303.1 of the 6 7 Planning Code. A type of rRetail sSales and Services activity or rRetail sSales and Services 8 establishment that has eleven or more other retail sales establishments in operation, or with 9 local land use and permit entitlements already approved, located anywhere in the world 10 United States. In addition to the eleven establishments either in operation or with local land use or permit entitlements approved for operation, the business maintains two or more of the 11 12 following features: a standardized array of merchandise, a standardized façade, a standardized decor and color scheme, a uniform apparel, standardized signage, and/or a 13 trademark or a servicemark. 14 (a) For the purposes of this definition, a rRetail sSales or Services activity or rRetail 15 16 sSales or Services establishment shall include the following uses as defined in this Section of this Code: "Bar," "Drive-up Facility," "Eating and Drinking Use," "Liquor Store," "Sales and 17 Service, Other Retail," "Restaurant," "Limited-Restaurant," "Take-Out Food," "Sales and 18 Service, Retail," "Service, Financial," and "Movie Theater," "Amusement Game Arcade," 19 "Fringe Financial Service," "Tobacco Paraphernalia Establishment," "Massage Establishment," 20 21 "Service, Personal": and "Service, Limited Financial," except single automated teller machines 22 23 24

- 27
- 25

1 at the street front that meet the Commission's adopted Performance-Based Design Guidelines

- 2 and automated teller machines located within another use that are not visible from the street.
- (b) Standardized array of merchandise shall be defined as 50 percent or more of in stock merchandise from a single distributor bearing uniform markings.
- (c) Trademark shall be defined as a word, phrase, symbol, or design, or a combination
 of words, phrases, symbols, or designs that identifies and distinguishes the source of the
 goods from one party from those of others.
- 8 (d) Servicemark shall be defined as a word, phrase, symbol, or design, or a
 9 combination of words, phrases, symbols, or designs that identifies and distinguishes the
 10 source of a service from one party from those of others.
- 11 (e) Decor shall be defined as the style of interior furnishings, which may include, but is
- 12 not limited to, style of furniture, wall coverings or permanent fixtures.
- (f) Color Scheme shall be defined as a selection of colors used throughout, such as on
 the furnishings, permanent fixtures, and wall coverings, or as used on the façade.
- 15 (g) Façade shall be defined as the face or front of a building, including awnings, looking
- 16 onto a street or an open space.
- 17 (h) Uniform Apparel shall be defined as standardized items of clothing including, but
- 18 not limited to, standardized aprons, pants, shirts, smocks or dresses, hats, and pins (other
- 19 than name tags) as well as standardized colors of clothing.
- (i) Signage shall be defined as a business sign pursuant to Section 602.3 of the
 Planning Code.
- 22 <u>G</u>
- 23
- -
- 24
- 25

1	Gas Station. A Retail Automotive Use that provides motor fuels, lubricating oils, air, and water
2	directly into motor vehicles and without providing automotive repair services, and which also includes
3	self-service operations that sell motor fuel only. This use is subject to the controls in Sections 202.2(b),
4	<u>187.1, and 228.</u>
5	General Entertainment. See Entertainment, General.
6	General Grocery. See Grocery, General.
7	Gift Store-Tourist Oriented. A Retail Sales and Service Use that involves the marketing of
8	small art goods, gifts, souvenirs, curios, or novelties to the public, particularly those who are visitors to
9	San Francisco rather than local residents.
10	Grain Elevator. An Industrial Use defined as a storage facility for grain that contains a bucket
11	elevator or a pneumatic conveyor that scoops up grain from a lower level and deposits it in a silo or
12	other storage facility. This use also covers the entire elevator complex including, but not limited to,
13	receiving and testing offices, weighbridges, and storage facilities.
14	Greenhouse. An Agricultural use that involves the cultivation of plants inside a glass building.
15	This definition does not include accessory structures located in a required rear yard that comply with
16	Section 136(c)(22) of this Code.
17	Grocery, General. A Retail Sales and Services Use that:
18	(a) Offers a diverse variety of unrelated, non-complementary food and non-food commodities,
19	such as beverages, dairy, dry goods, fresh produce and other perishable items, frozen foods, household
20	products, and paper goods;
21	
22	
23	
24	
25	

1	(b) May provide beer, wine, and/or liquor sales for consumption off the premises with a
2	California Alcoholic Beverage Control Board License type 20 (off-sale beer and wine) or type 21 (off-
3	sale general) within the accessory use limits as set forth in Section 703.2(b)(1)(C)(vi);
4	(c) Prepares minor amounts or no food on site for immediate consumption; and
5	(d) Markets the majority of its merchandise at retail prices.
6	(e) May have a Limited Restaurant use within the accessory use limits as set forth in Section
7	<u>703.2(b)(1)(C)(iii).</u>
8	(f) Such businesses shall operate with the specified conditions in Section 703.5.
9	Grocery, Specialty. A Retail Sales and Services Use that:
10	(a) Offers specialty food products such as baked goods, pasta, cheese, confections, coffee, meat,
11	seafood, produce, artisanal goods, and other specialty food products, and may also offer additional
12	food and non-food commodities related or complementary to the specialty food products;
13	(b) May provide beer, wine, and/or liquor sales for consumption off the premises with a
14	California Alcoholic Beverage Control Board License type 20 (off-sale beer and wine) or type 21 (off-
15	sale general) within the accessory use limits as set forth in Section $703.2(b)(1)(C)(vi)$;
16	(c) Prepares minor amounts or no food on site for immediate consumption; and
17	(d) Markets the majority of its merchandise at retail prices.
18	(e) May provide Limited Restaurant services within the accessory use limits as set forth in
19	<u>Section 703.2(b)(1)(C)(iii).</u>
20	(f) Such businesses shall operate with the specified conditions in Section 703.5.
21	Gross Floor Area. See Floor Area, Gross
22	
23	
24	
25	

1	Group Housing. A Residential Use that provides lodging or both meals and lodging, without
2	individual cooking facilities, by prearrangement for a week or more at a time, in a space not defined by
3	this Code as a dwelling unit. Such group housing shall include, but not necessarily be limited to, a
4	<u>Residential Hotel, boardinghouse, guesthouse, rooming house, lodging house, residence club,</u>
5	commune, fraternity or sorority house, monastery, nunnery, convent, or ashram. It shall also include
6	group housing affiliated with and operated by a medical or educational institution, when not located on
7	the same lot as such institution, which shall meet the applicable provisions of Section 304.5 of this
8	Code concerning institutional master plans.
9	Gym. A Retail Sales and Service Use including a health club, fitness, gymnasium, or exercise
10	facility when including equipment and space for weight-lifting and cardiovascular activities.
11	<u>H</u>
12	Hazardous Waste Facility. An Industrial Use that includes any use involving the treatment,
13	transfer, storage, resource recovery, disposal, or recycling of hazardous waste that is produced at an
14	off-site facility, but shall not include a facility that: (1) manages only used oil, used oil filters, latex
15	paint, antifreeze, small household batteries or lead acid batteries; or (2) establishes that it is not
16	required to obtain a hazardous waste facility permit from the State of California. The terms "hazardous
17	waste," "treatment," "transfer," "storage," "disposal," "off-site facility," and "used oil" as used herein
18	shall have the meaning given those terms in the California Health and Safety Code, Division 20,
19	Chapter 6.5, Articles 2 and 13, which are hereby incorporated by reference.
20	Health Service. See Service, Health.
21	Heavy Manufacturing. See Manufacturing, Heavy.
22	
23	
24	
25	

1 SEC. 102.12. Height (of a building or structure). The vertical distance by which a 2 building or structure rises above a certain point of measurement. - which point shall be taken as 3 indicated herein. For this purpose, the term "building" shall be deemed to include the term 4 *"structure."* See Section 260 of this Code for how height is measured. 5 (a) In the case of either (b) or (c) below, such point shall be taken at the centerline of the 6 building or, where the building steps laterally in relation to a street that is the basis for height 7 measurement, separate points shall be taken at the centerline of each building step. 8 (b) Where the lot is level with or slopes downward from a street at the centerline of the building 9 or building step, such point shall be taken at curb level on such a street. This point shall be used for 10 height measurement only for a lot depth not extending beyond a line 100 feet from and parallel to such street, or beyond a line equidistant between such street and the street on the opposite side of the block, 11 12 whichever depth is greater. Measurement of height for any portion of the lot extending beyond such line 13 shall be considered in relation to the opposite (lower) end of the lot, and that portion shall be considered an upward sloping lot in accordance with Subsection (c) below, whether or not the lot also 14 15 has frontage on a lower street. 16 (c) Where the lot slopes upward from a street at the centerline of the building or building step, 17 such point shall be taken at curb level for purposes of measuring the height of the closest part of the 18 building within 10 feet of the property line of such street; at every other cross-section of the building, at 19 right angles to the centerline of the building or building step, such point shall be taken as the average 20 of the ground elevations at either side of the building or building step at that cross-section. The ground 21 elevations used shall be either existing elevations or the elevations resulting from new grading 22 operations encompassing an entire block. Elevations beneath the building shall be taken by projecting 23 24 25

a straight line between ground elevations at the exterior walls at either side of the entire building in the same plane.

- 3 (d) Where the lot has frontage on two or more streets, the owner may choose the street or
 4 streets from which the measurement of height is to be taken, within the scope of the rules stated above.
 5 Where the height limits for buildings and structures are established by this Code, the upper
 6 points to be taken for measurement of height shall be as prescribed in the provisions relating to such
 7 height limits.
- 8 Homeless Shelter. Homeless Shelter means A Residential Use defined as living and/or 9 sleeping accommodations without any fee to individuals and families who are homeless, as defined in the Federal Homeless Emergency Assistance and Rapid Transition to Housing (HEARTH) Act of 2009 10 (S.896), as amended from time to time. Homeless Shelters shall comply with the requirements of the 11 12 Standards of Care for City Shelters contained in Administrative Code, Chapter 20, Article XIII, 13 including the requirement for operational standards in Section 20.404(d). 14 Horizontal Elements. All roof areas and all floor plates, except floor plates at or below grade. 15 Hospital. An Institutional Healthcare Use that includes a hospital, medical center, or other 16 medical institution that provides facilities for inpatient and outpatient medical care and may also include medical offices, clinics, laboratories, and employee or student dormitories and other housing, 17 operated by and affiliated with the institution, which institution has met the applicable provisions of 18 19 Section 304.5 of this Code concerning institutional master plans. 20 **Hotel.** A Retail Sales and Services Use that provides tourist accommodations, including guest 21 rooms or suites, which are intended or designed to be used, rented, or hired out to guests (transient visitors) intending to occupy the room for less than 32 consecutive days. This definition also applies to 22 23 24
- 25

1 buildings containing six or more guest rooms designated and certified as tourist units, under Chapter 41 of the San Francisco Administrative Code. For purposes of this Code, a Hotel does not include 2 3 (except within the Bayshore-Hester Special Use District as provided for in Sections 713 and 780.2 of 4 this Code) a Motel, which contains guest rooms or suites that are independently accessible from the 5 outside, with garage or parking space located on the lot, and designed for, or occupied by, automobile-6 traveling transient visitors. Hotels shall be designed to include all lobbies, offices, and internal 7 circulation to guest rooms and suites within and integral to the same enclosed building or buildings as 8 the guest rooms or suites. 9 Hotel, Residential. A Residential Use defined in Chapter 41 of the San Francisco Administrative Code that contains one or more residential hotel units. A residential hotel unit is a guest 10 11 room, as defined in Section 203.7 of Chapter XII, Part II, of the San Francisco Municipal Code 12 (Housing Code), which had been occupied by a permanent resident on September 23, 1979, or any 13 guest room designated as a residential unit pursuant to Sections 41.6 or 41.7 of Chapter 41 of the San 14 Francisco Administrative Code. Residential hotels are further defined and regulated in the Residential 15 Hotel Unit Conversion and Demolition Ordinance, Chapter 41, of the San Francisco Administrative 16 Code. 17 **Hours of Operation.** The permitted hours during which any commercial establishment, not 18 including automated teller machines, may be open for business. Other restrictions on the hours of 19 operation of Movie Theaters, Adult Businesses, and Entertainment Uses, as defined in this Section of 20 the Code, shall apply pursuant to provisions in Section 303(c)(5), when such uses are permitted as 21 conditional uses. A Pharmacy may qualify for the exception to operate on a 24-hour basis provided in 22 this Section the Code. 23 24

25

1 <u>I</u>

2	Industrial Use. A Use Category continuing the following uses: Automobile Wrecking,
3	Automobile Assembly, Food Fiber and Beverage Processing 1 and 2, Grain Elevator, Hazardous Waste
4	Facility, Junkyard, Livestock Processing 1 and 2, Heavy Manufacturing 1,2, and 3, Light
5	Manufacturing, Metal Working, Power Plant, Ship Yard, Storage Yard, Volatile Materials Storage, and
6	<u>Truck Terminal.</u>
7	Infrastructure. Open space and recreational facilities; public realms improvements such as
8	pedestrian improvements and streetscape improvements; public transit facilities; and community
9	facilities such as libraries, child care facilities, and community centers.
10	In-Kind Agreement. An agreement acceptable in form and substance to the City Attorney and
11	the Director of Planning, under which the project sponsor agrees to provide a specific set of community
12	improvements, at a specific phase of construction, in lieu of contribution to the relevant Fund.
13	In Lieu Fee. A fee paid by a project sponsor in lieu of complying with a requirement of this
14	Code and that is not a development impact fee governed by the Mitigation Fee Act.
15	Institutional Community Use. A subcategory of Institutional Uses that includes Child Care
16	Facility, Community Facility, Private Community Facility, Job Training, Philanthropic Administrative
17	Services, Religious Institution, Social Service or Philanthropic Facility, and Public Facility.
18	Institutional Education Use. A subcategory of Institutional Uses that includes Post-Secondary
19	Educational Institution, School, and Trade School.
20	Institutional Healthcare Use. A subcategory of Institutional Uses that includes Hospital,
21	Medical Cannabis Dispensary, and Residential Care Facility.
22	
23	
24	
25	

1	Institutional Use. A Use Category that includes Child Care Facility, Community Facility,
2	Private Community Facility, Hospital, Job Training, Medical Cannabis Dispensary, Philanthropic
3	Administrative Services, Religious Institution, Residential Care Facility, Social Service or
4	Philanthropic Facility, Post-Secondary Educational Institution, Public Facility, School, and Trade
5	<u>School.</u>
6	Interior Lot. See Lot, Interior.
7	Internet Service Exchange. A Utility and Infrastructure Use defined as a location that contains
8	any of the following uses (excluding Wireless Telecommunication Services Facility): switching
9	equipment (whether wireline or wireless) that joins or connects occupants, customers, or subscribers to
10	enable customers or subscribers to transmit data, voice or video signals to each other; one or more
11	computer systems and related equipment used to build, maintain, or process data, voice or video
12	signals, and provide other data processing services; or a group of network servers.
13	<u>J</u>
14	Jewelry Store. A Retail Sales and Service Use that primarily involves the sale of jewelry to the
15	general public. It may involve sales of precious stones, gems, precious metals, gold and silver, or
16	clocks and watches. Repair services or setting, custom design or manufacture of individual pieces of
17	jewelry may also be provided.
18	Job Training. A Institutional Community Use that provides job training and may also provide
19	vocational counseling and job referrals.
20	Junk Yard. An Industrial Use defined as an outdoor space where junk, waste, discarded or
21	salvaged materials are stored or handled, including house-wrecking yards, used lumber yards, and
22	places or yards for storage of salvaged house wrecking and structural steel materials and equipment,
23	
24	
25	

1	excluding automobile wrecking operations, which is defined as a separate use in this Section of the
2	Code; yards or establishments for the sale, purchase, or storage of used cars or machinery in operable
3	condition; and the processing of used, discarded, or salvaged materials as part of a permitted
4	manufacturing operation in the same premises.
5	<u>K</u>
6	Kennel. A Retail Sales and Services Use where dogs are boarded for compensation, or are
7	cared for or trained for hire, or are kept for sale or bred for sale, where the care, breeding, or sale of
8	the dogs is the principal means of livelihood of the occupants of the premises.
9	<u>L</u>
10	Laboratory. A Non-Retail Sales and Services Use intended or primarily suitable for scientific
11	research. The space requirements of uses within this category include specialized facilities and/or built
12	accommodations that distinguish the space from Office uses, Light Manufacturing, or Heavy
13	Manufacturing. Examples of laboratories include the following:
14	(a) Chemistry, biochemistry, or analytical laboratory;
15	(b) Engineering laboratory;
16	(c) Development laboratory;
17	(d) Biological laboratories including those classified by the Centers for Disease Control (CDC)
8	and National Institutes of Health (NIH) as Biosafety level 1, Biosafety level 2, or Biosafety level 3;
9	(e) Animal facility or vivarium, including laboratories classified by the CDC/NIH as Animal
20	<u>Biosafety level 1, Animal Biosafety level 2, or Animal Biosafety level 3;</u>
21	(f) Support laboratory;
22	(g) Quality assurance/Quality control laboratory; and
23	
24	
25	

1	(h) Core laboratory
---	---------------------

2	Large-Scale Urban Agriculture. See Agriculture, Large Scale Urban.
3	Licensed Child Care Facility. A child care facility that has been issued a valid license by the
4	California Department of Social Services pursuant to California Health and Safety Code Sections
5	<u>1596.80-1596.875, 1596.95-1597.09, or 1597.30-1597.61.</u>
6	Life Science. A Non-Retail Sales and Service Use that involves the integration of natural and
7	engineering sciences and advanced biological techniques using organisms, cells, and parts thereof for
8	products and services. This includes the creation of products and services used to analyze and detect
9	various illnesses, the design of products that cure illnesses, and/or the provision of capital goods and
10	services, machinery, instruments, software, and reagents related to research and production. Life
11	Science uses may utilize office, laboratory, light manufacturing, or other types of space. As a subset of
12	Life Science uses, Life Science laboratories typically include biological laboratories and animal
13	facilities or vivaria, as described in the Laboratory definition Subsections (d) and (e).
14	Light Manufacturing. See Manufacturing, Light.
15	Limited Live Performance. An Accessory Use as defined in Section 1060 of the Police Code
16	Limited Restaurant. See Restaurant, Limited.
17	Liquor Store. A Retail Sales and Service Use that sells beer, wine, or distilled spirits to a
18	customer in an open or closed container for consumption off the premises and that needs a State of
19	California Alcoholic Beverage Control Board License type 20 (off-sale beer and wine) or type 21 (off-
20	sale general) This classification shall not include retail uses that (1) are both (a) classified as a
21	General Grocery, a Specialty Grocery, or a Restaurant-Limited, and (b) have a gross floor area
22	devoted to alcoholic beverages that is within the applicable accessory use limits for the use district in
23	
24	
25	

1	which it is located, and have both (a) a Non-residential Use Size of greater than 10,000 gross square
2	feet and (b) a gross floor area devoted to alcoholic beverages that is within accessory use limits as set
3	forth in Section 204.2 of this Code, depending on the zoning district in which the use is located. For
4	purposes of Planning Code Sections 249.5, 781.8, 781.9, 782, 783, and 784, the retail uses explicitly
5	exempted from this definition as set forth above shall only apply to General Grocery and Specialty
6	Grocery stores that exceed 5,000 square feet in size shall not: (a) sell any malt beverage with an
7	alcohol content greater than 5.7 percent by volume; any wine with an alcohol content of greater than
8	15 percent by volume, except for "dinner wines" that have been aged two years or more and maintained
9	in a corked bottle; or any distilled spirits in container sizes smaller than 600 milliliters; (b) devote
10	more than 15 percent of the gross square footage of the establishment to the display and sale of
11	alcoholic beverages; and (c) sell single servings of beer in container sizes 24 ounces or smaller.
12	Livery Stable. A Retail Entertainment, Arts and Recreation Use where horses and carriages are
13	kept for hire and where stabling is provided. This use also includes horse riding academies.
14	Livestock Processing 1. An Industrial Use that involves the live storage, killing or dressing of
15	poultry, rabbits or other small livestock, and/or the tanning or curing of raw hides or skins from an
16	animal of any size. Direct sales to customers is permitted on site. This use is subject to the location
17	and operating restrictions in Section 202.2(d).
18	Livestock Processing 2. An Industrial Use that involves the live storage, killing or dressing of
19	cows, pigs, goats, and other large livestock and/or the tanning or curing of raw hides or skins from an
20	animal of any size. Direct sales to customers is permitted on site. This use is subject to the location and
21	operating restrictions in Section 202.2(d).
22	Live/Work Project. A Housing Project containing more than one Live/Work Unit.
23	
24	
25	

1 SEC. 102.13. Live/Work Unit. A live/work unit is hybrid Residential and PDR Use that is 2 defined as a structure or portion of a structure combining a residential living space for a group 3 of persons including not more than four adults in the same unit with an integrated work space 4 principally used by one or more of the residents of that unit; provided, however, that no 5 otherwise qualifying portion of a structure that contains a Group A occupancy under the San 6 Francisco Building Code shall be considered a *Live/wWork #Unit. No City official, department,* 7 board, or commission shall issue or approve a building permit or other land use entitlement 8 authorizing a new live/work unit as defined here, except as authorized as an accessory use under 9 Section 204.4. Lawfully approved live/work units are subject to the provisions of Sections 181 and 317 of this Code. 10 11 Long Term Housing. Housing intended for occupancy by a person or persons for 32

12 *consecutive days or longer.*

13 SEC. 102.14. Lot. A parcel of land under one ownership that constitutes, or is to 14 constitute, a complete and separate functional unit of development, and that does not extend 15 beyond the property lines along streets or alleys. A lot as so defined generally consists of a 16 single Assessor's lot, but in some cases consists of a combination of contiguous Assessor's 17 lots or portions thereof where such combination is necessary to meet the requirements of this 18 Code. In order to clarify the status of specific property as a lot under this Code, the Zoning Administrator may, consistent with the provisions of this Code, require such changes in the 19 20 Assessor's records, placing of restrictions on the land records, and other actions as may be 21 necessary to assure compliance with this Code. The definition of "lot" shall also be applicable to piers under the jurisdiction of the Port Commission. 22

- 23
- 24
- 2-
- 25

1	SEC. 102.15. Lot, Corner. A lot bounded on two or more adjoining sides by streets that
2	intersect adjacent to such lot, provided that the angle of intersection of such streets along
3	such lot does not exceed 135 degrees. For the purposes of this Code, no <i>e<u>C</u>orner <i>I<u>L</u>ot shall</i></i>
4	be considered wider or deeper than 125 feet, and the remainder of any lot involved shall be
5	considered to be an iI nterior IL ot. Whenever a eC orner IL ot is resubdivided, only that portion
6	which thereafter is bounded on adjoining sides by streets as herein described shall be a
7	<i>e<u>C</u>orner <u><i>l</i>L</u>ot.</i>
8	SEC. 102.16. Lot, Interior. A lot other than a eCorner ILot.
9	Lot Size (Per Development). The permitted gross lot area for new construction or expansion of
10	existing development.
11	<u>M</u>
12	Mandatory Discretionary Review. A hearing before the Planning Commission that is required
13	by the Planning Code at which the Commission will determine whether to approve, modify, or
14	disapprove a permit application.
15	Manufacturing 1, Heavy. An Industrial Use having the potential of creating substantial noise,
16	smoke, dust, vibration, and/or other environmental impacts or pollution, and including, but not limited
17	<u>to:</u>
18	(a) Concrete mixing, concrete products manufacture,
19	(b) Electric foundry or foundry for nonferrous metals
20	(c) Enameling, lacquering, wholesale paint mixing from previously prepared pigments and
21	<u>vehicles.</u>
22	
23	
24	
25	

1	(d) Woodworking mill, manufacture of woodfibre, sawdust or excelsior products not involving
2	chemical processing,
3	(e) Blast furnace, rolling mill, or smelter; and
4	(f) Ice manufacturing plant.
5	This use is subject to the location and operation controls in Section 202.2(d)
6	Manufacturing 2, Heavy. An Industrial Use having the potential of creating substantial noise,
7	smoke, dust, vibration, and/or other environmental impacts or pollution, and including, but not limited
8	<u>to:</u>
9	(a) Production or refining of petroleum products.
10	(b) Rendering or reduction of fat, bones, or other animal material, where adequate provision is
11	made for the control of odors through the use of surface condensers and direct-flame afterburners or
12	<u>equivalent equipment;</u>
13	(c) Incineration of garbage, refuse, dead animals or parts thereof;
14	This use is subject to the controls in Section 202.2(d).
15	Manufacturing 3, Heavy. An Industrial Use having the potential of creating substantial noise,
16	smoke, dust, vibration, and/or other environmental impacts or pollution, and including, but not limited
17	<u>to:</u>
18	(a) Battery manufacture;
19	(b) Manufacture of corrosive acid or alkali, cement, gypsum, lime, plaster of Paris, explosive,
20	fertilizer, glue or gelatin from fish or animal refuse;
21	(c) Manufacture, refining, distillation, or treatment of any of the following: abrasives, acid
22	(noncorrosive), alcohol, ammonia, asbestos, asphalt, bleaching powder, candles (from tallow),
23	
24	
25	

1	celluloid, chlorine, coal, coke, creosote, dextrine, disinfectant, dye, enamel, gas carbon or lampblack,
2	gas (acetylene or other inflammable), glucose, insecticide, lacquer, linoleum, matches, oilcloth, oil
3	paint, paper (or pulp), petroleum products, perfume, plastics, poison, potash, printing ink, refuse mash
4	or refuse grain, rubber (including balata or gutta-percha or crude or scrap rubber), shellac, shoe or
5	stove polish, soap, starch, tar, turpentine, or varnish.
6	(d) Foundry, structural iron or pipe works, boilermaking where riveting is involved, locomotive
7	works, roundhouse or railroad shop.
8	This use is subject to the location and operation controls in Section 202.2(d)
9	Manufacturing, Light. An Industrial Use that provides for the fabrication or production of
10	goods, by hand or machinery, for distribution to retailers or wholesalers for resale off the premises,
11	primarily involving the assembly, packaging, repairing, or processing of previously prepared
12	materials. Light manufacturing uses include production and custom activities usually involving
13	individual or special design, or handiwork, such as the following fabrication or production activities
14	defined by the Standard Industrial Classification Code Manual as light manufacturing uses:
15	(a) Food processing:
16	(b) Apparel and other garment products;
17	(c) Furniture and fixtures;
18	(d) Printing and publishing of books or newspapers;
19	(e) Leather products;
20	(f) Pottery;
21	(g) Glass-blowing:
22	(h) Commercial laundry, rug cleaning, and dry cleaning facility; or
23	
24	
25	

1	(i) Measuring, analyzing, and controlling instruments; photographic, medical, and optical
2	goods; watches and clocks.
3	It shall not include Trade Shop or Heavy Manufacturing 1,2, or 3. This use is subject to the
4	location and operation controls in Section 202.2(d)
5	Maritime Use. A Use Characteristic defined as any use that requires access to or use of San
6	Francisco Bay waters in order to function or operate in the normal course of business including, but
7	not limited to, uses associated with waterborne commerce, navigation, fisheries, and recreation, and
8	industrial, commercial, and other operations directly related to the conduct of waterborne commerce,
9	navigation, fisheries, or recreation on property subject to public trust. Maritime Uses also includes
10	houseboats or residential uses on the water.
11	Marquee. A permanent roofed structure attached to and supported entirely by a building,
12	including any object or decoration attached to or part of said marquee, no part of which shall be used
13	for occupancy or storage, with the purpose of providing protection from sun and rain and/or
14	embellishment of the façade, as further regulated in Section 3106 of the Building Code.
15	Massage, Chair/Foot. A Retail Sales and Service Use where the only massage service provided
16	is chair or foot massage, such service is visible to the public, and customers are fully clothed at all
17	times.
18	Massage Establishment. A Retail Sales and Service Use defined by Sections 29.1 through
19	29.32 of the San Francisco Health Code, except a use that is a sole proprietorship, as defined in
20	California Business and Professions Code Section 4612(b)(1), and where the sole proprietor is
21	certified pursuant to the California Business and Professions Code Section 4600, et seq., or one that
22	employs or uses only persons certified by the State's Massage Therapy Organization, pursuant to the
23	
24	
25	

1	California Business and Professions Code Section 4600, et seq., provided that the massage
2	establishment has first obtained a permit from the Department of Public Health pursuant to Section
3	29.2 of the San Francisco Health Code, and provided that:
4	(a) The massage use is accessory to a principal use, if the massage use is accessed by the
5	principal use and (1) the principal use is a dwelling unit and the massage use conforms to the
6	requirements of Section 204.1, for accessory uses for dwelling units in R or NC districts; or (2) the
7	principal use is a Tourist Hotel that contains 100 or more rooms or an Institutional Use as defined in
8	this Code; or
9	(b) The only massage service provided is chair massage, such service is visible to the public,
10	and customers are fully clothed at all times.
11	(c) If the massage use does not meet the requirements of (a) or (b), above, then the massage use
12	shall obtain a conditional use permit from the Planning Commission, pursuant to Section 303 of this
13	Code. When considering an application for a conditional use permit pursuant to this Subsection, the
14	Planning Commission shall consider, in addition to the criteria listed in Section 303(c), the criteria
15	outlined in Section 303(o).
16	Medical Cannabis Dispensary. An Institutional Healthcare Use defined in Section 3301(f) of
17	the San Francisco Health Code, which is permitted only if it meets the conditions listed in Section
18	<u>202.2(e).</u>
19	Metal Working. An Industrial use that includes metal working or blacksmith shop; excluding
20	presses of over 20 tons' capacity and machine-operated drop hammers. This use is subject to location
21	and operational controls in Section 202.2(d).
22	
23	
24	
25	

1 SEC. 102.34. Mobile Food Facility. A Mobile Food Facility shall be defined as Retail Sales 2 and Service Use as defined in Public Works Code Section 184.80. Mobile Food Facilities shall 3 comply with the good neighbor policies set forth in Public Works Code Section 184.94. **MOH.** The Mayor's Office of Housing and Community Development or its successor. 4 5 **Mortuary.** A Retail Sales and Services Use that provides funeral services, funeral preparation, 6 or burial arrangements, including retail establishments that predominantly sell or offer for sale 7 caskets, tombstones, or other funerary goods. In RH, RM, RTO, and RC Districts only, this use includes 8 Columbarium use, which provides for the storage of cremated remains in niches. 9 **Motel.** A Retail Sales and Services Use that includes an auto court, motor lodge, tourist court, or other facility similarly identified, contains rooms or suites of rooms, none with individual cooking 10 11 facilities, which are offered for compensation and are primarily for the accommodation of transient 12 guests traveling by automobile, and where each sleeping unit is independently accessible from the 13 outside. This use is subject to the controls listed in Section 202.2(a). 14 *Movie Theater.* A Retail Entertainment, Arts and Recreation Use that displays motion pictures, 15 videos, slides, or closed-circuit television pictures. This use does not include an adult theater, which is 16 regulated as an Adult Business. Removal of a Movie Theater is subject to the controls in Section 202.4. 17 **MTA.** The Municipal Transportation Agency or its successor. 18 **MTA Director.** The Director of MTA or his or her designee. 19 Municipal Railway (Muni). The public transit system owned by the City and under the 20 *jurisdiction of the MTA.* 21 Ν Neighborhood Agriculture. See Agriculture, Neighborhood. 22 23 24 25

1	Neighborhood-Serving Business. A neighborhood-serving business cannot be defined by the
2	type of use, but rather by the characteristics of its customers, types of merchandise or service, its size,
3	trade area, and the number of similar establishments in other neighborhoods. The primary clientele of
4	a "neighborhood-serving business," by definition, is comprised of customers who live and/or work
5	<u>nearby.</u>
6	While a neighborhood-serving business may derive revenue from customers outside the
7	immediately surrounding neighborhood, it is not dependent on out-of-neighborhood clientele.
8	A neighborhood-serving use provides goods and/or services which are needed by residents and
9	workers in the immediate neighborhood to satisfy basic personal and household needs on a frequent
10	and recurring basis, and which if not available require trips outside of the neighborhood.
11	<u>A use may be more or less neighborhood-serving depending upon its trade area. Uses that, due</u>
12	to the nature of their products and service, tend to be more neighborhood-serving are those which sell
13	convenience items such as groceries, personal toiletries, magazines, and personal services such as
14	cleaners, laundromats, and film processing. Uses that tend to be less neighborhood-oriented are those
15	which sell more specialized, more expensive, less frequently purchased comparison goods such as
16	automobiles and furniture.
17	For many uses (such as stores selling apparel, household goods, and variety merchandise),
18	whether a business is neighborhood-serving depends on the size of the establishment: the larger the
19	use, the larger the trade area, hence the less neighborhood-oriented.
20	Whether a business is neighborhood-serving or not also depends in part on the number and
21	availability of other similar establishments in other neighborhoods: the more widespread the use, the
22	more likely that it is neighborhood-oriented.
23	
24	
25	

1	Net Addition. The total amount of gross floor area defined in Planning Code Section 102
2	contained in a development project, less the gross floor area contained in any structure demolished or
3	retained as part of the proposed development project.
4	Nighttime Entertainment. See Entertainment, Nighttime.
5	Non-Auto Vehicle Sales or Rental. A Retail Sales and Service Use offering new or used
6	bicycles, scooters, motorcycles, boats, or other marine vehicles for sale, rent, or lease when conducted
7	entirely within an enclosed building.
8	Non-Commercial Entertainment and Recreation. See Entertainment and Recreation, Non-
9	<u>Commercial.</u>
10	Nonprofit Organization. An organization organized and operated for nonprofit purposes
11	within the provisions of California Revenue and Taxation Code Sections 23701-23710, inclusive, as
12	demonstrated by a written determination from the California Franchise Tax Board exempting the
13	organization from taxes under Revenue and Taxation Code Section 23701.
14	Non-Residential Use. Space within any structure or portion thereof intended or primarily
15	suitable for, or accessory to, occupancy by retail, office, commercial, or uses other than a Residential
16	Use as defined in this Section. For the purposes of Article 4, residential components of Institutional
17	Uses other than Religious Institutions shall be defined as a "residential use," and non-residential use
18	shall not include PDR and publicly owned and operated community facilities.
19	Non-Residential Use Size. The permitted gross floor area allowed each individual non-
20	residential use. Gross Floor Area is defined in this Section of the Code.
21	Non-Retail Use. A type of Commercial Use that involves the sale of goods or services to other
22	businesses rather than the end user, or that does not provide for direct sales to the general public on
23	
24	
25	

1	site. Uses in this category include, but are not limited to, Non-Retail Sales and Service Uses and Non-
2	<u>Retail Automotive Uses.</u>
3	Notice of Special Restrictions. A document recorded with the San Francisco Recorder's Office
4	for any unit subject to this Program detailing the sale and resale or rental restrictions and any
5	restrictions on purchaser or tenant income levels included as a Condition of Approval of the principal
6	project relating to the unit.
7	<u>0</u>
8	Occupied Floor Area. See Floor Area, Occupied.
9	Office, General. A Non-Retail Sales and Service Use that includes space within a structure or
10	portion thereof intended or primarily suitable for occupancy by persons or entities which perform,
11	provide for their own benefit, or provide to others at that location, services including, but not limited
12	to, the following: professional, banking, insurance, management, consulting, technical, sales, and
13	design; and the non-accessory office functions of manufacturing and warehousing businesses,
14	multimedia, software development, web design, electronic commerce, and information technology. This
15	use shall exclude Non-Retail Professional Services as well as Retail Uses; repair; any business
16	characterized by the physical transfer of tangible goods to customers on the premises; wholesale
17	shipping, receiving and storage; and design showrooms or any other space intended and primarily
18	suitable for display of goods.
19	Office Use. A grouping of uses that includes General Office, Retail Professional Services, and
20	Non-Retail Professional Services. This use shall exclude: retail uses other than Retail Professional
21	Services; repair; any business characterized by the physical transfer of tangible goods to customers on
22	
23	
24	
25	

1 the premises; wholesale shipping, receiving and storage; and design showrooms or any other space

2 *intended and primarily suitable for display of goods.*

SEC. 102.18. One Ownership. Ownership of a parcel or contiguous parcels of property or possession thereof under a contract to purchase by a person or persons, firm, corporation or partnership, individually, jointly, in common, or in any other manner whereby such property is under single or unified control. The term shall include condominium ownership. The term "owner" shall mean the person, firm, corporation or partnership exercising one ownership as herein defined.

- 9 <u>Open Air Sales.</u> A Commercial Use Characteristic generally categorized as a Retail Sales and
 10 <u>Service Use that involves open air sale of new and/or used merchandise, except vehicles, but including</u>
- 11 *agricultural products, crafts and/or art work.*
- 12 *Open Recreation Area.* A Non-Commercial Entertainment, Arts and Recreation Use that is not
- 13 *publicly owned which is not screened from public view, has no structures other than those necessary*
- 14 and incidental to the open land use, is not operated as a gainful business, and is devoted to outdoor
- 15 <u>recreation such as golf, tennis, or riding.</u>
- SEC. 102.19. Open Space, Required. Any front setbacks, side or rear yards, courts,
 usable open space or other open area provided in order to meet the requirements of this
 Code.
- 19

SEC. 102.20. Open Use. Any use of a lot that is not conducted within a *b*<u>B</u>uilding.

20 *SEC. 102.32.* Ornamental Fencing. A decorative metal fence *shall be* made of wrought 21 iron or fencing that gives the appearance of wrought-iron fencing, but expressly excludes 22 plastic-based materials, barbed wire, similar non-decorative fences as well as traditional 23

- 24
- .
- 25

1 chain-link or woven wire fences. Chain-link or woven wire fences may be used if the fencing 2 visible from the public right-of-way is bordered by rails on the top and bottom and has well-3 built columns that are at least 8-" inches wide and are topped with caps. The columns shall be spaced no more than 8-' feet apart. 4 Outdoor Activity Area. A Commercial Use characteristic defined as an area associated with a 5 6 legally established use, not including primary circulation space or any public street, located outside of 7 a building or in a courtyard, which is provided for the use or convenience of patrons of a commercial 8 establishment including, but not limited to, sitting, eating, drinking, dancing, and food-service 9 activities. 10 Р 11 *Parcel Delivery Service*. See Service, Parcel Delivery. 12 Parking Garage, Private. A Non-Retail Automotive Use that provides temporary parking 13 accommodations for automobiles, trucks, vans, bicycles, or motorcycles in a garage not open to the 14 general public, without parking of recreational vehicles, mobile homes, boats, or other vehicles, or 15 storage of vehicles, goods, or equipment. Provisions regulating automobile parking are set forth in 16 Sections 155, 156, 157, and other provisions of Article 1.5 of this Code. 17 **Parking Garage, Public.** A Retail Automotive Use that provides temporary parking 18 accommodations for automobiles, trucks, vans, bicycles, or motorcycles in a garage open to the 19 general public, without parking of recreational vehicles, mobile homes, boats, or other vehicles, or 20 storage of vehicles, goods, or equipment. Provisions regulating automobile parking are set forth in 21 Sections 155, 156, 157, and other provisions of Article 1.5 of this Code. 22 23 24

25

1	Parking Lot, Private. A Non-Retail Automotive Use that provides temporary off-street parking
2	accommodations for private automobiles, trucks, vans, bicycles, or motorcycles on an open lot or lot
3	surrounded by a fence or wall not open to the general public, without parking of recreational vehicles,
4	motor homes, boats, or other vehicles, or storage of vehicles, goods, or equipment. Provisions
5	regulating automobile parking are set forth in Sections 155, 156, 157, and other provisions of Article
6	1.5 of this Code.
7	Parking Lot, Public. A Retail Automotive Use that provides temporary parking
8	accommodations for private automobiles, trucks, vans, bicycles, or motorcycles on an open lot or lot
9	surrounded by a fence or wall open to the general public, without parking of recreational vehicles,
10	motor homes, boats, or other vehicles, or storage of vehicles, goods, or equipment. Provisions
11	regulating automobile parking are set forth in Sections 155, 156, 157, and other provisions of Article
12	1.5 of this Code.
13	Passive Outdoor Recreation. A Non-Commercial Entertainment, Arts and Recreation Use
14	defined as an open space used for passive recreational purposes that is not publicly owned and is not
15	screened from public view, has no structures other than those necessary and incidental to the open land
16	use, is not served by vehicles other than normal maintenance equipment, and has no retail or wholesale
17	sales on the premises. Such open space may include, but not necessarily be limited to, a park,
18	playground, or rest area.
19	PDR Use. See Production, Distribution, and Repair Use.
20	SEC. 102.33. Permeable Surfaces. Permeable surfaces are those that allow
21	stormwater to infiltrate the underlying soils. Permeable surfaces shall include, but not be
22	limited to, vegetative planting beds, porous asphalt, porous concrete, single-sized aggregate,
23	
24	
25	

1 open-jointed blocks, stone, pavers, or brick that are loose-set and without mortar. Permeable 2 surfaces are required to be contained so neither sediment nor the permeable surface 3 discharges off the site.

- 4 **Pharmacy.** A Retail Sales and Service Use in which the profession of pharmacy is practiced and where prescriptions are compounded and offered for sale. This Section shall not be construed to 5 6 limit any qualifying pharmacy from offering other retail goods in addition to prescription 7 pharmaceuticals. Pharmacies are subject to controls in Section 202.2(a).
- 8

Philanthropic Facility. See Social Service or Philanthropic Facility.

SEC. 102.21. Plan Dimensions. The linear horizontal dimensions of a building or 9 structure, at a given level, between the outside surfaces of its exterior walls. The "length" of a 10 building or structure is the greatest plan dimension parallel to an exterior wall or walls and is 11 12 equivalent to the horizontal dimension of the corresponding elevation of the building or 13 structure at that level. The "diagonal dimension" of a building or structure is the plan 14 dimension between the two most separated points on the exterior walls.

- Planning Commission (Commission). The San Francisco Planning Commission. 15
- 16

- **Planning Department (Department).** The San Francisco Planning Department. For purposes 17 of Article 4, may include the Planning Department's designee, including the Mayor's Office of Housing
- 18 and other City agencies or departments.
- 19 Post-Secondary Educational Institution. An Institutional Education Use, public or private,
- 20 that is certified by the Western Association of Schools and Colleges, provides educational services such
- 21 as a college or university, and has met the applicable provisions of Section 304.5 of this Code
- 22 concerning institutional master plans. Such institution may include employee or student dormitories
- 23
- 24
- 25

3	Power Plant. A Industrial Use defined as a steam, fossil-fuel, or any other type of thermal
4	power plant. A Power Plant shall mean each individual power generation unit capable of independent
5	operation, but shall not include on-site power generation units less than ten megawatts in size.
6	Intensification of a Power Plant use requires Conditional Use authorization per Section 178(c), and is
7	subject to the controls in Section 202.2(d).
8	Principal Façades. See Façades, Principal.
9	Production, Distribution, and Repair (PDR) Use. A grouping of uses that includes, but is not
10	limited, to all Industrial and Agricultural Uses, Ambulance Services, Animal Hospital, Automotive
11	Service Station, Automotive Repair, Automotive Wash, Arts Activities, Business Services, Cat Boarding,
12	Catering Service, Commercial Storage, Kennel, Motor Vehicle Tow Service, Livery Stable, Parcel
13	Delivery Service, Public Utilities Yard, Storage Yard, Trade Office, Trade Shop, Wholesale Sales, and
14	Wholesale Storage.
15	Public Facility. An Institutional Use that consists of publicly or privately owned use that
16	provides public services to the community, whether conducted within a building or on an open lot, and
17	which has operating requirements that necessitate location within the district and is in compliance with
18	the General Plan, including civic structures (such as museums, post offices, administrative offices of
19	government agencies), public libraries, police stations, and transportation facilities. Such use shall not
20	include service yards, machine shops, garages, incinerators, and publicly operated parking in a garage
21	or lot (Public Automobile Parking Garages and Lots).
22	
23	
24	
25	

and other housing operated by and affiliated with the institution. Such institution shall not have

Supervisor Wiener BOARD OF SUPERVISORS

1

2

industrial arts as its primary course of study.

1	Public Transportation Facility. A Utility and Infrastructure Use involving passenger terminal
2	facilities for mass transportation of a single or combined modes including, but not limited to, aircraft,
3	ferries, fixed-rail vehicles and buses, whether public or privately owned or operated, when in
4	conformity with the General Plan. In Districts where such uses are permitted, conditional use
5	authorization shall be required if the facility is: (a) an Automotive Use, as defined in this Section; and
6	(b) other than a boarding platform, bus stop, transit shelter, or similar ancillary feature of a transit
7	system; or(c) a landing field for aircraft.
8	Public Utilities Yard. A Utility and Infrastructure Use that is defined as a service yard for
9	public utility, or public use of a similar character, if conducted entirely within an area completely
10	enclosed by a wall or concealing fence not less than six feet high.
11	<u>Q</u>
12	<u>None.</u>
13	<u>R</u>
14	<u>Rear Façade.</u> See Façade, Rear.
14 15	<u>Rear Façade.</u> See Façade, Rear. Recreation. See Entertainment and Recreation Use.
15	Recreation. See Entertainment and Recreation Use.
15 16	Recreation. See Entertainment and Recreation Use. Religious Institution . An Institutional Community Use with a tax-exempt status as a religious
15 16 17	Recreation. See Entertainment and Recreation Use. <u>Religious Institution.</u> An Institutional Community Use with a tax-exempt status as a religious <u>institution granted by the United States Government and that is used primarily for collective worship or</u>
15 16 17 18	Recreation. See Entertainment and Recreation Use. Religious Institution. An Institutional Community Use with a tax-exempt status as a religious institution granted by the United States Government and that is used primarily for collective worship or ritual or observance of common religious beliefs. Such institution may include, on the same lot, the
15 16 17 18 19	Recreation. See Entertainment and Recreation Use. Religious Institution. An Institutional Community Use with a tax-exempt status as a religious institution granted by the United States Government and that is used primarily for collective worship or ritual or observance of common religious beliefs. Such institution may include, on the same lot, the housing of persons who engage in supportive activity for the institution.
15 16 17 18 19 20	Recreation. See Entertainment and Recreation Use. Religious Institution. An Institutional Community Use with a tax-exempt status as a religious institution granted by the United States Government and that is used primarily for collective worship or ritual or observance of common religious beliefs. Such institution may include, on the same lot, the housing of persons who engage in supportive activity for the institution. Replacement of Use. The total amount of Gross Floor Area, as defined in Section 102 of this
15 16 17 18 19 20 21	Recreation. See Entertainment and Recreation Use. Religious Institution. An Institutional Community Use with a tax-exempt status as a religious institution granted by the United States Government and that is used primarily for collective worship or ritual or observance of common religious beliefs. Such institution may include, on the same lot, the housing of persons who engage in supportive activity for the institution. Replacement of Use. The total amount of Gross Floor Area, as defined in Section 102 of this Code, to be demolished and reconstructed by a development project.
15 16 17 18 19 20 21 22	Recreation. See Entertainment and Recreation Use. Religious Institution. An Institutional Community Use with a tax-exempt status as a religious institution granted by the United States Government and that is used primarily for collective worship or ritual or observance of common religious beliefs. Such institution may include, on the same lot, the housing of persons who engage in supportive activity for the institution. Replacement of Use. The total amount of Gross Floor Area, as defined in Section 102 of this Code, to be demolished and reconstructed by a development project.

1	Residential Building. Any structure containing one or more Residential Units as a principal
2	use, regardless of any other uses present in the building.
3	Residential Care Facility. An Institutional Healthcare Use providing lodging, board and care
4	for a period of 24 hours or more to persons in need of specialized aid by personnel licensed by the
5	State of California. Such facility shall display nothing on or near the facility that gives an outward
6	indication of the nature of the occupancy except for a sign as permitted by Article 6 of this Code, shall
7	not provide outpatient services, and shall be located in a structure which remains residential in
8	character. Such facilities shall include, but not necessarily be limited to, a board and care home, family
9	care home, long-term nursery, orphanage, rest home or home for the treatment of addictive, contagious
10	or other diseases, or psychological disorders.
11	Residential Hotel. See Hotel, Residential.
12	Residential Unit. A legal conforming or non-conforming Dwelling Unit or a legal non-
13	conforming Live/Work Unit
14	Residential Use. A Use Category consisting of uses that provide housing for San Francisco
15	residents, rather than visitors, including Dwelling Units, Group Housing, Residential Hotels, and
16	Senior Housing, and for the purposes of Article 4 only any residential components of Institutional Uses.
17	Single Room Occupancy and Student Housing designations are consider characteristics of certain
18	<u>Residential Uses.</u>
19	Restaurant. A Retail Sales and Service Use that serves prepared, ready-to-eat cooked foods to
20	customers for consumption on or off the premises and which has seating. It may have a Take-Out Food
21	use as defined by Planning Code Section 790.122 as a minor and incidental use. It may provide on-site
22	beer, wine, and/or liquor sales for drinking on the premises (with ABC license types 41, 47, 49, 59, or
23	
24	
25	

1	75); however, if it does so, it shall be required to operate as a Bona Fide Eating Place as defined in
2	Section 790.142. It is distinct and separate from a Limited-Restaurant. Such businesses shall operate
3	with the specified conditions in Section 202.2(a).
4	It shall not be required to operate within an enclosed building pursuant to Section 703.2(b)(1)
5	so long as it is also a Mobile Food Facility as defined in Section 102.34. Any associated outdoor
6	seating and/or dining area is subject to regulation as an Outdoor Activity Area as set forth elsewhere in
7	this Code.
8	Restaurant, Limited. A Retail Sales and Service Use that serves ready-to-eat foods and/or
9	drinks to customers for consumption on or off the premises, that may or may not have seating. It may
10	include wholesaling, manufacturing, or processing of foods, goods, or commodities on the premises as
11	an accessory use as set forth in Section $703.2(b)(1)(C)(v)$. It includes, but is not limited to, specialty
12	foods provided by bakeries, delicatessens, and confectioneries meeting the above characteristics, but it
13	is distinct from a Restaurant, and a Bar. It may also operate as a Take-Out Food use. It shall not
14	provide on-site beer and/or wine sales for consumption on the premises, but may provide off-site beer
15	and/or wine sales for consumption off the premises with a California Alcoholic Beverage Control
16	Board License type 20 (off-sale beer and wine) within the accessory use limits as set forth in Section
17	703.2(b)(1)(C)(vi). Such businesses shall operate with the specified conditions in Section 202.2(a).
18	Retail Entertainment, Arts and Recreation. See Entertainment, Arts and Recreation, Retail.
19	Retail Sales and Service, General. A Retail Sales and Service Use that provides goods and/or
20	services to the general public and that is not listed as a separate Retail Sales and Service Use in this
21	Section of the Code.
22	
23	
24	
25	

1	Retail Use. A Commercial Use that includes uses that involve the sale of goods, typically in
2	small quantities, or services directly to the ultimate consumer or end user including, but not limited to,
3	Retail Sales and Service Uses, Commercial Entertainment, Arts and Recreation Uses, and Retail
4	<u>Automotive Uses.</u>
5	<u>S</u>
6	Sales and Services, Non-Retail. A Commercial Use category that includes uses that involve the
7	sale of goods or services to other businesses rather than the end user, or that does not provide for
8	direct sales to the consumer on site. Uses in this category include, but are not limited to: Business
9	Services, Catering, Laboratory, Life Science, Commercial Storage, Design Professional, Non-Retail
10	Professional Service, General Office, Wholesale Sales, Wholesale Storage, and Trade Office.
11	Sales and Services, Retail. A Commercial Use Category that includes uses that involve the sale
12	of goods, typically in small quantities, or services directly to the ultimate consumer or end user with
13	some space for retail service on site excluding Retail Entertainment Arts and Recreation, and Retail
14	Automobile Uses and including, but not limited to: Adult Business, Animal Hospital, Bar, Cat
15	Boarding, Fringe Financial Services, Tourist Oriented Gift Store, General Grocery Store, Specialty
16	Grocery Store, Gym, Hotel, Jewelry Store, Kennel, Liquor Store, Massage Establishment, Chair and
17	Foot Massage, Mobile Food Facility, Mortuary (Columbarium), Non-Auto Sales, Pharmacy,
18	Restaurant, Limited Restaurant, General Retail Sales and Service, Financial Services, Limited
19	Financial Services, Health Services, Motel, Personal Services, Retail Professional Services, Self-
20	Storage, Take-Out Food Facility, Tobacco Paraphernalia Store, and Trade Shop.
21	San Francisco. The City and County of San Francisco.
22	
23	
24	

1	School. An Institution Educational Use, public or private, certified by the Western Association
2	of Schools and Colleges that provides educational instruction to students in kindergarten through
3	twelfth grade. Such institution may include employee or student dormitories and other housing
4	operated by and affiliated with the institution. This use is distinct and separate from a Post-Secondary
5	Educational Institution, which is defined under this Section of the Code.
6	Senior Housing. A Residential Use defined as dwellings that are specifically designed for and
7	occupied by senior citizens. Senior Housing is subject to the conditions listed in Section 202.2(h).
8	Service, Ambulance. A Non-Retail Automotive Use that provides medically related
9	transportation services.
10	Service, Business. A Non-Retail Sales and Service Use that provides the following kinds of
11	services to businesses and/or to the general public and does not fall under the definition of Office:
12	radio and television stations, newspaper bureaus, magazine and trade publication publishing,
13	microfilm recording, slide duplicating, bulk mail services, parcel shipping services, parcel labeling and
14	packaging services, messenger delivery/courier services, sign painting and lettering services, or
15	building maintenance services.
16	Service, Financial. A Retail Sales and Service Use that provides banking services and products
17	to the public, such as banks, savings and loans, and credit unions, when occupying more than 15 feet of
18	linear frontage or 200 square feet of gross floor area. Any applicant for a financial service use shall
19	provide the Planning Department with a true copy of the license issued to it by the State of California.
20	Service, Fringe Financial. A Retail Sales and Service Use that provides banking services and
21	products to the public and is owned or operated by a "check casher" as defined in California Civil
22	Code Section 1789.31, as amended from time to time, or by a "licensee" as defined in California
23	
24	
25	

1	Financial Code Section 23001(d), as amended from time to time. Any applicant for a fringe financial
2	service use shall provide the Department with a true copy of the license issued to it by the State of
3	<u>California. A Nonprofit Fringe Financial Service shall mean a Fringe Financial Service that is</u>
4	exempted from payment of income tax under Section 23701(d) of the California Revenue and Taxation
5	Code and Section 501(c)(3) of the Internal Revenue Code of the United States. Any such Nonprofit
6	Fringe Financial Service shall provide the Planning Department with a true copy(ies) of its income tax
7	documentation demonstrating its exemption from payment of income tax under State and Federal Law.
8	<u>A new Fringe Financial Service, with the exception of a Nonprofit Fringe Financial Service, shall not</u>
9	locate within one-quarter mile of an existing Fringe Financial Service.
10	Service, Health. A Retail Sales and Service Use that provides medical and allied health services
11	to the individual by physicians, surgeons, dentists, podiatrists, psychologists, psychiatrists,
12	acupuncturists, chiropractors, or any other health-care professionals when licensed by a State-
13	sanctioned Board overseeing the provision of medically oriented services. It includes a clinic, primarily
14	providing outpatient care in medical, psychiatric, or other health services, and not part of a Hospital or
15	medical center, as defined by this Section of the Code. It also includes a massage establishment, as
16	defined by Sections 29.1 through 29.32 of the Health Code, that is a sole proprietorship, as defined in
17	California Business and Professions Code Section 4612(b)(1), and where the sole proprietor is
18	certified pursuant to the California Business and Professions Code Section 4600, et seq., and one that
19	employs or uses only persons certified by the State's Massage Therapy Organization, pursuant to the
20	California Business and Professions Code Section 4600, et seq.
21	Service, Instructional. A Retail Sales and Service Use that includes instructional services not
22	certified by the State Educational Agency, such as art, dance, exercise, martial arts, and music classes.
23	
24	
25	

1	Service, Limited Financial. A Retail Sales and Service Use that provides banking services,
2	when not occupying more than 15 feet of linear frontage or 200 square feet of gross floor area.
3	Automated teller machines, if installed within such a facility or on an exterior wall as a walk-up
4	facility, are included in this category; however, these machines are not subject to the hours of
5	operation, as defined in this Section of the Code and as set forth in the respective zoning district. Any
6	applicant for a limited financial service use shall provide the Planning Department with a true copy of
7	the license issued to it by the State of California.
8	Service, Motor Vehicle Tow. A Non-Retail Automotive Use that provides vehicle towing
9	service, including accessory vehicle storage, when all tow trucks used and vehicles towed by the use
10	are parked or stored on the premises.
11	Service, Non-Retail Professional. A Non-Retail Sales and Service Office Use that provides
12	professional services to other businesses including, but not limited to, accounting, legal, consulting,
13	insurance, real estate brokerage, advertising agencies, public relations agencies, computer and data
14	processing services, employment agencies, management consultants and other similar consultants,
15	telephone message services, and travel services. This use may also provide services to the general
16	public but is not required to. This use shall not include research services of an industrial or scientific
17	nature in a commercial or medical laboratory, other than routine medical testing and analysis by a
18	health-care professional or hospital.
19	Service, Parcel Delivery. A Non-Retail Automotive Use limited to facilities for the unloading,
20	sorting, and reloading of local retail merchandise for home deliveries where the operation is conducted
21	entirely within a completely enclosed building, including garage facilities for local delivery trucks, but
22	
23	
24	
25	

1	excluding repair shop facilities. Where permitted in PDR Districts, this use is not required to be
2	operated within a completely enclosed building.
3	Service, Personal. A Retail Sales and Services Use that provides grooming services to the
4	individual, including salons, cosmetic services, tattoo parlors, and health spas, bathhouses, and steam
5	rooms. Personal Service does not include Massage Establishments or Gym, which are defined
6	separately in this Section.
7	Service, Philanthropic Administrative. An Institutional Community use that provides executive,
8	management, administrative, and clerical services and support related to philanthropic activities that
9	serve non-profit institutions and organizations; such philanthropic activities may include funding and
10	support of eductional, medical, environmental, cultural, and social services institutions and
11	organizations. Such uses:
12	(a) may not be located on the first story of buildings where the most recent prior use was any
13	use other than residential or office; and
14	(b) may be located in a single undivided space not physically separated from a residential use;
15	provided that:
16	(1) any Residential Conversion above the first story, associated with, or following
17	commencement of such use, shall be considered a conditional use requiring approval pursuant to
18	<u>Section 703.2(b)(1)(B); and</u>
19	(2) any loss of Dwelling Units described in Section 317 of this Code shall require
20	approval as provided in Section 317.
21	Service, Retail Professional. A Retail Sales and Service Use that provides to the general
22	public, general business, or professional services including, but not limited to, management, clerical,
23	
24	
25	

1	accounting, legal, consulting, insurance, real estate brokerage, and travel services. It may provide
2	services to the business community, provided that it also provides services to the general public.
3	Otherwise, it shall be considered a Non-Retail Professional Service Use as defined in this Section of the
4	<u>Planning Code.</u>
5	This use does not include research service of an industrial or scientific nature in a commercial
6	or medical laboratory, other than routine medical testing and analysis by a health-care professional or
7	<u>hospital.</u>
8	Shipyard. An Industrial Use that includes the building and repairing of ships.
9	Single Room Occupancy (SRO) Unit. A Residential Use characteristic, defined as a Dwelling
10	Unit or Group Housing room consisting of no more than one occupied room with a maximum gross
11	floor area of 350 square feet and meeting the Housing Code's minimum floor area standards. The unit
12	may have a bathroom in addition to the occupied room. As a Dwelling Unit, it would have a cooking
13	facility and bathroom. As a group housing room, it would share a kitchen with one or more other single
14	room occupancy unit/s in the same building and may also share a bathroom. A single room occupancy
15	building (or "SRO" building) is one that contains only SRO units and accessory living space.
16	Small Enterprise Workspace (S.E.W.). An S.E.W. is a use comprised of discrete workspace
17	units of limited size that are independently accessed from building common areas. S.E.W.'s are subject
18	to the controls listed in Section 202.2(g)
19	Social Service or Philanthropic Facility. An Institutional Community Use providing assistance
20	of a charitable or public service nature, and not of a profit-making or commercial nature.
21	SOMA. The area bounded by Market Street to the north, The Embarcadero to the east, King
22	Street to the south, and South Van Ness and Division Streets to the west.
23	
24	
25	

1	Specialty Grocery. See Grocery, Specialty.
2	Sports Stadium. A Retail Entertainment, Arts and Recreation Use that includes any open-air
3	sports stadium or arena, if conducted on premises not less than 200 feet from any R District.
4	Storage, Commercial. A Non-Retail Sales and Service Use defined as a facility that stores
5	within an enclosed building: contractors' equipment, building materials, or goods or materials used by
6	other businesses at other locations. This use shall not include the storage of waste, salvaged materials,
7	automobiles, inflammable or highly combustible materials, and wholesale goods or commodities.
8	Storage, Self. A Retail Sales and Service Use defined as a facility that stores, within an
9	enclosed building, household and personal goods.
10	Storage, Volatile Materials. An Industrial Use defined as bulk storage of inflammable, highly
11	combustible, or explosive materials.
12	Storage, Wholesale. A Non-Retail Sales and Service Use defined as a facility that stores, within
13	an enclosed building, wholesale merchandise that is not accessory to a Wholesale Sales use. This use
14	includes cold storage facilities, but not storage of inflammables or hazardous materials, which is
15	<u>covered under Hazardous Materials Storage.</u>
16	Storage Yard. An Industrial Use involving the storage of building materials or lumber, stones
17	or monuments, livestock feed, or contractors' equipment, if conducted within an area enclosed by a
18	wall or concealing fence not less than six feet high. This use does not include Vehicle Storage or a
19	Hazardous Waste Facility.
20	SEC. 102.23. Story. That portion of a building, except a mezzanine as defined in the Building
21	Code, included between the upper surface of any floor and the upper surface of the floor next
22	
23	
24	
25	

above, except that the topmost story shall be that portion of a building included between the
upper surface of the topmost floor and the ceiling or roof above.

- 3 Any mezzanine, or intermediate level, shall be considered part of a story constituted by another 4 floor provided it is an open and integral part of the story or room of which it is a portion. There shall 5 be only one such mezzanine per story and it shall have a minimum glazed or unglazed opening of 50 6 percent on the interior side of the room or story and an area not exceeding one-third of the floor area 7 of the story or room in which it is located. Any mezzanine not meeting these criteria shall be considered 8 a separate story. 9 (a) **First Story.** The highest building story with a floor level that is not more than six feet above grade at the centerline of the frontage of the lot where grade is defined. 10 (1) Grade. For purposes of this definition, "grade" is the point of elevation of the 11 12 finished surface of the ground, paving, or sidewalk at the property line located along primary frontage, 13 *i.e.*, any street frontage between two consecutive streets or alleys where the total street frontage is 14 entirely within an NC District. If the lot has more than one property line or no property line located 15 along primary frontage, the Zoning Administrator shall choose the property line facing a street or alley 16 where the grade is defined. In such situations, the Zoning Administrator shall favor streets that serve as 17 major transportation routes, major or secondary thoroughfares, and streets along which other 18 commercial districts are located. When the property line is five feet or more from the building frontage, 19 grade shall be taken at the surface of the ground, paving, or sidewalk along the building frontage. 20 (2) Provisions in Section 260 of this Code shall apply in defining the point of 21 measurement at grade, where the building steps laterally in relation to the street used to define grade. 22 (b) Second Story. The story above the first story. 23 24
- 25

1	(c) Third Story and Above. The story or stories above the second story and below the ceiling of
2	the topmost story of a building.
3	(d) Basement. Space located below the first story of a building when such space is of sufficient
4	floor to ceiling height for legal occupancy.
5	SEC. 102.24. STORY, GROUND. The lowest story of a building, other than a basement or
6	cellar as defined in the Building Code.
7	SEC. 102.25. Street. A right-of-way, 30 feet or more in width, permanently dedicated to
8	common and general use by the public, including any avenue, drive, boulevard, or similar
9	way, but not including any freeway or highway without a general right of access for abutting
10	properties.
11	SEC. 102. 27. Structural Alterations. Any change in the supporting members of a
12	<i>b<u>B</u>uilding, such as bearing walls, columns, beams, or girders.</i>
13	SEC. 102.26. Structure. Anything constructed or erected that requires fixed location on
14	the ground or attachment to something having fixed location on the ground.
15	SEC. 102.36. Student Housing. Student Housing is A Residential Use characteristic
16	defined as a living space for students of accredited <u><i>pP</i></u> ost- <u>sS</u> econdary Educational Institutions
17	that may take the form of dD welling HU nits, gG roup hH ousing, or H SRO $Unit$ and is owned,
18	operated, or otherwise controlled by an accredited Post-Secondary Educational Institution as
19	defined in Section 209.3(i) of this Code. Unless expressly provided for elsewhere in this Code,
20	the use of Student Housing is permitted where the form of housing is permitted in the
21	underlying Zoning District in which it is located. Student Housing may consist of all or part of a
22	
23	
24	
25	

building, and Student Housing owned, operated, or controlled by more than one <u>pP</u>ost <u>sS</u>econdary Educational Institution may be located in one building.

3 <u>T</u>

4 <u>Take-Out Food</u>. Retail Sales and Service Use without seating that provides ready-to-eat food

- 5 to a high volume of customers, who carry out the food for off-premises consumption. It sells in
- 6 <u>disposable wrappers or containers ready-to-eat food, which is prepared on the premises and generally</u>
- 7 *intended for immediate consumption off the premises.*
- 8 <u>It includes, but is not limited to, delicatessens, ice cream and cookie stores, and retail bakeries.</u>
- 9 It does not include retail grocery stores with accessory take-out food activity, as described in Section
- 10 <u>703.2(b)(1)(C) of this Code, or retail uses that sell prepackaged or bulk ready-to-eat foods with no on-</u>
- 11 *site food preparation area, such as confectionery or produce stores.*
- 12 It may provide off-site beer, wine, and/or liquor sales for consumption off the premises (with
- 13 <u>ABC license 20 or 21).</u>
- 14 <u>Tobacco Paraphernalia Establishment</u>. A Retail Sales and Service Use where more than 10
- 15 *percent of the square footage of occupied floor area, as defined in Section 102, or more than 10 linear*
- 16 *feet of display area projected to the floor, whichever is less, is dedicated to the sale, distribution,*
- 17 *delivery, furnishing, or marketing of Tobacco Paraphernalia from one person to another. For purposes*
- 18 of Sections 719, 719.1, 786, 723, and 723.1 of this Code, Tobacco Paraphernalia Establishments shall
- 19 <u>mean retail uses where Tobacco Paraphernalia is sold, distributed, delivered, furnished, or marketed</u>
- 20 from one person to another. "Tobacco Paraphernalia" means paraphernalia, devices, or instruments
- 21 *that are designed or manufactured for the smoking, ingesting, inhaling, or otherwise introducing into*
- 22 *the body of tobacco, products prepared from tobacco, or controlled substances as defined in California*
- 23
- 24
- 25

1	Health and Safety Code Sections 11054, et seq. "Tobacco Paraphernalia" does not include lighters,
2	matches, cigarette holders, any device used to store or preserve tobacco, tobacco, cigarettes, cigarette
3	papers, cigars, or any other preparation of tobacco that is permitted by existing law. Medical Cannabis
4	Dispensaries, as defined in Section 3301(f) of the San Francisco Health Code, are not Tobacco
5	Paraphernalia Establishments.
6	Trade Offices. A Non-Retail Sales and Service Use that includes business offices of building,
7	plumbing, electrical, painting, roofing, furnace, or pest control contractors, if no storage of equipment
8	or items for wholesale use are located on site. It may also include incidental accessory storage of office
9	supplies and samples if located entirely within an enclosed building having no openings other than
10	fixed windows or exits required by law within 50 feet of an R District, and if the storage of equipment
11	and supplies does not occupy more than of the total gross floor area of the use. No processing of
12	building materials, such as mixing of concrete or heating of asphalt shall be conducted on the
13	premises. Parking, loading, and unloading of all vehicles used by the contractor shall be located
14	entirely within the building containing the use.
15	Trade School. An Institutional Education Use, public or private, where industrial arts is the
16	primary course of study. Such use is not required to submit an institutional master plan pursuant to
17	Section 304.5 of this Code.
18	Trade Shop. A Retail Sales and Service Use that provides custom-crafted goods and/or
19	services for sale directly to the consumer, reserving some storefront space for display and retail
20	service, subject to the conditions in Section 202.2. A trade shop includes, but is not limited to:
21	(a) Repair of personal apparel, accessories, household goods, appliances, furniture and similar
22	items, but excluding repair of motor vehicles and structures;
23	
24	
25	

- 2 (c) Carpentry;
- 3 (d) Printing of a minor processing nature, including multi-copy and blueprinting services and
- 4 printing of pamphlets, brochures, resumes, and small reports, but excluding printing of books,
- 5 <u>magazines, or newspapers;</u>
- 6 <u>(e) Tailoring; and</u>
- 7 (f) Other artisan craft uses, including fine arts uses. Arts Activities and Light Manufacturing
- 8 <u>shall be considered distinct from Trade Shops.</u>
- 9 <u>*Treasurer.*</u> The Treasurer for the City and County of San Francisco.
- 10 <u>Truck Terminal.</u> An Industrial Use where trucks meet and transfer goods to each other for
- 11 *shipment to other places.*
- 12 <u>U</u>
- 13 *Urban Agriculture.* See Agriculture, Urban.

14 *SEC. 102.28.* Use. The purpose for which land or a structure, or both, are legally 15 designed, constructed, arranged, or intended, or for which they are legally occupied or 16 maintained, let, or leased.

17 <u>Use Size (Non-Residential).</u> See Non-Residential Use Size.

18 <u>Utility and Infrastructure.</u> A Use Category that includes Community Recycling Center,

19 Internet Service Exchange, Public Transportation Facility, Public Utilities Yard, Wireless

20 <u>Telecommunications Service (WTS) Facility, and Utility Installation.</u>

- 21 *Utility Installation*. A Utility and Infrastructure Use that includes, but is not necessarily limited
- 22 to, water, gas, electric, transportation, or communications utilities, or public service facility, provided

23

- 24
- 25

1	that operating requirements necessitate placement at this location. This use does not include Wireless
2	Telelcommunication Facilities, or Public Transportation Facilities, as defined in this Section of the
3	<u>Code.</u>
4	
5	
6	
7	
8	
9	
10	
11	
12	
13	
14	
15	
16	
17	
18	
19	
20	
21	
22	
23	
24	
25	

1 <u>V</u>

2	Vehicle Storage Garage. A Retail Automotive Use that provides for the storage of buses,
3	recreational vehicles, mobile homes, trailers, or boats and/or storage for more than 72 hours of other
4	vehicles in an enclosed structure. It shall not include rooftop storage. A Vehicle Storage Garage shall
5	comply with the street frontage requirements of the district in which it is located.
6	Vehicle Storage Lot. A Retail Automotive Use that provides for the storage of buses,
7	recreational vehicles, mobile homes, trailers, or boats and/or storage for more than 72 hours of other
8	vehicles on an open lot. It shall not include rooftop storage. Vehicle Storage Lots shall comply with the
9	Screening and Greening requirements of Section 142.
10	SEC. 102.31. Vehicular Use Areas. Vehicular use areas are defined as any An area of a lot
11	not located within any enclosed or partially enclosed structure and that is devoted to a use by
12	or for motor vehicles including parking (accessory or non-accessory); and aA utomotive uU ses
13	as defined in Section 223 that are not enclosed by a structure including, but not limited to,
14	storage of automobiles, trucks or other vehicles; gasoline stations; car washes; motor vehicle
15	repair shops; loading areas; and service areas. Vehicular use areas shall be subject to
16	landscaping and screening requirements of Section 142(b). under the following circumstances:
17	(a) Construction or installation of any vehicular use area;
18	(b) Existing vehicular use areas that are accessory to an existing principal use if the property
19	will add gross floor area equal to 20 percent or more of the gross floor area of the existing buildings
20	on the lot or 3,000 square feet, whichever is less;
21	(c) The repair, rehabilitation or expansion of any existing vehicular use are, if such change
22	would increase the number of existing parking spaces by 4 or more spaces; or
23	
24	
25	

1	(d) The excavation and reconstruction of an existing vehicular use area if such excavation
2	involves the removal of 200 square feet or more of the asphalt, concrete or other pavement devoted to
3	vehicular use. This provision does not apply to resurfacing of pavement due to emergency work on
4	underground storage tanks, other emergency utility access, or in response to a public health and safety
5	action required by the local, state, or federal government.
6	\underline{W}
7	Waiver Agreement. An agreement acceptable in form and substance to the City Attorney and
8	the Planning Department under which the City agrees to waive all or a portion of the Community
9	Improvements Impact Fee.
10	Walk-Up Facility. A Use Characteristic defined as a structure designed for provision of
11	pedestrian-oriented services when located on an exterior building wall, including window service, self-
12	service operations, and automated bank teller machines (ATMs).
13	Wholesale Sales. A Non-Retail Sales and Service Use that exclusively provides goods or
14	commodities for resale or business use, including accessory storage. It shall not include a
15	nonaccessory storage warehouse.
16	SEC. 102.30. Width, of a Street or Alley. Unless specified elsewhere in this Code, the
17	width of a street or alley shall be the distance measured along a line that is perpendicular to
18	the centerline of that street or alley and extends from the mid-point of the front property line of
19	a given parcel to a front property line on the opposite side of that street or alley.
20	Wireless Telecommunication Services (WTS) Facility: A Utility and Infrastructure Use defined
21	as facility that sends and/or receives wireless radio frequency (RF) signals, AM/FM, microwave, or
22	electromagnetic waves, to provide transmission of voice, data, images or other information; including
23	
24	
25	

1	but not limited to digital (previously "cellular") mobile phone service, personal communication service		
2	and paging services.		
3	Such facilities include, but are not limited to, directional (panel), omni-directional (whip) and		
4	parabolic antennas, related electronic equipment, power sources, screening elements, supporting		
5	equipment, towers and structures.		
6	The term does not include mobile transmitting devices used by wireless service subscribers,		
7	such as vehicle or hand held radios/telephones and	their associated transmitting Antennas, nor does	
8	this definition include facilities deemed exempt by Federal Communications Commission's Over The		
9	Air Receiving Device (FCC OTARD) rules. A WTS Facility is also referred to as a "Personal Wireless		
10	Services Facility."		
11	<u>X, Y, Z</u>		
12	<u>None.</u>		
13	SEC. 121.5. DEVELOPMENT OF LARGE LOTS, RESIDENTIAL DISTRICTS.		
14	In order to promote, protect, and maintain a scale of development which is appropriate to each		
15	district and compatible with adjacent buildings, new construction or significant enlargement of existing		
16	buildings on lots of the same size or larger than the sq	puare footage stated in the table below shall be	
17	permitted only as conditional uses subject to the provi	isions set forth in Sections 303 of this Code.	
18	-District	Lot Size Limit	
19			
20	RTO, RTO M	10,000	
21	In addition to the criteria of Section $303(c)(1)$	of this Code, the Planning Commission shall	
22	In addition to the criteria of Section 303(c)(1) of this Code, the Planning Commission shall		
23	consider the extent to which the following criteria are met:		
24			
25			

1

2

(1) The mass and articulation of the proposed structures are compatible with the intended scale of the district.

- 3 (2) For development sites greater than ½-acre, the extension of adjacent alleys or streets onto
 4 or through the site, and/or the creation of new publicly-accessible streets or alleys through the site as
 5 appropriate, in order to break down the scale of the site, continue the surrounding existing pattern of
 6 streets and alleys, and foster beneficial pedestrian and vehicular circulation.
- 7 (3) The site plan, including the introduction of new streets and alleys, the provision of open
 8 space and landscaping, and the articulation and massing of buildings, is compatible with the goals and
 9 policies of the applicable Area Plan in the General Plan.

¹⁰ SEC. 121.8. USE SIZE LIMITS (NON-RESIDENTIAL), PDR-1-B AND PDR-2 DISTRICTS.

- *In order to preserve land and building space for light industrial activities, non-accessory retail and office uses that exceed the square footage stated in the table below shall not be permitted in PDR-*
- 13 *I-B and PDR-2 Districts. The use area shall be measured as the occupied floor area of all retail or*
- 14 offices activities on a lot, as defined in the land use controls for PDR Districts in Section 218 (Retail
- 15 Sales and Personal Services) and Section 219 (Offices) of this Code. Additionally, a cumulative use size
- 16 *maximum applies in PDR-1-B and PDR-2 Districts, such that the combined floor area of any and all*
- 17 *uses permitted by Sections 218 and 219 may not exceed the limits stated in the table below for any*
- 18 given lot.
 - These use size maximum limits shall not apply to accessory uses, as defined in Section 204.3 of
- 20 *this Code*.
- 21

19

22 23	-District	<i>Cumulative Use Size Limit,</i> All Uses per Section 218	Cumulative Use Size Limit, All Uses per Section 219	Total Size Maximum. All Uses
24				
25				

1				per Sections 218 and 219 Combined
2	PDR 1 B	2,500 sq. ft.	5,000 sq. ft.	7,500 sq. ft.
3 4	PDR-2	2,500 sq. ft.	5,000 sq. ft.	5,000 sq. ft.

SEC. 121.9. SUBDIVISION OF LARGE LOTS, PDR DISTRICTS.

In order to promote, protect, and maintain viable space for a wide range of light
 industrial uses in PDR Districts, in furtherance of Objective 4 of the Commerce and Industry
 Element and Policies 1.5 and 8.1 of the Bayview Hunters Point Area Plan, any proposal to
 subdivide, resubdivide, or perform a lot line adjustment to a parcel that is equal to or greater
 than 10,000 square feet, into one or more smaller parcels, shall be permitted only with
 conditional use approval.

Additionally, all proposals for the subdivision, resubdivision, or lot line adjustments of parcels in PDR Districts shall be evaluated in consideration of the following criteria in order to further Objective 4 of the Commerce and Industry Element and Policies 1.5 and 8.1 of the Bayview Hunters Point Area Plan:

16

5

 $(\cancel{-a})$ The proposed parcelization will support light industrial activities in the district.

17 $(2-\underline{b})$ If the resulting parcelization will require demolition of a structure, the demolition of 18 the structure complies with the replacement requirement per Section 230.

(3-c) The uses proposed for the parcels, if any, comply with the cumulative use size
 limits <u>detailed in the PDR Zoning Control Table.</u> per Section 121.8, and other requirements of this
 Code.

- 23
- -
- 24
- 25

1 SEC. 124. BASIC FLOOR AREA RATIO.

(a) Except as provided in Subsections (b), (c), (d), (e) and (l) of this Section, the basic 2 floor area ratio limits specified in Zoning Control Table for the district in which the lot is located the 3

following table shall apply to each building or development in the districts indicated. 4

5

6

7

8

District

BASIC FLOOR AREA RATIO LIMITS Basic Floor Area Ratio Limit

TABLE 124

RH-1(D), RH-1, RH-1(S), RH-2, RH-3, RM- 1, RM-2, RTO, RTO-M	1.8 to 1
RM-3	3.6 to 1
RM-4	4.8 to 1
RC-1, RC-2	1.8 to 1
RC-3	3.6 to 1
RC-4	<u>4.8 to 1</u>
RED, RED-MX	1.0 to 1
RSD, SPD	1.8 to 1
NC-1, NCT-1	
NC-S	1.8 to 1

23

24

Inner Clement		
Inner Sunset		
Outer Clement		
Haight		
North Beach		
Sacramento		
24th Street - Noe Valley		
West Portal		
NC-2, NCT-2, SoMa, Oce	an Avenue	
Broadway		
Upper Fillmore		
Polk		
Valencia		2.5 to 1
24th Street-Mission		
Glen Park		
Folsom Street		

Castro	
Hayes-Gough	
Upper Market	3.0 to 1
<u>Union</u>	
NC-3, NCT-3, Mission Street	3.6 to 1
Chinatown R/NC	1.0 to 1
Chinatown VR	2.0 to 1
Chinatown CB	2.8 to 1
C-1, C-2	3.6 to 1
C-2-C	4.8 to 1
C-3-C	6.0 to 1
C-3-0	9.0 to 1
C-3-R	6.0 to 1

C-3-G	6.0 to 1
C-3-S	5.0 to 1
C-3-O (SD)	6.0 to 1
C-3-S (SU)	7.5 to 1
C-M	9.0 to 1
M-1, M-2	5.0 to 1
SLR, SLI	2.5 to 1
SSO and in a 40 or 50 foot height district	3.0 to 1
SSO and in a 65 or 80 foot height district	4 .0 to 1
SSO and in a 130 foot height district	4 .5 to 1
MUG, MUO, MUR, UMU, WMUG,	3.0 to 1
WMUO, SALI, PDR-1-B, PDR-1-D, PDR-1-G, and PDR-2 in a 40, 45, or 48	

- 23
- 24 25

1	foot height district	
2		
3	MUG, MUO, MUR, UMU, WMUG,	4.0 to 1
4	WMUO, SALI, PDR-1-B, PDR-1-D,	
5	PDR-1-G, and PDR-2 in a 50, 55, or 58	
6	foot height district	
7		
8	MUG, MUO, MUR, UMU, WMUG,	5.0 to 1
9	WMUO, SALI, PDR-1-B, PDR-1-D,	
10	PDR-1-G, and PDR-2 in a 65 or 68 foot	
11	height district	
12 13 14 15 16	<i>MUG, MUO, MUR, UMU, WMUG,</i> <i>WMUO, SALI, PDR-1-B, PDR-1-D,</i> <i>PDR-1-G, and PDR-2 in a 85 foot height</i> <i>district</i>	6.0 to 1
17 18 19 20 21	<i>MUG, MUO, MUR, UMU, WMUG,</i> <i>WMUO, SALI, PDR-1-B, PDR-1-D,</i> <i>PDR-1-G, and PDR-2 in a height district</i> <i>over 85 feet</i>	7.5 to 1
22		

24

(b) In R, <u>RC</u>, NC, and Mixed Use Districts, the above floor area ratio limits shall not apply
to dwellings or to other residential uses. In Chinatown Mixed Use Districts, the above floor
area ratio limits shall not apply to institutions, and mezzanine commercial space shall not be
calculated as part of the floor area ratio.

5 ****

6 (f) For buildings in C-3-G and C-3-S Districts, other than those designated as 7 Significant or Contributory pursuant to Article 11 of this Code, additional square footage above 8 that permitted by the base floor area ratio limits set forth above may be approved for 9 construction of dwellings on the site of the building affordable for 20 years to households whose incomes are within 150 percent of the median income as defined herein, in accordance 10 with the conditional use procedures and criteria as provided in Section 303 of this Code. For 11 12 buildings in the C-3-G District designated as Significant or Contributory pursuant to Article 11 13 of this Code, additional square footage above that permitted by the base floor area ratio limits 14 set forth above up to the α from α from α from α from α from α from α for α from α for α from α for α 15 accordance with the conditional use procedures and criteria as provided in Section 303 of this Code, where: (i) (1) TDRs (as defined by Section 128(a)(5)) were transferred from the lot 16 17 containing the Significant or Contributory building prior to the effective date of the amendment 18 to Section 124(f) adding this paragraph when the floor area transferred was occupied by a 19 non-profit corporation or institution meeting the requirements for exclusion from G_{g} ross F_{f} loor 20 <u>A</u>area calculation <u>under Section 102.9(b)(15) of this Code</u>; (ii) (2) the additional square footage 21 includes only the amount necessary to accommodate dwelling units and/or group housing units that are affordable for not less than 50 years to households whose incomes are within 60 22

- 23
- 24
- 25

1 percent of the median income as defined herein together with any social, educational, and 2 health service space accessory to such units; and (iii) (3) the proposed change in use to 3 dwelling units and accessory space and any construction associated therewith, if it requires any alternation to the exterior or other character defining features of the Significant or 4 5 Contributory Building, is undertaken pursuant to the duly approved Permit to Alter, pursuant to 6 Section 1110, provided, however, that the procedures otherwise required for a Major 7 Alteration as set forth in *sSections* 1111.2-1111.6 1111.4 and 1111.5 and shall be deemed 8 applicable to any such Permit to Alter.

9 (1) Any dwelling approved for construction under this provision shall be deemed 10 a "designated unit" as defined below. Prior to the issuance by the Director of the Department 11 of Building Inspection ("Director of Building Inspection") of a site or building permit to construct 12 any designated unit subject to this Section, the permit applicant shall notify the Director of 13 Planning and the Director of Property in writing whether the unit will be an owned or rental unit 14 as defined in Section 401 of this Code.

15 (2) Within 60 days after the issuance by the Director of Building Inspection of a site or building permit for construction of any unit intended to be an owned unit, the Director of 16 17 Planning shall notify the City Engineer in writing identifying the intended owned unit, and the 18 Director of Property shall appraise the fair market value of such unit as of the date of the 19 appraisal, applying accepted valuation methods, and deliver a written appraisal of the unit to 20 the Director of Planning and the permit applicant. The permit applicant shall supply all 21 information to the Director of Property necessary to appraise the unit, including all plans and 22 specifications.

- 23
- 24
- 25

(3) Each designated unit shall be subject to the provisions of Section 413 of this
 Code. For purposes of this Subsection and the application of Section 413 of this Code to
 designated units constructed pursuant to this Subsection, the definitions set forth in Section
 401 of this Code shall apply, with the exception of the following definitions, which shall
 supersede the definitions of the terms set forth in Section 401:

6 (A) "Base price" shall mean 3.25 times the median income for a family of
7 four persons for the County of San Francisco as set forth in California Administrative Code
8 Section 6932 on the date on which a housing unit is sold.

9 (B) "Base rent" shall mean <u>0</u>.45 times the median income for the County
10 of San Francisco as set forth in California Administrative Code Section 6932 for a family of a
11 size equivalent to the number of persons residing in a household renting a designated unit.

(C) "Designated unit" shall mean a housing unit identified and reported to
the Director by the sponsor of an office development project subject to this Subsection as a
unit that shall be affordable to households of low or moderate income for 20 years.

(D) "Household of low or moderate income" shall mean a household
composed of one or more persons with a combined annual net income for all adult members *which that* does not exceed 150 percent of the qualifying limit for a median income family of a
size equivalent to the number of persons residing in such household, as set forth for the
County of San Francisco in California Administrative Code Section 6932.

(E) "Sponsor" shall mean an applicant seeking approval for construction
 of a project subject to this Subsection and such applicants' successors and assigns.

- 22
- 23
- 24
- 25

1 (g) The allowable gGross fFloor aArea on a lot which is the site of an unlawfully 2 demolished building that is governed by the provisions of Article 11 shall be the gGross fFloor 3 aArea of the demolished building for the period of time set forth in, and in accordance with the 4 provisions of, Section 1114 1116 of this Code, but not to exceed the basic floor area permitted 5 by this Section.

6 (h) In calculating the permitted floor area of a new structure in a C-3 District, the lot on 7 which an existing structure is located may not be included unless the existing structure and 8 the new structure are made part of a single development complex, the existing structure is or 9 is made architecturally compatible with the new structure, and, if the existing structure is in a Conservation District, the existing structure meets or is made to meet the standards of Section 10 11 1109(c), and the existing structure meets or is reinforced to meet the standards for seismic 12 loads and forces of the 1975 Building Code. Determinations under this Paragraph shall be 13 made in accordance with the provisions of Section 309.

(i) In calculating allowable gross floor area on a preservation lot from which any TDRs
have been transferred pursuant to Section 128, the amount allowed herein shall be decreased
by the amount of gross floor area transferred.

(j) Within any RSD, SPD, SLR, SLI or SSO District, *lLive/wWork uUnits constructed*above the floor area ratio limits *in pursuant to* Section 102-9(b)(19) (*Floor Area Ratio, subsection*(b)(19)) of this Code shall be subject to the following conditions and standards:

20 (1) Considering all $d\underline{D}$ welling \underline{U} nits and all \underline{L} ive/ \underline{W} ork \underline{U} nits on the lot, 21 existing and to be constructed, there shall be no more than one \underline{L} ive/ \underline{W} ork \underline{U} nit and/or 22 $d\underline{D}$ welling \underline{U} nit per 200 square feet of lot area, except that, for projects in the RSD District 23

- 24
- 25

1 which will exceed 40 feet in height, and therefore are required to obtain conditional use 2 approval, the allowable density for dD welling #U nits and Live/#W ork #U nits shall be 3 established as part of the conditional use determination; and

(2) The parking requirement for $\frac{1}{L}ive/\frac{1}{W}Work \frac{1}{W}Units$ subject to this subsection 4 shall be equal to that required for dwelling units within the subject district. 5

6 (k) For buildings in C-3-G and C-3-S Districts that are not designated as Significant or 7 Contributory pursuant to Article 11 of this Code, additional square footage above that 8 permitted by the base floor area ratio limits set forth above may be approved for construction 9 of a project, or portion thereof, that constitutes a Student Housing project, as defined in Section 102.36 of this Code. Such approval shall be subject to the conditional use procedures 10 and criteria in Section 303 of this Code. 11

12 (I) In the Cesar Chavez/Valencia Streets Medical Use Special Use District, as 13 described in Section 249.68 of this Code, the basic floor area ratio limit shall be 2.6 to 1, subject to Conditional Use Authorization of a hHospital, medical center or other medical 14 15 institution.

16

SEC. 127. TRANSFER OF PERMITTED BASIC GROSS FLOOR AREA.

17 (a) When Allowed. The maximum permitted <u>gG</u> ross <u>fF</u> loor <u>aA</u> rea for any building or 18 development on a lot may be increased by transfer to such lot of basic gGross fFloor aArea 19 that is permitted in the Zoning Control Table for the district in which the lot is located under Section 20 124 of this Code but unbuilt upon an adjacent lot which that is occupied by an historical, architectural or aesthetic landmark that has been so designated by the Board of Supervisors 21 pursuant to Article 10 of this Code. For the purposes of this Section, an "adjacent lot" is one 22 23

- 24
- 25

which that either abuts for a distance not less than 25 feet along a side or rear lot line of the lot
to which the basic gross floor area transfer is made (hereinafter referred to as the "transferee
lot"), or would so abut for such a distance if not separated solely by a street or an alley.

- (b) Amount of TDR Available for Transfer. The maximum TDR available for transfer
 from a Transfer Lot consists of the difference between (1) the allowable gross floor area
 permitted on the Transfer Lot by Section 124 and (2) the gross floor area of the development
 located on the Transfer Lot.
- 8 (c) Eligibility of Development Lots and Limitation on Use of TDR on Development
 9 Lots. TDR may be used to increase the allowable <u>gG</u>ross <u>fF</u>loor <u>aA</u>rea of a development on a
 10 Development Lot if the following requirements and restrictions are satisfied:
- 11

(1) Transfer of Development Rights shall be limited to the following:

- 12 (A) The Transfer Lot and the Development Lot are located in a C-3
 13 Zoning District; or
- (B) the Transfer Lot contains a Significant building and is located in the
 South of Market Extended Preservation District, as set forth in Section 819, and the
 Development Lot is located in a C-3 District; or
- (C) the Transfer Lot is in a P District adjacent to a C-3 District and meets
 the requirements established in subsection (a)(4) above and the Development Lot is located
 in a C-3 District; or
- 20 (D) the Transfer Lot is located in any C-3 District and contains an 21 individual landmark designated pursuant to Article 10 and the Development Lot is located in 22 any C-3 District.
- 23
- 24
- 25

1 (2) TDR may not be transferred for use on any lot on which is or has been 2 located a Significant or Contributory building; provided that this restriction shall not apply if the 3 designation of a building is changed to Unrated; nor shall it apply if the Historic Preservation 4 Commission finds that the additional space resulting from the transfer of TDR is essential to 5 make economically feasible the reinforcement of a Significant or Contributory building to meet 6 the standards for seismic loads and forces of the Building Code, in which case TDR may be 7 transferred for that purpose subject to the limitations of this Section and Article 11, including 8 Section 1111.6. Any alteration shall be governed by the requirements of Sections 1111 to 1111.6. 9

(3) Notwithstanding any other provision of this Section, development on a
Development Lot is limited by the provisions of this Code, other than those on floor area ratio,
governing the approval of projects, including the requirements relating to height, bulk,
setback, sunlight access, and separation between towers, and any limitations imposed
pursuant to Section 309 review applicable to the Development Lot. The total allowable gross
floor area of a development on a Development Lot may not exceed the limitation imposed by
Section 123(c).

17 (d) **Limitations.** No transfer of permitted gross floor area shall serve to increase the 18 total gross floor area permitted under this Code on the adjacent lot and the transferee lot 19 taken together, either presently or prospectively. No building permit application shall be 20 approved by the <u>Planning</u> Department of <u>City Planning</u> at any time, nor shall any building 21 permit be issued by any City department at any time, if the result of such approval or issuance 22 would be to increase the total permitted <u>gG</u>ross <u>fF</u>loor <u>aA</u>rea of both such lots taken together

- 23
- 24
- 25

1 above such total as calculated on the basis of the floor area ratio limits prevailing at that time 2 for such lots.

3 (e) **Completed Transfers.** Any transfer of permitted gGross fF loor aArea completed prior to the effective date of this Section shall be effective notwithstanding the location of the 4 transferee lot outside the C-3-O District and notwithstanding the aggregate transfer of more 5 6 than ½ the gross floor area permitted on the adjacent lot under the basic floor area ratio limit, 7 provided all other conditions of this Section have been met.

8 (f) Restrictions on Transfer. Any restrictions or limitations imposed upon any lot by virtue 9 of the transfer of <u>gG</u>ross <u>f</u> loor <u>aA</u>rea permitted by this Section shall remain in effect notwithstanding an amendment of this Section which removes authorization for such a 10 transfer. 11

12 SEC. 128. TRANSFER OF DEVELOPMENT RIGHTS IN C-3 DISTRICTS.

13

(a) **Definitions**.

14 (1) "Development Lot." A lot to which TDR may be transferred to increase the allowable gross floor area of development thereon beyond that otherwise permitted by Section 15 16 124 the Zoning Control Table for the district in which the lot is located.

17

(2) "Owner of Record." The owner or owners of record in fee.

18 (3) "Preservation Lot." A parcel of land on which is either (A) a Significant or 19 Contributory building (as designated pursuant to Article 11); or (B) a Category V Building that 20 has complied with the eligibility requirement for transfer of TDR as set forth in Section 21 1109(c); or (C) a structure designated an individual landmark pursuant to Article 10 of this Code. The boundaries of the Preservation Lot shall be the boundaries of the Assessor's lot on 22 23

- 24
- 25

which the building is located at the time the ordinance or, as to Section 1109(c), resolution,
 making the designation is adopted, unless boundaries are otherwise specified in the
 ordinance.

(4) "Transfer Lot." A Preservation Lot located in a C-3 District from which TDR 4 5 may be transferred. A lot zoned P (public) may in no event be a Transfer Lot unless a building 6 on that lot is (A) owned by the City and County of San Francisco,; and (B) located in a P 7 District adjacent to a C-3 District, and (C) designated as an individual landmark pursuant to 8 Article 10 of this Code, designated as a Category I Significant Building pursuant to Article 11 9 of this Code, or listed on the National Register of Historic Places,: and (D) the TDR proceeds are used to finance, in whole or in part, a project to rehabilitate and restore the building in 10 accordance with the Secretary of Interior standards. For the purposes of Section 128(b), a lot 11 12 zoned P which that satisfies the criteria of this sSubsection (4) to qualify as a "Transfer Lot" 13 shall be deemed to have an allowable gross floor area of 7.5:1 under Section 124.

(5) "Transferable Development Rights (TDR)." Units of gross floor area *which that* may be transferred, pursuant to the provisions of this Section and Article 11 of this Code,
from a Transfer Lot to increase the allowable gross floor area of a development on a
Development Lot.

18

(6) "Unit of TDR." One unit of TDR is one square foot of gross floor area.

(b) Amount of TDR Available for Transfer. The maximum TDR available for transfer
from a Transfer Lot consists of the difference between (1) the allowable <u>gG</u>ross <u>fF</u>loor <u>aA</u>rea
permitted on the Transfer Lot by <u>the Zoning Control Table for the district in which the lot is located</u>
<u>Section 124</u>; and (2) the <u>gG</u>ross <u>fF</u>loor <u>aA</u>rea of the development located on the Transfer Lot.

- 23
- 24
- 25

1 ****

2 SEC. 136. OBSTRUCTIONS OVER STREETS AND ALLEYS AND IN REQUIRED 3 SETBACKS, YARDS, AND USABLE OPEN SPACE.

4					
5	and			Open	
6		sks		0 0	
7	Streets Alleys	Setbacks	Yards	Usable Space	
8	St Al	Se	۲a	Sp Sp	
9					* * * *
10					(b) No obstruction shall be constructed, placed, or maintained
11					in any such required open area except as specified in this Section.
12					
13					(c) The permitted obstructions shall be as follows:
14					
15					
16					
17					
18					
19					
20					
21					
22					
23					
24					
25					

	r		1		ГТ
1	x	х			* * * *
2					(12) <u>Awnings, Canopies, and</u> <u>Mm</u> arquees , awnings and canopies
3					in P, NC, C, M, MUG, MUO, MUR, UMU, RSD, SPD, SLR, SLI, DTR and
4					SSO districts, and for Limited Commercial Uses in Residential and
5					RTO Districts, as <i>defined in Section 102 and</i> regulated by the Building
6					Code, and as further limited in Section 136.1 and other provisions of
7					this Code;
8					* * * *
9					
10	SEC.	136.1	. AWI	NINGS	, CANOPIES AND MARQUEES <i>IN LIMITED COMMERCIAL USES</i> ,
11	NEIG	HBOR	RHOOL		MERCIAL DISTRICTS, EASTERN NEIGHBORHOODS MIXED USE
12	AND SOUTH OF MARKET MIXED USE DISTRICTS.				
13	In addition to the limitations of Section 136, especially Paragraph 136(c)(12), the				
14	following provisions shall apply to <u>all Limited Commercial Uses, and in NC, Eastern Neighborhoods</u>				
15	<u>Mixea</u>	l Use a	nd Sout	h of Ma	arket Mixed Use Districts.
16		<u>In</u> R	esidenti	ial and	Residential Enclave Districts, awnings are permitted only for Limited
17	<u>Comm</u>	iercial	Uses, a	ıs descr	ribed in Section 186 of this Code, for Limited Commercial Uses permitted in
18	landm	ark bu	ildings	by Sect	tion 186.3, and for Limited Corner Commercial Uses as described in Section
19	<u>231 o</u> j	f this C	Code. Co	nopies	and marquees are not permitted.
20		<u>The</u> a	addition	or alte	eration of awnings, canopies, or marquees on a landmark site or in a historic
21	<u>distric</u>	et shall	requir	e a cer	tificate of appropriateness , in accordance with Section 1006, et seq. of this
22	<u>Code.</u>	Signag	ge on av	wnings,	canopies, and marquees may be further regulated by Article 6 of this Code.
23					
24					
25					

1 (a) Awnings. Awnings, as defined in Section <u>102</u> 790.20 of this Code, shall be regulated in Limited Commercial Uses, Neighborhood Commercial Districts, Eastern Neighborhoods 2 *Mixed Use and South of Market Mixed Use Districts as set forth* below.

3

All portions of any permitted awning shall be not less than eight feet above the finished 4 grade, excluding any valance that which shall not be less than seven feet above the finished 5 6 grade. No portion of any awning shall be higher than the windowsill level of the lowest story (if 7 any) exclusive of the ground story and mezzanine, or extend above the bottom of a projecting 8 upper-story window bay, or cover any belt cornice or horizontal molding, provided that no such 9 awning shall in any case exceed a height of 16 feet or the roofline of the building to which it is attached, whichever is lower. Where external piers or columns define individual storefront bays, an 10 11 awning may not cover such piers or columns.

- 12 (1) Limited Commercial Uses and NC-1, NCT-1, and CRNC Districts. The 13 horizontal projection of any awning shall not exceed four feet from the face of a building. The 14 vertical distance from the top to the bottom of any awning shall not exceed four feet, including 15 any valance. Awnings for Commercial Uses in Residential and Residential Enclave Districts may be 16 located only along the building frontage dedicated to commercial use and may not extend above the 17 ground floor. Only awnings covered with cloth are permitted in the Residential Districts.
- 18 (2) All Other Neighborhood Commercial Districts, Eastern Neighborhoods Mixed 19 Use and South of Market Mixed Use Districts. When the width of all awnings is 10 ten feet or 20 less along the direction of the street, the horizontal projection of such awnings shall not 21 exceed six feet from the face of any supporting building and the vertical distance from the top 22 to the bottom of such awnings shall not exceed six feet, including any valance. When the 23
- 24
- 25

width of all awnings exceeds <u>ten</u>+0 feet measured along the direction of the street, the
horizontal projection of such awnings shall not exceed four feet from the face of the
supporting building and the vertical distance from the top to the bottom of such awnings shall
not exceed four feet, including any valance.

5

6

NOTE: These illustrations are diagrams showing maximum dimensions and are not design examples.

7 ****

8 (b) Canopies. Canopies, as defined in Section <u>102</u> 790.26 of this Code, shall be
9 regulated *in Limited Commercial Uses, Neighborhood Commercial Districts, Eastern Neighborhoods*10 *Mixed Use and South of Market Mixed Use Districts <u>as set forth</u> below.*

(1) Limited Commercial Uses and NC-1, <u>NCT-1</u>, <u>and CRNC</u> Districts. No
canopy shall be permitted in any Limited Commercial Use or in any NC-1, <u>NCT-1</u>, <u>or CRNC</u>
District.

14 (2) All Other *Neighborhood Commercial Districts, Eastern Neighborhoods Mixed* Use and South of Market Mixed Use Districts. The maximum width of any canopy shall be 10 15 16 feet. The horizontal projection of any canopy may extend to a point not closer than two feet 17 from the curb. The outer column support shall be located in the outer one-third 1/3 of the 18 sidewalk and shall be no less than four feet from the building face to ensure adequate clear 19 space along the sidewalk. The vertical distance from the top to the bottom of the canopy shall 20 not exceed an average of two feet, including any valance. The highest point of the canopy 21 shall not exceed a point four feet above the door opening or 16 feet, whichever is less. All 22 portions of any canopy, excluding the column supports and excluding any valance which that 23

- 23
- 24
- 25

1 may be not less than seven feet above the finished grade, shall be not less than eight feet 2 above the finished grade. Canopies shall not be spaced closer than 20 feet from each other, 3 measured from centerline to centerline.

NOTE: These illustrations are diagrams showing maximum dimensions and are not 4 5 design examples.

* * * * 6

7 (c) Marquees. Marquees, as defined in Section 102 790.58 of this Code, shall be 8 regulated in Limited Commercial Uses, Neighborhood Commercial Districts, Eastern Neighborhoods 9 *Mixed Use and South of Market Mixed Use Districts* as set forth below.

10

(1) Limited Commercial Uses and NC-1, NCT-1, and CRNC Districts. No marquee shall be permitted in any Limited Commercial Use or in any NC-1, NCT-1, or CRNC 11 12 District.

13

(2) All Other *Neighborhood Commercial Districts, Eastern Neighborhoods Mixed*

14 Use and South of Market Mixed Use Districts. The vertical distance from the top to the bottom 15 of any marguee shall not exceed three feet, and the horizontal projection shall not extend 16 beyond a point not closer than two feet from the curb.

17 (A) A marguee projecting more than $\frac{2}{3}$ <u>two-thirds</u> of the distance from the 18 property line to the curb line shall not exceed 10 feet or 50 percent of the length of the building along the direction of the street, whichever is less. All portions of such marguee shall be not 19 20 less than 12 feet nor more than 16 feet in height above the finished grade, nor higher than the 21 windowsill level exclusive of the ground story and mezzanine. Each building frontage shall be 22 considered separately.

23

24

NOTE: These illustrations are diagrams showing maximum dimensions and are not
 design examples.

3 ****

(B) A marquee projecting less than <u>two-thirds 2/3</u>-of the distance from the
property line to the curb line shall not exceed 25 feet or 50 percent of the length of the building
along the direction of the street, whichever is less. All portions of such marquee shall be not
less than 10 feet nor more than 16 feet above the finished grade, nor higher than the
windowsill level or windows on the building fa*e*<u>c</u>ade on which the marquee is placed,
exclusive of the ground story and mezzanine. Each building frontage shall be considered

NOTE: These illustrations are diagrams showing maximum dimensions and are not
design examples.

13 ****

14 (C) A marquee projecting less than four feet from the property line and 15 not exceeding two feet in thickness may extend over the total length of the building along the 16 direction of the street. All portions of such marquee shall not be less than 10 feet nor more 17 than 16 feet above the finished grade, nor higher than the windowsill level or windows on the 18 building fa*e*<u>c</u>ade on which the marquee is placed, exclusive of ground story and mezzanine. 19 Each building frontage shall be considered separately.

20 NOTE: These illustrations are diagrams showing maximum dimensions and are not
21 design examples.

22 ****

- 23

24

25

SEC. 136.2. OBSTRUCTIONS OVER STREETS AND ALLEYS AND IN REQUIRED SETBACKS, YARDS, AND USABLE OPEN SPACE IN MIXED USED DISTRICTS.

- *In additional to the limitations of limitations of Section 136, especially Paragraph 136(c)(12), the following provisions shall apply in Mixed Use Districts.*
- 5 (a) Awnings. All portions of any permitted awning shall be not less than eight feet above the 6 finished grade, excluding any valance which shall not be less than seven feet above the finished grade. 7 No portion of any awning shall be higher than the windowsill level of the lowest story (if any), exclusive 8 of the ground story and mezzanine, provided that no such awning shall in any case exceed a height of 9 16 feet or the roofline of the building to which it is attached, whichever is lower. 10 (1) Chinatown Residential Neighborhood Commercial District. The horizontal projection of any awning shall not exceed four feet from the face of a building. The vertical distance 11 12 from the top to the bottom of any awning shall not exceed four feet, including any valance. 13 (2) All Other Mixed Use Districts. When the width of all awnings is less than 10 feet 14 along the direction of the street, the horizontal projection of such awnings shall not exceed six feet from 15 the face of any supporting building and the vertical distance from the top to the bottom of such awnings 16 shall not exceed six feet, including any valance. When the width of all awnings exceeds 10 feet 17 measured along the direction of the street, the horizontal projection of such awnings shall not exceed 18 *four feet from the face of the supporting building and the vertical distance from the top to the bottom of* 19 such awnings shall not exceed four feet, including any valance. 20 (b) Canopies. 21 (1) Chinatown Residential Neighborhood Commercial District. No canopy shall be permitted in any Residential Neighborhood Commercial District. 22 23 24 25

1	(2) All Other Mixed use Districts. The maximum width of any canopy shall be 10 feet.
2	The horizontal projection of any canopy may extend to a point two feet from the curb. The outer column
3	support shall be located in the outer 1/3 of the sidewalk and shall be no less than four feet from the
4	building face to ensure adequate clear space along the sidewalk. The vertical distance from the top to
5	the bottom of the canopy shall not exceed two feet, including any valance. All portions of any canopy,
6	excluding the column supports and excluding any valance which may be not less than seven feet above
7	the finished grade, shall be not less than eight feet above the finished grade. Canopies shall not be
8	spaced closer than twenty feet from each other, measured from centerline to centerline.
9	(c) Marquees.
10	(1) Chinatown Residential Neighborhood Commercial District. No marquee shall be
11	permitted in any Residential Neighborhood Commercial District.
12	(2) All Other Mixed Use Districts. The vertical distance from the top to the bottom of
13	any marquee shall not exceed three feet and the horizontal projection shall not extend beyond a point
14	two feet from the curb.
15	(A) A marquee projecting more than 2/3 of the distance from the property line to
16	the curb line shall not exceed 10 feet or 50 percent of the length of the building, along the direction of
17	the street, whichever is less. All portions of such marquee shall be not less than 12 feet nor more than
18	16 feet in height above the finished grade, nor higher than the windowsill level, exclusive of the ground
19	story and mezzanine. Each building frontage shall be considered separately.
20	(B) A marquee projecting less than 2/3 of the distance from the property line to
21	the curb line shall not exceed 25 feet or 50 percent of the length of the building along the direction of
22	the street, whichever is less. All portions of such marquee shall be not less than 10 feet nor more than
23	
24	
25	

- *16 feet above the finished grade, nor higher than the windowsill level of windows on the building*
- *facade on which the marquee is placed, exclusive of the ground story and mezzanine. A separate*
- *building permit for a marguee shall be required for each building frontage.*
- 4 SEC. 136.3. AWNINGS, CANOPIES AND MARQUEES IN THE NORTH OF MARKET
- **RESIDENTIAL SPECIAL USE DISTRICT.**
- 6 (a) Awnings. Awnings, as defined in Section 790.20 of this Code, shall be permitted on the
 7 ground story and second story, subject to the following regulations:
- 8 (1) All portions of any permitted awning shall be not less than eight feet above the
- *finished grade, excluding any valance which shall not be less than seven feet above the finished grade.*
- *No portion of any awning shall be higher than the windowsill level of the story immediately above.*
- 11 (2) When the width of all awnings on a single building is 10 feet or less along the
- *direction of the street, the horizontal projection of such awnings shall not exceed six feet from the face*
- *of any supporting building and the vertical distance from the top to the bottom of such awnings shall*
- *not exceed six feet, including any valance. When the width of all awnings on a single building exceeds*
- *10 feet measured along the direction of the street, the horizontal projection of such awnings shall not*
- *exceed four feet from the face of the supporting building and the vertical distance from the top to the*
- *bottom of such awnings shall not exceed four feet, including any valance.*
- (b) Canopies. Canopies, as defined in Section 790.26 of this Code, shall be permitted, subject to
 the following regulations:
- 20 (1) The maximum width of any canopy shall be 10 feet. The horizontal projection of any
 - *canopy may extend to a line on the sidewalk not closer than two feet from the curb. The outer column*
 - 22 support shall be located in the outer 1/3 of the sidewalk. The vertical distance from the top to the

1	bottom of the canopy shall not exceed an average of two feet, including any valance. The highest point
2	of the canopy shall not exceed a point four feet above the door opening or 16 feet, whichever is less. All
3	portions of any canopy, excluding the column supports and excluding any valance which may be not
4	less than seven feet above the finished grade, shall not be less than eight feet above the finished grade.
5	(c) Marquees. Marquees, as defined in Section 790.58 of this Code, shall be permitted, subject
6	to the following regulations:
7	(1) The vertical distance from the top to the bottom of any marquee shall not exceed
8	three feet and the horizontal projection shall not extend beyond a line on the sidewalk not closer than
9	two feet from the curb.
10	(2) A marquee projecting more than of the distance from the property line to the curb
11	shall not exceed 10 feet or 50 percent of the width of the building, along the direction of the street,
12	whichever is less. All portions of such marquee shall be not less than 12 feet nor more than 16 feet in
13	height above the finished grade, nor higher than the window-sill level of the floor immediately above.
14	Each building frontage shall be considered separately.
15	(3) A marquee projecting less than of the distance from the property line to the curb
16	shall not exceed 25 feet or 50 percent of the width of the building, along the direction of the street,
17	whichever is less. All portions of such marquee shall be not less than 10 feet nor more than 16 feet
18	above the finished grade, nor higher than the windowsill level of the floor immediately above. Each
19	building frontage shall be considered separately.
20	
21	
22	
23	
24	
25	

SEC. 145.1. STREET FRONTAGES IN NEIGHBORHOOD COMMERCIAL, RESIDENTIAL COMMERCIAL, COMMERCIAL, AND MIXED USE DISTRICTS.

(a) **Purpose.** The purpose of this Section is to preserve, enhance, and promote
attractive, clearly defined street frontages that are pedestrian-oriented, fine-grained, and
which are appropriate and compatible with the buildings and uses in Neighborhood
Commercial Districts, Commercial Districts, Residential-Commercial Districts, and Mixed Use
Districts.

8 (b) **Definitions.**

9

(1) **Development lot.** A "development lot" shall mean:

- 10 (A) Any lot containing a proposal for new construction,; or
- (B) Building alterations *which* <u>that</u> would increase the gross square
 footage of a structure by 20 percent or more,: or
- (C) In a building containing parking, a change of more than 50 percent of
 the building's gross floor area to or from residential uses, excluding residential accessory off street parking.
- 16 (2) Active use. An "active use" shall mean any principal, conditional, or
 17 accessory use *which that* by its nature does not require non-transparent walls facing a public
 18 street or involves the storage of goods or vehicles.
- (A) Residential uses are considered active uses above the ground floor;
 on the ground floor, residential uses are considered active uses only if more than 50 percent
 of the linear residential street frontage at the ground level features walk-up dwelling units
 which that provide direct, individual pedestrian access to a public sidewalk, and are consistent
- 25

with the Ground Floor Residential Design Guidelines, as adopted and periodically amended
 by the Planning Commission.

- 3 (B) Spaces accessory to residential uses, such as fitness or community
 4 rooms, are considered active uses only if they meet the intent of this section and have access
 5 directly to the public sidewalk or street.
- 6 (C) Building lobbies are considered active uses, so long as they do not
 7 exceed 40 feet or 25% <u>percent</u> of building frontage, whichever is larger.
- 8 (D) Public Uses <u>defined</u> described in <u>Section 102</u> 790.80 and 890.80 are
 9 considered active uses except utility installations.
- 10 ****
- 11 SEC. 145.4 REQUIRED GROUND FLOOR COMMERCIAL USES.
- (a) **Purpose:** To support active, pedestrian-oriented commercial uses on important
 commercial streets.
- (b) Applicability. The requirements of this Section apply to the following streetfrontages.
- (1) Folsom Street for the entirety of the Rincon Hill DTR <u>and Folsom and Main</u>
 Residential/Commercial Special Use Districts, pursuant to Sections 827 and 249.1;
- 18 (2) <u>The entirety of the C-3-R District, along any block frontage that is entirely within</u>
- 19 *such district or partly in such district and partly in the C-3-O District, where such block frontage faces*
- 20 <u>a street 40 feet or more in width</u> Folsom Street for the entirety of the Folsom and Main
- 21 *Residential/Commercial Special Use District*;
- 22
- 23
- 2
- 24
- 25

1	(3) Van Ness Avenue, in the Van Ness and Market Downtown Residential
2	Special Use District, from Fell Street to Market Street;
3	(4) South Van Ness Avenue, for the entirety of the Van Ness and Market
4	Downtown Residential Special Use District;
5	(5) Market Street, for the entirety of the Upper Market NCT, NCT-3, and all C-3 Van
6	<i>Ness and Market Downtown Residential Special Use</i> District <u>s;</u>
7	(6) Third 3rd Street, in the UMU districts for parcel frontages wholly contained
8	within 100 linear feet north or south of Mariposa Street or 100 linear feet north or south of 20th
9	Street;
10	(7) Fourth 4th Street, between Bryant and Townsend in the SLI and MUO
11	Districts;
12	(8) Hayes Street, for the entirety of the Hayes-Gough NCT;
13	(9) Octavia Boulevard, between Fell Street and Hayes Street, in the Hayes-
14	Gough NCT;
15	(10) On building frontages facing Destination Alleyways, as defined in the Downtown
16	Streetscape Plan, in all C-3 Market Street, for the entirety of the NCT-3, Upper Market NCD, and
17	<i>Upper Market NCT</i> Districts;
18	(11) Church Street, for the entirety of the NCT-3 and Upper Market NCT
19	Districts;
20	(12) 22nd Street, between Third 3rd Street and Minnesota Streets within the
21	NCT-2 District;
22	
23	
24	
25	

1	(13) Valencia Street, between 15th and 23rd Streets in the Valencia Street NCT
2	District;
3	(14) Mission Street, for the entirety of the Mission Street NCT District;
4	(15) 24th Street, for the entirety of the 24th Street-Mission NCT;
5	(16) 16th Street, between Guerrero and Capp Streets;
6	(17) 22nd Street, between Valencia and Mission Streets;
7	(18) 6th Street for its entirety within the <u>C-3 and</u> SoMa NCT Districts;
8	(19) Ocean Avenue, for the entirety of the Ocean Avenue NCT District, except
9	on the north side of Ocean Avenue between Plymouth and Brighton Avenues;
10	(20) Geneva Avenue, between I-280 and Delano Avenue within the NCT-1 and
11	NCT-2 Districts;
12	(21) Fillmore Street, in the <i>Fillmore Street NCD NC-3 District</i> from Bush Street to
13	McAllister Street;
14	(22) Diamond Street, for the entirety of the Glen Park NCT District; and
15	(23) Chenery Street, for the entirety of the Glen Park NCT District.
16	(24) Geneva Avenue, between I-280 and Delano Avenue within the NCT-1 District.
17	(c) Definitions.
18	"Active commercial uses" shall include those uses specifically identified below in Table
19	145.4, and:
20	(1) Shall not include uses oriented to motor vehicles except for automobile sale
21	or rental where curb-cuts, garage doors, or loading access are not utilized or proposed, and
22	
23	
24	
25	

1 such sales or rental activity is entirely within an enclosed building and does not encroach on

2 surrounding sidewalks or open spaces;

3

(2) Shall include public uses except for utility installations; and

4

(3) Shall not include <u>*R*</u>residential <u>*C*eare <u>*Facilities*</u> uses as defined in Sections <u>102</u>,</u>

Table 145.4

5 790.50, 790.51, and 890.50.

7				
7 8	<u>Reference</u> for			
9	<u>Commercial</u>			
	<u>and</u>	Reference for		
	<u>Residential-</u>	Neighborhood		
	<u>Commercial</u>	Commercial	Reference for Mixed	
	<u>Districts</u>	Districts	Use Districts	Use
14	<u>102</u>	790.4	890.4	Amusement Game Arcade
15	<u>102</u>	790.6	890.6	Animal Hospital
16	<u>102</u>	790.12	890.13	Automobile Sale or Rental (see
17				qualification, above)
18	<u>102</u>	790.22	790.22	Bar
19		N/A	890.23	Business Goods and
20				Equipment Sales and Repair
21				Service
22	<u>102</u>	<u>N/A</u>	<u>N/A</u>	Child Care Facility

- 23
- 24
- 25

1	<u>102</u>	<u>N/A</u>	<u>N/A</u>	Community Facility
2	<u>102</u>	790.34	790.34	Eating and Drinking Use
3	<u>102</u>	790.38	890.37	Entertainment, Other
4	<u>102</u>	N/A	890.39	Gift Store-Tourist Oriented
5	<u>N/A</u>	790.50, 790.51	890.50	Institutions, Other(see
6				qualification, above)
7	<u>102</u>	N/A	890.51	Jewelry Store
8	<u>102</u>	<u>790.141</u>	<u>890.133</u>	Medical Cannabis Dispensary
9	<u>102</u>	790.68	890.68	Neighborhood-Serving
10				Business
11	<u>102</u>	N/A	890.69	Non-Auto Vehicle Sales or
12				Rental (see qualification,
13				above)
14	<u>102</u>	790.70	890.71	Outdoor Activity Area
15	<u>102</u>	<u>N/A</u>	<u>N/A</u>	Post-Secondary Educational
16				Institution
17	<u>102</u>	<u>N/A</u>	<u>N/A</u>	Public Facilities
18	<u>N/A</u>	790.80	890.80	Public Use (see qualification,
19				above)
20	<u>102</u>	<u>N/A</u>	<u>N/A</u>	Religious Institution
21	<u>102</u>	790.90	790.90	Limited-Restaurant
22	<u>102</u>	790.91	790.91	Restaurant
23		I		

	-			
1	<u>N/A</u>	790.102	890.102	Sales and Service <u>s</u> , Other
2				Retail
3	<u>102</u>	790.104	890.104	Sales and Services, Retail
4	<u>102</u>	<u>N/A</u>	<u>N/A</u>	<u>School</u>
5	<u>102</u>	790.110	890.110	Service, Financial
6	<u>102</u>	790.112	890.112	Service, Limited Financial
7	<u>N/A</u>	790.114	890.114	Service, Medical
8	<u>102</u>	<u>N/A</u>	<u>N/A</u>	Service, Health
9	<u>102</u>	790.116	890.116	Service, Personal
10	<u>102</u>	790.122	790.122	Take-Out Food
11	<u>102</u>	790.123	890.123	Tobacco Paraphernalia
12				<u>Establishment</u>
13	<u>102</u>	790.124	890.124	Trade Shop
14	<u>102</u>	790.140	890.140	Walk-Up Facility
15				
16				

17 * * * *

SCHEDULE OF PERMITTED OFF-STREET PARKING SPACES IN 18 SEC. 151.1. 19 SPECIFIED DISTRICTS.

20

(a) Applicability. This sSubsection shall apply to NCT, RC, RC, Excelsior Outer Mission 21 NCD, RTO, Mixed Use, M-1, PDR-1-D, PDR-1-G, C-M, or and C-3 Districts, and to the 22

- 23
- 24
- 25

1	Broadway, Excelsior-Outer Mission Stre	eet, Upper Market Street, and North Beach		
2	Neighborhood Commercial Districts.			
3	* * * *			
4	Table 151.1			
5	OFF-STREET PARKING PERMITTED AS ACCESSORY			
6				
7		Number of Off-Street Car Parking Spaces or		
8	Use or Activity	Space Devoted to Off-Street Car Parking		
9		Permitted		
10		P up to one car for each two <i>dD</i> welling <i>#U</i> nits;		
11		C up to one car for each <u><i>d</i>D</u> welling <u><i>#</i>U</u> nit,		
12	Dwelling # <u>U</u> nits in RH-DTR Districts	subject to the criteria and procedures of		
13		Section 151.1(e); NP above one space per		
14		unit.		
15	Dwelling #Units in SB-DTR Districts, exce	pt P up to one car for each four <i>dD</i> welling <i>#U</i> nits;		
16	as specified below	C up to 0.75 cars for each <i>dD</i> welling <i>#U</i> nit,		
17		subject to the criteria and procedures of		
18		Section 151.1(f); NP above 0.75 cars for each		
19		<u><i>d</i>D</u> welling <i>₩</i> <u>U</u> nit.		
20	Dwelling #Units in SB-DTR Districts with	at P up to one car for each four <i>dD</i> welling <i>t<u>U</u>nits;</i>		
21	least 2 bedrooms and at least 1,000 squa	re C up to one car for each <u><i>d</i>D</u> welling <u><i>u</i>U</u> nit,		
22	feet of occupied floor area	subject to the criteria and procedures of		
23				

1		Section 151.1(f); NP above one space per unit.
2	Dwelling Units in C-3 Districts	P up to one car for each two <i>dD</i> welling <i>#U</i> nits;
3		C up to three cars for each four <i>dD</i> welling
4		# <u>U</u> nits, subject to the criteria and procedures
5		of Section 151.1(f). NP above three cars for
6		each four <i>d<u>D</u>welling <u>#U</u>nits.</i>
7		P up to one car for each four <u><i>d</i>D</u> welling <u><i>#</i>U</u> nits;
8		C up to 0.5 cars for each dD welling HU nit,
9	Dwelling #Units in the Van Ness and Market	subject to the criteria and procedures of
10	Downtown Residential Special Use District	Section 151.1(f); NP above two cars for each
11		four <i>d<u>D</u>welling #<u>U</u>nits.</i>
12 13 14 15	Dwelling # <u>U</u> nits and SRO # <u>U</u> nits in SLI, SALI, SSO, MUG, WMUG, MUR, MUO, WMUO, and SPD Districts, except as specified below	P up to one car for each four <u><i>dD</i></u> welling <u>or SRO</u> <u><i>#U</i></u> nits; C up to 0.75 cars for each dwelling unit, subject to the criteria and conditions and procedures of Section 151.1(g); NP above
16		0.75 cars for each <u><i>dD</i></u> welling <u>or SRO</u> <u><i>u</i></u> nit.
17 18 19 20 21	Dwelling # <u>U</u> nits in SLI, SALI, SSO, MUG, WMUG, MUR, MUO, WMUO, and SPD Districts with at least 2 bedrooms and at least 1,000 square feet of occupied floor area	P up to one car for each four <u><i>dD</i></u> welling <u><i>uD</i></u> nits; C up to one car for each <u><i>dD</i></u> welling <u><i>uD</i></u> nit, subject to the criteria and conditions and procedures of Section 151.1(g); NP above one car for each <u><i>dD</i></u> welling <u><i>uD</i></u> nit.
22	Dwelling # <u>U</u> nits and SRO # <u>U</u> nits in NCT, RC,	P up to one car for each two <u>dD</u> welling <u>or SRO</u>
23		

1	C-M, RSD, SLR, and Chinatown Mixed Use	#Units; C up to 0.75 cars for each dwelling	
2	Districts, and the Broadway, Upper Market	unit, subject to the criteria and procedures of	
3	Street, and North Beach Neighborhood	Section 151.1(g); NP above 0.75 cars for each	
4	Commercial Districts, except as specified	<i>dD</i> welling # <u>U</u> nit.	
5	below		
6			
7	Dwelling <u>#U</u> nits in the Excelsior-Outer		
8	Mission NC and Glen Park and Ocean	P up to one car for each <u>Dwelling</u> #Unit; NP	
9	Avenue NCT Districts	above.	
10	* * * *		
11	* * * *		
12	(f) C-3 Districts. In C-3 and SB-DTR Districts, any request for accessory parking, in		
13	excess of what is permitted by right in Table 151.1, shall be reviewed by the Planning		
14	Commission as a Conditional Use.		
15	* * * *		
16	(g) RC, RTO NC, <i>C-M</i> , and Mixed Use Districts, and the Broadway, Divisadero,		
17	Excelsior-Outer Mission, Fillmore, North Beach, and Upper Market Street Neighorhood		
18	Commercial Districts. In RTO, RC, NC, C-M, South of Market Mixed Use Districts, and the		
19	Broadway, Divisadero, Excelsior-Outer Mission, Fillmore, North Beach, and Upper Market Street		

20 NCDs <u>RED_RED_MX and WMUG</u> any request for accessory parking in excess of what is

20 <u>NCDs</u> <u>RED, RED MX, and WMUG</u>, any request for accessory parking in excess of what is 21 principally permitted in Table 151.1, but which does not exceed the maximum amount stated

- principally permitted in Table 151.1, but which does not exceed the maximum amount stated
 in Table 151.1, shall be reviewed by the Planning Commission as a Conditional Use. In MUG,
- 23
- 24
- 25

WMUG, MUR, MUO, RED, RED-MX, and SPD Districts, any project subject to Section 329 and that requests residential accessory parking in excess of that which is principally permitted in Table 151.1, but which does not exceed the maximum amount stated in Table 151.1, shall be reviewed by the Planning Commission according to the procedures of Section 329. Projects that are not subject to Section 329 shall be reviewed under the procedures detailed in <u>sS</u>ubsection (h) below.

7 (1) In granting such Conditional Use or exception per Section 329 for parking in
8 excess of that principally permitted in Table 151.1, the Planning Commission shall make the
9 following affirmative findings according to the uses to which the proposed parking is
10 accessory:

11

* * * *

12

(C) Parking for Non-Residential Uses.

(i) Projects that provide more than 10 spaces for non-residential uses must dedicate 5% <u>percent</u> of these spaces, rounded down to the nearest whole number, to short-term, transient use by vehicles from certified car sharing organizations per Section 166, vanpool, rideshare, taxis, or other co-operative auto programs. These spaces shall not be used for long-term storage nor satisfy the requirement of Section 166, but rather to park them during trips to commercial uses. These spaces may be used by shuttle or delivery vehicles used to satisfy sSubsection (B).

(ii) Retail uses larger than 20,000 square feet, including but not
 limited to grocery, hardware, furniture, consumer electronics, greenhouse or nursery, and
 appliance stores, which sell merchandise that is bulky or difficult to carry by hand or by public

- 24
- 25

1 transit, shall offer, at minimal or no charge to its customers, door-to-door delivery service 2 and/or shuttle service. This is encouraged, but not required, for retail uses less than 20,000 3 square feet.

(iii) Parking shall be limited to short-term use only.

5 (iv) Parking shall be available to the general public at times when 6 such parking is not needed to serve the use or uses to which it is accessory. * * * * 7

8 SEC. 155. GENERAL STANDARDS AS TO LOCATION AND ARRANGEMENT OF OFF-STREET PARKING, FREIGHT LOADING AND SERVICE VEHICLE FACILITIES. 9

* * * * 10

4

11 (d) All off-street freight loading and service vehicle spaces in the C-3, C-M, DTR, MUO, 12 WMUO, MUG, WMUG, MUR, and South of Market Mixed Use Districts shall be completely 13 enclosed and access from a public street or alley shall be provided by means of a private 14 service driveway, which is totally contained within the structure. Such a private service 15 driveway shall include adequate space to maneuver trucks and service vehicles into and out 16 of all provided spaces, and shall be designed so as to facilitate access to the subject property 17 while minimizing interference with street and sidewalk circulation. Any such private service 18 driveway shall be of adequate width to accommodate drive-in movement from the adjacent 19 curb or inside traffic lane but shall in no case exceed 30 feet. Notwithstanding the foregoing, if 20 an adjacent street or alley is determined by the Zoning Administrator to be primarily used for 21 building service, up to four off-street freight or loading spaces may be allowed to be individually accessible directly from such a street or alley, pursuant to the provisions of 22 23

- 24
- 25

Section 309 in a C-3 District, the provisions of Section 307(g) in a South of Market Mixed Use
District, the provisions of Section 309.1 in a DTR District, the provisions of Section 329 for
projects subject to Section 329 in a MUO, WMUO, MUG, WMUG, or MUR District, or by
administrative decision of the Zoning Administrator for projects that are not subject to Section
329 in a MUO, WMUO, MUG, WMUG or MUR District.

6

* * * *

uses.

(s) Off-Street Parking and Loading in C-3 Districts. In C-3 Districts, restrictions on
 the design and location of off-street parking and loading and access to off-street parking and
 loading are necessary to reduce their negative impacts on neighborhood quality and the
 pedestrian environment.

11

12

(1) Ground floor or below-grade parking and street frontages with active

13 (A) All off-street parking in C-3 Districts (both as accessory and principal 14 uses) shall be built no higher than the ground-level (up to a maximum ceiling height of 20 feet 15 from grade) unless an exception to this requirement is granted in accordance with Section 309 16 and sSubsection 155(s)(2) or a conditional use is authorized in accordance with Section 303 17 and sSubsection 155(s)(3) below.

(B) Parking located at or above ground level shall conform to the street frontage requirements of Section 145.1(c), and shall be lined with active uses, as defined by Section 145.4 (\underline{d} e), to a depth of at least 25 feet along all ground-level street frontages, except for space allowed for parking and loading access, building egress, and access to mechanical systems.

23

- 24
- 25

1 (C) Parking allowed above the ground-level in accordance with an 2 exception under Section 309 or a conditional use in accordance with Section 303 as 3 authorized by *sSubsections* 155(s)(2) or 155(s)(3) shall be entirely screened from public rights-4 of-way in a manner that accentuates ground floor retail and other uses, minimizes louvers and 5 other mechanical features and is in keeping with the overall massing and architectural 6 vocabulary of the building's lower floors. So as not to preclude conversion of parking space to 7 other uses in the future, parking allowed above the ground-level shall not be sloped and shall 8 have a minimum clear ceiling height of nine feet.

9 ****

10

(4) Parking and Loading Access.

(A) Width of openings. Any single development is limited to a total of two
faeçade openings of no more than 11 feet wide each or one opening of no more than 22 feet
wide for access to off-street parking and one faeçade opening of no more than 15 feet wide
for access to off-street loading. Shared openings for parking and loading are encouraged. The
maximum permitted width of a shared parking and loading garage opening is 27 feet.

(B) <u>Porte cocheres.</u> Porte cocheres to accommodate passenger loading and
unloading are not permitted except as part of a hotel, inn, or hostel use. For the purpose of
this Section, a "porte cochere" is defined as an off-street driveway, either covered or
uncovered, for the purpose of passenger loading or unloading, situated between the ground
floor faeçade of the building and the sidewalk.

21 ****

- 22
- 23
- .
- 24
- 25

1 SEC. 156. PARKING LOTS.

2 ****

3

(b) Conditional Use.

(1) Where parking lots are specified in Articles 2, or 7, or 8 of this Code as a use
for which *e*<u>C</u>onditional *#<u>U</u>se approval is required in a certain district, such <i>e*<u>C</u>onditional *#<u>U</u>se
approval shall be required only for such parking lots in such district as are not qualified as
accessory uses under Section 204.5 of this Code. The provisions of this Section 156 shall,
however, apply to all parking lots whether classified as accessory, principal, or conditional
uses.*

10 (2) (c) In considering any application for a <u>eC</u>onditional <u>#U</u>se for a parking lot for 11 a specific use or uses, where the amount of parking provided exceeds the amount classified 12 as accessory parking in Section 204.5 of this Code, the Planning Commission shall consider 13 the criteria set forth in Section 157.

14 ****

(f) No permanent parking lot shall be permitted in C-3 and NCT Districts; temporary parking lots may be approved as eC onditional #Uses, except in the C-3-0(SD) District, pursuant to the provisions of Section 303 for a period not to exceed five years from the date of approval. No new parking lots may be approved in the C-3-0(SD) District, however eC onditional #Use approval for a two-year extension of existing parking lots in the C-3-0(SD) District may be approved pursuant to this SS ubsection provided that they meet the requirements of sS ubsection (i).

22 ****

- 23
- 24
- -
- 25

(h) Interior Landscaping and Street Trees.

2	(1) All permanent parking lots are required to provide 4 one tree per 5 five
3	parking spaces in a manner that is compliant with the applicable water use requirements of
4	Administrative Code Chapter 63 and a minimum of 20% percent permeable surface, as defined
5	by Section 102.33, Permeable Surfaces. The trees planted in compliance with this Section
6	shall result in canopy coverage of 50% percent of the parking lots' hardscape within 15 years
7	of the installations of these trees. Permeable surfaces and grading shall be coordinated so
8	that stormwater can infiltrate the surface in areas with less than $5\frac{\%}{percent}$ slope.
9	(2) All parking lots shall meet the street tree requirements specified in Section
10	138.1(c)(1).
11	(i) Extension of Existing Parking Lots in the C-3-O(SD) District. The conditions of
12	approval for the extension of an existing parking lot in the C-3-0(SD) District shall include the
13	following:
14	(1) a minimum of one parking space for car sharing vehicles meeting all of the
15	requirements in Section 166 for every 20 spaces in said lot;
16	(2) a minimum of two Class 2 bicycle parking spaces for every 50 linear feet of
17	frontage in a highly visible area on the property adjacent to a public sidewalk or shall attain
18	approval attained from the appropriate City agencies to install such bicycle parking on a public
19	sidewalk on the same block;
20	(3) interior landscaping compliant with the requirements in $sSubsection$ (h)
21	above, provided that if a site permit has been approved by the Planning Department for
22	construction of a building on the subject lot that would replace the parking lot in less than two
23	
24	
25	

years, the trees may be planted in movable planters and the lot need not provide permeable
 surfaces described in <u>sS</u>ubsection (h).

3 SEC. 159. REQUIRED OFF-STREET PARKING NOT ON THE SAME LOT AS THE 4 STRUCTURE OR USE SERVED.

(a) Required off-street parking spaces for one-family and two-family dwellings in R
Districts shall be located on the same lot as the dwelling served, or in a *Private Automobile Parking Garage community garage* as *described defined* in Section <u>102</u> 209.7(a) of this Code.

8 (b) Required off-street parking spaces for all other dwellings shall be located on the 9 same lot as the dwelling served, as an accessory use, or within a walking distance of 600 10 feet, as either a principal or a conditional use, depending upon the use provisions applicable 11 to the district in which such parking is located.

(c) Required off-street parking spaces for all uses other than dwellings shall be located
on the same lot as the use served, as an accessory use, or within a walking distance of 800
feet, as either a principal or a conditional use, depending upon the use provisions applicable
to the district in which such parking is located.

(d) Walking distance for purposes of Subsections (b) and (c) above shall mean the
distance from an outside entrance of a structure or use or part thereof, to each off-street
parking space assigned to such structure or use or part thereof, along the shortest, most
convenient pedestrian walkway open to the user or users of such off-street parking space.

(e) In order to be credited toward the requirements of this Code, any off-street parking
space located as above on a lot other than the lot on which the structure or use to be served
is located must be available for the actual lifetime of the structure or use to be served. Such

23

24

25

1 availability shall be assured either by ownership of both the lot containing the structure or use 2 to be served and the lot containing the off-street parking space by at least one common 3 owner, or by a lease or other instrument providing for the availability of the parking space for 4 not less than the actual lifetime of the structure or use to be served; an attested copy of any 5 such instrument shall be filed with the *Planning* Department of *City Planning* prior to approval 6 by said Department of any building permit application affected by this arrangement for 7 provision of required off-street parking. In addition, in either case, a document in a form 8 approved by the City Attorney shall be executed by the parties concerned, and by the Zoning 9 Administrator, and recorded in the office of the County Recorder, serving as a notice of the 10 restrictions under this Code applying to both the lot containing the structure or use to be served and to the lot containing the off-street parking space, by virtue of this arrangement for 11 12 provision of required off-street parking.

13 SEC. 168. BABY DIAPER-CHANGING ACCOMMODATIONS REQUIRED.

14

(a) **Definitions.**

(1) "Public_Serving Establishment." A Public-Serving Establishment shall be
 defined as:

(A) a new <u>H</u>hospital, <u>Health Services Use</u> medical center, clinic providing
outpatient care in medical, psychiatric or other healing areas, or a <u>S</u>social <u>S</u>service or <u>P</u>philanthropic
<u>F</u>facility providing assistance of a charitable or public service nature as defined in Section <u>102</u> 217
of the Planning Code, or a new hospital or medical center as defined in Sections 790.44 and
890.44 of the Planning Code, for which a building permit is issued on or at least six months
after the effective date of this Section, unless the building will not be accessible to the public;

- 24
- 25

(B) a new <u>R</u>retail <u>S</u>sales and <u>personal S</u>services use or <u>assembly and <u>Retail</u>
<u>E</u>entertainment <u>and Recreation</u> use as defined in Sections <u>102</u> <u>218 and 221</u> of the Planning
Code, that is 5,000 square feet or more in size for which a building permit is issued on or at
least six months after the effective date of this Section, unless the building will not be
accessible to the public and;
</u>

6 (C) a new <u>aA</u>musement <u>gG</u>ame <u>aA</u>rcade, <u>eE</u>ating and <u>D</u>drinking use, 7 <u>iI</u>nstitution, <u>eO</u>ther <u>II</u>arge, <u>iI</u>nstitution, <u>eO</u>ther <u>sS</u>mall, <u>mM</u>ovie <u>tT</u>heater, <u>sS</u>ales and <u>sS</u>ervice, 8 <u>eO</u>ther <u>rR</u>etail, or <u>sS</u>ales and <u>sS</u>ervice <u>rR</u>etail use, as defined in Articles 7 and 8 of the Planning 9 Code, that is 5,000 square feet or more in size for which a building permit is issued on or at 10 least six months after the effective date of this Section, unless the building will not be 11 accessible to the public; and

(D) a new library operated by the San Francisco Public Library, or a new,
publicly accessible, facility operated by the Department of Recreation and Parks within the
City for which final City approvals have been given on or at least six months after the effective
date of this Section.

(2) "Substantially Renovated." Any construction or renovation protiect which
that has an estimated cost of at least \$50,000.00 for which a building permit is issued, or, in
the case of City-owned structures, for which final City approval is given, to any of the uses
listed in Subsection (a)(1) above, which were existing as of the effective date of this Section,
or which were completed on or at least six months after the effective date of this Section.

(3) "Baby Diaper-Changing Accommodation." A safe, sanitary and
 convenient baby diaper-changing station, deck table or similar amenity *which that* is installed
 23
 24

- --
- 25

1 or placed in a separate, designated location in a Public-Serving Establishment subject to the 2 provisions of this Section. Such accommodations may include, but are not limited to, stations,

- 3 decks and tables in women's and men's restrooms or unisex/family restrooms.
- * * * * 4

5 SEC. 175.7. EXEMPTIONS FROM APPLICATION OF AMENDMENTS IMPLEMENTING THE 6 **RINCON HILL DTR DISTRICT.**

- 7 (a) Exemptions. The amendments to this Code contained in this Ordinance shall not apply to 8 projects only on Block 3747, Lots 001E, 002 and 006 for which an application for environmental 9 review and a conditional use application have been filed with the Planning Department prior to March 1, 2003 and February 1, 2005, respectively, provided that such projects shall comply with the progress 10 requirements and approval revocation provisions of Planning Code Section 309.1(e) as set forth in this 11 12 Ordinance. Provisions of this Code (including, without limitation, the Zoning Maps) that were 13 applicable to such exempt projects prior to the effective date of this Ordinance shall remain in full force and effect with respect to such exempt projects including, without limitation, provisions of this 14 15 Code permitting conditional uses, variances, and other exceptions from the strict application of this Code. 16
- SEC. 178. CONDITIONAL USES. 17
- 18 The following provisions shall apply to conditional uses:
- (a) **Definition.** For the purposes of this Section, a permitted conditional use shall refer 19 20 to:
- (1) Any use or feature authorized as a conditional use pursuant to Article 3 of 21 this Code, provided that such use or feature was established within the time limits specified as 22 23
- 24
- 25

a <u>eC</u>ondition of <u>Approval</u> <u>authorization</u> or, if no time limit was specified, within a reasonable
 time from the date of authorization; or

3 (2) Any use or feature *which that* is classified as a conditional use in the district in
4 which it is located and *which that* lawfully existed either on the effective date of this Code, or
5 on the effective date of any amendment imposing new conditional use requirements upon
6 such use or feature; or

7 (3) Any use deemed to be a permitted conditional use pursuant to Section 1798 of this Code.

9 (b) **Continuation.** Except as provided for temporary uses in Section 205 of this Code, 10 and except where time limits are otherwise specified as a *e*<u>C</u>ondition of <u>Approval authorization</u>, 11 any permitted conditional use may continue in the form in which it was authorized, or in the 12 form in which it lawfully existed either on the effective date of this Code or the effective date of 13 any amendment imposing new conditional use requirements upon such use or feature, unless 14 otherwise provided in this Section or in Article 2 of this Code.

15

(c) Enlargements, or Alteration, or Intensification.

(1) A permitted conditional use may not be significantly altered, enlarged, or
 intensified, except upon approval of a new conditional use application pursuant to the
 provisions of Article 3 of this Code.

19 (2) <u>Internet Services Exchange.</u> With regard to an Internet Services Exchange as 20 defined in Section <u>102</u> 209.6(c), any physical alteration <u>which that</u> will enlarge or expand the 21 building for the purpose of intensifying the use shall be deemed to be significant under this 22 section, and any increase in the size of electrical service to the building <u>which that</u> will require 23

24

25

a permit from the Department of Building Inspection shall be deemed to be significant under
 this <u>sSection</u>.

- 3 (3) <u>Formula Retail.</u> With regard to Formula Retail uses, a change of owner or
 4 operator of a Formula Retail establishment is determined to be an intensification of use and a
 5 new Conditional Use authorization shall be required if one or more of the following occurs:
- 6 (A) Change of use category, including a change from one use to another
 7 within the sub-categories of uses set forth in Planning Code Section 790.102 and Section
 8 890.102;
- 9

(B) Expansion of use size;

10 (C) Change to a Formula Retail establishment that has more locations
11 than the existing Formula Retail establishment;

(D) Installation of a commercial kitchen, including but not limited to:
ovens, open ranges or stoves, fryers, oven hoods or kitchen ventilation systems, heating
stations, steam tables or cabinets, cold food storage, increased food preparation areas or selfservice drink dispensers;

16 (E) A pre-existing Formula Retail use that had not previously been17 authorized via a Conditional Use from the Commission.

- 18 (4) Power Plant. A Power Plant use, as defined in Section 102, shall, whether
 19 nonconforming or conditionally permitted, require conditional use authorization in order to enlarge,
 20 intensify, or extend the use if such changes would expand a power plant use, make it more permanent,
 21 or substantially change the use. An intensification of use shall include the following changes, without
- 22 *limitation and in addition to the criteria set forth in Article 1.7 of the Planning Code:*
- 23
- 24
- 25

1	(A) An increase in output capability by more than 10 percent (either an increase
2	in capacity or increase in planned or permitted output per year);
3	(B) A change in type of fuel;
4	(C) A greater than 5 percent increase in the volume of monthly discharge of
5	waste water into the sewer or into the San Francisco Bay, or an increase in the temperature of existing
6	waste water discharges into the San Francisco Bay;
7	(D) Any increase greater than 5 percent in the emission rate or the total annual
8	tons of emission for particulate precursors, ozone precursors or greenhouse gases;
9	(E) A greater than 5 percent increase in the volume of regulated substances used
10	on site on a monthly basis, or in the volume of regulated substances stored on site or in the volume of
11	regulated substances transported to the site on a monthly basis; or
12	(F) Improvements to any power generation unit costing more than 25 percent of
13	the assessed value of the same unit prior to improvement.
14	(d) Abandonment. A permitted conditional use which is discontinued for a period of
15	three years, or otherwise abandoned, shall not be restored, except upon approval of a new
16	conditional use application pursuant to the provisions of Article 3 of this Code. For purposes of
17	this Subsection, the period of nonuse for a permitted conditional use to be deemed
18	discontinued in the North Beach, Castro Street Neighborhood Commercial Districts, and the
19	Jackson Square Special Use District shall be eighteen (18) months, except that in the North
20	Beach Neighborhood Commercial District, the period of non use for a Restaurant use, as
21	defined in Section 102 790.91, to be deemed discontinued shall be three years.
22	
23	
24	
25	

A permitted conditional Formula Retail use which is discontinued for a period of 18 months, or otherwise abandoned, shall not be restored, except upon approval of a new conditional use application pursuant to Article 3 of this Code.

1

4 (e) Changes in Use. The following provisions shall apply to permitted conditional uses
5 with respect to changes in use, except as further limited by the change of use procedures for
6 Formula Retail uses set forth in Section 303.1 of this Code.

7 (1) A permitted conditional use may be changed to another use listed in <u>Section</u>
8 <u>102</u> and Articles-2, 7 or 8 of this Code as a principal use for the district in which it is located
9 and the new use may thereafter be continued as a permitted principal use.

(2) A permitted conditional use may be changed to another use listed in <u>Section</u>
 <u>102</u> and Articles 2, 7 or 8 of this Code as a conditional use for the district in which the property
 is located, subject to the other applicable provisions of this Code, only upon approval of a new
 conditional use application, pursuant to the provisions of Article 3 of this Code.

(3) A permitted conditional use may not be changed to another use not
permitted or prohibited by *the Zoning Control Table for the district in which the lot is located*

Articles 2, 7 or 8 of this Code. If a permitted conditional use has been wrongfully changed to another use in violation of the foregoing provisions and the violation is not immediately corrected when required by the Zoning Administrator, the wrongful change shall be deemed to be a discontinuance or abandonment of the permitted conditional use.

(4) Once a permitted conditional use has been changed to a principal use
 permitted in the district in which the property is located, or brought closer in any other manner
 to conformity with the use limitations of this Code, the use of the property may not thereafter

- 23
- 24
- 25

be returned to its former permitted conditional use status, except upon approval of a new
 conditional use application pursuant to the provisions of Article 3 of this Code.

- 3 (5) In the North Beach Neighborhood Commercial District, any use that exceeds
 4 the use size provisions of Section 121.2(a) or 121.2(b) may be changed to a new use only
 5 upon approval of a new conditional use application. The Commission's approval of such
 6 conditional use application shall explicitly address the use size findings of Section 303(c).
- (6) In the Castro Street Neighborhood Commercial District, any use that
 exceeds the use size provisions of Section 121.2(a), but is smaller than the maximum use
 size limit of Section 121.2(b), may be changed to a new use only upon approval of a new
 conditional use application. The Commission's approval of such conditional use application
 shall explicitly address the use size findings of Section 303(c).
- 12 ****

13 (g) None of the provisions of this Section 178 shall be construed to prevent any 14 measures of construction, alteration or demolition necessary to correct the unsafe or 15 dangerous condition of any structure, other feature, or part thereof, where such condition has 16 been declared unsafe or dangerous by the *Superintendent Director* of the *Bureau Department* of 17 Building Inspection or the Chief of the Bureau of Fire Prevention and Public Safety, and where 18 the proposed measures have been declared necessary, by such official, to correct the said condition; provided, however, that only such work as is absolutely necessary to correct the 19 20 unsafe or dangerous condition may be performed pursuant to this Section.

- 21
- 22
- 23
- 24
- ~-

25

1 SEC. 179.1. LEGITIMIZATION OF USES LOCATED IN THE EASTERN 2 **NEIGHBORHOODS.** * * * * 3 (b) Applicability. 4 (1) Geography. This Section shall apply only to property located in the Eastern 5 6 Neighborhoods Mixed Use Districts, the SLI District, or any PDR District which is located 7 within the boundaries of the Eastern Neighborhoods Project Area pursuant to Section 423.3 8 327.2(j). This Section shall not apply to any Live/Work use as set forth defined in Section 102 9 233. (2) Eligibility. Any use that is the subject of an application under this Section 10 shall be one that is determined by the Zoning Administrator as one which: 11 12 (A) exists as of the date of the application; 13 (B) would have been principally permitted or permitted with eConditional #Use authorization under provisions of the Planning Code that were effective on April 17, 14 2008; 15 (C) would not be permitted under current provisions of this Code; 16 (D) is a land use that either: 17 (1) (i) has been regularly operating or functioning on a continuous basis 18 for no less than 2 years prior to the effective date of this Section; or 19 20 (2) (ii) has been functioning in the space since at least April 17, 2008, and is associated with an organization, entity or enterprise which has been located in this space 21 on a continuous basis for no less than 2 years prior to the effective date of this Section; 22 23 24 25

(E) is not accessory to any other use; and

- 2 (F) is not discontinued and abandoned pursuant to the provisions of 3 Section 183 that would otherwise apply to nonconforming uses.

(3) **Sunset.** All applications for a determination of eligibility under Subsection (d) 4 5 must be received by the Zoning Administrator on or before November 12, 2012. If the 6 Planning Department fails to timely issue notice pursuant to Subsection (c), the Zoning 7 Administrator may extend this termination date for an additional period of time not to exceed 8 the number of days that the Department delayed in issuing the notice. An applicant who has 9 received a determination of eligibility must submit to the Department all required application materials for legitimization within 90 days of the date of issuance of the determination of 10 eligibility and diligently pursue the legitimization process until completion. For purposes of this 11 12 section, "diligently pursue" shall mean timely responding to all requests for additional 13 information from the Department or other City agency reviewing the matter and timely applying for and pursuing all permits and other approvals required to legitimize the use. 14 15 Failure to do so may result in the Zoning Administrator's revocation of the legitimization letter. * * * * 16

(e) **Determination of Eligibility.** The Zoning Administrator shall determine compliance 17 18 with the criteria set forth in Subsection (b)(2), above, through a written decision. No less than 30 days prior to making a determination, the Zoning Administrator shall mail and post a notice 19 20 of intent to render a determination as set forth below so that parties other than the applicant 21 are afforded the opportunity to present information which may have bearing on the determination:; 22

- 23
- 24
- 25

(1) By mailing notice to owners within 300 feet of the property in question as set
 forth in Section 306.3(a)(2);

3 (2) by mailing notice to current tenants of the subject property using materials
4 submitted pursuant to Section (d)(3), above;

5 (3) by mailing notice to all individuals or neighborhood organizations having 6 made written request for notification for either (i) applications under this Section or (ii) specific 7 properties or areas; and

8

(4) by posting a notice on the subject property as set forth in Section 306.8.

9 (f) Application to Legitimize. Uses that are determined to be in compliance with the 10 criteria of Subsection (b)(2), above, shall be governed as set forth below. Unless specifically stated by the Planning Commission in the case of a Conditional Use authorization, approval of 11 12 any application under this Subsection shall be deemed to authorize all aspects of the use and 13 portions of the structure housing the use under the Planning Code. Those portions of the use 14 or structure that do not comply with current provisions of this Code shall be deemed 15 nonconforming uses or noncomplying structures under Article 1.8 1.7 of this Code. Action under this Subsection in no way shall affect the applicability of relevant portions of the 16 17 Building Code or other portions of the Municipal Code.

18 ****

(g) Fee Amount. Any use authorized under Subsection (f) above shall, in addition to
 any applicable application fees, pay for the area being legitimized the following impact fees:

(1) If the use is legitimizing as office, (as defined in Sec. $102 \frac{890.70}{100}$)

- 21
- 22
- 23
- 24
- 25

1	(A) If the project is subject to the Transit Impact Development Fee (as
2	defined in Section 411), a \$2.00/gross square foot Transit Impact Development Fee.
3	(B) If the project is subject to the Jobs-Housing Linkage Fee (as defined
4	in Section 413), an \$8.50/gross square foot Jobs-Housing Linkage Fee.
5	(C) No Eastern Neighborhoods Impact Fees shall be charged.
6	(2) If the use is legitimizing as Integrated PDR, (as defined in Sec. 890.49)
7	(A) If the project is subject to the Transit Impact Development Fee (as defined in
8	Section 411), a \$2.00/gross square foot Transit Impact Development Fee.
9	(B) If the project is subject to the Jobs-Housing Linkage Fee (as defined in
10	Section 413), a \$4.00/gross square foot Jobs-Housing Linkage Fee.
11	(C) No Eastern Neighborhoods Impact Fees shall be charged.
12	(32) If the use is legitimizing as <u><i>r</i>R</u> etail <u>or Entertainment</u> (as defined in <u>Section 401</u>)
13	Sec. 217) or entertainment (as defined in Sec. 313.1.16)
14	(A) If the project is subject to the Transit Impact Development Fee (as
15	defined in Section 411), a \$2.00/gross square foot Transit Impact Development Fee.
16	(B) If the project is subject to the Jobs-Housing Linkage Fee (as
17	described in Sec. 413), a \$7.20/gross square foot Jobs-Housing Linkage Fee.
18	(C) No Eastern Neighborhoods Impact Fees shall be charged.
19	(4) If the use is legitimized as any other use authorized under Subsection (f)
20	above, the use shall pay the Jobs-Housing Linkage Fee and Transit Impact Development Fee
21	in the amount applicable as of January 18, 2009.
22	
23	
24	
25	

(h) Fee Payment. Fees shall be paid upon issuance of the first construction permit (as
 defined in Sec. 401) or *if* an applicant *has may* elect*ed* to participate in a deferred payment
 program, as specified below:

- 4 (1) Prior to issuance by DBI of the first construction permit, at least 20% of 5 applicable fees are due. Henceforth, at least 20% of applicable fees are due by July 1st of 6 each subsequent calendar year, such that final payment must be made within four years of 7 receiving the first building or site permit.
- 8 (2) The applicant may elect to pay any outstanding balance at any time within9 these four years.
- (3) A Notice of Special Restrictions shall be placed on the title of the property
 specifying that additional payment is required. This Notice of Special Restrictions shall be
 released when payment is complete.
- (4) All outstanding fees will be adjusted annually based on the cost of living asdefined by the Controller's Office.
- (5) The Department may assess an additional fee for time and materials spent
 implementing this deferred fee program.
- (6) Failure to comply with the terms of the program and associated NSR as
 specified in this Subsection shall be deemed a violation of this Code and result in an
 enforcement action by the Department, which may include, referral to the Bureau of
 Delinquent Revenue and a lien on the subject property. Any enforcement action also may
 result in additional charges or penalties to cover the City's costs in the enforcement action,
 including, but not limited to City Attorney's fees.
- 23
- 24
- 2 1
- 25

1 SEC. 181. NONCONFORMING USES: ENLARGEMENTS, ALTERATIONS AND 2 RECONSTRUCTION.

3 The following provisions shall apply to non-conforming uses with respect to 4 enlargements, alterations and reconstruction:

(a) Increases in Nonconformity. A nonconforming use, and any structure occupied by 5 6 such use, shall not be enlarged, intensified, extended, or moved to another location, with the 7 exception of the construction of a mezzanine within a *lLive/wWork #Unit* and expansion of 8 *dD*welling *HU*nits in PDR Districts, unless the result will be elimination of the nonconforming 9 use, except as provided below and in Section 186.1 of this Code. A nonconforming use shall not be extended to occupy additional space in a structure, or additional land outside a 10 structure, or space in another structure, or to displace any other use, except as provided in 11 12 Sections 182 and 186.1 of this Code.

- 13 ****
- 14

(c) **Dwellings Nonconforming as to Density.**

(1) A <u>dD</u>welling or other housing structure exceeding the permitted density of
<u>dD</u>welling <u>#U</u>nits or other housing units set forth in <u>the Zoning Control Table for the district in</u>
<u>which the lot is located</u> <u>Sections 207.5, 208, 209.1, 209.2, or 215 of this Code for the district in which</u>
<u>it is located</u> shall be classified as a nonconforming use under Section 180 of this Code, but
only to the extent that such <u>dD</u>welling or other housing structure exceeds the permitted
density.

- (2) In districts where a <u>*dD*</u>welling <u>*HU*</u>nit is a principally permitted use, this Section
 181 shall not apply with respect to enlargements, alterations, and reconstruction of the
- 24
- 25

1 nonconforming portion of such *dD* welling or other housing structure, consisting of those 2 *dD*welling *uture* H which that exceed the permitted density, so long as 3 such enlargements, alterations, or reconstruction do not otherwise extend beyond the building 4 envelope as it existed on January 1, 2013.

(3) No enlargements, alterations, or reconstruction shall be permitted under 5 6 Subsection (c)(2) for any *dD* welling *HU* if any tenant has been evicted pursuant to 7 Administrative Code Sections 37.9(a)(9) through 37.9(a)(14) where the tenant was served 8 with the notice of eviction after December 10, 2013 if the notice was served within ten (10) 9 years prior to filing an application to enlarge, alter or reconstruct such *dD* welling or other housing unit. Additionally, no such enlargements, alterations, or reconstruction shall be 10 permitted for any *dD*welling *uU*nit if any tenant has been evicted pursuant to Administrative 11 12 Code Section 37.9(a)(8) where the tenant was served with a notice of eviction after December 13 10, 2013 if the notice was served within five (5) years prior to filing an application to enlarge, 14 alter or reconstruct such *dD* welling or other housing unit. This Subsection (c)(3) shall not 15 apply if the tenant was evicted under Section 37.9(a)(11) or 37.9(a)(14) and the applicant(s) either (A) have certified that the original tenant reoccupied the unit after the temporary eviction 16 17 or (B) have submitted to the Planning Commission a declaration from the property owner or 18 the tenant certifying that the property owner or the Rent Board notified the tenant of the tenant's right to reoccupy the unit after the temporary eviction and that the tenant chose not to 19 20 reoccupy it.

21 (4) Any *dD*welling *HU*nit or other housing unit coming within the density limit shall not be affected by this Section 181. Except as provided in Sections 181(h) and 182(e), no 22 23 24

- 25

*dD*welling or other housing structure exceeding the permitted density of *dD*welling *#U*nits or
other housing units shall be altered to increase the number of *dD*welling *#U*nits or other
housing units therein, or to increase or create any other nonconformity with respect to the *dD*welling *#U*nit or other housing unit density limitations *identified in the Zoning Control Table for the district in which the lot is located of Section 209.1 or Section 209.2*.

6 ****

7 SEC. 182. NONCONFORMING USES: CHANGES OF USE.

8 The following provisions shall apply to nonconforming uses with respect to changes of 9 use:

(a) A nonconforming use shall not be changed or modified so as to increase the degree 10 of nonconformity under the use limitations of this Code, with respect to the type of use or its 11 12 intensity except as provided in Section 181 for *nNighttime eEntertainment uses activities* within 13 the RSD, MUG, MUR, or SLR Districts. The degree of nonconformity shall be deemed to be increased if the new or modified use is less widely permitted by the use districts of the City 14 15 than the nonconforming use existing immediately prior thereto. For purposes of this Section, intensification of a Formula Retail use as defined in Section 178(c) is determined to be a 16 17 change or modification that increases the degree of nonconformity of the use.

(b) Except as limited in this Subsection, a nonconforming use may be reduced in size,
extent or intensity, or changed to a use that is more widely permitted by the use districts of the
City than the existing use, subject to the other applicable provisions of this Code. Except as
otherwise provided herein, the new use shall still be classified as a nonconforming use.

- 22
- 23
- 24
- 25

1 (1) Nonconforming eCommercial and iIndustrial uses in a Residential or 2 Residential Enclave District shall be subject to the requirements of Section 186.

3 (2) A nonconforming use in a Neighborhood Commercial District may be changed to another use as provided in Subsections (c) and (d) below or as provided in 4 5 Section 186.1 of this Code.

6 (3) A nonconforming use in any South of Market Mixed Use District may not be 7 changed to an Θ office, *r*Retail, *b*Bar, *r*Restaurant, *n*Nighttime *e*Entertainment, *a*Adult 8 *e*Entertainment, *h*Hotel, *m*Motel, inn, hostel, or *m*Movie *t*Theater use in any district where such 9 use is otherwise not permitted or conditional, except as provided in Subsection (f) below.

(c) A nonconforming use may be changed to a use listed as a conditional use for the 10 district in which the property is located, only upon approval of a *eC*onditional *#Use* application 11 12 pursuant to the provisions of Article 3 of this Code, and the new use may thereafter be 13 continued as a permitted conditional use, subject to the limitation of Section 178(b) of this 14 Code.

* * * * 15

16 (e) A nonconforming use may be converted to a dD welling H unit and to two or more 17 dD welling HU nits with eC onditional HU se authorization, in a district where such use is principally 18 *permitted*, without regard to the requirements of this Code with respect to residential density or required off-street parking, and the Zoning Administrator may provide relief from certain other 19 20 standards specified in Section 307(h) through the procedures of that Section, provided the 21 nonconforming use is eliminated by such conversion, provided further that the structure is not enlarged, extended or moved to another location, and provided further that the requirements 22 23

- 24
- 25

of the Building Code, the Housing Code and other applicable portions of the Municipal Code
are met.

(f) Once a nonconforming use has been changed to a principal or conditional use
permitted in the district in which the property is located, or brought closer in any other manner
to conformity with the use limitations of this Code, the use of the property may not thereafter
be returned to its former nonconforming status, except that:

7

8

(1) Any area which is used as a live/work unit shall be allowed to return to its former nonconforming status.

9 (2) within Within any South of Market Mixed Use District, any area occupied by a 10 nonconforming ∂O ffice use which that is changed to an arts, home and/or business service use 11 falling within the definition of an Arts Activity in Section 102 or zoning categories 102.2 or 816.42 12 through 816.47 or a wholesale, storage, or light manufacturing use falling within zoning 13 categories 816.64 through 816.67 shall be allowed to return to its former nonconforming 14 ∂O ffice use.

15 (3) Upon restoration of a previous nonconforming use as permitted by Subsection
16 (1) or (2) above, any modification, enlargement, extension, or change of use, from
17 circumstances which that last lawfully existed prior to the creation of the live/work unit, or prior to
18 the change from office use, shall be subject to the provisions of this Article, and the restored
19 nonconforming use shall be considered to have existed continuously since its original
20 establishment, prior to the live/work unit or change to o<u>O</u>ffice use, for purposes of this Article.

(g) If a nonconforming use has been wrongfully changed to another use in violation of

any of the foregoing provisions, and the violation is not immediately corrected when required

- 21
- 22
- 23
- 24
- 25

1 by the Zoning Administrator, the wrongful change shall be deemed to be a discontinuance or 2 abandonment of the nonconforming use under Section 183 of this Code.

* * * * 3

4 SEC. 183. NONCONFORMING USES: DISCONTINUANCE AND ABANDONMENT.

5 Whenever a nonconforming use has been changed to a conforming use, or 6 discontinued for a continuous period of three years, or whenever there is otherwise evident a 7 clear intent on the part of the owner to abandon a nonconforming use, such use shall not after 8 being so changed, discontinued, or abandoned be reestablished, and the use of the property 9 thereafter shall be in conformity with the use limitations of this Code for the district in which the property is located. Where no enclosed building is involved, discontinuance of a 10 nonconforming use for a period of six months shall constitute abandonment. Where a Massage 11 12 Establishment massage establishment is nonconforming for the reason that it is within 1,000 feet of another such establishment under Section 218.1 of this Code or because it is no longer 13 permitted within the district, discontinuance for a continuous period of three months or change 14 to a conforming use shall constitute abandonment. 15

16

SEC. 184. SHORT-TERM CONTINUANCE OF CERTAIN NONCONFORMING USES.

The period of time during which the following nonconforming uses may continue or 17 18 remain shall be limited to five years from the effective date of this Code (May 2, 1960), or of the amendment thereto which that caused the use to be nonconforming. Every such 19 20 nonconforming use shall be completely eliminated within 90 days after the expiration of such 21 period.

- 22
- 23
- 24
- 25

(a) <u>A Parking Lot or any other Any</u> nonconforming commercial or industrial use of land
where no enclosed building is involved in such use, except for permanent off-street <u>pP</u>arking *H*_ots in the C-3-O, C-3-R, and C-3-G Districts existing on the effective date of Ordinance No.
414-85, provided that such lots are screened in the manner required by Section 156(e); <u>such</u>
<u>permanent uses shall be eliminated no later than five years and 90 days from the effective date of an</u>
amendment to this Code that makes such permanent uses nonconforming.

(b) Any use of a type first permitted as a principal or conditional use in an NC, <u>RC</u>, C, or
M District or in a Residential-Commercial Combined District, when occupying a building in an R
District other than a Residential-Commercial Combined District that has an assessed valuation not
in excess of \$500 on the effective date of this Code or such later date as the use becomes
nonconforming, with the following exceptions:

12 (1) Any lawful use in this category in a building having an assessed valuation of 13 \$250 or more on the effective date of this Code, or such later date as the use becomes 14 nonconforming, shall have a period of permitted continuance of 10 years from the date at 15 which the property was placed in a residential zoning classification, if such a period of 16 continuance produces an expiration date <u>that which</u> is later than the expiration date stated 17 above; or

(2) Any lawful use in this category <u>that which</u> is of a type first permitted in an NC1 District; or of a type first permitted in any other district and supplying commodities at retail,
or offering personal services, primarily to residents of the immediate vicinity; shall have a
period of permitted continuance of 10 years from the effective date of this Code, or of the
amendment thereto <u>that which</u> caused the use to be nonconforming. After five years of such

- 23
- 24
- 25

period have elapsed, any use as described in this Paragraph (b)(2) shall, upon application, be
qualified for consideration by the *City* Planning Commission as a conditional use as regulated
in Section 303 of this Code.

4 SEC. 186.1. EXEMPTION OF NONCONFORMING USES IN NEIGHBORHOOD 5 COMMERCIAL DISTRICTS.

- 6 ****
- 7 (c) Changes in Use. A nonconforming use may be changed to another use or feature
 8 as described below.
- 9 (1) A nonconforming use may be changed to a use listed in Article 7 of this Code
 10 as a principal use for the district in which the property is located, and the new use may
 11 thereafter be continued as a permitted principal use.
- (2) A nonconforming use may be changed to a use listed in Article 7 of this Code
 as a conditional use for the district in which the use is located, only upon approval of a *e*<u>C</u>onditional <u>#U</u>se application pursuant to the provisions of Article 3 of this Code, and the new
 use may thereafter be continued as a permitted conditional use, subject to the provisions of
 Section 178 of this Code.
- (3) A nonconforming use may be changed to a use which is not permitted in that
 Neighborhood Commercial District as described below, only upon approval of a *e*<u>C</u>onditional
 #<u>U</u>se application, pursuant to the provisions of Article 3 of this Code:
- (A) Any use described in zoning categories .41, .43, or .44, as defined in
 Sections 790.22, 790.90, and 790.91, respectively, may change to another use described in
 zoning categories .41 or .44, even though such other use is not permitted in that
- 24
- _
- 25

Neighborhood Commercial District, unless such other use is located in an Alcohol Restricted
 Use Subdistrict and is prohibited by the provisions governing that Alcohol Restricted Use
 Subdistrict.

(B) Any use described in zoning categories .51, .52, or .53, as defined in
Sections 790.114, 790.116, and 790.108 respectively, may change to another use described
in zoning categories .51, .52, or .53, even though such other use is not permitted in that
Neighborhood Commercial District.

8 (C) Any use described in zoning categories .57, .58, or .59, as defined in
9 Sections 790.14, 790.17, and 790.15 respectively, may be demolished and reconstructed as
10 the same use or may change to another use described in zoning categories .57, .58, or .59,
11 even though such other use is not permitted in that Neighborhood Commercial District.

12 The new use shall still be classified as a nonconforming use.

The changes in use described in this Subsection 3 shall include remodeling activities
involving the demolition and replacement of structures *that which* result in a change of use.

(D) With regard to Formula Retail uses, a change of owner or operator of a
 Formula Retail establishment is determined to be an intensificiation of use and a new
 Conditional Use authorization shall be required as provided in Section 178(c) of this Code.

(4) In the North Beach Neighborhood Commercial District, any use that exceeds
the use size provisions in the <u>North Beach Zoning Control Table of Section 121.2(a) or 121.2(b)</u>
may be changed to a new use only upon the approval of a new <u>eC</u>onditional <u>#U</u>se application.
The Commission's approval of such <u>eC</u>onditional <u>#U</u>se application shall explicitly address the
use size findings of Section 303(c). In the North Beach Neighborhood Commercial District, a

- 24
- _
- 25

nonconforming use cannot be changed to any use <u>that</u> <u>which</u> is not a permitted use under
Section 722 (North Beach Controls).

3 (5) In the Castro Street Neighborhood Commercial District, any use in this district
4 that exceeds the maximum use size limit of Section 121.2(b), may be not changed to a new
5 use. The only method for changing a nonconforming use identified in this Subsection is to
6 reduce the nonconforming use:

7

(A) to a conforming use size; or

8 (B) to a size specified in Subsection 121.2(a) pursuant to *e*<u>C</u>onditional
9 *#<u>U</u>se authorization.*

Notwithstanding the above, any use in this District that exceeds the maximum use size limit of Section 121.2(b) and is categorized in the Other Retail Sales and Services zoning classification, as defined in Section 790.102, may change to another use category enumerated in Section 790.102 as long as the use size is not increased and the Commission approves a eC onditional #U se application for such change. The Commission's approval of such eC onditional #U se application shall explicitly address the use size findings of Section 303(c).

17 ****

18 <u>186.3 NON-RESIDENTIAL USES IN LANDMARK BUILDINGS IN RH AND RM DISTRICTS.</u>

Any use listed as a principal or conditional use permitted on the ground floor in an NC-1
 District, when located in a structure on a landmark site designated pursuant to Article 10 of this Code,
 is permitted with Conditional Use authorization pursuant to Section 303 of this Code, provided that no

- 22 <u>conditional use shall be authorized under this provision unless (1) such authorization conforms to the</u>
- 23
- 24
- 25

1 applicable provisions of Section 303 of this Code, and (2) the specific use so authorized is essential to 2 the feasibility of retaining and preserving the landmark.

3 SEC. 187.1. SERVICE STATIONS AND GASOLINE STATIONS AS LEGAL NONCONFORMING USES. 4

5 (a) As used in this Section, "automotive service station" shall mean an establishment that sells 6 and dispenses gasoline and other motor fuels and lubricating fluids directly into motor vehicles and 7 which may, in addition, provide the types of services specified in Section 223(f) and 223(g) of this 8 Code.

9 (a)(b) Notwithstanding any other provision of this Code, an \underline{A} utomotive <u>s</u> ervice sStation or an Automotive Gas Station as defined in Section 102 of this Code, located in an a an 10 Residential district, and having legal nonconforming use status under the provisions of this 11 12 Code on January 1, 1980, shall be regarded as a legal nonconforming use so long as the 13 station continues to sell and dispense gasoline and other motor fuels and lubricating fluids 14 directly into motor vehicles.

15 (b)(c) An aAutomotive sService sStation regarded as a legal nonconforming use under Subsection (b) (a) of this Section may enlarge or intensify its current service station operations 16 17 provided the station receives conditional use approval for such enlargement or intensification 18 under Section 303 of this Code. Conditional #Use authorizations issued pursuant to this 19 Section shall not contain termination dates.

20

(c) Parking for car-share vehicles, as defined in Section 166, is permitted as an accessory use, 21 and the addition of car-share vehicle parking shall not constitute an enlargement or intensification of 22 the use, as defined in Subsection (b) above.

- 23
- 24
- 25

SEC. 187.2. MECHANICAL CAR WASH FACILITIES ON NINETEENTH AVENUE.

2	(a) As used in this Section, "automotive service station" and "gasoline station" shall mean an
3	establishment that sells and dispenses gasoline and other motor fuels and lubricating fluids directly
4	into motor vehicles and which may, in addition, provide the types of services specified in Section 223(f)
5	and 223(g) of this Code; provided that the limitation on automobile washing and polishing contained in
6	Section 223(f)(6) shall not be interpreted as a limitation on the addition of a mechanical car wash as
7	provided in this Section 187.2.
8	(b) As used in this Section, "mechanical car wash" shall mean an automotive wash facility,
9	including the use of any mechanical cleaning device, the use of any mechanical conveyor blower
10	device, or steam cleaning device, and may include washing and polishing performed by hand.
11	(a) (c) Notwithstanding any other provision of this Code, a_n mechanical <u>Automotive</u> car
12	wWash, as defined by Section 102 of this Code, is permitted as a conditional use on the same
13	premises as an a <u>A</u> utomotive <u>sS</u> ervice <u>sS</u> tation or <u>Automotive</u> <u>gG</u> asoline sStation, existing on the
14	effective date of this Section Ordinance, and located on Nineteenth Avenue, starting at Lincoln
15	Way and continuing south on Nineteenth Avenue to the southerly portion of Nineteenth
16	Avenue to the intersection with Junipero Serra Boulevard, and continuing south along
17	Junipero Serra Boulevard to the southern boundary of the City and County of San Francisco
18	provided:
19	(1) A vehicle storage and standing area is provided on the premises outside the
20	washing facilities of sufficient size to accommodate at least one-quarter of the hourly capacity
21	in vehicles of the facility;

- 22
- 23
- 24
- 25

1	(2) Noise from the facility complies with Article 29 of the San Francisco Police
2	Code and in no event shall noise from mechanical equipment exceed 65 dBA, as defined in
3	Article 29, from 7:00 a.m. to 10:00 p.m., or 60 dBA from 10:00 p.m. to 7:00 a.m., when
4	measured at any location on adjoining residential property;
5	(3) Automobile washing and drying occurs entirely within an enclosed building;
6	(4) Water use and reclamation meets criteria established by the Zoning
7	Administrator in consultation with staff from the San Francisco Public Utilities Commission;
8	(5) A traffic study demonstrates that the operation will not cause a new
9	significant impact on traffic on adjacent streets; and
10	(6) The facility is located on a lot equal to or greater than 12,000 square feet.
11	
12	
13	
14	
15	
16	
17	
18	
19	
20	
21	
22	
23	
24	
25	

1	Section 3. Article 2 of the Planning Code is hereby amended by adding Sections
2	202.1, 202.2, 202.3, 210.2, 210.3, 210.3A, revising Sections 201, 202, 204, 204.1, 204.2,
3	204.3, 205.2, 205.4, 206 through 206.5 (renumbered as 209 through 209.4), 207, 207.1,
4	207.2, 207.6, 208, 210.2, 210.3, 210.4, 210.5, 210.6, 210.7, 210.8, 210.9, 210.10, 210.11,
5	218.2, 219.1, 221.1, 228, 229, 230, 233, 234 through 234.2 (renumbered as 211 through
6	211.2), 237, 238, 239, 240.1, 241, 243, 247, 248, 249.1, 249.5, 249.13, 249.14, 249.18,
7	249.21, 249.25, 249.31, 249.32, 249.33, 249.34, 249.35, 249.35B, 249.41, 249.42, 249.46,
8	249.54, 249.61, 249.65, 249.67, 253, 260, and 263.28, and deleting Sections 209 through
9	209.10, 210.1, 210.4, 212, 213, 215, 216, 217, 218, 218.1, 219, 220, 221, 222, 223, 224, 225,
10	226, 226.1, 227, and 249.20, to read as follows:

- 11 SEC. 201. CLASSES OF USE DISTRICTS.
 - In order to carry out the purposes and provisions of this Code, the City is hereby
- 13 divided into the following classes of use districts:

14		Public Use Districts (P)		
15		(Defined in Sec. 234)		
16 17	Residenti	Residential Districts(Defined in Sec. 206)		
18 19	RH-1(D)	Residential, House Districts, One-Family (Detached Dwellings) (Defined in Sec. <u>209.1</u> 206.1)		
20	RH-1	Residential, House Districts, One-Family (Defined in Sec. 206.1)		
21 22 23	RH-1(S)	Residential, House Districts, One-Family with Minor Second Unit (Defined in Sec. 206.1)		

24

12

1	RH-2	Residential, House Districts, Two-Family (Defined in Sec. 206.1)
2	RH-3	Residential, House Districts, Three-Family (Defined in Sec. 206.1)
3 4	RM-1	Residential, Mixed Districts, Low Density (Defined in Sec. 206.2)
5	Residenti	al Districts (Defined in Sec. 209.1 206.1)
6 7 8	RH-1(D)	Residential, House Districts, One-Family (Detached Dwellings) (Defined in Sec. 209.1 206.1)
9	RH-1	Residential, House Districts, One-Family (Defined in Sec. 209.1 206.1)
0 1 2	RH-1(S)	Residential, House Districts, One-Family with Minor Second Unit (Defined in Sec. <u>209.1</u> 206.1)
3	RH-2	Residential, House Districts, Two-Family (Defined in Sec. 209.1 206.1)
4 5	RH-3	Residential, House Districts, Three-Family (Defined in Sec. 209.1 206.1)
6	RM-1	Residential, Mixed Districts, Low Density (Defined in Sec. 209.2 206.2)
7 3	RM-2	Residential, Mixed Districts, Moderate Density (Defined in Sec. 209.2 206.2)
9 0	RM-3	Residential, Mixed Districts, Medium Density (Defined in Sec. 209.2 206.2)
1	RM-4	Residential, Mixed Districts, High Density (Defined in Sec. 209.2 206.2)
2 3	RTO	Residential, Transit-Oriented Neighborhood Districts (Defined in Sec. 209.4
24		

	206.4)
RTO-M	Residential, Transit-Oriented – Mission Neighborhood Districts (Defined in Sec. <u>209.4</u> 206.5)
Residential-Commercial Districts (RC)	
(Defined in Sec. <u>209.3</u> 206.3)	
	Residential-Commercial Districts, Medium Density (Defined in Sec. 209.3
RC-3	$\frac{206.3}{206.3}$
	200.3)
RC-4	Residential-Commercial Districts, High Density (Defined in Sec. 209.3 206.
* * *	*
	Commercial Districts (C)
(Defined in Sec. 210)	
C-2	Community Business Districts (Defined in Sec. 210.12)
C-M	Heavy Commercial Districts (Defined in Sec. 210.4)
C-3-O	Downtown Office District (Defined in Sec. 210.23)
C-3-O(S	D) Downtown Office Special Development District (Defined in Sec. 210.3)
C-3-R	Downtown Retail District (Defined in Sec. 210.23)
001	Downtown General Commercial District (Defined in Sec. 210.23)
C-3-G	Downlown Ceneral Commercial District (Defined in Cec. 210.23)

- 2-
- 25

1 ****

2

SEC. 202. USES PERMITTED BY THIS CODE.

(a) The use limitations of this Code shall be set forth in Articles 2, 6, 7, 8, and 9 for the
use districts of the City, as established by Sections 201, 701, 801 and 902 of this Code and as
shown on the Zoning Map referred to in Section 105 of this Code, subject to the provisions of
Section 105. The uses permitted under this Code shall consist of the following:

7 (1) Principal uses, permitted as of right in each established district where listed
8 for that class of districts in Articles 2, 7, 8, and 9 as regulated herein and elsewhere in this
9 Code.

(2) Conditional uses, permitted in each established district when authorized by
 the *City* Planning Commission under Section 303 of this Code, where listed for that class of
 districts in Articles 2, 7, 8, and 9 and as regulated herein and elsewhere in this Code;

(3) Accessory uses for such permitted principal and conditional uses, as defined
and regulated in Sections 204 through 204.5, Section 703.2(b)(1)(C), Section 803.3(b)(1)(C),
Section 903(a)(3), and Section 986 of this Code. Any use not qualified under such sections as
an accessory use shall be classified as a principal or conditional use.

(b) Permitted uses shall include in each established district such uses not specifically
listed in Articles 2, 7, or 8 of this Code as are from time to time determined by the Zoning
Administrator to be permitted uses in accordance with Section 307(a) of this Code.

(c) No use shall be permitted in any R District, C District, PDR-1 Districts, or M-1
 District which by reason of its nature or manner of operation creates conditions that are
 22
 23

- 24
- 25

hazardous, noxious or offensive through emission of odor, fumes, smoke, cinders, dust, gas,
 vibration, glare, refuse, water-carried waste, or excessive noise.

3 (d) Except as specifically provided herein to the contrary, the provisions of Articles 2,
7, 8, and 9 of this Code shall apply to all uses, properties, and developments, both public and
5 private, including those of the City and County of San Francisco.

6 <u>202.1. ZONING CONTROL TABLES.</u>

- 7 (a) All Districts that are provided for in Section 201 of this Code have a corresponding Zoning
- 8 <u>Control Table that details basic development standards and use controls. Zoning Control Tables for R</u>,
- 9 <u>C, PDR, and M Districts are located in Article 2; Zoning Control tables for Neighborhood Commercial</u>
- 10 *Districts are located in Article 7; Zoning Control tables for Chinatown and Mixed Use Districts are*
- 11 *located in Article 8; and Zoning Control tables for Mission Bay Districts are located in Article 9.*
- 12 Zoning Control Tables are intended to be used in conjunction with other relevant sections of the Code.
- 13 *Descriptions for Zoning Control Tables in Articles 7, 8, and 9 are located in the corresponding Article.*
- 14 <u>Each of the Zoning Control Tables contains a brief summary of, and reference guide to, the specific</u>
- 15 *rules that appear elsewhere in this Planning Code. To the extent of any inconsistency between a Table*
- 16 *and the relevant governing sections, the latter shall control.*
- 17 (b) Zoning Control Tables in Article 2 are organized as follows:
- 18 (1) Building Standards: This section lists basic Code requirements that are specific to
- 19 *that particular Zoning District and apply to all buildings in that District regardless of the proposed*
- 20 <u>use.</u>
- 21 (2) Residential Standards and Uses: This section lists basic Code requirements for
- 22 <u>Residential uses, permitted residential uses, and permitted densities for the subject District.</u>
- 23
- 2
- 24
- 25

1	(3) Non-Residential Standards and Uses: This section lists basic Code requirements for
2	Non-Residential Uses and Non-residential use controls.
3	(c) The columns in the Zoning Control Tables in Article 2 are organized as follows:
4	(1) The first column in the Zoning Control Table, titled "Zoning Category," provides
5	either the title of the listed requirement or the Use.
6	(2) The second column, titled "§ References," contains numbers of other sections in the
7	Planning Code, and other City Codes, in which additional control provisions, including exceptions and
8	definitions where pertinent, are contained. Any requirements in these sections pertinent to the zoning
9	district shall be followed.
10	(3) In the third and subsequent columns, the controls applicable to the various Districts
11	are indicated either directly, by reference to other Code Sections that contain the controls, or by
12	indicating when a specific requirement is required.
13	(d) The uses and features listed in the Zoning Control Tables in Articles 2, 7, 8, and 9 are
14	permitted in the Districts as indicated by the following symbols in the respective columns for each
15	<u>district:</u>
16	<u><i>P: The use or project is permitted as a principal use in this district.</i></u>
17	<u>C: The use or project is subject to approval by the Planning Commission as a conditional use in</u>
18	this district as provided in Section 303 of this Code.
19	DR. A Mandatory Discretionary Review hearing before the Planning Commission is required
20	before the Planning Department can approve the proposed use or project. Uses or projects subject to
21	Mandatory Discretionary Review may be disapproved or modified by the Planning Commission.
22	NA: This listing not applicable to this district.
23	
24	
25	

1	NP or Blank Space: The use or project is not permitted in this district.
2	<u>R: Required.</u>
3	(1) Determinations as to the classification of uses not specifically listed shall be made in
4	the manner indicated in Sections 202 and 307(a) of this Code.
5	(2) References shall be made to Sections 204 through 204.5 for regulations pertaining to
6	accessory uses permitted for principal and conditional uses listed in Sections 206.1 through 206.4.
7	(3) Reference shall also be made to the other Articles of this Code containing provisions
8	relating to definitions, off-street parking and loading dimensions, areas and open spaces,
9	nonconforming uses, height and bulk districts, signs, historic preservation, and other factors affecting
10	the development and alteration of properties in these use Districts.
11	(4) Reference shall be made to Section 249.1 for provisions pertaining to uses in the
12	Folsom and Main Residential/Commercial Special Use District.
13	SEC 202.2. LOCATION AND OPERATING CONDITIONS.
14	(a) Retail Sales and Service Uses. The Retail Sales and Service Uses listed below shall be
15	subject to the corresponding conditions:
16	(1) Eating and Drinking Uses. Eating and Drinking Uses, as defined in Section 102,
17	shall be subject to the following conditions:
18	(A) The business operator shall maintain the main entrance to the building and
19	all sidewalks abutting the subject property in a clean and sanitary condition in compliance with the
20	Department of Public Works Street and Sidewalk Maintenance Standards. In addition, the operator
21	shall be responsible for daily monitoring of the sidewalk within a one-block radius of the subject
22	
23	
24	
25	

1	business to maintain the sidewalk free of paper or other litter associated with the business during
2	business hours, in accordance with Article 1, Section 34 of the San Francisco Police Code.
3	For information about compliance, contact the Bureau of Street Use and Mapping, Department
4	of Public Works.
5	(B) When located within an enclosed space, the premises shall be adequately
6	soundproofed or insulated for noise and operated so that incidental noise shall not be audible beyond
7	the premises or in other sections of the building, and fixed-source equipment noise shall not exceed the
8	decibel levels specified in the San Francisco Noise Control Ordinance.
9	For information about compliance of fixed mechanical objects such as rooftop air conditioning,
10	restaurant ventilation systems, and motors and compressors with acceptable noise levels, contact the
11	Environmental Health Section, Department of Public Health.
12	For information about compliance with construction noise requirements, contact the
13	Department of Building Inspection.
14	For information about compliance with the requirements for amplified sound, including music
15	and television, contact the Police Department.
16	(C) While it is inevitable that some low level of odor may be detectable to nearby
17	residents and passersby, appropriate odor control equipment shall be installed in conformance with the
18	approved plans and maintained to prevent any significant noxious or offensive odors from escaping the
19	premises.
20	For information about compliance with odor or other chemical air pollutant standards, contact
21	the Bay Area Air Quality Management District (BAAQMD) and Code Enforcement, Planning
22	Department.
23	
24	
25	

1	(D) Garbage, recycling, and compost containers shall be kept within the
2	premises and hidden from public view, and placed outside only when being serviced by the disposal
3	company. Trash shall be contained and disposed of pursuant to garbage and recycling receptacles
4	guidelines set forth by the Department of Public Works.
5	For information about compliance, contact the Bureau of Street Use and Mapping, Department
6	<u>of Public Works.</u>
7	(2) Pharmacy. Notwithstanding anything to the contrary in this Code, a pharmacy may
8	operate on a 24-hour basis as a permitted use provided that the following conditions are met during
9	any period between 11:00 p.m. and 6:00 a.m. in which the pharmacy is open for business:
10	(A) A pharmacist licensed by the State of California in accordance with the
11	California Business and Professions Code is on duty on the premises;
12	(B) The pharmacy provides prescription drugs for retail sale; and
13	(C) The pharmacy provides adequate lighting and security for the safety of
14	customers, residents, and the adjoining property, including adequate lighting and security for any
15	parking facilities provided. Such lighting and security may not negatively impact neighborhood
16	<u>character.</u>
17	(3) Motel. The entrance to a motel must be within 200 feet of and immediately accessible
18	from a major thoroughfare as designated in the General Plan.
19	SEC. 229. ESTABLISHMENTS THAT SELL ALCOHOLIC BEVERAGES CONCURRENT WITH
20	MOTOR VEHICLE FUEL.
21	(b) Automotive Uses. The Automotive Uses listed below shall be subject to the
22	corresponding conditions:
23	
24	
25	

1 (a) (1) Prohibition on Sales of Distilled Liquor with Motor Vehicle Fuel. Any 2 establishment that retails motor vehicle fuel and provides retail sale of alcoholic beverages, 3 other than beer and wine, is prohibited. (b) (2) Conditional Use Authorization Required for Establishments that Sell 4 5 Beer or Wine with Motor Vehicle Fuel. Any establishment that proposes to retail motor 6 vehicle fuel and provide retail sale of beer or wine shall require eConditional #Use 7 authorization.(1) The Planning Commission may deny authorization or grant eConditional Use 8 authorization to an applicant based upon the criteria set forth in Section 303(c) of this Code. 9 (2) (A) The Planning Commission shall include each of the following as conditions applicable to establishments at which the concurrent sale of motor vehicle fuel and 10 beer or wine occurs: 11 12 (A) (i) No beer or wine shall be displayed within five feet of the 13 cash register or the front door unless it is in a permanently affixed cooler; 14 (B) (ii) No advertisement of alcoholic beverages, including beer 15 and wine, shall be displayed at motor fuel islands; (C) (iii) No sale of beer or wine shall be made from a drive-in 16 17 window; 18 (D) (iv) No display or sale of beer or wine shall be made from an 19 ice tub; 20 (E) (v) No self-illuminated advertising for beer or wine shall be 21 located on buildings or windows; 22 23 24 25

1 (F) (vi) Employees on duty between the hours of 10:00 p.m. and 2 2:00 a.m. who sell beer or wine shall be at least 21 years of age; 3 (G) (vii) No alcoholic beverages, other than beer and wine, shall be 4 sold at any time; (H) (viii) No beer or wine shall be sold for consumption on the 5 6 premises; 7 (H) (ix) The permittee shall comply with all State statutes, rules, and 8 regulations relating to the sale, purchase, display, possession, and consumption of alcoholic 9 beverages; (J) (x) The permittee shall comply with all local statutes, rules, and 10 regulations; 11 12 (K) (xi) The permittee shall not operate the establishment in a 13 manner that presents a nuisance, as defined in California Civil Code Sections 3479 and 3480; 14 and 15 (L) (xii) The City may impose sanctions, including suspension or 16 revocation of the eConditional #Use permit authorization, for violation of any of the terms or 17 conditions of the *e*Conditional *u*Use *permit* authorization. 18 (B) In acting on any application for eC onditional μU se authorization, the 19 Commission shall make written findings and such findings shall be based on substantial 20 evidence in view of the whole record to justify the ultimate decision. 21 (D) (C) Where the sale of beer, wine, or motor vehicle fuel are not permitted or conditionally authorized uses, this Subsection shall not be construed to permit or 22 23 24 25

1 conditionally authorize such sales to be conducted concurrently. Where the sale of beer and 2 wine and motor vehicle fuel are permitted or conditionally authorized uses, this <u>s</u>_ubsection 3 shall be construed to require <u>e</u>Conditional <u>#U</u>se authorization to conduct such sales 4 concurrently.

- 5 (c) (D) Definitions. For purposes of *this Subsection 202.2(b)(1) and (2) Section*,
 6 the following definitions shall apply:
- 7 (1) (i) "Alcoholic beverages" shall be as defined in California
 8 Business and Professions Code Section 23004;
- 9 (2) (ii) "Beer" and "wine" shall be as defined in California Business
 10 and Professions Code Section 23006 and Section 23007, respectively;
- 11 (3) (iii) "Motor vehicle fuel" shall mean gasoline, other motor fuels,
- 12 and lubricating oil dispensed directly into motor vehicles; and
- (4) (iv) "Establishment" shall include an arrangement where a lot
 containing a business selling motor vehicle fuel provides direct access to another business
 selling alcoholic beverages on the same or adjacent lot.
- (d) (E) Application to Existing Uses. Any use lawfully selling motor
 vehicle fuel and alcoholic beverages (as licensed by the State of California) and existing prior
 to the effective date of this Section shall be subject to this <u>Subsection 202.2(b)</u> <u>Section</u> to the
 extent allowable by Business and Professions Code Section 23790.
- 20 (3) Automotive Wash. Cleaning and polishing are required to be conducted within an
 21 enclosed building having no openings, other than fixed windows or exits required by law located within
 22 50 feet of any R District, and that has an off-street waiting and storage area outside the building which
 22
- 23
- 24
- 25

1	accommodates at least one-quarter the hourly capacity in vehicles of the enclosed operations,
2	provided: (1) that incidental noise is reasonably confined to the premises by adequate soundproofing
3	or other device; and (2) that complete enclosure within a building may be required as a condition of
4	approval, notwithstanding any other provision of this Code; but the foregoing provisions shall not
5	preclude the imposition of any additional conditions pursuant to Section 303 of this Code.
6	(c) Agriculture Use. The Agricultural Uses listed below shall be subject to the corresponding
7	conditions:
8	SEC. 102.35 (c) Water Conservation.
9	(1) Agricultural Uses. Any plot of land that exceeds 1,000 square feet and is
10	newly established for Neighborhood Agriculture or Large-Scale Urban Agriculture shall comply
11	with the applicable water use requirements of Administrative Code Chapter 63. (2) Pursuant to
12	Section 63.6.2(b) of the Administrative Code, no permit for any site where the modified land
13	area exceeds 1,000 square feet shall be issued until the General Manager of the Public
14	Utilities Commission has approved the applicable landscape project documentation.
15	(2) Neighborhood Agriculture. Limited sales and donation of fresh food and/or
16	horticultural products grown on site may occur on otherwise vacant property, but such sales may not
17	occur within a Dwelling Unit. Food and/or horticultural products grown that are used for personal
18	consumption are not regulated. The following physical and operational standards shall apply to
19	<u>Neighborhood Agriculture:</u>
20	SEC. 102.35. (a) Neighborhood Agriculture.
21	* * * *
22	
23	
24	
25	

(1) (A) Compost areas must be setback at least 3 three feet from <u>dD</u>welling
 <u>#U</u>nits and decks;

- 3 (2) (B) If the farmed area is enclosed by fencing, the fencing must be (A) (i)
 wood fencing, (B) (ii) @Ornamental fFencing as defined by Planning Code Section 102.32, or
 (C) (ii) chain-link or woven wire fencing if over half of the fence area that borders a public
 right-of-way will be covered by plant material or other vegetative screening within three years
 of the fence installation;
- 8 (3) (C) Use of mechanized farm equipment is generally prohibited in <u>#R</u>esidential
 9 <u>dD</u>istricts; provided, however, that during the initial preparation of the land, heavy equipment
 10 may be used to prepare the land for <u>aAgriculture use</u>. Landscaping equipment designed for
 11 household use shall be permitted;
- 12 (4) (D) Farm equipment shall be enclosed or otherwise screened from sight;
- 13 (5) (E) Sale of food and/or horticultural products from the use may occur
 between the hours of 6:00 a.m. and 8:00 p.m.;
- 15 (6) (F) In all districts, sales, pick-ups, and donations of fresh food and 16 horticultural produces grown on site are permitted. In every district except "Residential 17 Districts," value-added products, where the primary ingredients are grown and produced on 18 site, are permitted.
- 19 (*d*) Industrial Uses. The Industrial and PDR uses listed below shall be subject the 20 corresponding conditions:
- (1) Heavy Manufacturing 1, Metal Working and Food, Fiber, and Beverage
 Processing 1 and 2. These uses are required to operate within a completely enclosed building, with no
 23
 24
- 25

1	opening, other than	fixed windows or ex	xits required by law,	within 50 feet of a	any R District; No noise,
		,	· · · · ·	• •	•

- 2 vibration, or unhealthful emissions shall extend beyond the premises of the use.
- 3 (2) Heavy Manufacturing 2, Junk Yard, Power Plant and Hazardous Waste Facilities.
- 4 These uses are required to operate within a completely enclosed building, with no opening, other than
- 5 fixed windows or exits required by law, within 200 feet of any R or NC District; No noise, vibration, or
- 6 unhealthful emissions shall extend beyond the premises of the use.
- 7 (3) Heavy Manufacturing 3, Livestock Processing 1 & 2, and Volatile Materials 8 **Storage.** These uses are required to operate within a completely enclosed building, with no opening, 9 other than fixed windows or exits required by law, within 500 feet of any R District or NC District; No noise, vibration, or unhealthful emissions shall extend beyond the premises of the use. 10 11 (4) Automobile Wrecking. Automobile Wrecking operations are subject to the following 12 operating conditions: 13 (A) There shall be sufficient working space on the property to permit proper functioning of the operation without use of any public right-of-way for storage of inoperable vehicles or 14 15 parts; 16 (B) The operation shall be clearly separated from adjacent properties and public 17 rights-of-way; and 18 (C) the operation be conducted not less than 500 feet from any R or NC District. 19 No automobile wrecking operation lawfully existing at the effective date hereof shall be continued more 20 than three years from said date unless a conditional use authorization for such operation has been granted pursuant to this Code, provided, however, that no such automobile wrecking operation eligible 21 22 for governmental payments to assist relocation shall be continued more than one and one-half years 23 24
- 25

1	from said effective date unless a conditional use authorization for such operation has been granted
2	pursuant to this Code.
3	(5) Truck Terminal. A Truck Terminal Facility must be located not less than 200 feet
4	from any R District.
5	(e) Institutional Uses. The Institutional Uses listed below shall be subject to the corresponding
6	conditions:
7	(1) Medical Cannabis Dispensaries. Medical Cannabis Dispensaries are required to
8	meet all of the following conditions:
9	(A) Medical Cannabis Dispensary shall apply for a permit from the Department
10	of Public Health pursuant to Section 3304 of the San Francisco Health Code prior to submitting an
11	application to the Planning Department;
12	(B) If medical cannabis is smoked on the premises, the parcel containing the
13	medical cannabis dispensary shall not be located less than 1,000 feet from the parcel containing the
14	grounds of an elementary or secondary School, public or private, or a Public Facility, Community
15	Facility, or Private Community Facility that primarily serves persons under 18 years of age, unless not
16	required by State law and, regardless of whether medical cannabis is smoked on the premises, if the
17	dispensary was not in operation as of April 1, 2005, as defined in Subsection (i), it is located not less
18	than 1,000 feet from the parcel containing the grounds of an elementary or secondary school, public or
19	private, if the dispensary was not in operation as of April 1, 2005, as defined in Subsection (i), it is
20	located not less than 1,000 feet from the parcel containing the grounds of an elementary or secondary
21	school, public or private, or a community clubhouse that primarily serves persons under 18 years of
22	age, or a Public Facility or Community Facility that primarily serves persons under 18 years of age;
23	
24	
25	

1	(C) If medical cannabis is smoked on the premises, the dispensary shall provide
2	adequate ventilation within the structure such that doors and/or windows are not left open for such
3	purposes resulting in odor emission from the premises;
4	(D) Regardless of whether medical cannabis is smoked on the premises, the
5	parcel containing the medical cannabis dispensary shall not be located on the same parcel as a facility
6	providing substance abuse services that is licensed or certified by the State of California or funded by
7	the Department of Public Health;
8	(E) Alcohol shall not be sold or distributed on the premises for on- or off-site
9	<u>consumption;</u>
10	(F) Upon acceptance of a complete application for a building permit for a
11	medical cannabis dispensary, the Planning Department shall cause a notice to be posted on the
12	proposed site and shall cause written notice to be sent via U.S. Mail to all owners and occupants of
13	properties within 300 feet of the subject lot in the same Assessor's Block and on the block face across
14	from the subject lot as well as to all individuals or groups that have made a written request for
15	notification regarding specific medical cannabis dispensaries;
16	(G) All building permit applications shall be held for a period of 30 calendar
17	days from the date of the mailed notice to allow review by residents, occupants, owners of
18	neighborhood properties, and neighborhood groups;
19	(H) After this 30-day period, the Planning Commission shall schedule a hearing
20	to consider whether to exercise its discretionary review powers over the building permit application for
21	a medical cannabis dispensary. The scheduling and the mailed notice for this hearing shall be
22	processed in accordance with Section 312(e) of this Code; and
23	
24	
25	

1

(I) Any permit issued for a medical cannabis dispensary shall contain the

- 2 following statement in boldface type: "Issuance of this permit by the City and County of San Francisco 3
- is not intended to and does not authorize the violation of State or Federal law."
- (f) **Residential Uses.** The Residential uses listed below shall be subject to the corresponding 4 5 conditions:
- 6

7

(1) SEC. 102.6.1. Dwelling Specifically Designed for and Occupied by Senior Citizens. Senior Housing.

8 (a) Definitions. In order to qualify as a "dwelling specifically designed for and occupied 9 by senior citizens," the following definitions shall apply and shall have the same meaning as 10 the definitions in California Civil Code Sections 51.2, 51.3, and 51.4, as amended from time to time. These definitions shall apply as shall all of the other provisions of Civil Code Sections 11 12 51.2, 51.3, and 51.4. Any development specifically designed for and occupied by senior 13 citizens must also be consistent with the Fair Housing Act, 42 U.S.C. §§ 3601-3631 and the Fair Employment and Housing Act, California Government Code Sections 12900-12996. 14

15 (A) "Designed to meet the physical and social needs of senior citizens" shall mean a development that meets the requirements of Civil Code Section 51.2(d), is 16 17 constructed on or after January 1, 2001, and includes all of the following elements:

18 (1) (i) Entryways, walkways, and hallways in the common areas of the development, and doorways and paths of access to and within the housing units, shall be 19 20 as wide as required by current laws applicable to new multifamily housing construction for 21 provision of access to persons using a standard-width wheelchair.

- 22
- 23
- 24
- 25

2 3

1

(2) (ii) Walkways and hallways in the common areas of the development shall be equipped with standard height railings or grab bars to assist persons who have difficulty with walking.

4 (3) (iii) Walkways and hallways in the common areas shall have
5 lighting conditions that are of sufficient brightness to assist persons who have difficulty seeing.
6 (4) (iv) Access to all common areas and housing units within the
7 development shall be provided without use of stairs, either by means of an elevator or sloped
8 walking ramps.

9 (5) (v) The development shall be designed to encourage social
 10 contact by providing at least one common room and at least some common open space.

11 (6) (vi) Refuse collection shall be provided in a manner that
 12 requires a minimum of physical exertion by residents.

13 (7) (vii) The development shall comply with all other applicable 14 requirements for access and design imposed by law including, but not limited to, the Fair 15 Housing Act (42 U.S.C. Sec. 3601, et seq.), the Americans with Disabilities Act (42 U.S.C. 16 Sec. 12101, et seq.), and the regulations promulgated at Title 24 of the California Code of 17 Regulations that relate to access for persons with disabilities or handicaps. Nothing in this 18 section shall be construed to limit or reduce any right or obligation applicable under those 19 laws.

20 <u>(B)</u> "Qualifying Resident" or "Senior Citizen" means a person 62 years of 21 age or older, or 55 years of age or older in a senior citizen housing development.

22

23

24

25

1 "Senior Citizen Housing Development" means a residential (C)2 development developed, substantially rehabilitated, or substantially renovated for senior 3 citizens that has at least 35 dwelling units. Any senior citizen housing development that is 4 required to obtain a public report under Section 11010 of the Business and Professions Code 5 and that submits its application for a public report after July 1, 2001, shall be required to have 6 been issued a public report as a senior citizen housing development under Section 11010.05 7 of the Business and Professions Code. No housing development constructed prior to January 8 1, 1985, shall fail to qualify as a senior citizen housing development because it was not 9 originally developed or put to use or occupancy by senior citizens.

(b) (D) Requirements: In order to qualify as a dwelling specifically
 designed for and occupied by senior citizens for purposes of Section 209.1, the proposed
 project must meet all of the following conditions:

13 (1) (i) Design and construction: The project must be designed to
 14 meet the physical and social needs of senior citizens as defined herein.

15 (2) (ii) Occupancy: Each proposed dwelling unit must be initially put to use by senior citizens and shall be limited to the occupancy of senior citizens or other 16 17 qualifying residents under Civil Code Section 51.3 for the actual lifetime of the building, 18 regardless of whether the units will be owner-occupied or renter-occupied. The project must meet all of the requirements of Civil Code Section 51.3 including, but not limited to, the 19 20 requirement that the covenants, conditions, and restrictions shall set forth limitations on 21 occupancy, residency, and use based on age. Any such limitation shall not be more exclusive 22 than to require that one person in residence in each dwelling unit may be required to be a 23

- 20
- 24
- 25

1 senior citizen and that each other resident in the same dwelling unit may be required to be a 2 qualified permanent resident as defined in Civil Code Section 51.3(b), a permitted health care 3 resident as defined in Civil Code Section 51.3(b), or a person under 55 years of age whose 4 occupancy is permitted under Civil Code Section 51.3 or Section 51.4(b). That limitation may 5 be less exclusive but shall at least require that the persons commencing any occupancy of a 6 dwelling unit include a senior citizen who intends to reside in the unit as his or her primary 7 residence on a permanent basis. The application of the rules set forth in this Section and in 8 State law may result over time in less than all of the dwellings being actually occupied by a senior citizen. 9

10 (3) (iii) Inclusionary Housing Requirements: If the project must
 11 meet the requirements of the Residential Inclusionary Affordable Housing Program, Planning
 12 Code Sections 415 et seq., the inclusionary units must be constructed on site and, like the
 13 other units in the project, will be limited to occupancy as stated above.

14 (4) (iv) Location: The proposed project must be within a ¼ of a
15 mile from a NCD-2 (Small-Scale Neighborhood Commercial District) zoned area or higher,
16 including named neighborhood commercial districts, and must be located in an area with
17 adequate access to services, including but not limited to transit, shopping, and medical
18 facilities;

19 (5) (v) **Recording:** The project sponsor must record a Notice of 20 Special Restriction with the Assessor-Recorder that states all of the above restrictions and 21 any other conditions that the Planning Commission or Department places on the property; and 22

- 23
- 24
- 25

(6) (vi) Covenants, Conditions, and Restrictions: If the property
 will be condominiumized, the project sponsor must provide the Planning Department with a
 copy of the Covenants, Conditions, and Restrictions ("CC&R") that will be filed with the State.
 (7) As provided for in Section 209.1(m), a proposed project that meets all
 of the requirements under this Section may be principally permitted. As provided for in Section

6 209.1(o), for a proposed project that meets all of the requirements under this section, except for
 7 subsection (4), a Conditional Use Authorization is required.

8 (8) (E) Density: For the purpose of qualifying for and receiving additional density 9 at a density ratio or number of dwelling units not exceeding twice the number of dwelling units 10 otherwise permitted, the project sponsor shall enter into a contract with the City acknowledging that the additional density received under Section 209.1(m) or (o) is a form of 11 12 assistance specified in California Government Code Sections 65915 et seq. for purposes of 13 Civil Code Section 1954.52(b) of the Costa-Hawkins Rental Housing Act. All such contracts must be reviewed and approved by the Mayor's Office of Housing and approved as to form by 14 15 the City Attorney. All contracts that involve 100 percent % affordable housing projects in the 16 residential portion shall be executed by the Director of the Mayor's Office of Housing. Any contract that involves less than 100 percent % affordable housing in the residential portion, 17 18 may be executed by either the Director of the Mayor's Office of Housing or, after review and comment by the Mayor's Office of Housing, the Planning Director. 19

20

(g) Other Uses. The uses listed below are subject to the corresponding controls:

- 21 (1) Small Enterprise Workspace (S.E.W). S.E.W.'s are subject to the following
 22 conditions:
 23
 24
- 25

1	(A) A S.E.W. building must meet the following requirements:
2	(i) Each unit may contain only uses principally or conditionally permitted
3	in the subject zoning district, or office uses (as defined in Section 890.70);
4	(ii) Any non-accessory retail uses are subject to any per parcel size
5	controls of the subject zoning district;
6	(iii) No residential uses shall be permitted;
7	(iv) Each of the units in the building must contain no more than 1,500
8	gross square feet each; an exception to this rule applies for larger PDR spaces on the ground floor, as
9	described in subsection (E) below
10	(v) An S.E.W. building may contain units larger than 1,500 square feet on
11	the ground floor as long as each such unit contains a principal PDR use. For the purposes of this
12	Section, a PDR use is defined in Section 102 of this Code. Such PDR units may be independently
13	accessible from the street.
14	(vi) After the issuance of any certificate of occupancy or completion for
15	the building, any merger, subdivision, expansion, or other change in gross floor area of any unit shall
16	be permitted only as long as the provisions of this subsection (D) and (E) are met.
17	(B) S.E.W. units may be established only in new buildings or in buildings for
18	which a first certificate of occupancy or completion was issued after January 19, 2009.
19	(C) Where permitted, S.E.W. Buildings are exempt from the controls in Sec. 230
20	limiting demolition of industrial buildings.
21	(D) S.E.W. projects shall provide a PDR Business Plan in accordance with the
22	requirements of Section 219.1(c)(9).
23	
24	
25	

(E) In considering the approval of a S.E.W. project, the Planning Commission

- 2 should consider the likely viability of the new PDR space that the development creates, as influenced by
- 3 <u>such facts as the content of the project sponsor's PDR Business Plan and whether the project sponsor</u>
- 4 <u>has the commitments of established PDR tenants and/or a demonstrated relationship with</u>

5 organizations established in the PDR community.

6 <u>SEC. 218.2</u> 202.3. LIMITATION ON CHANGE IN USE OR DEMOLITION OF GENERAL 7 GROCERY STORE USE.

8 Notwithstanding any other provision of this Article, a change in use or demolition of a 9 gG eneral gG rocery sS tore use, *a retail sales use* as set forth in Section 218(a) 102 and as further 10 defined in Section 790.102, which use exceeds 5,000 gross square feet shall require 11 eC onditional #Use authorization pursuant to Section 303 <u>of this Code</u>. This Section shall not 12 authorize a change in use if the new use or uses are otherwise prohibited.

13 SEC. <u>202.4.</u> <u>221.1</u> LIMITATION ON CHANGE IN USE OR DEMOLITION OF MOVIE 14 THEATER USE.

Notwithstanding any other provision of this Article, a change in use or demolition of a Movie Theater use, as *set forth defined* in Section 221(d) 102 shall require Conditional Use authorization pursuant to Section 303, including the specific conditions in that Section for conversion of such a use. This Section shall not authorize a change in use if the new use or uses are otherwise prohibited.

20 SEC. <u>202.5</u> <u>228</u> CONVERSION OF AUTOMOTIVE SERVICE STATIONS.

21 ****

22

1

- 23
- 24
- 24
- 25

1 (b) **Definitions.** Whenever used in this Section, unless a different meaning clearly 2 appears from the context:

3 (1) "Automotive Service Station" or "service station" shall mean a retail
4 automotive service use *which provides motor fuels and lubricating fluids directly into motor vehicles*5 *and performs minor auto repairs and services which remain incidental to the principal sale of motor*6 *fuel,* as defined in Sections <u>102</u> 790.17 and 890.18 of this Code.

7 ****

8

(c) Limitation on Conversions.

9 (1) No owner of a property used as an Automotive Service Station shall change the use of the property to a different type of use without first applying for and receiving either a 10 *e*Conditional *#Use* authorization from the Planning Commission or a conversion determination 11 12 from the Zoning Administrator. Such authorizations shall be in addition to any other permit or 13 authorization required for a proposed service station conversion under any applicable City, 14 State, or Federal law or regulation. Automotive Service Stations that front on Primary Transit 15 Streets or Citywide Pedestrian Network Streets, as designated in the General Plan, shall be exempt from the conversion limitations of this Section. The procedures for service station 16 conversion applications shall be as described in Sections 306 and 306.1 of this Code for 17 18 conditional use and variance actions.

(2) Either the Planning Commission or the Zoning Administrator shall determine
 at a public hearing whether an applicant is entitled to convert the service station, depending
 on the grounds on which the permit is sought. The Planning Commission shall make
 e<u>C</u>onditional *#<u>U</u>se authorization determinations based on the criteria set forth in Subsection*

- 20
- 24
- 25

1 (d). The Zoning Administrator shall make service station conversion determinations under the 2 grounds set forth in Subsection (e). An applicant may, but need not, apply to the Planning 3 Commission for a eConditional #Use authorization pursuant to Subsection (d) and apply to the 4 Zoning Administrator for a conversion authorization pursuant to Subsection (e), provided that 5 if either one approves the application at the first hearing held on it, no hearing shall be 6 necessary before the other. The procedures for service station conversion hearings shall be 7 as described in Sections 306 through 306.5 and 306.8 of this Code for conditional use action 8 (Planning Commission hearings) and variance action.

9 (d) Criteria for Planning Commission Conditional Use Authorization. In acting on
 10 any application for *e*<u>C</u>onditional *#<u>U</u>se authorization for conversion, the Commission shall
 11 consider the following criteria in lieu of the criteria set forth in Section 303(c) of this Code.
 12 *****

- (3) In making determinations under Subsection (1)(B), the Planning Commission
 shall consider the following factors:
- (A) If the proposed use is a *r<u>R</u>esidential use, the total number of units to
 be provided and the number of those units that are affordable units;*

(B) If the proposed new use is a <u>eC</u>ommercial use, the types of goods
and services to be offered and the availability of comparable products and services in the
vicinity;

(C) The importance of the street on which the service station fronts to
walking, cycling, and public transit, and the impact of automobile access and egress to the

1 service station and of the proposed new uses and structures on the safety and comfort of 2 pedestrians, cyclists, and transit riders;

3 (D) The relative environmental dangers posed by the current and proposed uses including, but not limited to, the quality and character of waste generated, 4 5 noxious or offensive emissions, fire and explosion hazards and noise, and whether the service 6 station conversion would facilitate the cleanup of existing contamination at the property;

7 (E) The relative employment opportunities offered by the service station 8 and the proposed new use;

9 (F) The relative amount of taxes or other revenues to be received by the City or other governmental bodies from service station use and the proposed new use; 10

(G) The compatibility of the existing service station and of the proposed 11 12 new use or structure with the General Plan and area plan urban design policies and the street 13 frontage standards of this Code; and

14 (H) Whether the service station use and the proposed use are permitted principal uses, conditional uses, or nonconforming uses. 15

(e) Criteria for Zoning Administrator Conversion Determination. The Zoning 16 17 Administrator shall approve the application and authorize the service station conversion if the 18 Zoning Administrator determines from the facts presented that the owner of the subject 19 property is not earning a #Fair #Return on #Investment, as defined in Section 102. The owner 20 shall bear the burden of proving that the owner is not earning a <u>*fF*</u>air <u>*r*</u><u>R</u>eturn on <u>*i*</u><u>I</u>nvestment</u>.

21 (1) Application. A property owner's application under this Section shall be 22 signed by the owner or an authorized representative of the owner and, under penalty of 23

- 24
- 25

perjury, declared to contain true and correct information. The application shall be
 accompanied by:

- (A) An independent appraisal of the property stating its value;
- (B) A written statement from an independent Certified Public Accountant
 summarizing the applicant's financial records, including the property appraisal and stating the
 return on investment calculated pursuant to *this* Section <u>102;</u>
- 7 (C) A certified statement from the Certified Public Accountant identifying
 8 the owner of the property and the owner of the service station business; and
- 9 (D) Such other financial information as the Zoning Administrator may
 10 reasonably determine is necessary to make the determination provided for in this Section.
- (2) **Rebuttable Presumption.** There shall be a rebuttable presumption that the 11 12 property owner is earning a <u>fFair</u> <u>r</u>eturn on <u>iInvestment</u> if the property owner has earned at 13 least a 9 nine percent return on the property owner's total investment in the property for the 14 24-month period immediately preceding the filing of the application, or in the case of a service 15 station business that ceased operations after October 12, 1989, for the 24-month period 16 immediately preceding the date the service station ceased operations. The property owner 17 may rebut this presumption by offering evidence demonstrating that because of special facts 18 regarding his or her property the property owner is not earning a *fFair r*Return on *iI*nvestment 19 or that because of special demonstrated circumstances the applicant would not earn a fair 20 return on investment from service station use during that 12-month period after the filing of the 21 service station conversion application.
- 22 ****
- 23

3

- 24
- _
- 25

1 SEC. <u>202.6</u> 233 LIVE/WORK UNITS.

No City official, department, board or commission shall issue or approve a building permit or other land use entitlement authorizing a new Live/Work Unit, as defined in Section 102.13 of this Code, except as authorized as an accessory use under Section 204.4. Lawfully approved Live/Work Units are subject to the nonconforming use provisions of Section 181 of this Code.

7 SEC. <u>202.7.</u> 230 DEMOLITION OF INDUSTRIAL BUILDINGS IN PDR DISTRICTS,
 8 REPLACEMENT REQUIREMENTS.

9 (a) In order to preserve the existing stock of buildings suitable for industrial activities
10 and to create new viable space for *i*<u>I</u>ndustrial <u>Uses</u> operations, as defined in Section 102, in PDR
11 Districts, an industrial building that is not unsound and is proposed for demolition must be
12 replaced by a new building that complies with the criteria set forth below:

(1) If the building proposed for demolition represents greater than 0.4 FAR, then
the replacement building shall include at least one square foot of *iI*ndustrial *#U*se for each
square foot of *iI*ndustrial *#U*se in the building proposed for demolition.

(2) If the building proposed for demolition represents 0.4 FAR or less, then the
replacement building shall include at least two square feet of *i*<u>I</u>ndustrial *#<u>U</u>se for each square
foot of <i>i*<u>I</u>ndustrial *#<u>U</u>se in the building proposed for demolition.*

(b) **Definitions.** For the purpose of this <u>s</u><u>S</u>ubsection, the following definitions shall
apply:

(1) Unsound shall refer to buildings in which rehabilitation would cost *fifty <u>50</u>* percent (50%) or more to construct a comparable building.

- 23
- 24
- 25

1

(2) For purposes of this section, industrial use shall refer to any legally authorized use

2 of a building or portion of a building that is included in Planning Code Sections 220, 222, 223, 224,

3 225, 226, 227(a), 227(b), 227(c), 227(t), and 227(u).

4

(3) An industrial building shall mean any building containing any iI ndustrial HU se.

5

SEC. 204. ACCESSORY USES, GENERAL.

6 Subject to the limitations set forth in this Code, and especially as specified in Sections 7 204.1 through 204.5, a related minor use *which* that is either (a) necessary to the operation or 8 enjoyment of a lawful principal use or conditional use,; or (b) appropriate, incidental, and 9 subordinate to any such use, and (c) in the case of Internet Services Exchange as defined in 10 Section 102, 209.6(c) which use does not exceed 25,000 gross square feet of floor area or use more than two megawatts of back-up power generators, shall be permitted as an accessory 11 12 use when located on the same lot;, provided, however, that in the Outer Clement 13 Neighborhood Commercial District the storage of materials for a commercial use shall be 14 permitted as an accessory use if the storage occurred prior to 1985, if it is within 200 feet of 15 the use to which it is accessory, if it is accessible to the principal permitted use without the 16 use of a public sidewalk or other public right-of-way, and if the provision of storage would not 17 conflict with the provisions of Section 145.1 relating to street frontage in N-C Districts. In PDR 18 Districts, accessory uses to non- O_{Θ} ffice uses (as defined in Section 102-890.70) may occupy space *whichthat* is non-contiguous or on a different story as the principal use so long as the 19 20 accessory use is located in the same building as the principal use and complies with all other 21 restrictions applicable to such accessory uses.

- 22
- 23
- 24
- 25

1 SEC. 204.1. ACCESSORY USES FOR DWELLINGS IN *R OR NC <u>ALL</u>* DISTRICTS.

- No use shall be permitted as an accessory use to a dwelling unit in any *R or NC*-District
 whichthat involves or requires any of the following:
- 4

(a) Any construction features or alterations not residential in character;

(b) The use of more than <u>4-one-third</u> of the total floor area of the dwelling unit, except in
the case of accessory off-street parking and loading or Neighborhood Agriculture as defined
by Section 102.35;

8 (c) The employment of any person not resident in the dwelling unit, other than a 9 domestic servant, gardener, janitor, or other person concerned in the operation or 10 maintenance of the dwelling unit- <u>except in the case of a Cottage Food Operation, which allows the</u> 11 <u>employment of one employee, not including a family member or household members of the Cottage</u>

12 *Food Operation*;

(d) Residential occupancy by persons other than those specified in the definition offamily in this Code;

- (e) In RH-1(D), RH-1, and RH-1(S) Districts, the provision of any room for a roomer or
 boarder with access other than from within the dwelling unit;
- (f) Addition of a building manager's unit, unless such unit meets all the normal
 requirements of this Code for dwelling units;

(g) The maintenance of a stock in trade other than garden produce related to
 Neighborhood Agriculture as defined by Section 102.35, or materials and products related to a
 Cottage Food Operation; or

- 22
- 23
- .
- 24
- 25

(h) <u>t</u>he use of show windows or window displays or advertising to attract customers or
 clients; or

3 (*h_i*) The conduct of a business office open to the public other than sales related to
 4 garden produce of Neighborhood Agriculture as defined by Section 102.35, or the finished

5 *products of a Cottage Food Operation*; or

6 (*ij*) A Medical Cannabis Dispensary as defined in Section <u>102 209.3(k) and 217(k)</u> of this
7 Code.

8 Provided, however, that Subsection ($\underline{h}\underline{i}$) of this Section shall not exclude the 9 maintenance within a $\underline{d}\underline{D}$ welling $\underline{w}\underline{U}$ nit of the office of a professional person who resides 10 therein, if accessible only from within the dwelling unit; and provided, further, that Subsection 11 ($\underline{g}\underline{h}$) shall not exclude the display of signs permitted by Article 6 of this Code.

12 SEC. 204.2. ACCESSORY USES FOR USES OTHER THAN DWELLINGS IN 13 RESIDENTIAL DISTRICTS.

No use shall be permitted as an accessory use to a use other than a dwelling in any
Residential District *that which* involves or requires any of the following:

(a) The use of more than one-fourth of the total floor area occupied by such use and
the principal or conditional use to which it is accessory, except in the case of accessory offstreet parking and loading;

(b) The use of show windows or window displays or advertising to attract customers or
 clients, except for an identifying sign and regulated in Article 6 of this Code; or

- 21
- 22
- 23
- 24
- 25

(c) The conduct of any activity of a profit-making or commercial nature, except as an
 integral part of the permitted principal or conditional use where such activity is expressly
 permitted by <u>the Zoning Control Table for the district Sections 209.1 through 209.9 of this Code</u>; or

4 (d) A Medical Cannabis Dispensary as defined in Section <u>102</u> 209.3(k) and 217(k) of this
5 Code.

6 SEC. 204.3. ACCESSORY USES *FOR USES OTHER THAN DWELLINGS* IN C, RC, M, AND 7 PDR DISTRICTS.

8 ****

9 (b) **PDR and M Districts.** No use shall be permitted as an accessory use to a lawful principal or conditional use in any PDR or M District that which involves or requires the use of 10 11 more than one-third (1/3) of the total floor area occupied by such use and the principal or 12 conditional use to which it is accessory, except in the case of accessory retail, off-street 13 parking, and loading. Multiple PDR uses within a single building or development may combine 14 their accessory retail allotment into one or more shared retail spaces, provided that the total 15 allotment of accessory retail space per use does not exceed what otherwise would be 16 permitted by this Section. SEC. 205.2. TEMPORARY USES: ONE- OR TWO-YEAR LIMIT. 17

A temporary use may be authorized for a period not to exceed two years for any of thefollowing uses:

- 20 (a) Temporary structures and uses incidental to the construction of a group of buildings
 21 on the same or adjacent premises;
- 22
- 23
- **.** .
- 24
- 25

1 (b) Rental or sales office incidental to a new residential development, not including the 2 conduct of a general real estate business;, provided, that it be located within the development, 3 and in a temporary structure or part of a dwelling. A temporary use may be authorized for a period not to exceed one year (including any extensions) for the following year. 4

5 (c) In any M-1 or M-2 District, an *a*Automobile *wW*recking use operation covered by as 6 defined in Section $102 \frac{225(p)}{225(p)}$ of this Code, provided, if the operation would be a conditional use 7 in the district in guestion, that the Zoning Administrator determines the operation will meet 8 within 90 days of commencing operation all conditions applicable to such use in that district.

9

SEC. 205.4. TEMPORARY USES: INTERMITTENT ACTIVITIES.

An intermittent activity is an outdoor use which, while occasional, occurs with some 10 routine or regularity. Intermittent activities include, but are not limited to, the following uses: 11 12 mobile food facilities, farmers markets, and open-air craft markets. Such uses typically require 13 additional authorization(s) from other City Departments. An intermittent activity may be 14 authorized as a temporary use for a period not to exceed one year.

15 (a) In all Districts other than RH, RM, RED, and RTO Districts an intermittent activity is permissible if it satisfies all of the following conditions: 16

(1) It shall not be located within a *B*+uilding as defined in Section 102 102.3 of this 17 18 Code.

19 (2) It shall not be located on the property for more than either: (i) six (6) calendar 20 days for longer than 12 hours per day in any seven 7-day period; or (ii) three (3) calendar days 21 for longer than 24 hours per day in any seven 7-day period. At the time of application, the 22 23

- 24
- 25

1 applicant shall designate in writing which of the foregoing options shall apply to the activity. 2 No changes shall be made during the authorization period without first filing a new application.

3

4

5

(A) The time periods referenced in Subsection (a)(2) each constitute complete calendar days and apply without regard to whether the activity is open to the public or whether the activity is located on the subject property for consecutive days.

6 (B) Days of unused authorization cannot be stored or credited, and any 7 portion of a day that the intermittent activity is located at the subject property shall count 8 toward the 12-hour or the 24-hour limit of Subsection (a)(2).

9 (C) This Subsection (a)(2) shall not apply to any \underline{mM} obile \underline{fF} ood \underline{fF} acility located within a Public (P) District that together with any directly adjoining P District(s) 10 11 contains more than one (1) acre.

- 12 (3) It shall be open for business only during the hours of operation permitted as a 13 principal use for the District in which it is located, if any such hourly limits exist.
- 14 (4) If located in a District that is subject to any of the neighborhood notification 15 requirements as set forth in Section 312 of this Code, notification pursuant to Section 312 shall 16 be required as follows:
- 17 (A) Notification shall be required if the vending space, as defined below, 18 would exceed 300 square feet.

19 (B) Notification shall be required if any portion of the vending space would 20 be located within 50 feet of an RH, RM, RED, or RTO District. Distances to RH, RM, RED, 21 and RTO Districts shall be measured from the extreme perimeter of any vending space to the nearest property line of any parcel which is partially or wholly so zoned. 22

- 23
- 24
- 25

1 (C) For purposes of this Section, "Vending Space" shall be defined as the 2 entire area within a single rectangular perimeter formed by extending lines around the 3 extreme limits of all carts, vehicles, tables, chairs, or other equipment associated with all 4 intermittent activities located on the parcel.

(D) Notwithstanding Subsections (4)(A) and (B) above, and in order to 5 6 eliminate redundant notification, notification shall not be required for the resumption of an 7 intermittent activity or the extension of time for an intermittent activity when all of the following 8 criteria are met: (i) an intermittent activity is currently authorized on the property or has been 9 authorized on the property within the 12 months immediately preceding the filing of an application for resumption or extension; (ii) the existing or recent intermittent activity lawfully 10 exceeds or exceeded the thresholds of Subsections (4)(A) and/or (B), above, and was the 11 12 subject of neighborhood notice under Section 312 at the time of its establishment; and (iii) the 13 intermittent activity would not further exceed the thresholds of Subsections (4)(A) and/or (B), 14 above.

(b) An intermittent activity is allowed in a RH, RM, RED, and RTO District only if it: (1) satisfies all the conditions set forth in Subsection (a); and (2) is located on a parcel that contains or is part of a <u>Hospital medical institution</u>, as defined in Section <u>102–209.3(a)</u>, or a $p\underline{P}$ ost-<u>sS</u>econdary <u>eE</u>ducational <u>iI</u>nstitution, as defined in Section <u>102–209.3(i)</u>. An intermittent activity authorized under this Subsection shall not operate between the hours of 10<u>:00</u> p.m. to 7<u>:00</u> a.m.

21 <u>SEC 206.</u> (RESERVED).

22

23

24

25

1 SEC. 207. DENSITY OF DWELLING UNITS *IN R DISTRICTS.*

The density of dwelling units permitted in the various *R*-Districts shall be as set forth in
the Zoning Control Table for the district in which the lot is located Sections 207.1, 207.2, 207.5 and
209.1 of this Code. The term "dDwelling #Unit" is defined in Section 102-102.7 of this Code.

5

SEC. 207.1. RULES FOR CALCULATION OF DWELLING UNIT DENSITIES.

- In districts that establish a maximum dwelling unit density, the following rules shall apply
 in the calculation of dwelling unit densities under this Code:
- 8 (a) The entire amount of lot area per $d\underline{D}$ welling \underline{U} nit specified by the Code shall be 9 required for each $d\underline{D}$ welling \underline{U} nit on the lot. A remaining fraction of one-half or more of the 10 minimum amount of lot area per $d\underline{D}$ welling \underline{u} nit shall be adjusted upward to the next higher 11 whole number of $d\underline{D}$ welling \underline{U} nits.
- (b) Where permitted by this Code, two or more of the dwelling and other housing uses specified in the Code may be located on a single lot, either in one structure or in separate structures, provided that the specified density limits are not exceeded by the total of such combined uses. Where *dD*welling *#U*nits and *gG*roup *hH*ousing are combined, the maximum permitted density for *dD*welling *#U*nits and for *gG*roup *hH*ousing shall be prorated to the total lot area according to the quantities of these two uses that are combined on the lot.
- (c) Where any portion of a lot is narrower than five feet, such a portion shall not becounted as part of the lot area for purposes of calculating the permitted dwelling density.
- (d) No private right-of-way used as the principal vehicular access to two or more lots
 shall be counted as part of the lot area of any such lot for purposes of calculating the
 permitted dwelling unit density.
- 23
- 24
- 25

(e) Where a lot is divided by a use district boundary line, the dwelling unit density limit
 for each district shall be applied to the portion of the lot in that district, and none of the
 *dD*welling *#U*nits attributable to the district permitting the greater density shall be located in
 the district permitting the lesser density.

5 (f) For projects that are not located in any RH-1 or RH-2 zoning district, or are not 6 seeking and receiving a density bonus under the provisions of California Government Code 7 Section 65915, where 20 percent or more of the *dD*welling *uD*its on-site are "Affordable" 8 Units," the on-site Affordable Units shall not count towards the calculation of dwelling unit 9 density. This Planning Code Section does not provide exceptions to any other Planning Code requirements such as height or bulk. For purposes of Section 207.1, "Affordable Units" shall 10 be defined as meeting (1) the criteria of Section 406(b); (2) the requirements of Section 415 et 11 12 seq. for on-site units; or (3) restricted units in a project using California Debt Limit Allocation 13 Committee (CDLAC) tax-exempt bond financing and 4 percent tax credits under the Tax Credit Allocation Committee (TCAC). If a project sponsor proposes to provide "Affordable 14 15 Units" that are not restricted by any other program, in order to receive the benefit of the additional density permitted under this Subsection (f) or Subsection (g), the project sponsor 16 17 shall elect and the Planning Department and MOHCD shall be authorized to enforce, 18 restricting the units as affordable under Planning Code Section 415.6 up to a maximum of 20 19 percent of the units in the principal project. The project sponsor shall make such election 20 through the procedures described in Section 415.5(g) including submitting an Affidavit of 21 Compliance indicating the project sponsor's election to pursue the benefits of Subsection (f) or (g) and committing to 20% on-site units restricted under Section 415.6 prior to approval by the 22

- 23
- 24
- 25

Planning Commission or Planning Department staff. If a project sponsor obtains the exemption from the density calculation for Affordable Units provided in this subsection, the exemption shall be recorded against the property. Any later request to decrease the number of Affordable Units shall require the project to go back to the Planning Commission or Planning Department, whichever entity approved the project as a whole.

- 6 (g) In RTO Districts, on-site <u>dD</u>welling <u>#U</u>nits that are "Affordable Units," as defined in
 7 Subsection (f), shall not count toward density calculations or be limited by lot area.
- 8 (h) Double Density for Senior Housing in RH, RM, and RC Districts. Senior Housing, as
- 9 <u>defined in and meeting all the criteria and conditions defined in Section 102 of this Code, is permitted</u>
- 10 *up to twice the dwelling unit density otherwise permitted for the District.*
- 11 <u>Projects in RC Districts or within one-quarter of a mile from an RC or NC-2 (Small-Scale</u>
- 12 <u>Neighborhood Commercial District) zoned area or higher, including named Neighborhood</u>
- 13 <u>Commercial Districts, and located in an area with adequate access to services including but not limited</u>
- 14 to transit, shopping, and medical facilities, shall be principally permitted. Projects in RH and RM
- 15 <u>Districts located more than one-quarter of a mile from an RC or NCD-2 (Small-Scale Neighborhood</u>
- 16 <u>Commercial District</u>) zoned area or higher, including named Neighborhood Commercial Districts,
- 17 *shall require Conditional Use authorization.*
- 18 **SEC. 207.2. SECOND UNITS.**

(a) Second units, as defined and referred to in Government Code Section 65852.2, are
 precluded in RH-1(D) and RH-1 zoned areas, except <u>for</u> where second units are currently
 permitted under Section 209.1(m) or (n) for units designed for and occupied by senior citizens

- 23
- 20
- 24
- 25

<u>("Senior Housing" as defined by Section 102</u>) and except as may hereafter be permitted by later
 amendments to this Code governing second units.

3 ****

4 (15) There are no large districts suitable for the provision of second units, but 5 instead there are small subareas which must be reviewed on a case-by-case basis with 6 community participation in the review process. A case-by-case review is needed in order to 7 determine those areas of the City where the traffic congestion problems described above 8 would be least likely to occur and where second units may therefore be permitted without 9 adverse impact to the public. Furthermore:

(A) The Planning Code presently permits a secondary unit in all singlefamily homes in RH-1(S) (House, One-Family with Minor Second Unit), RH-2 (House, TwoFamily) and RH-3 (House, Three-Family) Districts no matter what the lot size. Second units in
single-family homes are permitted in all other multifamily residential districts (all RM and RC
Districts), depending on the size of the lot.

15 (B) The Planning Code Section 209.1(c) permits the mapping of the RH-1(S) (House, One-Family with Minor Second Unit) District. These RH-1(S) Zoning Districts 16 17 provide for a two-family dwelling with the second dwelling limited to 600 square feet of net 18 floor area. The second unit remains subordinate to the owner's unit and the structures retain the appearance of single-family dwellings. The RH-1(S) Zoning District has been mapped in 19 20 four areas of the City. Additional mapping of the RH-1(S) Zoning District may be used to 21 legalize existing secondary units in single-family homes and to increase the number of secondary units. 22

- 23
- 24
- 2
- 25

1 (C) Dwellings specifically designed for and occupied by senior citizens 2 ("Senior Housing") are presently permitted at a density ratio or number of dD welling HU nits not 3 exceeding twice the number of dD welling HU nits otherwise permitted as a principal use in the 4 district by the *City*-Planning Code (*Section 209.1(m) and (n*). * * * * 5 SEC. 207.6. REQUIRED MINIMUM DWELLING UNIT MIX IN RTO, RCD, NCT, DTR, AND 6 7 EASTERN NEIGHBORHOODS MIXED USE DISTRICTS. * * * * 8 9 (b) **Applicability**. 10 (1) This Section shall apply in the RTO, RCD, NCT, DTR, and Eastern Neighborhoods Mixed Use Districts. 11 12 (2) This Section shall apply to all applications for building permits and/or 13 Planning Commission entitlements *that which* propose the creation of five or more *dD* welling 14 *HU*nits. 15 (3) This Section does not apply to buildings for which 100 percent of the residential uses are: gGroup hHousing, dDwelling HUnits that which are provided at below 16 17 market rates pursuant to Section 406(b)(1) of this Code, Single Room Occupancy (SRO) Units, 18 Student Housing (as defined in Sec. 102.36), (all as defined in Section 102 of this Code) or housing specifically and permanently designated for seniors or persons with physical disabilities. 19 * * * * 20 21 22 23 24 25

1 SEC. 208. DENSITY LIMITATIONS FOR GROUP HOUSING.

Except for single room occupancy units in the South of Market Mixed Use Districts, the
density limitations for <u>gG</u>roup <u>hH</u>ousing, as described in Sections <u>102</u> 209.2(a), (b), and (c),
790.88(b) and 890.88(b) of this Code, shall be as follows:

(a) The maximum number of *b*<u>B</u>edrooms on each *t*<u>L</u>ot shall be as specified in the 5 6 <u>Zoning Control Table following</u> table for the <u>dD</u>istrict in which the <u>lL</u>ot is located, except that in 7 RTO, RTO-M, RCD, UMU, MUG, WMUG, MUR, MUO, WMUO, RED, RED-MX, SPD, DTR, 8 and all NCT *dD*istricts the density of *gG*roup *hH*ousing shall not be limited by lot area, and 9 except that for *IL*ots in NC Districts, the group housing density shall not exceed the number of *bB*edrooms permitted in the nearest Residential District provided that the maximum density 10 not be less than the amount permitted by the ratio specified for the NC District in which the lot 11 12 is located.

13

- 14
- 15

Table 208 MAXIMUM DENSITY FOR GROUP HOUSING

District	Minimum Number of Square Feet of Lot Area for Each Bedroom
RH-2	415
RH-3, RM-1, RC-1	275
<u>RM-2, RC-2</u>	210
RM 3, RC 3	140
R <u>M 4, RC 4</u>	70
	-

25

NC-1	275
NC-2	-
NC-S	_
Inner Sunset	-
Sacramento Street	-
West Portal Avenue	_
-	-
NC-3	210
NC-S	-
Castro Street	-
Inner Clement Street	-
Outer Clement Street	
Upper Fillmore Street	-
Haight Street	-
Union Street	-
24th Street Noe Valley	
_	
Broadway	<u>140</u>

North Beach		
Polk Street		- -
-		-
Chinatown Business	Community	70
Chinatown Residential		-
Neighborhood Commercial		-
Chinatown Retail	Visitor	-
-		-
RSD, SLR, SLI and SSO		70

(b) For purposes of calculating the maximum density for ${}_{\underline{S}}\underline{G}$ roup $\underline{A}\underline{H}$ ousing as set forth *herein* in this Section 208, the number of $\underline{b}\underline{B}$ edrooms on a $\underline{l}\underline{L}$ ot shall in no case be considered to be less than one $\underline{b}\underline{B}$ edroom for each two beds. Where the actual number of beds exceeds an average of two beds for each $\underline{b}\underline{B}$ edroom, each two beds shall be considered equivalent to one $\underline{b}\underline{B}$ edroom.

(c) The rules for calculation of dwelling unit densities set forth in Section 207.1 shall
 also apply in calculation of the density limitations for <u>gG</u>roup <u>hH</u>ousing, except that in NC
 22
 23

- 24
- 25

1 Districts, any remaining fraction of *one-half* ^{1/2} or more of the maximum amount of lot area per 2 bBedroom shall be adjusted upward to the next higher whole number of bBedrooms.

3 (d) The group housing density in all RTO Districts and all NCT Districts, as listed in Section 702.1(b), shall not be limited by lot area, but by the applicable requirements and 4 5 limitations elsewhere in this Code, including but not limited to height, bulk, setbacks, open 6 space, and exposure, as well as by the Residential Design Guidelines in RTO *dD*istricts, other 7 applicable design guidelines, applicable elements and area plans of the General Plan, and 8 design review by the Planning Department.

SEC. 209. 206. DESCRIPTION AND PURPOSE OF RESIDENTIAL AND RESIDENTIAL-9 **COMMERCIAL DISTRICTS.** 10

The following statements of description and purpose outline the main functions of the 11 12 Residential and Residential-Commercial (Residential) Districts in the zoning plan for San 13 Francisco, supplementing the statements of purpose contained in Section 101 of this Code.

14 (a) **Purpose.** These *dD*istricts are established for purposes of implementing the 15 Residence element and other elements of the General Plan, according to the objectives, 16 principles, and policies stated therein. Among these purposes are the following:

17 (a) (1) Preservation, improvement, and maintenance of the existing housing 18 stock through protection of neighborhood environments and encouragement of sound 19 ownership practices and rehabilitation efforts;

20 (b) (2) Recognition and protection of the architectural characteristics and 21 densities of existing residential areas;

- 22
- 23
- 24
- 25

Supervisor Wiener **BOARD OF SUPERVISORS** (c) (3) Maximizing of housing choice by assuring the availability of quality owner
 and rental housing of various kinds, suitable for a whole range of household types, lifestyles,
 and economic levels;

4 (d) (4) Encouragement of residential development that will meet outstanding
5 community needs, provide adequate indoor and outdoor spaces for its occupants, and relate
6 well to the character and scale of existing neighborhoods and structures; and

7 (e) (5) Promotion of balanced and convenient neighborhoods having appropriate
 8 public improvements and services, suitable nonresidential activities that are compatible with
 9 housing and meet the needs of residents, and other amenities that contribute to the livability
 10 of residential areas.

- Additional purposes for Eastern Neighborhoods and South of Market Mixed Use Districts are listed in
 Article 8 of this Code.
- 13 (b) Uses and Features Permitted in Residential and Residential-Commercial Districts. The

14 uses and features permitted in Residential and Residential-Commercial Districts are listed in the

15 Zoning Control Tables in Sections 209.1 through 209.4

16 SEC. <u>209.1.</u> 206.1 RH (RESIDENTIAL, HOUSE) DISTRICTS.

These *dD*istricts are intended to recognize, protect, conserve, and enhance areas characterized by dwellings in the form of houses, usually with one, two, or three units with separate entrances, and limited scale in terms of building width and height. Such areas tend to have similarity of building styles and predominantly contain large units suitable for family occupancy, considerable open space, and limited nonresidential uses. The RH Districts are composed of five separate classes of districts, as follows:

23

- 24
- .

1 RH-1(D) Districts: One-Family (Detached Dwellings). These *dD*istricts are 2 characterized by lots of greater width and area than in other parts of the City, and by single-3 family houses with side yards. The structures are relatively large, but rarely exceed 35 feet in height. Ground level open space and landscaping at the front and rear are usually abundant. 4 5 Much of the development has been in sizable tracts with similarities of building style and 6 narrow streets following the contours of hills. In some cases, private covenants have 7 controlled the nature of development and helped to maintain the street areas.

8 **RH-1 Districts: One-Family.** These *d*-bistricts are occupied almost entirely by single-9 family houses on lots 25 feet in width, without side yards. Floor sizes and building styles vary, but tend to be uniform within tracts developed in distinct time periods. Though built on 10 separate lots, the structures have the appearance of small-scale row housing, rarely 11 12 exceeding 35 feet in height. Front setbacks are common, and ground level open space is 13 generous. In most cases, the single-family character of these *dD*istricts has been maintained 14 for a considerable time.

15 **RH-1(S)** Districts: One-Family with Minor Second Unit. These *dD*istricts are similar in character to RH-1 Districts, except that a small second dwelling unit has been installed in 16 17 many structures, usually by conversion of a ground-story space formerly part of the main unit or devoted to storage. The second unit remains subordinate to the owner's unit and may 18 house one or two persons related to the owner or be rented to others. Despite these 19 20 conversions, the structures retain the appearance of single-family dwellings.

21 RH-2 Districts: Two-Family. These *dD*istricts are devoted to one-family and two-22 family houses, with the latter commonly consisting of two large flats, one occupied by the 23

- 24
- 25

owner and the other available for rental. Structures are finely scaled and usually do not exceed 25 feet in width or 40 feet in height. Building styles are often more varied than in single-family areas, but certain streets and tracts are quite uniform. Considerable ground-level open space is available, and it frequently is private for each unit. The *dD*istricts may have easy access to shopping facilities and transit lines. In some cases, *gG*roup *hH*ousing and institutions are found in these areas, although nonresidential uses tend to be quite limited.

7 RH-3 Districts: Three-Family. These *dD*istricts have many similarities to RH-2
8 Districts, but structures with three units are common in addition to one-family and two-family
9 houses. The predominant form is large flats rather than apartments, with lots 25 feet wide, a
10 fine or moderate scale, and separate entrances for each unit. Building styles tend to be varied
11 but complementary to one another. Outdoor space is available at ground level, and also on
12 decks and balconies for individual units. Nonresidential uses are more common in these areas
13 than in RH-2 Districts.

<u>Table 209.1</u>

ZONING CONTROL TABLE FOR RH DISTRICTS

RH-1

RH-2

RH-

l(S)

RH-3

- 14
- 15
- -

16

1	7

18

19

20

21

22

23

<u>Height and Bulk</u>	<u> </u>	Buildings may not be taller than	<u>Buildings</u>	Vari
Limits.	<u>105, 106,</u>	<u>35 feet. Per § 261 the height</u>	<u>may not</u>	<u>but</u>
	<u>250-252,</u>	limit may be decreased or	<u>be taller</u>	gene
	<u>253, 260,</u>	increased based on the slope of	<u>than 40</u>	<u>y</u> 40
	<u>261, 270,</u>	<u>the lot.</u>	<u>feet. Per</u>	
	271. See		<u>§ 261 the</u>	
	also Height		height	

RH-1 (D)

25

24

Zoning Category

ş

References

		I					
1		and Bulk		<u>limit may</u>			
		<u>District</u> Mana		<u>be</u>			
2		<u>Maps</u>		<u>decreased</u>			
0				<u>based on</u>			
3				the slope			
4				<u>of the lot.</u>			
5	Front Setback	<u>§§ 130,</u>	Required. Based on average of ad	ljacent properties or if			
6		<u>131, 132</u>	subject property has a Legislated setback is based on adjacent prop	-			
7			the required setback be greater th				
8	<u>Rear Yard</u>	<u>§§ 130,</u>	25% of lot depth, but in no case	45% of lot depth or			
		<u>134</u>	<u>less than 15 feet</u>	average of adjacent			
9				<u>neighbors. If</u> averaged, no less			
10				than 25% or 15 feet,			
				whichever is greater.			
11	<u>Side Yard</u>	<u>§§130, 133</u>	<u>Required</u> <u>Not Required</u>	<u></u>			
12			$\frac{for \ lots}{28.6}$				
13			28 feet and				
10			wider.				
14			Width of				
15			<u>side</u> setback				
16			<u>depends</u>				
10			<u>on width</u>				
17			<u>of lot.</u>				
18	<u>Residential Design</u> Cuidalinas	<u>§311</u>	Subject to the Residential Design				
	<u>Guidelines</u>		design guidelines that have been approved by the Planning Commission may also apply.				
19			<u>I taming Commission may also a</u>	<u>, , , , , , , , , , , , , , , , , , , </u>			
20	Street Frontage and P	ublic Realm					
21	<u>Front Setback</u>	<u>§ 132</u>	Required. At least 50% of Front S				
22	<u>Landscaping and</u> Permeability		permeable so as to increase storm 20% of Front Setback shall be un				
<u></u>	<u>Requirements</u>		plant material,				
23	<u>requirements</u>						

1	<u>Streetscape and</u> Pedestrian	<u>§138.1</u>	<u>Required</u>				
2	Improvements (Street Trees)						
3	<u>Street Frontage</u>	<u>§ 144</u>	· • •	• •		al requireme	
4	<u>Requirements</u>		to Limited	<u>Commercial</u>	Uses, as sp	ecified in §	<u>186.</u>
4	Street Frontage,	§ 155(r)	As specified in § 155(r)				
5	Parking and Loading access restrictions						
6	Parking Lot	<u>§ 156</u>	<u>P</u>	<u>P</u>	<u>P</u>	<u>P</u>	<u>P</u>
7	<u>Miscellaneous</u>						
8	Large project review	<u>§ 253</u>	<u>C required</u>	for projects	over 40 fee	<u>t in height.</u>	
9							
-	Planned Unit	§ 304	<u>C</u>	<u>C</u>	<u>C</u>	<u>C</u>	<u>C</u>
10	Development						
11	Awning	<u>§ 136.1</u>	<u>P(1)</u>	<u>P(1)</u>	<u>P(1)</u>	<u>P(1)</u>	<u>P(1)</u>
11	Canopy or Marquee	<u>§ 136.1</u>	NP	NP	NP	NP	NP
12	Signs	<u>§ 606</u>	As permitted by Section § 606				

14	Zoning Category	<u>§</u> <u>Reference</u>	<u>RH-1 (D)</u>	<u>RH-1</u>	<u>RH-1(S)</u>	<u>RH-2</u>	<u>RH-3</u>
15	RESIDENTIAL STAN	<u>s</u> Idards ani	D USES				
16	Development Standards						
17							

		1	1	1	1	1	
1	<u>Usable Open Space</u>	<u>§§ 135,</u>	<u>At least</u>	<u>At least</u>	<u>At least</u>	<u>At least</u>	<u>At least</u>
2	[Per Dwelling Unit]	<u>136</u>	<u>300</u>	<u>300</u>	<u>300</u>	<u>125</u>	<u>100</u>
3			<u>square</u> feet if	<u>square</u> <u>feet if</u>	<u>square</u> <u>feet for</u>	<u>square</u> <u>feet if</u>	<u>square</u> <u>feet if</u>
3			<u>private,</u>	<u>private,</u>	the first	<u>private,</u>	<u>private,</u>
4			<u>and 400</u>	<u>and 400</u>	<u>unit and</u>	<u>and 166</u>	<u>and 133</u>
5			<u>square</u> feet if	<u>square</u> foot if	<u>100 for</u> the minor	<u>square</u> foot if	<u>square</u> fact if
			<u>feet if</u> <u>common.</u>	<u>feet if</u> <u>common.</u>	<u>second</u>	<u>feet if</u> <u>common</u>	<u>feet if</u> <u>common</u>
6			<u></u>	<u></u>	<u>unit if</u>	<u>·</u>	<u>-</u>
7					<u>private,</u>		
8					<u>and 400</u>		
0					<u>square</u> feet for		
9					the first		
10					unit and		
					<u>133</u>		
11					<u>square</u> feet for		
12					the		
10					second		
13					<u>unit if</u>		
14	Dauking	88 151	Cononally		<u>common.</u>	for more d	hualling
15	<u>Parking</u> <u>Requirements</u>	<u>§§ 151,</u> <u>161</u>		<u>a minimum</u> ed. Certain e			
	Residential	<u>§ 317</u>	_	units Mand			
16	Conversion,	<u>,,</u>	<u><u>C</u></u>				
17	<u>Demolition, or</u>						
10	<u>Merger</u>						
18	<u>Use Characteristics</u>						
19	Single Room	<u>§ 102</u>	<u>P</u>	<u>P</u>	<u>P</u>	<u>P</u>	<u>P</u>
20	<u>Occupancy</u>	e 10 2	D	מ	D	D	D
	Student Housing	<u>§ 102</u>	<u>P</u>	<u>P</u>	<u>P</u>	<u>P</u>	<u>P</u>
21	<u>Residential Uses</u>						
22							
23							

- 24
- 25

1 2	<u>Residential Density,</u> <u>Dwelling Units</u>	<u>§ 207</u>	<u>One unit</u> <u>per lot.</u>	<u>P up to</u> one unit per lot. C up to	<u>P up to</u> <u>two units</u> <u>per lot,</u> if the	<u>P up to</u> <u>two units</u> <u>per lot.</u> <u>C up to</u>	<u>P up to</u> <u>three</u> <u>units per</u> lot. C
3				one unit	second	<u>one unit</u>	<u>up to</u>
4				<u>per 3,000</u> <u>square</u>	<u>unit is</u> 600 sq.	<u>per 1,500</u> <u>square</u>	<u>one unit</u> <u>per</u>
5				<u>feet of lot</u> <u>area,</u>	<u>ft. or</u> less. C	<u>feet of lot</u> <u>area.</u>	<u>1,000</u> <u>square</u>
6				<u>with no</u>	<u>up to</u>	<u> </u>	feet of
7				<u>more</u> <u>than</u>	<u>one unit</u> <u>per</u>		<u>lot area.</u>
8				<u>three</u> <u>units per</u>	<u>3,000</u> <u>square</u>		
9				<u>lot.</u>	feet of		
10					<u>lot area,</u> with no		
10					more		
11					<u>than</u>		
12					<u>three</u> units per		
13					lot.		
14	Senior Housing	<u>§§ 102,</u> 202.2(<u>f)</u>				ng units othe district and	
15		<u>202.2(j)</u>	<u> </u>			l). C up to tw	•
16			•	•		e permitted a	
			-			<u>eting all req</u> §202.2(f)(1)	
17			related to l		ј елеерт јог	<u>,,,,,,,,,,,,,,,,,,,,,,,,,,,,,,,,,,,,,</u>	<u>(D)(IV);</u>
18	Residential Density,	<u>§ 208</u>	NP	NP	NP	C, up to	C, up to
19	<u>Group Housing</u>	<u>x 200</u>	<u>111</u>	<u>111</u>	<u>111</u>	<u>one</u>	<u>0ne</u>
20						<u>bedroom</u> for every	<u>bedroom</u> for every
21						<u>415</u>	275
						<u>square</u> feet of lot	<u>square</u> feet of
22						<u>feet of lot</u> <u>area.</u>	<u>feet of</u> <u>lot area.</u>
23	L				<u> </u>		

	l	I	1	I	I	I		
1	<u>Homeless Shelter</u>	<u>§§102, 208</u>	<u>NP</u>	<u>NP</u>	<u>NP</u>	<u>C</u>	<u>C</u>	
2								
3	Zoning Category	<u>§Reference</u>	<u>RH-1 (D)</u>	<u>RH-1</u>	<u>RH-1(S)</u>	<u>RH-2</u>	<u>RH-3</u>	
4		<u>S</u>						
5	<u>NON-RESIDENTIAL STANDARDS AND USES</u> Development Standards							
			10 / 1	10 / 1	10 / 1	10 / 1	10 / 1	
6	<u>Floor Area Ratio</u>	<u>§§ 102</u> <u>123, 124</u>	<u>1.8 to 1</u>	<u>1.8 to 1</u>	<u>1.8 to 1</u>	<u>1.8 to 1</u>	<u>1.8 to 1</u>	
7	Off-Street Parking,	88 150	Dequined	Number of a	ngaas datar	min od hy ug	a nan S	
8	<u>Off-Street Furking,</u>	<u>§§ 150,</u> <u>151, 161</u>		in exception		<u>mined by use</u> per § 161.	<u>e per ş</u>	
9	Limited Commercial	<u>§§ 186,</u>	-	•		<u>e permitted,</u>	•	
4.0	<u>Uses</u>	<u>186.3</u>		•		<u>Commercia</u> historic build		
10			subject to §				<u>ungs</u>	
11	Agricultural Use Cate	gory	<u> </u>					
12	Agricultural Uses*	<u>§§ 102,</u> 202.2(c)	<u>C</u>	<u>C</u>	<u>C</u>	<u>C</u>	<u>C</u>	
13	<u>Agriculture,</u> Neighborhood	<u>§§ 102,</u> 202.2(c)	<u>P</u>	<u>P</u>	<u>P</u>	<u>P</u>	<u>P</u>	
14	Automotive Use Categ		l	<u> </u>		<u> </u>		
17	Automotive Uses*	§ 102	NP	NP	NP	NP	NP	
15		<u>3 102</u>	111	111	<u></u>	111	<u></u>	
16	<u>Parking Garage,</u> Private	<u>§ 102</u>	<u>C</u>	<u>C</u>	<u>C</u>	<u>C</u>	<u>C</u>	
17	Entertainment, Arts a	nd Recreation	Use Catego	rv				
	Entertainment, Arts	§ 102	NP	NP	NP	NP	NP	
18	and Recreation							
19	<u>Uses*</u> Open Recreation	<u>§ 102</u>	<u>C</u>	<u>C</u>	<u>C</u>	<u>C</u>	<u>C</u>	
20	<u>Area</u>							
	Passive Outdoor	<u>§ 102</u>	<u>P</u>	<u>P</u>	<u>P</u>	<u>P</u>	<u>P</u>	
21	<u>Recreation</u>							
22	<u>Industrial Use Categor</u> Industrial Uses *	<u>ry</u> §102	<u>NP</u>	<u>NP</u>	NP	NP	NP	
23		<u></u>						

	Institutional Use Cate	<u>gory</u>					
1	Institutional Uses*	<u>§ 102</u>	<u>NP</u>	<u>NP</u>	<u>NP</u>	<u>NP</u>	<u>NP</u>
2	Child Care Facility	<u>§ 102</u>	<u>P(2)</u>	<u>P(2)</u>	<u>P(2)</u>	<u>P(2)</u>	<u>P(2)</u>
-	Community Facility	<u>§ 102</u>	<u>C</u>	<u>C</u>	<u>C</u>	<u>C</u>	<u>C</u>
3	<u>Hospital</u>	<u>§ 102</u>	<u>C</u>	<u><u>C</u></u>	<u><u>C</u></u>	<u>C</u>	<u><u>C</u></u>
4	<u>Post-Secondary Ed.</u> <u>Institution</u>	<u>§ 102</u>	<u>C</u>	<u>C</u>	<u>C</u>	<u>C</u>	<u>C</u>
5	Public Facilities Religious Institution	<u>§ 102</u> § 102	<u>P</u> C	<u>P</u> C	<u>P</u> <u>C</u>	<u>P</u> C	<u>P</u> <u>C</u>
6							
7	<u>Residential Care</u> <u>Facility</u>	<u>§ 102</u>	<u>P(3)</u>	<u>P(3)</u>	<u>P(3)</u>	<u>P(3)</u>	<u>P(3)</u>
8	<u>School</u>	<u>§ 102</u>	<u>C</u>	<u>C</u>	<u>C</u>	<u>C</u>	<u>C</u>
9	Sales and Service Cat	egory					
10	Retail Sales and Service Uses*	<u>§ 102</u>	<u>NP</u>	<u>NP</u>	<u>NP</u>	<u>NP</u>	<u>NP</u>
11	Hotel	§ 102	NP	NP	NP	<u>C(4)</u>	C(4)
12	Mobile Food Facility	<u>§ 102</u>	<u>P(5)</u>	<u>P(5)</u>	<u>P(5)</u>	<u>P(5)</u>	<u>P(5)</u>
13	<u>Mortuary</u>	<u>§ 102</u>	<u>C(6)</u>	<u>C(6)</u>	<u>C(6)</u>	<u>C(6)</u>	<u>C(6)</u>
4.4	<u>Non-Retail Sales</u>	<u>§ 102</u>	<u>NP</u>	<u>NP</u>	<u>NP</u>	<u>NP</u>	<u>NP</u>
14	and Service* Utility and Infrastruct	tura Usa Cat	2000				
15	Utility and	<u>§ 102</u>	<u>NP</u>	NP	NP	NP	NP
4.0	Infrastructure*	<u>y 102</u>	<u>1 • 1</u>	<u>111</u>	<u>1 1 1</u>	<u>1 1 1</u>	<u>101</u>
16	Internet Service	<u>§ 102</u>	<u>C</u>	<u>C</u>	<u>C</u>	<u>C</u>	<u>C</u>
17	<i>Exchange</i>						
	Utility Installation	<u>§ 102</u>	<u>C</u>	<u>C</u>	<u>C</u>	<u>C</u>	<u>C</u>
18	<u>Wireless</u>	<u>§ 102</u>	<u>C</u>	<u>C</u>	<u>C</u>	<u>C</u>	<u>C</u>
19	<u>Telecommunication</u> <u>Services Facility</u>						
20	* Not listed below.				·		
21	(1) P for Limited Co			<u>136.1(a) on</u>	ly; otherwi	se NP.	
22	(2) C required for 1 (3) C required for 7						
23	(4) C for 5 or fewer			of rooms; I	<u>VP for 6 or</u>	more gues	<u>st rooms.</u>
24							
_							

- (5) Use must be located on a parcel that contains a Hospital or a Post-Secondary Educational Institution, additional operating restrictions apply.
 (6) Must be located on a landmark site, and where the site is within a Height and Bulk District of 40 feet or less, and where a columbarium use has lawfully and continuously operated since the time of designation.
- 4

SEC. 209.2. 206.2. RM (RESIDENTIAL, MIXED) DISTRICTS.

These *dD*istricts are intended to recognize, protect, conserve, and enhance areas characterized by a mixture of houses and apartment buildings, covering a range of densities and building forms according to the individual district designations. Despite the range of densities and building sizes, most structures are of a scale that respects the traditional lot patterns, open spaces, and articulation of façades typical of San Francisco neighborhoods. These *dD*istricts provide unit sizes and types suitable for a variety of households, and contain supporting nonresidential uses. The RM Districts are composed of four separate classes of districts, as follows:

13

RM-1 Districts: Low Density. These *dD*istricts contain a mixture of the dwelling types 14 found in RH Districts, but in addition have a significant number of apartment buildings that 15 broaden the range of unit sizes and the variety of structures. A pattern of 25-foot to 35-foot 16 building widths is retained, however, and structures rarely exceed 40 feet in height. The 17 overall density of units remains low; buildings are moderately scaled and segmented, and 18 units or groups of units have separate entrances. Outdoor space tends to be available at 19 ground and upper levels regardless of the age and form of structures. Shopping facilities and 20 transit lines may be found within a short distance of these districts. Nonresidential uses are 21 often present to provide for the needs of residents. 22

- 23
- 24
- 25

1 **RM-2 Districts: Moderate Density.** These *dD*istricts are generally similar to RM-1 2 Districts, but the overall density of units is greater and the mixture of building types and unit 3 sizes is more pronounced. Building widths and scales remain moderate, and considerable 4 outdoor space is still available. The unit density permitted requires careful design of new 5 structures in order to provide adequate amenities for the residents. Where nonresidential uses 6 are present, they tend to offer services for wider areas than in RM-1 Districts.

7 **RM-3 Districts: Medium Density.** These *dD*istricts have some smaller structures, but 8 are predominantly devoted to apartment buildings of 6, 8, 10, or more units. Most of these 9 districts are close to downtown and have been developed in this manner for some time. The units vary in size, but tend to be smaller than in RM-1 and RM-2 Districts. Many buildings 10 exceed 40 feet in height, and in some cases additional buildings over that height may be 11 12 accommodated without disruption of the district character. Although lots and buildings wider 13 than 25 or 35 feet are common, the scale often remains moderate through sensitive façade 14 design and segmentation. Open spaces are smaller, but decks and balconies are used to 15 advantage for many units. Supporting nonresidential uses are often found in these areas.

16 **RM-4 Districts: High Density.** These *dD*istricts are devoted almost exclusively to 17 apartment buildings of high density, usually with smaller units, close to downtown. Buildings 18 over 40 feet in height are very common, and other tall buildings may be accommodated in 19 some instances. Despite the intensity of development, distinct building styles and moderation 20 of façades are still to be sought in new development, as are open areas for the residents. 21 Group housing is especially common in these districts, as well as supporting nonresidential 22 uses.

- 23
- 24
- 25

	ZONING CONTH	<u>Table 20</u> ROL TABLE		DISTRICTS	
Zoning Category	<u>§ References</u>	<u>RM-1</u>	<u>RM-2</u>	<u>RM-3</u>	<u>RM-4</u>
BUILDING STANDAR	DS				
Massing and Setbacks					
Height and Bulk Limits	<u>§§ 102, 105,</u>	Varies, See	e Height and	Bulk Map and	l referencea
	<u>106, 250—</u>	<u>sections</u>			
	<u>252, 260, 261,</u>				
Energy Catheral	<u>270, 271</u>	D	C	1:	4: : f :
<u>Front Setback</u>	<u>§§ 130, 131,</u> 132			ljacent proper ted Setback. W	•
	<u>152</u>			acent properti	
				ick be greater	
<u>Rear Yard</u>	<u>§§ 130, 134</u>	<u>45% of lot</u>	depth or	<u>25% of la</u>	ot depth, but
		<u>average of</u>			ess than 15
			If averaged		
			<u>n 25% of lot</u> 5 foot		
		<u>depth or 1:</u> whichever	•		
Side Yard	<u>§§ 130, 133</u>	Not Requir			
Residential Design	<u>§311</u>	Subject to	the Resident	ial Design Gu	idelines. Ot
Guidelines		•		have been app	
		Planning C	Commission i	may also apply	<u>v.</u>
~ ~ ~ ~ ~ ~ ~ ~ ~ ~ ~ ~ ~ ~ ~ ~ ~ ~ ~ ~					
Street Frontage and Pu		1			
Front Setback	<u>§ 132</u>			Setback shall b	
Landscaping and				<u>iter infiltration</u>	
<u>Permeability</u>			ack shall be	unpaved and a	levoted to <u>p</u>
<u>Requirements</u> Streetscape and	<u>§138.1</u>	<u>material,</u> <u>Required</u>			
<u>Pedestrian</u>	<u>x130.1</u>	пецинец			
<u>Improvements (Street</u>					
Trees)					

1	<u>Street Frontage</u> <u>Requirements</u>	<u>§ 144</u>		s generally. A ited Commerc		
2	Moderation of Building	§ 144.1		the front of the	buildings req	uired when
3	<u>Frontage</u>			greater than 3:		
4	<u>Street Frontage,</u> Parking and Loading	<u>§ 155(r)</u>	As specified	in § 155(r)		
5	access restrictions					
6	<u>Miscellaneous</u>					
	Large project review	<u>§ 253</u>	<u>C required fo</u>	or buildings o	ver 50 feet in l	<u>height</u>
7						
8	Planned Unit	§ 304	<u>C</u>	<u>C</u>	<u>C</u>	<u>C</u>
9	<u>Development</u>		_	_	_	
9	<u>Awning</u>	<u>§ 136.1</u>	<u>P(1)</u>	<u>P(1)</u>	<u>P(1)</u>	<u>P(1)</u>
10	Canopy or Marquee	<u>§ 136.1</u>	<u>NP</u>	<u>NP</u>	<u>NP</u>	<u>NP</u>
11	<u>Signs</u>	<u>§ 606</u>	As permitted	by Section §	<u>606</u>	
10						
12						
	Zoning Category	<u>§ References</u>	<u>RM-1</u>	<u>RM-2</u>	<u>RM-3</u>	<u>RM-4</u>
13	Zoning Category <u>RESIDENTIAL STAND</u>			<u>RM-2</u>	<u>RM-3</u>	<u>RM-4</u>
				<u>RM-2</u>	<u>RM-3</u>	<u>RM-4</u>
13	RESIDENTIAL STAND			<u>RM-2</u> <u>At least 80</u>	<u>RM-3</u> <u>At least 60</u>	<u>RM-4</u> <u>At least 36</u>
13 14	RESIDENTIAL STAND	ARDS AND US	ES <u>At least</u> <u>100 square</u>	<u>At least 80</u> square feet	<u>At least 60</u> square feet	<u>At least 36</u> square feet
13 14 15 16	RESIDENTIAL STANDDevelopment StandardsUsable Open Space	ARDS AND US	<u>At least</u>	<u>At least 80</u>	<u>At least 60</u>	At least 36
13 14 15	RESIDENTIAL STANDDevelopment StandardsUsable Open Space	ARDS AND US	<u>At least</u> <u>100 square</u> <u>feet if</u>	<u>At least 80</u> square feet if private,	<u>At least 60</u> square feet if private	<u>At least 36</u> square feet if private,
13 14 15 16	RESIDENTIAL STANDDevelopment StandardsUsable Open Space	ARDS AND US	ES <u>At least</u> <u>100 square</u> <u>feet if</u> <u>private,</u> <u>and 133</u> <u>square feet</u>	<u>At least 80</u> <u>square feet</u> <u>if private,</u> <u>and 106</u> <u>square feet</u> <u>per</u>	<u>At least 60</u> <u>square feet</u> <u>if private</u> <u>and 80</u> <u>square feet</u> <u>per</u>	<u>At least 36</u> <u>square feet</u> <u>if private,</u> <u>and 48</u> <u>square feet</u> <u>per</u>
13 14 15 16 17	RESIDENTIAL STANDDevelopment StandardsUsable Open Space	ARDS AND US	ES <u>At least</u> <u>100 square</u> <u>feet if</u> <u>private,</u> <u>and 133</u> <u>square feet</u> <u>per</u>	<u>At least 80</u> <u>square feet</u> <u>if private,</u> <u>and 106</u> <u>square feet</u> <u>per</u> <u>dwelling</u>	<u>At least 60</u> <u>square feet</u> <u>if private</u> <u>and 80</u> <u>square feet</u> <u>per</u> <u>dwelling</u>	<u>At least 36</u> square feet if private, and 48 square feet per dwelling
13 14 15 16 17 18 19	RESIDENTIAL STANDDevelopment StandardsUsable Open Space	ARDS AND US	ES <u>At least</u> <u>100 square</u> <u>feet if</u> <u>private,</u> <u>and 133</u> <u>square feet</u> <u>per</u> <u>dwelling</u>	<u>At least 80</u> <u>square feet</u> <u>if private,</u> <u>and 106</u> <u>square feet</u> <u>per</u> <u>dwelling</u> <u>unit if</u>	<u>At least 60</u> <u>square feet</u> <u>if private</u> <u>and 80</u> <u>square feet</u> <u>per</u> <u>dwelling</u> <u>unit if</u>	<u>At least 36</u> <u>square feet</u> <u>if private,</u> <u>and 48</u> <u>square feet</u> <u>per</u>
13 14 15 16 17 18	RESIDENTIAL STANDDevelopment StandardsUsable Open Space	ARDS AND US	ES <u>At least</u> <u>100 square</u> <u>feet if</u> <u>private,</u> <u>and 133</u> <u>square feet</u> <u>per</u>	<u>At least 80</u> <u>square feet</u> <u>if private,</u> <u>and 106</u> <u>square feet</u> <u>per</u> <u>dwelling</u>	<u>At least 60</u> <u>square feet</u> <u>if private</u> <u>and 80</u> <u>square feet</u> <u>per</u> <u>dwelling</u>	<u>At least 36</u> <u>square feet</u> <u>if private,</u> <u>and 48</u> <u>square feet</u> <u>per</u> <u>dwelling</u> <u>unit if</u>
13 14 15 16 17 18 19	RESIDENTIAL STANDDevelopment StandardsUsable Open Space	ARDS AND US	ES <u>At least</u> <u>100 square</u> <u>feet if</u> <u>private,</u> <u>and 133</u> <u>square feet</u> <u>per</u> <u>dwelling</u> <u>unit if</u> <u>common</u> <u>Generally or</u>	<u>At least 80</u> <u>square feet</u> <u>if private,</u> <u>and 106</u> <u>square feet</u> <u>per</u> <u>dwelling</u> <u>unit if</u> <u>common</u>	<u>At least 60</u> <u>square feet</u> <u>if private</u> <u>and 80</u> <u>square feet</u> <u>per</u> <u>dwelling</u> <u>unit if</u> <u>common</u>	<u>At least 36</u> <u>square feet</u> <u>if private,</u> <u>and 48</u> <u>square feet</u> <u>per</u> <u>dwelling</u> <u>unit_if</u> <u>common</u>
13 14 15 16 17 18 19 20 21	RESIDENTIAL STAND	<u>ARDS AND US</u>	ES <u>At least</u> <u>100 square</u> <u>feet if</u> <u>private,</u> <u>and 133</u> <u>square feet</u> <u>per</u> <u>dwelling</u> <u>unit if</u> <u>common</u> <u>Generally or</u>	<u>At least 80</u> <u>square feet</u> <u>if private,</u> <u>and 106</u> <u>square feet</u> <u>per</u> <u>dwelling</u> <u>unit if</u> <u>common</u>	<u>At least 60</u> <u>square feet</u> <u>if private</u> <u>and 80</u> <u>square feet</u> <u>per</u> <u>dwelling</u> <u>unit if</u> <u>common</u>	<u>At least 36</u> <u>square feet</u> <u>if private,</u> <u>and 48</u> <u>square feet</u> <u>per</u> <u>dwelling</u> <u>unit_if</u> <u>common</u>
13 14 15 16 17 18 19 20	RESIDENTIAL STAND	<u>ARDS AND US</u>	ES <u>At least</u> <u>100 square</u> <u>feet if</u> <u>private,</u> <u>and 133</u> <u>square feet</u> <u>per</u> <u>dwelling</u> <u>unit if</u> <u>common</u> <u>Generally or</u>	<u>At least 80</u> <u>square feet</u> <u>if private,</u> <u>and 106</u> <u>square feet</u> <u>per</u> <u>dwelling</u> <u>unit if</u> <u>common</u>	<u>At least 60</u> <u>square feet</u> <u>if private</u> <u>and 80</u> <u>square feet</u> <u>per</u> <u>dwelling</u> <u>unit if</u> <u>common</u>	<u>At least 36</u> <u>square feet</u> <u>if private,</u> <u>and 48</u> <u>square feet</u> <u>per</u> <u>dwelling</u> <u>unit_if</u> <u>common</u>

	1	I.				
1	Residential Conversion,	<u>§ 317</u>	<u>Loss of 1-2 u</u>	nits mandator	ry DR/Loss of	3 or more C
2	Demolition, or Merger		[
0	<u>Use Characteristics</u>					
3	Single Room	<u>§ 102</u>	<u>P</u>	<u>P</u>	<u>P</u>	<u>P</u>
4	<u>Occupancy</u>					
	<u>Student Housing</u>	<u>§ 102</u>	<u>P</u>	<u>P</u>	<u>P</u>	<u>P</u>
5	<u>Residential Uses</u>					
6	Residential Density,	<u>§ 207</u>	Up to one	Up to one	Up to one	Up to one
0	Dwelling Units		unit per	unit per	<u>unit per</u>	<u>unit per</u>
7			800 square	600 square	400 square	200 square
•			<u>feet of lot</u>	<u>feet of lot</u>	<u>feet of lot</u>	<u>feet of lot</u>
8			<u>area.</u>	<u>area.</u>	<u>area.</u>	<u>area.</u>
9	<u>Senior Housing</u>	<u>§§ 102,</u>	-	<u>e the number o</u>		
Ũ		202.2(f)	-	<u>a principal us</u>		
10				<u>he requiremen</u>	• • •	
				<u>nber of dwelli</u>		
11			•	<u>a principal us</u>		
12			-	<u>equirements o</u> 202.2(f)(1)(D)	,	
	Residential Density,	<u>§ 208</u>	<u>except for § 1</u> P (7), Up	P(7), Up to	P(7), Veralea in $P(7)$, Up to	P(7), Up to
13	Group Housing	<u>§ 200</u>	to one	one	<u>1 (7), 0p 10</u> one	<u>one</u>
14	<u>Group Housing</u>		bedroom	bedroom	<u>bedroom</u>	bedroom
14			for every	for every	for every	for every
15			275 square	210 square	<u>140 square</u>	70 square
			feet of lot	feet of lot	feet of lot	feet of lot
16			area.	area.	area.	area.
17	Homeless Shelter	<u>§§102, 208</u>	<u>P</u>	<u>P</u>	<u>P</u>	<u>P</u>
	Zoning Category	<u>§ References</u>	<u>RM-1</u>	<u>RM-2</u>	<u>RM-3</u>	<u>RM-4</u>
18	NON-RESIDENTIAL S	TANDARDS AN	D USES			
19						
19	Development Standards					
20						
	Floor Area Ratio	§§ 102, 123,	<u>1.8 to 1</u>	<u>1.8 to 1</u>	3.6 to 1	4.8 to 1
21		124				
22	Off-Street Parking,	<u>§§ 150, 151,</u>	Required. N	umber of spac	es determined	l by use per
<u> </u>		<u>161</u>	<u>§ 151. Certa</u>	in exceptions p	permitted per	<u>§ 161.</u>
23		l	I			

1	Limited Corner Commercial Uses	<u>§ 231</u>	<u>NP</u>	<u>NP</u>	<u>P</u>	<u>P</u>
2 3	Limited Commercial Uses	<u>§§ 186, 186.3</u>	subject to the	1 10nconforming e requirement. Uses may be (s of § 186. Lin	<i>iited</i>
3				dings subject t	• •	<u>bermilleu in</u>
4	Agricultural Use Catego	<u>ry</u>	111510110 0111	<u>ungs subject i</u>	0 3 100.01	
5	Agricultural Uses*	<u>§§ 102,</u> <u>202.2(c)</u>	<u>C</u>	<u>C</u>	<u>C</u>	<u>C</u>
6	<u>Agriculture,</u> <u>Neighborhood</u>	<u>§§ 102,</u> 202.2(c)	<u>P</u>	<u>P</u>	<u>P</u>	<u>P</u>
7	Automotive Use Categor	<u>v</u>				
8	Automotive Uses*	<u>§ 102</u>	<u>NP</u>	<u>NP</u>	<u>NP</u>	<u>NP</u>
9	<u>Parking Garage,</u> <u>Private</u>	<u>§ 102</u>	<u><u>C</u></u>	<u><u>C</u></u>	<u>C</u>	<u>C</u>
	Entertainment, Arts and	Recreation Use	<u>Category</u>			
10						
11	<u>Entertainment, Arts</u> and Recreation Uses*	<u>§ 102</u>	<u>NP</u>	<u>NP</u>	<u>NP</u>	<u>NP</u>
12	Open Recreation Area	<u>§ 102</u>	<u>C</u>	<u>C</u>	<u>C</u>	<u>C</u>
	Passive Outdoor	<u>§ 102</u>	<u>P</u>	<u>P</u>	<u>P</u>	<u>P</u>
13	<u>Recreation</u>					
14	Industrial Use Category	8.103	ND	ND	ND	
14	Industrial Uses *	<u>§ 102</u>	<u>NP</u>	<u>NP</u>	<u>NP</u>	<u>NP</u>
15	Institutional Use Catego		ND	ND	ND	ND
	Institutional Uses*	<u>§ 102</u>	\underline{NP}	\underline{NP}	\underline{NP}	\underline{NP}
16	<u>Child Care Facility</u>	<u>§ 102</u>	P(2)	P(2)	P(2)	$\underline{P(2)}$
17	Community Facility	<u>§ 102</u> 8 102	<u>C</u>	<u>C</u>	<u>C</u>	<u>C</u>
	<u>Hospital</u> Post-Secondary Ed.	<u>§ 102</u> § 102	<u>C</u>	<u>C</u> <u>C</u>	<u>C</u>	<u>C</u>
18	Institution	<u>§ 102</u>				
19	Public Facilities	<u>§ 102</u>	<u>P</u>	<u>P</u>	<u>P</u>	<u>P</u>
	Religious Institution	<u>§ 102</u>	<u>C</u>	<u>C</u>	<u>P</u> <u>C</u>	<u>P</u> <u>C</u>
20	Residential Care	<u>§ 102</u>	<u>P(3)</u>	<u>P(3)</u>	<u>P(3)</u>	<u>P(3)</u>
21	<u>Facility</u>					
21	<u>School</u>	<u>§ 102</u>	<u>C</u>	<u>C</u>	<u>C</u>	<u>C</u>
22	Sales and Service Catego	ory				

- 24
- 25

1	<u>Retail Sales and</u> Service Uses*	<u>§ 102</u>	<u>NP</u>	<u>NP</u>	<u>NP</u>	<u>NP</u>
2	Hotel	<u>§ 102</u>	<u>C(4)</u>	<u>C(4)</u>	<u>C(4)</u>	<u>C(4)</u>
	Mobile Food Facility	<u>§ 102</u>	<u>P(5)</u>	<u>P(5)</u>	<u>P(5)</u>	<u>P(5)</u>
3	Mortuan	<u>§ 102</u>	C(6)	<i>C</i> (6)	<u>C(6)</u>	<i>C</i> (6)
4	<u>Mortuary</u> Non-Retail Sales and	<u>§ 102</u> § 102	<u>NP</u>	<u>NP</u>	<u>NP</u>	<u>NP</u>
5	Service*	<u>,,</u>		<u> </u>		
5	Utility and Infrastructur		T	T	T	
6	<u>Utility and</u> Infrastructure*	<u>§ 102</u>	<u>NP</u>	<u>NP</u>	<u>NP</u>	<u>NP</u>
7						
8	<u>Internet Service</u> <u>Exchange</u>	<u>§ 102</u>	<u>C</u>	<u>C</u>	<u>C</u>	<u>C</u>
9	Utility Installation	<u>§ 102</u>	<u>C</u>	<u>C</u>	<u>C</u>	<u>C</u>
	<u>Wireless</u> Tologommunication	<u>§ 102</u>	<u>C</u>	<u>C</u>	<u>C</u>	<u>C</u>
10	<u>Telecommunication</u> <u>Services Facility</u>					
11	<u>,</u>					
12	* Not listed below.	• • • • • • • •				
	(1) P for Limited Comme (2) C required for 15 or 1		<u>136.1(a) only,</u>	otherwise NP	<u>.</u>	
13	(3) C required for 7 or m					
14	(4) C for 5 or fewer gues	t rooms or suites	•	•	•	
15	(5) Use must be located of Institution, additional op			spital or a Pos	<u>st-Secondary I</u>	<u>Educational</u>
	(6) Must be located on a	•		site is within a	Height and B	Bulk District
16	of 40 feet or less, and wh				•	
17	the time of designation.		(°1° , 1 , 1	1	11	
18	(7) C required if the Gro Institutional Educational				y a Hospital o	<u>or an</u>
19						
20	SEC. <u>209.3.</u> 206.3 RC (F		COMMERCI	AL) DISTRIC	CTS.	
21	These <u>dD</u> istricts	are intended	to recognize	e, protect, c	onserve, an	d enhance areas
22	characterized by stru	ictures combi	ning <u>*</u> Resic	lential uses	s with neig	ghborhood-serving
23	<i>e<u>C</u>ommercial uses. The</i>	predominant <i>r</i>	<u>R</u> esidential u	ses are pres	erved, while	provision is made
24						
25						

for supporting *e*<u>C</u>ommercial uses, usually in or below the ground story, that meet the frequent needs of nearby residents without generating excessive vehicular traffic. The compact, walkable, transit-oriented and mixed-use nature of these *d*<u>D</u>istricts is recognized by no offstreet parking requirements. The RC Districts are composed of two separate districts, as follows:

RC-3 Districts: Medium Density. These <u>dD</u>istricts provide for a mixture of mediumdensity <u>dD</u>wellings similar to those in RM-3 Districts, with supporting <u>eC</u>ommercial uses. Open
spaces are required for <u>dD</u>wellings in the same manner as in RM-3 Districts, except that rear
yards need not be at ground level and front setback areas are not required.

RC-4 Districts: High Density. These <u>dD</u>istricts provide for a mixture of high-density
 <u>dD</u>wellings similar to those in RM-4 Districts with supporting <u>eC</u>ommercial uses. Open spaces
 are required for <u>dD</u>wellings in the same manner as in RM-4 Districts, except that rear yards
 need not be at ground level and front setback areas are not required.

Table 209.3

ZONING CONTROL TABLE FOR RESIDENTIAL-COMMERCIAL DISTRICTS

Zoning Catego	ry <u>§ Reference</u>	<u>s</u> <u>RC-3</u>	<u>RC-4</u>
BUILDING ST	CANDARDS		
Massing and S	etbacks		
Height and Bul	<u>k Limits §§ 102, 105,</u>	Varied. See al	so Height and Bulk District Map
	<u>106, 122,</u>		
	<u>250—252,</u>		
	<u>260, 261, 27</u>	<u>′0,</u>	
	<u>271.</u>		
<u>Upper Floor Se</u>			tbacks may be required in the
	<u>253.2</u>	North of Mark	et Residential SUD (§ 132.2) and

24 25

14

15

		_		
1			the Van Ness SUD (§ 253.	<u>2)</u>
2	Front and Side Yard	<u>§§ 130,132,</u>	Not Required	
3	<u>Setback</u>	<u>133</u>		
4	<u>Rear Yard</u>	<u>§§ 130, 134</u>	<u>Required at first residentian of the lot depth, but in no construction</u>	
5	Posidantial Design	8211	Subject to the Desidential	Design Cuidelines
6	<u>Residential Design</u> <u>Guidelines</u>	<u>§311</u>	Subject to the Residential Other design guidelines th	at have been approved
7			by the Planning Commissi	on may also apply.
8	Street Frontage and Public			
	Streetscape and Pedestrian	<u>§138.1</u>	<u>Required</u>	
9	<u>Improvements (Street</u> Trees)			
10	<u>Street Frontage</u>	<u>§ 145.1</u>	Required as specified in Se	ection § 145.1
11	<u>Requirements</u> <u>Street Frontage, Parking</u>	§ 155(r)	As specified in § 155(r)	As specified in §
12	and Loading access	<u>§155(1)</u>	As specified in § 155(1)	<u>As specified in s</u> <u>155(r). Curb cuts are</u>
13	<u>restrictions</u>			<u>NP on The</u> Embarcadero
14				between King and
				<u>Jefferson Streets, and</u> on Broadway
15				between Mason and
16				<u>The Embarcadero.</u>
17	<u>Miscellaneous</u> Large project review-	<u>§ 253</u>	<u>C</u>	C Additional
	Buildings over 50 feet in	<u>8233</u>		<u>conditions apply in</u>
18	height			the North of Market
19				<u>Residential SUD (§</u>
20				<u>132.2) and the Van</u> Ness SUD (§ 253.2)
	Planned Unit Development	<u>§ 304</u>	<u>C</u>	<u>C</u>
21	Awning, Canopy and	<u>§ 136.1</u>	<u>P</u>	<u>P</u>
22	<u>Marquee</u>	9 607 1	D 8 607 1	D 8 607 1
23	<u>Signs</u>	<u>§ 607.1</u>	<u>Per § 607.1</u>	<u>Per § 607.1</u>
10				

24

	-	-	-
Zoning Category	<u>§ References</u>	<u>RC-3</u>	<u>RC-4</u>
RESIDENTIAL STANDA	RDS AND USES		
Development Standards Usable Open Space [Per	<u>§§ 135, 136</u>	At least 60 square feet if	At least 36 square
Dwelling Unit]		private, and 80 square	feet if private, and 48
		<u>feet per dwelling unit if</u> common.	<u>square feet per</u> dwelling unit if
			<u>common.</u>
Parking Requirements	<u>§ 151.1</u>	<u>None Required. Up to one</u> units permitted, and up to	
		four units permitted with	* * *
		<u>151.1.</u>	-
Residential Conversion,	<u>§ 317</u>	Loss of 2 units or fewer D	R/Loss of 3 or more C
Demolition, or Merger			<i>.</i>
Use Characteristics			
Single Room Occupancy	<u>§ 102</u>	<u>P</u>	<u>P</u>
Student Housing	<u>§ 102</u>	<u>P</u>	<u>P</u>
<u>Residential Uses</u>			
Residential Density,	<u>§ 207</u>	Up to one unit per 400	Up to one unit per
<u>Dwelling Units</u>		<u>square feet of lot area.</u>	200 square feet of lo area. No density
			limits in the Van Nes
			<u>SUD (§ 243).</u>
Senior Housing	§§ 102,	P up to twice the number of	of dwelling units
	$\overline{202.2(f)}$	otherwise permitted as a p	rincipal use in the
		district and meeting all the 202.2(f)(1). C up to twice	
		units otherwise permitted	
		district and meeting all real	
		202.2(f)(1), except for § 20 related to location.	D2.2(f)(T)(D)(W),

- 24
- 25

1	<u>Residential Density, Group</u> <u>Housing</u>	<u>§ 208</u>	<u>Up to one bedroom for</u> <u>every 140 square feet of</u>	<u>Up to one bedroom</u> <u>for every 70 square</u>
2			<u>lot area.</u>	<u>feet of lot area.</u>
3	<u>Homeless Shelter</u>	<u>§§102, 208</u>	<u>P</u>	<u>P</u>

4	-			<u>-</u>
5	Zoning Category		<u>RC-3</u>	<u>RC-4</u>
-		<u>References</u>		
6	<u>NON-RESIDENTIAL STAN</u> Development Standards	NDAKDS AND	<u>USES</u>	
7	Floor Area Ratio	<u>§§ 102, 123,</u>	<u>3.6 to 1</u>	4.8 to 1. Other FAR
8		<u>124</u>		<u>controls apply in the</u> Van Ness SUD; §
9				<u>Van Ness SOD; §</u> <u>143(c)(1).</u>
0	Off-Street Parking	<u>§ 151.1</u>	None Required. Up to one	
10			units permitted, and up to .	
11			<u>units</u> permitted with Cond 151.1.	<u>itional Use per §</u>
12	Non-Residential Use Size	<u>§§ 102, 121.6</u>	P if less than 6,000 square	feet; C if 6,000 square
12	<u>Limits</u>	(c)	feet or larger. NP if greate	er than 120,000 gross
13			<u>square feet.</u>	
	Ground Floor Ceiling	<u>§ 145.1(c)(4)</u>	Minimum floor-to-floor he	
14	<u>Height</u>		measured from grade exce	
15			foot height districts, where	•
-	Use Characteristics		<u>minimum floor-to-floor het</u>	<u>gni oj 10 jeei.</u>
16	Drive-Up Facility	§ 102	NP	NP
17	Formula Retail	<u>§§ 102, 303.1</u>	C	C
	Open Air Sales	§ 102	NP	NP
18				
19	Outdoor Activity Area	<u>§ 102</u>	<u>P(1)</u> (2)	<u>P(1) (2)</u>
10	Walk-up Facility	<u>§ 102</u>	<u>P(1)</u>	<u>P(1)</u>
20	<u>Waterborne Commerce</u>	<u>§ 102</u>	<u>NP</u>	<u>NP</u>
21	Agricultural Use Category Agricultural Uses*	<u>§§ 102,</u>	<u>C</u>	<u>C</u>
00		$\frac{3.3 + 102.7}{202.2(c)}$		<u> </u>
22	Agriculture, Neighborhood	<u>§§ 102,</u>	<u>P</u>	<u>P</u>
23	-	<u>202.2(c)</u>		

- 24
- 25

Automotive Use Category			
Automotive Uses*	<u>§§ 102,</u>	<u>C</u>	<u>C</u>
	<u>202.2(b)</u>		
<u>Parking Lot, Private</u>	<u>§ 102</u>	<u>NP</u>	<u>NP</u>
<u>Parking Lot, Public</u>	<u>§ 102</u>	<u>NP</u>	<u>NP</u>
<u>Service, Motor Vehicle</u>	<u>§ 102</u>	<u>NP</u>	<u>NP</u>
Tow			
<u>Service, Parcel Delivery</u>	<u>§ 102</u>	<u>NP</u>	<u>NP</u>
<u>Vehicle Storage Garage</u>	<u>§ 102</u>	<u>NP</u>	<u>NP</u>
<u>Vehicle Storage Lot</u>	<u>§ 102</u>	<u>NP</u>	<u>NP</u>
Entertainment, Arts and Re	ecreation Use (Category	
Entertainment, Arts and	<u>§ 102</u>	<u>P</u>	<u>P</u>
Recreation Uses*			
<u>Entertainment, Outdoor</u>	<u>§ 102</u>	<u>NP</u>	<u>NP</u>
<u>Livery Stable</u>	<u>§ 102</u>	<u>NP</u>	<u>NP</u>
<u>Sports Stadium</u>	<u>§ 102</u>	<u>NP</u>	<u>NP</u>
Industrial Use Category			
Industrial Uses*	<u>§ 102</u>	<u>NP</u>	<u>NP</u>
Institutional Use Category			
Institutional Uses*	<u>§ 102</u>	<u>C</u>	<u>C</u>
<u>Child Care Facility</u>	<u>§ 102</u>	<u>P(2) (3)</u>	<u>P(2) (3)</u>
Medical Cannabis	<u>§§ 102,</u>	<u>P</u>	<u>P</u>
<u>Dispensary</u>	<u>202.2(e)</u>		
Philanthropic Admin.	<u>§ 102</u>	NP	NP
<u>Services</u>			
Public Facilities	<u>§ 102</u>	<u>P</u>	<u>P</u>
<u>Residential Care Facility</u>	<u>§ 102</u>	<u>P(3) (4)</u>	<u>P(3) (4)</u>
<u>Trade School</u>	<u>§ 102</u>	NP	NP

- 19
- 20
- 21
- 22
- ___
- 23
- 24
- _
- 25

Sales and Service Use Cate		D(A)(E)	D(A)(E)
<u>Retail Sales and Service</u> Uses*	<u>§§ 102,</u> 202.2(a)	<u>P(4) (5)</u>	<u>P(4) (5)</u>
<u>Adult Business</u>	<u>202.2(a)</u> § 102	NP	NP
Cat Boarding	§ 102	NP	NP
÷ · · · · ·		<u><u> </u></u>	
<u>Hotel</u> <u>Kennel</u>	<u>§ 102</u> <u>§ 102</u>	<u>NP</u>	<u><u>C</u> <u>NP</u></u>
<u>Mobile Food Facility</u>	§ 102	P	<u> </u>
Montuary	§ 102	<u><u> </u></u>	<u><u> </u></u>
<u>Mottul y</u> <u>Motel</u>	$\frac{\underline{\$ \$ 102}}{\underline{\$ \$ 102,}}$ $\underline{202.2(a)}$	<u>NP</u>	<u><u><u>v</u></u> <u>NP</u></u>
<u>Storage, Self</u>	§ 102	С	С
<u>Storage, Sey</u> Tobacco Paraphernalia Store	<u>§ 102</u> <u>§ 102</u>	<u>C(6)</u> (7)	<u>C(6)</u> (7)
Non-Retail Sales and Service*	<u>§ 102</u>	<u>NP</u>	<u>NP</u>
Design Professional	§ 102	Р	Р
Internet Service Exchange Utility Installation Wireless	<u>§ 102</u> <u>§ 102</u> <u>§ 102</u>	<u><u>C</u> <u><u>C</u> <u>C</u></u></u>	<u><u>C</u> <u>C</u> <u>C</u></u>
<u>Wireless</u> Telecommunications	·		<u><u> </u></u>
<u>Services Facility</u>			
× NT - 4 1 - 1 - 1			
<u>* Not listed below.</u> (1) C required if not reces	and 2 fact		
(<u>1) C required if flot fectos</u> (<u>2) (1) P if in front; C if elsa</u> (<u>3) (2) C required for 15 or</u>	ewhere.		
(4 <u>) (3)</u> C required for 7 or r (4) (3) C required for 7 or r (5) (<u>4)</u> C required if located	nore persons.		ıd floor.
(6) <u>(5)</u> Must be located on c District of 40 feet or less, an	landmark site	e, and where the site is	within a Height and B
since the time of designation	<u>ı.</u>	umpurtum use nus law _j	<u>uny una commuousty</u>
(7) <u>(6)</u> NP above the second	<u>l floor.</u>		

1 SEC. 209.4. 206.4 RTO (Residential Transit Oriented) DISTRICTS. These dDistricts are 2 intended to recognize, protect, conserve, and enhance areas characterized by a mixture of 3 houses and apartment buildings, covering a range of densities and building forms. RTO and RTO-M Districts are composed of multi-family moderate-density areas, primarily areas 4 5 formerly designated RM and RH-3, and are well served within short walking distance, 6 generally less than one-quarter mile, of transit and neighborhood commercial areas. Transit 7 available on nearby streets is frequent and/or provides multiple lines serving different parts of 8 the City or region. Limited small-scale neighborhood-oriented retail and services is common 9 and permitted throughout the neighborhood on e<u>C</u>orner parcels Lots only to provide goods and services to residents within walking distance, but the districts are otherwise residential. Only 10 retail compatible with housing, generally those permitted in NC-1 Districts, is permitted and 11 12 auto-oriented uses are not permitted. Hours of operation are restricted and off-street parking 13 is not permitted for these very locally-oriented uses.

14 A fine-grain pattern of 25-foot to 35-foot building widths is prevalent, and structures 15 typically range from two to five stories in height. While some one- and two-family structures 16 are present, the character of the *dD*istrict is primarily of structures with three or more units of a 17 range of sizes and types suitable for a variety of households. Buildings are moderately scaled 18 and segmented, and units or groups of units have separate entrances directly from the street. The overall residential density is regulated by the permitted and required height, bulk, 19 20 setbacks, and open space of each parcel, along with residential design guidelines. Because of 21 the high availability of transit service and the proximity of retail and services within walking 22 distance, many households do not own cars; it is common that not every dD welling HU nit has

- 23
- 24
- 25

a parking space and overall off-street residential parking is limited. Open space is provided on
site, in the form of rear yards, decks, balconies, roof-decks, and courtyards, and is augmented
by nearby public parks, plazas, and enhanced streetscapes.

4

SEC. 206.5. RTO-M (Residential Transit-Oriented-Mission Neighborhood) District.

5 This district is intended to recognize, protect, conserve, and enhance areas characterized by a 6 mixture of houses and apartment buildings, covering a range of densities and building forms, in the 7 Mission District. The RTO-M district is composed of multi-family moderate-density areas, primarily 8 areas formerly designated RM and RH-3, and are well served within short walking distance, generally 9 less than one-quarter mile, of transit and neighborhood commercial areas. Transit available on nearby 10 Mission Street is frequent and/or provides multiple lines serving different parts of the city or region. Limited small-scale neighborhood-oriented retail and services is common and permitted throughout the 11 12 neighborhood on corner parcels only to provide goods and services to residents within walking 13 distance, but the districts are otherwise residential. Only retail compatible with housing, generally 14 those permitted in NC-1 Districts, is permitted and auto-oriented uses are not permitted. Hours of 15 operation are restricted and off-street parking is not permitted for these very locally-oriented uses. 16 A fine-grain pattern of 25-foot to 35-foot building widths is prevalent, and structures typically 17 range from two to five stories in height. While some one- and two-family structures are present, the 18 character of the district is primarily of structures with three or more units of a range of sizes and types

19 suitable for a variety of households. Buildings are moderately scaled and segmented, and units or

- 20 groups of units have separate entrances directly from the street. The overall residential density is
- 21 regulated by the permitted and required height, bulk, setbacks, and open space of each parcel, along
- 22 with residential design guidelines. Because of the high availability of transit service and the proximity
- 23
- 24
- 25

1 of retail and services within walking distance, many households do not own cars; it is common that not

2 every dwelling unit has a parking space, and overall off-street residential parking is limited. Open

3 space is provided on site, in the form of rear yards, decks, balconies, roof-decks, and courtyards, and is

- 4 *augmented by nearby public parks, plazas, and enhanced streetscapes.*
- 5

7

6

<u>Table 209.4</u> <u>ZONING CONTROL TABLE FOR RTO DISTRICTS</u>

1				
8	Zoning Category	<u>§ References</u>	<u>RTO</u>	<u>RTO-M</u>
0	BUILDING STANDARDS			
9	Massing and Setbacks			
10		88.102.105		
11	Height and Bulk Limits	<u>§§ 102, 105,</u> 106, 250—252,	Varies, See Height and referenced sections	nd Bulk Map and
11		$\frac{100, 230-232,}{260, 261, 270,}$	<u>rejerenceu sections</u>	
12		<u>271.</u>		
13	Front Building Setback	<u>§ 132</u>	Required. Based on	average of adjacent
15			properties or if subje	* * *
14				When front setback is based
4 5				es, in no case shall the
15		<u>ee 120 124</u>	required setback be g	
16	<u>Rear Yard</u>	<u>§§ 130, 134</u>	<u>45% of lot depth or a</u>	
-			<u>depth or 15 feet, whi</u>	ed, no less than 25% of lot chever is greater
17	Side Yard	§ 133	Not Required	chever is greater.
18	Residential Design	<u>§ 155</u> <u>§311</u>		ntial Design Guidelines.
10	Guidelines	<u>x511</u>	Other design guideling	
19	Guidennes			ning Commission may also
20			apply.	<u> </u>
20	Street Frontage and Public	<u>Realm</u>		
21	Front Setback Landscaping	<u>§ 132</u>	Required. At least 5	0% of Front Setback shall
22	and Permeability		-	<u>o increase storm-water</u>
<i></i>	<u>Requirements</u>		-	of Front Setback shall be
23			unpaved and devoted	<u>l to plant material.</u>

24

	Streetscape and Pedestrian	§138.1	Required				
1	<u>Improvements (Street Trees)</u>	<u>x100.1</u>	<u>nequirea</u>				
2							
3	Street Frontage	<u>§§ 144, 186,</u>	Controls of § 144 app	ply to residential frontages.			
4	<u>Requirements</u>	<u>231</u>	Additional controls a				
	Street Frontage, Parking	§ 155(r)	Commercial Uses per As specified in § 155				
5	and Loading access	<u>x 155(1)</u>	<u>As specified in § 155(r) certain streets and</u> districts are required to have "active				
6	<u>restrictions</u>			RTO Districts curb cuts			
7				nsit Preferential, Citywide			
			Pedestrian Network, Commercial Streets of	or official City bicycle			
8			routes or bicycle lane				
9	<u>Miscellaneous</u>						
10	Large project review	<u>§ 121.5</u>		nificant enlargement of			
			0 0	lots of 10,000 sq. ft. or			
11				ew public rights-of-way sites larger than 1/2 acre.			
12	Restriction of Lot Mergers	<u>§ 121.7</u>	· · ·	creating a lot greater than 5,000			
10			square feet requires Conditional Use				
13			authorization.				
14	<u>Planned Unit Development</u>	§ 304	С	С			
15	Awning	<u>§§ 136, 136.1</u>	<u>P(6)</u>	<u>P(6)</u>			
4.0	<u>Canopy or Marquee</u>	<u>§§ 136, 136.1</u>	<u>NP</u>	<u>NP</u>			
16	<u>Signs</u>	<u>§ 606</u>	As permitted by Secti				
17	Zoning Category	<u>§ References</u>	<u>RTO</u>	<u>RTO-M</u>			
40	<u>RESIDENTIAL STANDARI</u>	<u>DS AND USES</u>					
18	Development Standards						
19	<u>Usable Open Space [Per</u>	<u>§§ 135, 136</u>		eet if private, and 133			
20	<u>Dwelling Unit]</u>	00151 161	<u>square feet per dwell</u>	· ·			
	Parking Requirements	<u>§§ 151, 161</u>	None required. Maxim 151.1.	mum permitted per <u>s</u>			
21	Residential Conversion,	<u>§ 317</u>	<u><u> </u></u>	<u>C</u>			
22	Demolition, or Merger	······	_	-			
23	Dwelling Unit Division	<u>§ 207.8</u>	<u>P</u>	<u>P</u>			

1	Required Dwelling Unit Mix	<u>§ 207.6</u>	<u>No less than 40</u> percent of the total	<u>No less than 40 percent</u> of the total number of
2			number of proposed dwelling units shall	proposed dwelling units shall contain at least two
3			<u>contain at least</u>	<u>bedrooms; or no less</u>
4			<u>two bedrooms; or</u>	than 30 percent of the
5			<u>no less than 30</u> percent of the total	total number of proposed dwelling units shall
6			number of proposed dwelling units shall	<u>contain at least three</u> bedrooms.
7			<u>contain at least</u>	<u>bearooms.</u>
8			<u>three bedrooms.</u>	
9				
10				
11				
12				
13				
14				
15				
16				
17				
18				
19				
20				
21				
22				
23				
24				
25				

1				
2	<u>Use Characteristics</u>			
3	Single Room Occupancy	<u>§ 102</u>	<u>P</u>	<u>P</u>
3	Student Housing	<u>§ 102</u>	<u>P</u>	<u>P</u>
4	<u>Residential Uses</u>	1		
5	<u>Residential Density,</u> <u>Dwelling Units</u>	<u>§ 207</u>	<u>P up to one unit per</u> <u>600 square feet of</u>	<u>No density limit. Density</u> is regulated by the
6			lot area. C above,	permitted height and
7			<u>per criteria of</u> <u>§207(a)</u>	<u>bulk, and required</u> setbacks, exposure, and
8				open space of each
				<u>parcel, along with</u> <u>Residential Design</u>
9				Guidelines.
10	Senior Housing	<u>§§ 102, 202.2(f)</u>	<u>P up to twice the</u>	No density limit. Density
11			<u>number of dwelling</u> units otherwise	<u>is regulated by the</u> permitted height and
12			permitted as a	bulk, and required
			<u>principal use in the</u> district; C, density	<u>setbacks, exposure, and</u> open space of each
13			not limited by lot	parcel, along with
14			area, but by the	<u>Residential Design</u>
15			<u>applicable</u> <u>requirements and</u>	<u>Guidelines.</u>
			limitations	
16			<u>elsewhere in this</u>	
17			<u>Code, including but</u> <u>not limited to</u>	
18			height, bulk,	
19			<u>setbacks, open</u>	
			<u>space, exposure,</u> unit mix, and	
20			<u>relevant</u> <u>design</u>	
21			guidelines.	
22				
23				

- 24
- 25

1 2	<u>Residential Density, Group</u> <u>Housing</u>	<u>§ 208</u>	permitted height and	sity is regulated by the bulk, and required and open space of each		
2			parcel, along with Re Guidelines.			
	Homeless Shelter	<u>§§102, 208</u>	<u>P</u>	<u>P</u>		
4	Zoning Category	§ References	RTO	RTO-M		
5	NON-RESIDENTIAL STAN	DARDS AND US	ES			
6	Development Standards					
7 8	<u>Floor Area Ratio</u>	<u>§§ 102</u> . 9, 102.11<u>,</u> 123, 124	<u>1.8 to 1</u>	<u>1.8 to 1</u>		
0	Off-Street Parking	<u>\$§</u> 150, 151,	None required. Maxi	mum permitted per § 151.		
9		<u>161</u>	<u>1.</u>	<u> </u>		
10	Limited Corner Commercial Uses	<u>§ 231</u>	<u>P</u>	<u>P</u>		
11	Limited Commercial Uses	<u>§§ 186, 209</u>	<u> </u>	rming uses are permitted,		
10			•	ments of § 186. Limited		
12			Commercial Uses ma	•		
13			<u>permitted in historic buildings subject to §</u> 186.3.			
14	Agricultural Use Category					
	<u>Agricultural Uses*</u>	<u>§§ 102,</u>	<u>C</u>	<u>C</u>		
15		<u>202.2(c)</u>	D	D		
16	<u>Agriculture, Neighborhood</u>	<u>§§ 102,</u> 202.2(c)	<u>P</u>	<u>P</u>		
	Automotive Use Category	202.2(0)	<u> </u>			
17	Automotive Uses*	<u>§ 102</u>	<u>NP</u>	<u>NP</u>		
18	Parking Garage, Private	<u>§ 102</u>	<u>C</u>	<u>C</u>		
10	Entertainment, Arts and Rec					
19	Entertainment, Arts and	<u>§ 102</u>	<u>NP</u>	<u>NP</u>		
20	Recreation Uses* Open Recreation Area	§ 102	<u>C</u>	<u>C</u>		
21	Passive Outdoor Recreation	§ 102 § 102	<u>C</u> P	<u>P</u>		
۲ ا	Industrial Use Category	<u>,,</u>	<u> </u>	<u> </u>		
22	Industrial Uses *	<u>§ 102</u>	NP	NP		
23	Institutional Use Category					

	Institutional Uses*	§ 102	NP	NP							
1	Child Care Facility	<u>§ 102</u>	P(2)	$\frac{NT}{P(2)}$							
0	Community Facility	<u>§ 102</u>	$\underline{\underline{\Gamma}}$	$\frac{\Gamma(2)}{C}$							
2	Hospital	§ 102	$\frac{\underline{c}}{C}$	C							
3	Post-Secondary Ed.	<u>§ 102</u>	<u><u>c</u></u>	<u>c</u>							
-	Institution	<u>, 102</u>		<u> </u>							
4	Public Facilities	§ 102	Р	Р							
5	Religious Institution	<u>§ 102</u>	<u>C</u>	<u> </u>							
5	Residential Care Facility	<u>§ 102</u>	$\overline{P(3)}$	$\overline{P(3)}$							
6	<u>School</u>	<u>§ 102</u>	<u>C</u>	<u>C</u>							
-	Sales and Service Category										
7	Retail Sales and Service	<u>§ 102</u>	NP	<u>NP</u>							
8	<u>Uses*</u>										
	<u>Hotel</u>	<u>§ 102</u>	<u>C(4)</u>	<u>C(4)</u>							
9	<u>Mobile Food Facility</u>	<u>§ 102</u>	<u>P(5)</u>	<u>P(5)</u>							
10	<u>Mortuary</u>	<u>§ 102</u>	<u>C(6)</u>	<u>C(6)</u>							
10	Non-Retail Sales and	<u>§ 102</u>	<u>NP</u>	<u>NP</u>							
11	Service*										
	Utility and Infrastructure Us										
12	Utility and Infrastructure*	<u>§ 102</u>	<u>NP</u>	<u>NP</u>							
13	Internet Service Exchange	<u>§ 102</u>	<u>C</u>	<u>C</u>							
10	<u>Utility Installation</u>	<u>§ 102</u>	<u>C</u>	<u>C</u>							
14	<u>Wireless</u> Telecommunications	<u>§ 102</u>	<u>C</u>	<u>C</u>							
4.5	<u>Telecommunications</u> <u>Services</u> Facility										
15	* Not listed below										
16	· Noi listed below		-	-							
	(1) P for Limited Commerc	ial Uses per §13	6(a) and Limited Cor	ner Commercial Uses							
17	per §231, otherwise NP.										
18	(2) C for 15 or more childre	en.									
10	(3) C required for 7 or mor										
19	(4) C for 5 or fewer guest		of rooms; NP for 6 or	<u>more guest rooms</u>							
	(5) Use must be located on a parcel that contains a Hospital or a Post-Secondary										
20	Educational Institution, add										
21	(6) Must be located on a landmark site, and where the site is within a Height and Bulk										
	District of 40 feet or less, a		mbarium use has lav	vitully and continuously							
22	operated since the time of	<u>aesignation.</u>									
23											
24											
25											

1	SEC. 209. USES PERMITTED IN R DISTRICTS.
2	(a) The uses listed in Sections 209.1 through 209.9 are permitted in R Districts as indicated by
3	the following symbols in the respective columns for each district:
4	P: Permitted as a principal use in this district.
5	C: Subject to approval by the City Planning Commission as a conditional use in this district
6	as provided in Section 303 of this Code.
7	
8	NA: This listing not applicable to this district, as the same use is listed subsequently for the
9	District with fewer restrictions.
10	Blank Space: Not permitted in this district.
11	(b) The Section titles are intended only as an aid to use of this Code and are not binding as to
12	interpretation of these Sections. Uses listed in this table shall not include any use specifically listed
13	elsewhere in the table.
14	(c) Determinations as to the classification of uses not specifically listed shall be made in the
15	manner indicated in Sections 202 and 307(a) of this Code.
16	
17	(d) References should be made to Sections 204 through 204.5 for regulations pertaining to
18	accessory uses permitted for principal and conditional uses listed in Sections 209.1 through 209.9.
19	(e) Reference should also be made to the other Articles of this Code containing provisions
20	relating to definitions, off-street parking and loading dimensions, areas and open spaces,
21	nonconforming uses, height and bulk districts, signs, historic preservation, and other factors affecting
22	the development and alteration of properties in these use Districts.
23	
24	
25	

Supervisor Wiener BOARD OF SUPERVISORS

(f) Reference should be made to Section 249.1 for provisions pertaining to uses in the Folsom

2 *and Main Residential/Commercial Special Use District.*

3	SEC	- 2 (9 <u>.1.</u>	ענ	VF		NG	S								
4		. 20						<u> </u>			D					
5	RH	RH	RH	RH	<u>r</u>				R	<u>RT</u>				R C	R	
6	-1	-1	-	-2	H	M	M	М		θ	θ	ϵ	C	3	C-4	
7	(D)		1(S)	-	-3	-1	-2	-3	-4		- <u>M</u>	-1	2			
8		T	1	T				•	T	1	T		•	T		
9																SEC. 209.1. DWELLINGS.
10																(a) One-family dwelling having side
11	₽	NA	NA	NA	NA	NA	NA	NA	NA	NA	NA	NA	NA	NA	NA	yards as required by Section 133 of this
12																Code.
13		₽	₽	₽	₽	₽	₽	₽	₽	₽	₽	₽	₽	₽	₽	(b) Other one family dwelling.
14																(c) Two family dwelling with the second
15			₽	NA	NA	NA	NA	NA	NA	NA	NA	NA	NA	NA	NA	dwelling unit limited to 600 square feet
16																of net floor area.
17				₽	₽	₽	₽	₽	₽	₽	₽	₽	₽	₽	₽	(d) Other two family dwelling.
18					₽	₽	₽	₽	₽	₽	₽	₽	₽	₽	₽	(e) Three-family dwelling.
19																- (f) Dwelling at a density ratio up to one
20																dwelling unit for each 3,000 square feet
21		ϵ	C	NA	NA	NA	NA	NA	NA	NA	NA	NA	NA	NA	NA	of lot area, but no more than three
22																
23																dwelling units per lot, if authorized as a

25

24

		1			-		1			1	-	1	1	1	
1															conditional use by the City Planning
2															Commission.
3															(g) Dwelling at a density ratio up to one
4															dwelling unit for each 1,500 square feet
5			e	NA	of lot area, if authorized as a										
6															conditional use by the City Planning
7															Commission.
8															(h) Dwelling at a density ratio up to one
9															dwelling unit for each 1,000 square feet
10				C	NA	of lot area, if authorized as a									
11															conditional use by the City Planning
12															Commission.
13															(i) Dwelling at a density ratio not
14					₽	NA	NA	NA	NA	NA	₽	NA	NA	NA	exceeding one dwelling unit for each
15															800 square feet of lot area.
16 17															(j) Dwelling at a density ratio not
18						₽	NA	NA	₽	₽		₽	NA	NA	exceeding one dwelling unit for each
19															600 square feet of lot area.
20															(k) Dwelling at a density ratio not
20							₽	NA	e	₽			₽	NA	exceeding one dwelling unit for each
22															400 square feet of lot area.
23											1	L			
_0															

						-	-	-		T	-	-	-	-		
1																(1) Dwelling at a density ratio not
2																exceeding one dwelling unit for each
3																200 square feet of lot area; provided,
4																that for purposes of this calculation a
5																dwelling unit in these districts
6									₽	e	₽				₽	containing no more than 500 square
7																feet of net floor area and consisting of
8																not more than one habitable room in
9																addition to a kitchen and a bathroom
10																may be counted as equal to 34 of a
11																dwelling unit.
12																(m) Dwelling specifically designed for
13																and occupied by senior citizens, as
14																defined in Section 102.6.1 and meeting
15		D	D	D	D	D	D		D	D	D					all of the requirements of that Section,
16	₽	₽	₽	₽	₽	₽	₽	₽	₽	₽	₽	₽	₽	₽	₽	at a density ratio or number of dwelling
17																units not exceeding twice the number of
18																dwelling units otherwise permitted
19																above as a principal use in the district.
20																(n) Dwelling at a density not limited by
21										ϵ	₽					lot area, but by the applicable
22																requirements and limitations elsewhere
23	L	1	<u> </u>	I	1	1	<u>I</u>	I	1		1	<u> </u>	1	1	<u> </u>	1
24																

1		 	 	-	-	-	
1							in this Code, including but not limited
2							to height, bulk, setbacks, open space,
3							exposure, and unit mix, as well as by
4							the Residential Design Guidelines and
5							other applicable design guidelines,
6							applicable elements and area plans of
7							the General Plan, and design review by
8							the Planning Department. In lieu of the
9							conditions of Section 303, the Planning
10							Commission shall affirmatively find all
11							of the following: (1) the proposed
12							project has a physical design and
13							articulation compatible with the
14							character of surrounding structures, (2)
15							that the proposed accessory parking
16							does not exceed that amount principally
17							permitted under Section 151.1 without
18							Conditional Use, and (3) the project
19							meets all the minimum Code
20							requirements without variance for
21							usable open space, exposure, rear yards
22							and setbacks.
23							

		-		-	_	_		-		-	-	-	-	-	1	
1																(o) Dwelling specifically designed for
2																and occupied by senior citizens, as
3																defined in Section 102.6.1 and meeting
4																all of the requirements of that Section
5	G	G	G					G			G	0		G	G	except for 102.6.1(b)(4) related to
6	E	E	E	ϵ	c	C	e	e	e	ϵ	C	ϵ	e	C	E	location, at a density ratio or number of
7																dwelling units not exceeding twice the
8																number of dwelling units otherwise
9																permitted above as a principal use in
10																the district.
11	SE() <u>9.2</u>	2. <i>O</i> 2	TH	ER	HO	USI	ING	•						
12	RH-		<u>RH</u>			DI					DE				DG	
13	1	RH	-1					RM		RTC					RC	
14	(D)	-1	(S)	-2	-3	-1	-2	-3	-4		- <i>M</i>	-1	-2	-3	-4	
15	L												1			
16																SEC. 209.2. OTHER HOUSING.
17													-			-
18																(a) Group housing, boarding:
19																Providing lodging or both meals and
20				ϵ	C	₽	₽	₽	₽	₽	₽	₽	₽	₽	₽	lodging, without individual cooking
21																facilities, by prearrangement for a week
22																or more at a time and housing six or
~~																
23																more persons in a space not defined by

			-		-		-				-			
1														this Code as a dwelling unit. Such
2														group housing shall include but not
3														necessarily be limited to a
4														boardinghouse, guesthouse, rooming
5														house, lodging house, residence club,
6														commune, fraternity and sorority house
7														but shall not include group housing for
8														religious orders or group housing for
9														medical and educational institutions,
10														whether on a separate lot or part of an
11														institution, as defined and regulated by
12														this Code. The density limitations for
13														group housing, by district, shall be as
14														set forth in Section 208 of this Code.
15														(b) Group housing, religious orders:
16														Providing lodging or both meals and
17														lodging, without individual cooking
18		G	G	D	D		D	D				D	5	facilities, by prearrangement for a week
19		C	C	₽	₽	₽	₽	₽	₽	₽	₽	₽	₽	or more at a time and housing six or
20														more persons in a space not defined by
21														this Code as a dwelling unit, where
22														such housing is for members of a
23	 -		•		•	-	•	-				•		·
24														

	 r	- 1				-	r	1	r	r	T	1	-			
1																religious order calling for collective
2																work or worship and is not defined as,
3																or on the same lot as, a religious
4																institution as defined and regulated by
5																Section 209.3(j) of this Code. Such
6																housing shall include but not
7																necessarily be limited to a monastery,
8																nunnery, convent and ashram. The
9																density limitations for group housing,
10																by district, shall be as set forth in
11																Section 208 of this Code.
12																(c) Group housing, medical and
13																educational institutions: Providing
14																lodging or both meals and lodging,
15																without individual cooking facilities, by
16																prearrangement for a week or more at
17			C	C	\boldsymbol{C}	C	ϵ	ϵ	C	e	c	c	C	•	C	a time and housing six or more persons
18																in a space not defined by this Code as a
19																dwelling unit, where such facility is
20																affiliated with and operated by a
21																medical or educational institution as
22																defined and regulated by Sections
23																
24																

	-								-					T	
1															209.3(a), (g), (h) and (i) of this Code
2															but not located on the same lot as such
3															institution and not used for inpatient
4															care. Such housing shall meet the
5															applicable provisions of Section 304.5
6															of this Code concerning institutional
7															master plans. The density limitations
8															for group housing, by district, shall be
9															as set forth in Section 208 of this Code.
10															(d) Hotel, inn or hostel containing no
11															more than five rooms or suites of
12															rooms, none with individual cooking
13															facilities, which are offered for
14			G	G	G	G	G	G	a	G		G	G		compensation and are primarily for the
15			C	C	C	C	C	C	c	C	C	C	c	E	accommodation of transient overnight
16															guests. A hotel, inn or hostel shall not
17															include a motel as defined and
18															regulated by Section 216(c) of this
19															Code.
20															(e) Hotel, inn or hostel as specified in
21											e	ϵ	e	ϵ	Subsection 209.2(d) above but with six
22															or more guestrooms or suites.
23								•							·
24															

- 24
- 25

1	SE	<u>C. 2</u>	09.3	8. <i>H</i>	NS7	IT	UTI	ON.	S.		1	1	1	T	1	1
2	RH	RH	RH	RH			R	R	R	<u>RT</u>	RT	PC	PC	RC-		
3	4	. 1	-1		лн _3	<u>M</u> -	<u>M</u>	<u>M</u>	<u>M</u> -	θ	0-			ле- 3	<u>RC-</u> 4	
4	(D)		(S)	-2-	5	ł	2	3	4		M		-2-	5		
5																
6																SEC. 209.3. INSTITUTIONS.
7																(a) Hospital, medical center or other
8																medical institution which includes
9																facilities for inpatient or outpatient
10																medical care and may also include
11																medical offices, clinics, laboratories,
12	E	ϵ	ϵ	ϵ	ϵ	e	ϵ	ϵ	c	e	C	ϵ	ϵ	e	e	and employee or student dormitories
13																and other housing, operated by and
14																affiliated with the institution, which
15																<i>institution has met the applicable</i>
16																provisions of Section 304.5 of this Code
17																<i>concerning institutional master plans.</i>
18																(b) Residential care facility providing
19																lodging, board and care for a period of
20	₽	P	₽	P	Þ	Þ	₽	Þ	<u>p</u>	₽	₽	P	₽	D	₽	24 hours or more to six or fewer
21	1	1	1	1	1	1	1	1	1	1	1	1	1	1	1	persons in need of specialized aid by
22																personnel licensed by the State of
23																personner mensed by me share of
24																

												-	-		-	
1																California. Such facility shall display
2																nothing on or near the facility which
3																gives an outward indication of the
4																nature of the occupancy except for a
5																sign as permitted by Article 6 of this
6																Code, shall not provide outpatient
7																services and shall be located in a
8																structure which remains residential in
9																character. Such facilities shall include
10																but not necessarily be limited to a
11																board and care home, family care
12																home, long-term nursery, orphanage,
13																rest home or home for the treatment of
14																addictive, contagious or other diseases
15																or psychological disorders.
16																(c) Residential care facility meeting all
17																applicable requirements of Subsection
18	\boldsymbol{C}	ϵ	c	\boldsymbol{C}	\boldsymbol{C}	\boldsymbol{C}	\boldsymbol{C}	\boldsymbol{C}	\boldsymbol{C}	c	\boldsymbol{C}	C	C	c	C	209.3(b) above but providing lodging,
19																board and care as specified therein to
20																seven or more persons.
21												G	G	G	G	(d) Social service or philanthropic
22												£	ϵ	ϵ	ϵ	facility providing assistance of a
23																

		1	1	r		1	1	1	1		1	1	1	1	-	
1																charitable or public service nature and
2																not of a profitmaking or commercial
3																nature. (With respect to RC Districts,
4																see also Section 209.9(d).)
5																(e) Child care facility providing less
6																than 24 hour care for 14 or fewer
7																children by licensed personnel and
8	₽	₽	₽	₽	₽	₽	₽	₽	₽	₽	₽	₽	₽	₽	₽	meeting the open space and other
9																requirements of the State of California
10																and other authorities.
11																(f) Child-care facility providing less
12																than 24-hour care for 15 or more
13																children by licensed personnel and
14																meeting the open-space and other
15	E	ϵ	ϵ	ϵ	C	C	E	c	C	C	ϵ	£	C	C	ϵ	requirements of the State of California
16																and other authorities. (With respect to
17																RC Districts, see also Section
18																209.9(d).)
19																(g) Elementary school, either public or
20																private. Such institution may include
21	ϵ	ϵ	ϵ	ϵ	C	C	E	c	ϵ	C	E	C	C	C	ϵ	employee or student dormitories and
22																other housing operated by and
23													•		•	·

		-	1	1	r –					r	1	1	T	1	1	
1																affiliated with the institution. (With
2																respect to RC Districts, see also Section
3																209.9(d).)
4																(h) Secondary school, either public or
5																private, other than a school having
6																industrial arts as its primary course of
7																study. Such institution may include
8	ϵ	\boldsymbol{c}	c	ϵ	\boldsymbol{c}	\boldsymbol{c}	c	C	c	C	C	\boldsymbol{c}	c	C	C	employee or student dormitories and
9																other housing operated by and
10																affiliated with the institution. (With
11																respect to RC Districts, see also Section
12																209.9(d).)
13																(i) Post secondary educational
14																institution for the purposes of
15																academic, professional, business or fine
16																arts education, which institution has
17						_	-		_							met the applicable provisions of Section
18	ϵ	ϵ	£	ϵ	ϵ	ϵ	c	£	c	C	E	£	C	C	ϵ	304.5 of this Code concerning
19																institutional master plans. Such
20																institution may include employee or
21																student dormitories and other housing
22																operated by and affiliated with the
23					•									•	•	·
24																

		r	T	1	1	r	1	1	1	-	-	T	1	T	1	
1																institution. Such institution shall not
2																have industrial arts as its primary
3																course of study.
4																(j) Church or other religious institution
5																which has a tax exempt status as a
6																religious institution granted by the
7																United States Government, and which
8																institution is used primarily for
9																collective worship or ritual or
10	ϵ	c	ϵ	C	\boldsymbol{c}	C	C	C	c	C	C	C	c	C	C	observance of common religious
11																beliefs. Such institution may include, on
12																the same lot, the housing of persons
13																who engage in supportive activity for
14																the institution. (With respect to RC
15																Districts, see also Section 209.9(d).)
16																(k) Medical cannabis dispensary as
17																defined by Section 3301(f) of the San
18																Francisco Health Code.
19												₽	₽	₽	₽	(a) Requirements. MCDs must meet the
20																following requirements:
21																-1. the parcel containing the MCD
22																cannot located within 1,000 feet from a
23	<u>.</u>		1	<u>.</u>		1		<u>.</u>		<u>.</u>	1	1				

1						parcel containing:
2						a. a public or private elementary or
3						secondary school and
4						b. a community facility and/or
5						recreation center that primarily serves
6						persons under 18 years of age; and
7						-2. the MCD is not located on the
8						same parcel as a facility providing
9						substance abuse services that is
10						licensed or certified by the State of
11						California or funded by the Department
12						of Public Health;
13						
14						the premises for on or off-site
15						consumption;
16						-4. if medical cannabis is smoked on
17						the premises the dispensary shall
18						provide adequate ventilation within the
19						structure such that the doors and
20						windows are not left open for such
21						purposes, resulting in odor emission
22						from the premises;
23						
24						

	 	 	 	-		-		 •	
1									<u>5. in addition to these requirements,</u>
2									an MCD must meet all of the
3									requirements in Article 33 of the San
4									Francisco Health Code.
5									(b) Application and Referral Process.
6									The Department of Public Health is the
7									lead agency for regulating MCDs.
8									Final City permits are issued by the
9									Department of Public Health. No
10									dispensary may open without final
11									authorization from the Department of
12									Public Health. The Planning
13									Department will review an application
14									for a Medical Cannabis Dispensary
15									only upon receipt of (1) a valid referral
16									from the Department of Public Health
17									pursuant to DPH Code Section 3304
18									and 3305; (2) supplemental application
19									materials designated by the Planning
20									Department; and (3) a building permit
21									application.
22									(c) Notice. Once the Department has
23									
24									

1						determined that the application is
2						complete, a 30-day notice of
3						application shall be mailed to owners
4						and occupants within a 300 foot radius
5						of the subject property. Notice shall be
6						posted on the project site for no less
7						than 30 days.
8						(d) Hearing. A Mandatory
9						Discretionary Review hearing will be
10						scheduled at the Planning Commission,
11						which may choose to exercise its
12						discretionary review powers and
13						disapprove, modify, or approve the
14						dispensary.
15						(e) Signage. Signage for the medical
16						cannabis dispensary shall be limited to
17						one wall sign not to exceed ten square
18						feet in area, and one identifying sign
19						not to exceed two square feet in area;
20						such signs shall not be directly
21						illuminated. Any wall sign, or the
22						identifying sign if the medical cannabis
23						
24						

- 24
- 25

	 -	 	-	 	-	 -	
1							dispensary has no exterior wall sign,
2							shall include the following language:
3							"Only individuals with legally
4							recognized Medical Cannabis
5							Identification Cards or a verifiable,
6							written recommendation from a
7							physician for medical cannabis may
8							obtain cannabis from medical cannabis
9							dispensaries." The required text shall
10							be a minimum of two inches in height.
11							-(f) If an MCD closes for a duration
12							longer than 18 months or if the MCD's
13							license is revoked by DPH pursuant to
14							Health Code Section 3315, the MCD
15							will be considered abandoned and any
16							Planning Commission authorization for
17							the parcel shall be null and void.
18							-(g) Any permit issued for a medical
19							cannabis dispensary shall contain the
20							following statement in bold-face type:
21							"Issuance of this permit by the City and
22							County of San Francisco is not
23							
24							

			T	T	-	•	r	T				-	-	-	r —	· · · · · · · · · · · · · · · · · · ·
1																intended to and does not authorize the
2																violation of State or Federal law."
3	<u>SE</u>	C. 2	09. 4	1C	OM	IM	U NI	TY.	FAC		TIE;	s.				
4	RH		RH				R	R		DT	RT	DG		DG		
5	-1	RH	-1	RH			<i>M-</i>	M-	М-	RT	0-			RC-	RC-4	
6	(D)	-1	(S)	-2	-3	1	2	3	4	Θ	M	-1	-2	3		
7						8										
8																SEC. 209.4. COMMUNITY
9																FACILITIES.
10																(a) Community clubhouse,
11																<i>neighborhood center, community</i>
12																cultural center or other community
13																
14																facility not publicly owned but open for
15																public use, in which the chief activity is
16				_				_	_	_	_					not carried on as a gainful business
17	${\boldsymbol{c}}$	£	c	c	c	C	C	c	C	C	C	c	C	C	ϵ	and whose chief function is the
18																gathering of persons from the
19																immediate neighborhood in a structure
20																for the purposes of recreation, culture,
21																social interaction or education other
22																than that regulated by Section 209.3 of
23																this Code. (With respect to RC
23 24																
24																

		1	1	r	1	r	r	1	1	1	T	T	1	1	1	
1																Districts, see also Section 209.9(d).)
2																(b) Private lodge, private clubhouse,
3																private recreational facility or
4																community facility other than as
5												c	ϵ	C	C	specified in Subsection 209.4(a) above,
6																and which is not operated as a gainful
7																business. (With respect to RC Districts,
8																see also Section 209.9(d).)
9																
10	<u>SE</u> (<u>C. 2</u>	09.5	5. 0	PE	N R	EC	RE.∕	4 <i>TI</i>	ON 4	4 <i>ND</i>		BA	NA(<u>GRICU</u>	LTURE.
11	RH	RH	RH	RH			R	R	R	<u>RT</u>	<u>RT</u>	PC	PC	RC-		
12	4	1	-1		<u></u>	<i>M</i> -	<i>M</i> -	<i>M</i> -	М-		0-		- <u>2</u>	2	<u>RC-4</u>	
13	(D)	-+	(S)	-2		1	2	3	4	Θ	M	-1	-2	Э		
14																SEC. 209.5. OPEN RECREATION
15																AND URBAN AGRICULTURE.
16																(a) Open recreation area not publicly
17																owned which is not screened from
18																public view, has no structures other
19	ϵ	ϵ	ϵ	ϵ	e	ϵ	ϵ	ϵ	e	ϵ	ϵ	₽	₽	₽	₽	than those necessary and incidental to
20																the open land use, is not operated as a
21																gainful business and is devoted to
22																outdoor recreation such as golf, tennis
23							<u> </u>				<u> </u>	1	I	<u> </u>		
24																

	-									-						
1																or riding.
2																(b) Open space used for passive
3																recreational purposes which is not
4																publicly owned and is not screened
5																from public view, has no structures
6																other than those necessary and
7																incidental to the open land use, is not
8	₽	₽	₽	₽	₽	₽	₽	₽	₽	₽	₽	₽	₽	₽	₽	served by vehicles other than normal
9																maintenance equipment, and has no
10																retail or wholesale sales on the
11																premises. Such open space may include
12																but not necessarily be limited to a park,
13																playground, rest area.
14	ϵ	e	c	e	e	e	e	e	e	e	e	e	e	C	e	(c) Greenhouse.
15	<u> </u>															
16	₽	₽	₽	₽	₽	₽	₽	₽	₽	₽	₽	₽	₽	₽	₽	(d) Neighborhood Agriculture.
17	ϵ	ϵ	ϵ	ϵ	e	ϵ	ϵ	ϵ	e	E	e	ϵ	ϵ	E	ϵ	-(e) Large-Scale Urban Agriculture.
18	<u>SE</u>	<u>C. 2</u>	09.6	5. P	UB	LIC	F <i>F A</i>	CH		IES .	AND) <i>U</i> 7		TIE	S.	
19	RH		RH		וזמ		R	R	R	דת	RT	DC				
20	-1	RH	-1	RH		<i>M</i> -	М-	М-	<i>M</i> -	RT	<i>0</i> -			RC-	<u>RC-4</u>	
21	(D)	-1	(S)	-2	->	1	2	3	4	Θ	M	-1	-2	3		
22																
23																
24																
25																

1 2 3 4																SEC. 209.6. PUBLIC FACILITIES AND UTILITIES. (a) Public structure or use of a
5 6 7 8	₽	₽	₽	₽	₽	₽	₽	₽	₽	₽	₽	₽	₽	₽	₽	nonindustrial character, when in conformity with the Master Plan. Such structure or use shall not include a storage yard, incinerator, machine shop, garage or similar use.
9 10 11 12 13 14 15 16	¢	c	e	¢	¢	e	¢	£	e	¢	¢	¢	c	¢	¢	(b) Utility installation, including butnot necessarily limited to water, gas,electric,transportationorcommunicationsutilities,orpublicservicefacility,exceptasstatedinSection209.6(c),providedthatoperatingrequirementsnecessitateplacement at this location.
 17 18 19 20 21 22 23 	e	C	C	e	e	¢	e	¢	¢	e	¢	E	C	e	¢	(c) Utility Installation that is anInternet Services Exchange defined as alocation that contains any of thefollowing uses (excluding anycommercial wireless transmitting,receiving or relay facility described in

		_						-	r					1	
1															Sections 227(h) and 227(i)): switching
2															equipment (whether wireline or
3															wireless) that joins or connects
4															occupants, customers or subscribers to
5															enable customers or subscribers to
6															transmit data, voice or video signals to
7															each other; one or more computer
8															systems and related equipment used to
9															build, maintain or process data, voice
10															or video signals and provide other data
11															processing services; or a group of
12															network servers.
13	SEC.	<u>209. /</u>	7. V	'EH	ICI	LE S	STO	RA	GE /	1ND	AC	CE	SS.		
14	RH	RH	r		R	R	R	R		<u>RT</u>					
15		₽ 	RH			<u>M</u>	<u>M</u>		<u>RT</u>	0-		RC	RC-	<u>RC-4</u>	
16	(D)	(S)	-2	3			<u>3</u>		0	M	-1	-2	3		
17			1					1							1
18															SEC. 209.7. VEHICLE STORAGE
19															AND ACCESS.
20															
21													_		(a) Community garage, confined to the
22	$\epsilon \epsilon$	ϵ	ϵ	ϵ	ϵ	ϵ	ϵ	ϵ	NP	NP	ϵ	ϵ	ϵ	ϵ	storage of private passenger
23															automobiles of residents of the
24															
25															

Supervisor Wiener BOARD OF SUPERVISORS

		r –									1	1		1	1	
1																immediate vicinity, and meeting the
2																requirements of Article 1.5 of this
3																Code.
4																(b) Shared community garage, confined
5																to the storage of private passenger
6																automobiles of residents of the
7	NA	NA	NA	NA	NA	NA	NA	NA	NA	C	C	NA	NA	NA	NA	immediate vicinity, and meeting the
8																siting and design requirements of
9																Section 155(r) and 144., and the car
10																share requirements of Section 166.
11																(c) Access driveway to property in C or
12																M District, or to property in an R
13																District in which the permitted dwelling
14																unit density is greater than that
15																permitted in the district where the
16																driveway is located, provided that a
17	ϵ	ϵ	ϵ	ϵ	ϵ	ϵ	£	ϵ	ϵ	ϵ	ϵ	₽	₽	₽	₽	solid fence, solid wall, or compact
18																evergreen hedge, not less than six feet
19																in height, is maintained along such
20																driveway to screen it from any
21																adjoining lot in any R District. Such
22																driveway shall meet the applicable
23	L	1	1							<u> </u>]	<u> </u>		<u> </u>	1	
24																

			-							-	_		-	1	
1															requirements of Article 1.5 of this
2															Code.
3															(d) Off street parking facility to serve a
4															use permitted in any R District, when
5															such parking is not classified as
6															accessory parking for such use, under
7															the provisions of Section 204.5 of this
8															Code, in terms of its location and
9															amount. Such parking shall meet,
10															where applicable, the requirements of
11															Section 156 for parking lots, Section
12		C	C	C	C	C	C	C	C	C	C	C	C	C	159 for parking not on the same lot as
13	$\epsilon \epsilon$	C	C	C	C	£	C	C	\boldsymbol{c}	\boldsymbol{c}	\boldsymbol{c}	C	\boldsymbol{c}	C	the building or use served, and the
14															other provisions of Article 1.5 of this
15															Code. In considering any application
16															for a conditional use for such parking
17															where the amount of parking provided
18															exceeds the amount classified as
19															accessory parking in Section 204.5, the
20															Planning Commission shall consider
21															the criteria set forth in Section 157 of
22															this Code. In RTO Districts, such
23	_	_	_	_	_		_	_							
24															
~ -															

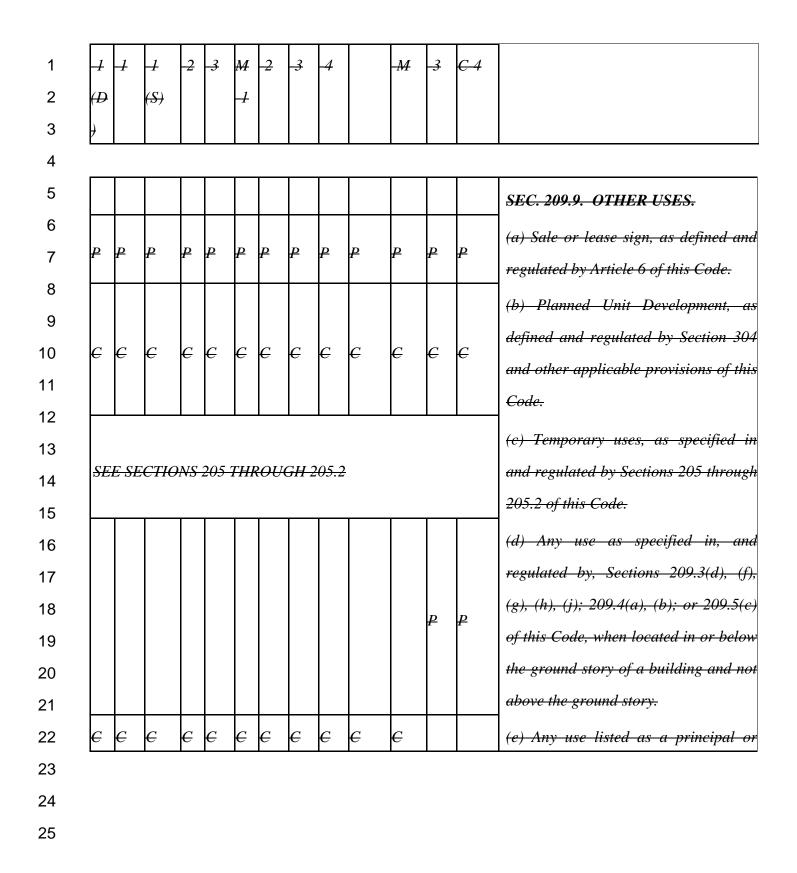
1 2 3 4 5 6									₽	₽						parking shall also be subject to criteria and requirements of Sections 158.1, 144, and 155(r). (e) Off street car share parking spaces for car sharing vehicles, whether required or not, meeting the standards
7 8																of Section 166.
9				<u>-CO</u>	MM.				TAB	LISE	IM	IEN'	<u>TS I</u> 	N R	DIS	TRICTS.
10	RH	RH	-	RH	I RH			R	<u>RM</u>		ł	RTO	RC	RC	<u>'</u>	
11	- 1	-1	- 	-2	-3	M			-4	<u>RTO</u>		M	-3	-4		
12	(D)	1	(S)			-1	-2	-3								
13				Т		T	Π									
14																SEC.209.8. COMMERCIAL
15				+	+	+			_			Τ	<u> </u>			ESTABLISHMENTS.
16																(a) Except for massage establishments
17																as noted in Section 218.1, retail,
18																personal service or other commercial
19													₽	₽	2	establishment is permitted as a principal
20																use on the ground floor or below of a
21																building if permitted as a principal use
22																on the ground floor in an NC 3 District,
23																
24																

	 	 		-			1	1	1
1									unless otherwise specified in this Code.
2									(b) Except for massage establishments
3									as noted in Section 218.1, retail,
4									personal service or other commercial
5									^ establishment is permitted as a
6							C	e	<i>conditional use on the ground floor or</i>
7									below of a building if permitted as a
8									conditional use on the ground floor in
9									an NC-3 District, unless otherwise
10									specified in this Code.
11									
12									(c) Except for massage establishments
13									as noted in Section 218.1, retail,
14									personal service or other commercial
15							C	C	establishment is permitted as a
16							ϵ	ϵ	conditional use above the ground floor
17									of a building if permitted as a principal
18									or conditional use on the ground floor
19									in an NC-3 District, unless otherwise
20									specified in this Code.
21							ϵ	ϵ	-(d) Formula Retail Use, as defined in
22							Ĩ	Ũ	Section 703.3(b) of this Code.
23									
24									

- _ _
- 25

	—					1	r		T	1	1	r	1	
1														(e) Any use meeting the standards and
2								D	D	D	D			limitations set forth in Section 231:
3								₽	₽	₽	₽			Limited Corner Commercial Uses in
4														RTO Districts.
5														(f) Non residential use exceeding 6,000
6												E	£	gross square feet.
7														(g) Liquor Store on the ground floor, as
8												ת	ת	
9												₽	₽	defined in Section 790.55 of this Code,
10														unless otherwise specified in this Code.
11														-(h) Drive-up Facility, as defined in
12														Section 790.30 of this Code.
13														(i) Walk-up Facility, as defined in
14														Section 790.140 of this Code, is
15												₽	₽	permitted as a principle use on the
16														ground floor if recessed 3 feet; requires
17														a conditional use if not recessed.
18														(j) Outdoor Activity Area, as defined in
19												₽	₽	Section 790.70 of this Code, if in front;
20														requires a conditional use if elsewhere.
21	SEC	7. 20	9.9. (OTE	IER	US	ES.		l			J		
22		RH			RH			DM	DМ	RTO	RTO	PC	D	
23	NH	NII	NII	кĦ	КП	A	<i>₩</i>	N/VI	NW	NIU	NIU	nt	A	
24														
25														

Supervisor Wiener **BOARD OF SUPERVISORS**



I										1	1	T	1	
1														conditional use permitted on the
2														ground floor in an NC-1 District, when
3														located in a structure on a landmark
4														site designated pursuant to Article 10
5														of this Code, provided that no
6														Conditional Use shall be authorized
7														under this provision unless (1) such
8														authorization conforms to the
9														applicable provisions of Section 303 of
10														this Code and (2) the specific use so
11														authorized is essential to the feasibility
12														of retaining and preserving the
13														landmark.
14												₽	₽	(g) Arts activities except those uses
15												F	F	subject to Sections 209.3(d) or (h).
16														(h) Mortuary and columbarium uses
17														located on a landmark site, and where
18														the site is within a Height and Bulk
19	e	e	C	ϵ	e	ϵ	e	e	e	e	ϵ	ϵ	ϵ	District of 40 feet or less, and where a
20														columbarium use has lawfully and
21														continuously operated since the time of
22														designation. "Columbarium use" shall
23				1						1	1	1	1	L

1							be defined as a use which provides for
2							the storage of cremated remains in
3							niches.
4							

5 **SEC. 209.10.** RESERVED.

6 SEC. 210.1. C-1 DISTRICTS: NEIGHBORHOOD SHOPPING.

7 These districts are intended for the supplying of retail goods and personal services at 8 convenient locations to meet the frequent and recurring needs of nearby residents. These districts are 9 usually surrounded by residential areas of relatively low density of development, often in outlying areas 10 of the City, and the size and use of commercial buildings in these districts are intended to be consistent 11 with those residential densities. Close concentrations of complementary commercial uses are 12 encouraged, with minimum interruption by open uses and nonretail enterprises.

13 210.2. 210.1. C-2 DISTRICTS: COMMUNITY BUSINESS.

These districts serve several functions. On a larger scale than the C-1 Districts, tThey 14 provide convenience goods and services to +R esidential areas of the City, both in outlying 15 sections and in closer-in, more densely built communities. In addition, some C-2 Districts 16 provide comparison shopping goods and services on a general or specialized basis to a 17 Citywide or a regional market area, complementing the main area for such types of trade in 18 downtown San Francisco. The extent of these districts varies from smaller clusters of stores to 19 larger concentrated areas, including both shopping centers and strip developments along 20 major thoroughfares, and in each case the character and intensity of commercial development 21 are intended to be consistent with the character of other uses in the adjacent areas. In C-2 22

- 23
- 24
- 25

1 Districts, the emphasis is upon compatible retail uses, but a wider variety of goods and 2 services is included to suit the longer-term needs of customers and greater latitude is given

3 for the provision of automobile-oriented uses.

Table 210.1

ZONING CONTROL TABLE FOR C-2 DISTRICTS

6			
7	Zoning Category	<u>§ References</u>	<u>C-2</u>
1	BUILDING STANDARDS		
8	Massing and Setbacks		
9	Height and Bulk Limits	<u>§§ 102, 105, 106,</u> <u>132.1, 250—252,</u> 260, 270, 271	<u>Generally 40-X. Additional Height Limits of § 261</u> apply. See Height and Bulk District Maps
10		<u>260, 270, 271,</u> <u>295.</u>	
11			
12	<u>Floor Area Ratio</u>	<u>§§ 102</u> .9, 102.11, <u>123, 124</u>	Basic FAR limit is 3.6 to 1. For a lot that is nearer to an RM-4 or RC-4 District than to any other R
13			District, the FAR is 4.8 to 1 For a lot that is nearer to a C-3 District than to any R District the FAR is
14			<u>10.0 to 1. FAR in the Waterfront and Washington-</u> Broadway Special Use Districts is 5 to 1.
15	Front, Rear, and Side	<u>§§ 132, 130,133,</u>	See Residential Standards
16	<u>Setbacks</u>	<u>134</u>	
10	Street Frontage and Public	<u>Realm</u>	
17	<u>Streetscape and Pedestrian</u> <u>Improvements (Street</u>	<u>§138.1</u>	<u>Required</u>
18	<u>Trees)</u>		
19	Street Frontage	<u>§ 145.1</u>	<u>Required as specified in Section § 145.1</u>
20	<u>Requirements</u>	e 145 A	As an arifind in S 145 A cartain stands and districts
21	<u>Required Ground Floor</u> <u>Commercial</u>	<u>§ 145.4</u>	<u>As specified in § 145.4, certain streets and districts</u> <u>are required to have "active commercial uses"</u>
22	Parking and Loading access restrictions	<u>§ 155(r)</u>	<u>As specified in § 155(r), certain streets and districts</u> <u>have additional restrictions on vehicular access in</u>
23			addition to general standards.

24 25

4

5

Supervisor Wiener BOARD OF SUPERVISORS

1	<u>Artworks and Recognition</u> of Artists and Architects	<u>§ 429</u>	<u>Required, except for those on Blocks 4991</u> (Executive Park) and 7295 (Stonestown Galleria
2	Missollan cons		<u>Mall).</u>
3	<u>Miscellaneous</u> Uses in Enclosed Buildings	n/a	All permitted uses, and all storage, servicing,
4	<u>Oses in Enclosed Dalaings</u>	<u>10 a</u>	<u>fabricating, processing or repair uses accessory</u> thereto, shall be conducted within enclosed
5			buildings, with the exception of accessory off-street
6			parking and loading areas where permitted; accessory outdoor dining areas where permitted;
7			accessory recreation areas where permitted; and as indicated in the use chart below
8	Large Project Review	n/a	<u>n/a</u>
	Planned Unit Development	<u>§ 304</u>	C
9	Awning Canopy or	<u>§ 136.1</u>	<u>P</u>
10	<u>Marquee</u>		
	<u>Signs</u>	<u>§ 607</u>	As permitted by Section § 607
11	Zoning Category	<u>§ References</u>	<u>C-2</u>
12	<u>RESIDENTIAL STANDAR</u>	DS AND USES	
	Development Standards		
13	<u>Usable Open Space for</u>	<u>§ 135</u>	Same as for the R District establishing the dwelling
14	<u>dwelling units and group</u>		unit density ratio for the property. Group housing
14	<u>housing</u>		<u>requirement is 1/3 the amount required for a</u> <u>dwelling unit</u>
15	Residential Parking	§§ 151, 161	Generally one space per dwelling unit. Exceptions
16	Requirements	<u>33 101, 101</u>	permitted in the Waterfront Special Use Districts
10			per § 161. None required in the Washington-
17			Broadway Special Use District.
18	Rear Yard Setback	<u>§§ 130, 134</u>	25% of the total depth lot depth, but in no case less
10			than 15 feet. Rear yards shall be provided at the
19			lowest story containing a dwelling unit, and at each
20			succeeding level or story of the building.
	<u>Residential Conversion,</u>	<u>§ 317</u>	Loss of 2 units or fewer DR/Loss of 3 or more C
21	<u>Demolition, or Merger</u>		
22	Use Characteristics		
23	Single Room Occupancy	§ 102	<u>P</u>
1.5	· · · · ·	<u>0</u>	

<u>Student Housing</u>	<u>§ 102</u>	<u>P</u>
<u>Residential Uses</u>		
<u>Residential Density,</u>	<u>§ 207</u>	<u><i>P</i> at a density ratio not exceeding the number of</u>
<u>Dwelling Units</u>		dwelling units permitted in the nearest R District,
		<i>with the distance to such R District measured from</i> <i>the midpoint of the front lot line or from a point</i>
		directly across the street therefrom, whichever
		permits the greater density; provided, that the
		maximum density ratio shall in no case be less that
		one unit for each 800 square feet of lot area. NP
		above.
Senior Housing	§§102, 202.2(f)	P up to twice the number of dwelling units
_		otherwise permitted as a principal use in the distr
		and meeting all the requirements of § $202.2(f)(1)$.
		up to twice the number of dwelling units otherwise
		permitted as a principal use in the district and
		meeting all requirements of Section § 202.2(f)(1)
		except for § 202.2(f)(1)(D)(iv), related to location
<u>Residential Density, Group</u>	<u>§ 208</u>	<u><i>P</i> at a density ratio not exceeding the maximum</u>
<u>Housing</u>		density permitted for group housing in the neares
		<u>District, with the distance to such R District</u> measured from the midpoint of the front lot line o
		from a point directly across the street therefrom,
		whichever permits the greater density; provided,
		that the maximum density ratio shall in no case be
		less than one bedroom for each 275 square feet of
		lot area. NP above.
Homeless Shelter	<u>§§102, 208</u>	<u>P</u>
Zoning Category	§ References	<u>C-2</u>
NON-RESIDENTIAL STAL	NDARDS AND USE	<u>ES</u>
Development Standards		
Off-Street Parking	<u>§§ 150, 151, 161</u>	As required by § 151. Certain exceptions permitte
		by § 161. None required in the Washington-
		Broadway Special Use District.
<u>Use Size Limits</u>	<u>§ 121.6</u>	<u>C required for single Retail Use greater than</u>
		50,000 gross square feet. NP above 120,000 gross
		<u>square feet</u>

$ \begin{array}{c c c c c c c c c c c c c c c c c c c $		Ground Floor Ceiling	§ 145.1(c)(4)	Minimum floor-to-floor height of 14 feet, as
2minimum floor-to-floor height of 10 feet.3Commercial Use CharacteristicsDrive-up Facility§ 102 P 4Formula Retail§ 102 P 5Open Air Sales§ 102 P 6Outdoor Activity Area§ 102 P 7Walk-up Facility§ 102 $P(4)$ 8Agricultural Use CategoryAgricultural Uses*§ 1029Actionative Commerce§ 102 $P(2)$ (3)9Automotive Repair§ 102 $P(2)$ (3)10Automotive Sale/Rental§ 102 $P(2)$ (3)11Automotive Sale/Rental§ 102, 202.2(b) $P(2)$ (3)12Gas Station§§ 102, 202.2(b) $P(2)$ (3)13Parking Garage, Private§ 102 P 14Parking Garage, Private§ 102 C 15Parking Lot, Private§ 102 C 16Tow S S S 17Service, Parcel Delivery§ 102 C 18Vehicle Storage Garage & \$102 NP 19Entertainment and§ 102 NP 19Entertainment, Arts and Recreation Use Category NP 20Recreation Uses* $P(2)$ (3)21Entertainment, Outdoor§ 102 NP 22Open Recreation Uses* $P(2)$ (3)23Sports Station§ 102 NP 24Entertainment, Outdoor§ 102 NP 25Open Recreation Use (S 102 NP 26 </td <td>1</td> <td></td> <td>·····</td> <td></td>	1		·····	
minimum floor-to-floor height of 10 feet.Commercial Use Characteristics4Formula Retail $\$102$ P 5Open Air Sales $\$102$ P 6Outdoor Activity Area $\$102$ P 7Walk-up Facility $\$102$ $P(4)$ 7Walk-up Facility $\$102$ $P(4)$ 8Agricultural Use Category9Agricultural Uses* $\$102$ $P(2)(3)$ 9Automotive Repair $\$102$ $P(2)(3)$ 10Automotive State Station $\$102, 202.2(b)$ $P(2)(3)$ 11Automotive State Station $\$8, 102, 202.2(b)$ $P(2)(3)$ 12Gas Station $\$8, 102, 202.2(b)$ $P(2)(3)$ 13Parking Garage, Private $\$102$ P 14Parking Garage, Private $\$102$ P 15Parking Garage, Private $\$102$ $P(2)(3)$ 16Tow $\$102$ $P(2)(3)$ 17Service, Notor Vehicle $\$102$ $P(2)(3)$ 18Parking Lot, Private $\$102$ $P(2)(3)$ 19Entertainment and $\$102$ $P(2)(3)$ 101Automotive Strange Carge $\$102$ $P(2)(3)$ 11Derive Cargeory $\$102, 202.2(b)$ $P(2)(3)$ 12 $Gas Station$ $\$s102, 202.2(b)$ $P(2)(3)$ 13Parking Garage, Public $\$102$ P 14Parking Garage, Public $\$102$ $P(2)(3)$ 15Parking Garage, Station $\$102$ $P(2)(3)$ <td>2</td> <td></td> <td></td> <td>height districts, where buildings shall have a</td>	2			height districts, where buildings shall have a
Drive-up Facility§ 102PFormula Retail§102P5Open Air Sales§ 102NP6Outdoor Activity Area§ 102P7Walk-up Facility§ 102P8Agricultural Use CategoryP9Automotive Use CategoryNP10Automotive Use CategoryNP11Automotive Vergenia§ 102P(2) (3)12Gasstation§ 102P(2) (3)13Parking Garage, Private§ 102P(2) (3)14Parking Garage, Private§ 102C15Parking Garage, Public§ 102C14Parking Garage, Public§ 102C15Parking Lot, Private§ 102C16TowService, Annula§ 10217Service, Annula§ 102C18Vehicle Storage Lot§ 102NP19Entertainment, Arts and Recreation Use CategoryNP20Recreation Users*§ 102NP20Recreation Users*§ 102NP21Entertainment, Arts and Recreation Use CategoryP22Open Recreation Area§ 102NP23Parking Lot, Public§ 102NP24Parking Catege Lot§ 102NP25Sports Station§ 102NP26Recreation Users*S27Sports Station§ 102NP28NPNP29 <t< td=""><td>2</td><td></td><td></td><td>minimum floor-to-floor height of 10 feet.</td></t<>	2			minimum floor-to-floor height of 10 feet.
$ \begin{array}{c c c c c c c c c c c c c c c c c c c $	3	Commercial Use Characteri	<u>istics</u>	
100 multi Relation100 multiple5 $Open Air Sales$ § 102 P 6 $Outdoor Activity Area$ § 102 P 7 $Walk-up Facility$ § 102 P 7 $Walk-op Facility$ § 102 P 8Agricultural Use Category $P(2)$ $P(3)$ 9Automotive Use Category $P(2)$ $P(3)$ 10Automotive Repair§ 102 $P(2)$ 11Automotive SalerRental§ 102 $P(2)$ 12Gas Station§ 8 102, 202.2(b) $P(2)$ 13Parking Garage, Private§ 102 P 14Parking Garage, Private§ 102 P 15Parking Garage, Private§ 102, 142, 156 $P(2)$ 16Tow $P(2)$ NP 16Tow $Silo2$ NP 16Tow $Silo2$ NP 18Vehicle Storage Garage§ 102 C 18Vehicle Storage Garage§ 102 C 18Vehicle Storage Lot§ 102 C 18Vehicle Storage Lot§ 102 NP 19Entertainment, Arts and Recreation Use Category20Recreation Uses* $P(2)$ 21Entertainment, Outdoor§ 102 NP 22Open Recreation Area§ 102 NP 23Sports Stable§ 102 NP				<u>P</u>
Open Arr Sales§ 102 NP6 $Outdoor Activity Area§ 102PWalk-up Facility§ 102P7Waterborne Commerce§ 102P8Agricultural Use CategoryAgricultural Uses*§§ 102, 202.2(c)P(2) (3)9Automotive Repair§ 102P(2) (3)10Automotive Repair§ 102P(2) (3)11Automotive Sale/Rental§ 102, 202.2(b)P(2) (3)12Gas Station§§ 102, 202.2(b)P(2) (3)13Parking Garage, Private§ 102Q14Parking Garage, Private§ 102Q15Parking Garage, Public§ 102Q16TowService, Nator Vehicle§ 102Q17Service, Parcel Delivery§ 102Q18Vehicle Storage Garage§ 102Q19Entertainment, Arts and Recreation Use Category20Recreation Uses*P21Entertainment, Arts and Recreation Use Category22Open Recreation Uses*P23Port Recreation Uses*24Port Recreation Uses*25102NP26Station27Station28102NP29P20Recreation Uses*21Entertainment, Arts and Recreation Use Category22Open Recreation Area § 102NP23<$	4	<u>Formula Retail</u>	<u>§102</u>	<u>P</u>
$ \begin{array}{c c c c c c c c c c c c c c c c c c c $	5	Open Air Sales	<u>§ 102</u>	NP
7Waterborne Commerce§ 102P8Agricultural Use Category9Automotive Use CategoryAutomotive Repair§ 102NP10Automotive Sale/Rental§ 102P(3)(4)11Automotive Service Station§§ 102, 202.2(b)P(2)(3)12Gas Station§§ 102, 202.2(b)C(2)(3)13Parking Garage, Private§ 102P14Parking Garage, Private§ 102C15Parking Lot, Private§§ 102, 142, 156P(2)(3)16TowService, Motor Vehicle§ 102C17Service, Parcel Delivery§ 102C18Vehicle Storage Lot§ 8 102, 142, 156P(2)(3)19Entertainment, Arts and Recreation Use CategoryNP20Recreation Uses*§ 102NP21Entertainment, Outdoor§ 102NP22Open Recreation Area§ 102NP22Open Recreation Area§ 102NP24Sports Stadium§ 102NP25Stadium§ 102NP26Sports Stadium§ 102NP	6	*	<u>§ 102</u>	<u>P</u>
Agricultural Use CategoryImage: Agricultural Uses* $$$ $$ 102, 202.2(c)$ $P(2), (3)$ 9Automotive Use CategoryAutomotive Repair\$102NP10Automotive Repair\$102 $P(3), (4)$ 11Automotive Sale/Rental\$102, 202.2(b) $P(2), (3)$ 11Automotive Sale/Rental\$\$102, 202.2(b) $P(2), (3)$ 12Gas Station\$\$ 102, 202.2(b) $C(2), (3)$ 13Parking Garage, Private\$102 P 14Parking Garage, Public\$102 C 14Parking Lot, Private\$\$102, 102, 142, 156 $P(2), (3)$ 15Parking Lot, Private\$\$102, 102, 142, 156 $P(2), (3)$ 16Tow $Service, Motor Vehicle$ \$102 NP 16Tow $Service, Parcel Delivery$ \$102 C 18Vehicle Storage Garage\$102 NP 19Entertainment, Arts and Recreation Use Category20Recreation Uses* $P(2), (3)$ 21Livery Stable\$102 NP 22Open Recreation Area\$102 NP 23Sports Stadium\$102 NP		Walk-up Facility	<u>§ 102</u>	<u>P(1)</u>
8Agricultural Uses*§§ 102, 202.2(c) $P(2)$ (3)9Automotive Use CategoryAutomotive Repair§ 102NP10Automotive Sale/Rental§ 102 $P(3)$ (4)11Automotive Sale/Rental§ 102, 202.2(b) $P(2)$ (3)11Automotive Wash§§ 102, 202.2(b) $P(2)$ (3)12Gas Station§§ 102, 202.2(b) $P(2)$ (3)13Parking Garage, Private§ 102 P_2 14Parking Garage, Public§ 102 C 14Parking Lot, Private§§ 102, 142, 156 $P(2)$ (3)15Parking Lot, Private§ 102 NP 16TowService, Motor Vehicle§ 102 C 17Service, Parcel Delivery§ 102 C 18Vehicle Storage Garage§ 102 NP 19Entertainment, Arts and Recreation Use Category P 20Recreation Uses* P 21Entertainment, Outdoor§ 102 NP 22Open Recreation Area§ 102 NP 23Sports Stadium§ 102 NP	7	<u>Waterborne Commerce</u>	<u>§ 102</u>	<u>P</u>
Agricultural Uses* $\$$ 102, 202.2(c) $P(2)$ (3)9Automotive Use Category10Automotive Repair11Automotive Sale/Rental12 B 102 $P(3)$ (4)11Automotive Sale/Rental12 $Automotive Sale/Rental$ 13 $Parking Garage, Private$ 14 $Parking Garage, Private$ 15 $Parking Garage, Public$ 16 $F(2)$ (3)17 $Service, Motor Vehicle$ 18 102 19 $Parking Lot, Public$ 10 $\$$ 10211 $Service, Parcel Delivery$ 12 $\$$ 10213 $Parking Lot, Public$ 14 $Parking Lot, Public$ 15 $Parking Lot, Public$ 16 $\$$ 10217 $Service, Parcel Delivery$ 18 $Vehicle Storage Garage$ 19 $Storage Garage$ 19 $Entertainment, Arts and Recreation Use Category$ 20 $Recreation Uses*$ 21 $Livery Stable$ 22 $Open Recreation Area$ \$102 NP 23 $Open Recreation Area$ \$102 NP	Q	Agricultural Use Category		
Automotive Repair§ 102NP10Automotive Sale/Rental§ 102 $P(3)(4)$ Automotive Sale/Rental§ 102 $P(3)(4)$ 11Automotive Service Station§§ 102, 202.2(b) $P(2)(3)$ 12Gas Station§§ 102, 202.2(b) $P(2)(3)$ 12Gas Station§§ 102, 202.2(b) P 13Parking Garage, Private§ 102 P 14Parking Garage, Public§ 102 C 14Parking Lot, Private§§ 102, 142, 156 $P(2)(3)$ 15Parking Lot, Public§§ 102 NP 16Tow NP 17Service, Motor Vehicle§ 102 C 18Vehicle Storage Garage§ 102 NP 19Entertainment, Arts and Recreation Use Category20Entertainment and Recreation Uses*§ 102 NP 21Livery Stable§ 102 NP 22Open Recreation Area§ 102 NP 23Sports Stadium§ 102 NP	0	Agricultural Uses*	<u>§§ 102, 202.2(c)</u>	<u>P(2) (3)</u>
10Automotive Sale/Rental§ 102 $P(3)$ (4)11Automotive Service Station§§ 102, 202.2(b) $P(2)$ (3)11Automotive Wash§§ 102, 202.2(b) $C(2)$ (3)12Gas Station§§ 102, 202.2(b) P 13Parking Garage, Private§ 102 P 14Parking Garage, Public§ 102 C 14Parking Lot, Private§§ 102, 142, 156 $P(2)$ (3)15Parking Lot, Public§§ 102, 142, 156 $P(2)$ (3)16Tow NP NP 16Tow NP 17Service, Parcel Delivery§ 102 C 18Vehicle Storage Garage§ 102 NP 19Entertainment, Arts and Recreation Use Category20Recreation Uses* P 21Livery Stable§ 102 NP 22Open Recreation Area§ 102 NP 23Sports Stadium§ 102 NP	9	Automotive Use Category		
Intervention 102 102 102 Automotive Service Station $\$$ 102, 202, 2(b) $P(2)$ (3)Automotive Wash $\$$ 102, 202, 2(b) $C(2)$ (3)12Gas Station $\$$ 102, 202, 2(b) P 13Parking Garage, Private $\$$ 102 P 14Parking Garage, Public $\$$ 102 C 15Parking Lot, Private $\$$ 102, 142, 156 $P(2)$ (3)16Tow $\$$ 102 NP 16Tow $\$$ 102 C 17Service, Motor Vehicle $\$$ 102 C 18Vehicle Storage Garage $\$$ 102 C 18Vehicle Storage Garage $\$$ 102 C 19Entertainment and Recreation Use Category $\$$ 102 NP 20Recreation Uses* $\$$ 102 NP 21Livery Stable $\$$ 102 NP 22Open Recreation Area $\$$ 102 NP 23Sports Stadium $\$$ 102 NP		<u>Automotive Repair</u>	<u>§ 102</u>	
11Automotive Wash $\$$ $\$$ $102, 202.2(b)$ $C(2)$ (3) 12Gas Station $\$$ $\$$ $102, 202.2(b)$ P 13Parking Garage, Private $\$$ 102 P 14Parking Garage, Public $\$$ 102 C 14Parking Lot, Private $\$$ 102 C 15Parking Lot, Private $\$$ $102, 142, 156$ $P(2)$ 16Forw \bullet \bullet 17Service, Motor Vehicle $\$$ 102 C 18Vehicle Storage Garage $\$$ 102 NP 19Entertainment, Arts and Recreation Use Category20Recreation Uses* $\$$ 102 P 21Entertainment, Outdoor $\$$ 102 NP 22Open Recreation Area $\$$ 102 NP 23Sports Stadium $\$$ 102 NP	10	Automotive Sale/Rental	<u>u</u>	
Automotive Wash $\$$ $\$$ $102, 202.2(b)$ P 12 $Gas Station$ $\$$ $\$$ $102, 202.2(b)$ P 13 $Parking Garage, Private$ $\$$ 102 P 14 $Parking Garage, Public$ $\$$ 102 C 14 $Parking Lot, Private$ $\$$ 102 C 15 $Parking Lot, Private$ $\$$ 102 $P(2)$ 16 Tow $\$$ 102 NP 16 Tow $\$$ 102 C 17 $Service, Parcel Delivery$ $\$$ 102 C 18 $Vehicle Storage Garage$ $\$$ 102 NP 19 $Entertainment, Arts and Recreation Use Category$ $Entertainment and$ $\$$ 20 $Recreation Uses*$ $\$$ 102 NP 21 $Entertainment and$ $\$$ 102 NP 22 $Open Recreation Area$ $\$$ 102 NP 23 $Sports$ $\$$ 102 NP	11	Automotive Service Station	<u>§§ 102, 202.2(b)</u>	<u>P(2) (3)</u>
12 $187.1, 228$ 13Parking Garage, Private§ 102Parking Garage, Public§ 10214Parking Lot, Private§§ 102, 142, 156P(2) (3)15Parking Lot, Public§§ 102, 142, 15616Tow16Tow17Service, Motor Vehicle§ 10218Vehicle Storage Garage§ 10218Vehicle Storage Garage§ 10219Entertainment, Arts and Recreation Use Category20Recreation Uses*21Entertainment, Outdoor§ 10212NP22Open Recreation Area§ 102NP23Sports Stadium§ 10224NP	11	<u>Automotive Wash</u>	····	
13Parking Garage, Private§ 102P14Parking Garage, Public§ 102CParking Lot, Private§§ 102, 142, 156 $P(2)$ (3)15Parking Lot, Public§§ 102, 142, 156 $P(2)$ (3)16Service, Motor Vehicle§ 102NP16TowC17Service, Parcel Delivery§ 102C18Vehicle Storage Garage§ 102NP19Entertainment, Arts and Recreation Use Category20Recreation Uses*P21Entertainment, Outdoor§ 102NP22Open Recreation Area§ 102NP23Sports Stadium§ 102NP	12	Gas Station		<u>P</u>
Parking Garage, Public $\$ 102$ CParking Lot, Private $\$ \$ 102, 142, 156$ $P(2)$ (3)15Parking Lot, Public $\$ \$ 102, 142, 156$ $P(2)$ (3)16Service, Motor Vehicle $\$ 102$ NP16Tow17Service, Parcel Delivery $\$ 102$ C18Vehicle Storage Garage $\$ 102$ NP19Entertainment, Arts and Recreation Use Category20Recreation Uses*P21Entertainment, Outdoor $\$ 102$ NP22Open Recreation Area $\$ 102$ NP23Sports Stadium $\$ 102$ NP	13	Parking Garage, Private		P
14 $Parking Lot, Private$ $\$$ $\$$ $102, 142, 156$ $P(2)$ (3) 15 $Parking Lot, Public$ $\$$ $\$$ $102, 142, 156$ $P(2)$ (3) 16 Tow $\$$ NP \blacksquare 16 Tow \blacksquare NP 17 $Service, Parcel Delivery$ $\$$ 102 C 18 $Vehicle Storage Garage$ $\$$ 102 NP 19 $Entertainment, Arts and Recreation Use Category$ 20 $Entertainment and$ $\$$ $\$$ $Recreation Uses*$ P 21 $Entertainment, Outdoor$ $\$$ $Livery Stable$ $\$$ 102 NP 22 $Open Recreation Area$ $\$$ 102 NP 23 $Sports Stadium$ $\$$ 102 NP				
15 $Parking Lot, Public$ §§ 102, 142, 156 $P(2)$ (3)16 $Service, Motor Vehicle$ § 102 NP 16 Tow NP 17 $Service, Parcel Delivery$ § 102 C 18 $Vehicle Storage Garage$ § 102 NP 19 $Entertainment, Arts and Recreation Use Category$ 20 $Entertainment and$ § 102 $Recreation Uses*$ P 21 $Entertainment, Outdoor$ § 102 $Livery Stable$ § 102 NP 22 $Open Recreation Area$ § 102 $Sports Stadium$ § 102 NP	14		<u>0</u>	<u> </u>
Service, Motor Vehicle Tow§ 102NP16TowService, Parcel Delivery§ 102C17Services, Ambulance§ 102C18Vehicle Storage Garage§ 102NP19Entertainment, Arts and Recreation Use Category20Entertainment and Recreation Uses*§ 10221Entertainment, Outdoor§ 10221Livery Stable§ 10222Open Recreation Area§ 10223Sports Stadium§ 102	15			
16 \overline{Tow} $\overline{Io2}$ \overline{C} 17 $\underline{Service, Parcel Delivery}$ § 102 \overline{C} 18 $\underline{Vehicle Storage Garage}$ § 102 NP 18 $\underline{Vehicle Storage Garage}$ § 102 NP 19 $\underline{Entertainment, Arts and Recreation Use Category}$ 20 $\underline{Entertainment and}$ § 102 P 20 $\underline{Entertainment, Outdoor}$ § 102 NP 21 $\underline{Entertainment, Outdoor}$ § 102 NP 22 $\underline{Open Recreation Area}$ § 102 $P(2)$ (3)35 $Sports Stadium$ § 102 NP	15			
17Services, Ambulance§ 102C18Vehicle Storage Garage§ 102NP19Entertainment, Arts and Recreation Use Category20Entertainment and Recreation Uses*§ 10221Entertainment, Outdoor Livery Stable§ 10221Den Recreation Area Sports Stadium§ 10222Open Recreation Area Sports Stadium§ 102	16	Tow		
Services, Ambulance§ 102C18Vehicle Storage Garage§ 102NP19Entertainment, Arts and Recreation Use Category20Entertainment and Recreation Uses*§ 102P21Entertainment, Outdoor§ 102NP21Entertainment, Outdoor§ 102NP22Open Recreation Area§ 102NP23Sports Stadium§ 102NP	. –	Service, Parcel Delivery	<u>§ 102</u>	<u>C</u>
Vehicle Storage Lot §§ 102, 142 NP 19 Entertainment, Arts and Recreation Use Category 20 Entertainment and Recreation Uses* § 102 P 21 Entertainment, Outdoor § 102 NP 21 Entertainment, Outdoor § 102 NP 22 Open Recreation Area § 102 NP 22 Open Recreation Area § 102 NP 23 Sports Stadium § 102 NP	17	Services, Ambulance	<u>§ 102</u>	<u>C</u>
Vehicle Storage Lot§§ 102, 142NP19Entertainment, Arts and Recreation Use Category20Entertainment and Recreation Uses*§ 102P21Entertainment, Outdoor Livery Stable§ 102NP22Open Recreation Area Sports Stadium§ 102NP	18	Vehicle Storage Garage	<u>§ 102</u>	<u>NP</u>
20Entertainment and Recreation Uses*§ 102P21Entertainment, Outdoor Livery Stable§ 102NP22Open Recreation Area Sports Stadium§ 102P(2) (3)	10	Vehicle Storage Lot	<u>§§ 102, 142</u>	<u>NP</u>
20Recreation Uses*Image: Constraint of the second se	19	Entertainment, Arts and Rea	creation Use Catego	<u>ry</u>
Internation CostsInternation Costs21Entertainment, Outdoor§ 102 <u>Livery Stable</u> § 10222Open Recreation Area§ 102Sports Stadium§ 102NP	00		<u>§ 102</u>	<u>P</u>
Z1 <u>Livery Stable</u> § 102NP22 <u>Open Recreation Area</u> § 102P(2) (3)Sports Stadium§ 102NP	20	<u>Recreation Uses*</u>		
Livery Stable§ 102NP22Open Recreation Area§ 102P(2) (3)Sports Stadium§ 102NP	21			
Sports Stadium § 102 NP		· · · · · · · · · · · · · · · · · · ·		
<u>Sports Stadium</u> <u>§ 102</u> <u>NP</u>	22	*		
	22	<u>Sports Stadium</u>	<u>§ 102</u>	<u>NP</u>

24

	Industrial Use Category		
1	Industrial Uses*	<u>§102</u>	NP
2	Institutional Use Category		
2	Institutional Uses*	<u>§§ 102, 202.2(e)</u>	<u>P</u>
3	Hospital	<u>§ 102</u>	<u>C</u>
4	<u>Trade School</u>	<u>§ 102</u>	<u>NP</u>
4	Sales and Service Use Cates	<u>zory</u>	
5	<u>Retail Sales and Service</u> Uses*	<u>§§ 102, 202.2(a)</u>	<u>P</u>
6	Animal Hospital	§ 102	<u>C</u>
0	Hotel	§ 102 § 102	<u>c</u>
7	<u>Kennel</u>	§ 102 § 102	<u>v</u>
			<u>NF</u> <u>C</u>
8	<u>Massage Establishment</u> <u>Mobile Food Facility</u>	<u>§ 102</u> § 102	$\frac{C}{P(2)}$
0	Mobile Food Facility Mortuary	<u>§ 102</u> § 102	$\frac{\Gamma(2)}{C}$
9	<u>Mortuary</u> Motel	<u>§ 102</u> §§ 102, 202.2(a)	
10	<u>Storage, Self</u>	<u>§§ 102, 202.2(a)</u> § 102	<u>C</u> <u>C</u>
	<u>Tobacco Paraphernalia</u>		
11	Store	<u>§ 102</u>	
12	<u>Non-Retail Sales and</u>	<u>§ 102</u>	<u>P</u>
	<u>Service*</u>		
13	Laboratory	<u>§ 102</u>	<u>NP</u>
14	<u>Life Science</u>	<u>§ 102</u>	<u>NP</u>
14	Storage, Commercial	<u>§ 102</u>	<u>NP</u>
15	Storage, Wholesale	<u>§ 102</u>	<u>NP</u>
	<u>Wholesale Sales</u>	<u>§ 102</u>	<u>NP</u>
16	Utility and Infrastructure U	se Category	
17	<u>Community Recycling</u> Center	<u>§ 102</u>	<u>C</u>
10	Internet Service Exchange	§ 102	С
18	Power Plant	§ 102	NP
19	Public Transportation	<u>§ 102</u>	<u>C(2) (3)</u>
20	<u>Facility</u>		
21	Public Utilities Yard	<u>§ 102</u>	<u>NP</u>
<u> </u>	Utility Installation	<u>§ 102</u>	<u>P(2) (3)</u>
22	Wireless	<u>§ 102</u>	<u>P(1) (2)</u>
23	<u>Telecommunications</u>		

24

	Service Facility										
1	* Not listed below		1								
2	(1) C required if not recesse										
3	(<u>1)</u> (2) C required if taller than within 1000 feet of an R Distric										
3	<u>within 1000 feet of an R District and includes a parabolic antenna with a diameter in excess of three</u> <u>meters or a composite diameter of antennae in excess of six meters. See definition in 102 for more</u>										
4	information.										
5	<u>(2) (3)Not required to be in an enclosed building.</u> (3) (4) Allowed to operate on an open lot, but C required if operated on open lot.										
6	SEC. <u>210.2.</u> 210.3 C-3 DISTR	RICTS: DOWNTO	WN COMMERCIAL.								
7	Downtown San Fran	cisco, a center	for City, regional, nation	al, and international							
8		·									
9	commerce, is composed of fo	our separate distr	icis, as ionows.								
	C-3-O District: Dow	ntown Office. T	his district, playing a lea	ding national role in							
10	finance, corporate headquart	ers, and service i	ndustries, and serving as a	n employment center							
11 12	for the region, consists prima	arily of high-qual	ity office development. The	e intensity of building							
12	development is the greatest	in the City, resul	ting in a notable skyline s	ymbolizing the area's							
	strength and vitality. The dis	strict is served b	y City and regional transi	t reaching its central							
14	portions and by automobile p	parking at periphe	eral locations. Intensity and	compactness permit							
15	face-to-face business contac	ts to be made co	nveniently by travel on foo	t. Office development							
16	is supported by some related	h rotail and sorvid	o usos within the area wi	th inappropriate uses							
17											
18	excluded in order to conserve	e the supply of lar	nd in the core and its expar	ision areas for further							
	development of major office b	ouildings.									
19	C-3-O(SD) District:	Downtown Offic	e Special Development.	This area south of							
20	Market Street and east of	Third Street cor	nprises the southern side	of the core central							
21											

business district, and is similar to and generally indistinguishable from the C-3-O District in

terms of uses and character. The area is centered on the Transbay Transit Center. This

- 22 23
- 24
- 25

district permits densities that exceed those in the C-3-O district and contains the tallest height
 limits in the City, reflecting its unparalleled public transportation access and geographically
 central position in the downtown.

C-3-R District: Downtown Retail. This *dD*istrict is a regional center for comparison 4 5 shopper retailing and direct consumer services. It covers a compact area with a distinctive 6 urban character, consists of uses with cumulative customer attraction and compatibility, and is 7 easily traversed by foot. Like the adjacent Downtown Office District, this district is well-served 8 by City and regional transit, with automobile parking best located at its periphery. Within the 9 <u>*dD*</u>istrict, continuity of retail and consumer service uses is emphasized, with encouragement of pedestrian interest and amenities and minimization of conflicts between shoppers and 10 motor vehicles. A further merging of this *dD*istrict with adjacent, related districts is anticipated, 11 12 partially through development of buildings that combine retailing with other functions.

13 **C-3-G District: Downtown General Commercial.** This *dD*istrict covers the western 14 portions of downtown and is composed of a variety of uses: Retail, offices, hotels, 15 entertainment, clubs and institutions, and high-density residential. Many of these uses have a 16 Citywide or regional function, although the intensity of development is lower here than in the 17 downtown core area. As in the case of other downtown districts, no off-street parking is 18 required for individual commercial buildings. In the vicinity of Market Street, the configuration 19 of this *dD*istrict reflects easy accessibility by rapid transit.

C-3-S District: Downtown Support. This <u>dD</u>istrict encompasses Yerba Buena
 Gardens, which includes San Francisco's Convention Center, hotels, museums and cultural
 facilities, housing, retail, and offices arranged around public gardens and plazas. The <u>dD</u>istrict

- 23
- 24
- 25

continues to accommodate important supporting functions such as wholesaling, printing,
 building services, and secondary office space. It also contains unique housing resources. The
 *dD*istrict is within walking distance of rapid transit on Market Street, and is served by transit
 lines on Third, Fourth, Mission and Folsom streets.

5

6

<u>Table 210.2</u>

ZONING CONTROL TABLE FOR C-3 DISTRICTS

<u>Zoning Category</u>	<u>§</u> <u>References</u>	<u>C-3-0</u>	<u>C-3-O(SD)</u>	<u>C-3-R</u>	<u>C-3-G</u>	<u>C-3-S</u>	
BUILDING STANDA							
Massing and Setbacks	<u>s</u>	T					
<u>Height and Bulk</u> <u>Limits.</u>	<u>§§ 102,</u> <u>105, 106,</u> <u>250-252,</u>	<u>Varies. See a</u>	also Height ar	ed Bulk Distr	ict Maps		
	<u>260, 261,</u> <u>270, 271.</u>						
<u>Setbacks and</u> Streetwall	<u>§ 132.1</u>	Various upper floor setback requirements based on building location, height and street width. Building setbacks may be					
<u>Articulation</u>					width and on		
<u>Basic Floor Area</u> <u>Ratio</u>	<u>§§ 102,</u> <u>123, 124</u>	<u>9.0 to 1</u>	<u>6.0 to 1</u>	<u>6.0 to 1</u>	<u>6.0 to 1</u>	<u>5.0 to</u>	
Front, Rear, and Side Setbacks	<u>§§130, 132,</u> <u>133, 134</u>	See Resident	tial Standards	below			
<u>Sun Access Planes</u>	<u>§ 146</u>	Buildings lo access plane		in streets are	e required to p	rovide s	
Street Frontage and H	Public Realm						
<u>Privately Owned</u> <u>Public Open Space</u>	<u>§ 138</u>	of gross floo	or area equal t	o 20% or mo	v building or a pre of an existin tricts except C	ng build	

25

1 2 3	<u>Downtown</u> <u>Streetscape Plan</u>	<u>§ 138.1</u>	Streetscape I	idewalk pavin Plan is require loor area eque	ed with any ne	ew constructio	on; or the	
3	<u>Street Frontage</u>	<u>§ 145.1</u>	Required as	specified in Se	ection § 145.1			
4	<u>Requirements</u>	S 145 A	A g an a sifi a d	in 8 145 4 ac	utain atus sta a	nd districts as	a no quino d	
5	<u>Street Frontage,</u> <u>Required Ground</u>	<u>§ 145.4</u>	• •	<u>in § 145.4, ce</u> ve commercia		na aistricis ar	<u>re requirea</u>	
6	Floor Commercial							
7	<u>Street Frontage,</u> <u>Parking and Loading</u>	<u>§ 155(r)</u>	<u>As specified in § 155(r) certain streets and districts have</u> additional restrictions on vehicular access in addition to general					
8	access restrictions		standards. In C-3 Districts curb cuts are restricted on Transit					
9			<u>Preferential, Citywide Pedestrian Network, Neighborhood</u> <u>Commercial Streets or official City bicycle routes or bicycle</u> lanes.					
10	Artworks and	<u>§ 429</u>	Art works an	d recognition	•		-	
11	<u>Recognition of Artists</u> and Architects		•	<u>dings and for a</u> re feet to an ex			<u>ccess of</u>	
12	<u>Miscellaneous</u>							
10	Large project review	<u>§ 309</u>	As required		·	[
13	<u>Planned Unit</u> <u>Development</u>	<u>§ 304</u>	<u>NP</u>	<u>NP</u>	<u>NP</u>	<u>NP</u>	<u>NP</u>	
14								
15	<u>Awnings, Canopy or</u> <u>Marquee</u>	<u>§ 136</u>	<u>P</u>	<u>P</u>	<u>P</u>	<u>P</u>	<u>P</u>	
16	Signs	<u>§ 607</u>	As permitted	by Section §	607	•		

18	Zoning Category	8	<u>C-3-0</u>	<u>C-3-0-S</u>	<u>C-3-R</u>	<u>C-3-G</u>	<u>C-3-S</u>		
		<u>References</u>							
19	<u>RESIDENTIAL STANDARDS AND USES</u>								
• •	Development Standards								
20	Usable Open Space	<u>§§ 135, 136</u>	5, 136 At least 36 square feet if private, and 48 square fee						
21	[Per Dwelling Unit]		unit if common.						
	Residential Parking	<u>§§ 151, 161</u>	None required. P up to one space for every four units. C for .75						
22	<u>Requirements</u>				teria of Sectio				

- 23
- 24
- 25

	Rear Yard Setback	<u>§§ 130, 134</u>	25% of the	total depth lot	denth but in	no case less t	han 15 feet		
1	<u>Item Turu Seisuen</u>	33 100, 101		tory containin	*		•		
2				story. Exceptions are permitted by §309.					
Ζ	Residential	<u>§ 317</u>	Loss of 1-2 units mandatory DR/Loss of 3 or more units C						
3	Conversion,								
4	<u>Demolition, or</u> <u>Merger</u>								
5	Use Characteristics		-						
	<u>Single Room</u>	<u>§ 102</u>	<u>P</u>	<u>P</u>	<u>P</u>	<u>P</u>	<u>P</u>		
6	<u>Occupancy</u> <u>Student Housing</u>	<u>§ 102</u>	<u>P</u>	<u>P</u>	<u>P</u>	<u>P</u>	<u>P</u>		
7	<u>Student Housing</u>	<u><u><u><u></u></u><u><u><u></u><u></u><u><u></u><u></u><u></u><u><u></u><u></u><u></u><u><u></u></u><u></u><u></u><u></u><u></u></u></u></u></u></u></u>	<u> </u>	<u> </u>	<u> </u>	<u> </u>	<u> </u>		
8	Residential Uses								
0	Residential Density,	<u>§ 207</u>	No density	limit. Density	is regulated b	y the permitte	d height		
9	Dwelling Units			<u>nd required se</u>	tbacks, expos	ure, and open	space of		
10	Carrier Hanning	88.102	each develo	•	:		1 1: . 1.4		
	<u>Senior Housing</u>	<u>§§ 102,</u> 202.2(f)	•	limit. Density 1d required se			•		
11		<u>202.2(j)</u>		<u>pment lot. C I</u>	*	*	× •		
12				ts of Section §		-			
			<u>202.2(f)(1)(</u>	D)(iv), related	<u>l to location.</u>				
13	<u>Residential Density,</u>	<u>§ 208</u>		imit. Density			_		
14	<u>Group Housing</u>			<u>ıd required se</u>	tbacks, expos	ure, and open	<u>space of</u>		
	Howologg Cholton	88102 208	each develo		D	D	D		
15	<u>Homeless Shelter</u>	<u>§§102, 208</u>	<u>P</u>	<u>P</u>	<u>P</u>	<u>P</u>	<u>P</u>		
16									
17	Zoning Category	<u>§</u>	<u>C-3-0</u>	<u>C-3-0-S</u>	<u>C-3-R</u>	<u>C-3-G</u>	<u>C-3-S</u>		
18		<u>References</u>							
	NON-RESIDENTIAL	L STANDARD	S AND USES	5					
19	Development Standar								
20	Off-Street Parking,	<u>§§ 150,</u> 151,	None Requi	red. Maximu	ns set in Plan	ning Code Se	ction 151.1		
21	L	<u> </u>	1						
2 2									
22									
23									

	<u>Use Size Limits</u>	§ 121.6	C required	for single reta	il use over 90	.000 gross sai	uare feet.			
1	<u> </u>	<u>, 12100</u>		il Uses in exce			•			
2			-	es; contain mo						
2			(SKUs); and	d devote more	than 5% of it.	s total sales fl	oor area to			
3			the sale of non-taxable merchandise are NP							
	Ground Floor	§	Required m	inimum floor-i	to-floor heigh	t of 14 feet, as	s measured			
4	<u>Ceiling Heights</u>	$\overline{145.1(c)(4)}$	from grade	-						
5	Commercial Use Char		T							
U	<u>Drive-up Facility</u>	<u>§ 102</u>	<u>NP</u>	<u>NP</u>	<u>NP</u>	<u>NP</u>	<u>NP</u>			
6		88103	מ		D	$D(\mathbf{C})(\mathbf{Z})$				
7	<u>Formula Retail</u>	<u>§§102,</u> 303.1	<u>P</u>	<u>P</u>	<u>P</u>	<u>P(6)</u> (7)	<u>P</u>			
	Open Air Sales	<u>\$ 102</u>	<u>P</u>	<u>P</u>	<u>P</u>	<u>P</u>	<u>P</u>			
8	Outdoor Activity	<u>§ 102</u>	<u>P</u>	<u> </u>	<u>P</u>	<u> </u>	<u> </u>			
9	Area									
U	Walk-up Facility	<u>§ 102</u>	<u>P(1)</u>	<u>P(1)</u>	<u>P(1)</u>	<u>P(1)</u>	<u>P(1)</u>			
10	<u>Waterborne</u>	<u>§ 102</u>	<u>NP</u>	<u>NP</u>	<u>NP</u>	<u>NP</u>	<u>NP</u>			
11	<u>Commerce</u>									
	Agricultural Use Cate					D				
12	<u>Agricultural Uses*</u>	<u>§§ 102,</u> 202.2(c)	<u>P</u>	<u>P</u>	<u>P</u>	<u>P</u>	<u>P</u>			
13	Greenhouse	<u>\$§</u> 102,	NP	NP	NP	NP	<u>P</u>			
		$\frac{202.2(c)}{202.2(c)}$								
14	Automotive Use Categ	<u>ory</u>								
15	Automotive Repair	<u>§ 102</u>	<u>NP</u>	<u>NP</u>	<u>NP</u>	<u>NP</u>	<u>P</u>			
15	<u>Automotive</u>	<u>§ 102</u>	<u>P(4) (5)</u>	<u>P(4) (5)</u>	<u>P(4) (5)</u>	<u>P(3) (4)</u>	<u>P(3) (4)</u>			
16	<u>Sale/Rental</u>									
47	<u>Automotive Service</u>	<u>§§ 102,</u>	<u>NP</u>	<u>NP</u>	<u>NP</u>	<u>P</u>	<u>P</u>			
17	<u>Station</u>	<u>202.2(b)</u>								
18	<u>Automotive Wash</u>	<u>§§ 102,</u> 202.2(b)	<u>NP</u>	<u>NP</u>	<u>NP</u>	<u>C</u>	<u>C</u>			
19	Gas Station	<u>§§ 102,</u>	NP	NP	NP	<u>P</u>	<u>P</u>			
19		$\frac{1}{202.2(b)}$				_	_			
20		<u>187.1, 228</u>								
04	Parking Garage,	<u>§ 102</u>	<u>C</u>	<u>C</u>	<u>C</u>	<u>C</u>	<u>C</u>			
21	<u>Private</u>									
22	Parking Garage,	<u>§ 102</u>	<u>C</u>	<u>C</u>	<u>C</u>	<u>C</u>	<u>C</u>			
	<u>Public</u>									

24

23							
22	Service Uses*	$\frac{33,1023}{202.2(a)}$	-	-	-	-	-
	Retail Sales and	<u>§§ 102,</u>	<u>P</u>	<u>P</u>	<u>P</u>	<u>P</u>	<u>P</u>
21	Sales and Service Use	Category					
20	<u>Trade School</u>	<u>§ 102</u>	<u>NP</u>	<u>NP</u>	<u>NP</u>	<u>P</u>	<u>P</u>
	<u>Facility</u>						
19	<u>Residential Care</u>	<u>§ 102</u>	<u>P</u>	<u>P</u>	<u>P</u>	<u>P</u>	<u><u>C</u></u>
18	Hospital	<u>§ 102</u>	<u>C</u>	<u><u>C</u></u>	<u>C</u>	<u>C</u>	<u>c</u>
	Child Care Facility	<u>202.2(e)</u> § 102	P	P	P	P	С
17	Institutional Uses*	<u>§§ 102,</u> 202.2(e)	<u>P</u>	<u>P</u>	<u>P</u>	<u>P</u>	<u>P</u>
16	Institutional Use Cates						1 -
	Manufacturing, Light	<u>§ 102</u>	<u>P</u>	<u>P</u>	<u>P</u>	<u>P</u>	<u>P</u>
15	Industrial Uses*	<u>§ 102</u>	<u>NP</u>	<u>NP</u>	<u>NP</u>	<u>NP</u>	<u>NP</u>
14	Industrial Use Categor	ry	·				
	Sports Stadium	<u>§ 102</u>	<u>NP</u>	NP	NP	NP	<u>C</u>
13	Area	<u></u>				_	
12	Open Recreation	<u>§ 102</u>	NP	NP	<u>NP</u>	<u>P</u>	<u>P</u>
10	Livery Stable	§ 102	NP	NP	NP	NP	NP
11	<u>Entertainment,</u> Outdoor	<u>§ 102</u>	<u>NP</u>	<u>NP</u>	<u>NP</u>	<u>NP</u>	<u>C</u>
10	<u>Uses*</u>	\$ 102	ND	ND	ND	ND	C
	and Recreation	<u></u>	-	-	-	-	-
9	Entertainment Arts	<u>§ 102</u>	<u>P</u>	<u>P</u>	<u>P</u>	<u>P</u>	<u>P</u>
8	Entertainment, Arts a				<u> </u>		
•	<u>Vehicle Storage Lot</u>	§§ 102, 142	NP	NP	NP	NP	<u>C</u>
7	<u>Vehicle Storage</u> <u>Garage</u>	<u>§ 102</u>	<u>NP</u>	<u>NP</u>	<u>NP</u>	<u>C</u>	<u>P</u>
6	Services, Ambulance	<u>§ 102</u> § 102	<u>NP</u>	<u>NP</u>	<u>NP</u>	<u>C</u>	<u>P</u>
	<u>Delivery</u>	e 10 0		ND	ND		D
5	Service, Parcel	<u>§ 102</u>	<u>C</u>	<u>C</u>	<u>C</u>	<u>C</u>	<u>P</u>
4	<u>Service, Motor</u> Vehicle Tow	<u>§ 102</u>	<u>NP</u>	<u>NP</u>	<u>NP</u>	<u>NP</u>	<u>NP</u>
3		8 100	ND	ND	ND	ND	
2		<u>88 102,</u> <u>142, 156</u>	<u> </u>	<u> </u>	<u> </u>	<u> </u>	
	Parking Lot, Public	<u>142, 156</u> §§ 102,	NP	NP	NP	NP	<u>C</u>
1	Parking Lot, Private	<u>§§ 102,</u>	<u>NP</u>	<u>NP</u>	<u>NP</u>	<u>NP</u>	<u>C</u>

24

	Animal Hospital	§ 102	NP	NP	NP	<u>C</u>	<u>C</u>
1	Hotel	§ 102	C	C	C	\overline{C}	\overline{C}
2	Kennel	<u>§ 102</u>	<u>NP</u>	NP	NP	NP	NP
2	Massage	<u>§ 102</u>	<u>C</u>	<u>C</u>	<u>C</u>	<u>C</u>	<u>C</u>
3	Establishment				_	_	
	Mortuary	§ 102	NP	NP	NP	<u>C</u>	<u>C</u>
4	Motel	<u>§§ 102,</u>	NP	NP	NP	<u>C</u>	<u>C</u>
5		202.2(a)					
5	Storage, Self	§ 102	NP	NP	<u>C</u>	<u>C</u>	<u>P</u>
6	Tobacco	<u>§ 102</u>	<u>C</u>	<u>C</u>	<u>C</u>	<u>C</u>	<u>C</u>
	Paraphernalia Store						
7	Non-Retail Sales	§ 102	<u>P(1) (2)</u>	<u>P(1) (2)</u>	<u>P(2) (3)</u>	<u>P(1) (2)</u>	<u>P(1) (2)</u>
0	and Service*						
8	<u>Catering</u>	<u>§ 102</u>	<u>P</u>	<u>P</u>	<u>P</u>	<u>P</u>	<u>P</u>
9	Design Professional	<u>§ 102</u>	<u>P</u>	<u>P</u>	<u>P(2) (3)</u>	<u>P</u>	<u>P</u>
·	Laboratory	<u>§ 102</u>	<u>P</u>	<u>P</u>	<u>P</u>	<u>P</u>	<u>P</u>
10	Life Science	§ 102	<u>P</u>	<u>P</u>	<u>P</u>	<u>P</u>	<u>P</u>
	Storage, Commercial	<u>§ 102</u>	NP	NP	NP	NP	NP
11	Storage, Wholesale	<u>§ 102</u>	NP	NP	NP	NP	P
12	Wholesale Sales	§ 102	<u>P</u>	<u>P</u>	<u>P</u>	<u>P</u>	<u>P</u>
	Utility and Infrastruct	ure Use Categ	ory				
13	Utility and	§ 102	NP	NP	NP	NP	NP
	Infrastructure*						
14	Internet Service	<u>§ 102</u>	<u>C</u>	<u>C</u>	<u>C</u>	<u>C</u>	<u>C</u>
15	<u>Exchange</u>						
10	<u>Public</u>	<u>§ 102</u>	<u>C</u>	<u>C</u>	<u>C</u>	<u>C</u>	<u>C</u>
16	Transportation						
	<u>Facility</u>						
17	Utility Instillation	<u>§ 102</u>	<u>C</u>	<u>C</u>	<u>C</u>	<u>P</u>	<u>P</u>
18	<u>Wireless</u>	<u>§ 102</u>	<u>P(5) (6)</u>				
10	Telecommunications						
19	<u>Service</u> <u>S</u> Facility						
20	* Not listed below						
	101 115104 001011						

<u>* Not listed below</u> (1) C required if not recessed 3 feet (1) (2)C is required if at or below the ground floor

22

23

24

1	(2) (3) <i>P if located on the ground floor and offers on-site services to the general public. NP on the ground floor if it does not provide onsite services to the general public. C is required if the use is</i>
2	larger than 5,000 gross square feet in size or located above the ground floor. In the C-3-R District, in addition to the criteria set forth in Section 303, approval shall be given upon a determination that the
3	use will not detract from the District's primary function as an area for comparison shopper retailing
4	and direct consumer services. (3) (4) C Required if operated on an open lot

- $\overline{(4)}$ (5) Required to be in an enclosed building, NP if operated on open lot
- 5 <u>(5)</u> (6) C required if taller than 25 feet above roof, grade or height limit depending on site or if within
- 6 <u>1000 feet of an R District and includes a parabolic antenna with a diameter in excess of 3 meters or a composite diameter of antennae in excess of 6 meters. See definition in Section 102 for more information.</u>
- 8 <u>(6) (7) C required for Formula Retail on properties in the C-3-G District with frontage on Market</u> 8 <u>Street, between 6th Street and the intersection of Market Street, 12th Street and Franklin Street.</u>
- 9

SEC. 210.7 210.3. PDR DISTRICTS: PURPOSE

These *dD*istricts provide space for a wide variety of PDR (production, distribution, and 11 repair) and other non-residential activities in districts where these uses are free from inherent 12 economic and operational competition and conflicts with housing, large office developments, 13 and large-scale retail, which are not permitted in these districts. Other uses that share 14 operational characteristics with PDR uses are permitted in these districts, as they require 15 large flexible spaces and prefer separation from intensive housing districts. PDR-zoned land 16 is also an important reservoir of space in San Francisco for new and evolving industry and 17 activity types that cannot be foreseen today and cannot practically function or compete for 18 space in a typical downtown office or neighborhood commercial environment. Business and 19 activities allowed in PDR Districts generally share a need for flexible operating space that 20 features large open interior spaces, high ceilings, freight loading docks and elevators, floors 21 capable of bearing heavy loads, and large (often uncovered exterior) storage areas. These 22 uses are often not ideally compatible with housing for operational reasons, including the need 23

- 20
- 24
- 25

for significant trucking and delivery activities, 24-hour operation, and emission of noise, odors,
 and vibrations. Importantly, PDR uses are limited in the amount of rent they can afford relative
 to office, retail, and residential uses, yet are important sectors of the City's economy.

SEC. 210.8. PDR-1-B District.: Light Industrial Buffer. The intent of this *dD*istrict is to create 4 5 a buffer area between residential neighborhoods and light industrial areas, primarily in the 6 Bayview Hunters Point neighborhood. Thus, this *dD*istrict prohibits residential uses and limits 7 oOffice, rRetail, and iInstitutional uses. Generally, all other uses are permitted. This zone 8 allows for less intensive production, distribution, and repair activities that will not compromise 9 the quality of life of nearby residents. These uses generate less external noise, odors, and vibrations and engage in fewer trucking activities than those permitted in PDR-2 districts. 10 Uses in this *dD*istrict are generally conducted completely within enclosed structures. Small-11 12 scale *r<u>R</u>etail and <i>oOffice* uses are permitted, as are other activities that may serve well to 13 buffer existing residential neighborhoods from areas of concentrated industrial operations. In 14 considering any new land use not contemplated in this District, the Zoning Administrator shall 15 take into account the intent of this District as expressed in this Section and in the General 16 Plan.

17 SEC. 210.9. PDR-1-D: Design. The intention of this $d\underline{D}$ istrict is to retain and encourage less-18 intensive production, distribution, and repair businesses, especially the existing clusters of 19 design-related businesses. Thus, this $d\underline{D}$ istrict prohibits <u>r</u><u>R</u>esidential <u>uses</u> and <u>o</u><u>O</u>ffice <u>uses</u>, and 20 limits<u>-</u> <u>r</u><u>R</u>etail and <u>i</u><u>I</u>nstitutional uses. Additionally, this <u>d</u><u>D</u> istrict prohibits heavy industrial uses, 21 which generate external noise, odors, and vibrations and engage in frequent trucking 22 activities. Generally, all other uses are permitted. In considering any new land use not 23

- 23
- 24
- 25

contemplated in this District, the Zoning Administrator shall take into account the intent of this
 District as expressed in this Section and in the General Plan.

3 SEC. 210.10. PDR-1-G: General. The intention of this *dD*istrict is to retain and encourage existing production, distribution, and repair activities and promote new business formation. 4 5 Thus, this *dD*istrict prohibits *rR*esidential and θO ffice uses, and limits *rR*etail and *iI* nstitutional 6 uses. Additionally, this *dD*istrict allows for more intensive production, distribution, and repair 7 activities than PDR-1-B and PDR-1-D but less intensive than PDR-2. Generally, all other uses 8 are permitted. In considering any new land use not contemplated in this District, the Zoning 9 Administrator shall take into account the intent of this District as expressed in this Section and in the General Plan. 10

SEC. 210.11. PDR-2: Core Production, Distribution, and Repair. The intent of this *dD*istrict 11 12 is to encourage the introduction, intensification, and protection of a wide range of light and 13 contemporary industrial activities. Thus, this *dD*istrict, prohibits new housing, large office 14 developments, large-scale retail, and the heaviest of industrial uses, such as incinerators. 15 Generally, all other uses are permitted. The conservation of existing flexible industrial 16 buildings is also encouraged. This These dDistricts permits certain non-industrial, non-17 residential uses, including small-scale <u>*r*</u><u>R</u>etail and <u>*o*</u><u>O</u>ffice, <u>*e*</u><u>E</u>ntertainment</u>, certain institutions, 18 and similar uses that would not create conflicts with the primary industrial uses or are 19 compatible with the operational characteristics of businesses in the area. Light industrial uses 20 in *these this dD*istricts may be conducted entirely within an enclosed structure, partly within 21 enclosed structures, or some functions may occur entirely in open areas. These uses may require trucking activity multiple times per day, including trucks with up to 18 wheels or more, 22

- 23
- 24
- 25

1 and occurring at any time of the day or night. As part of their daily operations, PDR activities 2 in these areas may emit noises, vibrations, odors, and other emissions, as permitted by law. 3 Within the requirements of local, state, and federal health and safety regulations, and within 4 the stipulation of this eCode, which may impose additional use size maximums and minimum 5 distance requirements on certain activities, raw materials used for production, manufacturing, 6 repair, storage, research, and distribution may be stored on site and may include chemical, 7 biological, and other hazardous, explosive, or flammable materials. In considering any new 8 land use not contemplated in this District, the Zoning Administrator shall take into account the intent of this District as expressed in this Section and in the General Plan. 9

- 10
- 11

12

ZONING CONTROL	TABLE FOR PDR	DISTRICTS
Lonnio Commol		DISTRICTS

Table 210.3

	<u>§ References</u>	<u>PDR-1-</u>	<u>PDR-1-</u>	<u>PDR-1-</u>	<u>PDR-2</u>
		<u>B</u>	<u>D</u>	<u>G</u>	
BUILDING STANDARDS					
Massing and Setbacks					
Height and Bulk Limits.	<u>§§ 102, 105,</u>	Varies. S	ee Height a	nd Bulk Maj	<u>p.</u>
	<u>106, 132.1,</u>				
	<u>250-252, 260,</u>				
	<u>270, 271.</u>				
<u>Floor Area Ratio</u>	<u>§§ 102,123,</u>	<u>3.0 to 1 in</u>	n a 40, 45, a	or 48-foot he	eight
	<u>124</u>			<u>50, 55, or 5</u>	•
				1 in a 65 of	
				an 85-foot	•
			or 7.5 to 1 in	<u>a height di</u>	strict ove
		<u>85 feet.</u>			
Front, Rear, and Side Setbacks	<u>§§ 130, 132,</u>	Not Requ	<u>ired</u>		
	<u>133, 134</u>				
Street Frontage and Public Realm		1			
Streetscape and Pedestrian	§ 138.1	Required			

25

	Improvements (Street Trees)						
1	Ground Floor Standards	§ 145.5	Ground f	loor spaces	with a mini	mum of 17	
2	<u>Stound Proof Standards</u>	<u>x 1 10.0</u>	feet floor			<u>nun 0j 17</u>	
2	Street Frontage, Required Ground	§ 145.4	As specified in § 145.4, certain streets and				
3	Floor Commercial				l to have "ad		
-			commercial uses"				
4	Street Frontage, Parking and	§ 155(r)	As specifi	ied in § 155	(<i>r</i>)		
5	Loading access restrictions						
5	Artworks and Recognition of	§ 429	Not Requ	ired			
6	Artists and Architects						
	<u>Miscellaneous</u>						
7	Large Lot Subdivision	<u>§ 121.9</u>		ng, re-subd			
8					adjustment		
0			-		o or greater		
9			-	•	<u>nto one or n</u>	<u>iore</u>	
				<u>arcels requi</u>			
10	<u>Large Project Review</u>	<u>n/a</u>	<u>n/a</u>	<u>n/a</u>	<u>n/a</u>	<u>n/a</u>	
11	<u>Planned Unit Development*</u>	<u>§ 304</u>	<u>C</u>	<u>C</u>	<u>C</u>	<u>C</u>	
	<u>Awnings, Canopy or Marquee</u>	<u>§§ 136, 136.1</u>	<u>P</u>	<u>P</u>	<u>P</u>	<u>P</u>	
12	<u>Signs</u>	<u>§ 607</u>	As permitted by Section § 607				
13	<u>* Residential Uses are not</u> permitted						
15	permitted						
14	Zoning Category	§ References	PDR-1-	PDR-1-	PDR-1-	PDR-2	
		<u>., , , , , , , , , , , , , , , , , , , </u>	B	\overline{D}	G		
15	RESIDENTIAL STANDARDS &U	VSES					
16							
10	- Development Standards	-	-	-	-	-	
17	Usable Open Space [Per Dwelling	<u>§§ 135, 136</u>	<u>N/A</u>	N/A	<u>N/A</u>	<u>N/A</u>	
10	Unit]	<u></u>	1.1/11	<u>1011</u>	<u></u>	<u></u>	
18	Residential Parking Requirements	<u>§§ 151.1, 161</u>	<u>N/A</u>	N/A	N/A	N/A	
19	Residential Conversion,	§ 317			ndatory DR/		
	Demolition, or Merger		or more u		·		
		•	. —				
20	<u>Use Characteristics</u>						
	<u>Use Characteristics</u> Single Room Occupancy	<u>§ 102</u>	NP	NP	NP	NP	
20 21		<u>§ 102</u> § 102	<u>NP</u> <u>NP</u>	<u>NP</u> <u>NP</u>	<u>NP</u> <u>NP</u>	<u>NP</u> <u>NP</u>	
21	Single Room Occupancy						
	Single Room Occupancy Student Housing						

		88.100		ND	110	
1	Senior Housing	<u>§§ 102,</u> 202.2(f)	<u>NP</u>	<u>NP</u>	<u>NP</u>	<u>NP</u>
2	Group Housing	<u>§ 208</u>	NP	<u>NP</u>	<u>NP</u>	NP
2	<u>Homeless Shelter</u>	<u>§§102, 208</u>	<u>NP</u>	<u>NP</u>	<u>NP</u>	<u>NP</u>
3		T				
4	Zoning Category	<u>§ References</u>	<u>PDR-1-</u>	<u>PDR-1-</u>	<u>PDR-1-</u>	<u>PDR-2</u>
4			<u>B</u>	<u>D</u>	<u>G</u>	
5	<u>NON-RESIDENTIAL USES & ST</u> Development Standards	<u>ANDAKDS</u>				
6	Off-Street Parking	<u>§§ 150, 151,</u>	Parking	None Requ	uired.	Parking
7		<u>151.1</u>	<u>required</u>	<u>Maximums</u>		<u>required</u>
7			<u>per</u>	Planning (<u>per</u>
8			<u>Section</u>	Section 15	<u>1.1</u>	<u>Section</u>
		8 2 1 0 2 ()	<u>151.</u>	5.000	2 500	<u>151.</u>
9	<u>Use Size Limits for Retail Sales</u> and Service Uses	<u>§ 210.3(a)</u>	<u>See</u> Chart	<u>5,000</u>	<u>2,500</u>	<u>See</u> Chart
10	<u>una service Oses</u>		<u>Chart</u> 210.3A	<u>gross</u> <u>square</u>	<u>gross</u> <u>square</u>	<u>Chart</u> 210.3A
10			210.511	<u>feet per</u>	<u>feet per</u>	210.511
11				lot, see	lot, see	
12				reference	reference	
12				<u>(10)</u>	<u>(9)</u>	
13				<u>below</u>	<u>below</u>	
	Use Size Limits for Non-Retail	<u>§ 210.3(a)</u>	<u>See</u>	<u>n/a</u>	<u>n/a</u>	<u>See</u>
14	Sales and Service Uses		<u>Chart</u>			<u>Chart</u>
15			<u>210.3A</u>			<u>210.3A</u>
	PDR Building Replacement	<u>§ 230</u>	Demolitic	on of buildin	gs housing	PDR
16		<u></u>		ires replace	• •	
17			as specifi	ed in Section	<u>n 230</u>	Ū.
	Commercial Use Characteristics	-		1	1	
18	<u>Drive-up Facility</u>	<u>§ 102</u>	<u>P</u>	<u>P</u>	<u>P</u>	<u>P</u>
19	<u>Formula Retail</u>	<u>§§ 102,</u> <u>303.1, 786</u>	<u>P(17)</u>	<u>P</u>	<u>P</u>	<u>P(17)</u>
20	<u>Open Air Sales</u>	<u>§ 102</u>	<u>P</u>	<u>P</u>	<u>P</u>	<u>P</u>
20	Outdoor Activity Area	<u>§ 102</u>	<u>P</u>	<u>P</u>	<u>P</u>	<u>P</u>
21	Small Enterprise Workspace	<u>§§ 102,</u> 202.2(g)	<u>NP</u>	<u>P</u>	<u>P</u>	<u>NP</u>
22	Walk-up Facility	<u>§ 102</u>	<u>P</u>	P	P	<u>P</u>
00	Waterborne Commerce	<u>§ 102</u>	NP	<u>NP</u>	NP	<u>P</u>
23	<u></u>	<u> </u>	<u> </u>	ı ———	I <u> </u>	

Agricultural Uses*	<u>§ 102,</u>	<u>P</u>	<u>P</u>	<u>P</u>	<u>P</u>
Agricultural Uses*	$\frac{8102}{202.2(c)}$	<u>r</u>	<u>r</u>	<u>r</u>	<u> </u>
Automotive Use Category		1			
Automotive Uses*	<u>§§ 102,</u> 202.2(b, 142)	<u>NP</u>	<u>P</u>	<u>P</u>	<u>P</u>
Automotive Repair	<u>§ 102</u>	<u>P(3)</u>	<u>P</u>	<u>P</u>	<u>P</u>
Automotive Sale/Rental	<u>§ 102</u>	<u>P</u>	<u>P(4)</u>	<u>P</u>	<u>P</u>
Automotive Service Station	<u>§§ 102,</u> 202.2(b)	<u>P</u>	<u>P</u>	<u>P</u>	<u>P</u>
Automotive Wash	<u>§§ 102,</u> 202.2(b)	<u>P</u>	<u>P</u>	<u>P</u>	<u>P</u>
Gas Station	<u>§§ 102,</u> <u>202.2(b),</u> 187.1, 228	<u>P</u>	<u>P</u>	<u>P</u>	<u>P</u>
Parking Garage, Private	<u>§ 102</u>	<u>C</u>	<u>C</u>	<u>C</u>	<u>C</u>
Parking Garage, Public	<u>§ 102</u>	<u><u>C</u></u>	<u>C</u>	<u><u>C</u></u>	
Parking Lot, Private	<u>§§ 102, 142,</u> 156	<u><u>C</u></u>	<u>NP</u>	<u><u>C</u></u>	<u>C</u>
Parking Lot, Public	<u>§§ 102, 142,</u> 156	<u>C</u>	<u>NP</u>	<u>C</u>	<u>C</u>
Service, Motor Vehicle Tow	<u>§ 102</u>	P	<u>P</u>	<u>P</u>	<u>P</u>
Entertainment and Recreation U	se Category			·	-
<u>Entertainment and Recreation</u> Uses <u>*</u>	<u>§ 102</u>	<u>P</u>	<u>P</u>	<u>P</u>	<u>P</u>
Entertainment, General	<u>§ 102</u>	<u>P(5)</u>	<u>P</u>	<u>P</u>	<u>P</u>
<u>Entertainment, Nighttime</u>	<u>§ 102</u>	<u>P(5)</u>	<u>P</u>	<u>P</u>	<u>P</u>
Entertainment, Outdoor	<u>§ 102</u>	<u>NP</u>	<u>P</u>	<u>P</u>	<u>P</u>
Livery Stable	<u>§ 102</u>	<u>NP</u>	<u>P</u>	<u>P</u>	<u>P</u>
<u>Movie Theater</u>	<u>§ 102, 202.4</u>	<u>P(6)</u>	<u>P(6)</u>	<u>P(6)</u>	<u>P(6</u>
<u>Sports Stadium</u> In dustrial Use Category	<u>§ 102</u>	<u>NP</u>	<u>C</u>	<u>C</u>	<u>C</u>
Industrial Use Category Auto Wrecking	88 102	NP	NP	ND	C
<u>Auto Wrecking</u>	<u>§§ 102,</u> <u>202.2(d)</u>	<u>NP</u>	<u>NP</u>	<u>NP</u>	<u>C</u>
Automobile Assembly	<u>§§ 102,</u> 202.2(d)	<u>NP</u>	<u>C</u>	<u>C</u>	<u>P</u>
Food Fiber and Beverage	<u>§§ 102,</u>	<u>NP</u>	<u>P</u>	<u>P</u>	<u>P</u>
<u>Processing 1</u>	<u>202.2(d)</u>				

24

1	Food Fiber and Beverage	<u>§§ 102,</u>	<u>NP</u>	<u>C</u>	<u>C</u>	<u>C</u>
1	Processing 2	<u>202.2(d)</u>				
2	<u>Grain Elevator</u>	<u>§§ 102,</u> 202.2(d)	<u>NP</u>	<u>P</u>	<u>NP</u>	<u>P</u>
3	Hazardous Waste Facility	<u>§§ 102,</u> 202.2(d)	<u>NP</u>	<u>NP</u>	<u>NP</u>	<u>C</u>
4	Junkyard	<u>§§ 102,</u> 202.2(<i>d</i>)	<u>NP</u>	<u>NP</u>	<u>NP</u>	<u>P</u>
5	Livestock Processing 1	<u>§§ 102,</u>	<u>NP</u>	<u>NP</u>	<u>NP</u>	<u>C</u>
6	Livestock Processing 2	<u>202.2(d)</u> <u>§§ 102,</u>	<u>NP</u>	<u>NP</u>	<u>NP</u>	<u>NP</u>
7 8	Manufacturing 1, Heavy	$\frac{202.2(d)}{\frac{\$\$ 102,}{202.2(d)}}$	<u>NP</u>	<u><u>C</u></u>	<u><u>C</u></u>	<u><u>C</u></u>
9	Manufacturing 2 Heavy	<u>202.2(d)</u> <u>§§</u>	<u>NP</u>	<u>NP</u>	<u><u>C</u></u>	<u><u>C</u></u>
10	Manufacturing 3, Heavy	<u>102,202.2(d)</u> <u>§§ 102,</u> 2022.2(1)	<u>NP</u>	<u>NP</u>	<u>NP</u>	<u><u>C</u></u>
11	Manufacturing, Light	$\frac{202.2(d)}{\frac{\$\$ 102,}{202.2(d)}}$	<u>P(5)</u>	<u>P</u>	<u>P</u>	<u><u>P</u></u>
12	<u>Ship Yard</u>	$\frac{202.2(d)}{\frac{\$\$ 102,}{202.2(d)}}$	<u>NP</u>	<u>NP</u>	<u>NP</u>	<u><u>C</u></u>
13 14	Metal Workshop	$\frac{202.2(d)}{\frac{\$\$ 102,}{202.2(d)}}$	<u>NP</u>	<u>P</u>	<u>P</u>	<u><u>P</u></u>
15	<u>Storage Yard</u>	$\frac{202.2(d)}{\frac{\$\$ 102,}{202.2(d)}}$	<u>P(5)</u>	<u>P</u>	<u>P</u>	<u>P</u>
16	Storage, Volatile Materials	<u>202.2(d)</u> <u>§§ 102,</u> 202.2(d)	<u>NP</u>	<u>NP</u>	<u>NP</u>	<u>C</u>
17	Truck Terminal	$\frac{202.2(d)}{\frac{\$\$ 102,}{202.2(d)}}$	<u>NP</u>	<u>P</u>	<u>P</u>	<u>P</u>
18	Institutional Use Category	<u>202.2(<i>u</i>)</u>				
10	<u>Child Care Facility</u>	<u>§ 102</u>	NP	P	NP	NP
19	Community Facility	<u>§ 102</u>	<u>P</u>	<u>P</u>	<u>P</u>	<u>P</u>
20	Community Facility, Private	<u>§ 102</u>	<u>P</u>	P	<u>P</u>	P
0 4	<u>Hospital</u>	<u>§ 102</u>	<u>NP</u>	NP	<u>NP</u>	<u>NP</u>
21	Job Training	<u>§ 102</u>	<u>P(7)</u>	<u>P(7)</u>	<u>P(7)</u>	<u>P(7)</u>
22	Medical Cannabis Dispensary	<u>§§ 102,</u> 202.2(e)	<u>NP</u>	<u>NP</u>	<u>NP</u>	<u>NP</u>
23	L	· · · · · · · · · · · · · · · · · · ·	1	1	1	I

24

	Philanthropic Admin. Services	§ 102	NP	NP	NP	NP
1	Post-Secondary Ed. Institution	§ 102	$\overline{P(7)}$	$\overline{P(7)}$	NP	NP
2	Public Facilities	<u>§ 102</u>	<u>C</u>	<u>C</u>	<u>C</u>	<u>C</u>
2	Religious Institution	<u>§ 102</u>	$\overline{P(7)}$	$\overline{P(7)}$	$\overline{P(7)}$	$\overline{P(7)}$
3	Residential Care	<u>§ 102</u>	NP	NP	NP	NP
	<u>School</u>	<u>§ 102</u>	<u>P(7)</u>	<u>P(7)</u>	NP	NP
4	Social Service or Philanthropic	<u>§ 102</u>	<u>P(5)</u>	<u>P(8)</u>	<u>P(8)</u>	<u>P(5)</u>
5	<u>Facility</u>					
0	<u>Trade School</u>	<u>§ 102</u>	<u>P(7)</u>	<u>P(7)</u>	<u>P(7)</u>	<u>P(7)</u>
6	Sales and Service Use Category					
-	Retail Sales and Service Uses*	<u>§§ 102,</u>	<u>P(1)</u>	<u>P(10)</u>	<u>P(9)</u>	<u>P(1)</u>
7		202.2(a)				
8	<u>Adult Business</u>	<u>§ 102</u>	<u>NP</u>	<u>P</u>	<u>P</u>	<u>P</u>
0	<u>Animal Hospital</u>	<u>§ 102</u>	<u>P</u>	<u>P</u>	<u>P</u>	<u>P</u>
9	<u>Cat Boarding</u>	<u>§ 102</u>	<u>P</u>	<u>P</u>	<u>P</u>	<u>P</u>
_	Grocery Store, General	<u>§§ 102, 202.3</u>	<u>P(1)</u>	<u>P(13)</u>	<u>P(12)</u>	<u>P(1)</u>
0	<u>Gym</u>	<u>§ 102</u>	<u>P(1)</u>	<u>P(13)</u>	<u>P(12)</u>	<u>P(1)</u>
1	<u>Hotel</u>	<u>§ 102</u>	<u>NP</u>	<u>NP</u>	<u>NP</u>	<u>NP</u>
•	<u>Kennel</u>	<u>§ 102</u>	<u>NP</u>	<u>P</u>	<u>P</u>	<u>P</u>
2	<u>Massage Establishment</u>	<u>§ 102</u>	<u>C</u>	<u>C</u>	<u>C</u>	<u>C</u>
_	<u>Massage, Foot/Chair</u>	<u>§ 102</u>	<u>P</u>	<u>P</u>	<u>P</u>	<u>P</u>
3	<u>Mortuary</u>	<u>§ 102</u>	<u>P</u>	<u>NP</u>	<u>P</u>	<u>P</u>
4	<u>Motel</u>	<u>§§ 102,</u>	<u>NP</u>	<u>NP</u>	<u>NP</u>	<u>NP</u>
-		202.2(a)				
5	<u>Services, Health</u>	<u>§ 102</u>	<u>P(3)</u>	<u>P(8)</u>	<u>P(8)</u>	<u>P(5)</u>
~	<u>Storage, Self</u>	<u>§ 102</u>	<u>NP</u>	<u>NP</u>	<u>NP</u>	<u>NP</u>
6	<u>Trade Shop</u>	<u>§ 102</u>	<u>P(11)</u>	<u>P</u>	<u>P</u>	<u>P</u>
7	Non-Retail Sales and Service*	<u>§ 102</u>	<u>P(2)</u>	<u>NP(14)</u>	<u>NP(14)</u>	<u>P(2)</u>
	Catering	<u>§ 102</u>	<u>P(5)</u>	<u>P</u>	<u>P</u>	<u>P</u>
8	Laboratory	<u>§ 102</u>	<u>P(16)</u>	<u>P</u>	<u>P</u>	<u>P</u>
_	<u>Life Science</u>	<u>§ 102</u>	<u>NP</u>	<u>NP</u>	<u>NP</u>	<u>NP</u>
9	<u>Services, Business</u>	<u>§ 102</u>	<u>P</u>	<u>P</u>	<u>P</u>	<u>P</u>
0	<u>Storage, Commercial</u>	<u>§ 102</u>	<u>P(5)</u>	<u>P</u>	<u>P</u>	<u>P</u>
1	<u>Storage, Wholesale</u>	<u>§ 102</u>	<u>P(5)</u>	<u>P</u>	<u>P</u>	<u>P</u>
1	<u>Trade Office</u>	<u>§ 102</u>	<u>P</u>	<u>P</u>	<u>P</u>	<u>P</u>
2	<u>Wholesale Sales</u>	<u>§ 102</u>	<u>P(5)</u>	<u>P</u>	<u>P</u>	<u>P</u>
	Utility and Infrastructure Use Cat	egory				

	Community Recycling Center	§ 102	<u>NP</u>	<u>NP</u>	P	<u>P</u>
1	Internet Service Exchange	<u>§ 102</u>	<u>C</u>	<u>C</u>	$\frac{L}{C}$	<u> </u>
2	Power Plant	§ 102	NP	NP	<u>C</u>	<u>C</u>
2	Public Transportation Facility	<u>§ 102</u>	NP	<u>C</u>	<u>C</u>	<u>C</u>
3	Public Utilities Yard	<u>§ 102</u>	<u>P(5)</u>	<u>P</u>	<u>P</u>	<u>P</u>
4	<u>Utility Instillation</u>	<u>§ 102</u>	<u>C</u>	<u>P</u>	<u>P</u>	<u>P</u>
4	Wireless Telecommunications	<u>§ 102</u>	<u>C</u>	<u>P(15)</u>	<u>P(15)</u>	<u>P(15)</u>
5	<u>Services Facility</u>					
6	<u>* not listed below</u>					
	(1) See Chart 210.3A					
7	(2) See Chart 210.3A					
8	(3) NP above 7,500 Gross Square F		_			
U	(4) Required to be in an enclosed bu	<u>uilding, NP if ope</u>	erated on o	<u>pen lot</u>		
9	(5) NP above 5000 Gross Square					
10	<u>Feet</u> (6) More than 3 screens NP					
10	(7) NP above 20,000 Gross Square .	Feet. Housing is	s not permi	tted		
11	(8) C if above 5,000 Gross Square H		r			
12	(9) In this District, all uses with this	<u>s reference numl</u>	ber are limi	ted to a cun	iulative tota	ul of 2,500
12	<u>Gross Square Feet per lot</u>					
13	(10) In this District, all uses with the	<u>is reference num</u>	<u>ber are lim</u>	ited to a cur	nulative tote	<u>al of</u>
4.4	5,000 Gross Square Feet per lot	1.1	1. 5.000	C C	E (
14	(11) Printing shop and newspaper p (12)C required if larger than 2,500			-		0 Cross
15	Square Feet must include equipmen	÷	<u>^</u>			
4.0	activities.	i ana space jor n		<u>is una cara</u>	io vaseniar	-
16	(13)C required if larger than 5,000	Gross Square Fe	et per lot;	Gyms great	er than 5,00	00 Gross
17	Square Feet must include equipment	t and space for w	veight- liftin	ng and card	io- vascular	•
	<u>activities.</u>					
18	(14) NP unless in a designated land		•			
19	(15) C required if taller than 25 feet within 1000 fact of an B District and			*		~
10	within 1000 feet of an R District and					
20	<u>three meters or a composite diameter of antennae in excess of six meters. See definition in 102</u> for more information.					
21	jor more information. (16) NP Above 2500 Gross Square Feet					
<u>ک</u> ۱	(17) C required for properties within		t Formula	<u>Retail</u> Restr	<u>icted U</u> se D	<u>istrict</u>
22	(§786), which includes properties fr					
22	<u>Street.</u>					
23						
24						
05						

SEC. 210.3A

<u>In or</u>	- der to preserve land and l	building space for light	industrial activities, non-accessory retail
and office us	ses that exceed the square	footage stated in the ta	able below shall not be permitted in PDR-
I-B and PD	R-2 Districts. The use are	ea shall be measured a	us the occupied floor area of all retail or
ffices activi	ities on a lot that have a (A	1) or (2) in the respecti	ive zoning district's use control column in
Table 210.3	(Zoning Control Table fo	or PDR Districts). Addi	itionally, a cumulative use size maximum
upplies in F	PDR-1-B and PDR-2 Dist	tricts, such that the co	ombined floor area of any and all uses
ermitted by	Table 210.3 with a (1) or	(2) in the respective zor	ning district's use control column may not
<u>exceed the li</u>	mits stated in the table bel	<u>ow for any given lot.</u>	
These	e use size maximum limits	shall not apply to acce	essory uses, as defined in Section 204.3 of
this Code.			
		<u>Table 210.3A</u>	
<u>District</u>	<u>Cumulative Use Size</u> Limit, All Uses in Chart 210.3 followed by a (1)	<u>Cumulative Use Size</u> <u>Limit, All Uses in</u> <u>Chart 210.3 followed</u> by a (2)	Total Size Maximum. All Uses in Chart 210.3 followed by a (1) or (2) Combined
PDR-1-B	2,500 sq. ft.	5,000 sq. ft.	7,500 sq. ft.
<u>PDR-2</u>	2,500 sq. ft.	5,000 sq. ft.	5,000 sq. ft.
			·
	-C-M DISTRICTS: HEA		
			tain heavy commercial uses not permitted
			plesaling and business services, and some
light manufe	acturing and processing a	re also permitted thou	igh limited in most cases to less than an

1	entire building. In recognition of the potentially adverse effects of these heavy uses and the proximity of
2	these districts to residential and other commercial areas, standards are imposed as to enclosure within
3	buildings and screening of outdoor uses.
4	
5	
6	
7	
8	
9	
10	
11	
12	
13	
14	
15	
16	
17	
18	
19	
20	
21	
22	
23	
24	
25	

SEC. 212. ADDITIONAL REQUIREMENTS FOR USES IN CERTAIN C AND M DISTRICTS.

2	In the following C and M Districts, the permitted uses indicated in Sections 215 through 227
3	shall be subject to the additional requirements contained in this Section 212.
4	(a) Uses in Enclosed Buildings. In C-2 Districts, all permitted uses, and all storage, servicing,
5	fabricating, processing or repair uses accessory thereto, shall be conducted within enclosed buildings,
6	with the exceptions of:
7	(1) Those uses indicated by an asterisk (*) in the column for the district;
8	(2) Accessory off-street parking and loading areas where permitted;
9	(3) Accessory outdoor dining areas where permitted;
10	(4) Accessory recreation areas where permitted; and,
11	(5) Mobile Food Facilities as defined in Section 102.34.
12	(b) Drive-up Facilities. In C-3 Districts, a Drive-up Facility, as defined in Section 790.30 of
13	this Code, shall not be permitted.
	(c) Required Ground-floor Commercial Frontage in C-3 Districts.
14	(c) Required Ground-floor Commercial Prontage in C-5 Districts.
14 15	(c) Required Ground-fiber Commercul Fromage in C-5 Districts. (1) Purpose. The purpose of this section is to assure continuity of retail and consumer
15	(1) Purpose. The purpose of this section is to assure continuity of retail and consumer
15 16	(1) Purpose. The purpose of this section is to assure continuity of retail and consumer service uses in the C-3-R District, and in other important commercial streets in C-3 Districts.
15 16 17	(1) Purpose. The purpose of this section is to assure continuity of retail and consumer service uses in the C-3-R District, and in other important commercial streets in C-3 Districts. (2) Applicability.
15 16 17 18	(1) Purpose. The purpose of this section is to assure continuity of retail and consumer service uses in the C-3-R District, and in other important commercial streets in C-3 Districts. (2) Applicability. (A) In the C-3-R District, along any block frontage that is entirely within such
15 16 17 18 19	(1) Purpose. The purpose of this section is to assure continuity of retail and consumer service uses in the C-3-R District, and in other important commercial streets in C-3 Districts. (2) Applicability. (A) In the C-3-R District, along any block frontage that is entirely within such district or partly in such district and partly in the C-3-O District, where such block frontage faces a
15 16 17 18 19 20	(1) Purpose. The purpose of this section is to assure continuity of retail and consumer service uses in the C-3-R District, and in other important commercial streets in C-3 Districts. (2) Applicability. (A) In the C-3-R District, along any block frontage that is entirely within such district or partly in such district and partly in the C-3-O District, where such block frontage faces a street 40 feet or more in width;
15 16 17 18 19 20 21	(1) Purpose. The purpose of this section is to assure continuity of retail and consumer service uses in the C-3-R District, and in other important commercial streets in C-3 Districts. (2) Applicability. (A) In the C-3-R District, along any block frontage that is entirely within such district or partly in such district and partly in the C-3-O District, where such block frontage faces a street 40 feet or more in width; (B) On building frontages facing Destination Alleyways, as defined in the
15 16 17 18 19 20 21 22	(1) Purpose. The purpose of this section is to assure continuity of retail and consumer service uses in the C-3-R District, and in other important commercial streets in C-3 Districts. (2) Applicability. (A) In the C-3-R District, along any block frontage that is entirely within such district or partly in such district and partly in the C-3-O District, where such block frontage faces a street 40 feet or more in width; (B) On building frontages facing Destination Alleyways, as defined in the

1	(C) Along any street frontage facing Market Street in all C-3 Districts except the
2	Van Ness and Market Downtown Residential Special Use District.
3	(3) Controls.
4	(A) Ground Story. Permitted uses listed in Sections 218 and 221 shall be located
5	facing such street in the ground story of any building. At least 1/2 the total width of any new or
6	reconstructed building, parallel to and facing such street, shall be devoted at the ground story to
7	entrances, show windows or other displays of such uses.
8	(B) All Levels. All other permitted uses shall be located either on stories above
9	or below the ground story or at a distance of not less than 20 feet behind each street frontage at the
10	ground story. No more than 1/3 the width of any lot, parallel to and facing such street, shall be devoted
11	to entrances to such other permitted uses.
12	(d) Hazardous, Noxious, or Offensive Uses Prohibited. No use listed as permitted in any C
13	District or M-1 District shall include any use that is hazardous, noxious or offensive for reasons
14	described in Section 202(c) of this Code.
15	SEC. 213. USES PERMITTED IN C, M, AND PDR DISTRICTS.
16	(a) The uses listed in Sections 215 through 227 are permitted in C, M, and PDR Districts as
17	indicated by the following symbols in the respective columns for each district:
18	P: Permitted as a principal use in this district.
19	C: Subject to approval by the City Planning Commission as a conditional use in this district as
20	provided in Section 303 of this Code.
21	NA: This listing not applicable to this district, as the same use is listed subsequently for the
22	district with fewer restrictions.
23	
24	
25	

Blank Space: Not permitted in this district.

(b) The Section titles are intended only as an aid to use of this Code and are not binding as to 2 3 interpretation of these Sections. In general, but not in all cases, uses that are more widely permitted in C, M, and PDR Districts are listed in earlier Sections. Uses listed in an earlier Section shall not 4 5 include any use first specifically listed in a later Section. Where the same use is listed as permitted two 6 or more times for the same district, with different restrictions, the permitted listing with the fewest 7 restrictions shall prevail for that district. 8 (c) Determinations as to the classification of uses not specifically listed shall be made in the 9 manner indicated in Sections 202 and 307(a) of this Code. 10 (d) Reference should be made to Sections 204 through 204.5 for regulations pertaining to accessory uses permitted for principal and conditional uses listed in Sections 215 through 227. 11 12 (e) Reference should also be made to the other Articles of this Code containing provisions 13 relating to definitions, off-street parking and loading, dimensions, areas and open spaces, nonconforming uses, height and bulk districts, signs, historic preservation, and other factors affecting 14 15 the development and alteration of properties in these use districts.

16 SEC. 210.5. 210.4. M Districts: Industrial

- SEC. 210.4. M-1 Districts: Light Industrial. *These are one of two types of districts providing land for industrial development.* In general, the M-1 Districts are more suitable for smaller industries dependent upon truck transportation, while the M-2 Districts are more suitable for larger industries served by rail and water transportation and by large utility lines. In M-1 Districts, most industries are permitted, but some with particularly noxious characteristics are excluded.
- 23
- 24
- 25

The permitted industries have certain requirements as to enclosure, screening, and minimum
 distance from Residential Districts.

3 SEC. 210.6. M-2 Districts: Heavy Industrial. These *dD*istricts are the least restricted as to 4 use and are located at the eastern edge of the City, separated from residential and 5 commercial areas. The heavier industries are permitted, with fewer requirements as to 6 screening and enclosure than in M-1 Districts, but many of these uses are permitted only as 7 conditional uses or at a considerable distance from Residential Districts. Most of the land 8 zoned M-2 is controlled by the Port of San Francisco.

Table 210.4

ZONING CONTROL TABLE FOR M DISTRICTS

12	Zoning Category	<u>§ References</u>	<u>M-1</u>	<u>M-2</u>
12	BUILDING STANDARDS			
13	Massing and Setbacks			
14	Height and Bulk Limits.	<u>§§ 102, 105, 106,</u>	Varies. See Height and B	ulk District Maps
14	<u>(See Height and Bulk Map</u>	<u>250—252, 260, 261,</u>		
15	for specific property	<u>270, 271.</u>		
	<u>information)</u>			
16	<u>Front, Rear, and Side</u>	<u>§ § 130, 132, 133,</u>	See Residential Standard	<u>2</u>
	<u>Setbacks</u>	<u>134</u>		
17	Street Frontage and Public H	<u>Realm</u>		
18	Streetscape and Pedestrian	<u>§138.1</u>	<u>Required</u>	
10	<u>Improvements</u>			
19	<u>Street Frontage</u>	<u>§ 145.1</u>	Not Required	
-	<u>Requirements</u>			
20	Street Frontage, Required	<u>§ 145.4</u>	As specified in § 145.4, co	ertain streets and
04	Ground Floor Commercial		districts are required to h	ave "active commercial
21			<u>uses"</u>	
22	Ground Floor Standards	<u>§145.5</u>	Ground floor spaces with	a minimum clear
<u> </u>			<u>ceiling height of 15 feet re</u>	equired.
22				

23

9

10

11

1	Street Frontage, Parking and Loading access	<u>§ 155(r)</u>	As specified in § 155(r)		
2	restrictions				
	Artworks and Recognition	<u>§ 429</u>	Not required		
3	of Artists and Architects				
4	<u>Miscellaneous</u>	[[
F	Large project review	<u>§§ 121.5, 253</u>	none	C	
5	<u>Planned Unit Development</u> Awnings, Canopy or	<u>§ 304</u> §§ 136, 136.1	<u>C</u> <u>P</u>	<u>C</u> <u>P</u>	
6	<u>Marquee</u>	<u> </u>	<u>1</u>	<u>1</u>	
7	Signs	<u>§ 607</u>	As permitted by Section §	607	
	Zoning Category	<u>§ References</u>	<u>M-1</u>	<u>M-2</u>	
8	RESIDENTIAL STANDAR	DS &USES			
9	Development Standards				
10	<u>Usable Open Space [Per</u> <u>Dwelling Unit]</u>	<u>§§ 135, 136</u>	<u>At least 36 square feet if</u> <u>feet per dwelling unit if p</u>		
11	<u>Residential Parking</u> <u>Requirements</u>	<u>§§ 151, 161</u>	None required. P up to or units. C up to three space	· · ·	
12			<u>NP above.</u>		
13	<u>Rear Yard Setback</u>	<u>§ § 130, 134</u>	25 percent of the total de case less than 15 feet.	pth lot depth, but in no	
14	<u>Residential Conversion,</u> Demolition, or Merger	<u>§ 317</u>	Loss of 1-2 units mandate more units C	ory DR/Loss of 3 or	
15	Use Characteristics				
16	Single Room Occupancy	<u>§ 102</u>	<u>P</u>	<u>P</u>	
10	Student Housing	<u>§ 102</u>	<u>–</u> <u>P</u>	<u>–</u> <u>P</u>	
17					
18	<u>Residential Uses</u>				
19					
20					
21					
22					
23					
24					
25					

	Residential Density,	§ 207	C at a density ratio not e.	xceeding the number of
1	Dwelling Units	<u></u>	dwelling units permitted	0 0
2			with the distance to such	
3			from the midpoint of the point directly across the	Ū .
5			whichever permits the gr	
4			that the maximum density	
5			<u>be less than one unit for a</u>	
c			Any remaining fraction of minimum amount of lot a	• • •
6			shall be adjusted upward	· ·
7			whole number of dwellin	
8	<u>Senior Housing</u>	<u>§ 102</u>	<u>NP</u>	<u>NP</u>
9				
10	<u>Residential Density, Group</u>	<u>§ 208</u>	<u>C at a density ratio not e.</u>	0
10	Housing		density permitted for gro nearest R District, with the	
11			District measured from the	
12			lot line or from a point d	-
40			therefrom, whichever per provided that the maximi	<u> </u>
13			<u>case be less than one bea</u>	•
14			feet of lot area. Any rema	
15			half or more of the minim	
15			per dwelling unit shall be	
16			<u>next higher whole numbe</u> above.	<u>r of awelling units. NP</u>
17	Homeless Shelter	<u>§§102, 208</u>	<u>P</u>	<u>P</u>
10	Zoning Category	§ References	<u>M-1</u>	<u>M-2</u>
18	NON-RESIDENTIAL STAT	NDARDS & USES		
19	Development Standards			
20	Floor Area Ratio	<u>§§ 102</u> .9, 102.11 <u>,</u> <u>123, 124</u>	<u>5 to 1</u>	<u>5 to 1</u>
21	Off-Street Parking, Non-	<u>§§ 150, 151,</u>	None Required.	Minimum parking
22	<u>Residential</u>		Maximums set in	required per Section
			Planning Code Section 151.1	<u>151.</u>
23			<u>1.1.1</u>	
24				

- -

1	Commercial Use Characteri			
I	Drive-up Facility	<u>§102</u>	<u>C</u>	<u>C</u>
2	<u>Formula Retail</u>	<u>§§102, 303.1, 786</u>	<u>P(2)</u>	<u>P(2)</u>
	<u>Open Air Sales</u>	<u>§102</u>	<u>P</u>	<u>P</u>
3	Outdoor Activity Area	<u>§102</u>	<u>P</u>	<u>P</u>
4	Walk-up Facility	<u>§102</u>	<u>P</u>	<u>P</u>
4	<u>Waterborne Commerce</u>	<u>§102</u>	<u>P</u>	<u>P</u>
5	Agricultural Use Category			
-	Agricultural Uses*	<u>§§102, 202.2(c)</u>	<u>P</u>	<u>P</u>
6	Automotive Use Category			
7	Automotive Uses*	<u>§§102, 202.2(b)</u>	<u>P</u>	<u>P</u>
7	Parking Garage, Private	<u>§102</u>	<u>C</u>	<u>C</u>
8	Parking Garage, Public	<u>§102</u>	<u>C</u>	<u>C</u>
Ũ	Parking Lot, Public	<u>§102, 142, 156</u>	<u>C</u>	<u>C</u>
9	Entertainment and Recreation	on Use Category		
40	Entertainment and	<u>§102</u>	<u>P</u>	<u>P</u>
10	Recreation Uses*			
11	Industrial Use Category			
••	<u>Auto Wrecking</u>	<u>§§102, 202.2(d)</u>	<u><u>C</u></u>	<u>C</u>
12	Automobile Assembly	<u>§§102, 202.2(d)</u>	<u>P</u>	<u>P</u>
40	Food ,Fiber and Beverage	<u>§§102, 202.2(d)</u>	<u>P</u>	<u>P</u>
13	<u>Processing 1</u>			
14	Food ,Fiber and Beverage	<u>§§102, 202.2(d)</u>	<u>NP</u>	<u>P</u>
14	<u>Processing 2</u>			
15	<u>Grain Elevator</u>	<u>§§102, 202.2(d)</u>	<u>NP</u>	<u>P</u>
	Hazardous Waste Facility	<u>§§102, 202.2(d)</u>	<u>NP</u>	<u>C</u>
16	<u>Junkyard</u>	<u>§§102, 202.2(d)</u>	<u>NP</u>	<u>P</u>
17	<u>Livestock Processing 1</u>	<u>§§102, 202.2(d)</u>	<u>P</u>	<u>P</u>
17	<u>Livestock Processing 2</u>	<u>§§102, 202.2(d)</u>	<u>NP</u>	<u>C</u>
18	<u>Manufacturing 1, Heavy</u>	<u>§§102, 202.2(d)</u>	<u>P</u>	<u>P</u>
	Manufacturing 2 Heavy	<u>§§102, 202.2(d)</u>	<u>C</u>	<u>P</u>
19	<u>Manufacturing 3, Heavy</u>	<u>§§102, 202.2(d)</u>	<u>NP</u>	<u>P</u>
20	Manufacturing, Light	<u>§§102, 202.2(d)</u>	<u>P</u>	<u>P</u>
20	<u>Metal Workshop</u>	<u>§§102, 202.2(d)</u>	<u>P</u>	<u>P</u>
21	<u>Ship Yard</u>	<u>§§102, 202.2(d)</u>	<u>NP</u>	<u>P</u>
	<u>Storage Yard</u>	<u>§§102, 202.2(d)</u>	<u>P</u>	<u>P</u>
22	Storage, Volatile Materials	<u>§§102, 202.2(d)</u>	<u>NP</u>	<u>C</u>
23	<u>Truck Terminal</u>	<u>§§102, 202.2(d)</u>	<u>C</u>	<u>C</u>
7.3				

24

	Institutional Use Category			
1	Institutional Uses*	<u>§102</u>	<u>P</u>	<u>P</u>
2	Child Care Facility	<u>§102</u>	<u>P</u>	<u>NP</u>
-	<u>Hospital</u>	<u>§102</u>	<u>C</u>	<u>NP</u>
3	Medical Cannabis	<u>§102, §202.2(g)</u>	<u>NP</u>	<u>NP</u>
4	<u>Dispensary</u>			
4	Post-Secondary Ed.	<u>§102</u>	<u>P</u>	<u>NP</u>
5	<u>Institution</u>			
Ũ	<u>Residential Care Facility</u>	<u>§102</u>	<u>P</u>	<u>NP</u>
6	<u>School</u>	<u>§102</u>	<u>P</u>	<u>NP</u>
7	Sales and Service Use Categ	<u>ory</u>		
7	<u>Retail Sales and Service</u>	<u>§102 §202.2(a)</u>	<u>P</u>	<u>P</u>
8	<u>Uses*</u>			
U	<u>Hotel</u>	<u>§102</u>	<u>C</u>	<u>C</u>
9	<u>Massage Establishment</u>	<u>§102</u>	<u>C</u>	<u>C</u>
10	<u>Motel</u>	<u>§102 §202.2(a)</u>	<u>C</u>	<u>C</u>
10	Non-Retail Sales and	<u>§102</u>	<u>P</u>	<u>P</u>
11	<u>Service*</u>			
••	Utility and Infrastructure Us			
12	Utility and Infrastructure *	<u>§102</u>	<u>P</u>	<u>P</u>
10	Internet Service Exchange	<u>§102</u>	<u>C</u>	<u>C</u>
13	Public Transportation	<u>§102</u>	<u>C</u>	<u>C</u>
14	<u>Facility</u>			
	<u>Wireless</u>	<u>§102</u>	<u>P(1)</u>	<u>P(1)</u>
15	<u>Telecommunications</u>			
4.0	<u>Services</u> <i>Facility</i>			
16	<u>* not listed below</u>			

^{17 (1)} C required if taller than 25 feet above roof, grade or height limit depending on site or if within 1000 feet of an R District and includes a parabolic antenna with a diameter in excess of three meters

²⁰ SEC. <u>234.</u> 211. P (*Public*) Districts.

21

- 23
- -
- 24
- 25

 ^{18 &}lt;u>or a composite diameter of antennae in excess of six meters. See definition in 102 for more information.</u>
 19 <u>(2) C required for properties within the Third Street Formula Retail Restricted Use District (§786),</u> which includes properties fronting Third Street between Williams Avenue and Paul Street.

1 (*a*) In addition to the use districts otherwise established by this Code, there shall also 2 be in the City a Public Use District herein referred to as a "P District," to apply to land that is 3 owned by a governmental agency and in some form of public use, including open space.

4 (b) The purpose of designating such land as a P District on the Zoning Map is to relate 5 the Zoning Map to actual land use and to the *Master General* Plan with respect to such land. Any lot in a P District may be occupied by a principal use listed in Section 211.1 234.1, or by a 6 7 conditional use listed in Section 211.2 234.2, subject to applicable regulations of this Code. 8 Principal uses not identified under Sections 211.1 and 211.2 of this Code are not permitted in any P 9 District including the limitations of Section 290 for OS (Open Space) Districts; provided, however, that on any lot in a P District, which lot is within 1/4 mile of the nearest NC-1 or Inividual Area 10 Neighborhood Commercial District as decribed in Article 7 of this Code, no accessory nonpublic use 11 12 shall be permitted, unless such use or feature complies with the controls which are applicable in any 13 NC-1 or Individual Area Neighborhood Commercial District or Restricted Use Subdistrict located within 1/4 mile of the lot, excluding the provisions of zoning category .83, as defined in Section 790.80 14 15 of Article 7.

16 SEC. <u>234.1.</u> <u>211.1</u>. PRINCIPAL USES PERMITTED, P DISTRICTS.

- 17 <u>The following uses are principally permitted in all P Districts when found to be in conformity</u>
- 18 *with the General Plan:*
- (a) Structures and uses of governmental agencies not subject to regulation by thisCode.
- 21
- 22
- 23
- -
- 24
- 25

- (b) Public structures and uses of the City and County of San Francisco, and of other
 governmental agencies that are subject to regulation by this Code, including Neighborhood
 Agriculture, as defined in *Planning Code* Section 102.35 of this Code; and,
- 4 (c) aAccessory nonpublic uses, which in P Districts may or may not be related to the
- 5 principal use, provided that they meet the following standards:
- 6 (1) If the accessory nonpublic use is located on a lot with an OS Height and Bulk
- 7 <u>designation per Section 290 of this Code, it shall occupy a de minimis amount of space so that it does</u>
- 8 not detract from the lot's principal or exclusive purpose as open space. In no case may accessory
- 9 <u>nonpublic uses occupy more than 1/3 of the total lot area occupied by the principle use;</u>
- (2) If the accessory nonpublic use is located on a lot without an OS Height and Bulk
 designation, it shall not occupy more than 1/3 of the total occupied floor area of the principle use;
- 12 (3) If the accessory nonpublic use is located within $\frac{1}{4}$ mile of a Restricted Use
- 13 <u>Subdistrict listed in Article 2 or 7, then no use prohibited in such Subdistrict may be permitted as an</u>
- 14 <u>accessory nonpublic use;</u>
- 15 (4) The accessory nonpublic use is principally permitted within the closest non-
- 16 <u>Residential District. The closest non-Residential district is defined as the non-Residential zoning</u>
- 17 <u>district that is the shortest distance between any area occupied by the accessory nonpublic use and a</u>
- 18 *parcel with a non-Residential zoning designation. If there is more than one non-Residential district that*
- 19 *meets this definition, the more permissive zoning district shall apply; and,*
- 20 (5) The proposed Accessory use is not a Formula Retail use as defined in Section 102 of
- 21 *this Code.*
- 22 (d) Neighborhood Agriculture, as defined in Section 102 of this Code;
- 23
- 24

(e) City Plazas, as defined in Section 94.1 of the Administrative Code.
(f) Any temporary use identified in Sections 205 et seq. of this Code, regardless of the zoning
district specified in that Section but subject to the time limits specified in that Section for such
temporary use;
(g) Any temporary use not considered in Subsection (f) above for which an enabling action is
taken by either the Board of Supervisors, the Recreation and Parks Commission, the Municipal
Transportation Agency Board of Directors, or other City Board or Commission with jurisdiction over
the property. Temporary uses authorized under this Subsection (g) shall be:
(A) Limited to a renewable period of no more than three years as approved by the
Zoning Administrator, and
(B) Be of a nature such that the property on which the temporary use is located can be
readily returned to the state in which it existed immediately prior to the commencement of the
temporary use.
when in conformity with the Master Plan and the provisions of other applicable codes, laws,
ordinances and regulations; provided, however, that on any lot in a P District, which lot is within 1/4
mile of the nearest NC-1 or Individual Area Neighborhood Commercial District or Restricted Use
Subdistrict described in Article 7 of this Code, no accessory nonpublic use shall be permitted, unless
such use or feature complies with the controls which are applicable in any NC-1 or Individual Area
Neighborhood Commercial District located within 1/4 mile of the lot, excluding the provisions of zoning
category .82, as defined in Section 790.80 of this Code.
SEC. 234.2. 211.2. CONDITIONAL USES, P DISTRICTS.

1	The following uses shall <i>require Conditional Use authorization from be subject to approval</i>
2	by the City Planning Commission, as provided in Section 303 of this Code, unless otherwise
3	permitted under Section 211.1 of this Code:
4	(a) For any P District, Social Service and Philanthropic Facility, Child Care Facility, School,
5	Post-Secondary Educational Institution, Religious Institution, Community Facility, Open Recreation
6	Area, Passive Outdoor Recreation and Neighborhood Agriculture as defined in Section 102 of this
7	<u>Code.</u> Those uses listed in Sections 209.3(d), (e), (f), (g), (h), (i), (j); 209.4(a); 209.5(a); 209.5(b);
8	209.5(d) if the use does not comply with the performance and operational standards as defined by
9	Section 102.35(a); 209.5(e); 209.6(b); 209.6(c); 209.9(c); and 234.2(c) and (d) of this Code.
10	Additionally, Neighborhood Agriculture, as defined in Section 102 of this Code, if it does not comply
11	with the performance and operational standards contained in Section 202.2(c.)
12	(b) <i>For P Districts located within the right-of-way of any State or federal highway:</i>
13	(1) Parking lot or garage uses when: (A) adjacent to any Eastern Neighborhoods Mixed
14	Use Districts, or the South of Market Mixed Use District, or (B) within the Market and Octavia Plan
15	<u>Area.</u>
16	With respect to any lot in a P District, which lot is within 1/4 mile of the nearest NC-1 or
17	Individual Area Neighborhood Commercial District as described in Article 7 of this Code, no accessory
18	nonpublic use shall be permitted, unless such use or feature complies with the controls which are
19	applicable in any NC-1 or Individual Area Neighborhood Commercial District or Restricted Use
20	Subdistrict located within ¼ mile of the lot, excluding the provisions of zoning category .82, as defined
21	in Section 790.80 of Article 7.
22	
23	
24	
25	

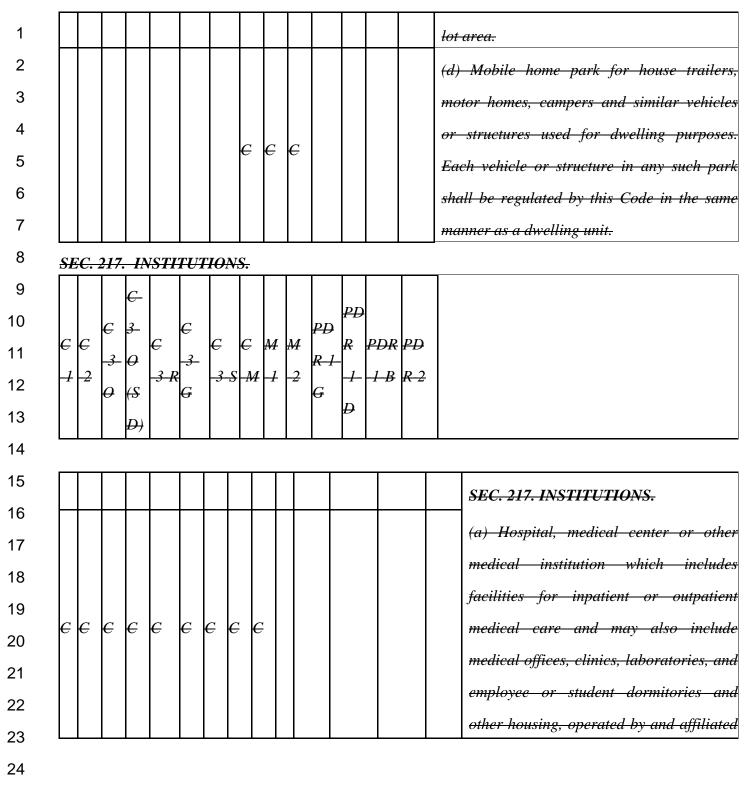
1 (c) Parking lot or garage uses listed in Sections 890.7 through 890.12 of this Code when 2 located within any P district within the Eastern Neighborhoods Mixed Use District, the South of Market 3 Mixed Use District, the Market and Octavia Plan Area, and within the right-of-way of any State or 4 federal highway. 5 (d) In any P District which is within the Eastern Neighborhoods Mixed Use District and the 6 South of Market Mixed Use District, if the use is located within the right-of-way of any State or federal 7 highway, the following uses: (1) (2) Retail and personal service uses primarily meeting the 8 needs of commuters on nearby streets and highways or persons who work or live nearby, 9 provided that: (A) The space is on the ground floor of a publicly-accessible parking 10 11 garage; 12 (B) The total gross floor area per establishment does not exceed 2,500 13 square feet: (C) The space fronts on a major thoroughfare; and 14 15 (D) The building *facade facade incorporates sufficient fenestration and* lighting to create an attractive urban design and pedestrian-oriented scale. 16 17 (c) Additionally, on property with a P District designation that the City and County of San 18 Francisco owns, any use not otherwise principally permitted in a P district as set forth in Section 234.1 19 of this Code shall be permitted with conditional use authorization, except for: 20 (1) Residential uses; 21 (2) Any use first permitted in a M-2 District; and 22 23 24 25

1	(3) Formal Retail uses where the subject P zoned lot is within 1/4 of a mile of a zoning														
2	district that prohibits Formula Retail.														
3	(2) Open-air sale of new or used merchandise, except vehicles, located within a publicly-														
4	accessible parking lot, provided that:														
5	(A) The sale of goods and the presence of any booths or other accessory appurtenances														
6	are limited to weekend and/or holiday daytime hours;														
7	(B) Sufficient numbers of publicly-accessible toilets and trash receptacles are provided														
8	on-site and are adequately maintained; and														
9	(C) The site and vicinity are maintained free of trash and debris.														
10															
11	SEC. 215. DWELLINGS.														
12															
13	$\begin{array}{c c c c} C & 3 \\ C & C & C & C & M & M \\ \hline \end{array} \begin{array}{c} PD & PD \\ PD$														
14	$\begin{bmatrix} -2 \\ -3 \\ -2 \\ -3 \\ -3 \\ -3 \\ -3 \\ -3 \\$														
15	$\begin{bmatrix} 1 & 2 \\ 0 & (S \\ S $														
16	D														
17															
18	SEC. 215. DWELLINGS.														
19	(a) Dwelling at a density ratio not exceeding														
20	the number of dwelling units permitted in the														
21	PPPPPPPCCCC														
22	District measured from the midpoint of the														
23															
24															
25															

	 -	_				 	 	
1								front lot line or from a point directly across
2								the street therefrom, whichever permits the
3								greater density; provided, that the maximum
4								density ratio in a C-1, C-2, M-1 or M-2
5								District shall in no case be less than for an
6								RM-1 District, the maximum density ratio in a
7								C-3 or C-M District shall in no case be less
8								than for an RM-4 District, and the maximum
9								density ratio in a C-3 District shall in no case
10								be less than one dwelling unit for each 125
11								square feet of lot area. The rules for
12								calculation of dwelling unit densities set forth
13								in Section 207.1 of this Code shall apply in C
14								and M Districts, except that any remaining
15								fraction of 1/2 or more of the minimum amount
16								of lot area per dwelling unit shall be adjusted
17								upward to the next higher whole number of
18								dwelling units.
19								(b) Dwelling at a density ratio greater than
20	G		C	C	C			that set forth in Subsection (a), to be
21	C		C	e	£			determined by the City Planning Commission
22								pursuant to Section 303(c) of this Code.
23								
24								

	· · · · · · ·									-		_	-	
1			D											(c) Dwelling at a density ratio not limited by
2			P											lot area.
3														(d) Mobile home park for house trailers,
4														motor homes, campers and similar vehicles or
5							G	G	G					structures used for dwelling purposes. Each
6							C	C	C					vehicle or structure in any such park shall be
7														regulated by this Code in the same manner as
8														a dwelling unit.
9														
10	<u>SEC. 2</u>	2 16.	-07	HE.	R H	OUS.	INC	.		r –	1			
11		(<u>C-</u>							₽Đ	תק			
12	$\epsilon \epsilon$	ϵ	3_	C	C	C	C	M					PDR	
13	$\frac{1}{1}$	3_		с 2 D	_3_	- <u>3-5</u>				-1-			$\frac{1}{2}$	
14		0	S	5 K	G	-3-5	-171		-2-				-2-	
15		į	D)							G	Ð			
16														
17														SEC. 215. DWELLINGS.
18														(a) Dualling at a dougity natio not apponding
														(a) Dwelling at a density ratio not exceeding
19														the number of dwelling units permitted in the
20	₽₽	₽	P	₽	₽	₽	ϵ	ϵ	ϵ					nearest R District, with the distance to such R
21														District measured from the midpoint of the
22														front lot line or from a point directly across
23														
24														
25														

	 -	r					-	T	<u>г г</u>		
1											the street therefrom, whichever permits the
2											greater density; provided, that the maximum
3											density ratio in a C-1, C-2, M-1 or M-2
4											District shall in no case be less than for an
5											RM-1 District, the maximum density ratio in a
6											C-3 or C-M District shall in no case be less
7											than for an RM-4 District, and the maximum
8											density ratio in a C-3 District shall in no case
9											be less than one dwelling unit for each 125
10											square feet of lot area. The rules for
11											calculation of dwelling unit densities set forth
12											in Section 207.1 of this Code shall apply in C
13											and M Districts, except that any remaining
14											fraction of 1/2 or more of the minimum amount
15											of lot area per dwelling unit shall be adjusted
16											upward to the next higher whole number of
17											dwelling units.
18											(b) Dwelling at a density ratio greater than
19	~		a	ā	~						that set forth in Subsection (a), to be
20	£	•	C	e (C						determined by the City Planning Commission
21											pursuant to Section 303(c) of this Code.
22		₽									(c) Dwelling at a density ratio not limited by
23	1				I	1		1	<u> </u>		



	<u> </u>		1	1	T	Т	T	1	T	1	1			1	
1															with the institution, which institution has
2															met the applicable provisions of Section
3															304.5 of this Code concerning
4															institutional master plans.
5															(b) Residential care facility providing
6															lodging, board and care for a period of
7															24 hours or more to persons in need of
8															specialized aid by personnel licensed by
9															the State of California. Such facilities
10															shall include but not necessarily be
11	₽	₽	₽	₽	₽	₽	C	₽	₽						limited to a board and care home, family
12															care home, long term nursery,
13															orphanage, rest home or home for the
14															treatment of addictive, contagious or
15															other diseases or psychological
16															disorders.
17											₽				
18											unde	₽	P	₽	(c) Clinic primarily providing outpatient
19												under	under	unde	care in medical, psychiatric or other
20	₽	₽	₽	₽	₽	₽	₽	₽	₽	₽	, <u>5,00</u>	5,000	7,500	¥	healing arts and not a part of a medical
21											э,00 Д	gsf, C	, , 500 cf	5,00	institution as specified in Subsection
22											ast	above	ъŢ	0 sf	217(a) above.
23				<u> </u>		<u> </u>			<u> </u>	<u> </u>	gsf,				

			1	1		1	I	1	1	T	1	1	1	1	
1											ϵ				
2											abov				
3											e				
4											₽				
5											unde				
6											r	₽		₽	
7											5,00	under		unde	(d) Social service or philanthropic
8	₽	₽	₽	₽	₽	₽	₽	₽	₽	₽	θ	5,000	under	r	facility providing assistance of a
9											gsf,	gsf, C		5,00	charitable or public service nature.
10												above	sf	0 sf	
11											abov				
12											e				
13															(e) Child-care facility providing less than
14															24-hour care for children by licensed
15	₽	₽	₽	₽	₽	₽	ϵ	₽	₽			₽			personnel and meeting the open-space
16															and other requirements of the State of
17															California and other authorities.
18												₽	₽		(f) Elementary school, either public or
19												under			private. Such institution may include
20	P	₽	₽	₽	₽	₽	₽	₽	P			20,000			employee or student dormitories and
21	-	<i>I</i>	<i>r</i>	r	1_	<i>_</i>			<i>I</i>			с · ·			
22													sf if no housin		other housing operated by and affiliated
23												n o	housin		with the institution.

		I	r	1		-	-	1	T	T	1		1	1	1
1												housin	g		
2												g			
3													-		(g) Secondary school, either public or
4												_	₽.		private, other than a school having
5												under			industrial arts as its primary course of
6	₽	₽	₽	₽	₽	₽	₽	₽	₽			20,000			study. Such institution may include
7												sf if no		*	employee or student dormitories and
8												housin	housin		other housing operated by and affiliated
9												ई	8		with the institution.
10															(h) Postsecondary educational institution
11															for the purposes of academic,
12															professional, business or fine-arts
13												₽	₽		education, which is required to submit an
14												under	under		institutional master plan pursuant to
15		-		-								20,000	20,000		Section 304.5 of this Code. Such
16	₽	₽	₽	₽	₽	₽	₽	₽	₽			sf if no	sf if ne	·	institution may include employee or
17												housin	housin		student dormitories and other housing
18												8	8		operated by and affiliated with the
19															institution. Such institution shall not have
20															industrial arts as its primary course of
21															study.
22							₽	₽	P	₽	₽	₽	₽	₽	(i) Secondary or postsecondary
23	L	1	1	1	1	1	1	I	1	I	<u>.</u>	1	1	<u>. </u>	1
24															

as (h)
-(h)
tion.
ame
;e in
-as
-San
Sun
ode
ode.
ode. the
s

1					-1. the parcel containing the MCD
2					cannot located within 1,000 feet from a
3					parcel containing:
4					-a. a public or private elementary or
5					secondary school and
6					b. a community facility and/or recreation
7					center that primarily serves persons
8					under 18 years of age; and
9					-2. the MCD is not located on the same
10					parcel as a facility providing substance
11					abuse services that is licensed or certified
12					by the State of California or funded by
13					the Department of Public Health;
14					
15					the premises for on or off-site
16					consumption;
17					-4. if medical cannabis is smoked on the
18					premises the dispensary shall provide
19					adequate ventilation within the structure
20					such that the doors and windows are not
21					left open for such purposes, resulting in
22					odor emission from the premises;
23					
24					

- 24
- 25

	<u> </u>	 	 	 	 	
1						
2						MCD must meet all of the requirements
3						in Article 33 of the San Francisco Health
4						Code.
5						(b) Application and Referral Process.
6						The Department of Public Health is the
7						lead agency for regulating MCDs. Final
8						City permits are issued by the
9						Department of Public Health. No
10						dispensary may open without final
11						authorization from the Department of
12						Public Health. The Planning Department
13						will review an application for a Medical
14						Cannabis Dispensary only upon receipt
15						of (1) a valid referral from the
16						Department of Public Health pursuant to
17						DPH Code Section 3304 and 3305; (2)
18						supplemental application materials
19						designated by the Planning Department;
20						and (3) a building permit application.
21						(c) Notice. Once the Department has
22						determined that the application is
23						
24						

- 25

		1				-	1	 	
1								con	uplete, a 30-day notice of application
2								sha	ll be mailed to owners and occupants
3								with	hin a 300 foot radius of the subject
4								pro	perty. Notice shall be posted on the
5								pro	ject site for no less than 30 days.
6								(d)	Hearing. A Mandatory Discretionary
7								Rev	view hearing will be scheduled at the
8								Pla	nning Commission, which may choose
9								to-	exercise its discretionary review
10								рои	vers and disapprove, modify, or
11								app	prove the dispensary.
12								(e)	Signage. Signage for the medical
13								can	nabis dispensary shall be limited to
14								one	wall sign not to exceed ten square
15								feet	t in area, and one identifying sign not
16								to e	exceed two square feet in area; such
17								sigi	ns shall not be directly illuminated.
18								Any	y wall sign, or the identifying sign if
19								the	medical cannabis dispensary has no
20								exte	e rior wall sign, shall include the
21								foll	owing language: "Only individuals
22								with	h legally recognized Medical
23									

	 -	 1					
1							Cannabis Identification Cards or a
2							verifiable, written recommendation from
3							a physician for medical cannabis may
4							obtain cannabis from medical cannabis
5							dispensaries." The required text shall be
6							a minimum of two inches in height.
7							(f) If an MCD closes for a duration
8							longer than 18 months or if the MCD's
9							license is revoked by DPH pursuant to
10							Health Code Section 3315, the MCD will
11							be considered abandoned and any
12							Planning Commission authorization for
13							the parcel shall be null and void.
14							(g) Any permit issued for a medical
15							cannabis dispensary shall contain the
16							following statement in bold-face type:
17							"Issuance of this permit by the City and
18							County of San Francisco is not intended
19							to and does not authorize the violation of
20							State or Federal law."
21							
22							
23							
24							

1	<u>SE</u>	C.2	18. K	EIA	IL Sz	ALE,	\mathbf{A}	VD	PE.	K30	NAL	SER	VICES) .	
2		C	e		C					₽Ð		₽Ð			
3	C	€ ⊰	3	C		C	C	M	M	R	PDR	R	PDR		
4	-2	0	0(S	<u> 3 R</u>	G	<u> 3 S</u>	- <i>M</i>	-1	-2	-1-	-1-D	-1-	-2		
5		0	D)		σ					G		₿			
6															SEC. 218. RETAIL SALES AND
7															PERSONAL SERVICES.
8															The uses specified in this Section shall
9															not include any use first specifically
10															listed in a subsequent Section of this
11															Code.
12											₽	₽			
13											unde	und		₽	
14											r	er		und	
15											2,50			er	
16											0-gsf		₽	2,50	
17	₽	₽		₽	₽	₽	₽	₽	₽	₽		gsf	under	θ	(a) Retail business or personal service
18											_	per	2,500	gsf	establishment.
19													gsf	per	
20											abov			lot*	
21												abo		#	
22											Groc			,	
23		<u> </u>							<u> </u>	<u> </u>	5,00	, c			
24															

1 SEC. 218. RETAIL SALES AND PERSONAL SERVICES.

1					ery	for				
2					store	Gro				
3					s, as	cery				
4					defin	stor				
5					ed in	es,				
6					Secti	as				
7					on	defi				
8					790.	ned				
9					102	in				
10					(a)	Sect				
11					and	ion				
12					Heal	790.				
13					th	102				
14					club,	(a)				
15					fitne	and				
16					55,	Hea				
17					gym	lth				
18					na-	club				
19					sium,	,				
20					or	fitn				
21					exer	ess,				
22					cise	gym				
23			 							

- 23
- 24
- 25

1				į	facili	na-				
2				i	ty	siu				
3					when	m,				
4				i	inclu	or				
5					ding	exer				
6					equi	cise				
7				i	pme	faci				
8				į	nt	lity				
9					and	whe				
10					spac	n				
11					e for	incl				
12				-	weig	udi				
13					ht-	ng				
14					liftin	equi				
15					8	p -				
16					and	men				
17					cardi	ŧ				
18					0-	and				
19					vasc	spa				
20				i	ular	ce				
21					activ	for				
22					i ties	wei				
23										

- 23
- 24 25

		-					1		, , , , , , , , , , , , , , , , , , ,					
1												ght-		
2												lifti		
3												ng		
4												and		
5												car		
6												dio-		
7												vas		
8												cula		
9												r		
10												acti		
11												vitie		
12												5		
13														*Subject to the limitations of Sections
14														121.6 and 121.8.
15														#C for the establishment of new
16														Formula Retail use, as described in
17														Section 303.1, with frontage on
18														Market Street between 6th Street and
19														the intersection of Market Street and
20														the intersection of Market Street, 12th
21														Street and Franklin Street.
22	c	C	c	<u>-</u> C	C	- <u>C</u> -		4_P		וחק	<u>R-2</u>			
23	Ľ	ĩ		Ŭ	Ŭ	Ŭ		<u> </u>						
24														
25														

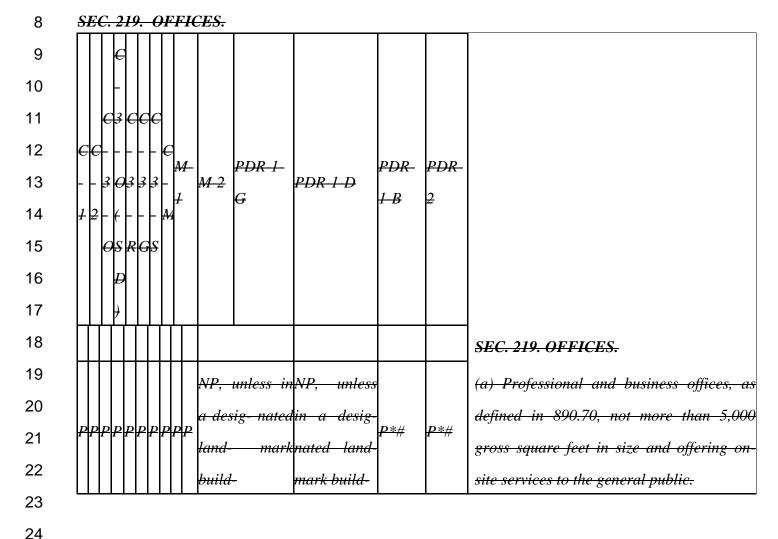
1	1	2	2	<u>3-R</u>	20	2 0	1 1 1	1	2	1		
1	-1	-2		з к	3-G	3-3	WI	Ŧ	Ź	-1		
2			Θ			1						
3												SEC. 218.1. MASSAGE ESTABLISHMENTS.
4												Certain Accessory Massage as defined above in
5	₽	₽	₽	₽	₽	₽	₽	₽	₽	₽	₽	218.1(c)(1).
6	P	₽	₽	D	₽	₽	D	₽	D	₽	P	
7	<i></i>	Ŧ	<i>F</i>	F	r-	F	r-	F	<i>r</i> -	r	F	<i>Chair Massage as defined above in 218.1(c)(2).</i>
8												All other massage. If the massage use does not meet
9												the definition of California State Certification per
10												218.1(c)(3) or the requirements of 218.1(c)(1) or
		~	a	a	G	a	a	G	G	a	2	218.1(c)(2), above, then the massage use shall
11	C	e	E	e	ϵ	£	e	E	e	C	ϵ	obtain a conditional use permit from the Planning
12												Commission, pursuant to Section 303(c), and the
13												additional criteria described in Sections 303(o) and
14												218.1(b) of this Code.
15												210.1(<i>b</i>) of this couc.
16	SE	<u>C. 2</u>	<u>18.1</u>	. <i>MA</i>	<u>SSA</u>	GE	E	<u>ST.</u>	ABI	LISH	MENTS.	
17		•	(a)	Defi i	ritio	n	Ma	ISSC	ige-	estab	lishments a	re defined by Section 1900 of the San Francisco
18	He	alth-	Coe	le. A i	ny n	iass	ag	e-e	stał	- blishn	ient shall ha	we first obtained a permit from the Department of
19	Pul	blic l	Hea	lth pi	irsu	ant	to .	Sec	tion	1908 -	of the San I	Francisco Health Code.
20				_							-	shall generally be subject to Conditional Use
21	aut								-			al Use for accessory use massage are described in
22								•				ation for a conditional use permit pursuant to this
23	500	seen	on	(c) 0	cion	/ . //	-ne	n c	.ons	ucri	ig un applic	unon jor a conunional use permit pursuant to inis
24												
25												

1	subsection, the Planning Commission shall consider, in addition to the criteria listed in Section 303(c),
2	the additional criteria described in Section 303(o).
3	(c) Exceptions. Certain exceptions would allow a massage use to be "permitted" without a
4	Conditional Use authorization including:
5	(1) Certain Accessory Use Massage, provided that the massage use is accessory to a
6	principal use and the massage use is accessed by the principal use; and
7	(A) the principal use is a dwelling unit and the massage use conforms to the
8	requirements of Section 204.1, for accessory uses for dwelling units in R or NC districts; or
9	(B) the principal use is a tourist hotel, as defined in Section 790.46 of this Code, that
10	contains 100 or more rooms.
11	(C) the principal use is a large institution as defined in Section 790.50 of this Code, or
12	(D) the principal use is a hospital or medical center, as defined in Section 790.44 of this
13	Code.
14	(2) Chair Massage. The only massage service provided is chair massage, such service is
15	visible to the public, and customers are fully-clothed at all times.
16	(3) California State Certification. A State certified massage establishment, as defined by
17	Section 1900 of the San Francisco Health Code, that is a sole proprietorship, as defined in California
18	Business and Professions Code Section 4612(b)(1), and where the sole proprietor is certified pursuant
19	to the California Business and Professions Code Section 4600 et seq., or one that employs or uses only
20	persons certified by the state's Massage Therapy Organization, pursuant to the California Business and
21	Professions Code Section 4600 et seq., shall be regulated as a "Medical Service" use as defined by
22	
23	
24	
25	

Supervisor Wiener BOARD OF SUPERVISORS 1 Section 790.114 or 890.114 provided that the massage establishment has first obtained a permit from

2 *the Department of Public Health pursuant to Section 1908 of the San Francisco Health Code.*

3 (d) Enforcement. Any massage establishment or exempted massage use found to be operating,
4 conducted or maintained contrary to the provisions of this Code shall be found to be operating in
5 violation of the Code and will be subject to enforcement as provided in Section 176. No application or
6 building permit to establish a massage establishment or exempted massage use will be accepted within
7 one year after the subject property if found operating in violation of the provisions of this Code.



Supervisor Wiener BOARD OF SUPERVISORS

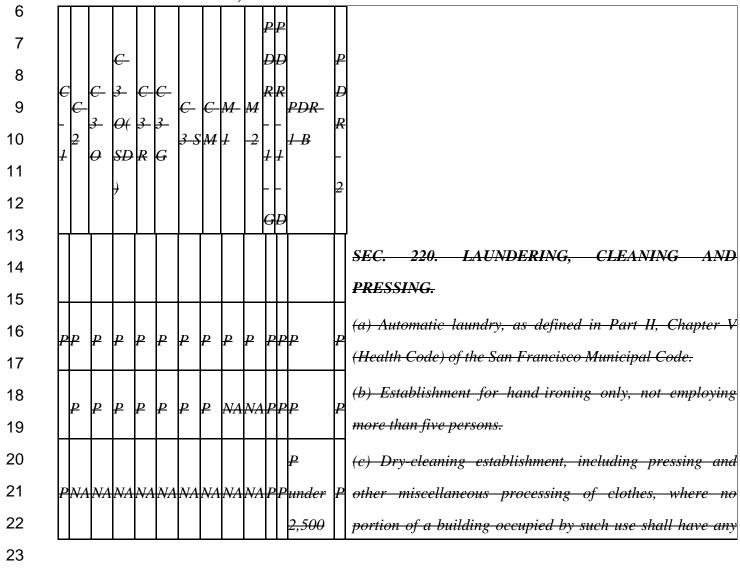
1	ing. P ining. P in	
2	desig-nateddesig-nated	
3	l	
4	build-ings. build-ings.	
5	NP, unless in NP, unless	
6	a desig natedin a desig	
7	land markpated land	(b) Professional and business offices, as
8	build mark build	defined in 890.70, larger than 5,000 gross
9	PPPCPPPP ing. P ining. P in	square feet in size and offering on site
10	desig nated desig nated	services to the general public.
11	land markland mark	
12	build ings. build ings.	
13		(c) Other professional and business offices,
14	NP, unless in NP, unless	as defined in 890.70, above the ground
15	a desig-natedin a desig-	floor. In the C-3-R District, in addition to
16		the criteria set forth in Section 303,
17	PPPPCPPPP	approval shall be given upon a
18	$\begin{bmatrix} f & f & f & f \\ f & f & f & f \\ f & f &$	
19	desig- nateddesig- natedgsf *# gsf*#	
20	l	area for comparison shopper retailing and
21	build-ings. build-ings.	direct consumer services.
22		-
23	PPCC CCPPP NP, unless in NP, unlessP P	(d) Other professional and business offices,
24		

							_			-	-	
1								a desig- natea	lin a desig-	under	under	as defined in 890.70, at or below the
2								land- mark	nated land-	5,000	5,000	ground floor.
3								build-	mark build-	gsf*#	gsf *#	
4								ing. P in	ing. P in			
5								desig- natea	desig-natea			
6								land mark	land mark	5		
7								build- ings.	build- ings.			
8						Ī						Subject to limitations of Section 121.8
9												#C for the establishment of new Formula
10												<i>Retail use, as described in Section 303.1,</i>
11												with frontage on Market Street between 6th
12												Street and the intersection of Market Street
13												and the intersection of Market Street, 12th
14												Street and Franklin Street.
15		1 1						1				
16												
17	SE	EC.	. 2 [.]	19	.1.	Α	LL		OR USES T	O SUF	PORT	THE DEVELOPMENT OF NEW PDR
18	SF	ΡΑ	CE	IN	1 T	ΉI	Εŀ	PDR-1-D ANI	D PDR-1-G	DISTR	ICTS.	
19	* *	* *	ł									
20			(c)	С	on	tro	ols. The Pla	nnina Comr	nission	mav	permit, per the procedures described
21	be	lov		,					U U			ot pursuant to the following provisions:
22		* *									,	
23												
24												
25												

(2) For purposes of this Subsection, every square foot of Small Enterprise
 Workspace, as defined in Section <u>102</u> 227(t), shall count as 0.5 square feet of PDR space and
 0.5 square feet of non-PDR space as specified in Subsection (3) below.

- 4
- 5


SEC. 220. LAUNDERING, CLEANING AND PRESSING.



25


		-	1	-	r	1	1	1	, ,	-	1	-	
1											gsf		ventilating flue, exhaust pipe or other opening except fixed
2													windows and exits required by law within 50 feet of any lot
3													in any R District, and where:
4													
5													with a rated load factor of no more than 40 pounds and
6													operated by employees of the establishment; or
7							ĺ						-(2) The dry cleaning is done by the customer using self-
8													service cleaning units or equivalent equipment, where the
9													total number of units does not exceed eight and their total
10													aggregate capacity does not exceed 40 cubic feet; or
11													
12													foregoing types, with a central cleaning unit with a rated
13													load factor of no more than 40 pounds, and no more than
14													four self-service units the aggregate capacity of which shall
15													not exceed 20 cubic feet.
16												T	(d) Dry-cleaning establishment, including pressing and
17											₽		other miscellaneous processing of clothes, where no
18											under		portion of a building occupied by such use shall have any
19	₽	₽	₽	₽	₽	₽	₽	NA	NAI	₽₽ ₽		P	ventilating flue, exhaust pipe or other opening except fixed
20											gsf		windows and exits required by law within 50 feet of any lot
21													in any R District, and where:
22		1	1	1	1	<u> </u>	1				<u> </u>		· · ·
23													
24													

1									- (1) The establishment has only a central cleaning unit
2									with a rated load factor of no more than 60 pounds and
3									operated by employees of the establishment; or
4									- (2) The dry cleaning is done by the customer using self
5									service cleaning units or equivalent equipment where the
6									total number of units does not exceed 16 and their total
7									aggregate capacity does not exceed 80 cubic feet; or
8									
9									foregoing types, with a central cleaning unit with a rated
10									load factor of no more than 60 pounds, and no more than
11									eight self-service units the aggregate capacity of which
12									shall not exceed 40 cubic feet.
13							D		
14							₽,		(e) Steam laundry, when conducted within a completely
15				₽	₽	P		₽	enclosed building; provided, that no part of a building so
16							2,500		occupied shall have any opening, other than fixed windows
17	 -		_		-	$\left \right $	gsf		or exits required by law, within 50 feet of any R District.
18							₽		(f) Cleaning or dyeing plant, when conducted within a
19							under		completely enclosed building; provided, that no part of a
20				₽	₽	P	<u>p</u> 2,500	₽	building so occupied shall have any opening, other than
21							gsf		fixed windows or exits required by law, within 50 feet of
22							6~5		any R District.
23				₽	₽	P	<u>pp</u>	₽	(g) Bag, carpet or rug cleaning, when conducted within a
24									

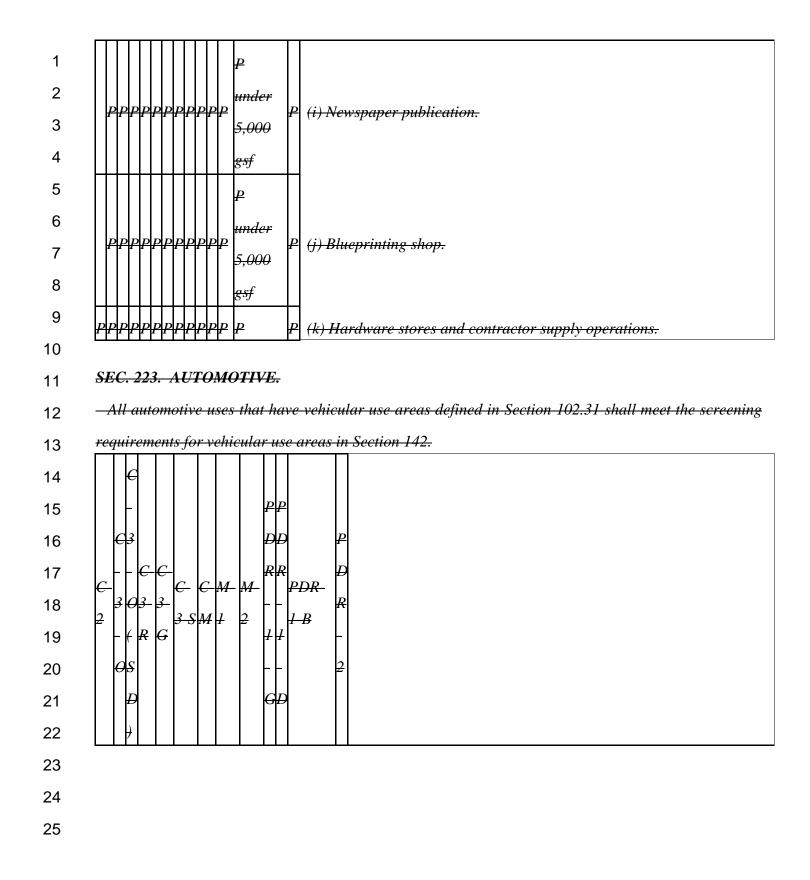


		,	-	1 1	-	-	1		1		1	r		
1										more	more	more	more	Subsection (k), below.
2										than 3	than 3	than 3	than 3	
3										screens	screens	screens	screens	
4	₽	₽	₽₽	P	P	<u>p</u> p	2	₽	₽	₽	₽	₽	₽	(e) Recreation building.
5														(f) Amusement enterprise, including
6														billiard hall, dance hall, nightclub, other
7														nighttime entertainment activities as
8														defined in Section 102.17, bowling alley,
9														
10														skating rink, shooting gallery, when
11												₽		conducted within a completely enclosed
12		₽	₽₽	P	P	<u>p</u>	2	₽	₽	₽	₽	under	₽	building; provided, (1) that incidental
13												5,000 sf		noise is reasonably confined to the
14														premises by adequate soundproofing or
15														other device, and (2) that no portion of a
16														building occupied by such use shall have
														any opening, other than fixed windows and
17														exits required by law, within 50 feet of any
18														R District.
19	P*	P^*			P	₽₽	2	₽	₽	₽	₽	₽	₽	
20	\square			H		╈								(h) Amusement park, and related
21		р*				Д	JA	NA	NЛ	p	p		₽	commercial amusement enterprises not
22		4				ľ	1 1	4 V / I	4 7 I I	Í	Í		Ľ	conducted in completely enclosed
23														conducted in completely enclosed

			-		-	r	T	1	T		1	1	
1													buildings; provided, that the use lawfully
2													existed at the effective date of this Code, or
3													is so located that (1) the premises are not
4													less than 200 feet from any R District, and
5													(2) the aggregate area in the same or
6													adjoining blocks occupied by existing
7													amusement enterprises is in excess of five
8													acres.
9													(i) Commercial open air sports stadium or
10					C	₽	₽	₽	ϵ	\boldsymbol{c}		ϵ	arena, if conducted on premises not less
11													than 200 feet from any R District.
12													(j) Circus, carnival, or other amusement
13								D	D	D		D	enterprise not conducted within a building,
14					e	₽	₽	£	₽	£		₽	if conducted on premises not less than 200
15													feet from any R District.
16													(k) Adult entertainment enterprise, so
17													specified in (i), (ii) and (iii) below,
18													provided that the use is so located that the
19	₽	₽	PP	PI	pp	₽	₽	₽	₽	₽		₽	premises upon which it is conducted are
20													not less than 1,000 feet from the premises
21													of any other adult entertainment
22													enterprise:
23					_	8	1				1		



1	The term "shop" as used in this section shall include only the
2	establishments of artisans dealing at retail directly with the consumer
3	and concerned primarily with custom trade.
4	PPPPPPPPPPPPPPPPPPPPPPPPPPPPPPPPPPPPPP
5	PPPPPPPPPPPPPPPPPPPPPPPPPPPPPPPPPPPPPP
6	PPPPPPPPPPPPPPPPPPPPPPPPPPPPPPPPPPPPPP
7	PPPPPPPPPPPPPPPPPPPPPPPPPPPPPPPPPPPPPP
8 9	P PPPPPP P P (e) Carpenter shop.
10	(f) Office of a building, plumbing, electrical, painting, roofing, furnace
11	Image: optimized state Image: optimage: optimized state Image: optimi
12	P P P P P P P P P P
13	Image: made entirely within the structure for parking, loading and unloading of
14	all vehicles used. (See also Section 225.)
15	
16	PPPPPPPPPPPPPPPPPPPPPPPPPPPPPPPPPPPPPP
17	$\frac{1}{5,000}$
18	<u>ssf</u>
19	
20	PPPPPPPPPPPPPPPPPPPPPPPPPPPPPPPPPPPPPP
21	PPPPPPPPP 5,000
22	sf
23	



1							T				1	
2												SEC. 223. AUTOMOTIVE.
3		D			D		D				1	(a) Sale or rental of new or used automobiles, when conducted
4	₽	P	PF	<u>₽</u>	₽	₽	₽	₽	P	<u>pp</u>	Ρ	entirely within an enclosed building.
5												(b) Sale or rental of new or used trucks, when conducted entirely
6	₽			₽	₽	₽	₽	₽	₽	₽₽	P	within an enclosed building.
7	C^*	-		ϵ	ϵ	₽	₽	₽	₽	₽	₽	(c) Lot for sale or rental of new or used automobiles.
8	C^*			ϵ	ϵ	₽	₽	₽	₽	₽	₽	(d) Lot for sale or rental of new or used trucks.
9	C^*			e	c	₽	₽	₽	₽	₽	P	(e) Sale or rental of new or used automobile trailers.
10 11									Ħ			(f) Automobile service station for the sale and dispensing of
12												gasoline, other motor fuels and lubricating oil directly into motor
13												vehicles. The following activities shall be permitted at such a
14	NA			NA	NA	NA	NA	NA	P	₽₽	₽	service station if normally conducted entirely within an enclosed
15												building having no openings other than fixed windows or exits
16												required by law within 50 feet of any R District:
17												(1) The sale and dispensing of greases and brake fluids,
18												including motor vehicle lubrication; and the sale or installation
19												of tires, batteries and other accessories;
20												(2) Miscellaneous minor servicing and adjusting, which may
21												include brakes, electrical equipment, fan belt, headlamps,
22												sparkplugs, air filter, distributor points, carburetor, and
23	•				-	-	-	-	<u> </u>			

25

Supervisor Wiener BOARD OF SUPERVISORS

			, , ,					1		1	-	
1												generator charging rate;
2												- (3) Installation of lamp globes, sparkplugs, oil filter or
3												filtering element, windshield wiper blades and motors, radiator
4												hose (without removal of radiator or water pump), battery cables
5												and fan belt;
6												- (4) The servicing and repairing of tires and batteries;
7												- (5) The installation and servicing of smog control devices; and
8		+	H									
9												(6) Automobile washing and polishing of an incidental nature,
10												when performed primarily by hand and not including the use of
11												any mechanical conveyor blower or steam-cleaning device.
12												(g) Automobile service station as described above, with the
13												following minor automobile repairs permitted therewith if
14	<u>P*</u>			₽₽	2	<u>p</u>	₽	₽	₽₽	<u>p</u>	ł	conducted entirely within an enclosed building having no
15												openings other than fixed windows or exits required by law
16												within 50 feet on any R District:
17												(1) Tuneup, including the repair or replacement of
18												distributors, sparkplugs and carburetors;
19												— (2) Brake repair;
20											T	— (3) Shock absorber replacement;
21												- (4) Muffler exchange, with no open flame or torch;
22			╞┼	\dashv	\neg						+	(1) <i>Wheel balancing and alignment;</i>
23												- (5) wheel bulancing and alignment;
24												

					1				-			
1												(6) Wheel bearing and seals replacement;
2												
3												(8) Radiator mounting and dismounting, with repairs done
4												elsewhere;
5												
6												
7								$\left \right $				
8												-(11) Repair or replacement of generators, alternators and
9												voltage regulators;
10												
11												
12												- (14) Such other repairs as may be designated by the Chief of
13												the San Francisco Fire Department as minor repairs under
14												Paragraph 8.09(a)(5)(o) of Part II, Chapter IV (Fire Code) of the
15												San Francisco Municipal Code.
16												(h) Repair garage for minor automobile repairs, limited to those
17												repairs and other activities permitted at an automobile service
18									₽			station as described above, and in addition the following minor
19	₽		₽	P	₽	₽	₽	₽₽	_ under ⊇	F	2	automobile repairs; all such repairs and other activities shall be
20									7,500			conducted entirely within an enclosed building having no
21									gsf			openings other than fixed windows or exits required by law
22												
23			<u> </u>	<u> </u>		<u> </u>					1	within 50 feet of any R District.
-												

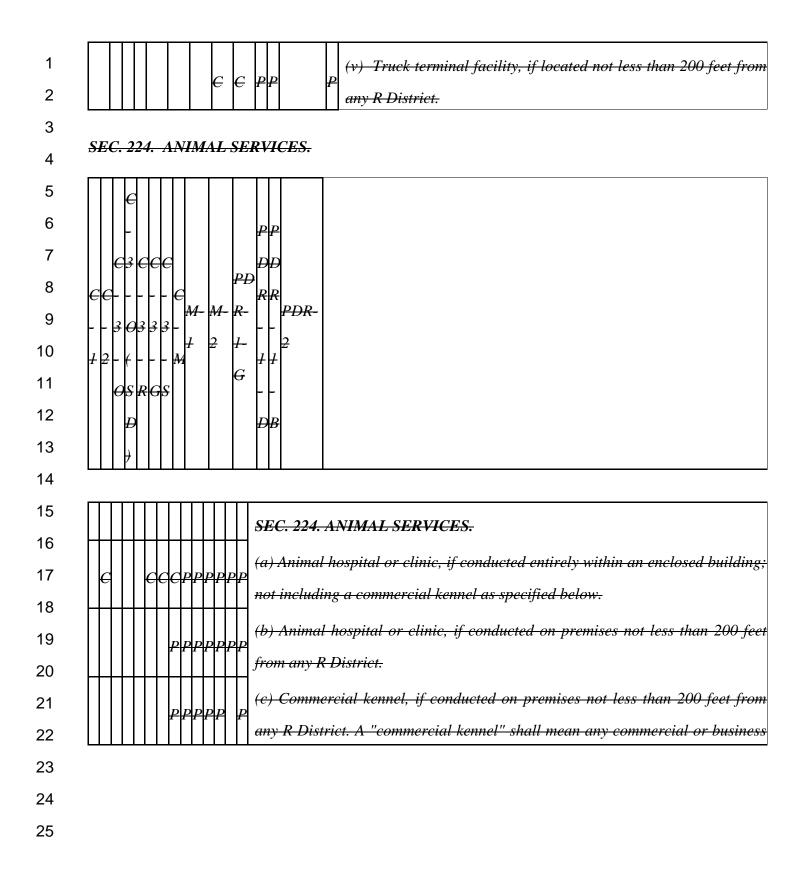
Supervisor Wiener BOARD OF SUPERVISORS

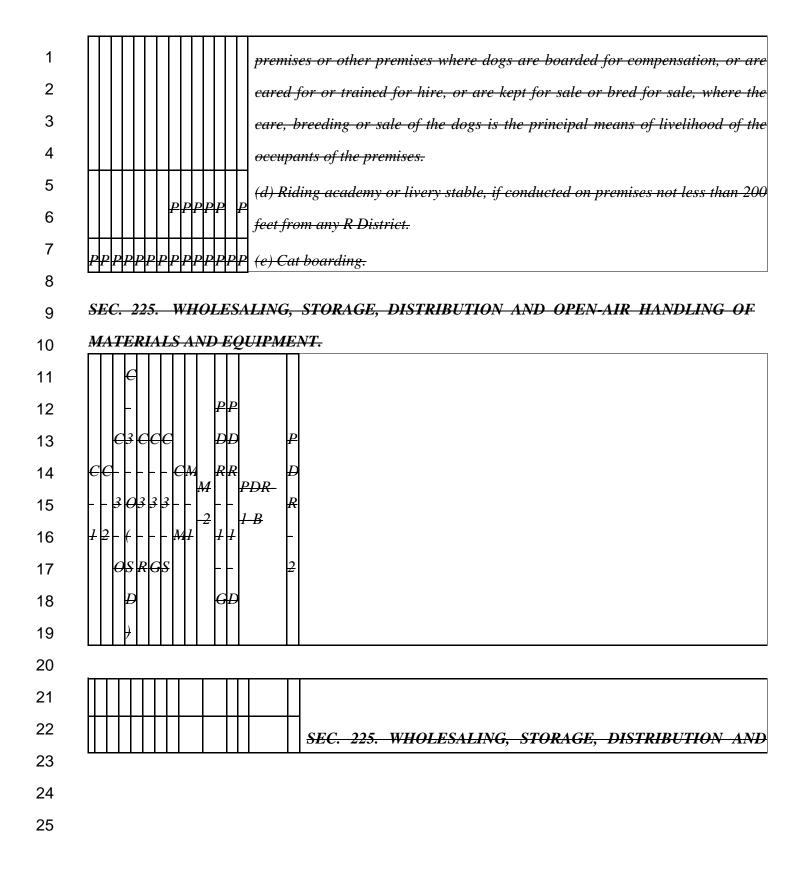
24

							_					-		
1													!) Body a	nd fender repair limited to replacement of parts and
2													paint spr	aying; and
3													?) Remov	al and replacement of engines, transmissions and
4													erentials,	with repairs to these components done elsewhere.
5										1	D		i) Repair	garage for the following major automobile repairs,
6										t	ınder			entirely within an enclosed building having no
7				ł	2		₽	₽	₽		5,000	₽		er than fixed windows or exits required by law
8										÷	;sf			of any R District:
9	H										, ,			l engine repair or rebuilding;
10	\square		\square											
11													-	or rebuilding of transmissions, differentials or or or of the second seco
12													ators;	
13													8) Recond	litioning of badly worn or damaged motor vehicles
14													railers;	
15													l) Collis	ion service, including body, frame or fender
16													ightening	or repair; and
17													5) Full bo	dy paint spraying.
18	H													e wash, when providing on the premises a reservoir
19														
20	C^*			<i>c</i> (C h	e	₽	₽	₽	₽	<u>D</u>	₽		torage and standing area, outside the washing
21														al to at least 1/4 the hourly capacity in vehicles of
	$\left - \right $	+							\square	+			i facilities	;; provided,
22) that inc	idental noise is reasonably confined to the premises
23														

		, ,	-		I	1	T	T	, ,		-	
1												by adequate soundproofing or other device, and
2												- (2) that complete enclosure within a building may be required
3												as a condition of approval, notwithstanding any other provision
4												of this Code; but the foregoing provisions shall not preclude the
5												imposition of any additional conditions pursuant to Section 303
6												of this Code.
7		Π										(k) Tire recapping, if conducted on premises not less than 200
8					₽	₽	₽	₽	₽		P	feet from any R District.
9			T						Ħ			(1) Parking lot, as regulated in Sections 155, 156 and 157 and
10	<u>₽*</u>				C	₽	₽	₽	C	C	C	other provisions of Article 1.5 of this Code.
11			\top						╂┨			
12												(<i>m</i>) Storage garage open to the public for passenger
13												automobiles, as regulated in Sections 155, 156 and 157 and other
14	₽	ce	C	ϵ	ϵ	₽	₽	₽	c	ee	C	provisions of Article 1.5 of this Code, where such storage garage
15												is not a public building requiring approval by the Board of
16												Supervisors under other provisions of law and is completely
17												enclosed.
18												(n) Storage garage open to the public for passenger automobiles,
19												as regulated in Sections 155, 156 and 157 and other provisions
20	C^*	Ce	C	C	e	₽	₽	₽	C	ee	C	of Article 1.5 of this Code, where such storage garage is not a
21												public building requiring approval by the Board of Supervisors
22												under other provisions of law and is not completely enclosed.
23												
24												

					-	-	-		-				
1													(o) Storage garage open to the public for passenger automobiles,
2													as regulated in Sections 155, 156 and 157 and other provisions
3	P^*	P	₽₽	₽₽	₽	₽	₽	₽	₽	₽₽	D	₽	of Article 1.5 of this Code, where such storage garage is a public
4													building requiring approval by the Board of Supervisors under
5													other provisions of law.
6													(p) Major (nonaccessory) parking garage not open to the public,
7					G	D	D				a		as defined in Section 158 and as regulated therein and in
8	₽	C	CFC	C	e	₽	₽	₽	e	C	-	e	Sections 155 and 157 and other provisions of Article 1.5 of this
9													Code.
10		Π											(q) Parcel delivery service, limited to facilities for the unloading,
11													sorting and reloading of local retail merchandise for home
12	ϵ	C	ce	C	NA	NA	NA	NA	P	₽		₽	deliveries, where the operation is conducted entirely within a
13													completely enclosed building; including garage facilities for
14													local delivery trucks, but excluding repair shop facilities.
15		Ħ			P	₽	₽	₽	P	₽		P	(r) Parcel delivery service, not subject to the above limitations.
16	\overline{c}	\mathbf{H}		e	P	₽	₽	₽		₽₽		P	(s) Ambulance service.
17		H			1	1	1	1	1	1		-	
18				ϵ	₽	₽	₽	₽	₽	₽		₽	(t) Storage garage for commercial passenger vehicles and light
19		$\left \right $								$\left \right $		_	delivery trucks.
20													(u) Storage yard for commercial vehicles or trucks, if conducted
21					C	₽	₽	₽	₽	₽		₽	within an area completely enclosed by a wall or concealing fence
22													not less than six feet high.
23													





1 0 0 0 0 0 0 0 0 0 0 0 0 0 0 0 0 0 0 0 0 0 0 0 0 0 0 0 0 0 0 0 0 0 0 0 0 0 0 0 0 0 0 0 0 0 0 0 0 0 0 0 0 0 0 0 0 0 0 0 0 0 0 0 0 0 0 0 0 0 0 0 0 0 0 0 0 0 0 0 0 0 0 0 0 0 0 0 0 0 0 0 0 0 0 0 0 0 0 0 0 0 0 0 0 0 0 0 0 0 0 0 0 0 0 0 0 0 0		Ш		Т		Τ		1				П	
(a) Storage building for nousenoid goods. (a) Storage building for nousenoid goods. (b) Wholesale establishment when conducted entirely within an (b) Wholesale establishment when conducted entirely within an (c) Wholesale storage warehouse, except for storage of inflammables. (c) Wholesale storage warehouse, except for storage of inflammables. (c) Wholesale storage of inflammable or highly combustible materials, if (d) Bulk storage of inflammable or highly combustible materials, if (d) Bulk storage of inflammable or highly combustible materials, if (d) Bulk storage of inflammable or highly combustible materials, if (d) Bulk storage of inflammable or highly combustible materials, if (d) Bulk storage of inflammable or highly combustible materials, if (d) Bulk storage of inflammable or highly combustible materials, if (d) Bulk storage of inflammable or highly combustible materials, if (d) Bulk storage of inflammable or highly combustible materials, if (d) Bulk storage of inflammable or highly combustible materials.	1												OPEN-AIR HANDLING OF MATERIALS AND EQUIPMENT.
$\begin{array}{c c c c c c c c c c c c c c c c c c c $	2	c		C		₽₽	<u>p</u>	₽					(a) Storage building for household goods.
$\begin{bmatrix} p & p & p & p & p & p & p & p & p & p $	3									ł	<u>D</u>		
$\begin{bmatrix} P P P P P P P P \\ F \\ 6 \\ 7 \\ 8 \\ 9 \\ 10 \\ 12 \\ 12 \\ 12 \\ 12 \\ 12 \\ 12 \\ 12$	4									t	ınder		(b) Wholesale establishment when conducted entirely within an
$\begin{array}{c c c c c c c c c c c c c c c c c c c $	5		₽₽	<u>p</u>	₽₽	₽₽	₽₽	₽	P	Р		₽	
7 8 9 10 11 12 PPPPPPPPPPPPPPPPPPPPPPPPPPPPPPPPPPPP	6												
$ \begin{array}{c ccccccccccccccccccccccccccccccccccc$	7												
9 10 11 12 9 10 11 12 9 10 10 10 10 10 10 10 10 10 10	8									Í			
10 gsf 11 gsf 12 P 12 P 12 P 12 P 13 C 14 P 15 C 16 C 17 C 18 C 19 C 10 C 11 C 12 C 13 C 14 C 15 C 16 C 17 C 18 C 19 C 10 C 11 C 12 C 13 C 14 C 15 C 16 C 17 C 18 <	9				ł	₽₽	<u>p</u>	₽	P	Р		₽	(c) Wholesale storage warehouse, except for storage of inflammables.
11 12 <i>P</i> <i>C</i> <i>(d) Bulk storage of inflammable or highly combustible materials, if</i> <i>conducted not less than 500 feet from any R or NC District.</i>	10												
12 P C conducted not less than 500 feet from any R or NC District.	11		+		+					É	;sf		
13 <i>conducted not less than 500 feet from any R or NC District.</i>	12							₽				C	(d) Bulk storage of inflammable or highly combustible materials, if
	13												conducted not less than 500 feet from any R or NC District.
14 (e) Bulk storage of explosives, if conducted not less than 500 feet from	14							C					(e) Bulk storage of explosives, if conducted not less than 500 feet from
15	15							e					any R or NC District.
16 (f) Cold storage plant, when conducted within a completely enclosed	16												(f) Cold storage plant, when conducted within a completely enclosed
17 building; provided, that no part of a building so occupied shall have	17							_					building; provided, that no part of a building so occupied shall have
18	18						₽	₽	₽			₽	any opening, other than fixed windows or exits required by law, within
19 50 feet of any R District.	19												50 feet of any R District.
20 $P P P (g)$ Grain elevator.			╡			T		₽		P		₽	(g) Grain elevator.
			┥	┢	╞┼	╉				╟╋		\square	
21 (<i>h</i>) Dairy products distribution plant, where provision is made for off- 22 (<i>c</i>) <i>c</i>) <i>c c c c c c c c c c</i>					e	20	NA	NA	P			₽	
22 <u> </u>													sirver purking of an venicies usea and an operations including lodaling

	Ш				ТТ			П					
1											and unloading are conducted entirely within an enclosed building. (See		
2											also Section 226.)		
3									₽				
4									unde	r	(i) Lot for sale of new or used merchandise, not including any use first		
5					₽₽	2	₽	₽	5,00	₽ 9	specifically listed below.		
6									gsf		x v <i>v</i>		
7									D D				
8									unde	K	(j) Service yard for public utility, or public use of a similar character, if		
9					₽₽	2	p p	₽Į	<u>5,00</u>	₽	conducted entirely within an area completely enclosed by a wall or		
10									Í	7	concealing fence not less than six feet high.		
11				+				$\left \right $	gsf				
12								p pj	₽.		(k) Contractor's storage yard or yard for rental of contractors'		
13					ł	2	₽		<u>unde</u>	P	equipment if conducted within an area enclosed by a wall or		
14									5,00	9	concealing fence not less than six feet high.		
15									gsf				
16									₽		(1) Yard for storage or sale of building materials or lumber, livestock		
17					ł	2	₽	PI	unde	r P	feed, or coal, if conducted within an area enclosed by a wall or		
18									5,00	9	concealing fence not less than six feet high.		
19									gsf				
20					ł	>	₽	PI	D	P	(m) Stone or monument yard, if conducted within an area enclosed by a		
21					f	_	F	r i		r	wall or a concealing fence not less than six feet high.		
22					ł	2	₽			₽	(n) Storage within a completely enclosed building of junk, waste,		
23		•	<u>. </u>	•				•					
24													

1	 	-	 		_	-	_	
1								secondhand, discarded or salvaged materials, excluding automobile
2								wrecking operations as defined in this Section 225; and if conducted
3								not less than 200 feet from any R or NC District.
4								(o) Junkyard, if located not less than 200 feet from any R or NC
5								District. Junkyard shall mean an outdoor space where junk, waste,
6								discarded or salvaged materials are stored or handled, including
7								house wrecking yards, used lumber yards and places or yards for
8				D				storage of salvaged house wrecking and structural steel materials and
9				₽			P	equipment; excluding automobile wrecking operations as defined in
10								this Section 225, yards or establishments for the sale, purchase or
11								storage of used cars or machinery in operable condition, and the
12								processing of used, discarded or salvaged materials as part of a
13								permitted manufacturing operation in the same premises.
14								(p) Automobile wrecking operation; provided, (1) that there shall be
15								sufficient working space on the property to permit proper functioning
16								of the operation without use of any public right-of-way for storage of
17								inoperable vehicles or parts, (2) that the operation shall be clearly
18			e	ϵ			ϵ	separated from adjacent properties and public rights-of-way, and (3)
19								that the operation be conducted not less than 500 feet from any R or
20								NC District. No automobile wrecking operation lawfully existing at the
21								effective date hereof shall be continued more than three years from
22								said date unless a conditional use authorization for such operation has
23	11					1		

	 		 	-	 1	
1						been granted pursuant to this Code; provided, however, that no such
2						automobile wrecking operation eligible for governmental payments to
3						assist relocation shall be continued more than 11/2 years from said
4						effective date unless a conditional use authorization for such operation
5						has been granted pursuant to this Code. The term "automobile
6						wrecking operation" as used herein shall mean the disassembling,
7						dismantling, junking or "wrecking" of motor vehicles of any type, or
8						the storage of such vehicles not in operable condition.
9						(q) Hazardous waste facility, when conducted not less than 200 feet
10						from any R or NC District, which shall mean all contiguous land and
11						structures, other appurtenances and improvements on the land used for
12						treatment, transfer, storage, resource recovery, disposal or recycling of
13						hazardous waste that is produced at an off site facility, but shall not
14						include a facility that: (1) manages only used oil, used oil filters, latex
15						paint, antifreeze, small household batteries or lead acid batteries; or
16			C		c	(2) establishes that it is not required to obtain a hazardous waste
17						facility permit from the State of California. The terms "hazardous
18						waste," "treatment," "transfer," "storage," "disposal," "off site
19						facility," and "used oil" as used herein shall have the meaning given
20						those terms in the California Health and Safety Code, Division 20,
21						Chapter 6.5, Articles 2 and 13, which are hereby incorporated by
22						reference.
23		1 1	 			

2	SEC. 226. MANUFACTURING	AND PROCESSIN	G.
3			
4			
5	$\begin{array}{c c c c c c c c c c c c c c c c c c c $	<u>PDR-1</u>	
6	$\begin{array}{c} F \\ F $	<u>₿ 2</u>	
7			
8			
9			
10			SEC. 226. MANUFACTURING AND
11			PROCESSING.
12			(a) Light manufacturing uses, involving only the
13		₽	assembly, packaging, repairing or processing of
14		under P	previously prepared materials, which are
15		5,000-gsf	conducted within a building but do not occupy the
16			ground story of any building; provided:
17			(1) That no part of a building so occupied shall
18			have any opening, other than fixed windows and
19			exits required by law, within 50 feet of any R
20			District;
21			— (2) That the mechanical equipment required for
22			such uses, together with related floor space used
23			sien asos, regenier man retarea joor space usea
24			

		 								1	
1											primarily by the operators of such equipment,
2											shall not in the aggregate occupy more than ¼ of
3											the gross floor area of the building in which the
4											uses are located; and
5											(3) That no machine shall be used that has
6											more than five horsepower capacity.
7			Ħ	T							(b) Light manufacturing which occupies not more
8											than 1/2 the ground story of the building and
9											involves or requires no machine that has more
10					₽	N			₽		than five horsepower capacity, if conducted
11				₽₽		A^{\dagger}	2	₽	under-	₽	entirely within an enclosed building; provided,
12									5,000 gsj	£	that no part of a building so occupied shall have
13											any opening, other than fixed windows and exits
14											required by law, within 20 feet of any R District.
15				╈				\uparrow			
16											(c) Light food-processing for delicatessen,
17					N 7				₽		catering or restaurant supply, if conducted
18				<u>p</u> p	N	<u>I</u>	2	₽	under	₽	entirely within an enclosed building; provided,
19					A	A			5,000 gsj	£	that no part of a building so occupied shall have
20											any opening, other than fixed windows or exits
21	┢			+		_		+			required by law, within 20 feet of any R District.
22					₽	P	2	₽	₽	₽	(d) Light manufacturing, not including any use
23									under		first specifically listed below.
24											

	r r	TT		1	r	<u> </u>	-		.		-	r		1	1
1													5,000 gsf	7	
2													₽		(e) Industrial or chemical research or testing
3		₽	₽	₽	₽	₽₽	2/	2	P	P	₽		under	₽	laboratory, not involving any danger of
4												:	2,500 gsf	1	explosions.
5															(f) Life Science laboratory (as defined in Sections
6		₽	₽	₽	₽	₽₽	24	2	₽						890.52 and 890.53).
7							T								(g) Battery manufacture, if conducted on premises
8						ł	24	2	₽					c	not less than 200 feet from any R District.
9															(h) Any of the following uses, when conducted
10															within a completely enclosed building; provided,
11							1	2	P	C	ϵ			ϵ	that no part of a building so occupied shall have
12										•				C	any opening, other than fixed windows or exits
13															required by law, within 50 feet of any R District:
14							+								
15		$\left \right $					+								
16															- (2) Bottling plant, brewery, dairy products
17															plant, malt manufacturing or processing or malt
18															products plant;
19															
20															(4) Concrete mixing, concrete products
21															manufacture;
22							t								
23				<u> </u>	1		1				<u> </u>				

					_					
1										<i>metals;</i>
2	Π									<u>(6) Metal working or blacksmith shop;</u>
3										excluding presses of over 20 tons' capacity and
4										machine operated drophammers.
5	Π									
6										mixing from previously prepared pigments and
7										vehicles;
8	Ħ									
9										fibre, sawdust or excelsior products not involving
10										chemical processing.
11	H									
12										(i) Manufacture of cereals, distilled liquors, felt or
13										shoddy, hair or hair products, pickles, sauerkraut,
14						₽C	ϵ		ϵ	vinegar, yeast, soda or soda compounds,
15										structural clay products, meat products, not
16	Ц									including any use first specifically listed below.
17						₽C	ϵ		ϵ	(j) Flour mill.
18						₽C	C		C	(k) Sugar refinery.
19						₽C	e		C	(1) Wool pulling or scouring.
20	Π			\uparrow		cc	C		C	(m) Blast furnace, rolling mill, smelter.
21	Π	T								(n) Manufacture of corrosive acid or alkali,
22						E			ϵ	<i>cement, gypsum, lime, plaster of paris, explosive,</i>
23	Ц					11	<u> </u>		<u> </u>	

	<u> </u>	-			T T			1	
1									fertilizer, glue or gelatine from fish or animal
2									refuse.
3					(C		C	(o) Production or refining of petroleum products.
4					₽₽	<u>2</u> C		ϵ	(p) Steam power plant.
5						2		c	(q) Shipyard.
6	$\left \right $			++				C	
7									(r) Live storage, killing or dressing of poultry or
8				4	≥₽	¥		ϵ	rabbits for retail sale on the premises, if
9					Í	ł		Č	conducted on premises not less than 200 feet from
10									any R District.
11									(s) Live storage, killing or dressing of poultry or
									rabbits, if conducted on premises not less than
12					Į	2		C	200 feet from any R District, without limitation as
13									
14	\square				++				to nature of sale.
15					e	2			(t) Stockyard, livestock feed yard, abattoir.
16									(u) Rendering or reduction of fat, bones or other
17									animal material, where adequate provision is
18					e e	c		C	made for the control of odors through the use of
19									surface condensers and direct flame afterburners
20									or equivalent equipment.
21	Π								(v) Incineration of garbage, refuse, dead animals
22					€				or parts thereof.
23						<u> </u>		<u>I</u>	· · ·


	L L L	-	гт	 -			1	
1					D		ϵ	(w) The following uses, when conducted not less
2					F		с	than 500 feet from any R or NC District:
3								<u>(1) Manufacture, refining, distillation or</u>
4								treatment of any of the following: abrasives, acid
5								(noncorrosive), alcohol, ammonia, asbestos,
6								asphalt, bleaching powder, candles (from tallow),
7								celluloid, chlorine, coal, coke, creosote, dextrine,
8								disinfectant, dye, enamel, gas carbon or
9								lampblack, gas (acetylene or other inflammable),
10								glucose, insecticide, lacquer, linoleum, matches,
11								oilcloth, oil paint, paper (or pulp), perfume,
12								plastics, poison, potash, printing ink, refuse mash
13								or refuse grain, rubber (including balata or gutta
14								percha or crude or scrap rubber), shellac, shoe or
15								stove polish, soap, starch, tar, turpentine, varnish;
16								
17								manufacture of fish oil;
18								
19								(4) Foundry, structural iron or pipe works,
20								boilermaking where riveting is involved,
21								
22							1	locomotive works, roundhouse or railroad shop.
23								
24								

SEC. 226.1. CONDITIONAL USE CRITERIA FOR POWER PLANTS.

2	(a) Applicability. These controls shall apply to all power plants in M-1 and M-2 Zones.
3	(b) Prior Nonconforming Uses. Consistent with Article 1.7 of the Planning Code,
4	nonconforming power plant uses shall require conditional use authorization in order to enlarge,
5	intensify, or extend the use if such changes would expand a power plant use, make it more permanent,
6	or substantially change the use. An intensification of use shall include the following changes, without
7	limitation and in addition to the criteria set forth in Article 1.7 of the Planning Code:
8	(1) An increase in output capability by more than 10% (either an increase in capacity or
9	increase in planned or permitted output per year);
10	(2) A change in type of fuel;
11	(3) A greater than five percent increase in the volume of monthly discharge of waste
12	water into the sewer or into the San Francisco Bay, or an increase in the temperature of existing waste
13	water discharges into the San Francisco Bay;
14	(4) Any increase greater than five percent in the emission rate or the total annual tons of
15	emission for particulate precursors, ozone precursors or greenhouse gases;
16	(5) A greater than five percent increase in the volume of regulated substances used on-
17	site on a monthly basis, or in the volume of regulated substances stored on-site or in the volume of
18	regulated substances transported to the site on a monthly basis; or
19	(6) Improvements to any power generation unit costing more than 25 percent of the
20	assessed value of the same unit prior to improvement.
21	(c) Criteria. In acting on any application for conditional use authorization for a power plant
22	forth in Article 3 of the Planning Code and, in addition, shall only approve an application for a
23	
24	
25	

conditional use authorization if facts are presented to establish that, on the basis of the record before the Commission:

3 (1) The benefits to the City's energy system resulting from the energy generated by the proposed power plant cannot be obtained in a reasonable time from a technically and economically 4 feasible power plant and/or energy conservation project that would have materially fewer potential 5 6 environmental impacts considering, but not limited to, the following: (a) emissions of criteria air 7 pollutants and greenhouse gas emissions; (b) stormwater and wastewater discharges; and (c) noise and 8 vibration impacts. 9 (2) A newly proposed power plant use would not directly and adversely impact existing or reasonably foreseeable adjoining land uses, or, as applied to a prior nonconforming use, the 10 extension of the power plant use or the increase in intensity of the use would not result in increased 11 12 direct and adverse impacts on existing or reasonably foreseeable adjoining land uses; and 13 (3) Granting conditional use authorization would not reasonably be expected to leave 14 known contamination in place in such a way that would prolong or increase public health risks 15 associated with such contamination at levels inconsistent with a risk-based remediation consistent with 16 the proposed power plant use; and 17 (4) Granting conditional use authorization would not reasonably be expected to 18 preclude future redevelopment and reuse of the property for non-power plant uses. (d) Written Findings. The Planning Commission shall make detailed written findings 19 20 explaining the basis for its decision under this Section. 21 (e) Severability. In the event that a court or agency of competent jurisdiction holds that federal 22 or state law, rule or regulation invalidates any clause, sentence, paragraph of this Section or the 23 24 25



application thereof to any person or circumstances, it is intended that the court or agency sever such

	_		_	_	-	_	_	_	_	_		_	_	_
1														
2														
3														
4														
5														
6														
7														
8														
9	P^*	<u> </u>	€ €	€€	₽	₽	₽	₽	₽	₽	₽	ϵ	₽	
10														
11														
12														
13														
14														
15	C^*	C^*	<i>C</i>	.	c C	C	C	C	e	C	C		c	
16														
17														
18														
19														
20														
21														ľ
22														
23	I	1 1	I	I	1	I	I	1	I	I	1	I	I	I
24														

nonindustrial character, when in conformity with the General Plan. Such structure or use shall not include a storage yard, incinerator, machine shop, garage or similar use.

(e) Utility installation, excluding Internet Services Exchange (see Section 227(r)); public service facility, excluding service yard; provided that operating requirements necessitate location within the district.

(f) Public transportation facility, whether public or privately owned or operated, when in conformity with the General Plan, and which does not require approval of the Board of Supervisors under other provisions of law, and which includes:


(1) Off-street passenger terminal facilities for mass transportation of a single or combined modes including but not limited to aircraft, ferries,

	1		I								i		i			
1																fixed-rail vehicles and buses when
2																such facility is not commonly defined
3																as a boarding platform, bus stop,
4																transit shelter or similar ancillary
5																feature of a transit system; and
6																
7																(g) Public transportation facility,
8																when in conformity with the General
9	C^*	- 	e	E	C	£	C	C	₽	₽	₽	₽			₽	Plan, other than as required in (f) of
10																this Section or as in Sections 223 and
11																226 of this Code.
12																(h) Commercial wireless transmitting,
13																receiving or relay facility, including
14																towers, antennae, and related
15	₽	₽	₽	₽	₽	₽	₽	₽	₽	₽	₽	₽	€	7	₽	equipment for the transmission,
16																reception, or relay of radio, television,
17																or other electronic signals where:
18																
19																(1) No portion of such facility
20																exceeds a height of 25 feet above the
21																roof line of the building on the
22																premises or above the ground if there
23									1	I	l					is no building, or 25 feet above the
24																

		ı				1		I			i		1	I	
1															height limit applicable to the subject
2															site under Article 2.5 of this Code,
3															whichever is the lesser height; and
4															
5															feet to any R District (except for those
6															R Districts entirely surrounded by a C-
7															3, M or a combination of C-3 and M
8															<i>Districts), does not include a</i>
9															parabolic antenna with a diameter in
10															excess of three meters or a composite
11															diameter or antennae in excess of six
12															meters. (See also Section 204.3.)
13															(i) Commercial wireless transmitting,
14	c	ϵ	c	c	C	c	C	C	C	C	ϵ	C	C	e	receiving or relay facility, as
15	E	e	e E	e	E	e	E	t	E.	E	E	e	E	e	described in Subsection 227(h) above,
16															where:
17															-(1) Any portion of such facility
18															exceeds a height of 25 feet above the
19															roof line of the building on the
20															premises or above the ground if there
21															is no building, or 25 feet above the
22															height limit applicable to the subject
23	-	-	-	-	-	-	-	-	-	-	-	-	-	-	- '
24															

	i i	1	1	1	i i	i	i		1	1			1	1	1	
1																site under Article 2.5 of this Code,
2																whichever is the lesser height; or
3																
4																feet to any R District (except for those
5																R Districts entirely surrounded by a C-
6																3, M or combination of C-3 and M
7																Districts), includes a parabolic
8																antenna with a diameter in excess of
9																three meters or a composite diameter
10																of antennae in excess of six meters.
11																(See also Section 204.3.)
12															_	(j) Sale or lease sign, as defined and
13	P^*	<u>P*</u>	₽	₽	₽	₽	₽	₽	₽	₽	₽	₽	₽		₽	regulated by Article 6 of this Code.
14																(k) General advertising sign, as
15		P^*	₽	₽	₽	₽	₽	₽	₽	₽						defined and regulated by Article 6 of
16																this Code.
17																(1) Access driveway to property in any
18	<u>P*</u>	P^*	₽	₽	₽	₽	₽	₽	₽	₽	₽	₽	₽		₽	<i>C or M District.</i>
19																
20																(m) Planned Unit Development, as
21	C	c						C	ϵ	c	C #	C #	C #		<i>C</i> #	defined and regulated by Section 304
22																and other applicable provisions of this
23																Code.
24																

25




25

			· •			1 1	1	I 1	l	1	1	1		
1										2,50	gsf	per lot;	gsf per	249.35, including, but not limited to,
2										0 gsj	per	and	lot and	that no new fringe financial service
3										per	lot;	subject to	subject	shall be located within a ¼ miles of an
4										lot;	C	controls of	to	existing fringe financial service.
5										\boldsymbol{C}	above	Sec. 121.8	controls	
6										abov			of Sec.	
7										e			121.8	
8														(t) Small Enterprise Workspace
9														(S.E.W.). An S.E.W. is a single
10														building that is comprised of discrete
11														workspace units which are
12														independently accessed from building
13														common areas.
14														- (1) The S.E.W. building must meet
15	NANA	NA	NA	NA	NA	NA	NA	NA	NA	₽	₽	NP	N₽	the following additional requirements:
16														<u>(A) Each unit may contain only</u>
17														uses principally or conditionally
18														permitted in the subject zoning district,
19														or office uses (as defined in Section
20														890.70);
21														
22														any per parcel size controls of the
23		. 1			. 1	. !	•	•		•	•		• •	
24														

	 	 	 l.		
1					subject zoning district;
2					(C) No residential uses shall be
3					permitted;
4					
5					building must contain no more than
6					500 gross square feet each, while the
7					remaining fifty percent of the units in
8					the building must contain no more
9					than 2,500 gross square feet each; an
10					exception to this rule applies for
11					larger PDR spaces on the ground
12					floor, as described in subsection (E)
13					below
14					
15					units larger than 2,500 square feet on
16					the ground floor as long as each such
17					unit contains a principal PDR use. For
18					the purposes of this Section, a PDR
19					use is one identified in Sections 220,
20					222, 223, 224, 225, 226, 227(a),
21					227(b), and 227(p) of this Code. Such
22					PDR units may be independently
23					
24					

	 	 	 	I		
1						accessible from the street.
2						
3						certificate of occupancy or completion
4						f or the building, any merger,
5						subdivision, expansion, or other
6						change in gross floor area of any unit
7						shall be permitted only as long as the
8						provisions of this subsection (D) and
9						(E) are met. To facilitate review of any
10						such project, all such applications will
11						be referred to the Planning
12						Department, and applicants are
13						required to submit full building plans,
14						not just the unit(s) subject to the
15						change in floor area.
16						
17						only in new buildings or in buildings
18						for which a first certificate of
19						occupancy or completion was issued
20						after the effective date of this Section.
21						
22						Buildings are exempt from the controls
23						
24						

Supervisor Wiener BOARD OF SUPERVISORS



1							from one person to another.
2							"Tobacco Paraphernalia" does not
3							include lighters, matches, cigarette
4							holders, any device used to store or
5							preserve tobacco, tobacco, cigarettes,
6							cigarette papers, cigars, or any other
7							preparation of tobacco that is
8							permitted by existing law. Medical
9							Cannabis Dispensaries, as defined in
10							Section 3301(f) of the San Francisco
11							Health Code, are not Tobacco
12							Paraphernalia Establishments.
13							<i>[# Dwellings are not permitted as part</i>
14							of any Planned Unit Development in
15							these districts.]
16 17							{*See Section 212(a)}
18							
19	SEC. 237.	AUTOMO	OTIVE SPE			:Т.	
20	ln or	rder to pr	ovide for a	maior a	Itomotive ·	aroa wit	h a citywide and regional market,
21		-		-			ated on Sectional Map No. 2-SU02
22					District at	s design	aled on decilonal map no. ± 0002
23							
24							
25							

of the Zoning Map <u>of the City and County of San Francisco</u>. The following provisions shall apply
 within such special use district:

*(a)*Wholesaling of automotive parts and any <u>A</u>*a*utomotive <u>U</u>*u*se, <u>as defined in Section 102</u> *listed in Section 223* of this Code when connected with and incidental to the sale of new or used
automobiles, shall be permitted as principal uses. In addition, any <u>A</u>*a*utomotive <u>U</u>*u*se *listed in Section 223* that is not connected with and incidental to the sale of automobiles, and not
otherwise permitted, may be permitted as a conditional use by the *City*-Planning Commission
under Section 303 of this Code.

9 SEC. 238. NOB HILL SPECIAL USE DISTRICT.

In order to provide for an established area with a unique combination of uses and a
special identity, there shall be a Nob Hill Special Use District as designated on Sectional Map
No. *I*-SU<u>01</u> of the Zoning Map <u>of the City and County of San Francisco</u>. The following provisions
shall apply within such special use district:

(a) A *h<u>H</u>otel, <i>inn or hostel,* as defined in <u>Section 102</u> described in <u>Section 209.2(e)</u> of this
Code, may be permitted by the *City* Planning Commission as a conditional use under Section
303 of this Code.

(b) In connection with any permitted principal or conditional use located in such <u>sSpecial #Use dDistrict</u>, incidental commercial uses may be permitted by the <u>City</u>-Planning Commission as a conditional use under Section 303 of this Code, if designed primarily for occupants of and visitors to the use to which they are incidental, accessible to the general public only from within the building, and not identified outside the building by means of any sign or signs.

- 23
- 24
- 27
- 25

(c) A <u>Private Community Facility</u> private lodge, private clubhouse, private recreational facility
or community facility other than as specified in Planning Code Subsection 209.4(a) of as defined in
<u>Section 102 of</u> this Code, and <u>that which</u> is not operated as a gainful (for-profit) business may
be permitted by the Planning Commission as a conditional use under Section 303 of this
Code.

(d) Eating and <u>dD</u>rinking uses as defined in Section <u>102</u> 790.34 of this Code, with the
exception of <u>Eating and Drinking uses that are also defined as Formula Retail</u> large fast food *restaurants as defined in Section 790.90 of this Code,* may be permitted by the Planning
Commission as a conditional use under Section 303 of this Code. The limitations on design,
accessibility, and identification set forth in Subsection (b) above shall not apply to such uses
hereby permitted.

(e) Signage for principal permitted uses or for eE ating and dD rinking uses within the Nob Hill Special Use District shall be limited as per *Planning Code*-Section 606 <u>of this Code</u> with the exception that projecting signs in the form of sign copy on canopies and awnings shall be permitted for eE ating and dD rinking uses in lieu of wall signs unless otherwise limited as a condition of approval of a conditional use authorization.

- 17 (f) The various uses provided for in Subsections 238(a) through 238(e) above are not 18 permitted in any portion of a building <u>that</u> <u>which</u> is devoted to a <u>dD</u>welling <u>#U</u>nit or to <u>gG</u>roup 19 <u>hH</u>ousing as defined in Section <u>102</u> 209.2(a) of this Code.
- 20 (g) Awnings, canopies, and marquees, as regulated in Section 136.3 of this Code, shall be
 21 permitted in the Nob Hill Special Use District.
- 22
- 23
- ~ -
- 24
- 25

SEC. 239. WASHINGTON-BROADWAY SPECIAL USE DISTRICT.

2	In order to provide for certain areas with special traffic and parking considerations,
3	many existing buildings of small scale and established character <i>that which</i> have been and will
4	be retained and converted, and certain wholesaling activities carried on with distinct benefit to
5	the eC ity, there shall be $a two$ Washington-Broadway Special Use District, as designated on
6	Sectional Map NoSU01* of the Zoning Map of the City and County of San Francisco. The
7	following provisions shall apply:
8	(a) Required Parking. No parking is required for any use, as provided in Section
9	161(d) of this Code.
10	(b) <i>Drive-up Facilities Drive-in uses</i> . Drive-up Ffacilities, as defined in Section 102
11	890.30 of this Code, are not permitted.
12	(c) Parking lots . A <u>Public Auto</u> pP arking <u>IL</u> ot <u>, or a Public Auto Parking Garage</u> , shall not
13	be permitted as a permanent use., and shall A Public Auto Parking Lot may be permitted as a
14	temporary use for up to five years only upon approval by the Planning Commission as a
15	conditional use under Section 303 of this Code.
16	(d) Parking Pricing. The parking pricing requirements of Section 155(g) shall apply
17	within the district.
18	SEC. 240.1. WATERFRONT SPECIAL USE DISTRICT NO. 1.
19	The following provisions shall apply within Waterfront Special Use District No. 1:
20	(a) Maritime Uses and Related Accessory Uses <u>Related to Maritime Uses</u> . Maritime uses
21	within Waterfront Special Use District No. 1 include those uses that require access to or use of San
22	Francisco Bay waters in order to function or operate in the normal course of business, including but
23	
24	
25	

1 not limited to those uses associated with waterborne commerce, navigation, fisheries and recreation, 2 and industrial, commercial and other operations directly related to the conduct of waterborne 3 commerce, navigation, fisheries and recreation. A related minor use that which is identified as an acceptable, existing, or interim land use in the Waterfront Land Use Plan adopted by the Port 4 5 Commission and *that which* is either necessary to the operation or enjoyment of a *m*Maritime 6 #Use, as defined in Section 102 of this Code, or is appropriate, incidental, and subordinate to any 7 such use, shall be permitted as an accessory use when located on the same lot, provided that 8 the use does not involve the use of more than *one-third* $\frac{1}{3}$ of the site area occupied by such 9 use and the principal or conditional use to which it is accessory, except in the case of accessory off-street parking and loading. 10

11

(b) Principal uses shall include:

12

(1) Maritime <u>*uU*</u>ses as defined <u>in Section 102 of this Code</u> above in paragraph (a)

- 13 shall be permitted as principal uses;
- 14 (2) Any use *that which* is listed in *the this* Code as a permitted use in the district 15 established by Section 201 applicable to the particular property involved shall be permitted as a principal use if the use is identified as an acceptable, existing, or interim land use in the 16 17 Waterfront Land Use Plan adopted by the Port Commission.
- 18 (c) Conditional uses shall include any use *that* which is listed in the this Code as a conditional use in the district established by Section 201 applicable to the particular property 19 20 involved, provided that the use is identified as an acceptable, existing, or interim land use in 21 the Waterfront Land Use Plan adopted by the Port Commission. The specific use or uses requiring a conditional use within a project, and not the project in its entirety, shall be subject 22 23
- 24
- 25

to the provisions set forth in Section 303 and Article 3.5 of this Code and Subsection (d),
below.

3 (d) Any use, other than *mMaritime uUses defined described* in Section 102 of this Code Subsection (b)(1) of this Section, that which is listed in this Code as a permitted use or conditional 4 use in the use district established by Section 201 applicable to the particular property 5 involved, that involves (1) new construction or (2) substantial exterior alterations visible from 6 7 the street or other major public site, excluding minor changes including but not limited to 8 maintenance, alterations, and repairs involving replacing features with similar features or 9 adding similar features; restoration of preexisting conditions; and signs, awnings, or canopies, shall be subject to review of the urban design of the proposed use under the waterfront design 10 review process, as provided under Section 240(c) of this Code. 11

(e) In considering any application in this special use district under Section 303 <u>of this</u>
 <u>Code</u>, the Planning Commission shall consider the following criteria in lieu of the criteria set
 forth in Section 303(c):

(1) That such use or feature as proposed is consistent with the Waterfront Land
 Use Plan (WLUP) adopted by the Port Commission, including any amendments thereto which
 the Planning Commission has found to be consistent with the General Plan;

(2) That such use or feature as proposed is consistent with the WLUP
Waterfront Design and Access goals, policies, and criteria adopted by the Port Commission,
including any amendments thereto which the Planning Commission has found to be
consistent with the General Plan;

22

23

- 24
- 25

1 (3) Provision to the extent feasible, along the sea wall and along the perimeters 2 of piers or platforms, of public access and of open spaces available for public use and suitable 3 for viewing purposes or water-oriented recreation;

(4) Limitation of water coverage in the Northern Waterfront area from the Hyde 4 5 Street Pier to Pier 46 so as not to exceed the degree of coverage by piers as existing at the 6 effective date of this Section;

7 (5) Construction of new piers or platforms so that the water's edge shall be 8 maintained at the sea wall where feasible;

9 (6) Provision or maintenance of view corridors along streets into the Bay, and of panoramic views, in accordance with the view policies of the Northeastern Waterfront Plan, a 10 part of the General Plan; and 11

12 (7) Development over the water generally on piers or platforms rather than on fill. 13

14 (f) Off-street parking requirements may be modified by the Planning Department and Planning Commission, as provided in Section 161(f) of this Code. 15

16 (g) The basic floor area ratio limit shall be 5.0 to 1 to the extent provided in Section 17 124(e) of this Code. To calculate the floor area ratio on piers under the jurisdiction of the Port 18 Commission, all building permit applications shall include a map of the lot or lease area with 19 precise boundaries showing its location on the pier under consideration. The proposed lot 20 shall be reviewed and approved as part of the building permit and be the basis for further 21 alterations or expansions of the structure.

- 23
- 24
- 25

1 SEC. 241. DOLORES HEIGHTS SPECIAL USE DISTRICT.

2 In order to preserve and provide for an established area with a unique character and 3 balance of built and natural environment, with public and private view corridors and panoramas, to conserve existing buildings, plant materials and planted spaces, to prevent 4 5 unreasonable obstruction of view and light by buildings or plant materials, and to encourage 6 development in context and scale with established character and landscape, there shall be a 7 Dolores Heights Special Use District as designated on Sectional Map No. 7 SU07 of the 8 Zoning Map of the City and County of San Francisco. In this *dD*istrict, all provisions of the City 9 Planning Code applicable in RH-1 Districts shall continue to apply except that rear yard and height limit provisions of this Section 241 shall be substituted for rear yard and height limit 10 provisions found elsewhere in this Code. 11

(a) The minimum rear yard depth shall be equal to 45 percent of the total depth of the
lot on which building is situated, but in no case shall the rear yard be less than 25 feet deep.

(b) No portion of a building shall exceed a height of 35 feet above the existing grade of
the lot, with the intent that the building shall be contained within an envelope that slopes
upward or downward with the slope of the property. The "height of a building" for purposes of
this Section, shall be measured in the manner described in Section <u>260</u> <u>102.12</u> of <u>the City</u> *Planning this* Code, whether the lot being measured slopes upward or downward from the
street.

(c) Variances may be granted from the rear yard and height limit provisions in
 Paragraphs (a) and (b) above in accordance with procedures specified in Section 305 of <u>this</u>
 22
 23
 24

- 24
- 25

the City Planning Code provided that no such variance shall permit a building to have a height
 in excess of that otherwise permitted in an RH-1 District.

3

SEC. 243. VAN NESS SPECIAL USE DISTRICT.

4 (a) General. A Special Use District entitled the Van Ness Special Use District, the
5 boundaries of which are shown on Sectional Map No. SU02 of the Zoning Map <u>of the City and</u>
6 <u>County of San Francisco</u>, is hereby established for the purposes set forth below.

7 (b) **Purposes.** In order to implement the objectives and policies of the Van Ness 8 Avenue Area Plan, a part of the General Plan, which includes (i) (1) creation of a mix of 9 residential and commercial uses on the boulevard, (ii) (2) preservation and enhancement of the pedestrian environment, ((iii) (3) encouragement of the retention and appropriate 10 alteration of architecturally and historically significant and contributory buildings, (iv) (4) 11 12 conservation of the existing housing stock, (v) (5) enhancement of the visual and urban design 13 quality of the street, and (vi) (6) the establishment of an area appropriate for a medical center use (the "Van Ness Medical Use Subdistrict") to support citywide and regional health care at 14 15 the transit nexus of Van Ness Avenue and Geary Boulevard, the following controls are imposed in the Van Ness Special Use District. 16

(c) **Controls.** All provisions of the *City*-Planning Code applicable to an RC-4 District
 shall apply except as otherwise provided in this Section.

(1) Basic Floor Area Ratio. The basic floor area ratio limit shall be 7.0 to 1 in
 the 130-foot height district and at the hospital site within the Van Ness Medical Use
 Subdistrict, and 4.8:1 in the 80-foot height district. These limits shall apply to dwellings
 notwithstanding Section 124(b) of this Code, including floor space used for nonaccessory off-

- 23
- 24
- 25

street parking, driveways, and maneuvering areas. The floor area ratio may be increased to
up to 7.5:1 for a medical office building if located within the Van Ness Medical Use Subdistrict.
For definitions of <u>fF</u>loor <u>aA</u>rea <u>rR</u>atio and <u>gG</u>ross <u>fF</u>loor <u>aA</u>rea, see Sections 102.11 and 102.9, *respectively*. The provisions allowing a floor area premium set forth in Section 125(a) shall not
apply in the Van Ness Special Use District.

6

7

(2) Housing Density. The restrictions on density set forth in <u>the Zoning Control</u> <u>Tables</u> Sections 207, 207.1, 208, 209.1 and 209.2 of this Code shall not apply.

8

8 (3) **Height and Bulk Restrictions.** See Height and Bulk Map No. HT02. See 9 Section 270 of this Code for bulk limits. However, medical centers within the Van Ness 10 Medical Use Subdistrict subject to otherwise applicable standards for bulk limits per Sections 11 270 and 271(c)(2) shall be permitted to exceed such standards to allow for unique massing 12 and volume required for medical facilities, if authorized as a Conditional Use pursuant to 13 Section 303 of this Code, in lieu of findings otherwise required under Section 271 of this 14 Code.

(4) Awnings, Canopies, and Marquees. Medical centers within the Van Ness
Medical Use Subdistrict subject to otherwise applicable standards for awnings per Section
136.1 of this Code shall be permitted to exceed such standards to allow for coverage of
patient drop-off and entry areas.

(5) Medical Centers within the Van Ness Medical Use Subdistrict subject to
otherwise applicable standards for obstructions over streets or alleys per <u>sSection 136(c)(1)(B)</u>
of this Code shall be permitted to exceed such standards for vertical dimensions and

horizontal projections for architectural features to provide visual interest, achieve appropriate
 articulation of building fae<u>c</u>ades, and reduce pedestrian level wind currents.

- 3 (6) Rear Yards. The requirements of this Code applicable to rear yards may be
 4 modified or waived by the Zoning Administrator pursuant to Section 307(g) if all of the
 5 following conditions are met:
- 6 (A) The interior block open space formed by the rear yards of abutting7 properties will not be adversely affected; and
- 8 (B) A comparable amount of usable open space is provided elsewhere on
 9 the lot or within the development where it is more accessible to residents; and
- 10 (C) The access of light and air to abutting properties will not be11 significantly impeded.
- 12 This provision shall be administered pursuant to the procedures <u>that</u> which are 13 applicable to variances, as set forth in Sections 306.1 through 306.5 and 308.2 of this Code.
- 14 (7) Required Setbacks. Setbacks for buildings exceeding a height of 50 feet
 15 shall be regulated as provided in Section 253.2 of this Code.
- 16

(8) Limitation of Nonresidential Uses.

(A) Residential Uses; Ratio Established. In newly constructed structures, nonresidential uses shall only be permitted if the ratio between the amount of net additional occupied floor area for residential uses, as defined in this paragraph below, to the amount of occupied floor area for nonresidential uses in excess of the occupied floor area of structures existing on the site at the time the project is approved is 3 to 1 or greater. In additions to existing structures <u>that which</u> exceed 20 percent of the gross floor area of the 23

- .
- 25

1 existing structure, nonresidential uses shall be permitted in the addition in excess of 20 2 percent only if the ratio between the amount of occupied floor area for residential use, as 3 defined in this paragraph below, to the area of occupied floor area for nonresidential use is 3 to 1 or greater. This residential use ratio shall not apply to development sites in the Van Ness 4 5 Special Use District *that which* have less than 60 feet of street frontage on Van Ness Avenue 6 and have no street frontage other than the Van Ness Avenue frontage. For purposes of this 7 Section, "nonresidential uses" shall mean any use not defined as a Residential Use in Section 102 8 and principally or conditionally permitted in the Van Ness Special Use District. except Dwelling Uses 9 or Group Housing).

10

(B) Reduction of Ratio of Residential Uses for Affordable Housing.

11 The Planning Commission may modify the Van Ness Special Use District residential to 12 nonresidential use ratio between Golden Gate Avenue and California Street as a conditional 13 use in one of the following ways:

(i) In-Lieu Fee. By conditional use, the developer may elect to
fulfill the obligation to build housing by paying an in-lieu fee to the Affordable Housing Fund as
provided in Section 413 of this Code. No more than a 50 percent reduction of the required
housing for a specific project can be fulfilled by paying an in-lieu fee. Use of these funds shall
provide affordable housing within 2,000 feet of the Van Ness Special Use District. The in-lieu
fee shall be determined by the following formula:

20	(1) (Lot Area x	FAR)/4) x	3 =
21	Residential	SQ.	FT.
22	Requirement		
23			
24			
25			

(2) Residential SQ. FT.
Requirement - Residential SQ.
FT. Developed = LOSS
(3) LOSS x \$15 = In-Lieu Fee
(ii) Providing Affordable Housing. By conditional use, the
developer may reduce up to 50 percent of the required amount of on-site housing by
maintaining a portion of that housing as permanently affordable for the life of the project.
Affordable units shall be managed by a nonprofit housing agency through a duly executed
agreement between the project sponsor, the nonprofit agency, and the Planning Department.
The mix of affordable units retained in the project shall conform to the overall dwelling unit
size mix of the project. The portion of retained residential <i>that which</i> shall be affordable will be
determined by calculating the number of market rate units <i>that which</i> could be subsidized by
the amount of "in-lieu fee" calculated in Paragraph (i) above. The number of square feet of
the amount of "in-lieu fee" calculated in Paragraph (i) above. The number of square feet of affordable housing shall be calculated in the following manner:
affordable housing shall be calculated in the following manner: (1) In-Lieu Fee Square Feet of Affordable Housing
affordable housing shall be calculated in the following manner: (1) In-Lieu Fee Square Feet of $30/square$ foot = $\frac{Affordable}{Retained}$ Housing
affordable housing shall be calculated in the following manner: (1) In-Lieu Fee Square Feet of Affordable Housing \$30/square foot =
affordable housing shall be calculated in the following manner: (1) In-Lieu Fee Square Feet of $$30/square$ foot = $\frac{Affordable}{Retained}$ Housing subsidy
affordable housing shall be calculated in the following manner: (1) In-Lieu Fee Square Feet of $$30/square$ foot = $\frac{Affordable}{Retained}$ Housing subsidy
affordable housing shall be calculated in the following manner: (1) In-Lieu Fee Square Feet of \$30/square foot = Affordable Housing subsidy Retained in the Project
affordable housing shall be calculated in the following manner: (1) In-Lieu Fee \$30/square foot = Square Feet of Affordable Housing Retained in the project (iii) Annual Reporting, Evaluation, and Adjustments to
affordable housing shall be calculated in the following manner: (1) In-Lieu Fee \$30/square foot = Square Feet of Affordable Housing Retained in the project (iii) Annual Reporting, Evaluation, and Adjustments to

1 Commission on the activity and utilization of Section $243(\underline{dc})(8)(B)$. Based on an evaluation of 2 this report, the Planning Commission may initiate a modification or deletion of Section 3 $243(\underline{dc})(8)(B)$. The dollar amounts used in the calculation for Paragraphs (i) and (ii) of this 4 Subsection shall be subject to annual adjustments in accord with Section 413.6(1) of this 5 Code. Affordability shall be defined by rents or sale prices affordable by households with no 6 more than 80 percent of median income standards developed by HUD.

(iv) If the <u>Planning</u> Commission finds that taking into consideration projects constructed since the effective date of the Van Ness Special Use District and the housing development potential remaining in the District the overall objective of adding a substantial increment of new housing on Van Ness Avenue will not be significantly compromised, the Commission may by conditional use modify the 3:1 housing ratio or may modify the rules regarding the timing and location of linked projects if in addition to Section 303(c) standards of this Code it finds that:

14 (1) The project is to provide space for expansion of an
15 established business from an adjacent site (for this purpose two sites separated by an alley
16 shall be deemed to be adjacent); or,

17 (2) The project is to provide space for an institutional, hotel,
18 medical, cultural, or social service use meeting an important public need which cannot
19 reasonably be met elsewhere in the area;, and

20 (3) Housing cannot reasonably be included in the project
21 referred to in (1) and (2) above.

22

23

- 24
- 25

1 The Commission shall consider the feasibility of requiring the project to be constructed 2 in such a manner that it can support the addition of housing at some later time.

3 ****

4 (D) Nonconforming Uses. A use which existed lawfully at the effective
5 date of this Section and which fails to conform to the use limitation of Section 243(dc)(8)(A)
6 above, shall be considered a nonconforming use and subject to the provisions of Sections 180
7 through 188 of this Code, including the provisions of Section 182 regarding change of use,
8 except as follows:

9 (i) In calculating the cost of structural alterations pursuant to
10 Section 181(b)(4), the cost of reinforcing the building to meet the standards for seismic loads
11 and forces of the 1975 Building Code shall not be included; and

(ii) Notwithstanding the provisions of Section 181(b), the structure
 occupied by the nonconforming use may be enlarged by an amount equal to 20 percent of the
 gross floor area of the existing structure.

15 (E) **Demolitions.** All demolitions of buildings containing residential use and all conversions from residential uses to nonresidential uses above the ground floor shall 16 17 be permitted only if authorized as a conditional use under Section 303 of this Code, unless the 18 Director of the Department of Building Inspection or the Chief of the Bureau of Fire Prevention 19 and Public Safety determines that the building is unsafe or dangerous and that demolition is 20 the only feasible means to secure the public safety. When considering whether to grant a 21 conditional use permit for the demolition or conversion, in lieu of the criteria set forth in *Planning Code* Section 303 of this Code, consideration shall be given to the adverse impact on 22

- 23
- 24
- 25

the public health, safety and general welfare of the loss of housing stock in the $d\underline{D}$ istrict and to any unreasonable hardship to the applicant if the permit is denied. The definition of residential use shall be as set forth in Section 243($d\underline{c}$)(8)(A), but shall not include any guest room in a building classified as a residential hotel subject to the Residential Hotel Unit Conversion and Demolition Ordinance.

6 A *eC*onditional *#Use permit authorization* shall not be required if the demolition permit is 7 sought in order to comply with a court order directing or permitting the owner to demolish a 8 building because it is unsafe. No person shall be permitted to construct anything on the site of 9 a demolished building subject to such an order for a period of two years unless (a) the proposal is for at least the same number and size of dwelling units and guest rooms and the 10 same amount of nonresidential floor area as that which was demolished or (b) the applicant 11 12 requests and is granted an exemption from this requirement on the ground that the applicant 13 has demonstrated that (1) the need for demolition did not arise because of the deliberate or 14 unreasonable neglect of the maintenance of the building, or that (2) the restrictions would 15 cause undue hardship to the property owner or that (3) the restrictions would leave the 16 property without any substantial remaining market value or reasonable use.

17 (9) **Residential Parking.** Projects with parking which exceeds the amount
18 permitted in Section 151.1 for an RC District shall be permitted if:

19(A) the project was approved prior to the effective date of this Ordinance20No. 232-14;

(B) the project builds no more parking than the amount approved; and

- 21 22
- 23
- ___
- 24
- 25

1 (C) the project proceeds to construction within three years of the effective 2 date of this Ordinance No. 232-14.

3 (10) Medical Center Parking. Notwithstanding any contrary provision of this Code, the maximum parking provisions for the Van Ness Medical Use Subdistrict shall not 4 exceed the lesser of 990 spaces or 125% percent of the minimum number of spaces required 5 6 by Code in the aggregate for the Cathedral Hill Campus which, for purposes of this 7 *sSubsection*, shall be the Van Ness Medical Use District and Assessor's Block 0690, Lot 016, 8 located at 1375 Sutter Street. Any parking sought up to this maximum but that exceeds the 9 parking provisions outlined elsewhere in this Code may only be granted by the Planning Commission as a Conditional Use Aauthorization. 10

(11) Medical Center Loading. Loading standards for medical centers within the 11 12 Van Ness Medical Use Subdistrict applicable under Section 154(b) of this Code may be 13 reduced from the required minimum dimensions through a Conditional Use Aauthorization, provided that the dimensions provided will be sufficient to meet the reasonably foreseeable 14 15 loading demands associated with the proposed facility

16

17

(12) Adult Entertainment Businesses Enterprises. Adult Businesses per Section 102 of this Code The uses described in Section 221(k) of this Code are not permitted.

18 (13) Entertainment Uses. Nighttime Entertainment and Arts Activities, as defined in Section 102 Other Entertainment Uses as defined in Section 790.38 of this Code shall require 19 20 notification as set forth in Section 312 of this Code.

21 (14) Medical Center Street Frontages. If authorized as a Conditional Use under Section 303 of this Code, a medical center within the Van Ness Medical Use Subdistrict 22 23

- 24
- 25

may deviate from the street frontage requirements of Section 145.1 of this Code, so long as the Planning Commission finds that the proposed street frontages otherwise achieve the intended purposes of Section 145.1 to "preserve, enhance and promote attractive, clearly defined street frontages that are pedestrian-oriented, fine-grained, and which are appropriate and compatible with the buildings and uses" in the surrounding areas.

6

(15) Reduction of Ground Level Wind Currents.

(A) New buildings and additions to existing buildings shall be shaped, or other wind baffling measures shall be adopted, so that the development will not cause yearround ground level wind currents to exceed, more than 10 percent of the time, between 7:00 a.m. and 6:00 p.m., the comfort level of 11 m.p.h. equivalent wind speed in areas of pedestrian use and seven m.p.h. equivalent wind speed in public seating areas. When preexisting ambient wind speeds exceed the comfort levels specified above, the building shall be designed to reduce the ambient wind speeds in efforts to meet the goals of this requirement.

(B) An exception to this requirement may be permitted but only if and to
the extent that the project sponsor demonstrates that the building or addition cannot be
shaped or wind baffling measures cannot be adopted without unduly restricting the
development potential of the building site in question.

(i) The exception may permit the building or addition to increase
the time that the comfort level is exceeded, but only to the extent necessary to avoid undue
restriction of the development potential of the site.

- 21
- 22
- 23
- 24
- _ -
- 25

1 (ii) Notwithstanding the above, no exception shall be allowed and 2 no building or addition shall be permitted that causes equivalent wind speeds to reach or 3 exceed the hazard level of 26 m.p.h. for a single hour of the year.

(C) For the purposes of this Section, the term "equivalent wind speed" 4 shall mean an hourly wind speed adjusted to incorporate the effects of gustiness or turbulence 5 6 on pedestrians.

7

(d) Van Ness Medical Use Subdistrict - Conditional Use for Medical Center.

8 Within the Van Ness Medical Use Subdistrict, the boundaries of which are shown on 9 Sectional Map No. SU02 of the Zoning Map, medical facilities affiliated with the same institution, separated only by a street or alley, shall be considered a single medical center for 10 11 purposes of this section.

12 (1) The "Van Ness Medical Use Subdistrict" shall be defined as the area shown on 13 Sectional Map No. SU02, to provide medical services by a licensed medical provider. The 14 purpose of the Subdistrict is to allow for the development of a seismically compliant medical 15 facility with unique design requirements not otherwise permitted within the Van Ness Special Use District. To the extent provided in Section 243, deviations from the controls of Section 16 17 243 shall be permitted in the Subdistrict relating to bulk, FAR, parking, loading, projections 18 and obstructions over streets and alleys, and street frontage due to the unique requirements of new medical centers. 19

20 SEC. 247. DOWNTOWN SUPPORT SPECIAL USE DISTRICT.

(a) **Purpose.** In order to provide that a certain area within the C-3-S District be able to 21 be developed for *h*Hotel use with an increased basic floor area ratio of 7.5 to 1, there shall be 22 23

- 24
- 25

a "Downtown Support Special Use District" (also referred to as the "C-3-S (SU) District") as
 designated on *Zoning Sectional* Map *SUO*1 *of the Zoning Map*. Development at densities above
 the basic floor area ratio of 7.5:1 in this special use district will not be permitted.

(b) Requirements. The basic and maximum floor area ratio of the C-3-S (SU) District, 4 after purchase of all market-rate, available TDR within the C-3-S District, shall be 7.5:1. 5 Where there are fewer square feet of TDR within the C-3-S District available than the 6 7 Planning Commission determines is required for a project, the Planning Commission may, as 8 part of a Section 309 review, authorize a project sponsor to make a monetary contribution 9 towards the preservation of a Landmark building within the C-3 area in an amount to be 10 determined by the Commission. For purposes of this Section 247, the C-3 area shall include any C-3 District and any P District adjacent thereto. All other provisions of this Code 11 12 applicable to the C-3-S District shall apply in the C-3-S (SU) District.

13 SEC. 248. TRANSIT CENTER C-3-O(SD) COMMERCIAL SPECIAL USE DISTRICT.

A Special Use District entitled the "Transit Center C-3-O(SD) Commercial Special Use District" is hereby established for a portion of the C-3-O(SD) district in the downtown area around the Transbay Transit Center within the City and County of San Francisco, the boundaries of which are designated on Sectional Map No. *4* SU<u>01</u> of the Zoning Map₃ of the City and County of San Francisco. The following provisions shall apply within the Special Use District:

20 * * * *

- 21
- 22
- 23
- 24

25

Supervisor Wiener BOARD OF SUPERVISORS

(b) **Definitions**-of "Commercial Use."

- (1) "Commercial Use" shall mean any use other <u>than a Residential Use, as defined</u>
 <u>in Section 102 of this Code</u>, than dwellings and other housing uses permitted in the underlying
 zoning district, and shall include any permitted or conditional use described in Sections 217 through
 226 and shall also include hotel uses permitted as conditional uses per Sections 216(b) and 303(g).
- 5

(c) Controls.

6 (1) All new development on lots larger than 15,000 square feet in the Special 7 Use District shall include not less than 2 gross square feet of principally or conditionally 8 permitted commercial uses for every 1 gross square foot of dwellings or other housing uses.

9 (d) Exceptions. Exceptions to the controls in <u>s</u><u>S</u>ubsection (c) may be granted by the
 10 Planning Commission according to the procedures in Section 309 only if the Commission
 11 makes one of the following affirmative findings:

12 (1) That the development consists of multiple buildings on a single lot or 13 adjacent lots that are entitled as a single development project pursuant to Section 309, and 14 that commercial uses account for greater than 50% <u>percent</u> of the project's aggregate total 15 gross floor area for all buildings and where the project sponsor demonstrates that it is 16 infeasible or impractical to construct commercial uses on the footprint of the portion of the site 17 dedicated to dwellings and/or other housing uses due to the size and configuration of that 18 portion of the lot; or

(2) That the footprint of the portion of the site dedicated to dwellings and/or other
housing uses is less than 15,000 square feet and the lot contains existing buildings which are
to be retained.

- 22
- 23
- 24
- 25

SEC. 249.1. FOLSOM AND MAIN RESIDENTIAL/COMMERCIAL SPECIAL USE DISTRICT.

3 (a) **Purpose.** In order to convert an under-utilized and outmoded industrial area to a unique residential neighborhood close to downtown which will contribute significantly to the 4 5 City's housing supply, create tapered residential buildings, provide an appropriate mixture of 6 retail sales and personal services to support new residential development, provide a buffer of 7 office and parking use between the bridge and freeway ramps and the housing sites, and 8 allow the existing industrial, service and office uses to remain, there shall be the Folsom and 9 Main Residential/Commercial Special Use District as designated on Sectional Map No. 4SU01 of the Zoning Map of the City and County of San Francisco. 10

- (b) **Controls.** The following zoning controls are applicable in the
 Residential/Commercial Special Use District.
- 13 <u>****</u>
- 14

(2) **Uses.**

(A) Permitted uses are (i) those listed in Sections 209.1 and 209.2 of this Code 15 and (ii) those permitted in an RC-4 District, plus the uses listed in sSubsection (e)(1)(B) below; 16 17 provided that, for newly constructed buildings or additions of 20 twenty percent (20%) or more 18 of an existing building's gross floor area, at least six net square feet of residential use is 19 provided for each one net square foot of non-residential use on any lot. Additions of less than 20 20 twenty percent (20%) of a building's gross floor area are exempt from the six to one 21 residential requirements. Once granted, this exemption from the residential development 22 requirement for building additions may not be repeated for any single property. Any addition of

- 23
- 24
- 25

1 more than <u>20</u> *twenty* percent (20%) of gross square feet of building area shall be required to 2 provide the housing on a <u>6 to 1</u> <u>six-to-one</u> basis for all of the additional building area. All areas 3 used for parking for either residential or non-residential uses shall be excluded in the 4 calculation of the residential/non-residential ratio. For the purposes of application of this 6 to 1 5 ratio, <u>hH</u>otels, *inns or hostels* as defined under Section <u>102</u> 209.2(d) and (e) shall be considered 6 a non-residential rather than a residential use.

(B) The use provisions applicable to an RC-4 District shall be applicable
to the "Residential/Commercial" Subdistrict with the following modifications or additions:

9 (i) all uses <u>defined as Institutional uses</u> listed under Section <u>102</u> 209.3
 10 ("Institutions") shall be permitted as of right as principal uses;

(ii) all uses listed under Section 209.4 ("Community Facilities") shall be

12 *permitted as of right as principal uses;*

(*ii*) (*iii*) <u>Utility Installation uses</u>, <u>utility uses listed defined</u> in Section <u>102</u>
 209.6, shall be permitted as conditional uses, with such utility uses to include
 telecommunications and internet communication co-location, web-hosting and other similar
 facilities, provided such uses are primarily conducted within enclosed buildings;

17 (iii) (iv) <u>Automotive uses, as defined in Section 102</u> in lieu of Section 209.7, automotive uses shall be those permitted in Section 223(a), Section 223(m) (except that such use shall be permitted as a principal use for only five (5) years after the construction of the building, after which a <u>e</u>Conditional <u>uU</u>se authorization shall be required), and <u>Private Auto</u> <u>Parking Lots, as defined in Section 102 of this Code</u> <u>Section 223(p) (except that such parking lot</u> shall be a conditional use limited to two years per each conditional use authorization);

23

11

24

25

1	<u>(iv)</u> (v) Section 209.8 shall not be applicable; Planned Unit
2	Developments, Arts Activities, and Mortuaries, as defined in Code Section 102, are not permitted.
3	(v) (vi) all <u>Retail Sales and Service uses</u> listed in Section 218, as defined
4	in Section 102 of this Code, shall be permitted as of right as principal uses;
5	(vi) (vii) Office Uses all uses listed in Section 219(c) shall be permitted
6	as of right above the ground floor or below the ground floor, and all office uses listed in Section
7	219(c) shall require conditional use authorization be permitted on the ground floor as conditional
8	uses;
9	(vii) (viii) Trade Shops and Catering uses all uses listed in Section 222
10	shall be permitted as of right above or below the ground <i>floor level</i> , and shall require be
11	<i>e<u>C</u>onditional <i>u<u>U</u>ses <u>authorization</u></i> at the ground <u>floor;</u></i>
12	<u>(viii)</u> (ix) Movie Theaters, Nighttime Entertainment and General
13	<i>Entertainment all-</i> uses <i>listed in Section 221(a)-(f)</i> shall be permitted as of right as principal uses;
14	(ix) (x) Animal Hospital all uses listed in Section 224(a) shall be
15	permitted as conditional uses;
16	(x) (xi) Wholesale Establishment all uses listed in Section 225(b) shall
17	be permitted as of right as principal uses;
18	(xi) (xii) Light Manufacturing all uses listed in Section 226(a) shall be
19	permitted as of right as principal uses;
20	(xii) (xiii) commercial wWireless fFacilities as per Section 227(h) or (i)
21	shall be permitted as conditional uses;
22	
23	
24	
25	

(xiii) (xiv) Internet Service Exchanges all uses listed in Section 227(r)

2 shall be permitted as of right as principal uses.

3

1

(C) A nonconforming use may be changed to any equally or more 4 conforming use without providing the 6 to 1 ratio of required residential space.

(D) No use, even though listed as a permitted use or otherwise allowed, 5 6 shall be permitted in the Residential/Commercial Subdistrict which, by reason of its nature or 7 manner of operation, creates conditions that are hazardous, noxious, or offensive through the 8 emission of odor, fumes, smoke, cinders, dust, gas, vibration, glare, refuse, water-carried 9 waste, or excessive noise.

10

(3) Density.

(A) Residential Density. There shall be no density limit for residential 11 12 uses in the Residential/Commercial Subdistrict. The provisions of Sections 207.1 and 208 13 related to residential density shall not apply.

(B) Non-residential Density. There shall be a density limit for non-14 15 residential uses, which shall be measured as a Floor Area Ratio (FAR), as defined by Section 102.9, 102.10, 102.11 and 124 102 of this Code. The maximum nonresidential FAR for newly 16 17 constructed buildings or additions of <u>20</u> twenty percent (20%) or more of an existing building 18 shall be 0.75. Otherwise the FAR for the Residential/Commercial Subdistrict shall be *five-to*one 5 to 1. The provisions of Section 123, 124, 125 and 127 relating to Floor Area Ratio shall 19 20 apply.

- 21
- 22
- 23
- 24
- 25

(C) Area used for parking for *eC*ommercial *uses* or *rR*esidential uses
 including parking permitted as of right or by conditional use shall not be considered as
 commercial FAR.

4

(4) **Open Space**.

(A) Open space shall be provided at the ratio of thirty-six net square feet
of open space for each <u>dD</u>welling <u>#U</u>nit if all private, with a ratio of 1.33 of common usable
open space that may be substituted for private; open space shall be provided at the ratio of
one square foot of open space per 50 square feet of gross floor area for all other uses.

9 (B) The open space requirement for *r*Residential use may be met by 10 providing one or more of the following types of open space: private usable open space as set forth below; common open space, including an unenclosed park or plaza at grade or above, or 11 12 an enclosed or partly enclosed pool or a health club, accessible to residents and guests of 13 residents and not to the general public, and "publicly accessible open space" as set forth in 14 C)(i) below. Where any publicly accessible open space is used to satisfy the open space 15 requirements for both #Residential and non-residential use, the open space area must be of 16 an area at least equal to the sum of the separate open space requirements to be satisfied by 17 that open space. Up to forty 40 percent (40%) of the open space requirement for residential 18 uses may be met by providing private open spaces, provided that any such private open 19 space counted toward a portion of the open space requirement has a minimum area of 36 20 square feet, with a minimum dimension of four feet in any direction.

(C) The open space requirement for non-residential uses shall be met by
 providing "publicly accessible open space," which is defined as open space situated in such
 23
 24

25

1	locations and which provides such ingress and egress as will make the area accessible to the
2	general public and which is open to the public daily for at least twelve daylight hours.
3	(i) Publicly accessible open space. One or more of the following
4	types of open space shall satisfy the definition of publicly accessible open space:
5	(AA) An unenclosed park or garden at grade or above;
6	(BB) An unenclosed plaza with seating areas and
7	landscaping and no more than 10 ten-percent (10%) of the floor area devoted to food or
8	beverage service;
9	(CC) An enclosed pedestrian pathway, which extends
10	through the building, which is accessed from a public street at grade, which is landscaped and
11	has access to natural light and ventilation, and in which retail space may face the pedestrian
12	path inside the building provided that no more than 20 twenty percent (20%) of the floor area
13	of the required open space may be devoted to seating areas within the pedestrian path;
14	(DD) A sun terrace or solarium with landscaping;
15	(EE) Sidewalk widening following a regular pattern of
16	setbacks;
17	(FF) A recreation facility on the roof of a parking garage;
18	(GG) An unenclosed pedestrian street that traverses a large
19	block in an east-west direction;
20	(HH) A publicly-accessible area with a scenic overlook;
21	(II) A publicly-accessible area within 900 feet of the site;
22	
23	
24	
25	

1	(JJ) Streetscapes on surrounding streets, as approved by
2	the Planning Department; or
3	(KK) Other similar open space features as more particularly
4	defined in the Recreation and Open Space Section of the Rincon Hill Plan, a part of the
5	General Plan. If a sidewalk widening is used to meet the open space requirement, the
6	Planning Commission shall require approval of the open space proposal by the Department of
7	Public Works prior to Planning Commission approval of the project.
8	(ii) The required publicly accessible open space shall, as
9	determined by the Zoning Administrator:
10	(AA) Be in such locations and provide such ingress and
11	egress as will make the area convenient, safe, secure and easily accessible to the general
12	public;
13	(BB) Be appropriately landscaped;
14	(CC) Be accessible to public water and toilet facilities;
15	(DD) Be protected from uncomfortable winds;
16	(EE) Incorporate ample seating and, if appropriate, access
17	to limited amounts of food and beverage service, which will enhance public use of the area;
18	(FF) Be well signed and accessible to the public during
19	daylight hours;
20	(GG) Have adequate access to sunlight if sunlight access is
21	appropriate to the type of area;
22	
23	
24	
25	

1	(HH) Be well lighted if the area is of the type requiring
2	artificial illumination;
3	(II) Be designed to enhance user safety and security;
4	(JJ) Be of sufficient size to be attractive and practical for its
5	intended use; and
6	(KK) The owner of the property on which the open space is
7	located shall maintain it by keeping the area clean and free of litter and keeping in a healthy
8	state any plant material that is provided. The Zoning Administrator shall have authority to
9	require a property owner to hold harmless the City and County of San Francisco, its officers,
10	agents and employees, from any damage or injury caused by the design, construction or
11	maintenance of open space, and to require the owner or owners or subsequent owner or
12	owners of the property to be solely liable for any damage or loss occasioned by an act or
13	neglect in respect to the design, construction or maintenance of the open space.
14	(D) The provisions of Section 135 concerning usable open space shall
15	not apply.
16	(5) Parking Requirements. Parking requirements in the Special Use District
17	shall be those of a Downtown Residential (DTR) District, as defined in Section 151.1 of this
18	<i>e<u>C</u>ode.</i>
19	(6) Street-Facing Use Requirements.
20	(A) Ground floor retail space (including personal service and restaurants)
21	and space devoted to building and pedestrian circulation is required along the street frontage
22	for a minimum of 50 fifty percent (50%) of the street frontage; exceptions to this standard may
23	
24	
25	

1 be granted administratively by the Zoning Administrator if (s)he deems the exception to 2 provide a more attractive, usable and visually interesting pedestrian streetscape.

3 (B) Uses along a street frontage at grade level shall be visually interesting and attractive to pedestrians. Curb cuts shall be minimized. No parking ingress or egress shall 4 be permitted that would disrupt or delay transit service. 5

6 (7) Site Coverage. There shall be no limit on site coverage. One hundred 7 percent (100%) site coverage shall be permitted.

8 (8) Dwelling Unit Exposure. In light of the high-density nature of the 9 Residential/Commercial Subdistrict, the dwelling unit exposure requirements of Section 140 shall not apply. 10

11

(9) Height and Tower Separation Standards.

12 (A) There shall be an 85-foot maximum height for the podium/base of a 13 building.

(B) There shall be an overall height limit of 400 feet in the 14 Residential/Commercial Subdistrict. 15

(C) There shall be a 50 foot minimum tower height differential between 16 towers on the same development site. 17

18 (D) In the Residential/Commercial Subdistrict, there shall be a minimum 19 82 1/2 foot separation between towers.

20 (E) All space above the 200-foot height level shall be devoted to

22

21

23

- 24
- 25

Supervisor Wiener **BOARD OF SUPERVISORS**

residential use.

1	(10) Bulk Standards. The Residential/Commercial Subdistrict shall be subject
2	to "W" Bulk District controls, as follows:
3	(A) Base (0 - 85 feet): Unlimited. The site coverage limitations of Section
4	249.1(b)(1) shall not apply.
5	(B) (i) Buildings over 85 in height, but less than 300 feet in height,
6	shall be limited to a maximum plan length of 100 feet and a maximum diagonal length of 125
7	feet.
8	(ii) Buildings over 300 feet in height shall not exceed a maximum
9	plan length of 115 feet and a maximum diagonal length of 145 feet.
10	(iii) Minor increases in Plan length for the purposes of improved
11	design may be approved pursuant to Section 271.
12	(C) A 10% percent volume reduction is required for the upper tower of any
13	building that is 300 feet in height or taller. The upper tower is defined as the top one-third
14	portion of a free standing tower; for a tower that sits atop a podium or base, the upper tower is
15	defined as the top one-third of the height of the tower as measured from the top of the podium
16	or base.
17	(D) Folsom Street Setback: Above the 85 foot base, at least 50% percent
18	of the entire Folsom Street frontage shall be set back a minimum of 12½ feet. No setback will
19	be required for any portion of the frontage occupied by a tower with a height in excess of 85
20	feet, unless that tower or towers occupies more than 50% percent of the total Folsom Street
21	frontage.
22	
23	
24	
25	

(E) The floor plates on either tower shall not exceed an average of 11,000
 gross square feet over the entire tower.

3

SEC. 249.5. NORTH OF MARKET RESIDENTIAL SPECIAL USE DISTRICT.

(a) General. A special use district entitled the "North of Market Residential Special Use
District," which includes RC-4 and P Use Districts, the boundaries of which are shown on
Sectional Map No. *ISUb* <u>SU01</u> of the Zoning Map <u>of the City and County of San Francisco</u>, is
hereby established for the purposes set forth below.

8

* * * *

9 (c) Controls. The following zoning controls are applicable in the North of Market
 10 Residential Special Use District. Certain controls are set forth in other Sections of this Code
 11 and are referenced herein.

(1) Conditional Use Criteria. In making determinations on applications for
 e<u>C</u>onditional *#U*se authorizations required for uses located within the North of Market
 Residential Special Use District, the Planning Commission shall consider the purposes as set
 forth in Subsection (b) above, in addition to the criteria of Section 303(c) of this Code.

(2) Notwithstanding <u>the Zoning Control Table for RC Districts found in Section 209.3</u>
 provisions of Section 209.8 of this Code, commercial establishments shall be limited to the
 ground floor and the first basement floor, except that such establishments may be permitted
 on the second story as a conditional use if authorized pursuant to Section 303 and Section
 249.5(c)(1) of this Code.

(3) The following uses are not permitted:

(A) A *Hh*otel, *inn, hostel* or *Mm*otel; and

- 21 22
- 23
- 24
- 25

(B) <u>M</u>massage <u>E</u>establishments which are not incidental to <u>Hospitals</u>,
<u>Residential Care Facilities</u>, <u>Health Services</u>, <u>and Social Service or Philanthropic Facility uses</u> the</u> *institutional uses permitted in Sections 217(a) through (d) of the Planning Code* or are not incidental
to a health club, gymnasium or other facility with a regular membership or other facility which
is used primarily for instruction and training in body building, exercising, reducing, sports,
dancing or other similar physical activities.

(4) In the portion of the area designated as Subarea No. 1 of the North of Market
Residential Special Use District, as shown on Section Map *ISUb* <u>No. SU01</u> of the Zoning Map,
the density ratio shall be one dwelling unit for each 125 square feet of lot area; in Subarea No.
2, as shown on Section Map *ISUb* <u>No. SU01</u> of the Zoning Map, the density ratio shall be one
dwelling unit for each 200 feet of lot area. The double density provisions <u>for Senior Housing</u>, <u>as</u>
<u>defined in Section 102</u>, <u>of Section 209.1(m)</u> shall not result in greater density than that permitted
in an RC-4 District.

14 (5) *There are no minimum parking requirements in this Special Use District, as* 15 *provided in Section 161(h) of this Code.*

16 (6) A bulk district "T" shall apply pursuant to the provisions of Section 270, Table
17 270 of this Code.

(6) (7) Special exceptions to the 80-foot base height limit in height and bulk
 districts 80-120-T and 80-130-T may be granted pursuant to the provisions of Section 263.7 of
 this Code.

21 (7) (8) Building setbacks are required in this district pursuant to Section 132.2;
 22 provisions for exceptions are also set forth in Section 132.2 of this Code.

- 23
- 24
- 25

1

2

(8) (9) Exceptions to the rear yard requirements for an RC-4 District may be granted pursuant to Section 134(g) of this Code.

- 3 (10) Awnings, <u>C</u>canopies and <u>M</u>marquees, as defined in Sections <u>102</u> 790.20, 790.26
 4 and 790.58 of this Code, and further regulated by the Building Code and Sections 249.5(c)(12), 136.2
 5 and 607.4 of this Code are permitted.

and obv.+ of this code are pe

6 (11) Signs located in the RC-4 portion of this district shall be regulated as provided in
7 Section 607.4 of this Code.

- 8 (9) (12) All provisions of the *City* Planning Code applicable in an RC-4 Use 9 District shall apply within that portion of the district zoned RC-4, except as specifically 10 provided above. All provisions of the *City* Planning Code applicable in a P Use District shall 11 apply within that portion of the district zoned P, except as specifically provided above.
- 12 (10) (13) All demolitions of buildings containing residential units shall be 13 permitted only if authorized as a conditional use under Section 303 of this Code, unless the Director of the Department of Building Inspection or the Chief of the Bureau of Fire Prevention 14 15 and Public Safety determines that the building is unsafe or dangerous and that demolition is the only feasible means to secure the public safety. When considering whether to grant a 16 17 conditional use permit for the demolition, in lieu of the criteria set forth in *City* Planning Code 18 Section 303(c), consideration shall be given to the purposes of the North of Market Residential Special Use District set forth in Section 249.5(b), above, to the adverse impact on 19 20 the public health, safety and general welfare due to the loss of existing housing stock in the 21 district and to any unreasonable hardship to the applicant if the permit is denied. Demolition of residential hotel units shall also comply with the provisions of the Residential Hotel Ordinance. 22
- 23
- 24
- 25

(d) Liquor Establishments. In addition to all other applicable controls set forth in this
 Code, Liquor Establishments in the North of Market Residential Special Use District shall be
 subject to the controls set forth in this Section.

- 4 ****
- 5 (4) The prohibition on Off-Sale Liquor Establishments shall not be interpreted to
 6 prohibit the following:
- (A) Temporary uses, as described in Planning Code Section 205.1; or
 (B) Establishment of an Off-Sale Liquor Establishment if application for
 such Off-Sale Liquor Establishment is on file with the California Department of Alcoholic
 Beverage Control prior to the effective date of this legislation; or

(C) Re-location of an existing Off-Sale Liquor Establishment in the North 11 12 of Market Residential Special Use District to another location within the North of Market 13 Residential Special Use District with conditional use authorization from the City Planning 14 Commission, provided that (i) the type of California liquor license does not, change, (ii) the 15 square footage used for the display and sale of alcoholic beverages does not increase, and 16 (iii) the original premises shall not be occupied by an Off-Sale Liquor Establishment unless by 17 another Off-Sale Liquor Establishment that is also relocating from within the North of Market 18 Residential Special Use District. Any such conditional use authorization shall include a requirement that the establishment comes with the "Good Neighbor Policies" set forth in 19 20 Subsection (d)(6) below; or

- 21
- 22
- 23
- 24
- 25

1	(D) A change in liquor license from a Type 21 (Off-Sale General) to a
2	Type 20 (Off-Sale Beer and Wine), provided that the square footage used for the display and
3	sale of alcoholic beverages does not increase.
4	* * * *
5	(7) For purposes of this Section, the following definitions shall apply:
6	(A) "Liquor Establishment" shall mean any enterprise selling alcoholic
7	beverages pursuant to a California Alcoholic Beverage Control Board license.
8	(B) "Off-Sale Liquor Establishment" shall mean a Liquor Store, as defined
9	<u>in Section 102</u> any establishment that is defined in Section 790.55 of this Code.
10	(C) "Alcoholic Beverages" shall mean "alcoholic beverages," as defined
11	by California Business and Professions Code Sections 23004 and 23025;
12	(D) "Sell" or "Sale" shall mean and include any retail transaction whereby,
13	for any consideration, an alcoholic beverage is transferred from one person to another.
14	* * * *
15	SEC. 249.13. GEARY BOULEVARD/DIVISADERO STREET SPECIAL USE DISTRICT.
16	(a) General. A Special Use District entitled the Divisadero Street/Geary Boulevard
17	Special Use District, consisting of Lots 5, 5A, 6, 7, 8, 9, 9A, 10, 11 and 12 of Assessor's Block
18	1079 is hereby established for the purposes set forth below.
19	(b) Purposes. The following controls, imposed in the Geary Boulevard/Divisadero
20	Street Special Use District, will advance the policies of the Commerce and Industry Element
21	of the City's General Master Plan in that they will encourage the expansion of needed health
22	services, yet manage such expansion ensuring the preservation and integrity of residential
23	
24	
25	

neighborhoods in the City, and will promote the provision of adequate health services to all
 geographical districts and cultural groups within the City.

- (c) Controls. The specific controls set forth herein shall apply only to the development
 of out-patient facilities affiliated with and operated by a health maintenance organization solely
 for the benefit of its members. Any development which does not meet the purposes set forth
 herein shall be governed by the underlying zoning controls.
- 7 (1) Design Review By Planning Commission. An applicant submitting an
 8 application for a proposed development and use pursuant to this Section shall be required to
 9 submit an application for design review by the Planning Commission. The design review
 10 application may be submitted concurrently with or before a building permit application.
- (2) Fees. In addition to the building permit review fee set forth in Section 352,
 the project sponsor shall pay a fee of fifteen thousand dollars (\$15,000.00) per application to
 compensate the *Department of City* Planning *Department* for compliance with this Section.
- (3) Principal Permitted Uses. Ground floor uses shall be limited to those set 14 15 forth for NC-3 Districts. Upper floor uses shall be limited to out-patient facilities, including 16 physicians' offices needed to providing preventive health-care, and accessory administrative 17 uses affiliated with and operated by a health maintenance organization, provided however that 18 the accessory administrative use shall not occupy more than 15% percent of the floor area subject to the floor area ratio. For the purposes of interpreting "out-patient facilities" under this 19 20 section, such facilities shall not be deemed an office use subject to the provisions of Sections 21 309 through 325 et seq.
- 22
- 23
- 24
- <u>م</u> ۲
- 25

(4) Basic Floor Area Ratio. The basic floor area ratio shall be six (6) to one (1).
The <u>definitions for provisions of Sections 102.9 and 102.10 defining gGross fF</u>loor <u>Aarea and</u>
<u>Occupied Floor Area in Section 102 of this Code</u> shall be used for calculating the floor area ratio.
In addition to the floor area excluded from the floor area ratio calculation set forth <u>in the</u>
<u>definitions for Gross Floor Area (Subsections Sections 102.9</u> (b)(1) through <u>102.9</u>(14) inclusive),
and <u>Occupied Floor Area Section 102.10</u>, dwelling units and other residential uses as defined in
this <u>Section 249.13</u> ordinance shall be exempted from the floor area calculation.

- 8 (5) **Dwelling Unit Density and Residential Use.** The dwelling unit density shall 9 be governed by the underlying zoning classification as set forth in <u>the Zoning Control Table for</u> 10 <u>the district in which the lot is located</u> <u>Sections 207, 207.1, 209.1 and 209.2 of this Code</u>. For the 11 purposes of this section, residential use shall include rooms or beds used by out-patients 12 receiving medical treatment at the health maintenance organization, including but not limited 13 to patients receiving treatment at the AIDS infusion center, or receiving chemo-therapy 14 treatment, regardless of the length of stay of such out-patients.
- (6) Height And Bulk Restrictions. The applicable Height and Bulk for this
 Special Use District shall be 105-X.
- 17 (7) Rear Yards. The requirements of this Code applicable to rear yards and
 18 applicable to dwelling units or other residential use may be modified by the Planning
 19 Commission as part of the design review, if all of the following conditions are met:
- 20 (A) The interior block open space formed by the rear yards of the abutting
 21 properties will not be adversely affected;
- 22
- 23
- 24
- 2-
- 25

(B) A comparable amount of usable open space is provided elsewhere on
 the lot or within the development where it is more accessible to the residents; and

3 (C) The access to light and air for abutting properties will not be4 significantly impeded.

(8) Required Setbacks. The Planning Commission may impose a side setback
of up to 15 feet above the building height of 65 feet if it determines that this requirement is
necessary to achieve a superior architectural design.

- 8 (9) **Demolitions.** Demolition of any building containing residential uses and any 9 conversion from residential to non-residential uses above the ground floor shall be permitted 10 provided that the notice and relocation assistance provisions of Chapter 37 of the San 11 Francisco Administrative Code (The San Francisco Residential Rent Arbitration and 12 Stabilization Ordinance) are met.
- 13 If the Commission determines, during its design review, that the public benefits to be 14 gained do not outweigh the adverse impacts from the demolition of the residential units, the 15 Commission may impose conditions to reduce such adverse impact. The conditions may require that the applicant pay to the City Controller the sum of one hundred thousand dollars 16 17 (\$100,000.00) to mitigate the loss of housing units. Said amount paid to the City shall 18 thereafter be used exclusively for the development of housing affordable to individuals or households with income not to exceed 80% percent of the median income of the San 19 20 Francisco Standard Metropolitan Areas as defined by HUD.

(10) Parking. One (1) off-street parking space for every 500 square feet of

occupied floor area of out-patient facility space and accessory use space shall be provided.

- 21
- 21
- 23
- 24
- 25

1 The provisions of Section 151 of this Code shall govern off-street parking requirements for all 2 other allowable uses in this Special Use District. The Planning Commission may reduce the 3 off-street parking requirement if it finds that all or part of the off-street parking requirement is 4 provided by existing off-street parking serving the health maintenance organization, and that 5 such off-street parking is located within one block of the Special Use District.

6 (11) **Appeal.** The decision of the Planning Commission may be appealed to the 7 Board of *Permit* Appeals within fifteen (15) days after action by the Planning Commission on 8 the design review application. The procedure for appeal shall be as described in Section 9 308.2. The decision of the Planning Commission, or that of the Board of *Permit* Appeals on appeal shall constitute a final determination on all land use and Planning Code issues, except 10 for review by a court of competent jurisdiction. Review by the Board of *Permit* Appeals on the 11 12 issuance of a building or site permit for a proposed structure for this Special Use District shall 13 be limited to issues arising out of the San Francisco Building Code, Health Code and Fire 14 Code.

15 SEC. 249.14. THIRD STREET SPECIAL USE DISTRICT.

(a) **Purpose.** There shall be a special use district known as the Third Street Special
Use District, as designated on Sectional Map No. *10*SU*10* of the Zoning Map of the City and
County of San Francisco, encompassing the commercially and industrially zoned property
fronting Third Street from *Cesar Chavez Army* Street to Meade Avenue. The purpose of this
special use district is to enhance the social and economic vitality of Third Street as the
primary neighborhood commercial district for the Bayview Hunters Points area and encourage

- 22
- 23
- 24
- 25

a healthier mix of essential neighborhood-serving retail uses and by allowing for drive-up
facilities as a conditional use.

- 3 (b) Controls.

4 (1) A <u>Restaurant or a Limited Restaurant, as defined in Section 102 of this Code, large</u>
5 fast-food restaurant or a small self-service restaurant may have a drive-up facility only with
6 conditional use authorization by the *City* Planning Commission. In addition to the conditional
7 use criteria set forth in Section 303, the Commission shall find that:

8 (A) The restaurant does not form a part of any continuous retail frontage
9 (defined for purposes of this <u>s</u><u>S</u>ubsection as two or more buildings which contain commercial
10 uses and which have a continuous fa<u>e</u><u>c</u>ade line at street level unbroken by any driveway, alley
11 or walkway having a width greater than five feet;

- 12 (B) The restaurant is located on a lot that:13 (i) Adjoins three city streets,
- 14 (ii) Is not within 500 foot walking distance of an elementary or
 - 15 secondary school; and

16 (C) The restaurant has sufficient off-street queuing space for at least 17 eight cars and has off-street parking as required in Article 1.5 of this Code; and

(D) The proposed building massing and site planning is designed to
 complement the urban character of the street and respect pedestrian access along Third
 Street; and

(E) To the extent feasible, the project provides for additional residential
 development and/or other land use activities on the site.

- 23
- 24
- ~-
- 25

1

SEC. 249.18. NORTHEAST CHINA BASIN SPECIAL USE DISTRICT.

A Special Use District entitled the "Northeast China Basin Special Use District," the boundaries of which are shown on the Zoning Map, is hereby established for the purposes set forth below. The following provisions shall apply within the Northeast China Basin Special Use District:

6

7

(b) Controls.

* * * *

8 (1) General. The provisions of the M-2 use district established by Section 201 of
9 this Code shall prevail except as provided in paragraphs (2) through (4) below.

(2) Conditional Uses. An open-air ballpark with a maximum seating capacity of
 45,000, <u>Sports Stadium as defined in Section 102 of this Code</u> assembly and entertainment uses under
 Section 221 of this Code, with associated parking, and various uses accessory to or related to
 ballpark and assembly and entertainment uses, including sports clubs, restaurants, and retail
 shops, shall all be permitted as conditional uses.

15 (3) **Parking.** In recognition of the public transit anticipated to be available to serve a ballpark in the proposed location, in recognition of the large supply of parking in the 16 17 vicinity, much of which can be made available for ballpark use in the evening and on 18 weekends, and in recognition of the availability of approximately 5,000 off-site parking spaces near the ballpark during the first five years of the ballpark's operation, there shall be no 19 20 minimum requirement for off-street parking spaces for the uses permitted in the Northeast 21 China Basin Special Use District. This provision supersedes the parking requirements set forth in Section 151 of this Code applicable to the permitted uses set forth herein. 22

23

- 24
- 25

1	(4) Architectural Design. In recognition of the prominence of the location and
2	vital importance of the uses described in sS ubsection (b)(2) above, such uses shall be subject
3	to conditional use review and approval by the <i>City</i> Planning Commission. A conditional use
4	may be authorized by the City Planning Commission if the facts presented are such to
5	establish that the architectural design of the structure is appropriate for its intended use,
6	location and civic purpose. This criterion shall be in lieu of the criteria set forth in Section
7	303(c)(1) through (4) of this Code.
8	SEC. 249.20. SCOTT STREET SENIOR HOUSING SPECIAL USE DISTRICT.
9	In order to provide for housing for seniors, there shall be a Scott Street Senior Housing Special
10	Use District, consisting of Lots 15, 18, 19, 22, 29A, 29B, 38 and 40 of Assessor's Block 681, as
11	designated on Sectional Map 2SU of the Zoning Map. The following provisions shall apply within such
12	special use district:
13	(a) Any developer of housing who (i) agrees to construct at least 50 percent of the total dwelling
14	units of a housing development for occupancy by at least one person 62 years of age or older, and (ii)
15	intends and operates 100 percent of the housing development for occupancy by persons 55 years or
16	older, shall be entitled to a density bonus upon approval by the Planning Commission as a conditional
17	use under Section 303 of this Code. Section 249.20(a)(ii) means that the housing development has at
18	least 80 percent of the total occupied dwelling units occupied by at least one person 55 years of age or
19	older and adheres to policies which demonstrate an intent to house older persons.
20	(b) For purposes of this Section, the following definitions shall apply:
21	(1) "Density bonus" shall mean:
22	
23	
24	
25	

1	(A) A density increase of up to 34 dwelling units in addition to the number of
2	dwelling units otherwise allowable in the underlying districts; provided that:
3	(i) All density bonus units shall be seniors units; and
4	(ii) Cooking facilities in all density bonus units shall be limited to
5	microwave ovens, refrigerators and full-sized sinks.
6	(B) The relocation, within a housing project in the special use district, of any
7	portion of the maximum allowable residential density, including the density bonus provided under
8	Subsection (b)(1)(A), between the area of the project site zoned NC-3 and the area of the project site
9	zoned RH-3.
10	(2) "Housing development" shall mean 35 or more dwelling units.
11	(c) In this special use district, all applicable provisions of the Planning Code shall continue to
12	apply, except as otherwise provided in this Section 249.20.
13	(d) In this special use district, a modification to or exception from otherwise applicable
14	requirements of this Code may be appropriate in order to further the goal of creating senior housing. A
15	conditional use approval for a development subject to this Section may modify or grant the following
16	exceptions from or modifications to the requirements of this Code, if the facts presented are such as to
17	establish that the modification or exception satisfies the criteria of Subsections 303(c)(1) through
18	303(c)(3) of this Code;
19	(1) A modification of or exception to the front setback requirements of Section 132 of
20	this Code;
21	(2) A modification of or exception to the rear yard requirements of Section 134 of this
22	Code;
23	
24	
25	

1	(3) A modification of or exception to the unit exposure requirements of Section 140 of
2	this Code:
3	(4) A modification of or exception to the parking requirements of Section 151 of this
4	Code;
5	(5) A modification of or exception to the off-street loading requirements of Section 152
6	of this Code;
7	(6) A modification of or exception to the use limitations of Section 209 of this Code to
8	permit office (including but not limited to social service) uses in the RH-3 area;
9	(7) A modification of or exception to the height limitations of Section 260(b)(1)(B) of
10	this Code pertaining to elevator penthouses; and
11	(8) A modification of or exception to the open space requirements of Section 135 of this
12	Code.
13	(e) In evaluating a conditional use application to grant a density bonus or exceptions to the
14	Planning Code pursuant to this Section, the Planning Commission shall consider the extent to which
15	the dwelling units of a proposed housing development would be affordable.
16	(f) The controls of this Section shall remain in effect until December 31, 2005.
17	
18	
19	
20	
21	
22	
23	
24	
25	

SEC. 249.21. CALIFORNIA STREET AND PRESIDIO AVENUE - COMMUNITY CENTER SPECIAL USE DISTRICT.

A Special Use District entitled the "California Street and Presidio Avenue - Community
Center Special Use District" (also referred to as the "California-Presidio Special Use District")
the boundaries of which are shown on Section<u>al</u> Map No. *3*SU<u>03</u> of the Zoning Map <u>of the City</u>
<u>and County of San Francisco</u>, is hereby established for the purposes set forth below.

(a) Purposes. <u>The purpose of this Special Use District is </u>*T*<u>t</u>o provide for the development
of a Community Facility, <u>Child Care Facility, School, Post-Secondary Educational Institution,</u>
<u>Religious Institution, Social Service or Philanthropic Facility or a Residential Care Facility or Other</u>
<u>Institution, Large</u>, on a site that is currently split-zoned, which will serve both the immediate
neighborhood and the larger San Francisco community, with related educational, cultural,
social and recreational uses, including, but not limited to, retail sales, eating and drinking
facilities and parking.

(b) Controls. All provisions of the Planning Code currently applicable to the RM-1
District and Sacramento Street Neighborhood Commercial District ("Sacramento NCD")
portions of the California-Presidio Special Use District shall continue to apply to those portions
of the site, except as otherwise provided in this Section 249.21.

(1) Permitted Uses. The following uses (including, without limitation, all uses
 which are principal permitted uses in RM-1 and Sacramento NCD Districts) shall be permitted
 as principal uses in this Special Use District:

- Community Facility, <u>Child Care Facility, School, Post-Secondary Educational Institution</u>,
 <u>Religious Institution, Social Service or Philanthropic Facility or a Residential Care Facility</u> or Other
- 23
- 24
- 25

1 *Institutions, Large*, which may include, but are not limited to, theatre, auditorium, performance, 2 and meeting space, classrooms, art activities, including but not limited to, dance and music 3 studios, health club, fitness center and related uses, including, but not limited to, aerobics and cardiovascular areas, gymnasium, pools, spa and other uses incidental thereto, social 4 5 services, youth and day camp, teen programs, *eEating and dDrinking uses* (as defined in 6 Section 102 790.34 of this Code, with the exception of Eating and Drinking uses that are also 7 defined as Formula Retail large fast-food restaurants as defined in Section 790.90 of this Code), Arts 8 Activities, Nighttime Entertainment other entertainment uses (as defined in Section 790.38 of this 9 *Code*), on-site catering, child-care, retail, roof top recreation (including, but not limited to, basketball courts, play structures and other related uses), rooftop garden and parking. Such 10 uses shall not be limited by story and may serve both the immediate neighborhood and the 11 12 larger San Francisco community. The permitted hours of operation of commercial 13 establishments shall be from 5 a.m. to 12 a.m.; any extended hours will require conditional 14 use authorization pursuant to sSubsection (b)(2) hereunder.

(2) Conditional Uses. The Planning Commission may authorize the following
uses within the California-Presidio Special Use District as a conditional use in accordance
with the requirements of Section 303 of this Code:

(A) (i) Any principally permitted use under Subsection (b)(1) above where
 the total floor area exceeds 130,000 gross square feet of floor area, excluding all parking and
 loading areas, including driveways and maneuvering areas incidental thereto, located entirely
 below curb level at the center line of the building along its California Street frontage.

- 22
- 23
- 24
- 25

1 (B) (iii) Any use not authorized as a principal permitted use in Subsection 2 (b)(1) which is allowed as a conditional use in either the RM-1 or Sacramento NCD Districts.

3

4

5

6

7

8

(3) Conditional Use and Architectural Design Review by Planning **Commission.** Any application for any new structure, or significant enlargement of any existing structure to house a use permitted within the California-Presidio Special Use District shall be subject to conditional use review and approval by the Planning Commission in accordance with the requirements in this *s*Subsection (b)(3). The Planning Commission shall approve such application if it finds that the proposed project:

9 (A) (i) Meets the height, bulk, floor area limitation, parking standards and other standards or requirements of the California-Presidio Special Use District set forth below, 10

(B) (ii) Is consistent with the Priority Policies set forth in Planning Code 11 12 Section 101.1, and 13

(C) (*iii*) With respect to the architectural design that:

14 (i) (a) The mass and faecade of the proposed structure are 15 compatible with the existing scale of the underlying RM-1 and Sacramento NCD Districts,

16 *(ii)* (b) The *facade* facade of the proposed structure is compatible 17 with design features of other non-residential faecades and contributes to the positive visual 18 quality of the underlying RM-1 and Sacramento NCD Districts,

19 (*iii*) (c) The treatment of screening, service areas, lighting and 20 general signage program is compatible with non-residential buildings in the area or with the 21 design and purposes of the proposed project, and

- 22
- 23
- 24
- 25

1 (iv) (d) The building is designed in discrete elements which 2 respect the scale of development in the neighborhood.

3 The criteria in this Subsection (b)(3) shall be in lieu of the criteria set forth in Sections 303(c), Section 121.1 (Development of Large Lots, Neighborhood Commercial Districts) and 4 5 Section 121.2 (Use Size Limits (Non-Residential), Neighborhood Commercial Districts) and 6 Section 253 (Review of Proposed Buildings and Structures Exceeding a Height of 40 Feet in 7 R Districts) of this Code. In making determinations on applications for conditional use 8 authorization within the California-Presidio Special Use District, the Planning Commission 9 shall consider the purposes set forth in Subsection (a) above, in addition to any other criteria to be applied hereunder. 10

- 11 (4) Floor Area Ratio. The floor area ratio limit shall be 2.5 to 1, provided, 12 however, that the limit shall not apply to floor area used for off-street parking and loading and 13 for driveways and maneuvering areas incidental thereto, where such parking and loading is
 - located entirely below curb level as measured from the property line at the center point of the 14 15 building along its California Street frontage.
 - 16

17

(5) Height and Bulk Restrictions. The applicable Height and Bulk for this Special Use District shall be 65-X.

- 18 (6) Required Setbacks - Site Coverage. The provisions of Sections 132, 134, 19 and 136 of this Code governing setbacks shall not apply.
- 20 (7) **Parking.** The off-street parking requirement may be modified by the Planning 21 Commission pursuant to the procedures for granting *e*Conditional *#Use* authorization set forth in Section 303 of this Code. In acting upon any application for a modification of parking 22 23
- 24
- 25

1 requirements the Planning Commission shall consider the criteria set forth below in lieu of the 2 criteria set forth in Section 303, or elsewhere in the Code, and shall grant the modification if it 3 finds that:

(A) (i) Modification of the parking requirement is justified by the 4 5 reasonable anticipated auto usage by visitors of the project, including, without limitation, 6 taking into consideration appropriate link factors due to multiple uses of programs and 7 facilities, the normal hours of operation of such uses, programs and facilities and other factors 8 applicable to the proposed uses; or

9 (B) (ii) Modification of the parking requirement will not be detrimental to the health, safety, convenience or general welfare of persons residing or working in the 10 vicinity of the project. In making such finding, the Planning Commission may, among other 11 12 things, take into consideration (A) (i) the proposed project's net effect on parking demand as 13 compared to the parking demand that is not currently being met because of the absence of 14 off-street parking associated with existing uses, and (B) (ii) whether the parking proposed for 15 the project will decrease the deficiency that currently exists with respect to the parking that 16 would normally be required under the Planning Code for the existing structures and uses.

17 Notwithstanding any other provisions of the Planning Code, parking may be made 18 available to nearby residents, businesses and the general public for use as short-term or evening parking when not utilized by the uses authorized hereunder to which such parking is 19 20 otherwise accessory.

21

(8) **Demolitions.** The demolition of all buildings in this California-Presidio 22 Special Use District containing residential uses shall be authorized pursuant to the procedures 23

- 24
- 25

for granting authorization set forth in Section 303 of this Code, provided that the notice and relocation assistance provisions of Chapter 37 of the San Francisco Administrative Code (the San Francisco Residential Rent Stabilization and Arbitration Ordinance) are met. In considering whether to grant a conditional use permit for demolition, in lieu of the criteria set forth in Section 303, consideration shall be given to:

6 (A) (i) The purposes of this California-Presidio Special Use District set
7 forth in Subsection (a), above;

8 (B) (ii) The adverse impact on the public health, safety and welfare due to
 9 the loss of existing housing stock in the underlying RM-1 and Sacramento NCD Districts, and

10 (C) (iii) The hardship to the applicant if the permit is denied or a particular
 mitigation or condition is required.

12 Conditional Use authorization for demolition of the building at 3272 California Street 13 shall be subject to such conditions, if any, as the Planning Commission may reasonably 14 require.

(9) Signs. Except as provided herein, signage shall be regulated as provided in
Article 6 of this Code, subject to review in accordance with the criteria set forth in Subsection
(b)(3) herein.

18

(A) (i) Signs for Businesses or Other Authorized Uses.

(i) A. Window Signs. Window signs shall be permitted. The total
 area of all window signs shall not exceed 1/3 the area of the window on or in which the signs
 are located. Such signs may be non-illuminated, indirectly illuminated or directly illuminated.

22

23

24

_

25

(*ii*) *B*. Wall Signs. One wall sign per business or authorized use
 which fronts and opens on the street is permitted, provided that for a business or authorized
 use located at the street intersection that fronts on two streets two wall signs shall be
 permitted. The area of a wall sign shall not exceed 50 square feet and the height of the wall
 sign shall not exceed 20 feet. The wall sign may be non-illuminated, indirectly illuminated or
 directly illuminated.

(iii) C. Projecting Signs. One projecting sign per business or
authorized use that fronts and opens on the street is permitted, provided that for a business or
use located at the street intersection that fronts on two streets two signs shall be permitted. In
no case shall more than five such projecting signs be permitted within this California-Presidio
Special Use District. The area of the projecting signs shall not exceed 32 square feet and the
height shall not exceed 30 feet. Projecting signs may be non-illuminated, indirectly illuminated,
or directly illuminated.

14 (*iv*) *D*. Signs on Awnings. One awning or marquee per business
 15 or authorized use which fronts and opens on the street shall be permitted, provided that for a
 16 business or use located at a street intersection which fronts on two streets two awnings or
 17 marquees may be permitted. The area of the sign copy on such marquee shall not exceed 40
 18 square feet and may be non-illuminated or indirectly illuminated.

19 Only one wall sign, awning sign, or projecting sign as described in this Subsection is 20 permitted for each business or authorized use fronting on a street, provided that for a 21 business or use at the intersection fronting on two streets, any two of such signs is permitted.

- 22
- 23
- 24
- 25

(<u>B</u>) (*ii*) **Projecting Signs (Banner Type).** Up to four banner-type
 projecting signs adjacent to the main entrance are permitted. The area of these projecting
 signs shall not exceed 32 square feet and the height shall not exceed 50 feet. Such signs
 shall be non-illuminated or indirectly illuminated non-fluttering fixed banner types (principally
 used to celebrate holidays or announce events).

6 (C) (iii) **Identifying Sign.** One project name identifying sign above the 7 main entrance to the building shall be permitted and the area of the identifying sign shall not 8 exceed 200 square feet and 40 feet in height. The identifying sign may be non-illuminated or 9 indirectly illuminated.

10 (D) (iv) **Directly Illuminated Wall Sign.** A directly illuminated digitally 11 programmable sign or signs attached to the building fa*e*<u>c</u>ade at or around the corner of the 12 building at California Street and Presidio Avenue to display announcements about community 13 center events, programs and related matters consistent with the purposes and uses of the 14 project is permitted.

15

SEC. 249.25. JACKSON SQUARE SPECIAL USE DISTRICT.

In order to provide for the protection and enhancement of specialty retail and antique store uses in the Jackson Square area, there shall be established the Jackson Square Special Use District as designated on Sectional Map No. SU01 of the Zoning Map. The boundaries of this <u>+S</u>pecial <u>#U</u>se <u>dD</u>istrict shall be coterminous with the boundaries of the Jackson Square Historic District as established by Appendix B to Article 10 of this Code and further described in Section 3 of that Appendix, and shall also include Lot 4 of Block 195. The following provisions shall apply within the Jackson Square Special Use District:

- 23
- ~
- 24
- 25

1 (a) **Purposes.** These controls are intended to protect and enhance the unique retail 2 character of the sSpecial #Use dDistrict. All decisions of the Planning Commission and 3 Department for the establishment of ground floor use shall be guided by the following factors:

(1) Continuation and enhancement of existing ground floor retail uses are of 4 critical importance to the character of the District and displacement of such uses should be 5 6 discouraged;

7 (2) Attraction and retention of similar new retail establishments that conform with 8 the character of this District should be encouraged; and

9 (3) Uses that greatly intensify the density of employment have a negative impact on the provision of neighborhood services, traffic circulation, and limited on- and off-street 10 11 parking.

12 (b) Controls.

13 (1) General. The provisions of the C-2 use district as established in Section 14 210.2 and applicable provisions of the Washington-Broadway Special Use District (Section 15 239), and the Chinatown Community Business District (Section 810.1), shall prevail except as provided in paragraphs (2) and (3) below. 16

17

(2) Conditional Uses.

18 (A) Office U_Hses and Business Services and Institutional Uses as set forth in 19 Sections <u>102 of this Code</u> 219(a), (b), (c), and (d), and Sections 890.70 and 890.111, and all 20 institutional uses set forth in Sections 217 and 890.50, at the ground floor are subject to 21 eConditional #Use authorization pursuant to Section 303 of this Code, provided, however, that 22 building lobbies, entrances, and exits to and from the basement, ground floor, or upper floors, 23 24

25

1 and other reasonably-sized common areas at the ground floor shall be permitted without 2 eConditional #Use authorization. In addition to the findings required under Section 303(c) for 3 *eC*onditional *#U*se authorization, the Commission shall make the following findings: (i) The use shall be necessary to preserve the historic resource 4 5 and no other use can be demonstrated to preserve the historic resource. 6 (ii) The use shall be compatible with, and shall enhance, the 7 unique retail character of the District. 8 (B) Subsection (b)(2)(Aa) shall not apply to any use that fronts Pacific Street. 9 (3) Prohibited Uses. Adult Businesses entertainment enterprises, as defined in 10 Section 102 of this Code, $\frac{221(k)}{k}$ are prohibited. 11 12 SEC. 249.31. JAPANTOWN SPECIAL USE DISTRICT. 13 A Special Use District entitled "Japantown Special Use District," the boundaries of which are shown on Sectional Map No. 2SU02 of the Zoning Map of the City and County of 14 San Francisco is hereby established for the purposes set forth below. 15 * * * * 16 17 (b) **Controls.** The following provisions, in addition to all other applicable provisions of 18 the Planning Code, shall apply within such Special Use District: (1) Conditional Use Authorization. The following activities, if not otherwise 19 20 prohibited, shall require eConditional #Use authorization from the Planning Commission 21 pursuant to Section 303. 22 23 24 25

1	(A) (i) Use Size. The establishment of a new use or any change in use in					
2	excess of 4,000 gross square feet.					
3	(B) (ii) Merger. The merger of one or more existing uses into a use in					
4	excess of 2,500 gross square feet.					
5	(iii) Formula Retail. The establishment of any formula retail use, as defined in					
6	Section 703.3(b).					
7	(2) For any use subject to conditional use authorization and for any activity that					
8	the Planning Commission considers under its discretionary review power, the Planning					
9	Commission shall make the following additional findings:					
10	(A) (i) The use is not incompatible with the cultural and historic integrity,					
11	neighborhood character, development pattern, and design aesthetic of the Special Use					
12	District; and					
13	(B) (ii) The use supports one or more of the purposes for establishing the					
14	Japantown Special Use District.					
15	(3) Notice. Any change in use or establishment of a new use in the					
16	neighborhood commercial zones within this Special Use District shall require notice pursuant					
17	to section 312 and shall include the following: a posted notice.					
18	(i) Posted Notice. Posted notice shall be in locations that the Zoning Administrator					
19	designates. Said locations shall be easily visible to members of the public and shall be					
20	posted, at a minimum, on Geary Boulevard, Post Street, and Webster Street, Fillmore Street,					
21	or Laguna Street.					
22						
23						
24						
25						

SEC. 249.32. LAGUNA, HAIGHT, BUCHANAN AND HERMANN STREETS SPECIAL USE DISTRICT.

3 ****

(b) Applicability. The provisions of this Special Use District shall only apply to projects
which require conditional use authorization under Section 303 of this Code. In considering the
appropriateness of conditional use authorization within the Special Use District, the
Commission shall, in addition to the factors required by Section 303, consider the following
factors:

9 (1) **Parking.** Consistent with the Area Plan, there shall be no minimum number of off-street parking spaces required for any use within the Special Use District. There shall be 10 no more than 0.75 off-street parking space per unit, including dwelling units, senior dwelling 11 12 units, which parking spaces may be located anywhere in the Special Use District. In addition, 13 up to 51 replacement parking spaces may be provided in the Special Use District for the 14 existing dental clinic located on Assessor's Block 870, Lot 3, provided that 15 of such spaces 15 should be subject to a parking rate structure to encourage short-term use, and that the Project Sponsor AF Evans, or its successor, should use good faith efforts to agree with the owner of 16 17 the dental clinic that any after tax revenue from such parking spaces should be used to 18 support the indoor community facility; and provided that the owner of the dental clinic, within 19 five years from the effective date of this ordinance, submits a plan consistent with *Planning* 20 *Code* Section 304.5 *of this Code*, for reuse of the dental clinic. The minimum number of parking 21 spaces required for any commercial or community facility use set forth in Section 151 of this

- 22
- 23
- 24
- 25

Code shall instead be the maximum number of spaces that can be provided for such
 commercial and community facility uses.

3 (2) Off-Street Parking Standards. The off-street parking standards for both residential and non-residential parking spaces set forth in the Area Plan shall be generally 4 5 applied, including that: (i) (A) that no more than 20 feet per block frontage of any building may 6 be devoted to off-street parking ingress and egress, and such ingress and egress is not 7 located on a Transit Preferential Street, Citywide Pedestrian Network or designated 8 Neighborhood Commercial Street where an alternative frontage exists; (B) (ii) that off-street 9 parking at or above the ground floor be set back at least 25 feet from any street exceeding a width of 30 feet and that active uses be provided along such street frontages within the 10 required setback; (C) (iii) that vehicle movement on or around the project does not unduly 11 12 impact pedestrian spaces or movement, transit service, bicycle movement, or the overall 13 traffic movement in the district; (D) (iv) that accommodating off-street parking does not 14 degrade the overall urban design quality of the project; (E) $\frac{(v)}{(v)}$ that parking does not diminish 15 the quality and viability of existing or planned streetscape enhancements; (F) (vi) that for 16 residential projects of 50 units or more, all residential accessory parking in excess of 0.5 17 spaces per unit is stored and accessed by mechanical stackers or lifts, valet, or other space-18 efficient means that reduces space used for parking and maneuvering, maximizes other uses, 19 and discourages the use of vehicles for commuting for daily errands; (G) (vii) that projects that 20 provide 10 or more spaces for non-residential uses dedicate 5% percent of those spaces, 21 rounded down, to short-term, transient use by vehicles from certified car sharing organizations 22 per Section 166, vanpool, rideshare, taxis, or other co-operative auto programs; (H) (viii) that

- 23
- 24
- 25

retail uses larger than 20,000 square feet which sell merchandise that is bulky or difficult to carry by hand or by public transit offer door-to-door delivery services and/or shuttle service; (*I*) (*ix*) that car-_share parking spaces be offered in at least the minimum amounts set forth in Planning Code 166; (*J*) (*x*) that accessory non-residential parking spaces be available to the general public from the hours of 7:00 p.m. to 7:00 a.m. Monday through Friday, and at all times on Saturday and Sunday; and (*K*) (*xi*) that parking spaces be leased or sold separately from the rental or purchase price of units.

8 (3) Loading. The minimum number of loading spaces required for any use as
9 set forth in Section 152 of this Code shall instead be the maximum number of spaces that can
10 be provided.

(4) **Residential Density.** The base residential density limits of the underlying
zoning as set forth in *the Zoning Control Table for the district in which the lot is located Sections 209 and 712* shall apply. For a project that exceeds those base density limits through a Section 304
planned unit development authorization, the policy of the Area Plan that 40% <u>percent</u> of on-site
family units be two or more bedroom units shall apply.

16 (5) Impact Fees or In-Kind Provision of Community Infrastructure. The 17 Planning Commission shall consider imposition of a community infrastructure impact fees or 18 accept in lieu the in kind provision of community infrastructure improvements generally 19 consistent with the priorities set forth in the Area Plan, including publicly accessible open 20 space in excess of the residential open space requirements of this Code and an indoor 21 community facility, of a value comparable to the Area Plan policies. In the event the Planning 22 Commission does not accept in lieu the in kind provision of publicly accessible open space in

- 23
- 24
- 25

1 excess of the residential open space requirements of this Code or an indoor community 2 facility, such in kind open space and community facilities shall not otherwise be required to be 3 provided by a project in the Special Use District. Should impact fees, rather than in kind provision of infrastructure improvements, be provided in whole or part, such fees shall be 4 5 deposited in the Market & Octavia Community Improvements Fund as proposed to be 6 established by the Area Plan. Fees deposited in the Market & Octavia Community 7 Improvements Fund, as proposed to be established by the Area Plan, may be used to support 8 the indoor community facility.

9 (c) **Affordable Housing.** Should the percentage of family and senior dwelling units in a 10 project in the Special Use District proposed to be affordable to households of low- or 11 moderate-income meet or exceed <u>35 thirty-five</u> percent (<u>35%</u>) of the total number of <u>dD</u>welling 12 <u>#U</u>nits in the project, the proposed amendments to Section 315.4(a)(1)(A), which can be 13 found in Board of Supervisors File Nos. 071156 and 080255, imposing an additional 14 affordable housing fee in the Market and Octavia Plan Area, shall not apply.

(d) Waller Street. The project sponsor shall gain approval for the use of Waller Street
from the Board of Supervisors prior to issuance of a building or site permit.

(e) Expiration. If a site or building permit has not been issued and construction
 commenced on the mixed-use project described above, the provisions of this Special Use
 District shall expire five years from the effective date of this legislation.

- 20
- 21
- 22
- 23
- _0
- 24
- 25

SEC. 249.33. VAN NESS & MARKET DOWNTOWN RESIDENTIAL SPECIAL USE DISTRICT.

3 (a) **Purpose.** There shall be a Van Ness & Market Downtown Residential Special Use District, which is comprised of the parcels zoned C-3-G in the Market Octavia Better 4 5 Neighborhoods Plan area, and whose boundaries are designated on Sectional Map Nos. 6 2SU02 and 7SU07 of the Zoning Map of the City and County of San Francisco. This *dD*istrict is 7 generally comprised of parcels focused at the intersections of Van Ness Avenue at Market 8 Street and South Van Ness Avenue at Mission Street, along with parcels on both sides of 9 Market and Mission Streets between 10th and 12th Streets. This *dD*istrict is intended to be a transit-oriented, high-density, mixed-use neighborhood with a significant residential presence. 10 This area is encouraged to transition from largely a back-office and warehouse support 11 12 function to downtown into a more cohesive downtown residential district, and serves as a 13 transition zone to the lower scale residential and neighborhood commercial areas to the west 14 of the C-3. A notable amount of large citywide commercial and office activity will remain in the 15 area, including government offices supporting the Civic Center and City Hall. This area was initially identified in the Downtown Plan of the General Plan as an area to encourage housing 16 17 adjacent to the downtown. As part of the city's Better Neighborhoods Program, this concept 18 was fully articulated in the Market and Octavia Area Plan, and is described therein.

19

(b) Use Controls.

- (1) Non-residential Uses. For newly-constructed buildings or additions which
 exceed 20 percent or more of an existing structure's gross floor area, non-residential uses are
 not permitted above the *4th fourth* story, and at least two occupied square feet of residential
- 24
- 25

1 use shall be provided for each occupied square foot of non-residential use. In order to 2 accommodate local government office uses near City Hall, publicly-owned or leased buildings 3 or lots are exempted from the requirements of this *s*Subsection.

(2) **Residential Density.** There shall be no density limit for residential uses by 4 5 lot area, but by the applicable requirements and limitations elsewhere in this Code, including 6 but not limited to height, bulk, setbacks, open space, and exposure, as well as by the Market 7 & Octavia Area Plan Fundamental Principals for Design, other applicable design guidelines, 8 applicable elements and area plans of the General Plan, and design review by the Planning 9 Department. The limitations <u>set forth in the Zoning Control Table for the district in which the lot is</u> *located* of Section 215 shall not apply. 10

(3) **Residential Affordable Housing Program.** All projects in this *dD*istrict shall 11 12 be subject to all the terms of Section 415 and following of the Inclusionary Affordable Housing 13 Program. Notwithstanding the foregoing, projects within the Van Ness and Market Downtown 14 Residential Special Use District shall at a minimum fulfill the requirements to the levels 15 specified in this section. Should Section 415 require greater contributions to the affordable 16 housing program, those requirements shall supercede this section. Proposed exceptions to 17 these requirements due to hardships associated with construction type, specifically heights 18 above 120 feet, are not applicable in this Special Use District because parcels are receiving 19 an up zoning through increased density and benefits through the general transformation of the 20 district to a transit oriented neighborhood with a mixed use character. Requirements and 21 administration of this program shall follow the conditions outlined in Section 415 of the *Planning this* Code unless otherwise specified in this *sSection*. 22

- 23
- 24
- 25

(A) Payment of Affordable Housing Fee. Except as provided in Section
 415.5(g) of this Code, all development projects subject to Section 415 et seq. in the Van Ness
 Market Special Use District shall be required to pay an Affordable Housing Fee under Section
 415.5 equivalent to 20 percent of the number of units in the principal project.

5

(B) Alternatives to Payment of Affordable Housing Fee. If a project sponsor both qualifies for and chooses to meet the requirements through an Alternative to the Program, the project sponsor may choose one of the Alternatives in Section 415.5(g).

7

6

(i) On Site Housing Requirements and Benefits. For projects
that qualify for and choose to fulfill the requirements of Section 415 through the provision of
onsite housing, the Planning Department shall require that 12% <u>percent</u> of all units constructed
on the project site shall be affordable to qualifying households so that a project applicant must
construct .12 times the total number of units produced in the principal project. If the total
number of units is not a whole number, the project applicant shall round up to the nearest
whole number for any portion of .5 or above.

15

(ii) Compliance Through Off-Site Housing Development. For

projects that qualify for and choose to fulfill the requirements of Section 415 through the provision of off-site housing, the Planning Department shall require that 20% <u>percent</u> of all units constructed on the project site shall be affordable to qualifying households so that a project applicant must construct .20 times the total number of units produced in the principal project. If the total number of units is not a whole number, the project applicant shall round up to the nearest whole number for any portion of .5 or above.

22

- 23
- ~
- 24
- 25

1 (4) Open Space Provider. The off-site open space permitted by this Section 2 may be provided individually by the project sponsor or jointly by the project sponsor and other 3 project sponsors, provided that each square foot of jointly developed open space may count 4 toward only one sponsor's requirement. With the approval of the Planning Commission, a 5 public or private agency may develop and maintain the open space, provided that (A) $\frac{(i)}{(i)}$ the 6 project sponsor or sponsors pay for the cost of development of the number of square feet the 7 project sponsor is required to provide, (B) (ii) provision satisfactory to the Commission is 8 made for the continued maintenance of the open space for the actual lifetime of the building 9 giving rise to the open space requirement, and (C) (iii) the Commission finds that there is reasonable assurance that the open space to be developed by such agency will be developed 10 and open for use by the time the building, the open space requirement of which is being met 11 12 by the payment, is ready for occupancy.

(A) Off-Site Provision of Required Open Space. Up to 40 percent of
 usable open space required by Sections 135 and 138 may be provided off-site if it is within the
 SUD or within 900 feet of the project site and meets the standards described below for
 publicly accessible open space described below.

17

(B) Publicly-Accessible Open Space Standards.

- 18 (C) Open space must be of one or more of the following types:
 - (i) An unenclosed park or garden at street grade or following the
 natural topography, including improvements to hillsides or other unimproved public areas
 according to the Market & Octavia Area Plan;
 - 22
 - 23

 - 24
 - _
 - 25

1 (ii) An unenclosed plaza at street grade, with seating areas and 2 landscaping and no more than 10 percent of the floor area devoted to food or beverage 3 service: (iii) An unenclosed pedestrian pathway that meets the minimum 4 5 standards described in Section 827(g)(3)(A) - (E) of this Code; 6 (iv) A terrace or roof garden with landscaping; 7 (v) Streetscape improvements with landscaping and pedestrian 8 amenities that result in additional space beyond the pre-existing sidewalk width and conform 9 to the Market & Octavia Area Plan, such as sidewalk widening or building setbacks; and (vi) Streetscape improvements with landscaping and pedestrian 10 amenities on alleyways from building face to building face, beyond basic street tree planting or 11 12 street lighting as otherwise required by this Code, in accordance with the Market & Octavia 13 Area Plan. * * * * 14 (E) Maintenance. Open spaces shall be maintained at no public 15 expense, except as might be provided for by any community facilities district that may be 16 17 formed. The owner of the property on which the open space is located shall maintain it by 18 keeping the area clean and free of litter and keeping in a healthy state any plant material that is provided. Conditions intended to assure continued maintenance of the open space for the 19 20 actual lifetime of the building giving rise to the open space requirement may be imposed in 21 accordance with the provisions of Section 309.1 of this Code. * * * * 22 23 24 25

1	(5) Lot Coverage. The rear yard requirements of Section 134 of this Code shall				
2	not apply. Lot coverage is limited to 80 percent at all residential levels except on levels in				
3	which all residential units face onto a public right-of-way. The unbuilt portion of the lot shall be				
4	open to the sky except for those obstructions permitted in yards per Section 136(c) of this				
5	Code. Exceptions to the 20 percent open area may be granted pursuant to the procedures of				
6	Section 309 for conversions of existing non-residential structures where it is determined that				
7	provision of 20 percent open area would require partial demolition of the existing non-				
8	residential structure.				
9	(6) Floor Area Ratio.				
10	(A) The maximum FAR allowed, except as allowed in this Section, shall				
11	be that described in Section 123($\epsilon_{\underline{c}}$), provided that it shall not be greater than 9:1. The				
12	definition of Gross Floor Area shall be that in Section 102 .9 as of the date of approval of this				
13	Section 249.33 Ordinance, and shall include all rResidential uses. The provisions of Section				
14	124(g) of this Code shall not apply in this special use district.				
15	(B) Floor Area Bonus Permitted for Public Improvements or In-lieu				
16	Contributions to the Van Ness and Market Neighborhood Infrastructure Fund and In				
17	lieu Contributions to the Citywide Affordable Housing Fund.				
18	(i) The gross floor area of a structure or structures on a lot may				
19	exceed the maximum ratio described in Section 123(c) of this Code through participation in the				
20	Van Ness and Market Affordable Housing and Neighborhood Infrastructure Program,				
21	according to the procedures described in Section 424.				
22					
23					
24					
25					

1 (ii) Notwithstanding the provisions of Sections 127 and 128 of this 2 *Code*, projects in this Special Use District are not eligible to acquire Transferable Development 3 Rights from a Transfer Lot or Lots pursuant to the provisions of Sections 127 and - 128 for that increment of FAR above the base FAR limit in Section 124 up to the maximum FAR described 4 5 in Section 123(c). Instead, a project may pay to the City's Citywide Affordable Housing Fund 6 thirty dollars (\$30) per additional gross square foot for that increment of FAR above the base 7 FAR limit in Section 124 up to the maximum FAR described in Section 123(c). Any monies 8 deposited into the Citywide Affordable Housing Fund shall be administered as provided for in 9 Section 415 et seq.

10 SEC. 249.34. TRINITY PLAZA SPECIAL USE DISTRICT.

In order to give effect to the Development Agreement for the Trinity Plaza Development
Project, there shall be the Trinity Plaza Special Use District consisting of Assessor's Block
3702, Lots 039, 051, 052, and 053 and a portion of former Jessie Street between Seventh and
Eighth Streets, as designated on Sectional Map <u>No.</u> *I*SU<u>01</u> of the Zoning Map of the City and
County of San Francisco.

16

17

18

20

(a) Special Controls. The following controls shall apply within this Special Use District:
 (1) Floor Area Ratio. The floor area ratio limits set forth in Sections 123 and
 124 of this Code for C-3-G Districts shall not apply to *dD*wellings and other residential uses.

19

(2) *Residential Density. The maximum density ratio for dwelling units in C-3-G Districts set forth in Section 215 shall not apply.*

- 21 (3) Shadows on Public Sidewalks. The requirement regarding sunlight to
 22 public sidewalks set forth in Section 146 shall not apply.
 - 23
 - 24
 - 24
 - 25

(3) (4) Exposure of Dwelling Units. Exceptions to the provisions of Section 140
 of this Code regarding dwelling unit exposure to open areas may be granted through the
 process set forth in Section 309 in lieu of the process set forth in Section 305. An exception to
 the provisions of Section 140 shall only be granted upon a determination that the proposed
 design provides adequate access to air and light consistent with the intent of Section 140.

6 (b) **The Development Agreement for the Trinity Plaza Development Project.** This 7 Special Use District is further subject to the restrictions and controls set forth in the 8 Development Agreement for the Trinity Plaza Development Project, recorded against the 9 property, as amended from time to time.

10 SEC. 249.35. FRINGE FINANCIAL SERVICE RESTRICTED USE DISTRICT.

11

* * * *

(b) Establishment of the Fringe Financial Service Restricted Use District. In order
 to preserve the residential character and the neighborhood-serving commercial uses of the
 following defined areas, a noncontiguous Fringe Financial Service Restricted Use District
 (Fringe Financial Service RUD) is hereby established for the following properties:

- (1) Properties in NC-1 and NCT-3 Districts, and in the Broadway (Sec. 714), Castro
 Street (Sec. 715), Inner Clement Street (Sec. 716), Outer Clement Street (Sec. 717), Excelsior Outer
 Mission Street (Sec. 745), Fillmore Street (Sec. 747), Upper Fillmore Street (Sec. 718), Haight Street
 (Sec. 719), Upper Market Street (Sec. 721), Upper Market Street NCT (Sec. 733), Mission Street (Sec.
 736), North Beach (Sec. 722), Pacific Avenue (Sec. 732), Sacramento Street (Sec. 724), Inner Sunset
 (Sec. 730), 24th Street Mission (Sec. 727), 24th Street Noe Valley (Sec. 728), Union Street (Sec.
- 23
- 24
- -
- 25

<u>725</u>), Valencia Street (Sec. 726), and West Portal Avenue (Sec. 729) Neighborhood Commercial
 <u>Districts</u>;

3 (2) Properties in the Mission Alcoholic Beverage Special Use District, as
4 described in Section 249.60 of this Code and as designated on Sectional Maps SU07 and
5 SU08 of the Zoning Map of the City and County of San Francisco;

6 (3) (2) Properties in the North of Market Residential Special Use District, as
7 described in Section 249.5 of this Code and as designated on Zoning Maps Numbers SU01
8 and SU02;

9 (4) (3) Properties in the Divisadero Street (Section 783), Haight Street (Section 781.9) and Third Street (Section 782) Alcohol Restricted Use Districts, as described in Section 783 of 10 this Code and as designated on Zoning Maps Numbers SU02 and SU07 of the Zoning Map of the City 11 12 and County of San Francisco and the Excelsior Outer Mission Neighborhood Commercial District, as 13 described in Section 745 of this Code and as designated on Zoning Map ZN08 of the Zoning Map of the 14 City and County of San Francisco; (4) Properties in the Third Street Alcohol Restricted Use District. as described in 15 16 Section 249.62 of this Code and as designated on Sectional Map SU10 of the Zoning Map of the City 17 and County of San Francisco; and

18 (5) Properties in the Haight Street Alcohol Restricted Use Subdistrict, as described in
 19 Section 781.9 of this Code and as designated on Zoning Maps Numbers SU06 and SU07 of the Zoning
 20 Map of the City and County of San Francisco.

21 ****

22 (f) **Definitions:** The following definitions shall apply to this Section 249.35.

23

24

25

(1) A-"<u>F</u>fringe <u>F</u>financial <u>S</u>service" <u>as defined in Section 102 of this Code shall mean a</u>
 <u>retail use that provides banking services and products to the public and is owned or operated by a</u>
 <u>"check casher" as defined in California Civil Code section 1789.31, as amended from time to time, or</u>
 <u>by a "licensee" as defined in California Financial Code section 23001(d), as amended from time to</u>
 <u>time.</u>

6 (2) A "nonprofit fringe financial service" shall mean a <u>fF</u>ringe <u>fF</u>inancial <u>sS</u>ervice
7 that is exempted from payment of income tax under Section 23701(d) of the California
8 Revenue and Taxation Code and Section 501(c)(3) of the Internal Revenue Code of the
9 United States. Any such nonprofit <u>fF</u>ringe <u>fF</u>inancial <u>sS</u>ervice shall provide the Planning
10 Department with a true copy(ies) of its income tax documentation demonstrating its exemption
11 from payment of income tax under State and Federal Law.

12 (g) The Planning Department shall maintain information regarding the location of 13 existing <u>*fF*</u>ringe <u>*fF*</u>inancial <u>*sS*</u>ervices located outside the Fringe Financial Service Restricted 14 Use District, which information shall be presumed accurate. An applicant for a new <u>*fF*</u>ringe 15 <u>*fF*</u>inancial <u>*sS*</u>ervice use may submit information to the Department to demonstrate that an 16 existing fringe financial service use has closed or is otherwise not located within a <u>one-quarter</u> 17 <u>*4*</u> mile of the location of the proposed new <u>*fF*</u>ringe <u>*fF*</u>inancial <u>*sS*</u>ervice use</u>.

18 SEC. 249.35B. DESIGN AND DEVELOPMENT SPECIAL USE DISTRICT.

In recognition of existing large parcels where a limitation on office square footage per lot would be proportionally inappropriate, to accommodate office space for activities that require space outside of downtown, to provide affordable office space to small firms and organizations which may be engaged in incubator businesses and microenterprises, and to

- 24
- 25

accommodate office space in relation to the agglomeration of internal, telecommunications
and related utility uses in the immediate area, there shall be a Design and Development
Special Use District applied to certain portions of the South Basin area west of Third Street,
and to parcels on Third Street near the intersections of Cargo Way, Custer Avenue, Davidson
Avenue, Evans Avenue, and Egbert Avenue, as shown on Sectional Map 10 SU of the Zoning
Map. The following provisions shall apply within such special use district:

(a) Except as described below, the specific use definitions and controls for PDR-1 and
PDR-2 Districts, as detailed *in the District's Zoning Control Table Sections 213-277 of this Code*,
shall apply to lots within this Design and Development SUD, including the accessory use
provisions contained in Section 204.3 *of this Code*.

(b) Any <u>o</u>ffice use is permitted, limited to a floor area ratio of 0.25 of gross floor area
to 1 square foot of lot area notwithstanding the office use size limitations of the PDR-2 District.
In no case shall office use be limited to less than the size allowed in a PDR-2 District <u>as</u>
<u>detailed in the District's Zoning Control Table</u> <u>under Planning Code Section 219</u>; nor shall it exceed
a total of 50,000 square feet of gross floor area per lot.

(c) An *oO*ffice use above the amount permitted in Section 249.35B(b) *of this Code* is
 permitted provided that it shall be limited to the following activities:

- (1) design activities, including but not limited to architectural, graphic, interior,
 product, and industrial design;
- 20 (2) *b*<u>B</u>usiness *s*<u>S</u>ervice as defined in *Planning Code* Section <u>102</u> <u>890.111</u> <u>of this</u>
 21 <u>Code</u>;
- 22
- 23
- ___
- 24
- 25

(3) ancillary office activities related to internet, telecommunications, electronic
 networking or data storage service and maintenance;

3

(4) digital media and arts.

(d) For all <u>oOffice</u> use square footage greater than the amount permitted under
249.35B(b), a Notice of Special Restriction shall be executed by the Zoning Administrator and
recorded in the Office of the County Recorder, specifying that the office activities are limited to
the uses permitted under Planning Code Section 249.35B(c).

8 (e) For all <u>oOffice</u> use square footage greater than the amount permitted under
9 249.35B(b) <u>of this Code</u>, each individual business shall be limited to 5,000 square feet of gross
10 floor area.

11

(f) Off-street parking spaces shall be provided in the minimum amounts as follows:

(1) for *→O*ffice uses permitted under Section 249.35B(b), according to Table 151
of this Code;

(2) for office uses permitted under Section 249.35B(c), 1 space for every 2,500
square feet of occupied floor area.

16 SEC. 249.41. 901 BUSH STREET SPECIAL USE DISTRICT.

(a) In order to facilitate development of the 901 Bush Project in a manner consistent
with City policies and neighborhood character, there shall be the 901 Bush Special Use
District consisting of Assessor's Block 0282, Lot 001 as designated on the Zoning Map of the
City and County of San Francisco and generally bounded by Bush Street to the north, Taylor
Street to the East, and Assessor's Block 0282 Lots 017 and 022 to the west and south,
respectively.

- 23
- 24

25

- 1 (b) All the applicable provisions of the Planning Code for RC-4 Districts shall apply 2 within this Special Use District except for the following:
- 3 (1) **Residential Density.** The maximum density ratio for *dD*welling *HU*nits in RC-4 Districts as set forth in RC Zoning Control Table Section 209.1 shall not apply. Density in the 4 5 Special Use District shall not exceed one *dD*welling *HU*nit for each 120 square feet of lot area.
- 6 (2) **Rear Yard.** The rear yard requirements established by Section 134 of this 7 *Code* shall not apply. The rear yard depth shall be 9% percent of total lot depth.
- 8 (3) Open Space. The dimensional requirements for useable open space 9 established by Section 135(g) of this Code shall not apply.
- 10

(4) Off-Street Parking. The off-street parking requirements established by Section 151 shall not apply. No off-street parking is required in the Special Use District. 11

- 12 (5) Affordable Housing. Notwithstanding the terms of Sections 415 et seq.; of 13 this Code, and due to the unique circumstances of the site, the existing building, and the 14 property's history; the existing residential project within this Special Use District shall contain 15 five (5) on-site inclusionary affordable housing units that meet all other requirements of Sections 415 et seq. 16
- 17 (c) The terms of this Special Use District shall apply only to the existing building on the 18 subject lot and all successor lots or units that may be created though a subdivision. Any demolition, new construction, or building additions within this Special Use District shall be 19 20 subject to all applicable terms of the Planning Code in effect at the time of the demolition, new 21 construction, or building addition.
- 22
- 23
- 24
- 25

1 SEC. 249.42. INDIA BASIN INDUSTRIAL PARK SPECIAL USE DISTRICT.

In order to provide continued enhancement and protection of certain retail, office, and
social service uses in the India Basin Industrial Park area, and to generally retain setback
requirements previously required under the India Basin Industrial Park Redevelopment Plan,
there shall be an India Basin Industrial Park Special Use District, the boundaries of which are
shown on Sectional Map <u>Nos.</u> *8*SU<u>08</u> and *10*SU<u>10</u> of the Zoning Map <u>of the City and County of</u>
<u>San Francisco</u>. The following provisions shall apply within this Special Use District:

8 (a) Parcels in close proximity to Third Street. Parcels numbers 5203/035, 5203/043,
9 5203/083, 5203/084, 5211/028-054, 5235/012, 5235/015, 5242/001, 5242/002, 5242/007 and
10 5242/031, are subject to the provisions of the PDR-2 District except as provided below:

11 (1) *I*. Office Uses. Office uses, as defined in Planning Code Section 102 within the 12 meaning of Section 219 shall not be subject to the use size limits for *oOffice* uses in the PDR-2 13 District set forth in <u>the PDR Zoning Control Table Section 219</u> and the non-residential use size 14 limits in the PDR-2 District set forth in <u>the PDR Zoning Control Table, Section 121.8</u>, however, a 15 new or expanded *oOffice* use is not permitted if the total amount of *oOffice* use on one of the 16 parcels designated above would exceed 50,000 gross square feet.

17 (2) 2. Retail uses. Retail <u>Sales and Service</u> uses <u>as defined in Section 102</u> within the
18 meaning of Section 218 shall not be subject to the use size limits for <u>rR</u>etail uses in the PDR-2
19 District set forth in <u>the PDR Zoning Control Table Section 218</u> and the non-residential use size
20 limits for the PDR-2 District set forth in <u>the PDR Zoning Control Table Section 121.8</u>, however,
21 any individual new or expanded <u>rR</u>etail use that contains a gross floor area greater than 5,999
22
23

- 24
- 25

1 square feet shall require Conditional Use authorization pursuant to Section 303 and must 2 comply with the criteria of Sections 121.2(a)(1) through (3) of this Code.

3 (3) 3. Institutional uses. Social *s*Service and *Philanthropic f*Facilities as defined in within the meaning of Section 102 217(d) shall not be subject to the use-size limit for the PDR-2 4 5 District set forth in the PDR Zoning Control Table Section 217(d). Child-eCare facilities as defined 6 in Section 102 within the meaning of Section 217(e) shall be principally permitted. Health Service 7 uses, as defined in Section 102 of this Code, Clinics primarily providing outpatient care in medical, 8 psychiatric or other healing arts shall be principally permitted if the gross floor area of such 9 facility is less than 7,000 square feet. Such clinics may be affiliated with a medical institution, which institution has met the applicable provisions of Section 304.5 of this Code concerning 10 institutional master plans. Health Service uses Clinics primarily providing outpatient care in 11 12 medical, psychiatric or other healing art with a gross floor area equal to or greater than 7,000 13 square feet, whether or not affiliated with a Hospital medical institution, which institution has met the applicable provisions of Section 304.5 of this Code concerning institutional master 14 15 plans, shall require *e*Conditional *#Use* authorization pursuant to Section 303.

16

17

18

19

(4) 4. Off-Street Parking. The minimum off-street parking requirements set forth in Section 151 of this Code shall not apply. However, for the purpose of determining the maximum amount of parking allowed as an accessory use under Section 204.5, the amount of parking required by this Code shall be the amount set forth in Section 151.

- 20 (b) Front setbacks. All parcels within this Special Use District shall provide 21 landscaped front setbacks at depths and along frontages identified in this Subsection. The intent is to maintain and reinforce existing landscaped front setbacks, including the 22 23
- 24
- 25

1 landscaped berms, India Basin Industrial Park signs, and tree hedges. Such setbacks shall be 2 completely and appropriately landscaped and shall remain unpaved and devoted to plant 3 material, excepting reasonable space necessary for ingress and egress to properties. Except 4 as set forth in this Subsection for corner properties, only those permitted obstructions identified in Section 132(f) shall be permitted within such front setback. Corner properties with 5 6 frontage along more than one street identified below shall provide the required setback along 7 all applicable frontages with two exceptions: (1) the required setback along each frontage may 8 be reduced to the depth of the front setback of an existing building on an adjacent lot along 9 the same frontage, provided that the adjacent building occupies at least half of the width of the adjacent lot, and (2) building elements may extend into portions of the required setback, 10 resulting in an irregular setback, provided that the total area of the resulting setback along 11 12 each frontage is at least equal to the total area of the setback that would otherwise be 13 required. The required front setbacks are as follows:

14 1 + (1) Third Street, east side, north of Burke Avenue, 10 feet.

15 $2 \cdot (2)$ Third Street, east side, south of Burke Avenue, 15 feet.

16 <u>3. (3)</u> Evans Avenue, north side, 15 feet.

17 4. (4) Evans Avenue, south side between Third Street and Mendell Street, 15 feet.

18 5. (5) Cargo Way, south side, 15 feet.

19 SEC. 249.46. VETERANS COMMON SPECIAL USE DISTRICT.

In order to facilitate the development of the Veterans Commons Project for homeless
veterans, that shall be a *special use district known as the* Veterans Commons Special Use
District, consisting of Assessor's Block No. 3513, Lot No. 07, at the street location address

25

150 Otis Street, and as designated on *Sheet <u>Sectional Map No.</u>* SU07 of the Zoning Map of the
 City and County of San Francisco. The following provisions shall apply within the Veterans
 Common Special Use District:

(a) Construction of Affordable Housing Project. The property in the Veterans
Commons Special Use District may be converted from public institutional special to a
residential housing project with attendant meeting rooms, community kitchens and ancillary
services, and property management offices.

8 (b) Controls. Notwithstanding any other provisions of this Code, the following controls
9 shall govern uses in this Special Use District:

(1) This Special Use District shall permit uses consistent with the RTO
 (Residential Transit Oriented) subject to the exceptions listed below:

12 (A) **Rear Yard.** The rear yard requirements under Section 134 shall not13 apply.

(B) Usable Open Space. The usable open space requirements under
Section 135(d) shall not apply.

(C) Sunlight and Dwelling Unit Exposure. The sunlight and dwelling
 unit exposure requirements of Section 140 shall not apply to any west facing units.

(D) Section 155.2 Bicycle Parking. Bicycle parking requirements under
 Section 155.2 shall not apply.

(E) Section 207.6 Dwelling Unit Mix. The two-bedroom unit
 requirements under Section 207.6 shall not apply.

22

23

24

~ -

25

1

(2) **Density.** Notwithstanding the density requirements in the Zoning Control Table

- *for the district in which the lot is located of Section 209*, the Special Use District shall allow up to
 76 dwelling units (or a ratio of no less than 89.41 sq. ft./dwelling) in a single building.
- .

4 (3) **On-site Social Services.** The area dedicated to on-site social 5 services/special service provision shall be no greater than 6,300 sq. ft. and shall be located in 6 or below the ground story.

7

SEC. 249.54. EXECUTIVE PARK SPECIAL USE DISTRICT.

(a) General. A Special Use District entitled the Executive Park Special Use District is
hereby established for Assessor's Block 4991, Lots 024, 061, 065, 074, 075, 078, 085 and
086 and Assessor's Block 5076, Lots 012 and 013, generally bounded by Harney Way on the
south, Highway 101 on the west, Executive Park Boulevard North on the north and Executive
Park Boulevard East on the east, and is set forth in Sectional Map <u>No.</u> SU10 of the Zoning
Map <u>of the City and County of San Francisco</u>.

14 ****

(c) **Controls.** The Planning Code provisions for the underlying use district shall control
except as provided below.

(1) Executive Park Design Guidelines. In addition to the Planning Code
provisions, developments in the SUD shall comply with the Executive Park Subarea Plan of
the Bayview Hunters Point Area Plan of the General Plan, approved by the Board of
Supervisors by Ordinance No. 143-11, on file with the Clerk of the Board of Supervisors in File
No. 110624 and the Executive Park Design Guidelines as established by Planning
Commission Resolution 18352, on file with the Clerk of the Board of Supervisors in File No.

- 23
- 24
- 25

110626 and incorporated into this Section by this reference. The Executive Park Design
 Guidelines also are on file with the Planning Department in File No. 2006.0422EMUTZ.

3 (2) **Uses.**

(A) <u>Retail Sales and Service</u> <u>U</u>#ses <u>as defined in</u> <u>under</u> Planning Code
Section <u>102</u> <u>218</u> are principally permitted at street level throughout the SUD when individual
establishments are less than 10,000 square feet of gross floor area. Retail establishments
equal to or greater than 10,000 square feet of gross floor area require Permit Design Review
under <u>Planning Code</u> Section 309.2 <u>of this Code</u>. Tenant spaces that are expanded to be
10,000 square feet or greater after initial approval will require addition review under <u>Planning</u>

(B) Ground floor retail is required at the two southern corners of the
intersection of Executive Park Boulevard North and Thomas Mellon Circle. (Portions of Block
4991, Lots 085 and 086). For each corner, retail frontage is required for a minimum of 100
feet along Executive Park Boulevard North and 50 feet along Thomas Mellon Circle.

(C) Child-]*eC*are facilities *as defined in Section 102 of this Code under Section 209.3(f)* are principally permitted.

- 17 (D) Community <u>fF</u>acilities <u>and Private Community Facilities as defined in</u>
 18 <u>Section 102 of this Code</u> <u>under Section 209.4(a) and (b)</u> are principally permitted.
- 19 (E) Non-accessory parking is not permitted.

20 (3) Required Residential to Non-Residential Use Ratio. Non-residential uses
 21 are limited to one occupiable square foot for every six occupiable square feet of residential
 22 use.

- 23
- 24
- 25

1

(4) **Density Transfer.**

2	(A) In accordance with the provisions of this \underline{sS} ubsection, (i) the density
3	allowed on Block 4991, Lots 024, 061, 065 and 078, and Block 5076, Lots 012 and 013, may
4	be transferred to any other lot within the SUD north of Alana Way or north of the proposed
5	Harney Way setback line and (ii) if the portion of Assessor's Block 4991, Lot 085 south of the
6	Harney setback line becomes its own lot through a subdivision action, the new lot south of the
7	setback line may transfer its density to any other lot north of Alana Way or north of the Harney
8	setback line pursuant to the procedures described in this sS ubsection. The Blocks and Lots in
9	the SUD and the location of the proposed Harney Way setback line are shown on the map in
10	Figure 249.54(A). In addition, a detailed description of the Harney Way setback line is on file
11	with the Clerk of the Board of Supervisors in File No. 110625 and incorporated into this
12	Section by this reference.
13	[Figure 249.54(A) is not shown but is not to be deleted.]

14 (B) To transfer density, a Notice of Special Restriction ("NSR") must be 15 recorded against lots that both provide and receive the density transfer. Prior to recording a 16 NSR for a density transfer, the Planning Department must have verified that the density 17 transfer proposed is authorized by this sSubsection. The NSR shall explicitly state the square 18 footage of the providing lot, and the maximum number of residential units and the maximum gross square footage of non-residential uses that are being forgone on the providing lot and 19 20 transferred to the receiving lot or lots. If density is being distributed between more than one 21 lot, the NSR shall explicitly state how much density each lot is receiving. The NSR must also 22 explicitly state that by transferring density, the providing lot is foregoing all rights to develop on

- 23
- 24
- 25

the providing lot the number of units and amount of non-residential square footage transferred. In all cases, lots receiving density transfers will continue to be subject to all relevant controls and guidelines notwithstanding new maximum allowed density. The NSR memorializing the transfer must be approved as to form by the City Attorney.

5 ****

6 SEC. 249.61. 17TH AND RHODE ISLAND STREET GROCERY STORE SPECIAL USE 7 SUBDISTRICT.

8 In order to facilitate the development of a neighborhood grocery store at 17th and 9 Rhode Island Street in the Potrero Hill neighborhood, in an area that does not have a proliferation of off-sale Type 20 or Type 21 liquor establishments and previously was zoned 10 M-1 (which permitted liquor stores as a principal permitted use), there shall be a 17th and 11 12 Rhode Island Street Grocery Store Special Use Subdistrict, applicable to the NC-3 zoned 13 block bounded by 17th Street, Rhode Island Street, Mariposa Street and Kansas Street (Assessor's Block 3978, Lot 1). The following provisions shall apply within the Special Use 14 15 Subdistrict:

- (a) One off-sale Type 20 and Type 21 liquor store, as defined by Section <u>102-790.55</u> of
 this Code, is permitted as a conditional use on the first or second story, provided that it is
 operated as an integral element of a grocery store of not less than 30,000 gross square feet.
- (b) Nighttime Entertainment, as defined by <u>Section</u> 102.17 of this Code, shall not be
 permitted.
- 21
- 22
- 23
- 24
- .
- 25

1SEC. 249.65.BAYSHORE BOULEVARD HOME IMPROVEMENT SPECIAL USE2DISTRICT.

3 ****

4 (c) **Controls.** The following controls shall apply in the Bayshore Boulevard Home
 5 Improvement Special Use District:

- (1) A <u>*R</u>etail <u>S</u>*ales and <u>PP</u>ersona <u>*S</u>ervice use as defined in Section <u>102</u> <u>218</u> of
 this Code shall be permitted regardless of the use size limitations in the <u>PDR Zoning Control</u>
 <u>Table Sections 218</u>, however the use size controls set forth in Section 121.6 and 121.8 shall
 continue to apply.
- (2) Establishment of any of the following uses shall require Conditional Use
 Authorization under Section 303 of this Code:
- (A) a <u>*fF*</u>ormula <u>*rR*</u>etail use as defined in Section <u>102</u> 703.3(b) of this Code
 that is 10,000 square feet or larger;
- (B) a <u>*lL*</u>iquor <u>sS</u>tore as defined in Section <u>102</u>-790.55 of this Code;
 (C) a *lD*rive *lum* (Tability as defined in Section 102 700 30 of this Code)
 - (C) a <u>*dD*</u>rive <u>U</u>*u*p <u>*f*</u><u>F</u>acility as defined in Section <u>102</u><u>790.30</u> of this Code;
- 16 (D) an *aA*dult Business *entertainment* establishment as defined in Section
- 17 $\underline{102}\,\underline{221(k)}$ of this Code;
- 18 (E) an <u>aA</u>utomotive use as defined in Section <u>102-223</u> of this Code; and
 - (F) a <u>*fF*ringe</u> <u>*fF*inancial <u>sS</u>ervice as defined in Section <u>102</u> 249.35 of this</u>
- 20 Code.
- 21

19

- 22
- 23
- 24
- 27
- 25

number of accessory off-street parking spaces shall be that which would apply to accessory
off-street parking for a PDR-2 District absent this Special Use District.
(4) The following projects shall be consistent with the policies and guidelines of
the "Bayshore Boulevard Home Improvement District Design Guidelines" as adopted by the
Planning Commission and amended from time to time:
(A) New construction; or
(B) An increase in gross floor area of more than 25 percent.

(3) No off-street parking spaces shall be required. The maximum permitted

9 (5) The provisions set forth in Section 230 of this Code, which relate to
10 demolition of industrial buildings in PDR districts, shall not apply.

(6) The requirements for street trees set forth in Section 428 of this Code shallapply.

(7) Formula retail uses as defined in Section 703.3(b) of this Code that are
10,000 square feet or larger shall be subject to the Redevelopment Agency's Bayview
Hunters Point "Employment and Contracting Policy."

16 ****

1

17 SEC. 249.67. ART & DESIGN EDUCATIONAL SPECIAL USE DISTRICT.

18 * * * *

(c) Controls. All provisions of the Planning Code currently applicable shall continue to
 apply, including but not limited to the provisions of the PDR-1-D zoning district, except as
 otherwise provided in this Section.

22

23

24

25

1 (1) **Postsecondary Educational Institutional Uses.** Postsecondary 2 educational institutional uses are exempted from use size limitations and shall be permitted as 3 of right. Postsecondary educational institutional uses for the purposes of academic, 4 professional, business or fine-arts education shall have an institutional master plan 5 considered by the Planning Commission pursuant to Section 304.5 of this Code.

6 (2) Student Housing. Student <u>hHousing</u>, as defined by Section 102.36 of this
7 Code, is permitted subject to the following requirements:

8 (A) (i) For any housing project within this Special Use District, the 9 standards for development project review, entitlement process, and impact fees of the UMU 10 District shall apply.

11 (B) (ii) The total number of beds on all parcels within the Special Use 12 District shall not exceed 750. The number of beds per parcel is not limited, but will be 13 determined by the regulations on the built envelope of buildings, including height, bulk, 14 setbacks, and lot coverage.

(3) **Temporary Structures.** The Zoning Administrator may authorize a
temporary structure without a public hearing provided that the structure is occupied by a use
that is permitted by right or is a use authorized by this Section 249.67.

18 SEC. 253. REVIEW OF PROPOSED BUILDINGS AND STRUCTURES EXCEEDING A
19 HEIGHT OF 40 FEET IN RH DISTRICTS, OR MORE THAN 50 FEET IN RM AND RC
20 DISTRICTS.

- (a) Notwithstanding any other provision of this Code to the contrary, in any RH, RM, or
 RC District, established by the use district provisions of Article 2 of this Code, wherever a
- 24
- 25

height limit of more than 40 feet in a RH District, or more than 50 feet in a RM or RC District,
is prescribed by the height and bulk district in which the property is located, any building or
structure exceeding 40 feet in height in a RH District, or 50 feet in height in a RM or RC
District, shall be permitted only upon approval by the Planning Commission according to the
procedures for conditional use approval in Section 303 of this Code; provided, however, that a
building over 40 feet in height in a RM or RC District with more than 50 feet of street frontage
on the front *facade facade* is subject to the conditional use requirement.

8

(b) *<u>Commission review of proposals.</u>*

9 (1) In reviewing any such proposal for a building or structure exceeding 40 feet in height in a RH District, 50 feet in height in a RM or RC District, or 40 feet in a RM or RC 10 District where the street frontage of the building is more than 50 feet the Planning 11 12 Commission shall consider the expressed purposes of this Code, of the RH, RM, or RC 13 Districts, and of the height and bulk districts, set forth in Sections 101, 206 through 206.3 209.1, 14 209.2 209.3, and 251 hereof, as well as the criteria stated in Section 303(c) of this Code and 15 the objectives, policies and principles of the *Master General* Plan, and may permit a height of such building or structure up to but not exceeding the height limit prescribed by the height and 16 17 bulk district in which the property is located.

18 (2) (1) On narrow streets and alleys. In reviewing a proposal for a building 19 exceeding 50 feet in RM and RC districts, the Planning Commission may require that the 20 permitted bulk and required setbacks of a building be arranged to maintain appropriate scale 21 on and maximize sunlight to narrow streets (rights-of-way 40 feet in width or narrower) and 22 alleys.

- 23
- 24
- 25

1

SEC. 260. HEIGHT LIMITS: MEASUREMENT.

2 (a) **Method of Measurement.** The limits upon the height of buildings and structures 3 shall be as specified on the Zoning Map. In the measurement of height for purposes of such 4 limits, the following rules shall be applicable: 5 (1) The point above which such measurements shall be taken shall be as 6 specified *in the definition of "height" in this Code as follows*. 7 (A) In the case of either (B) or (C) below, such point shall be taken at the 8 centerline of the building or, where the building steps laterally in relation to a street that is the basis 9 for height measurement, separate points shall be taken at the centerline of each building step. 10 (B) Where the lot is level with or slopes downward from a street at the centerline 11 of the building or building step, such point shall be taken at curb level on such a street. This point shall 12 be used for height measurement only for a lot depth not extending beyond a line 100 feet from and 13 parallel to such street, or beyond a line equidistant between such street and the street on the opposite 14 side of the block, whichever depth is greater. Measurement of height for any portion of the lot 15 extending beyond such line shall be considered in relation to the opposite (lower) end of the lot, and 16 that portion shall be considered an upward sloping lot in accordance with Subsection (C) below, 17 whether or not the lot also has frontage on a lower street. 18 (C) Where the lot slopes upward from a street at the centerline of the building or 19 building step, such point shall be taken at curb level for purposes of measuring the height of the closest 20 part of the building within 10 feet of the property line of such street; at every other cross-section of the 21 building, at right angles to the centerline of the building or building step, such point shall be taken as 22 the average of the ground elevations at either side of the building or building step at that cross-section. 23 24 25

1 The ground elevations used shall be either existing elevations or the elevations resulting from new 2 grading operations encompassing an entire block. Elevations beneath the building shall be taken by 3 projecting a straight line between ground elevations at the exterior walls at either side of the entire 4 building in the same plane. 5 (D) Where the lot has frontage on two or more streets, the owner may choose the 6 street or streets from which the measurement of height is to be taken, within the scope of the rules 7 stated above. 8 Where the height limits for buildings and structures are established by this Code, the upper 9 points to be taken for measurement of height shall be as prescribed in the provisions relating to such height limits. 10 (2) The upper point to which such measurement shall be taken shall be the 11 12 highest point on the finished roof in the case of a flat roof, and the average height of the rise in 13 the case of a pitched or stepped roof, or similarly sculptured roof form, or any higher point of a feature not exempted under Subsection (b) below. For any building taller than 550 feet in 14 15 height in the S-2 Bulk District, the height of the building shall be measured at the upper point 16 of all features of the building and exempted features in such cases shall be limited to only 17 those permitted in *s*Subsection (b)(1)(M) and which are permitted by the Planning Commission 18 according to the procedures of Section 309. (3) In cases where the height limit is 65 feet or less and a street from which 19 20 height measurements are made slopes laterally along the lot, or the ground slopes laterally on 21 a lot that also slopes upward from the street, there shall be a maximum width for the portion of 22 the building or structure that may be measured from a single point at curb or ground level, 23 24 25

according to the definition of "height," as specified in the following table. These requirements
 shall not apply to any property to which the bulk limitations in Section 270 of this Code are
 applicable.

4	TABLE 260						
5	HEIGHT MEASUREMENT ON LATERAL SLOPES WHERE						
6	HEIGHT LIMIT IS 65 FEET OR LESS						
7		•	Maximum Width for Portion of				
8		Ground From Which Height is Measured	Building that May Be Measured from a Single Point				
9		5 percent or less	No requirement				
10 11		More than 5 percent but no more than 15 percent	65 feet				
12		More than 15 percent but no more than 20 percent	55 feet				
13		More than 20 percent but no	45 feet				
14		more than 25 percent	05 (
15		More than 25 percent	35 feet				
16	[NOTE: Diagram not shown but not to be deleted.]						
17	(b) Exemptions. In addition to other height exceptions permitted by this Code, the						
18	features listed in this Subsection shall be exempt from the height limits established by this						
19	Code, in an amount up to but not exceeding that which is specified.						
20	* * * *						
21	(2) The following features shall be exempt, without regard to their horizontal						
22	area, provided the limitations indicated for each are observed:						
23							
24							
25							

1 (A) Railings, parapets and catwalks, with a maximum height of four feet. 2 (B) Open railings, catwalks and fire escapes required by law, wherever 3 situated. (C) Unroofed recreation facilities with open fencing, including tennis and 4 basketball courts at roof level, swimming pools with a maximum height of four feet and play 5 6 equipment with a maximum height of 10 feet. 7 (D) Unenclosed seating areas limited to tables, chairs and benches, and 8 related windscreens, lattices and sunshades with a maximum height of 10 feet. 9 (E) Landscaping, with a maximum height of four feet for all features other than plant materials. 10 (F) Short-term parking of passenger automobiles, without additional 11 12 structures or equipment other than trellises or similar overhead screening for such 13 automobiles with a maximum height of eight feet. (G) Amusement parks, carnivals and circuses, where otherwise permitted 14 15 as temporary uses. (H) 16 Flagpoles flags, clothes poles and clotheslines. and and 17 weathervanes. 18 (I) Radio and television antennae where permitted as accessory uses and 19 towers and antennae for transmission, reception, or relay of radio, television or other 20 electronic signals, where permitted as principal or conditional uses, subject to the limitations in 21 the definition for Wireless Facilities in Section 102 of this Code and the Zoning Control Table for the 22 23 24 25

1

district in which the Lot is located of Subsections 227(h) and (i) of this Code and limitations imposed

2 by the *City* Planning Commission.

- 3 (J) Warning and navigation signals and beacons, light standards and similar 4 devices, not including any sign regulated by this Code.
- 5

(K) Public monuments owned by government agencies.

6 (L) Cranes, scaffolding and batch plants erected temporarily at active 7 construction sites.

- 8 (M) Structures and equipment necessary for the operation of industrial plants, 9 transportation facilities, public utilities and government installations, where otherwise permitted by this Code and where such structures and equipment do not contain separate 10 floors, not including towers and antennae for transmission, reception, or relay of radio, 11 12 television, or other electronic signals where permitted as principal or conditional uses by this 13 Code.
- 14 (N) Buildings, structures and equipment of the San Francisco Port Commission, 15 where not subject to this Code due to provisions of the San Francisco Charter or State law.
- (O) Additional building height, up to a height of five feet above the otherwise 16 17 applicable height limit, where the uppermost floor of the building is to be occupied solely by 18 live/work units located within a South of Market District.
- (P) Enclosed recreational facilities up to a height of 10 feet above the otherwise 19 20 applicable height limit when located within a 65-U Height and Bulk District and either an MUO 21 or SSO District, and only then when authorized by the Planning Commission as a conditional use pursuant to Sections 303 and 316 of this Code, provided that the project is designed in 22 23
- 24
- 25

such a way as to reduce the apparent mass of the structure above a base 50 foot building
 height.

3 (Q) Historic signs within an historic sign district permitted pursuant to Sections
302, 303 and 608.14 of this Code.

(R) In the Eastern Neighborhoods Mixed Use Districts, enclosed utility sheds of
not more than 100 square feet, exclusively for the storage of landscaping and gardening
equipment for adjacent rooftop landscaping, with a maximum height of 8 feet above the
otherwise applicable height limit.

9 SEC. 263.28. SPECIAL EXCEPTIONS: SALI DISTRICTS IN THE 40-55-X HEIGHT AND
10 BULK DISTRICT.

11 ****

12 (c) **Controls.**

(1) Additional Height Permitted. In SALI Districts in the 40-55-X Height and
Bulk District, buildings are limited to a maximum height of 40 feet unless all of the following
criteria are met, in which case they may extend to a maximum height of 55 feet:

(A) At least one <u>sStory</u> of the <u>bB</u>uilding, as defined in Section 102.23,
located on the <u>First ground sS</u>tory or above, as defined in Section 102.24 <u>under the definition for</u>
<u>Story</u>, is designated for the exclusive use of Arts Activities, as defined in Section 102.2. If the
<u>First Story ground floor</u>-is designed for the use of Arts Activities, it shall also be permitted to
contain lobbies, egress, building services, and other features necessary for the operation of
the building and permitted uses elsewhere in the building.

22

23

- 24
- 25

 (B) Any such story dedicated to arts activities pursuant to <u>s</u><u>S</u>ubsections
 (2) and (3) below, regardless of its location within the building, shall have a minimum floor-tofloor height of 15 feet.

(2) **Timing of Designation.** In the case of the new construction of a building that 4 5 extends beyond 40 feet in height, exclusive of permitted obstructions under Section 260(b), 6 any designated arts activity story shall be established prior to the issuance of a first building 7 permit or along with any associated Planning Commission action, whichever occurs first. In 8 the case of buildings that were constructed prior to the effective date of this Section that would 9 be expanded such that they would extend beyond 40 feet in height, exclusive of permitted obstructions under Section 260(b), any such story shall be designated prior to the issuance of 10 any building permit or along with any associated Planning Commission action, whichever 11 12 occurs first.

13 (3) **Recordation of Designation.** Notice of the designation of the arts activities 14 story shall be recorded as a restriction on the deed of the property along with plans clearly 15 depicting the designated story in relation to the balance of the building. A designated arts activity story may be re-designated to a different story within the same building only if the 16 17 newly designated story meets the minimum criteria listed above. Such re-designation shall 18 follow all required procedures listed in this Section for the initial designation of an arts activities story. In no case may the designated arts activity story be converted to a use other 19 20 than arts activity without complete removal of all portions of the building that extend above 40 21 feet in height, exclusive of permitted obstructions under Section 260(b).

- 22
- 23
- 24
- 25

Section 4. Article 3 of the Planning Code is hereby amended by amending Sections
 303, <u>303.1</u>, 304.5, 307, 309.2, 320, and 342.1, to read as follows:

3 SEC. 303. CONDITIONAL USES.

4 ****

(c) Determination. After its hearing on the application, or upon the recommendation of
 the Director of Planning if the application is filed pursuant to Sections 316 through 316.8 of
 this Code and no hearing is required, the Planning Commission shall approve the application
 and authorize a conditional use if the facts presented are such to establish *that*:

9 (1) *That t*<u>T</u>he proposed use or feature, at the size and intensity contemplated and 10

at the proposed location, will provide a development that is necessary or desirable for, and
 compatible with, the neighborhood or the community.

(A) <u>If</u> In Neighborhood Commercial Districts, if the proposed use is to be
 located at a location in which the square footage exceeds the <u>Non-Residential Use Size</u> limitations
 for the district in which the use is located found in Planning Code Section 121.2(a) or 121.2(b), the
 following shall be considered:

(A) (i) The intensity of activity in the district is not such that
 allowing the larger use will be likely to foreclose the location of other needed neighborhood servicing uses in the area; and

(B) (ii) The proposed use will serve the neighborhood, in whole or
 in significant part, and the nature of the use requires a larger size in order to function; and
 (C) (iii) The building in which the use is to be located is designed
 in discrete elements which respect the scale of development in the district; and

- 24
- 25

(2) *That* <u>sS</u>uch use or feature as proposed will not be detrimental to the health,
 safety, convenience or general welfare of persons residing or working in the vicinity, or
 injurious to property, improvements or potential development in the vicinity, with respect to
 aspects including but not limited to the following:

5 (A) The nature of the proposed site, including its size and shape, and the
6 proposed size, shape and arrangement of structures;

(B) The accessibility and traffic patterns for persons and vehicles, the
type and volume of such traffic, and the adequacy of proposed off-street parking and loading
and of proposed alternatives to off-street parking, including provisions of car-share parking
spaces, as defined in Section 166 of this Code.

(C) The safeguards afforded to prevent noxious or offensive emissions
such as noise, glare, dust and odor;

(D) Treatment given, as appropriate, to such aspects as landscaping,
 screening, open spaces, parking and loading areas, service areas, lighting and signs; and

(3) *That* <u>sS</u>uch use or feature as proposed will comply with the applicable
 provisions of this Code and will not adversely affect the General Plan; and

17 (4) *With respect to applications filed pursuant to Article 7 of this Code, that sSuch* use
18 or feature as proposed will provide development that is in conformity with the stated purpose
19 of the applicable *Neighborhood Commercial Use* District; and

20 (5) *The use or feature satisfies any criteria specific to the use or feature in Subsections*

21 (g), et seq. of this Section. (A) With respect to applications filed pursuant to Article 7, Section 703.2(a),

22 for a movie theater use as defined in Planning Code Section 790.64, an Adult Entertainment use as

23

24

25

1	defined in Planning Code Section 790.36, or Other Entertainment uses as defined in Planning Code
2	Section 790.38, that such use or feature will:
3	(i) Not be located within 1,000 feet of another such use, if the proposed
4	use or feature is an Adult Entertainment Use, as defined by Section 790.36 of this Code; and/or
5	(ii) Not be open between two a.m. and six a.m.; and
6	(iii) Not use electronic amplification between midnight and six a.m.; and
7	(iv) Be adequately soundproofed or insulated for noise and operated so
8	that incidental noise shall not be audible beyond the premises or in other sections of the building and
9	fixed-source equipment noise shall not exceed the decibel levels specified in the San Francisco Noise
10	Control Ordinance.
11	(B) Notwithstanding the above, the Planning Commission may authorize a
12	conditional use which does not satisfy the criteria set forth in (5)(A)(ii) and/or (5)(A)(iii) above, if facts
13	presented are such to establish that the use will be operated in such a way as to minimize disruption to
14	residences in and around the district with respect to noise and crowd control.
15	(C) The action of the Planning Commission approving a conditional use does not
16	take effect until the appeal period is over or while the approval is under appeal.
17	(6) With respect to applications for live/work units in RH, RM and RTO Districts filed
18	pursuant to Section 209.9(f) or 209.9(h) of this Code, that:
19	(A) Each live/work unit is within a building envelope in existence on the effective
20	date of Ordinance No. 412-88 (effective October 10, 1988) and also within a portion of the building
21	which lawfully contains at the time of application a nonconforming, nonresidential use;
22	
23	
24	
25	

(B) There shall be no more than one live/work unit for each 1,000 gross square feet of floor area devoted to live/work units within the subject structure; and

- 3 (C) The project sponsor will provide any off-street parking, in addition to that
 4 otherwise required by this Code, needed to satisfy the reasonably anticipated auto usage by residents of
 5 and visitors to the project.
 6 Such action of the Planning Commission, in either approving or disapproving the application, shall be
- *final except upon the filing of a valid appeal to the Board of Supervisors as provided in Section 308.1.*****

(f) Conditional Use Abatement. The Planning Commission may consider the possible 9 revocation of a conditional use or the possible modification of or placement of additional 10 conditions on a conditional use when the Planning Commission determines, based upon 11 12 substantial evidence, that the applicant for the conditional use had submitted false or 13 misleading information in the application process that could have reasonably had a substantial effect upon the decision of the Commission or the conditional use is not in compliance with a 14 15 condition of approval, is in violation of law if the violation is within the subject matter jurisdiction of the Planning Commission, or operates in such a manner as to create 16 hazardous, noxious or offensive conditions enumerated in Section 202(c) if the violation is 17 18 within the subject matter jurisdiction of the Planning Commission and these circumstances have not been abated through administrative action of the Director, the Zoning Administrator 19 20 or other City authority. Such consideration shall be the subject of a public hearing before the 21 Planning Commission but no fee shall be required of the applicant or the subject conditional 22 use operator.

23

1

2

- 24
- 25

1 (1) <u>Public Hearing.</u> The Director of Planning or the Planning Commission may 2 seek a public hearing on conditional use abatement when the Director or Commission has 3 substantial evidence submitted within one year of the effective date of the Conditional Use authorization that the applicant for the conditional use had submitted false or misleading 4 information in the application process that could have reasonably had a substantial effect 5 6 upon the decision of the Commission or substantial evidence of a violation of conditions of 7 approval, a violation of law, or operation which creates hazardous, noxious or offensive 8 conditions enumerated in Section 202(c).

9 (2) <u>Notification.</u> The notice for the public hearing on a conditional use abatement 10 shall be subject to the notification procedure *as* described in Sections 306.3 and 306.8 except 11 that notice to the property owner and the operator of the subject establishment or use shall be 12 mailed by regular and certified mail.

13 (3) Consideration. In considering a conditional use revocation, the Commission shall consider whether and how the false or misleading information submitted by the applicant 14 15 could have reasonably had a substantial effect upon the decision of the Commission, or the 16 Board of Supervisors on appeal, to authorize the conditional use, substantial evidence of how 17 any required condition has been violated or not implemented or how the conditional use is in 18 violation of the law if the violation is within the subject matter jurisdiction of the Planning 19 Commission or operates in such a manner as to create hazardous, noxious or offensive 20 conditions enumerated in Section 202(c) if the violation is within the subject matter jurisdiction 21 of the Planning Commission. As an alternative to revocation, the Commission may consider how the use can be required to meet the law or the conditions of approval, how the 22 23

- 24
- 25

hazardous, noxious or offensive conditions can be abated, or how the criteria of Section
303(c) can be met by modifying existing conditions or by adding new conditions which could
remedy a violation.

(4) Appeals. A decision by the Planning Commission to revoke a conditional 4 5 use, to modify conditions or to place additional conditions on a conditional use or a decision 6 by the Planning Commission refusing to revoke or amend a conditional use, may be appealed 7 to the Board of Supervisors within 30 days after the date of action by the Planning 8 Commission pursuant to the provisions of Section 308.1(b). The Board of Supervisors may 9 disapprove the action of the Planning Commission in an abatement matter by the same vote necessary to overturn the Commission's approval or denial of a conditional use. The Planning 10 Commission's action on a conditional use abatement issue shall take effect when the appeal 11 12 period is over or, upon appeal, when there is final action on the appeal.

(5) Reconsideration. The decision by the Planning Commission with regards to
 a conditional use abatement issue or by the Board of Supervisors on appeal shall be final and
 not subject to reconsideration within a period of one year from the effective date of final action
 upon the earlier abatement proceeding, unless the Director of Planning determines that:

17 (A) There is substantial new evidence of a new conditional use
18 abatement issue that is significantly different than the issue previously considered by the
19 Planning Commission; or

(B) There is substantial new evidence about the same conditional use
 abatement issue considered in the earlier abatement proceeding, this new evidence was not
 or could not be reasonably available at the time of the earlier abatement proceeding, and that

- 24
- 25

new evidence indicates that the Commission's decision in the earlier proceeding has not been implemented within a reasonable time or raises significant new issues not previously considered by the Planning Commission. The decision of the Director of Planning regarding the sufficiency and adequacy of evidence to allow the reconsideration of a conditional use abatement issue within a period of one year from the effective date of final action on the earlier abatement proceeding shall be final.

(g) Hotels and Motels. (1) With respect to applications for development of tourist
hotels and motels, the Planning Commission shall consider, in addition to the criteria set forth
in Subsections (c) and (d) above:

10 (1) (A) The impact of the employees of the hotel or motel on the demand in the 11 City for housing, public transit, child<u>-</u>care, and other social services. To the extent relevant, 12 the Commission shall also consider the seasonal and part-time nature of employment in the 13 hotel or motel;

(2) (B) The measures that will be taken by the project sponsor to employ
 residents of San Francisco in order to minimize increased demand for regional transportation;

16

(3) (C) The market demand for a hotel or motel of the type proposed; and

(4) (D) In the Transit Center C-3-O(SD) Commercial Special Use District, the
 opportunity for commercial growth in the Special Use District and whether the proposed hotel,
 considered with other hotels and non-commercial uses approved or proposed for major
 development sites in the Special Use District since its adoption would substantially reduce the
 capacity to accommodate dense, transit-oriented job growth in the District.

- 22
- 23
- 24
- 25

1	(2) Notwithstanding the provisions of Subsection $(g)(1)$ above, the Planning Commission
2	shall not consider the impact of the employees of a proposed hotel or motel project on the demand in
3	the City for housing where:
4	(A) The proposed project would be located on property under the jurisdiction of
5	the San Francisco Port Commission; and
6	(B) The sponsor of the proposed project has been granted exclusive rights to
7	propose the project by the San Francisco Port Commission prior to June 1, 1991.
8	(3) Notwithstanding the provisions of Subsection (g)(1) above, with respect to the
9	conversion of residential units to tourist hotel or motel use pursuant to an application filed on or before
10	June 1, 1990 under the provisions of Chapter 41 of the San Francisco Administrative Code, the
11	Planning Commission shall not consider the criteria contained in Subsection (g)(1) above; provided,
12	however, that the Planning Commission shall consider the criteria contained in Subsection $(g)(1)(B)$ at
13	a separate public hearing if the applicant applies for a permit for new construction or alteration where
14	the cost of such construction or alteration exceeds \$100,000. Furthermore, no change in classification
15	from principal permitted use to conditional use in Section 216(b)(i) of this Code shall apply to hotels or
16	motels that have filed applications on or before June 1, 1990 to convert residential units to tourist units
17	pursuant to Chapter 41 of the San Francisco Administrative Code.
18	(h) Internet Services Exchange.
19	(1) With respect to application for development of Internet Services Exchange as
20	defined in Section 102, 209.6(c), the Planning Commission shall, in addition to the criteria set
21	forth in Subsection (c) above, find that:
22	
23	
24	
25	

(A) The intensity of the use at this location and in the surrounding
 neighborhood is not such that allowing the use will likely foreclose the location of other
 needed neighborhood-serving uses in the area;
 (B) The building in which the use is located is designed in discrete
 elements, which respect the scale of development in adjacent blocks, particularly any existing

6 residential uses;

7 (C) Rooftop equipment on the building in which the use is located is8 screened appropriately.

9 (D) The back-up power system for the proposed use will comply with all
 10 applicable <u>*fF*</u>ederal, <u>*s*</u> tate, regional, and local air pollution controls.

(E) Fixed-source equipment noise does not exceed the decibel levels
 specified in the San Francisco Noise Control Ordinance.

(F) The building is designed to minimize energy consumption, such as
through the use of energy-efficient technology, including without limitation, heating, ventilating
and air conditioning systems, lighting controls, natural ventilation and recapturing waste heat,
and as such commercially available technology evolves;

(G) The project sponsor has examined the feasibility of supplying and, to
the extent feasible, will supply all or a portion of the building's power needs through on-site
power generation, such as through the use of fuel cells or co-generation;

(H) The project sponsor shall have submitted design capacity and
 projected power use of the building as part of the conditional use application; and

22

23

24

25

1 (2) As a condition of approval, and so long as the use remains an Internet 2 Services Exchange, the project sponsor shall submit to the Planning Department on an 3 annual basis power use statements for the previous twelve-month period as provided by all 4 suppliers of utilities and shall submit a written annual report to the Department of Environment 5 and the Planning Department which shall state: (a) the annual energy consumption and fuel 6 consumption of all tenants and occupants of the Internet Services Exchange; (b) the number 7 of all diesel generators located at the site and the hours of usage, including usage for testing 8 purposes; (c) evidence that diesel generators at the site are in compliance with all applicable 9 local, regional, <u>sState</u>, and <u>fF</u>ederal permits, regulations and laws; and (d) such other 10 information as the Planning Commission may require.

11

(3) The Planning Department shall have the following responsibilities regarding 12 Internet Services Exchanges:

13 (A) Upon the effective date of the requirement of a eC onditional μU se 14 *permit* authorization for an Internet Services Exchange, the Planning Department shall notify 15 property owners of all existing Internet Services Exchanges that the use has been reclassified 16 as a conditional use:

17 (B) Upon the effective date of the requirement of a eC onditional #U se 18 *permit* authorization for an Internet Services Exchange, the Planning Department shall submit to the Board of Supervisors and to the Director of the Department of Building Inspection a 19 20 written report covering all existing Internet Services Exchanges and those Internet Services 21 Exchanges seeking to obtain a *eC*onditional *uUse permit authorization*, which report shall state the address, assessor's block and lot, zoning classification, square footage of the Internet 22 23

- 24
- 25

Services Exchange constructed or to be constructed, a list of permits previously issued by the
 Planning and/or Building Inspection Departments concerning the Internet Services Exchange,
 the date of issuance of such permits, and the status of any outstanding requests for permits
 from the Planning and/or Building Inspection Departments concerning Internet Services
 Exchange; and

6 (C) Within three years from the effective date of the requirement of a 7 eConditional #Use permit authorization for an Internet Services Exchange, the Planning 8 Department, in consultation with the Department of Environment, shall submit to the Board of 9 Supervisors a written report, which report shall contain the Planning Commission's evaluation of the effectiveness of the conditions imposed on Internet Services Exchanges, and whether it 10 recommends additional or modified conditions to reduce energy and fuel consumption, limit air 11 12 pollutant emissions, and enhance the compatibility of industrial uses, such as Internet 13 Services Exchanges, located near or in residential or commercial districts.

- 14 ****
- 15

(j) <u>Change in Use or Demolition of</u> Movie Theater Uses.

(1) With respect to a change in use or demolition of a <u>mM</u>ovie <u>tT</u>heater use as *set forth defined* in Sections <u>102 221.1</u>, 703.2(b)(1)(B)(ii), 803.2(b)(1)(B)(iii) or 803.3(b)(1)(B)(ii),
in addition to the criteria set forth in Subsections (c) and (d) above, the Commission shall
make the following findings:

- 20 (A) Preservation of a \underline{mM} ovie \underline{fT} heater use is no longer economically 21 viable and cannot effect a reasonable economic return to the property owner...;
- 22
- 23
- 24
- 25

1 (i) For purposes of defining "reasonable economic return," the 2 Planning Commission shall be guided by the criteria for Fair Return on Investment "fair return on 3 *investment" as* set forth in Section 102 228.4(a).; and (B) The change in use or demolition of the mM ovie tT heater use will not 4 5 undermine the economic diversity and vitality of the surrounding *Neighborhood Commercial* 6 District: and 7 (C) The resulting project will preserve the architectural integrity of 8 important historic features of the movie theater use affected. * * * * 9 (I) Change in Use or Demolition of General Grocery Store Uses. 10 (1) With respect to a change in use or demolition of gG eneral gG rocery sS tore 11 12 use as set forth defined in Sections 102 218.2, 703.2(b)(1)(B)(iii), 803.2(b)(1)(B)(iv) or 803.3 13 (b)(1)(B)(iii) of this Code which use exceeds 5,000 gross square feet, in addition to the criteria set forth in Subsections (c) and (d) above, the Commission shall make the following findings: 14 15 (A) Preservation of a gGeneral gGrocery sStore use is no longer economically viable and cannot effect a reasonable economic return to the property owner. 16 17 The Commission may disregard the above finding if it finds that the change in use or 18 replacement structure in the case of demolition will contain a general grocery store that is of a sufficient size to serve the shopping needs of nearby residents and offers comparable 19 20 services to the former general grocery store. 21 22 23 24 25

1 (i) For purposes of defining "reasonable economic return," the Planning 2 Commission shall be guided by the criteria for Fair Return on Investment "Fair-rReturn on 3 *iInvestment*^{*"*} *as* set forth in Section 102 228.4(*a*).; and (B) The change in use or demolition of the gGeneral gGrocery sStore use 4 will not undermine the economic diversity and vitality of the surrounding neighborhood. 5 6 (m) **Tobacco Paraphernalia Establishments.** 7 (1) With respect to a Tobacco Paraphernalia Establishment, as defined in 8 Section $102 \frac{227(v)}{v}$ of this Code, in addition to the criteria set forth in Subsections (c) and (d) 9 above, the Commission shall make the following findings: (A) The concentration of such establishments in the particular zoning 10 district for which they are proposed does not appear to contribute directly to peace, health, 11 12 safety, and general welfare problems, including drug use, drug sales, drug trafficking, other 13 crimes associated with drug use, loitering, and littering, as well as traffic circulation, parking, 14 and noise problems on the district's public streets and lots; 15 (B) The concentration of such establishments in the particular zoning 16 district for which they are proposed does not appear to adversely impact the health, safety, 17 and welfare of residents of nearby areas, including fear for the safety of children, elderly and 18 disabled residents, and visitors to San Francisco; and (C) The proposed establishment is compatible with the existing character 19 20 of the particular district for which it is proposed. 21 (n) Massage Establishments. 22 23 24 25

(1) With respect to Massage Establishments that are subject to Conditional Use
 authorization, as defined in Sections <u>102</u> <u>218.1</u>, 790.60, and 890.60 of this Code, in addition to
 the criteria set forth in Subsection (c) above, the Commission shall make the following
 findings:

(A) Whether the applicant has obtained, and maintains in good standing,
a permit for a Massage Establishment from the Department of Public Health pursuant to
Section 1908 29.25 of the San Francisco Health Code;

8 (B) Whether the use's *facade façade* is transparent and open to the public.
9 Permanent transparency and openness are preferable. Elements that lend openness and
10 transparency to a fa*eç*ade include:

(i) active street frontage of at least 25^{-/} <u>feet</u> in length where 75%
 <u>percent</u> of that length is devoted to entrances to commercially used space or windows at the
 pedestrian eye-level;

(ii) windows that use clear, untinted glass, except for decorative orarchitectural accent;

(iii) any decorative railings or decorative grille work, other than wire
mesh, which is placed in front of or behind such windows, should be at least 75 percent open
to perpendicular view and no more than six feet in height above grade;

(C) Whether the use includes pedestrian-oriented lighting. Well lit
 establishments where lighting is installed and maintained along all public rights-of-way
 adjacent to the building with the massage use during the post-sunset hours of the massage
 use are encouraged:

- 23
- 24
- 25

(D) Whether the use is reasonably oriented to facilitate public access.
 Barriers that make entrance to the use more difficult than to an average service-provider in
 the area are to be strongly discouraged. These include (but are not limited to) foyers equipped
 with double doors that can be opened only from the inside and security cameras.

5 (o) Eating and Drinking Uses. (1) Conditional Use Criteria. With regard to a 6 eConditional #Use authorization application for a Restaurant, Limited-Restaurant and Bar uses 7 in Neighborhood Commercial Districts or Mixed Use Districts, the Planning Commission shall 8 consider, in addition to the criteria set forth in Subsection (c) above,: (A) The the existing 9 concentration of eating and drinking uses in the area. Such concentration should not exceed 25% percent of the total commercial frontage as measured in linear feet within the immediate 10 area of the subject site. For the purposes of this Section of the Code, the immediate area shall 11 12 be defined as all properties located within 300' of the subject property and also located within 13 the same zoning district.

14

(p) Adult Business and Other Entertainment Uses.

- (1) With respect to conditional use authorization applications for Adult Business and
 Other Entertainment uses, such use or feature shall:
- 17 (A) If the use is an Adult Business, it shall not be located within 1,000 feet of
 18 another such use; and/or
- 19 (B) Not be open between two a.m. and six a.m; and
 20 (C) Not use electronic amplification between midnight and six a.m.; and
 21 (D) Be adequately soundproofed or insulated for noise and operated so that
 22 incidental noise shall not be audible beyond the premises or in other sections of the building and fixed23
 24
- 25

1	source equipment noise shall not exceed the decibel levels specified in the San Francisco Noise Control
2	Ordinance.
3	(2) Notwithstanding the above, the Planning Commission may authorize a conditional
4	use which does not satisfy the criteria set forth in $(q)(1)(B)$ and/or $(q)(1)(C)$ above, if facts presented
5	are such to establish that the use will be operated in such a way as to minimize disruption to residences
6	in and around the district with respect to noise and crowd control.
7	(3) The action of the Planning Commission approving a conditional use does not take
8	effect until the appeal period is over or while the approval is under appeal.
9	(q) Power Plants. The controls of this Subsection shall apply to all Power Plants in M-1, M-2,
10	and PDR-1-G, and PDR-2 Districts, including any intensification of a Power Plants as described in
11	<u>Section 178(c)(2).</u>
12	(1) Criteria. In acting on any application for Conditional Use authorization for a Power
13	Plant, the Commission shall consider the conditional use authorization requirements set forth in
14	Subsection (c) above and, in addition, shall only approve an application for a Conditional Use
15	authorization if facts are presented to establish that, on the basis of the record before the Commission:
16	(A) The benefits to the City's energy system resulting from the energy generated
17	by the proposed power plant cannot be obtained in a reasonable time from a technically and
18	economically feasible power plant and/or energy conservation project that would have materially fewer
19	potential environmental impacts considering, but not limited to, the following: (i) Emissions of criteria
20	air pollutants and greenhouse gas emissions; (ii) Storm-water and wastewater discharges; and (iii)
21	noise and vibration impacts.
22	
23	
24	

1	(B) A newly proposed Power Plant use would not directly and adversely impact
2	existing or reasonably foreseeable adjoining land uses, or, as applied to a prior nonconforming use,
3	the extension of the power plant use or the increase in intensity of the use would not result in increased
4	direct and adverse impacts on existing or reasonably foreseeable adjoining land uses; and
5	(C) Granting Conditional Use authorization would not reasonably be expected to
6	leave known contamination in place in such a way that would prolong or increase public health risks
7	associated with such contamination at levels inconsistent with a risk-based remediation consistent with
8	the proposed power plant use; and
9	(D) Granting Conditional Use authorization would not reasonably be expected
10	to preclude future redevelopment and reuse of the property for non-power plant uses.
11	(2) Written Findings. The Planning Commission shall make detailed written findings
12	explaining the basis for its decision under this Section.
13	(3) Severability. In the event that a court or agency of competent jurisdiction holds that
14	Federal or State law, rule, or regulation invalidates any clause, sentence, paragraph of this Section or
15	the application thereof to any person or circumstances, it is intended that the court or agency sever
16	such clause, sentence, paragraph or section so that the remainder of this Section shall remain in effect.
17	SEC. 303.1. FORMULA RETAIL USES.
18	* * * *
19	(b) Definition. A Formula Retail use is hereby defined as a type of retail sales or
20	service activity or retail sales or service establishment that has eleven or more other retail
21	sales establishments in operation, or with local land use or permit entitlements already
22	approved, located anywhere in the world. In addition to the eleven establishments either in
23	

- 24
- 25

operation or with local land use or permit entitlements approved for operation, the business
maintains two or more of the following features: a standardized array of merchandise, a
standardized facade, a standardized decor and color scheme, uniform apparel, standardized
signage, a trademark or a servicemark.

5

6

(1) Standardized array of merchandise shall be defined as 50% or more of instock merchandise from a single distributor bearing uniform markings.

7 (2) Trademark shall be defined as a word, phrase, symbol or design, or a
8 combination of words, phrases, symbols or designs that identifies and distinguishes the
9 source of the goods from one party from those of others.

10 (3) Servicemark shall be defined as word, phrase, symbol or design, or a 11 combination of words, phrases, symbols or designs that identifies and distinguishes the 12 source of a service from one party from those of others.

13 (4) Decor shall be defined as the style of interior furnishings, which may include
14 but is not limited to, style of furniture, wall coverings or permanent fixtures.

(5) Color Scheme shall be defined as selection of colors used throughout, such
as on the furnishings, permanent fixtures, and wall coverings, or as used on the facade.

17 (6) Facade shall be defined as the face or front of a building, including18 awnings, looking onto a street or an open space.

(7) Uniform Apparel shall be defined as standardized items of clothing including
but not limited to standardized aprons, pants, shirts, smocks or dresses, hats, and pins (other
than name tags) as well as standardized colors of clothing.

- 22
- 23
- **∩** 4
- 24
- 25

(8) Signage shall be defined as business sign pursuant to Section 602.3 of the
 Planning Code.

- 3 "Retail Sales or Service Activity or Retail Sales or Service Establishment." (C) For the purposes of this Section 303.1, a retail sales or service activity or retail sales or 4 service establishment shall include the following uses whether functioning as a principal or 5 6 accessory use, as defined in Articles 1, 2, 7, and 8 of this Code: 7 (1) Bar; 8 (2) Drive-up Facility; 9 (3) Eating and Drinking Use; Liquor Store; 10 (4) Sales and Service, Other Retail; 11 (5) Restaurant; 12 (6) 13 (7) Limited-Restaurant; (8) Take-Out Food; 14 (9) Sales and Service. Retail; 15 (10) Service, Financial; 16
- 17 (11) Movie Theater;
- 18 (12) Amusement and Game Arcade;
- (13) Service, Limited Financial, except single automated teller machines at the
 street front that meet the Commission's adopted Performance-Based Design Guidelines and
 automated teller machines located within another use that are not visible from the street;
 - (14) Service, Fringe Financial;
- 23

22

- ~
- 24
- 25

1	(15) Tobacco Paraphernalia Establishment;
2	(16) Massage Establishment; and
3	(17) Service, Personal . ;
4	(18) Service, Instructional; and
5	<u>(19) Gym.</u>
6	* * * *
7	SEC. 304.5. INSTITUTIONAL MASTER PLANS.
8	* * * *
9	(b) When Required. Each Hospital medical institution and each pPost-sASecondary
10	eEducational iInstitution in the City and County of San Francisco (for the purposes of this Section
11	collectively referred to as "institution(s)"), including Ggroup H4ousing affiliated with and
12	operated by any such institution, as described in Sections 209.2(c), 209.3(a) and (i), 216(a), and
13	217(a) and (h) of this Code, shall have on file with the Planning Department a current
14	institutional master plan describing the existing and anticipated future development of that
15	institution as provided in Subsection (c) below. Medical and educational institutions of less
16	than 50,000 square feet or medical and educational institutions of less than 100,000 square
17	feet in the C-3 district may submit an Abbreviated Institutional Master Plan as described in
18	Subsection (d) below.
19	Thereafter, at intervals of two years, each such institution shall file an Update with the
20	Planning Department describing the current status of its institutional master plan. The
21	requirements for an update are provided in Subsection (f) below.
22	
23	

- 24
- 25

The Zoning Administrator shall be notified whenever the following occur to determine 1 2 whether a new Institutional Master Plan or an Update shall be required: there are significant 3 revisions to the information contained in the Institutional Master Plan; or 10 years have passed since the last Institutional Master Plan was submitted and heard by the Planning 4 Commission (as described by Subsection (e) below). Significant revisions may include plans 5 6 to construct new facilities that were not previously discussed in the Institutional Master Plan, 7 plans to demolish existing facilities that were not discussed in the Institutional Master Plan, 8 closure of an existing unit, opening of a new unit, change in use of an existing unit or inpatient 9 facility, an increase in the institutions size by 10,000 square feet or 25% of total square footage (whichever is less), or significant changes in use of existing facilities that were not 10 discussed in the Institutional Master Plan. 11

12

SEC. 307. OTHER POWERS AND DUTIES OF THE ZONING ADMINISTRATOR.

In addition to those specified in Sections 302 through 306, and Sections 316 through 316.6 of this Code, the Zoning Administrator shall have the following powers and duties in administration and enforcement of this Code. The duties described in this Section shall be performed under the general supervision of the Director of Planning, who shall be kept informed of the actions of the Zoning Administrator.

18

(j) Conversion from Student Housing to Non-Student Residential Use. If a
 residential project no longer qualifies as Student Housing as defined in Planning Code Section
 102.36, the Zoning Administrator may allow the conversion of the Student Housing to any
 permitted residential use in the zoning district in which the Student Housing is located upon

- 24
- 25

* * * *

determination that the converted Student Housing has complied with any applicable
 Inclusionary Affordable Housing Requirements as outlined in Planning Code Section
 415.3(c)(5)(C)(iii), and that all other Planning Code requirements applicable to that residential
 use have been met or modified through appropriate procedures.

5

SEC. 309.2. PERMIT REVIEW IN THE EXECUTIVE PARK SPECIAL USE DISTRICT.

The provisions and procedures set forth in Section 309.1, applicable in Downtown Residential Districts, shall also apply in the Executive Park Special Use District (SUD) to achieve the objectives and policies of the General Plan and the purposes of this Code, including but not limited to Section 249.54 and Section 263.27, except that Section 309.2(a) and (b) shall apply instead of the provisions in Section 309.1(a) and (b), the provisions of Section 309.1(c) are modified as provided in Section 309.2(c) and Section 309.1(e) is inapplicable in the SUD.

13

(a) **Design Review**.

(1) In addition to the standard permit review process, the design of projects for all new construction shall be subject to design review and approval by Department staff. A detailed design review will be initiated by Department staff working with the project sponsor, at the time an application for Section 309.2 review or building permit is filed, and may take place in advance of filing a building permit application. This comprehensive review shall resolve issues related to the project's design, including the following:

(B) Architectural treatments, faccade design and building materials;

(A) Overall building massing and scale;

- 20
- 21
- 22
- 23
- ~ 4
- 24
- 25

(C) The design of lower floors, including building setback areas,
 townhouse-style units and entries, and parking and loading access;

3

(D) The provision of required open space, both on- and off-site;

- 4 (E) Streetscape and other public improvements, including tree planting,
 5 street furniture, and lighting and adherence to all relevant regulations, plans and guidelines;
- 6 (F) Circulation, including streets, alleys and mid-block pedestrian 7 pathways.
- 8 (2) For review of projects that include *retail*-space *for Retail Sales and Service uses* 9 *as defined specified* in *Planning* Code Section <u>102-218</u> of 10,000 gross square feet or more, the
 10 Planning Commission shall consider the criteria in Section 121.2(a)(1)-(3).
- (3) Other changes necessary to bring a project into conformance with the 11 12 Executive Park Subarea Plan of the Bayview Hunters Point Area Plan, approved by the Board 13 of Supervisors on July 12, 2011, the Executive Park Design Guidelines, approved by the Planning Commission by Resolution No. 18352 and incorporated by this reference into this 14 15 Section, and other elements and area plans of the General Plan. If the project sponsor opposes project modifications and conditions recommended by the Director of Planning 16 pursuant to the design review, the Director shall prepare a report of recommended 17 18 modifications which shall be presented to the Planning Commission for a hearing pursuant to Subsection (c) and which shall be available to the public upon mail notification of said hearing. 19 * * * * 20
- 21
- 22
- 23
- 24
- 25

1 SEC. 317. LOSS OF DWELLING UNITS THROUGH MERGER, CONVERSION, AND 2 DEMOLITION.

3 (a) **Findings.** San Francisco faces a continuing shortage of affordable housing. There is a high ratio of rental to ownership tenure among the City's residents. The General Plan 4 5 recognizes that existing housing is the greatest stock of rental and financially accessible 6 residential units, and is a resource in need of protection. Therefore, a public hearing will be 7 held prior to approval of any permit that would remove existing housing, with certain 8 exceptions, as described below. The Planning Commission shall develop a Code 9 Implementation Document setting forth procedures and regulations for the implementation of this Section 317 as provided further below. The Zoning Administrator shall modify economic 10 criteria related to property values and construction costs in the Implementation Document as 11 12 warranted by changing economic conditions to meet the intent of this Section.

(b) **Definitions.** For the purposes of this Section 317, the terms below shall be defined
as follows:

15 (1) "Residential Conversion" shall mean the removal of cooking facilities in a Residential Unit or the change of occupancy (as defined and regulated by the Building Code), 16 17 or the change of use (as defined and regulated by the Planning Code), of any Residential Use 18 or Live-Work Unit to a non-residential use. The change of occupancy from a dD welling dD we gGroup hHousing, or SRO to Student Housing is also considered a conversion of a 19 20 Residential Unit. Notwithstanding the foregoing, the change of use or occupancy of a 21 *dD*welling *#U*nit, *gG*roup *hH*ousing, or SRO to Student Housing is not considered a conversion of a Residential Unit if the *dD*welling *uU*nit, *Group hH*ousing or SRO will be Student Housing 22 23

- 24
- 25

owned, operated or otherwise controlled by a not for profit <u>*pP*</u>ost-<u>*s*S</u>econdary Educational
 Institution and

- 3 (A) it was built by the post-secondary Educational Institution; (B) it is in a convent, monastery, or similar religious order facility; 4 (C) it is on an adjoining lot (i.e., sharing the same lot line) to the Post-5 6 sSecondary Educational Institution, so long as the lot has been owned by the *pP*ost-7 *Secondary Educational Institution for at least ten years as of the effective date of Ordinance 8 188-12; or 9 (D) as of August 10, 2010, it was owned, operated or otherwise controlled by a *pP*ost-*sS*econdary Educational Institution that had an Institutional Master Plan on file with 10 the Planning Commission, and where the occupancy by those other than students at that date 11 12 was less than 20% of the total occupants. For purposes of determining occupancy, the *pP*ost-13 sSecondary Educational Institution shall present to the Planning Department verified 14 information regarding its rental or lease of units as of that date. 15 (2) "Residential Demolition" shall mean any of the following: 16 (A) Any work on a Residential Building for which the Department of 17 Building Inspection determines that an application for a demolition permit is required, or 18 (B) A major alteration of a Residential Building that proposes the Removal of more than 50% of the sum of the Front Facade and Rear Facade and also 19 20 proposes the Removal of more than 65% of the sum of all exterior walls, measured in lineal
- 22

21

- 23
- 24
- -
- 25

Supervisor Wiener BOARD OF SUPERVISORS

feet at the foundation level, or

1 (C) A major alteration of a Residential Building that proposes the 2 Removal of more than 50% of the Vertical Envelope Elements and more than 50% of the 3 Horizontal Elements of the existing building, as measured in square feet of actual surface 4 area.

5 (D) The Planning Commission may reduce the above numerical elements 6 of the criteria in Subsections (b)(2)(B) and (b)(2)(C), by up to 20% of their values should it 7 deem that adjustment is necessary to implement the intent of this Section 317, to conserve 8 existing sound housing and preserve affordable housing.

- 9 (3) "Façade" Facade is defined in Section 102 of this Code shall mean an entire exterior
 10 wall assembly, including but not limited to all finishes and siding, fenestration, doors, recesses,
 11 openings, bays, parapets, sheathing and framing.
- (4) "Front <u>Façade</u> Facade" is defined in Section 102 of this Code. shall mean the
 portion of the Façade Facade fronting a right-of-way, or the portion of the Facade most closely
 complying with that definition, as in the case of a flag lot. Where a lot has more than one frontage on
 rights of way. all such frontages shall be considered Front Facades except where a facade meets the
 definition of "Rear Facade."
- 17 (5) "Horizontal Elements" shall mean all roof areas and all floor plates, except
 18 floor plates at or below grade.
- (6) "Mandatory Discretionary Review" *is defined in Section 102 of this Code shall mean a hearing before the Planning Commission that is required by this Section 317 at which the Commission will determine whether to approve, modify or disapprove a permit application*.
- 22
- 23
- <u>م</u> ۸
- 24
- 25

1 (7) "Residential Merger" shall mean the combining of two or more legal 2 Residential Units, resulting in a decrease in the number of Residential Units within a building, 3 or the enlargement of one or more existing units while substantially reducing the size of others by more than 25% of their original floor area, even if the number of units is not reduced. The 4 5 Planning Commission may reduce the numerical element of this criterion by up to 20% of its 6 value should it deem that adjustment is necessary to implement the intent of this Section 317, 7 to conserve existing housing and preserve affordable housing.

8 (8) "Rear <u>Façade</u> Facade" is defined in Section 102 of this Code shall mean that 9 portion of the Facade facing the part of a lot that most closely complies with the applicable Planning Code rear yard requirements. 10

(9) "Removal" shall mean, with reference to a wall, roof or floor structure, its 11 12 dismantling, its relocation or its alteration of the exterior function by construction of a new 13 building element exterior to it. Where a portion of an exterior wall is removed, any remaining wall with a height less than the Building Code requirement for legal head room shall be 14 15 considered demolished. Where exterior elements of a building are removed and replaced for repair or maintenance, in like materials, with no increase in the extent of the element or 16 17 volume of the building, such replacement shall not be considered Removal for the purposes of 18 this Section. The foregoing does not supersede any requirements for or restrictions on noncomplying structures and their reconstruction as governed by Article 1.7 of this Code. 19

20 (10) "Removal" shall mean, with reference to a Residential Unit, its Conversion, 21 Demolition, or Merger.

- 22
- 23
- 24
- 25

1	(11) "Residential Building" <i>is defined in Section 102 of this Code shall be mean any</i>
2	structure containing one or more Residential Uses or Live-Work Units as a principal use, regardless of
3	any other uses present in the building.
4	(12) "Residential Unit" shall mean a legal conforming or nonconforming
5	<i>dDwelling #Unit as defined in Planning Code Section 102.7,</i> or a legal nonconforming Live/Work
6	Unit- <i>as defined in Planning Code Section 102.13</i> , or Group Housing, which are defined in
7	Planning Code-Section 102 of this Code 209.2(a), (b), and (c); provided, however, this definition
8	shall not include a Residential Unit in a Residential Hotel, as defined and regulated by
9	Chapter 41 of the San Francisco Administrative Code.
10	(13) "Vertical Envelope Elements" shall mean all exterior walls that provide
11	weather and thermal barriers between the interior and exterior of the building, or that provide
12	structural support to other elements of the building envelope.
13	* * * *
14	SEC. 320. OFFICE DEVELOPMENT; DEFINITIONS.
14 15	When used in Sections 320, 321, 322 and 323, the following terms shall each have the
15	When used in Sections 320, 321, 322 and 323, the following terms shall each have the
15 16	When used in Sections 320, 321, 322 and 323, the following terms shall each have the meaning indicated. <u>See also Section 102.</u>
15 16 17	When used in Sections 320, 321, 322 and 323, the following terms shall each have the meaning indicated. <u>See also Section 102.</u>
15 16 17 18	When used in Sections 320, 321, 322 and 323, the following terms shall each have the meaning indicated. <u>See also Section 102.</u> **** (f) "Office space" shall mean space within a structure intended or primarily suitable for
15 16 17 18 19	When used in Sections 320, 321, 322 and 323, the following terms shall each have the meaning indicated. <u>See also Section 102.</u> **** (f) "Office space" shall mean space within a structure intended or primarily suitable for occupancy by persons or entities which perform for their own benefit or provide to others
15 16 17 18 19 20	When used in Sections 320, 321, 322 and 323, the following terms shall each have the meaning indicated. <u>See also Section 102.</u> **** (f) "Office space" shall mean space within a structure intended or primarily suitable for occupancy by persons or entities which perform for their own benefit or provide to others services at that location, including but not limited to professional, banking, insurance,
15 16 17 18 19 20 21	When used in Sections 320, 321, 322 and 323, the following terms shall each have the meaning indicated. <u>See also Section 102.</u> **** (f) "Office space" shall mean space within a structure intended or primarily suitable for occupancy by persons or entities which perform for their own benefit or provide to others services at that location, including but not limited to professional, banking, insurance, management, consulting, technical, sales and design, or the office functions of manufacturing
15 16 17 18 19 20 21 21 22	When used in Sections 320, 321, 322 and 323, the following terms shall each have the meaning indicated. <u>See also Section 102.</u> **** (f) "Office space" shall mean space within a structure intended or primarily suitable for occupancy by persons or entities which perform for their own benefit or provide to others services at that location, including but not limited to professional, banking, insurance, management, consulting, technical, sales and design, or the office functions of manufacturing
15 16 17 18 19 20 21 22 23	When used in Sections 320, 321, 322 and 323, the following terms shall each have the meaning indicated. <u>See also Section 102.</u> **** (f) "Office space" shall mean space within a structure intended or primarily suitable for occupancy by persons or entities which perform for their own benefit or provide to others services at that location, including but not limited to professional, banking, insurance, management, consulting, technical, sales and design, or the office functions of manufacturing

characterized by the physical transfer of tangible goods to customers on the premises;
wholesale shipping, receiving and storage; any facility, other than physicians' or other
individuals' offices and uses accessory thereto, customarily used for furnishing medical
services, and design showcases or any other space intended and primarily suitable for display
of goods. This definition shall include all uses encompassed within Section 219 102 of this
Code.

7 SEC. 342.1. DEFINITIONS.

8 As used in these Sections 342 to 342.10, *the following terms shall have the following*9 *meanings:*

(a) "Medical Use" shall mean a use as defined in Sections 790.114, 790.44, 890.114,
 890.44, 209.3(a), 217(a) and (c) of the this Planning Code or a Hospital or Health Service use as
 defined in Section 102 of this Code, excluding any housing operated by a medical provider or
 any massage use.

14

15 Section 5. Article 4 of the Planning Code is hereby amended by amending Sections 16 401, 411.13, 415.3, and 417.2, to read as follows:

17 SEC. 401. DEFINITIONS.

In addition to the specific definitions set forth elsewhere in this Article, the following
 definitions shall govern interpretation of this Article:

20 ****

"Board" or "Board of Supervisors." <u>As defined in Section 102. The Board of Supervisors of</u>
 the City and County of San Francisco.

23

24

25

1	"Change of Use." As defined in Section 102. A change of gross floor area from one
2	category of use to another category of use listed in the use table for the zoning district of the
3	subject lot. A change of gross floor area from one category of use to another category of use
4	listed in the use table for the zoning district of the subject lot.
5	"Childcare facility." As defined in Section 102. A child-care facility as defined in California
6	Health and Safety Code Section 1596.750.
7	"Child-care provider." A provider as defined in California Health and Safety Code
8	Section 1596.791.
9	"City" or "San Francisco." <u>As defined in Section 102</u> . The City and County of San Francisco.
10	"Commission" or "Planning Commission." <u>As defined in Section 102</u> . The San Francisco
11	Planning Commission.
12	"Community apartment." As defined in San Francisco Subdivision Code Section
13	1308(b).
14	"Community facilities." As defined in Section 102. All uses as defined under Section 209.4(a)
15	and 209.3(d) of this Code.
16	"Condition(s) of approval." or "conditions of approval." As defined in Section 102A
17	condition or set of written conditions imposed by the Planning Commission or another permit-
18	approving or issuing City agency or appellate body to which a project applicant agrees to adhere and
19	fulfill when it receives approval for the construction of a development project subject to this Article.
20	"Condominium." As defined in California Civil Code Section 783.
21	"Cultural/Institution/Education (CIE)." An economic activity category subject to the TIDF
22	that includes, but is not limited to, Sechools and Post-Secondary Educational Institutions, as
23	
24	
25	

1	defined in Sections 209.3(g), (h), and (i) and 217(f)-(i) of this Code; eC hild eCe are fF acilities as
2	defined in Sections 209.3(e) and (f); museums and zoos considered Public Facilities; and
3	eCommunity fFacilities and Private Community Facilities, as defined in Sections 209.4 and 221(a)-
4	(c) <u>102</u> of this Code .
5	"DBI." As defined in Section 102. The San Francisco Department of Building Inspection or its
6	successor.
7	* * * *
8	"Department" or "Planning Department." As defined in Section 102. The San Francisco
9	Planning Department or the Planning Department's designee, including the Mayor's Office of Housing
10	and other City agencies or departments.
11	* * * *
12	"Development impact fee." As defined in Section 102. A fee imposed on a development
13	project as a condition of approval to mitigate the impacts of increased demand for public services,
14	facilities or housing caused by the development project that may or may not be an impact fee governed
15	by the California Mitigation Fee Act (California Government Code Section 66000 et seq.).
16	* * * *
17	"Director." <u>As defined in Section 102.</u> The Director of Planning or his or her designee.
18	"Director of Transportation." The Director of Transportation of the MTA or his or her
19	designee(s).
20	"DPW." As defined in Section 102. The Department of Public Works, or its successor.
21	* * * *
22	
23	
24	
25	

1 "Entertainment use." For the purposes of this Section shall mean Sspace within a structure 2 or portion thereof intended or primarily suitable for or accessory to the operation of *Nighttime* 3 Entertainment, General Entertainment, Adult Businesses, and Movie Theater USES as defined in Section 102 defined in San Francisco Planning Code Sections 102.17 (Nighttime Entertainment), 4 790.38 and 890.37 (Other Entertainment), 790.36 and 890.36 (Adult Entertainment), 790.64 and 5 6 890.64 (Movie Theater), and 790.4 and 890.4 (Amusement Arcade), regardless of the zoning district 7 that the use is located in. * * * * 8

"Gross floor area." The total area of each floor within the building's exterior walls, as
defined in Section 102.9 of this Code, except that for the purposes of determining the
applicability of the TIDF, the exclusion from this definition set forth in <u>Subsection Section</u>
<u>102.9(b)(12) of the definition of Gross Floor Area</u> shall not apply.

"Hotel" or "Hotel use." Space within a structure or portion thereof intended or primarily
suitable for or accessory to the operation of <u>a Hotel</u> uses <u>as</u> defined in <u>San Francisco Planning</u>
Code Sections 102 790.46 and 890.46, regardless of the zoning district that the use is located
in.

17

"In-Kind Agreement." <u>As defined in Section 102.</u> An agreement acceptable in form and
 substance to the City Attorney and the Director of Planning, under which the project sponsor agrees to
 provide a specific set of community improvements, at a specific phase of construction, in lieu of
 contribution to the relevant Fund.

- 22
- 23
- 24
- 25

Supervisor Wiener BOARD OF SUPERVISORS

* * * *

1	"Infrastructure." Open space and recreational facilities; public realms improvements
2	such as pedestrian improvements and streetscape improvements; public transit facilities; and
3	community facilities such as libraries, child care facilities, and community centers.
4	"In lieu fee." <u>As defined in Code Section 102.</u> A fee paid by a project sponsor in lieu of
5	complying with a requirement of this Code and that is not a development impact fee governed by the
6	Mitigation Fee Act.
7	"Institutional use." Space within a structure or portion thereof intended or primarily
8	suitable for or accessory to the operation of <i>an Institutional use as defined in Code Section 102</i> .
9	uses contained in San Francisco Planning Code Section 217 and 890.50, regardless of the zoning
10	district that the use is located in.
11	"Integrated PDR use." Space within a structure or portion thereof intended or primarily
12	suitable for or accessory to the operation of Integrated PDR Uses as uses defined in San Francisco
13	Planning Code Section 890.49, regardless of the zoning district that the use is located in.
14	* * * *
15	"Licensed Child-eCare fFacility." As defined in Section 102. A child-care facility which has
16	been issued a valid license by the California Department of Social Services pursuant to California
17	Health and Safety Code Sections 1596.80-1596.875, 1596.95-1597.09, or 1597.30-1597.61.
18	* * * *
19	"Long term housing." As defined in Section 102. Housing intended for occupancy by a person
20	or persons for 32 consecutive days or longer.
21	* * * *
22	
23	
24	
25	

1 "Net addition." As defined in e Section 102. The total amount of gross floor area defined in Planning Code Section 102.9 contained in a development project, less the gross floor area contained in 2 3 any structure demolished or retained as part of the proposed development project. * * * * 4 "Non-residential use." As defined in Section 102. Space within any structure or portion thereof 5 6 intended or primarily suitable for or accessory to occupancy by retail, office, commercial, or other 7 non-residential uses defined in Section 209.3, 209.8, 217, 218, 219, 221, and 227 of this Code, except 8 uses 227(a), (b), and (p), regardless of the zoning district that the use is located in; except that residential components of uses defined in Section 209.3(a)-(c) and (g)-(i) shall be defined as a 9 10 "residential use" for purposes of this Article. For the purposes of this Article, non-residential use shall not include PDR and publicly owned and operated community facilities. 11 12 "Notice of Special Restrictions." As defined in Section 102. A document recorded with the 13 San Francisco Recorder's Office for any unit subject to the Inclusionary Housing Program detailing the sale and resale or rental restrictions and any restrictions on purchaser or tenant income levels 14 15 included as a Condition of Approval of the principal project relating to the unit. 16 "Office use." As defined in Section 102. Space within a structure or portion thereof intended 17 or primarily suitable for or accessory to the operation of uses defined in San Francisco Planning Code 18 Section 890.70, regardless of the zoning district that the use is located in. * * * * 19 "PDR use." As defined in Section 102. An economic activity category under the TIDF that 20 21 includes, but is not limited to, uses defined in San Francisco Planning Code Sections 220, 222, 223, 22 224, 225, 226, 227(a), 227(b), and 227(p), regardless of the zoning district that the use is located in. 23 24 25

1

* * * *

•	
2	"Residential use." As defined in Section 102. Space within any structure or portion thereof
3	intended or primarily suitable for or accessory to occupancy by uses defined in San Francisco
4	Planning Code Sections 209.1, 790.88, and 890.88, as relevant for the subject zoning district, or
5	containing group housing as defined in Section 209.2(a)-(c) of this Code and any residential
6	components of institutional uses as defined in Section 209.3(a)-(c) and (g)-(i) of this Code.
7	"Retail/entertainment." An economic activity category under the TIDF that includes, but
8	is not limited to, a retail use; an entertainment use; and massage establishments, as defined
9	in Section <u>102</u> 218.1 of this Code.
10	"Retail use." For the purposes of this Section, space Space within any structure or portion
11	thereof intended or primarily suitable for or accessory to the operation of uses contained in
12	San Francisco Planning Code Section 218 the definition of Retail Sales and Services in Section 102,
13	excluding any use that is also considered a PDR Use per Section 102, regardless of the zoning
14	district that the use is located in.
15	* * * *
16	"Small Enterprise Workspace use." As defined in Section 102. Space within a structure or
17	portion thereof intended or primarily suitable for or accessory to the operation of uses defined in San
18	Francisco Planning Code Section 227(t), regardless of the zoning district that the use is located in.
19	* * * *
20	"Student Housing." As defined in <i>Planning Code</i> Section 102 .36 .
21	* * * *
22	
23	
24	
25	

1	"Use." As defined in Section 102. The purpose for which land or a structure, or both, are
2	legally designed, constructed, arranged, or intended, or for which they are legally occupied or
3	maintained, let or leased.
4	* * * *
5	"Visitor services." An economic activity category under the TIDF that includes, but is
6	not limited to, <u>Hhotel use; Mmotel use</u> , <u>as defined in Section 102 of this Code</u> 216(c) and (d) ; and
7	time-share projects, as defined in Section 11003.5(a) of the California Business and
8	Professions Code.
9	* * * *
10	
11	
12	
13	
14	
15	
16	
17	
18	
19	
20	
21	
22	
23	
24	
25	

1 SEC. 411.3. APPLICATION OF TIDF.

2

3	be payable with respect to any new development in the City for which a building or site permit
4	is issued on or after September 4, 2004. In reviewing whether a development project is
5	subject to the TIDF, the project shall be considered in its entirety. A sponsor shall not seek
6	multiple applications for building permits to evade paying the TIDF for a single development
7	project.
8	(1) The TIDF shall not be payable on new development, or any portion thereof,
9	for which a TIDF has been paid, in full or in part, under the prior TIDF Ordinance (former
10	Chapter 38 of the Administrative Code as amended through June 30, 2010), except where
11	 (A) <u>\$G</u>ross <u>\$S</u>quare <u>fF</u>eet of use is being added to the building; or
12	(B) the TIDF rate for the new development is in an economic activity
13	category with a higher fee rate than the current rate for the economic activity category under
14	which the TIDF was originally paid, as set forth in Section 411.3(e).
15	(2) No TIDF shall be payable on the following types of new development.
16	* * * *
17	(F) The following types of new developments, except to the extent that
18	any such new development is also captured under a more specific use under this Code that is
19	not otherwise exempt:
20	(i) Public <u>Facility</u> , facilities/utilities_Internet Service Exchange and
21	Utility Installation uses, as defined in Section 102 209.6 of this Code, except that this exclusion
22	
23	
24	
25	

(a) Application. Except as provided in Subsections (1) and (2) below, the TIDF shall

shall not apply to new development on property owned by a private person or entity and
 leased to the City;

3	(ii) Agricultural and Non-Commercial Entertainment and Recreation uses
4	Open recreation/horticulture, as defined in Section 102 209.5 of this Code, including private
5	noncommercial recreation open use, as referred to in Section 221(g) of this Code;
6	(iii) Private and Public Auto Parking Garages and Lots Vehicle storage
7	and access, as defined in Section 102 209.7 of this Code;
8	(iv) Automotive services, which includes Public and Private Parking
9	Lots, Public and Private Parking Garages, Parcel Delivery Services, Ambulance Services, Vehicle
10	Storage Lots and Garages, and Truck Terminals as defined in Section 102 223(1)-(v) of this Code,
11	that are in a new development, where the project sponsor has met the deadline established in
12	Section 411.3(a)(3);
13	(v) Wholesale Sstorage of materials and equipment, as defined in
14	Section 102 225 of this Code, where the project sponsor has met the deadline established in
15	Section 411.3(a)(3);
16	(vi) Mortuary, Public Facility, Utility Installation, Public Transport
17	Facility, Wireless Telecommunication Facility, Temporary Uses, Waterborne Commerce, and Internet
18	Service Exchange Uses as defined in Section 102 of this Code, as well as Any use that is permitted as a
19	principal use in any other C, M, or PDR District without limitation as to enclosure within a building,
20	wall or fence. Other Uses, as defined in Section 227(c)-(l), (n)-(o), and (q)-(r) of this Code;
21	(3) The exclusions from TIDF set forth in Section 411.3(a)(2)(F)(iv) and (v)
22	(automotive services and wWholesale sStorage of materials and equipment) shall only apply
23	
24	
25	

1 where a project sponsor for a new development has filed an application for environmental 2 evaluation, a categorical exemption or a preliminary project assessment for the project on or 3 before the effective date of Ordinance No. 18-14, or, for new development subject to a 4 redevelopment plan, development agreement, interagency cooperation agreement, or other 5 agreement entered into by the City, the project sponsor submits proof that the sponsor has 6 submitted to the successor agency to the former Redevelopment Agency of the City and 7 County of San Francisco documentation comparable to that required for an application for 8 environmental evaluation, a categorical exemption or a preliminary project assessment for the 9 project, on or before the effective date of Ordinance No. 18-14.

(b) Timing of Payment. Except for those Integrated PDR projects subject to Section 328 10 of this Code, the TIDF shall be paid prior to issuance of the first construction document, 11 12 with an option for the project sponsor to defer payment until prior to issuance of the first 13 certificate of occupancy upon agreeing to pay a deferral surcharge in accordance with Section 14 107A.13 of the San Francisco Building Code. Under no circumstances may any City official or 15 agency, including the Port of San Francisco, issue a certificate of final completion and 16 occupancy for any new development subject to the TIDF until the TIDF has been paid.;

- 17
- (d) Credits. When determining the number of gross square feet of use to which the

* * * *

- 18 TIDF applies, the Department shall provide the following credits: 19
- 20

(1) **Prior Use Credits.** There shall be a credit for prior uses eliminated on the site. The credit shall be calculated according to the following formula:

22

21

- 23
- 24
- 25

(A) There shall be a credit for the number of gross square feet of use
being eliminated by the new development, multiplied by an adjustment factor to reflect the
difference in the fee rate of the use being added and the use being eliminated. The
adjustment factor shall be determined by the Department as follows:

5 (i) The adjustment factor shall be a fraction, the numerator of 6 which shall be the fee rate which the Department shall determine, in consultation with the 7 MTA, if necessary, applies to the economic activity category in the most recent calculation of 8 the TIDF Schedule approved by the Board or Supervisors for the prior use being eliminated by 9 the project.

(ii) The denominator of the fraction shall be the fee rate for the use
 being added, as set forth in the most recent calculation of the TIDF Schedule approved by the
 Board of Supervisors.

(B) A credit for a prior use may be given only if the prior use was active
on the site within five years before the date of the application for a building or site permit for
the proposed use.

(C) As of September 4, 2004, no sponsor shall be entitled to a refund of
the TIDF on a building for which the fee was paid under the former Chapter 38 of the San
Francisco Administrative Code.

19(D) Notwithstanding the foregoing, the adjustment factor shall not exceed20one.

(2) Policy Credits. Development projects that meet the criteria outlined in
 Subsection 411.3(d)(2)(B) may receive Policy Credits, subject to the following limitations:

- 23
- 24
- 25

1 (A) Limit on Available Policy Credits. When making a determination 2 under this Article for the amount of TIDF owed, the Department shall allocate available Policy 3 Credits, described in Section 411.3(d)(2)(B), as follows: (i) No development project shall receive a Policy Credit under 4 Section 411.3(d)(2)(B) if the total amount of credits received by development projects under 5 6 that section would exceed 3% of the total anticipated TIDF revenue for the current Fiscal 7 Year. To the extent Policy Credits allowed in any Fiscal Year are not allocated, the 8 unallocated amount shall be carried over to the next Fiscal Year. The amount to be carried 9 over to the next Fiscal Year shall be calculated based upon 3% of the sum of the actual TIDF revenues collected during the current Fiscal Year and the total amount of policy credits 10 granted during the current Fiscal Year. 11 12 (ii) In no event shall the Policy Credits for a single development 13 exceed 100% of the total TIDF that would otherwise be due. 14 (B) The Planning Department shall maintain and shall make available on 15 the Planning Department's website, a list showing: (i) All development projects receiving Policy Credits under Section 16 17 411.3(d)(2)(C) of this Article, and, if applicable, the date(s) of approval and the issuance of 18 any building or site permit; (ii) The total amount of Policy Credits received with respect to each 19 20 listed development project; 21 (iii) Any Policy Credits allocated to a development project the site permit for which is modified, cancelled, revoked, or has expired; 22 23 24 25

1

(iv) Such other information as the Department may determine is

2 appropriate.

3	(C) Available Policy Credits. The following development projects may
4	receive Policy Credits, subject to the limitations set forth in Section 411.3(d)(2)(A):
5	(i) Small Businesses. Businesses that either occupy or expand
6	any preexisting non-residential space, provided that: (a) the gross square footage of such
7	non-residential space is not greater than 5,000 square feet, and (b) the business is not
8	formula retail, as defined in this Code. Only the gross square footage dedicated to such
9	business shall be eligible for the Policy Credit.
10	(ii) Reduced Parking Developments. In zoning districts that set a
11	parking maximum, development projects that provide a lower number, or ratio, of off-street
12	parking than permitted on an as-of-right basis without conditional use authorization in Table
13	151.1 of this Code. The credit shall be determined by the Department as follows:
14	Max. More than 60% or 75% or Allowed in 50% but more but more but
15	Planning 50% of less than less than less than 90% of
16	Code Table Max. or 60% of 75% of 90% of Max. or 151.1 less Max. Max. Max. more
17	TIDF Credit 90% 80% 50% 20% 0%
18	(D) Process for Allocation of Policy Credits. The Policy Credits
19	
	described in this Section shall be allocated to qualifying development projects by the Zoning
20	Administrator at the moment their first entitlement is approved by the Planning Commission or
21	the Planning Department. In addition, the following considerations shall apply:
22	
23	
24	
25	

(i) If a development project is modified for any reason after it is first approved, and such modification would result in a potential increase in the amount of Policy Credits allocated to it, the development project shall maintain the credits allocated on the list described in Section $411.3(d)(2)(\underline{B})(A)(v)$. Any additional credit may only be allocated at the time such modification is approved, subject to the limits of Section 411.3(d)(2)(A)(i).

6 (ii) If a development project is modified for any reason after it is 7 first approved, and such modification would result in a potential decrease in the amount of 8 Policy Credits allocated to it, the remainder Policy Credits shall become available for other 9 qualifying development projects during the approval period on account of such a modification.

(iii) The maximum amount of Policy Credits available for the
 approval period shall be increased by the amount of Policy Credits allocated to a development
 project for which an issued site or building permit has been finally cancelled or revoked, or
 has expired, with the irrevocable effect of preventing construction of the development.

- (3) Limitation. In no event shall the combined Policy Credits and Prior Use
 Credits for a single development exceed 100% of the total TIDF that would otherwise be due.

- 17 SEC. 415.3. APPLICATION.

(a) Notwithstanding any other provision to the contrary in this Code, Section 415.1 *et seq.* shall apply to any housing project that consists of ten or more units where an individual
project or a phased project is to be undertaken and where the total undertaking comprises a
project with ten or more units, even if the development is on separate but adjacent lots; and

22

- 23
- 24
- 25

- 1 (1) Does not require Commission approval as a Conditional Use Aauthorization or Planned Unit Development; 2
- 3 (2) Requires Commission approval as a Conditional Use Authorization or 4 Planned Unit Development;
- 5

(3) Consists of *ILive/Work Units* as defined by Section 102.13 of this Code; or

- 6 (4) Requires Commission approval of replacement housing destroyed by 7 earthquake, fire or natural disaster only where the destroyed housing included units restricted 8 under the Inclusionary Affordable Housing Program or the City's predecessor inclusionary 9 housing policy, condominium conversion requirements, or other affordable housing program.
- 10

* * * *

11

(c) Section 415.1 et seq., the Inclusionary Housing Program, shall not apply to:

12 (1) That portion of a housing project located on property owned by the United 13 States or any of its agencies or leased by the United States or any of its agencies for a period in excess of 50 years, with the exception of such property not used exclusively for a 14 15 governmental purpose;

16

(2) That portion of a housing project located on property owned by the State of 17 California or any of its agencies, with the exception of such property not used exclusively for a 18 governmental or educational purpose; or

- (3) That portion of a housing project located on property under the jurisdiction of 19 20 the San Francisco Redevelopment Agency or the Port of San Francisco where the application 21 of Section 415.1 et seq. is prohibited by California or local law.
- 22
- 23
- 24
- 25

(4) A 100% <u>percent</u> affordable housing project in which rents are controlled or
 regulated by any government unit, agency or authority, excepting those unsubsidized and/or
 unassisted units which are insured by the United States Department of Housing and Urban
 Development. The Mayor's Office of Housing must represent to the Planning Commission or
 Planning Department that the project meets this requirement.

(A) **Restrictions.** If a project sponsor takes advantage of this *s*<u>S</u>ubsection, all of the rules and regulations of the programs or recorded documents
guaranteeing the affordability of the units shall govern the units and the requirements of this
Program shall not apply.

10 (B) **Conditions.** In order to qualify for this provision, the project sponsor 11 must record an NSR against the property that provides that, in the event of foreclosure or for 12 any other reason, the project no longer qualifies as a project meeting the requirements of 13 sSubsection (4) the project will either:

(i) pay the Affordable Housing Fee plus interest from the date the
project received its first construction document for the project if no affordable units were ever
provided or, if affordable units were provided and occupied, then the Affordable Housing Fee
with no interest is due on the date the units were no longer occupied by qualifying
households; or

(ii) provide the required number of on-site affordable units required
 at time of original project approval and that those units shall be subject to all of the
 requirements of this Program.

- 22
- 23
- 24
- 24
- 25

1 (C) In the event that there is a foreclosure or other event triggering the 2 requirements of *s*Subsection (B) above, the project sponsor shall record a new NSR specifying 3 the manner *it-in* which it complies with this Program, including but not limited to any specific 4 units restricted as affordable under (B)(ii). The new NSR shall provide that the units must 5 comply with all of the requirements of this Program. 6 (5) A Student Housing project that meets all of the following criteria: 7 (A) The building or space conversion does not result in loss or conversion 8 of existing housing, including but not limited to rental housing and dwelling units; 9 (B) An institutional master plan (IMP) pursuant to Section 304.5 is on file with the Planning Department prior to the issuance of any building permit or alteration permit 10 in connection with the creation of the Student Housing project, and, in addition to the 11 12 requirements of Section 304.5, such IMP shall describe: 13 (i) to the extent such information is available, the type and location of housing used by its students; 14 15 (ii) any plans for the provision of Student Housing; and (iii) the Educational Institution's need for student housing to 16 17 support its program; and (iv) the percentage of its students, on an average annual basis, that 18 receive some form of need-based assistance as described in (113B). (C) The Mayor's Office of Housing (MOH) is authorized to monitor this 19 20 program. MOH shall develop a monitoring form and annual monitoring fee to be paid by the 21 owner of the real property or the PO ost-sS econdary Educational Institution or *Religious* Institutions, as defined in Section 102 209.3(j) of this Code. The owner of the real property and 22 23 24 25

each <u>pPost-sSecondary</u> Educational Institution or Institutions shall agree to submit annual
documentation to the Mayor's Office of Housing (MOH) and the Planning Department, on or
before December 31 of each year, that addresses the following:

4 (i) Evidence that the <u>*pP*ost-sSecondary</u> Educational Institution 5 continues to own or otherwise control the Student Housing project under a master lease or 6 other contractual agreement with at least a 5 year term, including a certificate from the owner 7 of the real property and the <u>*pP*ost-sSecondary</u> Educational Institution attaching a true and 8 complete copy of the master lease or other contractual agreement (financial information may 9 be redacted) and certifying that the lease or contract has not otherwise been amended or 10 terminated; and

(ii) Evidence, on an average annualized basis, of the percentage of
 students in good standing enrolled at least half time or more in the post-secondary
 Educational Institution or Institutions who are occupying the beds or accessory living space in
 the Student Housing project; and

(iii) The owner of the real property records a Notice of Special
Restrictions (NSR) against fee title to the real property on which the Student Housing is
located that states the following:

The <u>pP</u>ost-<u>sSe</u>condary Educational Institution, or the owner of the real property
 on its behalf, must file a statement with the Department if it intends to terminate the Student
 Housing project at least 60 days before it terminates such use ("statement of termination");

The Student Housing project becomes subject to the Inclusionary Housing
 Ordinance requirements applicable to Housing Projects other than Qualified Housing Projects

24

25

if (1) a post-secondary Educational Institution files a statement of termination with the Department and another <u>pPost-sSecondary</u> Educational Institution or Institutions have not been substituted or obligated to meet the requirements of this section; or (2) the owner of the real property or the post-secondary Educational Institution fails to file a statement of termination and fails to meet the requirements for a Student Housing project, then within not more than one year of a Notice Of Violation issued by the Planning Department;

7 - If units in a Student Housing project become subject to the Inclusionary 8 Housing Ordinance then the owner of those units shall (1) pay the Affordable Housing Fee 9 plus interest from the date the project received its first construction document for the project if there is no evidence the Project ever qualified as Student Housing or, if Student Housing was 10 provided and occupied, then the Affordable Housing Fee with no interest is due on the date 11 12 the units were no longer occupied by qualifying households and interest would accrue from 13 that date if the fee is not paid; or (2) provide the required number of on-site affordable units 14 required at time of original project approval and that those units shall be subject to all of the 15 requirements of this Program. In this event, the owner of the real property shall record a new NSR providing that the designated units must comply with all of the requirements of this 16 Program. 17

- The <u>pP</u>ost-<u>sS</u>econdary Educational Institution is required to report annually as
 required in <u>sS</u>ubsection (C) above;
- The City may commence legal action against the owner and/or <u>P</u>post <u>S</u>secondary Educational Institution to enforce the NSR and the terms of Article IV of the
 22
 23
 24
- 25

Planning Code and Planning Code Section 415 *et seq.* if it determines that the project no
 longer meets the requirements for a Student Housing project; and

- The Student Housing project may be inspected by any City employee to determine its status as a Student Housing project and its compliance with this Section at any time upon at least 24 hours' prior notice to the owner of the real property or to the master lessee.

7 (d) For projects that have received a first site or building permit prior to the effective
8 date of Section 415.1 *et seq.*, the requirements in effect prior to the effective date of Section
9 415.1 *et seq.* shall apply.

(e) In November, 2012 the voters amended the Charter by adopting Proposition C "The
Affordable Housing Trust Fund and Housing Production Incentives" which is, in part, codified
as Charter Section 16.110 ("Proposition C"). To the extent that there is any inconsistency
between the provisions of Proposition C and Sections 415 *et seq.* or any other Planning Code
provisions, the provisions of Proposition C shall control.

15 SEC. 417.2. DEFINITIONS.

16 See Section 401 of this Article.

17 <u>"</u>Gross <u>s</u> \underline{S} quare <u>f</u> \underline{F} ootage" shall have the meaning set forth in Section 102.9.

18"Eastern Neighborhood Controls" shall have the meaning set forth in Section19175.6(c)(1). Application.

- 20
- 21
- 22
- 23
- **.** .
- 24
- 25

1	Section 6. Article 6 of the Planning Code is hereby amended by amending Sections
2	606 and 607.1, and deleting Sections 607.3, 607.4, and 608.10, to read as follows:
3	SEC. 606. RESIDENTIAL DISTRICTS.
4	Signs in Residential and Residential Enclave Districts, other than those signs exempted by
5	Section 603 of this Code, shall conform to the following provisions:
6	(a) General Provisions for All Signs.
7	(1) No sign shall project beyond a street property line or legislated setback line,
8	or into a required front setback area.
9	(2) No sign shall have or consist of any moving, rotating or otherwise animated
10	part, or (if permitted to be illuminated) any flashing, blinking, fluctuating or otherwise animated
11	light.
12	(3) No roof sign, wind sign, or general advertising sign shall be permitted.
13	(4) No sign shall extend above the roofline of a building to which it is attached,
14	or above a height of 12 feet.
15	(b) Signs for Uses Permitted in Residential and Residential Enclave Districts. The
16	following types of signs, subject to the limitations prescribed for them, shall be the only signs
17	permitted for uses authorized as principal or conditional uses in R and RED Districts, except
18	that signs for any commercial establishments so authorized in RC Districts shall be subject to
19	the limitations of Paragraph (c) (3) below.
20	(1) One nonilluminated or indirectly illuminated nameplate for each street
21	frontage of the lot, not exceeding a height of 12 feet, and having an area not exceeding one
22	square foot in RH Districts or two square feet in RM or RED Districts.
23	
24	
25	

(2) One identifying sign for each street frontage of the lot, not exceeding a height
 of 12 feet, and meeting the following additional requirements:

- 3 (A) In RH Districts: nonilluminated or indirectly illuminated only; maximum
 4 area 12 square feet;
- 5 (B) In RM<u>, *RTO*</u> or RED Districts: maximum area eight square feet if 6 directly illuminated, and 20 square feet if nonilluminated or indirectly illuminated.

7 (C) In RTO Districts: nonilluminated or indirectly illuminated only; maximum
 8 area 12 square feet; signage related to commercial uses permitted under Sections 209.8(e) and 230 is
 9 regulated according to the provisions described in Section 230.

(3) Sale or Lease Signs. One temporary nonilluminated or indirectly illuminated 10 sale or lease sign for each street frontage of the total parcel involved, not exceeding a height 11 12 of 24 feet if freestanding and not above the roofline if attached to a building, and having an 13 area not exceeding six square feet for each lot or for each 3,000 square feet in such total parcel, whichever ratio permits the larger area, provided that no such sign shall exceed 50 14 15 square feet in area and any such sign exceeding 18 square feet in area shall be set back at 16 least 25 feet from all street property lines. Any sale or lease sign shall be removed within 17 seven days following removal of the property from the market.

- (4) <u>Construction Signs</u>. Temporary nonilluminated signs of persons and firms
 connected with work on buildings under actual construction or alteration, giving their names
 and information pertinent to the project, not exceeding a height of 12 feet, with the combined
 area of all such signs not to exceed 10 square feet for each street frontage of the project.
- 22
- 23
- 24
- 25

1	(c) Business Signs for Limited Commercial Uses. For Limited Commercial Uses, as described
2	in Section 186 of this Code, and for Limited Corner Commercial Uses, as permitted by Section 231, the
3	following controls shall apply:
4	(1) Wall Signs. One wall sign is permitted for each street frontage occupied by the use,
5	placed flat against the wall that faces such street and not located above the ground floor. Such sign
6	shall not exceed an area of one square foot for each linear foot of street frontage occupied by the
7	building or part thereof that is devoted to the commercial use or 50 square feet per street frontage,
8	whichever is less. Any such sign may be nonilluminated or indirectly illuminated.
9	(2) Window Signs. Window signs, limited to signs painted or similarly applied directly
10	on the surface of the window glass, are permitted. The total area of all window signs, as defined in
11	Section 602.1(b), shall not exceed one-quarter the area of the window on which the signs are located.
12	Such signs may be nonilluminated or indirectly illuminated.
13	(3) Projecting Signs. The number of projecting signs shall not exceed one per business.
14	The area of such sign, as defined in Section 602.1(a), shall not exceed six square feet. The height of
15	such sign shall not exceed 14 feet, or the height of the lowest residential windowsill above the
16	commercial use, whichever is lower. No part of the sign shall project more than 75 percent of the
17	horizontal distance from the street property line to the curbline, or four feet, whichever is less. Any
18	such sign may be nonilluminated or indirectly illuminated.
19	(4) Signs on Awnings. Sign copy may be located on permitted awnings in lieu of wall
20	signs and projecting signs. The area of such sign copy as defined in Section 602.1(c) shall not exceed
21	20 square feet per business. Such sign copy may be nonilluminated or indirectly illuminated.
22	
23	
24	
25	

1 (5) **Illumination.** Any illumination permitted for signs covered by this Subsection (c) 2 shall be extinguished at all times when the commercial use is not open for business.

3 (d) Signs for <u>Other</u> Nonconforming Uses. <u>Signs for any use in an R District which is</u> nonconforming under the provisions of Sections 180 through 187 of this Code, or which is given 4 5 conditional use status under said sections, shall be subject to the provisions of this Subsection (c), 6 except that any such use that would first be permitted as either a principal or a conditional use in some 7 other R District under Article 2 of this Code, other than an RC District, shall be subject to the 8 provisions of Subsection 606(b) above. Any illumination permitted for signs covered by this 9 Subsection $\frac{d}{d}$ shall be extinguished at all times when the nonconforming use is not open 10 for business.

(1) Automobile Service Stations. The following business signs are permitted 11 12 for an automobile service station. Any such signs may be nonilluminated or indirectly or 13 directly illuminated. <u>Directly illuminated signs may be illuminated only during open business hours.</u>

(A) A maximum of two oil company signs, which shall not extend *more* 14 15 than 10 feet above the roofline if attached to a building, or exceed a height of 24 feet if freestanding. The area of any such sign shall not exceed 180 square feet, and along each 16 17 street frontage all parts of such a sign or signs that are within 10 feet of the street property line 18 shall not exceed 80 square feet in area. The areas of other permanent and temporary signs as covered in Subparagraph 606(c)(d)(1)(B) below shall not be included in the calculation of 19 20 the areas specified in this Subparagraph.

21 (B) Other Permanent and Temporary Signs Customarily Incidental to the Service Station Business. No such sign shall extend above the roofline if attached to a 22 23

- 24
- 25

building, or exceed a height of 12 feet if freestanding. The area of such signs shall not exceed
20 square feet for each such sign or a total of 80 square feet for all such signs on the
premises.

4 (2) **Open Land Uses.** If there is no building with more than 50 square feet of 5 floor area involved in the use, one business sign is permitted for each street frontage 6 occupied by such use, not exceeding a height of 12 feet and having an area not exceeding 7 one square foot for each foot of such street frontage. The total area of all signs for such a use 8 shall not exceed 50 square feet. Any such sign may be nonilluminated or indirectly 9 illuminated.

(3) Other Uses. For a use not listed in Subsections Paragraph 606(c)(1) or 10 11 $606\frac{(c)(2)}{d}$ above, one business sign is permitted for each street frontage occupied by the 12 use, placed flat against the wall that faces such street and not located above the ground floor. 13 Such sign shall not exceed an area of one two square feet for each foot of street frontage 14 occupied by the building or part thereof that is devoted to the nonconforming use. The total 15 area of all signs for such a use shall not exceed 100 square feet. Any such sign may be 16 nonilluminated or indirectly illuminated. In RM, RED and RC Districts, any such sign may be 17 directly illuminated.

18 SEC. 607.1. NEIGHBORHOOD COMMERCIAL AND RESIDENTIAL-COMMERCIAL
 19 DISTRICTS.

Signs located in Neighborhood Commercial Districts shall be regulated as provided herein, except for those signs which are exempted by Section 603 of this Code or as more specifically regulated in a Special Sign District under Sections 608 et seq. In the event of

- 24
- 25

conflict between the provisions of Section 607.1 and other provisions of Article 6, the
 provisions of Section 607.1 shall prevail in Neighborhood Commercial <u>and Residential-</u>
 <u>Commercial</u> Districts, provided, however, that with respect to properties also located in the Upper
 <u>Market Special Sign District, the provisions of Section 608.16 of this Code shall prevail</u>.

In each such Special Sign District, signs, other than those signs exempted by Section 6 603 of this Code, shall be subject to the special controls in Sections 608.1 through 608.16, 7 respectively, in addition to all other or, if so expressly specified in those Sections in lieu of 8 other applicable sign provisions of this Code. In the event of inconsistency with any other 9 provision of Article 6, the most restrictive provision shall prevail unless this Code specifically 10 provides otherwise.

(a) **Purposes and Findings.** In addition to the purposes stated in Sections 101 and
 601 of this Code, the following purposes apply to Neighborhood Commercial <u>and Residential-</u>
 <u>Commercial</u> Districts. These purposes constitute findings that form a basis for regulations and
 provide guidance for their application.

(1) As Neighborhood Commercial <u>and Residential-Commercial</u> Districts change,
they need to maintain their attractiveness to <u>residents</u>, customers and potential new
businesses alike. Physical amenities and a pleasant appearance will profit both existing and
new enterprises.

(2) The character of signs and other features projecting from buildings is an
 important part of the visual appeal of a street and the general quality and economic stability of
 the area. Opportunities exist to relate these signs and projections more effectively to street
 design and building design. These regulations establish a framework that will contribute

- 24
- 25

toward a coherent appearance of Neighborhood Commercial <u>and Residential-Commercial</u>
 Districts.

3 (3) Neighborhood Commercial <u>and Residential-Commercial</u> Districts are typically
4 mixed use areas with commercial units on the ground or lower stories and residential uses on
5 upper stories. Although signs <u>and other advertising devices</u> are essential to a vital commercial
6 district, they should not be allowed to interfere with or diminish the livability of residential units
7 within a Neighborhood Commercial District or in adjacent residential districts.

8 (4) The scale of most Neighborhood Commercial <u>and Residential-Commercial</u> 9 Districts as characterized by building height, bulk, and appearance, and the width of streets 10 and sidewalks differs from that of other commercial and industrial districts. Sign sizes should 11 relate and be compatible with the surrounding district scale.

(b) Signs or Sign Features Not Permitted in NC <u>and RC</u> Districts. Roof signs as defined in Section 602.16 of this Code, wind signs as defined in Section 602.22 of this Code, and signs on canopies, as defined in Section 136.1(b) of this Code, are not permitted in NC <u>and RC</u> Districts. No sign shall have or consist of any moving, rotating, or otherwise physically animated part, or lights that give the appearance of animation by flashing, blinking, or fluctuating, except as permitted by Section 607.1(i) of this Code. In addition, all signs or sign features not otherwise specifically regulated in this Section 607.1 shall be prohibited.

(c) Identifying Signs. Identifying signs, as defined in Section 602.10, shall be
 permitted in all Neighborhood Commercial <u>and Residential-Commercial</u> Districts subject to the
 limits set forth below.

- 22
- 23
- 24
- 25

1 (1) One sign per lot shall be permitted and such sign shall not exceed 20 square 2 feet in area. The sign may be a freestanding sign, if the building is recessed from the street 3 property line, or may be a wall sign or a projecting sign. The existence of a freestanding 4 identifying sign shall preclude the erection of a freestanding business sign on the same lot. A 5 wall or projecting sign shall be mounted on the first-story level; a freestanding sign shall not 6 exceed 15 feet in height. Such sign may be nonilluminated, indirectly illuminated, or directly 7 illuminated.

8 (2) One sign identifying a shopping center or shopping mall shall be permitted 9 subject to the conditions in Paragraph (1), but shall not exceed 30 square feet in area. Any 10 sign identifying a permitted use listed in zoning categories .40 through .70 in Section 703.2(a) 11 in an NC District shall be considered a business sign and subject to Section 607.1(f) of this 12 Code. Such signs may be nonilluminated, indirectly illuminated, or directly illuminated during 13 the hours of operation of the businesses in the shopping center or shopping mall.

(d) Nameplates. One nameplate, as defined in Section 602.12 of this Code, not
exceeding an area of two square feet, shall be permitted for each noncommercial use in NC
Districts.

17 (e) **General Advertising Signs.** General advertising signs, as defined in Section 18 602.7, *shall, where permitted by the zoning controls for the individual NC districts, conform to the* 19 *requirements of this subsection* <u>are not permitted in Neighborhood Commercial and Residential</u>-20 <u>Commercial Districts, except in the Inner Sunset Neighborhood Commercial District where they are</u> 21 *not permitted, as provided for below. In NC Districts where such signs are permitted, general* 22 *advertising signs may be either a wall sign or freestanding, provided that the surface of any* 23

25

1 freestanding sign shall be parallel to and within three feet of an adjacent building wall. In either case, the building wall shall form a complete backdrop for the sign, as the sign is viewed from all points from 2 3 a street or alley from which it is legible. No general advertising sign shall be permitted to cover part or all of any windows. Any extension of the copy beyond the rectangular perimeter of the sign shall be 4 5 included in the calculation of the sign, as defined in Section 602.1(a) of this Code. 6 (1) NC-2, NCT-2, NC-S, and named NC and NCT Districts. No more than one general 7 advertising sign shall be permitted per lot or in NC-S Districts, per district. Such sign shall not exceed 8 72 square feet in area nor exceed 12 feet in height. Such sign may be either nonilluminated or 9 indirectly illuminated. 10 (2) NC-3 and NCT-3 Districts. No more than one general advertising sign not exceeding 300 square feet or two general advertising signs of 72 square feet each shall be permitted 11 12 per lot. The height of any such sign shall not exceed 24 feet, or the height of the wall to which it is 13 attached, or the height of the lowest of any residential windowsills on the wall to which it is attached, whichever is lower, if a wall sign, or the adjacent wall or the top of the adjacent wall if a freestanding 14 15 sign, whichever is lower. (A) NC-3 and NCT-3 Districts. Signs may be either nonilluminated or indirectly 16 17 illuminated. * * * * 18 (h) Special Sign Districts. Additional controls apply to certain Neighborhood 19 20 Commercial and Residential-Commercial Districts that are designated as Special Sign Districts. 21 Special Sign Districts are described within Sections 608.1 through 608.11 of this Code and with the exception of Sections 608.1, 608.2 and 608.11, their designations, locations and 22 23 24

- 24
- 25

boundaries are provided on Sectional Map SSD of the Zoning Map of the City and County of
 San Francisco.

(i) Restrictions on Illumination. Signs in Neighborhood Commercial <u>and Residential-</u>
 <u>Commercial</u> Districts shall not have nor consist of any flashing, blinking, fluctuating or
 otherwise animated light except those moving or rotating or otherwise physically animated
 parts used for rotation of barber poles and the indication of time of day and temperature, and
 in the following special districts, all specifically designated as "Special Districts for Sign
 Illumination" on Sectional Map SSD of the Zoning Map of the City and County of San
 Francisco.

10 (1) Broadway Neighborhood Commercial District. Along the main
 11 commercial frontage of Broadway between west of Columbus Avenue and Osgood Place.

12 (2) NC-3. NC-3 District along Lombard Street from Van Ness Avenue to
 13 Broderick Street.

14 (3) Notwithstanding the type of signs permissible under subparagraph (i), a
 15 video sign is prohibited in the districts described in subparagraphs (1) and (2).

(j) Other Sign Requirements. Within Neighborhood Commercial <u>and Residential-</u>
 <u>Commercial</u> Districts, the following additional requirements shall apply:

(1) Public Areas. No sign shall be placed upon any public street, alley, sidewalk, public
 plaza or right-of-way, or in any portion of a transit system, except such projecting signs as are
 otherwise permitted by this Code and signs, structures, and features as are specifically approved by the
 appropriate public authorities under applicable laws and regulations not inconsistent with this Code
 and under such conditions as may be imposed by such authorities.

- 24
- 25

1 (2) Maintenance. Every sign pertaining to an active establishment shall be adequately maintained in its appearance. When the activity for which the business sign has been posted has ceased 2 3 operation for more than 90 days within the Chinatown Mixed Use Districts, all signs pertaining to that business activity shall be removed after that time. 4 5 (3) (1) **Temporary Signs.** The provisions of Section 607.1(g) of this Code shall 6 apply. (4) (2) Special Standards for Automotive Gas and Service Stations. The 7 8 provisions of Section 607.1(f)(4) of this Code shall apply. SEC. 607.3. VAN NESS SPECIAL SIGN DISTRICT. 9 10 (a) General. Signs located within the Van Ness Special Use District, with the exception of the Civic Center Special Sign District as shown in Sectional Map SSD, shall be regulated by the provisions 11 12 of Article 6 and those set forth below, except for those signs which are exempt pursuant to Section 603. 13 In the event of conflict between the provisions of this Section and those of Article 6, the provisions of 14 this Section shall prevail in the Van Ness Special Use District. 15 (b) Purposes. In addition to the purposes stated in Sections 101 and 601 of this Code, the following purposes apply to the Van Ness Special Use District. These purposes constitute findings that 16 17 form a basis for regulations and provide guidance for their application. 18 (1) As Van Ness Avenue changes from an automotive oriented area to a mixed-use, 19 predominantly residential district, it needs to maintain its attractiveness to business customers and 20 residents alike. Physical amenities and a pleasant appearance will benefit both existing and new 21 enterprises. 22 23 24 25

1	(2) The character of signs and other features projecting from buildings is an important
2	part of the visual appeal of a street and the general quality and economic stability of the area.
3	Opportunities exist to relate these signs and projections more effectively to street design and building
4	design. These regulations establish a framework that will contribute toward a coherent appearance of
5	the Van Ness Special Use District.
6	(3) The Van Ness Special Use District is intended to be a mixed-use area with
7	commercial units on the ground or lower stories and residential uses on upper stories. Although signs
8	and other advertising devices are essential to a vital commercial district, they should not be allowed to
9	interfere with or diminish the livability of residential units within the Van Ness Special Use District or
10	in adjacent residential districts.
11	(4) The scale of the Van Ness Special Use District as characterized by building height,
12	bulk, and appearance, and by the width of streets and sidewalks, differs from that of other commercial
13	and industrial districts. Sign sizes should relate and be compatible with the surrounding district scale.
14	(c) Controls.
15	(1) Signs or Sign Features Not Permitted in the Van Ness Special Use District. Roof
16	signs as defined in Section 602.16 are not permitted.
17	(2) Identifying Signs. Identifying signs, as defined in Section 602.10, shall be permitted
18	in the Van Ness Special Use District subject to the limits set forth below.
19	(A) An identifying sign shall not exceed 20 square feet in area. The sign may be a
20	wall sign or a projecting sign. A wall sign or projecting sign shall be mounted at or below the level of
21	the lowest residential windowsill or 25 feet, whichever is lower. Such sign may be nonilluminated,
22	indirectly illuminated, or directly illuminated. For the purposes of this Section, "wall signs" shall be
23	
24	
25	

defined as signs placed flat against a building wall with its copy parallel to the wall to which it is attached and not protruding more than the thickness of the sign cabinet.

3 (B) One name plate, as defined in Section 602.12, not exceeding an area of six
 4 square feet, shall be permitted for each resident and occupant of the building.

5 (3) General Advertising Signs. General advertising signs, as defined in Section 602.7, shall be permitted in the Van Ness Special Use Districts as provided below. General advertising signs 6 7 may be either a wall sign or a freestanding sign, provided that the surface of any freestanding sign 8 shall be parallel to and within three feet of an adjacent building wall. The building wall shall form a 9 complete backdrop for the wall sign, as the sign is viewed from those points on a street or alley from 10 which it is legible. Signs painted directly on a building wall shall be considered general advertising signs for the purposes of this Section. No general advertising sign shall be permitted to cover part or 11 12 all of any window. No more than one general advertising sign of 300 square feet or two general 13 advertising signs of 72 square feet each shall be permitted per lot. The height of any such sign shall not exceed 36 feet, or the height of the wall to which it is attached or before which it is placed, or the 14 height of the lowest residential windowsill located on the wall to which the sign is attached or before 15 16 which it is placed, whichever is lowest. Signs may be either non-illuminated, directly or indirectly illuminated. All general advertising signs shall conform to the provisions of Section 5408 of the 17 18 California Business and Professions Code, including the requirement that no advertising display shall be placed within 100 feet from another advertising display on the same side of Van Ness Avenue. 19 20 (4) Business Signs. Business signs, as defined in Section 602.3, shall be permitted

- 21
- subject to the following restrictions:
- 22
- 23
- 24
- 25

1	(A) Window Signs. The total area of any window sign, as defined in Section
2	602.1(b), shall not exceed 1/3 the area of the window on or in which the sign is located. Such signs may
3	be nonilluminated, indirectly illuminated, or directly illuminated. For purposes of this Section,
4	"window signs" shall be defined as signs placed directly on the surface of the glass inside the building.
5	(B) Wall Signs. The area of any wall sign shall not exceed three square feet per
6	foot of street frontage occupied by the building on which the sign is located. The height of any wall sign
7	shall not exceed 45 feet, or the height of the wall to which it is attached, or the height of the lowest of
8	any residential windowsill on the wall to which the sign is attached, whichever is lower. Such signs may
9	be nonilluminated, indirectly, or directly illuminated.
10	(C) Projecting Signs. The area of any projecting sign shall not exceed 36 square
11	feet. The height of the sign shall not exceed 24 feet, or the height of the wall to which it is attached, or
12	the height of the lowest of any residential windowsill on the wall to which the sign is attached,
13	whichever is lowest. No part of the sign shall project more than six feet from the property line. Such
14	signs may be nonilluminated, indirectly, or directly illuminated.
15	(D) Signs on Awnings and Marquees. Sign copy may be located on permitted
16	awnings and marquees in lieu of projecting signs. The area of such sign copy shall not exceed 60
17	square feet. Such sign copy may be nonilluminated, indirectly illuminated or directly illuminated.
18	(E) Freestanding Signs and Sign Towers. Freestanding signs and sign towers
19	shall not be permitted in the Van Ness Special Sign District except as provided in Section $606(c)(1)$.
20	(F) Automotive Gas and Service Stations. For automotive gas and service
21	stations, only the following signs are permitted:
22	
23	
24	
25	

(i) A maximum of two oil company signs, which shall not extend more

2	than 10 feet above the roof line if attached to a building, or exceed 24 feet in height if freestanding. The
3	area of any such sign shall not exceed 180 square feet. Along each street frontage, all parts of such a
4	sign or signs that are within 10 feet of the street property line shall not exceed 80 square feet in area.
5	No such sign shall project more than five feet beyond any property line. The areas of other permanent
6	and temporary signs as covered in Subparagraph (ii) below shall not be included in the calculation of
7	the areas specified in this Subsection.
8	(ii) Other permanent and temporary signs customarily incidental to the
9	service station business, not to exceed 30 square feet in area for each such sign or a total of 180 square
10	feet for all such signs on the premises. No such sign shall extend above the roof line if attached to a
11	building, or in any case project beyond any street property line or building setback line.
12	(5) Temporary Signs. Temporary signs permitted in the Van Ness Special Use District
13	are sale or lease signs as defined in Section 602.17 and construction signs giving the names of persons
14	and firms connected with work on buildings under actual construction or alteration and information
15	pertinent to the project. One sign per lot not exceeding 50 square feet shall be permitted and conform
16	to all regulations as set forth in Section 607(f). All temporary signs shall be promptly removed upon
17	removal of the property from the market or completion of the construction activity.
18	(6) Maintenance and Removal of Signs. Every business and identifying sign shall be
19	adequately maintained in its appearance, or else removed or obscured. When the business, service,
20	industry, use or activity for which a business sign or identifying sign has been erected has ceased
21	operation on the premises, all such signs pertaining to such establishment shall be removed or
22	obscured within 180 days.
23	
24	
25	

1

1	(7) Additional Controls. Additional sign controls apply to certain areas of the Van Ness
2	Special Use District designated as Special Sign Districts. Special Sign Districts are described within
3	Sections 608.1 through 608.11 of this Code and, with the exception of Sections 608.1, 608.2 and
4	608.11, their designations, locations and boundaries are provided on Sectional Map SSD of the Zoning
5	Map of the City and County of San Francisco.
6	(8) Automotive sales and service signs within the Automotive Special Use District which
7	have all required permits but which do not comply with the controls for new signs established in
8	Section 607.3 of this Code shall be permitted to remain as nonconforming uses and shall be permitted
9	to modify the signage text to describe new automobile ownerships and dealerships that may occur from
10	time to time.
11	(d) Landmark Buildings. Notwithstanding any other provision of this Code to the contrary, any
12	sign which is presently located upon or was once located upon a structure within the Van Ness Special
13	Use District which is designated a landmark under Section 1004 may be replaced and/or restored
14	subject to the limits set forth below.
15	(1) The sign may not exceed the size, shape and number of the sign(s) being replaced
16	and/or restored.
17	(2) The sign may be a wall, projecting, or freestanding sign.
18	(3) The height of the sign may not exceed 80 feet from the sidewalk elevation.
19	(4) The sign must be in the same location of the sign being replaced and/or restored.
20	(5) The sign may not be located on the roof.
21	(6) The sign may not cover or partially block any window.
22	(7) The light of the sign may not be flashing, intermittent, or moving.
23	
24	
25	

1	(8) The features of the sign including size, shape and illumination must be reviewed and
2	approved in accordance with the procedures for the application of a Certificate of Appropriateness
3	under Section 1006 of this Code and subject to the discretion of the City Planning Commission. Both
4	the Landmark Preservation Advisory Board and the City Planning Commission have the authority to
5	modify any features of the sign in order to preserve the historical nature of the building.
6	SEC. 607.4. NORTH OF MARKET RESIDENTIAL SPECIAL USE DISTRICT.
7	Signs located in the RC-4 portion of the North of Market Residential Special Use District shall
8	be regulated as provided herein, except for those signs which are exempted by Section 603 of this Code.
9	(a) Business Signs. Business signs, as defined in Section 602.3, shall be permitted subject to the
10	regulations set forth below:
11	(1) Window Signs. The total area of all window signs, as defined in Section 602.1(b),
12	shall not exceed 1/3 of the area of the window on or in which the signs are located. Such signs may be
13	nonilluminated, indirectly illuminated, or directly illuminated.
14	(2) Wall Signs. The area of all wall signs shall not exceed three square feet per foot of
15	street frontage occupied by the use measured along the wall to which the signs are attached, or 150
16	square feet for each street frontage, whichever is less. The height of any wall sign shall not exceed 24
17	feet, or the height of the wall to which it is attached, or the height of the lowest of any residential
18	windowsill on the wall to which the sign is attached, whichever is lower. Such signs may be
19	nonilluminated, indirectly, or directly illuminated.
20	(3) Projecting Signs. The number of projecting signs shall not exceed one per business.
21	The area of such sign, as defined in Section 602.1(a), shall not exceed 32 square feet. The height of the
22	sign shall not exceed 24 feet, or the height of the wall to which it is attached, or the height of the lowest
23	
24	
25	

1 of any residential windowsill on the wall to which the sign is attached, whichever is lower. No part of 2 the sign shall project more than 75 percent of the horizontal distance from the street property line to 3 the curbline, or six feet, six inches, whichever is less. Such signs may be nonilluminated, indirectly, or directly illuminated. 4 5 (4) Sign Copy on Awnings and Marquees. Sign copy may be located on permitted 6 awnings or marquees in lieu of projecting signs. The area of such sign copy, as defined in Section 7 602.1(c), shall not exceed 40 square feet. Such sign copy may be nonilluminated, or indirectly 8 illuminated. 9 (5) Freestanding Signs and Sign Towers. With the exception of automotive service 10 station signs, which are permitted subject to the provisions of Section 606(c)(1) of this Code, one freestanding sign or sign tower per lot shall be permitted in lieu of a projecting sign if the building or 11 12 buildings are recessed from the street property line. The existence of a freestanding business sign shall 13 preclude the erection of a freestanding identifying sign on the same lot. The area of such freestanding sign or sign tower, as defined in Section 602.1(a), shall not exceed 30 square feet, nor shall the height 14 15 of the sign exceed 24 feet. No part of the sign shall project more than 75 percent of the horizontal 16 distance from the street property line to the curbline, or six feet, whichever is less. Such signs may be 17 nonilluminated or indirectly illuminated, or during business hours, may be directly illuminated. 18 (b) Nameplates. One nameplate, as defined in Section 602.12 of this Code, not exceeding an area of two square feet, shall be permitted for each non-commercial use. 19 20 (c) Identifying Signs. Identifying signs, as defined in Section 602.10, shall be permitted subject 21 to the following regulations: 22 23 24 25

1	(1) One sign per lot shall be permitted and such sign shall not exceed 20 square feet in
2	area. The sign may be a freestanding sign, if the building is recessed from the street property line, or
3	may be a wall sign or a projecting sign. The existence of a freestanding identifying sign shall preclude
4	the erection of a freestanding business sign on the same lot. A wall or projecting sign shall be mounted
5	on the first-story level; a freestanding sign shall not exceed 15 feet in height. Such sign may be
6	nonilluminated, indirectly illuminated, or directly illuminated.
7	(d) Signs or Sign Features Not Permitted in the North of Market Residential Special Use
8	District. Roof signs as defined in Section 602.16 of this Code, wind signs as defined in Section 602.22
9	of this Code and general advertising signs as defined in Section 602.7 are not permitted. In addition, no
10	sign shall have or consist of any moving, rotating, or otherwise physically animated part or any lights
11	that give the appearance of animation by flashing, blinking or fluctuating. All signs or sign features not
12	otherwise specifically regulated in this Section shall be prohibited.
13	SEC. 608.10. ON AND NEAR MARKET STREET FROM THE CENTRAL SKYWAY OVERPASS
14	TO DIAMOND STREET.
15	There shall be a special sign district known as the Upper Market Special Sign District in the
16	vicinity of Market Street from the Central Skyway overpass to Diamond Street as designated on
17	Sectional Map SSD of the Zoning Map of the City and County of San Francisco. The original copy of
18	said Sectional Map with this Special Sign District indicated thereon is on file with the Clerk of the
19	Board of Supervisors under File No. 324-76-2. With respect to said Special Sign District, the following
20	regulations shall apply:
21	
22	
23	
24	
25	

(a) Purposes and Findings. In addition to the purposes stated in Sections 101 and 601 of this
 Code, the following purposes apply to the Upper Market Special Sign District. These purposes
 constitute findings that form a basis for these regulations and provide guidance for their application.

- (1) In November 1962, the electorate of San Francisco voted approval of an investment 4 5 in a City and regional rapid transit system that will runs beneath Market Street, including a city 6 subway along Upper Market. In June 1968, the electorate approved a bonded indebtedness of 7 \$24,500,000, including payment for reconstruction and improvement of Market Street from the Central 8 Skyway overpass to the vicinity of Castro Street. The street is being rebuilt at public expense, with 9 special paving, furnishings and landscaping. When rebuilt, this portion of Market Street will have 10 heavy concentrations of pedestrians, and will increase in importance as a transit and shopping corridor. It is a purpose of the Upper Market Special Sign District to further this public endeavor. 11
- (2) As the street is rebuilt, the area is attracting and will continue to attract investments,
 development and design efforts in reliance upon the promise of a street of high quality. Both existing
 and new enterprises will be strengthened by the high standards of their environment and by the joint
 efforts of owners and business people.
- 16 (3) The character of signs along the street and of other features projecting from
 17 buildings is especially significant to street appearance and to the general quality and economic
 18 stability of the area. Opportunities exist to relate these signs and projections more effectively to the
 19 street design and to the design of buildings, and it is a purpose of these regulations to set a framework
 20 that will contribute toward those ends.
- (4) The standards established by these regulations are reasonable standards related to
 the unique nature of the Upper Market area and to its present and future needs. Where removal or
 23
- 24
- ~-
- 25

1	alteration of existing signs is required, the periods for removal or alteration allow adequate time for		
2	amortization of the signs, consistent with other improvements along the street. The removal or		
3	alteration will help to promote equality among establishments, adding greater significance to the		
4	improvement efforts.		
5	(5) The standards established by these regulations are deemed to be minimum		
6	requirements, forming a basic framework for development and remodeling. They are not intended in		
7	any way to preclude further design refinement or review by individuals or duly constituted		
8	organizations which might consider more restrictive requirements as to any aspects limited herein, or		
9	as to additional aspects such as materials, color, graphics, types of representation, relationship of		
10	signs to one another and to architectural features, or the general quality of design. It is anticipated that		
11	private efforts along such lines will and should be made for the further improvement of the Upper		
12	Market area.		
13	(b) General Advertising Signs. Except as specified in Subsection 608.10(f) below:		
14	(1) No general advertising sign shall be permitted at any location within said Special		
15	Sign District; and		
16	(2) No general advertising sign shall be located within 200 feet of said Special Sign		
17	District, if any portion of a face of such sign would be visible from any point on a street, alley or plaza		
18	within the Special Sign District.		
19	(c) Roof Signs. Notwithstanding the exceptions stated in Subsection 607(b) of this Code, no roof		
20	sign shall be permitted within said Special Sign District.		
21	(d) Projection of Signs and Other Features. Within said Special Sign District:		
22			
23			
24			
25			

1	(1) No projection shall exceed a horizontal distance of six feet beyond any street	
2	property line. This limitation shall apply to signs and to all other features including but not limited to	
3	marquees, awnings and canopies, with the sole exception of flagpoles for flags of any nation or	
4	political subdivision.	
5	(2) Projecting signs for each establishment shall be limited to one sign on each street	
6	frontage occupied by the establishment, in addition to any signs that are placed flat upon or otherwise	
7	integrated in the design of marquees and awnings.	
8	(e) Height and Extension Above Roofline. Within said Special Sign District, all of the	
9	following limitations shall apply:	
10	(1) Notwithstanding the exceptions stated in Subsection 607(g) of this Code, no sign	
11	attached to a building shall extend or be located above the roofline of the building to which it is	
12	attached.	
13	(2) A projecting sign attached to a building with lettering or other inscription arranged	
14	in a vertical manner shall have a maximum height of 50 feet or the roofline of the building to which it is	
15	attached, whichever is the lesser.	
16	(3) Except as provided in Paragraph 608.10(e)(5) below, all other signs attached to a	
17	building shall be located no higher than the windowsill level of the lowest story (if any) that has a	
18	window or windows on the building facade on which the signs are placed, exclusive of the ground story	
19	and mezzanine, provided that no such sign shall in any case exceed a height of 50 feet or the roofline of	
20	the building to which it is attached, whichever is the lesser.	
21		
22		
23		
24		
25		

1

(4) In addition, except as provided in Paragraph 608.10(e)(5) below, uniformity of

height shall be maintained in both the upper and lower edges of signs placed flat upon or essentially parallel to each facade of a single building.

.

4 (5) As to the requirements of Paragraphs 608.10(e)(3) and (4) above, deviation from the
5 requirements may be permitted to the extent an alternative placement of signs is made necessary by the
6 location of arches, entrances and other architectural features, as determined by the Zoning
7 Administrator, or for the purpose of installing special lighting effects and temporary holiday
8 decorations.

9

(6) The maximum height for freestanding signs shall be 24 feet.

(f) Public Areas. No sign or other structure or feature shall be placed upon any public street,
 alley or public plaza, or in any portion of a transit system, except such signs, structures and features as

12 *are specifically approved by the appropriate public authorities under applicable laws and regulations*

13 *not inconsistent with this Code and under such conditions as may be imposed by such authorities.*

14 *o the extent an alternative placement of signs is made necessary by the location of arches, entrances*

15 and other architectural features, as determined by the Zoning Administrator, or for the purpose of

16 *installing special lighting effects and temporary holiday decorations.*

17

(6) The maximum height for freestanding signs shall be 24 feet.

(f) Public Areas. No sign or other structure or feature shall be placed upon any public street,
 alley or public plaza, or in any portion of a transit system, except such signs, structures and features as
 are specifically approved by the appropriate public authorities under applicable laws and regulations

- 21 *not inconsistent with this Code and under such conditions as may be imposed by such authorities.*
- 22
- 23
- 24

25

1 Section 7. Article 7 of the Planning Code is hereby amended by adding Section 701.3 2 and amending Section 799, to read as follows:

- 3 SEC. 701.3. REFERENCES TO ARTICLES 1 & 2 (TEMPORARY).
- Articles 1 and 2 of this Code are in the process of a significant reorganization. As a result, 4
- 5 some references to Articles 1 and 2 have not yet been modified. The following references in this
- 6 Section of the Code are amended as follows:
- 7 102.8 shall refer to Section 102, Family
- 8 102.9 shall refer to Section 102, Gross Floor Area Ratio
- 9 102.10 shall refer to Section 102, Occupied Floor Area
- 102.11 shall refer to Section 102, Floor Area Ratio 10
- 102.12, shall refer to Section 102, Height (of a building) 11
- 102.18, shall refer to Section 102, One Ownership 12
- 13 102.35(a), shall refer to Section 102, Neighborhood Agriculture
- 14 102.35 (b) shall refer to Section 102, Large Scale Urban Agriculture.
- 15 Any other discrepancy between an Article 1 or 2 references in this Section of the Code and the
- 16 actual or intended reference shall be arbitrated by the Zoning Administrator on a case-by-case basis.

SEC. 799. OTHER APPLICABLE SECTIONS OF THE PLANNING CODE. 17

- 18 Reference should be made to other sections which also apply to Neighborhood
- Commercial Districts. These sections and their titles are listed below. 19
- * * * * 20
- 21 **General Provisions**
- Section 101 22 Purposes
- 23

- 24

25

1	Section 101.1	General Plan Consistency and Implementation
2	Section 109	Severability
3	Definitions	
4	Sections 102-102.25	Definitions
5	* * * *	
6	Uses	
7	Section 201	Classes of Use Districts
8	Section 202	Uses Permitted by This Code
9	Section 202.1	Zoning Control Tables
10	Section 202.2	Operating Conditions
11	Section 202.3	Limitation on Change in Use or Demolition of General Grocery Store Use
12	Section 202.4	Limitation on Change in Use or Demolition of Movie Theater Use
13	Section 202.5	Conversion of Automotive Service Stations
14	Section 202.6	Live/Work Units
15	Section 203	Effect on Certain Public Services
16	Section 204	Accessory Uses, General
17	Section 204.1	Accessory Uses for Dwellings in All R and NC Districts
18	Section 204.4	Dwelling Units Accessory to Other Uses
19	Section 204.5	Parking and Loading as Accessory Uses
20	Section 205	Temporary Uses, General
21	Section 205.1	Temporary Uses, Sixty-day Limit
22	Section 205.2	Temporary Uses, Two-year Limit
23		
24		

- 24
- 25

1	Section 207.1	Rules for Calculation of Dwelling Unit Densities		
2	Section 207.4	Density of Dwelling Units in Neighborhood Commercial Districts		
3	Section 208	Density Limitations for Group Housing		
4	Section <u>211</u> 234	<u>P (Public) Districts</u>		
5	Section <u>211.1 234.1</u>	Principal Uses Permitted, P Districts		
6	Section 211.2 234.2	Conditional Uses, P Districts		
7	Section 235	Special Use Districts		
8	* * * *			
9				
10	Section 8. Article	Section 8. Article 8 of the Planning Code is hereby amended by adding Section 801.2		
11	and amending Sections	and amending Sections 803.5 and 899, to read as follows:		
12	SEC. 801.2. REFERENC	SEC. 801.2. REFERENCES TO ARTICLES 1 & 2 (TEMPORARY).		
13	Articles 1 and 2 of this Code are in the process of a significant reorganization. As a result, some			
14	references to Articles 1 an	d 2 have not yet been modified. The following references in this Section of		
15	the Code are amended as f	<u>Collows:</u>		
16	<u>102.8 shall refer to</u>	Section 102, Family		
17	<u>102.9 shall refer to</u>	102.9 shall refer to Section 102, Gross Floor Area Ratio		
18	<u>102.10 shall refer to</u>	102.10 shall refer to Section 102, Occupied Floor Area		
19	<u>102.11 shall refer to</u>	102.11 shall refer to Section 102, Floor Area Ratio		
20	102.12, shall refer to Section 102, Height (of a building)			
21	102.18, shall refer to Section 102, One Ownership			
22	<u>102.35(a), shall ref</u>	fer to Section 102, Neighborhood Agriculture		
23				
24				
25				

1 102.35 (b) shall refer to Section 102, Large Scale Urban Agriculture. 209.5(a) & (b) shall refer to Section 102, Entertainment and Recreation, Non-Commercial 2 3 209.9(f) and (g) shall refer to Section 102, Live/Work Unit 221(c) shall refer to Section 102, Community Facility 4 5 221(d) shall refer to Section 102, Arts Activities. 6 221(f) shall refer to Section 102, Entertainment, General 224 shall refer to Section 102, Animal Hospital, Cat Boarding, and Kennel 7 225 shall refer to Section 102, Storage Yard, Wholesale Sales, and Wholesale Storage 8 9 226 shall refer to Section 102, Industrial Use 227(a) shall refer to Section 102, Greenhouse. 10 11 227(c) shall refer to Section 102, Mortuary 227(h) shall refer to Section 102, Commercial Wireless Telecommunication Facility 12 13 Any other discrepancy between an Article 1 or 2 references in this Section of the Code and the actual or intended reference shall be arbitrated by the Zoning Administrator on a case-by-case basis. 14 SEC. 803.5. GOOD NEIGHBOR POLICIES GOVERNING USES IN MIXED USE 15 DISTRICTS. 16 17 (a) Eating and Drinking Uses Bars and Restaurants in the Eastern Neighborhoods Mixed 18 Use Districts and South of Market Mixed Use Districts. Within the Eastern Neighborhoods Mixed 19 Use Districts and South of Market Mixed Use Districts, the Operating Conditions of Section 202.2(a) 20 shall apply to all Eating and Drinking Uses. bars and restaurants, permitted pursuant to Sections 813 21 through 818, and 840 through 843 of this Code, shall not be allowed except on conditions which, in the 22 23 24 25

1	judgment of the City agen	ncy, board or commission which last exercises jurisdiction to apply this Code	
2	to a proposed such use, are reasonably calculated to insure that:		
3	(1) the quiet, safety and cleanliness of the premises and its adjacent area are		
4	maintained;		
5	(2) adeque	tte off-street parking is provided, for which purpose the agency, board or	
6	commission may require parking in excess of that required under the provisions of Section 150(c) of		
7	this Code and may include participation in a South of Market Parking Management Program if and		
8	when such a program exists ;		
9	(3) proper	and adequate storage and disposal of debris and garbage is provided;	
10	(4) noise c	und odors are contained within the premises so as not to be a nuisance to	
11	neighbors; and		
12	(5) sufficie	ent toilet facilities are made accessible to patrons, including persons waiting	
13	to enter the establishment.		
14	* * * *		
15	SEC. 899. OTHER AF	PLICABLE SECTIONS OF THE PLANNING CODE.	
16	Certain sections of the	Planning Code in Articles other than this Article also apply to Mixed	
17	Use Districts. Such sections and their titles are listed below. The following listing is set forth		
18	for convenience; in the event of any omission of a provision, that provision shall nevertheless		
19	still apply.		
20	General Provisions		
21	Section 101	Purposes	
22	Section 101.1	General Plan Consistency and Implementation	
23			
24			
25			

1	Section 109	Severability
2	Definitions	
3	Sections 102-102.28	Definitions
4	* * * *	
5	Parking	
6	Section 150	Off-Street Parking and Loading Requirements
7	Section 151 1	Schedule of Permitted Required Off-Street Parking Spaces in
8	Section 151 <u>.1</u>	Specified Districts
9	Section 152	Schedule of Required Off-Street Freight Loading Spaces
10	Section 153	Rules for Calculation of Required Spaces
11	Section 154	Minimum Dimensions for Required Off-Street Parking and Loading
12	Section 134	Spaces
13	Section 155	General Standards as to Location and Arrangement of Off-Street
14		Parking and Loading Spaces
15	Sections 155.1 to 155.5	Bicycle Parking Requirements
16	Section 156	Parking Lots
17	Section 157	Conditional Use Applications for Parking Exceeding Accessory
18		Amounts
19		
20	Section 159	Required Off-Street Parking Not on the Same Lot as Structure or
21		Use Served
22	Section 160	Collective Provision and Joint Use of Required Off-Street Parking
23		
24		
25		

1	Section 161	Exemptions from Off-Street Parking, Freight Loading
2	Section 163	Transportation Management Programs
3	* * * *	
4	Uses	
5	Section 201	Classes of Use Districts
6	Section 202	Uses Permitted By This Code
7	<u>Section 202.1</u>	Zoning Control Tables
8	Section 202.2	<u>Operating Conditions</u>
9	Section 202.3	Limitation on Change in Use or Demolition of General Grocery Store
10		<u>Use</u>
11	Section 202.4	Limitation on Change in Use or Demolition of Movie Theater Use
12	Section 202.5	Conversion of Automotive Service Stations
13	Section 202.6	Live/Work Units
14	Section 203	Effect on Certain Public Services
15	Section 204	Accessory Uses, General
16	Section 204.1	Accessory Uses for Dwellings in All Districts
17	Section 204.4	Dwelling Units Accessory to Other Uses
18	Section 204.5	Parking and Loading as Accessory Uses
19	Sections 205-205.3	Temporary Uses
20	Section 207.1	Rules for Calculation of Dwelling Unit Densities
21	Section 207.5	Density of Dwelling Units in Mixed Use Districts
22	Section 208	Density Limitations for Group Housing
23		
24		

25

1	Section 233	Live/Work Units	
2	Section 211.2 234.2	Conditional Uses, P Districts	
3	Section 235	Special Use Districts	
4	* * * *		
5			
6	Section 9. Effective I	Date. This ordinance shall become effective 30 days after	
7	enactment. Enactment occurs when the Mayor signs the ordinance, the Mayor returns the		
8	ordinance unsigned or does not sign the ordinance within ten days of receiving it, or the Board		
9	of Supervisors overrides the Mayor's veto of the ordinance.		
10			
11	Section 10. Scope or	f Ordinance. In enacting this ordinance, the Board of Supervisors	
12	intends to amend only those words, phrases, paragraphs, subsections, sections, articles,		
13	numbers, punctuation marks, charts, diagrams, or any other constituent parts of the Municipal		
14	Code that are explicitly shown in this ordinance as additions, deletions, Board amendment		
15	additions, and Board amendment deletions in accordance with the "Note" that appears under		
16	the official title of the ordinance.		
17			
18	APPROVED AS TO FORM:		
19	DENNIS J. HERRERA, City Attorney		
20	By:		
21	JUDITH A. BOYAJIA Deputy City Attorney	Ν	
22	n:\legana\as2015\1400338\00987255.doc		
23			
24			
25			