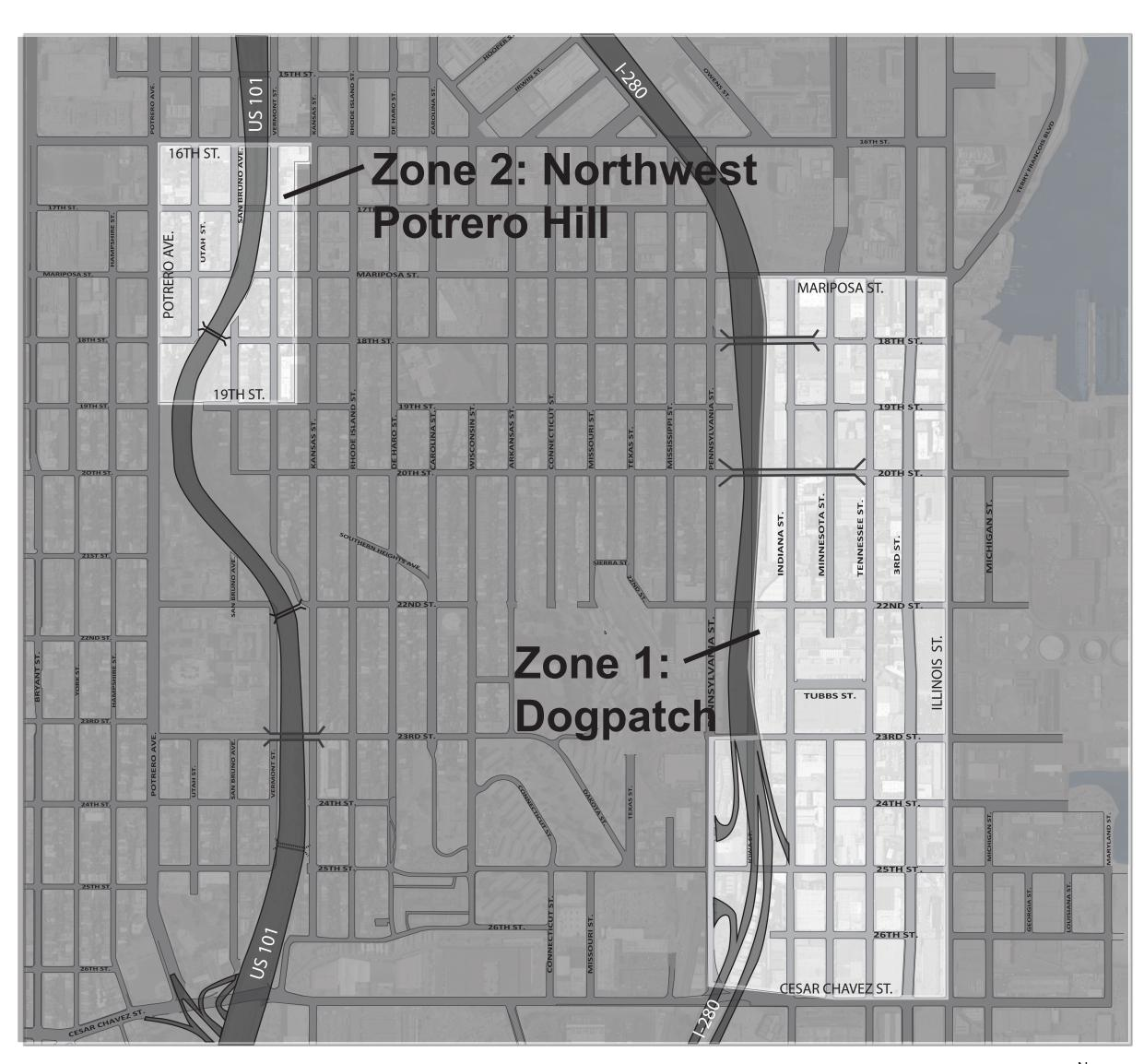
PROPOSED BOUNDARIES OF DOGPATCH AND NORTHWEST POTRERO HILL GREEN BENEFIT DISTRICT SAN FRANCISCO, STATE OF CALIFORNIA SHEET 1 OF 4

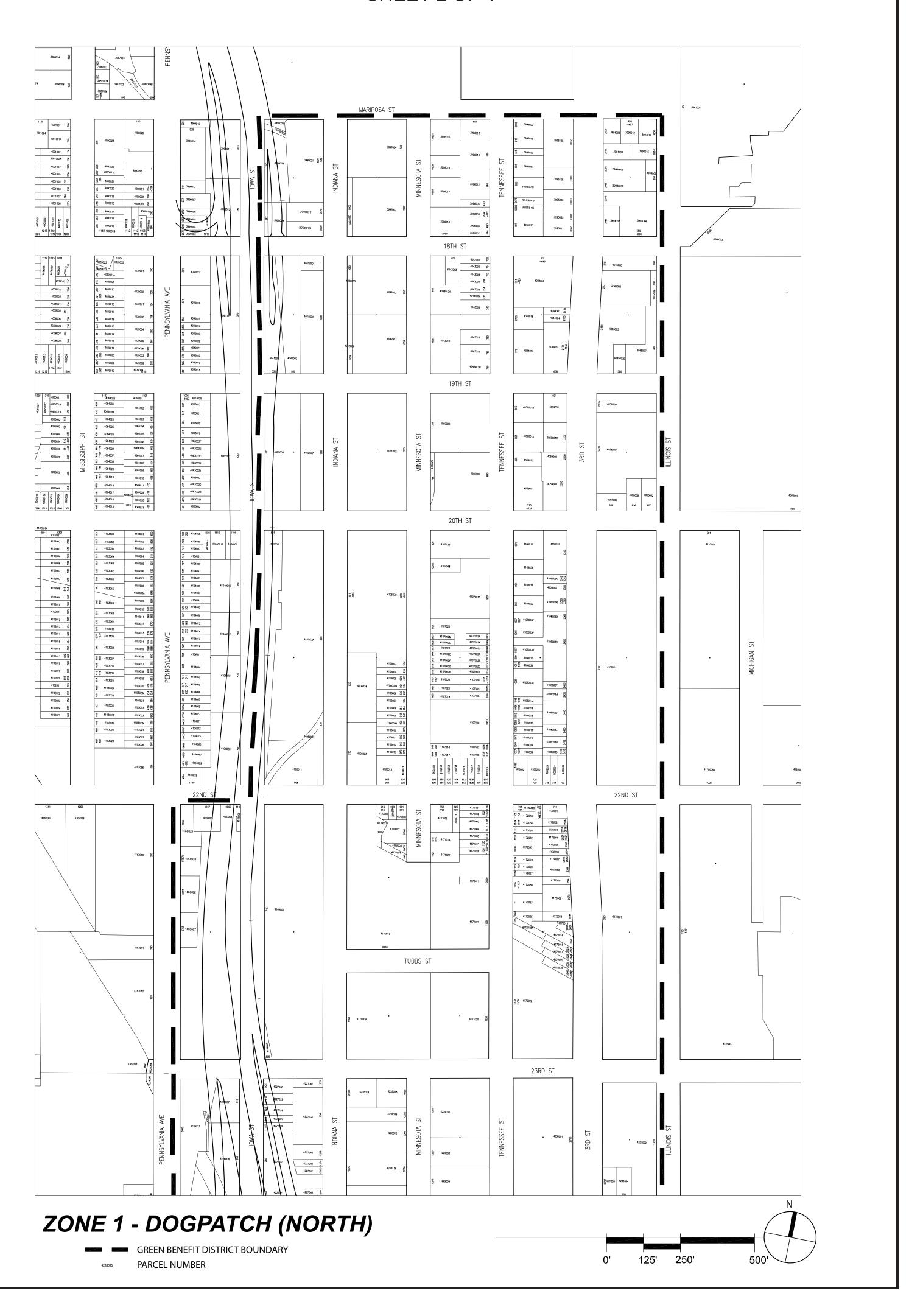


A Property-Based Special Assessment District
Proposed in the City and County of San Francisco, State of California,
Under Part 7 of the California Streets and Highways Code
("Property and Business Improvement District Law of 1994," §§36600 et seq.)
and Article 15A of the San Francisco Business and Tax Regulations Code

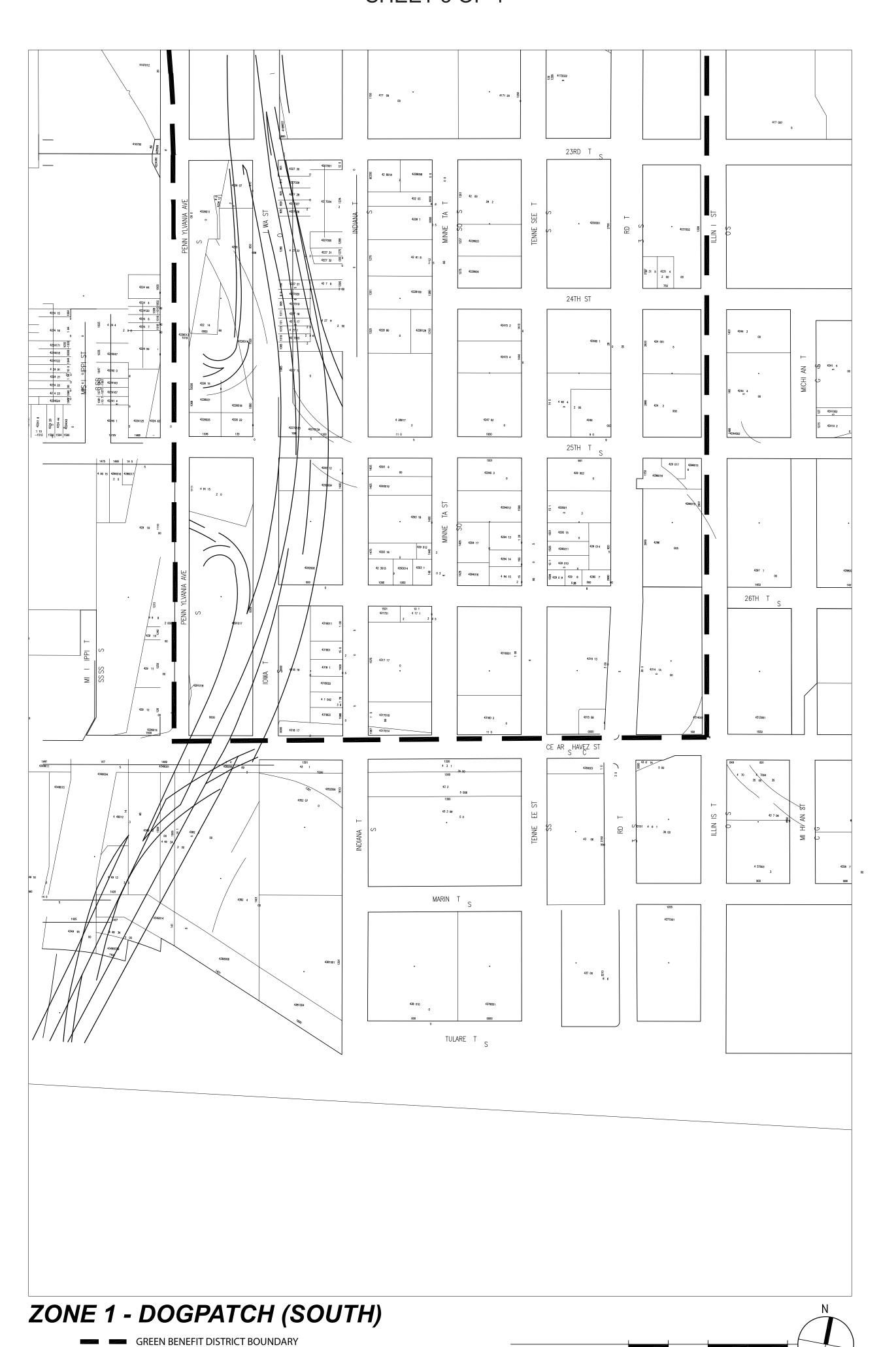
ANGE	LA CALV	TLLO, CLE	ERK OF T	HE BOARD	OF SUPERVISO	RS,
	CIT	Y AND CO	UNTY OI	F SAN FRA	NCISCO	
	_				SHOWING THE	
PROP	OSED BO	UNDARIE	S OF THE	DOGPATC	H AND NORTHW	EST
POTR	ERO HILL	L GREEN E	ENEFIT I	DISTRICT (OF THE CITY AN	D
COUN	TY OF SA	AN FRANC	CISCO, ST	ATE OF CA	LIFORNIA, WAS	
APPR	OVED BY	THE SAN	FRANCIS	SCO BOAR	D OF SUPERVISO)RS A
					_ DAY OF	,
20	, BY ITS	S RESOLU'	TION NO	•	·	
FILED	THIS	DAY (OF	, 20	, AT THE HOU	R
OF	O'CI	LOCK	MIN	IN BOOK _	OF MA	APS
OF AS	SESSMEN	NT AND CO	OMMUNI	TY FACILI	ΓΙΕS DISTRICTS	AT
PAGE	, IN	N THE OFF	FICE OF T	THE COUNT	ΓY RECORDER IN	1 THE
COLIN	TVOECA	NI ED ANC	TO CODI	ATE OF CA	LIFORNIA.	



PROPOSED BOUNDARIES OF DOGPATCH AND NORTHWEST POTRERO HILL GREEN BENEFIT DISTRICT SAN FRANCISCO, STATE OF CALIFORNIA SHEET 2 OF 4



PROPOSED BOUNDARIES OF DOGPATCH AND NORTHWEST POTRERO HILL GREEN BENEFIT DISTRICT SAN FRANCISCO, STATE OF CALIFORNIA SHEET 3 OF 4



125'

250'

PARCEL NUMBER

PROPOSED BOUNDARIES OF DOGPATCH AND NORTHWEST POTRERO HILL GREEN BENEFIT DISTRICT SAN FRANCISCO, STATE OF CALIFORNIA SHEET 4 OF 4

