File No. <u>150827</u>	·
------------------------	-------

Committee Item No.	
Board Item No.	17

COMMITTEE/BOARD OF SUPERVISORS

AGENDA PACKET CONTENTS LIST			
Committee:	N	Date:	0
Board of Su	pervisors Meeting	Date:	September 8, 2015
Cmte Boar	·d		
	Motion Resolution Ordinance Legislative Digest Budget and Legislative Analys Youth Commission Report Introduction Form Department/Agency Cover Let MOU Grant Information Form Grant Budget Subcontract Budget Contract/Agreement Form 126 – Ethics Commissio Award Letter Application Public Correspondence	ter and/	
OTHER	(Use back side if additional sp	ace is n	eeded)
	DPW Order No. 183819 Planning Memo – April 14, 201 Treasury and Tax Certification Final Maps		t 18, 2015
Completed by: John Carroll Date: August 21, 2015 Completed by: Date:			August 21, 2015

[Final Map 7827 - 330-340 San Jose Avenue]

of Planning Code, Section 101.1.

Motion approving Final Map 7827, a six residential unit Condominium Project, located at 330-340 San Jose Avenue, being a subdivision of Assessor's Block No. 6532, Lot No. 010, and adopting findings pursuant to the General Plan, and the eight priority policies

MOVED, That the certain map entitled "FINAL MAP 7827", a six residential unit Condominium Project, located at 330-340 San Jose Avenue, being a subdivision of Assessor's Block No. 6532, Lot No. 010, comprising 3 sheets, approved July 15, 2015, by Department of Public Works Order No. 183819 is hereby approved and said map is adopted as an Official Final Map 7827; and, be it

FURTHER MOVED, That the San Francisco Board of Supervisors adopts as its own and incorporates by reference herein as though fully set forth the findings made by the City Planning Department, by its letter dated April 14, 2014, that the proposed subdivision is consistent with the objectives and policies of the General Plan and the eight priority policies of Planning Code, Section 101.1; and, be it

FURTHER MOVED, That the San Francisco Board of Supervisors hereby authorizes the Director of the Department of Public Works to enter all necessary recording information on the Final Map and authorizes the Clerk of the Board of Supervisors to execute the Clerk's Statement as set forth herein; and, be it

FURTHER MOVED, That approval of this map is also conditioned upon compliance by the subdivider with all applicable provisions of the San Francisco Subdivision Code and amendments thereto. **RECOMMENDED:**

Mohammed Nuru

Director of Public Works

DESCRIPTION APPROVED:

Bruce R. Storrs, PLS

City and County Surveyor

S: Francisco Public Works

Office of the City and County Surveyor 1155 Market Street, 3rd Floor San Francisco, Ca 94103

(415) 554-5827 ■ www.sfdpw.org



Edwin M. Lee, Mayor Mohammed Nuru, Director

Bruce R. Storrs, City and County Surveyor

DPW Order No: 183819

CITY AND COUNTY OF SAN FRANCISCO DEPARTMENT OF PUBLIC WORKS

APPROVING FINAL MAP 7827, 330-340 SAN JOSE AVENUE, A 6 UNIT RESIDENTIAL CONDOMINIUM PROJECT, BEING A SUBDIVISION OF LOT 010 IN ASSESSORS BLOCK NO. 6532.

A 6 UNIT RESIDENTIAL CONDOMINIUM PROJECT

The City Planning Department in its letter dated April 14, 2015, stated that the subdivision is in conformity with the General Plan and the Priority Policies of City Planning Code Section 101.1.

The Director of Public Works, the Advisory Agency, acting in concurrence with other City agencies, has determined that said Final Map complies with all subdivision requirements related thereto. Pursuant to the California Subdivision Map Act and the San Francisco Subdivision Code, the Director recommends that the Board of Supervisors approve the aforementioned Final Map.

Transmitted herewith are the following:

- 1. One (1) paper copy of the Motion approving said map one (1) copy in electronic format.
- 2. One (1) mylar signature sheet and one (1) paper set of the "Final Map 7827", each comprising 3 sheets.
- 3. One (1) copy of the Tax Certificate from the Office of the Treasurer and Tax Collector certifying that there are no liens against the property for taxes or special assessments collected as taxes.
- 4. One (1) copy of the letter dated April 14, 2015, from the City Planning Department verifying conformity of the subdivision with the General Plan and the Priority Policies set forth in City Planning Code Section 101.1.

It is recommended that the Board of Supervisors adopt this legislation.

RECOMMENDED:

APPROVED:

Bruce R. Storrs, PLS City and County Surveyor, DPW Mohammed Nuru

cc: File (2)

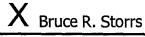


APPROVED:

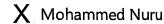
MOHAMMED NURU, DIRECTOR.

7/15/2015

7/15/2015



Storrs, Bruce City and County Surveyor



Nuru, Mohammed Director, DPW Signed by: Nuru, Mohammed



City and County of San Francisco



RECEIVED 14 APR 16 AMII: 40



Phone: (415) 554-5827 Fax: (415) 554-5324

http://www.sfdpw.com subdivision.mapping@sfdpw.org

Department of Public Works
Office of the City and County Surveyor

1155 Market Street, 3rd Floor San Francisco, CA 94103

Bruce R. Storrs, City and County Surveyor

Edwin M. Lee,Mayor Mohammed Nuru,Director

Fuad S. Sweiss, PE, PLS, City Engineer & Deputy Director of Engineering

TENTATIVE MAP DECISION

Date: September 20, 2013

Department of City Planning 1650 Mission Street, Suite 400 San Francisco, CA 94103
 Project ID: 7827

 Project Type: 6 Unit Condominium Conversion

 Address#
 StreetName
 Block
 Lot

 330 - 340
 SAN JOSE AVE
 6532
 010

 Tentative Map Referral

Attention: Mr. Scott F. Sanchez

The subject Tentative Map has been reviewed by the Planning Department and does comply with applicable provisions of the Planning Code. On balance, the Tentative Map is consistent with the General Plan and the Priority Policies of Planning Code Section 101.1 based on the attached findings. The subject referral is exempt from environmental review per Class 1 California Environmental Quality Act Guidelines.

The subject Tentative Map has been reviewed by the Planning Department and does comply with applicable provisions of the Planning Code subject to the following conditions (Any requested documents should be sent in with a copy of this letter to Scott F. Sanchez at the above address):

The subject Tentative Map has been reviewed by the Planning Department and does not comply with applicable provisions of the Planning Code. Due to the following reasons (Any requested documents should be sent in with a copy of this letter to Scott F. Sanchez at the above address):

Enclosures:

X Application

X Print of Tentative Map

Sincerely,

Bruce R. Storrs, P.L.S.

City and County Surveyor

DATE 4/14///14

PLANNING DEPARTMENT

Mr. Scott/F. Sanchez, Zoning Administrator

JEFF SPEIRS



José Cisneros, Treasurer

CERTIFICATE SHOWING TAXES A LIEN, BUT NOT YET DUE

I, David Augustine, Tax Collector of the City and County San Francisco, State of California, do hereby certify, pursuant to the provisions of California Government Code Section 66492 et. seq., that the subdivision designated on the map entitled is subject to the following City & County property taxes and Special Assessments which are a lien on the property but which taxes are not yet due:

Block No.

6532

Lot No.

Address:

330 - 340

SAN JOSE AVE

 $010 \cdot$

Estimated probable assessed value of property within the proposed Subdivision/Parcel

Map:

\$ 1,691,844

Established or estimated tax rate:

1.2000%

Estimated taxes liened but not yet due:

\$20,302.13

Amount of Assessment not yet due:

\$1,417.87

These estimated taxes and special assessments have been paid.

Dund 15

David Augustine, Tax Collector

Dated this August 18, 2015. This certificate is valid for the earlier of 60 days from this date or December 31, 2015. If this certificate is no longer valid please contact the Office of Treasurer and Tax Collector to obtain another certificate.



José Cisneros, Treasurer

CERTIFICATE OF REDEMPTIONS OFFICER SHOWING TAXES AND ASSESSMENTS PAID.

I, David Augustine, Tax Collector of the City and County San Francisco, State of California, do hereby certify, pursuant to the provisions of California Government Code Section 66492 et. seq., that according to the records of my office, there are no liens against the subdivision designated on the map entitled:

Block No. 6532 Lot No. 010

Address: 330 - 340 SAN JOSE AVE

for unpaid City & County property taxes or special assessments collected as taxes, except taxes or assessments not yet payable.

David Augustine, Tax Collector

The above certificate pertains to taxes and special assessments collected as taxes for the period prior to this current tax year.

Dated this August 18, 2015. This certificate is valid for the earlier of 60 days from this date or December 31, 2015. If this certificate is no longer valid please contact the Office of Treasurer and Tax Collector to obtain another certificate.

တ
2

•		THIS MAP WAS PREPARED BY ME, OR UNDER UPON A FIELD SURVEY IN CONFORMANCE WIT
OWNERS' STATEMENT:	BOARD OF SUPERVISORS' APPROVAL:	SUBDIVISION MAP ACT AND LOCAL ORDINANCE, IN SEPTEMBER OF 2013. I HEREBY STATE THA CHARACTER AND OCCUPY THE POSITIONS INDIVARE SUFFICIENT TO ENABLE THE SURVEY TO E
WE HEREBY STATE THAT WE ARE THE ONLY OWNERS OF THE REAL PROPERTY SUBDIVIDED AND SHOWN ON THIS MAP. AND DO HEREBY CONSENT TO THE PREPARATION AND RECORDATION OF THIS MAP ENTITLED "BIAL MAP 7827." IN WITNESS WHEREOF, WE, THE UNDERSIGNED, HAVE CAUSED THIS STATEMENT	COUNTY OF SAN FRANCISCO, STATE OF CALIFORNIA, APPROVED AND PASSED MOTION NO, A COPY OF WHICH IS ON FILE IN THE OFFICE OF THE BOARD OF SUPERVISORS IN FILE NO	MAP SUBSTANTIALLY CONFORMS TO THE COND
TO BE EXECUTED. OWNERS: AND E Canadai		Fr. No. 6895 8 RICHARD L
THOMAS A WILLS DISA E. CANOZZI MINH P. TRINH RISLEY FI BANS	TAX STATEMENT:	LICENSE E
CARLO CAMOZZI JOÉ N. SARANTIS	I, ANGELA CALVILLO, CLERK OF THE BOARD OF SUPERMISORS OF THE CITY AND COUNTY OF, SAN FRANCISCO, STATE OF CALIFORNIA, DO HEREBY STATE THAT THE SUBDIVIDER HAS FILED A STATEMENT FROM THE TREASURER AND TAX COLLECTOR OF THE CITY AND COUNTY OF SAN FRANCISCO, SHOWING THAT ACCORDING TO THE RECORDS OF HIS OR HER FOFFICE THERE ARE NO	CITY AND COUNTY SUR
Trustee/Beneficiary: JPMorgan Chase, N.N.	LIENS AGAINST THIS SUBDIVISION OR ANY PART THEREOF FOR UNPAID STATE, COUNTY, MUNICIPAL OR LOCAL TAXES, OR SPECIAL ASSESSMENTS COLLECTED AS TAXES.	I HEREBY STATE THAT I HAVE EXAMINED THIS IS SUBSTANTIALLY THE SAME AS IT APPEARED APPROVED ALTERATION THEREOF; THAT ALL P SUBDIVISION MAP ACT AND ANY LOCAL ORDIN APPROVAL OF THE TENTATIVE MAP HAVE BEE!
SIGNED PRINTED NAME TITLE & COMPANY	DATED DAY OF	SATISFIED THIS MAP IS TECHNICALLY CORRECT BRUCE R CITY AND
	CLERK OF THE BOARD OF SUPERVISORS CITY AND COUNTY OF SAN FRANCISCO	No. 6914
CLERK'S STATEMENT:	STATE OF CALIFORNIA	BRUCE R
I, ANGELA CALVILLO, CLERK OF THE BOARD OF SUPERVISORS OF THE CITY AND COUNTY OF SAN FRANCISCO, STATE OF CALIFORNIA, DO HEREBY STATE THAT SAID BOARD OF SUPERVISORS BY ITS MOTION NO. ADOPTED		RECORDER'S STATEMEN
20 APPROVED THIS MAP ENTITLED "FINAL MAP 7827." IN TESTIMONY WHEREOF, I HAVE HEREUNTO SUBSCRIBED MY HAND AND CAUSED THE SEAL OF THE OFFICE TO BE AFFIXED.	APPROVALS:	CONDOMINIUM MAPS, AT PAGES AT
BY: DATE: CLERK OF THE BDARD OF SUPERVISORS CITY AND COUNTY OF SAN FRANCISCO, STATE OF CALIFORNIA	THIS MAP IS APPROVED THIS DAY OF 20	COUNTY RECITY AND O
	MOHAMMED NURU MIRECTOR OF PUBLIC WORKS AND ADVISORY AGENCY CITY AND COUNTY OF SAN FRANCISCO STATE OF CALIFORNIA	
	·	
APPROVED AS TO FORM: DENNIS J. HERRERA, CITY ATTORNEY BY:		
DEPUTY CITY ATTORNEY CITY AND COUNTY OF SAN FRANCISCO		FINAL A SIX UNIT RESID BEING A SUBDIVISION OF THE
		RECORDED OCTOBER 6. 2

SURVEYOR'S STATEMENT:

N I. R MY DIRECTION, AND IS BASED MTH THE REQUIREMENTS OF THE USE, AT THE REQUISET OF TOM WILLIS AT ALL THE MONUMENTS ARE OF THE DICATED AND THAT THE MONUMENTS IS BE RETRACED, AND THAT THIS FINAL NOITIONALLY APPROVED TENTATIVE MAP.

JUNE 1, 2015 L. LANGFORD, P.L.S. 6895 EXPIRATION DATE: JUNE 30, 2015

t

RVEYOR'S STATEMENT:
IS MAP: THAT THE SUBDIVISION AS SHOWN
ED ON THE TENTATIVE MAP, AND ANY
PROMISIONS OF THE CALIFORNIA
NANCES APPLICABLE AT THE THE OF THE
COMPLETED WITH; AND THE THAT I AM

R. STORRS, CITY AND COUNTY SURVEYOR ID COUNTY OF SAN FRANCISCO R. STORRS PLS 6914

T:

NDOMINIUM MAPS, AT PAGES	A1	THE REQUEST	OF RICHARD L.	LANGFORD, P.L.S.
	SIGNED:			

ECORDER COUNTY OF SAN FRANCISCO CALIFORNIA

FINAL MAP 7827

A SIX UNIT RESIDENTIAL CONDOMINIUM PROJECT

NG A SUBDIVISION OF THE REAL PROPERTY DESCRIBED IN THE DEED

RECORDED OCTOBER 6, 2008 AS DOCUMENT 2008-1287028-00

IN THE OFFICIAL RECORDS OF THE

CITY AND COUNTY OF SAN FRANCISCO, STATE OF CALIFORNIA

APRIL 2015

LANGFORD LAND SURVEYING
424 PRESTON COURT
LIVERMORE, CA 94551
PHONE (510) 630-5200
JOB/13-3072 DRAWN0-3072SANLOWO

SHEET 1 OF 3

ASSESSOR'S BLOCK 8532 LOT 010, 330-340

E AVENUE

A NOTARY PUBLIC OR OTHER OFFICER COMPLETING THIS CERTIFICATE VERIFES ONLY THE IDENTITY OF THE INDIVIDUAL WHO SIGNED THE DOCUMENT TO WHICH THIS CERTIFICATE IS ATTACHED, AND NOT THE TRUTHFULNESS, ACCURACY OR VALIDITY OF THAT DOCUMENT.

OWNER'S ACKNOWLEDGMENT:
STATE OF CALAFORNIA
COUNTY OF AND PERMITTED
ON PORT 25, 25,5 ON ATCH 20, 2015

BEFORE WE APRILLED TI LOUIS

PERSONALLY APPEARED HOMAS A WILLS

HOW PRIVED TO WE ON THE BASS OF SAITS ACTIONY EMDENCE TO BE THE PERSON(S) WHOSE NAMEDINGS AND SUBSCRIBED TO THE WITHIN INSTRUMENT AND ACKNOWLEDED TO WE THAT YES/SHEET/THE SAME IN MISHARY THEIR AUTHORIZED CAPACITYDES, AND THAT BY KIS/HEAT/HER SIGNATURES ON THE INSTRUMENT THE PERSON(S) ON THE ENTITY UPON BEHALF OF WHICH THE PERSON(S) ACTED, EXECUTED THE INSTRUMENT. I CERTIFY UNDER PENALTY OF PERJURY UNDER THE LAWS OF THE STATE OF CALIFORNIA THAT THE FOREGOING PARAGRAPH IS TRUE AND CORRECT.

WITNESS MY HAND
SIGNATURE ARANDA T. LOURE
PRINTED NAME ARANDA T. LOURE NOTARY PUBLIC IN AND FOR SAID COUNTY AND STATE PRINCIPAL COUNTY OF BUSINESS SALVERALISMES . C. COMMISSION EXPIRES FLE. B. 2.017
COMMISSION NUMBER 2.007517 (SEAL OPTIONAL IF COMPLETED)

A NOTARY PUBLIC OR OTHER OFFICER COMPLETING THIS CERTIFICATE VERIFIES ONLY THE IDENTITY OF THE INDIVIDUAL WHO SIGNED THE DOCUMENT TO WHICH THIS CERTIFICATE IS ATTACHED, AND NOT THE TRUTHFULNESS, ACCURACY OR VALIDITY OF THAT DOCUMENT.

OWNER'S ACKNOWLEDGMENT: STATE OF SALLESTANDIA COUNTY OF SALL FRANCISCO ON APRIL TO THE ___ NOTARY PUBLIC, BEFORE WE, EARLY 3 1, 1813-3 2 1, NOTARY PUBLIC, PERSONALLY APPEARED MAN P. TRINH WHO PROVED TO ME ICH. ASSIS OF STATISFACTORY EMPERATORY OF THE MITHIN NOTIFICALIST AND ACKNOWLEDGED TO ME THAT MET PAIR / THEY EXECUTED THE SAME IN A STATISFACTORY AUTHORIZED CHARTINGS. AND HAT SWESSPILEY THEM SECOND TO ME THAT THE PRESONAL OF THE RESTRICT OF SECOND TO ME CANTY OF SECOND ACCIDED THE MISTRICANT. I CERTIFY UNDER PENALTY OF PERJURY UNDER THE LAWS OF THE STATE OF CALIFORNIA THAT THE FOREGOING PARAGRAPH IS TRUE AND CORRECT. WITHESS MY HAND, SIGNATURE J. J. L. PRINTED NAME CARLITOL' T. LOUIS NOTARY PUBLIC IN AND FOR SAID COUNTY AND STATE PRINCIPAL COUNTY OF BUSINESS (AL) TRANSCICO, CA COMMISSION EXPIRES TEST 12017 COMMISSION NUMBER 2007315 (SEAL OPTIONAL IF COMPLETED)

A NOTARY PUBLIC OR OTHER OFFICER COMPLETING THIS CERTIFICATE VERIFIES ONLY THE DEPTHTY OF THE INDIVIDUAL WHO SIGNED THE DOCUMENT TO WHICH THIS CERTIFICATE IS ATTACHED, AND NOT THE TRUTHFILMESS, ACCURACY OR VALIDITY OF THAT DOCUMENT.

OWNER'S ACKNOWLEDGMENT: STATE OF SALITBRANCE COUNTY OF SALO TRANSLESCE ON ATRIL 20, 1910

BEFORE WESTALTIND THE MEDICAL PROBLEM PUBLIC, PERSONALLY APPEARED CARLD CANDOZI

WHO PROVED TO ME ON THE BASS OF SATISFACTORY EMDENCE TO BE THE PERSON(O) WHOSE NAMECOLISTICS ARE SUBSCRIBED TO THE WITHIN INSTRUMENT AND ACKNOWLEDED TO ME THAT ACLES-MEST THEY EXCELLED THE SAME IN (S) AREA THEIR AUTHORIZED CAPACITY(III). AND THAT BY ON THE MEDICAL PROBLEM THE PERSON(A) ON THE ENTITY WOON BEHALF OF WHICH THE PERSON(B) ACTED, EXECUTED THE INSTRUMENT. I CERTIFY UNDER PENALTY OF PERJURY UNDER THE LAWS OF THE STATE OF CALIFORNIA THAT THE FOREGOING PARAGRAPH IS TRUE AND CORRECT. WITNESS MY HAND
SIGNATURE
PRINTED NAME SERVICED T, LOUIE NOTARY PUBLIC IN AND FOR SAID COUNTY AND STATE PRINCIPAL COUNTY OF BUSINESS SAN FRANCISCO, CA COMMISSION EXPIRES FEB. 1, 2017 COMMISSION NUMBER 1043313 (SEAL OPTIONAL IF COMPLETED)

A NOTARY PUBLIC OR OTHER OFFICER COMPLETING THIS CERTIFICATE VERIFIES ONLY THE IDENTITY OF THE INDIVIDUAL WHO SIGNED THE DOCUMENT TO WHICH THIS CERTIFICATE IS ATTACHED, AND NOT THE TRUTHFULNESS, ACCURACY OR VALIDITY OF THAT DOCUMENT.

OWNER'S ACKNOWLEDGMENT:

STATE OF CALL CALL.

COUNTY OF MARTINETICS, ACCIRACY ON VALDITY OF THAT DOCUMENT.

STATE OF CALL CALL.

COUNTY OF MARTINETICS.

COUNTY OF MARTINETICS I CERTIFY UNDER PENALTY OF PERJURY UNDER THE LAWS OF THE STATE OF CALIFORNIA THAT THE FOREGOING PARAGRAPH IS TRUE AND CORRECT.

WITNESS MY HAND
SIGNATURE
PRINTED NAME CONTROL IN AND FOR SAID COUNTY AND STATE NOTATE PUBLIC IN AND FOR SAID COUNTY AND STATE COMPLETED COMMISSION NUMBER 2051188 (SEAL OPTIONAL IF COMPLETED)

A NOTARY PUBLIC OR OTHER OFFICER COMPLETING THIS CERTIFICATE VERIFIES ONLY THE IDENTITY OF THE INDIVIDUAL WHO SIGNED THE DOCUMENT TO WHICH THIS CERTIFICATE IS ATTACHED, AND NOT THE TRUTHFULNESS, ACCURACY OR VALIDITY OF THAT DOCUMENT.

OWNER'S ACKNOWLEDGMENT:
STATE OF SAME SEASON COUNTY OF JAMES SEASON COUNTY OF JAMES SEASON COUNTY OF JAMES SEASON APPEAL TO JAMES SEASON APPEAL TO JAMES SEASON COUNTY OF JAMES SEASON BEFORE ME CARLTER 3 LOSIE NOTARY PUBLIC. BEFORE WE_APE_STEPS 3. Load 16.

PRESONALLY APPEARED RISELY H. SAMS
WHO PROVED TO ME ON THE BASIS OF SATISFACTORY EVIDENCE TO BE THE
PRESONAL WHOSE MAMERIA STAME SUBSCRIBED TO THE WITHIN INSTRUMENT
AND ACKNOWLEDGED TO ME HAT BE SHE'PHEY EXECUTED THE SAME IN
STAME OF THE SAME WHO HAVE BEEN APPEARED TO ME HAT BE SHE'PHEY EXECUTED THE SAME IN
SHEALTH OF WHICH THE PERSONAL ACTED, EXECUTED THE INSTRUMENT.

I CERTIFY UNDER PENALTY OF FERRILEY LINES THE LAWS OF THE STATE
OF CALIFORNIA THAT THE FOREGOING PARAGRAPH IS TRUE AND CORRECT.

WITNESS MY HAND
SIGNATURE
PRINTED NAME CARLED S. LOUIE NOTARY PUBLIC IN AND FOR SAID COUNTY AND STATE PRINCIPAL COUNTY OF BUSINESS SAND FRANCISCO, CA

COMMISSION EXPIRES FEB. 3. 2017
COMMISSION NUMBER 2003312 (SEAL OPTIONAL IF COMPLETED)

A NOTARY PUBLIC OR OTHER OFFICER COMPLETING THIS CERTIFICATE VERIFIES ONLY THE IDENTITY OF THE INDIVIDUAL WHO SIGNED THE DOCUMENT TO WHICH THIS CERTIFICATE IS ATTACHED, AND NOT THE TRUTHFULNESS, ACCURACY OR VALIDITY OF THAT DOCUMENT.

OWNER'S ACKNOWLEDGMENT:

STATE OF COUNTY OF THAT DOCUMENT.

SEFORE WE APPLICATED ST. LEFT I. , NOTARY PUBLIC, PERSONALLY APPLICATED ON THE MASS OF SANSFACTORY EMDERCE TO BE THE PERSONAL MOSE AMENUTE AND THAT DOCUMENT AND THAT DOCUM

I CERTIFY UNDER PENALTY OF PERJURY UNDER THE LAWS OF THE STATE OF CALIFORNIA THAT THE FOREGOING PARAGRAPH IS TRUE AND CORRECT.

WITNESS MY HAND PRINTED NAME CARLTON T, LOSIE

NOTARY PUBLIC IN AND FOR SAID COUNTY AND STATE
PRINCIPAL COUNTY OF BUSINESS SAN FRANCISCOLA COMMISSION EXPIRES FER. 3. 2017
COMMISSION NUMBER 200313 (SEAL OPTIONAL IF COMPLETED)

A NOTARY PUBLIC OR OTHER OFFICER COMPLETING THIS CERTIFICATE VERIFIES ONLY THE IDENTITY OF THE WOLVIDUAL WHO SIGNED THE DOCUMENT TO WHICH THIS CERTIFICATE IS ATTACHED, AND NOT THE TRUTHFULNESS, ACCURACY OR VALIDITY OF THAT DOCUMENT.

TRUSTEE BENEFICIARY'S ACKNOWLEDGMENT: STATE OF TRANSCOUNTY PUBLICATION OF TRANSCOUNTY PUBLICATION OF TRANSCOUNTY PUBLICATION OF TRANSCOUNTY O

PERSONALLY APPEARED. DARREL HULT, NOTARY PUBLIC,

WHO PROVED TO ME ON THE BASIS OF SATISFACTORY EVIDENCE TO BE THE PERSONAL WHOSE NAME OF SCHOOL STATES TO THE WITHIN INSTRUMENT AND ACKNOWLEDGED TO ME THAT EDSCRIPTION FOR THE WITHIN INSTRUMENT AND ACKNOWLEDGED TO ME THAT EDSCRIPTION THE WITHIN INSTRUMENT THE PERSONAL OR THE ENTITY UPON BEHALF OF WHICH THE PERSONAL ACTED, EXECUTED THE INSTRUMENT.

I CERTIFY UNDER PENALTY OF PERJURY UNDER THE LAWS OF THE STATE OF CALIFORNIA THAT THE FOREGOING PARAGRAPH IS TRUE AND CORRECT.

SIGNATURE RINGERO PRINTED NAME TRANSPORT

NOTARY PUBLIC IN AND FOR SAID COUNTY AND STATE PRINCIPAL COUNTY OF BUSINESS FT. DORL TX

COMMISSION EXPIRES Mark 17, 2019
COMMISSION NUMBER (SEAL OPTIONAL IF COMPLETED)

FINAL MAP 7827

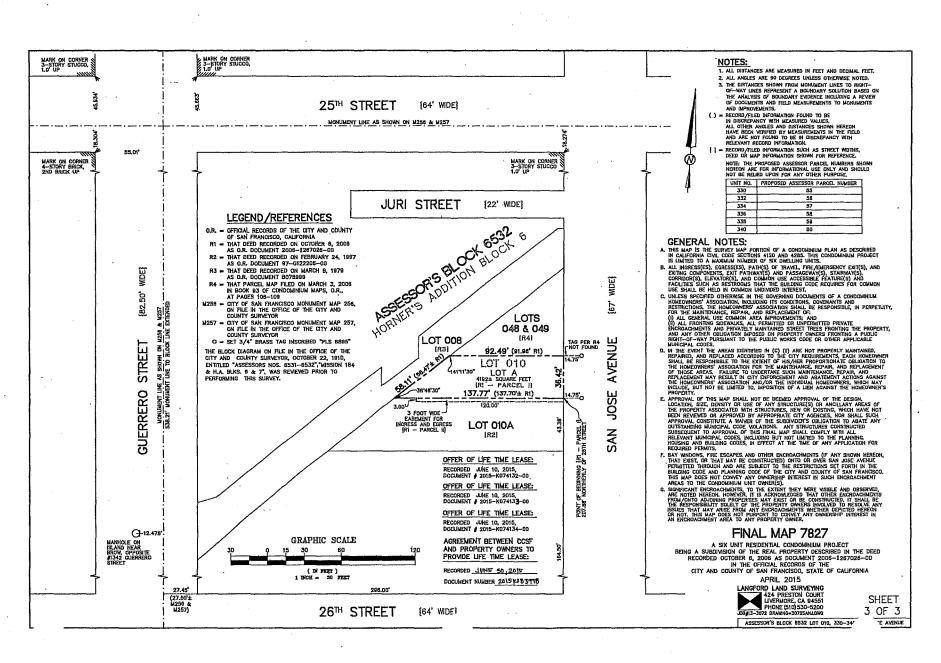
A SIX UNIT RESIDENTIAL CONDOMINIUM PROJECT BEING A SUBDIVISION OF THE REAL PROPERTY DESCRIBED IN THE DEED RECORDED OCTOBER 6, 2008 AS DOCUMENT 2006—1267026—00 IN THE OFFICIAL RECORDS OF THE CITY AND COUNTY OF SAN FRANCISCO, STATE OF CALIFORNIA

APRIL 2015



SHEET 2 OF 3


ASSESSOR'S BLOCK 6532 LOT 010, 330-340 SAN JOSE AVENUE



City and County of San Francisco



Edwin M. Lee, Mayor
Mohammed Nuru, Director
Fuad S. Sweiss, PE, PLS,
City Engineer & Deputy Director of Engineering





Phone: (415) 554-5827 Fax: (415) 554-5324 www.sfdpw.org Subdivision.Mapping@sfdpw.org

Department of Public Works Bureau of Street-Use & Mapping 1155 Market Street, 3rd Floor San Francisco, CA 94103

Bruce R. Storrs, City and County Surveyor

FINAL MAP ROUTING SHEET

Everyone involved in the processing of this Final Map is requested to complete this form so that the department has a written record of the steps taken. Please notify BSM Surveys at 554-5827 or the sender (see below) of any delays or questions.

MAP

Final Map No.	Date Sent:	Date Due at BOS
7827	July 27, 2015	August 3, 2015
Block/Lot 6532/010	Map Address 330-340	San Jose Avenue

SENDER

Name:	Telephone:
Steven Leibof	415-584-5831
Address:	Email:
1155 Market Street, 3 rd Floor	Steven.Leibof@sfdpw.org

ROUTE

Date Received	То	Date Forwarded or Signed
	Frank W. Lee Executive Assist. To Director City Hall, Room 348	
	John Malamut / Susan Cleveland-Knowles City Attorney Office Email: John.Malamut@sfdpw.org Tel: (415) 554-4622	
	Mohammed Nuru Director of Public Works City Hall, Room 348	
	Clerk of Board of Supervisors (BOS) City Hall, Room 244 (Submit a copy of this sheet with map.)	
	When map is submitted to BOS, please return this original routing sheet to sender.	

