FILE NO. 150871

ORDINANCE NO.

1	[Planning Code - Technical Amendments and Corrections]					
2						
3	Ordinance amending the Planning Code to correct errors, reenact previously-existing					
4	language that was repealed in error as part of the Article 2 Reorganization Ordinance,					
5	update the Code, and make nonsubstantive language revisions to simplify and clarify					
6	text; affirming the Planning Department's determination under the California					
7	Environmental Quality Act; and making findings of consistency with the General Plan,					
8	and the eight priority policies of Planning Code, Section 101.1.					
9	NOTE: Unchanged Code text and uncodified text are in plain Arial font.					
10	Additions to Codes are in <u>single-underline italics Times New Roman font</u> . Deletions to Codes are in <u>strikethrough italics Times New Roman font</u> .					
11	Board amendment additions are in <u>double-underlined Arial font</u> . Board amendment deletions are in strikethrough Arial font. Asterisks (* * * *) indicate the omission of unchanged Code					
12	subsections or parts of tables.					
13						
14	Be it ordained by the People of the City and County of San Francisco:					
15	Section 1. Findings.					
16	(a) The Planning Department has determined that the actions contemplated in this					
17	ordinance are not defined as a project under the California Environmental Quality Act (Public					
18	Resources Code Sections 21000 et seq.) and Sections 15050(c) and 15378 of the California					
19	Environmental Quality Act Guidelines, because they do not result in a physical change to the					
20	environment. Said determination is on file with the Clerk of the Board of Supervisors in File					
21	No and is incorporated herein by reference. The Board affirms this determination.					
22	(b) On July 16, 2015, in Resolution No. 19420, the Planning Commission initiated this					
23	ordinance after conducting a duly noticed public hearing. A copy of Resolution No. 19420 is					

on file with the Clerk of the Board of Supervisors in File No. _____, and is incorporated

herein by reference.

> Mayor Lee **BOARD OF SUPERVISORS**

(c) On August 13, 2015, the Planning Commission, after conducting a duly noticed
 public hearing, adopted Resolution No. 19433 recommending that the Board of Supervisors
 approve the proposed amendments to the Planning Code. A copy of Resolution No. 19433 is
 on file with the Clerk of the Board of Supervisors in File No. _____, and is incorporated
 herein by reference.

(d) In Resolution No. 19433, the Planning Commission adopted findings that the
actions contemplated in this ordinance are consistent, on balance, with the City's General
Plan and eight priority policies of Planning Code Section 101.1. The Board adopts these
findings as its own.

(c) Pursuant to Planning Code Section 302, this Board finds that these Planning Code
amendments will serve the public necessity, convenience, and welfare for the reasons set
forth in Planning Commission Resolution Nos. 19420 and 19433 and the Board incorporates
such reasons herein by reference.

14

Section 2. The Planning Code is hereby amended by revising Sections 101, 101.1, 15 102, 103, 121, 121.2, 121.7, 124, 132, 134, 136, 137, 138, 138.1, 140, 145.4, 148, 152.2, 16 17 154, 155.2, 155.4, 164, 165, 172, 175, 175.5, 175.6, 179.1, 186.1, 201, 202.2, 202.3, 204.5, 18 207, 208, 209.1, 209.2, 209.3, 209.4, 210.1, 210.2, 210.3, 211, 211.2, 219.1, 219.2, 243, 244, 244.1, 249.52, 249.60, 249.65, 251, 261, 270.2, 271, 290, 295, 301, 303, 304, 304.5, 306.7, 19 20 306.8, 312, 316, 317, 320, 321, 321.1, 322, 323, 329, 330.1, 330.2, 330.5, 330.5.2, 330.5.3, 21 330.5.4, 330.6, 330.8, 330.9, 330.12, 330.15, 352, 401, 401A, 409, 411.3, 412.4, 415.3, 415.6, 419.1, 419.6, 421.5, 422.5, 423.2, 423.5, 424.5, 424.6.2, 424.6.4, 424.7.2, 424.7.4, 22 23 429, 429.2, 429.3, 601, 604, 606, 607.2, 608, 608.8, 703.2, 803.9, 845, 846, and Appendix A to Article 10, to read as follows: 24

1 SEC. 101. PURPOSES.

2	This <i>City</i> Planning Code is adopted to promote and protect the public health, safety,
3	peace, morals, comfort, convenience and general welfare, and for the following more
4	particularly specified purposes:
5	(a) To guide, control and regulate future growth and development in accordance with
6	the <u>General</u> Master Plan of the City and County of San Francisco;
7	* * * *
8	SEC. 101.1. <u>GENERAL</u> MASTER PLAN CONSISTENCY AND IMPLEMENTATION.
9	(a) The General Master Plan shall be an integrated, internally consistent and compatible
10	statement of policies for San Francisco. To fulfill this requirement, after extensive public
11	participation and hearings, the City Planning Commission shall in one action amend the
12	<u>General</u> Master Plan by January 1, 1988.
13	(b) The following Priority Policies are hereby established. They shall be included in the
14	preamble to the General Master Plan and shall be the basis upon which inconsistencies in the
15	General Master Plan are resolved:
16	* * * *
17	(d) The City may not adopt any zoning ordinance or development agreement
18	authorized pursuant to Government Code Section 65865 after January 1, 1988, unless prior to
19	that adoption it has specifically found that the ordinance or development agreement is
20	consistent with the City's General Master Plan.
21	(e) Prior to issuing a permit for any project or adopting any legislation which requires an
22	initial study under the California Environmental Quality Act, and prior to issuing a permit for
23	any demolition, conversion or change of use, and prior to taking any action which requires a
24	finding of consistency with the General Master Plan, the City shall find that the proposed
25	project or legislation is consistent with the Priority Policies established above. For any such

permit issued or legislation adopted after January 1, 1988 the City shall also find that the
 project is consistent with the *City's General Master* Plan.

3 SEC. 102. DEFINITIONS.

* * * *

4

Automotive Service. A subgrouping of Retail Automotive Uses providing services for motor
 vehicles that includes *Automotive* Gas Station, Automotive Service Station, Automotive Repair,
 and Automotive Wash.

8 Automotive Service Station. A Retail Automotive Use that provides motor fuels and 9 lubricating oils directly into motor vehicles and minor auto repairs (excluding engine repair, rebuilding, or installation of power train components, reconditioning of badly worn or damaged 10 motor vehicles, collision service, or full body paint spraying) and services that remain 11 12 incidental to the principal sale of motor fuel. Repairs shall be conducted within no more than 13 three enclosed service bays in buildings having no openings, other than fixed windows or 14 exits required by law, located within 50 feet of any R District. It may include other incidental 15 services for automobiles including, but not limited to, accessory towing, if the number of 16 towing vehicles does not exceed one, and all towed vehicles stored on the premises are 17 limited to those vehicles that are to be repaired on the premises. This use is subject to the 18 controls in Sections 187.1, 202.2(b), and 202.5.

19

Bar. A Retail Sales and Service Use that provides on-site alcoholic beverage sales for
drinking on the premises, including bars serving beer, wine and/or liquor to the customer
where no person under 21 years of age is admitted (with Alcoholic Beverage Control [ABC]
license types 23, 42, 48, or 61) and drinking establishments serving beer where minors are
present (with ABC license types 42 40 or 60) in conjunction with other uses such as Movie

25

1	Theaters and General Entertainment. Such businesses shall operate with the specified
2	conditions in Section 202.2(a).
3	* * * *
4	Gas Station. A Retail Automotive Use that provides motor fuels, lubricating oils, air, and
5	water directly into motor vehicles and without providing aA utomotive rR epair services, and
6	which also includes self-service operations that sell motor fuel only. This use is subject to the
7	controls in Sections 202.2(b), and 187.1, and 228.
8	* * * *
9	Grocery, General. A Retail Sales and Services Use that:
10	* * * *
11	(e) May have a Limited Restaurant use within the accessory use limits as set forth in
12	Section 703.2(b)(1)(C)(iii).
13	(f) Such businesses shall operate with the specified conditions in Section $202.2(a)(1)$
14	703.5 .
15	(f) Requires Conditional Use authorization for conversion of a General Grocery use greater
16	than 5,000 square feet, pursuant to Section 202.3.
17	Grocery, Specialty. A Retail Sales and Services Use that:
18	* * * *
19	(e) May provide Limited Restaurant services within the accessory use limits as set forth
20	in Section 703.2(b)(1)(C)(iii).
21	(f) Such businesses shall operate with the specified conditions in Section $202.2(a)(1)$
22	703.5 .
23	* * * *
24	Hospital. An Institutional Healthcare Use that includes a hospital, medical center, or other
25	medical institution that provides facilities for inpatient and or outpatient medical care and may

also include medical offices, clinics, laboratories, and employee or student dormitories and
 other housing, operated by and affiliated with the institution, which institution has met the
 applicable provisions of Section 304.5 of this Code concerning *i*<u>I</u>nstitutional *m<u>M</u>aster <i>p*<u>P</u>lans.

5 **Restaurant.** A Retail Sales and Service *Huse* that serves prepared, ready-to-eat cooked 6 foods to customers for consumption on or off the premises and which has seating. It may 7 have a Take-Out Food use as defined by Planning Code Section 790.122 as a minor and 8 incidental use. It may provide on-site beer, wine, and/or liquor sales for drinking on the 9 premises (with ABC license types 41, 47, 49, 59, or 75); however, if it does so, it shall be required to operate as a Bona Fide Eating Place as defined in Section 790.142. It is distinct and 10 11 separate from a Limited-Restaurant. Such businesses shall operate with the specified 12 conditions in Section 202.2(a)(1). 13 It shall not be required to operate within an enclosed building *pursuant to Section* 14 703.2(b)(1) so long as it is also a Mobile Food Facility as defined in Section 102.34. Any 15 associated outdoor seating and/or dining area is subject to regulation as an Outdoor Activity Area as set forth elsewhere in this Code. 16 * * * * 17 18 **SRO.** Single Room Occupancy. * * * * 19 20 SEC. 103. HOUSING BALANCE MONITORING AND REPORTING. * * * * 21 22 (b) Findings. * * * * 23 (6) In 2012, the City enacted Ordinance 237-12, the "Housing Preservation and 24 Production Ordinance," codified in Administrative Code Section Chapter 10E.4, to require 25

1 Planning Department staff to regularly report data on progress toward meeting San 2 Francisco's quantified production goals for different household income levels as provided in 3 the General Plan's Housing Element. That Ordinance requires data on the number of units in 4 all stages of the housing production process at various affordability levels to be included 5 in staff reports on all proposed projects of five #R esidential #U nits or more and in quarterly 6 housing production reports to the Planning Commission. The Planning Department has long 7 tracked the number of affordable housing units and total number of housing units built 8 throughout the City and in specific areas and should be able to track the ratio called for in this Section 103. 9

(7) As the private market has embarked upon, and government officials have
urged, an ambitious program to produce significant amounts of new housing in the City, the
limited remaining available land makes it essential to assess the impact of the of the of the approval
of new market rate housing developments on the availability of land for affordable housing
and to encourage the deployment of resources to provide such housing. * * * *

15 (d) Bi-annual Housing Balance Reports. By June 1, 2015, the Planning Department 16 shall calculate the Cumulative and Projected Housing Balance for the most recent two 17 guarters City-wide, by Supervisorial District, Plan Area, and by neighborhood Planning 18 Districts, as defined in the annual Housing Inventory, and publish it as an easily visible and 19 accessible page devoted to Housing Balance and Monitoring and Reporting on the Planning 20 Department's website. By September 1st and March 1st of each year, the Planning 21 Department shall publish and update the Housing Balance Report, and present this report at 22 an informational hearing to the Planning Commission and Board of Supervisors, as well as to 23 any relevant body with geographic purview over a plan area upon request, along with the 24 other quarterly reporting requirements of Administrative Code Section Chapter 10E.4. The annual report to the Board of Supervisors shall be accepted by resolution of the Board, which 25

resolution shall be introduced by the Planning Department. The Housing Balance Report shall
 also be incorporated into the Annual Planning Commission Housing Hearing and Annual
 Report to the Board of Supervisors required in Administrative Code <u>Section Chapter</u> 10E.4.

4

5 SEC. 121. MINIMUM LOT WIDTH AND AREA.

* * * *

* * * *

* * * *

6

7 (b) Subdivisions and Lot Splits. Subdivisions and lot splits shall be governed by the 8 Subdivision Code of the City and County of San Francisco and by the Subdivision Map Act of 9 California. In all such cases the procedures and requirements of said Code and said Act shall be followed, including the requirement for consistency with the General Master Plan of the City 10 and County of San Francisco. Where the predominant pattern of residential development in 11 12 the immediate vicinity exceeds the minimum standard for lot width or area, or the minimum 13 standards for both lot width and area, set forth below in this Section, any new lot created by a 14 subdivision or lot split under the Subdivision Code shall conform to the greater established standards, provided that in no case shall the required lot width be more than 33 feet or the 15 16 required lot area be more than 4,000 square feet.

17

SEC. 121.2. USE SIZE LIMITS (NON-RESIDENTIAL), NEIGHBORHOOD COMMERCIAL DISTRICTS.

(a) In order to protect and maintain a scale of development appropriate to each district, *n*<u>N</u>on<u>-*r*<u>R</u>esidential *u*<u>U</u>ses of the same size or larger than the square footage stated in the table
below may be permitted only as conditional uses subject to the provisions set forth in Sections
316 through 316.<u>86</u> of this Code. The use area shall be measured as the <u>gG</u>ross <u>fF</u>loor <u>aA</u>rea
for each individual <u>nNon</u><u>-</u><u>r</u>Residential <u>u</u><u>U</u>se.
</u>

25

SEC. 121.7. RESTRICTION OF LOT MERGERS IN CERTAIN DISTRICTS AND ON PEDESTRIAN-ORIENTED STREETS.

In order to promote, protect, and maintain a fine-grain scale of development in
residential districts and on important pedestrian-oriented commercial streets which is
appropriate to each district, compatible with adjacent buildings; provide for a diverse
streetscape; ensure the maintenance and creation of multiple unique buildings and building
frontages rather than large single structures superficially treated; promote diversity and
multiplicity of land ownership and discourage consolidation of property under single
ownership, merger of lots *are is* regulated as follows:

10 ****

16

17

11 SEC. 124. BASIC FLOOR AREA RATIO.

(a) Except as provided in Subsections (b), (c), (d), (e) and (l) of this Section, the basic *fF*loor *aA*rea *rR*atio limits specified in *the* Zoning Control Table for the district in which the lot is
located, *or in Table 124 below*, shall apply to each building or development in the districts
indicated.

TABLE 124

BASIC FLOOR AREA RATIO LIMITS

		<u>Basic Floor Area</u> Ratio Limit
	RED, RED-MX	<u>1.0 to 1</u>
20 21	<u>Pacific</u>	<u>1.5 to 1</u>
	<u>RSD, SPD, NC-1, NCT-1, NC-S</u>	
	<u>Haight</u>	
24	Inner Clement	<u>1.8 to 1</u>
	Inner Sunset	

North Beach	
<u>Outer Clement</u>	
Sacramento	
24th Street - Noe Valley	
West Portal	
<u>NC-2, NCT-2, RCD</u>	
<u>Broadway</u>	
Folsom Street	
<u>Glen Park</u>	
Noriega	
<u>Ocean Avenue</u>	
Irving	2.5 to 1
Judah	<u>2.5 to 1</u>
<u>Polk</u>	
<u>SoMa</u>	
<u>Taraval</u>	
24th Street-Mission	
<u>Upper Fillmore</u>	
Valencia	
<u>Castro</u>	
<u>Hayes-Gough</u>	<u>3.0 to 1</u>
<u>Union</u>	
<u>Upper Market</u>	
<u>NC-3, NCT-3</u>	<u>3.6 to 1</u>

1	Excelsior-Outer Mission	
2	Fillmore	
3	Mission Street	
4	Chinatown R/NC	<u>1.0 to 1</u>
5	Chinatown VR	2.0 to 1
6	Chinatown CB	2.8 to 1
7	<u>SLR, SLI</u>	2.5 to 1
8	SSO and in a 40 or 50 foot height district	3.0 to 1
9	SSO and in a 65 or 80 foot height district	4.0 to 1
10	SSO and in a 130 foot height district	4.5 to 1
11	MUG, MUO, MUR, UMU, WMUG, WMUO <u>,</u>	
12	SALI in a 40, 45, or 48 foot height district	<u>3.0 to 1</u>
13	MUG, MUO, MUR, UMU, WMUG, WMUO <u>,</u>	
14	SALI in a 50, 55, or 58 foot height district	<u>4.0 to 1</u>
15	MUG, MUO, MUR, UMU, WMUG, WMUO <u>,</u>	
16	SALI in a 65 or 68 foot height district	<u>5.0 to 1</u>
17	MUG, MUO, MUR, UMU, WMUG, WMUO <u>,</u>	
18	SALI in a 85 foot height district	<u>6.0 to 1</u>
19	MUG, MUO, MUR, UMU, WMUG, WMUO, in a	
20	height district over 85 feet	<u>7.5 to 1</u>
21	* * * *	

²³ SEC. 132. FRONT SETBACK AREAS, RTO, RH AND RM DISTRICTS AND FOR

24 **REQUIRED SETBACKS FOR PLANNED UNIT DEVELOPMENTS.**

25

1 (g) Landscaping and Permeable Surfaces. The landscaping and permeable surface 2 requirements of this Section and Section (h) below shall be met by the permittee in the case 3 of construction of a new building; the addition of a new dD welling HU nit, a garage, or additional parking; or paving or repaving more than 200 square feet of the front setback. All 4 5 front setback areas required by this Section 132 shall be appropriately landscaped, meet any 6 applicable water use requirements of Administrative Code Chapter 63, and in every case not 7 less than 20 percent of the required setback area shall be and remain unpaved and devoted 8 to plant material, including the use of climate appropriate plant material as defined in Public 9 Works Code Section 802.1. For the purposes of this Section, permitted obstructions as 10 defined by Section 136(c)(6) chimneys, 136(c)(14) stairs, and 136(c)(26 27) underground garages shall be excluded from the front setback area used to calculate the required 11 12 landscape and permeable surface area. If the required setback area is entirely taken up by 13 one or more permitted obstructions, the Zoning Administrator may allow the installation of sidewalk landscaping that is compliant with applicable water use requirements of Chapter 63 14 15 of the Administrative Code to satisfy the requirements of this sSection, subject to permit 16 approval from the Department of Public Works in accordance with Public Works Code Section 810B. 17

18

SEC. 134. REAR YARDS, R, NC, C, SPD, M, MUG, WMUG, MUO, MUR, UMU, RED, REDMX, RSD, SLR, SLI AND SSO DISTRICTS.

21 The rear yard requirements established by this Section 134 shall apply to every

- 22 building in *an R, NC-1, NC-2 District or Individual Neighborhood Commercial District as noted in*
- 23 Subsection (a), except those buildings which contain only single room occupancy (SRO) or live/work
- 24 *units and except in the Bernal Heights Special Use District, Western SoMa Special Use District, and*
- 25 *Residential Character Districts to the extent these provisions are inconsistent with the requirements set*

Mayor Lee BOARD OF SUPERVISORS

1 forth in Sections 242 and 823 of this Code. With the exception of dwellings in the South of Market 2 Mixed Use and Eastern Neighborhoods Mixed Use Districts containing only SRO units, the rear yard 3 requirements of this Section 134 shall also apply to every dwelling in a(n) MUG, WMUG, MUO, MUR, UMU, SPD, RED, RED-MX, RSD, SLR, SLI, SSO, NC-2, NCT-1, NCT-2, NC-3, NCT-3, Individual 4 5 Area Neighborhood Commercial Transit District, Individual Neighborhood Commercial District as 6 noted in Subsection (a), C or M District. Rear yards shall not be required in NC-S Districts. the 7 districts listed below. To the extent that these provisions are inconsistent with any Special Use District 8 or Residential Character District, the provisions of the Special Use District or Residential Character 9 *District shall apply.* These requirements are intended to assure the protection and continuation of established midblock, landscaped open spaces, and maintenance of a scale of 10 development appropriate to each district, consistent with the location of adjacent buildings. 11 12 (a) **Basic Requirements.** The basic rear yard requirements shall be as follows for the 13 districts indicated: (1) RH-1(D), RH-1, RH-1(S), RM-3, RM-4, RC-1, RC-2, RC-3, RC-4, NC Districts 14 15 other than the Pacific Avenue NC District, C, M, MUG, WMUG, MUO, MUR, UMU, RED, RED-MX, SPD, RSD, SLR, SLI and SSO Districts. The minimum rear yard depth shall be equal to 16 17 25 percent of the total depth of the lot on which the building is situated, but in no case less 18 than 15 feet. For buildings containing only SRO #Units in the South of Market Mixed Use and Eastern Neighborhoods Mixed Use Districts, the minimum rear yard depth shall be equal to 25 19 20 percent of the total depth of the lot on which the building is situated, but the required rear yard 21 of SRO buildings not exceeding a height of 65 feet shall be reduced in specific situations as described in Subsection (c) below. 22 * * * * 23 (C) RC-2, RC-3, RC-4, NC-3, NCT-3, Broadway, Hayes-Gough NCT, 24

25 Upper Market Street, Upper Market Street NCT, SoMa NCT, Mission Street NCT, Polk Street,

1 Pacific Avenue, C, M, SPD, RSD, SLR, SLI, SSO, MUR, MUG, MUO, and UMU Districts. 2 Rear yards shall be provided at the lowest story containing a dD welling dD we 3 succeeding level or story of the building. In the Hayes-Gough NCT, lots fronting the east side 4 of Octavia Boulevard between Linden and Market Streets (Central Freeway Parcels L, M, N, 5 R, S, T, U, and V) are not required to provide rear yards at any level of the building, provided 6 that the project fully meets the usable open space requirement for dD welling HU nits per 7 Section 135 of this Code, the exposure requirements of Section 140, and gives adequate 8 architectural consideration to the light and air needs of adjacent buildings given the 9 constraints of the project site. * * * * 10 (2) RH-2, RH-3, RTO, RTO-M, RM-1 and RM-2 Districts, and the Pacific Avenue 11 12 <u>NC District</u>. The minimum rear yard depth shall be equal to 45 percent of the total depth of the 13 lot on which the building is situated, except to the extent that a reduction in this requirement is 14 permitted by Subsection (c) below. Rear yards shall be provided at grade level and at each 15 succeeding level or story of the building. * * * * 16 17 (c) Reduction of Requirements in RH-2, RH-3, RTO, RTO-M, RM-1 and RM-2 18 Districts. The rear yard requirement stated in Paragraph (a)(2) above, for RH-2, RH-3, RTO, 19 RTO-M, RM-1 and RM-2 Districts, and as stated in Paragraph (a)(1) above, for single room 20 occupancy SRO buildings located in either the South of Market Mixed Use or Eastern 21 Neighborhoods Mixed Use Districts not exceeding a height of 65 feet, shall be reduced in specific situations as described in this Subsection (c), based upon conditions on adjacent lots. 22 23 Except for those SRO buildings referenced above in this paragraph whose rear yard can be reduced in the circumstances described in Subsection (c) to a 15-foot minimum, under no 24 25 circumstances, shall the minimum rear yard be thus reduced to less than a depth equal to 25

1 percent of the total depth of the lot on which the building is situated, or to less than 15 feet, 2 whichever is greater.

3 (1) General Rule. In such districts, the forward edge of the required rear yard 4 shall be reduced to a line on the subject lot, parallel to the rear lot line of such lot, which is an 5 average between the depths of the rear building walls of the two adjacent buildings. Except for 6 single room occupancy SRO buildings in the South of Market Mixed Use Districts, in any case in 7 which a rear yard requirement is thus reduced, the last 10 feet of building depth thus 8 permitted on the subject lot shall be limited to a height of 30 feet, measured as prescribed by 9 Section 260 of this Code, or to such lesser height as may be established by Section 261 of this Code. 10 * * * *

11

25

12 SEC. 136. OBSTRUCTIONS OVER STREETS AND ALLEYS AND IN REQUIRED

13 SETBACKS, YARDS, AND USABLE OPEN SPACE.

14 15	Streets and Alleys	Set- backs	Yards	Usable Open Space	
16	****	****	****	****	****
17					(c) The permitted obstructions shall be as follows:
18 19	****	****	****	****	***
20					(12) Awnings, Canopies, and <i>m<u>M</u>arquees and for</i>
21					Limited Commercial Uses in Residential and RTO
22	х	х			Districts, as defined in Section 102 and regulated by
23					the Building Code, and as further limited in Section
24					136.1 and other provisions of this Code;

1	****	****	****	****	****			
2								
3	SEC. 137. MODIFICATION OF CERTAIN PLAZAS, ARCADES, AND SIDEWALKS.							
4	In	C-3 Distrie	cts, modi	fications	and improvements of plazas, arcades, and/or sidewalks			
5	designed	to make t	he space	es more	attractive and useful may be approved, in accordance with			
6	the provis	sions of Se	ection 30	9, by ap	plication of the standards contained in and the guidelines			
7	adopted p	oursuant to	o Sectior	n 138 an	d Section 138.1 of this Code and the objectives and			
8	policies o	f the Dow	ntown Pl	an, a co	mponent of the General Master Plan, or any amendment			
9	thereto, n	otwithstar	nding the	fact tha	t such modifications and improvements would not have			
10	been peri	mitted unc	ler forme	r Sectio	ns 126(b)(5) and (b)(7) of this Code.			
11	SEC. 138	B. PRIVA	FELY-OV	VNED P	UBLIC OPEN SPACE REQUIREMENTS IN C-3			
12	DISTRIC	TS.						
13	(a)	Require	nent. Ar	applica	nt for a permit to construct a new building or an addition of			
14	<u>∉G</u> ross <u>f</u> I	<u>F</u> loor <i>a<u>A</u>rea</i>	a equal to	o 20 per	cent or more of an existing building (hereinafter "building")			
15	in C-3 Dis	stricts sha	ll provide	open sp	pace in the amount and in accordance with the standards			
16	set forth i	n this Sec	tion. All o	determin	nations concerning the adequacy of the amount of open			
17	space to	be provide	ed and its	s complia	ance with the requirements of this Section shall be made			
18	in accord	ance with	the prov	isions of	Section 309.			
19	(b)	Amount	Require	d. Exce	pt in the C-3-O(SD) District, open space shall be provided			
20	in the am	ounts spe	cified be	low for a	Ill uses except (i) $rResidential rUses, which shall be$			
21	governed by Section 135 of this Code and (ii) <i>iI</i> nstitutional <i>#U</i> ses.							
22								
23								
24								
25								

1	Minimum Amount of Open Space Required				
2 3	Use District	Ratio of Square Feet of Open Space to Gross <u>Floor Area</u> Square Feet of Uses with Open Space Requirement			
4	C-3-O	1:50			
5 6	C-3-R	1:100			
7	C-3-G	1:50			
8	C-3-S	1:50			
9	C-3-O (SD)	1:50			
10	* * * *				
11	SEC. 138.1. STREETSCAPE AND PEDESTRIA	N IMPROVEMENTS.			
12	* * * *				
13	(b) Better Streets Plan.				
14	(1) The Better Streets Plan, as defined in Administrative Code Section 98.1(e),				
15	shall govern the design, location, and dimensions of all pedestrian and streetscape items in				
16	the public right-of-way, including but not limited to those items shown in Table 1. Developmen				
17	projects that propose or are required through this $\frac{1}{2}$ ection to make pedestrian and				
18	streetscape improvements to the public right-of-way shall conform with the principles and				
19	guidelines for those elements as set forth in the Better Streets Plan to the maximum extent				
20	feasible.				
21	(2) Proposed improvements also shall be subject to approval by other <i>e</i> <u>C</u> ity				
22	bodies with permitting jurisdiction over such streetscape improvements.				
23					
24					
25					

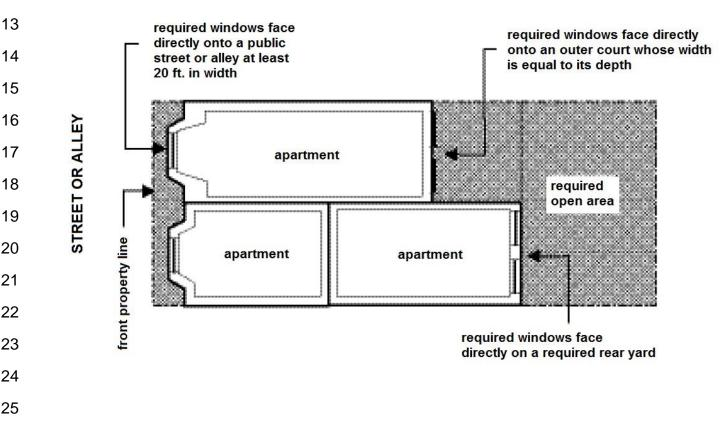
Table 1: Pedestrian and Streetscape Elements per the Better Streets Plan

2			BETTER			
3	#	PHYSICAL ELEMENT	STREETS PLAN			
4			SECTION			
5		* * * *	* * * *			
6		<u>Driveways</u> dard strastagone cloments marked with a * (D	<u>6.6</u>			
7		dard streetscape elements marked with a *. (Re er Streets Plan)	equirement valles by street type. see the			
8	* * * :	*				
9	SEC	. 140. ALL DWELLING UNITS IN ALL USE D	ISTRICTS TO FACE ON AN OPEN			
10	ARE	Α.				
11		(a) Requirements. With the exception of <u>dD</u>	welling # <u>U</u> nits in <i>single room occupancy</i> <u>SRO</u>			
12	build	ings in the South of Market Mixed Use Districts	, in each <i>d<u>D</u>welling <u>#U</u>nit in any use</i>			
13	distri	ct, the required windows (as defined by Section	n 504 of the San Francisco Housing Code)			
14	of at	least one room that meets the 120-square-foot	minimum superficial floor area			
15	requi	irement of Section 503 of the Housing Code sh	all face directly on an open area of one of			
16	the fo	ollowing types:				
17		(1) A public street, public alley at least	20 feet in width, side yard at least 25 feet			
18	in wi	dth, or rear yard meeting the requirements of the	nis Code; provided, that if such windows			
19	are c	on an outer court whose width is less than 25 fe	et, the depth of such court shall be no			
20	great	ter than its width; or				
21		(2) An open area (whether an inner co	ourt or a space between separate buildings			
22	on the same lot) which is unobstructed (except for fire escapes not projecting more than					
23	nece	essary for safety and in no case more than four	feet six inches, chimneys, and those			
24	obstr	ructions permitted in Sections 136(c)(14), (15),	(16), (19), (20) and (29) of this Code) and			
25	is no less than 25 feet in every horizontal dimension for the floor at which the dD welling HU nit					

in question is located and the floor immediately above it, with an increase of five feet in every
horizontal dimension at each subsequent floor, except for *single room occupancy* <u>SRO</u> buildings
in the Eastern Neighborhoods Mixed Use Districts, which are not required to increase five feet
in every horizontal dimension until the fifth floor of the building.

(b) Exceptions. For historic buildings identified in Section 307(h), and for the
conversion of a nonconforming use in an existing building to a <u>#R</u>esidential <u>#U</u>se in a district
where the <u>#R</u>esidential <u>#U</u>se is principally permitted, the requirements of this Section 140 may
be modified or waived pursuant to the procedures and criteria set forth in Sections 307(h) and
329. This administrative exception does not apply to new additions to historic buildings.
[NOTE: The dimension in the upper left-hand corner of the following graph has been revised

11 from 25 feet to 20 feet to conform with the text in subsection (a)(1) above.]



1 SEC. 145.4. REQUIRED GROUND FLOOR COMMERCIAL USES.

- 1
- 2

* * * *

3

Table 145.4

	Reference for Commercial and Residential-	Reference for Neighborhood Commercial	Reference for Mixed Use	Use
6	Commercial Districts	Districts	Districts	
7	<u>102 NA</u>	790.4	890.4	Amusement Game Arcade
8	102	790.6	890.6	Animal Hospital
9 10	102	790.12	890.13	Automobile Sale or Rental (see
				qualification, above)
11	102	790.22	790.22	Bar
12	27/4	N1/A	000.00	Business Goods and Equipment
13	<u>N/A</u>	N/A	890.23	Sales and Repair Service
14	* * * *	* * * *	* * * *	* * * *
15	<u>102</u>	<u>N/A</u>	<u>N/A</u>	Entertainment, General
16	102 <u>N/A</u>	790.38	890.37	Entertainment, Other
17	* * * *	* * * *	* * * *	* * * *
18	<u>102</u>	<u>790.91</u>	<u>790.91</u>	<u>Restaurant</u>
19	102	790.90	790.90	<i>Limited</i> -Restaurant, <i>Limited</i>
20	102	790.91	790.91	Restaurant
21	* * * *	* * * *	* * * *	* * * *
22	102	790.110	890.110	Service, Financial
23				
24	<u>102</u>	<u>N/A</u>	<u>N/A</u>	<u>Service, Health</u>
25	102	790.112	890.112	Service, Limited Financial

				-			
1	N/A	790.114	890.114	Service, Medical			
2	-102	N/A	<u>N/A</u>	Service, Health			
3	* * * *	* * * *	* * * *	* * * *			
4	* * * *						
5	SEC. 148. REDUC	CTION OF GRO	OUND-LEVEL WIND CU	RRENTS IN C-3 DISTRICTS.			
6	* * * *						
7	(c) Guidelin	es Procedures	and Methodologies for	implementing this <i>sSection</i> shall be			
8			C				
9	specified by the Of	fice of Environn	nental Review of the <u>Pla</u>	nning Department of City Planning.			
10	SEC. 152.2. ALLC	OWED OFF-STI	REET FREIGHT LOADI	NG AND SERVICE VEHICLE			
11	SPACES IN DOW	NTOWN RESID	ENTIAL (DTR) DISTRIC	CTS.			
12							
13	In DTR distr	icts, off-street fi	reight loading spaces sh	all be provided in the maximum			
14	quantities specified	l in the following	g Table 152.2, except as	otherwise provided in Sections			
15	153(a)(6) and 161	153(a)(6) and 161 of this Code. The measurement of gG ross fF loor aA rea shall be as defined					
16	in this Code, except that non-accessory parking spaces and driveways and maneuvering						
17	areas incidental thereto shall not be counted.						
18			Table 152.2				
19		OFF-STREET FREIGHT LOADING SPACES PERMITTED					
20							
21	Use or Activity	Si	ze of Use	Number of Off-Street Freight Loading Spaces Permitted			
22				Loading Spaces Permitted			
23		0 -	50,000 square feet				
24	Non-Residential Us	ses <u>gG</u>	ross <u><i>fFl</i></u> oor <i>a</i><u>A</u>rea	1			
25		OV	er 50,000 square feet	1 space per 50,000 sq. ft. of			

1 gGross fFloor aArea <u>*gG*ross *fF*loor *aA*rea</u> 2 1 0 - 100 units All Residential Uses, 3 including dD welling HU nits, 1, plus 1 additional loading 4 <u>*gG*</u>roup <u>*hH*</u>ousing, and SRO space for every 200 units over 101 units or more 5 #Units 100 6 Total Number of Loading 7 Spaces Allowed for Any 4 8 Single Project (all uses) 9 SEC. 154. DIMENSIONS FOR OFF-STREET PARKING, FREIGHT LOADING AND 10 SERVICE VEHICLE SPACES. 11 (a) **Parking Spaces.** Required parking spaces may be either independently accessible 12 or space-efficient as described in 154(a)(4) and 154(a)(5), except as required elsewhere in 13 the Building Code for spaces specifically designated for persons with physical disabilities. 14 Space-efficient parking is encouraged. 15 (1) Each independently accessible off-street parking space shall have a 16 minimum area of 144 square feet (8 feet by 18 feet) for a standard space and 112.5 square feet 17 for a compact space (7.5 feet by 15 feet), except for the types of parking spaces authorized by 18 Paragraph (a)(4) below and spaces specifically designated for persons with physical 19 disabilities, the requirements for which are set forth in the Building Code. Every required 20 space shall be of usable shape. The area of any such space shall be exclusive of driveways, 21 aisles and maneuvering areas. The parking space requirements for the Bernal Heights 22 Special Use District are set forth in Section 242. 23 * * * 24 25

SEC. 155.2. BICYCLE PARKING: APPLICABILITY AND REQUIREMENTS FOR SPECIFIC
USES.
Bicycle parking spaces are required in at least the minimum quantities specified in
Table 155.2. Bicycle parking shall meet the standards in Section 155.1.
(a) Applicability. The requirements of this Section apply in all the following cases
regardless of whether off-street automobile parking is available except if indicated:
(1) New Building; or
(2) addition of a <i>dD</i> welling <i>HU</i> nit to an existing building where off-street vehicle
parking exists; or
(3) addition to a building or lot that increases the building's gG ross fF loor aA rea
by more than 20 percent; or
(4) change of occupancy or increase in intensity of use which would increase the
number of total required bicycle parking spaces (inclusive of Class 1 and 2 spaces in
aggregate) by 15 percent; or
(5) where DBI determines that an addition or alteration meets the bicycle parking
thresholds set in Section 5.106.4 of the 2013 California Green Building Standards Code (CalGreen)
State Law (California Title 24, Part 11), as amended from time to time Sec. 5.710.6.2; or
(6) addition or creation of new gG ross <u><i>Floor Area</i></u> square footage or an increase
in the capacity of off-street vehicle parking spaces for an existing building or lot, regardless of
whether such vehicle parking is considered accessory or a principally or conditionally
permitted use.
(b) Rules for Calculating Bicycle Parking Requirements.
(1) Under no circumstances may total bicycle parking provided for any use,
building, or lot constitute less than five percent of the automobile parking spaces for the

2 Standards Code (CalGreen) State Law (California Title 24, Part 11), as amended from time to time 3 Sec. 5.710.6.2 ; State Law California Title 24, Part 11, Sec. 5.710.6.2. 4 (2) Calculations of bicycle parking requirements shall follow the rules of Section 5 153(a) of this Code. 6 (3) Where bicycle parking is required per subsection (a)(2) above, bicycle 7 parking shall be provided for all dD welling dD welling dD welling dD be provided for all dD welling dD welli 8 vehicle parking is provided relative to the amount of off-street vehicle parking that is required by this Code. 9 10 (4) Where bicycle parking is required due to addition, conversion, or renovation of an existing building, per subsection (a)(3) above, the bicycle parking shall be calculated 11 12 based on the total square footage of the building or lot for all uses after the addition, 13 conversion, renovation or parking expansion. 14 (5) Where bicycle parking is required due to change of use, per subsection 15 (a)(4) above, the bicycle parking shall be calculated based on the occupied area of uses 16 changed. 17 (6) Where a project proposes to construct new nNon-rResidential +USes or 18 increase the area of existing *nNon-rR*esidential *uUses*, for which the project has not identified specific uses at the time of project approval by the Planning Department or Planning 19 20 Commission, the project shall provide the amount of non-residential bicycle parking required 21 for Retail Sales per Table 155.2. 22 23 24 25

subject building, as required by the Section 5.106.4 of the 2013 California Green Building

1			Table 155.2	
2		BICY	CLE PARKING SPACES R	EQUIRED
3 4		Use	Minimum Number of Class 1 Spaces Required	Minimum Number of Class 2 Spaces Required
4 5	<u>RESIDE</u>	NTIAL USES		
6			No racks required.	
7			Provide secure, weather	
8			protected space meeting	
9		Dwelling Units (on	dimensions set in Zoning	
10	155.2.10	lots with 3 units or	Administrator Bulletin No.	None.
11	155.2.10	less)	9, one per unit, easily	
12		,	accessible to residents	
13			and not otherwise used	
14			for automobile parking or	
15			other purposes.	
16			One Class 1 space for	
17			every <i>d<u>D</u>welling Unit.</i>	One nor 20 unite
18		Dwelling # <u>U</u> nits	For buildings containing	One per 20 units.
19		(including SRO	more than 100 <i>dD</i> welling	Dwelling # <u>U</u> nits that are also
20	11	<u>#</u> <i>U</i> nits and	# <u>U</u> nits, 100 Class 1	considered Student Housing
21	.11	<i>s<u>S</u>tudent <u><i>h<u>H</u>ousing</i></u></i>	spaces plus one Class 1	<i>per Section 102.36</i> shall
22		that are <i>dD</i> welling	space for every four	provide 50 percent more
23		<i>₩<u>U</u>nits)</i>	<i>d</i> <u>D</u> welling <u>#</u> Units over	spaces than would otherwise
24			100. Dwelling <u>#U</u> nits that	be required.
25			are also considered	

1			Student Housing <i>per</i>	
2			Section 102.36 shall	
3			provide 50 percent more	
4			spaces than would	
5			otherwise be required.	
6		Group <u><i>hH</i></u> ousing		Minimum two spaces. Two
7		(including SRO	One Class space for	Class 2 spaces for every 100
8		#Units and	every four beds.	
9		—	For buildings containing	beds. Group <u><i>h<u>H</u></i></u> ousing that is
10	.12	s <u>S</u> tudent <u>hH</u> ousing	over 100 beds, 25 Class	also considered Student
11		that are <u><i>gG</i></u> roup	1 spaces plus one Class	Housing per Section 102.36
12		h <u>H</u> ousing;	1 space for every five	shall provide 50 percent
13		Homeless Shelters	beds over 100.	more spaces than would
		are exempt)		otherwise be required.
14		Senior Housing or		
15		Dwelling <u>#U</u> nits		
16				Minimum two one one Two
17		dedicated to senior	One Class 1 space for	Minimum two spaces. Two
18	.13	<i>citizens or</i> persons	every 10 units or beds,	Class 2 spaces for every 50
19		with physical	whichever is applicable.	units or beds, whichever is
20		disabilities;		applicable.
21		Residential Care		
22		<u>Facility</u> facilities		

- 23
- 24 25

1	<u>below</u>	<u>less than 500 guests; 10</u>	each 50 person capacity			
2		<u>Class 1 spaces for facilities</u>				
3		with capacity of greater				
4		<u>than 500 guests.</u>				
5		Minimum two spaces or one	Minimum two spaces or one			
6		Class 1 space for every	Class 2 space for every 2,500			
7	<u>Arts Activities</u>	5,000 square feet of	square feet of publicly-			
8		Occupied Floor Area.	accessible or exhibition space.			
9						
10	<u>Sports Stadium, Arena,</u>		Five percent of venue capacity			
11	Amphitheater, or other venue	One Class 1 space for every	excluding Employees. A portion			
12	of public gathering with a	20 Employees during	of these must be provided in			
13	capacity of greater than	<u>events.</u>	Attended Facilities as described			
14	<u>2,000 people</u>		<u>in Section 155.1(b)(3).</u>			
15	Industrial Uses Category					
16		One Class 1 space for every				
17		<u>12,000 square feet of</u>				
18		Occupied Floor Area,	<u>Minimum of two spaces. Four</u>			
19	Industrial Uses	except not less than two	<u>Class 2 spaces for any use</u>			
20		<u>Class 1 spaces for any use</u>	larger than 50,000 occupied			
21		larger than 5,000 occupied	<u>square feet.</u>			
22		square feet.				
23	3					
24	Institutional Uses Category					
25	Child Care Facility	Minimum two spaces or one	<u>One Class 2 space for every 20</u>			

-			1
1		<u>space for every 20 children.</u>	<u>children.</u>
2 3 4 5 6	<u>Community Facility, Private</u> <u>Community Facility, Public</u> <u>Facility</u>	<u>Minimum two spaces or one</u> <u>Class 1 space for every</u> <u>5,000 square feet of</u> <u>Occupied Floor Area.</u>	Minimum two spaces or one Class 2 space for every 2,500 occupied square feet of publicly-accessible or exhibition area.
7 8 9 10 11 12	<u>Hospital</u>	<u>One Class 1 space for every</u> <u>15,000 square feet of</u> <u>Occupied Floor Area.</u>	One Class 2 space for every 30,000 square feet of Occupied Floor Area, but no less than four located near each public pedestrian entrance.
 13 14 15 16 17 18 19 20 21 	<u>Medical Cannabis</u> <u>Dispensary</u>	<u>One Class 1 space for every</u> 7,500 square feet of Occupied Floor Area.	Minimum two spaces. OneClass 2 space for every 2,500square feet of Occupied FloorArea. For uses larger than50,000 occupied gross squarefeet, 10 Class 2 spaces plus oneClass 2 space for everyadditional 10,000 occupiedsquare feet.
22 23 24 25	<u>Philanthropic Administrative</u> <u>Service, Social Service or</u> <u>Philanthropic Facility</u>	<u>One Class 1 space for every</u> <u>5,000 square feet of</u> <u>Occupied Floor Area</u>	<u>Minimum two spaces for any</u> <u>use greater than 5,000 square</u> <u>feet of Occupied Floor Area,</u>

-		1	
1			and one Class 2 space for each
2			additional 50,000 occupied
3			<u>square feet.</u>
4			Minimum two spaces. One
5	Post-Secondary Educational	One Class 1 space for every	Class 2 space for every 10,000
6	Institution or Trade School	20,000 square feet of	square feet of Occupied Floor
7		Occupied Floor Area.	<u>Area.</u>
8		Five Class 1 spaces for	
9		facilities with a capacity of	
10		less than 500 guests; 10	One Class 2 space for every
11	<u>Religious Facility</u>	Class 1 spaces for facilities	500 seats or for every portion of
12		with a capacity of greater	each 50 person capacity.
13		than 500 guests.	
14			
15			<u>Minimum two spaces. Two</u>
16	Residential Care Facility	<u>None required.</u>	<u>Class 2 spaces for every 50</u>
17			<u>units or beds, whichever is</u>
18			<u>applicable.</u>
19	School	Four Class 1 spaces for	One Class 2 space for every
20	<u>School</u>	<u>every classroom.</u>	<u>classroom.</u>
21			
22			
23			

Sa	les an	d Services Use Category		
.1 -	4 Off	fices	One Class 1 space for every 5,000 occupied square feet.	Minimum two spaces for any office use greater than 5,000 gross square feet, one Class 2 space for each additional 50,000 occupied square feet.
.1.	5 <u>Ser</u> <u>bel</u>	etail Sales <u>and</u> rvices Uses not listed low, including grocery e res	One Class 1 space for every 7,500 square feet of <i>e</i> <u>O</u> ccupied <i>f<u>F</u>loor <i>a</i><u>A</u>rea.</i>	Minimum two spaces. One Class 2 space for every 2,500 sq. ft. of <u>oO</u> ccupied <u>fF</u> loor <u>aA</u> rea. For uses larger than 50,000 <u>occupied</u> gross square feet, 10 Class 2 spaces plus one Class 2 space for every additional 10,000 occupied square feet.
	5 Se Se <i>Lin</i> <i>Ba</i>	<u>ting and Drinking</u> e <u>es,</u> Personal ervices, Financial ervices, <i>Restaurants,</i> mited Restaurants and e rs	One Class 1 space for every 7,500 square feet of <u>&O</u> ccupied <u>fF</u> loor <u>&A</u> rea. <u>One Class 1 space for every</u> <u>5,000 square feet of</u>	Minimum two spaces. One Class 2 space for every 750 square feet of Θ Ccupied f Floor α Area.

1			Occupied Floor Area.	<u>Floor Area, but no less than</u>
2				four located near each public
3				<u>pedestrian entrance.</u>
4				Minimum two spaces. One
5				Class 2 space for every 30
6				rooms
7			<u>One Class 1 space for every</u>	<u>- plus -</u>
8		<u>Hotel, Motel</u>	30 rooms.	
9			<u>50 rooms.</u>	One Class 2 space for every
10				5,000 square feet of Occupied
11				<u>Floor Area of conference,</u>
12				meeting or function rooms.
13		<u>Mortuary</u>	<u>None.</u>	<u>None.</u>
14		Retail space devoted to		
15		the handling of bulky	Minimum two spaces.	
16		merchandise such as	One Class 1 space for	Minimum two spaces. One
17	.17	motor vehicles,	every 15,000 square feet	Class 2 space for every
18		machinery or furniture,	of <i>⊕O</i> ccupied <u><i>f</i>F</u> loor	10,000 square feet of
19		excluding grocery	<i>a</i> <u>A</u> rea.	<i>⊕O</i> ccupied <u><i>f</i>F</u> loor <u>aA</u> rea.
20		stores		
21				
22		<u>Self-Storage</u>	One Class 1 space for every	<u>None.</u>
23			<u>40,000 square feet.</u>	
24		<u>Trade Shop, Retail</u>	One Class 1 space for every	<u>Minimum of two spaces. Four</u>
25		Greenhouse or Nursery	<u>12,000 square feet of</u>	<u>Class 2 spaces for any use</u>

1			<u>Occupied Floor Area,</u>	larger than 50,000 occupied
2			except not less than two	<u>square feet.</u>
3			<u>Class 1 spaces for any use</u>	
4			larger than 5,000 occupied	
5			<u>square feet.</u>	
6				Minimum two spaces. One
7		Post secondary	One Class 1 space for every	Class 2 space for every 10,000
8	.18	educational institution,	20,000 square feet of	square feet of occupied floor
9		including trade school	occupied floor area.	area.
10				
11	.19	Elementary School	Two Class 1 spaces for	One Class 2 space for every
12		Liementary Senoor	every classroom.	classroom.
13	20	Secondary School (Middle	Four Class 1 spaces for	One Class 2 space for every
14	.20	School and High School)	every classroom.	classroom.
15				One Class 2 space for every
16			One Class 1 space for every	30,000 square feet of occupied
17	.21	Hospitals or In-patient	15,000 square feet of	floor area, but no less than four
18		<i>Clinic</i>	occupied floor area.	located near each public
19			occupica fioor area.	pedestrian entrance.
20				
21				One Class 2 space for every
22		Medical Offices or Out-	One Class 1 space for every	15,000 square feet of occupied
23	.22		5,000 square feet of	floor area, but no less than four
24		pan em cume	occupied floor area.	located near each public
				pedestrian entrance.
24 25				pedestrian entrance.

1 2 3 4 5	.23	<i>Theaters, Assembly and</i> <i>Entertainment,</i> <i>Amusement Arcade,</i> <i>Bowling Alley, Religious</i>	Five Class 1 spaces for facilities with a capacity of less than 500 guests; 10 Class 1 spaces for facilities	One Class 2 space for every 500 seats or for every portion of each 50 person capacity.
6		<i>Facility</i>	with capacity of greater than 500 guests.	
7 8 9 10 11	.24	Stadium, Arena, Amphitheater or other venue of public gathering with a capacity of greater than 2,000 people	<i>One Class 1 space for every</i> 20 Employees during events.	Five percent of venue capacity, excluding Employees. A portion of these must be provided in Attended Facilities as described in Section 155.1(b)(3).
12 13 14 15 16 17 18 19 20	.25	Hotel, Motel, Hostel	One Class 1 space for every 30 rooms.	Minimum two spaces. One Class 2 space for every 30 rooms, plus One Class 2 space for every 5,000 square feet of occupied floor area of conference, meeting or function rooms.
21 22 23	.26	Self-Storage, Warehouse, Greenhouse or Nursery (Non-Retail)	One Class 1 space for every 40,000 sq. ft.	None.
24 25	.27	Non-Retail Sales and	One Class 1 space for	Minimum of two spaces.

-			
1	Services not listed below	every 12,000 square feet	Four Class 2 spaces for any
2	Light Manufacturing,	of <u><i>oO</i></u> ccupied <u><i>fF</i></u> loor	use larger than 50,000 gross
3	Wholesale Sales, Trade	<i>a<u>A</u>rea, except not less</i>	square feet.
4	Shop, Catering Service,	than two Class 1 spaces	
5	Business Goods and	for any use larger than	
6	Equipment Repair,	5,000 occupied square	
7	Business Service,	feet.	
8	Laboratory, Integrated		
9	PDR, Small Enterprise		
10	Workspace, Greenhouse		
11	or Nursery (Retail)		
12		One Class 1 space for every	
13	<u>Commercial Storage,</u>	40,000 square feet of	None.
14	Wholesale Storage	Occupied Floor Area.	
15			Minimum two and one for any
16			Minimum two spaces for any
17		One Class 1 space for every	Office Use greater than 5,000
18	<u>Office</u>	<u>5,000 square feet of</u>	square feet of Occupied Floor Area, and one Class 2 space for
19		Occupied Floor Area.	
20			each additional 50,000
21			occupied square feet.
22	Utility and Infrastructure Uses	<u>Category</u>	
23	Utility and Infrastructure		
24	Uses not listed below	<u>None required.</u>	<u>None required.</u>
25			

1 2		Public Uses including		Minimum two spaces or One
3	.28	<i>Museum, Library,</i> Community Center, and Arts Activities	Minimum two spaces or One Class 1 space for every	Class 2 space for every 2,500 occupied square feet of
4			5,000 square feet.	publicly- accessible or
5				exhibition area.
6			None are required.	
7	.29	Non-accessory automobile garage or lot, whether publicly or	However, if Class 1 spaces	
8			that can be rented on an	One Class 2 space for every 20
9			<i>hourly basis are provided,</i>	auto spaces, except in no case
10			they may count toward the	less than six Class 2 spaces.
11		privately accessible	garage's requirement for	
12			Class 2 spaces.	
13				
14	.30	Child Care	Minimum two spaces or 1	One Class 2 space for every 20
15			space for every 20 children.	children.
16	.31	<i>Mortuary</i>	None.	None.

- 17
- 18

SEC. 155.4. REQUIREMENTS FOR SHOWER FACILITIES AND LOCKERS.

(a) Applicability. Requirements for shower facilities and lockers are applicable under
 the provisions of Section 155.2(a)(1) through (a)(4) for uses defined under subsection (c)
 below. Subject uses shall provide shower and clothes locker facilities for short-term use of the
 tenants or Employees in that building. When shower facilities and lockers are required due to
 additions to, conversion, or renovation of uses, facilities shall be calculated based on the total
 square footage of the building or lot after the addition, conversion or renovations.

(b) Effective Date. The effective date of the requirements of this Section, shall be
 either November 19, 1998, which is the date that the requirements originally became effective
 by Ordinance 343-98, or the date a subsequent modification, if any, became effective.

- 4
- (c) Requirements.

$7 \qquad \frac{E}{10}$ $9 \qquad \frac{In}{10}$ $10 \qquad \frac{R}{10}$ $11 \qquad \frac{In}{56}$ $13 \qquad \frac{In}{10}$	Jses Entertainment, Arts and Recreation Uses; Industrial Uses; Institutional Uses; Non- Retail Sales and Services Uses; Utility and Infrastructure Uses; Offices; Post- Secondary educational institution,	Minimum Shower Facility and Lockers Required
$ \begin{array}{c} 8 \\ 9 \\ 10 \\ 11 \\ 12 \\ 13 \end{array} \begin{array}{c} \underline{F} \\ F$	ndustrial Uses; Institutional Uses; Non- Retail Sales and Services Uses; Utility and Infrastructure Uses; Offices; Post-	- One shower and six clothes lockers where the
14 15 16 17 18 19 20 21 22 W	Ancluding trade school; Elementary and Secondary School; Child Care; Hospitals and In-Patient Clinic, Medical Offices or Out-Patient Clinic; Public Uses including Auseum, Library, Community Center, and Art Services; Light Manufacturing, Wholesale sales, Trade Shop, Catering Services, Business Goods and Equipment Repair, Business Service, Laboratory, Integrated PDR, Small Enterprise Norkspace; and Trade Shop	 <i>•O</i>ccupied <i>fF</i>loor <i>aA</i>rea exceeds 10,000 square feet, Two showers and 12 clothes lockers where the <i>•O</i>ccupied <i>fF</i>loor <i>aA</i>rea exceeds 20,000 square feet but is no greater than 50,000 square feet, Four showers and 24 clothes lockers are required where the <i>•O</i>ccupied <i>fF</i>loor <i>aA</i>rea exceeds 50,000 square feet.
23 R	Retail Sales <i>and Services Uses, except as</i>	- One shower and six clothes lockers where the
24	isted above Restaurant, Limited	ΘO ccupied <u><i>fF</i></u> loor <u><i>a</i>A</u> rea exceeds 25,000 square

1	Restaurants, Bars; Personal Services	feet but is no greater than 50,000 square feet,
2		- Two showers and 12 clothes lockers where the
3		$\Theta \underline{O}$ ccupied <u>fF</u> loor <u>aA</u> rea exceeds 50,000 square
4		feet.

(d) Exemptions. An owner of an existing building subject to the requirements of this
Section 155.4 shall be exempt from <u>sSubsection</u> (c) upon submitting proof to the Zoning
Administrator that the owner has made arrangements with a <u>Gym health club</u> or other facility,
located within three blocks of the building, to provide showers and lockers at no cost to the
Employees who work in the owner's building.

¹⁰ SEC. 164. SAN FRANCISCO RESIDENT PLACEMENT AND TRAINING PROGRAM.

11 (a) The City has determined in its certification of the Downtown Plan Environmental 12 Impact Report and in its findings and studies leading to the adoption of Section 313 413 of the 13 *Planning this* Code that San Francisco and regional traffic and transit problems will become 14 more intolerable as the number of nonresident employees increases in San Francisco as a 15 result of new office development. In order to mitigate those adverse traffic and transit impacts, 16 while protecting the City's residential areas from unwanted increases in density, the people 17 determine that a policy of maximizing resident employment training and placement 18 opportunities is needed.

(b) Requirement. For any new building or additions to or conversion of an existing
building in C-3 Districts where the gross square feet of new, converted or added floor area for *e*Office #Use equals at least 100,000 square feet, the project sponsor shall be required to
provide employment brokerage services for the actual lifetime of the project, as provided in
this Subsection. Prior to the issuance of the first permit of occupancy (for this purpose Section
149(d) shall apply), the project sponsor shall: (1) prepare a local employment program to be
approved by the Director of Planning, or his or her designee, and to be implemented by the

provider of employment *broker-age brokerage* services; and (2) execute an agreement with the
 <u>Planning</u> Department of City Planning, or its designee, for the provision of employment
 brokerage services and implementation of the local employment program. The local
 employment program shall be designed:

5

* * * *

* * * *

(5) To carry out other activities determined by the <u>*Planning*</u> Department of City
 Planning, or its designee, to be reasonable and appropriate in meeting the purpose of this
 requirement.

9

SEC. 165. CHILD_CARE PLANS AND CHILD-CARE BROKERAGE SERVICES IN C-3 DISTRICTS.

(a) **Purpose**. This Section is intended to assure that adequate measures are
 undertaken and maintained to minimize the child-care impacts created by additional office
 employment in the downtown, in a manner consistent with the objectives and policies of the
 <u>General Master</u> Plan, by facilitating the development, expansion and maintenance of
 affordable, quality child-care programs and auxiliary services, the latter including, but not
 limited to, resource and referral services.

18 (b) **Requirement**. For any new building or additions to or conversion of an existing 19 building in the C-3 District where the gross square feet of new, converted or added floor area 20 for Θ office #Use equals at least 100,000 square feet, the project sponsor shall be required to 21 provide on-site child-care brokerage services for the actual lifetime of the project. For any new 22 building or additions to or conversion of an existing building in the C-3 District where the gross 23 square feet of new, converted or added floor area for θO flice HU se equals at least 50,000 square feet, the project sponsor shall be required to provide child-care brokerage services for 24 the lifetime of the project, by either: (1) providing such services on-site or, (2) providing such 25

1 services through a consortium of like- sized sponsors, where such services are made 2 available within a radius of two city blocks from the sponsor's project or (3) subcontracting 3 with a child-care brokerage service already serving a project within a radius of two city blocks from the sponsor's project. Prior to the issuance of the first certificate of occupancy, the 4 5 project sponsor shall execute an agreement with the *Planning* Department of *City Planning* for 6 the provision of child-care brokerage services as provided in this Section 165 and preparation 7 of a child-care plan to be approved by the Director of Planning and implemented by the 8 provider of child-care brokerage services. The procedure set forth in Section 149(b) governing 9 notice to the Zoning Administrator and issuance of the first certificate of occupancy shall also be applicable with respect to the requirements of this Section. The child-care plan and child-10 11 care brokerage services shall be designed:

12

2

* * * *

* * * *

(8) To carry out other activities determined by the <u>*Planning*</u> Department of *City Planning* to be appropriate to meeting the purpose of this requirement.

15

SEC. 172. COMPLIANCE OF STRUCTURES, OPEN SPACES AND OFF-STREET PARKING AND LOADING REQUIRED.

18 ****

(d) Existing <u>*lLive/wWork #Units, or those newly created or expanded within the existing*exterior walls of a structure, so long as they conform to all Building Code requirements, shall
not be considered an enlargement, construction, reconstruction, alteration or relocation for
purposes of this Section.
(e) Any structure containing one or more live/ work units on the effective date of
</u>

Ordinance No. 412-88 (effective October 10, 1988) must provide off-street parking for

25 *lL*ive/*w*Work *uU*nits, *but only to the extent of*:

1 (1) any off-street parking which existed on the lot on said effective date, and, in addition, 2 (2) the amount of off-street parking which would be required for any increase in the 3 number of live/work units within the structure since the effective date. SEC. 175. APPROVAL OF PERMITS. 4 (a) No application for a building permit or other permit or license, or for a permit of 5 6 Occupancy, shall be approved by the *Planning* Department of *City Planning*, and no permit or 7 license shall be issued by any City department, which would authorize a new use, a change of 8 use or maintenance of an existing use of any land or structure contrary to the provisions of this Code. 9 * * * * 10 SEC. 175.5. APPLICABILITY OF WESTERN SOMA CONTROLS TO PENDING 11 12 PROJECTS IN THE SALI DISTRICT. * * * * 13 (c) Definitions. The following definitions shall apply to this Section: 14 * * * * 15 (6) "Western SoMa Controls" shall mean all Ordinances adopted in furtherance 16 17 of the Western SoMa Area Plan Process, including but not limited to Ordinance Numbers ____ 18 <u>____, and _____</u>, and associated amendments to the Planning Code, Zoning Map, and Administrative Code. 19 SEC. 175.6. EFFECTIVE DATE OF THE EASTERN NEIGHBORHOODS ZONING 20 21 CONTROLS. * * * * 22 23 (b) Applicability. This Section applies only to the specific types of development projects identified herein and that are subject to changed regulations or procedures as a result 24 of the Eastern Neighborhoods Controls and are located in an Eastern Neighborhoods Mixed 25

1 Use District, an SLI District, or any PDR, R, or NC District located within the boundaries of the 2 Eastern Neighborhoods Project Area pursuant to Section 423 327.2(1). This Section shall not 3 apply to any other project. * * * * 4 (e) Effect of Amendments on Projects for Which No Project Approval Has 5 6 **Occurred.** A Code Conforming Project for which a Development Application first was filed 7 with the Planning Department during any of the time periods identified in this Subsection and 8 that did not obtain Project Approval prior to the effective date of the Eastern Neighborhoods 9 Controls shall be governed by Subsection (d), above, except as specifically modified below: * * * * 10 (2) For Non-Residential Code Conforming projects that filed a first Development 11 12 Application with the Planning Department between January 19, 2007 and August 29, 2007: 13 (A) Subsection (e)(1), above, shall apply; 14 (B) The impact fees set forth in Section 423 327 of the Eastern 15 Neighborhoods Controls shall apply, except that the fees set forth in Tables 423.3A and 423.3B 327.3, regardless of fee tier, shall be reduced to \$3 per gross square foot of *n*Non-*r*Residential 16 17 #Use; and 18 (3) For Non-Residential Code Conforming projects that filed a first Development Application with the Planning Department between August 30, 2007 and April 17, 2008 and 19 20 for Residential Code Conforming Projects that filed a first Development Application with the 21 Planning Department between April 1, 2006 and April 17, 2008. 22 (A) Subsection (e)(1), above, shall apply: 23 (B) The impact fees set forth in Section 423 327 of the Eastern 24 Neighborhoods Controls shall apply; and 25

1	(C) The housing requirements for residential projects as set forth in
2	Section <u>419</u> of the Eastern Neighborhoods Controls shall apply.
3	SEC. 179.1. LEGITIMIZATION OF USES LOCATED IN THE EASTERN
4	NEIGHBORHOODS.
5	* * * *
6	(g) Fee Amount. Any use authorized under Subsection (f) above shall, in addition to
7	any applicable application fees, pay for the area being legitimized the following impact fees:
8	(1) If the use is legitimizing as θO ffice, (as defined in Sec. 102)
9	(A) If the project is subject to the Transit Impact Development Fee (as
10	defined in Section 411), a \$2.00/gross square foot Transit Impact Development Fee.
11	(B) If the project is subject to the Jobs-Housing Linkage Fee (as defined
12	in Section 413), an \$8.50/gross square foot Jobs-Housing Linkage Fee.
13	(C) No Eastern Neighborhoods Impact Fees shall be charged.
14	(2) If the use is legitimizing as Retail or Entertainment (as defined in Section
15	401)
16	(A) If the project is subject to the Transit Impact Development Fee (as
17	defined in Section 411), a \$2.00/gross square foot Transit Impact Development Fee.
18	(B) If the project is subject to the Jobs-Housing Linkage Fee (as
19	described in Sec. 413), a \$7.20/gross square foot Jobs-Housing Linkage Fee.
20	(C) No Eastern Neighborhoods Impact Fees shall be charged.
21	(4) (3) If the use is legitimized as any other use authorized under Subsection (f)
22	above, the use shall pay the Jobs-Housing Linkage Fee and Transit Impact Development Fee
23	in the amount applicable as of January 18, 2009.
24	* * * *
25	

SEC. 186.1. EXEMPTION OF NONCONFORMING USES IN NEIGHBORHOOD COMMERCIAL DISTRICTS.

3

* * * *

(d) **Discontinuance.** A nonconforming use *which* that is discontinued for a period of 4 three years, or otherwise abandoned or changed to another use *which that* is listed in Article 7 5 6 of this Code as a principal or conditional use for the district in which the use is located shall 7 not be reestablished, except for in the following instances: For purposes of this Subsection, the 8 period of nonuse for a nonconforming use to be deemed discontinued 9 (1) *iI*n the North Beach, and Castro Street Neighborhood Commercial Districts, and in the Haight Street Neighborhood Commercial Districts, the Lower Haight Street Tobacco 10 Paraphernalia Restricted Use Subdistrict, and the Polk Street Neighborhood Commercial District for 11 12 Tobacco Paraphernalia Establishments, as defined in Sections 227(v) 102 and 790.123 of this Code, 13 only, the period of non-use for a nonconforming use to be deemed discontinued shall be eighteen (18) 14 months, except in the North Beach Neighborhood Commercial District, the period of non-use 15 for a Restaurant use, as defined in Section 790.91, to be deemed discontinued shall be three 16 years. 17 (2) In the Polk Street Neighborhood Commercial Districts for Tobacco Paraphernalia 18 Establishments, as defined in Sections 102 and 790.123 of this Code, only, the period of non-use for a 19 nonconforming use to be deemed discontinued shall be eighteen (18) months. 20 (3) For Formula Retail uses in any <u>*Đd*</u> istrict that prohibits or requires Conditional 21 Use authorization for Formula Retail uses, the period of non-use to be deemed discontinued

- is 18 months.
- 23
- 24 SEC. 201. CLASSES OF USE DISTRICTS.
- 25

* * * *

- 1 In order to carry out the purposes and provisions of this Code, the City is hereby
- 2 divided into the following classes of use districts:

<u>Public Use Districts (P)</u> (Defined in Sec. 234 211-211.2)				
<u>P</u>	Public Use District (Defined in Sec. 211-211.2)			
	Residential Districts (Defined in Sec. 209.1-209.4)			
	(NOTE TO PUBLISHER, center text in this box)			
RH-1(D)	Residential, House Districts, One-Family (Detached Dwellings) (Defined Sec. 209.1)			
RH-1	Residential, House Districts, One-Family (Defined in Sec. 209.1)			
RH-1(S)	Residential, House Districts, One-Family with Minor Second Unit (Defin in Sec. 209.1)			
RH-2	Residential, House Districts, Two-Family (Defined in Sec. 209.1)			
RH-3	Residential, House Districts, Three-Family (Defined in Sec. 209.1)			
RM-1	Residential, Mixed Districts, Low Density (Defined in Sec. 209.2)			
RM-2	Residential, Mixed Districts, Moderate Density (Defined in Sec. 209.2)			
RM-3	Residential, Mixed Districts, Medium Density (Defined in Sec. 209.2)			
RM-4	Residential, Mixed Districts, High Density (Defined in Sec. 209.2)			
RTO	Residential, Transit-Oriented Neighborhood Districts (Defined in Sec. 209.4)			
RTO-M	Residential, Transit-Oriented – Mission Neighborhood Districts (Defined Sec. 209.4)			

Residential-Commercial Districts (RC) (Defined in Sec. 209.3)									
RC-3 Residential-Commercial Districts, Medium Density (Defined in Sec. 209.3)									
RC-4 Residential-Commercial Districts, High Density (Defined in Sec. 209.3)									
* * *	* * * *								
Neighborhood Commercial Restricted Use Districts and Subdistricts (Defined in									
	Sec. <u>249,</u> 781 <u>and 784</u>)								
Taraval Sti	reet Restaurant Subdistrict (Defined in Sec. 781.1)								
Geary Bou	levard Formula Retail Pet Supply Store and Formula Retail Eating and Drinkir								
Subdistrict	(Defined in Sec. 781.4)								
Mission St	Mission Street Formula Retail Restaurant Subdistrict (Defined in Sec. 781.5)								
North Bead	North Beach Financial Service, Limited Financial Service, and Business or Professional								
Service Su	ubdistrict (Defined in Sec. 781.6)								
Chestnut S	Street Financial Subdistrict (Defined in Sec. 781.7)								
Vission Ale	lission Alcoholic Beverage Special Use District (Defined in Sec. <u>249.60</u> 781.8)								
Haight Stre	laight Street Alcohol Special Use District (Defined in Sec. 781.9)								
17th and R	7th and Rhode Island Street Grocery Store Special Use District (Defined in Sec. 249.61								
781.10)									
Third Street Alcohol Restricted Use District (Defined in Sec. <u>249.62782</u>)									
Divisadero	Divisadero Street Alcohol Restricted Use District (Defined in Sec. 783)								
Lower Hai	ght Street Alcohol Restricted Use District (Defined in Sec. 784)								
Lower Haig	ht Street Tobacco Paraphernalia Restricted Use District (Defined in Sec. 786)								

Fringe Fin	ancial Service Restricted Use District (Defined in Sec. 249.35)						
	Commercial Districts (C) (Defined in Sec. 210.1 and 210.2)						
C-2 Community Business Districts (Defined in Sec. 210.1)							
C-2 Community Business Districts (Defined in Sec. 210.1) C-3-0 Downtown Office District (Defined in Sec. 210.2)							
C-3- O(SD) Downtown Office Special Development District (Defined in Sec. 210.2)							
	Downtown Retail District (Defined in Sec. 210.2)						
C-3-G	Downtown General Commercial District (Defined in Sec. 210.2)						
C-3-S	Downtown Support District (Defined in Sec. 210.2)						
	Industrial Districts (Defined in Sec. 210 <u>.4</u> and Sec. 802.4)						
M-1	Light Industrial Districts (Defined in Sec. 210.45)						
M-2	Heavy Industrial Districts (Defined in Sec. 210. <u>4</u> 6)						
	Production Distribution Repair (PDR) Districts Category						
	(Defined in Sec. 210. 37)						
PDR-1-B	Production Distribution and Repair - Light Industrial Buffer (Defined in Sec. 210. <u>3</u> 8)						
PDR-1-D	Production Distribution and Repair - Design (Defined in Sec. 210.39)						
PDR-1-G	Production Distribution and Repair - General (Defined in Sec. 210. <u>3</u> 40)						
PDR-2	Core Production Distribution and Repair - Bayview (Defined in Sec. 210. <u>3</u> 44)						
* * *	* *						
SEC. 202.	2. LOCATION AND OPERATING CONDITIONS.						
* * *							
(e)	Institutional Uses. The Institutional Uses listed below shall be subject to the						
correspon	ding conditions:						
	(1) Medical Cannabis Dispensaries. Medical Cannabis Dispensaries are						
equired to meet all of the following conditions:							
-							

(A) Medical Cannabis Dispensary shall apply for a permit from the
 Department of Public Health pursuant to Section 3304 of the San Francisco Health Code prior
 to submitting an application to the Planning Department;

4 (B) If medical cannabis is smoked on the premises, tThe parcel containing the 5 *m*Medical *e*Cannabis *d*Dispensary shall not be located less than 1,000 feet from *the a* parcel 6 containing the grounds of an *elementary or secondary* School, public or private, or a Public 7 Facility, Community Facility, or Private Community Facility that primarily serves persons under 8 18 years of age, unless not required by State law and, regardless of whether medical cannabis is 9 smoked on the premises, if the dispensary was not in operation as of April 1, 2005, as defined in 10 Subsection (i), it is located not less than 1,000 feet from the parcel containing the grounds of an elementary or secondary school, public or private, if the dispensary was not in operation as of April 1, 11 12 2005, as defined in Subsection (i), it is located not less than 1,000 feet from the parcel containing the grounds of an elementary or secondary school, public or private, or a community clubhouse that 13 primarily serves persons under 18 years of age, or a Public Facility or Community Facility that 14 15 primarily serves persons under 18 years of age; Smoking on the premises of a Medical Cannabis

16 *Dispensary located within 1000 feet of a School, public or private, or a Public Facility, Community*

17 *Facility, or Private Community Facility that primarily serves persons under 18 years of age is not*

- 18 <u>permitted.</u>
- **** (D) Regardless of whether medical cannabis is smoked on the premises,
 the parcel containing the *mM*edical *eC*annabis *dD*ispensary shall not be located on the same
 parcel as a facility providing substance abuse services that is licensed or certified by the State
 of California or funded by the Department of Public Health;

- (F) Upon acceptance of a complete application for a building permit for a
 *m<u>M</u>*edical *e*<u>C</u>annabis *d*<u>D</u>ispensary, the Planning Department shall cause a notice to be posted

on the proposed site and shall cause written notice to be sent via U.S. Mail to all owners and
occupants of properties within 300 feet of the subject lot in the same Assessor's Block and on
the block face across from the subject lot as well as to all individuals or groups that have
made a written request for notification regarding specific medical cannabis dispensaries;

- * * * * 5 6 (H) After this 30-day period, the Planning Commission shall schedule a 7 hearing to consider whether to exercise its discretionary review powers over the building 8 permit application for a *m*Medical *e*Cannabis *d*Dispensary. The scheduling and the mailed 9 notice for this hearing shall be processed in accordance with Section 312(e) of this Code; and (I) Any permit issued for a *m*Medical *e*Cannabis *d*Dispensary shall contain 10 the following statement in boldface type: "Issuance of this permit by the City and County of 11 12 San Francisco is not intended to and does not authorize the violation of State or Federal law." * * * * 13 SEC. 202.3. LIMITATION ON CHANGE IN USE OR DEMOLITION OF GENERAL 14 15 GROCERY STORE USE. 16 Notwithstanding any other provision of this Article, a change in use or demolition of a 17 General Grocery Store use, as set forth in Section 102 and as further defined in Section 18 790.102, which use exceeds 5,000 gross square feet shall require Conditional Use authorization pursuant to Section 303 of this Code. This Section shall not authorize a change 19 20 in use if the new use or uses are otherwise prohibited. 21 SEC. 204.5. PARKING AND LOADING AS ACCESSORY USES. In order to be classified as an accessory use, off-street parking and loading shall meet 22 23 all of the following conditions:
- 24
- 25

1 (a) Location. Such parking or loading facilities shall be located on the same lot as the 2 structure or use served by them. (For provisions concerning required parking on a separate lot 3 as a principal or conditional use, see Sections 156, 159, 160 and 161 of this Code.) (b) Parking Accessory to Dwellings. Unless rented on a monthly basis to serve a 4 5 *dD*welling *HU*nit pursuant to Section 204.5(b)(1), below, accessory parking facilities for any 6 dwelling in any R District shall be limited, further, to storage of private passenger automobiles, 7 private automobile trailers and boats, and trucks of a rated capacity not exceeding three-8 quarters of a ton. Notwithstanding any provision of this Code to the contrary, the following 9 shall be permitted as an accessory use: (1) Lease of lawfully existing off-street residential parking spaces by the property 10 11 owner or manager, for a term of no less than one month, is permitted as follows: 12 (A) for use by any resident of a dD welling HU nit located on a different lot 13 within 1.250 feet of such parking space or 14 (B) for use by any resident of a dD welling HU nit located on a different lot 15 within the City and County of San Francisco so long as no more than five (5) spaces are 16 rented to those who live beyond 1,250 feet of such parking space. 17 (c) Parking Exceeding Accessory Amounts. Accessory parking facilities shall include only 18 those facilities which do not exceed the amounts permitted by Section 151(c) or Table 151.1. 19 Off-street parking facilities which exceed the accessory amounts stated in Section 151(c) shall be 20 classified as <u>a separate use</u> either a principal or a conditional use, and may be principally or 21 conditionally permitted as indicated in the zoning control table for depending upon the use provisions 22 applicable to the district in which such facilities are located. This subsection (c) does not apply to 23 districts subject to Section 151.1, which establishes maximum amounts of accessory parking for all uses in those districts. 24 SEC. 207. DWELLING UNIT DENSITY LIMITS. 25

Mayor Lee BOARD OF SUPERVISORS

* * * *

* * * *

(b) Rules for Calculating Dwelling Unit Density. In districts that establish a
maximum dwelling unit density, the following rules shall apply in the calculation of dwelling
unit density under this Code:

5 (1) *The entire amount of lot area per Dwelling Unit specified by the Code shall be required for each Dwelling Unit on the lot.* A remaining fraction of one-half or more of the
7 minimum of lot area per Dwelling Unit shall be adjusted upward to the next higher whole
8 number of Dwelling Units.

9

(6) In Neighborhood Commercial Districts, the dwelling unit density shall be at a
density ratio not exceeding the number of Dwelling Units permitted in the nearest <u>*R Residential*</u>
District, provided that the maximum density ratio shall in no case be less than the amount set
forth in the Zoning Control Table for the district in which the lot is located. The distance to
each <u>*R Residential*</u> District shall be measured either from the midpoint of the front lot line or
from a point directly across the street therefrom, whichever permits the greater density.

¹⁷ SEC. 208. DENSITY LIMITATIONS FOR GROUP HOUSING OR HOMELESS SHELTERS.

Except for <u>sSingle <u>rR</u>oom <u>oO</u>ccupancy <u>rU</u>nits in the South of Market Mixed Use
 Districts, the density limitations for Group Housing or Homeless Shelters, as described in
 Sections 102, 790.88(b) and (c) and 890.88(b) and (c) of this Code, shall be as follows:
</u>

(a) For Group Housing, the maximum number of Bedrooms on each Lot shall be as
specified in the Zoning Control Table *table* for the District in which the Lot is located, except
that in RTO, RTO-M, RCD, UMU, MUG, WMUG, MUR, MUO, WMUO, RED, RED-MX, SPD,
DTR, and all NCT Districts the density of Group Housing shall not be limited by lot area, and
except that for Lots in NC Districts, the group housing density shall not exceed the number of

1	Bedrooms permitted in the nearest Residential District provided that the maximum density not										
2	be less than the amount permitted by the ratio specified for the NC District in which the lot is										
3	located. For Homeless Shelters, the maximum number of beds on each lot shall be regulated										
4	per the requirements of the Standards of Care for City Shelters contained in Administrative										
5	Code, Chapter 20, Article XIII, in addition to the applicable requirements of the Building Code										
6	and Fire Code.										
7	* * * *										
8	SEC. 209.1. RH (RES	DENTIAL, H	OUSE) DIS ⁻	TRICTS.							
9	* * * *										
10	Table 209.1										
11	2		TROL TAB	LE FOR	RH DIST	RICTS					
12	Zanian Ostanomi	§									
13	Zoning Category	References	RH-1(D)	RH-1	RH-1(S)	RH-2	RH-3				
14											
15	BUILDING STANDARI	DS									
16	Massing and Setbacks	;									
17		§§ 102, 105,	No portion of	of a Dwel	ling	No portion					
18		106, 250-		-	-	of a					
19		252, 253,	than 35 fee			Dwelling					
20	Height and Bulk	260, 261,	uses other th				Varies, but				
21	Limits	270, 271.	be construct			may <i>not</i> be	generally 40 feet				
22		See also	prescribed h		it, which	taller than					
23		Height and	-	-	<u> </u>	40 feet.					
24		Bulk District	<i>is generally 40 feet.</i> Per § 261 the height limit may be			Structures					
25				3							

	Maps.	decrease	ed or incre	ased	<u>with</u> <u>uses</u>				
		based or	n the slope	e of the	other than				
		lot.			<u>Dwellings</u>				
					<u>may be</u>				
					<u>constructed</u>				
					<u>to the</u>				
					<u>prescribed</u>				
					<u>height limit.</u>				
					Per § 261				
					the height				
					limit may				
					be				
					decreased				
					based on				
					the slope				
					of the lot.				
* * * *	* * * *	* * * *			* * * *	* * * *			
Street Frontage and Public Realm									
* * * *	* * * *	* * * *	* * * *	* * * *	* * * *	* * * *			
Parking Lot	§ 156	₽	₽	₽	₽	₽			

25

Automotive Use Category

4			_							
1	Automotive I	Jses*	§ 102	NP	NP	NP	NP	NP		
2 3 4	Parking Gara Private	ge, {	§ 102	С	С	С	С	С		
4 5	Parking Lot, P.	<u>rivate</u>	<u>§ 102</u>	<u>C</u>	<u>C</u>	<u>C</u>	<u>C</u>	<u>C</u>		
6	* * * *	·								
7	SEC. 209.2.	RM (RESII	DENTIAL, MI	XED) DIST	RICTS.					
8	* * * *	•	·	Ĩ						
9				Table 2	09.2					
10		zo	NING CONT	ROL TABL	E FOR	RM DIST	RICTS			
11	Zoning	§								
12	Category	s Reference	RM-1	RM-2	i	RM-3	RM-4			
13	Calegory	Reference	50							
14			_							
15	BUILDING ST	randard:	S							
16	Massing and	Setbacks								
17		§§ 102,								
18		105, 106,								
19	Height and	250-252,								
20	Bulk Limits	253, 260,	Varies, Se	e Height ar	nd Bulk	Map and	reference	ed sections.		
21		261, 270,								
22		271								
23										
24	* * * *	* * * *	* * * *							
25	* * * *									

RESIDENTIAL STANDARDS AND USES

2

* * * *

~ ~ ~ ~ ~								
Residential Uses								
Residential Density, Dwelling Units	§ 207	square feet	Up to one unit per 600 square feet of lot area.	Up to one unit per 400 square feet of lot area.	Up to one unit per 200 square feet of lot area <u>(8)</u>			
* * * *	* * * *	* * * *	* * * *	* * * *	* * * *			
NON-RESIDE * * * * Automotive U			ID USES					
Automotive Uses*	§ 102	NP	NP	NP	NP			
Parking Garage, Private	§ 102	С	С	с	с			
<u>Parking Lot,</u> <u>Private</u>	<u>§ 102</u>	<u>C</u>	<u>C</u>	<u>C</u>	<u>C</u>			
* * * *								
* * * *								
(8) For purposes of this calculation, a Dwelling Unit in this district containing no more than								
500 square feet of net floor area and consisting of not more than one habitable room in addition to a								
kitchen and a bathroom may be counted as equal to three-quarters of a Dwelling Unit.								

SEC. 209.3. RC (RESIDENTIAL-COMMERCIAL) DISTRICTS.								
Table 209.3 ZONING CONTROL TABLE FOR RESIDENTIAL-COMMERCIAL DISTRICTS								
Zoning Category BUILDING STANDARDS	§ References	RC-3	RC-4					
Massing and Setbacks								
Height and Bulk Limits	§§ 102, 105, 106, 250-252, 260, 261, 270, 271	Varied. See also Maps.	Height and Bulk Distric					
* * * *	* * * *	* * * *						
* * * *	-							
RESIDENTIAL STANDA	RDS AND USES							
* * * *								
Residential Uses								
Residential Density, Dwelling Units	§ 207	Up to one unit per 400 square feet of lot area.	Up to one unit per 200 square feet of lot area density limits in the Va Ness SUD (§ 243). <u>(7)</u>					
* * * *	* * * *	* * * *	* * * *					
NON-RESIDENTIAL STA	NDARDS AND USE	S						

1	Automotive Use Category								
2	Automotive Uses*	§ 102, 202.2(b)	С	С					
3 4	Parking Garage, Private	§ 102	NP	NP					
5	Parking Lot, Public	§ 102	NP	NP					
6	* * * *	* * * *	* * * *	* * * *					
7 8	* * * *								
8 9	Sales and Service Catego	ry							
10	Retail Sales and Service Uses*	§§ 102, 202.2(a)	P (4)	P (4)					
11 12	* * * *	* * * *	* * * *	* * * *					
12	Massage Establishment	<u>§ 102</u>	<u>NP</u>	<u>NP</u>					
14	* * * *	* * * *	* * * *	* * * *					
15	* * * *	1	L						
16 17	(7) For purposes of th	nis calculation, a Dwe	<u>lling Unit in this dist</u>	rict containing no more than					
18	500 square feet of net floor a	rea and consisting of	not more than one ho	abitable room in addition to a					
19	kitchen and a bathroom may	be counted as equal to	o three-quarters of a	<u>Dwelling Unit.</u>					
20	SEC. 209.4. RTO (RESID	ENTIAL TRANSIT	ORIENTED) DIST	RICTS.					
21	* * * * Table 200 4								
22	Table 209.4 ZONING CONTROL TABLE FOR RTO DISTRICTS								
23									
24	Zoning Category §	References RTO		RTO-M					
25									

BUILDING STANDARDS		
Massing and Setbacks		
Height and Bulk Limits	§§ 102, 105, 106, 250-252, 260, 261 <u>.1</u> , 270, 271	Varies. See Height and Bulk Map and referenced sections.
* * * *	* * * *	* * * *
Street Frontage and Publi	c Realm	
* * * *	c Realm * * * *	* * *
-		* * * * As specified in § 155(r) <i>certain streets and districts are</i> <i>required to have "active commercial uses." In RTO Distri</i> curb cuts are restricted on <i>certain specified streets and</i> Transit Preferential, Citywide Pedestrian Network, Neighborhood Commercial Streets or official City bicycle routes or bicycle lanes.
* * * * Street Frontage, Parking and Loading Access	* * * *	As specified in § 155(r) <i>certain streets and districts are</i> <i>required to have "active commercial uses." In RTO Distri</i> curb cuts are restricted on <i>certain specified streets and</i> Transit Preferential, Citywide Pedestrian Network, Neighborhood Commercial Streets or official City

* * * *	* * * *	* * * *	
Awning	§§ 136, 136.1	P (<u>1</u> 6)	P (<u>1</u> 6)
* * * *	* * * *	* * * *	* * * *
RESIDENTIAL STANDA	RDS AND l	JSES	
Development Standards			
* * * *	* * * *	* * * *	
Parking Requirements	§§ <u>150,</u> 151 <u>.1, 161</u>	None required. Ma	aximum permitted per § 151.1.
* * * *	* * * *	* * * *	* * * *
Residential Uses			
Residential Density, Dwelling Units	§ 207	P up to one unit per 600 square feet of lot area <u>(7)</u> . C above, per criteria of § 207(a).	No density limit. Density is regulated by the permitted height and bulk, and required setbacks, exposure, and open space of each parcel, along with Residential Design Guidelines.
* * * *	* * * *	* * * *	* * * *
NON-RESIDENTIAL ST	ANDARDS	AND USES	
Development Standards			
* * * *	* * * *	* * * *	* * * *
			1

1		§§ 150,		
2	Off-Street Parking	151 <u>.1</u> ,	None required. Ma:	ximum permitted per § 151.1.
3		161		
4	* * * *	* * * *	* * * *	* * * *
5			Continuing noncon	forming uses are permitted, subject
6		§§ 186,	to the requirements	s of § 186. <i>Limited Commercial Uses</i>
7	Limited Commercial Uses	209	may be conditionally	permitted in historic buildings subject
8			to § 186.3 .	
9	* * * *	* * * *	* * * *	
10 11	Automotive Use Category		I	
12	Automotive Uses*	§ 102	NP	NP
13	Parking Garage, Private	§ 102	С	С
14		§§ 102,		
15		144,		
16	<u>Parking Lot, Private</u>	155(r),	<u>C</u>	<u>C</u>
17		158.1		
18	* * * *			
19 20	* * * *			
20 21	(7) With Conditional	Use author	ization for purposes	of this calculation, a Dwelling Unit in this
22			• • •	rea and consisting of not more than one
23		*		be counted as equal to three-quarters of a
24	Dwelling Unit.			<u> </u>
- '	<u>0</u>			

25 SEC. 210.1. C-2 DISTRICTS: COMMUNITY BUSINESS.

* * * *		
	Tab	le 210.1
		ABLE FOR C-2 DISTRICTS
Zoning Category	§ References	C-2
* * * *		
RESIDENTIAL STAN	DARDS AND USES	
Development Standard	ds	
* * * *	* * * *	* * * *
Residential Parking Requirements	§ 151, 161	Generally one space per <u><i>dD</i></u> welling <u><i>u</i></u> nit. Exceptions permitted <i>in the Waterfront Specie</i> <i>Use Districts</i> per § 161. None required in the Washington-Broadway Special Use District
* * * *	* * * *	* * * *
NON-RESIDENTIAL S		ES ****
Automotive Service	§§ 102, 202.2(b),	
Station	<u>202.5</u>	P (2)
Automotive Wash	§§ 102, 202.2(b)	C (2)
Gas Station	§§ 102, 187.1,	Р

1	Parking Garage,	Private § 1	02			<u>C</u> P	
2	Parking Garage,	Public § 1	02			С	
3	Parking Lot, Priv	vate § 1	02, 142, 15	6	-	<u>C</u> P (2)	
4	Parking Lot, Pub	olic § 1	02, 142, 15	6		<u>C</u> ₽(2)	
5	* * * *	* *	* *			* * * *	
6		I					
7 8	SEC. 210.2. C-3	3 DISTRICTS	: DOWNTO		RCIAL.		
9				er for City, region		al and interna	ational
	commerce, is co						
11	* * * *						
12				Table 210.2			
13		ZONING	G CONTRO	L TABLE FOF	C-3 DIST	RICTS	
14	Zoning	§					
15	Category	References	C-3-O	C-3-O(SD)	C-3-R	C-3-G	C-3-S
16	* * * *						
17	RESIDENTIAL S	STANDARDS	AND USES	5			
18	Development St	andards					
19	* * * *	* * * *			* * * *		
20							
21	Residential	88 150		ired. <u>P up to on</u>			
22	Parking	§ <u>§ <i>150,</i></u> 151 <u>.1</u> , 161		<u>irs for each four</u> ir units. C for .7			
23 24	Requirements	101 <u>.1</u> , 101		Ŭ	<i>1(f).</i> NP ab	·	исти 0 _ј у
24 25	* * * *	* * * *			****		

1							
2	NON-RESIDEN	ITIAL STANDA	RDS AND USES				
3	Development Stan	edards					
4 5	Off-Street Parking	§§ 150, 151 <u>.<i>1, 161</i></u>	None Required. I	Vaximums	set in Planr	ning Code §	151.1
6	* * * *	* * * *	* * * *				
7 8	Automotive Use	e Category					
9	* * * *	* * * *	* * * *	* * * *	* * * *	* * * *	* * * *
10 11 12	Automotive Service Station	§§ 102, 202.2(b) <u>,</u> <u>202.5</u>	NP	NP	NP	Ρ	Ρ
13 14	Automotive Wash	§§ 102, 202.2(b)	NP	NP	NP	С	с
15 16 17	Gas Station	§§ 102, 187.1, 202.2(b), 228	NP	NP	NP	Р	Ρ
18	* * * *	* * * *	* * * *	* * * *	* * * *	* * * *	* * * *
19 20 21	Parking Lot, Private	§ 102, 142, 156	NP	NP	NP	NP	<u>C-NP</u>
22 23	Parking Lot, Public	§ 102, 142, 156	NP	NP	NP	NP	<u>C-NP</u>
24	* * * *	* * * *	* * * *	* * * *	* * * *	* * * *	* * * *

1 SEC. 210.3. PDR DISTRICTS.

2	* * * *					
3			Table	210.3		
4		ZONING CONT	ROL TABI	E FOR PD		S
5 6	Zoning Category	§ References		PDR-1-D	PDR-1-G	PDR-2
7	BUILDING STAND	ARDS				
8	* * * *					
9	NON-RESIDENTIA	L STANDARDS A	ND USES			
10						
11	Development Stand	dards				
12	* * * *	* * * *	* * * *	* * * *		* * * *
13 14 15 16 17 18 19	Use Size Limits for Retail Sales and Service Uses	§ 210.3 (<i>a)<u>A</u></i>	See <u>Table</u> Chart 210.3A.	5,000 gross square feet per lot, see reference (10) below.	2,500 gross square feet per lot, see reference (9) below	See <u>Table</u> Chart 210.3A.
20 21 22 23	Use Size Limits for Non-Retail Sales and Service Uses	§ 210.3 (a)<u>A</u>	See <u>Table</u> Chart 210.3A.	N/A	N/A	See <u>Table Chart</u> 210.3A.
24 25		<u>§ 102, 210.3B</u>	<u>NA</u>	<u>C, subject</u>	<u>C, subject to</u>	<u>NA</u>

	[[
1	<u>Office Uses in</u>			<u>to the</u>	<u>the</u>	
2	<u>designated</u>			<u>conditions</u>	<u>conditions</u>	
3	<u>landmark buildings</u>			<u>and criteria</u>	<u>and criteria</u>	
4				<u>of Section</u>	<u>of Section</u>	
5				<u>210.3B.</u>	<u>210.3B.</u>	
6						
7			Demolitior	of building	s housing PD	R Uses requires
8	PDR Building	§ 230 <u>202.7</u>	replaceme	ent PDR buil	dings as spe	cified in Section
9	Replacement		230 <u>202.7</u> .			
10	* * * *					
11 12	Automotive Use Ca	tegory				
12	* * * *	* * * *	* * * *	* * * *	* * * *	* * * *
14	Automotive Service	§§ 102,	Р		Р	Р
15	Station	202.2(b) <u>, 202.5</u>	Р	P	P	Р
16		§§ 102,	_	_		_
17	Automotive Wash	202.2(b)	Р	P	Р	Р
18		§§ 102, 187.1,				
19	Gas Station	202.2(b) , 228	Р	Р	Р	Р
20	* * * *	* * * *	* * * *	* * * *	* * *	* * * *
21 22	Sales and Service	Category				
23	Non-Retail Sales	0 / 22				
24	and Service*	§ 102	P (2)	<u>N</u> P (14)	<u>N</u> P (14)	P (2)
25						
		-		-	- 1	

			1			
1	* * * *	* * * *	* * * *	* * * *	* * * *	* * * *
2	* Not listed below.					
3	(1) See <u>Table</u> Chart	210.3A.				
4	(2) See <u>Table</u> Chart	210.3A.				
5	* * * *					
6	(14) <i>NP unless in a de</i>	esignated landmar	<u>k; ₽</u> <u>C if</u> in a	a designated	l landmark <u>p</u>	er Section 210.3B.
7	* * * *					
8	SEC. 210.3A. <u>NON-</u>	ACCESSORY US	E SIZE LIN	<u>AITS FOR R</u>	ETAIL AND	OFFICE USES IN
9	PDR-1-B AND PDR-	<u>2 DISTRICTS.</u>				
10	In order to pr	eserve land and	building spa	ace for light	industrial ac	tivities, non-accessor
11	<u>≁R</u> etail and <i>⊕O</i> ffice <i></i>	<u>U</u> ses that excee	d the squar	e footage st	ated in the t	able below shall not
12	be permitted in PDR	-1-B and PDR-2	Districts. T	he use area	shall be me	asured as the
13	<i>₀<u>0</u>ccupied <u><i>f</i></u>Floor <i>a</i><u>A</u></i>	rea of all retail o	r offices act	ivities on a l	ot that have	a (1) or (2) in the
14	respective zoning di	strict's use contr	ol column ir	n Table 210.	3 (Zoning C	ontrol Table for PDR
15	Districts). Additional	ly, a cumulative	use size ma	aximum appl	lies in PDR-	1-B and PDR-2
16	Districts, such that the	he combined floo	or area of a	ny and all us	ses permitte	d by Table 210.3 with
17	a (1) or (2) in the res	spective zoning o	district's use	control colu	umn may no	t exceed the limits
18	stated in the table b	elow for any give	en lot.			
19	These use size	ze maximum limi	ts shall not	apply to acc	essory uses	s, as defined in
20	Section 204.3 of this	s Code.				
21	* * * *					
22	SEC. <u>210.3B</u> 219.2 .	OFFICE <u>USES</u> II		RK BUILDI	NGS IN THI	E PDR-1-D AND PDR
23	1-G DISTRICTS.					
24	In order for a	proposed projec	t to receive	a Condition	al Use A <u>a</u> ut	horization for the
25	provision of office sp	bace in landmark	buildings i	n the PDR-1	-D and PDR	-1-G Districts:

1	* * * *
2	(e) Vertical Controls. Office Uses approved under this Section shall comply with the Vertical
3	Controls for Office Uses in Section 803.9.
4	SEC. <u>210.3C</u> 219.1 . ALLOWANCE FOR USES TO SUPPORT THE DEVELOPMENT OF
5	NEW PDR SPACE IN THE PDR-1-D AND PDR-1-G DISTRICTS.
6	* * * *
7	(c) Controls. The Planning Commission may permit, per the procedures described
8	below in Subsection (d), non-PDR uses on the subject lot pursuant to the following provisions:
9	(1) At least 1/3 of the total gG ross fF loor aA rea developed on the parcel shall
10	contain PDR #Uses, as defined in Section 102 401.
11	(2) For purposes of this Subsection, every square foot of Small Enterprise
12	Workspace, as defined in Section 102, shall count as 0.5 square feet of PDR space and 0.5
13	square feet of non-PDR space as specified in Subsection (3) below.
14	(3) The non-PDR space may contain one or both of the following uses:
15	(A) Office <u>Uses</u> , as defined in Section <u>102</u> 890.70 ; and/or
16	(B) Institutional Uses Institutions, Other, as defined in Section 102, except for
17	<u>Hospitals</u> 890.50 .
18	* * * *
19	(d) Referral to OEWD. Upon receiving an application for a project under this Section,
20	the Planning Department shall inform the Director of the Office of Economic and Workforce
21	Development (OEWD) or successor agency, so that OEWD may inform the project sponsor of
22	existing programs and requirements relevant to PDR businesses, including any anv existing
23	economic incentive and hiring programs.
24	(e) Approvals.

1 (1) All projects seeking entitlement pursuant to this Section 210.3C 219.1 shall be 2 required to receive a Conditional Use authorization, per Section 303 of the Planning Code. In 3 evaluating a proposed authorization under this Section, the Planning Commission shall 4 consider: * * * *

5

6 (g) **Uses Established Under This Section.** Notwithstanding any contrary provision of 7 this Code, *oOffice #Uses established pursuant to this Section 210.3C 219.1 shall be deemed* 8 Code-conforming uses after the expiration of this Section and such uses shall not constitute 9 nonconforming uses under the provisions of Article 1.7.

10 SEC. 211. P (PUBLIC) DISTRICTS.

* * * * 11

12 (b) The purpose of designating such land as a P District on the Zoning Map is to relate 13 the Zoning Map to actual land use and to the *Master* General Plan with respect to such land. Any lot in a P District may be occupied by a principal use listed in Section 211.1, or by a 14 conditional use listed in Section 211.2, subject to applicable regulations of this Code. *Principal* 15 *Principle* uses not identified under Sections 211.1 or 211.2 of this Code are not permitted in 16 any P District. 17

18 SEC. 211.2. CONDITIONAL USES, P DISTRICTS.

19 The following uses shall require Conditional Use authorization from the Planning 20 Commission, as provided in Section 303 of this Code, unless otherwise permitted under 21 Section 211.1 of this Code:

22

23 (c) Additionally, on property with a P District designation that the City and County of 24 San Francisco owns, any use not otherwise principally permitted in a P district as set forth in 25

* * * *

1	Section <u>211.1</u> 234.1 of this Code shall be permitted with eC onditional $#U$ se authorization,
2	except for:
3	(1) Residential uses;
4	(2) Any use first permitted in a M-2 District; and
5	(3) <u>Formula</u> Formal Retail uses where the subject P zoned lot is within $\frac{1}{4}$ of a
6	mile of a zoning district that prohibits Formula Retail.
7	SEC. 243. VAN NESS SPECIAL USE DISTRICT.
8	* * * *
9	(c) Controls. All provisions of the Planning Code applicable to an RC-4 District shall
10	apply except as otherwise provided in this Section.
11	* * * *
12	(8) Limitation of Nonresidential Uses.
13	* * * *
14	(B) Reduction of Ratio of Residential Uses for Affordable Housing. The
15	Planning Commission may modify the Van Ness Special Use District residential to
16	nonresidential use ratio between Golden Gate Avenue and California Street as a conditional
17	use in one of the following ways:
18	* * * *
19	(iii) Annual Reporting, Evaluation, and Adjustments to Affordability
20	and Fee Calculations. The Department shall report annually to the Planning Commission on
21	the activity and utilization of Section 243(c)(8)(B). Based on an evaluation of this report, the
22	Planning Commission may initiate a modification or deletion of Section 243(c)(8)(B). The
23	dollar amounts used in the calculation for Paragraphs (i) and (ii) of this Subsection shall be
24	subject to annual adjustments in accord with Section 413.6(1) 409 of this Code. Affordability
25	

1 shall be defined by rents or sale prices affordable by households with no more than 80

2 percent of median income standards developed by HUD.

3

* * * *

4 SEC. 244. RESIDENTIAL CHARACTER DISTRICTS.

5 In order to provide for certain areas with special building forms and natural 6 characteristics, there shall be <u>*r*</u>Residential <u>*c*</u>Character <u>*d*</u>Districts as designated on Special Use 7 Districts Sectional Maps of the Zoning Map. In these +R esidential +C haracter +D is tricts, all 8 provisions of the *City* Planning Code applicable to the underlying R (Residential) District shall 9 continue to apply to <u>*r*</u>esidential <u>*e*</u>Character <u>*d*</u>Districts except as otherwise provided in the sections for the specific districts which follow or as shown on the Zoning Map. A #Residential 10 eCharacter dDistrict may include residential design guidelines for that district, to supplement 11 12 the "1989 Residential Design Guidelines" published by the Planning Department of City

13 *Planning*, as amended from time to time.

14 SEC. 244.1. WESTWOOD PARK RESIDENTIAL CHARACTER DISTRICT.

15 The following provisions shall apply within the Westwood Park Residential Character16 District:

17 (a) Residential Design Guidelines. The construction of new residential buildings and 18 alterations of existing residential buildings in the Westwood Park Residential Character 19 District shall be consistent with the design policies and guidelines of the General Master Plan 20 and with the previously adopted "Residential Design Guidelines" as amended by portions of 21 "The Westwood Park Association Residential Design Guidelines," adopted by City Planning 22 Commission Resolution Number 13992. The Zoning Administrator may require modifications 23 to the exterior of a proposed new residential building or proposed alteration of an existing residential building in order to bring it into conformity with the General Master Plan and with the 24 "Residential Design Guidelines" as amended. These modifications may include, but are not 25

limited to, changes in siting, building envelope, scale, texture and detailing, openings, and
 landscaping.

3 SEC. 249.52. TREASURE ISLAND/YERBA BUENA ISLAND SPECIAL USE DISTRICT.

(a) Purpose and Boundaries. In order to give effect to the Treasure Island/Yerba 4 5 Buena Island Project as approved by the Board of Supervisors (File Nos. 110226 and 6 110291), there shall be a Treasure Island/Yerba Buena Island Special Use District as 7 designated on Sectional Map SU14 of the Zoning Maps of the City and County of San 8 Francisco. The boundaries of the Treasure Island/Yerba Buena Island Special Use District 9 include all areas of Treasure Island and Yerba Buena Island as shown on Zoning Sectional 10 Map ZN14. Any property within the Special Use District owned by the United States 11 Department of Labor, United States Coast Guard, Federal Highway Administration or 12 California Department of Transportation is hereby declared to be in a P (Public Use) District 13 unless reclassified in accordance with the provisions of this Code. The purpose of this Special 14 Use District is to facilitate the City's long-term goal of implementing the creation of a new City 15 neighborhood on Treasure Island and Yerba Buena Island, which will provide benefits to the 16 City such as significant amounts of new affordable housing, increased public access and open 17 space, transportation improvements, extensive infrastructure improvements, and recreational 18 and entertainment opportunities, while creating jobs and a vibrant, sustainable community. 19 This Special Use District shall supersede, in its entirety, all other provisions of this Planning 20 Code that would otherwise be applicable to Treasure Island and Yerba Buena Island except 21 with respect to (1) Planning Code sections adopted by ballot proposition prior the effective 22 date of the Ordinance adopting this Special Use District, which consist of the sections of the 23 Planning Code adopted or amended by Proposition M (1986) (Sections-101.1 [General Master Plan Consistency and Implementation], Section 164, and Sections 320-325); Proposition K 24 (1984) (Shadow Ban) (Section 295); Proposition G (2002) (General Advertising Signs 25

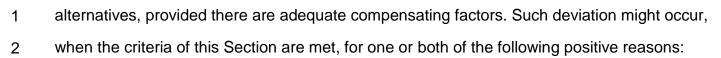
1	Prohibited) (Sections 602.7 and 611); and Proposition G (2006) (Limitation on Formula Retail
2	in NC Districts) (Section 703.4); (2) any Planning Code sections adopted or amended in
3	connection with this Special Use District, including Sections 102.5 (District); 105 (Zoning Map);
4	201 (Use Districts); 263.26 (Treasure Island/Yerba Buena Island Height and Bulk District) and
5	249.52 (Treasure Island/Yerba Buena Island Special Use District), and (3) any other section
6	of the Planning Code referenced herein (but only to the extent and for the purposes stated
7	herein).
8	* * * *
9	(g) Review and Approval of Vertical Development.
10	* * * *
11	(4) Schematic Design Document Applications under Planning Commission
12	Jurisdiction.
10	* * * *
13	
13	(E) Public Hearing for Large Projects. Prior to decision by the Director
	(E) Public Hearing for Large Projects. Prior to decision by the <u>Director</u> <u>of</u> Planning <u>Director</u> pursuant to $\frac{sS}{2}$ ubsection (g)(4)(C) above, each project subject to the below
14	
14 15	<u>of</u> Planning <u>Director</u> pursuant to \underline{sS} ubsection (g)(4)(C) above, each project subject to the below
14 15 16	<u>of</u> Planning <u>Director</u> pursuant to $\frac{1}{5S}$ ubsection (g)(4)(C) above, each project subject to the below criteria shall be presented at a regularly scheduled hearing of the Planning Commission. Such
14 15 16 17	<u>of</u> Planning <u>Director</u> pursuant to $sSubsection (g)(4)(C)$ above, each project subject to the below criteria shall be presented at a regularly scheduled hearing of the Planning Commission. Such hearing shall be calendared within 30 days after the application is complete or deemed
14 15 16 17 18	of Planning <u>Director</u> pursuant to $sSubsection (g)(4)(C)$ above, each project subject to the below criteria shall be presented at a regularly scheduled hearing of the Planning Commission. Such hearing shall be calendared within 30 days after the application is complete or deemed complete. If a public hearing is required under subsection (g)(4)(D) and this $sSubsection$, the
14 15 16 17 18 19	of Planning <u>Director</u> pursuant to $\frac{1}{5}$ ubsection (g)(4)(C) above, each project subject to the below criteria shall be presented at a regularly scheduled hearing of the Planning Commission. Such hearing shall be calendared within 30 days after the application is complete or deemed complete. If a public hearing is required under subsection (g)(4)(D) and this $\frac{1}{5}$ ubsection, the Planning Commission shall <i>hear</i> jointly calendar <u>and hear</u> both items, to take action on the
14 15 16 17 18 19 20	<u>of</u> Planning <u>Director</u> pursuant to <u>s</u> Subsection (g)(4)(C) above, each project subject to the below criteria shall be presented at a regularly scheduled hearing of the Planning Commission. Such hearing shall be calendared within 30 days after the application is complete or deemed complete. If a public hearing is required under subsection (g)(4)(D) and this <u>s</u> Subsection, the Planning Commission shall <u>hear</u> jointly calendar <u>and hear</u> both items, to take action on the Major Modification and to provide comment only on the project design. The <u>Director of</u>
14 15 16 17 18 19 20 21	of Planning <u>Director</u> pursuant to $\frac{1}{5}$ ubsection (g)(4)(C) above, each project subject to the below criteria shall be presented at a regularly scheduled hearing of the Planning Commission. Such hearing shall be calendared within 30 days after the application is complete or deemed complete. If a public hearing is required under subsection (g)(4)(D) and this $\frac{1}{5}$ ubsection, the Planning Commission shall <u>hear</u> jointly calendar <u>and hear</u> both items, to take action on the Major Modification and to provide comment only on the project design. The <u>Director of</u> Planning Director shall consider all comments from the public and the Planning Commission in

25 SEC. 249.60. MISSION ALCOHOLIC BEVERAGE SPECIAL USE DISTRICT.

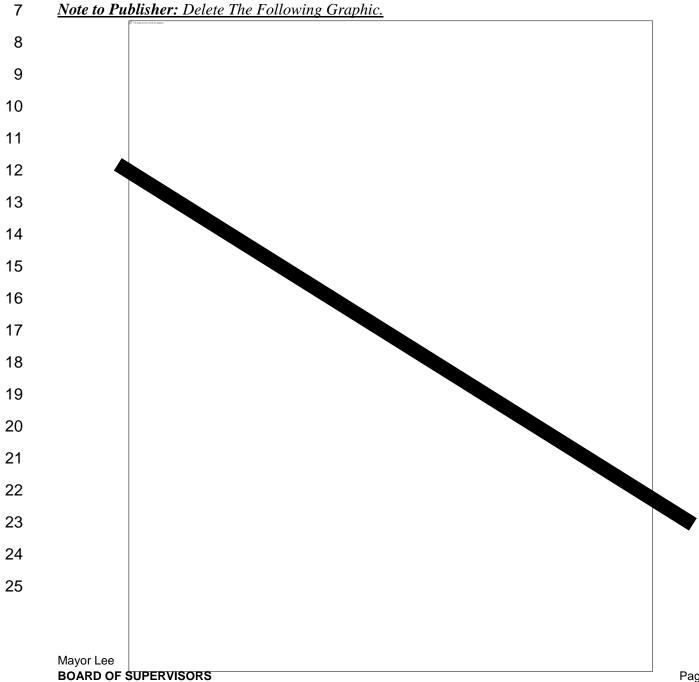
1 ****

2 (a) **Prohibition of New Liquor Stores.** No new Liquor Store, as defined in Sections 102 3 and 790.55 of this Code, shall be permitted in the SUD, except that an existing Liquor Store may relocate pursuant to subsection (c) (d) below. 4 * * * * 5 SEC. 249.65. BAYSHORE BOULEVARD HOME IMPROVEMENT SPECIAL USE DISTRICT. 6 * * * * 7 8 (c) **Controls.** The following controls shall apply in the Bayshore Boulevard Home 9 Improvement Special Use District: (1) A Retail Sales and *Personal* Services use as defined in Section 102 of this 10 Code, except for Motels and Hotels, shall be permitted regardless of the use size limitations in 11 12 the PDR Zoning Control Table, however the use size controls set forth in Section 121.6 and 13 121.8 Table 210.3A shall continue to apply. (2) Establishment of any of the following uses shall require Conditional Use 14 Aauthorization under Section 303 of this Code: 15 (A) a Formula Retail use as defined in Section 102 303.1 of this Code that 16 17 is 10,000 square feet or larger; * * * * 18 19 SEC. 251. HEIGHT AND BULK DISTRICTS: PURPOSES. 20 In addition to the purposes of this Code as stated in Section 101, these height and bulk 21 districts are established for further purposes of implementing the Urban Design element and 22 other elements of the <u>General Master</u> Plan, according to the objectives, principles and policies 23 stated therein. Among these purposes are the following: * * * * 24 25

1 SEC. 261. ADDITIONAL HEIGHT LIMITS APPLICABLE TO CERTAIN RH USE 2 DISTRICTS. * * * * 3 (b) Height Limits Applicable to the Entire Property. 4 (1) No portion of a dwelling in any RH-1(D), RH-1 or RH-1(S) District shall 5 6 exceed a height of 35 feet, except that: 7 (A) The permitted *h*Height of a Building, as defined in Section 102, shall be 8 increased to 40 feet, as measured at curb per Section-102.12 260, where the average ground 9 elevation at the rear line of the lot is higher by 20 or more feet than at the front line thereof; * * * * 10 SEC. 270.2. SPECIAL BULK AND OPEN SPACE REQUIREMENT: MID-BLOCK ALLEYS 11 12 IN LARGE LOT DEVELOPMENT IN THE EASTERN NEIGHBORHOODS MIXED USE, 13 SOUTH OF MARKET MIXED USE, C-3, C-M, AND DTR DISTRICTS. * * * * 14 (g) Informational Plaque. Prior to issuance of a permit of occupancy, a plaque shall 15 be placed in a publicly conspicuous location for pedestrian viewing. The plaque shall state the 16 17 right of the public to pass through the alley and stating the name and address of the owner or 18 owner's agent responsible for maintenance. The *plague plague* shall be of no less than 24 19 inches by 36 inches in size. * * * * 20 21 SEC. 271. BULK LIMITS: SPECIAL EXCEPTIONS, IN DISTRICTS OTHER THAN C-3. (a) General. The bulk limits prescribed by Section 270 have been carefully considered 22 23 in relation to objectives and policies for conservation and change in districts other than C-3. There may be some exceptional cases in which these limits may properly be permitted to be 24 exceeded to a certain degree; however, following public review and exploration of 25



3 (1) Achievement of a distinctly better design, in both a public and a private
4 sense, than would be possible with strict adherence to the bulk limits, avoiding an
5 unnecessary prescription of building form while carrying out the intent of the bulk limits and
6 the principles and policies of the <u>General Master</u> Plan.



1 (2) Development of a building or structure with widespread public service 2 benefits and significance to the community at large, where compelling functional requirements 3 of the specific building or structure make necessary such a deviation.

4

* * * *

SEC. 290. HEIGHT AND BULK LIMITS FOR OPEN SPACE DISTRICTS. 5

6 In the Open Space Districts designated by the symbol "OS" on Sectional Maps Nos. 7 HT01 1H through HT13 13H of the Zoning Map, the height and bulk of buildings and structures 8 shall be determined in accordance with the objectives, principles and policies of the *General* 9 *Master* Plan, and no building or structure or addition thereto shall be permitted unless in 10 conformity with the General Master Plan. The inclusion of land in Open Space Districts is intended to indicate its principal or exclusive purpose as open space, with future development 11 12 of any character strictly limited. The exemptions from height and bulk limitations set forth in 13 Section 260(b) of this Code shall not be applicable to Open Space Districts unless in 14 conformity with the General Master Plan. SEC. 295. HEIGHT RESTRICTIONS ON STRUCTURES SHADOWING PROPERTY 15 16 UNDER THE JURISDICTION OF THE RECREATION AND PARK COMMISSION. 17 (a) No building permit authorizing the construction of any structure that will cast any 18 shade or shadow upon any property under the jurisdiction of, or designated for acquisition by, 19 the Recreation and Park Commission may be issued except upon prior action of the City 20 Planning Commission pursuant to the provisions of this Section; provided, however, that the

- 21 provisions of this Section shall not apply to building permits authorizing:
- 22 23 (5) Projects for which a building permit application has been filed and either
- (i) a public hearing has been held prior to March 5, 1984 on a draft 24
- 25 environmental impact report published by the *Planning* Department of *City Planning*, or

1

2

(ii) a Negative Declaration has been published by the <u>*Planning*</u>
 Department <u>of City Planning</u> prior to July 3, 1984;

3

* * * *

(b) The *City* Planning Commission shall conduct a hearing and shall disapprove the 4 5 issuance of any building permit governed by the provisions of this Section if it finds that the 6 proposed project will have any adverse impact on the use of the property under the 7 jurisdiction of, or designated for acquisition by, the Recreation and Park Commission because 8 of the shading or shadowing that it will cause, unless it is determined that the impact would be 9 insignificant. The *City* Planning Commission shall not make the determination required by the provisions of this Subsection until the general manager of the Recreation and Park 10 Department in consultation with the Recreation and Park Commission has had an opportunity 11 12 to review and comment to the *City* Planning Commission upon the proposed project.

(c) The *City* Planning Commission and the Recreation and Park Commission, after a
 joint meeting, shall adopt criteria for the implementation of the provisions of this Section.

15 (d) The Zoning Administrator shall determine which applications for building permits 16 propose structures which will cast a shade or shadow upon property under the jurisdiction of, 17 or designated for acquisition by, the Recreation and Park Commission. As used in this 18 Section, "property designated for acquisition by the Recreation and Park Commission" shall 19 mean property which a majority of each of the Recreation and Park Commission and the City 20 Planning Commission, meeting jointly, with the concurrence of the Board of Supervisors, have 21 recommended for acquisition from the Open Space Acquisition and Park Renovation Fund, which property is to be placed under the jurisdiction of the Recreation and Park Commission. 22 23 SEC. 301. GENERAL DESCRIPTION OF ZONING PROCEDURES.

This Section is a summary of provisions more fully described in the remainder of this Article.

1 The final legislative authority for enactment and amendment of the zoning provisions 2 contained in this Code resides in the Board of Supervisors. However, all proposals for 3 reclassifications of property or other amendments are considered first by the City Planning Commission, and its disapprovals are final unless overruled by the Board of Supervisors. 4 5 The provisions of this Code are administered by the Zoning Administrator and other 6 staff members of the <u>*Planning*</u> Department of <u>*Of City Planning*</u>, by means of public information, 7 review of permit applications, keeping of records, interpretation of the meaning and intent of 8 the Code, and enforcement actions against violations. The Zoning Administrator is also 9 responsible for reviewing the effectiveness of the Code and recommending appropriate changes to the legislative authorities. 10 Certain specified uses and features in various zoning districts require approval by the 11 12 City Planning Commission through conditional use procedures, in which the Commission 13 determines whether the provisions of the Code are met. 14 The decisions of the Commission in these cases may be appealed to the Board of Supervisors. 15 16 In some cases, provisions of the Code may be relaxed by means of variances or 17 administrative review granted by the Zoning Administrator; provided, for a variance, that 18 certain specified findings can be made, and for administrative review, that the conditions of 19 the section authorizing such review are satisfied. Decisions in these cases may be appealed 20 to the Board of *Permit* Appeals. The responsibilities of each of these persons and agencies are derived from the San 21 Francisco Charter. 22 23 SEC. 303. CONDITIONAL USES. * * * * 24

25 (n) Massage Establishments.

(1) With respect to Massage Establishments that are subject to Conditional Use
authorization, as defined in Sections 102, 790.60, and 890.60 of this Code, in addition to the
criteria set forth in Subsection (c) above, the Commission shall make the following findings:
(A) Whether the applicant has obtained, and maintains in good standing,
a permit for a Massage Establishment from the Department of Public Health pursuant to
Section 29.2510 of the San Francisco Health Code;
* * * *
(p) Adult Business, <u>General Entertainment</u> and Other Entertainment Uses.
(1) With respect to eC onditional $#U$ se authorization applications for Adult
Business, General Entertainment and Other Entertainment uses, such use or feature shall:
(A) If the use is an Adult Business, it shall not be located within 1,000 feet
of another such use; and/or
(B) Not be open between two a.m. and six a.m; and
(C) Not use electronic amplification between midnight and six a.m.; and
(D) Be adequately soundproofed or insulated for noise and operated so
that incidental noise shall not be audible beyond the premises or in other sections of the
building and fixed-source equipment noise shall not exceed the decibel levels specified in the
San Francisco Noise Control Ordinance.
(2) Notwithstanding the above, the Planning Commission may authorize a
conditional use which does not satisfy the criteria set forth in $(qp)(1)(B)$ and/or $(qp)(1)(C)^2$
above, if facts presented are such to establish that the use will be operated in such a way as
to minimize disruption to residences in and around the district with respect to noise and crowd
control.
control. (3) The action of the Planning Commission approving a conditional use does not

2	(r) Development of Large Lots in RTO and RTO-M Districts.
3	In order to promote, protect, and maintain a scale of development that is appropriate to each
4	district and compatible with adjacent buildings, new construction or significant enlargement of existing
5	buildings on lots of the same size or larger than the square footage stated in Table 209.4 under Large
6	Project Review shall be permitted only as conditional uses subject to the provisions set forth in this
7	Section of this Code.
8	In addition to the criteria of Section 303(c)(1) of this Code, the Planning Commission shall
9	consider the extent to which the following criteria are met:
10	(1) The mass and articulation of the proposed structures are compatible with the
11	intended scale of the district.
12	(2) For development sites greater than $\frac{1}{2}$ -acre, the extension of adjacent alleys or streets
13	onto or through the site, and/or the creation of new publicly-accessible streets or alleys through the
14	site as appropriate, in order to break down the scale of the site, continue the surrounding existing
15	pattern of streets and alleys, and foster beneficial pedestrian and vehicular circulation.
16	(3) The site plan, including the introduction of new streets and alleys, the provision of
17	open space and landscaping, and the articulation and massing of buildings, is compatible with the
18	goals and policies of the applicable Area Plan in the General Plan.
19	SEC. 304. PLANNED UNIT DEVELOPMENTS.
20	* * * *
21	(d) Criteria and Limitations. The proposed development must meet the criteria
22	applicable to conditional uses as stated in Section 303(c) and elsewhere in this Code. In
23	addition, it shall:
24	* * * *
25	

(5) In R Districts, include <u>eCommercial <u>#U</u>ses only to the extent that such uses
 are necessary to serve residents of the immediate vicinity, subject to the limitations for NC-1
 Districts under this Code, and in RTO Districts include <u>eCommercial <u>#U</u>ses only according to
 the provisions of Section <u>230</u> <u>231</u> of this Code;
</u></u>

5

6 SEC. 304.5. INSTITUTIONAL MASTER PLANS.

* * * *

* * * *

7

8 (b) When Required. Each Hospital and each Post-Secondary Educational Institution in 9 the City and County of San Francisco (for the purposes of this Section collectively referred to as "institution(s)"), including Group Housing affiliated with and operated by any such institution 10 shall have on file with the Planning Department a current *i*Institutional *m*Master *p*Plan 11 12 describing the existing and anticipated future development of that institution as provided in 13 Subsection (c) below. Medical and educational iInstitutions of less than 50,000 square feet or 14 medical and educational institutions of less than 100,000 square feet in the C-3 district may 15 submit an Abbreviated Institutional Master Plan as described in Subsection (d) below. 16 Thereafter, at intervals of two years, each such institution shall file an Update with the 17 Planning Department describing the current status of its *i*Institutional *m*Master *p*Plan. The 18 requirements for an HU pdate are provided in Subsection (f) below.

The Zoning Administrator shall be notified whenever the following occur to determine whether a new Institutional Master Plan or an Update shall be required: there are significant revisions to the information contained in the Institutional Master Plan; or 10 years have passed since the last Institutional Master Plan was submitted and heard by the Planning Commission (as described by Subsection (e) below). Significant revisions may include plans to construct new facilities that were not previously discussed in the Institutional Master Plan, plans to demolish existing facilities that were not discussed in the Institutional Master Plan, closure of an existing unit, opening of a new unit, change in use of an existing unit or inpatient
facility, an increase in the *institutions institution's* size by 10,000 square feet or 25% of total
square footage (whichever is less), or significant changes in use of existing facilities that were
not discussed in the Institutional Master Plan.

(c) Format and Substance of the Institutional Master Plan. In the case of an
institution occupying a site area of 50,000 or more square feet (100,000 or more square feet
in the C-3 District), or occupying a site area of less than 50,000 square feet (100,000 or more
square feet in the C-3 District) but anticipating future expansion over 50,000 square feet
(100,000 or more square feet in the C-3 District), the plan submitted shall be a full Institutional
Master Plan and shall at a minimum contain textual and graphic descriptions of:

11

* * * *

(3) The development plans of the institution for a future period of not less than
10 years, and the physical changes in the institution projected to be needed to achieve those
plans. Any plans for physical development during the first five years shall include the site
area, ground coverage, building bulk, approximate floor area by function, off-street parking,
circulation patterns, areas for land acquisition, and timing for the proposed construction. In
addition, with respect to plans of any duration, the submission shall contain a description and
analysis of each of the following:

(A) The conformity of proposed development plans to the <u>General</u>
 Comprehensive Plan (*Master Plan*) of the City and County of San Francisco, and to any
 neighborhood plans on file with the Planning Department,

- 22
- 23
- ~ -
- 24
- 25

1 SEC. 306.7. INTERIM ZONING CONTROLS.

Interim zoning controls may be imposed by resolution of the *City* Planning Commission
or the Board of Supervisors through the exercise of a legislative rule-making power subject to
the procedures and standards and for the purposes set forth in this Section.

5 (a) **Purposes**. This interim zoning controls process is found and declared to be 6 necessary to fulfill the purposes of this Code as stated in Section 101 herein. The Board of 7 Supervisors and the *City* Planning Commission are hereby authorized to impose interim 8 zoning controls to suspend temporarily the processing of certain applications for demolition 9 permits, building permits and other land use authorizations which may be in conflict with a contemplated zoning proposal which the Board of Supervisors, the *City* Planning Commission 10 or the *Planning* Department of *City Planning* is considering or studying or intends to study 11 12 within a reasonable time. The provisions of this Section will allow time for the orderly 13 completion of a planning study and for the adoption of appropriate legislation. Interim zoning 14 controls are necessary to ensure that the legislative scheme which may be ultimately adopted 15 is not undermined during the planning and legislative process by the approval or issuance of 16 permits authorizing the alteration, construction or demolition of buildings or the establishment 17 or change of uses which will conflict with that scheme. In determining whether to impose interim zoning controls, the body imposing the controls shall consider the impact on the public 18 19 health, safety, peace and general welfare if the proposed controls are not imposed, including, 20 but not limited to, the public interest in the following objectives:

21

(b) Effect of Interim Zoning Controls Upon Permit Applications. A resolution of the
 Board of Supervisors or of the *City* Planning Commission imposing interim zoning controls
 shall set forth the duration of the interim zoning controls. Once interim zoning controls are
 imposed pursuant to this Section, and for the duration of the controls and any extension

1 permitted by this Section, no department of the City and County of San Francisco, including 2 the Board of *Permit* Appeals, may approve any application for a demolition permit, a building 3 or site permit or for any other permit or license authorizing the demolition, alteration or 4 construction of any building or the establishment of any use unless the action proposed would 5 conform both to the existing provisions of the *City* Planning Code and also to the provisions of 6 the resolution imposing the controls. Failure of the Board of Supervisors or the City Planning 7 Commission to act on a proposed interim control within 120 days of its initiation shall be 8 deemed to constitute disapproval. At any time after the first noticed hearing, in order to insure 9 that the purpose for imposing interim controls is not undermined during the period when their 10 adoption is being considered, the body considering the proposed controls may by resolution 11 issue an order directing the Zoning Administrator, the Director Superintendent of the Department 12 Bureau of Building Inspection, the Board of Permit Appeals, and other permit-issuing and 13 permit-approving agencies to suspend action on applications which propose a use prohibited 14 by the proposed interim controls pending final action on the controls; provided, however, that 15 such order shall not apply to applications filed more than 60 days before the first noticed 16 hearing and shall not prohibit action on applications which would otherwise be deemed 17 approved during the period of such suspension pursuant to Government Code Sections 18 65950 - 65957.1.

19

(d) Environmental Review. The provisions of this Section shall govern the
 environmental review process conducted by the Director of Planning upon initiation of the
 interim zoning controls process by the Board of Supervisors.

23

(3) If a preliminary negative declaration is published and an appeal is filed within
10 days, the Planning Commission shall, within 40 days of the date that the appeal of the

* * * *

preliminary negative declaration is filed, either affirm the preliminary negative declaration or
overrule the preliminary negative declaration and order the preparation of an environmental
impact report. The Director of Planning shall transmit to the Clerk of the Board of Supervisors
the resolution of the *City* Planning Commission affirming or overruling the preliminary negative
declaration within two business days following its adoption.

(4) If the *Planning* Department of City Planning or on appeal the City Planning 6 7 Commission determines that an environmental impact report must be prepared before the 8 imposition of the proposed interim controls, no work need be commenced for preparation of 9 that document unless the Board of Supervisors adopts a motion by majority vote, authorizing the preparation of that document. The Clerk of the Board of Supervisors shall transmit a copy 10 11 of that motion to the Director of Planning, who shall prepare or cause to be prepared the 12 environmental impact report. A final environmental impact report shall be prepared within 18 13 months after the transmittal of the motion authorizing preparation of that document by the 14 Board to the Director of Planning. The Director shall complete the environmental impact report 15 notwithstanding the fact that the proposed controls have been deemed disapproved after the 16 expiration of 120 days as set forth in Subsection (b), unless directed otherwise by the Board. 17 Upon completion of that document, the same interim controls may be initiated and thereafter 18 adopted within 120 days of their initiation. If the Board votes on a motion authorizing the 19 preparation of an environmental impact report and the motion fails, the interim zoning controls 20 process shall terminate on that date. If the Board does not vote on a motion authorizing the 21 preparation of an environmental impact report within 30 days of the date of receipt of 22 notification that an environmental impact report is required and of the proposed Board motion 23 which would authorize its preparation, the interim zoning controls process shall terminate on the 30th day after receipt of such notification. 24

25

1 (e) Interim Zoning Controls Imposed by the City Planning Commission. The 2 procedure set forth in this Section shall govern the imposition of interim zoning controls by the 3 *City* Planning Commission. The procedure may be initiated upon application pursuant to 4 Section 306 of the Code by an interested property owner, resident, or commercial lessee as 5 defined by Section 302(b) herein or by adoption of a resolution proposing imposition of the 6 interim zoning controls by the *City* Planning Commission. A resolution proposing imposition of 7 the interim zoning controls shall either contain the text of the proposed controls or refer to and 8 incorporate by reference an exhibit which does so. The resolution and any exhibit text shall be 9 approved as to form by the City Attorney. Upon adoption of that resolution or receipt of the application, the Zoning Administrator shall provide the notice required by Subsection (g) within 10 11 20 days. Within 30 days after the required notice has been provided, the Commission shall 12 hold a hearing on the proposed interim controls. Upon completion of environmental review as 13 required by applicable provisions of CEQA and the San Francisco Administrative Code, the 14 Commission may adopt a resolution imposing the interim zoning controls by a majority vote. 15 Matters relating to environmental review which require a hearing may be considered at the 16 same Commission meeting at which the Commission considers and acts upon the proposed 17 controls, so long as environmental review is completed first. Any hearing to consider the 18 imposition of interim zoning controls may be continued for further consideration to another 19 date pursuant to the regular notice requirements applicable to the Commission.

(f) Ratification or Disapproval of Commission Action. Each proposed interim
control voted on by the *City* Planning Commission and failing of passage and each interim
control imposed by the *City* Planning Commission shall be forwarded within two business
days of the Commission action to the Board of Supervisors, which may ratify or disapprove
the action taken by the *City* Planning Commission. The interim controls imposed by the *City*Planning Commission shall remain in effect and be deemed ratified unless and until the Board

1 of Supervisors disapproves the controls within 90 days of the date that they are received by 2 the Clerk of the Board. If disapproved, the interim zoning controls shall be of no further force 3 and effect. The Board of Supervisors may disapprove the action of the *City* Planning Commission only by a majority vote of not less than of all the members of the Board, except that in 4 5 the event that one or more of the full membership of the Board is disqualified or excused from voting because of an interest prohibited by general law or the San Francisco Charter, any such disapproval 6 7 shall be by a vote of not less than of all members of the Board that are not disqualified or excused; 8 provided, however, that in the event that a quorum of all members of the Board is disgualified or 9 excused from voting because of an interest prohibited by general law or the Charter, the action of the *City Planning Commission shall be deemed approved*. In the event the Board disapproves the 10 action of the Commission when the Commission has disapproved a proposed interim control, 11 12 the Board shall, not later than its next regularly scheduled meeting, adopt the proposed 13 interim control. In considering whether to ratify or disapprove Commission action, the Board 14 shall consider the purposes and objectives set forth in Subsection (a). 15 (g) **Notice**. Notice of the time and place of a public hearing on interim zoning controls before the Planning Commission if the Planning Commission initiates the controls, or before 16 17 the Board of Supervisors or a committee of the Board if a member of the Board initiates the 18 controls, shall be as follows: * * * * 19 20 (2) By posting at the office of the Board of Supervisors and the *Planning* 21 Department of City Planning nine days prior to the date of hearing; and * * * * 22 23 Notice of a public hearing by the Board of Supervisors or a committee of the Board for 24 the ratification or disapproval of interim controls imposed by the *City* Planning Commission shall be given pursuant to Subsections (1), (2), (3) and (5) of this Subsection. 25

1

* * * *

2 (i) **Planning Study.** Upon the imposition of interim zoning controls by either the Board 3 of Supervisors or the *City* Planning Commission, the *Planning* Department of *City* Planning shall conduct a study of the contemplated zoning proposal and shall propose permanent 4 5 legislation. As to any controls which are placed in effect for more than six months, the staff of 6 the *City* Planning Department shall report to the entity imposing the controls six months from 7 the date of the imposition of the controls and at least every six months thereafter. The report 8 shall inform that body of (1) the status of the planning study, (2) the findings and 9 recommendations to date, and (3) the estimated time of completion of such study and proposed permanent legislation. These reports shall be considered in a public hearing duly 10 noticed in accordance with the basic rules of the body that imposed the interim zoning 11 12 controls.

13

SEC. 306.8. POSTING OF SIGNS REQUIRED.

14 (a) **Hearings for Which Notice Required.** In addition to the requirements for notice 15 provided elsewhere in this Code, the requirements for notice set forth in this Section shall 16 apply to hearings before the *City* Planning Commission or the Zoning Administrator (1) on an 17 application for a conditional use or variance, (2) for every amendment to reclassify property 18 initiated by application as permitted in Section 302(b) where the area sought to be reclassified 19 is $\frac{1}{2}$ acre or less (exclusive of streets, alleys and other public property) and where the 20 applicant owns all or a portion of the property to be reclassified or is a resident or commercial 21 lessee thereof, (3) for any permit application or project authorization application reviewed 22 pursuant to Sections 309 or 322, and (4) for any application for a building or site permit 23 authorizing a new building the consideration or approval of which is scheduled before the City 24 Planning Commission. This *s*Section shall not apply to variance applications involving a less

25

than 10 percent deviation as described in Section 305(c) or to hearings or actions relating to
environmental review.

3

* * * *

(c) Contents and Size of Signs. The sign shall be at least 30 inches by 30 inches, 4 5 unless the application relates to a vacant site or vacant building, in which case the Zoning 6 Administrator may require a sign up to eight feet wide and four feet high upon a determination 7 that the larger sign will provide better public notice. The sign shall be entitled NOTICE OF 8 ZONING HEARING. The lettering shall be at least 1¹/₄-inch capital letters for the title. All other 9 letters shall be at least ³/₄-inch uppercase and ¹/₂-inch lower-case. The sign shall provide notice of the case number, the time, date, location and purpose of the public hearing, a 10 description of the proposed project, and the procedure for obtaining additional information. 11

Every person subject to the requirements of this Section shall obtain from the <u>Planning</u> Department of <u>City Planning</u> the sign on submission of application which is to be posted, and shall provide such additional information on the sign as required by this Section and any written directions provided by the Zoning Administrator; provided, however, that where the Zoning Administrator requires a sign larger than 30 by 30 inches, the applicant shall provide the sign. The Department shall charge a fee to applicants in an amount determined appropriate to cover the cost of providing the sign.

19

(e) Declaration Required; Failure to Comply. The applicant, other than an applicant
for a reclassification, shall submit at the time of the hearing a declaration signed under penalty
of perjury stating that the applicant has complied with the provisions of this Section. If any
person challenges the applicant's compliance with this Section, the Commission or, as to
variance hearings the Zoning Administrator, shall determine whether the applicant has
substantially complied and, if not, shall continue the hearing for that purpose. A challenge may

1 be raised regarding compliance with the provisions of this Section by any person after the 2 hearing by filing a written statement with the Zoning Administrator, or such challenge may be 3 raised by the Zoning Administrator, but no challenge may be filed or raised later than 30 days following Commission action, or as to variance hearings 10 days following the decision. If no 4 5 challenge is filed within the time required, it shall be deemed conclusive that the applicant 6 complied with the provisions of this Section. If it is determined, after a hearing for which at 7 least five days' notice has been given to the person filing the challenge and the applicant, that 8 the applicant has not substantially complied with the provisions of this Section, the action of 9 the *City* Planning Commission or the Zoning Administrator shall be deemed invalid and the matter shall be rescheduled for hearing after the required notice has been given. 10 11 Notwithstanding any other provision of this Section, an application may be denied if 12 continuance or delay of action on the application would result in an application being deemed 13 approved pursuant to Government Code Sections 65920 et seq.

14

SEC. 312. PERMIT REVIEW PROCEDURES FOR ALL NC, RED, AND EASTERN NEIGHBORHOODS MIXED USE DISTRICTS.

17 ****

* * * *

18 (c) Changes of Use. In NC Districts, all building permit applications for a change of 19 use to a <u>b</u>Bar, as defined in Sections <u>102 and</u> 790.22, a <u>lL</u>iquor <u>s</u>Store, as defined in Sections 20 <u>102 and</u> 790.55, a walkup facility, as defined in Section 790.140, oOther lLarge iInstitutions, as 21 defined in Section 790.50, *oO*ther *sSmall iInstitutions*, as defined in Section 790.51, a Limited Restaurant, as defined in Sections 102 and 790.90, a Restaurant, as defined in Sections 102 22 23 and 790.91, a *m*Massage *eEstablishment*, as defined in Sections 102 and 790.60, an *oO*utdoor aActivity Area, as defined in Section 790.70, an aAdult or oOther eEntertainment use, as 24 defined in Sections 790.36 and 790.38, a *Fringe Financial sService use*, as defined in 25

1 Sections 102 and 790.111, Tobacco Paraphernalia Establishments as defined in Sections 102 and 2 790.123, or Group Housing as defined in Sections 102 and 790.88(b) shall be subject to the 3 provisions of Subsection 312(d); provided, however, that a change of use from a Restaurant 4 to a Limited-Restaurant shall not be subject to the provisions of Subsection 312(d). In all RED 5 and Eastern Neighborhoods Mixed Use Districts all building permit applications for a change 6 of use from any one anyone land use category to another land use category shall be subject to 7 the provisions of Subsection 312(d). In addition, any accessory massage use in the Ocean 8 Avenue Neighborhood Commercial Transit District shall be subject to the provisions of 9 Subsection 312(d).

For the purposes of this Subsection, "land use category" shall mean those categories used to organize the individual land uses which appear in the use tables in Article 8, immediately preceding a group of individual land uses, and include the following: \underline{R} esidential \underline{HU} se, \underline{iI} nstitutional \underline{HU} se, \underline{R} etail \underline{sS} ales and \underline{sS} ervice \underline{HU} se, assembly, \underline{R} ecreation and \underline{R} ntertainment \underline{HU} se, \underline{eO} ffice \underline{HU} se, motor vehicle services use, \underline{iI} ndustrial home and business service \underline{HU} se, or other use.

16 ****

17 SEC. 316. PROCEDURES FOR CONDITIONAL USE AUTHORIZATION IN

18 NEIGHBORHOOD COMMERCIAL, EASTERN NEIGHBORHOODS MIXED USE

19 DISTRICTS, AND SOUTH OF MARKET MIXED USE DISTRICTS AND FOR LIVE/WORK

20 UNITS IN RH AND RM DISTRICTS.

In addition to the provisions of Sections 306.1, 306.4, and 306.5 of this Code, the
following procedures set forth in this and the following sections shall govern applications for *e*<u>C</u>onditional *#<u>U</u>se authorization where this authorization is required pursuant to Sections 178,
179, 181(f) or (g), 209.9(f), 209.9(h), 260(b)(2)(P) or 263.11 of this Code; zoning categories .10,
.11, .21, .24 through .27, .38 through .90, and .95 of Sections 710 through 729 of this Code for*

each Neighborhood Commercial District; Sections 813 through 818 for the South of Market
Mixed Use Districts; Section 840 through 843 for the Eastern Neighborhoods Mixed Use
Districts; or Section 823 for the Western SoMa Special Use District. The criteria for
determinations on such applications are set forth in Section 303(c) of this Code. Additional
criteria for determinations on applications pursuant to zoning categories .10, .11, and .21 of
Article 7 are set forth in the Section of this Code containing the control. Additional criteria for
determinations on certain applications within Mixed Use Districts are set forth in Sections
263.11 and 803.5 through 803.9 of this Code. Additional criteria for determination on certain
applications within the Western SoMa Special Use District are set forth in Section 823 of this
Code.
SEC. 317. LOSS OF DWELLING UNITS THROUGH DEMOLITION, MERGER AND
CONVERSION.
* * * *
(g) Exemptions. This Section 317 shall not apply to property:
* * * *
(3) Under the jurisdiction of the Port of San Francisco or the Successor Agency
to the Redevelopment Agency of the City and County of San Francisco where the application of
this Section is prohibited by State or local law; or
* * * *
SEC. 320. OFFICE DEVELOPMENT: DEFINITIONS.
When used in Sections 320, 321, 322 and 323, the following terms shall each have the
meaning indicated. See also Section 102.
* * * *

1	(c) "Approve" shall mean to approve issuance of a project authorization and shall
2	include actions of the <i>City</i> Planning Commission, Board of <i>Permit</i> Appeals and Board of
3	Supervisors.
4	* * * *
5	(h) "Project authorization" shall mean the authorization issued by the Planning
6	Department of City Planning pursuant to Sections 321 and 322 of this Code.
7	(j) "Retail HU se" shall mean supply of commodities on the premises including, but not
8	limited to, stores, shops, <u><i>r</i>R</u> estaurants, <u><i>b</i>B</u> ars, eating and drinking businesses, and <u>Retail Sales</u>
9	and Services the uses defined in Planning Code Sections 102, except for Hotels and Motels 218
10	and 220 through 225.
11	* * * *
12	SEC. 321. OFFICE DEVELOPMENT: ANNUAL LIMIT.
13	(a) Limit.
14	* * * *
15	(2) The following amounts of additional office space shall count against the
16	maximum set in Subsection (a)(1):
17	* * * *
18	(D) All additional office space in structures exempt under Section
19	320(g)(4) or 320(g)(6) or the last sentence of Section 175.1(b), or which satisfy the
20	substantive terms of either of said exemptions but for which the first building or site permit is
21	authorized or conditional use or variance approved by the <i>City</i> Planning Commission after
22	June 15, 1985 but before the effective date of this ordinance.
23	The additional office space described in Subsection (a)(2)(A) shall be taken into
24	account with respect to all proposed office developments which are considered after the first
25	site or building permit is approved for issuance for the described project. The additional office

1 space described in Subsections (a)(2)(B) and (a)(2)(D) shall be taken into account with 2 respect to all proposed office developments which are considered during the approval period 3 and after the project or the added additional office space is first authorized or a conditional 4 use or variance approved by the *City* Planning Commission. The additional office space 5 described in Subsection (a)(2)(C) shall be taken into account with respect to all proposed 6 office developments which are considered during the approval period and after 7 commencement of construction of the described structures. Modification, appeal or 8 disapproval of a project described in this Section shall affect the amount of office space 9 counted under this Section in the time and manner set forth for office developments in Section 321(c). 10

11

12

(3) The <u>*Planning*</u> Department of City Planning</u> shall maintain and shall make available for reasonable public inspection a list showing:

13

14 (4) Not less than six months before the last date of the approval period, the 15 Planning Department of City Planning shall submit to the Board of Supervisors a written report, which report shall contain the City Planning Commission's recommendation with respect to 16 17 whether, based on the effects of the limitation imposed by this Section on economic growth 18 and job opportunities in the City, the availability of housing and transportation services to support additional office development in the City, office vacancy and rental rates, and such 19 20 other factors as the Commission shall deem relevant, there should continue to be a 21 quantitative limit on additional office space after the approval period, and as to what amount of additional office space should be permitted under any such limit. 22 23 (5) Every holder of a site permit issued on or after July 1, 1982 for any office

development, as defined in Section 320(g) without regard to Subsections (g)(2) through (g)(5),

25

shall provide to the *City* Planning Commission reports containing data and information with
 respect to the following:

3 (A) Number of persons hired for employment either in construction of the
4 development or, to the extent such information is available to the permittee, by users of the
5 completed building;

- 6 (B) The age, sex, race and residence, by City, of each such person;
- 7 (C) Compensation of such persons, classified in \$5,000 increments,
- 8 commencing with annualized compensation of \$10,000;
- 9 (D) The means by which each such person most frequently travels to and10 from the place of employment.

Such reports shall commence on October 1, 1985 and continue quarterly thereafter during the approved period. A report containing information by quarter for the period between July 1, 1982 and the effective date of the ordinance shall be submitted not later than December 31, 1985. The *City* Planning Commission shall have full access to all books, records and documents utilized by any project sponsor in preparation of the written reports referred to above, and shall inspect such books, records and documents from time to time for purposes of authenticating information contained in such reports.

18 (b) Guidelines.

(1) During the approval period, the *City* Planning Commission, and the Board of
Supervisors and Board of *Permit* Appeals on appeal from the *City* Planning Commission shall
approve, within the allowable limit, subject to Subsection (b)(2) of this Section, only those
office developments which they shall determine in particular promote the public welfare,
convenience and necessity, and shall be empowered under this Section to disapprove the
remainder. The *Planning* Department *of City Planning* shall issue to office developments so
approved, in accord with Sections 320 through 323 of this Code, a project authorization.

1	(2) The following proposed office developments, subject to all other applicable
2	sections of this Code and other applicable law, shall be approved under this Section in
3	preference to all others:
4	(A) All proposed developments to the extent approval is required by court
5	order; and, thereafter,
6	(B) Subject to Subsection (a)(1) of this Section, all proposed office
7	developments which were approved by the <i>City</i> Planning Commission during the approval
8	period, but subsequently disapproved by any administrative appellate body or court, if and
9	when said disapproval is later reversed.
10	(3) In determining which office developments best promote the public welfare,
11	convenience and necessity, the Board of Supervisors, Board of Permit Appeals and City
12	Planning Commission shall consider:
13	(A) Apportionment of office space over the course of the approval period
14	in order to maintain a balance between economic growth, on the one hand, and housing,
15	transportation and public services, on the other;
16	(B) The contribution of the office development to, and its effects on, the
17	objectives and policies of the General Master Plan;
18	* * * *
19	(5) With respect to any office development which shall come before the Board of
20	Supervisors for conditional use review, that Board shall consider, in addition to those criteria
21	made applicable by other provisions of law, the criteria specified in Subsection (b)(3). As to
22	any such office development, the decision of the Board of Supervisors with respect to the
23	criteria specified in Subsection (b)(3) shall be a final administrative determination and shall not
24	be reconsidered by the <i>City</i> Planning Commission or Board of <i>Permit</i> Appeals.
25	

(6) The *City* Planning Commission shall establish procedures for coordinating
 review of project authorization applications under Section 322 with review under Section 309
 of this Code. The Commission may hold hearings under Sections 309 and 322 in such
 sequence as it may deem appropriate, but may not issue any project authorization until the
 requirements of Section 309 have been satisfied.

6

(c) Appeal and Modification.

* * * *

* * * *

* * * *

7

8 (2) The amount of additional office space of any development shall not count 9 against the maximum for the approval period, beginning from the time the office development 10 loses its approved status on the <u>*Planning*</u> Department of <u>*City Planning*</u> list under Subsection 11 (c)(1); provided, however, that if a decision disapproving an office development permits 12 construction of a part of the project, the permitted additional office space only shall continue to 13 count against the maximum, unless and until all building or site permits for the development 14 expire or are cancelled, revoked or withdrawn.

15

16

(d) Unbuilt Projects; Progress Requirement.

17

(2) Construction of an office development shall commence within 18 months of
the date the project is first approved, or, in the case of development in the C-3-O(SD) District
the development shall commence within three (3) years. Notwithstanding the above provision,
office projects larger than 500,000 gross square feet in the C-3-O(SD) District shall
commence construction within five (5) years. Failure to begin work within that period, or
thereafter to carry the development diligently to completion, shall be grounds to revoke
approval of the office development. Neither the Department of *Building Inspection Public Works*

nor the Board of *Permit* Appeals shall grant any extension of time inconsistent with the
 requirements of this Subsection (d)(2).

(3) The *Bureau Department* of Building Inspection shall notify the *Planning*Department *of City Planning* in writing of its approval for issuance and issuance of a site or
building permit for any office development, and for any development under the jurisdiction of
the *Successor Agency to the Redevelopment Agency of the City and County of* San Francisco *Redevelopment Agency* or *the* Port Commission subject to Section 321(a)(2), and of the
revocation, cancellation, or expiration of any such permit.

9 (e) Rules and Regulations. The *City* Planning Commission shall have authority to
10 adopt such rules and regulations as it may determine are appropriate to carry out the
11 purposes and provisions of this Section and Sections 320, 322 and 323.

12 SEC. 321.1. ANNUAL LIMIT ADJUSTMENT.

(a) It is the intention of the people of San Francisco that the annual limit on office
development be reduced to account for the square footage resulting from the excessive
number of building, alteration and site permits that were issued after November 29, 1984, the
date the *City* Planning Commission amended the *General Master* Plan to include the
Downtown Plan.

18 (b) Not later than January 1, 1987 and January 1st of each subsequent year, the 19 Planning Department of City Planning shall survey the records of the Central Permit Bureau 20 and any other necessary records to develop a list of the square footage of all office 21 development projects for which building, alteration or site permits were issued after November 22 29, 1984 that have not lapsed or otherwise been revoked, and all office development projects 23 reapproved by the City, the <u>Successor Agency to the Redevelopment Agency of the City and County</u> of San Francisco Redevelopment Agency or the San Francisco Port Commission after November 24 29, 1984. Reapproval specifically includes any project reconsidered by any agency pursuant 25

to a Court decision. This process shall continue until the Department is able to certify that all
projects with approval dates on or before November 4, 1986 have received permits, have
been abandoned or are no longer subject to litigation challenging their approval.
Notwithstanding any other provision of the *City* Planning Code or the former provisions of
Subsection 320(g), all projects in excess of 24,999 square feet of additional office space shall
be included in the survey. The list shall not include permits for projects authorized pursuant to
the office development competition set out in Subsection 321(b) and Section 322.

8 (c) Not later than February 1, 1987 and February 1st of each subsequent year as set
9 out above, the Department shall certify in writing to the *City* Planning Commission at a public
10 hearing the list of all projects enumerated in Subsection (b) above, including the square
11 footage of each project and the total of all such projects.

12

* * * *

13 SEC. 322. PROCEDURE FOR ADMINISTRATION OF OFFICE DEVELOPMENT LIMIT.

14 (a) **Project Authorization Required.** During the approval period, every site or building permit application for an office development must, before final action on the permit, include a 15 16 copy of a project authorization for such office development, certified as accurate by the 17 *Planning* Department of *City Planning*. No such application shall be considered complete and 18 the Department of *Public Works Building Inspection* shall not issue any such site or building permit unless such a certified copy is submitted. No site or building permit shall be issued for 19 20 an office development except in accordance with the terms of the project authorization for 21 such office development. Any such site or building permit which is inconsistent with the project authorization shall be invalid. 22

(b) Application for Project Authorization. During the approval period, an applicant
 for approval of an office development shall file an application for a project authorization with
 the <u>Planning</u> Department of City Planning contemporaneously with the filing of an application

for environmental evaluation for such development. Such application shall state such
information as the <u>Planning</u> Department of <u>City Planning</u> shall require; provided, however, that
an application for a project authorization for each office development for which an
environmental evaluation application has been filed prior to the effective date of this Section,
shall be deemed to have been filed effective as of the date such environmental evaluation
application was filed.

7

(c) Processing of Applications.

8 (1) The approval period shall be divided into such review periods as the
9 Planning Commission shall provide by rule. The first review period shall commence on the
10 effective date.

(2) Applications for project authorizations shall be considered by the *City* Planning Commission during a specific review period in accordance with the following
 procedures:

14 (A) During a specific review period the *City* Planning Commission shall 15 consider all project authorization applications for which, prior to the first day of such review 16 period, a final Environmental Impact Report has been certified, or a final Negative Declaration 17 has been issued, or other appropriate environmental review has been completed; provided, 18 however, that during the first review period, the *City* Planning Commission shall consider only 19 those office developments for which (i) an environmental evaluation application and a site or 20 building permit application were submitted prior to June 1, 1985, or (ii) a draft environmental 21 impact report or a preliminary negative declaration was published prior to the effective date. 22 (B) The *City* Planning Commission may hold hearings on all project 23 authorization applications assigned to a specific review period before acting on any such 24 application.

25

(C) In reviewing project authorization applications, the *City* Planning
 Commission shall apply the criteria set forth in Section 321, and shall, prior to the end of such
 a review period, approve, deny, or, with the consent of the applicant, continue to the next
 subsequent review period each such application based on said criteria.

(D) Notwithstanding any other provisions of this Section or Section 321,
the *City* Planning Commission may at any time, after a noticed hearing, deny or take other
appropriate action with respect to any application for a project authorization as to which
environmental review, in the judgment of the Commission, has not been or will not be
completed in sufficient time to allow timely action under applicable law.

(E) Any project authorization application which is denied by the *City* Planning Commission, unless such denial is reversed by the Board of *Permit* Appeals or
 Board of Supervisors, shall not be resubmitted for a period of one year after denial.

13 (d) Appeal of Project Authorization. The *City* Planning Commission's determination 14 to approve or deny the issuance of a project authorization may be appealed to the Board of 15 *Permit* Appeals within 15 days of the Commission's issuance of a dated written decision 16 pursuant to the procedural provisions of Section 308.2 of this Code, except in those instances 17 where a conditional use application was filed. In cases in which a conditional use application 18 was filed, the decision of the *City* Planning Commission may be appealed only to the Board of 19 Supervisors pursuant to Section 308.1 of this Code. The decision on the project authorization 20 by the Board of *Permit* Appeals or Board of Supervisors shall be the final administrative 21 determination as to all matters relating to the approval of the office development that is the 22 subject of the project authorization, except for matters, not considered in connection with the 23 project authorization, which arise in connection with a subsequent building or site permit application for the development in question. 24

25

(e) Modification of Project Authorization. The *City* Planning Commission may
 approve a modified project authorization, after a noticed hearing, during the review period in
 which the initial project authorization was approved or a subsequent review period. Approval
 or denial of a modified project authorization shall be subject to appeal in accord with
 Subsection (d).

6

* * * *

7

SEC. 323. OFFICE DEVELOPMENT: PREAPPLICATION PROCEDURE.

8 The *City* Planning Commission may by rule permit such persons as elect to do so, to 9 submit a preliminary application on a proposed office development before submitting any application for a project authorization. Such a preliminary application shall contain such 10 information as the Commission may require. With respect to each proposed office 11 12 development for which all the information required by the *Planning* Department of City Planning 13 is timely submitted to the Department, the Director of Planning or his designee shall, in 14 writing, issue an advisory opinion to the person submitting such information, as to whether he 15 or she at that time intends to recommend, based on the information submitted to him or her, the proposed development for denial by the *City* Planning Commission. The advice and 16 17 recommendation of the Director shall neither convey, nor foreclose, any right to proceed with 18 a project authorization application or the development and shall constitute neither approval 19 nor denial of the development. The Director's recommendations under this Section shall be 20 governed by Section 321(b) of this Code.

SEC. 329. LARGE PROJECT AUTHORIZATION IN EASTERN NEIGHBORHOODS MIXED USE DISTRICTS.

23

(d) Exceptions. As a component of the review process under this Section 329, projects
 may seek specific exceptions to the provisions of this Code as provided for below:

1	* * * *
2	(2) Exception from residential usable open space requirements. In
3	circumstances where such exception is granted, a fee shall be required pursuant to the
4	standards in Sections <u>427</u> 135(j), pursuant to the criteria of Section 305(c).
5	* * * *
6	(6) Provision of the required minimum dwelling unit mix, as set forth in Section
7	207.6, <i>pursuant to the criteria of Section 305(c)</i> ;
8	* * * *
9	
10	(8) The number of Designated Office Stories for projects which are subject to
11	vertical office controls pursuant to 219.1 or 803.9(h) and contain more than one building on
12	the project site, so long as
13	(A) an increase in the number of Designated Office Stories would result in
14	a total square footage of office space no greater than that which would otherwise be permitted
15	by the project.
16	(B) ΘO frice HU ses are consolidated within a lesser number of buildings
17	than would otherwise be the case, and
18	(C) the resulting location and mix of uses increases the project's
19	consistency with nearby land uses;
20	(9) Relief from dwelling unit exposure requirements for buildings which are
21	designated landmark buildings or contributory buildings within designated historic districts
22	under Article 10 of this Code, and/or buildings recorded with the State Historic Preservation
23	Office as eligible for the California Register, when the following criteria are met:
24	(A) (i) literal enforcement of Section 140 would result in the material
25	impairment of the historic resource; and

(B) (ii) the project complies with the Secretary of the Interior's Standards,
 (36 C.F.R. § 67.7 (2001)) and/or Section 1006 and any related Article 10 appendices of this
 Code.

(10) Flexible Units: Modification of the accessory use provisions of Section 4 5 803.3(b)(1)(c) for *dD*welling *uU*nits. Dwelling *uU*nits modified under this Subsection shall 6 continue to be considered dD welling HU hits for the purposes of this Code and shall be subject 7 to all such applicable controls and fees. Additionally, any building which that receives a 8 modification pursuant to this Subsection shall (i) have appropriately designed street frontages 9 to accommodate both residential and modified accessory uses and (ii) obtain comment on the proposed modification from other relevant agencies prior to the Planning Commission hearing, 10 including the Fire Department and Department of Building Inspection. Modifications are 11 12 subject to the following:

(A) (i) A modification may only be granted for the ground floor portion of
 *dD*welling *#U*nits that front on a street with a width equal to or greater than 40 feet.

(B) (ii) The accessory use may only include those uses permitted as of
 right at the subject property. However, uses permitted in any unit obtaining an accessory use
 modification may be further limited by the Planning Commission.

(C) (iii) The Planning Commission may grant exceptions to the size of the
 accessory use, type and number of employees, and signage restrictions of the applicable
 accessory use controls.

21

22 SEC. 330.1. PROJECTS REQUIRING COASTAL ZONE PERMIT REVIEW.

(a) All private projects, except those specifically exempt, shall be required to apply to
 the San Francisco <u>*Planning*</u> Department <u>of City Planning</u> for a Coastal Zone Permit for
 demolition, construction, reconstruction, alterations, change of use, change of occupancy,

condominium conversions or any other development on or affecting real property located
 within the designated boundary of the Coastal Zone.

- 3 (b) All public projects, except those specifically exempt, shall be required to apply to
 4 the *San Francisco Planning* Department *of City Planning* for a Coastal Zone Permit, including
 5 any development project or change of use in the *e*<u>C</u>oastal *z*<u>Z</u>one area of Golden Gate Park,
 6 the Zoo, or the Lake Merced area.
- 7 (c) A Coastal Zone Permit shall be required in addition to any other permit application
 8 which may be required elsewhere by the Planning Code, Building Code, or other Municipal
 9 Code.

10 SEC. 330.2. DEFINITIONS.

* * * *

* * * *

For the purposes of Sections 330 through 330.16, the following definitions shall apply:
(a) An "aggrieved person" for the purpose of appeals to the California Coastal
Commission shall be any person who appears at a public hearing in connection with a
decision or action appealed to the California Coastal Commission, or who by other
appropriate means informed in writing the Zoning Administrator, Planning Commission, or
Board of *Permit* Appeals.

17

(d) The "Local Coastal Program" shall be the San Francisco Western Shoreline Plan, a
 part of the City's <u>General Master</u> Plan, and any of its implementation programs issue papers
 and any other documents certified by the California Coastal Commission.

21

22 SEC. 330.5. APPLICATION FOR A COASTAL ZONE PERMIT.

- A Coastal Zone Permit shall be applied for at the <u>*Planning*</u> Department <u>of City Planning</u>
 concurrent with other necessary project permit(s).
- 25

(a) An application for a Coastal Zone Permit where a <u>eConditional <u>#U</u>se authorization is
 required shall be reviewed subject to the procedures for reviewing conditional use applications
 in Section 303 of the <u>City</u> Planning Code.
</u>

- 4 (b) An application for a Coastal Zone Permit where a variance application is required
 5 shall be reviewed subject to the procedures for variances in Section 305 of the *City* Planning
 6 Code.
- (c) An application for a Coastal Zone Permit where a building permit authorization is
 required shall be reviewed subject to the procedures set forth in the Planning Code, Building
 Code and <u>Business and Tax Regulations Code</u> Part III of the Municipal Code.
- (d) *City* Planning Code amendments and changes to the Zoning Map shall be
 conducted according to Section 302 of the *City* Planning Code.
- 12
- 13 SEC. 330.5.2. FINDINGS.

* * * *

The Zoning Administrator or the *City* Planning Commission, or Board of *Permit* Appeals
 in reviewing a Coastal Zone Permit Application or an appeal thereof shall adopt factual

16 findings that the project is consistent or not consistent with the Local Coastal Program. A

17 Coastal Zone Permit shall be approved only upon findings of fact establishing that the project

18 conforms to the requirements and objectives of the San Francisco Local Coastal Program.

19 SEC. 330.5.3. DETERMINATION OF PERMIT JURISDICTION.

The Zoning Administrator shall determine whether or not a project is exempt or subject to a Coastal Permit Application pursuant to Sections 330.2 through 330.4 of the *City* Planning Code. If the project requires a Coastal Zone Permit Application, the Zoning Administrator shall determine whether the project may be appealed to the California Coastal Commission, or whether the project can only be appealed locally to the Board of *Permit* Appeals.

25

1 SEC. 330.5.4. PLANNING COMMISSION REVIEW OF COASTAL ZONE PERMITS.

The <i>City</i> Planning Commission shall hold a public hearing on any Coastal Zone Permit
Application for which the Zoning Administrator has determined from the findings that the
project has a significant impact on the Coastal Zone. Any projects which may be appealed to
the California Coastal Commission shall be scheduled for review by the Planning
Commission. The <i>City</i> Planning Commission may schedule a public hearing on any Coastal
Zone Permit Application on its own motion.
SEC. 330.6. COASTAL COMMISSION NOTIFICATION.
The <u>Planning</u> Department of City Planning shall notify the California Coastal
Commission of each Coastal Zone Permit Application received as follows:
(a) A written notice to the California Coastal Commission shall be mailed within 10
calendar days of filing of a Coastal Zone Permit Application with the <i>Planning</i> Department of
<i>City Planning</i> . This notice shall include the application number, address or location, the nature
of the project, determination of whether the project is exempt, or appealable to the California
Coastal Commission, and schedule for permit review.
(b) A written notice to the California Coastal Commission shall be mailed within seven
calendar days after a final decision has been made by the Zoning Administrator or City
Planning Commission. Notice of approval shall include the findings, the action taken by the
Zoning Administrator or <i>City</i> Planning Commission, <i>eC</i> onditions of <i>aApproval if any, and</i>
procedures for appeal.
(c) The <u><i>Planning</i></u> Department of City Planning shall notify in writing the California Coastal
Commission of any appeal of a Coastal Zone Permit Application to the Board of <i>Permit</i>

Appeals. This notification shall take place within 10 calendar days of filing the appeal. A notice

of final action on the appeal shall be mailed by the *Planning* Department of City Planning to the

California Coastal Commission within seven calendar days of such action.

Mayor Lee BOARD OF SUPERVISORS

23

24

25

1

2 SEC. 330.8. EMERGENCY COASTAL ZONE AUTHORIZATION.

3

(d) The Director shall report, in writing, to the Coastal Commission and to the Planning
Commission, at its first scheduled meeting after authorizing the emergency work, the nature of
the emergency and the work involved. Copies of this report shall be available at the meeting
and shall be mailed to all persons who have requested such notification in writing. The report
of the Director shall be informational only; the decision to grant an Emergency Coastal Zone
Authorization is at the discretion of the Director of *City* Planning or his designee.

10 SEC. 330.9. APPEAL PROCEDURES.

* * * *

* * * *

* * * *

(a) All Coastal Zone Permit Applications may be appealed to the Board of *Permit*Appeals as described in Section 308.2 of this Code. Local appeal of a Coastal Zone Permit is
not subject to the aggrieved party provisions in Section 330.2(a) of this Code, but must
comply with the appeal review procedures of Section 330.5.1(b) and Section 330.5.2 of this
Code.

16

(c) A Coastal Zone Permit which may be appealed to the California Coastal
 Commission can be appealed by filing with the California Coastal Commission within 10
 working days after the California Coastal Commission receives notice of final action from the
 Planning Department *of City Planning*. Appeals to the California Coastal Commission are
 subject to the aggrieved party provisions in Section 330.2(a).

23 SEC. 330.12. PERMIT APPROVAL BY OPERATION OF LAW.

(a) If the *City* Planning Department has failed to act on a Coastal Zone Permit
 Application within a one-year period from the date of which the application has been accepted

1	as complete, the person claiming a right to proceed shall notify in writing the Zoning
2	Administrator of his or her claim that the development has been approved by operation of law.
3	Such notice shall specify the application which is claimed to be approved.
4	* * * *
5	SEC. 330.15. COASTAL ZONE PERMIT FEES.
6	Before accepting any Coastal Zone Permit Application for filing, the Planning
7	Department of City Planning shall charge and collect a fee as set forth in Section 351(d) for
8	processing a Coastal Zone Permit Application. No fees shall be established for appealing any
9	Coastal Zone Permit.
10	SEC. 352. COMMISSION AND ZONING ADMINISTRATOR HEARING APPLICATIONS.
11	* * * *
12	(c) Downtown (C-3) District Review (Section 309) and Coastal Zone Permit
13	(Section 330) Applications Commission Hearing Fee Schedule. The initial fee amount is
14	not to exceed 50% of the construction cost.
15	* * * *
16	(1) Applications with Verified Violations of this Code: The Planning Department shall
17	charge \$208.00 as an initial fee, plus time and materials as set forth in Section 350(c).
18	(12) Where an applicant requests two or more approvals involving a conditional
19	use, planned unit development, variance, Downtown (C-3) District Section 309 review, Large
20	Project Authorization in the Eastern Neighborhoods Mixed Use Districts, certificate of
21	appropriateness, permit to alter a significant or contributory building both within and outside of
22	Conservation Districts, or a coastal zone permit review, the amount of the second and each
23	subsequent initial fees of lesser value shall be reduced to 50 percent.
24	
25	

1	(23) Minor project modifications requiring a public hearing to amend eC onditions
2	of aApproval of a previously authorized project, not requiring a substantial reevaluation of the
3	prior authorization: \$975.00.
4	(34) The applicant shall be charged for any time and materials beyond the initial
5	fee in Section 352, as set forth in Section 350(c).
6	(45) An applicant proposing major revisions, as determined by the Zoning
7	Administrator, to a project application that has been inactive for more than six months and is
8	assigned shall submit a new application. An applicant proposing major revisions to a project
9	which has not been assigned and for which an application is on file with the Planning
10	Department shall be charged time and materials to cover the full costs in excess of the initial
11	fee paid.
12	(56) For agencies or departments of the City and County of San Francisco, the
13	initial fee for applications shall be based upon the construction cost as set forth above.
14	* * * *
15	SEC. 401. DEFINITIONS.
16	In addition to the specific definitions set forth elsewhere in this Article, the following
17	definitions shall govern interpretation of this Article:
18	* * * *
19	"Designated affordable housing zones." For the purposes of implementing the Eastern
20	Neighborhoods Public Benefits Fund, shall mean the Mission NCT defined in Section 736 and
21	those Mixed Use Residential Districts defined in Section 841 that are located within the
22	boundaries of either the East <u>SoMa</u> Soma or Western Soma SoMa Plan Areas.
23	* * * *
24	"Gross <u><i>fF</i></u> loor <u>aA</u> rea." The total area of each floor within the building's exterior walls, as
25	defined in Section 102 of this Code, except for areas devoted to off-street parking and except

that for the purposes of determining the applicability of the TIDF, the exclusion from this
definition set forth in Subsection (b)(*12 13*) of the definition of Gross Floor Area shall not apply.
The provision for certain projects in the Van Ness Special Use District set forth in *Subsection Section 102*(b)(20) *of the definition* shall apply.

* * * * 5 6 7 "Significant increase in residential development potential" shall mean, for purposes of 8 Charter Section 16.110(h) and the implementation of the Inclusionary Affordable Housing 9 Program, for areas subject to a change in zoning enacted after November 6, 2012 that affects 40 or more acres or greater and results in a significant increase in residential development 10 potential, where the area is not also encompassed by a Special Use District adopted after 11 12 November 6, 2012: 13 (a) a 20% or greater increase in developable residential gross floor area, as measured 14 by a change in height limits, Floor Area Ratio limits, or use, over prior zoning, or 15 (b) a change in use permitting R esidential U ses (either as a principally permitted use 16 or with a eConditional HU authorization) where R esidential HU ses were not previously 17 principally permitted or permitted with a eC onditional HU se authorization, or 18 (c) For parcels with an existing residential development capacity of 10 units or greater, the lesser of 19 20 1. a 50% or greater increase in residential densities over prior zoning, or, 21 2. an increase in density of at least 15 additional units over the number of units allowed under prior zoning. 22 23 3. For the purposes of determining residential development capacity, the 24 Planning Department shall use unit sizes and efficiency ratios typical (or the subject area at the time of the rezoning. 25

1	(4)* This definition was adopted by the Board of Supervisors in Motion M13-097 and may
2	only be amended under Charter Section 16.110(h)(1)(B)(iv).
3	SEC. 401A. FINDINGS.
4	(a) General Findings. The Board makes the following findings related to the fees
5	imposed under Article <u>4</u> H.
6	(1) Application. The California Mitigation Fee Act, Government Code Section
7	66000 et seq. may apply to some or all of the fees in this Article <u>4</u> H. While the Mitigation Fee
8	Act may not apply to all fees, the Board has determined that general compliance with its
9	provisions is good public policy in the adoption, imposition, collection, and reporting of fees
10	collected under this Article $\underline{4}$ H. By making findings required under the Act, including the
11	findings in this sS ubsection and findings supporting a reasonable relationship between new
12	development and the fees imposed under this Article $\underline{4}$ H, the Board does not make any
13	finding or determination as to whether the Mitigation Fee Act applies to all of the Article $4 H$
14	fees.
15	(2) Timing of Fee Collection. For any of the fees in this Article $4 \neq W$ collected
16	prior to the issuance of the certificate of occupancy, the Board of Supervisors makes the
17	following findings set forth in California Government Code Section 66007(b): the Board of
18	Supervisors finds, based on information from the Planning Department in Board File No.
19	150149, that it is appropriate to require the payment of the fees in Article $4 \neq 4$ at the time of
20	issuance of the first construction document because the fee will be collected for public
21	improvements or facilities for which an account has been established and funds appropriated
22	and for which the City has adopted a proposed construction schedule or plan prior to the final
23	inspection or issuance of the certificate of occupancy or because the fee is to reimburse the
24	City for expenditures previously made for such public improvements or facilities.
25	

(3) Administrative Fee. The Board finds, based on information from the
 Planning Department in Board File No. 150149, that the City agencies administering the fee
 will incur costs equaling 5% or more of the total amount of fees collected in administering the
 funds established in Article <u>4</u> H. Thus, the 5% administrative fee included in the fees in this
 Article <u>4</u> H do not exceed the cost of the City to administer the funds.

6

* * * *

* * * *

SEC. 409. CITYWIDE DEVELOPMENT FEE REPORTING REQUIREMENTS AND COST
 8 INFLATION FEE ADJUSTMENTS.

9

(a) Citywide Development Fee and Development Impact Requirements Report. In 10 coordination with the Development Fee Collection Unit at DBI and the Director of Planning 11 12 *Director*, the Controller shall issue a report within 180 days after the end of each even-13 numbered year-fiscal year, that provides information on all development fees established in 14 the *San Francisco* Planning Code collected during the prior two fiscal years organized by 15 development fee account and all cumulative monies collected over the life of each 16 development fee account, as well as all monies expended. The report shall include: (1) a 17 description of the type of fee in each account or fund; (2) the beginning and ending balance of 18 the accounts or funds including any bond funds held by an outside trustee; (3) the amount of fees collected and interest earned; (4) an identification of each public improvement on which 19 20 fees or bond funds were expended and amount of each expenditure; (5) an identification of 21 the approximate date by which the construction of public improvements will commence; (6) a description of any inter-fund transfer or loan and the public improvement on which the 22 23 transferred funds will be expended; and (7) the amount of refunds made and any allocations 24 of unexpended fees that are not refunded. The report shall also provide information on the number of projects that elected to satisfy development impact requirements through the 25

1 provision of "in-kind" physical improvements, including on-site and off-site BMR units, instead 2 of paying development fees. The report shall also include any annual reporting information 3 otherwise required pursuant to the California Mitigation Fee Act, Government Code 66001 et 4 seq. The report shall be presented by the Director of Planning Director to the Planning 5 Commission and to the Land Use & Economic Development Committee of the Board of 6 Supervisors. The Report shall also contain information on the Controller's annual construction 7 cost inflation adjustments to development fees described in subsection (b) below, as well as 8 information on MOH's separate adjustment of the Jobs-Housing Linkage and Inclusionary 9 Affordable Housing fees described in Sections 413.6(b) and 415.5(b)(3).

10

11 SEC. 411.3. APPLICATION OF TIDF.

* * * *

* * * *

(a) Application. Except as provided in Subsections (1) and (2) below, the TIDF shall
be payable with respect to any new development in the City for which a building or site permit
is issued on or after September 4, 2004. In reviewing whether a development project is
subject to the TIDF, the project shall be considered in its entirety. A sponsor shall not seek
multiple applications for building permits to evade paying the TIDF for a single development
project.

18

(2) No TIDF shall be payable on the following types of new development.
(A) New development on property owned (including beneficially owned)
by the City, except for that portion of the new development that may be developed by a
private sponsor and not intended to be occupied by the City or other agency or entity
exempted under Section 411.1 et seq., in which case the TIDF shall apply only to such nonexempted portion. New development on property owned by a private person or entity and
leased to the City shall be subject to the fee, unless the City is the beneficial owner of such

1 new development or unless such new development is otherwise exempted under this Section. 2 Nothing in this Section shall interfere with the exclusive jurisdiction of the City's charitable 3 trust departments under Article V of the Charter or impose the TIDF on new development by 4 private nonprofit supporting organizations, beneficiaries, tenants, or licensees of said 5 departments, on property under the exclusive jurisdiction of said departments. The exception 6 established under Subsection 411.3(a)(2)(A) for new development on property beneficially 7 owned by the City shall only be applicable where a project sponsor for a new development 8 has filed an application for environmental evaluation, a categorical exemption or a preliminary 9 project assessment on or before the effective date of Ordinance No. 18-14 or, for new 10 development subject to a redevelopment plan, development agreement, interagency 11 cooperation agreement, or other agreement entered into by the City, the project sponsor 12 submits proof that the sponsor has submitted to the sSuccessor aAgency to the former 13 Redevelopment Agency of the City and County of San Francisco documentation comparable 14 to that required for an application for environmental evaluation, a categorical exemption or a 15 preliminary project assessment for the project on or before the effective date of Ordinance No. 16 18-14.

(B) Any new development to the extent application of this <u>Section 411.3</u> *Chapter* to that development would violate the terms of a redevelopment plan, development
agreement, interagency cooperation agreement, or other agreement entered into by the City
that is valid and effective on the date that TIDF payments are due under Section 411.3(b). If
any such redevelopment plan, development agreement, interagency cooperation agreement
or other agreement permits some, but not all, of the TIDF to apply to a development, then the
TIDF shall apply to the extent permitted.

24 ****

1	(3) The exclusions from TIDF set forth in Section 411.3(a)(2)(F)(iv) and (v)
2	(aAutomotive sServices and Wholesale Storage) shall only apply where a project sponsor for a
3	new development has filed an application for environmental evaluation, a categorical
4	exemption or a preliminary project assessment for the project on or before the effective date
5	of Ordinance No. <u>18-14</u> , or, for new development subject to a redevelopment plan,
6	development agreement, interagency cooperation agreement, or other agreement entered
7	into by the City, the project sponsor submits proof that the sponsor has submitted to the
8	sSuccessor aAgency to the former Redevelopment Agency of the City and County of San
9	Francisco documentation comparable to that required for an application for environmental
10	evaluation, a categorical exemption or a preliminary project assessment for the project, on or
11	before the effective date of Ordinance No. <u>18-14</u> .
12	SEC. 412.4. IMPOSITION OF DOWNTOWN PARK FEE REQUIREMENT.
13	* * * *
14	(b) Amount of Fee. The amount of the fee shall be \$2 per square foot (this fee amount is
15	increased annually per the Consumer Price Index and the currently applicable fee is listed in the Fee
16	<u><i>Register</i></u>) of the <u><i>n</i>N</u> et <u><i>a</i>A</u> ddition of <u><i>g</i>G</u> ross <u><i>f</i>F</u> loor <u><i>a</i>A</u> rea of <u><i>o</i>O</u> ffice <u><i>u</i>U</u> se to be constructed as set
17	forth in the final approved building or site permit.
18	* * * *
19	SEC. 415.3. APPLICATION.

(a) Notwithstanding any other provision to the contrary in this Code, Section 415.1 et
 seq. shall apply to any housing project that consists of ten or more units where an individual
 project or a phased project is to be undertaken and where the total undertaking comprises a
 project with ten or more units, even if the development is on separate but adjacent lots <u>:</u> and
 (1) Does not require Commission approval as a Conditional Use Authorization or

25 *Planned Unit Development;*

1 (2) Requires Commission approval as a Conditional Use Authorization or Planned Unit 2 Development; 3 (3) Consists of live/work units as defined by Section 102.13 of this Code; or (4) This provision also applies to housing projects that R requires Commission 4 5 approval of replacement housing destroyed by earthquake, fire or natural disaster only where 6 the destroyed housing included units restricted under the Inclusionary Affordable Housing 7 Program or the City's predecessor inclusionary housing policy, condominium conversion 8 requirements, or other affordable housing program. * * * * 9 SEC. 415.6. ON-SITE AFFORDABLE HOUSING ALTERNATIVE. 10 * * * * 11 12 (g) **Benefits:** If the project sponsor is eligible for and elects to satisfy the affordable 13 housing requirements through the production of on-site affordable housing in this Section 14 415.6, the project sponsor shall be eligible to receive a refund for only that portion of the 15 housing project which is affordable for the following fees: a Conditional Use Aauthorization or 16 other fee required by Section 352 of this Code, if applicable; an environmental review fee 17 required by Administrative Code Section 31.46B, if applicable; a building permit fee required 18 by the Building Code and by Section 355 of this Code for the portion of the housing project that is affordable. The project sponsor shall pay the building fee for the portion of the project that is 19 20 market-rate. An application for a refund must be made within six months from the issuance of the first 21 certificate of occupancy. The Controller shall refund fees from any appropriated funds to the project sponsor on 22 23 application by the project sponsor. The application must include a copy of the Certificate of 24 Occupancy for all units affordable to a qualifying household required by the Inclusionary

Housing Program. It is the policy of the Board of Supervisors to appropriate money for this
 purpose from the General Fund.

3 SEC. 419.1. FINDINGS.

(a) Need for New Housing and Other Land Uses. San Francisco is experiencing a 4 5 severe shortage of housing available to people at all income levels. In addition, San Francisco 6 has an ongoing affordable housing crisis. Many future San Francisco workers will be earning 7 below 80% of the area's median income, and even those earning moderate or middle 8 incomes, above the City's median, are likely to need assistance to continue to live in San 9 Francisco. In 2007, the median income for a family of four in the <u>eC</u>ity was about \$86,000. Yet median home prices suggest that nearly twice that income is needed to be able to afford a 10 11 dwelling suitable for a family that size. Only an estimated 10% of households in the ecity can 12 afford a median-priced home.

The Association of Bay Area Governments' (ABAG) Regional Housing Needs Determination (RHND) forecasts that San Francisco must produce over 31,000 new units in the next five years, or over 6,000 new units of housing annually, to meet projected needs. At least 60%, or over 18,000, of these new units should be available to households of very low, low, and moderate incomes. With land in short supply in the City, it is increasingly clear that the City's formerly industrial areas offer a critical source of land where this great need for housing, particularly affordable housing, can be partially addressed.

20

21 SEC. 419.6. LAND DEDICATION ALTERNATIVE IN THE MISSION NCT DISTRICT.

The Land Dedication alternative is available for any project within the Mission NCT District under the same terms and conditions as provided for in Section 419.5 A.4.(b)(a)(2)(A)-(J).

25

1 SEC. 421.5. MARKET AND OCTAVIA COMMUNITY IMPROVEMENTS FUND.

2

3

* * * *

(b) Use of Funds. The Fund shall be administered by the Board of Supervisors.

(1) Infrastructure. All monies deposited in the Fund shall be used to design, 4 5 engineer, acquire, improve, and develop and improve neighborhood open spaces, pedestrian 6 and streetscape improvements, bicycle infrastructure, childcare facilities, and other 7 improvements that result in new publicly-accessible facilities and related resources within the 8 Market and Octavia Plan Area or within 250 feet of the Plan Area and within the Upper Market 9 Street Neighborhood Commercial District which is outside the plan area. Funds may be used tor for childcare facilities that are not publicly owned or publicly-accessible. The 10 11 improvements, where applicable, shall be consistent with the Market and Octavia Civic 12 Streets and Open Space System as described in Map 4 of the Market and Octavia Area Plan 13 of the General Plan, and Market and Octavia Improvements Plan. The funds shall be allocated in accordance with Table 421.5A. 14 * * * * 15 SEC. 422.5. BALBOA PARK COMMUNITY IMPROVEMENTS FUND. 16 * * * * 17 18 (b) Use of Funds. (1) Community Improvements. All monies deposited in the Fund shall be used 19 20 to design, engineer, acquire, *improve*, and develop *and* pedestrian and streetscape

improvements, bicycle infrastructure, transit, parks, plazas and open space, as defined in the
Balboa Park Community Improvements Program with the Plan Area. Funds may be used for

childcare facilities that are not publicly owned or "publicly-accessible." The Fund shall beallocated in accordance with Table 422.5.

25

1 (2) Program Administration. No portion of the Fund may be used, by way of 2 loan or otherwise, to pay any administrative, general overhead, or similar expense of any 3 public entity, except for the purposes of administering this f-Fund in an amount not to exceed 4 5% of the total annual revenue. Administration of this #Fund includes maintenance of the 5 *f*Fund, time and materials associated with processing and approving fee payments and 6 expenditures from the Fund (including necessary hearings), reporting or informational 7 requests related to the Fund, and coordination between public agencies regarding 8 determining and *evaluating evaluation* appropriate expenditures of the Fund Monies from the 9 Fund may be used by the Planning Commission to commission economic analyses for the purpose of revising the fee, or to complete an updated nexus study to demonstrate the 10 relationship between development and the need for public facilities if this is deemed 11 12 necessary. All interest earned on this account shall be credited to the Balboa Park Community 13 Improvements Fund.

14 (c) (d) Acquisition of New Open Space. A public hearing shall be held by the 15 Recreation and Parks Commission to elicit public comment on proposals for the acquisition of 16 property using monies in the Fund that will ultimately be maintained by the Department of 17 Recreation and Parks. Notice of public hearings shall be published in an official newspaper at least 20 days prior to the date of the hearing, which notice shall set forth the time, place, and 18 19 purpose of the hearing. The Parks Commission may vote to recommend to the Board of 20 Supervisors that it appropriate money from the Fund for acquisition and development of 21 property acquired for park use.

(d) (e) The Planning Department shall work with other City agencies and commissions,
 specifically the Department of Recreation and Parks, DPW and MTA, to develop a proposed
 expenditure plan and to develop agreements related to the administration of the
 improvements to existing public facilities and development of new public facilities within public

rights-of-way or on any acquired public property. The proposed expenditure plan shall be
approved by the Board of Supervisors.

(e) (f) The Director of Planning shall have the authority to prescribe rules and
 regulations governing the Fund, which are consistent with this Section 422 et seq. The
 Director of Planning, as the head of the Inter-Agency Plan Implementation Committee (IPIC),
 shall make recommendations to the Board regarding allocation of funds.

7 SEC. 423.2. DEFINITIONS.

* * * *

- 8 (a) In addition to the definitions set forth in Section 401 of this Article, the following
 9 definitions shall govern interpretation of Section 423.1 et seq.
- 10

(1) **Tier 1**.

(A) All development on sites which received a height increase of eight
feet or less, *received no height increase*, or received a reduction in height, as part of the Eastern
Neighborhoods Plan (on file with the Clerk of the Board of Supervisors in File No. 081154) or
the Western SoMa Community Plan (on file with the Clerk of the Board of Supervisors in File
No. 130001);

16

(2) Tier 2. All additions to existing structures or new construction on other sites
not listed in subsection (1) above which received a height increase of nine to 28 feet as part of
the Eastern Neighborhoods Plan (on file with the Clerk of the Board of Supervisors in File No.
081154) or the Western SoMa Community Plan (on file with the Clerk of the Board of
Supervisors in File No. 130001);
For the purposes of this Section, increase in heights in the WMUG District in
Assessor's Blocks 3733 and 3752 shall be measured by the base height (as defined in

- 24 Section 263.11) prior to the effective date of the Western SoMa Plan (Ordinance No.<u>42-13</u>).
- 25

SEC. 423.5. THE EASTERN NEIGHBORHOODS COMMUNITY IMPROVEMENTS FUND.

2	(a) Purpose. There is hereby established a separate fund set aside for a special						
3	purpose entitled the Eastern Neighborhoods Community Improvements Fund ("Fund"). All						
4	monies collected by the Development Fee Collection Unit at DBI pursuant to Section 423.3(e)						
5	shall be deposited in the Fund maintained by the Controller. The receipts in the Fund shall be						
6	appropriated in accordance with the normal budgetary process to fund Community						
7	Improvements subject to the conditions of this Section. Monies collected by the Development						
8	Fee Collection Unit at	DBI pursuant to Section	423.3 shall be deposited as follows:				
9	* * * *						
10	(b) Use of Fun	ds. The <u><i>f</i>F</u> und shall be a	administered by the Board of Supervisors.				
11	* * *						
12	Table 423.5A BREAKDOWN OF USE OF EASTERN NEIGHBORHOODS <i>PUBLIC BENEFIT</i>						
13	<u>COMMUNITY IMPROVEMENTS</u> FEE/FUND BY IMPROVEMENT TYPE FOR DESIGNATED AFFORDABLE HOUSING ZONES						
14	Dollars Received						
15	Improvement Type	From Residential	Dollars Received From Non-				
16	improvement rype	Development	Residential/Commercial Development				
17	Affordoble / Nousing	Detelopment					
18	Affordable <u><i>hH</i></u> ousing	750/	2/2				
19	preservation and	75%	n/a				
20	development						
21	Open space and	10%	6%				
22	recreation						
23	Transit	6%	85%				
24	Pedestrian and	4%	4%				
25							

1	Streetscape		
2	Improvements		
3	Program	50/	50/
4	administration	5%	5%

(2) **Program Administration.** No portion of the Fund may be used, by way of 6 loan or otherwise, to pay any administrative, general overhead, or similar expense of any 7 public entity, except for the purposes of administering this fE und in an amount not to exceed 8 5% of the total annual revenue. Administration of this fund includes maintenance of the fF und, 9 time and materials associated with processing and approving fee payments and expenditures 10 from the Fund (including necessary hearings), reporting or informational requests related to 11 the Fund, and coordination between public agencies regarding determining and *evaluating* 12 *evaluation* appropriate expenditures of the Fund. Monies from the Fund may be used by the 13 Planning Commission to commission economic analyses for the purpose of revising the fee 14 or to complete a nexus study to demonstrate or update the relationship between development 15 and the need for public facilities, or to commission landscape, architectural or other planning, 16 design and engineering services in support of the proposed public improvement. All interest 17 earned on this account shall be credited to the Eastern Neighborhoods Community 18 Improvements Fund. 19

20

(c) Funds shall be allocated to accounts by improvement type as described below:

(1) Funds collected from all zoning districts in the Eastern Neighborhoods
Program Area, excluding Designated Affordable Housing Zones shall be allocated to accounts
by improvement type according to Table 423.5. Funds collected from MUR Zoning Districts
outside of the boundaries of either the East <u>SoMa Soma</u> or Western <u>SoMa Soma</u> Area Plans
shall be allocated to accounts by improvement type according to Table 423.5.

(2) Funds collected in *dD*esignated *aA*ffordable *hH*ousing *zZ*ones (Mission NCT
 and MUR Use Districts within the boundaries of either the East SoMa or Western SoMa Area
 Plans (as defined in <u>Section</u> 401)), shall be allocated to accounts by improvement type as
 described in Table 423.5A. For funds allocated to affordable housing, MOH shall expend the
 funds as follows:

6

* * * *

7 SEC. 424.5. VAN NESS AND MARKET DOWNTOWN RESIDENTIAL SPECIAL USE 8 DISTRICT INFRASTRUCTURE FUND.

9 (a) **Purpose.** There is hereby established a separate fund set aside for a special 10 purpose entitled the Van Ness and Market Neighborhood Infrastructure Fund ("Fund"). That portion of gGross fFloor aArea subject to the \$15.00 per gross square foot fee referenced in 11 12 Section 424.3(b)(ii) above shall be deposited into the Van Ness and Market Neighborhood 13 Infrastructure Fund deposited in the Fund, maintained by the Controller. The receipts of the Fund 14 are hereby appropriated in accordance with law through the normal budgetary process to fund 15 public infrastructure and other allowable improvements subject to the conditions of this 16 Section.

Table 424.5A.						
Breakdown of Use of <u>Van Ness and</u> Market <u>Neighborhood Infrastructure Fund</u> and						
Octavia Community Improvement Fee by Infrastructure Improvement Type						
<u>Infrastructure</u>	Dollars Received From	Dollars Received From Non-				
Improvement Type	Residential Development	Residential <u>Development</u>				
Complete Streets:						
Pedestrian and	44%	30%				
Streetscape						

Mayor Lee BOARD OF SUPERVISORS

1	Improvements, Bicycle								
2	Facilities								
3	Transit	22%	45%						
4	Recreation and Open								
5	21% 20%								
6	Childcare	8%	Not applicable						
7	Program Administration	5%	5%						
8	* * * *	0,0							
9 10	SEC. 424.6.2. APPLICATION OF TRANSIT CENTER DISTRICT OPEN SPACE IMPACT								
10	FEE.								
12	* * * *								
13	(c) Fee Calculation for the Transit Center District Open Space Impact Fee. For								
14	development projects for which the Transit Center District Open Space Impact Fee is								
15	applicable, the corresponding fee for net addition of gross square feet is listed in Table								
16	424.6A. Where \underline{a} development project includes more than one land use, the overall proportion								
17	of each use relative to other uses on the lot shall be used to calculate the applicable fees								
18	regardless of the physical distribution or location of each use on the lot. Where a project								
19	proposes conversion of exis	sting space to a different use	, the Director shall specify the fee						
20	amount based on a Guidan	ce Statement or other docum	ent establishing the methodology for						
21	calculating fees.								
22	* * * *								
23			units to exceed an FAR of 9:1 pursuant to						
24	Section 123(e)(1), the fee otherwise applicable to such square footage according to subsection (2)								
25	above shall be waived.								

2 SEC. 424.6.4. THE TRANSIT CENTER DISTRICT OPEN SPACE FUNI

3

1	(c) With	full no	articination	by the	Dlanning	Department and	I rolated im	Jamontina	anoncios the
4	(c) min.	juu pe	incipation	by the	1 iunning	Department and	retated imp	nemening	ugencies, inc

5 Controller's Office shall file a report with the Board of Supervisors beginning 180 days after the last

6 *day of the fiscal year of the effective date of Sections 424.6et seq. that shall include the following*

7 *elements*:

- 8 (1) a description of the type of fee in each account or fund;
- 9 (2) amount of fee collected;
- 10 (3) beginning and ending balance of the accounts or funds including any bond funds
- 11 *held by an outside trustee;*

* * * *

* * * *

- 12 (4) amount of fees collected and interest earned;
- 13 (5) *identification of each public improvement on which fees or bond funds were*
- 14 *expended and amount of each expenditure;*
- 15 (6) an identification of the approximate date by which the construction of public

16 *improvements will commence;*

- (7) a description of any inter-fund transfer or loan and the public improvement on which
- 18 *the transferred funds will be expended; and*
- 19 (8) amount of refunds made and any allocations of unexpended fees that are not
- 20 *refunded*.
- 21

- 22
- 23
- 20
- 24
- 25

SEC. 424.7.2. APPLICATION OF TRANSIT CENTER DISTRICT TRANSPORTATION AND STREET IMPROVEMENT IMPACT FEE.

- 3 (c) Fee Calculation for the Transit Center District Transportation and Street 4 Improvement Impact Fee. For development projects for which the Transit Center District 5 Transportation and Street Improvement Impact Fee is applicable the corresponding fee for net 6 addition of gross square feet is listed in Table 424.7A. Where a development project includes 7 more than one land use, the overall proportion of each use relative to other uses on the lot 8 shall be used to calculate the applicable fees regardless of the physical distribution or location 9 of each use on the lot. If necessary, the Director shall issue a Guidance Statement clarifying 10 the methodology of calculating fees. 11 * * * * 12
- (5) For projects that are eligible to apply TDR units to exceed an FAR of 9:1 pursuant to
 Section 123(e)(1), the fee otherwise applicable to such square footage according to subsections (3) and
 (4) above shall be waived.
- 16

¹⁷ SEC. 424.7.4. THE TRANSIT CENTER DISTRICT TRANSPORTATION AND STREET ¹⁸ IMPROVEMENT FUND.

19

20 (c) With full participation by the Planning Department and related implementing agencies, the

- 21 *Controller's Office shall file a report with the Board of Supervisors beginning 180 days after the last*
- ²² day of the fiscal year of the effective date of Sections 424.7 et seq. that shall include the following

23 *elements:*

- 24 (1) a description of the type of fee in each account or fund;
- 25 (2) amount of fee collected;

* * * *

* * * *

1	(3) beginning and ending balance of the accounts or funds including any bond funds
2	held by an outside trustee;
3	(4) amount of fees collected and interest earned;
4	(5) identification of each public improvement on which fees or bond funds were
5	expended and amount of each expenditure;
6	(6) an identification of the approximate date by which the construction of public
7	improvements will commence;
8	(7) a description of any interfund transfer or loan and the public improvement on which
9	the transferred funds will be expended; and
10	(8) amount of refunds made and any allocations of unexpended fees that are not
11	refunded.
12	SEC. 429. ARTWORKS, OPTIONS TO MEET PUBLIC ART FEE REQUIREMENT,
13	RECOGNITION OF ARCHITECT AND ARTISTS, AND REQUIREMENTS-IN C-3 DISTRICTS.
14	(The effective date of these requirements shall be either September 17, 1985, the date
15	that they originally became effective, or the date a subsequent modification, if any, became
16	effective.)
17	SEC. 429.2. APPLICATION
18	* * * *
19	(b) all non-residential projects that involve construction of a new building or addition of
20	floor area in excess of 25,000 square feet and that have submitted their first complete
21	Development Application on or after January 1, 2013 on the following parcels:
22	(1) all parcels in RH-DTR, TB-DTR, SB-DTR, SLI, SLR, SSO, C-M, UMU,
23	WMUG, WMUO and SALI Districts;
24	(2) properties that are zoned MUG, <u>MUO</u> , or MUR and that are north of
25	Division/Duboce/13th Streets; and

Mayor Lee BOARD OF SUPERVISORS

1	(3) all parcels zoned C-2 except for those on Blocks 4991 (Executive Park) and
2	7295 (Stonestown Galleria Mall).
3	For the purposes of this Section, a "Development Application" shall mean any
4	application for a building permit, site permit, environmental review, Preliminary Project
5	Assessment (PPA), Conditional Use, or Variance.
6	SEC. 429.3. IMPOSITION OF PUBLIC ART FEE REQUIREMENT.
7	* * * *
8	(d) Options to Fulfill Requirements.
9	* * * *
10	(2) Residential Development Projects. Prior to issuance of a building or site
11	permit for a residential development project subject to the requirements of Section 429.1 et
12	429.1et seq., the sponsor shall elect one of the options listed below to fulfill any requirements
13	imposed as a condition of approval and to notify the Arts Commission and the Department of
14	their choice of the following:
15	* * * *
16	(C) Option to Expend a Portion of the Public Art Fee Amount to On-
17	Site Public Artwork and the Remainder to the Public Artwork Trust Fund. Effective on
18	the effective date of Ordinance No. 62-12 a project that has not received its first construction
19	document may elect to expend a portion of the Public Art Fee for the acquisition of On-Site
20	Public Artwork that shall be subject to the requirements of $sSubsection (d)(2)(Aa)$ above
21	regarding On-Site Public Artwork, and deposit the remaining balance of the Public Art Fee into
22	the Public Artwork Trust Fund. As provided in Section 402, the project sponsor shall pay the
23	fee to the Development Fee Collection Unit at DBI.
24	* * * *
05	

1 SEC. 601. SPECIAL PURPOSES.

2 This Article 6 is adopted in recognition of the important function of signs and of the 3 need for their regulation under the *Planning Code* Comprehensive Zoning Ordinance of the City and *County*. In addition to those purposes of the *City* Planning Code stated in Section 101, it is the 4 5 further purpose of this Article 6 to safeguard and enhance property values in residential, 6 commercial, mixed-use, and industrial areas; to protect public investment in and the character 7 and dignity of public buildings, open spaces and thoroughfares; to protect the distinctive 8 appearance of San Francisco which is produced by its unique geography, topography, street 9 patterns, skyline and architectural features; to provide an environment which will promote the 10 development of business in the City; to encourage sound practices and lessen the objectionable effects of competition in respect to size and placement of signs; to aid in the 11 12 attraction of tourists and other visitors who are so important to the economy of the City and 13 County; to reduce hazards to motorists and pedestrians traveling on the public way; and 14 thereby to promote the public health, safety and welfare.

SEC. 604. PERMITS AND CONFORMITY REQUIRED. 15

* * * * 16

17 (c) **Sign Painted on Door or Window.** No permit shall be required under this Code for 18 a sign painted or repainted directly on a door or window except for such signs in P and Residential 19 Districts in an NC, C or M District. Permits shall be required for all other painted signs in NC, C and 20 *M Districts, and for all painted signs in P and R Districts*. Repainting of any painted sign *that does* 21 *require a permit* shall be deemed to be a replacement of the sign, except as provided in 22 Subsection (f) below. * * * * 23

- 24
- 25

1	SEC. 606. RESIDENTIAL AND RESIDENTIAL ENCLAVE DISTRICTS.
2	Signs in Residential and Residential Enclave Districts, other than those signs
3	exempted by Section 603 of this Code, shall conform to the following provisions:
4	(a) General Provisions for All Signs.
5	(1) No sign shall project beyond a street property line or legislated setback line,
6	or into a required front setback area.
7	(2) No sign shall have or consist of any moving, rotating or otherwise animated
8	part, or (if permitted to be illuminated) any flashing, blinking, fluctuating or otherwise animated
9	light.
10	(3) No roof sign, wind sign, or general advertising sign shall be permitted.
11	(4) No sign shall extend above the roofline of a building to which it is attached,
12	or above a height of 12 feet, except as permitted below.
13	* * * *
14	SEC. 607.2. MIXED USE DISTRICTS.
15	* * * *
16	(d) Nameplate. One nonilluminated or directly illuminated nameplate, as defined in
17	Section 602.13+2 of this Code, not exceeding an area of two square feet, shall be permitted
18	for each noncommercial use in Mixed Use Districts.
19	* * * *
20	(f) Business Signs. Business signs, as defined in Section 602.3 shall be permitted in
21	all Mixed Use Districts subject to the limits set forth below.
22	(1) Chinatown Residential Neighborhood Commercial District.
23	* * * *
24	(C) Projecting Signs. The number of projecting signs shall not exceed
25	one per business. The area of such sign <i>or signs combined when there are multiple signs</i> , as

1 defined in Section 602.1(a), shall not exceed 24 square feet. The height of such sign shall not 2 exceed 15 feet or the height of the wall to which it is attached. No part of the sign shall project 3 more than 75 percent of the horizontal distance from the street property line to the curbline, or six feet six inches, whichever is less. The sign may be nonilluminated or indirectly illuminated, 4 5 or during business hours, may be directly illuminated.

6

* * * *

7 SEC. 608. SPECIAL SIGN DISTRICTS AND SIGNS IN SPECIAL USE DISTRICTS.

8 In addition to the zoning districts that are established under other Articles of this Code, 9 there shall also be in the City such Special Sign Districts as are established in this Article 6 and certain Special Use Districts with sign controls established in Article 2 in order to carry out

10

11 further the purposes of this Code. In the event of inconsistency with any other provision of Article 6,

12 the most restrictive provision shall prevail unless this Code specifically provides otherwise.

13 (a) Special Sign Districts. The designations, locations and boundaries of these Special Sign Districts shall be as provided in this Article and as shown on the Zoning Map referred to 14 15 in Section 105, subject to the provisions of Section 105. The original of the sectional map of the Zoning Map for Special Sign Districts (numbered SSD) referred to in this Article is on file 16 17 with the Clerk of the Board of Supervisors under File No. 138-62. In each such Special Sign 18 District, signs, other than those signs exempted by Section 603 of this Code, shall be subject 19 to the special controls in Sections 608.1 through 608.16, respectively, in addition to all other, 20 or, if so expressly specified in those Sections, in lieu of other, applicable sign provisions of this 21 Code. In the event of inconsistency with any other provision of Article 6, the most restrictive provision 22 shall prevail unless this Code specifically provides otherwise.

23

(b) Signs in Special Use Districts. The following Special Use Districts have sign controls

24 *specific to the district:*

1	(1) Sec. 249.64. Parkmerced Special Use District, as promulgated in the Parkmerced
2	Design Standards and Guidelines.
3	(2) Sec. 249.21. California Street and Presidio Avenue - Community Center Special Use
4	<u>District.</u>
5	608.8. MARKET STREET SPECIAL SIGN DISTRICT.
6	* * * *
7	(d) Height and Extension Above Roofline. Within said Special Sign District, all of the
8	following limitations shall apply:
9	* * * *
10	(4) In addition, except as provided in Paragraph 608.8(d)(5) below 608.8(d)(3) and
11	(4) above, uniformity of height shall be maintained in both the upper and lower edges of signs
12	placed flat upon or essentially parallel to each facade of a single building.
13	* * * *
14	SEC. 703.2. USES PERMITTED IN NEIGHBORHOOD COMMERCIAL DISTRICTS.
15	A use is the specific purpose for which a property or building is used, occupied,
16	maintained, or leased. Whether or not a use is permitted in a specific district is set forth or
17	summarized and cross-referenced in Article 7 of this Code for each district class.
18	* * * *
19	(b) Use Limitations. The uses permitted in Neighborhood Commercial Districts are
20	either principal, conditional, accessory, or temporary uses as stated in this Section, and
21	include those uses set forth or summarized and cross-referenced in the zoning control
22	categories as listed in this Code for each district class.
23	(1) Permitted Uses. All permitted uses shall be conducted within an enclosed
24	building in Neighborhood Commercial Districts, unless otherwise specifically allowed in this
25	Code. Exceptions from this requirement are: uses which, when located outside of a building,

qualify as an *oQ*utdoor *aA*ctivity *aA*rea, as defined in Sections <u>102 and</u> 790.70 of this Code;
accessory off-street parking and loading and other uses listed below which function primarily
as open-air uses, or which may be appropriate if located on an open lot, outside a building, or
within a partially enclosed building, subject to other limitations of this Article 7 and other
sections of this Code.

6

* * * *

7 (C) Accessory Uses. Except as prohibited in Section 728 and subject to the 8 limitations set forth below and in Sections 204.1 (Accessory Uses for Dwelling Units in R and 9 NC Districts), 204.4 (Dwelling Units Accessory to Other Uses), and 204.5 (Parking and 10 Loading as Accessory Uses) of this Code, a related minor use which is either necessary to the operation or enjoyment of a lawful principal use or conditional use, or is appropriate, incidental 11 12 and subordinate to any such use, shall be permitted as an accessory use when located on the 13 same lot. Any use which does not qualify as an accessory use shall be classified as a principal or conditional use, unless it qualifies as a temporary use under Sections 205 through 14 15 205.4 of this Code.

- No use will be considered accessory to a permitted principal or conditional use which
 involves or requires any of the following:
- 18 ****

(vi) Any retail liquor sales, as defined in Section 790.55, except for
beer, wine, and/or liquor sales for the consumption off the premises with a State of California
Alcoholic Beverage Control ("ABC") Board License type 20 (off-sale beer and wine) or type 21
(off-sale general) which occupy less *that than* 15% of the gross square footage of the
establishment (including all areas devoted to the display and sale of alcoholic beverages) in a *gG*eneral *gG*rocery *store* or *sS*pecialty *gG*rocery *store*, or Limited-Restaurant use (ABC license
type 20 only).

2	SEC. 803.9. COMMERCIAL USES IN MIXED USE DISTRICTS.
3	* * * *
4	(d) Automated Bank Teller Machines Within South of Market Districts. All
5	automated bank teller machines (ATMs), whether freestanding structures or walk-up facilities
6	associated with retail banking operations, shall have adequate lighting, waste collection
7	facilities and parking resources and shall be set back three feet from the front property line.
8	* * * *
9	(h) Vertical Controls for Office Uses.
10	* * * *
11	(2) Applicability. This Section shall apply to all office uses in the MUG and
12	UMU Districts and all office uses in buildings in the PDR-1-D and PDR-1-G Districts that are
13	designated as landmarks pursuant to Section Article 10 of the Planning Code, where permitted.
14	* * * *
15	SEC. 845. WMUO – WSOMA MIXED USE-OFFICE DISTRICT.
16	The WSoMa Mixed Use-Office (WMUO) runs predominantly along the Townsend
17	Street corridor between 4th Street and 7th Street and on 11th Street, from Harrison Street to
18	the north side of Folsom Street. The WMUO is designed to encourage office uses along with
19	small-scale light industrial and arts activities. Nighttime entertainment is permitted, although
20	limited by buffers around RED and RED-MX districts.
21	Office, general commercial, most retail, production, distribution, and repair uses are
22	also principal permitted uses. Residential uses, large hotels, adult entertainment and heavy
23	industrial uses are not permitted.
24	
25	

	Table 845						
WMUO – WSOMA MIXED USE OFFICE DISTRICT ZONING CONTROL TABLE							
No.	Zoning Category	§ References	Mixed Use-Office District Controls				
BUILDING AND SITING STANDARDS							
* * * *	* * * *	* * * *	* * * *				
Residen	tial Uses						
* * *	* * * *	* * * *	* * * *				
<u>845.23b</u> 844.23b	Homeless Shelters	§§ 102, 890.88(d)	NP				
* * * *	* * * *	* * * *	* * * *				
SEC. 846	1 6. SALI – SERVICE/ARTS/LI	GHT INDUS	TRIAL DISTRICT.				
Th	ne Service/Arts/Light Industrial	(SALI) Distri	ict is largely comprised of low-scale				
buildings with production, distribution, and repair uses. The district is designed to protect and							
facilitate the expansion of existing general commercial, manufacturing, home and business							
service, and light industrial activities, with an emphasis on preserving and expanding arts							
activities. Nighttime <i>eE</i> ntertainment is permitted although limited by buffers around RED and							
RED-MX districts. Residential #Uses, #Offices, #Hotels, movie theaters, and aAdult							
<i>e</i> <u>E</u> ntertainment uses are not permitted.							
* * * *							
ARTICLE 10: PRESERVATION OF HISTORICAL ARCHITECTURAL AND AESTHETIC LANDMARKS							

APPENDIX A TO ARTICLE 10 - LIST OF DESIGNATED LANDMARKS

2	Landmark No.	Name of Landmark			Effective Date
	****	****	****	****	****
	238	Temple/Redstone	2926-2948 16th Street	3553/ <u>01</u> 4	1/16/2004
	****	***	***	****	****

Section 3. Effective Date. This ordinance shall become effective 30 days after
 enactment. Enactment occurs when the Mayor signs the ordinance, the Mayor returns the
 ordinance unsigned or does not sign the ordinance within ten days of receiving it, or the Board
 of Supervisors overrides the Mayor's veto of the ordinance.

Section 4. Scope of Ordinance. In enacting this ordinance, the Board of Supervisors
intends to amend only those words, phrases, paragraphs, subsections, sections, articles,
numbers, punctuation marks, charts, diagrams, or any other constituent parts of the Municipal
Code that are explicitly shown in this ordinance as additions, deletions, Board amendment
additions, and Board amendment deletions in accordance with the "Note" that appears under
the official title of the ordinance.

19

1

20 APPROVED AS TO FORM:

DENNIS J. HERRERA, City Attorney

21 22

By: JUDITH A. BOYAJIAN Deputy City Attorney n:\legana\as2015\1500840\01041833.doc

24 25

23

Mayor Lee BOARD OF SUPERVISORS