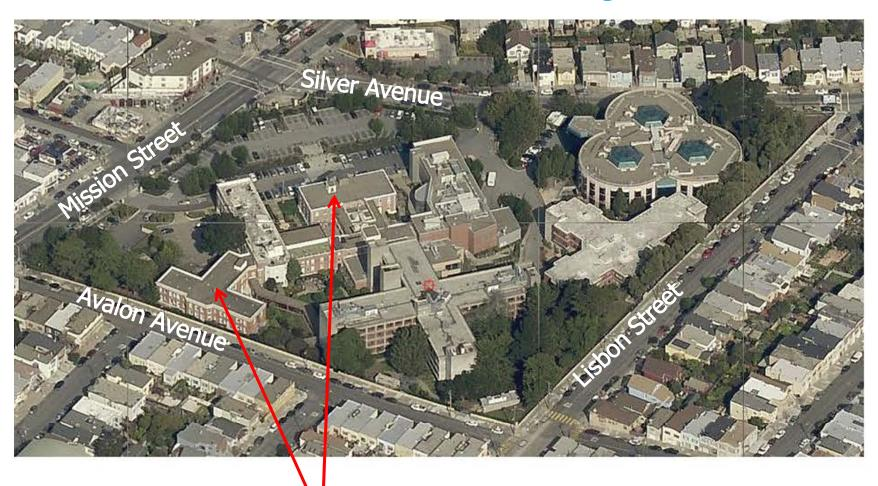
San Francisco Planning Department Jewish Home SUD



SAN FRANCISCO
PLANNING DEPARTMENT

Board of Supervisors – Land Use Committee 10.19.15

Jewish Home Site – Aerial Facing South



Building to be Demolished



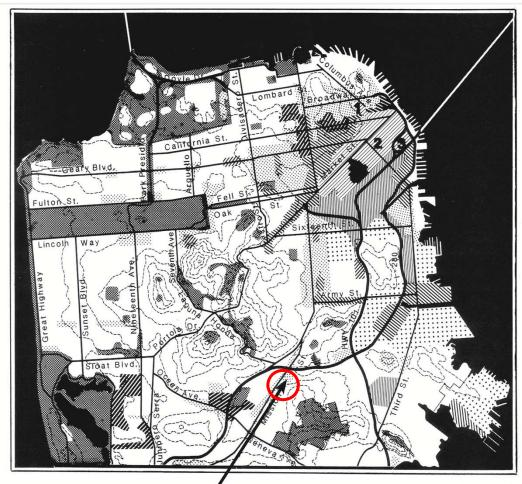


Jewish Home, Mission Street Perspective





General Plan, Urban Design Map 5

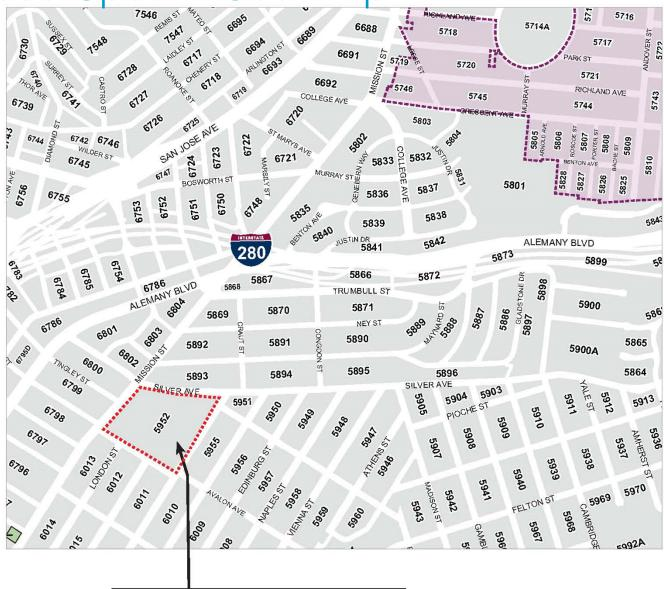


URBAN DESIGN GUIDELINES FOR BULK OF BUILDINGS

Subject Property

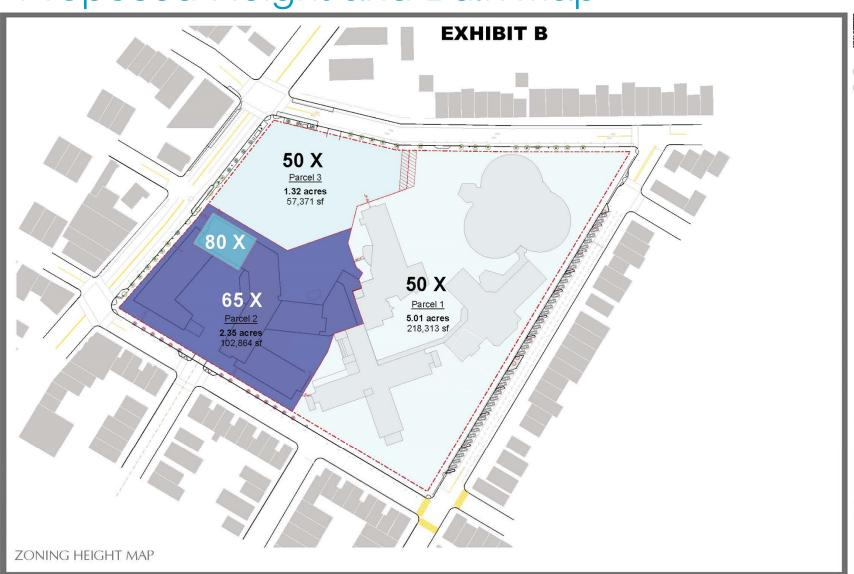


Proposed Special Use Map 11



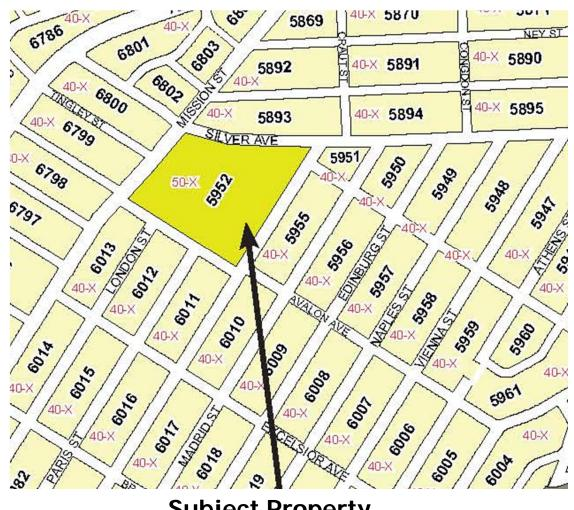


Proposed Height and Bulk Map



EXHIBIT

Jewish Home – Existing Height and Bulk Map



Subject Property



Mission Street Elevation





Avalon Street Elevation



