

RESPONSIBLE DEPARTMENT

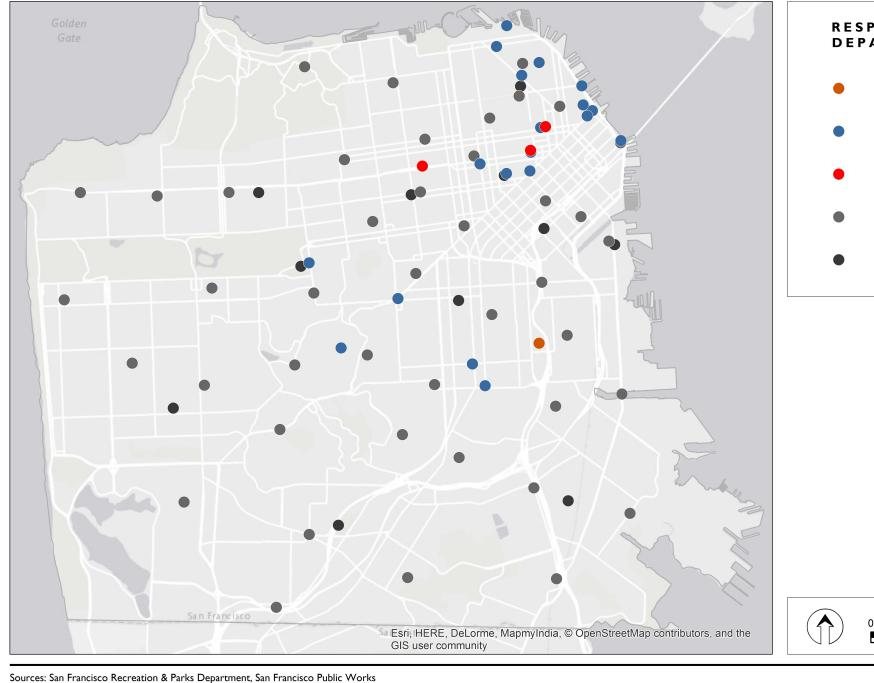
- DPH (13)
- DPW (30)
- LIB (28)
- REC (138)
- SFMTA (4)
- OTHER CCSF (7)
- SFFD (43)
- SFPD (11)



Sources: San Francisco Recreation & Parks Department, San Francisco Public Works

October 2015

FIGURE IA



RESPONSIBLE **DEPARTMENT**

DPH (1)

DPW (20)

SFMTA (3)

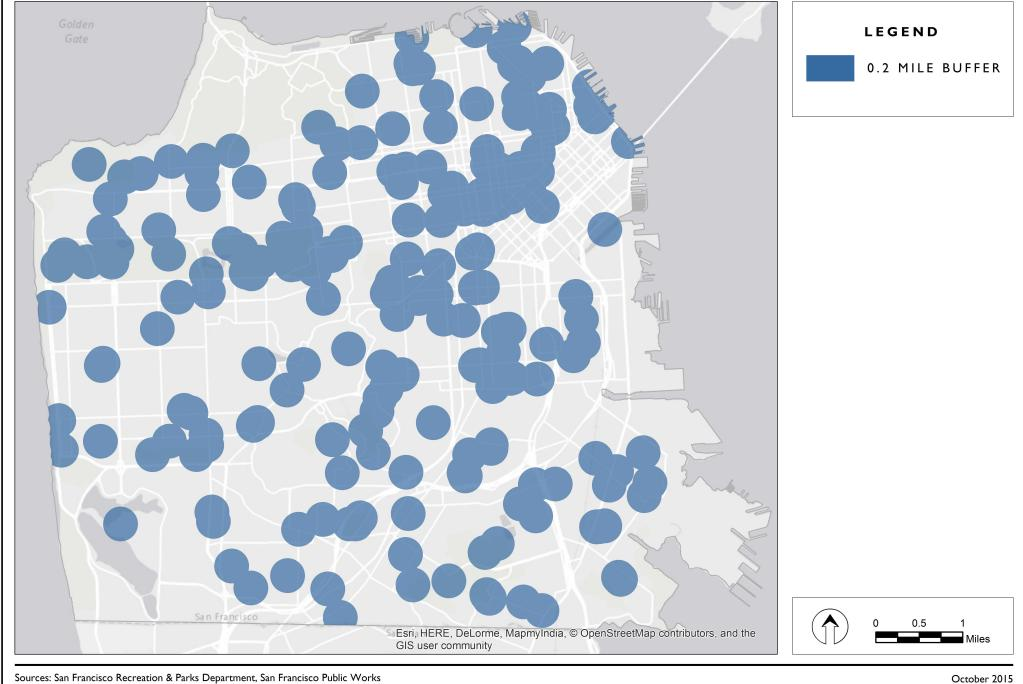
SFFD (43)

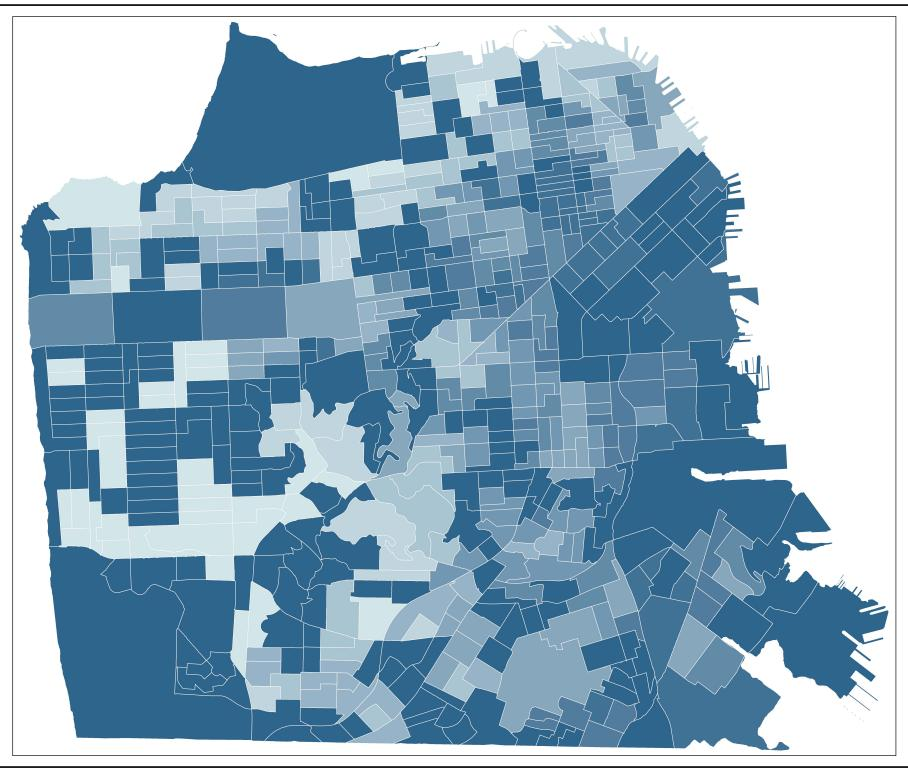
SFPD (11)

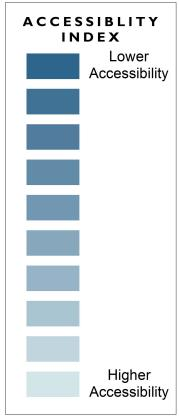


October 2015

FIGURE IB



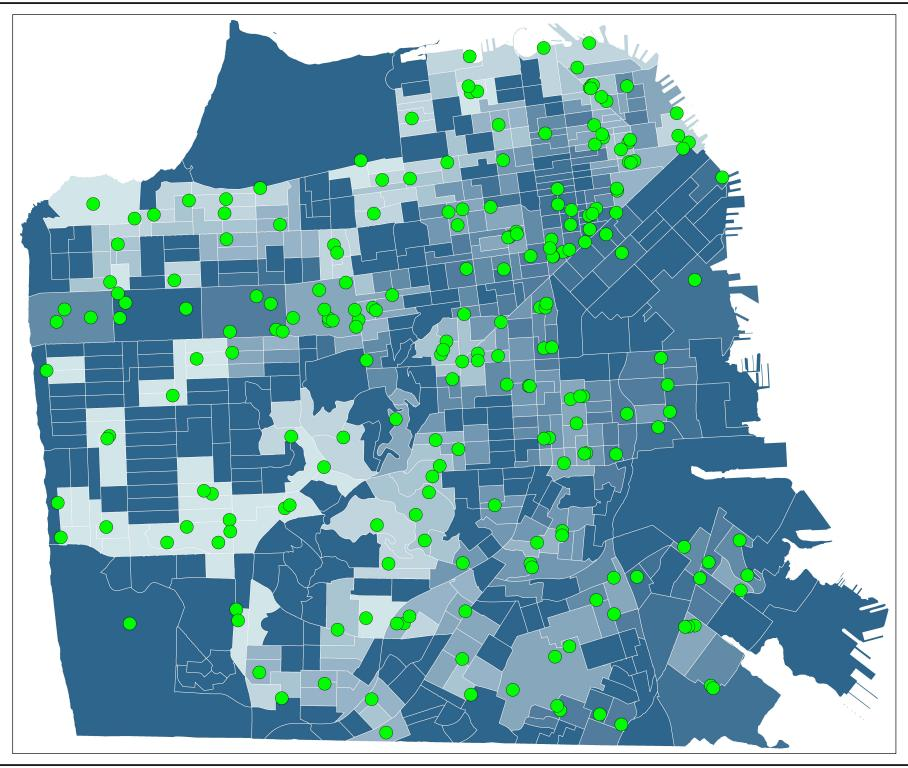


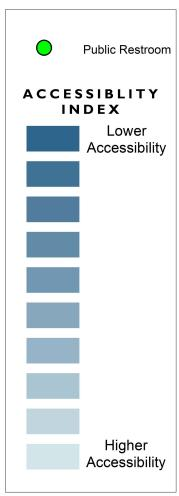


ACCESSIBILITY OF PUBLIC RESTROOMS TO THE HOMELESS POPULATION



October 2015





ACCESSIBILITY OF PUBLIC RESTROOMS TO THE HOMELESS POPULATION



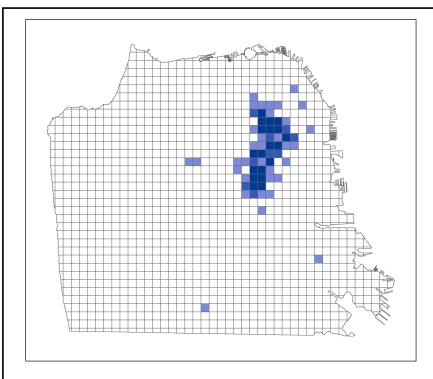
October 2015

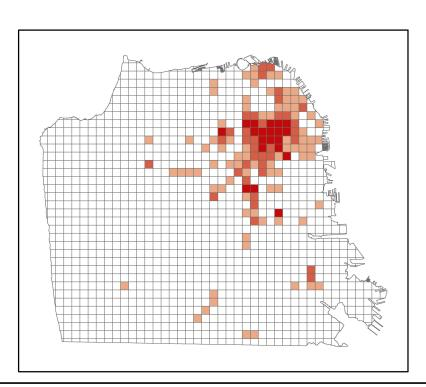


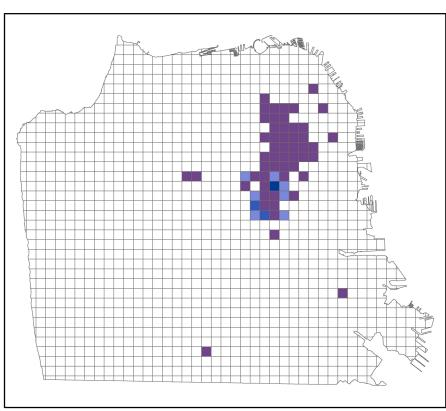
POTENTIAL PRIORITY AREAS FOR IMPROVING ACCESS TO PUBLIC RESTROOMS




October 2015

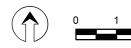




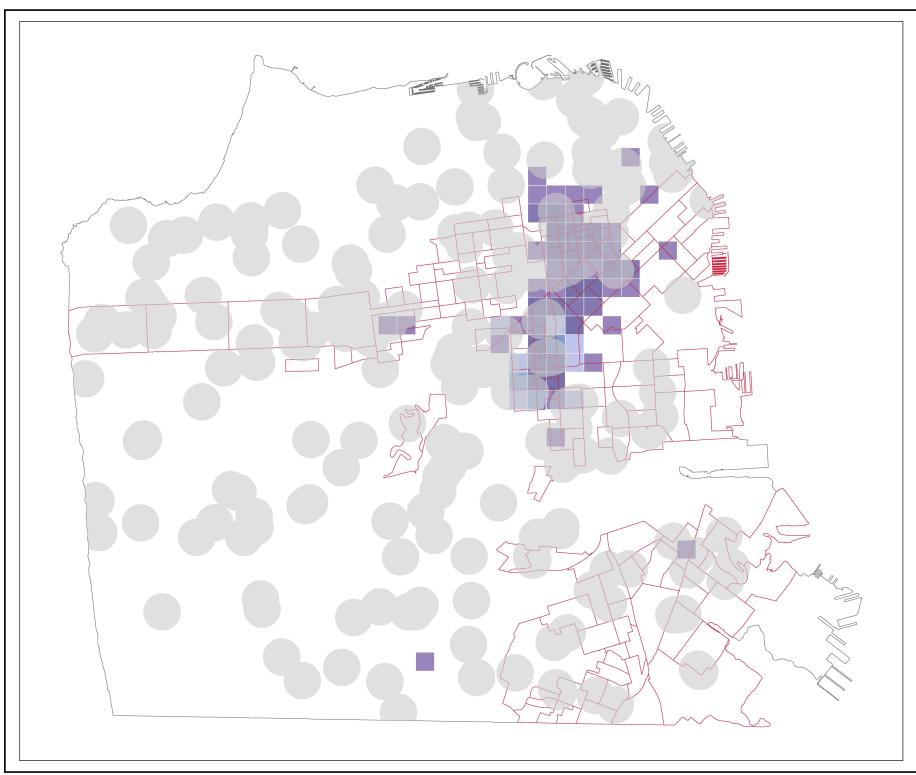




HOTSPOTS: CRIME AND 311 REQUESTS FOR STREET CLEANING DUE TO HUMAN WASTE OR URINE



October 2015



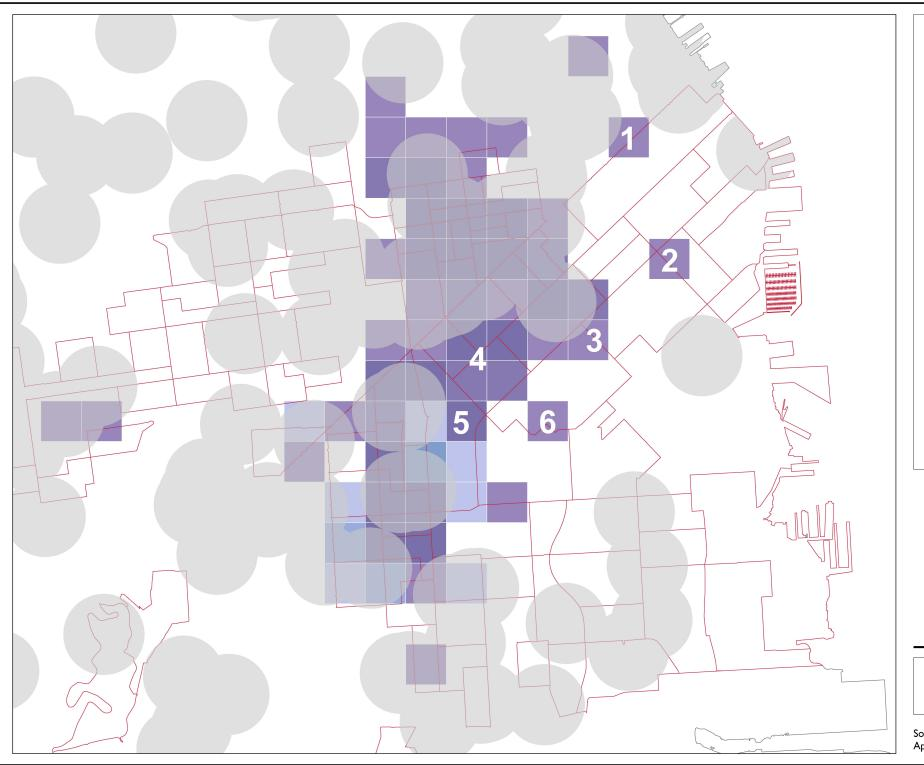
LEGEND Areas within 0.2 miles of an existing public restroom Potential priority areas for improving access to public restrooms Areas with a greater incidence of 311 requests and crime Areas with a greater incidence of 311 requests

FIGURE 7A

OPPORTUNITIES FOR EXPANSION OF THE PIT STOP PROGRAM



October 2015



LEGEND

Areas within 0.2 miles of an existing public restroom

Potential priority areas for improving access to public restrooms

Areas with a greater incidence of 311 requests and crime

Areas with a greater incidence of 311 requests

1 Vicinity of Market between New Montgomery & Fremont

2 Vicinity of 3rd & Bryant

3 Vicinity of 6th & Bryant

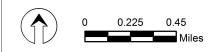
4 Vicinity of 9th & Folsom

5 Vicinity of 13th & Folsom

6 Vicinity of 9th & Brannan

FIGURE 7B

OPPORTUNITIES FOR EXPANSION OF THE PIT STOP PROGRAM



October 2015

