File No. <u>160155</u>

Committee Item No. ____1 Board Item No.

COMMITTEE/BOARD OF SUPERVISORS

AGENDA PACKET CONTENTS LIST

Committee: Land Use and Transportation

Date _____April 4, 2016

Board of Supervisors Meeting

Date _____

Cmte Board

		Motion
		Resolution
X		Ordinance
		Legislative Digest
\square	\square	Budget and Legislative Analyst Report
Π.	Π	Youth Commission Report
Π	Π	Introduction Form
N	\Box	Department/Agency Cover Letter and/or Report
ñ		Memorandum of Understanding (MOU)
Ē	\Box	Grant Information Form
Π	\square	Grant Budget
Π	\square	Subcontract Budget
\square	\Box	Contract/Agreement
Ē	\square	Form 126 - Ethics Commission
Ē	Π	Award Letter
Π	Π	Application
П	Π	Form 700
П	Π	Vacancy Notice
П	Π	Information Sheet
Ħ	Ħ	Public Correspondence
L		· · · · · · · · · · · · · · · · · · ·
OTH	ER	(Use back side if additional space is needed)
\mathbf{X}		Public Utilities Commission, Reso 10-0008 Public Utilities Commission, Reso 15-0237
$\overline{\mathbf{X}}$		Public Utilities Commission Ress 15-0237
$\overline{\mathbf{A}}$		Ordinance No. 83-10
\square		
	· 🔲	
		· · · · · · · · · · · · · · · · · · ·

Completed by: _	Andrea Ausberry	Date	<u>April 1, 2016</u>
Completed by: _		Date	•

FILE NO. 160155

ORDINANCE).

[Public Works Code - Stormwater Management Requirements]

Ordinance amending the Public Works Code to incorporate changes to ensure consistency and compliance with California's municipal stormwater permit requirements; to revise application of the requirements from projects disturbing 5,000 square feet of ground surface area to projects that include construction or remodeling of 5,000 square feet of impervious surface area; and affirming the Planning Department's determination under the California Environmental Quality Act. NOTE: Unchanged Code text and uncodified text are in plain Arial font. Additions to Codes are in single-underline italics Times New Roman font. Deletions to Codes are in strikethrough italics Times New Roman font. Board amendment additions are in double-underlined Arial font. Board amendment deletions are in strikethrough Arial font. Asterisks (* * * *) indicate the omission of unchanged Code subsections or parts of tables. Be it ordained by the People of the City and County of San Francisco: Section 1. Environmental Findings. The Planning Department has determined that the actions contemplated in this ordinance comply with the California Environmental Quality Act (California Public Resources Code Sections 21000, et seq.). Said determination is on file with the Clerk of the Board of Supervisors in File No. 160155 and is incorporated herein by reference. The Board affirms this determination.

Section 2. The Public Works Code is hereby amended by revising Sections 147, 147.1, 147.2, 147.3, 147.4, and 147.5, to read as follows:

SEC. 147. STORMWATER MANAGEMENT.

(a) The intent of Sections 147-147.6 <u>of this Code</u> is to <u>reduce the volume of stormwater</u> <u>entering the City's Combined and Separate Sewer Systems and to</u> protect and enhance the water quality <u>of in the City and County of San Francisco's sewer system, stormwater collection system and</u> receiving waters, pursuant to, and consistent with Federal and State laws, lawful standards and orders applicable to stormwater and urban runoff control, and the City's authority to manage and operate its drainage systems.

(b) Urban runoff is a significant cause of pollution throughout California. Pollutants of concern found in urban runoff include sediments, non-sediment solids, nutrients, pathogens, *bacteria*, oxygen-demanding substances, petroleum hydrocarbons, heavy metals, floatables, polycyclic aromatic hydrocarbons (PAHs), trash, and pesticides and herbicides.

(c) During urban development, two important changes occur. First, where no urban development has previously occurred, natural vegetated pervious ground cover is converted to impervious surfaces such as paved highways, streets, rooftops, and parking lots. Natural vegetated soil can both absorb rainwater and remove pollutants, providing a very effective purification process. Because pavement and concrete can neither absorb water nor remove pollutants, the natural <u>retention and</u> purification characteristics of the land are lost, <u>increasing</u> the volume of stormwater entering the collection system and the concentration of pollutants within that <u>water</u>. Second, urban development creates new pollutant sources, including vehicle emissions, vehicle maintenance wastes, pesticides, household hazardous wastes, pet wastes, trash, and other contaminants that can be washed into the City's stormwater collection systems.

(d) A high percentage of impervious area correlates to a higher rate of stormwater runoff, which generates greater pollutant loadings to the *stormwater collection system*<u>City's</u>

<u>Separate and Combined Sewer Systems</u>, resulting in turbid water, nutrient enrichment, bacterial contamination, toxic compounds, temperature increases, and increases of trash or debris.

(e) When *water qualitystormwater* impacts are considered during the planning stages of a project, new development and redevelopment projects can more efficiently incorporate *measures to protect water qualityPost-Construction Stormwater Controls that will enhance the function and capacity of the City's Separate and Combined Sewer Systems by providing pretreatment of stormwater and protecting water quality.*

(f) Sections 147-147.6 *of this Code* protect the health, safety, and general welfare of the City's residents by:

(1) *minimizing increases in pollution caused by stormwater runoff from development that would otherwise degrade local water qualityreducing stormwater runoff rates and volume whenever possible through Post-Construction Stormwater Controls, and ensuring that these stormwater controls are safe and properly maintained*;

(2) minimizing increases in pollution caused by stormwater runoff from development that would otherwise degrade local water quality; and

(3) controlling the discharge of contaminants to the City's sewer and drainage systems through spills, dumping, or disposal.

(3) controlling the discharge to the City's sewer and drainage systems from spills, dumping or disposal of pollutants; and

(4) reducing stormwater run-off rates, volume, and nonpoint source pollution whenever possible, through stormwater management controls, and ensuring that these management controls are safe and properly maintained.

SEC. 147.1. DEFINITIONS.

1

2

3

4

5

6

7

8

9

10

11

12

13

14

15

16

17

18

19

20

21

22

23

24

25

In addition to the definitions provided in <u>s</u><u>S</u>ection 119 of Article 4.1 of this Code, the following definitions shall apply:

(a) Best management practices or "BMPs." Structural devices, measures, or programs used to reduce pollution in stormwater runoff. BMPs manage the quantity and improve the quality of development runoff in accordance with the Guidelines and applicable state and federal regulatory requirements.

(b)Combined Sewer System. All facilities under the jurisdiction of the Department designed and operated to collect, transport, treat, and dispose of stormwater runoff, domestic sewage, and industrial wastewater combined in the same collection, storage, transport, treatment, and disposal facilities.

Department. The *San Francisco* Public Utilities Commission. With regard to stormwater management in areas of the City under the jurisdiction of the Port Commission, "Department" *also* means the *San Francisco*-Port Commission until the Port Commission adopts its own standards and procedures.

(c) Development Project. Any activity disturbing 5,000 square feet or more of the ground surface, measured cumulatively from the effective date of this Article. Activities that disturb the ground surface include, but are not limited to, the construction, modification, conversion, or alteration of any building or structure and associated grading, filling, excavation, change in the existing topography, and the addition or replacement of impervious surface. All sidewalks, parking, driveways, and landseaped and irrigated areas constructed in conjunction with the Development Project are included in the project area. Development Projects do not include interior remodeling projects, maintenance activities such as top-layer grinding, repaving, and re-roofing, or modifications, conversions or alterations of buildings or structures that does not increase the ground surface footprint of the building or structure. (d) Development runoff requirements. The performance standards set forth in the Guidelines to address both the construction and post-construction phase impacts of new Development Projects on stormwater quality.

(e) General Manager. The General Manager of the Public Utilities Commission of the City, or a designated representative of the General Manager. With regard to <u>post-construction</u> stormwater management in areas of the City under the jurisdiction of the Port Commission, the Executive Director of the <u>San Francisco</u> Port Commission or a designated representative of the Executive Director shall have the same authority under this Article <u>4.2</u> as the General Manager until the Port Commission adopts *itits* own standards and procedures regarding <u>post-construction</u> stormwater management in all areas under Port Commission jurisdiction.

(f) Guidelines. The Stormwater Design Guidelines adopted by the San Francisco Public Utilities Commission or the San Francisco Port Commission. The Guidelines contain requirements pertaining to the type, design, sizing, and maintenance of post-construction stormwater BMPs.

(g) Low Impact Design (LID). <u>Green Infrastructure.</u> A stormwater management approach that promotes the use of ecological and landscape-based systems <u>Post-Construction Stormwater Controls</u> that mimic pre-development drainage patterns and hydrologic processes by increasing retention, detention, infiltration, and treatment of stormwater at its source.

Large Development Project. Any construction activity that will result in the creation and/or replacement of 5,000 square feet or more of impervious surface, measured cumulatively, that is located on a property that discharges or will discharge Stormwater to the City's Separate or Combined Sewer System. Activities that create or replace impervious surface include, but are not limited to, the construction, modification, conversion, or alteration of any building or structure and the creation or replacement of outdoor impervious surfaces such as parking areas, driveways, private street areas, or new public rights-of-way to be dedicated to and accepted by the City within Large Development Projects that are subject to the Subdivision Code. Activities that create or replace impervious surface

1

2

21

22

23

24

25

do not include interior remodeling projects, replacement of existing sidewalks and streets dedicated to and accepted by the City, routine maintenance or repair activities such as pavement resurfacing within the existing footprint, exterior wall surface replacement, and re-roofing. In areas that connect to the Separate Sewer System, Large Development Projects also include discrete linear utility and road projects that result in 5,000 square feet or more of newly constructed contiguous impervious surface including, but not limited to, the construction of new streets or the widening of existing streets with additional traffic lanes.

(h) Non-Stormwater Discharge. Any discharge to the City's *Stormwater Collection System* <u>Separate or Combined Systems</u> that is not composed entirely of Stormwater.

(*i*) Pollutant. Any substance listed in *sec<u>Section</u>*. 119(*aa*) of Article 4.1 of the Public Works Code *or <u>and</u>* any substance described as a pollutant in the <u>Stormwater Management</u> <u>Requirements and</u> Guidelines.

<u>Post-Construction Stormwater Control.</u> A technology designed to reduce pollution in <u>stormwater runoff, or reduce runoff rate or volume, through infiltration, retention, non-potable reuse,</u> <u>detention, direct plant uptake, or filtration.</u> Post-Construction Stormwater Controls may include Green <u>Infrastructure technologies, but do not include Construction Site Best Management Practices outlined</u> <u>in Section 146.1 of this Code.</u>

Separate Sewer System. Facilities under the jurisdiction of the Department that collect, convey and discharge Stormwater, without combining Stormwater and sewage in the same facilities.

(j) Separate Stormwater/\$sewer System. Stormwater and sanitary sewage collection facilities that convey, treat and discharge stormwater and sewage in separated catchbasins, pipelines, treatment facilities, outfalls, and other facilities, and do not combine stormwater and sewage in the same facilities.

Small Development Project. Any development activity that will result in the creation or replacement of between 2.500 and 5,000 square feet of impervious surface, measured cumulatively.

which is located on a property that is connected or proposing to connect to the Separate Sewer System.Activities that create or replace impervious surface include, but are not limited to, the construction,modification, conversion, or alteration of any building or structure and the creation or replacement ofoutdoor impervious surfaces such as parking areas, driveways, private street areas, or new publicrights-of-way to be dedicated to and accepted by the City within Small Development Projects that aresubject to the Subdivision Code. Activities that create or replace impervious surface do not include:interior remodeling projects; replacement of existing sidewalks and streets dedicated to and acceptedby the City; routine maintenance or repair activities, such as pavement resurfacing within the existingfootprint, exterior wall surface replacement, and re-roofing.

(k) Stormwater. <u>Runoff that is generated when precipitation from rain events flows over land</u> or impervious surfaces and does not percolate into the ground. Water that originates from atmospheric moisture (rainfall or snowfall) and that falls onto land, water or other surfaces.

(I) Stormwater Collection System. All City facilities operated by the San Francisco Public Utilities Commission or the Port of San Francisco for collecting, transporting, treating and disposing of stormwater. For purposes of this Article, the Stormwater Collection System includes facilities owned and operated by public entities other than the City, where such facilities direct stormwater into the Stormwater Collection System and are subject to the jurisdiction of the San Francisco Public Utilities Commission or the Port of San Francisco as defined by law, contract, or interjurisdictional agreement. (m) -Stormwater Control. A device designed to remove pollution in stormwater runoff through

detention, retention, filtration, direct plant uptake, or infiltration.

(n) Stormwater Control Plan. A plan <u>submitted by a Large Development Project proponent</u> <u>to the Department for review and approval</u> that meets all applicable criteria, performance standards and other <u>stormwater management</u> requirements contained in this Article <u>4.2</u> and the <u>Stormwater Management Requirements and</u> Guidelines.

1

2

3

4

5

6

7

8

9

10

11

12

13

14

15

<u>Stormwater Management Requirements and Design Guidelines. The Stormwater Management</u> <u>Requirements and Design Guidelines adopted by the Department. The Stormwater Management</u> <u>Requirements and Design Guidelines contain requirements pertaining to the type, design, performance,</u> <u>sizing, and maintenance of Post-Construction Stormwater Controls.</u>

SEC. 147.2. STORMWATER CONTROL PLAN.

(a) Small Development Project Requirements. Every Small Development Project shall implement Post Construction Stormwater Controls and submit documentation of these measures as described in the Stormwater Management Requirements and Design Guidelines and in accordance with this Article 4.2.

(a)(b) Large Development Projects Requirements. Every Large Development Project shall implement Post-Construction Stormwater Controls in accordance with this Article 4.2 and the Stormwater Management Requirements and Design Guidelines. Every Large Development Project shall submit a Stormwater Control Plan for review and approval in accordance with this Article and the Stormwater Management Requirements and Design Guidelines. No City department shall approve or issue a permit to construct a project, including a building or site permit, unless and until a Stormwater Control Plan is developed and has been approved by the General Manager. Large Development Projects not subject to City building or planning approvals, including, but not limited to, State and Federal projects, must submit a Stormwater Control Plan and receive approval from the General Manager before undertaking any construction activity. Every application for a Development Project, including, but not limited to, a building or encroachment permit conditional use permit, variance, site permit, or design review, shall be accompanied by a Stormwater Control Plan that meets the stormwater control criteria provided by the Guidelines. No City department shall approve or issue a conditional use permit, variance, site permit, design review approval, building or encroachment permit unless and until a Stormwater Control Plan developed in accordance with this Article and the Guidelines has been approved by the General Manager. All projects subject to the stormwater

Supervisor Wiener BOARD OF SUPERVISORS

1

2

3

4

5

6

7

8

9

10

11

12

13

14

15

16

17

18

19

20

21

22

23

24

25

management requirements of Chapter 13C of the San Francisco Building Code shall comply with the requirements of the Guidelines.

(b) (c) Subdivision Approvals.

(1) Parcel Map or Tentative Subdivision Map Conditions. <u>The Director of Public</u> <u>Works shall not approve a tentative subdivision map or a parcel map for any Small or Large</u> <u>Development Project subject to the provisions of this Article 4.2 unless a condition is imposed</u> <u>requiring compliance with this Article and the Stormwater Management Requirements and Design</u> <u>Guidelines. The Director of Public Works shall not approve a tentative subdivision map or a parcel map</u> for any property unless a condition is imposed requiring compliance with all applicable Stormwater Control Plans to serve the potential uses of the property covered by the parcel map or tentative subdivision map, as may be further specified in the provisions of this Article or the Guidelines.</u>

(2) Subdivision Regulations. The Director of Public Works shall adopt regulations as necessary, consistent with and in furtherance of this Article <u>4.2</u>, to ensure that all subdividers of *property <u>Small or Large Development Projects</u> <u>subject to the provisions of this</u> ordinance provide a Stormwater Control Plan in compliance <u>comply</u> with this Article and the <u>Stormwater Management Requirements and</u> Guidelines, <u>including submission of a Stormwater</u> <u>Control Plan if applicable</u>.*

(3) Final Maps. The Director of Public Works shall not endorse and file a final map *for property within the boundaries of the City and County of San Francisco* without first determining whether:

(A) The subdivider has complied with the conditions imposed on the tentative subdivision map or parcel map, pursuant to this Article <u>4.2</u> and the <u>Stormwater Management</u>
 <u>Requirements and</u> Guidelines; <u>and or</u>

(B) For any such conditions not fully satisfied prior to the recordation of the final map, the subdivider has signed a certificate of agreement and/or improvement agreement, to ensure compliance with such conditions.

(4) This Subsection ($\underline{c}\underline{b}$) shall not apply to tentative subdivision maps or parcel maps submitted solely for the purposes of condominium conversion, as defined in *San Francisco* Subdivision Code Section 1308(d).

SEC. 147.3. LIMITATIONS AND PROHIBITED DISCHARGES.

(a) The establishment, use, maintenance, or continuation of any unauthorized drainage connections to the Stormwater Collection System is prohibited.

(b) The discharge of Pollutants and Non-*s*<u>Stormwater</u> Discharges into the stormwater collection facilities located in the Separate <u>Stormwater/s</u><u>S</u>ewer System portions of the Stormwater Collection System is prohibited, except as provided in this section <u>147.3</u>.

(c) The following discharges are exempt from the prohibitions set forth <u>in</u> subsection (b) above if the Regional Water Quality Control Board approves the exempted category <u>in a</u> <u>discharge permit issued to the City under section C.11. of the City's NPDES permit</u>: uncontaminated pumped groundwater, foundation drains, water from crawl space pumps, footing drains, air conditioning condensate, irrigation water, landscape irrigation, lawn or garden watering, planned and unplanned discharges from potable water sources, water line and hydrant flushing, individual residential car washing, discharges or flows from emergency fire-fighting activities, <u>and</u> dechlorinated swimming pool discharges.

SEC. 147.4. COMPLIANCE WITH MAINTENANCE AND INSPECTION REQUIREMENTS.

(a) All <u>Post-Construction</u> Stormwater Controls shall be maintained according to the <u>Stormwater Management Requirements and</u> Guidelines and the <u>operation and</u> maintenance plan included in the approved Stormwater Control Plan. The person(s) or organization(s)

responsible for maintenance shall be designated in the plan. Those persons responsible for maintenance shall inspect the <u>Post-Construction</u> Stormwater Controls at least annually and shall maintain the <u>Post-Construction</u> Stormwater Controls as required by the <u>Stormwater</u> <u>Management Requirements and</u> Guidelines and <u>described in</u> the <u>approved</u> Stormwater Control Plan.

(b) Operation and Maintenance Inspection and Certificates and Self-Certification Inspections. Every person who owns, leases or operates any Post-Construction Stormwater Control or Controls must provide annual self-certification for inspection and maintenance, as set forth in the <u>Stormwater Management Requirements and</u> Guidelines.

(c) The General Manager may perform routine or scheduled inspections <u>and sampling</u>, as may be deemed necessary in the General Manager's sole discretion to carry out the intent of this Article <u>4.2</u> and the <u>Stormwater Management Requirements and</u> Guidelines, <u>including, but not</u> limited to, random sampling or sampling in areas with evidence of Stormwater contamination, evidence of the discharge of Non-stormwater to the Stormwater Collection System, or similar activities.

(d) Authority to Sample and Establish Sampling Devices. The General Manager may require any person discharging Stormwater to the *Stormwater Collection Separate or Combined* <u>Sewer</u> System to provide devices or locations necessary <u>for the Department</u> to conduct sampling or metering operations.

(e) <u>Requirement to Monitor. If requested by the General Manager, any person responsible for</u> <u>Post-Construction Stormwater Controls shall undertake monitoring and furnish monitoring reports to</u> <u>the General Manager, as he or she may specify.</u>

(e)(f) Notification of Spills. All persons in charge of the <u>Post-Construction</u> Stormwater Controls shall provide immediate notification to the General Manager of any suspected, confirmed, or unconfirmed release of pollutants creating a risk of non-stormwater discharge into the <u>Stormwater Collection</u> <u>Separate or Combined Sewer</u> System. Such persons shall take all

necessary steps to ensure the detection, containment and clean-up of such release. This notification requirement is in addition to and not in lieu of other required notifications.

(f)—Requirement to Test or Monitor. The General Manager may require that any person responsible for Stormwater Controls undertake such monitoring activities or analysis and furnish such reports as the General Manager may specify.

SEC. 147.5. ENFORCEMENT AND COST REIMBURSEMENT.

Any violation of this Article <u>4.2</u> may be enforced by the General Manager pursuant to <u>S</u>section 132 of Article 4.1 of the Public Works Code. Persons violating any provision of this Article, the <u>Stormwater Management Requirements and</u> Guidelines, or <u>dD</u>epartment regulations may be subject to penalties and abatement in accordance with the <u>Stormwater Management</u> <u>Requirements and</u> Guidelines and <u>S</u>sections 133 and 134 of Article 4.1 of the Public Works Code. <u>For Small and Large Development Projects in areas of the City under the jurisdiction of the</u> <u>Port Commission. the Port's Executive Director or his or her designee shall have enforcement</u> <u>authority identical to the enforcement authority referenced in the two preceding sentences.</u>

Section 3. Effective Date. This ordinance shall become effective 30 days after enactment. Enactment occurs when the Mayor signs the ordinance, the Mayor returns the ordinance unsigned or does not sign the ordinance within ten days of receiving it, or the Board of Supervisors overrides the Mayor's veto of the ordinance.

Section 4. Scope of Ordinance. In enacting this ordinance, the Board of Supervisors intends to amend only those words, phrases, paragraphs, subsections, sections, articles, numbers, punctuation marks, charts, diagrams, or any other constituent parts of the Municipal Code that are explicitly shown in this ordinance as additions, deletions, Board amendment

///

///

1

2

3

4

5

6

additions, and Board amendment deletions in accordance with the "Note" that appears under the official title of the ordinance.

By:

APPROVED AS TO FORM:

John Roddy

n:\legana\as2015\1600274\01061688.docx

DENNIS J. HERRERA, City Attorney

Deputy City Attorney

LEGISLATIVE DIGEST

[Public Works Code - Stormwater Management Requirements]

Ordinance amending the Public Works Code to incorporate changes to ensure consistency and compliance with California's municipal stormwater permit requirements; to revise application of the requirements from projects disturbing 5,000 square feet of ground surface area to projects that include construction or remodeling of 5,000 square feet of impervious surface area; and affirming the Planning Department's determination under the California Environmental Quality Act.

Existing Law

Public Works Code Article 4.2, Sections 147 – 147.6, the Stormwater Management Ordinance, requires installation and maintenance of stormwater controls for new development and redevelopment projects in San Francisco that disturb 5,000 sf or more of ground surface.

Amendments to Current Law

The proposed amendments will ensure San Francisco's compliance with the Federal Clean Water Act and the State of California's recently adopted statewide general permit for municipal stormwater control systems by revising the current stormwater management requirements to be consistent with changes in California's statewide municipal stormwater program that are applicable to San Francisco.

The amendments include the following provisions:

1) The threshold at which projects must comply with the Article 4.2 has been redefined, per the statewide general permit. Currently, projects **disturbing 5,000 square feet or more of the ground surface** are subject to the requirements. As revised, stormwater management requirements will apply to projects **creating and/or replacing 5,000 square feet or more of impervious surface**.

2) Small Projects, as defined in the ordinance, are regulated in separate sewer areas under the proposed amendments. Small Projects (those creating and/or replacing 2,500-5,000 square feet of impervious surface) must implement one or more green infrastructure technology. Projects of this size are not currently regulated.

Background Information

Like most California municipal agencies, the Port of San Francisco and the San Francisco Public Utilities Commission administer stormwater management programs developed in accordance with the Federal Clean Water Act and a statewide general permit issued by the State of California. Among the specific obligations set forth in this statewide general permit, the Port and the San Francisco Public Utilities Commission are required to develop, implement and enforce a program to reduce pollutants in storm water runoff from new development and redevelopment projects. This effort is commonly referred to as a postconstruction stormwater control program.

In 2010, the Board of Supervisors adopted Sections 147 – 147.6 of the Public Works Code, which requires the development and maintenance of stormwater management controls for development and redevelopment projects meeting specific area and project type criteria. This action brought the City into compliance with the statewide general permit issued by the State in 2008.

After five years of implementing the current stormwater management controls, an update is required to achieve compliance with the new 2013 statewide general permit requirements and to reflect improvements made in the City's stormwater control plan review process. The major changes include:

1) The threshold at which projects must comply has been redefined, per the statewide general permit. The current requirements apply to projects **disturbing 5,000 square feet or more of the ground surface** were subject to the requirements. In the revision, the threshold has been revised to projects **creating and/or replacing 5,000 square feet or more of impervious surface**.

2) Small Projects are regulated in separate sewer areas under the proposed amendments. Small Projects (those creating and/or replacing 2,500-5,000 square feet of impervious surface) must implement one or more green infrastructure technology. Projects of this size are not currently regulated.

Projects complying with the ordinance will protect the water quality of the San Francisco Bay and the Pacific Ocean, help to restore hydrologic function and wildlife habitat to San Francisco's urban watersheds, reduce the burden on the city's combined sewer, and contribute to the creation of a green city.

n:\legana\as2015\1600274\01064285.doc

BOARD of SUPERVISORS



City Hall Dr. Carlton B. Goodlett Place, Room 244 San Francisco 94102-4689 Tel. No. 554-5184 Fax No. 554-5163 TDD/TTY No. 554-5227

March 1, 2016

File No. 160155

Sarah Jones Environmental Review Officer Planning Department 1650 Mission Street, Ste. 400 San Francisco, CA 94103

Dear Ms. Jones:

On February 23, 2016, Supervisor Wiener introduced the following proposed legislation:

File No. 160155

Ordinance amending the Public Works Code to incorporate changes to ensure consistency and compliance with California's municipal stormwater permit requirements; to revise application of the requirements from projects disturbing 5,000 square feet of ground surface area to projects that include construction or remodeling of 5,000 square feet of impervious surface area; and affirming the Planning Department's determination under the California Environmental Quality Act.

This legislation is being transmitted to you for environmental review.

Angela Calvillo, Clerk of the Board


By: Alisa Somera, Assistant Clerk Land Use and Transportation Committee

Attachment

c: Joy Navarrete, Environmental Planning Jeanie Poling, Environmental Planning Not considered a project under CEQA Sections 15378 and 15060(c)(2) because it does not result in a physical change in the environment.

Joy Navarrete

Digitally signed by Joy Navarrete DN: cn=Joy Navarrete, o=Planning, ou=Environmental Planning, email=joy.navarrete@sfgov.org, c=US Date: 2016.03.04 12:13:05 -08'00'



TBD 2016 Version - Updates and errata will be published as necessary

3

stormwater management requirements and design guidelines

· · ·

ACKNOWLEDGEMENTS

The San Francisco Stormwater Management Requirements and Design Guidelines team would like to thank the members of our green infrastructure community who have graciously shared their wisdom, support, and the many valuable lessons they have learned. We are particularly grateful to staff from the counties of Contra Costa and Santa Clara, California and the cities of Emeryville, California; Portland, Oregon; Philadelphia, Pennsylvania; and Seattle, Washington.

2016 PROJECT TEAM

City of San Francisco

Ed Lee, Mayor

San Francisco Public Utilities Commission

Harlan Kelly, General Manager Tommy T. Moala, Assistant General Manager Ken Kortkamp Mike Adamow Pauline Perkins Rachel Kraai Rosey Jencks Sarah Minick

Parsons Becky Lithander

|V 🛤

Port of San Francisco

Monique Moyer, Executive Director Eunejune Kim, Chief Harbor Engineer Byron Rhett, Deputy Director, Planning and Development Shannon Alford Richard Berman

Lotus Water

Scott Durbin Katie Pilat Nathan Stormzand

Water Resources Engineering

Julia Schmitt Cynthia Cano

PEER REVIEWERS

Baseline Environmental Consulting Bruce Abelli-Amen

Hydroconsult Engineers

Beth Goldstein

San Francisco Office of the City Attorney John Roddy

ILLUSTRATIONS

Leslie Webster

•

Contents

Executive Summary

Low Impact Design & Green Infrastructure Using the Stormwater Management Requirements and Design Guidelines Summary of Requirements Applicability Dates Stormwater Benefits of Implementing the SMR

Introduction

Summary of Changes in the 2016 SMR

2 Regulatory Context

The Clean Water Act The NPDES Phase II Municipal Separate Storm Sewer System Permit The Stormwater Management Ordinance Codes, Regulations, and Guidance Documents Relevant to Green Infrastructure California Environmental Quality Act Synergy with other Programs and Planning Processes

3 Low Impact Design in San Francisco The San Francisco Context Low Impact Design & Green Infrastructure

. 28

1

4

14

. VI ■ Contents

4	Green Infrastructure Design Approach	38	
	Task 1. Characterize Existing Site Conditions		•
•	Task 2. Create Conceptual Stormwater Management Plan		
	Task 3. Develop the Stormwater Management Plan		
	Task 4. Finalize Stormwater Management Plan		
	Task 5. Select and Locate Source Controls		
	Task 6. Develop Inspection and Maintenance Plans		
5	Combined Sewer Area Performance Requirements	60	
6	Separate Sewer Area Performance Requirements	68	
	Separate Sewer Area Requirements Overview		
	Small Project Separate Sewer Area Requirements		
	Large Project Separate Sewer Area Performance Requirements		
~7	De ferrer De contra d	. 70	
7	Performance Requirements in the Streets	78	
8	Green Building Certification Credits	86 .	
	LEED	•	
	GreenPoint Rated		
9	Stormwater Control Plan Requirements	92	
	Typical SCP Submittal Process Timeline		
	SCP Components for Single-Parcel Projects		
	SCP Components for Multi-Phase Redevelopment Projects		
10	Inspection and Enforcement	102	
11	References and Resources	108	

Contents 💻 VII

臟

APPENDICES

Appendix A. BMP Fact Sheets Appendix B. Green Stormwater Infrastructure Typical Details . Appendix C. Infiltration Guidance Appendix D. Vegetation Palette for Bioretention BMPs Appendix E. Illustrative Green Infrastructure Examples

VIII Contents

Acronyms / Abbreviations

ASTM	ASTM International, formerly "American Society for Testing and Materials"	SFPUC	San Francisco Public Utilities Commission	
BMP	Best Management Practice	SMARTS ·	Storniwater Multiple Application & Report Tracking System	
CEQA	California Environmental Quality Act	SMO	San Francisco Stormwater Management Ordinance	
CSD	Combined Sewer Discharge	SMR	San Francisco Stormwater Management	
CWA .	Clean Water Act	SIVIN	Requirements and Design Guidelines (2016)	
DMA -	Drainage Management Area	SPUR	San Francisco Planning and Urban Research	
GI	Green Infrastructure		Association	
Guidelines	San Francisco Stormwater Design Guidelines (2010)	SSIP	Sewer System Improvement Program	
		State Water	California State Water Resources Control Board	
LEED*	Leadership in Energy & Environmental Design	Board		
LID	Low Impact Design	USEPA	United States Environmental Protection Agency	
MEP	Maximum Extent Practicable		· · · · · · · · · · · · · · · · · · ·	
MG	Million gallons			
MS4	Municipal Separate Storm Sewer System			
MS4 Permit	NPDES Phase II Municipal Separate Storm Sewer System Permit			
NPDES	National Pollutant Discharge Elimination System			
PCBs	Polychlorinated biphenyls			
Port	Port of San Francisco	•		
ROW	Right-of-Way	·	· · · · · · · · · · · · · · · · · · ·	
SCP	Stormwater Control Plan			
SFDPW	San Francisco Department of Public Works			
		·	Contents IX	

Glossary

Best Management Practices (BMPs) Constructed facilities or measures to help protect receiving water quality and control stormwater quantity, also referred to as stormwater controls.

Bioretention A BMP designed to retain stormwater runoff using vegetated depressions and soils to collect, store, treat, and infiltrate runoff.

California Environmental Quality Act The California Environmental Quality Act is a statute that requires state and local agencies to identify the significant environmental impacts of their actions and to avoid or mitigate those impacts, if feasible.

California Stormwater Quality Association The California Stormwater Quality Association (CASQA) is a professional member association dedicated to the advancement of stormwater quality management through collaboration, education, implementation guidance, regulatory review, and scientific assessment.

Cupucity The flow volume or rate that a stormwater facility (e.g., basin, pipe, pond, vault, swale, ditch, or drywell) is designed to safely receive, manage, or convey to meet a specific performance standard.

Catch Basin Box-like underground concrete structure with openings in curbs and gutters designed to collect runoff from streets and pavement.

Check Dam A low structure or weir placed across an open channel to control water depth or velocity along steeper slopes, or to control channel erosion. Check dams can also be placed underground within BMPs to regulate subterraneous stormwater flows.

Clean Water Act (CWA) The Federal Water Pollution Control Act, commonly referred to as the CWA, was designed to restore and maintain the chemical, physical, and biological integrity of the nation's waters by preventing point and nonpoint pollution sources, providing assistance to publicly owned treatment works for the improvement of wastewater treatment, and maintaining the integrity of wetlands. Requirements of the National Pollutant Discharge Elimination System program are defined under Sections 307, 402, 318 and 405 of the CWA.

Combined Sewer System A sewer system designed to convey and treat both sanitary sewage and stormwater. Approximately ninety percent of San Francisco is served by a combined sewer system.

Design Storm A hypothetical storm defined by a given return period (which refers to the frequency of a storm) and the storm duration. Together, these characteristics yield the storm's rainfall depth. The rainfall depth is applied to a prescribed hypotograph shape to create a rainfall distribution that is used in the analysis of existing drainage, design of new stormwater controls, or assessment of impacts of a proposed project on runoff flows and volumes.

Detention The capture, temporary storage, and slow release of stormwater runoff from a BMP or stormwater facility.

X S Contents

Development Any human-induced change to improved or unimproved real estate including but not limited to construction, installation, or expansion of a building or other structure; land division; street construction; drilling; and site alteration such as dredging, grading, paving, parking or storage facilities, excavation, filling, or clearing. Development encompasses both new development and redevelopment.

Discharge A release or flow of stormwater or other substance from a conveyance system or storage container.

Drainage Management Area (DMA) Designated individual drainage areas that typically follow grade breaks and roof ridge lines and account for each surface type (e.g., landscaping, pervious paving, or roofs) that contribute stormwater flows to a green infrastructure BMP. A BMP is sized to accommodate runoff from its associated DMA for selected design storm.

Engineer of Record The Engineer of Record is the California-licensed engineer in responsible charge of stormwater management design for a given site. The Engineer of Record is the signatory of the Stormwater Control Plan and associated documentation.

Erosion The wearing away of land surface by wind or water. Erosion occurs naturally from weatherization or runoff but can be intensified by land-clearing practices related to farming, an increase of impervious surfaces, redevelopment, road building, or timber cutting.

Evapotranspiration The loss of water to the atmosphere by the combined processes of evaporation (from soil and plant surfaces) and transpiration (from plant tissues).

Grading The cutting or filling of the land surface to achieve a desired slope or elevation.

Green Infrastructure (GI) GI uses the natural processes of vegetation and soilsto manage stormwater while providing a multitude of ancillary benefits such as carbon dioxide sequestration and neighborhood beautification. GI refers to stormwater management systems that mimic nature by soaking up and storing water.

Filter Fabric A water-permeable material, generally made of synthetic products such as polypropylene, used in stormwater management and erosion control applications to trap sediment or to prevent fine soil particles from clogging the aggregates.

Freeboard The vertical distance between the design water surface elevation (overflow elevation) and the elevation at which overtopping of the structure or facility that contains the water would occur.

Impervious Surface A surface that prevents the land's natural ability to absorb and infiltrate rainfall or stormwater. Impervious surfaces include, but are not limited to; building or structures, roof tops, impervious concrete and asphalt, and any other continuous watertight pavement or covering. Landscaped soil and pervious pavement, including pavers with pervious openings and seams, underlain with pervious soil or pervious storage material, are not impervious surfaces.

Infiltration The process by which surface water enters the soil. Infiltration is often expressed as a rate (inches per hour), which is determined through an infiltration test.

Jurisdiction The territory over which the legal authority of an institution extends. There are two stormwater management jurisdictions in San Francisco: Port of San Francisco land are subject to Port requirements while other areas are subject to San Francisco Public Utilities Commission requirements.

Leadership in Energy & Environmental Design (LEED) LEED is a green building certification program created by the U.S. Green Building Council (USGBC) that recognizes best-in-class building strategies and practices. To receive LEED certification, building projects satisfy prerequisites and earn points to achieve different levels of certification.

Low Impact Development (LID) A stormwater and land use management strategy that strives to mimic pre-disturbance hydrologic processes of infiltration, filtration, storage, evaporation, and transpiration by emphasizing conservation, use of on-site natural features, site planning, and distributed stormwater management facilities (such as green infrastructure) that are integrated into a project design.

Maximum Extent Practicable (MEP) A standard involves applying BMPs that reduce the discharge of pollutants in stormwater runoff. MEP is the result of the cumulative effect of implementing, continuously evaluating, and making corresponding changes to a variety of technically and economically feasible BMPs that ensures the most appropriate controls are implemented in the most effective manner.

Municipal Separate Sewer System (MS4) A conveyance or system of conveyances (including roads with drainage systems, municipal streets, catch basins, curbs, gutters, ditches, man-made channels, or storm drains): (i) designed or used for collecting or conveying stormwater; (ii) which is not a combined sewer; and (iii) which is not part of a Publicly Owned Treatment Works (POTW) as defined at Title 40 of the Code of Federal Regulations (CFR) 122.2. A "Small MS4" is defined as an MS4 that is not a permitted MS4 under the Phase I regulations. This definition of a Small MS4 applies to MS4s operated within cities and counties as well as governmental facilities that have a system of storm sewers: Most of San Francisco is served by combined sewers; only about ten percent of the city uses a municipal separate sewer system.

National Pollutant Discharge Elimination System (NPDES) The national program for administering and regulating Sections 307, 318, 402, and 405 of the Clean Water Act (CWA).

Overflow Excess volume of stormwater or wastewater that exceeds the storage or conveyance capacity of a facility or system component and causes a release of flow to another facility or system component or to the environment.

Pervious (Permeable) Surface A surface that allows stormwater to infiltrate into the ground. Examples include pasture, native vegetation areas, landscape areas, and permeable pavement.

Post-Construction Stormwater Management Implementation of permanent GI facilities that will capture and treat stormwater throughout the life of a project after construction is complete.

Potable Water Water that is safe for drinking and cooking.

Pretreatment Treatment of stormwater before it is discharged to a BMP or to the collection system:

Rational Method A simple method used to estimate the peak rate of runoff from a DMA, using the formula: *Q=CiA*, where *Q* is the peak discharge (cubic feet per second); *C* is the runoff coefficient; *i* is the rainfall intensity (inches per hour); and *A* is the drainage area (acres).

Recluim Planned use of treated effluent that would otherwise be discharged without being put to direct use.

Retention The removal of stormwater runoff from the sewer system via infiltration, evapotranspiration, or rainwater harvesting, which prevent it from leaving the development site.

Right of Way (ROW) A path on a person's land which other people have a legal right to use.

Runoff Water originating from rainfall, melted snow, and other sources (e.g., sprinkler irrigation) that flows over the land surface to drainage facilities, rivers, streams, springs, seeps, ponds, lakes, and wetlands.

Runoff Coefficient A unitless number between zero and one that relates the average rate of rainfall over a homogenous area to the maximum rate of runoff, as used in the Rational Method.

Run-on Stormwater surface flow from a contributing area that enters a specific area such as a BMP (e.g. run-on to permeable pavement).

Safety Factor A sizing multiplier that evaluates the risks and values of specific conditions, including the failure mode of the construction material, unexpected construction deficiencies, and potential cost of system failure. The safety factor is applied to the maximum performance limit to calculate a risk-based design value used for sizing facilities. A safety factor must be used to provide reasonable assurance of acceptable long-term system performance.

San Francisco Planning and Urban Research Association A nonprofit organization that conducts research education and advocacy with a goal of promoting good planning and good governance in the San Francisco Bay area.

XIV ¥

Contents

San Francisco Stormwater Management Ordinance (SMO) Adopted in 2010 and updated in 2016, the Stormwater Management Ordinance amended the Public Works Code to require all activities disturbing 5,000 square feet or more of the ground surface to install and maintain stormwater management controls in perpetuity.


Source Control The technique of stopping and/ or reducing pollutants at their point of generation so that they do not come into contact with stormwater. "Source Controls" or "Source Control BMPs" refer to the operational practices and structural BMPs that capture potential pollutants at the source.

Stormwater Runoff during and following precipitation and snowmelt events, including surface runoff, drainage, and interflow.


Stormwater Multiple Application and Report Tracking System (SMARTS) SMARTS has been developed to provide an online tool to assist dischargers in submitting required reports and documentation, viewing/printing Receipt Letters, monitoring the status of submitted documents, and viewing their application/renewal fee statements. The system will also allow the Regional Board and State Board staff to process and track the discharger submitted documents.

Stormwater Control Plan (SCP) A required submittal for projects creating and/or replacing 5,000 square feet or more of impervious surface that demonstrates they have met all applicable stormwater performance requirements. The SCP allows the SFPUC and the Port to review projects that are subject to the SMR and evaluate compliance. A Preliminary SCP is submitted at the design development phase of the project and must be approved by the SFPUC or the Port before a Site or Building Permit will be issued. A Final SCP is typically submitted at the 100 percent construction document phase of the project. The components of an SCP are described in Chapter 9: Stormwater Control Plan Requirements.

Time of Concentration The amount of time it takes stormwater runoff to travel from the most distant point (measured by travel time) on a particular site or DMA to a particular point of interest.



This green street in San Francisco, CA is lined with bioretention on each side. Photo: Krystal Zamora



Stormwater management is a critical municipal responsibility that has a direct impact on public health and safety, surface water quality, urban design, and wildlife habitat.

Like many California municipal agencies, the San Francisco Public Utilities Commission (SFPUC) and the Port of San Francisco (Port) administer stormwater management programs developed in accordance with the federal Clean Water Act (CWA) and a State of California National Pollutant Discharge Elimination System (NPDES) permit.

NPDES permits for stormwater specify a suite of activities that municipalities must undertake to reduce pollution in stormwater runoff. One of these activities is the development, implementation, and enforcement of a program to reduce pollutants in stormwater runoff from new development and redevelopment projects. This effort is commonly referred to as a *post-construction stormwater control program*.

In 2007, SFPUC and Port staff initiated a community planning effort to develop a regulatory guidance document that fulfilled state and federal requirements for postconstruction stormwater runoff control. The 2010 San Francisco *Stormwater Design Guidelines* (*Guidelines*) and the San Francisco *Stormwater Management Ordinance* were the culmination of that effort.

The San Francisco Stormwater Management Requirements and Design Guidelines The 2010 Stormwater Design Guidelines has evolved to become the 2016 Stormwater Management Requirements

and Design Guidelines. The new title better reflects its dual function as a document detailing mandatory requirements and design tool providing open-ended suggestions to inspire creative Low Impact Design.

Low Impact Design and Green Infrastructure

Low Impact Design is a planning and design approach that seeks to manage stormwater as close to its source as possible. LID employs principles such as minimizing and disconnecting impervious area, and uses landscapebased technologies to create site drainage that treats stormwater as a resource rather than a waste product. The term "green infrastructure" refers collectively to the actual technologies that are used to infiltrate, evapotranspire, treat, and/or reuse stormwater. Individual GI facilities, such as cisterns, rain gardens, permeable pavement, and vegetated roofs, are also referred to as "best management practices" (BMPs) or "stormwater controls" throughout this document. After five years of implementing the 2010 *Guidelines*, this 2016 update incorporates the evolution of the Stormwater Control Plan (SCP) submittal and review process as well as new requirements based on the 2013 modification of the *NPDES Phase II Municipal Separate Storm Sever System Permit* (MS4 Permit) that the SFPUC and Port must comply with. A complete outline of changes from the 2010 *Guidelines* to the 2016 *Stormwater Management Requirements and Design Guidelines* (SMR) is included in the Introduction of this document.

Low Impact Design & Green Infrastructure

The 2013 MS4 Permit requires the use of Low Impact Design (LID) and Green Infrastructure (GI) to comply with stormwater management requirements. This requirement is in keeping with San Francisco's policy goals for promoting sustainable development. A LID approach applies decentralized, on-site strategies, such as GI, to manage the quantity and quality of stormwater runoff. The approach integrates stormwater into the urban environment to achieve multiple goals. It reduces stormwater pollution and restores natural hydrologic function to San Francisco's watersheds. It can also provide wildlife habitat and contribute to the gradual creation of a greener city. GI can be integrated into all development types, from public open spaces and recreational areas to high-density housing and industrial areas.

Using the Stormwater Management Requirements and Design Guidelines

The SMR describes the regulatory context for a post-construction stormwater control program and lead developers, engineers, and architects through the process of incorporating performance-based GI into site design.

The SMR also present the stormwater performance requirements and documentation that must be submitted for project approval. It describes the required components of a SCP, a document that allows City staff to assess compliance with the requirements, and explain how SCP approval is incorporated into San Francisco's building permit review process. It also includes Best Management Practice (BMP) selection hierarchies applicable to the combined and separate sewer areas, BMP fact sheets that provide siting and design information, as well as typical GI details and specifications to aid design.

Summary of Requirements

The performance requirements outlined in this document vary depending on the type of sewer system servicing a project (combined or separate), the agency with jurisdiction over the project (SFPUC or Port), and the size of the project.

Effective July 1, 2015, the revised SMR will apply to all new and redevelopment projects in the separate and combined sewer areas that create and/or replace 5,000 square feer or more of impervious surface. As required by the 2013 MS4 Permit, the SMR will also apply to projects in the separate sewer areas that create and/or replace between 2,500 and 5,000 square feet of impervious surface, with less stringent performance requirements. More information on the new performance requirements can be found in Chapter 5: Combined Sewer Area Performance Requirements and Chapter 6: Separate Sewer Area Performance Requirements.


Applicability Dates

The 2010 Guidelines performance requirements apply to projects for which an SCP was submitted before July 1, 2015. The 2016 SMR performance requirements apply to projects with SCPs submitted on or after July 1, 2015


Stormwater Benefits of Implementing the SMR

The SMR was originally adopted by the City and County of San Francisco on January 12, 2010. In the first five years since its adoption, SCPs have been submitted for approximately 193 acres of single parcel projects in the combined sewer area. By the time all proposed projects are constructed, they are anticipated to manage approximately 60 million gallons of stormwater per year (MG/year), of which 19 MG/year will be completely removed from the sewer system. In SFPUC separate sewer areas, SCPs have been submitted for approximately 101 acres of single parcel projects since 2010. Once these projects are constructed, they are anticipated to manage approximately 27 MG/ year, treating it before discharging to receiving waters. These single project parcels are anticipated to be complete within the next five years.

SFPUC and Port staff are also working with developers and planners for the City's redevelopment areas to ensure that large multi-parcel areas will meet stormwater management requirements as they are built out over the next 20 to 30 years. Projections suggest that approximately 129 acres in combined sewer areas and 1,544 acres in separate sewer areas will be managed once proposed redevelopment projects are fully constructed.




Bioretention planters are featured in private patios of a condominium development in San Francisco, CA. Photo: Krystal Zamora



San Francisco's location adjacent to the Pacific Coast and San Francisco Bay, the largest estuary on the west coast of the United States, gives the City significant environmental, social, and economic advantages; it also confers unique responsibilities for water quality protection upon the City and its citizens.

The San Francisco Public Utilities Commission (SFPUC) and the Port of San Francisco (Port) have partnered to create the *San Francisco Stornwater Management Requirements and Design Guidelines* (SMR) for San Francisco's developers, designers, engineers, and general public. The SMR presents the regulatory requirements for postconstruction stormwater management controls for new and redevelopment projects and are designed to help design teams implement these stormwater controls. The San Francisco *Stormwater Management Ordinance* (SMO) requires such controls for new and redevelopment projects in both the City's separate and combined sewer areas.

While water quality protection and reduced stormwater volume in the City's sewer system are the fundamental drivers behind stormwater management, well-designed stormwater controls offer many ancillary benefits. The SMR encourages innovative and multi-purpose design solutions for meeting stormwater requirements in San Francisco's urban setting. In addition to protecting water quality and reducing stormwater volume, well-designed multi-purpose solutions can contribute to attractive civic spaces, open spaces, and streetscapes. They can also protect and enhance wildlife habitat and have the potential to effectively integrate stormwater management into the redevelopment of historic sites.



A disconnected roof downspout spills into a bioretention planter. Photo: Krystal Zamora

5 🛎 1. Introduction

By implementing the stormwater management strategies articulated in this document, each project will contribute to the incremental restoration of the health of the City's watersheds, protect the Bay and Ocean, and build a greener San Francisco. Patrick Condon, Chair in Landscape and Livable Environments at the University of British Columbia, underscores the contribution that each site can make to a region: "What the cell is to the body, the site is to the region. And just as the health of the body is dependent on the health of the individual cells that make it up, so too is the ecological and economic health of the region dependent on the sites that comprise it."

The SMR functions as both policy document and design tool. It explains the environmental and regulatory drivers behind stormwater management, demonstrate the concepts that inform the design of stormwater controls, provide an overview of the benefits of Low Impact Design (LID) and green infrastructure (GI), describe the City's post-construction stormwater management requirements and lay out the process of creating a Stormwater Control Plan (SCP) to comply with stormwater regulations. The SMR is specific to San Francisco's environment and reflect the City's density, climate, diversity of land uses, and varying topography.



Bioretention planters are a central fixture in a courtyard area. Photo: Krystal Zamora

Summary of Changes in the 2016 SMR

This document is an update of the 2010 San Francisco Stormwater Management Design Guidelines (Guidelines). In addition to detailing updated performance requirements and compliance processes, the 2016 SMR reflects a better delineation of requirements versus guidelines and allow for easier access to information with modular chapters that can be downloaded from the internet and read separately. A short description of each chapter of the SMR and the associated changes from the 2010 Guidelines is provided below.

- 1 Introduction Provides a broad overview of the SMR, significance, purpose, and how it should be used.
- 2 Regulatory Context Describes how the SMR fits in with federal, state, and local stormwater requirements.

Chapter 2 Changes:

- A number of local codes, regulations, and guidance documents that influence the implementation of GI have been added to Chapter 2. These regulations and guidance documents were developed over the past five years; most notable is the Stormwater Management Ordinance, which provides the SFPUC and Port with the legal authority to implement the post-construction program outlined in the SMR.
- 3 Low Impact Design in San Francisco Contextualizes the use of LID and stormwater management in San Francisco Chapter 3 Changes:
 - Two chapters in the 2010 Guidelines (San Francisco Context and Multi-Purpose Design) were integrated in Chapter 3 to provide a succinct description of the opportunities for and benefits of LID in San Francisco.

Green Infrastructure Design Approach Guides design teams through a six-step process for incorporating GI into a project's site design. Chapter 4 Changes:

• Previously titled The Stornwater Control Plan, this chapter was a combination of design guidelines and requirements focused on the creation of a SCP. The intent of this updated chapter is to provide general design guidance for any project interested in incorporating green infrastructure and other stornwater management strategies. Information required for completion of a SCP can be found in the new Chapter 7: Stormwater Control Plan Requirements.

I. Introduction

ß

- 5 Combined Sewer Area Performance Requirements Describes performance requirements specific to projects in the combined sewer areas. Chapter 5 Changes:
 - The threshold at which projects must comply with the SMR has been redefined. In the 2010 Guidelines, projects disturbing 5,000 square feet or more of the ground surface were subject to the requirements. In the revision, the threshold has been revised to projects creating and/or replacing 5,000 square feet or more of impervious surface.
 - The 2016 version includes an option for eligible projects to comply with Modified Compliance requirements. This option was not available in the 2010 SMR.

6 Separate Sewer Area Performance Requirements Describes performance requirements specific to projects in the separate sewer areas. Chapter 6 Changes:

- Small Projects are regulated under the 2016 SMR. Small Projects (those creating and/or replacing 2,500-5,000 square feet of impervious surface) must implement one or more Site Design Measure(s). Projects of this size were not regulated in the 2010 Guidelines.
- The threshold at which Large Projects must comply with the SMR has been redefined. In the 2010 Guidelines, projects disturbing 5,000 square feet or more of the ground surface were subject to the requirements. In the revision, the threshold for Large Projects has been revised to projects creating and/or replacing 5,000 square feet or more of impervious surface.
- The 2016 SMR require use of preferred BMPs to the maximum extent practicable before consideration of remaining BMPs. The 2010 Guidelines did not include a required BMP Hierarchy. The required BMP Hierarchy prioritizes infiltration-based BMPs, rainwater harvesting, and vegetated roofs followed by lined bioretention (commonly known as a "flow-through planter"). Detention-based controls that do not include biofiltration (e.g., detention tanks) do not meet Large Project performance requirements under the 2016 SMR. Large Projects in the separate sewer areas may be able to incorporate high-rate filtration BMPs (i.e. tree-box filters and media filters) into their site design pending approval by the SFPUC or Port. (See Figure 8: Separate Sewer Area BMP Hierarchy for more information).

7 Stormwater Management in the Streets Outlines when right-of-way projects are required to comply with the SMR.

Chapter 7 Changes:

• This chapter was added to the 2016 SMR.

- San Francisco Stormwater Management Requirements and Design Guidelines
 - 8 *Green Building Certification Credits* Describes how the SMR requirements can apply to Leadership in Energy and Environmental Design (LEED) and GreenPoint Rated systems.

Chapter 8 Changes:

• This chapter was added to the 2016 SMR.

9 Stormwater Control Plan Requirements Describes the components required for a complete SCP submittal, applicable to all projects that create and/or replace 5,000 square feet or more of impervious surface.

Chapter 9 Changes:

- This chapter was added to the 2016 SMR.
- 10 Inspection and Enforcement Requirements Describes the SFPUC and Port inspection and enforcement protocols applicable to all projects that submit an SCP.

Chapter 10 Changes:

- No significant changes were made in this chapter.
- 11 References and Resources Contains all content, photo, and figure references for the SMR.

Chapter 11 Changes:

• This chapter was added to the 2016 SMR.

The SMR also contains the following appendices with supplemental information:

Appendix A. BMP Fact Sheets Detailed information about each stormwater control BMP, including siting requirements, design considerations, and sizing procedures.

Appendix A Changes;

- BMPs have been grouped by scale (small-scale BMPs for small, single-parcel sites vs. large-scale BMPs for large, nulti-parcel sites), and listed approximately in order of the preferred BMP Hierarchy from Chapter 6: Separate Sewer Area Performance Requirements.
- Conveyance swales, vegetated buffer strips, swirl separators, drain inserts and water quality inlets are classified as pre-treatment devices that may only be used as part of a larger "treatment train" of two or more BMPs in series.
- Limitations of infiltration-based BMPs, including set-back distances and depth to groundwater, were updated, and references to the new Appendix C: Infiltration Guidance were added.
- BMPs shown in the Green Stornwater Infrastructure Typical Details were updated for consistency with the details.
- New case studies and example installations were added to several BMPs.
- Dry wells were renamed as "subsurface infiltration systems" and detention vaults as "subsurface detention systems."
- One BMP, the vegetated rock filter, was removed from the BMP Fact Sheets as it is rarely used in San Francisco nor is its use encouraged by the SFPUC or the Port.

Appendix B. Green Stormwater Infrustructure Typical Details Show typical configurations, rather than required standard configurations, of GI. Licensed professionals can and should modify facility configurations, materials, or notes based on specific project conditions.

Appendix B Changes:

• This appendix was added to the 2016 SMR.

Appendix C. Infiltration Guidance Siting requirements for infiltration-based BMPs as well as guidance on soil classification and infiltration rate testing.

Appendix C Changes:

• This appendix was added to the 2016 SMR.

Appendix D. Vegetation Palette for Bioretention BMPs A list of plants appropriate for bioretention-based GI based on plant needs such as shade or sun, irrigation, maintenance, and other factors.


Appendix D Changes:

• This appendix was revised to describe important considerations regarding plant selection for bioretention-based GI and includes a palette of locally available climate-appropriate plants that can tolerate periodic inundation and soil saturation.

Appendix E. Illustrative Green Infrastructure Examples These illustrations demonstrate how LID and GI can be integrated into San Francisco's diverse landscape.


• Appendix E Changes:

• This appendix was added to the 2016 SMR.



An impervious gutter directs roof runoff to a rain garden. Photo: Ken Kortkamp

l.Introduction. 🔳 13



2. Regulatory Context

15

The federal Clean Water Act establishes the foundation for stormwater regulation across the Country. State, regional, and municipal laws and policies under the Clean Water Act help to ensure that San Francisco's stormwater requirements are appropriate for the City's geography, climate, and development patterns.

The Clean Water Act

In 1972, Congress passed the Clean Water Act (CWA) to regulate the discharge of pollutants to receiving waters such as oceans, bays, rivers, and lakes. Under the CWA, waste discharges from industrial and municipal sources are regulated through the State of California National Pollutant Discharge Elimination System (NPDES) permit program.

Stormwater runoff, now recognized by the United States Environmental Protection Agency (USEPA) as a leading contributor to water quality degradation in the United States, was unregulated until 1987, when section 402(p) was added to the CWA. Section 402(p) established requirements to regulate polluted stormwater runoff under the NPDES program.

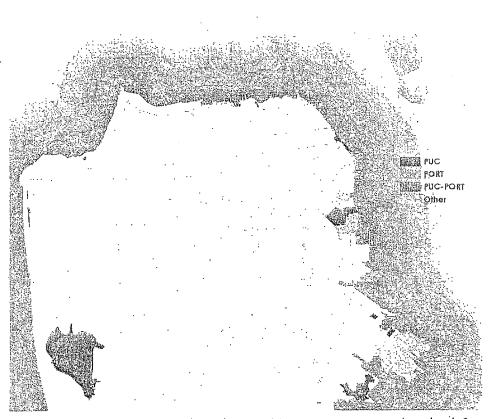


Figure 1. Separate sewer areas and jurisdictions. (Note: map is intermittently updated, for most recent map go to www.sfwater.org/SMR)

Consistent with these requirements, stormwater discharges from municipal separate storm sewer systems (MS4s) serving populations of 100,000 or less are currently regulated by the State-issued NPDES Phase II Municipal Separate Storm Sewer System Permit (MS4 Permit). This permit requires, among other things, that municipalities implement a program to control postconstruction stormwater runoff from certain new and redevelopment projects. San Francisco's separate sewer areas cover approximately 10 percent of the city and serve fewer than 100,000 people and are subject to the MS4 Permit requirements (Figure 1). San Francisco's Stormwater Management Ordinance (SMO) gives the City and County of San Francisco the authority to implement the post-construction requirements of the MS4 Permit.

Approximately 90 percent of San Francisco is served by a **combined sewer system** that conveys both sewage and stormwater to one of three sewage treatment plants before the treated effluent is discharged to receiving water bodies. Controlling stormwater entering the combined sewer system has multiple benefits: it reduces the burden on the treatment plants and reduces the water pollution associated with wet weather discharges. The SMO also applies stormwater management requirements to projects within the combined sewer system.

16 🗯 2. Regulatory Context

The NPDES Phase II Municipal Separate Storm Sewer System Permit

The MS4 Permit protects receiving water quality in California through regulations contained in the permit's programmatic elements:

- Program Management
- Education and Outreach Program
- Public Involvement and Participation Program
- Illicit Discharge Detection and Elimination
- Construction Site Stormwater Runoff Control
 Program
- Pollution Prevention/Good Housekeeping for Permittee Operations Program
- Post Construction Storm Water Management
 Program
- Water Quality Monitoring
- Program Effectiveness Assessment and Improvement
- Total Maximum Daily Loads Compliance Requirements
- Annual Reporting Program


The Maximum Extent Practicable (MEP) Treatment Standard

Agencies with Phase II Permits must implement regulations requiring new and redevelopment projects to "reduce the discharge of pollutants to the maximum extent practicable, including management practices, control techniques and systems, design and engineering methods,"

Treatment to the MEP can be achieved by applying the best management practices (BMPs) that are most effective at treating pollutants in stormwater runoff. The State Water Resources Control Board (State Water Board) has said of the MEP standard that there "must be a serious attempt to comply, and practical solutions may not be lightly rejected." The State Water Board also states that if project proponents implement only a few of the least expensive stormwater BMPs, it is likely that the MEP standard has not been met. If, on the other hand, a project proponent implements all applicable and effective BMPs except those shown to be technically infeasible, or those whose cost would exceed any benefit to be derived, then the project proponent would have achieved treatment to the MEP. As technology and design innovation improve, stormwater BMPs become more effective.

The definition of MEP continually evolves with the field to encourage innovation and improved water quality protection. Because of this, some end-of-pipe strategies, such as vortex separators, which were considered to meet the MEP standard ten years ago, are no longer accepted as such. Similarly, in cases where just one BMP may have gained project approval in the past, today there are many cases where multiple BMPs will be required to achieve treatment to the MEP.

2. Regulatory Context 🛛 🛤 17



Bioretention in Stutigart, Germany beautifies a pedestrian path. Photo: Ken Kortkamp

The Stormwater Management Requirements (SMR) complies with the MS4 Permit's Post-Construction Storm Water Management Program requirement. This section of the permit requires Permittees, such as the SFPUC and Port, to oversee implementation of a post-construction stormwater management program for new and redevelopment projects. The Permittee requirements can generally be grouped into four actions:

- 1. Develop, implement, and enforce a program to address stormwater runoff from new and redevelopment projects to ensure that controls are in place to prevent or minimize water quality impacts;
- 2. Develop and implement stormwater management strategies, including a combination of structural and/or non-structural best management practices (BMPs) appropriate for the community;
- 3. Use an ordinance or other regulatory mechanism to control post-construction runoff from new and redevelopment projects to the extent allowable under the law; and
- 4. Ensure the adequate long-term operation and maintenance of BMPs.

In addition, the MS4 Permit lays out specific performance measures and a prescriptive BMP selection process, which Permittees must enforce in areas under their jurisdiction.

The Regional Water Quality Control Board monitors San Francisco's implementation of MS4 Permit requirements. The SFPUC and Port must submit reports on their respective development review efforts, the number and type of projects reviewed, and the stormwater controls included in each project.

Pollutants of Concern

Stormwater runoff from developed surfaces causes pollutants to enter the water bodies within and around San Francisco in a variety of ways. In combined sewer areas, wet weather flows that surpass the capacity of the collection system result in combined sewer discharges to the Bay and Ocean. In separate sewer areas, stormwater runoff that has mobilized various pollutants discharges directly into receiving waters.


Gross pollutants mobilized by stormwater include litter, plant debris and floatable materials. Gross pollutants often harbor other pollutants such as heavy metals, pesticides, and bacteria. They also pose their own environmental impacts, such as degradation of wildlife habitat, water quality, and the aesthetic quality of waterways, and they can pose a strangling and choking hazard to wildlife.

Sediment is a common component of stormwater runoff. Sediment, both coarse and fine (also known as "suspended"), degrades aquatic habitat and can be detrimental to aquatic life by interfering with photosynthesis, respiration, growth, reproduction, and oxygen exchange. Construction sites, roadways, rooftops, and areas with loose topsoil are major sources of sediment. Sediment is a vehicle for many other pollutants, such as trace metals and hydrocarbons. Over half the trace metal load carried in stormwater is associated with sediment. Because of this, effective sediment removal also reduces a broader range of pollutants in runoff.

Oil and grease include a wide range of organic compounds, some of which are derived from animal and vegetable products and others from petroleum products. Sources of oil and grease include leaks and breaks in mechanical systems, spills, restaurant waste, improperly disposed of waste oil, and the cleaning and maintenance of vehicles and mechanical equipment.

Nutrients like nitrogen and phosphorous are typically used as fertilizers for parks and golf courses and are often found in stormwater runoff. They can promote excessive and accelerated growth of aquatic vegetation, such as algae, resulting in low dissolved oxygen. Un-ionized ammonia, a form of nitrogen, can be toxic to fish. In San Francisco, nutrients carried in runoff are a significant concern for enclosed freshwater bodies such as Lake Merced, more so than they are for the San Francisco Bay and Pacific Ocean.

Pesticides (herbicides; fungicides, rodenticides, and insecticides) are often detected in stormwater at toxic levels, even when they have been applied in accordance with label instructions. As pesticide use has increased, so have concerns about their adverse effects on the environment and human health. Accumulation of these compounds in simple aquatic organisms, such as plankton, provides an avenue for biomagnification through the food web, potentially resulting in elevated levels of toxins in organisms that feed on them, such as fish and birds.



Algal blooms, which create toxic conditions for aquatic organisms in lakes and ponds, are caused by fertilizers and other nutrients in stormwater runoff. Photo: Final citation pending



Stormwater runoff transports trash to local water bodies, where it creates an aesthetic nuisance, harms wildlife, and pollutes receiving waters. Photo: Final citation pending

Phytoremediation

Vegetated BMPs, such as bioretention systems, provide contaminant reduction via phytoremediation. The United States Environmental Protection Agency (US EPA) defines phytoremediation as "the direct use of green plants and their associated microorganisms to stabilize or reduce contamination in soils, sludges, sediments, surface water, or ground water". Soils that are planted have an increased ability to degrade, remove, and mineralize total petroleum hydrocarbons (TPHs), polycyclic aromatic hydrocarbons (PAHs), pesticides, chlorinated solvents, and surfactants compared to bare soils.

Some plant species have demonstrated the ability to absorb or immobilize heavy metal contaminants, while some may metabolize or accumulate organic and nutrient pollutants. For more information about phytoremediation and plants that have been studied for phytoremediative properties, see the *LID Technical Guidance Manual for Puget Sound* (2005), the US EPA's *Introduction to Phytoremediation* (2000), and *Phyto* (2015) by Kirkwood and Kennen. **Organics** can be found in stormwater in low concentrations. They include synthetic compounds associated with adhesives, cleaners, sealants, and solvents that are widely used and are often stored and disposed of improperly.

Bacteria can enter stormwater via sources such as animal excrement, decay of organic materials, and combined sewer discharges. High levels of bacteria in stormwater runoff can lead to beach closures due to the threat to human health.

Dissolved metals, including lead, zinc, cadmium, copper, chromium, and nickel, are mobilized by stormwater when it runs off of surfaces such as galvanized metal, paint, automobiles, and preserved wood, whose surfaces corrode, flake, dissolve, decay, or leach. Metals are toxic to aquatic organisms, can bioaccumulate in fish and other animals, and have the potential to contaminate drinking water supplies.

Polychlorinated biphenyls (PCBs) and mercury are legacy contaminants that are found in low concentrations in soils associated with historically industrialized areas. San Francisco Bay is listed by the USEPA as an "impaired water body" for these contaminants. Control of PCBs and mercury will be implemented through design measures that limit the mobilization of these pollutants in contaminated soils.

The Stormwater Management Ordinance

In 2010, the San Francisco Board of Supervisors passed San Francisco's first SMO, which requires the development and maintenance of stormwater management controls for development and redevelopment projects meeting specific area and project type criteria. The SMO provides the SFPUC and Port with the legal authority to implement the post-construction program outlined in the SMR. The SMO was updated in 2016 to facilitate compliance with the 2013 MS4 Permit and to reflect improvements made in the City's stormwater management review processes since enactment of the SMO in 2010. The SMO is available on the SFPUC website at http://sfwater.org/SMR.


20 2. Regulatory Context

Codes, Regulations, and Guidance Documents Relevant to Green Infrastructure


The State of California and City of San Francisco have developed a number of codes, requirements, and guidance documents that influence the implementation of stormwater management controls. Particularly relevant to green infrastructure (GI) are the Building, Green Building, Plumbing, Public Works, and Health codes or the Port of San Francisco Building Code. The full text of these codes can be found at <u>http://www.amlegal.com/</u><u>library/ca/index.shtml</u> or <u>http://sfport.com</u>, respectively. The California Green Building Standards Code and Plumbing Code, both of which are incorporated into respective. City of San Francisco and Port of San Francisco codes, can be found at <u>http://www.bsc. ca.gov/Home/Current2013Codes.aspx</u>.

Additionally, various City documents provide GI design guidance for projects subject to the SMR. The section below presents selected code sections and guidance documents relevant to the following topics:

- On-site Stormwater Management
- Downspout Disconnection
- Rainwater Harvesting
- Permeable Pavement
- Green Stormwater Infrastructure Typical Details
- Utility Conflicts



Rain gardens along Portland's waterfront provide functional greening elements. Photo: Ken Kortkump



An interior roof drain discharges to a courtyard bioretention planter in San Francisco, CA. This properly designed and permitted stormwater facility is an example of an "approved alternate location" for stormwater discharge. Photo: Polly Ferkins

On-site Stormwater Management

The 2013 San Francisco Green Building Code is based on the 2013 California Green Building Standards Code. These codes require stormwater management as an integral part of green building requirements. San Francisco Green Building Code Sections 4.103.1.2 (residential) and 5.103.1.6 (nonresidential) require projects to meet the requirements outlined in the SMR. Section 106A.3.2.4 of the 2013 Port of San Francisco Building Code requires projects in Port jurisdiction to meet performance requirements articulated in the SMR and in Article 4.2 of the San Francisco Public Works Code (i.e. the SMO).

Downspont Disconnection

The San Francisco Plumbing Code was amended in 2005 to allow roofs and other building areas to drain to locations other than the combined sewer system. The relevant section of the San Francisco Plumbing Code reads:

> Plumbing Code, Section 1101.1.1: All storm or casual water from roof areas, balconies, lightwells, courtyards or similar areas which total more than 200 square feet (18.4 square meters) aggregate shall drain or be conveyed directly to the building drain, or building server, or to an approved alternate location based on approved geotechnical and engineering designs. Such drainage shall not be directed to flow onto adjacent property or over public way, including sidewalks.

22
2. Regulatory Context

An "approved alternate location" is the key phrase that allows for downspout disconnection and includes properly designed stormwater management controls such as cisterns and rain gardens.


The Port Plumbing Code also allows roof areas to drain to an "approved alternate location." The relevant section of the Port Plumbing Code reads:

Plumbing Code, Section 1503.4: All storm water or casual water from roof areas which total more than 200 square feet (18.58 m²) shall drain or be conveyed directly to the building drain or storm drain or to an approved alternative location based on geotechnical and engineering design approved by Port of San Francisco's Engineering Divisions Environmental Specialist. Such drainage shall not be directed to flow onto adjacent property or over public sidewalks. Building projections not exceeding 12 inches (305 mm) in width are exempt from drainage requirements without area limitations.


Rainwater Harvesting

The "NONPOTABLE RAINWATER CATCHMENT SYSTEMS" Chapter of the **California Plumbing Code** details regulations governing the installation, construction, alteration, and repair of non-potable rainwater catchment systems. In addition, provisions in the "ALTERNATE WATER SOURCES FOR NONPOTABLE APPLICATIONS" Chapter, for may also apply to rainwater catchment systems.

San Francisco's 2012 *Non-Potable Water Use Ordinance* establishes approved uses, permits, water quality standards, and system design requirements for large rainwater harvesting systems. The ordinance includes specifications for rainwater harvesting (rainwater collected from roofs), as well as the reuse of stormwater (rainwater collected from at-grade surfaces), graywater, blackwater, and foundation drainage. In 2016, the ordinance was updated to require all new buildings of 250,000 square feet or more of gross floor area, located within the boundaries of San Francisco's designated recycled water use area, to install non-potable water reuse systems to treat and reuse available alternate water sources for toilet and urinal flushing as well as irrigation. This requirement will expand to the entire city on November 1, 2016. Regulated projects will need approvals from the SFPUC and permits from both the Department of Public Health and Department of Building Inspection to verify compliance with



A cistern at Mills College in Oakland, CA is a stormwater BMP and a design element. Photo: Ingrid Severson



Permeable pavers along Van Ness Ave in San Francisco, CA. Photo: Krystal Zantora

the requirements and local health and safety codes. These requirements are codified in **San Francisco Health Code Article 12C**. A more detailed discussion of specifications and permitting requirements for rainwater harvesting is provided in the Rainwater Harvesting fact sheet in *Appendix A: BMP Fact Sheets*. A link to Health Code Article 12C along with other information about San Francisco's non-potable water program can be found at <u>http://sfwater.org/NP</u>.

Permeable Pavement


Permeable Paving Systems SFDPW Director's Order (insert number once issued): This order specifies San Francisco's requirements for where to install permeable pavers within the public right-of- way (ROW). It is available _____.

Green Stormwater Infrastructure Typical Details


The SFPUC's **Green Stormwater Infrastructure Typical Details** incorporate current best practices in GI design nationwide and, at the same time, reflect the unique challenges and specific needs for designing and building GI in San Francisco. These details show *typical* configurations, rather than required *standard* configurations. Licensed professionals can and should modify facility configurations, materials, or notes based on specific project conditions. Successful GI projects depend on site-specific design, both in the context of private parcels and in the public ROW. They are available on the SFPUC website at <u>http://sfwater.org/SMR</u>.

Subsurface Utility Conflicts

The SFPUC has developed **Standards for the Protection of Wastewater & Water Assets** (Protection Standards) to regulate the installation of surface improvements in San Francisco public ROW that may impact wastewater assets or stormwater conveyance. The goal of these standards is to balance the public benefits of surface improvements with SFPUC's need to maintain efficient access to subsurface assets and to protect public health. The Protection Standards include requirements for installing GI which preserve SFPUC access to subsurface infrastructure for future maintenance, repair, or replacement activities. They are available _____.



Boardwalks provide access across waterfront bioretention facilities in Seattle, WA. Photo: Rosey Jencks



Local San Francisco manufacturer, Heath Ceramics, was awarded an Urban Watershed Stewardship Grant from the SFPUC to install permeable paving in the sidewalk along their storefront. Photo: Heath Ceramic

California Environmental Quality Act

The California Environmental Quality Act (CEQA) environmental review process imposes both procedural and substantive requirements for environmental protection. CEQA requires local jurisdictions to identify and evaluate the environmental impacts of their actions, including project impacts on local hydrology and water quality. CEQA review is a parallel and separate process that is not connected to compliance with the SMR. However, many projects subject to the SMR will also require some level of CEQA review, and meeting the performance requirements described in the SMR will typically assist projects in demonstrating that they will not significantly impact hydrology and water quality.

If subject to the SMO, the initial CEQA evaluation of a project should broadly discuss how required stormwater management controls will be implemented and how the implementation of controls would mitigate potential negative effects of stormwater runoff. Suggested language for the CEQA process is provided online on the SFPUC's website (<u>http://sfwater.org/SMR</u>) to help guide the environmental assessment of projects subject to the SMO and ensure that CEQA documents accurately present SMR information.

Synergy with other Programs and Planning Processes

The SMR is designed to work with San Francisco's existing and emerging programs and planning processes. There are multiple City-led initiatives currently underway which incorporate on-site stormwater management into project development. Each initiative contains mutually supportive policies, goals, and requirements focused on GI implementation. These initiatives target different land use types and project sizes with the ultimate goal of reducing stormwater runoff from a wide variety of urban surfaces (Figure 2).

The first initiative includes regulations governing new and redevelopment on large parcels. The SMR and SMO require GI in new and redevelopment projects on public and private parcels over certain size thresholds. The second initiative includes Cityled programs, such as the SFPUC's Sewer System Improvement Program (SSIP) and the multi-agency *Better Streets Plan*, which result in large City-funded capital projects on streets and public parcels that can include GI. The third initiative is City-funded incentive programs designed to encourage implementation of GI in small community-led projects.

The SSIP is the SFPUC's 20-year capital improvement plan to address system-wide needs, update the aging sewer system, and protect public health and the environment. The Urban Watershed Assessment, a component of the SSIP, is a citywide planning effort that will define and develop surface drainage and collection system projects to reach SFPUC Wastewater Enterprise goals and will include proposals for GI projects.

The *Better Streets Plan* and related implementation efforts are a collaborative project of the SFPUC, the San Francisco Planning Department, SFDPW, the City's transit agencies, and other agencies to create a unified set of standards, guidelines, and implementation strategies to govern how the City designs the public ROW. The goal of *Better Streets*-related programs is to implement projects that jointly improve pedestrian safety, enhance landscaping, and include innovative methods for reducing stormwater runoff in the streets and sidewalks to create a more attractive and sustainable public realm.

The SFPUC also sponsors various GI incentive programs for members of the public. These programs are constantly evolving to meet new needs and serve new constituencies. Incentive programs include a subsidy program for small-scale rainwater harvesting installations and the Urban Watershed Stewardship Grant Program, which supports schools, neighborhood groups, and non-profits in planning, design, and construction of GI facilities. These types of incentive programs result in GI installations on both private and public property.

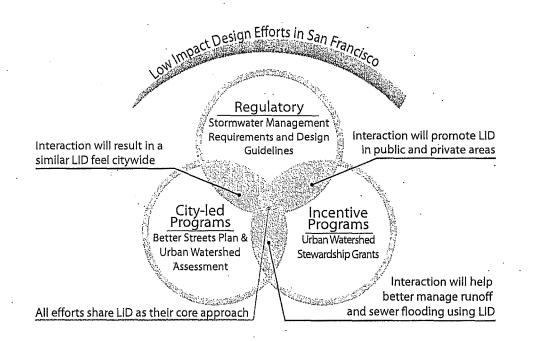



Figure 2. The City of San Francisco facilitates the implementation of LID at different scales through multiple initiatives.

2. Regulatory Context

m 27



Before San Francisco developed into the thriving city it is today, it consisted of a diverse range of habitats including oak woodlands, native grasslands, riparian areas, wetlands, and sand dunes. Streams and lakes captured and conveyed rainwater. Tidal wetlands lined the Bay and functioned as natural filtering systems and as buffers from major storms. Rainwater infiltrated into the soil, replenishing groundwater and contributing to stream base flow. Low Impact Design provides the opportunity to manage stormwater runoff while restoring elements of natural hydrologic function to the City's urban watersheds.

The San Francisco Context

Today, impervious surfaces such as buildings, streets, and parking lots cover most of the City, preventing rainfall from infiltrating into the ground. Over time, creeks have been connected to the sewers and buried, and tidal wetlands have been filled. Instead of percolating into soils, runoff now travels over impervious surfaces, mobilizes pollutants like oil and debris, and washes them into the sewer system or receiving water bodies: creeks, lakes, San Francisco Bay, and the Pacific Ocean. During heavy rain events, stormwater runoff can contribute to localized flooding, combined sewer discharges, and the degradation of surface water quality. Moreover, the decrease in infiltration resulting from paved surfaces contributes to groundwater depletion. Low Impact Design (LID) and green infrastructure (GI) can help mitigate these adverse effects. With every project contributing incremental improvements, San Francisco can work toward restoring natural hydrologic function in its urban watersheds.

3. Low Impact Design in San Francisco 👘 💻 29

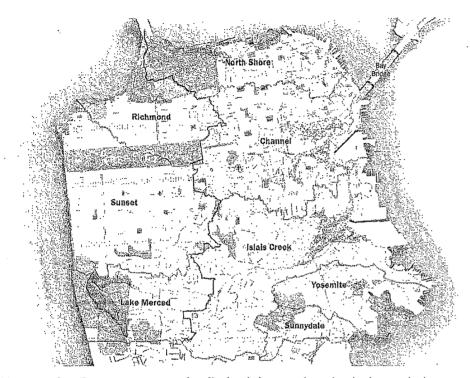
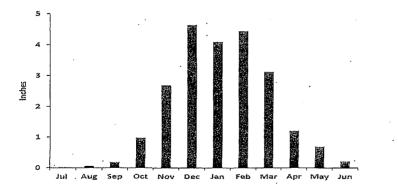
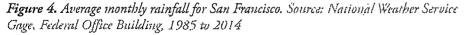


Figure 3. San Francisco is topographically divided into eight individual watersheds.





San Francisco's Urban Watersheds

San Francisco can be roughly divided into two major drainages: the eastern and western basins. These basins are comprised of eight major sub-basins, or watersheds, containing diverse urban neighborhoods with a range of residential, commercial, and industrial land uses, open spaces, and natural areas. Each watershed has unique topography, hydrology, soils, vegetation and water resources that create opportunities and challenges for drainage and stormwater management (Figure 3).

San Francisco has a temperate Mediterranean climate, with dry summers and rainy winters (Figure 4). In a typical year, San Francisco receives less than an inch total of rain from May through September and about 22 inches of rain between October and April. Consequently, the City can experience extended dry periods in the summer, with little to no rain, punctuated by flooding in the winters.

The potential to restore watershed function and capacity for stormwater infiltration varies dramatically by location. The ability to infiltrate stormwater may be limited in areas that have steep slopes, shallow depth to bedrock or to the water table, clay soils, contaminated soils, or that are built on bay mud or fill over former creeks and wetlands. Where infiltration is limited, a wide array of stormwater management strategies that do not depend upon infiltration can be implemented. However, in many areas of the City, particularly in the western basins, soils are generally sandy and can provide excellent infiltration rates and pollution removal.

30 = 3. Low Impact Design in San Francisco

San Francisco's Stormwater Infrastructure

Approximately 90 percent of San Francisco is served by a combined sewer system, with the remaining 10 percent served by separate storm sewer systems or lacking stormwater infrastructure (see Figure 5).

San Francisco's **combined sewer system** conveys wastewater and stormwater in the same set of pipes. The combined flows receive treatment at one of three wastewater treatment plants before being discharged to the Bay and Ocean. San Francisco's combined sewer system treats most stormwater runoff to secondary standards. However, when the capacity of the system is exceeded by large storm events, localized flooding and combined sewer discharges (CSDs) can occur. In the event of a CSD, the system discharges a mixture of stormwater and sanitary effluent that has received the equivalent of wet-weather primary treatment to receiving water bodies. These discharges are almost entirely stormwater (typically consisting of roughly 94 percent stormwater and 6 percent sewage), but pollutants in both the stormwater and sanitary components can cause elevated bacteria concentrations in receiving waters.

The primary reason for implementing LID measures in areas served by the combined sewer system is to reduce and delay the volumes and peak flows of stormwater reaching the sewer system, helping to reduce CSD volumes and protect water quality. Post-construction controls in combined sewer areas can also improve the capacity and efficiency of the City's collection and treatment facilities.

In San Francisco's **separate sewer system** areas, stormwater flows directly to receiving waters without passing through a wastewater treatment plant. In these areas, the primary reason for implementing GI is to improve the water quality of the stormwater, thus reducing the amount of pollutants reaching receiving waters.

Although the stormwater management goals for combined sewer areas are different from those for separate sewer areas, GI can enhance and diversify the functions of both systems, and many fundamental stormwater management technologies apply to both. Thus, the SMR and associated technical guidance documents can be used throughout the entire city.

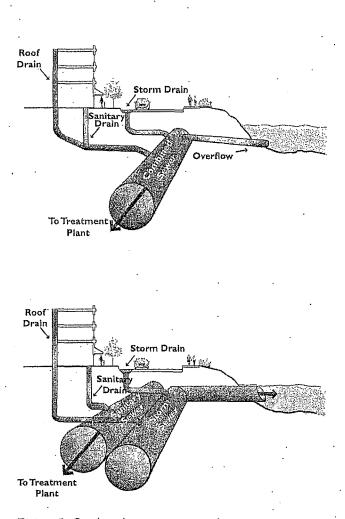


Figure 5. Combined server systems (top) serve 90 percent of San Francisco. Separate server systems (bottom) serve 10 percent. Image: modified from King County Wastewater Management Division

3. Low Impact Design in San Francisco 🗰 3

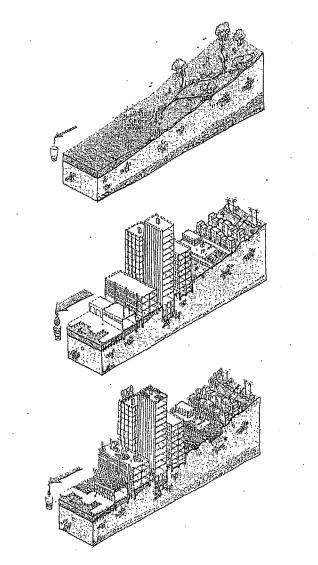


Figure 6. LID seeks to reduce runoff and restore hydrologic function through effective site planning, increased permeability, and landscape-based BMPs.

Low Impact Design & Green Infrastructure

To lessen the impacts of urbanization on stormwater quality and peak flows, cities around the world are taking advantage of LID, which promotes the use of ecological and landscaped-based systems to manage stormwater. LID is a design approach that aims to mimic pre-development drainage patterns and hydrologic processes by increasing retention, detention, infiltration, and treatment of stormwater runoff at its source. This decentralized approach can facilitate more sustainable uses of stormwater and allow for different adaptation strategies to changing environmental conditions that are not available for centralized conveyance systems.

A LID approach uses GI such as flow-through planters, swales, rain gardens and permeable pavement to manage stormwater on site. These technologies capture, filter, and slow stormwater runoff, thereby improving stormwater quality and reducing the quantity of runoff. GI is aimed at removing pollutants and treating what is known as the "first flush". The first flush is the dirtiest runoff, usually generated during the beginning of a rain event; it mobilizes the majority of the pollutants and debris that have accumulated on impervious surfaces since the last rain.


Multiple Benefits of LID

LID integrates water quality protection with the creation and enhancement of urban wildlife habitat, responsible use of water, environmental education, and watershed stewardship. Implementation of GI can also achieve urban design goals such as improving the aesthetics of the built environment, increasing pedestrian safety, calming traffic, making streets and public spaces greener, and providing structure, texture, and identity to the City's streets and other public spaces. Widespread implementation of GI may also decrease downstream stormwater infrastructure costs by reducing stormwater flows and volumes. Figure 6 shows how LID can be incorporated into an urban setting like San Francisco's without compromising its character and livability.


Open space is a valuable amenity in the dense, highly urbanized city of San Francisco. GI can double as civic spaces, open spaces, and recreational areas: a constructed wetland filters stormwater and can be the center of a neighborhood nature area; a vegetated roof that reduces stormwater discharge might also be a gathering area. Mint Plaza, located at the corner of Mint and Fifth Streets in San Francisco, serves as an inclusive public space that is closed to automobile traffic and is programmed for events and temporary art installations. The site's planted rain gardens provide aesthetic and habitat value along with on-site retention and biofiltration of stormwater runoff. The 20,000 square foot (sf) space is paved with aggregate stone pavers sloped toward slot drains that collect the remaining runoff and send it to a subsurface infiltration system for groundwater recharge.

GI can also contribute to San Francisco's **urban ecosystem** by enhancing existing wildlife habitats and creating new ones. Habitat can be created by implementing stormwater BMPs on the roofs of buildings and along planned city habitat corridors. In London, England, and Basel, Switzerland, vegetated roofs are being used to provide patches of foraging, breeding, and nesting habitat for endangered wildlife, including several beetle, spider, and bird species.

Integrating GI into the streetscape yields a safer and more attractive pedestrian realm through the inclusion of vegetated curb extensions, sidewalk planters, street trees, and pervious surfaces that add attractive, pedestrian-scale details. These elements can simultaneously achieve stormwater management goals and improve streets for pedestrians and local residents by encouraging walking, reducing noise, and calming traffic. They can improve neighborhood aesthetics, safety, quality of life, and property values. Completed in 2014, the Cesar Chavez Streetscape Improvement Project in San Francisco's Mission District includes a one-mile corridor of GI featuring bioretention bulb outs and planters as well as permeable concrete to naturally capture stormwater before it enters the combined sewer system. The GI was integrated with street trees and other traditional plantings to provide aesthetic benefits, shade, and a reduction of the urban heat island effect, while curb bulb outs help slow automobile traffic and increase pedestrian safety.




The vegetated roof at the Ortega Branch Library in San Francisco includes an Ortega Living Roof Cam that streams on their website. Photo: Robin Scheswhol



This joint project between the San Francisco Public Utilities Commission and Department of Public Works added bioretention planters as well as pedestrian, traffic, and bicycle improvements to Cesar Chavez St. Photo: Robin Scheswhol


3. Low Impact Design in San Francisco 🛛 🛥 33




Mint Plaza in San Francisco is an example of how LID can be integrated into an ultra-urban setting. The design includes rain gardens, permeable paving, and a subsurface infiltration gallery. Photo: Krystal Zamont

Stormwater is also a valuable water resource. Using stormwater on-site rather than releasing it downstream decreases demand for potable water and can protect receiving waters by reducing runoff rates, volumes, and pollutant loads. Cisterns collect stormwater and store it for non-potable uses such as irrigation and toilet flushing, uses that unnecessarily burden potable water supplies. Stormwater can even contribute to future potable water supplies, by recharging underground aquifers. The Port of San Francisco's James R. Herman Cruise Terminal at Pier 27 features a siphonic roof drain system. Rainwater travels through a vortex filtration system and is collected in five aboveground storage tanks with a combined 41,000 gallon capacity. Collected rainwater is treated using an ozone recirculation system, then used for toilet flushing and landscape irrigation. Any surplus rainwater collected from the roof is treated using downspout filters before flowing into the bay.

LID can also be a useful tool for **environmental education** when it is integrated into school curricula, public outreach, or interpretive signs. LID concepts can be presented at many different levels of complexity, from an introduction to watersheds to an explanation of the hydrologic cycle and environmental stewardship. LID concepts touch upon numerous disciplines, including biology, ecology, watershed planning, engineering, design, and resource management. Lafayette Elementary School in the Outer Richmond district of San Francisco was a recipient of the SFPUC's Urban Watershed Stewardship Grant, which aims to reduce stormwater via impervious surface removal and GI. The grant funded a rainwater harvesting system, pavement removal and gardens, as well as an outdoor classroom.




The James R. Herman Cruise terminal at Pier 27 in San Francisco features a rainwater harvesting system for irrigation. Photo: Port of San Francisco



An integrated rainwater harvesting system and garden help illustrate rainwater reuse to students at Lafayette Elementary in San Francisco, CA. Photo: Polly Perkins

3. Low Impact Design in San Francisco 🛛 🗰 35




SFPUC headquarters at 525 Golden Gate Avenue in San Francisco's Civic Center District. Photo: Robyn Scheswohl

Lastly, GI can help the design and development community achieve various green building certification credits, which aim to minimize the environmental impacts of development and provide high quality, healthy environments. In San Francisco, both Leadership in Energy and Environmental Design (LEED*), a green building rating system developed by the U.S. Green Building Council, and the GreenPoint Rated system, a rating system developed by the non-profit Build It Green, are being used to assess the environmental quality of site and building design. In both systems, stormwater management facilities can earn points toward certification. Achieving green building certification credits is required by the San Francisco Green Building Ordinance (http://sfdbi.org/green-building-ordinance). Information on how compliance with the SMR relates to LEED and GreenPoint Rated credits is provided in Chapter 8: Green Building Certification Credits. In 2012, the SFPUC completed construction of its new 277,500-square-foot headquarters at 525 Golden Gate Avenue in San Francisco's Civic Center District. Two non-potable water systems, a Living Machine* and a rainwater harvesting system, helped the building obtain LEED Platinum certification. The Living Machine° treats all of the building's wastewater, up to 5,000 gallons per day, and then distributes the treated water for toilet flushing. The 25,000 gallon cistern captures rainwater from the building's roof and daycare center's play area. The water is then treated and distributed to subsurface irrigation for plantings and street trees that surround the building.



The Academy of Sciences in Golden Gate Park is a LEED Platinum building and includes a 2.5-acre vegetated roof. Photo: Rana Creek - Living Architecture

3. Low Impact Design in San Francisco 🛛 🔳 37




4. Green Infrastructure Design Approach

¥ 39

Designing green infrastructure is an iterative process that requires an inter-disciplinary team to ensure the design of beautiful, practical, and functional green infrastructure.

This chapter describes an approach to integrating green infrastructure (GI) into a project's site design. Although the elements of this approach are presented as a linear series of tasks, in practice, the process should be iterative. For example, although delineating Drainage Management Areas (DMAs) in Task 2 comes before sizing best management practices (BMPs) in Task 3, the performance results obtained in the BMP sizing task may lead to changes in DMA delineation.



Conveyance features, such as this trench drain and runnel, can be used to move stormwater between treatment controls. Photo: Rosey Jencks

Green Infrastructure Design Process

- Task 1. Characterize Existing Site Conditions
 - 1A. Determine performance requirements and goals
 - 1B. Identify physical site constraints and opportunities
 - 1C. Establish programmatic needs
- Task 2. Create Conceptual Stormwater Management Plan
 - 2A. Assemble an inter-disciplinary team and use Low Impact Design Principles and Strategies
 - 2B. Evaluate and select potential BMPs
 - 2C. Delineate DMAs
 - -2D. Conceptually site BMPs
- Task 3. Develop the Stormwater Management Plan
 - 3A. Locate BMPs
 - 3B. Size BMPs using the BMP sizing calculator or modeling
 - 3C. Re-evaluate BMP selection and ensure sizing meets performance requirements and goals
- Task 4. Finalize Stormwater Management Plan
- Task 5. Select and Locate Source Controls
- Task 6. Develop Inspection and Maintenance Plans

40 🛎 4. Green Infrastructure Design Approach

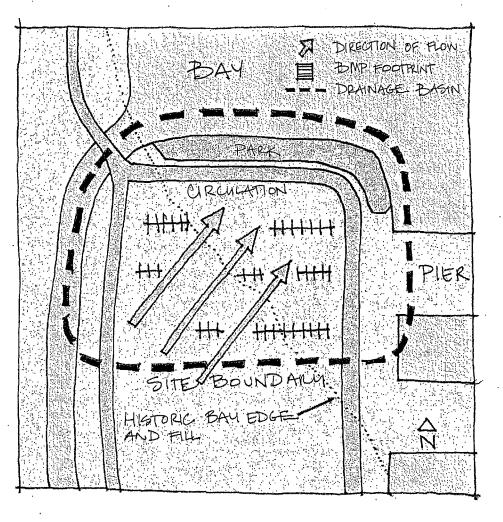
Task 1

Characterize Existing Site Conditions

The stormwater management approach appropriate for a given site is largely dictated by existing site conditions. Soil types, topography, drainage patterns, existing vegetation, wildlife habitat, proximity to receiving waters, existing and adjacent structures, adjacent land uses, historical and cultural features, proposed land use/ programming of the project, sewer service area type, and jurisdiction are all factors that design teams should consider before locating and designing GI.

1A. Determine stormwater management performance requirements

Design teams should determine whether their project will be built in the City's combined or separate sewer areas, as stormwater management performance requirements differ depending on the sewer system. An interactive map of San Francisco's separate sewer areas is available on the San Francisco Public Utilities Commission (SFPUC) website at <u>http://sfwater.org/</u> <u>SMR</u>. If a project is located in a separate sewer area, design teams should also determine whether the project is in the SFPUC or Port jurisdiction, as performance requirements also vary by jurisdiction (see map of jurisdictional boundaries in Chapter 2: Regulatory Context, Figure 1).



4. Green Infrastructure Design Approach

1B. Identify physical site constraints and opportunities

Designers should begin by identifying site opportunities and constraints that will drive the site's stormwater management design. Understanding the performance requirements as well as the proposed development program, density, and intensity of land use on a site will allow design opportunities and constraints to become clear.

Existing site conditions also present opportunities and constraints that will shape the design. Opportunities include existing drainage patterns and vegetation, oddly configured or otherwise unbuildable parcels, easements, and landscape amenities, including open spaces, that can serve as locations for BMPs. Differences in elevation across the site and existing low-lying areas present opportunities to implement BMPs that reduce or eliminate the need for pumping or other mechanical conveyance, a savings in both installation and long-term operation costs.

Constraints might include impermeable soils, a high water table, contaminated soils, geotechnical instability, existing utilities, and historical and cultural resources. Site-specific infiltration tests and other geotechnical investigations by a licensed engineer will be needed to select appropriate BMPs. For more information about approved infiltration testing protocols, see *Appendix C: Infiltration Guidance*.

1C. Establish programmatic needs

The programmatic needs of a project will shape the types of spaces available to manage stormwater. Programmatic needs may include commercial seating areas, pedestrian corridors, or recreational community facilities. Programming differs depending on the type of development; for example, a zero lot line residential building's needs would contrast greatly with the needs of a high school.

42 4. Green Infrastructure Design Approach

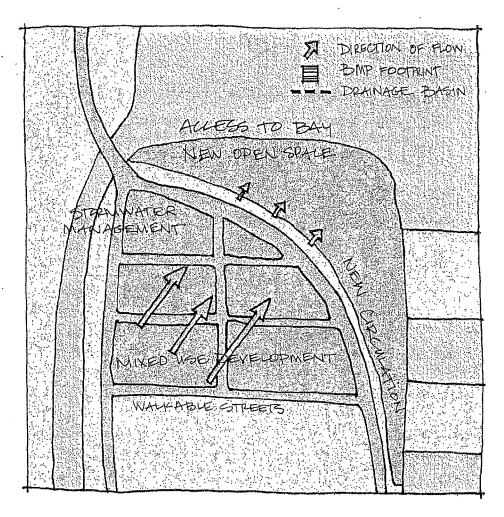
Task 2

Create Conceptual Stormwater Management Plan

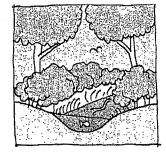
Using the evaluation of existing conditions and stormwater management performance requirements, design teams can begin to develop a stormwater management plan. A draft stormwater management plan should show, at the conceptual level, how water will move across the site and which BMPs will be used to manage that water. This is an appropriate level of design to bring to the SFPUC's suggested Pre-Application Meeting, outlined in Chapter 9: Stormwater Control Plan Requirements.

2A. Assemble an interdisciplinary team and use Low Impact Design Principles and Strategies

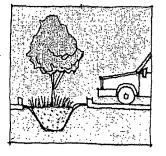
The property owner should assemble an interdisciplinary team early in the design process to ensure well-designed and feasible GI. These teams typically consist of the property owner, civil engineer, architect, landscape architect, and plumbing designer. When developing the stormwater management approach, project teams should consider the Low Impact Design-based (LID) principles and implement the associated strategies listed on the next page to the extent technically practicable. While some of the LID Principles and Strategies are more applicable to suburban development and may be less suited to San Francisco's dense urban environment, they represent the industry standard for LID.



4. Green Infrastructure Design Approach 🛛 🕱 43







LID Principles and Strategies

Principle 1: Preserve and protect creeks, wetlands, existing vegetation, and other wildlife habitat.

- Incorporate creeks, wetlands, and existing vegetation into the site design. Develop setbacks to protect these areas.
- Encourage planting of new trees and preservation of healthy, established trees.
- Look at each site as an opportunity to protect, enhance, or create wildlife habitat.

Principle 2: Incorporate existing drainage patterns, soil conditions, and geology into site design.


- Design stormwater BMPs to take advantage of existing drainage paths and minimize re-grading.
- Minimize soil disturbance and improve soil quality through soil amendments and creation of a microbial community.
- Concentrate development on parts of the site with less permeable soils and preserve areas that can promote infiltration.
- Prioritize the use of infiltration-based BMPs where soils, groundwater, and geology allow.

Principle 3: Minimize and disconnect impervious surfaces.

- Use landscape and permeable paving materials rather than traditional hardscape in plazas, sidewalks, driveways, streets, parking areas, and patios.
- Install vegetated roofs to reduce runoff from buildings.


Principle 4: Treat stornwater at its source.

- Identify pollutants of concern and their sources early in the design process and install source control measures where appropriate.
- Detain and retain runoff throughout the site to manage runoff as close to its source as possible.



Principle 5: Treat stormwater as a resource, not a waste product.

- Capture stormwater for irrigation, toilet flushing, cooling towers, and other non-potable applications.
- Design multi-purpose BMPs that not only manage stormwater but also improve streetscape and public space design.
- Incorporate environmental education and interpretation into GI where appropriate.



4. Green Infrastructure Design Approach # 45

BMPs in Series (i.e. Treatment Trains)

A single BMP may not retain or treat enough runoff from its contributing DMA to meet applicable performance requirements. In these cases, a combination of several BMPs in succession, known as "treatment train," may be used to enhance stormwater management effectiveness. BMPs in series increase volume and peak flow reduction capacity as well as improve water quality by treating a wider range of pollutants than a single BMP. BMPs in series can also improve the long-term efficiency of BMPs and reduce the maintenance requirements for each BMP in the train.

Some example treatment train configurations include;

Cistern overflow \rightarrow Rain garden or flow-through planter

Vegetated roof \rightarrow Flow-through planter

Vegetated swale \rightarrow Rain garden

Detention tank \rightarrow Flow-through planter

A few principles to keep in mind in the design of treatment trains include:

Think of each element in a treatment train as a separate functional unit.

Before adding additional elements to a treatment train, analyze their performance relative to preceding BMPs in the train. If the expected stormwater benefits of the additional element are limited, the increase in cost may outweigh the benefits.

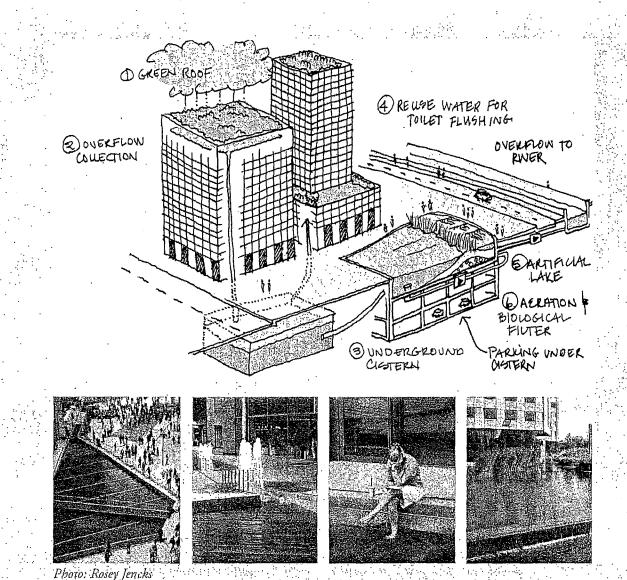
Do not alter or remove any single BMP without a corresponding resizing of remaining BMPs in the treatment train, otherwise the capacity of the remaining BMPs may be exceeded.

2B. Evaluate and select potential BMP types

Considering site constraints and opportunities as well as the performance requirements established in Task 1, the design team can now identify the types of BMPs that are best suited for the project site. At this stage, design teams should use the Combined or Separate Sewer Area BMP Hierarchy to guide the BMP selection process. Use of the Separate Sewer Area BMP Hierarchy is required and aligns with BMP selection requirements in the *NPDES Phase II Municipal Separate Storm Sewer System Permit.* The Combined Sewer Area BMP Hierarchy is a guidance tool that leads design teams through the City's preferred BMP selection process.

Both BMP hierarchies prioritize rainwater harvesting, infiltration-based BMPs, and vegetated roofs followed by lined bioretention (commonly known as a "flowthrough planter"). If none of these BMPs are feasible on site, projects proponents in combined sewer areas can use detention-based BMPs that do not incorporate biotreatment (i.e. detention tanks and ponds) in their site design. Projects in separate sewer areas may be able to incorporate high-rate filtration BMPS (e.g., tree-box filters and media filters) pending approval by the SFPUC or Port. The Combined Sewer Area BMP Hierarchy can be found in Chapter 5: Combined Sewer Area Performance Requirements and the Separate Sewer Area BMP Hierarchy in Chapter 6: Separate Sewer Area Performance Requirements.

46 🛎 4. Green Infrastructure Design Approach



Case Study: Berlin Treatment Train The design for Potsdamer Platz, one of Berlin's most important public squares, includes a stormwater treatment train that uses multiple stormwater management strategies (indoor use, storage, biofiltration, and outdoor use) to control both the quality and the volume of stormwater on-site. The roofs of the development, some of which are vegetated roofs and some of which are traditional, harvest rainwater to be used in the buildings for toilet flushing and irrigation. During large storm events, five underground cisterns store rainwater and then release it slowly into a series of pools and planted 'biotopes' for filtration. In the summer months, additional filters can be added to remove algae. Treated rainwarer then flows through a very popular outdoor waterscape where employees and visitors gather.

4. Green Infrastructure Design Approach # 47

Table 1 provides a list of BMPs approved for use in meeting San Francisco's stormwater performance requirements (described in Chapter 5: Combined Sewer Area Performance Requirements and Chapter 6: Separate Sewer Area Performance Requirements). Siting and design information about these BMPs is provided in *Appendix A: BMP Fact Sheets*, and design guidance is provided in *Appendix B: Green Stormwater Infrastructure Typical Details*.

Spread left open for new graphic to be developed from Table 1

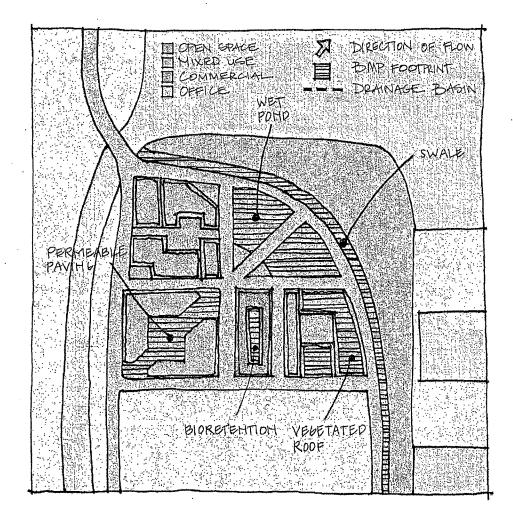
48 🛚 4. Green Infrastructure Design Approach

. . . .

BMP	Description
Rainwater Harvesting	A system that collects and stores runoff from roofs or other impervious surfaces for non-potable reuse.
Vegetated Roof	A vegetative layer grown on a roof (rooftop garden).
Permeable Pavement	Pavement that allows runoff to pass through it to the soil below, thereby reducing the runoff from a site.
Unlined Bioretention	A vegetated stormwater facility (e.g., rain garden) that captures, infiltrates, transpires, and treats polluted runoff, thereby reducing stormwater volume, attenuating peak flow, and improving stormwater quality.
Lined Bioretention	A bioretention system designed with a liner and an underdrain to direct treated runoff to the sewer system. Commonly known as a "flow-through planter."
Subsurface Infiltration System	An underground stormwater storage facility (e.g., infiltration gallery) that receives runoff through subsurface piping and stores water until it infiltrates into the soil.
Infiltration Trench	A rock-filled trench that receives stormwater runoff from the ground surface (not through subsurface pipes) and allows it to infiltrate.
Infiltration Basin	A shallow impoundment underlain by permeable soil that captures stormwater, stores it, and allows it to infiltrate.
Bioretention Swale	A treatment-based facility such as a tree-box filter that uses biological processes to filter pollutants out of stormwater. Use of these BMPs is only allowed under special circumstances and is at the discretion of the SFPUC or Port.
High-Rate Biofiltration	A treatment-based facility such as a tree-box filter that uses biological processes to filter pollutants out of stormwater. Use of these BMPs is only allowed under special circumstances and is at the discretion of the SFPUC or Port.
Media Filter	A filter that treats stormwater via filtration and adsorption of pollutants to the filter media. Use of these BMPs is only allowed under special circumstances and is at the discretion of the SFPUC or Port.
Subsurface Detention System	An underground storage tank (e.g., detention tank or vault) that temporarily stores stormwater and slowly releases it back to the sewer system to reduce peak flows.
Detention Pond	A shallow impoundment that temporarily stores stormwater and slowly releases it back to the sewer system to reduce peak flows.
Wet Pond	A basin constructed to detain stormwater and maintain a permanent pool of water throughout the wet season and potentially throughout the year.
Constructed Wetland	A man-made wetland designed to collect and purify stormwater through microbial transformation, plant uptake, settling of particulates, and adsorption. This BMP is typically implemented as a centralized treatment facility.

Table 1. Stormwater Controls (i.e. BMPs).

.4, Green Infrastructure Design Approach m 49



2C. Delineate DMAs

To better understand the flow of stormwater across the site, design teams need to delineate the major postdevelopment drainage patterns, including sub-watersheds and DMAs. A sub-watershed area is defined as the contributing surface that drains to a single (separate or combined) sewer system connection. Sub-watersheds can be broken down into one or more DMAs. A DMA is a discrete area that drains to a single stormwater control, to a series of hydraulically-connected controls (known as a "treatment train"), or directly to the sewer system. Instructions for delineating sub-watershed areas and DMAs are provided in the Stormwater Control Plan (SCP) Instructions (available at http://sfwater.org/SMR). While BMP selection is typically not yet finalized at this point, the design team can develop DMAs that work with the stormwater design approach and iteratively refine the BMP selection later in the process (see Task 4).

2D. Conceptually site BMPs

After delineating DMAs, design teams can select and site BMPs that suit the site, align with the team's design goals, and respond to the site constraints and programmatic needs.

50 🛎 4. Green Infrastructure Design Approach

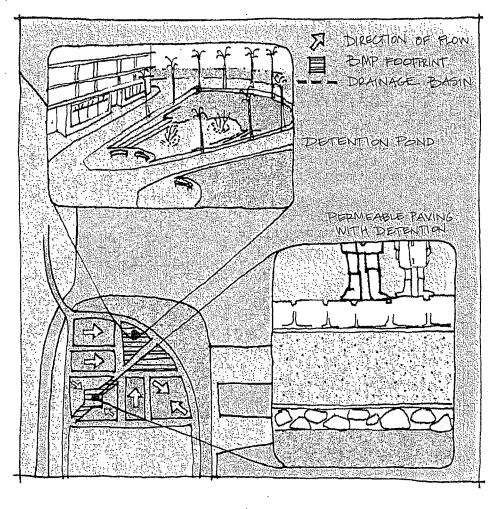
Task 3

Develop the Stormwater Management Plan


At this point in the design process, design teams should have a general idea of the types and locations of BMPs that account for site conditions and meet project goals. Proponents are now ready to further develop the stormwater management plan and size BMPs to demonstrate compliance with the performance requirements. The outcome of this process is an appropriate level of design for a Preliminary SCP, outlined in Chapter 9: Stormwater Control Plan Requirements.

3A. Locate BMPs

Finalizing the locations of the selected BMPs requires collaboration among the interdisciplinary team to ensure that programmatic needs are met, physical constraints and opportunities are considered, and stormwater is managed safely. For example, the team must confirm that site grading and piping networks capture runoff from the entire intended DMA and direct it to the BMP. For BMPs located on structures, the team must confirm that the structure can safely bear the load of the BMP. They must also confirm that the BMP placement will not create utility, regulatory or programming conflicts. Lastly, using simplified sizing ratios to approximate BMP size, they should confirm that there will be sufficient space for the proposed BMPs.



4. Green Infrastructure Design Approach = 51



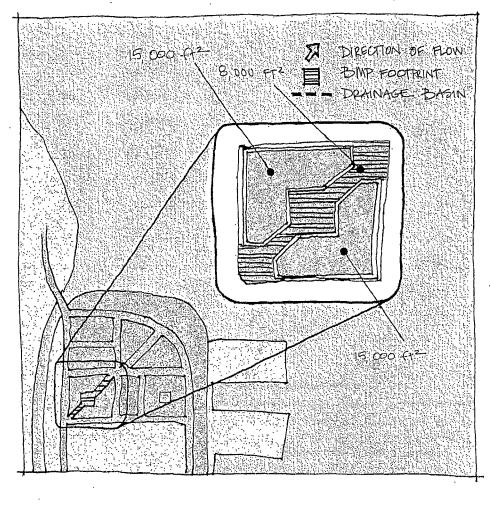
A rain garden at Glencoe Elementary in Portland, Oregon reduces stormwater flows to Portland's wastewater collection system. Photo: Rosey Jencks

3B. Size BMPs using the BMP sizing calculator or modelling

After selecting and locating stormwater controls that are appropriate for site conditions, design teams must size the BMPs to achieve the desired stormwater performance results. Projects that are five acres or less, or with subwatershed areas that are two acres or less, can use the SFPUC's electronic BMP Sizing Calculators to size BMPs. Larger, more complex development projects can use the BMP Sizing Calculators as planning tools, but must use modelling to prove compliance with the SMR.

If using the calculators, all performance requirements are built into the spreadsheets, which, upon entry of site information, automatically provide runoff reduction estimates and indicate whether the site design passes (meets requirements) or fails (does not meet requirements). The BMP Sizing Calculator results allow design teams to iteratively complete a stormwater management plan for the site, showing proposed land uses, sub-watershed areas and DMAs, and specific BMP designs.

The two calculator spreadsheets, one for combined sewer area projects and one for separate sewer area projects, are available on the SFPUC website at <u>http://sfwater.</u> <u>org/SMR</u>. For additional guidance on BMP sizing, see the memorandum *Combined Sewer Area BMP Sizing Calculator Approach Using the Santa Barbara Urban Hydrograph Method*, which provides guidance on the calculator approach and design parameters for each BMP (available at <u>http://sfwater.org/SMR</u>).



4. Green Infrastructure Design Approach

Designing to Minimize Maintenance Streamlined maintenance and maximized performance can be achieved by incorporating the following design strategies:

> Use pretreatment systems to remove coarse sediment and litter, particularly for infiltration systems. Pretreatment systems can reduce the velocity of flows entering the BMP, reducing wear on the BMP and extending its useful life.

Use simple and passive systems that minimize piping, complex routing, and pumping.

Whenever possible, select BMPs that do not require slow-release control structures. Such structures can clog and require periodic inspection and maintenance,

Whenever possible, select stormwater facilities that are above-ground, as they are more likely to be visible and therefore receive maintenance.

Use deep-rooted vegetation in conjunction with infiltration BMPs. Good root structure helps to maintain soil porosity and reduces the maintenance needs of the BMP. For a list of recommended vegetation species for bioretention, see Appendix D: Vegetation Palette for Bioretention BMPs.

Avoid using woody plants, shrubs or trees in conjunction with underdrained BMPs to reduce the potential for underdrain clogging and damage due to root intrusion.

3C. Design BMPs

This is where the design and detailing of all BMPs takes place, separately from locating and sizing. The interdisciplinary design team should coordinate to determine BMP materials, plantings, plumbing connections, etc. The SFPUC has developed the *Green Stormwater Infrastructure Typical Details* (Appendix B) to help inform BMP design. These details incorporate the latest best practices in green stormwater infrastructure design national-wide and, at the same time, reflect the unique challenges and specific needs for designing and building green stormwater infrastructure in the City and County of San Francisco. They show typical configurations, rather than required standard configurations. Licensed professionals can and should modify facility configurations, materials, or notes based on specific project conditions. *Appendix A: BMP Fact Sheets* is another valuable design tool that provides guidance on BMP design parameters, such as the ponding depth, media depth, and maximum drawdown times.

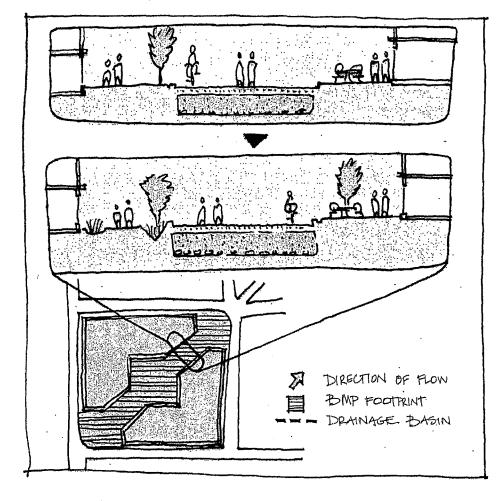
54 a 4. Green Infrastructure Design Approach

.. -.

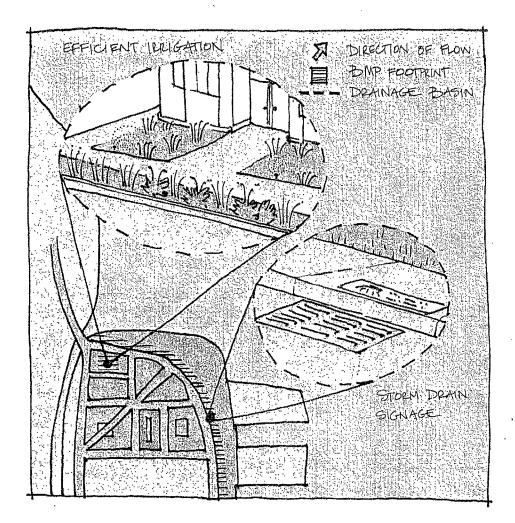
Task 4

Finalize Stormwater Management Plan

At this point the process of selecting, siting, and sizing BMPs is honed to small tweaks to ensure that the BMP design accommodates site conditions and fulfills the performance requirements. Design teams should also review the LID Principles and Strategies prioritized from Task 2A and confirm that they have been achieved. If not, an iterative design process that includes revising BMP selection or size may be necessary to ensure that the project achieves its design goals and meets all applicable performance requirements. An example of a completed stormwater management plan is available online at http://sfwater.org/SMR.



4. Green Infrastructure Design Approach 🛛 🕷 55



Task 5

Select and Locate Source Controls

Everyday activities such as recycling, trash disposal, and vehicle and equipment washing generate pollutants such as trash, sediments, oil and grease, nutrients, pesticides, and metals, all of which can be mobilized by stormwater runoff. The Pollutants of Concern section in Chapter 2: Regulatory Context describes the main categories of pollutants, their sources, and their environmental consequences. These pollutants can be minimized by applying source controls. Source controls prevent pollutant generation and discharge by controlling pollution at its source, or, at a minimum, limiting stormwater exposure to pollutants. The BMPs discussed in Tasks 1-4 focus on managing stormwater flow and volumes, whereas source controls focus on preventing pollutants from entering stormwater runoff during storms.

Source controls include both structural features and operational practices. Typical structural source controls involve covering, berming, or hydraulically isolating a potential pollutant source area. Operational source control measures include routine pavement sweeping and substituting traditional materials with those that are less toxic; for example, replacing traditional anodized chain link fencing with vinyl coated fencing.

The Source Control section of *Appendix A: BMP Fact Sheets* provides example source controls for specific pollutant-generating activities and sources. It also includes a list of source control resources.


Task 6

Develop Inspection and Maintenance Plans

Stormwater controls must be routinely inspected and maintained to ensure that they are functioning effectively. Typical inspection and maintenance activities are described in *Appendix A: BMP Fact Sheets* and in the *Annual Self-Certification Checklists and Instructions*, which are available online at <u>http://sfwater.org/SMR</u>.

Project proponents for sites that create or replace 5,000 sf or more impervious surface must develop inspection ... and maintenance plans that include the following:

- 1. Identify who will own or have operational responsibility for the facility. In the case of privately owned facilities regulated by the SFPUC, the property owner will be responsible for routine inspections and maintenance. In the case of facilities within the Port's jurisdiction, operational responsibility will be assigned through lease and development agreements.
- 2. Identify inspection and maintenance activities and schedules for all BMP types at the site.
- 3. Formalize inspection and maintenance responsibilities. Projects under SFPUC jurisdiction will use a Maintenance Agreement recorded with the property. Projects under Port jurisdiction will use lease agreements, management agreements, licenses, or comparable documents.




4. Green Infrastructure Design Approach 🛛 🗰 57


The property owner or delegate must maintain the stormwater control facilities in perpetuity from the completion of construction. If the ownership or lease is transferred, inspection and maintenance responsibilities must also be formally transferred to the new owner, occupant, or lessee.

Stormwater controls installed to meet SFPUC or Port performance requirements will be inspected through the SFPUC or Port maintenance inspection programs, described in Chapter 10: Inspection and Enforcement.

58 # 4. Green Infrastructure Design Approach



A vegetated roof and other LID features at the Eco-Center at Heron's Head Park help illustrate sustainable design practices to students in San Francisco's Bayview-Hunters Point neighborhood. Photo: Rosey Jencks



To improve stormwater management across San Francisco's combined sewer areas, the City of San Francisco requires all projects creating and/or replacing 5,000 square feet or more of impervious surface to comply with stormwater management requirements and to submit a Stormwater Control Plan.

The primary reason for implementing post-construction stormwater controls in combined sewer areas is to reduce and delay the volumes and peak flows of stormwater reaching the sewer system. Reducing these volumes and flows can help to reduce combined sewer discharge volume, decrease flooding, and protect water quality. This chapter describes the stormwater performance requirements for projects constructed in combined sewer areas.

Combined Sewer Area Performance Requirements

In areas served by the combined sewer system, new or redevelopment projects that create and/or replace 5,000 square feet or more of impervious surface must manage the flow rate and volume of stormwater discharging to the combined sewer system. The combined sewer system performance requirements are broken into two cases based on existing site imperviousness:

• Case 1: Projects with existing imperviousness of less than or equal to 50 percent must maintain a stormwater runoff rate and volume at or below predevelopment conditions for the 1- and 2-year, 24-hour design storms. Pre-Development Conditions The SFPUC and Port interpret the term "predevelopment" to be the existing conditions on the site before construction of the proposed development project. "Pre-development" is not the natural condition of the site prior to human development. For project sites where demolition has occurred before initiation of the current development project, the pre-development condition is defined as the most recent active land use (i.e. an interim site condition is not considered "existing").

Impervious Surface

The San Francisco Public Utilities Commission (SFPUC) and Port of San Francisco (Port) define an "impervious surface" as a surface that prevents the land's natural ability to absorb and infiltrate rainfall or stormwater. Impervious surfaces include, but are not limited to; building or structures, roof tops, impervious concrete and asphalt, and any other continuous watertight pavement or covering. Landscaped soil and pervious pavement, including pavers with pervious openings and seams, underlain with pervious soil or pervious storage material, are not impervious surfaces.

5. Combined Sewer Area Performance Requirements

Basis of Combined Sewer Area Performance Requirements

The performance requirements for combined sewer areas are based upon the stormwater requirements from Sustainable Sites Credit 6.1 "Stormwater Design: Quantity Control" in *LEED version 2.2 for New Construction and Major Renovation*. Coordinating with LEED credits allows the development community to achieve two goals by meeting one performance requirement (i.e. meet the SMR and receive LEED points). The requirements remain valid in *LEED version* 2009; but have been revised in *LEED version* 4. Further information regarding LEED credit requirements is presented in Chapter 8: Green Building Certification Requirements.

LID Principles and Strategies

The San Francisco Public Utilities Commission (SFPUC) recommends that design teams consider the Low Impact Design (LID) Principles and Strategies, presented in Chapter 4: Green Infrastructure Design Approach, when developing the stormwater management approach for their sites. The five LID Principles and Strategies include preserving and protecting creeks, wetlands, existing vegetation, and other wildlife habitat; incorporating existing drainage patterns, soil conditions, and geology into the site design; minimizing and disconnecting impervious surfaces; treating stormwater at its source; and treating stormwater as a resource, not a waste product. • Case 2: Projects with existing imperviousness of greater than 50 percent must reduce the stormwater runoff rate and volume by 25 percent relative to predevelopment conditions for the 2-year, 24-hour design storm.

Note that under certain conditions right-of-way (ROW) projects must comply with the Stormwater Management Requirements (SMR), as described in Chapter 7: Stormwater Management Requirements in the Streets.

Activities that create or replace impervious surface include, but are not limited to, the construction, modification, conversion, or alteration of any building or structure and the creation or replacement of outdoor impervious surfaces such as parking areas, driveways, or private street areas.

The SMR does *not* apply to the following activities:

- pavement maintenance activities such as top-layer asphalt grinding and repaving within the existing footprint;
- replacement of existing sidewalks and streets dedicated to and accepted by the City;
- interior remodeling projects;
- re-roofing;
- exterior wall surface replacement; or
- utility repair work requiring trenching or excavation with in-kind surface replacement.

62 # 5. Combined Sewer Area Performance Requirements


Changes in Performance Requirements for Combined Sewer Areas | 2010 to 2016

The 2016 performance requirements for projects within the combined sewer area contain two key differences from the 2010 performance requirements:

- 1. The threshold at which projects must comply with the SMR has been redefined. In the 2010 Guidelines, projects disturbing 5,000 square feet or more
- of the ground surface were subject to the requirements. In the 2016 SMR, the threshold has been revised to projects creating and/or replacing 5,000 square feet or more of impervious surface.
- 2. The 2016 SMR includes an option for eligible projects to comply with Modified Compliance requirements. This option was not available in the 2010 *Guidelines*.


Applicability Dates

The 2010 *Guidelines* performance requirements apply to projects for which a SCP was submitted before July 1, 2015. The 2016 SMR performance requirements apply to projects with SCPs submitted on or after July 1, 2015.



The Mission Bay traffic circle in San Francisco, CA manages stormwater from adjacent streets. Photo: Urban Watershed Management Program

5. Combined Sewer Area Performance Requirements 63



Bioretention in an industrial area of San Francisco. Photo: Krystal Zamora

Preferred BMP Selection

When selecting BMPs to meet the performance requirements, the SFPUC and Port encourage design teams in combined sewer areas to use the Combined Sewer Area BMP Hierarchy (Figure 7). The Combined Sewer Area BMP Hierarchy presents a process for selecting BMPs that prioritizes reuse (rainwater harvesting), infiltration, and vegetated roofs. However, for some sites in San Francisco's combined sewer areas, reuse, infiltration, or vegetated roofs may not be feasible when the following conditions are present:

- Little to no demand for non-potable water (rainwater harvesting); and
- Documented high concentrations of pollutants in underlying soil or groundwater, preventing infiltration; or
- Potential geotechnical hazard that could be exacerbated by infiltration; or
- Being located on elevated structures, such as piers over water, causing infiltration to be infeasible.
- Prohibitive costs

In such cases, bioretention facilities that include an impermeable liner and an underdrain at the bottom of the storage layer (a configuration commonly known as a "flow-through planter") may be used. If none of these BMPs are feasible on site, projects in combined sewer areas should then consider detention-based BMPs that do not incorporate biotreatment (i.e. detention tanks and ponds) in their site design. All stormwater controls used for compliance with the SMR must be located on a parcel, unless a project applies for Modified Compliance or triggers the combined sewer area ROW requirements outlined on in Chapter 7: Stormwater Management Requirements in the Streets.

64 S. Combined Sewer Area Performance Requirements



1st Priority: Reduce Stormwater Runoff

Is there a non-potable use for stormwater at the site?

Is infiltration at the site feasible?^(a)

Can proposed impervious surfaces be redesigned to manage stormwater?

2nd Priority: Detain & Blotreat Stormwater Runoff

Can lined bioretention be integrated into the groundscape, podium, or pier areas?

For large sites, can a treatment wetland be incorporated as a regional stormwater management solution?

3rd Priority: Detain Stormwater Runoff

Does your site need to reduce peak flows?

· · · ·

Notes: (a) For information on infiltration constraints and feasibility refer to Appendix C: Infiltration Guidance. (b) Typically appropriate for large or multi-parcel sites.

Figure 7. Combined Sewer Area BMP Hierarchy

Combinadeseve spremalitation

Rainwater harvesting

Unlined bioretention (i.e., rain garden) Subsurface infiltration system/Infiltration trench Bioretention swales Infiltration basin^(b)

> Permeable pavement Vegetated roof

Lined bioretention (i.e., flow-through planter)

Constructed welland^(b)

A CONTRACTOR OF A CONTRACTOR A

Maria Maria Maria Maria

Detention tank Wet pond^(b) Detention pond^(b)

5. Combined Sewer Area Performance Requirements

¤ 65

Modified Compliance

In 2014, the SFPUC piloted a Modified Compliance Program for the combined sewer area to allow projects with proven site challenges and limitations to comply with modified stormwater control performance requirements. The Modified Compliance Program was developed based on feedback from the development and design community, research and modeling by the SFPUC, and coordination with the San Francisco Planning and Urban Research Association (SPUR). Table 2 below provides more information on the applicability, requirements, and outcomes of the Modified Compliance Program. Modified Compliance Program materials are available on the SFPUC website at <u>http://sfwater.org/ SMR</u>.

Table 2. The Modified Compliance Program

Applicability

- Applies only to Case 2 projects (sites with existing imperviousness of greater than 50 percent) served by the combined sewer system
- Is not available for projects with approved Preliminary or Final Stormwater Control Plans (SCPs)

Requirements


- Requires evaluation of site constraints, including high groundwater, shallow depth to bedrock, poorly infiltrating soils, contamination, and presence of zero lot line conditions (buildings that extend to the property lines)
- · Requires evaluation of project potential for rainwater harvesting
- Requires the submittal of a Modified Compliance Application documenting these evaluations

Outcomes

 Modifies volume and peak rate reduction requirements OR allows the use of BMPs in the adjacent public ROW (i.e. sidewalks) to comply with performance requirements based on site-specific constraints

66 🛎 🔰 5. Combined Sewer Area Performance Requirements

5. Combined Sewer Area Performance Requirements 👘 🛎 67



To improve stormwater management across San Francisco's separate sewer areas, the City of San Francisco has adopted stormwater management performance requirements for two project sizes based on the area of impervious surface created and/or replaced.

The primary reason for implementing post-construction stormwater controls in separate sewer areas is to protect the water quality of receiving waters by reducing runoff and improving stormwater quality. This chapter describes the stormwater performance requirements for separate sewer areas.

Separate Sewer Area Requirements Overview

In areas served by separate sewer systems, performance requirements vary according to the following project size thresholds:

- Small Project: 2,500 to 5,000 square feet of impervious surface created and/ or replaced
- Large Project: 5,000 square feet or more of impervious surface created and/or replaced

Impervious Surface

The San Francisco Public Utilities Commission (SFPUC) and Port of San Francisco (Port). define an "impervious surface" as a surface that prevents the land's natural ability to absorb and infiltrate rainfall or stormwater. Impervious surfaces include, but are not limited to; building or structures; roof tops, impervious concrete and asphalt, and any other continuous watertight: pavement or covering. Landscaped soil and pervious pavement, including pavers with pervious openings and seams, underlain with pervious soil or pervious storage material, are not impervious surfaces.

6. Separate Sewer Area Performance Requirements 🛛 🗰 69

Activities that create or replace impervious surface include, but are not limited to, the construction, modification, conversion, or alteration of any building or structure and the creation or replacement of outdoor impervious surfaces such as parking areas, driveways, or private street areas.

The SMR does *not* apply to the following activities:

- pavement maintenance activities such as top-layer asphalt grinding and repaving within the existing footprint;
- replacement of existing sidewalks and streets dedicated to and accepted by the City;
- interior remodeling projects;
- re-roofing;
- exterior wall surface replacement; or
- utility repair work requiring trenching or excavation with in-kind surface replacement.

Table 3 summarizes performance requirements by project size. A more detailed description of the requirements follows the table.

70 🗉 6. Separate Sewer Area Performance Requirements

x:

Table 3. Separate	Sewer Area Per	formance and	Documentation]	Requirements	by Project Size
• • • • • • • • • • • • • • • • • • •			,	1	

Size	Impervious Surface Created or Replaced	Performance Requirements	Documentation Requirements
Small Project	2,500 – 5,000 square feet	Implement at least one Site Design Measure (see Table 4)	Submit estimated runoff reduction volume using the State Water Board SMARTS calculator
Large Project	≥ 5,000 square feet	 Implement source controls and BMPs to meet performance requirements: Projects within SFPUC jurisdiction must manage the 90th percentile, 24-hour storm Projects within the Port's jurisdiction must manage the 85th percentile, 24-hour storm 	 Submit a: Stormwater Control Plan to SFPUC or Port (See Chapter 9) A signed and recorded Maintenance Agreement (SFPUC jurisdiction) or Operations & Maintenance Verification Documents (Port jurisdiction) A signed Certificate of Acceptable Construction

Note:

(1) SMARTS is the Stormwater Multiple Application & Report Tracking System. The SMARTS Post-Construction Calculator is available at http://www.waterboards.ca.gov/water_issues/programs/stormwater/phase_ii_municipal.shtml.

6. Separate Sewer Area Performance Requirements 71

Basis of Separate Sewer Area Performance Requirements SFPUC Requirements The SFPUC performance requirements for Large Projects are based upon the stormwater requirements from Sustainable Sites. Credit 6.2 "Stormwater Design: Quality Control" in LEED version 2.2 for New Construction and Major Renovation. Coordinating with LEED credits allows the development community to achieve two goals by meeting one performance requirement (i.e. meet the SMR performance requirements and receive LEED points). The requirements remain valid in LEED version 2009, but have been revised in LEED version 4. Further information regarding LEED credit requirements is presented in Chapter 8: Green Building Certification Requirements

Port Requirements The Port performance requirements for Large Projects are based upon the stormwater requirements from the 2013 NPDES Phase II Municipal Separate Starm Sewer System Permit.

Small Project Separate Sewer Area Requirements

Projects in separate sewer areas that create and/or replace 2,500-5,000 square feet of impervious surface must implement one or more of the Site Design Measures listed in Table 4 to reduce runoff from the project site.

Table 4. Site Design Measures

Site Design Measure	Description
Stream Setback or Buffer	A vegetated area with trees, shrubs, and herbaceous vegetation that exists or is established to protect a stream system, lake, reservoir, or coastal estuarine area.
Soil Quality Improvement	Improvement of soil through soil amendments and the creation of microbial community.
Tree Planting and Preservation	Planting new trees and/or preserving healthy, established trees.
Disconnection of Rooftop and Impervious Area	Rerouting rooftop drainage pipes to cisterns or permeable areas instead of to the storm sewer.
Permeable Pavement	Pavement that allows runoff to pass through it to the soil below, thereby reducing the runoff from a site.
Green Roof	A vegetative layer grown on a roof (rooftop garden).
Vegetated Swale	A vegetated open channel designed to treat and attenuate runoff.
Rainwater Harvesting	System that collects and stores runoff from roofs or other impervious surfaces for non-potable reuse.

Small Projects must submit the estimated runoff reduction achieved by proposed Site Design Measures. The runoff reduction should be estimated and submitted to the SFPUC or Port using the State Water Board's *Stornwater Multiple Application & Report Tracking System (SMARTS) Post-Construction Calculator*, available at <u>http://www.</u> waterboards.ca.gov/water_issues/programs/stormwater/phase_ii_municipal.shtml.

Large Project Separate Sewer Area Performance Requirements

Large Projects create and/or replace 5,000 square feet or more of impervious surface and are required to comply with the following requirements:


1 - Site Design Requirements

In both SFPUC and Port jurisdiction areas, separate sewer area projects must consider optimizing the site layout using the Low Impact Design (LID) Principles and Strategies presented in Chapter 4: Green Infrastructure Design Approach, Task 4. Design teams must review the list of Principles and Strategies, assess potential for using these design principles in project design, implement them to the extent feasible, and document implementation in their SCP Narrative.

2 - Stormwater Management Performance Requirements

SFPUC Requirements

Stormwater controls for Large Projects under SFPUC jurisdiction must be designed to infiltrate, evapotranspire, bioretain, and/or biotreat the stormwater volume generated by the 90th percentile, 24-hour storm. This storm translates to a rainfall depth of approximately 0.75 inches and a rainfall intensity of approximately 0.24 inches per hour.



Bioretention planters in a resedential courtyard in San Francisco, CA. Photo: Krystal Zamora

Port Requirements

Stormwater controls for Large Projects under Port jurisdiction must be designed to infiltrate, evapotranspire, bioretain, and/or biotreat the stormwater volume for the 85th percentile, 24-hour storm. This storm translates to a rainfall depth of approximately 0.63 inches and a rainfall intensity of approximately 0.2 inches per hour.

Portion of the Site Subject to SMR Performance Requirements

For Large Project sites in both SFPUC and Port jurisdictions, the portion of the site subject to performance requirements varies according to the increase in post-project site imperviousness, as follows:

- Projects that increase the imperviousness of the site by more than 50 percent compared to pre-development conditions must manage the stormwater from the entire site, including existing AND created and/or replaced impervious surface (i.e. all of the impervious area on the site) to the maximum extent practicable.
- Projects that increase the imperviousness of the site by less than 50 percent compared to pre-development conditions must manage the stormwater from created and/or replaced impervious surface ONLY.

Note that under certain conditions right-of-way projects must comply with the SMR, as described in Chapter 7: Stormwater Management Requirements in the Streets.

3 - BMP Selection Requirements

When selecting BMPs to meet the stormwater management performance requirements, Large Projects in separate sewer areas must use the Separate Sewer Area BMP Hierarchy (Figure 8) and complete the corresponding *Separate Sewer Area BMP Selection Form* (available on the SFPUC website at <u>http://sfwater.org/SMR</u>) to demonstrate that they are proposing to use preferred BMPs to the maximum extent practicable before selecting lower priority BMPs for stormwater management.

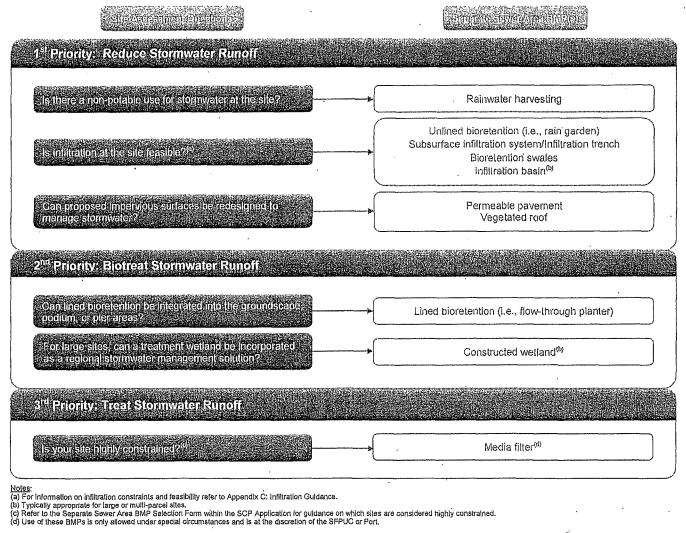


Figure 8. Separate Sewer Area BMP Hierarchy

6. Separate Sewer Area Performance Requirements **¤** 75

The Separate Sewer Area BMP Hierarchy presents a process for selecting BMPs that requires the prioritization of reuse (i.e. rainwater harvesting), infiltration, and vegetated roofs. However, for some sites in San Francisco's separate sewer areas, reuse and infiltration may not feasible when the following conditions are present:

- Little to no demand for non-potable water (rainwater harvesting); and
- Documented high concentrations of pollutants in underlying soil or groundwater, preventing infiltration; or
- Potential geotechnical hazard that could be exacerbated by infiltration; or
- Being located on elevated structures, such as piers over water, causing infiltration to be infeasible.

In such cases, bioretention facilities that include an impermeable liner and an underdrain at the bottom of the storage layer (a configuration commonly known as a "flow-through planter") may be used for projects. In cases with extreme constraints, the SFPUC and Port may grant permission for the use of high rate filtration devices such as media filters. All stormwater controls used for compliance with the SMR must be located on a parcel, unless a project a triggers the separate sewer area right-of-way (ROW) requirements outlined in Chapter 7: Stormwater Management Requirements in the Streets.

76 🖬 6. Separate Sewer Area Performance Requirements


Changes in Performance Requirements for Separate Sewer Areas 2010 to 2016

The performance requirements in the 2016 SMR are similar to those of the 2010 *Guidelines* for most separate sewer area projects, but there are several important differences:

- 1. Small Projects are regulated under the 2016 Stormwater Management Requirements (SMR). Small Projects (those creating and/or replacing 2,500-5,000 square feet of impervious surface) must implement one or more Site Design Measure(s). Projects of this size were not regulated in the 2010 *Guidelines*.
- 2. The threshold at which Large Projects must comply with the SMR has been redefined. In the 2010 *Guidelines*, projects **disturbing 5,000 square** feet or more of the ground surface were subject to the requirements. In the 2016 SMR, the threshold for Large Projects has been revised to projects creating and/or replacing 5,000 square feet or more of impervious surface.
- 3. The 2016 SMR requires the use of preferred Best Management Practices (BMPs) to the maximum extent practicable before consideration of remaining BMPs. The 2010 *Guidelines* did not include a BMP Hierarchy.
 - The BMP Hierarchy prioritizes rainwater harvesting, infiltration-based BMPs, and vegetated roofs followed by lined bioretention (e.g. lined, bioretention with an underdrain, commonly known as a "flow-through planter"). If none of these BMPs are feasible on site, projects may be able to incorporate high-rate filtration BMPs (e.g. tree-box filters and media filters) into their site design pending approval by the SFPUC or Port.
 - Detention-based controls that do not include biotreatment (e.g. detention ranks) do not meet Large Project performance requirements under the 2016 SMR. (See Figure 8:Separate Sewer Area BMP Hierarchy for more information)


Applicability Dates

The 2010 Guidelines performance requirements apply to projects for which an Stormwater Control Plan (SCP) was submitted before July 1, 2015. The 2016 SMR performance requirements apply to projects with SCPs submitted on or after July 1, 2015



The Newcomb Ave Streetscape Improvement Project created one of the first streets to include green infrastructure in San Francisco, featuring bioretention and permeable pavement in an underprivileged neighborhood. Photo: Robin Scheswohl

6. Separate Sewer Area Performance Requirements 77



The performance requirements outlined in Chapters 5 and 6 apply to certain right-ofway projects, depending on the type of right-of-way.

Performance requirements within the right-of-way (ROW) vary depending on which sewer area the project is in and the type of ROW being constructed. This chapter outlines when ROW projects are required to comply with the SMR.

Application of Combined Sewer Area Performance Requirements to Right-of-Way Improvements

In addition to parcel-only projects, the combined sewer area stormwater performance requirements apply to a subset of ROW projects developed in conjunction with large, multi-parcel development projects subject to the Subdivision Code (available at <u>http://www.atmlegal.com/library/ca/sfrancisco.shtml</u>) and those that create private ROW. Impervious surface that is created and/or replaced by this subset of ROW projects must be included in calculations determining whether projects meet the 5,000 square foot impervious surface threshold and are therefore subject to the combined sewer area stormwater performance requirements.

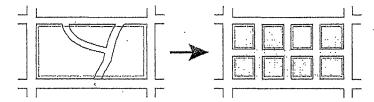
z 79

The following diagrams illustrate scenarios where the combined sewer area performance requirements do and do not apply to the ROW:

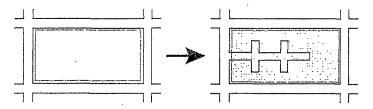
Graphics Legend:

- LEE Area subject to combined sewer area performance requirements.
- Area not subject to combined sewer areas performance requirements.
- 1. Created and/or replaced impervious surfaces within a development project that will be new public ROW dedicated to the City.

2. Created and/or replaced impervious surfaces within a development project that are or will be private streets, roads, or pedestrian walks.



This scenario occurs when large parcels are redeveloped and subdivided, creating new public ROWs that are eventually dedicated to and accepted by the City. Paper streets, or streets that have been dedicated but not accepted by the City, are also covered by this scenario.



This scenario occurs when private parcels are redeveloped and create private ROWs that are not dedicated to or accepted by the City.

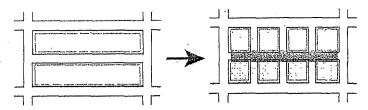
80 a 7. Stormwater Management Requirements in the Streets

- Existing public ROWs (either adjacent to or bisecting the Development Project) that are being disturbed in conjunction with a Development Project.

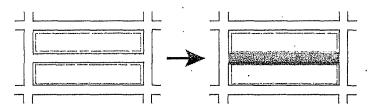
- . .

5. Improvements to existing public ROWs NOT associated with a Development Project.





This scenario occurs when an existing public ROW is adjacent to or bisects Development Project(s) subject to the SMO. Even if improvements to the existing public ROWs are required, those ROWs in the combined sewer area are not subject to the Stormwater Management Ordinance (SMO) as long as the public ROW was previously dedicated to and accepted by the City. Note: Different rules apply to existing public ROW projects in the City's separate sewer areas, which are described in the following section.

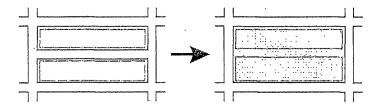


This scenario occurs when there is an improvement project for an existing dedicated and accepted public ROW but there is no associated Development Project(s). Note: Different rules apply to existing public ROW improvement projects in the City's separate sewer areas, which are described in the following section.

7. Stormwater Management Requirements in the Streets

≖ 8i

- San Francisco Stormwater Management Requirements and Design Guidelines
- 3. Created and/or replaced impervious surfaces within a development project that are located in existing public ROWs and that will be permanently closed to vehicular traffic or vacated.



This scenario occurs when a development project includes a permanent street closure or vacation. Street vacations occur when what was formerly a public ROW becomes a private parcel (this is the opposite of creating a new street). A permanent street closure occurs when a street is permanently closed to vehicular traffic.

82 🔳 7. Stormwater Management Requirements in the Streets

Application of the Separate Sewer Area Large Project Performance Requirements to Right-of-Way Improvements

Large Project stormwater performance requirements apply to public ROW projects that fall into two categories: 1) public ROW areas developed in conjunction with large, multi-parcel development projects which meet a set of specific criteria and 2) new or retrofitted public ROW areas not associated with development projects which meet another set of specific criteria. Note that in the first case, the impervious surface that is created and/or replaced by these ROW projects should be included in calculations determining whether development projects meet the 5,000 square foot impervious surface threshold and are therefore subject to the Large Project stormwater performance requirements. Large project performance requirements also apply to private ROW projects.

The Large Project performance requirements do not apply to the following types of ROW projects:

- New ROW projects that create less than 5,000 square feet of new impervious ROW
 and are not associated with a development project **do not** need to comply with the
 separate sewer area performance requirements.
- Projects on existing public ROW that add more than 5,000 square feet of impervious surface in the form of new bike lanes or sidewalk **do not** need to comply with the separate sewer area performance requirements.

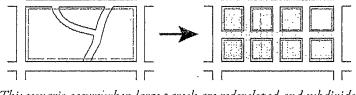
7. Stormwater Management Requirements in the Streets 👘 🕷 83

The Large Project performance requirements apply to the following types of ROW projects:

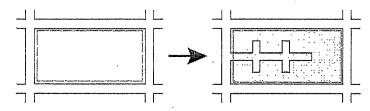
Graphics Legend:

Area subject to separate sewer area performance requirements.

 Created and/or replaced impervious surfaces within a development project that will be newly dedicated or newly accepted public ROWs.



This scenario occurs when large parcels are redeveloped and subdivided, creating new public ROWs that are eventually dedicated to and accepted by the City. Paper streets, or streets that have been dedicated but not accepted by the City, are also covered by this scenario.



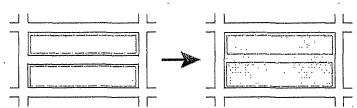
This scenario occurs when private parcels are redeveloped and create private ROWs that are not dedicated to or accepted by the City.

- 2. Created and/or replaced impervious surfaces within a development project that are or will be private streets, roads, or pedestrian walks.

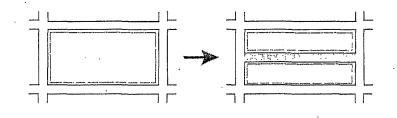
84 a 7. Stormwater Management Requirements in the Streets

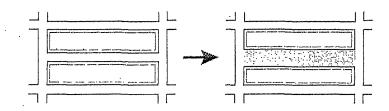
- 3. Created and/or replaced impervious surfaces within a development project that are located in existing public ROWs and that will be permanently closed to vehicular traffic or vacated.
 - This scen street clos formerly creating a permane.
- 4. New ROW projects that create 5,000 square feet or more of new impervious surface, *whether developed in conjunction with a parcel project or not.* These projects must meet performance requirements to the extent feasible.

5. Widening of existing ROW with additional traffic lanes that create 5,000 square feet or more of new impervious surface, *whether developed in conjunction with a parcel project or not* (does not include widening of existing streets to include new bike lanes or sidewalks). These projects must meet performance requirements to the extent feasible.




This scenario occurs when a development project includes a permanent street closure or vacation. Street vacations occur when what was formerly a public ROW becomes a private parcel (this is the opposite of creating a new street). A permanent street closure occurs when a street is permanently closed to vehicular traffic.





7. Stormwater Management Requirements in the Streets

85



Stormwater management can help project proponents achieve various green building certification credits. In San Francisco, both Leadership in Energy and Environmental Design and the GreenPoint Rated system are being used to assess the environmental quality of site and building design.

LEED

The implementation of green infrastructure (GI) can help project proponents earn Leadership in Energy and Environmental Design (LEED) stormwater credits. Recognizing the multiple benefits of GI, project proponents may also earn LEED credits in other areas, such as Sustainable Sites and Water Efficiency (Tables 5 & 6).

Projects seeking LEED credits for stormwater management may choose to meet different performance requirements, depending on time of project registration. Until October 31, 2016, projects can choose to pursue certification in either *LEED version 2009 for New Construction and Major Renovation* or *LEED version 4 for Building Design and Construction*. After this date, only *LEED version 4* certification will be available. More information about *LEED version 4* credits can be found at <u>http://www.usgbc.org/leed#credits</u>.

8. Green Building Certification Credits

87

LEED version 2009

Combined sewer area projects seeking *LEED version* 2009 certification should achieve the Sustainable Sites Credit 6.1 "Stormwater Design: Quantity Control" for 1 point provided that the project meets the combined sewer area Case 1 or Case 2 requirements. **Separate sewer area projects** seeking *LEED version* 2009 certification should achieve the Sustainable Sites Credit 6.2 "Stormwater Design: Quality Control" for 1 point.

Table 5. LEED version 2009 credits related tostormwater management

LENDE) Category	Credito		Points
Sustainable Sites	SS6.1	Stormwater Design–Quantity Control	1
	SS6.2	Stormwater Design–Quality Control	1
	SS5.1	Site Development-Protect or Restore Habitat	1
	SS5.2	Site Development–Maximize Open Space	1
	SS7.1	Heat Island Effect-Nonroof	1
	SS7.2	Heat Island Effect–Roof	1
Water Efficiency	WE1	Water Efficient Landscaping (Option 1)	2
	WE1.	Water Efficient Landscaping (Option 2)	4
	WE2	Innovative Wastewater Technologies	2
	WE3	Water Use Reduction (30%, 35%, 40% Reduction)	2, 3, 4

88 = 8, Green Building Certification Credits

LEED version 4

Projects seeking *LEED version 4* certification must comply with more stringent stormwater management performance requirements. In *LEED version 4*, stormwater management credits have been combined under a single "Rainwater Management" credit in the Sustainable Sites category. This credit requires that the project use GI to manage the 98th percentile rainfall ⁻ event on-site for 3 points or the 95th percentile event for 2 points; zero lot line projects (projects with buildings that extend to the property lines) receive 3 points for managing the 85th percentile event.

Both **combined sewer area projects** (Case 1 and Case 2) and **separate sewer area projects** that comply with the SMR may have to implement additional stormwater management to receive *LEED version 4* stormwater management credits.

Table 6. LEED version 4 credits related to stormwatermanagement

LCED Category	Gredit	Points
Sustainable Sites	SS Rainwater Management (Option 1: Path 1, Path 2, Path 3)	2, 3, 4 ª
	SS Rainwater Management (Option 2)	3ª .
	SS Site Development–Protect or Restore Habitat (Option 1)	2ª
	SS Open Space	1
	SS Heat Island Reduction (Option 1)	2* >
	SS Heat Island Reduction (Option 2)	1*
	SS Site Assessment	1
Water Efficiency	WE Outdoor Water Use Reduction (Option 1)	24
	WE Outdoor Water Use Reduction (Option 2: 50%, 100% Reduction)	1, 2
	WE Outdoor Water Use Reduction (25%, 30%, 35%, 40%, 45%, 50% Reduction)	1, 2, 3, 4, 5, 6 ^b
	WE Cooling Tower Water Use	2 ۹
	WE Water Metering	1

Notes:

a. Except Healthcare facilities.

b. School, Retail, Hospitality, and Healthcare facilities can earn an additional point by meeting additional requirements.

c. Must meet minimum number of cycles to earn 1 point and use a minimum of 20% recycled non-potable water.

8. Green Building Certification Credits

GreenPoint Rated

The GreenPoint Rated system is a California-based third-party residential certification system. In addition to stormwater credits, points can be earned in the areas of site design, landscaping, and exterior finishing (Table 7). More information about this system is available at <u>http://greenpointrated.com</u>.


Table 7. *GreemPoint Rated* credits related to stormwater management

iedne) Carsgory 1	Measure		Points (Category)
Site	A4	Heat Island Effect Reduction	1 (Energy)
	A6.1	Permeable Paving Material	l (Water)
	A6.2	Filtration and/or Bio-Retention Features	1 (Water)
	A6.4	Smart Stormwater Street Design ^b	1 (Community)
	A7	Stormwater Control: Performance Path	3 (Water)
	C1	Plants Grouped by Water Needs (Hydrozoning)	1 (Water)
	C2	Three Inches of Mulch in Planting Beds	1 (Water)
	C3.3	Drought Tolerant, California Native, Mediterranean Species, or Other Appropriate Species	3 (Water)
	C6	High-Efficiency Irrigation System	2 (Water)
Landscape	C7	One Inch of Compost in the Top Six to Twelve Inches of Soil	2 (Water)
	C8	Rainwater Harvesting System	3 (Water)
	C9	Recycled Wastewater Irrigation System	1 (Water)
	C11	Landscape Meets Water Budget	2 (Water)
	C16	Maintenance Control with Certified Professional	1 (Water)
Exterior	E6	Vegetated Roof	2 (Community), 2 (Energy)


Notes:

a. Both Multifamily and Single Family Checklists b. Multifamily Checklist only

90 = 8. Green Building Certification Credits



Green infrastructure BMPs such as the stormwater wetland in Portland's Tanner Springs Park treat polluted sidewalk runoff, thereby minimizing negative impacts on water quality. Photo: Rosey Jencks

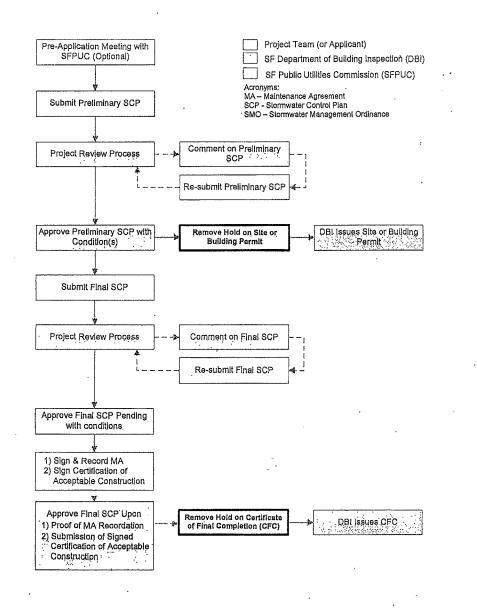


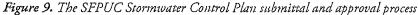
Submittal of a Stormwater Control Plan is required for all projects that create and/ or replace 5,000 square feet or more of impervious surface. The SCP is reviewed by the SFPUC or Port to determine whether a proposed project meets performance requirements.

The San Francisco Public Utilities Commission (SFPUC) and the Port of San Francisco (Port) require the submittal of a Stormwater Control Plan (SCP) for all projects creating and/or replacing 5,000 square feet or more of impervious surface. Project proponents must complete a SCP to demonstrate that they have met all applicable stormwater performance requirements. The SCP allows the SFPUC and the Port to review projects that are subject to the SMR and evaluate compliance.

9. Stormwater Control Plan Requirements 🛛 🕷

¥ 93





Typical SCP Submittal Process Timeline

The SCP review process consists of two review stages: **Preliminary SCP** and **Final SCP**. Figures 9 and 10 illustrate the SFPUC's and Port's typical SCP review processes, respectively. They are largely similar, except that the SFPUC has partnered with the San Francisco Department of Building Inspection (DBI) for enforcement and the Port houses its own enforcement mechanisms.

Before submitting a Preliminary SCP, design teams are encouraged to discuss the proposed stormwater management approach with SFPUC or Port staff at a **pre-application meeting**. Design teams should schedule a meeting early in the project planning phases. Early coordination minimizes design issues throughout the review process. SFPUC or Port review staff will provide technical assistance to the design team during the entire development of the site design and SCP (Preliminary and Final) to the extent feasible. Review staff will provide design guidance via email or phone calls to facilitate compliance with the Stormwater Management Requirements (SMR).

If project proponents with constrained sites in the combined sewer area wish to apply for the **Modified Compliance** option, they must submit a Modified Compliance Application before submitting a Preliminary SCP. The Modified Compliance Application, complete with submittal instructions, is available online at <u>http://sfwater.org/SMR</u>.

Project proponents typically submit a **Preliminary SCP** at the design development phase of the project; the Preliminary SCP must be approved by the SFPUC or the Port before a Site or Building Permit will be issued. The Preliminary SCP acts as a proof-of-concept of the overall stormwater management approach; plans should reflect the design level typical of a Site Permit (e.g. 100% design development). Formal review entails validation of stormwater calculations, confirmation of proper and safe design of Best Management Practices (BMPs), and assurance that there are no fatal flaws in the stormwater management concept. Some Preliminary SCPs may need to be revised several times to develop a sound stormwater management approach before they can be approved.

A Final SCP is typically submitted at the 100 percent construction document phase of the project. Whereas a Preliminary SCP must demonstrate that the proposed stormwater management approach is sound, a Final SCP must prove that the overall proposed design as well as BMP selection, sizing, and configuration account for site constraints and meets stormwater requirements. Final SCPs must be stamped by a California licensed engineer or landscape architect. The DBI and Port will not release the Certificate of Final Construction for the project until the SFPUC or Port approves the Final SCP.

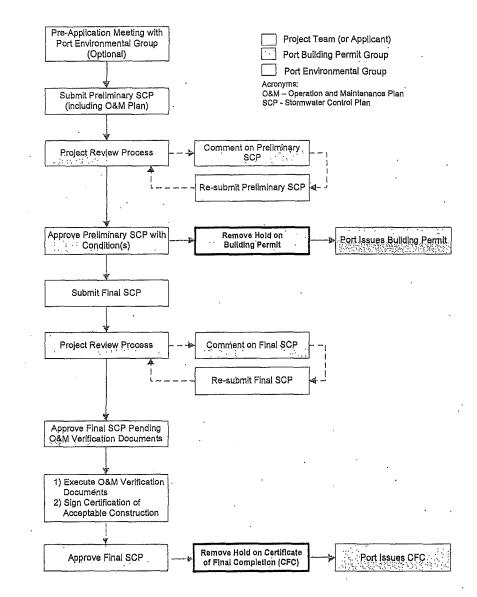


Figure 10. The Port Stormwater Control Plan submittal and approval process

.9. Stormwater Control Plan Requirements 🛛 🖷 95

.

In order to obtain SCP Final Approval, a **Certification of Acceptable Construction** and **maintenance documentation** must be submitted to the SFPUC or Port.

Certification of Acceptable Construction


The project's Engineer of Record or Landscape Architect must observe all stormwater BMPs at major stages of construction and upon completion to ensure that the BMPs have been built in general accordance with the Final SCP Approved with Conditions. This observation is documented by the submission of the Certification of Acceptable Construction form, which must be provided to the SFPUC or the Port upon completion of construction. If there are construction-related issues which indicate that the installation does not meet the intent of the Final SCP Approved with Conditions, the property owner is responsible for ensuring corrective action is taken. If the issues are not rectified, a Certification of Final Completion will not be issued by the DBI or Port, depending on jurisdiction.

Maintenance Agreement (SFPUC jurisdiction only)


Projects are required to install stormwater management controls and maintain those controls in perpetuity. Every Large Project subject to the SMR must sign and record a Maintenance Agreement to acknowledge and accept this maintenance responsibility. The Maintenance Agreement must be signed and recorded at the San Francisco Office of the Assessor prior to SFPUC approval of the Final SCP. For more information download the *Maintenance Agreement Recordation Instructions* available at <u>http://sfwater.org/SMR</u>.

Operations & Maintenance Verification Documents (Port jjurisdiction only)

Port project proponents (i.e., prospective lessees, licensees, or facility operators) may be required to install and maintain new stormwater management controls on Port property, and/or maintain existing stormwater management controls on Port Property in accordance with the terms of their lease agreement, management agreement, or license throughout the term of their agreement with the Port. The Port and Port project proponent will formalize and agree to operations and maintenance responsibilities for every Large Project subject to the SMR prior to Port approval of the Final SCP.



A swale in front of the San Francisco Public Utilities Commission's Channel Pump Station slows and treats stormwater before entering the Bay. Photo: Final citation pending



Fire Station No.1 in San Francisco met the SMR with bioretention and permeable concrete. Physics Ken Kortkamp

SCP Components for Single-Parcel Projects

Components of an SCP are listed below along with a short description of what is required in each section. Visit <u>http://sfwater.org/SMR</u> to download the complete SCP instructions, forms, templates, memoranda, and worked examples. There are separate *SCP Instructions* and *Project Information Forms* for single parcel and multi-phase (i.e. redevelopment) projects.

Project Information Form

The Project Information Form includes property owner and applicant contact information, project location and description, a checklist to ensure completion of all SCP components, and a Statement of Certification with the preparer's name, license number and stamp.

Project Narrative

The Project Narrative is a concise description of the proposed project including existing conditions, opportunities and constraints for stormwater management, and overall stormwater management approach. A summary of the BMP selection process should be included to explain how the Combined or Separate Sewer Area BMP Hierarchy was used in selecting stormwater controls. Separate sewer area projects must also summarize how the LID Principles and Strategies outlined in Chapter 4: Green Infrastructure Design Approach, Task 4) have been incorporated into planning and design.

Separate Sewer Area BMP Selection Form (for separate sewer area projects ONLY)

The Separate Sewer Area BMP Selection Form aligns with the required Separate Sewer BMP Hierarchy outlined in Chapter 6: Separate Sewer Area Performance Requirements. It allows project applicants to demonstrate how they are proposing to use preferred BMPs to the maximum extent practicable. The Form presents thresholds, based on site conditions, which must be assessed before implementing a lower priority BMP.

Calculation Summary and Table

The Calculation Summary should clearly describe the stormwater control BMP performance calculation methods and assumptions. The table should clearly show that the proposed overall design meets the performance requirements and should summarize the stormwater runoff calculation results for each sub-watershed area, if applicable, and for the whole site.

Stormwater Management Plan

The Stormwater Management Plan is a site plan that tells the hydrologic story of the project site and demonstrates how the selected BMPs will manage runoff from their contributing areas. It is the only drawing required within the SCP that is not already created as part of the construction document plan set. The Stormwater Management Plan should define sub-watersheds and drainage management areas (DMAs), provide an Area Summary Table that summarizes surface area types and DMAs, and provide a typical detail for each type of BMP.

BMP Inspection Schedule

The BMP Inspection Schedule lists inspection activities and schedules. Projects can create an Inspection Schedule using the template in the *Technical Report Templates* or they can provide a custom BMP Inspection Schedule if necessary (e.g., for proprietary BMP systems such as vegetated roofs and rainwater harvesting systems). Refer to *Appendix A: BMP Fact Sheets* for recommended activities and frequency for standard BMPs. The *Technical Report Templates* are available online at www.sfwater.org/SMR.

BMP Maintenance Schedule


The BMP Maintenance Schedule lists maintenance activities and schedules. Projects can create a Maintenance Schedule using the template in the *Technical Report Templates* or they can provide a custom BMP Maintenance Schedule if necessary (e.g., for proprietary BMP systems such as vegetated roofs and rainwater harvesting systems). Refer to *Appendix A: BMP Fact Sheets* for recommended activities and frequency for standard BMPs. The *Technical Report Templates* are available online at www.sfwater.org/SMR.



Maintenance workers remove sediment from a sediment basin in a bioretention planter on Cesar Chavez St in San Francisco, Photo: Robin Scheswohl

9. Stormwater Control Plan Requirements

99



This green wall in San Francisco, CA is irrigated using captured stormwater. Photo: Rachel Kraai

Source Control Checklist

Projects are also required to implement source controls for all pollutant-generating activities and pollutant sources associated with the project. Everyday activities such as recycling, trash disposal, and vehicle and equipment washing generate pollutants such as trash, sediments, oil and grease, nutrients, pesticides, and metals, all of which can be mobilized by stormwater runoff. The Source Control Checklist, available for download with the *Technical Report Templates* lists each potential source of polluted runoff, associated pollutants of concern, and proposed source controls. Refer to the SMR *Appendix A: BMP Fact Sheets* for resources on required source control measures. The *Technical Report Templates* are available online at www.sfwater.org/SMR.

Calculation Spreadsheets or Modeling Output

The calculation spreadsheets or a modeling output should demonstrate that the SMR performance requirements have been met. Design teams should ensure that the information' in the spreadsheets is consistent with corresponding sections of the SCP. For accepted modeling outputs, refer to the *SFPUC Accepted Hydrologic Calculation Methods*, available online at <u>http://sfwater.org/SMR</u>.

Supporting Documentation

As appropriate, additional site-specific documentation can be submitted to support the stormwater management design and assumptions, such as proposed BMP proprietary product information (e.g. cut sheets and operations & maintenance documentation), relevant geotechnical report findings and/or infiltration testing results, and BMP specifications.


Construction Document Drawings (excerpts related to stormwater management)

Construction Documents must be included as reference material to ensure that BMPs are fully incorporated into the site design. Construction Document drawings should depict the existing and proposed conditions that are relevant to compliance with the SMR.

SCP Components for Multi-Phase Redevelopment Projects

Proponents of multi-phase, redevelopment projects must provide additional information beyond the components described for single-parcel projects. For these projects, the *Multi-Phase SCP Instructions* and *Project Information Form* (available at <u>http://sfwater.org/SMR</u>). Redevelopment and multi-phase projects offer the greatest opportunity for regional LID elements (i.e., stormwater facilities serving more than one parcel), such as constructed wetlands. The SFPUC and Port will work with project proponents who are proposing large projects to develop a comprehensive SCP that integrates stormwater management across multiple parcels.

9. Stormwater Control Plan Requirements #101



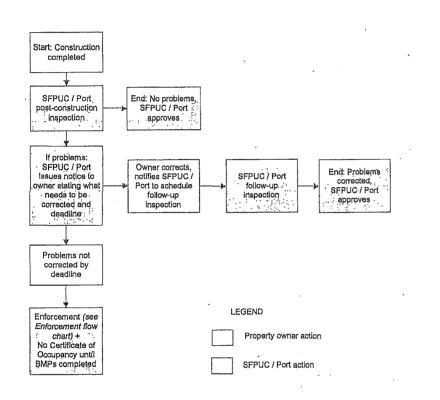
The San Francisco Public Utilities Commission and the Port of San Francisco require periodic inspections to ensure that BMPs are properly constructed and maintained and continue to provide effective stormwater management.

Once stormwater management facilities are incorporated into new development and redevelopment projects, the San Francisco Public Utilities Commission (SFPUC) and Port of San Francisco (Port) require periodic inspections to ensure that they are properly constructed and maintained and continue to provide effective stormwater management. Three types of inspections are required under this construction and maintenance verification program: SFPUC or Port construction inspection, annual self-certification inspections conducted by the property owner, Port tenant, or delegate thereof, and triannual inspections conducted by the SFPUC or the Port, depending on site jurisdiction. The SFPUC and the Port also inspect best management practices (BMPs) in response to complaints or emergencies. If maintenance requirements identified through inspections are not completed in accordance with the protocols described in this chapter, the SFPUC or the Port will take enforcement action.

Inspection and enforcement protocols described in this chapter apply to all projects required to submit a Stormwater Control Plan (SCP), that is, all projects creating and/ or replacing 5,000 square feet or more of impervious surface (in both combined and separate sewer areas).

9. Stormwater Control Plan Requirements

≡ i 0 3



Inspections

Post-construction inspections

The Port or the SFPUC will inspect stormwater BMPs upon completion of construction. Inspection staff will confirm that stormwater facilities are built in conformance with the Final SCP approved plans. If there are issues that require follow-up, the Port or the SFPUC will send the property owner or Port tenant a notice stating what corrective action needs to be taken and the timeframe for corrective action. The deadline will be between 24 hours and 30 days from the date of the notice, depending on the severity of the problem. The property owner or Port tenant is responsible for correcting these issues and scheduling a follow-up inspection by the Port or the SFPUC. If the issues are rectified by the time of the follow-up inspection, the Certificate of Occupancy will be issued. A diagram showing the post-construction inspection process is shown in Figure 11.

Figure 11. Post-construction inspections.

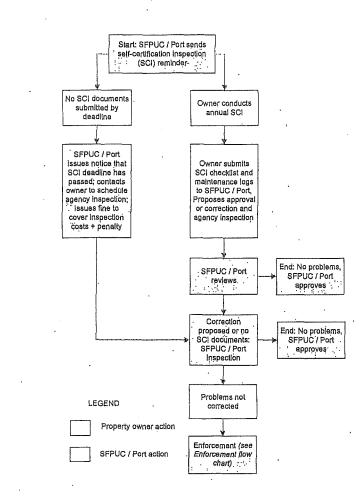
· · · · · · ·

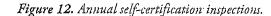
104 9. Stormwater Control Plan Requirements

Annual Self-Certification

After BMPs are successfully built, certified, and a Maintenance Agreement is recorded, the SFPUC will send annual self-certification inspection reminders to property owners at all sites with stormwater BMPs. The Port will send annual self-certification inspection reminders to Port tenants with stormwater BMP maintenance responsibilities as provided in lease agreements or comparable documents. These reminders include a submittal deadline and a blank Self-Certification Checklist and Instructions (also available online at http://sfwater.org/SMR). The property owner or Port tenant must perform the self-certification inspection and digitally submit the completed checklist for the prior year to the SFPUC or to the Port. With this submittal, the property owner or Port tenant must either propose approval or describe the maintenance to be performed if outstanding issues have not been resolved by the submittal date. The SFPUC or Port will either approve the submittal or contact the property owner or Port tenant to schedule an inspection. If an SFPUC or Port inspection is necessary; the property owner or Port tenant must be present and provide annual maintenance logs.

If a property owner or Port tenant does not submit self-certification documents when due, the SFPUC or Port will send a notice stating that the deadline has passed and contact the property owner or Port tenant to schedule an inspection. The property owner or Port tenant may be required to pay a penalty. A diagram showing the annual self-certification process is shown in Figure 12.





9. Stormwater Control Plan Requirements

≖ |05

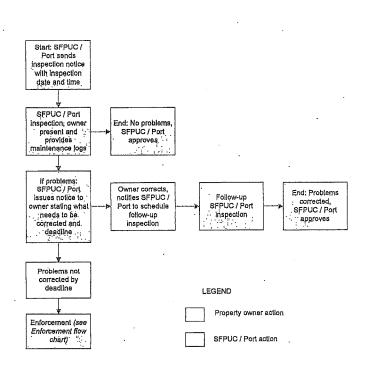


Figure 13. Tri-annual Port/SFPUC inspections.

106 # 9. Stormwater Control Plan Requirements

Tri-annual SFPUC / Port Inspections

Every third year, the SFPUC or the Port will inspect stormwater BMPs. Property owners of sites or Port tenants due for inspection will be sent notices that include a proposed inspection date and time, as well as a phone number to call if property owner needs to reschedule or Port tenant needs to reschedule. The property owner or Port tenant must be present and provide annual maintenance logs. If the inspection indicates that no maintenance issues require followup action, the annual certificate of compliance will be issued.

If there are issues that require follow-up, the SFPUC or Port will send the property owner or Port tenant a notice describing corrective action needed and when it must be completed. The deadline will be between 24 hours and 30 days from the date of the notice, depending on the severity of the problem. The property owner or Port tenant is responsible for correcting the issues and scheduling a follow-up inspection by the SFPUC or the Port within the time allotted. A diagram showing the tri-annual SFPUC or Port inspection process is shown in Figure 13.

Enforcement

For all three types of inspections, if the property owner or Port tenant is unresponsive or if maintenance issues are not corrected by prescribed deadlines, the SFPUC or the Port will take enforcement action. If enforcement is necessary, the SFPUC or the Port will issue a warning with a 15-day deadline for the property owner or Port tenant to take corrective action and schedule a followup inspection. The warning includes a penalty. If outstanding issues remain or if the owner or Port tenant is unresponsive, the SFPUC or the Port will issue a notice of violation and levy a fine in accordance with Article 4.1 of the San Francisco Public Works Code.

If the issues have not been corrected within 25 days, the SFPUC or the Port will perform the required work and bill the owner or Port tenant for cost of the work as well as the fine. If the owner or Port tenant does not pay the fine and the bill within 30 days, the SFPUC has the option initiate proceedings for a lien against the property and the Port has to option to pursue lease, license, or management agreement termination. A diagram showing the enforcement process is shown in Figure 14.

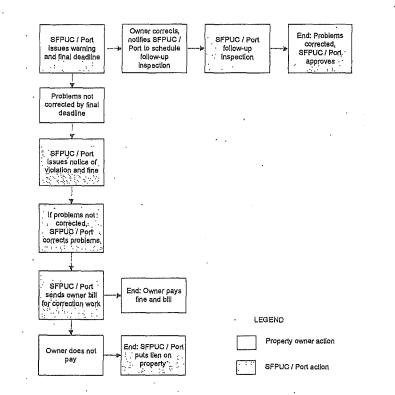


Figure 14. Enforcement.

9. Sto

9. Stormwater Control Plan Requirements =107



Regulatory References and Resources

San Francisco Ordinances, Regulatory, and Planning Documents

San Francisco Department of Building Inspection. 2010. "Green Building Ordinance." 25 June 2015. < http://sfdbi.org/green-building-ordinance.>

San Francisco Department of Public Works. 2015. "Sidewalk Landscaping Permits." <<u>http://www.sfdpw.org/index.aspx?page=1532</u>>

"San Francisco General Plan." 3 March 2015. < http://www.sf-planning.org/ftp/general_plan/>

San Francisco Planning Department. 2015. "San Francisco Green Roofs" <<u>http://www.sf-planning.org/index.aspx?page=3839</u>>

San Francisco Planning Department. 2014. "San Francisco Green Connections Plan." < <u>http://www.sf-planning.org/index.aspx?page=3002</u>>

San Francisco Planning Department. 2011. "Final Better Streets Plan." 3 March 2015. < http://www.sf-planning.org/ftp/BetterStreets/index.htm>

San Francisco Public Utilities Commission. 2016. "Ordinance No. 83-10" (Stornwater Management Ordinance). ____ 2016. < http://sfwater.org/SMR>

San Francisco Public Utilities Commission. 2015. "San Francisco Non-potable Water Program." 25 June 2015. <<u>http://sfwater.org/np</u>>

San Francisco Public Utilities Commission "Sewer System Improvement Program (SSIP)." 2 March 2015. <<u>http://www.sfwater.org/index.</u> aspx?page=116>

San Francisco Public Utilities Commission. 2015. "A Summary of San Francisco's Water, Sewer, and Stormwater Requirements." 31 August 2015. http://sfwater.org/modules/showdocument.aspx?documentid=4748>

San Francisco Public Utilities Commission. 2010. "San Francisco Sewer System Master Plan." 3 March 2015. <<u>http://216.119.104.145/modules/</u> showdocument.aspx?documentid=155>

Port-Specific Regulatory Guidance

Port of San Francisco. 2009. "The Port of San Francisco Waterfront Design and Access Element." 3 March 2015 <<u>http://www.sfport.com/index.</u> aspx?page=293>

Port of San Francisco. 2009. "The Port of San Francisco Waterfront Land Use Plan." 3 March 2015 <<u>http://www.sfport.com/index.aspx?page=294</u>> San Francisco Bay Conservation and Development Commission. 2007. "Shoreline Plants—A Landscape Guide for the San Francisco Bay." San Francisco Bay Conservation and Development Commission. 2005. "Shoreline Spaces—Public Access Design for San Francisco Bay."

9. References and Resources #109

San Francisco Bay Conservation and Development Commission. 1996, amended 2012. "San Francisco Bay Area Seaport Plan." 3 March 2015 <<u>http://</u>www.bcdc.ca.gov/pdf/seaport/seaport.pdf>

San Francisco Bay Conservation and Development Commission. 1975, amended 2012. "San Francisco Waterfront Special Area Plan." 31 August 2015 http://www.bcdc.ca.gov/pdf/sfwsap/SFWSAP Final 2012.pdf

Relevant Codes

California Building Standards Commission. "California Building Standards Code" (includes Building Codes and Green Building Standards Code). 31 August 2015. <<u>http://www.bsc.ca.gov/Home/Current2013Codes.aspx</u>>

Port of San Francisco Building Standards Code, including Building, Green, Mechanical, Electrical, and Plumbing Codes. 2013. http://sfport.com/Modules/ShowDocument.aspx?documentID=10307>

San Francisco Municipal Code, including Health, Public Works, Building, Green Building, and Plumbing Codes. 3 March 2015. <<u>http://www.amlegal.</u> com/library/ca/sanfrancisco.shtml>

San Francisco Green Building Code: <<u>http://www.sfenvironment.org/buildings-environments/green-building/policy-incentives-and-resources/</u> requirements/new-construction-and-major-renovations>

San Francisco Health Code Article 12C: <<u>http://www.sfwater.org/modules/showdocument.aspx?documentid=4782</u>>

San Francisco Health Code Article 22A: Analyzing Soils for Hazardous Waste (*Maher Ordinance*). 3 March 2015. <<u>http://www.amlegal.com/library/ca/</u> sfrancisco.shtml>

San Francisco Plumbing Code, Ordinance 137-05, Amendments to Section 306.2 and 1014.1. 2005. <<u>http://www.sfbos.org/ftp/uploadedfiles/</u> bdsupvrs/ordinances05/00137-05.pdf>

State and Federal Regulations

State Water Resources Control Board. 2013. "Water Quality Order No. 2013-0001-DWQ National Pollutant Discharge Elimination System (NPDES) General Permit No. CAS000004, Waste Discharge Requirements for Storm Water Discharges from Small Municipal Storm Sewer Systems (MS4s)." 31 August 2015. <<u>http://www.waterboards.ca.gov/board_decisions/adopted_orders/water_quality/2013/wqo2013_0001dwq.pdf</u>>

United States Environmental Protection Agency "Clean Water Act Section 402(p)." 31 August 2015 <<u>http://water.epa.gov/lawsregs/guidance/wetlands/</u> section402.cfm>

"2010 Integrated Report (Clean Water Act Section 303(d) List / 305(b) Report)." <<u>http://www.waterboards.ca.gov/water_issues/programs/tmdl/</u> integrated2010.shtml>

CEQA Resources

California Code of Regulations Title 14, Division 6, Chapter 3, Sections 15000-15387. 2014. "California Environmental Quality Act (CEQA) Statute and Guidelines." 31 August 2015. http://resources.ca.gov/ceqa/docs/2014 CEQA Statutes and Guidelines." 31 August 2015. http://resources.ca.gov/ceqa/docs/2014 CEQA Statutes and Guidelines."

California Office of Planning and Research "Environmental Checklist Form." 2 March 2015 < http://opr.ca.gov/docs/Inital Study Checklist Form.pdf>

Design References and Resources

Classic LID and GI Resources

Bay Area Stormwater Management Agencies Association (BASMAA). 2004. "Blueprint for a Clean Bay: Best Management Practices to Prevent Pollution from Construction-related Activities." Oakland: BASMAA.

Bay Area Stormwater Management Agencies Association (BASMAA). 1999. "Start at the Source: A Design Manual for Stormwater Quality Protection." Oakland: BASMAA.

California Stormwater Quality Association (CASQA). 2003. "California Stormwater Best Management Practice Handbook: New Development and Redevelopment." < <u>https://www.casqa.org/resources/bmp-handbooks</u>>

Dreiseitl, Herbert and Dieter Grau. 2009. Recent Waterscapes, 3rd ed. Basel: Birkhauser.

Dunne, Thomas and Luna B. Leopold. 1978. Water in Environmental Planning. San Francisco: W.H. Freeman.

Dunnett, Nigel and Noel Kingsbury. 2004, Revised 2008. Planting Green Roofs and Living Walls. Portland: Timber Press, Inc.

Third Party Certification Programs

Build It Green. 3 March 2015 <<u>http://www.builditgreen.org/</u>>

U.S. Green Building Council. 2006. LEED for New Construction Version 2.2. Washington, DC. < http://www.usgbc.org/>.

U.S. Green Building Council. 2013. LEED Reference Guide for Building Design and Construction, v4. Washington, DC. < http://www.usgbc.org/v4 >.

GI Design Inspiration

American Society of Landscape Architects. "Green Infrastructure:" 25 June 2015. < http://www.asla.org/ContentDetail.aspx?id=24076>

American Society of Landscape Architects. "Designing Our Future: Sustainable Landscapes." 25 June 2015. < <u>http://www.asla.org/sustainablelandscapes/</u> index.html>

9. References and Resources 🛛 🗰 🛙 🖛 🖛 🖛 🖬

San Francisco Stormwater Management Requirements and Design Guidelines

Center for Watershed Protection. 3 March 2015 <<u>http://www.cwp.org/</u>>

Echols, Stuart and Eliza Pennypacker. 2015. "Artful Rainwater Design." Washington, DC: Island Press.

Kirkwood, N. and K. Kennen. 2015. Phyto: Principles and Resources for Site Remediation and Landscape Design. Routledge: New York.

LivingRoofs.org. 25 June 2015. <<u>http://www.livingroofs.org/</u>>

Margolis, Liat and Alexander Robinson. 2007. Living Systems. Basel: Birkhauser.

Puget Sound Action Team and Washington State University Piece County Extension. 2005. Low Impact Development Technical Guidance Manual for Puget Sound.

Puget Sound Partnership. 2012. "2012 LID Technical Guidance Manual for Puget Sound." <<u>http://www.psp.wa.gov/LID_manual.php</u>>

U.S. Environmental Protection Agency, National Risk Management Research Laboratory: Office of Research and Development. 2000. Introduction to Phytoremediation. EPA/600/R-99/107.

U.S. Environmental Protection Agency. 2012. "Using Phytoremediation to Clean Up Sites." 28 July 2015. <<u>http://www.epa.gov/superfund/accomp/news/phyto.htm</u>>

Resources from Other Cities

Beatley, Timothy. 2000. Green Urbanism: Learning from European Cities. Washington, DC: Island Press.

City of Emeryville. 2005. "Stormwater SMR for Green, Dense Redevelopment."

Contra Costa Clean Water Program. 2012. "Stormwater C.3 Guidebook, 6th Edition." 3 March 2015 <<u>http://www.cccleanwater.org/stormwater-c-3-guidebook/</u>>

Contra Costa County Watershed Program. 3 March 2015 <<u>http://www.cccounty.us/344/County-Watershed-Program</u>>

Philadelphia Water. 2015. "Philadelphia Stormwater Management Guidance Manual, Version 3.0." 31 August 2015. <<u>http://www.pwdplanreview.org/</u> manual/introduction>

Portland Bureau of Environmental Services. 2014. "2014 Stormwater Management Manual (SWMM)." 3 March 2015 <<u>https://www.portlandoregon.gov/bes/64040</u>>

Portland Environmental Services. "Green Streets." 3 March 2015 < https://www.portlandoregon.gov/bes/44407>

Seattle Public Utilities. 2015. "Stormwater Management Plan." 31 August 2015 <<u>http://www.seattle.gov/util/Documents/Plans/</u> <u>StormwaterManagementPlan/index.htm</u>>.

Text and Image References

Albert Vecerka/Esto. 17 Sept 2015 < http://www.sidwell.edu/about_sfs/environmental-stewardship/green-buildings/ms-green-building/index.aspx>

Bloomberg [Getty Images]. 17 Sept 2015 < <u>http://www.cbc.ca/news/canada/british-columbia/water-restrictions-in-metro-vancouver-limit-sidewalk-</u> cleaning-1.3143766>

Chesapeake Bay Stormwater Training Partnership. 17 Sept 2015 < <u>http://chesapeakestormwater.net/events/webcast-ms4-implementers-and-the-bay-tmdl-industrial-stormwater/</u>>

Civil and Structural Engineering Magazine. 17 Sept 2015 < http://cenews.com/article/4820/project-case-study-out-of-sight-stormwater-treatment>

Contech. 17 Sept 2015 < http://www.conteches.com/Products/Stormwater-Management/Treatment/Filter-Media-Options>

Contech. 17 Sept 2015 < http://www.conteches.com/Products/Stormwater-Management/Treatment/Vortechs>

Cornell University. 17 Sept 2015 < http://pawprint.cornell.edu/?q=articles/2013/04/cornell-plantations-receives-landscape-architecture-award>

EnviroMet. 17 Sept 2015 < http://store.spill-kit.com/storm-drain-defender-rectangle-p100.aspx>

Inhabitat. 17 Sept 2015 < ">http://inhabitat.com/green-roofed-twitter-headquarters-in-san-francisco-also-has-a-yoga-studio/twitter-market-street-troy-holden-1/?extend=1>">http://inhabitat.com/green-roofed-twitter-headquarters-in-san-francisco-also-has-a-yoga-studio/twitter-market-street-troy-holden-1/?extend=1>">http://inhabitat.com/green-roofed-twitter-headquarters-in-san-francisco-also-has-a-yoga-studio/twitter-market-street-troy-holden-1/?extend=1>">http://inhabitat.com/green-roofed-twitter-headquarters-in-san-francisco-also-has-a-yoga-studio/twitter-market-street-troy-holden-1/?extend=1>">http://inhabitat.com/green-roofed-twitter-headquarters-in-san-francisco-also-has-a-yoga-studio/twitter-market-street-troy-holden-1/?extend=1>">http://inhabitat.com/green-roofed-twitter-headquarters-in-san-francisco-also-has-a-yoga-studio/twitter-market-street-troy-holden-1/?extend=1>">http://inhabitat.com/green-roofed-twitter-headquarters-in-san-francisco-also-has-a-yoga-studio/twitter-market-street-troy-holden-1/?extend=1>">http://inhabitat.com/green-roofed-twitter-headquarters-in-san-francisco-also-has-a-yoga-studio/twitter-market-street-troy-holden-1/?extend=1>">http://inhabitat.com/green-roofed-twitter-headquarters-in-san-francisco-also-has-a-yoga-studio/twitter-market-street-troy-holden-1/?extend=1>">http://inhabitat.com/green-roofed-twitter-headquarters-in-san-francisco-also-has-a-yoga-studio/twitter-market-street-troy-holden-1/?extend=1>">http://inhabitat.com/green-roofed-twitter-headquarters-in-san-francisco-also-has-a-yoga-studio/twitter-market-street-troy-holden-1">http://inhabitat.com/green-troy-holden-1

Inhabitat. 17 Sept 2015 < <u>http://inhabitat.com/qunli-stormwater-wetland-park-stores-rainwater-while-protecting-the-environment-from-urban-</u> <u>development/turenscape-qunli-stormwater-wetland-park-harbin-china-4/</u>></u>

James Lee [Flickr]. 17 Sept 2015 < https://www.revealnews.org/article-legacy/fines-could-leave-californians-high-and-drv/>

LA Stormwater Program. 17 Sept 2015 < http://www.lastormwater.org/green-la/proposition-o/imperial-highway-sunken-median/>

Lake George Association. 17 Sept 2015 < <u>http://www.lakegeorgeassociation.org/what-we-do/Lake-Saving-Projects/Stormwater-Management-Catch-Basins-and-Dry-Wells.asp</u>>

9. References and Resources #1

¤||3

Landers, Gary. 17 Sept 2015 < <u>http://archive.cincinnati.com/article/20110611/NEWS01/106120356/South-Fairmount-s-Lick-Run-may-flow-clear-anew</u>>

Landscape Drainage Solutions. 17 Sept 2015 < http://www.landscapedrainagesolutions.com/id117.html>

Minnesota Pollution Control Agency. 17 Sept 2015 < http://stormwater.pca.state.mn.us/index.php/Infiltration_trench>

National Weather Service. 3 March 2015 <<u>http://www.weather.gov/</u>>

Precast-Prestressed Concrete Institute. 17 Sept 2015 < <u>http://www.pci.org/project_resources/project_profiles/profile_pages/city_of_oshkosh_stormwater_detention_system/</u>>

Programmed Property Services. 17 Sept 2015 < <u>http://www.programmed.com.au/property-services-blog/the-little-known-benefits-of-constructed-wetlands/</u>>

Safety4Sea. 17 Sept 2015 < http://www.safety4sea.com/cosco-busan-oil-spill:-companies-agree-to-pay-\$44.4-million-for-san-francisco-6567>

Storm Water Solutions. 17 Sept 2015 < http://www.estormwater.com/taxonomy/term/146/all?page=5>

Stormwaterjess. 17 Sept 2015 < http://sustainablestormwater.org/page/7/>

Ten Eyck Landscape Arch. 17 Sept 2015 <<u>http://www.teneyckla.com/</u>>

Turenne, Jim. 17 Sept 2015 < <u>http://nesoil.com/images/haven.htm</u>>

Timmerman, Bill. 17 Sept 2015 < http://www.asla.org/sustainablelandscapes/sonoran.html>

Ward, Brent [The San Francisco Chronicle]. 17 Sept 2015 < <u>http://www.sfgate.com/green/article/SF-s-Mission-Creek-on-list-of-most-polluted-2309843.php</u>>


San Francisco Stormwater Management Requirements and Design Guidelines

· · ·

9. Refei

· ·

9. References and Resources #115



RO D



SAN FRANCISCO PLANNING DEPARTMENT

CEQA CATEGORICAL EXEMPTION FORM

PROJECT NAME: SFPUC Stormwater Manage	ement Ordinance Amendments
PROJECT LOCATION: San Francisco	· · · · · · · · · · · · · · · · · · ·
CASE NUMBER: 2015-012458ENV	
PROJECT TYPE: New Facility	Replacement Facility/Equipment
Repair/Maintenance/Upgrade	Other: Environmental Regulation
1. EXEMPTION CLASS Class 1: Existing Facilities	
Class 2: Replacement or Reconstruction	
Class 3: New Construction or Conversion of Sma	all Structures
Class 6: Information Collection	
Class 8: Actions by Regulatory Agencies for Protection	on of the Environment

2. CEQA Impacts

X Other:

For any box checked below, refer to the attached Environmental Evaluation Application with supporting analysis and documentation.

Air Quality: Would the project affect sensitive receptors (specifically schools, colleges, universities, day care facilities, hospitals, residential dwellings, or senior-care facilities)? Would project

construction or operations exceed air quality screening criteria using either the SFPUC Air Quality Screening Tool or CalEEMOD?

Noise: Would the project conflict with the applicable local Noise Ordinance?

Hazardous Materials: Would the project be located on a site included on any list compiled pursuant to Section 65962.5 of the Government Code, or impact an area with known hazardous materials such as a former gas station, auto repair, dry cleaners, heavy manufacturing use, or site with underground storage tanks? If the project site is suspected of containing hazardous materials, would the project involve 50 cubic yards or more of soil disturbance?

Soils Disturbance/Modification: Would the project result in soil disturbance greater than 2 feet below grade in an archeological sensitive area or 8 feet in a non-archeological sensitive area?

1

· · ·		
Slope/Geological Hazards: If located on slopes of 20% or greater, in a landslide or liquefaction zone,		
does the project involve excavation of 50 cubic yards of so footage expansion greater than 1,000 sq. ft. outside of the e	<u>^</u>	
Hydrology/Water Quality: Would the project cause floodi standards, result in on- or off-site erosion impacts, or othe	ing impacts, violate water quality	
Biology: Would the project have the potential to impact se critical habitat? Is the project consistent with the applicabl	ensitive species, rare plants or designated	
Visual: Is the project located within or adjacent to a design have the potential to impact scenic resources that are visib		
Transportation: Would project construction or operation l existing traffic patterns, transit operations, pedestrian and adequacy of nearby transit, pedestrian and/or bicycle facil	/or bicycle safety (hazards), or the	
Historical Resources: Is the project located on a site with	a known or potential historical resource?	
Other:		
3. CATEGORICAL EXEMPTION DETERMINATION		
Further Environmental Review Required.		
Notes:		
No Further Environmental Review Required. Project is cat	egorically evennt under CEOA	
	egoneany exchipt under ChQA.	
Timothy J. Johnston Dictionation of the state of the stat	9/17/15	
Planner's Signature	Date	
Timothy Johnston, CEQA Coordinate	or	
Name, Title		
Project Approval Action: Public Hearing		

Once signed and dated, this document constitutes a categorical exemption pursuant to CEQA Guidelines and Chapter 31 of the Administrative Code.

2



SAN FRANCISCO PLANNING DEPARTMENT

ENVIRONMENTAL EVALUATION APPLICATION COVER MEMO - PUBLIC PROJECTS ONLY

In accordance with Chapter 31 of the San Francisco Administrative Code, an appeal of an exemption determination can only be filed within 30 days of the project receiving the first approval action.

Please attach this memo along with all necessary materials to the Environmental Evaluation Application.

Project Address and/or Title:	SFPUC Stormwater Management Ordinance Amendment	
Funding Source (MTA only):		
Project Approval Action:	Ordinance Amendment approval would require public hearings (SFPUC-BOS).	
Will the approval action be taken at a noticed public hearing? VES* NO * If YES is checked, please see below.		

IF APPROVAL ACTION IS TAKEN AT A NOTICED PUBLIC HEARING, INCLUDE THE FOLLOWING CALENDAR LANGUAGE:

End of Calendar: <u>CEQA Appeal Rights under Chapter 31 of the San Francisco Administrative Code</u> If the Commission approves an action identified by an exemption or negative declaration as the Approval Action (as defined in S.F. Administrative Code Chapter 31, as amended, Board of Supervisors Ordinance Number 161-13), then the CEQA decision prepared in support of that Approval Action is thereafter subject to appeal within the time frame specified in S.F. Administrative Code Section 31.16. Typically, an appeal must be filed within 30 calendar days of the Approval Action. For information on filing an appeal under Chapter 31, contact the Clerk of the Board of Supervisors at City Hall, 1 Dr. Carlton B. Goodlett Place, Room 244, San Francisco, CA 94102, or call (415) 554-5184. If the Department's Environmental Review Officer has deemed a project to be exempt from further environmental review, an exemption determination has been prepared and can be obtained on-line at <u>http://sf-planning.org/index.aspx?page=3447</u>. Under CEQA, in a later court challenge, a litigant may be limited to raising only those issues previously raised at a hearing on the project or in written correspondence delivered to the Board of Supervisors, Planning Commission, Planning Department or other City board, commission or department at, or prior to, such hearing, or as part of the appeal hearing process on the CEQA decision.

Individual calendar items: This proposed action is the Approval Action as defined by S.F. Administrative Code Chapter 31.

THE FOLLOWING MATERIALS ARE INCLUDED:

2 sets of plans (11x17)

Project description

Photos of proposed work areas/project site

Necessary background reports (specified in EEA)

MTA only: Synchro data for lane reductions and traffic calming projects



San Francisco Water

Bureau of Environmental Management 525 Golden Gate Avenue, 6th Floor San Francisco, CA 94102 T (415) 934-5700 F (415).934-5750

September 8, 2015

Ms. Sarah B. Jones, Environmental Review Officer Environmental Planning Division San Francisco Planning Department 1650 Mission Street, 4th Floor San Francisco, CA 94103

> RE: Stormwater Management Ordinance Proposed Amendment CEQA Exemption Request

Dear Sarah:

The San Francisco Public Utilities Commission (SFPUC) requests review of the proposed amendment ("amendment" or "proposed amendment") to the Stormwater Management Ordinance (Article 4.2 of the San Francisco Public Works Code, adopted under Ordinance Number 83-10, Approved April 22, 2010) under the California Environmental Quality Act. The purposes of this letter are to (1) provide the Environmental Planning (EP) Division of the San Francisco Planning Department with a detailed description of the proposed Ordinance amendment, and (2) request EP concurrence that the proposed Ordinance amendment and subsequent updates to the Stormwater Management Requirements and Design Guidelines are categorically exempt under CEQA Section 15308, Class 8 (Actions by Regulatory Agencies for Protection of the Environment). Class 8 consists of actions taken by regulatory agencies, as authorized by state or local ordinance, to ensure the maintenance, restoration, enhancement, or protection of the environment where the regulatory process involves procedures for protection of the environment.

The following description demonstrates the proposed action would not result in adverse environmental effects, and provides support for our recommendation that the action (recommendation of adoption of the draft amendment by the SFPUC and approval of the draft amendment by the Board of Supervisors) is categorically exempt under CEQA.

Provided below is relevant background information regarding the purpose and need for the proposed amendment. Also below, environmental information regarding potential environmental effects, as well as CEQA compliance, is addressed.

Edwin M. Lee Mayor

Ann Moller Caen President

Francesca Vietor Vice President

> Vince Courtney Commissioner

> > Anson Moran Commissioner

Ike Kwon Commissioner

Harlan L. Kelly, Jr. General Manager



Ms. Sarah B. Jones, Environmental Review Officer Environmental Planning Division, San Francisco Planning Department Stormwater Management Ordinance Proposed Amendment CEQA Exemption Request September 8, 2015 Page 2

Background

In order to comply with the State Water Resources Control Board (SWRCB) National Pollutant Discharge Elimination System (NPDES) General Permit for Discharge of Stormwater from Small Municipal Storm Sewer Systems (areas served by separate storm sewers serving less than 100,000 people), the SFPUC developed a Stormwater Management Plan and Stormwater Design Guidelines. The majority of the City of San Francisco land area and population is served by a combined sewer system which collects both sanitary and stormwater flows. Less than 10% of the City's land area and population, including the Port of San Francisco, Hunters Point Shipyard, Mission Bay, Treasure Island, Candlestick Point, and areas that discharge to inland receiving waters such as Lake Merced are served by a municipal separate sewer system (MS4).

Ordinance 83-10, Requiring the Development and Maintenance of Stormwater Management Controls, specified the applicability of the Stormwater Design Guidelines to development projects disturbing 5,000 square foot of land area or more and required developments subject to the Ordinance prepare a Stormwater Control Plan for review and approval by the SFPUC or the Port of San Francisco depending upon the project site in question.

Under the delegation agreement between the Planning Department and the SFPUC Bureau of Environmental Management a Certificate of Determination of Exemption/Exclusion from Environmental Review (copy attached) was issued November 19, 2009 which determined the proposed Stormwater Design Guidelines and the proposed Ordinance were exempt from environmental review under CEQA Guidelines Section 15308. On December 2, 2009, Environmental Review Officer Bill Wycko concurred with the issuance of the Certificate of Determination.

Proposed Action

The intent of the Stormwater Management Ordinance is to reduce the volume of stormwater entering the City's Combined and Separate Sewer System and protect and enhance the water quality in the City and County of San Francisco's sewer system, stormwater collection system and of receiving waters pursuant to, and consistent with Federal and State laws, lawful standards and orders applicable to stormwater and urban runoff control, and the City's authority to manage and operate its drainage systems. Ms. Sarah B. Jones, Environmental Review Officer Environmental Planning Division, San Francisco Planning Department Stormwater Management Ordinance Proposed Amendment CEQA Exemption Request September 8, 2015 Page 3

As stated above, the Ordinance currently applies to development or redevelopment projects which disturb 5,000 square feet or more of land area.

The proposed amendment to the Ordinance (a copy of the draft amendment is attached) would include the following provisions:

- Establish definitions and regulatory controls of Large Development Projects (creation or replacement of 5,000 square feet or more of impervious surface) and Small Development Projects (creation or replacement of between 2,500 and 5,000 square feet of impervious surface)(projects which would create or replace less than 2,500 square feet of impervious surface would not be subject to the amended ordinance);
- Establish a definition for Post-Construction Stormwater Controls, technologies designed to reduce pollution in stormwater runoff, or reduce runoff rate or volume, through non-potable reuse, detention, retention, filtration, direct plant uptake, or infiltration;
- Establish requirements pertaining to the type, design, performance, sizing, and maintenance of Post-Construction Stormwater Controls under the San Francisco Stormwater Management Requirements and Design Guidelines (SMR).

The proposed action would also involve approval of the revised draft Stormwater Management Requirements and Design Guidelines (2015 Version, copy attached) by the SFPUC and the Port of San Francisco.

Schedule for Adoption of the Proposed Ordinance Amendment and SMR

The proposed Ordinance amendment and adoption of the SMR is scheduled for hearing before the SFPUC on September 22nd with a recommendation for approval by the Board of Supervisors.

ENVIRONMENTAL INFORMATION

The SFPUC recommends adoption of the proposed Ordinance amendment would not result in any adverse effects to aesthetics, air quality, biological resources, cultural resources, hazards or hazardous materials, noise, transportation or water quality. Ms. Sarah B. Jones, Environmental Review Officer Environmental Planning Division, San Francisco Planning Department Stormwater Management Ordinance Proposed Amendment CEQA Exemption Request September 8, 2015 Page 4

CEQA Compliance/Recommendation

The SFPUC recommends approval of the proposed amendment to Ordinance Number 83-10, the Stormwater Management Controls, and adoption of the draft San Francisco Stormwater Management Requirements and Design Guidelines by the SFPUC and the Port of San Francisco be classified as categorically exempt under CEQA Guidelines Section 15308, Class 8 (Actions by Regulatory Agencies for Protection of the Environment). Class 8 consists of actions taken by regulatory agencies, as authorized by state or local ordinance, to ensure the maintenance, restoration, enhancement, or protection of the environment where the regulatory process involves procedures for protection of the environment.

If you have any questions regarding the proposed action, please contact Barry Pearl, Senior Environmental Project Manager, at 415-551-4573.

Sincerely Irina F ev, AICP, Manager

Bureau of Environmental Management

Attachments:

Certificate of Determination of Exemption/Exclusion from Environmental Review, San Francisco Public Utilities Commission and Port of San Francisco Stormwater Design Guidelines and Stormwater Management Ordinance, Issued November 19, 2009 2015 Version, Draft San Francisco Stormwater Management Requirements and Design Guidelines Draft Ordinance Amendment Article 4.2, Sections 147 through 147.6 of the San Francisco Public Works Code, Final Draft [Date]

Sarah Minick, SFPUC Wastewater Enterprise Pauline Perkins, SFPUC Wastewater Enterprise John Roddy, Deputy City Attorney, Office of the City Attorney

Cc:

CERTIFICATION OF DETERMINATION OF EXEMPTION/EXCLUSION FROM ENVIRONMENTAL REVIEW

Project Title:	San Francisco Public Utilities Commission and Port of San Francisco Stormwater Design Guidelines and Stormwater Management Ordinance	
Location:	Various Locations	
City and County:	San Francisco, San Francisco County	

<u>Description of Nature and Purpose of Project</u>: The San Francisco Public Utilities Commission (SFPUC) and the Port of San Francisco (Port) have developed the *San Francisco Stormwater Design Guidelines* (*Guidelines*) to implement a stormwater management plan for projects that meet certain minimum thresholds described below. The SFPUC and the Port are required by the State Water Resources Control Board under the National Pollutant Discharge Elimination System (NPDES) General Permit for Discharge of Stormwater from Small Municipal Storm Sewer Systems to develop a Stormwater Management Plan for the areas of the City served by separate storm sewers, which consist of less than 10 percent of the City and serve less than 100,000 people.

The SFPUC and the Port have developed a draft Stormwater Management Ordinance that would amend the San Francisco Public Works Code by addition of Article 4.2, Sections 147 through 147.6. The Stormwater Management Ordinance would provide an administrative framework to ensure compliance with requirements established in the *Guidelines*.

An exemption determination was issued on June 12, 2009 related to implementation of the *Guidelines* only in those areas of the City currently served by separate storm sewer systems. (Areas of the City served by separate storm sewer systems include the Port of San Francisco, Hunters Point Shipyard, Mission Bay, Treasure Island, portions of Candlestick Point, and areas that discharge to inland receiving waters such as Lake Merced.) This exemption determination would amend and supersede the previously issued determination dated June 12, 2009 to require compliance with the *Guidelines* citywide.

Name of Project Applicant:

Wastewater Enterprise, Planning & Regulatory Compliance Division, Public Utilities Commission, City & County of San Francisco Port of San Francisco, Planning Division

EXEMPT STATUS:

- X Categorical Exemption (State Guidelines, Section 15300-15329; Public Resources Code, Section 21084). State Class Number: 15308.
- Declared Emergency Exclusion (State Guidelines, Section 15269(a); Public Resources Code Section 21172).
- Emergency Project Exclusion (State Guidelines, Section 15269(b) and (c); Public Resources Code, Section 21080 (b) (2) and (4).
- _____ Feasibility or Planning Study (State Guidelines, Section 15262; Public Resources Code, Section 21102).
- General Rule Exclusion (State Guidelines, Section 15061 (b) (3)).
- Ministerial Exclusion (State Guidelines, Section 15268; Public Resources Code, Section 21080 (b) (1)).
- _____ Non-Physical Exclusion (State Guidelines, Section 15061 (b) (1) and 15378; Public Resources Code, § 21060.5). Ongoing Project, approved prior to November 23, 1970 (State Guidelines, Section 15261).
- Rates, Tolls, Fares and Charges (State Guidelines, Section 15273; Public Resources Code, Section 21080 (b)(8)).
- Specified Mass Transit Projects (State Guidelines, Section 15275; Public Resources Code, § 21080 (b)(11-14)).
- Other Exclusion (Specify):

REMARKS:

New construction and redevelopment projects disturbing 5,000 square feet (SF) or more of the ground surface would be subject to the Stormwater Management Ordinance and would be required to comply with the performance measures and maintenance responsibilities specified in the proposed *Guidelines* in order to protect the quality of receiving waters and to optimize the performance of combined sewer and separate stormwater systems. Activities that disturb the ground surface include, but are not limited to, the construction, modification, conversion, or alteration of any building or structure and associated grading, filling, excavation, change in the existing topography, and the addition or replacement of impervious surface.

Regulatory Requirements

Section 402(p) of the federal Clean Water Act established a two-phased plan to regulate polluted stormwater runoff under the National Pollutant Discharge Elimination System (NPDES) for municipal separate storm sewer systems (MS4s). Phase I permits applied to systems serving populations of 100,000 people or more, while Phase II permits applied to systems serving populations less than 100,000 people. Because the areas of the City served by separate storm sewer systems represent less than 100,000 people, the Phase II regulations applied to the San Francisco Public Utilities Commission and to the Port of San Francisco, which hold NPDES permits for the systems they operate and maintain. To comply with the NPDES Phase II regulations, permit holders must develop and implement Stormwater Management Plans (SWMPs) to reduce pollution in stormwater runoff in MS4 areas. The General Permit for Discharge of Stormwater from Small MS4 areas requires permit holders to implement four measures for post-construction stormwater management in new and redevelopment areas served by separate sewers:

- 1. Develop, implement and enforce a program to address stormwater runoff from new and redevelopment projects to ensure that controls are in place to prevent or minimize water quality impacts;
- Develop and implement stormwater management strategies, including a combination of structural 2. and/or non-structural best management practices (BMPs) appropriate for the community;
- З. Use an ordinance or other regulatory mechanism to control post-construction runoff from new and redevelopment projects to the extent allowable under the law; and
- 4. Ensure the adequate long-term operation and maintenance of BMPs.

The City discharges effluent from the combined system under NPDES permits issued by the San Francisco Bay Regional Water Ouality Control Board and the USEPA. Under the permits, the City must maximize use of the collection system for storage of wet weather flows and must optimize the operation of its system to minimize combined sewer discharges and to maximize pollutant removal during all wet weather conditions. The Stormwater Management Ordinance and the Stormwater Design Guidelines will assist the SFPUC in achieving compliance with those requirements.

Stormwater Management Ordinance

To ensure that project applications adhere to all requirements in the Guidelines, a Stormwater Management Ordinance has been drafted for adoption by the Board of Supervisors that would amend the Public Works Code to incorporate the proposed stormwater management controls. Addition of Article 4.2, Sections 147 through 147.6 to the San Francisco Public Works Code would require development and maintenance of stormwater management controls for specified activities throughout the City. Project applicants subject to the Stormwater Management Ordinance would be required to complete a Stormwater Control Plan (SCP)that would be reviewed and approved by the SFPUC or Port, depending upon project location. Under the Guidelines, projects subject to stormwater requirements of Chapter 13C of the San Francisco Building Code that are not also subject to the Stormwater Management Ordinance must meet the performance requirements set forth in the Guidelines, but need not submit a Stormwater Control Plan.

Green Building Ordinance

The Green Building Ordinance (GBO) (SF Building Code Chapter 13C, Ordinance Number 180-08, Approved August 4, 2008) also mandates compliance with the Guidelines for the following types of projects:

Midsize Residential 5+ units & < 75' (height to highest occupied floor)

High-Rise Residential 5+ units & > or = 75' (height to highest occupied floor)

New Mid-Size Commercial Office New Large Commercial Office Buildings of a B Occupancy (>5,000 square feet (SF) and <25,000 SF)

Buildings of a B Occupancy (>25,000 SF)

All projects that trigger either the Stormwater Management Ordinance thresholds or the thresholds in Chapter 13C of the San Francisco Building Code would be required to meet the stormwater management performance measures set forth in the proposed Guidelines.

On January 28, 2008, the Environmental Review Officer of the San Francisco Planning Department determined the Green Building Ordinance, which includes stormwater management requirements, was exempt from environmental review under Section 15308, Class 8 of the California Environmental Quality Act (Actions by Regulatory Agencies for Protection of the Environment).

San Francisco Stormwater Design Guidelines

The stormwater performance measures applicable to areas served by separate storm sewers under Port jurisdiction would require capture and treatment of: (a) The flow of stormwater runoff from a rain event equal to or at least 0.2 inch per hour intensity; or (b) Eighty percent or more of the annual stormwater runoff volume determined from design rainfall capture curves for San Francisco. The maximum drawn-down time for stormwater captured during a rain event is 48 hours.

In areas served by separate storm sewers under SFPUC jurisdiction, applicants subject to the *Guidelines* would be required to capture and treat rainfall from a ³/₄-inch design storm employing acceptable BMPs. The maximum drawn-down time for stormwater captured during a rain event would be 48 hours. This performance measure is based on The Leadership in Energy and Environmental Design (LEED) Sustainable Sites Credit 6.2, entitled "Stormwater Design: Quality Control". The ³/₄-inch rainfall depth is the LEED-based performance measure applicable to semi-arid watersheds, such as those in San Francisco.

While the stormwater systems for the Hunters Point Shipyard, Mission Bay and Treasure Island are currently operated by noncity entities and are not under the City's jurisdiction, these projects would eventually be transferred to the City and would therefore be developed in accordance with the requirements of the GBO, the Stormwater Management Ordinance, and the proposed *Guidelines*.

In areas served by the combined sewer system under SFPUC jurisdiction, applicants subject to the Stormwater Management Ordinance would be required to meet Leadership in Energy and Environmental Design (LEED) Sustainable Sites Credit 6.1, entitled "Stormwater Design: Quantity Control".

The proposed *Guidelines* identify appropriate BMPs and treatment control options (infiltration, detention, biofiltration, and retention) based upon the proposed land use, site design goals, and the anticipated type of pollutant (metals, sediments, trash, oil and grease, organics, and nutrients). The *Guidelines* also provide technical tools to assist project applicants in achieving compliance.

CEQA State Guidelines Section 15308, or Class 8, (Actions by Regulatory Agencies for Protection of the Environment), provides an exemption from environmental review for actions taken by regulatory agencies, as authorized by state or local ordinance, to assure the maintenance, restoration, enhancement, or protection of the environment, where the regulatory process involves procedures for protection of the environment. Therefore, adoption and implementation of the proposed Stormwater Management Ordinance and *San Francisco Stormwater Design Guidelines*, are exempt from environmental review under Class 8.

Contact Person: Sarah Minick, Utility Analyst

Telephone: (415) 551-4868

Date of Determination:

November 19, 2009

Date

 Bill Wycko, SF Planning Department, MEA, ERO Sarah Minick, SFPUC Wastewater Enterprise
 Barry Pearl, SFPUC Bureau of Environmental Management
 Jon Loiacono, SFPUC Wastewater Enterprise
 Marla Jurosek, SFPUC Wastewater Enterprise
 John Mundy, Port of San Francisco
 John Roddy, Deputy City Attorney, Office of the City Attorney
 Sue Hestor, Esq.
 Exemption/Exclusion File I do hereby certify that the above determination has been made pursuant to State and local requirements.

Irina P. Tohey, ASCP, Manager Bureau of Bovironmental Management San Francisco Public Utilities Commission

PUBLIC UTILITIES COMMISSION

City and County of San Francisco

RESOLUTION NO. 15-0237

WHEREAS, urban stormwater runoff is a significant contributor of pollution to the San Francisco Bay and Pacific Ocean; and

WHEREAS, the Federal Clean Water Act and a National Pollution Discharge Elimination System (NPDES) Permit issued by the State of California require the City and County of San Francisco to administer a Stormwater Management Program to reduce pollution in stormwater runoff in San Francisco's municipal separate storm sewer systems; and

WHEREAS, developing and administering a stormwater management program to reduce the volume and rate of stormwater runoff delivered to the combined sewer areas of San Francisco will enhance compliance with NPDES permits issued by the State of California and USEPA for combined sewer discharges; and

WHEREAS, the San Francisco Public Utilities Commission (SFPUC) Wastewater Enterprise and the Port of San Francisco (Port) have been charged with developing and implementing a stormwater management program that fulfills state and federal requirements for regulation of post-construction stormwater runoff control and provides the means to enforce the requirements of the program; and

WHEREAS, Port and SFPUC staff have developed the San Francisco Stormwater Management Requirements and Design Guidelines (SMR), which define regulatory thresholds and requirements for development projects and offer San Francisco-specific approaches for stormwater management, including Low Impact Design (LID) and green infrastructure solutions; and

WHEREAS, the SFPUC conducted public outreach in support of the development of the SMR and incorporated input from community and technical stakeholders into the final SMR document; and

WHEREAS, the SMR are designed to work within the context of existing San Francisco regulations and policies, and are consistent with the City's Building Code and Planning Code requirements; and

WHEREAS, the 2010 Stormwater Management Ordinance establishes an administrative framework to ensure compliance with requirements established in the SMR; and

WHEREAS, the proposed amendments to the SMO clarify and streamline the ordinance for users and ensure compliance with requirements put forward in the NPDES General Permit No. CAS000004; and

WHEREAS, the Commission is authorized to adopt regulations for matters under its jurisdiction, in accordance with Charter sections 4.104(a)(1) and 8B.121(a); and

WHEREAS, The Planning Department has determined that the actions contemplated in this resolution are in compliance with the California Environmental Quality Act (California Public Resources Code sections 21000 et seq.). Said determination is on file with the Secretary of the Commission in File No. 2015-012458ENV and is incorporated herein by reference, now, therefore, be it

RESOLVED, That the Commission hereby recommends the referral of amendments to the Stormwater Management Ordinance to the San Francisco Board of Supervisors for adoption and incorporation into the San Francisco Public Works Code.

I hereby certify that the foregoing resolution was adopted by the Public Utilities Commission at its meeting of November 10, 2015.

lonna Bood Secretary, Public Utilities Commission

PUBLIC UTILITIES COMMISSION

City and County of San Francisco

RESOLUTION NO. 10-0008

WHEREAS, urban stormwater runoff is a significant contributor of pollution to the San Francisco Bay and Pacific Ocean; and

WHEREAS, the Federal Clean Water Act and a State of California National Pollution Discharge Elimination System (NPDES) Permit require the City and County of San Francisco to administer a Stormwater Management Program to reduce pollution in stormwater runoff in San Francisco's municipal separate storm sewer systems; and

WHEREAS, developing and administering a Stormwater Management Program to reduce the volume and rate of stormwater runoff delivered to the combined sewer areas of San Francisco will enhance compliance with NPDES permits issued by the State of California and USEPA for combined sewer discharges; and

WHEREAS, the San Francisco Public Utilities Commission (SFPUC) Wastewater Enterprise and the Port of San Francisco (Port) have been charged with developing and implementing a stormwater management program that fulfills state and federal requirements for regulation of post-construction stormwater runoff control and provides the means to enforce the requirements of the program; and

WHEREAS, Port and SFPUC staff have developed the San Francisco Stormwater Design Guidelines (Guidelines), which define regulatory thresholds and requirements for development projects and offer San Francisco-specific approaches for stormwater management, including Low Impact Design (LID) solutions; and

WHEREAS, the SFPUC and the Port conducted an extensive community planning and public outreach effort in support of Guidelines development and incorporated input from community and technical stakeholders into the final Guidelines document; and

WHEREAS, the Guidelines require the use of LID wherever feasible and are therefore consistent with Mayor Gavin Newsom's policy goals to promote greening and sustainable development in San Francisco; and

WHEREAS, the Guidelines are designed to work within the context of existing San Francisco regulations and policies, and are consistent with the City's Building Code and Planning Code requirements;

WHEREAS, the proposed Stormwater Ordinance establishes an administrative framework to ensure compliance with requirements established in the Guidelines; and

WHEREAS, the Commission is authorized to adopt regulations for matters under its jurisdiction, in accordance with Charter sections 4.104(a)(1) and 8B.121(a); and

WHEREAS, as required by San Francisco Charter Section 4.104(a)(1), on November 25, 2009, the SFPUC provided public notice of the SFPUC public hearing on the proposed Guidelines; and

WHEREAS, on December 2, 2009 the Planning Department determined that the actions contemplated in this resolution were exempt from the California Environmental Quality Act ("CEQA") as a Class 8 categorical exemption under CEQA Guidelines Section 15308 as described in the determination contained in the SFPUC files for this matter, now, therefore, be it

RESOLVED, That the Commission, pursuant to its Charter authority to adopt rules and regulations, hereby adopts the San Francisco Stormwater Design Guidelines; and be it

FURTHER RESOLVED, That the Commission authorizes and directs the General Manager of the SFPUC to submit the Stormwater Management Ordinance to the San Francisco Board of Supervisors for consideration and adoption, as an amendment of the San Francisco Public Works Code.

I hereby certify that the foregoing resolution was adopted by the Public Utilities Commission at its meeting of ______ January 12, 2010

Secretary, Public Utilities Commission

FILE NO. 100102

ORDINANCE NO.

83-10

[Requiring the Development and Maintenance of Stormwater Management Controls]

Ordinance amending the San Francisco Public Works Code by repealing Article 4.2, sections 140 – 149.4, and adding Article 4.2, sections 147 – 147.6, requiring the development and maintenance of stormwater management controls for specified activities that disturb 5,000 square feet or more of the ground surface, and are subject to building, planning and subdivision approvals.

Note:

Additions are <u>single-underline italics Times New Roman</u>; deletions are <u>strikethrough italics Times New Roman</u>. Board amendment additions are <u>double underlined</u>. Board amendment deletions are <u>strikethrough normal</u>.

Be it ordained by the People of the City and County of San Francisco:

Section 1. Environmental Findings. The Planning Department has determined that the actions contemplated in this Ordinance are in compliance with the California Environmental Quality Act (California Public Resources Code sections 21000 et seq.). Said determination is on file with the Clerk of the Board of Supervisors in File No. <u>100102</u> and is incorporated herein by reference.

Section 2. The San Francisco Public Works Code is hereby amended by repealing Sections 140 – 149.4 of Article 4.2.

Section 3. The San Francisco Public Works Code is hereby amended by adding Sections 147 – 147.6, to Article 4.2, to read as follows:

Article 4.2. SEWER SYSTEM MANAGEMENT.

Section 147. Stormwater Management

(a) The intent of Sections 147 – 147.6 is to protect and enhance the water quality in the City and County of San Francisco's sewer system, stormwater collection system and receiving

Mayor Newsom, Supervisor Maxwell , Dufty, Mirkarimi BOARD OF SUPERVISORS waters pursuant to, and consistent with Federal and State laws, lawful standards and orders applicable to stormwater and urban runoff control, and the City's authority to manage and operate its drainage systems.

(b) Urban runoff is a significant cause of pollution throughout California. Pollutants of concern found in urban runoff include sediments, non-sediment solids, nutrients, pathogens, oxygen-demanding substances, petroleum hydrocarbons, heavy metals, floatables, polycyclic aromatic hydrocarbons (PAHs), trash, and pesticides and herbicides.

(c) During urban development, two important changes occur. First, where no urban development has previously occurred, natural vegetated pervious ground cover is converted to impervious surfaces such as paved highways, streets, rooftops, and parking lots. Natural vegetated soil can both absorb rainwater and remove pollutants, providing a very effective purification process. Because pavement and concrete can neither absorb water nor remove pollutants, the natural purification characteristics of the land are lost. Second, urban development creates new pollutant sources, including vehicle emissions, vehicle maintenance wastes, pesticides, household hazardous wastes, pet wastes, trash, and other contaminants that can be washed into the City's stormwater collection systems.

(d) A high percentage of impervious area correlates to a higher rate of stormwater runoff, which generates greater pollutant loadings to the stormwater collection system, resulting in turbid water, nutrient enrichment, bacterial contamination, toxic compounds, temperature increases, and increases of trash or debris.

(e) When water quality impacts are considered during the planning stages of a project, new development and redevelopment projects can more efficiently incorporate measures to protect water quality.

Mayor Newsom, Supervisor Maxwell BOARD OF SUPERVISORS

(f) Sections 147 – 147.6 protect the health, safety and general welfare of the City's residents by:

(1) minimizing increases in pollution caused by stormwater runoff from development that would otherwise degrade local water quality;

(3) controlling the discharge to the City's sewer and drainage systems from spills, dumping or disposal of pollutants; and

(4) reducing stormwater run-off rates, volume, and nonpoint source pollution whenever possible, through stormwater management controls, and ensuring that these management controls are safe and properly maintained.

Section 147.1. Definitions.

In addition to the definitions provided in section 119 of Article 4.1 of this Code, the following definitions shall apply:

(a) Best management practices or "BMPs." Structural devices, measures, or programs used to reduce pollution in stormwater runoff. BMPs manage the quantity and improve the quality of stormwater runoff in accordance with the Guidelines and applicable state and federal regulatory requirements.

(b) Department. The San Francisco Public Utilities Commission. With regard to stormwater management in areas of the City under the jurisdiction of the Port Commission,"Department" means the San Francisco Port Commission until the Port Commission adopts its own standards and procedures.

(c) Development Project. Any activity disturbing 5,000 square feet or more of the ground surface, measured cumulatively from the effective date of this Article. Activities that disturb the ground surface include, but are not limited to, the construction, modification, conversion, or alteration of any building or structure and associated grading, filling,

excavation, change in the existing topography, and the addition or replacement of impervious surface. All sidewalks, parking, driveways, and landscaped and irrigated areas constructed in conjunction with the Development Project are included in the project area. Development Projects do not include interior remodeling projects, maintenance activities such as top-layer grinding, repaving, and re-roofing, or modifications, conversions or alterations of buildings or structures that does not increase the ground surface footprint of the building or structure.

(d) Development runoff requirements. The performance standards set forth in the Guidelines to address both the construction and post-construction phase impacts of new Development Projects on stormwater quality.

(e) General Manager. The General Manager of the Public Utilities Commission of the City, or a designated representative of the General Manager. With regard to stormwater management in areas of the City under the jurisdiction of the Port Commission, the Executive Director of the San Francisco Port Commission or a designated representative of the Executive Director shall have the same authority under this Article as the General Manager until the Port Commission adopts it own standards and procedures regarding stormwater management in all areas under Port Commission jurisdiction.

(f) Guidelines. The Stormwater Design Guidelines adopted by the San Francisco Public Utilities Commission or the San Francisco Port Commission. The Guidelines contain requirements pertaining to the type, design, sizing, and maintenance of post-construction stormwater BMPs.

(g) Low Impact Design (LID). A stormwater management approach that promotes the use of ecological and landscape-based systems that mimic pre-development drainage patterns and hydrologic processes by increasing retention, detention, infiltration, and treatment of stormwater at its source.

Mayor Newsom, Supervisor Maxwell BOARD OF SUPERVISORS

(h) Non-Stormwater Discharge. Any discharge to the City's Stormwater Collection System that is not composed entirely of Stormwater.

(i) Pollutant. Any substance listed in sec. 119(aa) of Article 4.1 of the Public Works Code or any substance described as a pollutant in the Guidelines.

(j) Separate Stormwater/sewer System. Stormwater and sanitary sewage collection facilities that convey, treat and discharge stormwater and sewage in separated catchbasins, pipelines, treatment facilities, outfalls, and other facilities, and do not combine stormwater and sewage in the same facilities.

(k) Stormwater. Water that originates from atmospheric moisture (rainfall or snowfall) and that falls onto land, water or other surfaces.

(I) Stormwater Collection System. All City facilities operated by the San Francisco Public Utilities Commission or the Port of San Francisco for collecting, transporting, treating and disposing of stormwater. For purposes of this Article, the Stormwater Collection System includes facilities owned and operated by public entities other than the City, where such facilities direct stormwater into the Stormwater Collection System and are subject to the jurisdiction of the San Francisco Public Utilities Commission or the Port of San Francisco as defined by law, contract, or interjurisdictional agreement.

(m) Stormwater Control. A device designed to remove pollution in stormwater runoff through detention, retention, filtration, direct plant uptake, or infiltration.

(n) Stormwater Control Plan. A plan that meets all applicable criteria, performance standards and other requirements contained in this Article and the Guidelines.

Section 147.2. Stormwater Control Plan

(a) Development Projects. Every application for a Development Project , including, but not limited to, a building or encroachment permit conditional use permit, variance, site permit,

or design review, shall be accompanied by a Stormwater Control Plan that meets the stormwater control criteria provided by the Guidelines. No City department shall approve or issue a conditional use permit, variance, site permit, design review approval, building or encroachment permit unless and until a Stormwater Control Plan developed in accordance with this Article and the Guidelines has been approved by the General Manager. All projects subject to the stormwater management requirements of Chapter 13C of the San Francisco Building Code shall comply with the requirements of the Guidelines.

(b) Subdivision Approvals.

(1) Parcel Map or Tentative Subdivision Map Conditions. The Director of Public Works shall not approve a tentative subdivision map or a parcel map for any property unless a condition is imposed requiring compliance with all applicable Stormwater Control Plans to serve the potential uses of the property covered by the parcel map or tentative subdivision map, as may be further specified in the provisions of this Article or the Guidelines.

(2) Subdivision Regulations. The Director of Public Works shall adopt regulations as necessary, consistent with and in furtherance of this Article, to ensure that all subdividers of property subject to the provisions of this ordinance provide a Stormwater Control Plan in compliance with this Article and the Guidelines.

(3) Final Maps. The Director of Public Works shall not endorse and file a final map for property within the boundaries of the City and County of San Francisco without first determining whether:

(A) The subdivider has complied with the conditions imposed on the tentative subdivision map or parcel map, pursuant to this Article and the Guidelines; and

(B) For any such conditions not fully satisfied prior to the recordation of the final map, the subdivider has signed a certificate of agreement and/or improvement agreement, to ensure compliance with such conditions.

(4) This Subsection (b) shall not apply to tentative subdivision maps or parcel maps submitted solely for the purposes of condominium conversion, as defined in San Francisco Subdivision Code Section 1308(d).

Sec. 147.3. Limitations and Prohibited Discharges.

(a) The establishment, use, maintenance or continuation of any unauthorized drainage connections to the Stormwater Collection System is prohibited.

(b) The discharge of Pollutants and Non-stormwater Discharges into the stormwater collection facilities located in the Separate Stormwater/sewer System portions of the Stormwater Collection System is prohibited, except as provided in this section.

(c) The following discharges are exempt from the prohibitions set forth subsection (b) above if the Regional Water Quality Control Board approves the exempted category under section C. 11. of the City's NPDES permit: uncontaminated pumped groundwater, foundation drains, water from crawl space pumps, footing drains, air conditioning condensate, irrigation water, landscape irrigation, lawn or garden watering, planned and unplanned discharges from potable water sources, water line and hydrant flushing, individual residential car washing, discharges or flows from emergency fire fighting activities, dechlorinated swimming pool discharges.

Section 147.4. Compliance with Maintenance and Inspection Requirements.

(a) All Stormwater Controls shall be maintained according to the Guidelines and the operation and maintenance plan included in the approved Stormwater Control Plan. The person(s) or organization(s) responsible for maintenance shall be designated in the plan.

Those persons responsible for maintenance shall inspect the Stormwater Controls at least annually and shall maintain the Stormwater Controls as required by the Guidelines and described in the Stormwater Control Plan.

(b) Operation and Maintenance Inspection and Certificates. Every person who owns, leases or operates any Stormwater Control or Controls must provide annual self-certification for inspection and maintenance, as set forth in the Guidelines.

(c) The General Manager may perform routine or scheduled inspections, as may be deemed necessary in the General Manager's sole discretion to carry out the intent of this Article and the Guidelines, including, but not limited to, random sampling or sampling in areas with evidence of Stormwater contamination, evidence of the discharge of Non-stormwater to the Stormwater Collection System, or similar activities.

(d) Authority to Sample and Establish Sampling Devices. The General Manager may require any person discharging Stormwater to the Stormwater Collection System to provide devices or locations necessary to conduct sampling or metering operations.

(e) Notification of Spills. All persons in charge of the Stormwater Controls shall provide immediate notification to the General Manager of any suspected, confirmed or unconfirmed release of pollutants creating a risk of non-stormwater discharge into the Stormwater Collection System. Such persons shall take all necessary steps to ensure the detection and containment and clean up of such release. This notification requirement is in addition to and not in lieu of other required notifications.

21 22

23

24

25

1

2

3

4

5

6

7

8

9

10

11

12

13

14

15

16

17

18

19

20

(f) Requirement to Test or Monitor. The General Manager may require that any person responsible for Stormwater Controls undertake such monitoring activities or analysis and furnish such reports as the General Manager may specify.

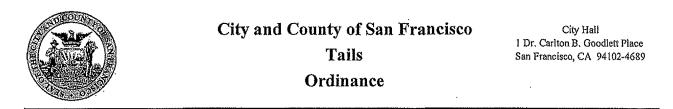
Section 147.5 Enforcement and Cost Reimbursement.

Any violation of this Article may be enforced by the General Manager pursuant to section 132 of Article 4.1 of the Public Works Code. Persons violating any provision of this Article, the Guidelines, or department regulations may be subject to penalties and abatement in accordance with the Guidelines and sections 133 and 134 of Article 4.1 of the Public Works Code.

Section 147.6 Severability

If any section, subsection, subdivision, paragraph, sentence, clause, or phrase of this Article, is for any reason held to be unconstitutional, invalid or ineffective by any court of competent jurisdiction, such decision shall not affect the validity or effectiveness of the remaining portions of this Article. The Board of Supervisors declares that it would have passed each section, subsection, subdivision, paragraph, sentence, clause, or phrase of this Article irrespective of the fact that any one or more sections, subsections, subdivisions, paragraphs, sentences, clauses, or phrases could be declared unconstitutional, invalid or ineffective.

APPROVED AS TO FORM: DENNIS & HERRERANCIN Attorney By: JOHN RODDY Deputy City Attorney



File Number: 100102

Date Passed: April 13, 2010

Ordinance amending the San Francisco Public Works Code by repealing Article 4.2, Sections 140 - 149.4, and adding Article 4.2, Sections 147 - 147.6, requiring the development and maintenance of stormwater management controls for specified activities that disturb 5,000 square feet or more of the ground surface, and are subject to building, planning and subdivision approvals.

April 06, 2010 Board of Supervisors - PASSED, ON FIRST READING

Ayes: 10 - Avalos, Campos, Chiu, Chu, Daly, Dufty, Elsbernd, Mar, Maxwell and Mirkarimi Excused: 1 - Alioto-Pier

April 13, 2010 Board of Supervisors - FINALLY PASSED

Ayes: 11 - Alioto-Pier, Avalos, Campos, Chiu, Chu, Daly, Dufty, Elsbernd, Mar, Maxwell and Mirkarimi

File No. 100102

I hereby certify that the foregoing Ordinance was FINALLY PASSED on 4/13/2010 by the Board of Supervisors of the City and County of San Francisco.

in Newsom ayor G

A-2-Cal SD

Angela Calvillo Clerk of the Board

Date Approved

BOARD of SUPERVISORS



City Hall Dr. Carlton B. Goodlett Place, Room 244 San Francisco 94102-4689 Tel. No. 554-5184 Fax No. 554-5163 TDD/TTY No. 554-5227

March 1, 2016

File No. 160155

Sarah Jones Environmental Review Officer Planning Department 1650 Mission Street, Ste. 400 San Francisco, CA 94103

Dear Ms. Jones:

On February 23, 2016, Supervisor Wiener introduced the following proposed legislation:

File No. 160155

Ordinance amending the Public Works Code to incorporate changes to ensure consistency and compliance with California's municipal stormwater permit requirements; to revise application of the requirements from projects disturbing 5,000 square feet of ground surface area to projects that include construction or remodeling of 5,000 square feet of impervious surface area; and affirming the Planning Department's determination under the California Environmental Quality Act.

This legislation is being transmitted to you for environmental review.

Angela Calvillo, Clerk of the Board

By: Alisa Somera, Assistant Clerk Land Use and Transportation Committee

Attachment

c: Joy Navarrete, Environmental Planning Jeanie Poling, Environmental Planning **BOARD of SUPERVISORS**



City Hall 1 Dr. Carlton B. Goodlett Place, Room 244 San Francisco 94102-4689 Tel. No. 554-5184 Fax No. 554-5163 TDD/TTY No. 554-5227

MEMORANDUM

TO: Mohammed Nuru, Director, Public Works Harlan Kelly, Jr., General Manager, Public Utilities Commission Elaine Forbes, Interim Executive Director, Port of San Francisco

FROM:

Alisa Somera, Assistant Clerk, Board of Supervisors

DATE: March 1, 2016

SUBJECT: LEGISLATION INTRODUCED

On February 23, 2016, Supervisor Wiener introduced the following proposed legislation:

File No. 160155

Ordinance amending the Public Works Code to incorporate changes to ensure consistency and compliance with California's municipal stormwater permit requirements; to revise application of the requirements from projects disturbing 5,000 square feet of ground surface area to projects that include construction or remodeling of 5,000 square feet of impervious surface area; and affirming the Planning Department's determination under the California Environmental Quality Act.

This matter is being referred to you since it may affect your department.

If you have any comments or reports to be considered with the proposed legislation, please forward them to me at the Board of Supervisors, City Hall, Room 244, 1 Dr. Carlton B. Goodlett Place, San Francisco, CA 94102 or by email: <u>alisa.somera@sfgov.org</u>.

c: Frank Lee, Public Works Juliet Ellis, Public Utilities Commission

Prin	ti Form	
	Introduction Form	
	By a Member of the Board of Supervisors or the Mayor	
I her	reby submit the following item for introduction (select only one):	Time stamp or meeting date
\boxtimes	1. For reference to Committee.	
	An ordinance, resolution, motion, or charter amendment.	
	2. Request for next printed agenda without reference to Committee.	
	3. Request for hearing on a subject matter at Committee.	
	4. Request for letter beginning "Supervisor] inquires"
	5. City Attorney request.	
	6. Call File No. from Committee.	
	7. Budget Analyst request (attach written motion).	
	8. Substitute Legislation File No.	
	9. Request for Closed Session (attach written motion).	
	10. Board to Sit as A Committee of the Whole.	
	11. Question(s) submitted for Mayoral Appearance before the BOS on	
Plea	use check the appropriate boxes. The proposed legislation should be forwarded to the followi	-
	Planning Commission Building Inspection Commissio	n
Note:	For the Imperative Agenda (a resolution not on the printed agenda), use a Imperative	
Spons	sor(s):	
Supe	rvisor Wiener	
Subje	ect:	
Publi	ic Works Code - Stormwater Management Requirements	
The f	text is listed below or attached:	
Calif	nance amending the Public Works Code to incorporate changes to ensure consistency and consortance and consortance and construction of the requirements; to revise application of the requirements rbing 5,000 square feet of ground surface area to projects that include construction or remode	from projects

10

square feet of impervious surface area; and affirming the Planning Department's determination under the California Environmental Quality Act.

Signature of Sponsoring Supervisor:

For Clerk's Use Only:

.