BOARD of SUPERVISORS



City Hall
Dr. Carlton B. Goodlett Place, Room 244
San Francisco 94102-4689
Tel. No. 554-5184
Fax No. 554-5163
TDD/TTY No. 554-5227

MEMORANDUM

LAND USE AND TRANSPORTATION COMMITTEE SAN FRANCISCO BOARD OF SUPERVISORS

TO:

Supervisor Malia Cohen, Chair

Land Use and Transportation Committee

FROM:

Victor Young, Assistant Clerk

vn

DATE:

July 19, 2016

SUBJECT:

COMMITTEE REPORT, BOARD MEETING

Tuesday, July 19, 2016

The following file should be presented as a **COMMITTEE REPORT** at the Board meeting, Tuesday, July 19, 2016. This item was acted upon at the Committee Meeting on Monday, July 18, 2016, at 1:30 p.m., by the votes indicated.

Item No. 75 File No. 160657

Ordinance amending the Planning Code to allow the construction of Accessory Dwelling Units (ADUs, also known as Secondary or In-Law Units) on all lots in the City in areas that allow residential use; amending the Administrative Code to revise the definition of "rental unit" as it applies to ADUs; affirming the Planning Department's determination under the California Environmental Quality Act; making findings of consistency with the General Plan, and the eight priority policies of Planning Code, Section 101.1; adopting findings of public necessity, convenience, and welfare under Planning Code, Section 302; and directing the Clerk to send a copy of this ordinance to the California Department of Housing and Community Development after adoption.

AMENDMENT OF THE WHOLE BEARING SAME TITLE

Vote: Supervisor Malia Cohen - Absent Supervisor Scott Wiener - Aye Supervisor Aaron Peskin - Aye Supervisor Mark Farrell - Aye

REFERRED WITHOUT RECOMMENDATION AS AMENDED AS A COMMITTEE REPORT

Vote: Supervisor Malia Cohen - Absent Supervisor Scott Wiener - Aye Supervisor Aaron Peskin - Aye Supervisor Mark Farrell - Aye

c: Board of Supervisors
Angela Calvillo, Clerk of the Board
Jon Givner, Deputy City Attorney

	Company of the compan	
File No.	160657	Committee Item No4
_		Board Item No
	COMMITTEE/BOAR	D OF SUPERVISORS

AGENDA PACKET CONTENTS LIST Committee: Land Use and Transportation **Date** July 18, 2016 **Board of Supervisors Meeting** Date _____ **Cmte Board** Motion Resolution Ordinance **Legislative Digest Budget and Legislative Analyst Report Youth Commission Report Introduction Form Department/Agency Cover Letter and/or Report** Memorandum of Understanding (MOU) **Grant Information Form Grant Budget Subcontract Budget Contract/Agreement** Form 126 - Ethics Commission **Award Letter Application Form 700 Vacancy Notice Information Sheet Public Correspondence** (Use back side if additional space is needed) **OTHER** Planning Commission Resolution 19663

Completed by: Victor Young Date July 15, 2016
Completed by: Vonng Date >//f/6

AMENDED IN COMMITTEE 07/18/16 ORDINANCE NO.

FILE NO. 160657

NOTE:

[Planning, Administrative Codes - Construction of Accessory Dwelling Units]

Ordinance amending the Planning Code to allow the construction of Accessory

Dwelling Units (ADUs, also known as Secondary or In-Law Units) on all lots in the City
in areas that allow residential use; amending the Administrative Code to revise the
definition of "rental unit" as it applies to ADUs; affirming the Planning Department's
determination under the California Environmental Quality Act; making findings of
consistency with the General Plan, and the eight priority policies of Planning Code,
Section 101.1; adopting findings of public necessity, convenience, and welfare under
Planning Code, Section 302; and directing the Clerk to send a copy of this ordinance to

the California Department of Housing and Community Development after adoption.

Unchanged Code text and uncodified text are in plain Arial font.

Additions to Codes are in <u>single-underline italics Times New Roman font</u>.

Deletions to Codes are in <u>strikethrough italics Times New Roman font</u>.

Board amendment additions are in <u>double-underlined Arial font</u>.

Board amendment deletions are in <u>strikethrough Arial font</u>.

Asterisks (* * * *) indicate the omission of unchanged Code subsections or parts of tables.

Be it ordained by the People of the City and County of San Francisco:

Section 1.General and Environmental Findings.

(a) The Planning Department has determined that the actions contemplated in this ordinance comply with the California Environmental Quality Act (California Public Resources Code Sections 21000 et seq.). Said determination is on file with the Clerk of the Board of Supervisors in File No. 160657 and is incorporated herein by reference. The Board affirms this determination.

- (b) On <u>June 16, 2016</u>, the Planning Commission, in Resolution No. <u>19663</u>, adopted findings that the actions contemplated in this ordinance are consistent, on balance, with the City's General Plan and eight priority policies of Planning Code Section 101.1. The Board adopts these findings as its own. A copy of said Resolution is on file with the Clerk of the Board of Supervisors in File No. <u>160657</u>, and is incorporated herein by reference.
- (c) Pursuant to Planning Code Section 302, the Board of Supervisors finds that these Planning Code amendments will serve the public necessity, convenience, and welfare for the reasons set forth in Planning Commission Resolution No. <u>19663</u>.

Section 2. Legislative Findings.

- (a) San Francisco's total land area is approximately 49 square miles, and much of this land is not open to development because of prohibitive topography or public ownership.
- (b) According to the 2010 United States Census Report, San Francisco is the most densely populated city in California. The San Francisco Bay Area is the second most densely populated metropolitan area in the United States, following only New York City.
- (c) Housing costs in San Francisco are beyond the reach of the vast majority of low-and middle-income households. Approximately 90% of individuals earning less than \$35,000 and over 50% of individuals making from \$35,000 to \$75,000 are spending more than 30% of their income on rent.
- (d) San Francisco has a shortage of affordable housing units, exacerbated not only by a shortage of new affordable housing units, but also by the continuing loss of affordable housing units across the City. While approximately 6,300 new affordable housing units were built in the period from 2005 to 2015, over 4,500 rent controlled and otherwise protected affordable units were withdrawn from the housing market.

Product to the con-

- (e) Policy 1.5 of the City's 2014 Housing Element, which is a required element of the City's General Plan, states that adding new units in existing residential buildings represents a simple and cost-effective method of expanding the City's housing supply. These units could be developed to meet the needs of seniors, people with disabilities and others who, because of modest incomes or lifestyles, prefer or need small units at relatively low rents, while simultaneously enhancing their overall safety and habitability.
- (f) Section 65852.2 of the California Government Code provides that any local agency may, by ordinance, provide for the creation of Accessory Dwelling Units (also known as "second" or "in-law" units) in zones that allow for residential use. The State Legislature finds and declares that these units are a valuable form of housing in California.
- (g) Expanding the ability to construct Accessory Dwelling Units in San Francisco to all areas that allow for residential use will provide additional housing that may be subject to rent control and other rent stabilization protections, without substantially changing their built character and allowing more residents to live within walking distance of transit, shopping, and services.
- (h) Allowing Accessory Dwelling Units within existing residential buildings, subject to restrictions that incentivize their use as additional affordable rental housing, is a pragmatic infill strategy to create more housing for San Francisco residents. This strategy is crucial for San Francisco's housing market in multiple respects.
- (i) This infill strategy would create more apartments in the areas of the city that are already built-out without changing the neighborhood character, increasing building heights or altering the built form. Such small-scale residential infill could create additional homes for existing and future San Franciscans spread throughout the city.

1	(j) A need exists in San Francisco for additional affordable housing. By allowing
2	Accessory Dwelling Units citywide, San Francisco will continue to be a major provider of
3	affordable housing opportunities in the region.
4	
5	Section 3. The Planning Code is hereby amended by revising Sections 102, 207, and
6	307, and deleting Section 207.2, to read as follows:
7	SEC. 102. DEFINITIONS.
8	* * * *
9	Dwelling Unit, Accessory. Also known as a Secondary Unit or In-Law Unit, is a Dwelling Unit
10	added to an existing residential property and constructed entirely within the existing built envelope of
11	an existing building in areas that allow residential use or within the existing built envelope of an
12	existing and authorized auxiliary structure on the same lot with a complete or partial waiver from the
13	Zoning Administrator of the density limits and/or the parking, rear yard, exposure, or open space
14	standards of this Code pursuant to the provisions of Sections 207(c)(4) and 307(i).
15	* * *
16	SEC. 207. DWELLING UNIT DENSITY LIMITS.
17	* * *
18	(c) Exceptions to Dwelling Unit Density Limits. An exception to the calculations
19	under this Section shall be made in the following circumstances:
20	* * * *
21	(4) Accessory Dwelling Units <u>in Zoning Districts Other Than RH-1(D).</u>
22	(A) Definition. An "Accessory Dwelling Unit" (ADU) is defined in
23	Section 102.
24	(B) Applicability. Except for lots zoned RH-1(D), which are regulated by
25	<u>subsection (c)(5) below,</u> Tt he exceptions permitted by this St ubsection 207(c)(4) shall apply t
1	

1	to all lots located within the City and County of San Francisco in areas that allow residential use;
2	provided, however, that the Department shall not approve an application for construction of an
3	Accessory Dwelling Unit in any building where a tenant has been evicted pursuant to Administrative
4	Code Section 37.9(a)(9) through 37.9(a)(14) under a notice of eviction served within 10 years prior to
5	filing the application for a building permit to construct the ADU or where a tenant has been evicted
6	pursuant to Administrative Code Section 37.9(a)(8) under a notice of eviction served within five years
7	prior to filing the application for a building permit to construct the ADU.
8	(i) lots within the boundaries of Board of Supervisors District 8
9	extant on July 1, 2015;
0	(ii) lots within the boundaries of Board of Supervisors District 3
1	extant on July 1, 2015; and
2	(iii) lots with a building undergoing mandatory seismic retrofitting in
3	compliance with Section 34B of the Building Code or voluntary seismic retrofitting in compliance with
4	the San Francisco Department of Building Inspection's Administrative Bulletin 094.
15	(C) Controls on Construction. An Accessory Dwelling Unit is permitted
16	to be constructed under the following conditions:
17	(i) For buildings that have four existing Dwelling Units or fewer, one
8	ADU is permitted; for buildings that have more than four existing Dwelling Units, there is no limit on
19	the number of ADUs permitted.
20	(ii) An Accessory Dwelling Unit shall be constructed entirely within
21	the built envelope of an existing building or within the built envelope of an existing and authorized
22	auxiliary structure on the same lot, as the built envelope in either case existed three years prior to the
23	time the application was filed for a building permit to construct the ADU. For purposes of this
24	provision, the "built envelope" shall include all spaces included in Zoning Administrator Bulletin
)5	A as amended from time to time, as well as any infilling underneath rear extensions the open

1	area under a cantilevered room or room built on columns; decks, except for decks that
2	encroach into the required rear yard, or decks that are supported by columns or walls other
3	than the building wall to which it is attached and are multi-level or more than 10 feet above
4	grade; and lightwell infills provided that the infill will be against a blank neighboring wall at the
5	property line and not visible from any off-site location; as these spaces exist as of July 11,
6	2016 and except for any of these spaces that encroach on the required rear yard. In the event
7	that an ADU is built in any of these additional spaces, such construction shall require notice
8	pursuant to Planning Code Section 311 or 312.
9	(i) (iii) An Accessory Dwelling Unit shall not be constructed using
10	space from an existing Dwelling Unit.
11	(iv) A building undergoing seismic retrofitting may be eligible for a
12	height increase pursuant to Subsection (c)(4)(F) below.
13	(v) Notwithstanding any other provision of this Code, an Accessory
14	Dwelling Unit authorized under this Section 207(c)(4) may not be merged with an original unit(s).
15	(vi) An Accessory Dwelling Unit shall not be permitted in any
16	building in a Neighborhood Commercial District or in the Chinatown Community Business or Visitor
17	Retail Districts if accommodating the Accessory Dwelling Unit it would either eliminate or reduce
18	a ground-story retail or commercial space or reduce a ground-story retail or commercial space by
19	more than 25%.
20	(vii) Accessory Dwelling Units shall have a minimum unit size of
21	350 square feet for studio units and 550 square feet for one-bedroom units.
22	(ii) The Accessory Dwelling Unit is subject to the provisions of the
23	San Francisco Rent Stabilization and Arbitration Ordinance (Chapter 37 of the Administrative Code) if
24	the existing building or any existing Dwelling Unit within the building is subject to the Rent
25	Stabilization and Arbitration Ordinance.

1	(iii) (D) Prohibition of Short-Term Rentals. The Department shall require the
2	applicant to disclose on any application for construction of an Accessory Dwelling Unit whether the
3	applicant-intends to use, or authorize the use of, the An Accessory Dwelling Unit shall not be used for
4	Short-Term Residential Rentals under Chapter 41A of the Administrative Code, which restriction
5	shall be recorded as a Notice of Special Restriction on the subject lot. The Department shall not
6	approve an application for construction of an Accessory Dwelling Unit unless the applicant has
7	provided the information required by this subsection.
8	(iv) Board of Supervisors District 8. For Accessory Dwelling Units
9	on lots covered by Subsection 207(c)(4)(B)(i):
10	a. An Accessory Dwelling Unit shall not be permitted in any
11	RH-1(D) zoning district.
12	b. An Accessory Dwelling Unit shall be constructed entirely
13	within the existing building envelope or auxiliary structure, as it existed three (3) years prior to the
14	time of the application for a building permit.
15	c. For buildings that have no more than 10 existing Dwelling
16	Units, one Accessory Dwelling Unit is permitted; for buildings that have more than 10 existing
17	Dwelling Units, two Accessory Dwelling Units are permitted.
18	(v) Board of Supervisors District 3. For Accessory Dwelling Units
19	on lots covered by Subsection 207(c)(4)(B)(ii):
20	a: An Accessory Dwelling Unit shall not be permitted in any
21	RH-1(D) zoning district.
22	b. An Accessory Dwelling Unit shall be constructed entirely
23	within the existing building envelope or auxiliary structure, as it existed three (3) years prior to the
24	time of the application for a building permit.

1	c. For buildings that have four existing Dwelling Units or
2	fewer, one Accessory Dwelling Unit is permitted; for buildings that have more than four existing
3	Dwelling Units, there is no limit on the number of Accessory Dwelling Units permitted by this Section
4	$\frac{207(c)(4)}{c}$
5	(E) Restrictions on Subdivisions. Notwithstanding the provisions of Article
6	9 of the Subdivision Code, a lot with an Accessory Dwelling Unit authorized under this Section
7	207(c)(4) shall not be subdivided in a manner that would allow for the ADU to be sold or
8	separately financed pursuant to any condominium plan, housing cooperative, or similar form
9	of separate ownership; provided, however, that this prohibition on separate sale or finance of
10	the ADU shall not apply to a building that (i) within three years prior to July 11, 2016 was an
11	existing condominium with no Rental Unit as defined in Section 37.2(r) of the Administrative
12	Code, and (ii) has had no evictions pursuant to Sections 37.9(a) through 37.9(a)(14) of the
13	Administrative Code within 10 years prior to July 11, 2016.
14	(F) (E) (vi) Buildings Undergoing Seismic Retrofitting. For Accessory
15	Dwelling Units on lots <i>eovered by Subsection 207(c)(4)(B)(iii):</i> with a building undergoing
16	mandatory seismic retrofitting in compliance with Section 34B of the Building Code or voluntary
17	seismic retrofitting in compliance with the Department of Building Inspection's Administrative Bulletin
18	094, the following additional provision applies:
19	a. An Accessory Dwelling Unit shall not be permitted in any
20	RH-1 or RH-1(D) zoning district.
21	b. An Accessory Dwelling Unit shall be constructed entirely
22	within the existing building envelope or auxiliary structure, as it existed three (3) years prior to the
23	time of the application for a building permit. If permitted allowed by the Building Code, a building
24	in which an Accessory Dwelling Unit is constructed may be raised up to three feet to create

2
3
4
5
6
7
8
9
10
11
12
13
14
15
16
17
18
19

21

22

23

24

25

1

ground floor ceiling heights suitable for residential use on lower floors. Such a raise in height shall be:

(<u>i</u>+) <u>shall be</u> exempt from the notification requirements of Sections 311 and 312 of this Code; and

(<u>ii</u>2) permitted to <u>may</u> expand a noncomplying structure, as defined in Section 180(a)(2) of this Code and further regulated in Sections 172, 180, and 188, without obtaining a variance for increasing the discrepancy between existing conditions on the lot and the required standards of this Code.

(iii) on lots where an ADU is added in coordination with a building undergoing mandatory seismic retrofitting in compliance with Section 34 of the Building Code or voluntary seismic retrofitting in compliance with the Department of Building Inspection's Administrative Bulletin 094, the building and the new ADU shall maintain any eligibility to enter the condo-conversion lottery and may only be subdivided if the entire property is selected on the condo-conversion lottery.

Pursuant to the provisions of Section 307(I) of this Code, the Zoning Administrator may grant an Accessory Dwelling Unit a complete or partial waiver of the density limits and parking, rear yard, exposure, or open space standards of this Code. However, If the Zoning Administrator grants a complete or partial waiver of the requirements of this Code and the subject lot contains any Rental Units at the time an application for a building permit is filed for construction of the Accessory Dwelling Unit(s), the property owner(s) shall enter into a Regulatory Agreement with the City under subsection (c)(4)(H) subjecting the ADU(s) to the San Francisco Residential Rent Stabilization and Arbitration Ordinance (Chapter 37 of the Administrative Code) as a condition of approval of the ADU(s). For purposes of this requirement, Rental Units shall be as defined in Section 37.2(r) of the Administrative Code. existing building or any existing Dwelling Unit within the building is subject to

23

24

25

Any Regulatory Agreement entered into under this Section 207(c)(4) shall not preclude a landlord from establishing the initial rental rate pursuant to Section 1954.53 of the Costa Hawkins Rental Housing Act.

(H) (H) Monitoring Program.

Monitoring and Enforcement of Unit Affordability. The (i) Department shall establish a system to monitor the affordability of the Accessory Dwelling Units authorized to be constructed by this Ssubsection 207(c)(4) and shall use such data to enforce the requirements of the Regulatory Agreements entered into pursuant to subsection (c)(4)(G)(H). Property owners shall provide the Department with rent information as requested by the Department. The Board of Supervisors recognizes that property owners and tenants generally consider rental information sensitive and do not want it publicly disclosed. The intent of the Board is for the Department to obtain the information for purposes of monitoring and enforcement so but that its public disclosure is not it can be used by the Department in aggregate form, not in a manner that would be linked to specific individuals or units. The Department shall only request rental information from property owners if the notice includes the statement that the Department is acquiring it in confidence and will publicly disclose it only in aggregate form. The Department shall not ask property owners to provide rental information if it determines, after consulting with the City Attorney's Office, with respect to the legal requirements to determine how best to achieve the intent of the Board that the information would be publicly disclosable under federal, state, or local law in nonaggregated form.

(ii) **Monitoring** and Enforcement of <u>Prohibition on</u> #<u>U</u>se as Short

Term Rentals. The Department shall collect data on the use of Accessory Dwelling Units authorized to be constructed by this <u>Ss</u>ubsection (c)(4) as Short-Term Residential Rentals, as that term is defined in Administrative Code Section 41A.4, and shall use such data to evaluate

1	
2	
3	
4	
5	
6	
7	
8	
9	
10	
11	
12	
13	
14	
15	
16	
17	
18	
19	

21

22

23

24

25

102.

4, 1 f Lans

and enforce <u>Notices of Special Restriction pursuant to subsection 207(c)(4)(D) and</u> the requirements of Administrative Code Chapter 41A.

(iii) **Department Report.** The Department shall publish a report annually until by April 1, 2019 2016, that describes and evaluates the types of units being developed and their affordability rates as well as their use as Short-Term Residential Rentals. The report shall contain such additional information as the Director or the Board of Supervisors determines would inform decision makers and the public on the effectiveness and implementation of this Ssubsection (c)(4) and make include recommendations for any amendments to the requirements of this Section 207(c)(4) or expansion of areas where Accessory Dwelling Units should be constructed. The Department shall transmit this report to the Board of Supervisors for its review and public input. In subsequent years, this information on Accessory Dwelling Units shall be included reported annually in the Housing Inventory.

(5) Accessory Dwelling Units in RH-1(D) Zoning Districts.

- (A) Definition. An "Accessory Dwelling Unit" (ADU) is defined in Section
- (B) Controls on Construction. An Accessory Dwelling Unit in an RH-1(D) zoning district shall be allowed only as mandated by Section 65852.2 of the California Government Code and only in strict compliance with the requirements of subsection (b) of Section 65852.2, as that state law is amended from time to time.
- (C) Department Report. In the report required by subsection (c)(4)(H)(3), the Department shall include a description and evaluation of the number and types of units being developed pursuant to this subsection (c)(5), their affordability rates, and such other information as the Director or the Board of Supervisors determines would inform decision makers and the public.

 SEC. 207.2 SECOND UNITS.

Middle Control

- (a)—Second units, as defined and referred to in Government Code Section 65852.2, are precluded in RH-1(D) and RH-1 zoned areas, except for units designed for and occupied by senior eitizens ("Senior Housing" as defined by Section 102) and except as may hereafter be permitted by later amendments to this Code governing second units.
- (b) Government Code Section 65852.2 requires a City to adopt either an ordinance permitting or precluding second units within single-family and multifamily zoned areas or, in the alternative, to be subject to certain restrictions set forth in Government Code Section 65852.2(b). The provisions of this ordinance, in light of other provisions of the Planning Code governing second units, do not result in the total preclusion of second units within single-family and multifamily zoned areas and therefore San Francisco has a legislative scheme which complies with Government Code Section 65852.2(a). In the event that it is determined, however, that San Francisco's legislative scheme does not comply with Government Code Section 65852.2(a), the following findings are made with the intent of complying with Government Code Section 65852.2(c).
- (1)—San Francisco's total land area is approximately 49 square miles and much of this land is not open to development because of topography or public ownership. San Francisco does not have the option open to many other cities of annexing undeveloped land currently outside its borders.
- (2) San Francisco already has higher density development than other cities in California, both in terms of units per square feet of lot area and in terms of units per linear feet of street frontage. The density for housing development in San Francisco ranges from 4,000 square feet of lot area per unit in RH-1(D) (House, One-Family Detached Dwellings) Districts to 200 square feet per unit in RM-4 (Mixed Residential, High Density) Districts. Except for districts which require a lot width of 33 feet and an area of 4,000 square feet, the minimum lot size for housing development is 2,500 square feet in area, following the standard lot size in San Francisco (25 X 100 square feet), or 1,750 square feet for lots within 125 feet of a corner. This density and lot size requirement allows greater

density than other jurisdictions in California where the typical density and lot size is about 5,000 square feet per unit for multifamily development.

- (3)—San Francisco is the most densely populated city in California. It is the fourth most densely populated city in the nation following only New York City and two cities in New Jersey (Jersey City and Patterson).
- (4) The limited land area and the limited developable land area of San Francisco make it difficult to provide sites to replace single-family houses lost through conversion to a higher density. Once single-family homes are converted into multiple dwelling structures by the addition of a second unit, single-family housing stock is eliminated from the existing supply of single-family homes. The irrevocable loss of the limited supply of single-family housing stock throughout the City will adversely affect the health, safety and welfare of San Francisco residents.
- (5) Single-family residences have in recent years been demolished at a faster rate than any other residential structures in the City primarily because new multiple-unit residential development in the City often occurs as the result of the demolition of single-family homes in multiple-unit districts. Single-family homes were 37 percent of the residential units demolished in 1984, and 61 percent of the residential units demolished in 1983. Single-family homes represented an even larger percentage of the residential structures demolished. Single-family homes were 86 percent of the residential structures demolished in 1984, and 74.4 percent of the residential structures demolished in 1983.
- (6) Single-family structures represent only 1/3 of all residential structures in San

 Francisco compared to 60 percent of the residential structures in the State of California. Single-family homes accounted for 18 percent of the new housing units in San Francisco in 1984, and 7 percent of the new units in 1983. Other jurisdictions in California had single-family structures representing approximately 50 percent of their new residential building permits for the same period.

- (7) The number of families in San Francisco declined in the years from 1970 to 1980, as evidenced by the school enrollment for the population group under 15 years old. The decline in enrollment was from 106,900 to 83,790. The zoning policy of the City and County of San Francisco should encourage families to live in the City rather than encouraging them to leave the City. A further decline in the number of families living in the City is detrimental to the public health, safety and welfare.
- (8) The addition of second units to single-family dwellings usually results in an increase in the cost of those dwellings, and, in addition, to the cost of the remaining smaller supply of single-family homes without second units. An increase in the cost of these types of dwellings will discourage families from living in the City because the cost of dwellings most suitable for families will be beyond the means of many who would otherwise live in the City.
- (9) San Francisco will probably face a need for more large units in the future than it did in the past, as the population ages and the new baby boom continues. Many women born between 1945 and 1952 who delayed child-bearing during the 1970's are now having babies at the same rate as women born after 1952.
- (10) The addition of second units in single-family houses throughout the City will irrevocably deplete its limited supply of single-family homes and discourage families from living in the City by removing the type and size of dwelling units most suitable for families. Many of the residential parcels in the City are less than 2,500 square feet in size or 1,750 square feet for corner lots and do not meet minimum lot size standards. Many of these parcels were developed without required garages or with minimal garage space, and do not comply with existing off-street parking requirements. The addition of second residential units in these areas could only worsen existing congestion.
- (11)—Parking problems are severe in a number of areas of the City because of its dense population. The addition of second units in such areas will exacerbate the parking problem.

 Imposing off-street parking requirements on secondary units would only partially alleviate that

problem in that additional units cause increased traffic other than that engaged in by the occupants of the units (such as persons visiting the occupants for social or business purposes) as well as by the occupants of the units.

(12) — Increased parking problems in areas of the City already burdened with traffic congestion adversely affects the health, safety and welfare of the residents of such areas by interfering with access to off-street parking spaces, requiring additional police services to control traffic problems and unlawful parking, requiring occupants and visitors to park further from their homes (thereby also exposing themselves to greater inconvenience and, in some instances, threat to safety), and interfering with access by emergency vehicles during an emergency (a problem which is further complicated in areas with narrow streets, winding roads, and other topographical features which make access by vehicles difficult).

(13) — A need exists in San Francisco for additional affordable housing. Allowing second units in RH-1(D) and RH-1 Districts is one means of providing such housing. However, to allow second units without restriction in all areas currently zoned RH-1(D) and RH-1 would adversely affect the health, safety and welfare of the public by permitting the conversion of an undue number of single-family houses to multi-family units; by eliminating low-density residential areas in the City and thereby depriving those who desire to live in the City without the stress of living in higher-density areas of their opportunity to do so; and by permitting second units to be added in areas where undue traffic congestion and the attendant difficulties described above, will occur.

- (14) A further period of time is needed in order to determine those areas of the City where the traffic congestion problems described above would be least likely to occur and where second units may therefore be permitted without adverse impact to the public.
- (15) There are no large districts suitable for the provision of second units, but instead there are small subareas which must be reviewed on a case-by-case basis with community participation in the review process. A case-by-case review is needed in order to determine those areas of the City

where the traffic congestion problems described above would be least likely to occur and where second units may therefore be permitted without adverse impact to the public. Furthermore:

(A)—The Planning Code presently permits a secondary unit in all single-family homes in RH-1(S) (House, One-Family with Minor Second Unit), RH-2 (House, Two-Family) and RH-3 (House, Three-Family) Districts no matter what the lot size. Second units in single-family homes are permitted in all other multifamily residential districts (all RM and RC Districts), depending on the size of the lot.

(B) The Planning Code permits the mapping of the RH-1(S) (House, One-Family with Minor Second Unit) District. These RH-1(S) Zoning Districts provide for a two-family dwelling with the second dwelling limited to 600 square feet of net floor area. The second unit remains subordinate to the owner's unit and the structures retain the appearance of single-family dwellings. The RH-1(S) Zoning District has been mapped in four areas of the City. Additional mapping of the RH-1(S) Zoning District may be used to legalize existing secondary units in single-family homes and to increase the number of secondary units.

(C) — Dwellings specifically designed for and occupied by senior citizens

("Senior Housing") are presently permitted at a density ratio or number of Dwelling Units not

exceeding twice the number of Dwelling Units otherwise permitted as a principal use in the district by

the Planning Code.

(16) Restricting second units in single-family homes in San Francisco's RH-1(D) and RH-1 Zoning Districts may limit the housing opportunities of the region. However, over time, applications for RH-1(S) zoning designation may be reviewed on a case-by-case basis by the Planning Commission and its staff, the Board of Supervisors and the Mayor and where second units would be appropriate and would not adversely affect the public health, safety and welfare of residents of the City and County of San Francisco, such rezoning applications would be approved. Neither the provisions of this Section nor those of Government Code Section 65852.2 preclude the City from hereafter amending

3
4
5
6
7
8
9
10
11
12
13
14
15
16
17
18
19
20
21

23

24

25

1

2

4. The Office Housing Production Program (OHPP), under which
high-rise office developers are required to build or contribute to housing on a formula based on the
size of their projects was instituted in 1981. The program has resulted in \$25,000,000 and over 3,700
housing units to date.

5. The City of San Francisco has sold \$84,000,000 in two bond issues since 1982 to provide 30-year, 10¾ percent mortgages to some 900 low-to middle-income first-time homebuyers. In addition a \$42,000,000 bond issue was sold to finance up to 400 homes with 9.8 percent mortgages. In June, 1985 the City sold \$44,000,000 in mortgage revenue bonds to finance the construction of 563 units of rental housing on five sites.

(D)—Between 1980 and mid-1985 community-based nonprofit organizations which receive Community Development Block Grant funding built 1,166 new housing units for low- and moderate-income households. At the time of the 1985 report on their activities they had 200 units under construction, and 426 units planned. During this same time the organizations rehabilitated 1,780 units for lower-income households, had 426 units undergoing rehabilitation, and had plans to rehabilitate 1,285 units.

SEC. 307. OTHER POWERS AND DUTIES OF THE ZONING ADMINISTRATOR.

In addition to those specified in Sections 302 through 306, and Sections 316 through 316.6 of this Code, the Zoning Administrator shall have the following powers and duties in administration and enforcement of this Code. *The duties described in this Section shall be performed under the general supervision of the Director of Planning, who shall be kept informed of the actions of the Zoning Administrator.*

(I) Exceptions from Certain Specific Code Standards Through

Administrative Review for Accessory Dwelling Units Constructed Pursuant to Section

207(c)(4) 207.4(c) of this Code. The Zoning Administrator may allow complete or partial relief

from the density limits and from the parking, rear yard, exposure, and/or open space requirements of this Code when modification of the requirement would facilitate the construction of an Accessory Dwelling Unit, as defined in Section 102 and meeting the requirements of Section 207(c)(4) of this Code. The exposure requirements of Section 140 apply, except that subsection (a)(2) may be satisfied through windows facing an open area that is at least 15 feet in every horizontal direction that is not required to expand on subsequent floors. In considering any request for complete or partial relief from these Code requirements, the Zoning Administrator shall facilitate the construction of such Accessory Dwelling Units to the extent feasible and shall consider any criteria elsewhere in this Section 307 that he or she determines to be applicable. Nothing in this Section shall be interpreted as allowing for an existing non-conforming use to be deemed conforming.

12 | * * * *

A. I. Bridge

Section 4. The Planning Code is hereby amended by revising Sections 209.1, 210.4, 710 through 747, and 810 through 818, 827, 828, 829, and 840 through 847, to read as follows:

SEC. 209.1. RH (RESIDENTIAL, HOUSE) DISTRICTS.

Table 209.1 ZONING CONTROL TABLE FOR RH DISTRICTS

RH
Zoning Category § References RH-1(D) RH-1 RH-1(S) RH-2
-3
RESIDENTIAL STANDARDS AND USES
Development Standards

Residentia	l Uses	5 .				
Residential Density, Dwelling Units (7)	§ 207	One unit	P up to one unit per lot. C up to one unit per 3,000 square feet of lot area, with no more than three units per lot.	P up to two units per lot, if the second unit is 600 sq. ft. or less. C up to one unit per 3,000 square feet of lot area, with no more than three units per lot.	P up to two units per lot. C up to one unit per 1,500 square feet of lot area.	P up to three units per lot. up to one uni 1,000 square of lot area.
			per lot.		area.	
* * * *						
(7) Constru <u>and 207(c)(</u>		of Acces	ssory Dwelling	Units may be permitted pu	ursuant to Se	ction <u>s</u> 207(c
. —	. –					
		DISTRIC [*]	TS: INDUSTRI	AL		
SEC. 210.4		DISTRIC [*]	TS: INDUSTRI	AL		
SEC. 210.4				AL Table 210.4 OL TABLE FOR M DISTR	RICTS	

Zoning Category	§ References	M-1	M-2
* * * *			
RESIDENTIAL STA	NDARDS AND USES		
Development Standa	rds		
* * * *			

Residential Uses					
Residential Density, Dwelling Units <u>(3)</u>	§ 207	C at a density ratio not units permitted in the r such R District measur line or from a point dire whichever permits the	nearest R District, vered from the midpo ectly across the str	with the d pint of the reet there	istance to front lot from,

19

20

21

22

23

24

25

	maximum density ratio shall in no case be less than one unit for each 800 feet of lot area. Any remaining fraction of one-half or more of the minimum amount of lot area per dwelling unit shall be adjusted upward to the next higher whole number of dwelling units. NP above.	f

(3) Construction of Accessory Dwelling Units may be permitted pursuant to Section 207(c)(4).

SEC. 710. NC-1 - NEIGHBORHOOD COMMERCIAL CLUSTER DISTRICT.

NC-1 Districts are intended to serve as local neighborhood shopping districts, providing convenience retail goods and services for the immediately surrounding neighborhoods primarily during daytime hours.

These NC-1 Districts are characterized by their location in residential neighborhoods, often in outlying areas of the City. The commercial intensity of these districts varies. Many of these districts have the lowest intensity of commercial development in the City, generally consisting of small clusters with three or more commercial establishments, commonly grouped around a corner; and in some cases short linear commercial strips with low-scale, interspersed mixed-use (residential-commercial) development.

Building controls for the NC-1 District promote low-intensity development which is compatible with the existing scale and character of these neighborhood areas. Commercial development is limited to one story. Rear yard requirements at all levels preserve existing backyard space.

NC-1 commercial use provisions encourage the full range of neighborhood-serving convenience retail sales and services at the first story provided that the use size generally is limited to 3,000 square feet. However, commercial uses and features which could impact residential livability are prohibited, such as auto uses, financial services, general advertising

signs, drive-up facilities, hotels, and late-night activity; eating and drinking establishments are restricted, depending upon the intensity of such uses in nearby commercial districts.

Housing development in new buildings is encouraged above the ground story in most districts. Existing residential units are protected by prohibitions of conversions above the ground story and limitations on demolitions. Accessory Dwelling Units are permitted within the district on lots within the boundaries of Board of Supervisors District 8 pursuant to Saubsection 207(c)(4) of this Code.

Table 710. NEIGHBORHOOD COMMERCIAL CLUSTER DISTRICT NC-1 ZONING CONTROL TABLE

SPECIFIC PROVISIONS FOR NC-1 DISTRICTS

Article 7 Code Section	Other Code Section	Zoning Controls
* * * *	***	***
§ 710.91	§ 207(c)(4)	ACCESSORY DWELLING UNITS Boundaries:-Within the boundaries of the NC-1 Districts Board of Supervisors District 8 extant on July 1, 2015. Controls: An "Accessory Dwelling Unit," as defined in Section 102 and meeting the requirements of Section 207(c)(4), is permitted to be constructed within an existing building in areas that allow zoned for residential use or within an existing and authorized auxiliary structure on the same lot, provided that it does not eliminate or reduce a ground story retail or commercial space.

SEC. 711. NC-2 - SMALL-SCALE NEIGHBORHOOD COMMERCIAL DISTRICT.

The NC-2 District is intended to serve as the City's Small-Scale Neighborhood

Commercial District. These districts are linear shopping streets which provide convenience
goods and services to the surrounding neighborhoods as well as limited comparison shopping
goods for a wider market. The range of comparison goods and services offered is varied and
often includes specialty retail stores, restaurants, and neighborhood-serving offices. NC-2

Districts are commonly located along both collector and arterial streets which have transit routes.

These districts range in size from two or three blocks to many blocks, although the commercial development in longer districts may be interspersed with housing or other land uses. Buildings typically range in height from two to four stories with occasional one-story commercial buildings.

The small-scale district controls provide for mixed-use buildings which approximate or slightly exceed the standard development pattern. Rear yard requirements above the ground story and at residential levels preserve open space corridors of interior blocks.

Most new commercial development is permitted at the ground and second stories.

Neighborhood-serving businesses are strongly encouraged. Eating and drinking and entertainment uses, however, are confined to the ground story. The second story may be used by some retail stores, personal services, and medical, business and professional offices. Parking and hotels are monitored at all stories. Limits on late-night activity, drive-up facilities, and other automobile uses protect the livability within and around the district, and promote continuous retail frontage.

Housing development in new buildings is encouraged above the ground story. Existing residential units are protected by limitations on demolition and upper-story conversions.

**Accessory Dwelling Units are permitted within the district pursuant to subsection 207(c)(4) of this Code.

Table 711. SMALL-SCALE NEIGHBORHOOD COMMERCIAL DISTRICT NC-2 ZONING CONTROL TABLE

No.	Zoning Category	§ References	NC-2	Controls by S	itory
		§ 790.118	1st	2nd	3rd+

RESID	ENTIAL STANDARDS A	ND USES			
* * * *	* * * *	* * * *	* * * *	* * * *	* * * *
711.91	Dwelling Unit Density	§ 207	Generally, u area <u>#</u> § 207(c)	p to 1 unit p	er 800 sq. ft. lot
* * * *	* * * *	* * * *	* * * *		

PECIFIC PROVISIONS FOR NC-2 DISTRICTS

Article 7 Code Section	Other Code Section	Zoning Controls
* * * *	* * * *	* * * *
<u>§ 711.91</u>	§ 207(c)(4)	ACCESSORY DWELLING UNITS Boundaries: Within the boundaries of the NC-2 Districts. Controls: An "Accessory Dwelling Unit," as defined in Section 102 and meeting the requirements of Section 207(c)(4), is permitted to be constructed within an existing building in areas that allow residential use or within an existing and authorized auxiliary structure on the same lot, provided that it does not eliminate or reduce a ground-story retail or commercial space.

SEC. 712. NC-3 - MODERATE-SCALE NEIGHBORHOOD COMMERCIAL DISTRICT.

NC-3 Districts are intended in most cases to offer a wide variety of comparison and specialty goods and services to a population greater than the immediate neighborhood, additionally providing convenience goods and services to the surrounding neighborhoods.

NC-3 Districts are linear districts located along heavily trafficked thoroughfares which also serve as major transit routes.

NC-3 Districts include some of the longest linear commercial streets in the City, some of which have continuous retail development for many blocks. Large-scale lots and buildings and wide streets distinguish the districts from smaller-scaled commercial streets, although the districts may include small as well as moderately scaled lots. Buildings typically range in height from two to four stories with occasional taller structures.

NC-3 building standards permit moderately large commercial uses and buildings. Rear yards are protected at residential levels.

A diversified commercial environment is encouraged for the NC-3 District, and a wide variety of uses are permitted with special emphasis on neighborhood-serving businesses. Eating and drinking, entertainment, financial service and certain auto uses generally are permitted with certain limitations at the first and second stories. Other retail businesses, personal services and offices are permitted at all stories of new buildings. Limited storage and administrative service activities are permitted with some restrictions.

Housing development in new buildings is encouraged above the second story. Existing residential units are protected by limitations on demolitions and upper-story conversions.

<u>Accessory</u> Dwelling Units are permitted <u>within the district</u> on lots within the boundaries of Board of Supervisors District 8 pursuant to Subsection 207(c)(4) of this Code.

Table 712. MODERATE-SCALE NEIGHBORHOOD COMMERCIAL DISTRICT NC-3 ZONING CONTROL TABLE

SPECIFIC PROVISIONS FOR NC-3 DISTRICTS

Article 7 Code Section	Other Code Section	Zoning Controls
****	* * * *	* * * *

1
2
3
4
5
6
7
8
9
10
11
12
13
14
15
16
17
18
19
20
21
22
23
24

		ACCESSORY DWELLING UNITS
		Boundaries:-Within the boundaries of the NC-3 Districts
		Board of Supervisors District 8 extant on July 1, 2015.
		Controls: An "Accessory Dwelling Unit," as defined in
8 712 91	§ 712.91 § 207(c)(4)	Section 102 and meeting the requirements of Section
8 7 12.01		207(c)(4), is permitted to be constructed within an existing
		building in areas that allow zoned for residential use or
		within an existing and authorized auxiliary structure on the
		same lot, provided that it does not eliminate or reduce a
		ground story retail or commercial space.

SEC. 713. NC-S - NEIGHBORHOOD COMMERCIAL SHOPPING CENTER DISTRICT.

NC-S Districts are intended to serve as small shopping centers or supermarket sites which provide retail goods and services for primarily car-oriented shoppers. They commonly contain at least one anchor store or supermarket, and some districts also have small medical office buildings. The range of services offered at their retail outlets usually is intended to serve the immediate and nearby neighborhoods. These districts encompass some of the most recent (post-1945) retail development in San Francisco's neighborhoods and serve as an alternative to the linear shopping street.

Shopping centers and supermarket sites contain mostly one-story buildings which are removed from the street edge and set in a parking lot. Outdoor pedestrian activity consists primarily of trips between the parking lot and the stores on-site. Ground and second stories are devoted to retail sales and some personal services and offices.

The NC-S standards and use provisions allow for medium-size commercial uses in low-scale buildings. Rear yards are not required for new development. Most neighborhood-serving retail businesses are permitted at the first and second stories, but limitations apply to fast-food

* * * *

restaurants and take-out food uses. Some auto uses are permitted at the first story. Limited storage and administrative service activities are permitted with some restrictions.

Housing development in new buildings is permitted. Existing residential units are protected by limitations on demolitions and prohibitions of upper-story conversions. Accessory Dwelling Units are permitted within the district on lots within the boundaries of Board of Supervisors District 8 pursuant to Ssubsection 207(c)(4) of this Code.

Table 713. NEIGHBORHOOD COMMERCIAL SHOPPING CENTER DISTRICT NC-S ZONING CONTROL TABLE

SPECIFIC PROVISIONS FOR NC-S DISTRICTS

Article 7 Code Section	Other Code Section	Zoning Controls
****	* * * *	* * * *
§ 713.91	§ 207(c)(4)	ACCESSORY DWELLING UNITS Boundaries:-Within the boundaries of the NC-S Districts Board of Supervisors District 8 extant on July 1, 2015. Controls: An "Accessory Dwelling Unit," as defined in Section 102 and meeting the requirements of Section 207(c)(4), is permitted to be constructed within an existing building in areas that allow zoned for residential use or within an existing and authorized auxiliary structure on the same lot, provided that it does not eliminate or reduce a ground story retail or commercial space.

SEC. 714. BROADWAY NEIGHBORHOOD COMMERCIAL DISTRICT.

SPECIFIC PROVISIONS FOR THE BROADWAY NEIGHBORHOOD COMMERCIAL DISTRICT

Article 7	Other	
Code	Code	Zoning Controls
Section	Section	

1	* * * *	* * * *	***		
2			ACCESSORY DWELLING UNITS		
3			Boundaries: Within the boundaries of the Broadway NCD.		
4	22.744		Controls: An "Accessory Dwelling Unit," as defined in Section 102		
5	§§ 714,	§	and meeting the requirements of Section 207(c)(4), is permitted to be		
6	714.91	207(c)(4)	constructed within an existing building in areas that allow zoned for		
7	To the Party of th		residential use or within an existing and authorized auxiliary structure		
8			on the same lot, provided that it does not eliminate or reduce a ground-		
9			story retail or commercial space.		
10	* * * *	* * * *	* * *		
11	SEC. 715	. CASTRO	STREET NEIGHBORHOOD COMMERCIAL DISTRICT.		
12	* * * *				
13		SPECIFIC PROVISIONS FOR THE CASTRO STREET			
14	A CONTRACTOR OF THE CONTRACTOR	NEIGHBORHOOD COMMERCIAL DISTRICT			

NEIGHBORHOOD COMMERCIAL DISTRICT

Article 7 Code Section	Other Code Section	Zoning Controls
		ACCESSORY DWELLING UNITS
		Boundaries: <i>Board of Supervisors District 8 extant on July 1, 2015.</i> Within
§§ 715,	§ 207(c)(4)	the boundaries of the Castro Street NCD.
715.12		Controls: An "Accessory Dwelling Unit," as defined in Section 102
715.91		and meeting the requirements of Section 207(c)(4), is permitted to be
715.93		constructed within an existing building in areas that allow zoned for
		residential use or within an existing and authorized auxiliary structure
		on the same lot, provided that it does not eliminate or reduce a ground-
		story retail or commercial space.

A commence of the second of the second of

SEC. 716. INNER CLEMENT STREET NEIGHBORHOOD COMMERCIAL DISTRICT.

The Inner Clement Street Commercial District is located on Clement Street between Arguello Boulevard and Funston Avenue in the eastern portion of the Richmond District of northwest San Francisco. The district provides a wide selection of convenience goods and services for the residents of the Inner Richmond neighborhood. Inner Clement Street has one of the greatest concentrations of restaurants of any commercial street in San Francisco, drawing customers from throughout the City and region. There are also a significant number of professional, realty, and business offices as well as financial institutions. The pleasant pedestrian character of the district is derived directly from the intensely active retail frontage on Clement Street.

The Inner Clement Street District controls are designed to promote development that is consistent with its existing land use patterns and to maintain a harmony of uses that supports the district's vitality. The building standards allow small-scale buildings and uses, protecting rear yards above the ground story and at residential levels. In new development, most commercial uses are permitted at the first two stories, although certain limitations apply to uses at the second story. Special controls are necessary to preserve the equilibrium of neighborhood-serving convenience and comparison shopping businesses and protect adjacent residential livability. These controls prohibit additional financial service and limit additional eating and drinking establishments, late-night commercial uses and ground-story entertainment uses. In order to maintain the street's active retail frontage, controls also prohibit most new automobile and drive-up uses.

Housing development is encouraged in new buildings above the ground story. Existing residential units are protected by prohibitions on upper-story conversions and limitations on

demolitions. <u>Accessory Dwelling Units are permitted within the district pursuant to subsection</u> 207(c)(4) of this Code.

Table 716. INNER CLEMENT STREET NEIGHBORHOOD COMMERCIAL DISTRICT ZONING CONTROL TABLE

* * * *

No.	Zoning Category	§ References	Inner Clement Street Controls by Story		
	·	§ 790.118	1st	2nd	3rd+

SPECIFIC PROVISIONS FOR THE INNER CLEMENT STREET NEIGHBORHOOD COMMERCIAL DISTRICT

Article 7 Code Section	Other Code Section	Zoning Controls		
* * * *	* * * *	* * * *		
§§ 716, 716.91	§ 207(c)(4)	ACCESSORY DWELLING UNITS Boundaries: Within the boundaries of the Inner Clement Street NCD. Controls: An "Accessory Dwelling Unit," as defined in Section 102 and meeting the requirements of Section 207(c)(4), is permitted to be constructed within an existing building in areas that allow residential use or within an existing and authorized auxiliary		

structure on the same lot, provided that it does not eliminate or reduce a ground-story retail or commercial space.

SEC. 717. OUTER CLEMENT STREET NEIGHBORHOOD COMMERCIAL DISTRICT.

The Outer Clement Street Neighborhood Commercial District is located on Clement Street between 19th Avenue and 27th Avenue in the western portion of the Richmond District. The shopping area contains small-scale convenience businesses, as well as many restaurants and a movie theater. The district's restaurants serve a neighborhood and Citywide clientele during the evening hours, while convenience shopping uses cater for the most part to daytime neighborhood shoppers. Outer Clement Street contains many mixed-use buildings with some fully commercial and fully residential buildings interspersed between them.

The Outer Clement Street District controls are designed to promote development that is in keeping with the district's existing small-scale, mixed-use character. The building standards monitor large-scale development and protect rear yards at all levels. Future commercial growth is directed to the ground story in order to promote more continuous and active retail frontage. Additional eating and drinking establishments are regulated to prevent overconcentration, while ground-story entertainment and financial service uses are monitored in order to limit the problems of traffic, congestion, noise and late-night activity associated with such uses and to protect existing neighborhood-serving businesses. Other controls restricting late-night activity, hotels, automobile uses, and drive-up facilities are designed to preserve the low-intensity character of the district.

Housing development in new buildings is encouraged above the ground story. Existing residential units are protected by prohibitions of upper-story conversions and limitations on demolitions. <u>Accessory Dwelling Units are permitted within the district pursuant to subsection</u>

207(c)(4) of this Code.

Table 717. OUTER CLEMENT STREET NEIGHBORHOOD COMMERCIAL DISTRICT ZONING CONTROL TABLE

* * * *

No.	Zoning Category	§ References	Outer Clen	outer Clement Street Controls by Story		
		§ 790.118	1st	2nd	3rd+	

RESIDENTIAL STANDARDS AND USES

SPECIFIC PROVISIONS FOR THE OUTER CLEMENT STREET NEIGHBORHOOD COMMERCIAL DISTRICT

Article 7 Code Section	Other Code Section	Zoning Controls
* * * *	* * * *	***
§§ 717, 717.91	§ 207(c)(4)	ACCESSORY DWELLING UNITS Boundaries: Within the boundaries of the Outer Clement Street NCD. Controls: An "Accessory Dwelling Unit," as defined in Section 102 and meeting the requirements of Section 207(c)(4), is permitted to be constructed within an existing building in areas that allow residential use or within an existing and authorized auxiliary structure on the same lot, provided that it does not eliminate or reduce a ground-story retail or commercial space.

SEC. 718. UPPER FILLMORE STREET NEIGHBORHOOD COMMERCIAL DISTRICT.

The Upper Fillmore Street Neighborhood Commercial District is situated in the south-central portion of Pacific Heights. It runs north-south along Fillmore Street from Jackson to Bush and extends west one block along California and Pine Streets. This medium-scaled, multi-purpose commercial district provides convenience goods to its immediate neighborhood as well as comparison shopping goods and services on a specialized basis to a wider trade area. Commercial businesses are active during both day and evening and include a number of bars, restaurants, specialty groceries, and specialty clothing stores.

The Upper Fillmore District controls are designed to protect the existing building scale and promote new mixed-use development which is in character with adjacent buildings. Building standards regulate large lot and use development and protect rear yards above the ground story and at residential levels. Most commercial uses are permitted at the first two stories of new buildings. Special controls are designed to preserve the existing equilibrium of neighborhood-serving convenience and specialty commercial uses. In order to maintain convenience stores and protect adjacent livability, additional bars (unless part of a full-service restaurant) and formula retail establishments are prohibited, other eating and drinking establishments and self-service specialty foods require conditional use authorization and ground-story entertainment and financial service uses are limited. In order to promote continuous retail frontage, drive-up and most automobile uses are prohibited.

Housing development in new buildings is encouraged above the second story. Existing residential units are protected by limitations on demolitions and upper-story conversions.

**Accessory Dwelling Units are permitted within the district pursuant to subsection 207(c)(4) of this Code.

* * * *

Table 718. UPPER FILLMORE STREET NEIGHBORHOOD COMMERCIAL DISTRICT ZONING CONTROL TABLE

No. Zoning Category § References Upper Fillmore Street Controls by Story

§ 790.118 1st 2nd 3rd+

RESID	ENTIAL STANDARDS A	AND USES			
* * * *	Residential Use	* * * *	* * * *	* * * *	* * * *
718.91	Dwelling Unit Density	§ 207	Generally area <u>#</u> § 207(c)	, up to 1 unit p	er 600 sq. ft. lot
* * * *	* * * *	* * * *	* * * *		

SPECIFIC PROVISIONS FOR THE UPPER FILLMORE STREET NEIGHBORHOOD COMMERCIAL DISTRICT

Article 7 Code Section	Other Code Section	Zoning Controls
* * * *	* * * *	* * * *
§§ 718, 718.91	\$ 207(c)(4)	ACCESSORY DWELLING UNITS Boundaries: Within the boundaries of the Upper Fillmore Street NCD. Controls: An "Accessory Dwelling Unit," as defined in Section 102 and meeting the requirements of Section 207(c)(4), is permitted to be constructed within an existing building in areas that allow residential use or within an existing and authorized auxiliary structure on the same lot, provided that it does not eliminate or reduce a ground-story retail or commercial space.

SEC. 719. HAIGHT STREET NEIGHBORHOOD COMMERCIAL DISTRICT.

Northwest of the City's geographical center, the Haight Street Neighborhood
Commercial District is located in the Haight-Ashbury neighborhood, extending along Haight
Street between Stanyan and Central Avenue, including a portion of Stanyan Street between
Haight and Beulah. The shopping area provides convenience goods and services to local
Haight-Ashbury residents, as well as comparison shopping goods and services to a larger
market area. The commercial district is also frequented by users of Golden Gate Park on
weekends and by City residents for its eating, drinking, and entertainment places. Numerous
housing units establish the district's mixed residential-commercial character.

The Haight Street District controls are designed to protect the existing building scale and promote new mixed-use development which is in character with adjacent buildings. The building standards regulate large-lot and use development and protect rear yards above the ground story and at residential levels. To promote the prevailing mixed-use character, most commercial uses are directed primarily to the ground story with some upper-story restrictions in new buildings. In order to maintain the balanced mix and variety of neighborhood-serving commercial uses and regulate the more intensive commercial uses which can generate congestion and nuisance problems, special controls prohibit additional drinking uses, limit additional eating establishments, restrict expansion and intensification of existing eating and drinking establishments, and limit entertainment and tourist hotels. Prohibitions of most automobile and drive-up uses protect the district's continuous retail frontage.

Housing development in new buildings is encouraged above the ground story. Existing residential units are protected by prohibition of upper-story conversions and limitations on demolitions. <u>Accessory Dwelling Units are permitted within the district pursuant to subsection</u>

207(c)(4) of this Code.

Table 719. HAIGHT STREET NEIGHBORHOOD COMMERCIAL DISTRICT ZONING CONTROL TABLE

No. Zoning Category § References Haight Street Controls by Story
§ 790.118 1st 2nd 3rd+

* * * *

RESIDENTIAL STANDARDS AND USES							
* * * *	* * * *	* * * *	1	* * * *	* * * *	* * * *	
719.91	Dwelling Unit Density	§ 207		Generally area <u>§</u> 207		er 600 sq. ft. lot	
* * * *	* * * *	* * * *		* * * *			

SPECIFIC PROVISIONS FOR THE HAIGHT STREET NEIGHBORHOOD COMMERCIAL DISTRICT

Article 7 Code Section	Other Code Section	Zoning Controls
* * * *	* * * *	* * * *
<u>\$\$ 719, 719.91</u>	§ 207(c)(4)	ACCESSORY DWELLING UNITS Boundaries: Within the boundaries of the Haight Street NCD. Controls: An "Accessory Dwelling Unit," as defined in Section 102 and meeting the requirements of Section 207(c)(4), is permitted to be constructed within an existing building in areas that allow residential use or within an existing and authorized auxiliary structure on the same lot, provided that it does not eliminate or reduce a ground-story retail or commercial space.

SEC. 720. HAYES-GOUGH NEIGHBORHOOD COMMERCIAL TRANSIT DISTRICT.

The Hayes-Gough Neighborhood Commercial Transit District is located within walking distance of the Civic Center, lying west of Franklin Street and east of Laguna Street, with its

southern edge generally at Lily Street, with an extension sough along both sides of Octavia Boulevard to Market Street. This mixed-use commercial district contains a limited range of retail commercial activity, which primarily caters to the immediate need of the neighborhood. The few comparison goods that it does provide attract clientele from a wider area outside its neighborhood, mostly the Performing Arts and Civic Center workers and visitors. There are a number of restaurants and art galleries, but other types of retail activity are limited.

The Hayes-Gough District controls are designed to allow for growth and expansion that is compatible with the existing building and use scales. Building standards protect the moderate building and use size and require rear yards at residential levels. To maintain the mixed-use character of the district, most commercial uses are permitted at the first and second stories and housing is strongly encouraged at the third story and above. In order to encourage lively pedestrian-oriented commercial activity, but restrict certain sensitive and problematic uses, eating and drinking, and entertainment uses are directed to the ground story. Retail sales activity, especially neighborhood-serving businesses, is further promoted by restricting new ground-story medical, business and professional offices. To protect continuous frontage, drive-up and most automobile uses are prohibited, above-ground parking is required to be setback or below ground, and active, pedestrian-oriented ground floor uses are required on Hayes Street and portions of Octavia Boulevard.

Housing development in new buildings is encouraged above the second story, and is controlled not by lot area but by physical envelope controls. Existing residential units are protected by limitations on demolitions, mergers, subdivisions, and upper-story conversions. Given the area's central location and accessibility to the downtown and to the City's transit network, accessory parking for residential uses is not required. The code controls for this district are supported and augmented by design guidelines and policies in the Market and

Octavia Area Plan of the General Plan. <u>Accessory Dwelling Units are permitted within the district</u>

<u>pursuant to subsection 207(c)(4) of this Code.</u>

Table 720. HAYES-GOUGH NEIGHBORHOOD COMMERCIAL TRANSIT DISTRICT ZONING CONTROL TABLE

No. Zoning Category § References Hayes-Gough Transit Controls by Story § 790.118 1st 2nd 3rd+

* * * *	* * * *	* * * *	* * * *	* * * *	* * * *
720.91	Dwelling Unit Density	§ 207	Density recontrols of space, expending of the controls of the controls of the Generols of the controls of the control	estricted by ph f height, bulk, posure and ot f this and othe licable design e elements and ral Plan, and d ing Departmer	d area plans of lesign review by
* * * *	* * * *	* * * *	* * * *		

SPECIFIC PROVISIONS FOR THE HAYES-GOUGH <u>NEIGHBORHOOD COMMERCIAL</u> TRANSIT DISTRICT

Article 7 Code Section	Other Code Section	Zoning Controls		
* * * *	* * * *	* * * *		
§§ 720, 720.91	§ 207(c)(4)	ACCESSORY DWELLING UNITS Boundaries: Within the boundaries of the Hayes-Gough NCT. Controls: An "Accessory Dwelling Unit," as defined in Section 102 and meeting the requirements of Section 207(c)(4), is permitted to		

be constructed within an existing building in areas that allow residential use or within an existing and authorized auxiliary structure on the same lot, provided that it does not eliminate or reduce a ground-story retail or commercial space.

SEC. 721. UPPER MARKET STREET NEIGHBORHOOD COMMERCIAL DISTRICT.

The Upper Market Street Neighborhood Commercial District, on Market Street at Castro, is situated at the border of the Eureka Valley, Buena Vista, and Duboce Triangle neighborhoods. Upper Market Street is a multi-purpose commercial district that provides limited convenience goods to adjacent neighborhoods, but also serves as a shopping street for a broader trade area. A large number of offices are located on Market Street within easy transit access to downtown. The width of Market Street and its use as a major arterial diminish the perception of the Upper Market Street District as a single commercial district. The street appears as a collection of dispersed centers of commercial activity, concentrated at the intersections of Market Street with secondary streets.

This district is well served by transit and is anchored by the Castro Street Station of the Market Street subway and the F-Market historic streetcar line. The F, K, L, and M streetcar lines traverse the district, and the Castro Station serves as a transfer point between light rail and crosstown and neighborhood bus lines. Additionally, Market Street is a primary bicycle corridor. Residential parking is not required and generally limited. Commercial establishments are discouraged or prohibited from building accessory off-street parking in order to preserve the pedestrian-oriented character of the district and prevent attracting auto traffic. There are prohibitions on access (i.e. driveways, garage entries) to off-street parking and loading on Market Street to preserve and enhance the pedestrian-oriented character and transit function.

The Upper Market Street district controls are designed to promote moderate-scale development which contributes to the definition of Market Street's design and character. They

tagging to the partial

are also intended to preserve the existing mix of commercial uses and maintain the livability of the district and its surrounding residential areas. Large-lot and use development is reviewed for consistency with existing development patterns. Rear yards are protected at residential levels. To promote mixed-use buildings, most commercial uses are permitted with some limitations above the second story. In order to maintain continuous retail frontage and preserve a balanced mix of commercial uses, ground-story neighborhood-serving uses are encouraged, and eating and drinking, entertainment, and financial service uses are limited. Continuous frontage is promoted by prohibitions of most automobile and drive-up uses.

Housing development in new buildings is encouraged above the second story. Existing upper-story residential units are protected by limitations on demolitions and upper-story conversions. Accessory Dwelling Units are permitted within the district on lots within the boundaries of Board of Supervisors District 8 pursuant to Sgubsection 207(c)(4) of this Code.

Table 721. UPPER MARKET STREET NEIGHBORHOOD COMMERCIAL DISTRICT ZONING CONTROL TABLE

* * * *

SPECIFIC PROVISIONS FOR THE UPPER MARKET STREET NEIGHBORHOOD COMMERCIAL DISTRICT

Article 7 Code Section	Other Code Section	Zoning Controls
* * * *	* * * *	* * * *
		ACCESSORY DWELLING UNITS
c c 727		Boundaries: Within the boundaries of the Upper Market Street NCD.
§ <u>§ 721,</u> 721.91	§	Controls: An "Accessory Dwelling Unit," as defined in Section 102
721.91	207(c)(4)	and meeting the requirements of Section 207(c)(4), is permitted to be
		constructed within an existing building <u>in areas that allow</u> zoned for
		residential use or within an existing and authorized auxiliary structure

	on the same lot, provided that it does not eliminate or reduce a ground-
	story retail or commercial space.

SEC. 722, NORTH BEACH NEIGHBORHOOD COMMERCIAL DISTRICT.

* * * *

SPECIFIC PROVISIONS FOR THE NORTH BEACH NEIGHBORHOOD COMMERCIAL DISTRICT

Article 7 Code Section	Other Code Section	Zoning Controls
* * * *	* * * *	* * * *
		ACCESSORY DWELLING UNITS
		Boundaries: Within the boundaries of the North Beach NCD.
S C 722	§ .	Controls: An "Accessory Dwelling Unit," as defined in Section 102
§ <u>§ 722.</u> 722.91		and meeting the requirements of Section 207(c)(4) is permitted to be
122.91	207(c)(4)	constructed within an existing building <u>in areas that allow</u> zoned for
		residential use or within an existing and authorized auxiliary structure
		on the same lot, provided that it does not eliminate or reduce a ground-
		story retail or commercial space.
* * * *	* * * *	* * * *

SEC. 723. POLK STREET NEIGHBORHOOD COMMERCIAL.

* * *

SPECIFIC PROVISIONS FOR THE POLK STREET NEIGHBORHOOD COMMERCIAL DISTRICT

1			
		~ 1	Zoning Controls
-	* * * *	***	* * * *

			ACCESSORY DWELLING UNITS
			Boundaries: Within the boundaries of the Polk Street NCD.
C C 722			Controls: An "Accessory Dwelling Unit," as defined in Section 102
§§ 723,	8	}	and meeting the requirements of Section 207(c)(4)_is permitted to be
723.91		207(c)(4)	constructed within an existing building <u>in areas that allow</u> zoned for
			residential use or within an existing and authorized auxiliary structure
			on the same lot, <u>provided that it does not eliminate or reduce a ground-</u>
			story retail or commercial space.

SEC. 724. SACRAMENTO STREET NEIGHBORHOOD COMMERCIAL DISTRICT.

Located in the Presidio Heights neighborhood in north-central San Francisco, the Sacramento Street Neighborhood Commercial District functions as a small-scale linear shopping area. It extends along Sacramento Street between Lyon and Spruce. Interspersed among residential buildings and garages, the district's daytime-oriented retail stores provide a limited array of convenience goods to the immediate neighborhood. Sacramento Street also has many elegant clothing, accessory, and antique stores and services, such as hair salons, which attract customers from a wider trade area. Its numerous medical and business offices draw clients from throughout the City. Evening activity in the district is limited to one movie theater, a few restaurants, and some stores near Presidio Avenue.

The Sacramento Street District controls are designed to promote adequate growth opportunities for development that is compatible with the surrounding low-density residential neighborhood. The building standards monitor large-scale development and protect rear yards at the grade level and above. Most new commercial development is permitted at the first story; general retail uses are permitted at the second story only if such use would not involve conversion of any existing housing units. Special controls are designed to protect existing neighborhood-serving ground-story retail uses. New medical service uses are prohibited at all

stories except a change of use is permitted on the first story or below from a business or professional service use to medical service use under certain circumstances. Personal and business services are restricted at the ground story and prohibited on upper stories. Limits on new ground-story eating and drinking uses, as well as new entertainment and financial service uses, are intended to minimize the environmental impacts generated by the growth of such uses. The daytime orientation of the district is encouraged by prohibiting bars and restricting late-night commercial activity. New hotels and parking facilities are limited in scale and operation to minimize disruption to the neighborhood. Most new automobile and drive-up uses are prohibited to promote continuous retail frontage.

Housing development in new buildings is encouraged above the second story. Existing residential units are protected by limitations on demolitions and prohibitions of upper-story conversions. <u>Accessory Dwelling Units are permitted within the district pursuant to subsection</u>

207(c)(4) of this Code.

Table 724. SACRAMENTO STREET NEIGHBORHOOD COMMERCIAL DISTRICT ZONING CONTROL TABLE

* * * *

No.	Zoning Category	§ References	Sacramento Street Controls by Story		
		§ 790.118	1st	2nd	3rd+

RESID	ENTIAL STANDARDS A	AND USES	×		
* * * *	* * * *	* * * *	* * * *	* * * *	* * * *
724.91	Dwelling Unit Density	§ 207	Generally area § 207(c) <u>#</u>	•	er 800 sq. ft. lot
* * * *	* * * *	* * * *	* * * *		

SPECIFIC PROVISIONS FOR THE SACRAMENTO STREET NEIGHBORHOOD COMMERCIAL DISTRICT

Article 7 Code Section Code Section		Zoning Controls
* * * *	* * * *	* * * *
§§ 724, 724.91	§ 207(c)(4)	ACCESSORY DWELLING UNITS Boundaries: Within the boundaries of the Sacramento Street NCD. Controls: An "Accessory Dwelling Unit," as defined in Section 102 and meeting the requirements of Section 207(c)(4), is permitted to be constructed within an existing building in areas that allow residential use or within an existing and authorized auxiliary structure on the same lot, provided that it does not eliminate or reduce a ground-story retail or commercial space.

SEC. 725. UNION STREET NEIGHBORHOOD COMMERCIAL DISTRICT.

The Union Street Commercial District is located in northern San Francisco between the Marina and Pacific Heights neighborhoods. The district lies along Union Street between Van Ness Avenue and Steiner, including an arm extending north on Fillmore Street to Lombard. The shopping area provides limited convenience goods for the residents of sections of the Cow Hollow, Golden Gate Valley, and Pacific Heights neighborhoods immediately surrounding the street. Important aspects of Union Street's business activity are eating and drinking establishments and specialty shops whose clientele comes from a wide trade area. There are also a significant number of professional, realty, and business offices. Many restaurants and bars as well as the district's two movie theaters are open into the evening hours, and on weekends the street's clothing, antique stores and galleries do a vigorous business.

The Union Street District controls are designed to provide sufficient growth opportunities for commercial development that is in keeping with the existing scale and character, promote

continuous retail frontage, and protect adjacent residential livability. Small-scale buildings and neighborhood-serving uses are promoted, and rear yards above the ground story and at all residential levels are protected. Most commercial development is permitted at the first two stories of new buildings, while retail service uses are monitored at the third story and above. Controls are necessary to preserve the remaining convenience businesses and to reduce the cumulative impacts which the growth of certain uses have on neighborhood residents. Such controls prohibit additional drinking establishments and limit additional eating establishments, entertainment, and financial service uses. Most automobile and drive-up uses are prohibited in order to maintain continuous retail frontage and minimize further traffic congestion. Housing development in new buildings is encouraged above the second story. Existing residential units are protected by limitations on demolitions and upper-story conversions.

Accessory Dwelling Units are permitted within the district pursuant to subsection 207(c)(4) of this Code.

Table 725. UNION STREET NEIGHBORHOOD COMMERCIAL DISTRICT ZONING CONTROL TABLE

* * * *

No.	Zoning Category	§ References	Union Street Controls by Story			
		§ 790.118	1st	2nd	3rd+	

RESIDE	ENTIAL STANDARDS A	ND USES				
* * * *	* * * *	* * * *	* * * *	* * * *	* * * *	
725.91	Dwelling Unit Density	§ 207	Generally, ι area § 207(c) <u>#</u>	up to 1 unit pe	er 600 sq. ft. lo	
* * * *	* * * *	* * * *	* * * *			

SPECIFIC PROVISIONS FOR THE UNION STREET NEIGHBORHOOD COMMERCIAL DISTRICT

Article 7 Code Section	Other Code Section	Zoning Controls		
* * * *	* * * *	* * * *		
§§ 725, 725.91	\$ 207(c)(4)	ACCESSORY DWELLING UNITS Boundaries: Within the boundaries of the Union Street NCD. Controls: An "Accessory Dwelling Unit," as defined in Section 102 and meeting the requirements of Section 207(c)(4), is permitted to be constructed within an existing building in areas that allow residential use or within an existing and authorized auxiliary structure on the same lot, provided that it does not eliminate or reduce a ground-story retail or commercial space.		

SEC. 726. VALENCIA STREET NEIGHBORHOOD COMMERCIAL TRANSIT DISTRICT.

SPECIFIC PROVISIONS FOR THE VALENCIA STREET NEIGHBORHOOD COMMERCIAL TRANSIT DISTRICT

Article 7 Code Section	Other Code Section	Zoning Controls
* * * *	* * * *	* * * *
§§ <u>726,</u>		ACCESSORY DWELLING UNITS
	c	Boundaries: Within the boundaries of the Valencia Street NCT Board of
726.91		Supervisors District 8 extant on July 1, 2015.
	207(c)(4)	Controls: An "Accessory Dwelling Unit," as defined in Section 102
		and meeting the requirements of Section 207(c)(4), is permitted to be

constructed within an existing building <u>in areas that allow</u> zoned for residential use or within an existing and authorized auxiliary structure on the same lot <u>provided that it does not eliminate or reduce a ground-story retail or commercial space</u>.

SEC. 727. 24TH STREET - MISSION NEIGHBORHOOD COMMERCIAL TRANSIT DISTRICT.

The 24th Street – Mission Neighborhood Commercial Transit District is situated in the Inner Mission District on 24th Street between Bartlett Street and San Bruno Avenue. This mixed-use district provides convenience goods to its immediate neighborhood as well as comparison shopping goods and services to a wider trade area. The street has a great number of Latin American restaurants, grocery stores, and bakeries as well as other gift and secondhand stores. Most commercial businesses are open during the day while the district's bars and restaurants are also active in the evening. Dwelling units are frequently located above the ground-story commercial uses.

The 24th Street – Mission Neighborhood Commercial Transit District controls are designed to provide potential for new development consistent with the existing scale and character. Small-scale buildings and neighborhood-serving uses are encouraged, and rear yard corridors above the ground story and at residential levels are protected. Most commercial uses are encouraged at the ground story, while service uses are permitted with some limitations at the second story. Special controls are necessary to preserve the unique mix of convenience and specialty commercial uses. In order to maintain convenience stores and protect adjacent livability, new bars and fast-food restaurants are prohibited, and limitations apply to the development and operation of ground-story full-service restaurants, take-out food and entertainment uses. Continuous retail frontage is maintained and encouraged by prohibiting most automobile and drive-up uses, banning curb cuts, and requiring active,

 pedestrian-oriented ground floor uses. Parking is not required, and any new parking required to be set back or below ground.

Housing development in new buildings is encouraged above the ground story. Housing density is not controlled by the size of the lot but by requirements to supply a high percentage of larger units and by physical envelope controls. Existing housing units are protected by prohibitions on upper-story conversions and limitations on demolitions, mergers, and subdivisions. Given the area's central location and accessibility to the City's transit network, accessory parking for residential uses is not required. <u>Accessory Dwelling Units are permitted on within the district pursuant to subsection 207(c)(4) of this Code.</u>

Table 727. 24TH STREET – MISSION NEIGHBORHOOD COMMERCIAL TRANSIT DISTRICT ZONING CONTROL TABLE

* * * *

No.	Zoning Category	§ References	24th Street – Mission Transit Controls by Story		
		§ 790.118	1st	2nd	3rd+

RESIDENTIAL STANDARDS AND USES						
* * * *	* * * *	* * * *	* * * *	* * * *	* * * *	
727.91	Dwelling Unit Density	§ 207	No densit § 207(c)	y limit <u>#</u>		
* * * *	* * * *	* * * *	* * * *			

SPECIFIC PROVISIONS FOR THE 24TH STREET – MISSION <u>NEIGHBORHOOD</u> <u>COMMERCIAL TRANSIT</u> DISTRICT

Article 7 Code Section	Other Code Section	Zoning Controls
* * * *	* * * *	* * * *
<u> \$727, 727.91</u>	§ 207(c)(4)	ACCESSORY DWELLING UNITS
	\$ 207(0)(1)	Boundaries: Within the boundaries of the 24th Street Mission NCT.

Controls: An "Accessory Dwelling Unit," as defined in Section 102
and meeting the requirements of Section 207(c)(4), is permitted to
be constructed within an existing building in areas that allow
residential use or within an existing and authorized auxiliary
structure on the same lot, provided that it does not eliminate or
reduce a ground-story retail or commercial space.

SEC. 728. 24TH STREET – NOE VALLEY NEIGHBORHOOD COMMERCIAL DISTRICT.

* * * *

SPECIFIC PROVISIONS FOR THE 24TH STREET – NOE VALLEY NEIGHBORHOOD COMMERCIAL DISTRICT

Article 7 Code Section	Other Code Section	Zoning Controls
* * * *	* * * *	* * * *
		ACCESSORY DWELLING UNITS
		Boundaries: Within the boundaries of the 24th Street – Noe Valley
		NCD Board of Supervisors District 8 extant on July 1, 2015.
§§ 728,	c	Controls: An "Accessory Dwelling Unit," as defined in Section 102
728.91	307(a)(4)	and meeting the requirements of Section 207(c)(4), is permitted to be
	207(c)(4)	constructed within an existing building zoned for residential use or
		within an existing and authorized auxiliary structure on the same lot.
		provided that it does not eliminate or reduce a ground-story retail or
		commercial space.

SEC. 729. WEST PORTAL AVENUE NEIGHBORHOOD COMMERCIAL DISTRICT.

Located in the southwestern part of the City, the West Portal Avenue Neighborhood Commercial District stretches for three long blocks along West Portal Avenue from Ulloa

Street to 15th Avenue and extends one block east along Ulloa Street from the Twin Peaks Tunnel entrance to Claremont Boulevard. West Portal Avenue provides a selection of goods and services for customers coming mainly from the surrounding west of Twin Peaks and Sunset single-family residential neighborhoods. The lively, small-scale retail frontage is interrupted at several locations by large-scale financial institutions which take up a large amount of commercial ground-story frontage. More than half of the number of medical, professional and business offices are located at the ground level. Except for one three-movie theater complex, West Portal offers no entertainment uses and its restaurants are mainly family-oriented.

The West Portal Avenue District controls are designed to preserve the existing family-oriented, village character of West Portal Avenue. The building standards limit building heights to 26 feet and two stories and maintain the existing pattern of rear yards at the ground level and above. The height, bulk and design of new development, especially on large lots, should respect the small-scale character of the district and its surrounding residential neighborhoods. Lot mergers creating large lots are discouraged. Individual nonresidential uses require conditional use permits above 2,500 square feet and are restricted to 4,000 square feet as an absolute limit to conform with the existing small use sizes in the district.

Special controls on commercial uses are designed to protect the existing mix of ground-story retail uses and prevent further intensification and congestion in the district. No new financial services are permitted. Because the district and surrounding neighborhoods are well served by the existing number of eating and drinking establishments, new bars, restaurants and take-out food generally are discouraged: any proposed new establishment should be carefully reviewed to ensure that it is neighborhood-serving and family-oriented, and will not involve high-volume take-out food or generate traffic, parking, or litter problems. Medical, business or professional services are permitted at the first two stories, but additional

ground-story locations are to be closely monitored to ensure that the current balance between retail and office uses is maintained. Existing service stations are encouraged to continue operating, but changes in their size, operation, or location are subject to review. Other automotive uses are prohibited. The neighborhood-oriented, retail character of the district is further protected by prohibiting hotels and nonretail uses. The daytime orientation of the district is maintained by prohibitions of entertainment uses and late-night commercial operating hours.

Housing development is limited. Existing residential units are protected by limitations on demolition and prohibition of upper-story conversions; new construction is to be carefully reviewed to ensure appropriate scale, design and compatibility with adjacent development. <u>Accessory Dwelling Units are permitted within the district pursuant to subsection</u>

207(c)(4) of this Code.

Table 729. WEST PORTAL AVENUE NEIGHBORHOOD COMMERCIAL DISTRICT ZONING CONTROL TABLE

* * * *

No.	Zoning Category	§ References	West Portal Avenue Controls by Story			
		§ 790.118	1st	2nd	3rd+	
****	·		· · · · · · · · · · · · · · · · · · ·			

RESIDENTIAL STANDARDS AND USES								
* * * *	* * * *	* * * *	* * * *	* * * *	* * * *			
729.91	Dwelling Unit Density	8 207	Generally, up area <u>#</u> § 207(c)	to 1 unit per 80	00 sq. ft. lot			
* * * *	* * * *	* * * *	* * * *					

SPECIFIC PROVISIONS FOR THE WEST PORTAL AVENUE NEIGHBORHOOD COMMERCIAL DISTRICT

	Article 7 Code Section Other Code Section		Zoning Controls
*	* * *	* * * *	* * * *
\$	§ 729, 729.91	§ 207(c)(4)	ACCESSORY DWELLING UNITS Boundaries: Within the boundaries of the West Portal Avenue NCD. Controls: An "Accessory Dwelling Unit," as defined in Section 102 and meeting the requirements of Section 207(c)(4), is permitted to be constructed within an existing building in areas that allow residential use or within an existing and authorized auxiliary structure on the same lot, provided that it does not eliminate or reduce a ground-story retail or commercial space.

SEC. 730. INNER SUNSET NEIGHBORHOOD COMMERCIAL DISTRICT.

The Inner Sunset Neighborhood Commercial District is located in the Inner Sunset neighborhood, consisting of the NC-2 district bounded by Lincoln Way on the north, Fifth Avenue on the east, Kirkham Street on the south, and Nineteenth Avenue on the west. The shopping area provides convenience goods and services to local Inner Sunset residents, as well as comparison shopping goods and services to a larger market area. The commercial district is also frequented by users of Golden Gate Park on weekends and by City residents for its eating, drinking, and entertainment places. Numerous housing units establish the district's mixed residential-commercial character.

The Inner Sunset District controls are designed to protect the existing building scale and promote new mixed-use development which is in character with adjacent buildings. The building

standards regulate large-lot and use development and protect rear yards above the ground story and at residential levels. To promote the prevailing mixed use character, most commercial uses are directed primarily to the ground story with some upper-story restrictions in new buildings. In order to maintain the balanced mix and variety of neighborhood-serving commercial uses and regulate the more intensive commercial uses which can generate congestion and nuisance problems, special controls prohibit additional eating and drinking uses, restrict expansion and intensification of existing eating and drinking establishments, and limit entertainment and tourist hotels. Prohibitions of most automobile and drive-up uses protect the district's continuous retail frontage.

Housing development in new buildings is encouraged above the ground story. Existing residential units are protected by prohibition of upper-story conversions and limitations on demolitions. <u>Accessory Dwelling Units are permitted within the district pursuant to subsection</u>

207(c)(4) of this Code.

Table 730. INNER SUNSET NEIGHBORHOOD COMMERCIAL DISTRICT ZONING CONTROL TABLE

* * * *

No.	Zoning Category	§ References	Inner Sunset Controls by Story		
	·	§ 790.118	1st	2nd	3rd+
* * * *					
RESIDI	ENTIAL STANDARDS A	ND USES			
* * * *	* * * *	* * * *	* * * *	* * * *	* * * *
730.91	Dwelling Unit Density	§ 207	Generally, uarea <u>#</u> § 207(c)	up to 1 unit pe	r 800 sq. ft. lo
* * * *	* * * *	* * * *	* * * *		

SPECIFIC PROVISIONS FOR THE INNER SUNSET NEIGHBORHOOD COMMERCIAL DISTRICT

Article 7 Code Section	Other Code Section	Zoning Controls
* * * *	* *** ***	
<u> \$\$ 730, 730.91</u>	<u>\$ 207(c)(4)</u>	ACCESSORY DWELLING UNITS Boundaries: Within the boundaries of the Inner Sunset NCD. Controls: An "Accessory Dwelling Unit," as defined in Section 102 and meeting the requirements of Section 207(c)(4), is permitted to be constructed within an existing building in areas that allow residential use or within an existing and authorized auxiliary structure on the same lot, provided that it does not eliminate or reduce a ground-story retail or commercial space.

SEC. 731. NCT-3 - MODERATE-SCALE NEIGHBORHOOD COMMERCIAL TRANSIT DISTRICT.

SPECIFIC PROVISIONS FOR THE NCT-3 DISTRICTS

Article 7 Code Section	Other Code Section	Zoning Controls
**** *** ***		* * * *
		ACCESSORY DWELLING UNITS
§§ <u>731,</u>	c	Boundaries: Within the boundaries of the NCT-3 Districts Board of
731.91	307(-)(4)	Supervisors District 8 extant on July 1, 2015.
	207(c)(4)	Controls: An "Accessory Dwelling Unit," as defined in Section 102
		and meeting the requirements of Section 207(c)(4), is permitted to be

1
2
3
4
5
6
7
8
9
10
11
12
13
14
15
16
17
18
19
20
21
22
23

constructed within an existing building in areas that allow zoned for
residential use or within an existing and authorized auxiliary structure
on the same lot, provided that it does not eliminate or reduce a ground-
story retail or commercial space.

e explored community

SEC. 732. PACIFIC AVENUE NEIGHBORHOOD COMMERCIAL DISTRICT.

* * * *

SPECIFIC PROVISIONS FOR THE PACIFIC AVENUE NEIGHBORHOOD COMMERCIAL DISTRICT

Article 7 Code Section	Other Code Section	Zoning Controls
***	* * * *	* * * *
		ACCESSORY DWELLING UNITS
		Boundaries: Within the boundaries of the Pacific Avenue NCD.
S C 722		Controls: An "Accessory Dwelling Unit," as defined in Section 102
§§ <u>732,</u> 732.91	§	and meeting the requirements of Section 207(c)(4), is permitted to be
732.91	207(c)(4)	constructed within an existing building <u>in areas that allow</u> zoned for
		residential use or within an existing and authorized auxiliary structure
		on the same lot, provided that it does not eliminate or reduce a ground-
		story retail or commercial space.

SEC. 733. UPPER MARKET STREET NEIGHBORHOOD COMMERCIAL TRANSIT DISTRICT.

* * * *

24

25

SPECIFIC PROVISIONS FOR THE UPPER MARKET STREET NEIGHBORHOOD COMMERCIAL TRANSIT DISTRICT

Article 7 Code	Other	
Code	Code	Zoning Controls
Section	Section	

* * * *	* * * *	* * * *
		ACCESSORY DWELLING UNITS
		Boundaries: <i>Board of Supervisors District 8 extant on July 1, 2015</i> Within
		the boundaries of the Upper Market Street NCT.
§§ <u>733,</u>	s.	Controls: An "Accessory Dwelling Unit," as defined in Section 102
733.91	constructed within a residential use or wi	and meeting the requirements of Section 207(c)(4)_is permitted to be
		constructed within an existing building in areas that allow zoned for
		residential use or within an existing and authorized auxiliary structure
		on the same lot, provided that it does not eliminate or reduce a ground-
		story retail or commercial space.

SEC. 733A. NCT-1 - NEIGHBORHOOD COMMERCIAL TRANSIT CLUSTER DISTRICT.

NC-1 Districts are intended to serve as local neighborhood shopping districts, providing convenience retail goods and services for the immediately surrounding neighborhoods primarily during daytime hours. NCT-1 Districts are located near major transit services. They are small mixed-use clusters, generally surrounded by residential districts, with small-scale neighborhood-serving commercial uses on lower floors and housing above. Housing density is limited not by lot area, but by the regulations on the built envelope of buildings, including height, bulk, setbacks, and lot coverage, and standards for residential uses, including open space and exposure, and urban design guidelines. There are prohibitions on access (i.e. driveways, garage entries) to off-street parking and loading on critical stretches of commercial and transit street frontages to preserve and enhance the pedestrian-oriented character and transit function. Residential parking is not required and generally limited. Commercial establishments are discouraged from building excessive accessory off-street parking in order to preserve the pedestrian-oriented character of the district and prevent attracting auto traffic.

NCT-1 Districts are generally characterized by their location in residential neighborhoods. The commercial intensity of these districts varies. Many of these districts have the lowest intensity of commercial development in the City, generally consisting of small clusters with three or more commercial establishments, commonly grouped around a corner; and in some cases short linear commercial strips with low-scale, interspersed mixed-use (residential-commercial) development. Building controls for the NCT-1 District promote low-intensity development which is compatible with the existing scale and character of these neighborhood areas. Commercial development is limited to one story. Rear yard requirements at all levels preserve existing backyard space.

NCT-1 commercial use provisions encourage the full range of neighborhood-serving convenience retail sales and services at the first story provided that the use size generally is limited to 3,000 square feet. However, commercial uses and features which could impact residential livability are prohibited, such as auto uses, financial services, general advertising signs, drive-up facilities, hotels, and late-night activity; eating and drinking establishments are restricted, depending upon the intensity of such uses in nearby commercial districts.

Existing residential units are protected by prohibitions of conversions above the ground story and limitations on demolitions. <u>Accessory Dwelling Units are permitted within the</u> district pursuant to subsection 207(c)(4) of this Code.

Table 733A. NEIGHBORHOOD COMMERCIAL TRANSIT CLUSTER DISTRICT NCT-1NEIGHBORHOOD COMMERCIAL DISTRICT ZONING CONTROL TABLE

* * * *

No.	Zoning Category	§ References	NCT-1 Controls by Story		
		§ 790.118	1st	2nd	3rd+

RESIDENTIAL STANDARDS AND USES

-	* * * *	* * * *	* * * *	* * * *	* * * *	* * * *
	733A.9	Dwelling Unit Density	§ 207	Density restri envelope cor setbacks, ope other applica other Codes, design guide and area plai	Il density limit by cted by physica atrols of height, len space, exposible controls of the as well as by a lines, applicable as of the General eview by the Platon 197.6	ll bulk, sure and his and pplicable e elements al Plan,
	* * * *	* * * *	* * * *	* * * *		

SPECIFIC PROVISIONS FOR THE NCT-1 DISTRICTS

Article 7 Code Section	Other Code Section	Zoning Controls
* * * *	* * * *	* * * *
§§ 733A, 733A.91	<u>\$ 207(c)(4)</u>	ACCESSORY DWELLING UNITS Boundaries: Within the boundaries of the NCT-1 Districts. Controls: An "Accessory Dwelling Unit," as defined in Section 102 and meeting the requirements of Section 207(c)(4), is permitted to be constructed within an existing building in areas that allow residential use or within an existing and authorized auxiliary structure on the same lot, provided that it does not eliminate or reduce a ground-story retail or commercial space.

SEC. 734. NCT-2 – SMALL-SCALE NEIGHBORHOOD COMMERCIAL TRANSIT DISTRICT.

NCT-2 Districts are transit-oriented mixed-use neighborhoods with small scale commercial uses near transit services. The NCT-2 Districts are mixed use districts that

support neighborhood-serving commercial uses on lower floors and housing above. These Districts are well-served by public transit and aim to maximize residential and commercial opportunities on or near major transit services. The District's form is generally linear along transit-priority corridors, though may be concentric around transit stations or in broader areas where multiple transit services criss-cross the neighborhood. Housing density is limited not by lot area, but by the regulations on the built envelope of buildings, including height, bulk, setbacks, and lot coverage, and standards for residential uses, including open space and exposure, and urban design guidelines. There are prohibitions on access (e.g., driveways, garage entries) to off-street parking and loading on critical stretches of commercial and transit street frontages to preserve and enhance the pedestrian-oriented character and transit function. Residential parking is not required and generally limited. Commercial establishments are discouraged from building excessive accessory off-street parking in order to preserve the pedestrian-oriented character of the district and prevent attracting auto traffic.

NCT-2 Districts are intended to provide convenience goods and services to the surrounding neighborhoods as well as limited comparison shopping goods for a wider market. The range of comparison goods and services offered is varied and often includes specialty retail stores, restaurants, and neighborhood-serving offices. The small-scale district controls provide for mixed-use buildings, which approximate or slightly exceed the standard development pattern. Rear yard requirements above the ground story and at residential levels preserve open space corridors of interior blocks.

Most new commercial development is permitted at the ground and second stories.

Neighborhood-serving businesses are strongly encouraged. Eating and drinking and entertainment uses, however, are confined to the ground story. The second story may be used by some retail stores, personal services, and medical, business and professional offices. Parking and hotels are monitored at all stories. Limits on late-night activity, drive-up facilities,

and other automobile uses protect the livability within and around the district, and promote continuous retail frontage.

Housing development in new buildings is encouraged above the ground story. Existing residential units are protected by limitations on demolition and upper-story conversions.

**Accessory Dwelling Units are permitted within the district pursuant to subsection 207(c)(4) of this Code.

Table 734. SMALL-SCALE NEIGHBORHOOD COMMERCIAL TRANSIT DISTRICT NCT-2 ZONING CONTROL TABLE

* * * *

No.	Zoning Category	§ References	NCT-2 Controls by Story		
		§ 790.118	1st	2nd	3rd+

RESID	ENTIAL STANDARDS A	ND USES			
* * * *	* * * *	* * * *	* * * *	* * * *	* * * *
734.91	Dwelling Unit Density	§ 207	Density recontrols of space, excontrols of as by approprietable the Gene	estricted by phof height, bulk, posure and other this and other licable designed elements and ding Departments.	d area plans of lesign review by
* * * *	* * * *	* * * *	* * * *		1977.744

SPECIFIC PROVISIONS FOR THE NCT-2 DISTRICTS

Article 7 Code Section	Other Code Section	Zoning Controls
* * * *	* * * *	* * * *

Supervisors Farrell, Peskin, Wiener BOARD OF SUPERVISORS

§§ 734, 734.91	\$ 207(c)(4)	ACCESSORY DWELLING UNITS Boundaries: Within the boundaries of the NCT-2 Districts. Controls: An "Accessory Dwelling Unit," as defined in Section 102 and meeting the requirements of Section 207(c)(4), is permitted to be constructed within an existing building in areas that allow residential use or within an existing and authorized auxiliary structure on the same lot, provided that it does not eliminate or
		structure on the same lot, provided that it does not eliminate or reduce a ground-story retail or commercial space.

SEC. 735. SOMA NEIGHBORHOOD COMMERCIAL TRANSIT DISTRICT.

The SoMa Neighborhood Commercial Transit District (SoMa NCT) is located along the 6th Street and Folsom Street corridors in the South of Market. The commercial area provides a limited selection of convenience goods for the residents of the South of Market. Eating and drinking establishments contribute to the street's mixed-use character and activity in the evening hours. A number of upper-story professional and business offices are located in the district, some in converted residential units.

The SoMa NCT has a pattern of ground floor commercial and upper story residential units. Controls are designed to permit moderate-scale buildings and uses, protecting rear yards above the ground story and at residential levels. Active, neighborhood-serving commercial development is required at the ground story, curb cuts are prohibited and ground floor transparency and fenestration adds to the activation of the ground story. While offices and general retail sales uses may locate on the second story or above of new buildings, most commercial uses are prohibited above the second story. In order to protect the balance and variety of retail use, bars and liquor stores are allowed with a conditional use. Continuous retail frontage is promoted by prohibiting drive-up facilities, some automobile uses, and new

non-retail commercial uses. Above-ground parking is required to be setback or below ground.

Active, pedestrian-oriented ground floor uses are required.

Housing development in new buildings is encouraged above the ground story. Housing density is not controlled by the size of the lot or by density controls, but by bedroom counts. Given the area's central location and accessibility to the City's transit network, parking for residential and commercial uses is not required. <u>Accessory Dwelling Units are permitted within</u> the district pursuant to subsection 207(c)(4) of this Code.

Table 735. SOMA NEIGHBORHOOD COMMERCIALTRANSIT DISTRICT ZONING CONTROL TABLE

* * * *

No.	Zoning Category	§ References	s SoMa Transit Controls k		by Story	
		§ 790.118	1st	2nd	3rd+	

RESIDENTIAL STANDARDS AND USES							
* * * *	* * * *	* * * *	* * * *	* * * *	* * * *		
735.91	Dwelling Unit Density	§ 207	No density limit by. §§ 207(c) <u>#.</u>				
* * * *	* * * *	* * * *	* * * *				

SPECIFIC PROVISIONS FOR THE SOMA NCT DISTRICTS

Article 7 Code Section	Other Code Section	Zoning Controls
* * * *	* * * *	* * * *
		ACCESSORY DWELLING UNITS
CC 725 725 01	§ 207(c)(4)	Boundaries: Within the boundaries of the SoMa NCT District.
§§ 735, 735.91		Controls: An "Accessory Dwelling Unit," as defined in Section 102
		and meeting the requirements of Section 207(c)(4), is permitted to
		be constructed within an existing building in areas that allow

residential use or within an existing and authorized auxiliary
structure on the same lot, provided that it does not eliminate or
reduce a ground-story retail or commercial space.

The later was a second of the second of the

SEC. 736. MISSION STREET NEIGHBORHOOD COMMERCIAL TRANSIT DISTRICT.

The Mission Street Commercial Transit District is located near the center of San Francisco in the Mission District. It lies along Mission Street between 15th and Cesar Chavez (Army) Street, and includes adjacent portions of 17th Street, 21st Street, 22nd Street, and Cesar Chavez Street. The commercial area of this District provides a selection of goods serving the day-to-day needs of the residents of the Mission District. Additionally, this District serves a wider trade area with its specialized retail outlets. Eating and drinking establishments contribute to the street's mixed-use character and activity in the evening hours.

The District is extremely well-served by transit, including regional-serving BART stations at 16th Street and 24th Street, major buses running along Mission Street, and both cross-town and local-serving buses intersecting Mission along the length of this district. Given the area's central location and accessibility to the City's transit network, accessory parking for residential uses is not required. Any new parking is required to be set back or be below ground.

This District has a mixed pattern of larger and smaller lots and businesses, as well as a sizable number of upper-story residential units. Controls are designed to permit moderate-scale buildings and uses, protecting rear yards above the ground story and at residential levels. New neighborhood-serving commercial development is encouraged mainly at the ground story. While offices and general retail sales uses may locate at the second story of new buildings under certain circumstances, most commercial uses are prohibited above the second story. Continuous retail frontage is promoted by requiring ground floor commercial uses in new developments and prohibiting curb cuts. Housing development in new buildings is

encouraged above the ground story. Housing density is not controlled by the size of the lot but by requirements to supply a high percentage of larger units and by physical envelope controls. Existing residential units are protected by prohibitions on upper-story conversions and limitations on demolitions, mergers, and subdivisions. <u>Accessory Dwelling Units are permitted</u> within the district pursuant to subsection 207(c)(4) of this Code.

Table 736. MISSION STREET NEIGHBORHOOD COMMERCIAL TRANSIT DISTRICT ZONING CONTROL TABLE

* * * *

No.	Zoning Category	§ References	Mission Street Transit Controls b Story		ontrols by
}	·	§ 790.118	1st	2nd	3rd+

****	* *	* * * *	* * * *	* * * *	* * * *
736.91 Dw	elling Unit Density	§ 207	Density restri controls of he space, expos controls of this as by applica applicable ele	•	l envelope acks, open pplicable des, as wel elines, a plans of
* * * * * *	* *	* * * *	* * * *		

SPECIFIC PROVISIONS FOR THE MISSION NCT DISTRICT

	Article 7 Code Section	Other Code Section	Zoning Controls
* *	* * *	* * * *	* * * *
88	736, 736.91	\$ 207(c)(4)	ACCESSORY DWELLING UNITS Boundaries: Within the boundaries of the Mission NCT District

Controls: An "Accessory Dwelling Unit," as defined in Section 102 and meeting the requirements of Section 207(c)(4), is permitted to be constructed within an existing building in areas that allow residential use or within an existing and authorized auxiliary structure on the same lot, provided that it does not eliminate or reduce a ground-story retail or commercial space.

SEC. 737. OCEAN AVENUE NEIGHBORHOOD COMMERCIAL TRANSIT DISTRICT.

The Ocean Avenue Neighborhood Commercial Transit District is located on Ocean Avenue from Howth Street to Manor Drive. Ocean Avenue is a multi-purpose transit-oriented small-scale commercial district that is modeled on the NCT-2 District. Ocean Avenue was developed as a streetcar-oriented commercial district in the 1920s and continues to serve this function, with the K-line streetcar on Ocean Avenue. Numerous other bus lines serve the area, especially the eastern end, where the Phelan Loop serves as a major bus terminus. The eastern end of the district is anchored by the main City College campus and direct linkages to the Balboa Park BART/MUNI rail station a couple blocks to the east, which serves as the southernmost San Francisco station for BART and the terminus of the J, K, and M streetcar lines. Because of the immediate proximity of the BART/MUNI station the district has quick and easy transit access to downtown.

The Ocean Avenue NCT District is mixed use, transitioning from a predominantly oneand two-story retail district to include neighborhood-serving commercial uses on lower floors and housing above. Housing density is limited not by lot area, but by the regulations on the built envelope of buildings, including height, bulk, setbacks, and lot coverage, and standards for residential uses, including open space and exposure, and urban design guidelines. Access (i.e. driveways, garage entries) to off-street parking and loading is generally prohibited on

Ocean Avenue to preserve and enhance the pedestrian-oriented character and transit function of the street. Residential and commercial parking are not required.

The Ocean Avenue NCT District is intended to provide convenience goods and services to the surrounding neighborhoods as well as limited comparison shopping goods for a wider market. The range of comparison goods and services offered is varied and often includes specialty retail stores, restaurants, and neighborhood-serving offices. Buildings may range in height, with height limits generally allowing up to four or five stories. Lots are generally small to medium in size and lot consolidation is prohibited to preserve the fine grain character of the district, unless the consolidation creates a corner parcel that enables off-street parking to be accessed from a side street.

Rear yard requirements above the ground story and at residential levels preserve open space corridors of interior blocks.

Commercial uses are required at the ground level and permitted at the second story.

Housing development in new buildings is encouraged above the ground story. Existing residential units are protected by limitations on demolition and upper-story conversions.

Accessory Dwelling Units are permitted within the district pursuant to subsection 207(c)(4) of this

Accessory Dwelling Units are permitted within the district pursuant to subsection 207(c)(4) of this Code.

Table 737. OCEAN AVENUE NEIGHBORHOOD COMMERCIAL TRANSIT DISTRICT ZONING CONTROL TABLE

No.	Zoning Category	§ References	Ocean Aver	nue Transit C Story	ontrols by
		§ 790.118	1st	2nd	3rd+
* * * *				****	

RESID	RESIDENTIAL STANDARDS AND USES							
* * * *	* * * *	* * * *	* * * *	* * * *	* * * *			
737.91	Dwelling Unit Density	§ 207	Density restr	No residential density limit by lot ar Density restricted by physical enve controls of height, bulk, setbacks, o				

* * * * * * *		space, exposure and other applicable controls of this and other Codes, as well as by applicable design guidelines, applicable elements and area plans of the General Plan, and design review by the Planning Department. §§ 207(c)#, 207.6 * * * *
---------------	--	------------------------------------------------------------------------------------------------------------------------------------------------------------------------------------------------------------------------------------------------------

SPECIFIC PROVISIONS FOR THE OCEAN AVENUE NCT DISTRICT

Article 7 Code Section	Other Code Section	Zoning Controls	
* * * *	* * * *	* * * *	
§§ 737, 737.91	§ 207(c)(4)	ACCESSORY DWELLING UNITS Boundaries: Within the boundaries of the Ocean Avenue NCT District Controls: An "Accessory Dwelling Unit," as defined in Section 102 and meeting the requirements of Section 207(c)(4), is permitted to be constructed within an existing building in areas that allow residential use or within an existing and authorized auxiliary structure on the same lot, provided that it does not eliminate or reduce a ground-story retail or commercial space.	

SEC. 738. GLEN PARK NEIGHBORHOOD COMMERCIAL TRANSIT DISTRICT.

* * * *

ACCESSORY DWELLING UNITS Boundaries: Within the boundaries of the Glen Park NCT Board of Supervisors District 8 extant on July 1, 2015. Controls: An "Accessory Dwelling Unit," as defined in Section 102 and meeting the requirements of Section 207(c)(4), is permitted to be constructed within an existing building in areas that allow zoned for residential use or within an existing and authorized auxiliary structure on the same lot, provided that it does not eliminate or reduce a ground-story retail or commercial space.	1				
meeting the requirements of Section 207(c)(4), is permitted to be constructed within an existing building <i>in areas that allow zoned for</i> residential use or within an existing and authorized auxiliary structure on the same lot, <i>provided that it does not eliminate or reduce a ground-story retail</i>				Boundaries: <u>Within the boundaries of the Glen Park NCT</u> Board of Supervisors District 8 extant on July 1, 2015 .	
			9 207(c)(4)	meeting the requirements of Section 207(c)(4), is permitted to be constructed within an existing building <u>in areas that allow</u> zoned for residential use or within an existing and authorized auxiliary structure on the same lot, <u>provided that it does not eliminate or reduce a ground-story retail</u>	

SEC. 739. NORIEGA STREET NEIGHBORHOOD COMMERCIAL DISTRICT.

The Noriega Street Neighborhood Commercial District is located in the Outer Sunset neighborhood and includes the non-residential currently-zoned NC-2 properties fronting both sides of Noriega Street between 19th and 27th and 30th through 33rd Avenues.

The District provides a selection of convenience goods and services for the residents of the Outer Sunset District. There are a high concentration of restaurants, drawing customers from throughout the City and the region. There are also a significant number of professional, realty, and business offices as well as financial institutions.

The Noriega Street Neighborhood Commercial District controls are designed to promote development that is consistent with its existing land use patterns and to maintain a harmony of uses that support the District's vitality. The building standards allow small-scale buildings and uses, protecting rear yards above the ground story and at residential levels. In new development, most commercial uses are permitted at the first two stories, although certain limitations apply to uses at the second story. Special controls are necessary to preserve the equilibrium of neighborhood-serving convenience and comparison shopping businesses and to protect adjacent residential livability. To protect continuous frontage, drive-up uses are prohibited and active, pedestrian-oriented ground floor uses generally must be provided, unless such uses are authorized by Conditional Use. These controls are designed to encourage the street's active retail frontage, and local fabrication and production of goods.

Accessory Dwelling Units are permitted within the district pursuant to subsection 207(c)(4) of

this Code.

* * * *

Table 739. NORIEGA STREET NEIGHBORHOOD COMMERCIAL DISTRICT ZONING CONTROL TABLE

No. Zoning Category § References Noriega Street Controls by Story § 790.118 1st 2nd 3rd+

RESID	RESIDENTIAL STANDARDS AND USES					
* * * *	* * * *	* * * *	* * * *	* * * *	* * * *	
739.91	Dwelling Unit Density	§ 207	Generally, area <u>#</u> § 207(c)	up to 1 unit p	per 800 sq. ft. lot	
* * * *	* * * *	* * * *	* * * *			

SPECIFIC PROVISIONS FOR THE NORIEGA STREET NEIGHBORHOOD COMMERCIAL DISTRICT

Article 7 Code Section	Other Code Section	Zoning Controls
* * * *	* * * *	* * * *
§§ 739, 739.91	§ 207(c)(4)	ACCESSORY DWELLING UNITS Boundaries: Within the boundaries of the Noriega Street NCD. Controls: An "Accessory Dwelling Unit," as defined in Section 102 and meeting the requirements of Section 207(c)(4), is permitted to be constructed within an existing building in areas that allow residential use or within an existing and authorized auxiliary structure on the same lot, provided that it does not eliminate or reduce a ground-story retail or commercial space.

SEC. 740. IRVING STREET NEIGHBORHOOD COMMERCIAL DISTRICT.

The Irving Street Neighborhood Commercial District is located in the Outer Sunset neighborhood and includes the non-residential currently-zoned NC-2 properties fronting both sides of Irving Street between 19th and 27th Avenues. The District provides a selection of convenience goods and services for the residents of the Outer Sunset District. There are a high concentration of restaurants, drawing customers from throughout the City and the region. There are also a significant number of professional, realty, and business offices as well as financial institutions.

The Irving Street Neighborhood Commercial District controls are designed to promote development that is consistent with its existing land use patterns and to maintain a harmony of uses that support the District's vitality. The building standards allow small-scale buildings and uses, protecting rear yards above the ground story and at residential levels. In new development, most commercial uses are permitted at the first two stories, although certain limitations apply to uses at the second story. Special controls are necessary to preserve the equilibrium of neighborhood-serving convenience and comparison shopping businesses and to protect adjacent residential livability. These controls are designed to encourage the street's active retail frontage, and local fabrication and production of goods.

Accessory Dwelling Units are permitted within the district pursuant to subsection 207(c)(4) of this Code.

Table 740. IRVING STREET NEIGHBORHOOD COMMERCIAL DISTRICT ZONING CONTROL TABLE

No.	Zoning Category	§ References	Irving Stre	et Controls	by Story
		§ 790.118	1st	2nd	3rd+
* * * *					

RESIDENTIAL STANDARDS AND USES						
-	* * * *	* * * *	* * * *	* * * *	* * * *	* * * *

740.91	Dwelling Unit Density	§ 207	Generally, up to 1 unit per 800 sq. ft. lot area <u>#</u> § 207(c)
* * * *	* * * *	* * * *	* * * *

SPECIFIC PROVISIONS FOR THE IRVING STREET NEIGHBORHOOD COMMERCIAL DISTRICT

		DISTRICT
Article 7 Code Section	Other Code Section	Zoning Controls
* * * *	* * * *	* * * *
§§ 740, 740.91	§ 207(c)(4)	ACCESSORY DWELLING UNITS Boundaries: Within the boundaries of the Irving Street NCD. Controls: An "Accessory Dwelling Unit," as defined in Section 102 and meeting the requirements of Section 207(c)(4), is permitted to be constructed within an existing building in areas that allow residential use or within an existing and authorized auxiliary structure on the same lot, provided that it does not eliminate or reduce a ground-story retail or commercial space.

SEC. 741. TARAVAL STREET NEIGHBORHOOD COMMERCIAL DISTRICT.

The Taraval Street Neighborhood Commercial District is located in the Outer Sunset neighborhood and includes the non-residential currently-zoned NC-2 properties fronting both sides of Taraval Street from 19th through 36th Avenues. The District provides a selection of convenience goods and services for the residents of the Outer Sunset District. There are a high concentration of restaurants, drawing customers from throughout the City and the region. There are also a significant number of professional, realty, and business offices as well as financial institutions.

The Taraval Street Neighborhood Commercial District controls are designed to promote development that is consistent with its existing land use patterns and to maintain a harmony of uses that support the District's vitality. The building standards allow small-scale buildings and uses, protecting rear yards above the ground story and at residential levels. In new development, most commercial uses are permitted at the first two stories, although certain limitations apply to uses at the second story. Special controls are necessary to preserve the equilibrium of neighborhood-serving convenience and comparison shopping businesses and to protect adjacent residential livability. These controls are designed to encourage the street's active retail frontage, and local fabrication and production of goods.

Accessory Dwelling Units are permitted within the district pursuant to subsection 207(c)(4) of this Code.

Table 741. TARAVAL STREET NEIGHBORHOOD COMMERCIAL DISTRICT ZONING CONTROL TABLE

No.	Zoning Category	§ References	Taraval Street Controls by Story			
		§ 790.118	1st	2nd	3rd+	
* * * *	J					
RESID	ENTIAL STANDARDS A	ND USES	·····			
* * * *	* * * *	* * * *	* * * *	* * * *	* * * *	
741.91	Dwelling Unit Density	§ 207	Generally, area <u>#</u> § 207(c)	up to 1 unit po	er 800 sq. ft. lo	
* * * *	* * * *	* * * *	* * * *			

SPECIFIC PROVISIONS FOR THE TARAVAL STREET NEIGHBORHOOD COMMERCIAL DISTRICT

Article 7 Code Section	Other Code Section	Zoning Controls	
* * * *	* * * *	* * * *	

		ACCESSORY DWELLING UNITS
		Boundaries: Within the boundaries of the Taraval Street NCD.
		Controls: An "Accessory Dwelling Unit," as defined in Section 102
§§ 741, 741.91	§ 207(c)(4)	and meeting the requirements of Section 207(c)(4), is permitted to
		be constructed within an existing building in areas that allow
		residential use or within an existing and authorized auxiliary
		structure on the same lot, provided that it does not eliminate or
		reduce a ground-story retail or commercial space.

SEC. 742. JUDAH STREET NEIGHBORHOOD COMMERCIAL DISTRICT.

The Judah Street Neighborhood Commercial District is located in the Outer Sunset neighborhood and includes the non-residential currently-zoned NC-2 properties fronting both sides of Judah Street from 29th through 33rd Avenues. The District provides a selection of convenience goods and services for the residents of the Outer Sunset District. There are a high concentration of restaurants, drawing customers from throughout the City and the region. There are also a significant number of professional, realty, and business offices as well as financial institutions.

The Judah Street Neighborhood Commercial District controls are designed to promote development that is consistent with its existing land use patterns and to maintain a harmony of uses that support the District's vitality. The building standards allow small-scale buildings and uses, protecting rear yards above the ground story and at residential levels. In new development, most commercial uses are permitted at the first two stories, although certain limitations apply to uses at the second story. Special controls are necessary to preserve the equilibrium of neighborhood-serving convenience and comparison shopping businesses and to protect adjacent residential livability. These controls are designed to encourage the street's active retail frontage, and local fabrication and production of goods.

Accessory Dwelling Units are permitted within the district pursuant to subsection 207(c)(4) of this Code.

Table 742. JUDAH STREET NEIGHBORHOOD COMMERCIAL DISTRICT ZONING CONTROL TABLE

No. Zoning Category § References Judah Street Controls by Story
§ 790.118 1st 2nd 3rd+

RESID	RESIDENTIAL STANDARDS AND USES					
* * * *	* * * *	* * * *	* * * *	* * * *	* * * *	
742.91	Dwelling Unit Density	§ 207	Generally area <u>#</u> § 207(c)	, up to 1 unit p	oer 800 sq. ft. lot	
* * * *	* * * *	* * * *	* * * *			

SPECIFIC PROVISIONS FOR THE JUDAH STREET NEIGHBORHOOD COMMERCIAL DISTRICT

Article 7 Code Section	Other Code Section	Zoning Controls
* * * *	* * * *	* * * *
§§ 742, 742.91	\$ 207(c)(4)	ACCESSORY DWELLING UNITS Boundaries: Within the boundaries of the Judah Street NCD. Controls: An "Accessory Dwelling Unit," as defined in Section 102 and meeting the requirements of Section 207(c)(4), is permitted to be constructed within an existing building in areas that allow residential use or within an existing and authorized auxiliary structure on the same lot, provided that it does not eliminate or reduce a ground-story retail or commercial space.

SEC. 743. FOLSOM STREET NEIGHBORHOOD COMMERCIAL TRANSIT DISTRICT.

The Folsom Street Neighborhood Commercial Transit District (Folsom Street NCT) is located along Folsom Street in the Western SoMa area, generally between 7th Street and 10th Streets.

The Folsom Street NCT has a pattern of ground floor commercial and upper story residential units. Controls are designed to permit moderate-scale buildings and uses, protecting rear yards above the ground story and at residential levels. Active, neighborhood-serving commercial development is required at the ground story where transparency and fenestration requirements add to the activation at the street level. While offices and general retail sales uses may locate on the second story, most commercial uses are prohibited above the second story. In order to protect the balance and variety of retail use, bars and restaurants are permitted on the ground floor, and liquor stores are allowed with a conditional use. Continuous non-residential frontage is promoted by prohibiting drive-up facilities, some automobile uses, and permitting a mix of commercial and production, distribution, and repair uses. Parking is required to be setback if above grade or locate below ground. Active, pedestrian-oriented ground floor uses are required.

Housing development in new buildings is encouraged above the ground story, and student housing is only permitted in newly constructed buildings. Housing density is not controlled by the size of the lot or by density controls, but by bedroom counts. Given the area's central location and accessibility to the City's transit network, parking for residential and commercial uses is not required. <u>Accessory Dwelling Units are permitted within the district pursuant to subsection 207(c)(4) of this Code.</u>

Table 743. FOLSOM STREET NEIGHBORHOOD COMMERCIAL TRANSIT DISTRICT ZONING CONTROL TABLE

No.	Zoning Category	§ References	Folsom Str	Folsom Street Transit Controls by Story	
		§ 790.118	1st	2nd	3rd+

RESIDENTIAL STANDARDS AND USES						
* * * *	* * * *	* * * *	* * * *	* * * *	* * * *	
743.91	Dwelling Unit Density	§ 207	No densit § 207(c)	No density limit. <u>#</u> § 207(c)		
* * * *	* * * *	* * * *	* * * *			

SPECIFIC PROVISIONS FOR THE FOLSOM STREET NEIGHBORHOOD COMMERCIAL TRANSIT DISTRICT

Article 7 Code Section	Other Code Section	Zoning Controls
* * * *	* * * *	* * * *
§§ 743, 743.91	§ 207(c)(4)	ACCESSORY DWELLING UNITS Boundaries: Within the boundaries of the Folsom Street NCT. Controls: An "Accessory Dwelling Unit," as defined in Section 102 and meeting the requirements of Section 207(c)(4), is permitted to be constructed within an existing building in areas that allow residential use or within an existing and authorized auxiliary structure on the same lot, provided that it does not eliminate or reduce a ground-story retail or commercial space.

SEC. 744. REGIONAL COMMERCIAL DISTRICT.

The Regional Commercial District (RCD) is located along the 9th Street and 10th Street corridors, generally running from Mission Street to Harrison Street, and provides for a wide variety of commercial uses and services to a population greater than the immediate neighborhood. While providing convenience goods and services to the surrounding neighborhood, the RCD corridors are also heavily trafficked thoroughfares into and out of the City that serve shoppers from other neighborhoods and cities.

Large-scale lots and buildings and wide streets distinguish the RCD from smaller-scaled neighborhood commercial streets, although the district also includes small as well as moderately scaled lots. Buildings typically range in height from two to four stories with occasional taller structures.

A diverse commercial environment is encouraged for the RCD. Eating and drinking establishments, general retail, office, certain auto uses, and production, distribution, and repair uses generally are permitted with certain limitations at the first and second stories. Arts activities are encouraged on all floors, but nighttime entertainment uses are prohibited.

Housing development is encouraged at the second story and above, and permitted on the ground floor on smaller lots. Student housing is not permitted, and existing residential units are protected by limitations on demolitions and conversions. <u>Accessory Dwelling Units are permitted within the district pursuant to subsection 207(c)(4) of this Code.</u>

Table 744. REGIONAL COMMERCIAL DISTRICT ZONING CONTROL TABLE

No.	Zoning Category	§ References	Regional Commercial Controls by Story		ontrols by
		§ 790.118	1st	2nd	3rd+

RESIDENTIAL STANDARDS AND USES						
	****	* * * *	* * * *	* * * *	* * * *	* * * *

744.91	Dwelling Unit Density	18 20 <i>7</i>	No density limit. <u>#</u> § 207(c)
* * * *	* * * *	* * * *	* * * *

SPECIFIC PROVISIONS FOR THE REGIONAL COMMERCIAL DISTRICT

Article 7 Code Section	<u>Other Code</u> <u>Section</u>	Zoning Controls
§§ 744, 744.91	§ 207(c)(4)	ACCESSORY DWELLING UNITS Boundaries: Within the boundaries of the Regional Commercial District. Controls: An "Accessory Dwelling Unit," as defined in Section 102 and meeting the requirements of Section 207(c)(4), is permitted to be constructed within an existing building in areas that allow residential use or within an existing and authorized auxiliary structure on the same lot, provided that it does not eliminate or reduce a ground-story retail or commercial space.

SEC. 745. EXCELSIOR OUTER MISSION STREET NEIGHBORHOOD COMMERCIAL DISTRICT.

The Excelsior Outer Mission Street Neighborhood Commercial District is located along Mission Street between Alemany Boulevard and the San Francisco-San Mateo county line. Outer Mission Street is mixed use, combining street-fronting retail businesses on the ground floor and housing on upper floors. The range of comparison goods and services offered is varied and often includes specialty retail stores, restaurants, and neighborhood-serving offices. The area is transit-oriented and the commercial uses serve residents of the area as well as residents and visitors from adjacent and other neighborhoods.

The Excelsior Outer Mission Street Neighborhood Commercial District is intended to provide convenience goods and services to the surrounding neighborhoods as well as limited

comparison shopping goods for a wider market. Housing development in new buildings is encouraged above the second story. Existing residential units are protected by limitations on demolitions and upper-story conversions. Parking for residential and commercial uses is not required. Buildings range in height, with height limits generally allowing up to four stories. Lots vary in size, generally small- or medium-sized with some very large parcels. <u>Accessory</u>

Dwelling Units are permitted within the district pursuant to subsection 207(c)(4) of this Code.

Table 745. EXCELSIOR OUTER MISSION STREET NEIGHBORHOOD COMMERCIAL DISTRICT ZONING CONTROL TABLE

No.	Zoning Category	§ References	Excelsior (Outer Mission by Story	n Controls
		§ 790.118	1st	2nd	3rd+

RESID	RESIDENTIAL STANDARDS AND USES						
* * * *	* * * *	* * * *	* * * *	* * * *	* * * *		
745.91	Dwelling Unit Density	§ 207	Generally, area <u>#</u> § 207(c)				
* * * *	* * * *	* * * *	* * * *				

SPECIFIC PROVISIONS FOR THE EXCELSIOR OUTER MISSION STREET NEIGHBORHOOD COMMERCIAL TRANSIT DISTRICT

	Article 7 Code Section	Other Code Section	Zoning Controls		
,	* * * *	* * * *	* * * *		
	\$ <u>\$ 745, 745.91</u>	<u>§ 207(c)(4)</u>	ACCESSORY DWELLING UNITS Boundaries: Within the boundaries of the Excelsior Outer Mission Street NCD.		

Controls: An "Accessory Dwelling Unit," as defined in Section 102 and meeting the requirements of Section 207(c)(4), is permitted to be constructed within an existing building in areas that allow residential use or within an existing and authorized auxiliary structure on the same lot, provided that it does not eliminate or reduce a ground-story retail or commercial space.

SEC. 746. DIVISADERO STREET NEIGHBORHOOD COMMERCIAL TRANSIT DISTRICT.

The Divisadero Street Neighborhood Commercial Transit District ("Divisadero Street NCT") extends along Divisadero Street between Haight and O'Farrell Streets. Divisadero Street's dense mixed-use character consists of buildings with residential units above ground-story commercial use. Buildings typically range in height from two to four stories with occasional one-story commercial buildings. The district has an active and continuous commercial frontage along Divisadero Street for most of its length. Divisadero Street is an important public transit corridor and throughway street. The commercial district provides convenience goods and services to the surrounding neighborhoods as well as limited comparison shopping goods for a wider market.

The Divisadero Street NCT controls are designed to encourage and promote development that enhances the walkable, mixed-use character of the corridor and surrounding neighborhoods. Rear yard requirements above the ground story and at residential levels preserve open space corridors of interior blocks. Housing development in new buildings is encouraged above the ground story. Existing residential units are protected by limitations on demolition and upper-story conversions. <u>Accessory Dwelling Units are permitted within the district pursuant to subsection 207(c)(4) of this Code.</u>

Consistent with Divisadero Street's existing mixed-use character, new commercial development is permitted at the ground and second stories. Most neighborhood-serving

businesses are strongly encouraged. Controls on new Formula Retail uses are consistent with Citywide policy for Neighborhood Commercial Districts; Eating and Drinking and Entertainment uses are confined to the ground story. The second story may be used by some retail stores, personal services, and medical, business and professional offices. Additional flexibility is offered for second-floor Eating and Drinking, Entertainment, and Trade Shop uses in existing non-residential buildings to encourage the preservation and reuse of such buildings. Hotels are monitored at all stories. Limits on late-night activity, drive-up facilities, and other automobile uses protect the livability within and around the district, and promote continuous retail frontage.

Table 746. DIVISADERO STREET NEIGHBORHOOD COMMERCIAL TRANSIT DISTRICT ZONING CONTROL TABLE

§ References

Divisadero Street *Transit* Controls

No.

Zoning Category

			by Story		
		§ 790.118	1st	2nd	3rd+
* * * *					
RESID	ENTIAL STANDARDS A	ND USES			
* * * *	* * * *	* * * *	* * * *	* * * *	* * * *
746.91	<i>Residential Density</i> , Dwelling <i>Units Density</i>	§ § 207 , 207.1, 207.4, 790.88(a)	Density restriction controls of he space, exposing mix, and other this and other applicable delements and		cal envelope tbacks, open dwelling unit controls of rell as by es, applicable of the General
* * * *	* * * *	* * * *	* * * *		

SPECIFIC PROVISIONS FOR THE DIVISADERO STREET NEIGHBORHOOD COMMERCIAL TRANSIT DISTRICT

Article 7 Code Section	Other Code Section	Zoning Controls
* * * *	* * * *	* * * *
§§ 746, 746.91	\$ 207(c)(4)	ACCESSORY DWELLING UNITS Boundaries: Within the boundaries of the Divisadero Street NCT. Controls: An "Accessory Dwelling Unit," as defined in Section 102 and meeting the requirements of Section 207(c)(4), is permitted to be constructed within an existing building in areas that allow residential use or within an existing and authorized auxiliary structure on the same lot, provided that it does not eliminate or reduce a ground-story retail or commercial space.

SEC. 747. FILLMORE STREET NEIGHBORHOOD COMMERCIAL TRANSIT DISTRICT.

The Fillmore Street Neighborhood Commercial Transit District ("Fillmore Street NCT") extends along Fillmore Street between Bush and McAllister Streets. Fillmore Street's dense mixed-use character consists of buildings with residential units above ground-story commercial use. Buildings range in height from one-story commercial buildings to high-rise towers. Fillmore Street and Geary Boulevard are important public transit corridors. The commercial district provides convenience goods and services to the surrounding neighborhoods as well as shopping, cultural, and entertainment uses that attract visitors from near and far.

The Fillmore Street NCT controls are designed to encourage and promote development that enhances the walkable, mixed-use character of the corridor and surrounding neighborhoods. Rear yard requirements at residential levels preserve open space

corridors of interior blocks. Housing development in new buildings is encouraged above the ground story. Existing residential units are protected by limitations on demolition and upperstory conversions. <u>Accessory Dwelling Units are permitted within the district pursuant to subsection</u> 207(c)(4) of this Code.

Consistent with Fillmore Street's existing mixed-use character, new commercial development is permitted at the ground and second stories. Most neighborhood- and visitor-serving businesses are strongly encouraged. Controls on new Formula Retail uses are consistent with Citywide policy for Neighborhood Commercial Districts; Eating and Drinking and entertainment uses are confined to the ground story. The second story may be used by some retail stores, personal services, and medical, business, and professional offices. Parking and hotels are monitored at all stories. Limits on drive-up facilities and other automobile uses protect the livability within and around the district and promote continuous retail frontage.

Table 747. FILLMORE STREET NEIGHBORHOOD COMMERCIAL TRANSIT DISTRICT ZONING CONTROL TABLE

No.	Zoning Category	§ References	Fillmore Str	eet Transit C Story	ontrols by			
		§ 790.118	1st	2nd	3rd+			
* * * *	* * *							

RESID	ENTIAL STANDARDS A	ND USES			
* * * *	* * * *	* * * *	* * * *	* * * *	* * * *
747.91	<i>Residential Density</i> , Dwelling <i>Units Density</i>	§ § 207 , 207.1, 207.4, 790.88(a)	Density restriction controls of he space, exposing mix, and other this and other applicable de	al density limit be icted by physical eight, bulk, set be sure, required der applicable corrected of Codes, as we esign guidelines de area plans of	al envelope acks, open welling unit ntrols of ll as by , applicable

1
 2
 3

			Plan, and design review by the Planning Department. § <u>§</u> 207(c)#, 207.4, 207.6
* * * *	* * * *	* * * *	* * * *

SPECIFIC PROVISIONS FOR THE FILLMORE STREET NEIGHBORHOOD COMMERCIAL TRANSIT DISTRICT

	Article 7 Code Section	Other Code Section	Zoning Controls
*	* * *	* * * *	* * * *
	S§ 747, 747.91	§ 207(c)(4)	ACCESSORY DWELLING UNITS Boundaries: Within the boundaries of the Fillmore Street NCT. Controls: An "Accessory Dwelling Unit," as defined in Section 102 and meeting the requirements of Section 207(c)(4), is permitted to be constructed within an existing building in areas that allow residential use or within an existing and authorized auxiliary structure on the same lot, provided that it does not eliminate or reduce a ground-story retail or commercial space.

SEC. 748. JAPANTOWN NEIGHBORHOOD COMMERCIAL DISTRICT.

The Japantown Neighborhood Commercial District extends between Geary Boulevard and Post Street from Fillmore Street to Laguna Street, the north side of Post Street from Webster Street to Laguna Street, and Buchanan Street from Post Street to midway between Sutter Street and Bush Street. The character of these streets is largely commercial, including large malls, although there are some residential units above the ground story. Buildings are typically two- to four-stories, although there are two taller hotels. Geary Boulevard, Fillmore Street, and Sutter Street are important public transit corridors. The commercial district

provides convenience goods and services to the surrounding neighborhoods as well as shopping, cultural, and entertainment uses that attract visitors from near and far.

The Japantown Neighborhood Commercial District controls are designed to encourage and promote development that enhances the walkable, commercial character of this area and to support its local and regional role. New commercial development is required on the ground floor and permitted above. Most neighborhood- and visitor-serving businesses are strongly encouraged, including eating, drinking, and retail uses, as long as they do not create a nuisance. Less active commercial uses are encouraged above the ground floor, along with housing and institutional uses. <u>Accessory Dwelling Units are permitted within the district pursuant to subsection 207(c)(4) of this Code.</u>

	Table 748. JAPANTO	WN NEIGHBORHO CONING CONTROL		MERCIAL DIS	STRICT
No.	Zoning Category	§ References	Japa	ntown Contro	ols by Story
		§ 790.118	1st	2nd	3rd+

RESID	RESIDENTIAL STANDARDS AND USES					
* * * *	* * * * * * * * * * * * * * * * * * * *					
31//IX U1	<i>Residential Density,</i> Dwelling <i>Units Density</i>	§§ 207 , 207.1, 207.4, 790.88(a)	_	1 unit per 400 207.4, 207.6	0 sq. ft. lot area	
* * * *	* * * *	* * * *	* * * *			

SPECIFIC PROVISIONS FOR THE JAPANTOWN NEIGHBORHOOD COMMERCIAL DISTRICT

Article 7 Code Section	Other Code Section	Zoning Controls
* * * *	* * * *	* * * *

1			ACCESSORY DWELLING UNITS
2			Boundaries: Within the boundaries of the Japantown NCT.
3			Controls: An "Accessory Dwelling Unit," as defined in Section 102
4	§§ 748, 748.91		and meeting the requirements of Section 207(c)(4), is permitted to
5		§ 207(c)(4)	be constructed within an existing building in areas that allow
6			residential use or within an existing and authorized auxiliary
7		,	structure on the same lot, provided that it does not eliminate or
8			reduce a ground-story retail or commercial space.
9	SEC. 810. CH	INATOWN CON	MMUNITY BUSINESS DISTRICT.

SEC. 810. CHINATOWN COMMUNITY BUSINESS DISTRICT.

SF	SPECIFIC PROVISIONS FOR CHINATOWN COMMUNITY BUSINESS DISTRICT		
Se	ction	Zoning Controls	
* * * *	* * * *	* * * *	
		ACCESSORY DWELLING UNITS	
	,	Boundaries: Within the boundaries of the Chinatown Community Business	
		District.	
§§ <u>810,</u>	§	Controls: An "Accessory Dwelling Unit," as defined in Section 102 and	
810.91	207(c)(4)	meeting the requirements of Section 207(c)(4) is permitted to be	
		constructed within an existing building zoned for residential use or within	
		an existing and authorized auxiliary structure on the same lot <u>, provided that</u>	
		it does not eliminate or reduce a ground-story retail or commercial space	
* * * *	* * * *	* * * *	

SEC. 811. CHINATOWN VISITOR RETAIL DISTRICT.

* * * *

	SPECIFIC PROVISIONS FOR CHINATOWN VISITOR RETAIL DISTRICT			
Sec	ction	Zoning Controls		
* * * *	* * * *	* * * *		
		ACCESSORY DWELLING UNITS		
		Boundaries: Within the boundaries of the Chinatown Visitor Retail District.		
c		Controls: An "Accessory Dwelling Unit," as defined in Section 102 and		
§§ <u>811,</u>	§	meeting the requirements of Section 207(c)(4) is permitted to be		
811.91	207(c)(4)	constructed within an existing building <u>in areas that allow</u> zoned for		
		residential use or within an existing and authorized auxiliary structure on		
		the same lot, provided that it does not eliminate or reduce a ground-story retail		
		or commercial space		
* * * *	* * * *	* * * *		

SEC. 812. CHINATOWN RESIDENTIAL NEIGHBORHOOD COMMERCIAL DISTRICT.

* * * *

SPECI	SPECIFIC PROVISIONS FOR CHINATOWN RESIDENTIAL NEIGHBORHOOD DISTRICT				
Section		Zoning Controls			
* * * *	* * * *	* * * *			
ACCESSORY DWELLING UNITS		ACCESSORY DWELLING UNITS			
§§ <u>812,</u>	§	Boundaries: Within the boundaries of the Chinatown Residential			
812.91	207(c)(4)	Neighborhood District.			
		Controls: An "Accessory Dwelling Unit," as defined in Section 102 and			

		meeting the requirements of Section 207(c)(4) is permitted to be
		constructed within an existing building <u>in areas that allow</u> zoned for
		residential use or within an existing and authorized auxiliary structure on
		the same lot <u>; provided that it does not eliminate or reduce a ground-story retail</u>
		or commercial space.
* * * *	* * * *	* * * *

SEC. 813. RED - RESIDENTIAL ENCLAVE DISTRICT.

Residential Enclave Districts (RED) encompass many of the clusters of low-scale, medium density, predominantly residential neighborhoods located along the narrow side streets of the South of Market area. Within these predominantly residential enclaves lie a number of vacant parcels, parking lots and other properties in open storage use. These properties are undeveloped or underdeveloped and are viewed as opportunity sites for new, moderate-income, in-fill housing.

The zoning controls for this district are tailored to the design needs and neighborhood characteristics of these enclaves and are intended to encourage and facilitate the development of attractive, compatible and economically feasible in-fill housing while providing adequate residential amenities to the site and neighborhood.

Dwelling units are permitted as a principal use. Nonresidential uses, except art related activities, are not permitted, except for certain uses in historic buildings. Existing commercial activities in nonresidential structures may continue as nonconforming uses subject to the termination requirements of Sections 185 and 186. <u>Accessory Dwelling Units are permitted within the district pursuant to subsection 207(c)(4) of this Code.</u>

Table 813
RED – RESIDENTIAL ENCLAVE DISTRICT ZONING CONTROL TABLE
No. Zoning Category § References Residential Enclave Controls

 USE STANDARDS

 813.03 Residential Density
 §§ 124(b), 208
 No density limit #

 §§ 102.9, 123, 124, 127 Generally, 1.0 to 1 floor area ratio

SPE	SPECIFIC PROVISIONS FOR THE RESIDENTIAL ENCLAVE DISTRICT				
<u>Section</u>		Zoning Controls			
		ACCESSORY DWELLING UNITS			
		Boundaries: Within the boundaries of the Residential Enclave District.			
		Controls: An "Accessory Dwelling Unit," as defined in Section 102 and			
§§ 813, 813.03	§ 207(c)(4)	meeting the requirements of Section 207(c)(4) is permitted to be			
		constructed within an existing building in areas that allow residential			
		use or within an existing and authorized auxiliary structure on the same			
		<u>lot</u>			

SEC. 814. SPD - SOUTH PARK DISTRICT.

South Park is an attractive affordable mixed-use neighborhood. The South Park District (SPD) is intended to preserve the scale, density and mix of commercial and residential activities within this unique neighborhood. The district is characterized by small-scale, continuous-frontage warehouse, retail and residential structures built in a ring around an oval-shaped, grassy park. Retention of the existing structures is encouraged, as is a continued mix of uses, family-sized housing units, and in-fill development which contributes positively to the

neighborhood scale and use mix. <u>Accessory Dwelling Units are permitted within the district</u> pursuant to subsection 207(c)(4) of this Code.

Most retail, general commercial, office, service/light industrial, arts, live/work and residential activities are permitted. Group housing, social services, and other institutional uses are conditional uses. Hotels, motels, movie theaters, adult entertainment and nighttime entertainment are not permitted.

* * * *

	SPECIFIC PROVISIONS FOR SPD DISTRICTS				
Article Code Section	Other Code Section	Zoning Controls			
* * * *	* * * *	***			
\$§ 814, 814.03	§ 207(c)(4)	ACCESSORY DWELLING UNITS Boundaries: Within the boundaries of the SPD Districts. Controls: An "Accessory Dwelling Unit," as defined in Section 102 and meeting the requirements of Section 207(c)(4) is permitted to be constructed within an existing building in areas that allow residentia use or within an existing and authorized auxiliary structure on the same lot.			
* * * *	* * * *	***			

SEC. 815. RSD - RESIDENTIAL/SERVICE MIXED USE DISTRICT.

The Residential/Service Mixed Use District (RSD) runs along Harrison St. between 4th St. and 5th St. The RSD serves as a housing opportunity area within the South of Market Mixed Use Districts. The district controls are intended to facilitate the development of high-density, mid-rise housing, including residential hotels and live/work units, while also encouraging the expansion of retail, business service and commercial and cultural arts

activities. <u>Accessory Dwelling Units are permitted are permitted within the district pursuant to subsection 207(c)(4) of this Code.</u>

Residential hotels are subject to flexible standards for parking, rear yard/open space and density. Continuous ground floor commercial frontage with pedestrian-oriented retail activities along major thoroughfares is encouraged.

General office, hotels, nighttime entertainment, adult entertainment, massage establishment, movie theaters and heavy industrial uses are not permitted, except that massages services are authorized as a conditional use in the Residential/Service Mixed Use District when provided in conjunction with full-service spa services.

RSI	Table 815 RSD – RESIDENTIAL/SERVICE MIXED USE DISTRICT ZONING CONTROL TABLE			
No.	No. Zoning § No. Category References		Residential/Service Mixed Use District Controls	
* * * *	* * * *	* * * *	* * * *	
	<u>Residential</u> <u>Density Limit</u>	§ 207(c)(4)	ACCESSORY DWELLING UNITS Boundaries: Within the boundaries of the Residential/Service Mixed Use District. Controls: An "Accessory Dwelling Unit," as defined in Section 102 and meeting the requirements of Section 207(c)(4) is permitted to be constructed within an existing building in areas that allow residential use or within an existing and authorized auxiliary structure on the same lot.	

SEC. 816. SLR – SERVICE/LIGHT INDUSTRIAL/RESIDENTIAL MIXED USE DISTRICT.

The Service/Light Industrial/Residential (SLR) Mixed Use District is designed to maintain and facilitate the growth and expansion of small-scale light industrial, home and

business service, wholesale distribution, arts production and performance/exhibition activities, live/work use, general commercial and neighborhood-serving retail and personal service activities while protecting existing housing and encouraging the development of housing and live/work space at a scale and density compatible with the existing neighborhood.

Housing and live/work units are encouraged over ground floor commercial/service/light industrial activity. New residential or mixed use developments are encouraged to provide as much mixed-income rental housing as possible. Existing group housing and dwelling units would be protected from demolition or conversion to nonresidential use by requiring conditional use review. <u>Accessory Dwelling Units are permitted within the district pursuant to subsection 207(c)(4) of this Code.</u>

General office, hotels, nighttime entertainment, movie theaters, adult entertainment and heavy industrial uses are not permitted.

Table 816
SLR - SERVICE/LIGHT INDUSTRIAL/RESIDENTIAL MIXED USED DISTRICT
ZONING CONTROL TABLE

No.	Zoning Category	§ References	Service/Light Industrial/ Residential Mixed Use District Controls
* * * *	* * * *	* * * *	* * * *
816.03	Residential Density Limit		1:200 for dwelling units <u>#;</u> 1 bedroom for each 70 sq. ft. of lot area for group housing
* * * *	* * * *	* * * *	* * * *

SPECIFIC PROVISIONS FOR SLR DISTRICTS			
Article Code	Other Code Section	Zoning Controls	

Sectio n		
* * * *	* * * *	* * * *
§§ 816, 816.03	<u>§ 207(c)(4)</u>	ACCESSORY DWELLING UNITS Boundaries: Within the boundaries of the SLR Mixed Use District. Controls: An "Accessory Dwelling Unit," as defined in Section 102 and meeting the requirements of Section 207(c)(4) is permitted to be constructed within an existing building in areas that allow residential use or within an existing and authorized auxiliary structure on the same lot.

1 - Marine Land

SEC. 817. SLI – SERVICE/LIGHT INDUSTRIAL DISTRICT.

The Service/Light Industrial (SLI) District is designed to protect and facilitate the expansion of existing general commercial, manufacturing, home and business service, live/work use, arts uses, light industrial activities and small design professional office firms. Existing group housing and dwelling units are protected from demolition or conversion to nonresidential use and development of group housing and low-income affordable dwelling units are permitted as a conditional use. General office, hotels, movie theaters, nighttime entertainment and adult entertainment uses are not permitted. <u>Accessory Dwelling Units are permitted within the district pursuant to subsection 207(c)(4) of this Code.</u>

5	Table 817 SLI – SERVICE/LIGHT INDUSTRIAL DISTRICT ZONING CONTROL TABLE				
No.	No. Zoning Category § References Service/Light Industrial District Controls				
* * * *	* * * *	* * * *	* * * *		

and the state of t	817.03	Residential Density Limit	§ 208	1:200 for dwelling units <u>#;</u> 1 bedroom for each 70 sq. ft. of lot area
	* * * *	* * * *		for group housing * * * *

	SPECIFIC PROVISIONS FOR SLI DISTRICTS				
Article Code Other Code Section Section		Zoning Controls			
* * * *	* * * *	* * * *			
§§ 817, 817.03	\$207(c)(4)	ACCESSORY DWELLING UNITS Boundaries: Within the boundaries of the SLI Mixed Use District. Controls: An "Accessory Dwelling Unit," as defined in Section 102 and meeting the requirements of Section 207(c)(4) is permitted to be constructed within an existing building in areas that allow resident use or within an existing and authorized auxiliary structure on the same lot.			
* * * *	* * * *	* * * *			

SEC. 818. SSO - SERVICE/SECONDARY OFFICE DISTRICT.

The Service/Secondary Office District (SSO) is designed to accommodate small-scale light industrial, home and business services, arts activities, live/work units, and small-scale, professional office space and large-floor-plate "back office" space for sales and clerical work forces. Nighttime entertainment is permitted as a conditional use. Dwelling units and group housing are permitted as conditional uses. Demolition or conversion of existing group housing

or dwelling units requires conditional use authorization. <u>Accessory Dwelling Units are permitted</u> within the district pursuant to subsection 207(c)(4) of this Code.

Office, general commercial, most retail, service and light industrial uses are principal permitted uses. Large hotel, movie theater, adult entertainment and heavy industrial uses are not permitted.

Small hotels of 75 rooms or less are permitted in this District only as a conditional use.

Any such conditional use authorization requires a conditional use finding that disallows project proposals that displace existing Production, Distribution and Repair (PDR) uses.

Table 818 SSO – SERVICE/SECONDARY OFFICE DISTRICT ZONING CONTROL TABLE				
No. Zoning Category § References Service/Secondary Office District Controls				
* * * *	*	* * * *	* * * *	* * * *
		•		1:200 for dwellings <u>#;</u>
318.0	03	Residential Density	§§ 124(b), 207.5, 208	1 bedroom for each 70 sq. ft. of lot area for
				group housing
***	*	* * * *	* * * *	* * * *

	SPECIFIC PROVISIONS FOR SSO DISTRICTS				
Article Code Section	Article Code Other Code Zoning Controls Section				
* * * *	* * * *	* * * *			
<u>§§ 818, 818.03</u>	§207(c)(4)	ACCESSORY DWELLING UNITS Boundaries: Within the boundaries of the SLI Mixed Use District. Controls: An "Accessory Dwelling Unit," as defined in Section 102 and meeting the requirements of Section 207(c)(4) is permitted to be			

		constructed within an existing building in areas that allow residential
		use or within an existing and authorized auxiliary structure on the same lot.
* * * *	* * * *	* * * *

SEC. 827. RINCON HILL DOWNTOWN RESIDENTIAL MIXED USE DISTRICT (RH-DTR).

The Rincon Hill Downtown Residential Mixed Use District (RH-DTR), the boundaries of which are shown in Section Map No. 1 of the Zoning Map, is established for the purposes set forth below.

The RH-DTR District is adjacent to the southern edge of the downtown, generally bounded by Folsom Street, the Bay Bridge, the Embarcadero, and Essex Street. High-density residential uses and supporting commercial and institutional uses are allowed and encouraged within the limits set by height, bulk, and tower spacing controls. Folsom Street is intended to develop as the neighborhood commercial heart of the Rincon Hill and Transbay neighborhoods, and pedestrian-oriented uses are required on the ground floor. Individual townhouse dwelling units with ground floor entries directly to the street are required on streets that will become primarily residential, including First, Fremont, Beale, Main, and Spear Streets.

While lot coverage is limited for all levels with residential uses that do not face onto streets or alleys, traditional rear yard open spaces are not required except in the limited instances where there is an existing pattern of them, such as smaller lots on the Guy Place block. Specific height, bulk, and setback controls establish appropriate heights for both towers and mid-rise podium development and ensure adequate spacing between towers in order to establish a neighborhood scale and ensure light and air to streets and open spaces. Setbacks are required where necessary to provide transition space for ground floor residential uses and

to ensure sunlight access to streets and open spaces. Off-street parking must be located below grade.

Given the need for services and open space resulting from new development, projects will provide or contribute funding for the creation of public open space and community facilities as described in the Rincon Hill Area Plan of the General Plan. The Rincon Hill Streetscape Plan, part of the Area Plan, proposes to enhance and redesign most streets in the district to create substantial new open space amenities, improve pedestrian conditions, and improve the flow of local traffic and transit. Detailed standards for the provision of open spaces, mid-block pathways, and residential entries are provided to ensure that new buildings contribute to creating a public realm of the highest quality in Rincon Hill. <u>Accessory Dwelling Units are</u> <u>permitted within the district pursuant to subsection 207(c)(4) of this Code</u>.

	Table 827 RINCON HILL DOWNTOWN RESIDENTIAL MIXED USE DISTRICT ZONING CONTROL TABLE					
No Zoning Category			Rincon Hill Downtown Residential Mixed Use District Zoning Controls			
* * * *	doutiel Ctondoude a	and Hoos				
Resid	dential Standards a	ind Uses	1			
* * * *	* * * *	* * * *	* * * *			
.47	Residential Density, Dwelling Units	§ 890.88(a)	No Limit. § 207.5(d) <u>#</u> Unit Mix Required § 207.6			
* * * *	****		* * * *			

SPECIFIC PROVISIONS FOR RINCON HILL DOWNTOWN RESIDENTIAL MIXED USE

Section	Zoning Controls

24

25

* * * *	* * * *	* * * *
<u>§ 827.47</u>	§207(c)(4)	ACCESSORY DWELLING UNITS Boundaries: Within the boundaries of the Rincon Hill Downtown Residential Mixed Use District. Controls: An "Accessory Dwelling Unit," as defined in Section 102 and meeting the requirements of Section 207(c)(4) is permitted to be constructed within an existing building in areas that allow residential use or within an existing and authorized auxiliary structure on the same lot.

SEC. 828. TRANSBAY DOWNTOWN RESIDENTIAL DISTRICT (TB-DTR).

The Transbay Downtown Residential District, which is wholly within the Transbay Redevelopment Project Area, comprises mostly publicly owned parcels containing infrastructure or underutilized land related to the Transbay Terminal and former Embarcadero Freeway. This district generally extends along the north side of Folsom Street from Spear to Essex Streets, and between Main and Beale Streets to the north side of Howard Street. Laid out in the Transbay Redevelopment Plan and its companion documents, including the Design for the Development and the Development Controls and Design Guidelines for the Transbay Redevelopment Project, is the comprehensive vision for this underutilized area as a highdensity, predominantly residential, district within walking distance of the downtown core, transit facilities, and the waterfront. The plan for the district includes: a mix of widely-spaced high-rises, mixed with a street-defining base of low- and mid-rise buildings with ground floor townhouses; a public open space on part of the block bounded by Folsom, Beale, Howard, and Main Streets; ground-floor retail along Folsom Street; and several new alleyways to break up the size of the blocks.

(a) **Basic Controls.** Development controls for this district are established in the Transbay Redevelopment Plan as approved by the Planning Commission on December 9, 2004, and January 13, 2005, specifically the Development Controls and Design Guidelines for the Transbay Redevelopment Project. On matters to which these Redevelopment documents are silent, controls in this Code pertaining to the C-3-O District shall apply. <u>The C-3-O District permits construction of Accessory Dwelling Units pursuant to Section 207(c)(4) of thisCode.</u>

SEC. 829. SOUTH BEACH DOWNTOWN RESIDENTIAL MIXED USE DISTRICT (SB-DTR).

The South Beach Downtown Residential Mixed Use District (SB-DTR), the boundaries of which are shown in Section Map No. 1 of the Zoning Map, is established for the purposes set forth below.

The SB-DTR District is adjacent to the southern edge of the downtown, generally bounded by the Bay Bridge, Bryant Street, the Embarcadero, and 2nd Street, and is primarily comprised of the former South Beach Redevelopment Area. High-density residential uses and supporting commercial and institutional uses are allowed and encouraged within the limits set by height, bulk, and tower spacing controls. Individual townhouse dwelling units with ground floor entries directly to the street are generally required on streets.

While lot coverage is limited for all levels with residential uses that do not face onto streets or alleys, traditional rear yard open spaces are not required. Specific height, bulk, and setback controls establish appropriate heights for both towers and mid-rise podium development and ensure adequate spacing between towers in order to establish a neighborhood scale and ensure light and air to streets and open spaces. Setbacks are required where necessary to provide transition space for ground floor residential uses and to ensure sunlight access to streets and open spaces. Off-street parking must be located below grade. <u>Accessory Dwelling Units are permitted within the district pursuant to subsection 207(c)(4) of this Code</u>.

Table 829 SOUTH BEACH DOWNTOWN RESIDENTIAL DISTRICT ZONING CONTROL TABLE					
No. Zoning Category § South Beach Downtown Residential District Zoning Controls					
Resid	lential Standards a	nd Uses			
* * * *	* * * *	* * * *	* * * *		
47	Residential Density, Dwelling Units	§ 890.88(a)	No Limit. § 207.5(d) <u>#</u> Unit Mix Required § 207.6		
* * * *	* * * *	* * * *	* * * *		

SPECIFIC PROVISIONS FOR SOUTH BEACH DOWNTOWN RESIDENTIAL DISTRICT

Section			
* * * *			
		ACCESSORY DWELLING UNITS	
		Boundaries: Within the boundaries of the South Beach Downtown	
		Residential District.	
§ 829.47	§207(c)(4)	Controls: An "Accessory Dwelling Unit," as defined in Section 102 and	
		meeting the requirements of Section 207(c)(4) is permitted to be constructed	
		within an existing building in areas that allow residential use or within an	
		existing and authorized auxiliary structure on the same lot.	

SEC. 840. MUG - MIXED USE-GENERAL DISTRICT.

The Mixed Use-General (MUG) District is largely comprised of the low-scale, production, distribution, and repair uses mixed with housing and small-scale retail. The MUG is designed to maintain and facilitate the growth and expansion of small-scale light industrial,

wholesale distribution, arts production and performance/exhibition activities, general commercial and neighborhood-serving retail and personal service activities while protecting existing housing and encouraging the development of housing at a scale and density compatible with the existing neighborhood.

Housing is encouraged over ground floor commercial and production, distribution, and repair uses. New residential or mixed use developments are encouraged to provide as much mixed-income family housing as possible. Existing group housing and dwelling units would be protected from demolition or conversion to nonresidential use by requiring conditional use review. <u>Accessory Dwelling Units are permitted within the district pursuant to subsection 207(c)(4) of this Code.</u>

Hotels, nighttime entertainment, movie theaters, adult entertainment and heavy industrial uses are not permitted. Office is restricted to the upper floors of multiple story buildings.

	MUG – MIXED USE-0	Table 840 GENERAL DISTRIC	TOONING CONTROL TABLE			
No. Zoning Category § References Mixed Use-General District Co						
* * * *						
Resider	itial Uses					
* * * *	* * * *	* * * *	* * * *			
840.24	Dwelling Unit Density Limit	§§ 124, 207.5, 208	No density limit <u>#</u>			
* * * *	* * * *	* * * *	* * * *			

<u>SPECIFIC PROVISIONS FOR</u> MUG – MIXED USE-GENERAL DISTRICT

<u>Section</u>	Zoning Controls
L	

§ 840.24	<u>§207(c)(4)</u>	ACCESSORY DWELLING UNITS Boundaries: Within the boundaries of the MUG – Mixed Use-General District. Controls: An "Accessory Dwelling Unit," as defined in Section 102 and meeting the requirements of Section 207(c)(4) is permitted to be constructed
		within an existing building in areas that allow residential use or within an existing and authorized auxiliary structure on the same lot.

SEC. 841. MUR - MIXED USE-RESIDENTIAL DISTRICT.

The Mixed Use-Residential District (MUR) serves as a buffer between the higherdensity, predominantly commercial area of Yerba Buena Center to the east and the lowerscale, mixed use service/industrial and housing area west of Sixth Street.

The MUR serves as a major housing opportunity area within the eastern portion of the South of Market. The district controls are intended to facilitate the development of high-density, mid-rise housing, including family-sized housing and residential hotels. The district is also designed to encourage the expansion of retail, business service and commercial and cultural arts activities. <u>Accessory Dwelling Units are permitted within the district pursuant to subsection 207(c)(4) of this Code.</u>

Continuous ground floor commercial frontage with pedestrian-oriented retail activities along major thoroughfares is encouraged. Hotels, nighttime entertainment, adult entertainment and heavy industrial uses are not permitted. Office is limited by residential-to-non residential ratio in new construction.

٨	Table 841 MUR – MIXED USE-RESIDENTIAL DISTRICT ZONING CONTROL TABLE					
No.	No. Zoning Category § References Mixed Use-Residential District Controls					
* * * *						

Residen	Residential Uses				
* * * *	* * * *	* * * *	* * * *		
841.24	Dwelling Unit Density Limit	§§ 124, 207.5, 208	No density limit <i>within</i> <u>#</u>		
* * * *	* * * *	* * * *	* * * *		

<u>SPECIFIC PROVISIONS FOR</u> MUR – RESIDENTIAL DISTRICT

Section	Zoning Controls		
<u>§ 841.24</u>	<u>\$207(c)(4)</u>	ACCESSORY DWELLING UNITS Boundaries: Within the boundaries of the MUR — Mixed Use- Residential District. Controls: An "Accessory Dwelling Unit," as defined in Section 102 and meeting the requirements of Section 207(c)(4) is permitted to be constructed within an existing building in areas that allow residential use or within an existing and authorized auxiliary structure on the same lot.	

SEC. 842. MUO – MIXED USE-OFFICE DISTRICT.

The Mixed Use-Office (MUO) runs predominantly along the 2nd Street corridor in the South of Market area. The MUO is designed to encourage office uses and housing, as well as small-scale light industrial and arts activities. Nighttime entertainment and small tourist hotels are permitted as a conditional use. Large tourist hotels are permitted as a conditional use in certain height districts. Dwelling units and group housing are permitted, while demolition or conversion of existing dwelling units or group housing requires conditional use authorization. Family-sized housing is encouraged. <u>Accessory Dwelling Units are permitted within the district pursuant to subsection 207(c)(4) of this Code.</u>

Office, general commercial, most retail, production, distribution, and repair uses are also principal permitted uses. Adult entertainment and heavy industrial uses are not permitted.

Table 842 MUO – MIXED USE-OFFICE DISTRICT ZONING CONTROL TABLE					
No.	Zoning Category	§ References	Mixed Use-Office District Controls		
* * * *					
Residential Uses					
* * * *	* * * *	* * * *	* * * *		
842.24	Dwelling Unit Density Limit	§§ 124, 207.5, 208	No density limit <u>#</u>		
* * * *	* * * *	* * * *	* * * *		

<u>SPECIFIC PROVISIONS FOR</u> <u>MUO – MIXED USE OFFICE DISTRICT</u>

Section	Zoning Controls		
<u>§ 842.24</u>	<u>\$207(c)(4)</u>	ACCESSORY DWELLING UNITS Boundaries: Within the boundaries of the MUO – Mixed Use-Office District. Controls: An "Accessory Dwelling Unit," as defined in Section 102 and meeting the requirements of Section 207(c)(4) is permitted to be constructed within an existing building in areas that allow residential use or within an existing and authorized auxiliary structure on the same lot.	

SEC. 843. UMU – URBAN MIXED USE DISTRICT.

The Urban Mixed Use (UMU) District is intended to promote a vibrant mix of uses while maintaining the characteristics of this formerly industrially-zoned area. It is also intended to serve as a buffer between residential districts and PDR districts in the Eastern

Neighborhoods. Within the UMU, allowed uses include production, distribution, and repair uses such as light manufacturing, home and business services, arts activities, warehouse, and wholesaling. Additional permitted uses include retail, educational facilities, and nighttime entertainment. Housing is also permitted, but is subject to higher affordability requirements. Family-sized dwelling units are encouraged. Within the UMU, office uses are restricted to the upper floors of multiple story buildings. In considering any new land use not contemplated in this District, the Zoning Administrator shall take into account the intent of this District as expressed in this Section and in the General Plan. <u>Accessory Dwelling Units are permitted within the district pursuant to subsection 207(c)(4) of this Code</u>.

	Table 843 UMU – URBAN MIXED USE DISTRICT ZONING CONTROL TABLE				
No.	Zoning Category	§ References	Urban Mixed Use District Controls		
* * * *					
Residen	tial Uses				
* * * *	* * * * * * * * * * * * * * * * * * * *				
843.24	Dwelling Unit Density	§§ 124, 207.5, 208	No density limit <u>#</u>		
* * * *		* * * *	* * * *		

SPECIFIC PROVISIONS FOR UMU – URBAN MIXED USE DISTRICT

<u>Section</u>	Zoning Controls		
§ 843.24	<u>\$207(c)(4)</u>	ACCESSORY DWELLING UNITS Boundaries: Within the boundaries of the UMU – Mixed Use District. Controls: An "Accessory Dwelling Unit," as defined in Section 102 and meeting the requirements of Section 207(c)(4) is permitted to be constructed	

	within an existing building in areas that allow residential use or within an
į	existing and authorized auxiliary structure on the same lot.

SEC. 844. WMUG – WSOMA MIXED USE-GENERAL DISTRICT.

The WSoMa Mixed Use-General (WMUG) District is largely comprised of the low-scale, production, distribution, and repair uses mixed with housing and small-scale retail. The WMUG is designed to maintain and facilitate the growth and expansion of small-scale light industrial, wholesale distribution, arts production and performance/exhibition activities, general commercial and neighborhood-serving retail and personal service activities while protecting existing housing and encouraging the development of housing at a scale and density compatible with the existing neighborhood.

Housing is encouraged over ground floor commercial and production, distribution, and repair uses. New residential or mixed use developments are encouraged to provide as much mixed-income family housing as possible. Existing group housing and dwelling units will be protected from demolition or conversion to nonresidential use by requiring conditional use review. <u>Accessory Dwelling Units are permitted within the district pursuant to subsection 207(c)(4) of this Code</u>.

Hotels, nighttime entertainment, movie theaters, adult entertainment and heavy industrial uses are not permitted. Office use is restricted to customer-based services on the ground floor.

WMU	IG – WSOMA MIXED	Table 844 USE-GENERAL DI	STRICT ZONING CONTROL TABLE		
No.	No. Zoning Category § References WSoMa Mixed Use-General District Controls				
* * * * Residen	Residential Uses				
* * * *	* * * *	* * * *	* * * *		

844.24	Dwelling Unit Density Limit	§§ 124, 207.5, 208	No density limit <u>#</u>
* * * *	* * * *	* * * *	* * * *

SPECIFIC PROVISIONS FOR WMUG DISTRICTS

Section	Zoning Controls		
* * * *	* * * *	* * * *	
		ACCESSORY DWELLING UNITS	
		Boundaries: Within the boundaries of the WSoMa-Mixed Use General	
		District.	
<u>§ 844.24</u>	§207(c)(4)	Controls: An "Accessory Dwelling Unit," as defined in Section 102 and	
		meeting the requirements of Section 207(c)(4) is permitted to be constructed	
		within an existing building in areas that allow residential use or within an	
		existing and authorized auxiliary structure on the same lot.	

SEC. 845. WMUO – WSOMA MIXED USE-OFFICE DISTRICT.

The WSoMa Mixed Use-Office (WMUO) runs predominantly along the Townsend Street corridor between 4th Street and 7th Street and on 11th Street, from Harrison Street to the north side of Folsom Street. The WMUO is designed to encourage office uses along with small-scale light industrial and arts activities. Nighttime entertainment is permitted, although limited by buffers around RED and RED-MX districts.

Office, general commercial, most retail, production, distribution, and repair uses are also principal permitted uses. Residential uses, large hotels, adult entertainment and heavy industrial uses are not permitted.

Accessory Dwelling Units are permitted within the district pursuant to subsection 207(c)(4) of this Code.

WN	NUO – WSOMA MIXED	Table 845 USE-OFFICE DIS	TRICT ZONING CONTROL TABLE		
No.	o. Zoning Category § References WSoMa Mixed Use-Office District Controls				
	Residential Uses				
* * * *	* * * *	* * * *	* * * *		
845.24	Dwelling Unit Density Limit	§§ 124, 207.5, 208	No density limit <u>#</u>		
* * * *	* * * *	* * * *	* * * *		

SPECIFIC PROVISIONS FOR WMUO DISTRICTS

Section	Zoning Controls	
<u>§ 845.24</u>	<u>\$207(c)(4)</u>	ACCESSORY DWELLING UNITS Boundaries: Within the boundaries of the WSoMa Mixed Use-Office District. Controls: An "Accessory Dwelling Unit," as defined in Section 102 and meeting the requirements of Section 207(c)(4) is permitted to be constructed within an existing building in areas that allow residential use or within an existing and authorized auxiliary structure on the same lot.

SEC. 846. SALI – SERVICE/ARTS/LIGHT INDUSTRIAL DISTRICT.

The Service/Arts/Light Industrial (SALI) District is largely comprised of low-scale buildings with production, distribution, and repair uses. The district is designed to protect and facilitate the expansion of existing general commercial, manufacturing, home and business service, and light industrial activities, with an emphasis on preserving and expanding arts activities. Nighttime Entertainment is permitted although limited by buffers around RED and

RED-MX districts. Residential Uses, Offices, Hotels, and Adult Entertainment uses are not permitted. <u>Accessory Dwelling Units are permitted within the district pursuant to subsection 207(c)(4) of this Code.</u>

SALI -	- SERVICE/ARTS/LIG	Table 846 HT INDUSTRIAL D	ISTRICT ZONING CONTROL TABLE
No.	Zoning Category	§ References	SALI District Controls
* * * *			
Residen	tial Uses		
* * * *	* * * *	* * * *	* * * *
846.24	Dwelling Unit Density Limit	§§ 124, 207.5, 208	No density limit <u>#</u>
* * * *	* * * *	* * * *	* * * *

SPECIFIC PROVISIONS FOR SALI DISTRICTS

Section	Zoning Controls		
* * * *	* * * *	* * * *	
<u>§ 846.24</u>	§207(c)(4)	ACCESSORY DWELLING UNITS Boundaries: Within the boundaries of the SALI Districts. Controls: An "Accessory Dwelling Unit," as defined in Section 102 and meeting the requirements of Section 207(c)(4) is permitted to be constructed within an existing building in areas that allow residential use or within an existing and authorized auxiliary structure on the same lot.	

SEC. 847. RED-MX - RESIDENTIAL ENCLAVE-MIXED DISTRICT.

Residential Enclave-Mixed Districts (RED-MX) encompass some of the clusters of low-scale, medium density, predominantly residential neighborhoods located along the narrow side streets of the Western SoMa area. Many parcels in these residential enclaves are

underdeveloped and represent opportunities for new residential and low-intensity commercial uses.

While residential uses are encouraged throughout these districts, group housing is limited, and student housing and single-room-occupancy units are prohibited. Small-scale retail, restaurants, arts activities, and other commercial uses are principally permitted to create the potential for more active, mixed use alleys. Some automobile-related and production, distribution, and repair uses are also permitted with limitations. Existing commercial activities in nonresidential structures may continue as nonconforming uses subject to the termination requirements of Article 1.7. <u>Accessory Dwelling Units are permitted within the district pursuant to subsection 207(c)(4) of this Code.</u>

RED-	MIX – RESIDENTIAL I	Table 847 ENCLAVE-MIXED D	ISTRICT ZONING CONTROL TABLE			
No.	No. Zoning Category § References Residential Enclave-Mixed <u>District</u> Controls					
* * * * USE ST	ANDARDS					
847.03	Residential Density	§§ 124, 207.5, 208	No density limit <u>#</u>			
* * * *	* * * *	* * * *	* * * *			

SPECIFIC PROVISIONS FOR RESIDENTIAL ENCLAVE-MIXED DISTRICTS

Section	Zoning Controls		
		ACCESSORY DWELLING UNITS	
	1	Boundaries: Within the boundaries of the Residential Enclave-Mixed	
§ 847.24	§207(c)(4)	<u>Districts.</u>	
		Controls: An "Accessory Dwelling Unit," as defined in Section 102 and	
		meeting the requirements of Section 207(c)(4) is permitted to be constructed	

within an existing building in areas that allow residential use or within an existing and authorized auxiliary structure on the same lot.

Section 5. The Administrative Code is hereby amended by revising Section 37.2, to read as follows:

SEC. 37.2. DEFINITIONS.

(r) **Rental Units.** All residential dwelling units in the City and County of San Francisco together with the land and appurtenant buildings thereto, and all housing services, privileges, furnishings and facilities supplied in connection with the use or occupancy thereof, including garage and parking facilities.

The term "rental units" shall not include:

(4) Except as provided in <u>Ss</u>ubsections (A), (B) and (C), dwelling units whose rents are controlled or regulated by any government unit, agency or authority, excepting those unsubsidized and/or unassisted units which are insured by the United States Department of Housing and Urban Development; provided, however, that units in unreinforced masonry buildings which have undergone seismic strengthening in accordance with Building Code Chapters 16B and 16C shall remain subject to the Rent Ordinances to the extent that the ordinance is not in conflict with the seismic strengthening bond program or with the program's loan agreements or with any regulations promulgated thereunder.

(D) The term "rental units" shall include Accessory Dwelling Units constructed pursuant to Section 207(c)(4) of the Planning Code and that have received a

complete or partial waiver of the density limits and the parking, rear yard, exposure, or open space standards from the Zoning Administrator pursuant to Planning Code Section 307(I), provided that the building containing the Accessory Dwelling Unit(s) or any unit within the building is already subject to this Chapter.

Section 6. Scope of Ordinance. In enacting this ordinance, the Board of Supervisors intends to amend only those words, phrases, paragraphs, subsections, sections, articles, numbers, punctuation marks, charts, diagrams, or any other constituent parts of the Municipal Code that are explicitly shown in this ordinance as additions, deletions, Board amendment additions, and Board amendment deletions in accordance with the "Note" that appears under the official title of the ordinance.

Section 7. Severability. If any section, subsection, sentence, clause, phrase, or word of this ordinance is for any reason held to be invalid or unconstitutional by a decision of any court of competent jurisdiction, such decision shall not affect the validity of the remaining portions of the ordinance. The Board of Supervisors hereby declares that it would have passed this ordinance and each and every section, subsection, sentence, clause, phrase, and word not declared invalid or unconstitutional without regard to whether any other portion of this ordinance would subsequently be declared invalid or unconstitutional.

Section 8. Directions to Clerk. The Clerk of the Board of Supervisors is hereby directed to submit a copy of this ordinance to the California Department of Housing and Community

Development within 60 days following adoption pursuant to Section 65852.2(h) of the California Government Code. APPROVED AS TO FORM: DENNIS J. HERRERA, City Attorney By: Deputy City Attorney n:\legana\as2016\1600445\01122365.docx

REVISED LEGISLATIVE DIGEST

(Revised 7/18/16)

[Planning, Administrative Codes - Construction of Accessory Dwelling Units]

Ordinance amending the Planning Code to allow the construction of Accessory Dwelling Units (ADUs, also known as Secondary or In-Law Units) on all lots in the City in areas that allow residential use; amending the Administrative Code to revise the definition of "rental unit" as it applies to ADUs; affirming the Planning Department's determination under the California Environmental Quality Act; making findings of consistency with the General Plan, and the eight priority policies of Planning Code, Section 101.1; adopting findings of public necessity, convenience, and welfare under Planning Code, Section 302; and directing the Clerk to send a copy of this ordinance to the California Department of Housing and Community Development after adoption.

Existing Law

Planning Code Section 207(c)(4) authorizes Accessory Dwelling Units to be constructed within the boundaries of Board of Supervisors Districts 3 and 8 and in buildings undergoing seismic retrofitting. Section 207.2 was enacted in 1984 in response to the State's Second Unit Law (Government Code Section 65852.2); it regulates second units in areas of San Francisco that are not covered by Section 207(c)(4). Administrative Code Section 37.2 defines "rental units" as including Accessory Dwelling Units constructed pursuant to Planning Code Section 207(c)(4), provided that the building containing the ADU(s) or any unit within the building is already subject to the San Francisco Residential Rent Stabilization and Arbitration Ordinance (Administrative Code Chapter 37.)

Amendments to Current Law

The proposed legislation would allow Accessory Dwelling Units to be constructed on any lot in San Francisco that is zoned for residential use under the conditions specified in Planning Code Sections 207(c)(4) and (c)(5). Subsection (c)(4) regulates the construction of an ADU in all zoning districts except for RH-1(D). Subsection (c)(5) allows the construction of an ADU in RH-1(D) zoning districts only as mandated by state law and if it is constructed in strict compliance with the state law standards. Planning Code Section 207.2, which precludes ADUs in RH-1 and RH-1(D) zoning districts and is outdated and no longer applicable, is deleted. As required by current law, a property owner who receives from the City waivers of certain Planning Code requirements in order to construct the ADU(s) must execute an agreement to subject the ADU(s) to the San Francisco Residential Rent Stabilization and Arbitration Ordinance.

New provisions have been added that (1) impose Citywide the current controls for District 3, which allow one ADU in buildings that have four existing Dwelling Units and no limit on the number of ADUs for buildings that have more than four existing Dwelling Units; (2) clarify what

BOARD OF SUPERVISORS Page 1

constitutes the "building envelope" within which an ADU can be built; (3) impose a minimum unit size, (4) prohibit the Planning Department from approving an application to construct an ADU in any building where a tenant has been served a notice of eviction either five years or 10 years prior to the filing of the application, depending on the cause of the eviction; (5) (4) prohibit use of the ADU for short-term rental; (6) prohibit an ADU from being subdivided or separately financed unless, within three years prior to July 11, 2016, the ADU is added to an existing condominium with no Rental Unit and no evictions within 10 years, (7) provide that on lots where an ADU is being added in coordination with seismic retrofitting the new ADU shall maintain the eligibility to enter the condo-conversion lottery along with the building, (8) clarify that in entering into a Regulatory Agreement to subject an ADU to the Rent Ordinance, the landlord is not precluded from establishing the initial rental rate upon vacancy, and (5) (9) prohibit an ADU in a Neighborhood Commercial District or in the Chinatown Community Business or Visitor Retail Districts if accommodating it would either eliminate or reduce a ground-story retail or commercial space or reduce a ground-story retail or commercial space by more than 25%. The Zoning Control Tables in Articles 2, 7 and 8 and corresponding text have been amended to authorize the construction of ADUs. The San Francisco Residential Rent Stabilization and Arbitration Ordinance has been amended to delete from the definition of "rental unit" the requirement that the building in which an ADU is constructed or any unit within the building must already have been subject to the Rent Ordinance.

Background Information

San Francisco has long had a housing shortage. The housing market continues to be tight and housing costs are beyond the reach of many households. The City's Housing Element states that adding new units in existing residential buildings represents a simple and cost-effective method of expanding the City's housing supply.

In Section 65852.2 of the California Government Code, the State Legislature finds and declares that second units are a valuable form of housing in California. Expanding the construction of Accessory Dwelling Units to all lots in San Francisco that are zoned for residential use will provide additional housing. Allowing them in all Neighborhood Commercial Districts will allow more housing in already dense and transit-rich neighborhoods without substantially changing their built character and allow more residents to live within walking distance of transit, shopping, and services.

n:\legana\as2016\1600445\01122424.docx

BOARD OF SUPERVISORS Page 2

June 23, 2016

Ms. Angela Calvillo, Clerk
Honorable Supervisors Peskin, Farrell, and Wiener
Board of Supervisors
City and County of San Francisco
City Hall, Room 244
1 Dr. Carlton B. Goodlett Place
San Francisco, CA 94102

1650 Mission St. Suite 400 San Francisco, CA 94103-2479

Reception: 415.558.6378

Fax: **415.558.6409**

Planning Information: **415.558.6377**

Re:

Transmittal of Planning Department Case Number 2016.004042PCA: Allowing Accessory Dwelling Units Citywide

Board File Nos. 160252 and 160657

Planning Commission Recommendation: Approval with Modifications

Dear Ms. Calvillo and Supervisor Peskin,

On June 16, the San Francisco Planning Commission (hereinafter: Commission) conducted duly noticed public hearings at regularly scheduled meetings to consider the proposed amendments introduced in two separate Ordinances, first by Supervisor Aaron Peskin, and second by Supervisors Farrell and Wiener to allow Accessory Dwelling Units citywide. At the hearing, the Planning Commission recommended approval with modifications for both Ordinances.

Both proposed Ordinance are covered under an Addendum to the 2204 and 2009 Housing Element Final Environmental Impact Report (Case No. 2016-004042ENV), pursuant to California Environmental Quality Act (CEQA) Guidelines Section 15164.

Supervisors, please advise the City Attorney at your earliest convenience if you wish to incorporate the changes recommended by the Commissions.

Please find attached documents relating to the actions of the Commission. If you have any questions or require further information please do not hesitate to contact me.

Sincerely,

Aaron Starr

Manager of Legislative Affairs

Transmital Materials

CASE NO. 2016.004042PCA Allowing Accessory Dwelling Units Citywide

cc:

Lee Hepner, Supervisor Aaron Peskin's Legislative Aide Ann Fryman, Supervisor Scott Wiener's Legislative Aide Kanishka Karunaratne Supervisor Mark Farrell's Legislative Aide Jon Givner, City Attorney Judy Boyajian, City Attorney

Attachments (two hard copies of the following): Planning Commission Resolution Planning Department Executive Summary

Planning Commission Resolution No. 19663 Planning & Administrative Code Text Change

HEARING DATE: JUNE 16, 2016 90 DAY DEADLINE: JUNE 23, 2016 1650 Mission St. Suite 400 San Francisco, CA 94103-2479

Reception: 415.558.6378

Fax:

415.558.6409

Project Name:

Allowing New Accessory Dwelling Units Citywide

Case Number:

2016-004042PCA, [Board File No. 160252]

Initiated by:

Supervisor Peskin / Introduced March 15, 2016

Staff Contact:

Kimia Haddadan, Legislative Affairs

Kimia.haddadan@sfgov.org, 415-575-9068

Reviewed by:

AnMarie Rodgers, Senior Policy Advisor anmarie.rodgers@sfgov.org, 415-558-6395

Planning Information: 415.558.6377

RECOMMENDING THAT THE BOARD OF SUPERVISORS ADOPT A PROPOSED ORDINANCE AMENDING THE PLANNING CODE TO ALLOW THE CONSTRUCTION OF ACCESSORY DWELLING UNITS (ADUS, ALSO KNOWN AS SECONDARY OR IN-LAW UNITS) ON ALL LOTS IN THE CITY IN AREAS THAT ALLOW RESIDENTIAL USE; AMENDING THE ADMINISTRATIVE CODE TO REVISE THE DEFINITION OF "RENTAL UNIT" AS IT APPLIES TO ADUS; AFFIRMING THE PLANNING DEPARTMENT'S DETERMINATION UNDER THE CALIFORNIA ENVIRONMENTAL QUALITY ACT; MAKING FINDINGS OF CONSISTENCY WITH THE GENERAL PLAN, AND THE EIGHT PRIORITY POLICIES OF PLANNING CODE, SECTION 101.1; ADOPTING FINDINGS UNDER PLANNING CODE, SECTION 302; AND DIRECTING THE CLERK TO SEND A COPY OF THIS ORDINANCE TO THE CALIFORNIA DEPARTMENT OF HOUSING AND COMMUNITY DEVELOPMENT AFTER ADOPTION.

WHEREAS, on March 15, 2016, Supervisor Peskin introduced a proposed Ordinance under Board of Supervisors (hereinafter "Board") File Number 160252, which would amend the Planning Code to allow accessory dwelling units citywide; and,

WHEREAS, on May 31, 2016, Supervisors Farrell and Wiener introduced another Ordinance under Board File Number 160657, which would also amend the Planning Code to allow accessory dwelling units citywide; and

WHEREAS, on May 31, 2016, Supervisors Farrell and Wiener sent a letter to the Planning Department (hereinafter "Department") requesting that their Ordinance be heard on the same date as Supervisor Peskin's Ordinance at the Planning Commission (hereinafter "Commission"); and

WHEREAS, the Commission conducted a duly noticed public hearing at a regularly scheduled meeting to consider the proposed Ordinances on June 16, 2016; and,

WHEREAS, the proposed ordinance is covered under an Addendum to the 2004 and 2009 Housing Element Final Environmental Impact Report (Case No. 2016-004042ENV), pursuant to California Environmental Quality Act (CEQA) Guidelines Section 15164; and

Planning Commission Resolution No. 19663 CASE NO. 2016-004042PCA June 16, 2016 Allowing New Accessory Dwelling Units Citywide

WHEREAS, the Planning Commission has heard and considered the testimony presented to it at the public hearing and has further considered written materials and oral testimony presented on behalf of Department staff and other interested parties; and

WHEREAS, all pertinent documents may be found in the files of the Department, as the custodian of records, at 1650 Mission Street, Suite 400, San Francisco; and

WHEREAS, the Planning Commission has reviewed the proposed Ordinance; and

MOVED, that the Planning Commission hereby recommends that the Board of Supervisors approve with modifications the proposed ordinance.

The following are the Commission's recommended modifications:

- Remove the cap on number of ADUs allowed per lot in mid to large sized buildings (5 or more units) and maintain a one ADU per lot cap for smaller buildings (less than 5 units). Establish a minimum unit size. Among the ADU programs currently available in San Francisco, ADUs in buildings undergoing seismic retrofitting have been the most common type of ADU permits the Department has received. Buildings eligible for the mandatory seismic retrofitting are suitable candidates for new ADUs: the property owner already has to undertake construction, and new units would help offset the costs. Under this program, there is no limit on how many ADUs can be added on a lot so long as other physical controls are met and applicable Planning Code requirements. While the applications for ADUs under the soft story seismic program include on average less than two-units per building, some buildings propose up to 5 ADUs per lot. Currently, there are 68 ADUs under review in projects that proposed either more than two ADUs or propose two ADUs in buildings of 5-10 units. These 68 ADUs would not be lawful per the controls in the proposed Ordinance. Imposing a cap of two ADUs per building would not allow efficient use of available space in buildings. The proposed recommendation would maintain a cap of one ADU in smaller buildings (4 or less units) to preserve the smaller scale character of the building. For large buildings (5 or more units), the number of ADUs would remain limited by the available space on the ground floor, as well as the Building and Planning Code requirements (means of egress, exposure, bike parking, etc.).
- 2. Clarify that "existing built envelope" includes spaces that can be filled in without notification as listed in the Zoning Administrator Bulletin No.4 that are exempt from the notification requirements of the Planning Code. If ADUs are limited to the existing built envelope, staff proposes this recommendation. Currently space under the bay windows, cantilevered room, etc. can be filled in without notification per the Zoning Administrator Bulletin Number 4. The recommendation would allow ADUs to be expanded into these spaces, which would help make ADUs possible that are otherwise infeasible due to exposure or other code requirements.
- 3. Further study to allow or prohibit ADUs to be subdivided and sold separately, especially in condominium buildings.

SAN FRANCISCO
PLANNING DEPARTMENT

Planning Commission Resolution No. 19663 CASE NO. 2016-004042PCA
June 16, 2016 Allowing New Accessory Dwelling Units Citywide

4. Modify the provision in Section 207(c)(4)(vi)(c), allowing a building to be raised 3 feet, to refer to the correct Building Code (Chapter 34) that requires full seismic retrofitting and not the soft story retrofitting(Chapter 34B). Clarify that this height increase is exempt from the existing built envelope limitation for ADUs in those eligible buildings. Currently Section 207(c)(4)(vi)(c) of the Code refers to Chapter 34(B) of the Building Code regarding where a building can be raised 3 feet when undergoing seismic retrofitting. Chapter 34(b) discusses soft story seismic retrofitting which does not actually allow the three foot height increase. This provision is allowed in Chapter 34 of the Building Code which discusses full seismic retrofitting of a building (on all floors). Staff recommends correcting this reference so that it would not be tied to the soft story seismic retrofitting but to full seismic retrofitting per Chapter 34.

FINDINGS

Having reviewed the materials identified in the preamble above, and having heard all testimony and arguments, this Commission finds, concludes, and determines as follows:

- 1. Allowing ADUs within existing residential buildings is a pragmatic infill strategy to create more housing. This strategy is crucial for San Francisco's housing market in multiple aspects. First, adding apartments to existing, older housing stock complements the current housing development trends in San Francisco, which primarily occurs on lots that are significantly underdeveloped or vacant. Second, this existing housing stock provides limited available rental housing to the market as many of these buildings are also under rent control where the turnover rate of units for rental is generally low. Lastly, this infill strategy would create more apartments in the areas of the city without increasing building heights or altering the built form. Such small-scale residential infill could create additional homes for existing and future San Franciscans spread throughout the city.
- 2. ADUs are usually located on the ground floor in space that was previously used for parking or storage, and as a result typically have lower ceilings heights. These units will also likely have less light exposure due to smaller windows or windows facing smaller open areas, and side entrances due to location of the unit on the lot. Such subordinate characteristics of ADUs result in lower rents compared to the rental rates of a unit in a newly developed building. Further, the lower rents would accommodate populations that are not adequately being served by the market: younger households, small families, senior and elderly individuals and so forth. Estimated rents for ADUs citywide would provide more rental housing affordable to these households earning 80% to 145% AMI.
- 3. General Plan Compliance. The proposed Ordinance and the Commission's recommended modifications are consistent with the Objectives and Policies of the General Plan:

OBJECTIVE 1

IDENTIFY AND MAKE AVAILABLE FOR DEVELOPMENT ADEQUATE SITES TO MEET THE CITY'S HOUSING NEEDS, ESPECIALLY PERMANENTLY AFFORDABLE HOUSING.

POLICY 1.5

Consider secondary units in community plans where there is neighborhood support and when other neighborhood goals can be achieved, especially if that housing is made permanently affordable to lower-income households.

The proposed Ordinance would allow Accessory Dwelling units citywide in pursuit of goals to increase housing opportunities. San Francisco is in dire need for more housing due to high demand. Allowing ADUs in residential properties is an infill housing strategy and would provide one housing option among many options needed for San Francisco. This change in land use controls is not part of a traditional "community planning effort" as the Planning Department would typically pursue. However, the proposal emanates from an elected official who has done their own outreach. The Commission listened to the public comment and considered the outreach completed by the Board Member and finds that there is sufficient community support and compelling public goals in the interest of the neighborhoods and City, to warrant the undertaking of this change.

OBJECTIVE 7

SECURE FUNDING AND RÉSOURCES FOR PERMANENTLY AFFORDABLE HOUSING, INCLUDING INNOVATIVE PROGRAMS THAT ARE NOT SOLELY RELIANT ON TRADITIONAL MECHANISMS OR CAPITAL.

POLICY 7.7

Support housing for middle income households, especially through programs that do not require a direct public subsidy.

ADUs are subordinate to the original unit due to their size, location of the entrance, lower ceiling heights, etc. ADUs are anticipated to provide a lower rent compared to the residential units developed in newly constructed buildings and therefore the proposed Ordinance would support housing for middle income households.

- Planning Code Section 101 Findings. The proposed amendments to the Planning Code are consistent with the eight Priority Policies set forth in Section 101.1(b) of the Planning Code in that:
 - 1. That existing neighborhood-serving retail uses be preserved and enhanced and future opportunities for resident employment in and ownership of such businesses enhanced;
 - The proposed Ordinance would not have a negative impact on neighborhood serving retail uses and will not impact opportunities for resident employment in and ownership of neighborhood-serving retail.
 - That existing housing and neighborhood character be conserved and protected in order to preserve the cultural and economic diversity of our neighborhoods;
 - The proposed Ordinance would not have a negative effect on housing or neighborhood character. The new units would be built within the existing building envelope and therefore would impose minimal impact on the existing housing and neighborhood character.
 - That the City's supply of affordable housing be preserved and enhanced;

The proposed Ordinance would not have an adverse effect on the City's supply of affordable housing and aims to create units affordable to middle income households. The ordinance would, if adopted, increase the number of rent-controlled units in San Francisco.

Planning Commission Resolution No. 19663 CASE NO. 2016-004042PCA June 16, 2016 Allowing New Accessory Dwelling Units Citywide

- 4. That commuter traffic not impede MUNI transit service or overburden our streets or neighborhood parking;
 - The proposed Ordinance would not result in commuter traffic impeding MUNI transit service or overburdening the streets or neighborhood parking.
- 5. That a diverse economic base be maintained by protecting our industrial and service sectors from displacement due to commercial office development, and that future opportunities for resident employment and ownership in these sectors be enhanced;
 - The proposed Ordinance would not cause displacement of the industrial or service sectors due to office development, and future opportunities for resident employment or ownership in these sectors would not be impaired.
- 6. That the City achieve the greatest possible preparedness to protect against injury and loss of life in an earthquake;
 - The proposed Ordinance would not have an impact on City's preparedness against injury and loss of life in an earthquake.
- 7. That the landmarks and historic buildings be preserved;
 - The proposed Ordinance would not have a negative impact on the City's Landmarks and historic buildings as the new units would be added under the guidance of local law and policy protecting historic resources, when appropriate. Further, the additional income that may be gained by the property owner may enable the property owner to pursue a higher standard of maintenance for the building.
- 8. That our parks and open space and their access to sunlight and vistas be protected from development;
 - The proposed Ordinance would not have an impact on the City's parks and open space and their access to sunlight and vistas.
- 8. Planning Code Section 302 Findings. The Planning Commission finds from the facts presented that the public necessity, convenience and general welfare require the proposed amendments to the Planning Code as set forth in Section 302.

Planning Commission Resolution No. 19663 CASE NO. 2016-004042PCA June 16, 2016 Allowing New Accessory Dwelling Units Citywide

NOW THEREFORE BE IT RESOLVED that the Commission hereby recommends that the Board ADOPT the proposed Ordinance with modifications as described in this Resolution.

I hereby certify that the foregoing Resolution was adopted by the Commission at its meeting on June 16, 2016.

Jonas P. Ionin

Commission Secretary

AYES:

Johnson, Moore, Richards, Wu

NAYS:

Antonini

ABSENT:

Fong

RECUSED:

Hillis

ADOPTED:

June 16, 2016

Executive Summary

Planning and Administrative Code Text Change

HEARING DATE: JUNE 16, 2016 90 DAY DEADLINE: JUNE 23, 2016

Date:

June 09, 2016

Project Name:

Allowing New Accessory Dwelling Units Citywide

Case Number:

2016-004042PCA, [Board File No. 160252]

Initiated by:

Supervisor Peskin / Introduced March 15, 2016

Staff Contact:

Kimia Haddadan, Legislative Affairs

Kimia.haddadan@sfgov.org, 415-575-9068

Reviewed by:

AnMarie Rodgers, Senior Policy Advisor

anmarie.rodgers@sfgov.org, 415-558-6395

Recommendation:

Recommend Approval with Modifications

Note: On May 31, 2016, Supervisors Farrell and Wiener sponsored an Ordinance that would also allow Accessory Dwelling Units (hereinafter "ADU"s) citywide. On the same date, these Supervisors sent a letter to the Planning Department (hereinafter "Department") requesting that their Ordinance be heard on the same date as Supervisor Peskin's Ordinance at the Planning Commission (hereinafter "Commission"). Upon consideration, the Department decided to discuss both Ordinances at the June 16 Commission hearing. Due to the short-time frame, this case report addresses the Ordinance sponsored by Supervisor Peskin. However, the content and Department recommendations would generally apply to both Ordinances. Below is a list of provisions in the Ordinance proposed by Supervisors Farrell and Wiener that are different than Supervisor Peskin's original Ordinance and any associated recommendations by the Department.

- Allow one ADU per lot in buildings with 4 or less units, and no limit on number of ADUs for buildings with more than 4 units → This provision is similar to staff recommendation number 1.
- 2. RH-1(D) parcels would not be eligible for the ADU program described in the Planning Code but would be allowed as mandated by State Law
- 3. Allow reduction of a ground-story retail or commercial space up to 25% in Neighborhood Commercial Districts or Chinatown Community Business or Visitor Retail District. → This issue is discussed in recommendation number 3. The Department supports allowing a limited reduction in commercial space.
- 4. Allow subdivision and separate sales for ADUs. → This provision is similar to staff recommended modification number 6.
- 5. Clarifies the definition of built envelope to include spaces listed in the Zoning Administrator Bulletin No. 4, as well as infilling underneath rear extension. → This provision is similar to staff recommended modification number 4. Infilling underneath rear extensions is a portion of staff recommended modification number 3.

1650 Mission St. Suite 400 San Francisco, CA 94103-2479

Reception: 415.558.6378

Fax:

415.558.6409

Planning Information: 415.558.6377

PLANNING & ADMINISTRATIVE CODE AMENDMENTS

The proposed Ordinance would amend the Planning Code to allow the construction of Accessory Dwelling Units (ADUs, also known as Secondary or In-Law Units) on all lots in the City in areas that allow residential use; amending the Administrative Code to revise the definition of "rental unit" as it applies to ADUs; affirming the Planning Department's determination under the California Environmental Quality Act; making findings of consistency with the General Plan, and the eight priority policies of Planning Code, Section 101.1; adopting findings under Planning Code, Section 302; and directing the Clerk to send a copy of this Ordinance to the California Department of Housing and Community Development after adoption.

The Way It Is Now:

- 1. Currently, San Francisco allows new ADUs in all residential buildings in Supervisor Districts 3 and 8, and also in buildings that are undergoing voluntary or mandatory seismic retrofitting¹.
 - In District 3 and District 8, ADUs are not allowed in RH-1(D) parcels.
 - In buildings undergoing seismic retrofitting, ADUs are not allowed in either RH-1 or RH-1 (D) zoned parcels.
- 2. The number of ADUs allowed per parcel varies under the various programs and geographies.
 - For ADUs in buildings undergoing seismic retrofitting there is no limit on how many ADUs can be built.
 - Within District 8 and within buildings with more than ten units, two ADUs can be added. However, in District 8 buildings with ten or less units, only one ADU can be added.
 - Within District 3 and within buildings with five or more units, there is no limit on how many ADUs that can be added. However, within District 3 buildings with less than five units, only one ADU can be added.
- 3. Restrictions:
 - ADUs can only be built within the existing built envelope.
 - ADUs cannot use space from an existing unit.
- Waivers:
 - Certain provisions of the Planning Code such as rear yard, open space, partial exposure, and parking may be waived by the Zoning Administrator. The Zoning Administrator may reduce the exposure requirement so that qualifying windows may face an open area that is no less than 15'X15' and is open to the sky.
 - Under seismic program and if allowed by the Building Code, a building may be raised up to three fee to satisfy the minimum ground floor ceiling height requirements. This height increase is exempt from notification requirements of Sections 311 and 312 of the Planning Code.
- 5. Applicability of Rent Control Ordinance:

¹ See Planning Code Section 207(c)(4).

• For ADUs that receive waivers from Planning Code requirements, if the original building is subject to rent control, the ADU(s) would also be subject to rent control².

6. Monitoring:

Currently, the Department is required to monitor the affordability of ADUs
through inquiring rent information from property owners. The Code requires the
Department to publish a report by April 1, 2016 to describe and evaluate the
types of units being developed and their affordability rates. Subsequent years,
this information would be included in the Housing Inventory. The Department is
also required to inquire from property owners at the time of application whether
or not they intend to use the ADU as short-term rentals.

The Way It Would Be:

- 1. ADUs would be permitted citywide in any zoning district where a residential building already exists.
- 2. The number of ADUs allowed per parcel would reflect the existing controls in District 8. In buildings with more than 10 units, two ADUs can be added, and in buildings with 10 or less units, one ADU could be added. This means that the number of ADUs allowed per parcel in District 3, and under the seismic retrofit program would be decreased.
- 3. Restrictions:
 - a) Restrictions Maintained:
 - ADUs would still only be built within the existing built envelope; this control would also be incorporated into the definition of ADUs in Section 102.
 - ADUs would be still not allowed to use space from an existing unit.

b)Restrictions Added:

- ADUs would be prohibited from eliminating or reducing a ground-story retail or commercial space in Neighborhood Commercial Districts, or in the Chinatown Community Business or Visitor Retail District.
- ADUs could not be merged with an original unit(s).
- ADUs could not be subdivided and sold separately.
- ADUs could not be used for short-term rentals.
- ADUs could not be built in a building with the following no-fault eviction history:
 - i. owner move-in³ eviction within five year prior to the permit application date for ADU, or
 - ii. within 10 years prior to the application of ADUs: condo conversion, demolition, temporary evictions for capital improvements, substantial

² Administrative Code Section 37.2 defines "rental units" as including Accessory Dwelling Units constructed pursuant to Planning Code Section 207(c)(4), provided that the building containing the ADU(s) or any unit within the building is already subject to the San Francisco Residential Rent Stabilization and Arbitration Ordinance (Administrative Code Chapter 37.)

³ Section 37.9(a)(8) of the Administrative Code

CASE NO. 2016-004042PCA Allowing New Accessory Dwelling Units Citywide

rehabilitation, Ellis Act withdrawals, temporary eviction due to lead remediation⁴.

4. Waivers:

- The waivers from rear yard, open space, partial exposure, and parking would still be available.
- The exemption from notification requirements of Sections 311 and 312 of the Planning Code in case of raising a building for three feet in buildings undergoing seismic retrofitting would no longer be available.
- 5. Applicability of Rent Control Ordinance:
 - This provision remains unchanged but would be structured under a newly defined Regulatory Agreement.
- 6. Monitoring:
 - The requirements remain intact except for the dates. Planning would develop an annual report until April 1, 2019 to evaluate types of units developed, the affordability of those units, and the use of these units as short-term rentals. Subsequent years, this information would be included in the Housing Inventory.

BACKGROUND

ADUs have been promoted as an important housing strategy in recent years in San Francisco and many other cities. They have been part of the existing housing stock in San Francisco for decades, especially post WWII, in form on unauthorized "in-law units." Government Code Section

65852.2 (a.k.a. second-unit law) was enacted in 1982 and has been amended four times (1986,

1990, 1994 and 2002) to encourage the creation of second-units while maintaining local flexibility

for unique circumstances and conditions. This State law requires jurisdictions to allow secondary units, units added to single family homes in single family or multi-family zoned areas. In 2014, San Francisco developed an official program that allowed ADUs in certain areas of the city. Ordinance 0049-14 allowed ADUs as a pilot program in the Castro NCD and within a quartermile buffer. This Ordinance was adapted in parallel with another ordinance that allowed legalizing existing unauthorized units which had been built beyond density limits. These two ordinances represented a turning point in the City's long-standing approach which had previously always required removal of these units. Subsequently in April 2015, Ordinance 030-15 allowed new ADUs in buildings that are undergoing mandatory or voluntary seismic retrofitting across the city. Lastly, in October 2015, the ADU program was further expanded to the entire Supervisorial District 8, replacing the Castro pilot program. It was also allowed in Supervisorial District 3. The proposed Ordinance would expand the ADU program citywide.

What is an Accessory Dwelling Unit?

An ADU is a residential unit added to an existing building or lot where residential uses are allowed. ADUs are subordinate to the other residential units due to their smaller size, location,

⁴ Administrative Code Sections 37.9(a)(9)-(14) respectively.

location of the entrance, low ceiling heights, less light exposure, and so forth. Also known as secondary units, in-law units, or granny flats, ADUs are generally developed using uninhabited spaces within a lot, whether a garage, storage, rear yard, or an attic. These units are entirely independent from the primary unit or units, with independent kitchen, bathroom, sleeping facilities, and access to the street; however, they may share laundry facilities, yards, and other traditional types of common spaces with the primary unit(s).

State Law for ADUs

State Law regulates Accessory Dwelling Units under the definition of "secondary units". Under State Law, Secondary Units are units added to an existing single-family home in single-family or multi-family zoned areas.

As stated previously, State Law currently authorizes but does not require local jurisdictions to adopt an ordinance imposing standards on secondary units and designating areas within single family or multi-family zoned areas where they would be allowed. In the absence of an ordinance local jurisdictions are required to ministerially (A.K.A. without a discretionary action) approve a permit for a second unit that complies with the state standards within 120 days.

More recently, there have been three new, pending State bills under review related to ADUs.

- 1. Pending State Senate Bill, SB 1069⁵, would require local jurisdictions to pass an ordinance to allow ADUs and no longer authorizes a jurisdiction to totally preclude them. It would shorten the ministerial review period for ADUs from 120 days to 90 days. Ministerial approval is required for one ADU on a lot in zoned for single-family residential use if the ADU is contained within the existing space of a single family residence or accessory structure has independent exterior access from the existing residence, and the side and rear setbacks are sufficient for fire safety. Lastly, it would prohibit requiring parking for ADUs under certain circumstances.
- Pending Assembly Bill AB 22996 would restrict controls that jurisdictions may impose on ADUs including: parking and other physical requirements such as setback.
- 3. Pending Assembly Bill AB24067 would introduce a new concept for the creation of units called a "junior accessory dwelling unit". This unit could only occur in single-family residential zones. A junior accessory dwelling unit would be defined as a unit that is no more than 500 square feet in size, contained entirely within an existing single-family structure, and may include separate sanitation facilities or share sanitation facilities with

⁵ http://leginfo.legislature.ca.gov/faces/billCompareClient.xhtml?bill_id=201520160SB1069

 $^{^6\} California\ Legislative\ Information,\\ http://leginfo.legislature.ca.gov/faces/billCompareClient.xhtml?bill_id=201520160AB2299$

⁷ California Legislative Information, http://leginfo.legislature.ca.gov/faces/billCompareClient.xhtml?bill_id=201520160AB2406

the existing structure. This bill would allow jurisdictions to enact ordinances that accommodate building such units. Some of the required provisions include: owner-occupancy in either the single family unit or the junior ADU, a deed restriction prohibiting the sale of the junior ADU separate from sale of the single-family unit and restricting the size and physical features of the junior ADU, construction of the junior ADU within the existing walls of the single family structure, and inclusion of an existing bedroom and a kitchen with specified features. No additional parking can be required.

ADU Programs in Other Cities

Many cities have sanctioned ADUs by integrating these units into their codes, mostly in form of allowing a secondary unit added within a single family home. Cities with expensive housing markets around the world have been more and more frequently pursuing relaxing regulation of ADUs by encouraging these units as a strategy for infill housing. In the Bay Area, cities have been bolstering their secondary units programs to make them a more viable option. Oakland recently passed an ADU program. Berkeley has simplified their ADU controls. In most cities, ADUs are allowed as either attached to an existing unit, or detached as a free-standing cottage in the backyard. Vancouver allows one attached and one detached (or cottage-like) ADU to a single family home. Among the ADU programs staff studied in different jurisdictions⁸, San Francisco is the only city where the Code neither allows an expansion of an existing built envelope, or a detached cottage in the backyard. Overall, ADUs have become an important housing strategy both in larger cities such as Vancouver, Seattle, Portland, or even smaller cities such as Cambridge, Massachusetts⁹, Durango, Colorado¹⁰, or Portola Valley, California¹¹.

Overview of Unit Additions in Existing Residential Buildings in San Francisco

Underbuilt Existing Residential Buildings- Many residential properties in the city include fewer units than the permitted under current zoning controls. Property owners of these lots can apply for a permit to add a unit provided that it meets Planning Code requirements. Additionally, in late 2000s after many years of community planning, the City rezoned large areas of the City as a result of the Eastern Neighborhoods, Market Octavia, and Balboa Area Plans. These efforts removed numerical density limits that restrict the number of units per lot in these districts. Instead, the number of units is controlled through height, FAR, open space, rear yard, and

⁸ Santa Cruz, Oakland, Berkeley, San Jose, Portland, Seattle, Vancouver, Cambridge, MA, Durango, CO.

 $^{^9~\}rm http://www.bostonglobe.com/opinion/2016/04/30/how-grandma-can-help-housing-crunch/BBul6fbzcinQ4iEPtsmvVJ/story.html?$

¹⁰ http://www.citylab.com/design/2016/05/how-one-colorado-city-instantly-created-affordable-housing/483027/

¹¹ http://www.portolavalley.net/home/showdocument?id=4813

Executive Summary CASE NO. 2016-004042PCA Hearing Date: June 16, 2016 Allowing New Accessory Dwelling Units Citywide

exposure requirements. In the absence of traditional density limits, property owners are now able to add units to the existing buildings as long as other Planning Code requirements are met.

Since these units are also added to an existing building (similar to the ADU programs), it is likely that they were created as an infill of an existing unused space: smaller in size, subordinate location on the lot, potential lower ceiling. Many of these units seek variances from some Planning Code requirements such as open space, rear yard, and exposure. In the past ten years (2005-2015), over 700 have been added to existing residential buildings through permits to add 1-5 unit additions to existing residential buildings. Of these, 74 of the units were added to properties where the density controls were lifted in 2008. Staff estimated over 37,000 parcels within the city that are eligible to add a unit while keeping the property within the development capacity of the lot.

Accessory Dwelling Unit Programs- The City has also allowed ADUs, addition of new units beyond density limits. To date the Department has received 72 applications under the seismic retrofit ADU program, totaling approximately 130 ADUs. These permits have proposed between one to five units in an existing building. Additionally, in District 8, the Department has received eight applications (for eight units) to date and only one application in District 1 (for one unit). Based on these numbers, the seismic retrofit program has been the most successful program in creating new ADUs. Reasons for the success of the seismic retrofit program compared to D3 or D8 could include that:

- a) buildings undergoing soft story seismic retrofitting are generally multi-unit buildings with commercial property owners who are more savvy and up to date on new city rules;
- b) these buildings are also already required to undergo construction for seismic retrofitting and addition of ADUs can help offset those costs;
- these buildings by definition have soft story on the ground floor which usually includes storage or parking space that can more easily be converted to ADUs; and
- d) there is no cap on how many ADUs can be added to a building.

Property owners can maximize the use of available space to build new ADUs and maximize their future revenue.

From the ADU applications received to date, the majority have been proposed as a one-bedroom or studio unit, with the one-bedroom being over twice prevalent as studios. The average size of the proposed ADUs was just under 600 sq. ft. About half of the applications use spaces from existing storage, or other unused space, and the other half use only garage or garage space combined with storage.

7

ADU Bedroom Count	Average square footage	# of ADUs ¹²
Studio	373 ft ²	23
One bedroom	590 ft ²	59
Two bedrooms	743 ft ²	12
Three bedrooms	781 ft ²	8
Four bedrooms	1190 ft²	1

BENEFITS OF ACCESSORY DWELLING UNITS

Infill strategy- Allowing ADUs within existing residential buildings is a pragmatic infill strategy to create more housing. This strategy is crucial for San Francisco's housing market which is in the midst of a severe housing affordability crisis. First, adding apartments to existing, older housing stock primarily occurs on lots that are significantly underdeveloped or vacant. This addition does not reduce the number of existing units and ensures that the existing housing stock is more viable. ADUs allow more efficient use of land within our existing housing stock as the majority of the city's residential properties are already developed and are unlikely to be redeveloped in near or long-term future. Second, this existing housing stock provides limited available rental housing to the market, as many of these buildings are also under rent control with a generally low turnover rate. Lastly, this infill strategy would create more apartments in the areas of the city without increasing building heights or altering the built form. Such residential infill could create additional homes for existing and future San Franciscans throughout the City.

Middle Income Housing- Despite the increase in development where currently about 7,000 units are under construction, the city's rental market remains the most expensive in the nation. Median rent for a one-bedroom unit has been reported as high as \$3,590 by Zumper¹³ or \$3,400 by Paragon¹⁴, or as low as \$2,950 by Trulia¹⁵.

¹² These numbers add up to only 103 units while the Department has received application for 134 units to date. This is because bedroom count and size information was not available for all ADUs. Planning review of 31 ADUs has been completed at the time of this analysis which means that easy access to plans was not possible to derive information on bedroom counts and average unit size.

¹³ Zumper National Rent Report: March 2016, https://www.zumper.com/blog/2016/03/zumper-national-rent-report-march-2016/ retrieved June 2,2016

¹⁴ March 2016 San Francisco Real Estate Report, Paragon Real Estate Group, http://www.paragon-re.com/3-2016 San-Francisco-Real-Estate-Report, retrieved June 2, 2016

¹⁵ Real Estate Data for San Francisco, Trulia, http://www.trulia.com/real_estate/San_Francisco-California/market-trends/, retrieve June 2, 2016

CASE NO. 2016-004042PCA Allowing New Accessory Dwelling Units Citywide

Executive Summary Hearing Date: June 16, 2016

Maria Company

ADUs are usually located on the street level, potentially behind the garage, or a side entrance, possibly low ceiling heights or less light exposure. In the Department's previous report on ADU programs in Districts 3 & 8, staff estimated that a one bedroom ADU would rent between \$2,600 to \$2900. The proposed Ordinance would expand the ADU program citywide. ADUs created in already more affordable areas of the city, outer-sunset, outer-Richmond, Excelsior, Ingleside, etc., could be expected to rent as low as \$1,700 for a one bedroom. Assuming that rent is affordable to a household if they are spending less than 30% of their gross income, such apartment would be affordable to a two-person household with a combined income of starting from \$68,000 to \$116,000 equivalent to 80% to 145% of AMI¹⁶,¹⁷. For San Francisco, this income level represents moderate to middle-income households who are today, more than ever, feeling the pressure to leave the city for lower-rental markets in the Bay Area; therefore ADUs can serve this section of the population who are currently poorly served by the new development.

Flexibility in Lifestyle- For property owners the immediate purpose of building an ADU is creating additional revenue for the household. For a small property owner, adding an ADU at the current construction costs and rental market could break even in about 4 to 5 years. The additional revenue would support the household financially with an increase in their disposable income.

But ADUs can provide flexibility in lifestyle in many other ways. Families living together in one building, but independent units, could provide much needed support to each other. A young family with newborn children could significantly cut on childcare costs by having their parents living in an ADU in the same building. Similarly, households can provide care to their elderly parents or disabled family members if the care providers lived in an ADU only a flight of stairs away. A family can offer the ADU to their young adult children in college or after, to provide their needed independence while maintaining some financial support. Empty nesters can rent ADUs to international students, and build new connections, which would help both students and owners. A senior household can move into an ADU on their ground floor for easier accessibility (no stairs), and smaller space. They can then rely financially on renting the larger original unit while still staying in the same building and the same community.

ISSUES AND CONCERNS

Number of Accessory Dwelling Units per Parcel

Similar to previous Ordinances allowing ADUs, the proposed Ordinance would allow waivers from density limits. This waiver is a critical provision in these programs to create ADUs on lots where buildings are already at capacity or even beyond density limits¹⁸.

 $^{^{16}}$ Area Median Income (AMI) is the dollar amount where half the population earns less and half earns more.

¹⁷ San Francisco Mayor's Office of Housing, *Maximum Rent by Unit Type:* 2015, http://www.sf-moh.org/modules/showdocument.aspx?documentid=8829

¹⁸ It is important to note that per the State law, an ADU in a single-family home would not need a waiver from density. This is because State law requires ADUs in single-family homes to not be counted towards density. San Francisco's existing ADU program and the proposed Ordinance go beyond the provisions of the State Law and therefore density waivers are needed.

Among the existing programs, the number of permitted ADUs per parcel varies as shown in Table below.

ADU Program	Building size Eligibility	Controls
Mandatory Seismic	Buildings of 5 or more units	No limit
Voluntary Seismic	Buildings of 4 or less units	No limit
District 8	All	One ADU for buildings with 10 or less units, and two ADUs for buildings of more than 10 units
District 3	All	One ADU for buildings with 4 or less units, and no cap for buildings with more than 4 units

The proposed Ordinance reflects the controls in District 8-- the most restrictive among all the existing programs. This new proposal, will substantially restrict the existing programs, and especially the ADUs under the soft story seismic retrofitting program. In a review of the existing permits under review, the Department found that a total of 68 units are in projects that would not be permitted under the current proposal. Specifically, this ordinance would prohibit:

- a) 35 units (10 projects) where the number of proposed ADUs are three or more, and
- b) 33 units (15 projects) in buildings with 5 to 10 units where two ADUs are being proposed.

Removing a numerical cap on number of ADUs permitted would better align with the City's more recent policies on density controls. The City's most recently updated land use controls regulate number of units per parcel through height, bulk, form, quality of life requirements, as well as minimum bedroom counts. State law already controls minimum bedroom size, minimum unit size, and number of people per bedroom, addressing health and safety issues. The new land use controls therefore avoid double regulating the number of people living in each parcel. Reflecting on these policies adopted by this Commission and the Board of Supervisors, the cap on number of ADUs in the proposed Ordinance could unnecessarily restrict the efficient use of existing unused space and limit the production of new units. At the same time, in neighborhoods where buildings are smaller scale, allowing an unlimited number of ADUs in each lot could change the neighborhood character. To strike a balance, number of ADUs can be limited in buildings of smaller scale, and unlimited in buildings of larger scale. In consideration of previous Ordinances, the Commission had proposed using 5 unit buildings as a threshold to define large scale buildings.

Waivers from Quality of Life Controls

Similar to the current ADU controls in the Code, the proposed Ordinance allow ADUs to obatain waivers from certain quality of life controls in the Planning Code. The Building, Fire, Housing, and Planning Codes all regulate quality of life standards in housing units in order to ensure

Executive Summary CASE NO. 2016-004042PCA Hearing Date: June 16, 2016 Allowing New Accessory Dwelling Units Citywide

habitability of residential units. While earthquake and fire safety measures along with access to light and air standards represent the minimum life and safety standards, the Planning Code requirements regarding open space, exposure, and parking define the quality of life beyond minimum habitation standards. Historically, applications for adding a unit in areas that are already allowed sought variance from some of the Planning Code requirements such as open space, rear yard, exposure, and parking. The existing ADU programs provide complete or partial waivers from these requirements:

- Rear Yard- The rear yard waiver is only used in cases where an ADU is being proposed
 in an existing auxiliary structure that is non-conforming to the rear yard requirements.
 These buildings were built prior to establishment of rear yard requirements.
- Exposure- New ADUs can apply for partial waiver from the exposure requirements of the Planning Code. Exposure requirements contribute significantly to quality of life as they regulate light and air into residential space. The Building Code regulates the size of windows, while the Planning Code regulates the size and quality of the open area to which the windows face. Generally, the Planning Code requires this open area to be 25′ in every direction and expand vertically. A dwelling unit may also satisfy exposure requirements by facing a street or complying rear yard. The ADU programs allowed this open area to be reduced to 15 feet in every direction. Allowing flexibility in the size of the open area would not harm livability of ADUs and may be critical to ensuring these units are built.
- Parking- The existing ADU programs provide waivers from parking requirements which facilitates ADUs in two ways: First, it allows removing an existing required parking space to provide space for an ADU. Second, if two or more ADUs are proposed on a lot, the parking requirement can also be waived. It is important to note that currently, the Planning Code does not require parking space if only one unit is being added to an existing building. In a typical new construction project, an average cost of a podium parking spot has been reported nearly \$30,000 per space ¹⁹. In the case of new ADUs, while this cost can be lower due to the existing structure, maintaining a parking requirement for these units may render new ADUs as infeasible. These waivers also align with the new proposals under the Assembly bills described earlier in this report. The recent proposed changes in State law would also relax parking requirements that jurisdictions can impose on ADUs.

Restrictions on Space Used

The current ADU programs provide strict regulations on what types of spaces can be used for ADUs in two major ways: protecting existing units and preventing the expansion of the building envelope. The proposed Ordinance would maintain these two restrictions:

a) Space from exiting residential units cannot be used. This restriction aims to preserve the existing housing stock in terms of unit size. Department analysis shows that the newly built housing is generally smaller than the existing housing stock and has less

11

¹⁹ Seifel Consulting Inc, Inclusionary Housing Financial Analysis, December 2012, Report prepared for San Francisco Mayor's Office of Housing, page 15.

number of bedrooms. Existing housing stock is also more affordable compared to similar types of units, in terms of unit size or bedroom counts, newly developed. Prohibiting ADUs to use space from existing units would help prevent losing our larger housing stock, and dividing up larger units into smaller ADUs. This would help protect the City's existing housing stock.

b) ADU is limited to the exiting built envelope of the residential building. This restriction has been a significant factor in limiting the production of units under the current ADU programs. It aims to protect the built form and maintain the mid-block open space. It also may be unique to San Francisco, as other cities staff reviewed with ADU policies have not been using this physical restriction. While San Francisco is a denser city than other California cities, San Francisco does allow limited building expansions. It seems contradictory to allow the expansion of a building where no new unit is produced but to prohibit an expansion of the same size when a new dwelling unit is produced.

Given that the proposed Ordinance expands the ADU program to the entire city, this issue should be carefully considered. In some areas of the City, the built form consists of large private open spaces with small building footprints. Limiting the ADU to the existing built envelope in these lots could render adding an ADU infeasible. Residents in these areas of the City also rely more heavily on driving and converting their parking space to an ADU may not be a viable option. About 60% of lots with a residential building are more than 45% open, and about 25% of lots are more than 60% open (more than 45%, or 60% of each lot is open and not developed, respectively). Portions of these open areas that are currently in the buildable envelope of the lot could already be expanded on. The Department receives many applications annually that expand the building, to add a bedroom, create a deck, or additional habitable space. When reviewing these applications, staff considers the effects on adjacent properties, as well as the collective "mid-block open space": the aggregate of private open spaces in each city block, usually divided up by 10 foot tall wooden fence at property line, providing residents with light, air, visual relief and a psychological comfort zone. The mid-block open space, if landscaped, can also provide habitat for birds and other animals, enriching the City's biodiversity and wellbeing.

Applications for expansion of a building are generally subject to Neighborhood Notification pursuant to Planning Code Sections 311 and 312. Additionally, expansions over a certain threshold are also reviewed by the Department's Residential Design Team (RDT). RDT reviews these projects and generally requires modifications to the rear yard expansions to minimize light and privacy impact on the adjacent properties, as well as the mid-block open space. This existing comprehensive due process justifies allowing ADUs to also use space from the buildable envelope, so long as the strict conditions currently exercised are met.

The proposed Ordinance would add a new restriction:

c) Prohibit use of space from an existing retail space in certain Neighborhood Commercial Districts: This prohibition aims to protect small businesses from competing with the currently booming residential market. In most cases, a commercial tenant is

more appealing to the owner than a residential tenant, especially since commercial tenants are not subject to rent control. However, in cases where a small business is struggling, this prohibition removes another factor that could aggravate the competition for commerce on our major neighborhood commercial corridors.

Restrictions on Use of Accessory Dwelling Units for Short-term Rentals

Currently, the short-term rental controls in the City require resident occupancy for the unit that would be used as short-term rental. If a property owner adds an ADU, in order for the property owner to rent the unit for short-term rentals legally, the property owner would have to use the unit as their permanent residence. Alternatively, if the property owner rents the ADU as a standard rental unit (long-term), then only the tenant can apply for short-term rental of the unit. The proposed Ordinance would ban use of ADUs for short-term rentals entirely, either for the property owner, or the potential long-term tenant. The purpose of this prohibition rests in the two-fold concern that 1) ADUs are susceptible to being used as short-term rentals instead of long-term rental and 2) it has been difficult to enforce the existing laws regulating short-term rentals. While the existing controls already limit the property owner's use of ADUs for short-term rentals, owners may still use the ADUs as short-term rentals unlawfully. The proposed Ordinance would create a strict blanket prohibition that would render ADUs ineligible to register for short-term rental. This prohibition would help protect ADUs for the fundamental purpose of adding units to the City's housing stock for long-term rental.

Restrictions for Subdivision and Sale

The proposed Ordinance would also prohibit subdivision and independent sale of ADUs. Most ADU applications the Department has received to date are located in larger sized rental buildings (5 or more units). These buildings are generally not eligible for subdivision and individual sale of the unit per Article 9 of the Subdivision Code and recent changes in 2013 to this law²⁰. The proposed Ordinance would expand where ADUs are allowed to the entire city. With this prohibition in place, if an ADU is added to a single-family home, the owner would not be able to sell the original single-family or the ADU as separate units. This may create a disincentive for single-family homeowners to build ADUs. Additionally, while condominium buildings are less likely to add an ADU due to their ownership structure, the Department has received a few applications for ADUs in condominium buildings. These ADUs are likely to be built for future subdivision and sale. The proposed Ordinance would remove the option for sale of an ADU in a condominium building which would further disincentivize ADUs in those buildings.

Additionally, the home sales market in San Francisco has been among the top two most expensive markets in the nation. While the rental market in the City has been notoriously also

²⁰ These changes suspended the annual condominium conversion lotter. The current eligibility criteria for subdivision and condominium conversation include: a) only two-unit owner-occupied buildings, b) buildings that lost the lottery 2012 or 2013, or buildings owned as Tenancy in Common as of April 15, 2013.

unaffordable to a large proportion of population, the sales market is unaffordable to a much larger population. An analysis of sales data in San Francisco between My 2014 to May 2015 indicates that a majority of the sales options are affordable to households earning at least more than 200% of the Area Median Income²¹. ADUs would have the potential to offer homeownership opportunities to households of moderate or middle income, given that the physical characteristics of the unit would mean lower sales prices compared to an average newly constructed unit.

Restrictions on Merging ADUs

The proposed Ordinance prohibits merger of ADUs to other units in the building. Effective on April 10, 2016, the Planning Code requires Conditional Use Authorization (hereinafter "CUA") to remove any unit, including unauthorized units. These recent changes impose the highest level of scrutiny for removing units through merger, demolition, or conversion. The controls apply to Unauthorized Units, which are very similar to ADUs in physical and use characteristics. This means that similar to all other housing units, if a property owner files an application to merge an Unauthorized Unit to the original unit, a CUA process is required. The Planning Code provides flexibility based on, among other factors, whether or not the unit is currently rented, or whether the proposed use is for growing the household in the original unit. For an ADU, it is also possible that the property owner's needs and lifestyle may change in near or far future which would warrant a merger. It would be unjustified to not provide the opportunity for mergers to ADUs while other housing units including Unauthorized Units maintain that right.

Restrictions on Eviction History

Parallel with the recent housing boom in San Francisco, evictions have also been increasing significantly. Local and State policy-makers have been seeking solutions to curb evictions, especially non-warranted evictions. One strategy is San Francisco has been to withdraw certain rights and privileges from properties that have undergone certain no-fault evictions. In 2013, two Ordinances were passed that incorporated this strategy. Ordinance 286-13 allowed expansion of existing non-conforming residential housing units. However, this opportunity is not provided to properties that have an eviction history for: condo conversion, demolition, temporary evictions for capital improvements, substantial rehabilitation, Ellis Act withdrawals, temporary eviction due to lead remediation, and owner move-in evictions. Similarly, Ordinance 287-13, revoked the right to merge or the City passed another Ordinance that prohibited mergers in buildings with the same eviction history as Ordinance 286-13. To avoid punitive treatment of property owners without knowing that certain rights will be taken away as a result of exercising lawful evictions, these two Ordinances apply the prohibition prospectively rather than retroactively. Both Ordinances provide a timeline for the eviction history, which starts with the effective day of the Ordinance and spans for ten years before the permit application date for all evictions except for owner move-in eviction, which spans for five years only. For the temporary evictions, the two

SAN FRANCISCO
PLANNING DEPARTMENT

²¹ SF Planning Department Housing Database, created summer 2015 based on data scraping, as well as data from the Assessor's Office

CASE NO. 2016-004042PCA Allowing New Accessory Dwelling Units Citywide

Ordinances also exempt buildings from the prohibition if the units was either offered to or reoccupied by the tenant subsequent to the improvements.

The proposed Ordinance also uses this similar strategy in not providing the opportunity to build an ADU if the building maintains a history of evictions types similar to the ones in Ordinance 286-13. However, the proposed Ordinance applies this prohibition retroactively rather than prospectively: the timeline for the eviction history spans for ten years prior to the application permit date (and five years for owner move-in) independent of when this prohibition went into effect. An eviction that may have occurred eight years ago in a building that has been sold three times since the eviction would not be able to build an ADU. By retroactively applying this requirement, new owners may be unduly penalized for the actions previous property owners many years before. The proposed Ordinance also does not exempt buildings from the prohibition, where the unit was offered to re-occupied by the tenant subsequent to a temporary eviction.

Application of Rent Control Regulations

San Francisco Residential Rent Stabilization and Arbitration Ordinance²² (Rent Control Law) regulates the existing housing stock in San Francisco, establishing rent increase constraints for rental units in residential buildings built prior to 1979. The Rent Control Law also protects the tenants residing in these units against no-fault evictions, restricting evictions of these tenants to only fourteen specified just causes. Similar to the previous ADU Ordinances, the proposed Ordinance also requires that any new ADU constructed in a building with units currently subject to rent control would also be subject to rent control, if the ADU is granted complete or partial waivers of the Planning Code requirements.

This change has created the opportunity to increase the approximately 170,000 units currently protected under Rent Control²³. Similar to the existing ADU program, these controls would apply the annual rent increase limits to new ADUs at a regulated reasonable rate—helping to ensure tenants won't become priced out of their unit during an economic upturn. The rent stabilization strategy of the City's rent control law limits the amount that the rent can be increased in rent-controlled units, stabilizing rental prices for the tenants of such units, especially during economic booms like the one we are currently in.

The Planning Code already outlines the procedure through which an ADU would legally be subject to the Rent Control law. This procedure includes an agreement between the City and the property owner that would waive the unit from the Costa Hawkins Act, a State law that prohibits municipal rent control ordinances for buildings built after 1995. Under the Costa Hawkins Act, for buildings built after 1995, the property owner may establish the initial and all subsequent rental rates. This agreement represents a condition for permitting an ADU, which is also being used when on-site inclusionary rental units are provided within a project. The proposed

²² Chapter 37 of the Administrative Code.

²³ San Francisco Rent Board. http://www.sfrb.org/index.aspx?page=940 Retrieved on 6/2/16.

CASE NO. 2016-004042PCA Allowing New Accessory Dwelling Units Citywide

Ordinance further clarifies this agreement and creates a title for this agreement, called "Regulatory Agreement."

Feasibility of Accessory Dwelling Units

Adding an ADU within an existing building requires existing uninhabited space, typically on the ground floor, usually a garage or storage space. Such space is not always available in San Francisco buildings, especially the older buildings without any garage. Other owners may not favor removing garage spaces to add an apartment. Other factors can also prohibit owners from deciding to add a unit: lengthy and complex permitting process, lack of familiarity with the construction process, costs of construction, lack of interest for managing a rental apartment, and so forth.

Based on these challenges, unit additions are not very common in San Francisco, despite the already existing vast potential for adding units within existing buildings throughout the city. Over 37,000 parcels²⁴ can add at least on unit within the allowable density in residential buildings in San Francisco. However, the Department receives unit additions permits for only a very small fraction of that each year. Since 2014 when the two ADU programs were established, only three applications have been received: two ADUs in the Castro and one in a seismic retrofit program.

To encourage more ADUs, the Department has recently published an ADU handbook developed by a consultant. It is the Department's hope that this handbook will help guide and encourage homeowners that may have the ability to add an ADU to their building. This handbook includes six prototypes of adding a unit to an existing building and summarizes the City regulations that govern such permits. This handbook also includes cost analysis for adding a unit to a building. It found that on average an ADU could cost from \$150,000 to \$200,000. While this cost could make adding a unit financially infeasible to many, it indicates that with some investment a property owner could add a unit to their building that would pay for itself within about five years.

Given many factors contributing to the feasibility of an ADU, it is uncertain how many ADUs could potentially result from the proposed Ordinances. Despite this, staff used a methodology to approximate such a number for purposes of the environmental review (see Exhibit B and the Addendum to the Housing Element EIR). ADUs resulting from the proposed Ordinance would be added incrementally and spread out in different residential blocks.

REQUIRED COMMISSION ACTION

The proposed Ordinance is before the Commission so that it may recommend adoption, rejection, or adoption with modifications to the Board of Supervisors.

²⁴ This number includes density controlled lots that are underbuilt by at least one unit to a maximum of five units, as well as residential lots without density controls throughout the city; it does not include the ADUs allowed beyond the density limits per the new Ordinances since 2014.

RECOMMENDATION

The Department recommends that the Commission recommend *approval with modifications* of the proposed Ordinance and adopt the attached Draft Resolution to that effect. The proposed modifications are as follows:

- 1. Remove the cap on number of ADUs allowed per lot in mid to large sized buildings (5 or more units) and maintain a one ADU per lot cap for smaller buildings (less than 5 unit).
- 2. Allow one ADU to be built in new construction of small-sized residential buildings (Less than 5 units). Require that in new construction the smallest unit be designated as ADU.
- 3. Modify definition and controls of ADUs to allow using space in the buildable envelope, while limiting this expansion to the ground floor only.
- 4. Clarify that "existing built envelope" includes spaces that can be filled in without notification as listed in the Zoning Administrator Bulletin No.4 that are exempt from the notification requirements of the Planning Code.
- 5. Subject the merger of ADUs to the same controls regulating the merger of Unauthorized Units.
- 6. Allow ADUs to be subdivided and sold separately.
- 7. Apply the prohibition on adding ADUs within buildings with an eviction history prospectively, and exempt buildings with temporary evictions where the unit has been offered to or re-occupied by the tenant.
- 8. Modify the provision in Section 207(c)(4)(vi)(c), allowing a building to be raised 3 feet, to refer to the correct Building Code (Chapter 34) that requires full seismic retrofitting and not the soft story retrofitting(Chapter 34B). Clarify that this height increase is exempt from the existing built envelope limitation for ADUs in those eligible buildings.

BASIS FOR RECOMMENDATION

The Department strongly supports the proposed Ordinance to expand the ADU program citywide in San Francisco. This is a strategy that has recently been further promoted and encouraged by many small and large cities in the Bay Area, California, as well as other states and even internationally. ADUs represent one housing strategy among many that the City is promoting to facilitate a variety of housing options. This strategy would create potential to add new homes to properties that otherwise would not have any development potential, efficiently using unused space on properties with existing residential buildings as a resource to provide more housing.

ADUs are usually located on the ground floor in space that was previously used for parking or storage, and as a result typically have lower ceilings heights. These units will also likely have less light exposure due to smaller windows or windows facing smaller open areas, and side entrances due to location of the unit on the lot. Such subordinate characteristics of ADUs result in lower rents compared to the rental rates of a unit in a newly developed building. Further, the lower rents would accommodate populations that are not adequately being served by the market: younger households, small families, senior and elderly individuals and so forth.

The following is the basis for each of the Department's recommended modifications:

1. Remove the cap on number of ADUs allowed per lot in mid to large sized buildings (5 or more units) and maintain a one ADU per lot cap for smaller buildings (less than 5

SAN FRANCISCO
PLANNING DEPARTMENT

Executive Summary Hearing Date: June 16, 2016

> units). Among the ADU programs currently available in San Francisco, ADUs in buildings undergoing seismic retrofitting have been the most common type of ADU permits the Department has received. Buildings eligible for the mandatory seismic retrofitting are suitable candidates for new ADUs: the property owner already has to undertake construction, and new units would help offset the costs. Under this program, there is no limit on how many ADUs can be added on a lot so long as other physical controls are met and applicable Planning Code requirements. While the applications for ADUs under the soft story seismic program include on average less than two-units per building, some buildings propose up to 5 ADUs per lot. Currently, there are 68 ADUs under review in projects that proposed either more than two ADUs or propose two ADUs in buildings of 5-10 units. These 68 ADUs would not be lawful per the controls in the proposed Ordinance. Imposing a cap of two ADUs per building would not allow efficient use of available space in buildings. The proposed recommendation would maintain a cap of one ADU in smaller buildings (4 or less units) to preserve the smaller scale character of the building. For large buildings (5 or more units), the number of ADUs would remain limited by the available space on the ground floor, as well as the Building and Planning Code requirements (means of egress, exposure, bike parking, etc.).

- 2. Allow one ADU to be built in new construction of small-sized residential buildings (Less than 5 units). Require that in new construction the smallest unit be designated as ADU. This modification would provide an opportunity to property owners to add one unit when demolishing and replacing a building or in new construction on vacant lots. When application of demolition and replacement of a single family home is filed with the Department, this provision would allow the owner to provide an ADU as well as a part of their new construction. In cases of demolition and new construction, the Department has been encouraging maximizing density. Expanding this option to include an ADU would help add to the City's housing stock within the existing built context even in areas of the city that have restrictive zoning controls. Specifying provisions on which unit should be designated as ADU in new construction (smallest unit in the building) would help in future permit documentation.
- 3. Modify definition and controls of ADUs to allow using space in the buildable envelope, while limiting this expansion to the ground floor only. The proposed Ordinance constricts space that can be used to convert to ADUs in a variety of ways: a) No space from existing residential units; b) No space from existing retail; c) Limit to existing built envelope. Making additional space available for ADUs would further advance the potential of the ADU program. The first two limitations help stabilize existing housing stock and small businesses, respectively. The ADU Ordinance proposed by Supervisors Farrell and Wiener would allow limited use of space from existing retail (no more than 25%). The Department supports this recommendation to allow use of retail space especially where a business maintains excess space. The third limitation aims to protect the private open space on the lot; however, this open space can already be used to expand the existing unit. About 60% of lots have more than 45% of the area open and undeveloped. The Department has received over 1000 permit to expand the building in rear over the past decade. It seems contradictory to allow the expansion of a building where no new unit is produced but to prohibit an expansion of the same size when a new

Executive Summary Hearing Date: June 16, 2016

dwelling unit is produced. This recommendation would provide more flexibility in terms of space that could be converted to an ADU. It would also help areas of the city which have less access to transit in maintaining their parking space while adding an ADU. The recommended modification would also limit this expansion to the ground floor only to minimize the effects on the built form, and adjacent properties. Neighborhood notification and RDT review would remain applicable for these expansions.

- 4. Clarify that "existing built envelope" includes spaces that can be filled in without notification as listed in the Zoning Administrator Bulletin No.4 that are exempt from the notification requirements of the Planning Code. If ADUs are limited to the existing built envelope, staff proposes this recommendation. Currently space under the bay windows, cantilevered room, etc. can be filled in without notification per the Zoning Administrator Bulletin Number 4. The recommendation would allow ADUs to be expanded into these spaces, which would help make ADUs possible that are otherwise infeasible due to exposure or other code requirements.
- 5. Subject merger of ADUs to the same controls regulating merger of Unauthorized Units. Recent legislation subjects merger of Unauthorized Units to CUA authorization. Merger controls for ADUs should reflect the controls for Unauthorized Units since these units are similar in terms of physical or use characteristics.
- 6. Allow ADUs to be subdivided and sold separately. Prohibiting ADUs from subdivision could deter condominium buildings, or single family homes from adding ADUs. Property owners of these types of buildings are more likely to sell the ADU, either subsequent to construction or in the future. Additionally, ADUs are generally smaller, with limited light access, and uncommon layouts. As such ADUs can fill an unmet need in the sales market for more affordable homeownership opportunities.
- 7. Apply the prohibition on adding ADUs in buildings with an eviction history prospectively, and exempt buildings with temporary evictions where the unit has been offered to or re-occupied by the tenant. The proposed Ordinance would apply prohibition of ADUs in buildings with certain no-fault eviction history retroactively rather than prospectively. This prohibition seems an unjust punitive measure for owners who exercised lawful evictions without knowing that their building would be withdrawn from certain rights and privileges. If this prohibition is applied only after enactment of the law, it would clearly be a disincentive to future evictions. Additionally, in case of temporary evictions, if the tenant has reoccupied the unit subsequent to the improvements, or that they owner has offered the unit back to the tenant, it seems unjustified to still withdraw the buildings from the opportunity to add an ADU.
- 8. Modify the provision in Section 207(c)(4)(vi)(c), allowing a building to be raised 3 feet, to refer to the correct Building Code (Chapter 34) that requires full seismic retrofitting and not the soft story retrofitting(Chapter 34B). Clarify that this height increase is exempt from the existing built envelope limitation for ADUs in those eligible buildings. Currently Section 207(c)(4)(vi)(c) of the Code refers to Chapter 34(B) of the Building Code regarding where a building can be raised 3 feet when undergoing seismic retrofitting. Chapter 34(b) discusses soft story seismic retrofitting which does not actually allow the three foot height increase. This provision is allowed in Chapter 34 of the

CASE NO. 2016-004042PCA Allowing New Accessory Dwelling Units Citywide

Building Code which discusses *full* seismic retrofitting of a building (on all floors). Staff recommends correcting this reference so that it would not be tied to the *soft story* seismic retrofitting but to full seismic retrofitting per Chapter 34.

ENVIRONMENTAL REVIEW

The proposed ordinance is covered under an Addendum to the 2004 and 2009 Housing Element Final Environmental Impact Report (Case No. 2016-004042ENV), pursuant to California Environmental Quality Act (CEQA) Guidelines Section 15164.

PUBLIC COMMENT

As of the date of this report, the Planning Department has not received any comments about this Ordinance.

RECOMMENDATION:	Recommendation of Approval wi	ith Modific	ation	

Attachments:

Exhibit A: Draft Planning Commission Resolution for BF No. 160252

Exhibit B: Potential Number of New ADUs

Exhibit C: Addendum to the 2004 and 2009 Housing Element EIR (to be delivered

separately)

Exhibit D: Draft Ordinance [Board of Supervisors File No. 160252]

Exhibit E: Draft Ordinance [Board of Supervisors File No. 160657]

BOARD of SUPERVISORS



City Hall
Dr. Carlton B. Goodlett Place, Room 244
San Francisco 94102-4689
Tel. No. 554-5184
Fax No. 554-5163
TDD/TTY No. 554-5227

June 8, 2016

File No. 160657

Sarah Jones Environmental Review Officer Planning Department 1650 Mission Street, Ste. 400 San Francisco, CA 94103

Dear Ms. Jones:

On May 31, 2016, Supervisor Farrell introduced the following proposed legislation:

File No. 160657

Ordinance amending the Planning Code to allow the construction of Accessory Dwelling Units (ADUs, also known as Secondary or In-Law Units) on all lots in the City in areas that allow residential use; amending the Administrative Code to revise the definition of "rental unit" as it applies to ADUs; affirming the Planning Department's determination under the California Environmental Quality Act; making findings of consistency with the General Plan, and the eight priority policies of Planning Code, Section 101.1; adopting findings of public necessity, convenience, and welfare under Planning Code, Section 302; and directing the Clerk to send a copy of this ordinance to the California Department of Housing and Community Development after adoption.

This legislation is being transmitted to you for environmental review.

Angela Calvillo, Clerk of the Board

By: Andrea Ausberry, Assistant Clerk Land Use and Transportation Committee

Attachment

c: Joy Navarrete, Environmental Planning Jeanie Poling, Environmental Planning

BOARD of SUPERVISORS



City Hall
1 Dr. Carlton B. Goodlett Place, Room 244
San Francisco 94102-4689
Tel. No. 554-5184
Fax No. 554-5163
TDD/TTY No. 554-5227

June 8, 2016

Planning Commission Attn: Jonas Ionin 1650 Mission Street, Ste. 400 San Francisco, CA 94103

Dear Commissioners:

On May 31, 2016, Supervisor Farrell introduced the following legislation:

File No. 160657

Ordinance amending the Planning Code to allow the construction of Accessory Dwelling Units (ADUs, also known as Secondary or In-Law Units) on all lots in the City in areas that allow residential use; amending the Administrative Code to revise the definition of "rental unit" as it applies to ADUs; affirming the Planning Department's determination under the California Environmental Quality Act; making findings of consistency with the General Plan, and the eight priority policies of Planning Code, Section 101.1; adopting findings of public necessity, convenience, and welfare under Planning Code, Section 302; and directing the Clerk to send a copy of this ordinance to the California Department of Housing and Community Development after adoption.

The proposed ordinance is being transmitted pursuant to Planning Code, Section 302(b), for public hearing and recommendation. The ordinance is pending before the Land Use and Transportation Committee and will be scheduled for hearing upon receipt of your response.

Angela Calvillo, Clerk of the Board

Auberry

By: Andrea Ausberry, Assistant Clerk Land Use and Transportation Committee c: John Rahaim, Director of Planning
Aaron Starr, Acting Manager of Legislative Affairs
Scott Sanchez, Zoning Administrator
Sarah Jones, Chief, Major Environmental Analysis
AnMarie Rodgers, Legislative Affairs
Jeanie Poling, Environmental Planning
Joy Navarrete, Environmental Planning

BOARD of SUPERVISORS



City Hall
1 Dr. Carlton B. Goodlett Place, Room 244
San Francisco 94102-4689
Tel. No. 554-5184
Fax No. 554-5163
TDD/TTY No. 554-5227

MEMORANDUM

TO:

Olson Lee, Director, Mayor's Office of Housing and Community

Development

Tiffany Bohee, Executive Director, Office of Community Investment and

Infrastructure

Tom Hui, Director, Department of Building Inspection

Kevin Guy, Director, Short-Term Rental Administration and Enforcement

Robert Collins, Acting Executive Director, Rent Board

FROM:

Andrea Ausberry, Assistant Clerk

Land Use and Transportation Committee

DATE:

June 8, 2016

SUBJECT:

LEGISLATION INTRODUCED

The Board of Supervisors' Land Use and Transportation Committee has received the following proposed legislation, introduced by Supervisor Farrell on May 31, 2016:

File No. 160657

Ordinance amending the Planning Code to allow the construction of Accessory Dwelling Units (ADUs, also known as Secondary or In-Law Units) on all lots in the City in areas that allow residential use; amending the Administrative Code to revise the definition of "rental unit" as it applies to ADUs; affirming the Planning Department's determination under the California Environmental Quality Act; making findings of consistency with the General Plan, and the eight priority policies of Planning Code, Section 101.1; adopting findings of public necessity, convenience, and welfare under Planning Code, Section 302; and directing the Clerk to send a copy of this ordinance to the California Department of Housing and Community Development after adoption.

If you have comments or reports to be included with the file, please forward them to me at the Board of Supervisors, City Hall, Room 244, 1 Dr. Carlton B. Goodlett Place, San Francisco, CA 94102 or by email at: andrea.ausberry@sfgov.org.

Sophie Hayward, Mayor's Office of Housing and Community Development Claudia Guerra, Office of Community Investment and Infrastructure Natasha Jones, Office of Community Investment and Infrastructure William Strawn, Department of Building Inspection Carolyn Jayin, Department of Building Inspection Sonya Harris, Department of Building Inspection

Print Form

Introduction Form

RECEIVED

BOARD OF SUPERVISORS

SAN FRANCISCO

7016 MAY 31 Phime stamp

By a Member of the Board of Supervisors or the Mayor

I her	by submit the following item for introduction (select only one):	or meeting date
\boxtimes	1. For reference to Committee. (An Ordinance, Resolution, Motion, or Charter Amendment	nt)
	2. Request for next printed agenda Without Reference to Committee.	·
	3. Request for hearing on a subject matter at Committee.	
	4. Request for letter beginning "Supervisor] inquires"
	5. City Attorney request.	
	6. Call File No. from Committee.	
	7. Budget Analyst request (attach written motion).	
	8. Substitute Legislation File No.	
	9. Reactivate File No.	
	10. Question(s) submitted for Mayoral Appearance before the BOS on	
	se check the appropriate boxes. The proposed legislation should be forwarded to the followi Small Business Commission Youth Commission Ethics Comm Planning Commission Building Inspection Commission For the Imperative Agenda (a resolution not on the printed agenda), use a Imperative	ission n
Spons		- 0
Super	visor Mark Farrell and Supervisor Scott Wiener	
Subje		
Plann	ing, Administrative Codes - Construction of Accessory Dwelling Units	

The text is listed below or attached:

Ordinance amending the Planning Code to allow the construction of Accessory Dwelling Units (ADUs, also known as Secondary or In-Law Units) on all lots in the City in areas that allow residential use; amending the Administrative Code to revise the definition of "rental unit" as it applies to ADUs; affirming the Planning Department's determination under the California Environmental Quality Act; making findings of consistency with the General Plan, and the eight priority policies of Planning Code Section 101.1; adopting findings of public necessity, convenience, and welfare under Planning Code, Section 302; and directing the Clerk of send a copy of this ordinance to the California Department of Housing and Community Development after adoption.

Signature	of Spon	soring	Supe	rvisor:
Signature	or Shon	Suring	Supc	T A 1201.

Will

For Clerk's Use Only:

KATHRYN R. DEVINCENZI

ATTORNEY AT LAW
22 IRIS AVENUE
SAN FRANCISCO, CALIFORNIA 94118-2727
Telephone: (415) 221-4700

BY HAND

July 18, 2016

San Francisco Board of Supervisors c/o Land Use and Transportation Committee The Honorable Malia Cohen The Honorable Aaron Peskin The Honorable Scott Wiener Room 250, City Hall San Francisco, CA 94102

Re:

Case Number 160657

Construction of Accessory Dwelling Units Hearing Date: July 18, 2016/Agenda Item 4 2016 JUL 18 PM 1: 16

The 2014 Housing Element of the General Plan does not support the proposed ordinance because it would have citywide application and the extensive community planning process required by the Housing Element has not occurred. Also, environmental review under CEQA has not occurred, and the EIR prepared for the 2009 Housing Element did not evaluate impacts of citywide zoning changes enacted without an extensive community planning process.

The City would act at its own risk if it were to approve the proposed ordinance relating to Accessory Dwelling Units because environmental review of the proposal under CEQA relies primarily on the adequacy of the Final Environmental Impact Report for the 2009 Housing Element (FEIR), and the legal sufficiency of that FEIR is now being considered by the California Court of Appeal and has not been finally decided. Addendum 4 to this FEIR purports to substantiate a determination of the Planning Department that no supplemental or subsequent environmental review is needed because the proposal was analyzed in that FEIR.

However, the 2004 Housing Element, which sought to apply various increased density policies citywide, was repealed after the Court of Appeal held that an environmental impact report was required before the City could adopt the general plan changes embodied in the 2004 Housing Element, and the Superior Court set aside the City's approval of the 2004 Housing Element policy changes. When the City later approved the 2009 Housing Element, the City repealed the 2004 Housing Element, so the 2004 Housing Element policy changes never passed environmental review. (See Ex. A, attached Ordinance No. 97-14, repealing 2004 Housing Element, p. 4, lines 9-10.) Page 3 of the Addendum 4 to the FEIR inaccurately refers to Policy 1.8 of the 2004 Housing Element, which was repealed and never passed environmental review. (Ex. B)

Policy 1.5 of the 2009 Housing Element, which was continued in the 2014 Housing Element, did not encourage secondary units on a citywide basis. 2009 Housing Element Policy 1.5 is to "Consider secondary units *in community plans* where there is neighborhood support and

Land Use and Transportation Committee July 18, 2016 Page 2

when other neighborhood goals can be achieved, especially if that housing is made permanently affordable to lower-income households....Within a community planning process, the City may explore where secondary units can occur without adversely affecting the exterior appearance of the building, or in the case of new construction, where they can be accommodated within the permitted building envelope" (Ex. C, p. 10, emphasis added)

2014 Implementation Measure 10 provides as follows that:

"At the initiation of any community planning process, the Planning Department shall notify all neighborhood organizations who have registered with the Planning Department on its neighborhood Organizations List and make continued outreach efforts will [sic] all established neighborhood and interest groups in that area of the city." (Ex. C, p. C-3)

2014 Implementation Measure 11 provides as follows that:

"At the conclusion of any community planning process, the Planning Commission shall ensure that the community project's planning process has entailed substantial public involvement before approving any changes to land use policies and controls." (Ex. C, p. C-3)

In 2014 revised findings re-adopting the 2009 Housing Element and rejecting the alternative of the 2004 Housing Element, the City found that "Unlike in the 2004 Housing Element, the 2009 Housing Element contains policies which focus housing growth according to community plans (Policy 1.2), and which ensure that community based planning processes are used to generate changes to land use controls (Policy 1.4)." (Ex. F)

With respect to the proposed ordinance, at page 4 of the Planning Commission Resolution No. 19663, the City admits that "This change in land use controls is not part of a traditional 'community planning effort' as the Planning Department would typically pursue." (See Ex. D, excerpt attached) Therefore, the City cannot lawfully rely upon the FEIR for the 2009 Housing Element as environmental review under CEQA for the proposed citywide ordinance, as that EIR did not analyze impacts of citywide implementation of secondary units, and a community planning process relating to citywide implementation of secondary units has not occurred.

The proposed ordinance would have potentially significant impacts on land use character, zoning plans, density, visual character and neighborhood character that must be analyzed and mitigated in an environmental impact report pursuant to CEQA before this ordinance may lawfully be adopted. Such significant impacts would result from provisions that allow the Zoning Administrator to "grant an Accessory Dwelling Unit a complete or partial waiver of the density limits and parking, rear yard, exposure, or open space standards of this Code," which would encourage expansion of the building into the rear yards. Such significant impacts would also result from the proposed amendment that would define the "built envelope" to include "all spaces included in Zoning Administrator Bulletin 4, as amended from time to time, as well as

Land Use and Transportation Committee July 18, 2016 Page 3

infilling underneath rear extensions." At the top of page 3, Bulletin 4 describes the "building's 'envelope' as the theoretical cube into which the building would fit," so incorporating that document could provide ambiguity that could be exploited.

As a result of this measure, buildings could be extended into the rear yard in a way that significantly reduces the green open space available for birds and other wildlife and blocks neighboring residents' enjoyment of the mid-block open space. The photo attached as Exhibit G shows a second story extension that obstructs the mid-block open space, and the impact could be increased because the proposed measure would permit infilling this area. Also, Bulletin 4 would allow filling in a lightwell which is visible only from an adjacent property, which could remove access to light and air from the adjacent property. The proposed legislation is also overly broad and unlawfully vague, as it incorporates unknown changes in standards that would apply as Bulletin 4 is amended from time to time. At page 3, Zoning Administrator Bulletin 4 refers to the "building's 'envelope'" as "the theoretical cube into which the building would fit, so is unclear.

In view of the attached July 5, 2016 *Business Insider* article discussing the end of the San Francisco housing boom, prudence dictates careful study of impacts of the "condo glut" before considering any measures designed to accelerate production of additional housing units. (Ex. E)

Thank you for your consideration of these matters.

Very truly yours,

Kathryn R. Devincenzi

Kathum R. Devucenz

Attachments:

Ex. A - Ordinance No. 97-14, repealing 2004 Housing Element, p. 4, lines 9-10

Ex. B - Page 3 of Addendum 4 to Environmental Impact Report

Ex. C - 2014 Housing Element, excerpts

Ex. D - Page 4 of Planning Commission Resolution No. 19663

Ex. E - Business Insider, San Francisco's housing bust is becoming 'legendary,' July 5, 2016.

Ex. F - excerpts from 2014 findings re-adopting 2009 Housing Element

Ex. G - photo of second story extension

EXHIBIT A

the control of the weather than the control of the

NOTE:

Ordinance amending the General Plan by repealing Ordinance No. 108-11 and adopting the 2009 Housing Element; and making findings, including environmental findings, Planning Code, Section 340, findings, and findings of consistency with the General Plan, and the eight priority policies of Planning Code, Section 101.1.

[General Plan - Repealing Ordinance No. 108-11 - Adoption of 2009 Housing Element]

Unchanged Code text and uncodified text are in plain Arial font.

Additions to Codes are in single-underline italics Times New Roman font.

Deletions to Codes are in strikethrough italics Times New Roman font.

Board amendment additions are in double-underlined Arial font.

Board amendment deletions are in strikethrough Arial font.

Asterisks (* * * *) indicate the omission of unchanged Code subsections or parts of tables.

Be it ordained by the People of the City and County of San Francisco:

Section 1. Introduction. On March 31, 2011, pursuant to San Francisco Charter section 4.105 and Planning Code section 340, the San Francisco Planning Commission recommended to the San Francisco Board of Supervisors the adoption of the 2009 Housing Element, an amendment to the San Francisco General Plan. On March 24, 2011, the Planning Commission had certified the San Francisco 2004 and 2009 Housing Element Environmental Impact Report (EIR) pursuant to the California Environmental Quality Act ("CEQA") (Public Resources Code section 21000 et seq.) in Planning Commission Motion 18307, adopted findings pursuant to CEQA in Motion 18308, and adopted the 2009 Housing Element as an amendment to the General Plan in Resolution 18309. A copy of said resolutions and motion are on file with the Clerk of the Board of Supervisors in File No. 140414.

 In June 2011, in Ordinance 108-11, the Board of Supervisors adopted the 2009

Housing Element as the Housing Element of the San Francisco General Plan and adopted findings pursuant to CEQA. A copy of said Ordinance is on file with the Clerk of the Board of Supervisors in File No. 140414.

After the adoption of the 2009 Housing Element by the Board of Supervisors, an association of neighborhood groups challenged in San Francisco Superior Court, among other things, the adequacy of the final environmental impact report (FEIR) prepared for the 2009 Housing Element and the adequacy of the Board's findings under CEQA. On December 19, 2013, the Superior Court upheld the City's compliance with CEQA in all respects, except for the FEIR's analysis of the alternatives required by CEQA and the CEQA Guidelines, and the City's adoption of CEQA Findings. On January 15, 2014, the Superior Court ordered the City to set aside its certification of the FEIR and the approval of the 2009 Housing Element and related CEQA findings, revise the FEIR's alternatives analysis, and reconsider its previous approvals.

Pursuant to the Court's order, the Planning Department prepared a revised alternatives analysis and recirculated it for public review and comment. On April 24, 2014, the Planning Commission rescinded Motion 18307, and certified the Final EIR including the revised alternatives analysis in Motion 19121. A copy of said motion is on file with the Clerk of the Board of Supervisors in File No. 140414. On April 24, 2014, the Planning Commission also rescinded Resolution 18309 and Motion 18308, and reconsidered its approval of the 2009 Housing Element and adoption of CEQA Findings in light of the revised certified FEIR. As set forth below, the Planning Commission continues to recommend the adoption of the 2009 Housing Element as the Housing Element of the San Francisco General Plan.

Section 2. Findings. The Board of Supervisors of the City and County of San Francisco hereby finds and determines that:

- (a) Pursuant to San Francisco Charter 4.105 and San Francisco Planning Code
 Section 340, any amendments to the General Plan shall first be considered by the Planning
 Commission and thereafter recommended for approval or rejection by the Board of
 Supervisors. On April 24, 2014, by Resolution 19123, the Planning Commission conducted a
 duly noticed public hearing on the General Plan amendment adopting the 2009 Housing
 Element as the Housing Element of the San Francisco General Plan ("2009 Housing
 Element"). A copy of the 2009 Housing Element is on file with the Clerk of the Board of
 Supervisors in File No. 140414. Pursuant to Planning Code Section 340, the Planning
 Commission found that the public necessity, convenience and general welfare required the
 General Plan amendment, adopted the General Plan amendment and recommended it for
 approval to the Board of Supervisors. A copy of Planning Commission Resolution No. 19123
 is on file with the Clerk of the Board of Supervisors in File No. 140414.
- (b) The Board finds that this ordinance adopting the 2009 Housing Element is, on balance, in conformity with the priority policies of Planning Code Section 101.1 and consistent with the General Plan as it is proposed for amendment herein, for the reasons set forth in Planning Commission Motion No. 19122, and the Board hereby incorporates these findings herein by reference.
- (c) On April 24, 2014, by Motion No. 19121, the Planning Commission certified as adequate, accurate and complete the 2004 and 2009 Housing Element Final Environmental Impact Report, including the revised alternatives analysis ("Final EIR"), finding that the Final EIR reflected the independent judgment and analysis of the City and County of San Francisco, is adequate, accurate and objective, and that the content of the report and the procedures through which the Final EIR was prepared, publicized and reviewed comply with the provisions of CEQA, the CEQA Guidelines (14 Cal. Code Regs. Section 15000 et seq.) and Chapter 31 of the San Francisco Administrative Code. A copy of the Final EIR and

Planning Commission Motion No. 19121 are on file with the Clerk of the Board in File No. 140414.

- (d) In accordance with the actions contemplated herein, the Board has reviewed the Final EIR, and adopts and incorporates by reference, as though fully set forth herein, the findings required by CEQA, including a statement of overriding considerations and the mitigation monitoring and reporting program, adopted by the Planning Commission on April 24, 2014, in Motion No. 19122. A copy of said Motion No. 19122 is on file with the Clerk of the Board of Supervisors in File No. 140414.
- Section 3. The Board of Supervisors hereby rescinds Ordinance 108-11, repeals the 2004 Housing Element, and adopts the 2009 Housing Element as the Housing Element to the San Francisco General Plan.

Section 4. Effective Date. This ordinance shall become effective 30 days after enactment. Enactment occurs when the Mayor signs the ordinance, the Mayor returns the ordinance unsigned or does not sign the ordinance within ten days of receiving it, or the Board of Supervisors overrides the Mayor's veto of the ordinance.

APPROVED AS TO FORM:

DENNIS J. HERRERA, City Attorney

By:

Audrey Pearson

Deputy City Attorney

n:\land\li2014\120178\00913186.doc

An discussed in the City's Housing Element, housing density standards in San Francisco have been traditionally set in terms of numbers of dwelling units in proportion to the size of the building lot. For the various zoning districts throughout the City, the San Francisco Planning Code ("Planning Code") limits the number of dwelling units permitted on a given lot. For example, in an RH-2 (Residential, House, Two-Family) District, two dwelling units are principally permitted per lot, and one dwelling unit is permitted for every 1,500 square feet of lot area with conditional use authorization. The 2004 and 2009 Housing Elements discussed the need to increase housing stock through policies that promote intensification of dwelling unit density on developed lots. As shown in Table 1: Housing Element Policies and Implementation Measures Related to ADUs, the following policies and associated implementation measures call for the creation of ADUs and were analyzed in the Final EIR:

Table 1: Housing Element Policies and Implementation Measures Related to ADUs

Policies and Implementation Measures	2004 Housing Element	2009 Housing Element	2014 Housing Element
Policies	Policy 1.8: Allow secondary units in areas where their effects can be dealt with and there is neighborhood support, especially if that housing is made permanently affordable to lower income households.	Policy 1.5: Consider secondary units in community plans where there is neighborhood support and when other neighborhood goals can be achieved, especially if that housing is made permanently affordable to lower-income households.	Policy 1.5: Consider secondary units in community planning processes where there is neighborhood support and when other neighborhood goals can be achieved, especially if that housing is made permanently affordable to lower-income households.
		Policy 1.6: Consider greater flexibility in the number and size of units within established building envelopes in community plan areas, especially if it can increase the number of affordable units in multi-family structures.	
Implementation Measures	Implementation Measure 1.8.1: The Board has introduced Planning Code amendments to allow secondary units in new buildings that are in close proximity to neighborhood commercial districts and public transit.	Implementation Measure 13: When considering legalization of secondary units within a community planning process, Planning should develop design controls that illustrate how secondary units can be developed to be sensitive to the surrounding	Implementation Measure 13: When considering legalization of secondary units within a community planning process, Planning should develop design controls that illustrate how secondary units can be developed to be sensitive to the surrounding
	Implementation Measure 1.8.3 – Ongoing planning will propose Planning Code amendments to encourage secondary units where appropriate.	neighborhood, to ensure neighborhood character is maintained.	neighborhood, to ensure neighborhood character is maintained.

2014 EDUSING ELEVIENT

SAN FRANCISCO _

N FRANCISC

] GENERAL PLAN 🗀

APRIL 2015 | ADOPTED APRIL 27, 2015

Lead Agency: Planning Department

Supporting Agencies: Office of Community Investment and Infrastructure, Office of Economic and

Workforce Development, San Francisco Housing Authority

Funding Source: Maintain in annual Work Program

Schedule: Implement long range planning processes for:

Cnadlestick/Hunters Point Shipyard

Japantown Glen Park Parkmerced Transbay

9. Planning shall publish its work program annually, citing all community planning processes that are to be initiated or are underway. This annual work program shall be located on the Department's website after it is adopted by the Board of Supervisors.

Lead Agency: Planning Department
Funding Source: Annual Work Program

Schedule: Ongoing

10. At the initiation of any community planning process, the Planning Department shall notify all neighborhood organizations who have registered with the Planning Department on its Neighborhood Organization List and make continued outreach efforts will all established neighborhood and interest groups in that area of the city.

Lead Agency: Planning Department

ding Source: Annual Work Program (part of outreach for community planning process

budget'

Schedule: Implement at the beginning of every community planning process.

11. At the conclusion of any community planning process, the Planning Commission shall ensure that the community project's planning process has entailed substantial public involvement before approving any changes to land use policies and controls.

Lead Agency: Planning Commission

Funding Source: Annual Work Program (part of outreach for community planning process

budget)

Schedule: Implement at the beginning of every community planning process.

12. Planning shall continue to require integration of new technologies that reduce space required for non-housing functions, such as parking lifts, tandem or valet parking, into new zoning districts, and shall also incorporate these standards as appropriate when revising existing zoning districts.

Lead Agency: Planning Department
Funding Source: Annual Work Program

Plan Area / Major Project	Estimated New Housing Construction Potential*
Balboa Park Area Plan	1,800
Market/Octavia Area Plan	6,000
Central Waterfront Area Plan	2,000
Mission Area Plan	1,700
East SOMA Area Plan	2,900
Showplace Square/Potrero Hill Area Plan	3,200
Rincon Hill Area Plan	4,100
Visitacion Valley Redevelopment Plan	1,680
Transbay Redevelopment Plan	1,350
Mission Bay Redevelopment Plan	6,090
Hunters Point Shipyard/ Candlestick Point	10,500
Total Adopted Plans & Projects:	41,320
	I
Executive Park	1,600
Glen Park	100
Parkmerced	5,600
Transit Center District	1,200
West SOMA	2,700
Treasure Island	8,000
Total Plans & Projects Underway:	28,844
TOTAL	70,164

^{*} From individual NOP and EIR, rounded

POLICY 1.3

Work proactively to identify and secure opportunity sites for permanently affordable housing.

The City should aggressively pursue opportunity sites for permanently affordable housing development.

Publicly-owned land offers unique opportunity for development of affordable housing. The City should regularly review its inventory of surplus, vacant or underused public property, through an annual reporting process that provides such information to the Mayor's Office of Housing. Public property no longer needed for current or foreseeable future public operations, such as public offices, schools or utilities should be considered for sale or lease for development of permanently affordable housing. The City should ensure that future land needs for transit, schools and other services will be considered before public land is repurposed

to support affordable housing. Where sites are not appropriate for affordable housing, revenue generated from sale of surplus lands should continue to be channeled into the City's Affordable Housing Fund under the San Francisco Administrative Code Sections 23A.9 - 11.

The City's land-holding agencies should also look for creative opportunities to partner with affordable housing developers. This may include identifying buildings where air rights may be made available for housing without interfering with their current public use; sites where housing could be located over public parking, transit facilities or water storage facilities; or reconstruction opportunities where public uses could be rebuilt as part of a joint-use affordable housing project. Agencies should also look for opportunities where public facilities could be relocated to other, more appropriate sites, thereby making such sites available for housing development. For example, certain Muni fleet storage sites located in dense mixed-use or residential areas could be relocated, thereby allowing in-fill mixed use or residential development. The City should proactively seek sites for affordable housing development by buying developments that are no longer moving towards completion. This may include properties that have received some or all City land use entitlements, properties that have begun construction but cannot continue, or properties that have completed construction, but whose owners must sell.

POLICY 1.4

Ensure community based planning processes are used to generate changes to land use controls.

Community plans are an opportunity for neighborhoods to work with the City to develop a strategic plan for their future, including housing, services and amenities. Such plans can be used to target growth strategically to increase infill development in locations close to transit and other needed services, as appropriate. Community plans also develop or update neighborhood specific design guidelines, infrastructure plans, and historic resources surveys, as appropriate. As noted above, in recent years the City has undertaken significant community based planning efforts to accommodate projected growth. Zoning changes that involve several parcels or blocks should always involve significant community outreach. Additionally zoning changes that involve several blocks should always be made as part of a community based planning process.

Any new community based planning processes should be initiated in partnership with the neighborhood, and involve the full range of City stakeholders. The process should be initiated by the Board of Supervisors, with the support of the District Supervisor, through their adoption of the Planning Department's or other overseeing agency's work program; and the scope of the process should be approved by the Planning Commission. To assure that the Planning Department, and other agencies involved in land use approvals conduct adequate community outreach, any changes to land use policies and controls that result from the community planning process may be proposed only after an open and publicly noticed process, after review of a draft plan and environmental review, and with comprehensive opportunity for community input. Proposed changes must be approved by the Planning Commission and Board of Supervisors at a duly noticed public hearing. Additionally, the Department's Work Program allows citizens to know what areas are proposed for community planning. The Planning Department should use the Work Program as a vehicle to inform the public about all of its activities, and should publish and post the Work Program to its webpage, and make it available for review at the Department.

POLICY 1.5

Consider secondary units in community planning processes where there is neighborhood support and when other neighborhood goals can be achieved, especially if that housing is made permanently affordable to lower-income households.

Secondary units (in-law" or "granny units") are smaller dwelling units within a structure containing another much larger unit(s), frequently in basements, using space that is surplus to the primary dwelling. Secondary units represent a simple and cost-effective method of expanding the housing supply. Such units could be developed to meet the needs of seniors, people with disabilities and others who, because of modest incomes or lifestyles, prefer or need small units at relatively low rents.

Within a community planning process, the City may explore where secondary units can occur without adversely affecting the exterior appearance of the building, or in the case of new construction, where they can be accommodated within the permitted building envelope. The process may also examine further enhancing the existing amnesty program where existing secondary units can be legalized.

Such enhancements would allow building owners to increase their safety and habitability of their units. Secondary units should be limited in size to control their impact.

POLICY 1.6

Consider greater flexibility in number and size of units within established building envelopes in community based planning processes, especially if it can increase the number of affordable units in multi-family structures.

In San Francisco, housing density standards have traditionally been set in terms of numbers of dwelling units in proportion to the size of the building lot. For example, in an RM-1 district, one dwelling unit is permitted for each 800 square feet of lot area. This limitation generally applies regardless of the size of the unit and the number of people likely to occupy it. Thus a small studio and a large four-bedroom apartment both count as a single unit. Setting density standards encourages larger units and is particularly tailored for lower density neighborhoods consisting primarily of one- or two-family dwellings. However, in some areas which consist mostly of taller apartments and which are well served by transit, the volume of the building rather than number of units might more appropriately control the density.

Within a community based planning process, the City may consider using the building envelope, as established by height, bulk, set back, parking and other Code requirements, to regulate the maximum residential square footage, rather than density controls that are not consistent with existing patterns. In setting allowable residential densities in established neighborhoods, consideration should be given to the prevailing building type in the surrounding area so that new development does not detract from existing character. In some areas, such as RH-1 and RH-2, existing height and bulk patterns should be maintained to protect neighborhood character.

POLICY 1.7

Consider public health objectives when designating and promoting housing development sites.

A healthy neighborhood has a balance of housing and the amenities needed by residents at a neighborhood level, such as neighborhood serving retail, particularly stores offering

The proposed Ordinance would allow Accessory Dwelling units citywide in pursuit of goals to increase housing opportunities. San Francisco is in dire need for more housing due to high demand. Allowing ADUs in residential properties is an infill housing strategy and would provide one housing option among many options needed for San Francisco. This change in land use controls is not part of a traditional "community planning effort" as the Planning Department would typically pursue. However, the proposal emanates from an elected official who has done their own outreach. The Commission listened to the public comment and considered the outreach completed by the Board Member and finds that there is sufficient community support and compelling public goals in the interest of the neighborhoods and City, to warrant the undertaking of this change.

OBJECTIVE 7

SECURE FUNDING AND RESOURCES FOR PERMANENTLY AFFORDABLE HOUSING, INCLUDING INNOVATIVE PROGRAMS THAT ARE NOT SOLELY RELIANT ON TRADITIONAL MECHANISMS OR CAPITAL.

POLICY 7.7

Support housing for middle income households, especially through programs that do not require a direct public subsidy.

ADUs are subordinate to the original unit due to their size, location of the entrance, lower ceiling heights, etc. ADUs are anticipated to provide a lower rent compared to the residential units developed in newly constructed buildings and therefore the proposed Ordinance would support housing for middle income households.

- Planning Code Section 101 Findings. The proposed amendments to the Planning Code are consistent with the eight Priority Policies set forth in Section 101.1(b) of the Planning Code in that:
 - 1. That existing neighborhood-serving retail uses be preserved and enhanced and future opportunities for resident employment in and ownership of such businesses enhanced;
 - The proposed Ordinance would not have a negative impact on neighborhood serving retail uses and will not impact opportunities for resident employment in and ownership of neighborhood-serving retail.
 - 2. That existing housing and neighborhood character be conserved and protected in order to preserve the cultural and economic diversity of our neighborhoods;
 - The proposed Ordinance would not have a negative effect on housing or neighborhood character. The new units would be built within the existing building envelope and therefore would impose minimal impact on the existing housing and neighborhood character.
 - 3. That the City's supply of affordable housing be preserved and enhanced;

The proposed Ordinance would not have an adverse effect on the City's supply of affordable housing and aims to create units affordable to middle income households. The ordinance would, if adopted, increase the number of rent-controlled units in San Francisco.

BUSINESS Insider


San Francisco's housing bust is becoming 'legendary'



WOLF RICHTER, WOLF STREET

The San Francisco housing bubble — locally called "Housing Crisis" — needs a few things to be sustained forever, and that has been the plan, according to industry soothsayers: an endless influx of money from around the world via the startup boom that recycles that money into the local economy; endless and rapid growth of highly-paid jobs; and an endless influx of people to fill those jobs. That's how the booms in the past have worked. And the subsequent busts have become legendary.

The current boom has worked that way too. And what a boom it was. *Was* – past tense because it's over. And now jobs and the labor force itself are in decline.



Shutterstock

Until recently, jobs and the labor force (the employed plus the unemployed who're deemed by the quirks of statistics to be looking for a job) in San Francisco have been on a mind-bending surge. According to the California Employment Development Department (EDD):

- The labor force soared 15% in six years, from 482,000 in January 2010 to its peak of 553,700 in March 2016.
- Employment skyrocketed 23%, from 436,700 in January 2010 to its peak of 536,400 in December 2015. That's nearly 100,000 additional jobs.

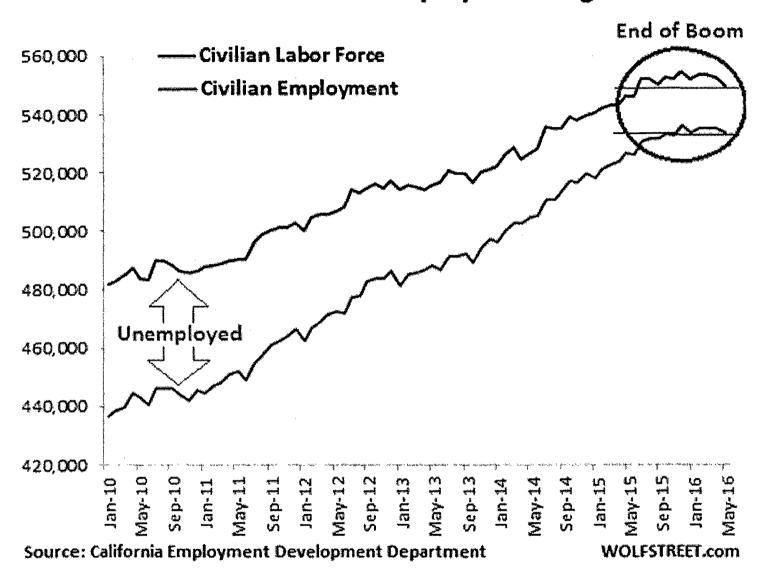
This increase in employment put a lot of demand on housing. Low mortgage rates enabled the scheme. Investors from around the world piled into the market. And vacation rentals have taken off. As money was sloshing kneedeep through the streets, and many of the new jobs paid high salaries, the housing market went, to put it mildly, insane.

But the employment boom has peaked. Stories abound of startups that are laying off people or shutting down entirely. Some are going bankrupt. Others are redoing their business model to survive a little longer, and they're not hiring. Old tech in the area has been laying off for months or years, such as HP or Yahoo in Silicon Valley, where many folks who live in San Francisco commute to.

So civilian employment in May in SF, at 533,900, was below where it had been in December. The labor force in May, at 549,800, was below where it had been in July 2015. Some people are already leaving!

The chart shows how the Civilian Labor Force (black line) and Civilian Employment (red line) soared from January 2010. As employment soared faster than the labor force, the gap between them — a measure of unemployment — narrowed sharply. But now both have run out of juice:

San Francisco Labor Force & Employment Begin to Shrink



wolfstreet

During the dotcom bust, the labor force and employment both peaked in December 2000 at 481,700 and 467,100 respectively. Employment bottomed out at 390,900 in May 2004, a decline of over 16%!

The workforce continued falling long past the bottom of employment. SF is too expensive for people without jobs to hang on for long. Eventually, they bailed out and went home or joined the Peace Corp or did something else. And this crushed the SF housing market.

But by the time the labor force bottomed out in May 2006 at 411,000, down 15% from its peak, the new housing boom was already well underway, powered by the pan-US housing bubble. In SF, this housing bubble peaked in November 2007 and then imploded spectacularly.

So now, even if employment in San Francisco doesn't drop off as sharply as it did during the dotcom bust, in fact, even if employment and the labor force just languish in place, they will take down the insane housing bubble for a simple reason: with impeccable timing, a historic surge in new housing units is coming on the market.

construction boom, many of which are now on the market, either as rentals or for sale.

This surge in new, mostly high-end units has created an epic condo glut that is pressuring the condo market, and rents too, to where mega-landlord Equity Residential issued an earnings warning in June, specifically blaming the pressures on rents in San Francisco (and in Manhattan).

Manhattan's condo glut also has taken on epic proportions. Sales of apartments in the second quarter dropped 10% year-over-year, to the lowest since 2009. And condo prices plummeted 14.5% in 3 months. Ugly!

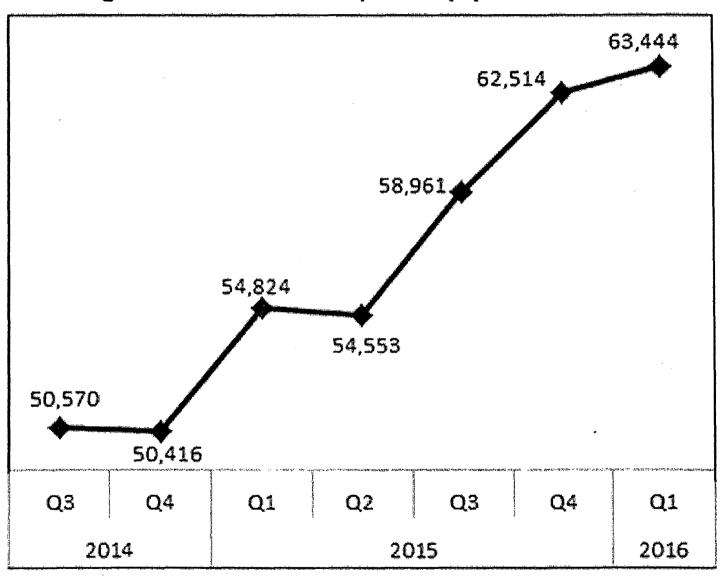
Read the original article on Wolf Street. Copyright 2016. Follow Wolf Street on Twitter.

According to the SF Planning Department, at the end of Q1, there were 63,444 housing units at various stages in the development pipeline, from "building permit filed" to "under construction." Practically all of them are apartments or condos.

Market State of the Community of the Com

This chart shows that the development boom is not exhibiting any signs of tapering off. Planned units are entering the pipeline at a faster rate than completed units are leaving it; and the total number of units in the pipeline is still growing:

Housing Construction Boom in San Francisco Housing units in the development pipeline



Source: SF Planning Department

WOLFSTREET.com

wolf street

Many units will come on the market this year, on top of the thousands of units that have hit the market over the last two years. Once these 63,444 units are completed – if they ever get completed – they'll increase the city's existing housing stock of 382,000 units by over 16%.

If each unit is occupied by an average of 2.3 people, these new units would amount to housing for 145,000 people. This is in addition to the thousands of units that have recently been completed as a result of the current

Resolution 19122 Hearing Date: April 24, 2014 CASE NO. 2007.1275EM
CEQA Findings Re: General Plan Amendment updating the
Housing Element of the General Plan

Environmental Quality Act, California Public Resources Code section 21000 et seq. ("CEQA"), the State CEQA Guidelines, 14 California Code of Regulations, Section 15000 et seq., ("CEQA Guidelines"), and Chapter 31 of the San Francisco Administrative Code ("Chapter 31"). The Planning Commission held a public hearing on the DEIR on August 5, 2010; and,

Whereas, the Planning Department prepared responses to comments on the DEIR and published the Comments and Responses document on March 9, 2011; and

Whereas, as required the Court in San Franciscans for Livable Neighborhoods v. City and County of San Francisco, the Planning Department on December 18, 2013 published a Revised Alternatives Analysis (the Revision) to the DEIR. The Revision was circulated for public review in accordance with CEQA, the CEQA Guidelines and Chapter 31. The Planning Commission held a public hearing on the Revision on January 23, 1014; and,

Whereas the Planning Department prepared responses to comments on the Revision and published the comments and responses document on April 10, 2014; and,

Whereas, the Revision and the Comments and Responses on the Revision, together with the originally published DEIR and Comments and Responses document, and additional information that became available, constitute the Final Environmental Impact Report ("FEIR"). The FEIR files and other Project-related Department files have been available for review by the Planning Commission and the public, and those files are part of the record before this Commission; and,

Whereas, the Planning Commission, on April 24, 2014, by Resolution No. 19123, rescinded Resolution No. 18307, and reviewed and considered the FEIR and found that the contents of said report and the procedures through which the FEIR was prepared, publicized, and reviewed complied with the provisions of CEQA, the CEQA Guidelines, Chapter 31 and the Superior Court's direction; and,

Whereas, the Planning Commission by Resolution No. 19121, also certified the FEIR and found that the FEIR was adequate, accurate, and objective, reflected the independent judgment of the Planning Commission, and adopted findings of significant impacts associated with the Project and certified the completion of the FEIR for the Project in compliance with CEQA and the CEQA Guidelines and the Superior Court; and,

Whereas, the Planning Department prepared proposed Findings, as required by CEQA and as amended pursuant to the direction of the Superior Court, regarding the alternatives, mitigation measures and significant environmental impacts analyzed in the FEIR and overriding considerations for approving the 2009 Housing Element, and a proposed mitigation monitoring and reporting program, attached as Exhibit 1 to Attachment A, which material was made available to the public and this Planning Commission for the Planning Commission's review, consideration and actions; and now

THEREFORE BE IT RESOLVED, that the Planning Commission has reviewed and considered the FEIR, and in particular, has reviewed and considered the Revision and the Comments and Responses on the Revision, and the actions associated with adoption of the 2009 Housing Element as the Housing Element of the San Francisco General Plan, and hereby adopts the Project Findings attached hereto as Attachment A including a statement of overriding considerations, and including as Exhibit 1 the Mitigation Monitoring and Reporting Program, which shall supercede the findings in Planning Commission Motion 18308.

commended the City for its many innovative strategies and programs. The City expects that HCD will continue to find that the 2009 Housing Element complies with state housing element law.

B. Alternatives Rejected and Reasons for Rejection

An agency may reject project alternatives if it finds them infeasible. Feasible, under CEQA, is defined as capable of being accomplished in a successful manner within a reasonable period of time taking into account economic, environmental, social, technological and legal factors. (Public Resources Code §21061.1; CEQA Guidelines §15364.) Other considerations may also provide the basis for finding an alternative infeasible, such as whether an alternative is impractical, or undesirable from a policy standpoint. The City finds infeasible, and therefore rejects, the alternatives analyzed in the EIR, including the 2004 Housing Element, for the economic, legal, social, technological, policy, and other considerations set forth below and elsewhere in the record, including the reasons set forth in the Statement of Overriding Considerations in Section VII.

Rejection of 2004 Housing Element: The 2004 Housing Element was analyzed in the EIR at an equal level of detail as the 2009 Housing Element and was included as a Housing Element that the decision-makers could adopt in the alternative to the 2009 Housing Element, and in response to the Court's direction that the City analyze the 2004 Housing Element in an EIR. Generally, the policies and objectives in the 2004 Housing Element encourage housing in certain areas of the City, and encourage the construction of higher density developments and developments with reduced parking requirements. The overall impact conclusions for both the 2004 Housing Element and 2009 Housing Element were similar; however, there were differences in degree of the amount of impact.

Adoption of the 2004 Housing Element is hereby rejected as infeasible. The 2004 Housing Element would not meet the Project's Objectives to encourage housing development where supported by existing or planned infrastructure while maintaining neighborhood character, because the 2004 Housing Element "strongly encourages" developers to "take full advantage of building densities" (Policy 11.8) and to "use new housing as a means to enhance neighborhood vitality and diversity" (Policy 11.1). These two policies in particular could have more of an impact on neighborhood character and aesthetics than the Project, particularly in areas of the City that are dominated by lower density development. Although the EIR determined that neither the 2004 or the 2009 Housing Element would have a significant environmental impact on neighborhood character and aesthetics, because of these policies, the Department and Commission has determined that the 2004 Housing Element does not appropriately balance the need for new housing with the need to protect the character of established neighborhoods.

Although the conclusions regarding the impacts on transit for the 2004 and 2009 Housing Element are similar, based on the number of policies in the 2004 Housing Element regarding the reduction of parking requirements (such as Policy 4.4, and 11.7), as noted above, it is likely that the 2004 Housing Element would increase the significant and unavoidable impact on transit, as more housing units could be built without historically required parking, resulting in more person trips shifting to transit. This is because transit ridership increases as the cost of owning a private vehicle increases. In addition, the 2004 Housing Element included a number of policies designed to increase the allowable densities in a given building envelope. Studies have shown that transit use increases where housing densities are higher. An increase in the number of transit trips would decrease the amount of vehicle miles traveled and reduce the amount of greenhouse gas emissions and would better achieve the Project objective to support sustainable local, regional and state environmental goals. However, as noted above, the 2004 Housing Element does not appropriately balance that objective with the City's objective to maintain existing neighborhood character.


The policies and objectives in the 2004 Housing Element were proposed in response to San Francisco's RHNA goal for 2001-2006, which numbered 20,374. As noted, an updated Housing Element must now respond to ABAG's RHNA goal from 2007 to 2014. Although the higher density and reduced parking strategies encouraged in the 2004 Housing Element might better achieve the City's RHNA targets at the lower income levels, as noted above, the 2004 Housing Element does not appropriately balance that need with the City's objective to maintain existing neighborhood character. Unlike in the 2004 Housing Element, the 2009 Housing Element contains policies which focus housing growth according to community plans (Policy 1.2), and which ensure that community based planning processes are used to generate changes to land use controls (Policy 1.4). The 2009 Housing Element also contains more policies related to the preservation of neighborhood character (Objective 11).

Finally, the 2004 Housing Element was not created with the depth and breadth of community input and involvement that the 2009 Housing Element was. The 2009 Housing Element includes input from a Citizens Advisory Committee, over 30 public workshops, staff office hours, online and written surveys as well as workshops hosted by the Planning Director over a two and a half year period. The scope of community input on the 2009 Housing Element is an important aspect of the City's determination to recommend the 2009 Housing Element as the vision for the City's housing growth and management through 2014. As noted, none of the other alternatives, including the 2004 Housing Element, can match the 2009 Housing Element's recent community outreach.

For the foregoing reasons as well as economic, legal, social, technological, policy, and other considerations set forth herein and elsewhere in the record, including the reasons set forth in the Statement of Overriding Considerations in Section VII below, the 2004 Housing Element is hereby rejected as infeasible.

Rejection of Alternative A: The No Project/Continuation of 1990 Residence Element Alternative. Alternative A is the CEQA-required "No Project" alternative. CEQA Guidelines Section 15126.6(e)(3)(A) provides that "when the project is the revision of an existing land use or regulatory plan, policy or ongoing operation, the 'no project' alternative will be the continuation of the existing plan, policy or operation into the future." Under Alternative A: the No Project/Continuation of 1990 Residence Element Alternative, the 1990 Residence Element policies would remain in effect and neither the 2004 Housing Element nor the 2009 Housing Element policies would be implemented. Housing development in the City would continue as encouraged under the 1990 Residence Element.

Alternative A would not be desirable as a matter of policy nor meet the Project's Objectives as well as the 2009 Housing Element. Alternative A encourages housing in less limited areas than the Project, because the policies and implementation measures encourage housing that is consistent with existing land use patterns, and existing density patterns. Thus, because the City's projected growth and housing needs remain the same under Alternative A as they do under the Project, housing constructed in response under to the City's need would be constructed Citywide more so under Alternative A than the Project, which encourages housing along transit lines, or within a community planning process. In other words, similar amounts of total housing units would result from Alternative A and under the Project, but under Alternative A, these units would not be encouraged or concentrated where supported by existing or planned infrastructure, such as transit lines or in areas subject to community planning processes. Concentrating housing along transit lines or in areas subject to community planning processes better enables the City to meet the Objective of encouraging housing development where supported by existing or planned infrastructure.



From:

Board of Supervisors, (BOS)

Sent:

Monday, July 18, 2016 12:12 PM

To: Subject: BOS-Supervisors; Somera, Alisa (BOS); Young, Victor File 160657 FW: Vote on Accessory Dwelling Units

Attachments:

Your ADU Legislation; Wiener/Farrell ADU legislation.; Construction of Accessory Dwelling

Units; ADU legislation; "NO!" to Wiener and Farrell's proposal

Please see the following communications received regarding file 160657:

From: Jacob Rosenstein/Judith Wolfe [mailto:judyjake@pacbell.net]

Sent: Sunday, July 17, 2016 9:26 PM

To: Board of Supervisors, (BOS) <board.of.supervisors@sfgov.org>

Subject: Vote on Accessory Dwelling Units

Honorable President Breed and Members of the Board of Supervisors:

We are residents of Noe Valley and members of Noe Neighborhood Council (formerly known as Protect Noe's Charm). We are writing to voice our opposition to Supervisors Wiener and Farrell's legislation that allows ADUs to expand to the maximum allowable "buildable envelope" of the lot plus another 12-foot expansion in the remaining 45% rear yard.

It is bad enough that the recent monster home epidemic is consuming every inch of a lot up to its maximum permissible limit to build supersized single-family homes. This legislation, in effect, enables the trend for a monster-home-plus-in-law at the cost of further eroding our mid-block open space that is a community resource providing residents with light, air, privacy, visual relief, and a much-needed psychological comfort zone. Our neighborhood is currently gearing up to fight one such project, in which the new owners (developers) are proposing a building three to four times the size of existing buildings on the block. Please don't make it easier for people to build these outsized structures.

The idea of extending ADUs to future structures that don't currently exist in the rear yard is also preposterous. We area opposed to any ADUs beyond the built envelope as of July 2016.

The removal of neighborhood notification proposed by Wiener/Farrell's legislation is not at all in the public interest and should not be granted.

We are also disturbed by granting more discretion to the Zoning Administrator than afforded currently. As is, the Zoning Administrator has the power to approve further expansion into the required 45% rear yard by approving a requested variance. To allow an over-ride for all cases and all lots is a bad idea that puts far too much power in one person's hands.

That is why we urge you to vote no on the measure proposed by Supervisors Wiener and Farrell and thereby, spare our mid-block open space and unique quality of life.

Very truly yours,

Jacob Rosenstein and Judith Wolfe 319 28th St.

San Francisco, CA 94131

From:

Ozzie Rohm <ozzierohm@sbcglobal.net>

Sent:

Sunday, July 17, 2016 9:49 PM

To: Cc: Peskin, Aaron (BOS) Board of Supervisors, (BOS)

Subject:

Your ADU Legislation

Honorable Supervisor Peskin,

On behalf of Noe Neighborhood Council (formerly known as Protect Noe's Charm), I am writing to you to express our support for your ADU legislation. While we find your legislation far more neighborhood friendly than the one proposed by Supervisors Wiener and Farrell, we would like to urge you to consider the following few amendments to make your measure more protective of rear yards and mid-block open space:

- 1. The enactment of this legislation shall not provide a basis for extension outside the building envelope of any existing nonconforming unit.
- 2. A new ADU shall not be a permitted encroachment in the required rear yard under Planning Code Section 136(c)(25) or any applicable rear yard provision.
- 3. An ADU shall not be counted for rear yard averaging.

We appreciate your consideration of incorporating the above points in your proposed ADU legislation.

Very truly yours,

Ozzie Rohm

On behalf of the 250+ members of Noe Neighborhood Council

From:

Ralph Gutlohn <RALPHJACK@EARTHLINK.NET>

Sent:

Monday, July 18, 2016 11:36 AM Board of Supervisors, (BOS)

To: Subject:

Construction of Accessory Dwelling Units

Honorable President Breed and Members of the Board of Supervisors:

I am a resident of Noe Valley and a member of Noe Neighborhood Council (formerly known as Protect Noe's Charm).

I am writing to you to voice my opposition to Supervisors Wiener and Farrell's legislation that allows ADUs to expand to the maximum allowable "buildable envelope" of the lot plus another 12-foot expansion in the remaining 45% rear yard.

This legislation erodes our mid-block open space that is a community resource providing residents with light, air, privacy, visual relief, and a much-needed psychological comfort zone.

I am opposed to any ADUs beyond the built envelope as of July 2016.

The removal of neighborhood notification proposed by Wiener/Farrell's legislation is not at all in the public interest and should not be granted.

I am also disturbed by granting more discretion to the Zoning Administrator than afforded currently.

As is, the Zoning Administrator has the power to approve further expansion into the required 45% rear yard by approving a requested variance.

To allow an over-ride for all cases and all lots is a bad idea that puts far too much power in one person's hands.

That is why I urge you to vote no on the measure proposed by Supervisors Wiener and Farrell and thereby, spare our mid-block open space and unique quality of life.

Very truly yours,

Ralph Gutlohn, 4047 Cesar Chavez St

From:

Ramon Sender <ramonsender@comcast.net>

Sent:

Monday, July 18, 2016 12:04 PM

To:

Board of Supervisors, (BOS)

Cc:

Wiener, Scott

Subject:

"NO!" to Wiener and Farrell's proposal

Honorable President Breed and Members of the Board of Supervisors:

I am a 35-year resident of Noe Valley I am writing to you to voice my opposition to Supervisors Wiener and Farrell's legislation that allows ADUs to expand to the maximum allowable "buildable envelope" of the lot plus another 12-foot expansion in the remaining 45% rear yard.

It is bad enough that the recent monster home epidemic is consuming every inch of a lot up to its maximum permissible limit to build supersized single-family homes.

This legislation, in effect, enables the trend for a monster-home-plus-in-law at the cost of further eroding our mid-block open space that is a community resource providing residents with light, air, privacy, visual relief, and a much-needed psychological comfort zone.

The idea of extending ADUs to future structures that don't currently exist in the rear yard is also preposterous. I am opposed to any ADUs beyond the built envelope as of July 2016.

The removal of neighborhood notification proposed by Wiener/Farrell's legislation is not at all in the public interest and should not be granted.

I am also disturbed by granting more discretion to the Zoning Administrator than afforded currently. As is, the Zoning Administrator has the power to approve further expansion into the required 45% rear yard by approving a requested variance. To allow an over-ride for all cases and all lots is a bad idea that puts far too much power in one person's hands.

That is why I urge you to vote NO on the measure proposed by Supervisors Wiener and Farrell and thereby, spare our mid-block open space and unique quality of life.

It's hard for me to digest the fact that our own District 8 supervisor is behind this proposal. I guess he doesn't want our vote.

Very truly yours,

Ramon Sender

Board of Supervisors

Eric Mar - Eric.L.Mar@sfgov.org Mark Farrell - Mark.Farrell@sfgov.org Aaron Peskin - Aaron.Pekin@sfgov.org Katy Tang - Katy. Tang@sfgov.org London Breed - Breedstaff@sfgov.org Jane Kim - Jane.Kim@sfgov.org Norman Yee - Norman.Yee@sfgov.org

Scott Wiener - Scott.Wiener@sfgov.org
David Campos - David.Campos@sfgov.org
Malia Cohen - Malia.Cohen@sfgov.org
John Avalos - John.Avalos@sfgov.org

From:

David G.Kopf <dgk@teklaw.com>

Sent:

Sunday, July 17, 2016 10:10 PM

To:

Avalos, John (BOS); Kim, Jane (BOS); BreedStaff, (BOS); Aaron.Pekin@sfgov.org

Cc:

Board of Supervisors, (BOS); info@noeneighborhoodcouncil.com

Subject:

Wiener/Farrell ADU legislation.

Honorable President Breed and Members of the Board of Supervisors:

I am a resident of Noe Valley and a member of Noe Neighborhood Council (formerly known as Protect Noe's Charm). I am writing to you to voice my opposition to Supervisors Wiener and Farrell's legislation that allows ADUs to expand to the maximum allowable "buildable envelope" of the lot plus another 12-foot expansion in the remaining 45% rear yard.

It is bad enough that the recent monster home epidemic is consuming every inch of a lot up to its maximum permissible limit to build supersized single-family homes. This legislation, in effect, enables the trend for a monster-home-plus-in-law at the cost of further eroding our mid-block open space that is a community resource providing residents with light, air, privacy, visual relief, and a much-needed psychological comfort zone.

I am also disturbed by granting more discretion to the Zoning Administrator than afforded currently. As is, the Zoning Administrator has the power to approve further expansion into the required 45% rear yard by approving a requested variance. To allow an over-ride for all cases and all lots is a bad idea that puts far too much power in one person's hands.

That is why I urge you to vote no on the measure proposed by Supervisors Wiener and Farrell and thereby, spare our mid-block open space and unique quality of life.

Very truly yours,

David Kopf

469 Clipper Street

From:

scott kravitz <scottkravitz@gmail.com>

Sent:

Monday, July 18, 2016 12:03 PM

To:

BreedStaff, (BOS)

Cc:

Wiener, Scott, Board of Supervisors, (BOS)

Subject:

ADU legislation

Dear President Breed,

As a resident of Noe Valley, I am strongly opposed to Supervisor Weiner's legislation regarding ADU expansion.

His proposal will significantly increase the number of "monster homes" in the city and will not bring about an increase in occupancy, as most will remain single-family homes. Furthermore, how many of the allowed in-law structures will become rental units, as opposed to AirBnb lofts? Is there any requirement?

I am further alarmed by his proposal to remove the requirement for most neighborhood notifications. How is this a good thing for anyone but the developer?

Please oppose Supervisor Weiner's plan. Supervisor Peskin's is a far better proposal.

Sincerely, Scott Kravitz 3827 Cesar Chavez St.

From:

scott kravitz <scottkravitz@gmail.com>

Sent:

Monday, July 18, 2016 12:03 PM

To:

BreedStaff, (BOS)

Cc:

Wiener, Scott; Board of Supervisors, (BOS)

Subject:

ADU legislation

Dear President Breed,

As a resident of Noe Valley, I am strongly opposed to Supervisor Weiner's legislation regarding ADU expansion.

His proposal will significantly increase the number of "monster homes" in the city and will not bring about an increase in occupancy, as most will remain single-family homes. Furthermore, how many of the allowed in-law structures will become rental units, as opposed to AirBnb lofts? Is there any requirement?

I am further alarmed by his proposal to remove the requirement for most neighborhood notifications. How is this a good thing for anyone but the developer?

Please oppose Supervisor Weiner's plan. Supervisor Peskin's is a far better proposal.

Sincerely, Scott Kravitz 3827 Cesar Chavez St.

From:

Board of Supervisors, (BOS)

Sent:

Monday, July 18, 2016 11:49 AM Somera, Alisa (BOS); Young, Victor

To: Subject:

File 160657 FW: Proposed ADU Legislation

Attachments:

Opposition to Wiener/Farrell's ADU Expansion Proposal

From: Mike Silverman [mailto:mgsilverman60@gmail.com]

Sent: Monday, July 18, 2016 10:40 AM

To: Mar, Eric (BOS) <eric.mar@sfgov.org>; Farrell, Mark (BOS) <mark.farrell@sfgov.org>; aaron.pesking@sfgov.org;

<jane.kim@sfgov.org>; Yee, Norman (BOS) <norman.yee@sfgov.org>; scott.weiner@sfgov.org; Campos, David (BOS)
<david.campos@sfgov.org>; Cohen, Malia (BOS) <malia.cohen@sfgov.org>; Avalos, John (BOS) <john.avalos@sfgov.org>

Cc: Board of Supervisors, (BOS) <box/>board.of.supervisors@sfgov.org>; info@noeneighborhoodcouncil.com

Subject: Proposed ADU Legislation

Honorable President Breed and Members of the Board of Supervisors:

I am a resident of Noe Valley and a member of Noe Neighborhood Council (formerly known as Protect Noe's Charm). I am writing to you to voice my opposition to Supervisors Wiener and Farrell's legislation that allows ADUs to expand to the maximum allowable "buildable envelope" of the lot plus another 12-foot expansion in the remaining 45% rear yard. We have a housing problem that requires addressing, but this is not the way to do it.

It is bad enough that the recent monster home epidemic is consuming every inch of a lot up to its maximum permissible limit to build supersized single-family homes. I encourage any of you to walk through Noe Valley and see what is happening here. I am sure that is true in other neighborhoods as well. This legislation, in effect, enables the trend for a monster-home-plus-in-law at the cost of further eroding our mid-block open space that is a community resource providing residents with light, air, privacy, visual relief, and a much-needed psychological comfort zone.

The idea of extending ADUs to future structures that don't currently exist in the rear yard is also preposterous. I am opposed to any ADUs beyond the built envelope as of July 2016.

The removal of neighborhood notification proposed by Wiener/Farrell's legislation is not at all in the public interest and should not be granted.

I am also disturbed by granting more discretion to the Zoning Administrator than afforded currently. As is, the Zoning Administrator has the power to approve further expansion into the required 45% rear yard by approving a requested variance. To allow an over-ride for all cases and all lots is a bad idea that puts far too much power in one person's hands.

That is why I urge you to vote no on the measure proposed by Supervisors Wiener and Farrell and thereby, spare our mid-block open space and unique quality of life.

Very truly yours,

Michael Silverman 4317 Cesar Chavez Street mgsilverman60@gmail.com

From:

Board of Supervisors, (BOS)

Sent:

Monday, July 18, 2016 11:44 AM

To: Subject:

BOS Legislation, (BOS); Somera, Alisa (BOS); Young, Victor FW: ADU LEGISLATION TODAY AT LAND USE COMMITTEE Files No. 160252 and Files

No.160657

From: Thomas Schuttish [mailto:schuttishtr@sbcglobal.net]

Sent: Monday, July 18, 2016 10:25 AM

To: Breed, London (BOS) <london.breed@sfgov.org>; Peskin, Aaron (BOS) <aaron.peskin@sfgov.org>; Cohen, Malia (BOS) <malia.cohen@sfgov.org>; Wiener, Scott <scott.wiener@sfgov.org>; Kim, Jane (BOS) <jane.kim@sfgov.org>; Mar, Eric (BOS) <eric.mar@sfgov.org>; Avalos, John (BOS) <john.avalos@sfgov.org>; Campos, David (BOS) <david.campos@sfgov.org>; Yee, Norman (BOS) <norman.yee@sfgov.org>; Farrell, Mark (BOS)

<mark.farrell@sfgov.org>; Tang, Katy (BOS) <katy.tang@sfgov.org>

Cc: Board of Supervisors, (BOS) <box/>board.of.supervisors@sfgov.org>; BreedStaff, (BOS)
breedstaff@sfgov.org>; Hepner, Lee (BOS) <lee.hepner@SFGOV1.onmicrosoft.com>; Ang, April (BOS) april.ang@sfgov.org

Subject: ADU LEGISLATION TODAY AT LAND USE COMMITTEE Files No. 160252 and Files No.160657

Dear Supervisors:

Please protect the Rear Yard Mid Block Open Space.

Do not allow ADUs to extend beyond the Built Envelope. Please let us use the Built Environment we have already and protect our precious Rear Yard Mid Block Open Space, our San Francisco Neighborhood's Natural Environment..

Here is the crux of the matter:

- 1. Keep ADUs within the existing Built Envelope. Do not allow ADUs in the potentially Buildable Envelope or what may be hypothetically permitted. This will preserve Rear Yards and the Mid Block Open Space. Keep them in the BUILT ENVELOPE. Do not allow them in the BUILDABLE ENVELOPE.
- 2. If there are exceptions to this, it should be to what exists now in the Rear Yard as long as it is a legal conforming structure or an authorized auxilliary structure. Do not use the Zoning Administrator Bulletin No. 4. The Zoning Administrator has the power to hold Public Hearings, that are publicly noticed and grant a Variance. The Zoning Administrator does not need the potentially unlimited power of a waiver of Rear Yard Requirements because ADUs should not extend into the Rear Yard. This Public Notice should also include the 311/312 Notification as currently exists.
- 3. Preserve existing housing....there are many loopholes that are not doing this currently. Save what exists.
- 4. The City has built more housing in the last five years than ever before...and more is in the pipeline...do not confuse lack of affordability of available housing with supply. We need more rent controlled housing, not less.

5. Think Livability. When adding ADUs within the built envelope you will have more people living per lot...they will need to share the Rear Yards as a place of refuge, serenity and to create a shared community of neighbors. If the Rear Yards are reduced due to expansion into the Rear Yards, this will create an unpleasant and less livable City.

Thank you.

Sincerely,
GEORGIA SCHUTTISH
Resident of District 8
Member of Noe Neighborhood Council/formerly Protect Noe's Charm.

From:

Somera, Alisa (BOS)

Sent:

Monday, July 18, 2016 11:10 AM

To:

Young, Victor

Subject:

Fwd: File 160657 FW: opposition to Supervisors Wiener and Farrell's legislation that allows

ADUs to expand to the maximum allowable "buildable envelope"

Attachments:

Please Share with Board......From Eileen Lunny; ATT00001.htm

Lisa

Begin forwarded message:

From: "Board of Supervisors, (BOS)" <box>

board.of.supervisors@sfgov.org>

Date: July 18, 2016 at 9:22:58 AM PDT

To: BOS-Supervisors

Supervisors (a)sfgov.org>, "Ausberry, Andrea"

<andrea.ausberry@sfgov.org>, "Somera, Alisa (BOS)" <alisa.somera@sfgov.org>

Subject: File 160657 FW: opposition to Supervisors Wiener and Farrell's legislation that

allows ADUs to expand to the maximum allowable "buildable envelope"

From: Paula Symonds [mailto:symondspaula@gmail.com]

Sent: Sunday, July 17, 2016 4:08 PM

To: Board of Supervisors, (BOS) <box>

| Soard.of.supervisors@sfgov.org</br>

Subject: opposition to Supervisors Wiener and Farrell's legislation that allows ADUs to expand to the

maximum allowable "buildable envelope"

Honorable President Breed and Members of the Board of Supervisors:

I am a resident of Noe Valley and a member of Noe Neighborhood Council (formerly known as Protect Noe's Charm). I am writing to you to voice my opposition to Supervisors Wiener and Farrell's legislation that allows ADUs to expand to the maximum allowable "buildable envelope" of the lot plus another 12-foot expansion in the remaining 45% rear yard.

It is bad enough that the recent monster home epidemic is consuming every inch of a lot up to its maximum permissible limit to build supersized single-family homes. This legislation, in effect, enables the trend for a monster-home-plus-in-law at the cost of further eroding our mid-block open space that is a community resource providing residents with light, air, privacy, visual relief, and a much-needed psychological comfort zone.

The idea of extending ADUs to future structures that don't currently exist in the rear yard is also preposterous, I am opposed to any ADUs beyond the built envelope as of July 2016.

The removal of neighborhood notification proposed by Wiener/Farrell's legislation is not at all in the public interest and should not be granted.

I am also disturbed by granting more discretion to the Zoning Administrator than afforded currently. As is, the Zoning Administrator has the power to approve further expansion into the required 45% rear yard by approving a requested variance. To allow an over-ride for all cases and all lots is a bad idea that puts far too much power in one person's hands.

That is why I urge you to vote no on the measure proposed by Supervisors Wiener and Farrell and thereby, spare our mid-block open space and unique quality of life.

Very truly yours,

Paula Symonds

From:

eileen lunny <mlunny@earthlink.net>

Sent:

Sunday, July 17, 2016 6:17 PM

To:

Aaron.pekin@sfgov.org

Cc: Subject: Board of Supervisors, (BOS)
Please Share with Board.....From Eileen Lunny

Honorable President Breed and Members of the Board of Supervisors:

I am a resident of Noe Valley and a member of Noe Neighborhood Council (formerly known as Protect Noe's Charm). I am writing to you to voice my opposition to Supervisors Wiener and Farrell's legislation that allows ADUs to expand to the maximum allowable "buildable envelope" of the lot plus another 12-foot expansion in the remaining 45% rear yard.

It is bad enough that the recent monster home epidemic is consuming every inch of a lot up to its maximum permissible limit to build supersized single-family homes. This legislation, in effect, enables the trend for a monster-home-plus-in-law at the cost of further eroding our mid-block open space that is a community resource providing residents with light, air, privacy, visual relief, and a much-needed psychological comfort zone.

The idea of extending ADUs to future structures that don't currently exist in the rear yard is also preposterous. I am opposed to any ADUs beyond the built envelope as of July 2016.

The removal of neighborhood notification proposed by Wiener/Farrell's legislation is not at all in the public interest and should not be granted.

I am also disturbed by granting more discretion to the Zoning Administrator than afforded currently. As is, the Zoning Administrator has the power to approve further expansion into the required 45% rear yard by approving a requested variance. To allow an over-ride for all cases and all lots is a bad idea that puts far too much power in one person's hands.

That is why I urge you to vote no on the measure proposed by Supervisors Wiener and Farrell and thereby, spare our mid-block open space and unique quality of life.

My name is Eileen Lunny, Please Do share my email with the Board 415-370-7050

From:

Somera, Alisa (BOS)

Sent:

Monday, July 18, 2016 11:03 AM

To:

Young, Victor

Subject:

Fwd: File 160657 FW: Accessory Dwelling Units (ADUs)R

Lisa

Begin forwarded message:

From: "Board of Supervisors, (BOS)" < board.of.supervisors@sfgov.org>

Date: July 18, 2016 at 8:54:51 AM PDT

To: "Ausberry, Andrea" < andrea.ausberry@sfgov.org >, "Somera, Alisa (BOS)"

<alisa.somera@sfgov.org>

Subject: File 160657 FW: Accessory Dwelling Units (ADUs)R

From: Roz Itelson [mailto:ritelson@comcast.net]

Sent: Sunday, July 17, 2016 2:31 PM

To: Mar, Eric (BOS) < eric.mar@sfgov.org; Farrell, Mark (BOS) < mark.farrell@sfgov.org; Peskin, Aaron

(BOS) aaron.peskin@sfgov.org; Tang, Katy (BOS) katy.tang@sfgov.org; BreedStaff, (BOS)

<bre>cbreedstaff@sfgov.org>; Kim, Jane (BOS) <jane.kim@sfgov.org>; Yee, Norman (BOS)

<norman.yee@sfgov.org>; Wiener, Scott <scott.wiener@sfgov.org>; Campos, David (BOS)

<david.campos@sfgov.org>; Cohen, Malia (BOS) <malia.cohen@sfgov.org>; Avalos, John (BOS)

<john.avalos@sfgov.org>

Cc: Board of Supervisors, (BOS) < board.of.supervisors@sfgov.org >

Subject: Accessory Dwelling Units (ADUs)R

Honorable President Breed and Members of the Board of Supervisors:

I am a resident of Noe Valley and a member of Noe Neighborhood Council (formerly known as Protect Noe's Charm). I am writing to you to voice my opposition to Supervisors Wiener and Farrell's legislation that allows ADUs to expand to the maximum allowable "buildable envelope" of the lot plus another 12-foot expansion in the remaining 45% rear yard.

It is bad enough that the recent monster home epidemic is consuming every inch of a lot up to its maximum permissible limit to build supersized single-family homes. This legislation, in effect, enables the trend for a monster-home-plus-in-law at the cost of further eroding our mid-block open space that is a community resource providing residents with light, air, privacy, visual relief, and a much-needed psychological comfort zone.

The idea of extending ADUs to future structures that don't currently exist in the rear yard is also preposterous. I am opposed to any ADUs beyond the built envelope as of July 2016.

The removal of neighborhood notification proposed by Wiener/Farrell's legislation is not at all in the public interest and should not be granted.

I am also disturbed by granting more discretion to the Zoning Administrator than afforded

currently. As is, the Zoning Administrator has the power to approve further expansion into the required 45% rear yard by approving a requested variance. To allow an over-ride for all cases and all lots is a bad idea that puts far too much power in one person's hands.

That is why I urge you to vote no on the measure proposed by Supervisors Wiener and Farrell and thereby, spare our mid-block open space and unique quality of life.

Very truly yours,

Roz Itelson Diamond Street San Francisco

From:

Somera, Alisa (BOS)

Sent:

Monday, July 18, 2016 11:03 AM

To:

Young, Victor

Subject:

Fwd: File 160657 FW: ADU measures/Monday meeting

Lisa

Begin forwarded message:

From: "Board of Supervisors, (BOS)" < board.of.supervisors@sfgov.org>

Date: July 18, 2016 at 8:54:15 AM PDT

To: BOS-Supervisors < bos-supervisors@sfgov.org >, "Ausberry, Andrea"

<andrea.ausberry@sfgov.org>, "Somera, Alisa (BOS)" <alisa.somera@sfgov.org>

Subject: File 160657 FW: ADU measures/Monday meeting

From: Alice West [mailto:a.west@mindspring.com]

Sent: Sunday, July 17, 2016 1:40 PM

To: Board of Supervisors, (BOS) < board.of.supervisors@sfgov.org>

Subject: ADU measures/Monday meeting

Honorable President Breed and Members of the Board of Supervisors:

I am a resident of Noe Valley and a member of Noe Neighborhood Council (formerly known as Protect Noe's Charm). I am writing to you to voice my opposition to Supervisors Wiener and Farrell's legislation that allows ADUs to expand to the maximum allowable "buildable envelope" of the lot plus another 12-foot expansion in the remaining 45% rear yard.

It is bad enough that the recent monster home epidemic is consuming every inch of a lot up to its maximum permissible limit to build supersized single-family homes. This legislation, in effect, enables the trend for a monster-home-plus-in-law at the cost of further eroding our mid-block open space that is a community resource providing residents with light, air, privacy, visual relief, and a much-needed psychological comfort zone.

The idea of extending ADUs to future structures that don't currently exist in the rear yard is also preposterous. I am opposed to any ADUs beyond the built envelope as of July 2016.

The removal of neighborhood notification proposed by Wiener/Farrell's legislation is not at all in the public interest and should not be granted.

I am also disturbed by granting more discretion to the Zoning Administrator than afforded currently. As is, the Zoning Administrator has the power to approve further expansion into the required 45% rear yard by approving a requested variance. To allow an over-ride for all cases and all lots is a bad idea that puts far too much power in one person's hands.

That is why I urge you to vote no on the measure proposed by Supervisors Wiener and Farrell and thereby, spare our mid-block open space and unique quality of life.

Very truly yours, Alice West a.west@mindspring.com 4047 Cesar Chavez St. S.F. CA 94131

From:

Somera, Alisa (BOS)

Sent:

Monday, July 18, 2016 11:03 AM

To: Young, Victor

Subject:

Fwd: File 160657 FW: monster houses

Lisa

Begin forwarded message:

From: "Board of Supervisors, (BOS)" < board.of.supervisors@sfgov.org>

Date: July 18, 2016 at 8:50:30 AM PDT

To: "Ausberry, Andrea" < andrea.ausberry@sfgov.org>, "Somera, Alisa (BOS)"

<ali>alisa.somera@sfgov.org>

Subject: File 160657 FW: monster houses

From: Richard Tauber [mailto:richard@tauberphotography.com]

Sent: Sunday, July 17, 2016 12:59 PM

To: Mar, Eric (BOS) < eric.mar@sfgov.org >; Farrell, Mark (BOS) < mark.farrell@sfgov.org >;

<u>Aaron.Pekin@sfgov.org</u>; Tang, Katy (BOS) < <u>katy.tang@sfgov.org</u>>; Wiener, Scott

<scott.wiener@sfgov.org>; Avalos, John (BOS) <iohn.avalos@sfgov.org>; BreedStaff, (BOS)

<breedstaff@sfgov.org>; Kim, Jane (BOS) <jane.kim@sfgov.org>; Yee, Norman (BOS)

<norman.yee@sfgov.org>; Campos, David (BOS) <david.campos@sfgov.org>; Cohen, Malia (BOS)

<malia.cohen@sfgov.org>; Board of Supervisors, (BOS) <box>board.of.supervisors@sfgov.org>

Subject: monster houses

Honorable President Breed and Members of the Board of Supervisors:

I am a resident of Noe Valley with first hand experience of the encroachment of modern McMansions in our neighborhood. I am writing to you to voice my opposition to Supervisors Wiener and Farrell's legislation that allows ADUs to expand to the maximum allowable "buildable envelope" of the lot plus another 12-foot expansion in the remaining 45% rear yard.

During the last few years we have been surrounded by three oversized homes extended by height and length which have imposed on our privacy, light and view, removing beautiful, healthy trees, and boxing us in by concrete walls, changing the nature of our living experience in San Francisco. These homes are a blight on charming Noe Valley, and many more have been built just on our block within the last 10 years, causing continuous construction noise, dirt and upset in our streets.

The neighbors banded together, to fight the first project at \$200 per family, but soon realized we couldn't afford the time, money or mental anguish to wage a continuous war against the encroaching buildings.

It is bad enough that the recent monster home epidemic is consuming every inch of a lot up to its maximum permissible limit to build supersized single-family homes, and changing the

face of the neighborhood to plain, modern structures which go against the building code of keeping the look of the neighborhood's Victorian style buildings. This legislation, in effect, enables the trend for a monster-home-plus-in-law at the cost of further eroding our midblock open space that is a community resource providing residents with light, air, privacy, visual relief, and a much-needed psychological comfort zone.

The idea of extending ADUs to future structures that don't currently exist in the rear yard is also preposterous. I am opposed to any ADUs beyond the built envelope as of July 2016.

The removal of neighborhood notification proposed by Wiener/Farrell's legislation is not at all in the public interest and should not be granted.

I am also disturbed by granting more discretion to the Zoning Administrator than afforded currently. As is, the Zoning Administrator has the power to approve further expansion into the required 45% rear yard by approving a requested variance. To allow an over-ride for all cases and all lots is a bad idea that puts far too much power in one person's hands.

That is why I urge you to vote no on the measure proposed by Supervisors Wiener and Farrell and thereby, spare our mid-block open space and unique quality of life.

Very truly yours,

Richard Tauber

From:

Somera, Alisa (BOS)

Sent:

Monday, July 18, 2016 11:03 AM

To:

Young, Victor

Subject:

Fwd: File 160657 FW: Supervisors Wiener and Farrell's ADU legislation

Lisa

Begin forwarded message:

From: "Board of Supervisors, (BOS)" < board.of.supervisors@sfgov.org>

Date: July 18, 2016 at 8:49:54 AM PDT

To: "Ausberry, Andrea" andrea.ausberry@sfgov.org, "Somera, Alisa (BOS)"

<alisa.somera@sfgov.org>

Subject: File 160657 FW: Supervisors Wiener and Farrell's ADU legislation

From: marycmcf@comcast.net [mailto:marycmcf@comcast.net]

Sent: Sunday, July 17, 2016 12:51 PM

To: Mar, Eric (BOS) <eric.mar@sfgov.org>; Farrell, Mark (BOS) <mark.farrell@sfgov.org>; Aaron Peskin -

<a href="mailto:Aaron.Pekin@sfgov.org; Tang, Katy (BOS) katy.tang@sfgov.org; BreedStaff, (BOS)

<bre>cbreedstaff@sfgov.org>; Kim, Jane (BOS) <jane.kim@sfgov.org>; Yee, Norman (BOS)

<norman.yee@sfgov.org>; Wiener, Scott <scott.wiener@sfgov.org>; Campos, David (BOS)

<david.campos@sfgov.org>; Cohen, Malia (BOS) <malia.cohen@sfgov.org>; Avalos, John (BOS)

<john.avalos@sfgov.org>

Subject: Supervisors Wiener and Farrell's ADU legislation

To the Board of Supervisors:

Supervisors Wiener and Farrell's legislation allows ADUs to expand to the maximum allowable "buildable envelope" of the lot plus another 12-foot expansion in the remaining 45% rear yard is at once environmentally damaging and not in the interest of the city or our neighborhoods. Rather than addressing the housing problem it proports to solve, this measure simply allows developers and real estate speculators to eliminate backyards, overbuild in desirably profitable areas, and literally darken the homes of long term residents. These ADUs are never really ADUs, but an excuse to expand and profit from manipulating politicians and pressuring residents.

Last week I spoke with five neighbors, three of them within Noe Valley, and two in Glen Park, all of whom have had monstrous expansions proposed in newly purchased buildings next to their homes. Every expansion claims to be necessary to accommodate an aged relative, a disabled sibling, and to make the place and the city "affordable." No amount of building will remedy the high cost of housing as long as San Francisco maintains the contradictory policy of using tax breaks to encourage tech companies growth by bringing in new residents while at the same time shutting out current residents. Granting more discretion to the Zoning Administrator and eliminating neighborhood notification is the strongest indication that this is not at all about

affordable housing or about keeping a lively city, but about selling everything, including our culture of mutual respect, to the highest bidder.

This supposedly "green" city has lost half its open space by allowing and encouraging builders to consume backyards and the trees that occupied them. Thirty years ago there was a swath of old growth redwoods, including Giant Sequoias, that ran from the top of Douglass street down through the backyards as far as Church Street and nesting trees everywhere. Now Los Angeles has more growing green than San Francisco. Thanks to measures like this one, and to consistently greedy real estate speculation, all of our large trees have disappeared, either cut down or poisoned in the name of the added value of a view, the "need" for a monster home, or an imagined affordable unit. Aside from the environmental unsustainability, this rapid growth is unsustainable as well.

So-called affordable housing inevitably gets re-categorized as market rate housing after a short time, one year, two years, three years and every year in an attempt to get around building codes and to make even more profit. Or, worse, individual units get approval to become one giant house within days of completion. Recently the Board of Supervisors overrode the Planning Commission and unanimous neighborhood opposition to the building of an 8300 square foot home to replace two houses. How does this act jive with this current proposal? With one vote you've removed housing, now want to make it appear you are interested in adding housing stock in the very same neighborhood.

San Franciscans' accommodation of difference has been contorted into forced acceptance of the will of the wealthy as imposed by political pressure and willful destruction of the very things that made this city a wonderful place to live.

Mary McFadden 3993 24th street D San Francisco, Ca 94114

From:

Somera, Alisa (BOS)

Sent:

Monday, July 18, 2016 11:03 AM

To:

Young, Victor

Subject:

Fwd: File 160657 FW: Monster homes

Lisa

Begin forwarded message:

From: "Board of Supervisors, (BOS)" < board.of.supervisors@sfgov.org>

Date: July 18, 2016 at 8:49:14 AM PDT

To: "Ausberry, Andrea" <andrea.ausberry@sfgov.org>, "Somera, Alisa (BOS)"

<alisa.somera@sfgov.org>

Subject: File 160657 FW: Monster homes

From: Barbara Tauber [mailto:barbara@tauberphotography.com]

Sent: Sunday, July 17, 2016 12:13 PM

To: Mar, Eric (BOS) < eric.mar@sfgov.org; Farrell, Mark (BOS) < mark.farrell@sfgov.org;

<u>Aaron.Pekin@sfgov.org</u>; Tang, Katy (BOS) < <u>katy.tang@sfgov.org</u>>; Wiener, Scott

<scott.wiener@sfgov.org>; Avalos, John (BOS) <iohn.avalos@sfgov.org>; BreedStaff, (BOS)

<breedstaff@sfgov.org>; Kim, Jane (BOS) <jane.kim@sfgov.org>; Yee, Norman (BOS)

<norman.yee@sfgov.org>; Campos, David (BOS) <david.campos@sfgov.org>; Cohen, Malia (BOS)

<malia.cohen@sfgov.org>; Board of Supervisors, (BOS) <box>board.of.supervisors@sfgov.org>

Subject: Monster homes

Honorable President Breed and Members of the Board of Supervisors:

I am a resident of Noe Valley with first hand experience of the encroachment of modern McMansions in our neighborhood. I am writing to you to voice my opposition to Supervisors Wiener and Farrell's legislation that allows ADUs to expand to the maximum allowable "buildable envelope" of the lot plus another 12-foot expansion in the remaining 45% rear yard.

During the last few years we have been surrounded by three oversized homes extended by height and length which have imposed on our privacy, light and view, removing beautiful, healthy trees, and boxing us in by concrete walls, changing the nature of our living experience in San Francisco. These homes are a blight on charming Noe Valley, and many more have been built just on our block within the last 10 years, causing continuous construction noise, dirt and upset in our streets.

The neighbors banded together, to fight the first project at \$200 per family, but soon realized we couldn't afford the time, money or mental anguish to wage a continuous war against the encroaching buildings.

It is bad enough that the recent monster home epidemic is consuming every inch of a lot up

to its maximum permissible limit to build supersized single-family homes, and changing the face of the neighborhood to plain, modern structures which go against the building code of keeping the look of the neighborhood's Victorian style buildings. This legislation, in effect, enables the trend for a monster-home-plus-in-law at the cost of further eroding our midblock open space that is a community resource providing residents with light, air, privacy, visual relief, and a much-needed psychological comfort zone.

The idea of extending ADUs to future structures that don't currently exist in the rear yard is also preposterous. I am opposed to any ADUs beyond the built envelope as of July 2016.

The removal of neighborhood notification proposed by Wiener/Farrell's legislation is not at all in the public interest and should not be granted.

I am also disturbed by granting more discretion to the Zoning Administrator than afforded currently. As is, the Zoning Administrator has the power to approve further expansion into the required 45% rear yard by approving a requested variance. To allow an over-ride for all cases and all lots is a bad idea that puts far too much power in one person's hands.

That is why I urge you to vote no on the measure proposed by Supervisors Wiener and Farrell and thereby, spare our mid-block open space and unique quality of life.

Very truly yours,

Barbara Tauber

Barbara Tauber 4221 24th Street San Francisco, CA 94114 <u>barbara@tauberphotography.com</u> 415-824-6837 Cell#415-533-7348

From:

Somera, Alisa (BOS)

Sent:

Monday, July 18, 2016 11:01 AM

To:

Young, Victor

Subject:

Fwd: File 160657 FW: ADU Legislation

Attachments:

The ADU Legislation Proposed by Supervisors Wiener and Farrell; ATT00001.htm; ADU legislation; ATT00002.htm; Planning, Administrative Code - Construction of Accessory Dwelling Units; ATT00003.htm; Vote NO! on the Wiener/Farrell version; ATT00004.htm

Lisa

Begin forwarded message:

From: "Board of Supervisors, (BOS)" < board.of.supervisors@sfgov.org>

Date: July 18, 2016 at 9:52:33 AM PDT

To: "Ausberry, Andrea" andrea.ausberry@sfgov.org, "Somera, Alisa (BOS)"

<alisa.somera@sfgov.org>

Subject: File 160657 FW: ADU Legislation

From: Janet Fowler [mailto:jfowlers@aol.com]

Sent: Sunday, July 17, 2016 8:37 PM

To: Mar, Eric (BOS) < eric.mar@sfgov.org >; Farrell, Mark (BOS) < mark.farrell@sfgov.org >; Peskin, Aaron

(BOS) <aaron.peskin@sfgov.org>; Tang, Katy (BOS) <katy.tang@sfgov.org>; BreedStaff, (BOS)

<breedstaff@sfgov.org>; Yee, Norman (BOS) <norman.yee@sfgov.org>; Wiener, Scott

<scott.wiener@sfgov.org>; Campos, David (BOS) <david.campos@sfgov.org>; Cohen, Malia (BOS)

<malia.cohen@sfgov.org>; Avalos, John (BOS) <john.avalos@sfgov.org>

Cc: Board of Supervisors, (BOS) < board.of.supervisors@sfgov.org>; info@noeneighborhoodcouncil.com

Subject: ADU Legislation

Honorable President Breed and Members of the Board of Supervisors:

Please vote No on the Wiener/Farrell ADU legislation.

Please restrict ADUs to the **built envelope**, *not* buildable envelope, with no further expansion. Free-standing ADUs, whether a totally new building or part of a non-conforming structure in the rear yard, should *not* be allowed. **No legislation should reduce the obligation to provide notice of expansion to neighbors and the neighborhood.** As a Noe Valley resident who is currently opposing a supersized single-family home that has now become a supersized-home-plus-unit that greedily wipes out light, privacy, and open-space to adjacent neighbors, as well as a taking down a spectacular street tree, I am well-aware of the importance of recognizing the site-specific impact to neighbors and the neighborhood.

Under the Wiener/Farrell ADU legislation, I could totally screw my neighbors, as I have a 150' lot with 75' of rear-yard open space where I could add a nice tall ADU at the rear of the yard, and then add on to it I suppose, and with no variance, too.

Respectfully,

Janet Fowler 434 Hoffman Avenue

From:

Somera, Alisa (BOS)

Sent:

Monday, July 18, 2016 11:00 AM

To: Cc: Young, Victor Ausberry, Andrea

Subject:

Fwd: File 160657 FW: No Expansion of ADUs in Noe Valley

Victor... please add to today's file and include in the CR packet for tomorrow. There are several more I will be forwarding.

Lisa

Begin forwarded message:

From: "Board of Supervisors, (BOS)" < board.of.supervisors@sfgov.org>

Date: July 18, 2016 at 8:48:35 AM PDT

To: "Ausberry, Andrea" <andrea.ausberry@sfgov.org>, "Somera, Alisa (BOS)" <alisa.somera@sfgov.org>

Subject: File 160657 FW: No Expansion of ADUs in Noe Valley

From: Hans Kolbe [mailto:hanskolbe@celantrasystems.com]

Sent: Sunday, July 17, 2016 11:03 AM

To: Mar, Eric (BOS) < eric.mar@sfgov.org >; Farrell, Mark (BOS) < mark.farrell@sfgov.org >; 'Aaron Peskin -'

<<u>Aaron.Pekin@sfgov.org</u>>; Tang, Katy (BOS) <<u>katy.tang@sfgov.org</u>>; BreedStaff, (BOS)

<<u>breedstaff@sfgov.org</u>>; Kim, Jane (BOS) <<u>jane.kim@sfgov.org</u>>; Yee, Norman (BOS)

<norman.yee@sfgov.org>; Wiener, Scott <scott.wiener@sfgov.org>; Campos, David (BOS)

<david.campos@sfgov.org>; Cohen, Malia (BOS) <malia.cohen@sfgov.org>; Avalos, John (BOS)

<john.avalos@sfgov.org>

<info@noeneighborhoodcouncil.com>

Subject: No Expansion of ADUs in Noe Valley

Honorable President Breed and Members of the Board of Supervisors:

I am a resident of Noe Valley and a member of Noe Neighborhood Council (formerly known as Protect Noe's Charm). I am writing to you to voice my opposition to Supervisors Wiener and Farrell's legislation that allows ADUs to expand to the maximum allowable "buildable envelope" of the lot plus another 12-foot expansion in the remaining 45% rear yard.

It is bad enough that the recent monster home epidemic is consuming every inch of a lot up to its maximum permissible limit to build supersized single-family homes. This legislation, in effect, enables the trend for a monster-home-plus-in-law at the cost of further eroding our mid-block open space that is a community resource providing residents with light, air, privacy, visual relief, and a much-needed psychological comfort zone.

The idea of extending ADUs to future structures that don't currently exist in the rear yard is also preposterous. I am opposed to any ADUs beyond the built envelope as of July 2016.

The removal of neighborhood notification proposed by Wiener/Farrell's legislation is not at all in the public interest and should not be granted.

I am also disturbed by granting more discretion to the Zoning Administrator than afforded currently. As is, the Zoning Administrator has the power to approve further expansion into the required 45% rear yard by approving a requested variance. To allow an over-ride for all cases and all lots is a bad idea that puts far too much power in

one person's hands.

That is why I urge you to vote no on the measure proposed by Supervisors Wiener and Farrell and thereby, spare our mid-block open space and unique quality of life.

Very truly yours,

Hans Kolbe Celantra Systems Cell US 415-730-1131

From:

Somera, Alisa (BOS)

Sent:

Monday, July 18, 2016 11:01 AM

To:

Young, Victor

Subject:

Fwd: Proposed Accessory Dwelling Unit legislation #160252 and #160657

Lisa

Begin forwarded message:

From: "Board of Supervisors, (BOS)" < board.of.supervisors@sfgov.org>

Date: July 18, 2016 at 9:01:35 AM PDT

To: "BOS Legislation, (BOS)" < bos.legislation@sfgov.org>, "Ausberry, Andrea" < andrea.ausberry@sfgov.org>, "Somera, Alisa (BOS)" < alisa.somera@sfgov.org>
Subject: FW: Proposed Accessory Dwelling Unit legislation #160252 and #160657

From: anastasia Yovanopoulos [mailto:shashacooks@yahoo.com]

Sent: Sunday, July 17, 2016 3:35 PM

To: Mar, Eric (BOS) < eric.mar@sfgov.org; Farrell, Mark (BOS) < mark.farrell@sfgov.org; Peskin, Aaron

(BOS) aaron.peskin@sfgov.org; Tang, Katy (BOS) katy.tang@sfgov.org; BreedStaff, (BOS)

<bre>cbreedstaff@sfgov.org>; Wiener, Scott <scott.wiener@sfgov.org>; Campos, David (BOS)

<david.campos@sfgov.org>; Cohen, Malia (BOS) <malia.cohen@sfgov.org>; Avalos, John (BOS)

<john.avalos@sfgov.org>; Kim, Jane (BOS) <jane.kim@sfgov.org>; Yee, Norman (BOS)

<norman.yee@sfgov.org>

Cc: Board of Supervisors, (BOS) < board.of.supervisors@sfgov.org>

Subject: Proposed Accessory Dwelling Unit legislation #160252 and #160657

Honorable President Breed and Members of the Board of Supervisors,

As renter living in District #8, I support Supervisor Peskin's Accessory Dwelling Unit legislation #160252 and his amendments.

I urge you to reject ADU legislation #160657 Supervisor Wiener and Farrell propose because it is important to keep ADU's within the existing built envelope. Mid-block open space is our right. Further:

- ? Do not allow ADU's in the hypothetically permitted building envelope. Any exceptions should be limited to what exists now in the rear yard.
- ? Do not incorporate Zoning Administrator Bulletin 4, as amended from time to time. The Zoning Administrator should not have unlimited discretion to waive rear yard requirements because ADU's should not extend into the rear yard.

I feel strongly about the intent of this legislation: ADU studios and one bedrooms of decent size are needed to address the paucity and attrition of **rent**

controlled housing in San Francisco. Supervisor Peskin's ADU legislation #160252 does this. The ADU legislation authored by Wiener and Farrell allows the ADU's to be sold as condos!

Yours truly, Anastasia Yovanopoulos