WE HEREBY STATE THAT WE ARE THE ONLY OWNERS OF AND HOLDERS OF RECORD TITLE INTE IN THE REAL PROPERTY SUBDIVIDED AND SHOWN UPON THIS MAP, AND DO HEREBY CONSENT THE PREPARATION AND RECORDATION OF SAID MAP.	
IN WITNESS THEREOF, WE, THE UNDERSIGNED, HAVE CAUSED THIS STATEMENT TO BE EXECUTED	D.
OWNER: 100 VAN NESS ASSOCIATES, LLC, A DELAWARE LIMITED LIABILITY COMPANY	
BY: 100 VAN NESS ASSOCIATES MANAGING MEMBER, LLC, A DELAWARE LIMITED LIABILITY COMPANY, ITS MANAGING MEMBER	
BY:	
NAME: JEFFREY J. KANE	
TITLE: PRESIDENT	
BENEFICIARY: THE PRUDENTIAL INSURANCE COMPANY OF AMERICA, A NEW JERSEY CORPORATION	
080280.9	
BY: CHERYL T. ESKRIDGE	
VICE PRESIDENT	
OWNER'S ACKNOWLEDGEMENT:	
A NOTARY PUBLIC OR OTHER OFFICER COMPLETING THIS CERTIFICATE VERIFIES ONLY THE IDENTITY OF THE INDIVIDUAL WHO SIGNED THE DOCUMENT TO WHICH THIS CERTIFICATE IS ATTACHED AND NOT THE TRUTHFULNESS, ACCURACY, OR VALIDITY OF THAT DOCUMENT.	
CITY OF WASHINGTON, DISTRICT OF COLUMBIA	
ON 9 June 2016 BEFORE ME, Sarah Hillenbrand,	
PERSONALLY APPEARED	
WHO PROVED TO ME ON THE BASIS OF SATISFACTORY EVIDENCE TO BE THE PERSON(S) WHOSE NAME(S) IS/ARE SUBSCRIBED TO THE WITHIN INSTRUMENT AND ACKNOWLEDGED TO ME THAT	
"HE/SHE/THEY EXECUTED THE SAME IN HIS/HER/THEIR AUTHORIZED CAPACITY(IES), AND THAT BY	
HIS/HER/THEIR SIGNATURE(S) ON THE INSTRUMENT THE PERSON(S), OR THE ENTITY UPON BEHA OF WHICH THE PERSON(S) ACTED, EXECUTED THE INSTRUMENT.	ALF
I CERTIFY UNDER PENALTY OF PERJURY UNDER THE LAWS OF THE STATE OF CALIFORNIA THAT	THE
FOREGOING PARAGRAPH IS TRUE AND CORRECT.	
WITNESS MY HAND AND OFFICIAL SEAL.	
SIGNATURE: Sarah Hillenbrand	
NOTARY PUBLIC, DISTRICT OF COLUMBIA COMMISSION NO.:	
MY COMMISSION EXPIRES:	
COUNTY OF PRINCIPAL PLACE OF BUSINESS:	
BENEFICIARY'S ACKNOWLEDGEMENT:	
A NOTARY PUBLIC OR OTHER OFFICER COMPLETING THIS CERTIFICATE VERIFIES ONLY THE	
IDENTITY OF THE INDIVIDUAL WHO SIGNED THE DOCUMENT TO WHICH THIS CERTIFICATE IS	
ATTACHED AND NOT THE TRUTHFULNESS, ACCURACY, OR VALIDITY OF THAT DOCUMENT.	
STATE OF	
COUNTY OF BATTES	
ON JUNE 10 2016 BEFORE ME, EMILY J. HOUSE,	
PERSONALLY APPEARED	
NAME(S) IS/ARE SUBSCRIBED TO THE WITHIN INSTRUMENT AND ACKNOWLEDGED TO ME THAT	
HE/SHE/THEY EXECUTED THE SAME IN HIS/HER/THEIR AUTHORIZED CAPACITY(IES), AND THAT BY HIS/HER/THEIR SIGNATURE(S) ON THE INSTRUMENT THE PERSON(S), OR THE ENTITY UPON BEHA	
OF WHICH THE PERSON(S) ACTED, EXECUTED THE INSTRUMENT.	,L,
I CERTIFY UNDER PENALTY OF PERJURY UNDER THE LAWS OF THE STATE OF CALIFORNIA THAT FOREGOING PARAGRAPH IS TRUE AND CORRECT.	THE
WITNESS MY HAND AND OFFICIAL SE	
SIGNATURE: 89207112	
NOTARY PUBLIC, STATE OF COMMISSION NO.: 8820742	
MY COMMISSION EXPIRES:	DOGES .
COUNTY OF PRINCIPAL PLACE OF BUSINESS:	0.9820742

HER OFFICE THERE	ARE NO LIENS AGAINST	HOWING THAT ACCORDING TO THE RECORDS OF HIS ST THIS SUBDIVISION OR ANY PART THEREOF FOR (KES, OR SPECIAL ASSESSMENTS COLLECTED AS TAX	UNP
DATED	DAY OF	, 2016.	
	ARD OF SUPERVISORS OF SAN FRANCISCO NIA		
SAN FRANCISCO, S), CLERK OF THE BOARL TATE OF CALIFORNIA, HE , ADOPTED	RD OF SUPERVISORS OF THE CITY AND COUNTY OF EREBY STATE THAT SAID BOARD OF SUPERVISORS TO, 20, APPROVED TO	BY
	REOF, I HAVE HEREUNTO	TO SUBSCRIBED MY HAND AND CAUSED THE SEAL	OF
	DATE: ARD OF SUPERVISORS OF SAN FRANCISCO NIA		
	OVED THIS DA	DAY OF, 2016	
MOHAMMED NURU DIRECTOR OF PUBL	IC WORKS AND ADVISOR	DATE:	
STATE OF CALIFORN	OF SAN FRANCISCO IIA		
APPROVED AS	TO FORM:		
DENNIS J. HERRERA	, CITY ATTORNEY		
BY:			
DEPUTY CITY ATTOR CITY AND COUNTY (NEY OF SAN FRANCISCO		
	PERVISOR'S APPROV	VAL: BOARD OF SUPERVISOR'S OF THE CITY AND BALIFORNIA APPROVED AND PASSED MOTION	

CITY AND COUNTY SURVEYOR'S STATEMENT:

I HEREBY STATE THAT I HAVE EXAMINED THIS MAP; THAT THE SUBDIVISION AS SHOWN IS SUBSTANTIALLY
THE SAME AS IT APPEARED ON THE TENTATIVE MAP, AND ANY APPROVED ALTERATIONS THEREOF; THAT ALL
PROVISIONS OF THE CALIFORNIA SUBDIVISION MAP ACT AND ANY LOCAL ORDINANCES APPLICABLE AT THE
TIME OF APPROVAL OF THE TENTATIVE MAP HAVE BEEN COMPLIED WITH; AND THAT I AM SATISFIED THIS MAP IS TECHNICALLY CORRECT. BRUCE R. STORRS, CITY AND COUNTY SURVEYOR CITY AND COUNTY OF SAN FRANCISCO DATE: AVGUST 19 2016 BRUCE R. STORRS L.S. 6914 SURVEYOR'S STATEMENT: THIS MAP WAS PREPARED BY ME OR UNDER MY DIRECTION AND IS BASED UPON A FIELD SURVEY IN CONFORMANCE WITH THE REQUIREMENTS OF THE SUBDIVISION MAP ACT AND LOCAL ORDINANCE AT THE REQUEST OF 100 VAN NESS ASSOCIATES, LLC ON FEBRUARY 1, 2015. I HEREBY STATE THAT ALL THE MONUMENTS ARE OF THE CHARACTER AND OCCUPY THE POSITIONS INDICATED AND THAT THE MONUMENTS ARE SUFFICIENT TO ENABLE THE SURVEY TO BE RETRACED, AND THAT THIS FINAL MAP SUBSTANTIALLY CONFORMS TO THE CONDITIONALLY APPROVED TENTATIVE MAP. DATE: 8-12-16 BENJAMIN B. RON PLS No. 5015 Exp. 12/31/__ RECORDER'S CERTIFICATE OR STATEMENT:

FUED THE DAY OF

FIL	ED 1	THIS			DAY OF	-					. 20	016.	
AT	THE	REC	QUEST	OF	MARTIN	M.	RON	AS	SOCIATES.				

SIGNED: _____

COUNTY RECORDER
CITY AND COUNTY OF SAN FRANCISCO
STATE OF CALIFORNIA

FINAL MAP 8594

A TWO LOT VERTICAL SUBDIVISION, AN EXISTING 400 RESIDENTIAL UNIT AND 3 COMMERCIAL UNIT MIXED USE CONDOMINIUM PROJECT WITHIN LOT 1, AND A 18 RESIDENTIAL UNIT CONDOMINIUM PROJECT WITHIN LOT 2, BEING A SUBDIVISION OF PARCEL A AS SHOWN ON FINAL MAP 8071 RECORDED DECEMBER 17, 2014, IN BOOK 125 OF CONDOMINIUM MAPS AT PAGES 180–181, OFFICE OF THE COUNTY RECORDER.

WESTERN ADDITION BLOCK NO. 69 CITY AND COUNTY OF SAN FRANCISCO, STATE OF CALIFORNIA

MARTIN M. RON ASSOCIATES, INC. Land Surveyors 859 Harrison Street, Suite 200 San Francisco California

AUGUST 2016

SHEET 1 OF 4

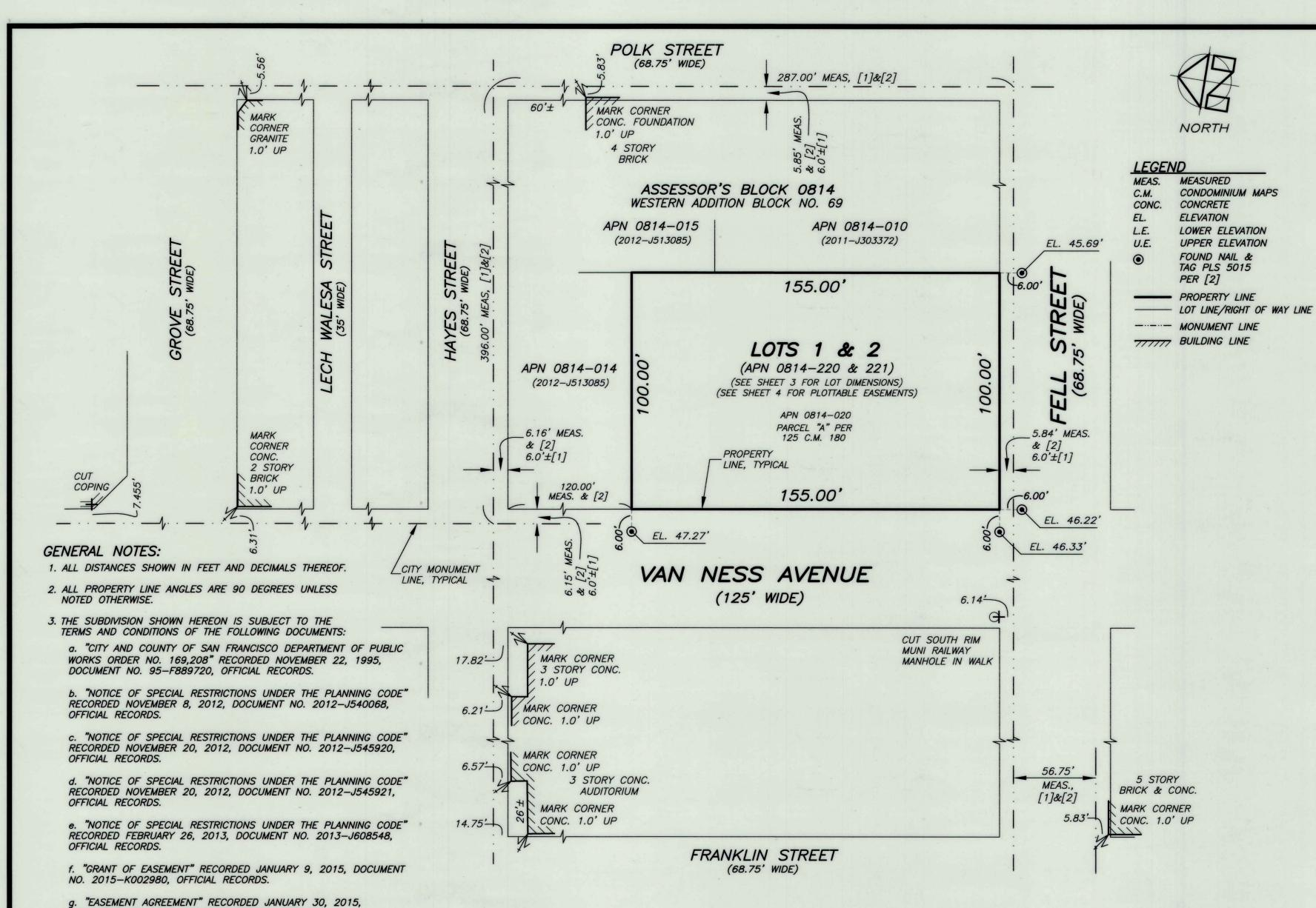
APN 0814-020

100 VAN NESS AVENUE

- 表 意

大多年 1000

OWNER'S STATEMENT:



MAP REFERENCES

[1] CITY OF SAN FRANCISCO MONUMENT MAP NO. 15 ON FILE IN THE OFFICE OF THE CITY AND COUNTY SURVEYOR.

[2] "FINAL MAP 8071" RECORDED DECEMBER 17, 2014 IN BOOK 125 OF CONDOMINIUM MAPS AT PAGES 180-181, S.F. COUNTY RECORDS.

BASIS OF SURVEY

THE CITY MONUMENT LINE ON HAYES STREET AS SHOWN HEREON IS THE BASIS OF SURVEY FOR THIS SUBDIVISION.

BENCHMARK NOTE

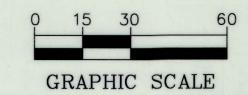
ELEVATIONS SHOWN HEREON ARE BASED ON FOUND CITY OF SAN FRANCISCO BENCHMARK DESCRIBED AS "A" CUT TOP CONC. FOUNDATION @ BUILDING AT THE NORTHWEST CORNER OF MARKET STREET AND VAN NESS AVENUE, ELEVATION = 44.47 FEET, HISTORICAL SAN FRANCISCO CITY DATUM.

ASSESSOR'S PARCEL NUMBERS FOR PROPOSED CONDOMINIUM UNITS

	PROPOSED APN	CONDOMINIUM UNIT NO.	PROPOSED APN
LOT 1	0814-220	1-403	0814-251 THRU 653 (ALREADY EXISTING PER 125 C.M. 180)
LOT 2	0814-221	1-18	0814-654 THRU 671

NOTE:

THE PROPOSED ASSESSOR'S PARCEL NUMBERS SHOWN HEREON ARE FOR INFORMATIONAL USE ONLY AND SHOULD NOT BE RELIED UPON FOR ANY OTHER PURPOSE.



GENERAL NOTES:

a) THIS MAP IS THE SURVEY MAP PORTION OF THE CONDOMINIUM PLAN AS DESCRIBED IN CALIFORNIA CIVIL CODE SECTIONS 4120 AND 4285. THIS CONDOMINIUM PROJECT IS LIMITED TO A MAXIMUM NUMBER OF 18 DWELLING UNITS WITHIN LOT 2.

b) ALL INGRESS(ES), EGRESS(ES), PATH(S) OF TRAVEL, FIRE/EMERGENCY EXIT(S) AND EXITING COMPONENTS, EXIT PATHWAY(S) AND PASSAGEWAY(S), STAIRWAY(S), CORRIDOR(S), ELEVATOR(S), AND COMMON USE ACCESSIBLE FEATURE(S) AND FACILITIES SUCH AS RESTROOMS THAT THE BUILDING CODE REQUIRES FOR COMMON USE SHALL BE HELD IN COMMON UNDIVIDED INTEREST.

c) UNLESS SPECIFIED OTHERWISE IN THE GOVERNING DOCUMENTS OF A CONDOMINIUM HOMEOWNERS' ASSOCIATION, INCLUDING ITS CONDITIONS, COVENANTS AND RESTRICTIONS, THE HOMEOWNERS ASSOCIATION SHALL BE RESPONSIBLE, IN PERPETUITY, FOR THE MAINTENANCE, REPAIR, AND REPLACEMENT OF:

(i) ALL GENERAL USE COMMON AREA IMPROVEMENTS; AND

(ii) ALL FRONTING SIDEWALKS, ALL PERMITTED OR UNPERMITTED PRIVATE ENCROACHMENTS AND PRIVATELY MAINTAINED STREET TREES FRONTING THE PROPERTY, AND ANY OTHER OBLIGATION IMPOSED ON PROPERTY OWNERS FRONTING A PUBLIC RIGHT—OF—WAY PURSUANT TO THE PUBLIC WORKS CODE OR OTHER APPLICABLE MUNICIPAL CODES

d) In the event the areas identified in (c) (ii) are not properly maintained, repaired, and replaced according to the city requirements, each homeowner shall be responsible to the extent of his/her proportionate obligation to the homeowners' association for the maintenance, repair, and replacement of those areas. Failure to undertake such maintenance, repair, and replacement may result in city enforcement and abatement actions against the homeowners' association and/or the individual homeowners, which may include, but not be limited to imposition of a lien against the homeowner's property.

e) APPROVAL OF THIS MAP SHALL NOT BE DEEMED APPROVAL OF THE DESIGN, LOCATION, SIZE, DENSITY OR USE OF ANY STRUCTURE(S) OR ANCILLARY AREAS OF THE PROPERTY ASSOCIATED WITH STRUCTURES, NEW OR EXISTING, WHICH HAVE NOT BEEN REVIEWED OR APPROVED BY APPROPRIATE CITY AGENCIES NOR SHALL SUCH APPROVAL CONSTITUTE A WAIVER OF THE SUBDIVIDER'S OBLIGATION TO ABATE ANY OUTSTANDING MUNICIPAL CODE VIOLATIONS. ANY STRUCTURES CONSTRUCTED SUBSEQUENT TO APPROVAL OF THIS FINAL MAP SHALL COMPLY WITH ALL RELEVANT MUNICIPAL CODES, INCLUDING BUT NOT LIMITED TO THE PLANNING, HOUSING AND BUILDING CODES, IN EFFECT AT THE TIME OF ANY APPLICATION FOR REQUIRED PERMITS.

f) BAY WINDOWS, FIRE ESCAPES AND OTHER ENCROACHMENTS (IF ANY SHOWN HEREON, THAT EXIST, OR THAT MAY BE CONSTRUCTED) ONTO OR OVER VAN NESS AVENUE AND FELL STREET, ARE PERMITTED THROUGH AND ARE SUBJECT TO THE RESTRICTIONS SET FORTH IN THE BUILDING CODE AND PLANNING CODE OF THE CITY AND COUNTY OF SAN FRANCISCO. THIS MAP DOES NOT CONVEY ANY OWNERSHIP INTEREST IN SUCH ENCROACHMENT AREAS TO THE CONDOMINIUM UNIT OWNER(S).

g) SIGNIFICANT ENCROACHMENTS, TO THE EXTENT THEY WERE VISIBLE AND OBSERVED, ARE NOTED HEREON. HOWEVER, IT IS ACKNOWLEDGED THAT OTHER ENCROACHMENTS FROM/ONTO ADJOINING PROPERTIES MAY EXIST OR BE CONSTRUCTED. IT SHALL BE THE RESPONSIBILITY SOLELY OF THE PROPERTY OWNERS INVOLVED TO RESOLVE ANY ISSUES THAT MAY ARISE FROM ANY ENCROACHMENTS WHETHER DEPICTED HEREON OR NOT. THIS MAP DOES NOT PURPORT TO CONVEY ANY OWNERSHIP INTEREST IN AN ENCROACHMENT AREA TO ANY PROPERTY OWNER.

NOTE:

THIS SUBDIVISION OF LAND CONTAINS A VERTICAL SUBDIVISION OF AIRSPACE. AIRSPACE SUBDIVISIONS OFTEN NECESSITATE RECIPROCAL EASEMENT AGREEMENTS SUCH AS BUT NOT LIMITED TO ACCESS, MAINTENANCE, UTILITIES, SUPPORT, ENCROACHMENTS, EMERGENCY INGRESS AND EGRESS, PERMITTED USES, NO BUILD ZONES, ENVIRONMENTAL HAZARDS, ETC. SOME OF THESE REQUIREMENTS HAVE A PUBLIC NATURE TO WHICH THE CITY AND COUNTY OF SAN FRANCISCO IS OR SHOULD BE A BENEFICIARY. THESE ARE OFTEN NOT OF A NATURE TO BE DISCLOSED GRAPHICALLY ON A SURVEY MAP. USERS OF THIS MAP ARE THEREFORE ADVISED TO CONSULT THEIR TITLE COMPANY AND LEGAL COUNSEL TO DETERMINE WHETHER ADEQUATE PROVISIONS EXIST AND ARE SUFFICIENT AND ENFORCEABLE.

FINAL MAP 8594

A TWO LOT VERTICAL SUBDIVISION, AN EXISTING 400 RESIDENTIAL UNIT AND 3 COMMERCIAL UNIT MIXED USE CONDOMINIUM PROJECT WITHIN LOT 1, AND A 18 RESIDENTIAL UNIT CONDOMINIUM PROJECT WITHIN LOT 2, BEING A SUBDIVISION OF PARCEL A AS SHOWN ON FINAL MAP 8071 RECORDED DECEMBER 17, 2014, IN BOOK 125 OF CONDOMINIUM MAPS AT PAGES 180–181, OFFICE OF THE COUNTY RECORDER.

WESTERN ADDITION BLOCK NO. 69 CITY AND COUNTY OF SAN FRANCISCO, STATE OF CALIFORNIA

MARTIN M. RON ASSOCIATES, INC. Land Surveyors 859 Harrison Street, Suite 200 San Francisco California

AUGUST 2016

SCALE 1"=30'

SHEET 2 OF 4

APN 0814-020

100 VAN NESS AVENUE

OFFICIAL RECORDS.

2015-K099948, OFFICIAL RECORDS.

NO. 2016-K209682, OFFICIAL RECORDS.

DOCUMENT NO. 2015-K014544, OFFICIAL RECORDS.

h. "NOTICE OF SPECIAL RESTRICTIONS UNDER THE PLANNING CODE"

i. "NOTICE OF SPECIAL RESTRICTIONS UNDER THE PLANNING CODE"

k. "AMENDMENT TO EASEMENT AGREEMENT" RECORDED OCTOBER 7,

m. "EASEMENT AGREEMENT" RECORDED MARCH 1, 2016, DOCUMENT

2015, DOCUMENT NO. 2015-K142288, OFFICIAL RECORDS.

I. "EASEMENT AGREEMENT" RECORDED OCTOBER 26, 2015,

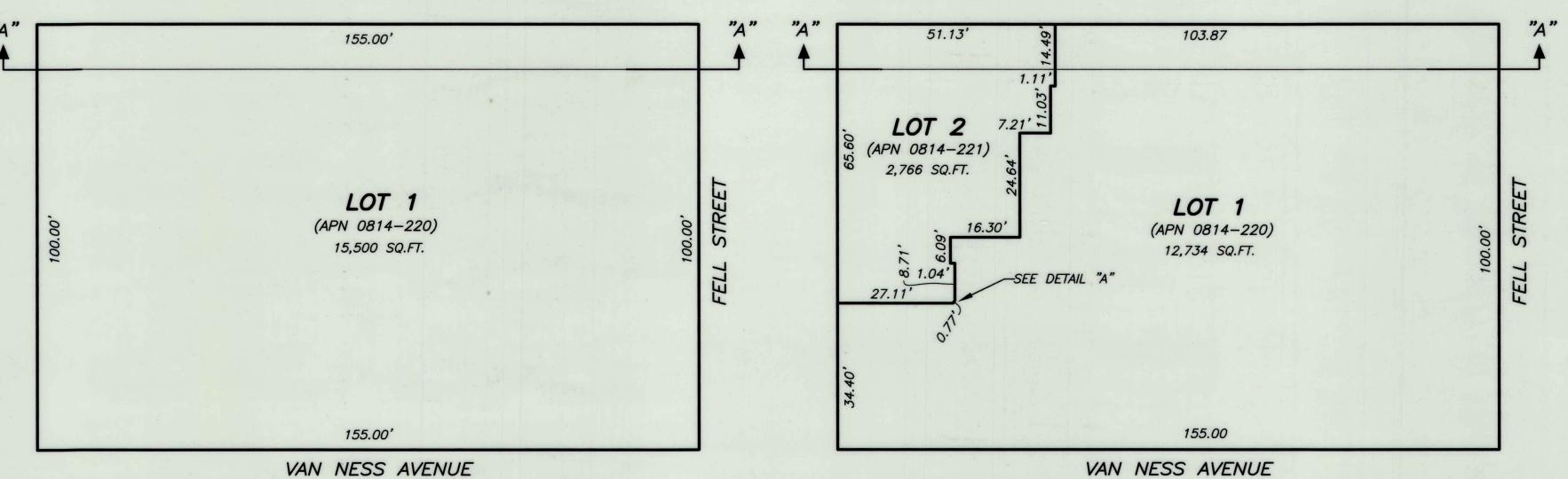
DOCUMENT NO. 2015-K149171, OFFICIAL RECORDS.

"GRANT OF EASEMENT" RECORDED JULY 31, 2015, DOCUMENT NO.

RECORDED FEBRUARY 2, 2015, DOCUMENT NO. 2015-K015445,

RECORDED MARCH 17, 2015, DOCUMENT NO. 2015-K034304,





124.20,46,

IN NESS AVENUE

LEVEL 2

LOWER ELEVATION = 81.91

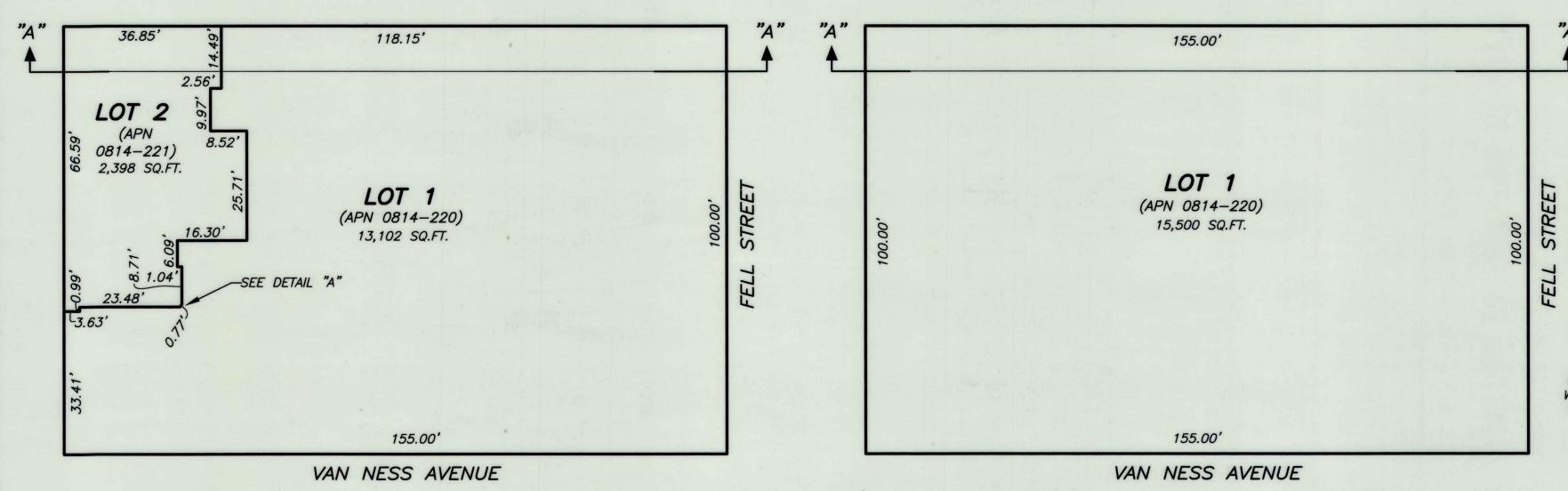
UPPER ELEVATION = 94.91

LEVEL 4

LOWER ELEVATION = 159.91

UPPER ELEVATION = INFINITY ABOVE

DETAIL "A"



	AREA, SQUARE FOOTAGE						
	LOT 1	LOT 2					
LEVEL	APN 0814-220	APN 0814-221					
1	15,500 SQ.FT.						
2	12,734 SQ.FT.	2,766 SQ.FT.					
3	13,102 SQ.FT.	2,398 SQ.FT.					
4	15,500 SQ.FT.						
TOTAL	56,836 SQ.FT.	5,164 SQ.FT.					
	1 2 3 4	LOT 1 LEVEL APN 0814-220 1 15,500 SQ.FT. 2 12,734 SQ.FT. 3 13,102 SQ.FT. 4 15,500 SQ.FT.					

FINAL MAP 8594

A TWO LOT VERTICAL SUBDIVISION, AN EXISTING 400 RESIDENTIAL UNIT AND 3 COMMERCIAL UNIT MIXED USE CONDOMINIUM PROJECT WITHIN LOT 1, AND A 18 RESIDENTIAL UNIT CONDOMINIUM PROJECT WITHIN LOT 2, BEING A SUBDIVISION OF PARCEL A AS SHOWN ON FINAL MAP 8071 RECORDED DECEMBER 17, 2014, IN BOOK 125 OF CONDOMINIUM MAPS AT PAGES 180-181, OFFICE OF THE COUNTY RECORDER.

WESTERN ADDITION BLOCK NO. 69
CITY AND COUNTY OF SAN FRANCISCO, STATE OF CALIFORNIA

MARTIN M. RON ASSOCIATES, INC. Land Surveyors 859 Harrison Street, Suite 200

San Francisco

AUGUST 2016 SCALE 1"=20'

California

SHEET 3 OF 4

APN 0814-020

100 VAN NESS AVENUE

S-8681/DWG/S-8874 FM_100 VAN NESS.dwg

GRAPHIC SCALE

LEVEL 1

UPPER ELEVATION = 81.91

LEVEL 3

LOWER ELEVATION = 94.91

UPPER ELEVATION = 159.91

LOWER ELEVATION = CENTER OF THE EARTH

