File No. <u>161012</u>

Committee Item No. \_\_\_\_\_ Board Item No. \_\_\_\_4o

## COMMITTEE/BOARD OF SUPERVISORS

AGENDA PACKET CONTENTS LIST

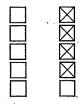
Committee: \_\_\_\_ Board of Supervisors Meeting

Date:		
Date:	September 27,	2016

Cmte Board

	Motion Resolution Ordinance Legislative Digest Budget and Legislative Analyst Report Youth Commission Report Introduction Form Department/Agency Cover Letter and/or Report MOU Grant Information Form Grant Budget Subcontract Budget Contract/Agreement Form 126 – Ethics Commission Award Letter Application
·	Public Correspondence

### OTHER



Public Works Order No. 185283 - September 8, 2016	
Planning Decision - September 9, 2014	
Tax Certificates - August, 12, 2016	
Final Maps	

.

Prepared by:	Brent Jalipa	Date:	September 22, 2016
Prepared by:	·	Date:	

FILE NO. 161012

### MOTION NO.

[Final Map 8123 - 468 Clementina Street]

Motion approving Final Map 8123, a 13 residential unit Condominium Project, located at 468 Clementina Street, being a subdivision of Assessor's Parcel Block No. 3732, Lot No. 233, and adopting findings pursuant to the General Plan, and the eight priority policies of Planning Code, Section 101.1.

MOVED, That the certain map entitled "FINAL MAP 8123", a 13 residential unit Condominium Project, located at 468 Clementina Street, being a subdivision of Assessor's Parcel Block No. 3732, Lot No. 233, comprising 2 sheets, approved September 8, 2016, by Department of Public Works Order No. 185283 is hereby approved and said map is adopted as an Official Final Map 8123; and, be it

FURTHER MOVED, That the San Francisco Board of Supervisors adopts as its own and incorporates by reference herein as though fully set forth the findings made by the City Planning Department, by its letter dated September 9, 2014, that the proposed subdivision is consistent with the objectives and policies of the General Plan, and the eight priority policies of Planning Code, Section 101.1; and, be it

FURTHER MOVED, That the San Francisco Board of Supervisors hereby authorizes the Director of the Department of Public Works to enter all necessary recording information on the Final Map and authorizes the Clerk of the Board of Supervisors to execute the Clerk's Statement as set forth herein; and, be it

FURTHER MOVED, That approval of this map is also conditioned upon compliance by the subdivider with all applicable provisions of the San Francisco Subdivision Code and amendments thereto.

Public Works BOARD OF SUPERVISORS

**RECOMMENDED:** 

Mohammed Nuru

**Director of Public Works** 

**DESCRIPTION APPROVED:** 

FOR

Bruce R. Storrs, PLS

City and County Surveyor

Public Works BOARD OF SUPERVISORS

#### City and County of San Francisco

Edwin M. Lee, Mayor Mohammed Nuru, Director

#### Sa., Francisco Public Works

Office of the City and County Surveyor 1155 Market Street, 3rd Floor San Francisco, Ca 94103

(415) 554-5827 🗟 www.sfdpw.org



Bruce R. Storrs, City and County Surveyor

### **DPW Order No: 185283**

#### CITY AND COUNTY OF SAN FRANCISCO SAN FRANCISCO PUBLIC WORKS

APPROVING FINAL MAP 8123, 468 CLEMENTINA STREET, A 13 UNIT RESIDENTIAL CONDOMINIUM PROJECT, BEING A SUBDIVISION OF LOT 233 IN ASSESSORS BLOCK NO. 3732.

#### A 13 UNIT RESIDENTIAL CONDOMINIUM PROJECT

The City Planning Department in its letter dated September 9, 2014, stated that the subdivision is in conformity with the General Plan and the Priority Policies of City Planning Code Section 101.1.

The Director of Public Works, the Advisory Agency, acting in concurrence with other City agencies, has determined that said Final Map complies with all subdivision requirements related thereto. Pursuant to the California Subdivision Map Act and the San Francisco Subdivision Code, the Director recommends that the Board of Supervisors approve the aforementioned Final Map.

Transmitted herewith are the following:

1. One (1) paper copy of the Motion approving said map - one (1) copy in electronic format.

- 2. One (1) mylar signature sheet and one (1) paper set of the "Final Map 8123", comprising 2 sheets.
- 3. One (1) copy of the Tax Certificate from the Office of the Treasurer and Tax Collector certifying that there are no liens against the property for taxes or special assessments collected as taxes.
- 4. One (1) copy of the letter dated September 9, 2014, from the City Planning Department verifying conformity of the subdivision with the General Plan and the Priority Policies set forth in City Planning Code Section 101.1.

It is recommended that the Board of Supervisors adopt this legislation.

RECOMMENDED:

#### APPROVED:

90



San Francisco Public Works

Making San Francisco a beautiful, livable, vibrant, and sustainable city.

9/8/2016

9/8/2016

X Bruce R. Storrs

Storrs, Bruce City and County Surveyor Signed by: Storrs, Bruce

### X Mohammed Nuru

Nuru, Mohammed Director, DPW Signed by: Nuru, Mohammed



San Francisco Public Works Making San Francisco a beautiful, livable, vibrant, and sustainable city. City and County of San Francisco



Edwin M. Lee, Mayor Mohammed Nuru, Director Fuad S. Swelss, PE, PLS, City Engineer & Deputy Director of Engineering



Phone: (415) 554-5827 Fax: (415) 554-5324 <u>www.sfdpw.org</u> <u>Subdivision.Mapping@sfdpw.org</u>

1% SEP 10 PM 2: 28

RECEIVED

Department of Public Works Office of the City and County Surveyor 1155 Market St 3<sup>rd</sup> Floor San Francisco, CA 94103

Bruce R. Storrs, City and County Surveyor

# **TENTATIVE MAP DECISION**

Date: April 2, 2014

#### Department of City Planning 1650 Mission Street, Suite 400 San Francisco, CA 94103

• •	2	005,042	44 00
Project ID:	8123		
Project Type:	13 Units New Construction		
Address #	Street Name	Block	Lot
468	Clementina Street	3732	233
Tentative Map Referral			

Attention: Mr. Scott F. Sanchez

The subject Tentative Map has been reviewed by the Planning Department and does comply with applicable provisions of the Planning Code subject to the following conditions (Any requested documents should be sent in with a copy of this letter to Scott F. Sanchez at the above address):

Enclosures: X Application X Print of Tentative Map

Sincerely, Bruce R. Storrs, P.L.

City and County Surveyor

PLANNING DEPARTMENT

Mr. Scott F. Sanchez, Zoning Administrator

IMPROVING THE QUALITY OF LIFE IN SAN FRANCISCO Teamwork

Continuous Improvement

Customer Service

Office of the Treasurer & Tax Collector City and County of San Francisco

Property Tax Section



José Cisneros, Treasurer

### CERTIFICATE OF REDEMPTIONS OFFICER SHOWING TAXES AND ASSESSMENTS PAID.

I, David Augustine, Tax Collector of the City and County San Francisco, State of California, do hereby certify, pursuant to the provisions of California Government Code Section 66492 et. seq., that according to the records of my office, there are no liens against the subdivision designated on the map entitled:

Block No.3732Lot No.233Address:468 Clementina St

for unpaid City & County property taxes or special assessments collected as taxes, except taxes or assessments not yet payable.

Dandas

David Augustine, Tax Collector

The above certificate pertains to taxes and special assessments collected as taxes for the period prior to this current tax year.

Dated this 12th day of August. This certificate is valid for the earlier of 60 days from this date or December 31, 2016. If this certificate is no longer valid please contact the Office of Treasurer and Tax Collector to obtain another certificate.

City Hall - Room 140 • 1 Dr. Carlton B. Goodlett Place • San Francisco, CA 94102-4638

Office of the Treasurer & Tax Collector City and County of San Francisco

**Property Tax Section** 



José Cisneros, Treasurer

### CERTIFICATE SHOWING TAXES A LIEN, BUT NOT YET DUE

I, David Augustine, Tax Collector of the City and County San Francisco, State of California, do hereby certify, pursuant to the provisions of California Government Code Section 66492 et. seq., that the subdivision designated on the map entitled is subject to the following City & County property taxes and Special Assessments which are a lien on the property but which taxes are not yet due:

Block No. 3732 Lot No. 233

Address: 468 Clementina St

Estimated probable assessed value of property within the proposed Subdivision/Parcel

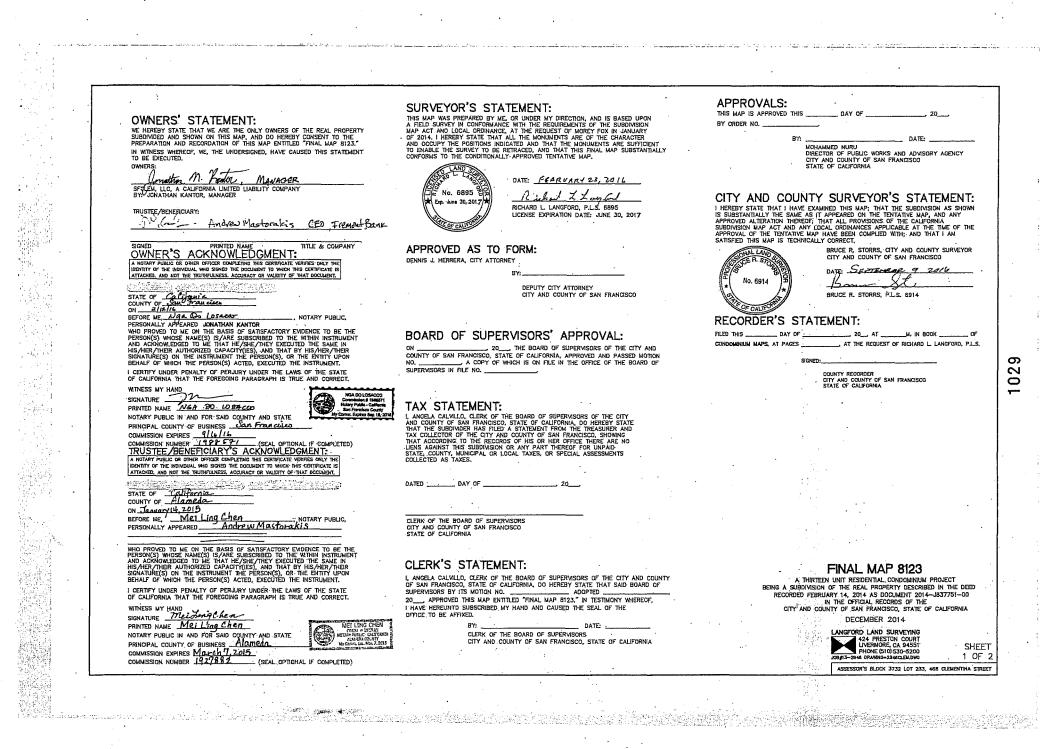
Map:\$1,700,911Established or estimated tax rate:1.2000%Estimated taxes liened but not yet due:\$20,411.00Amount of Assessments not yet due:\$3,413.00

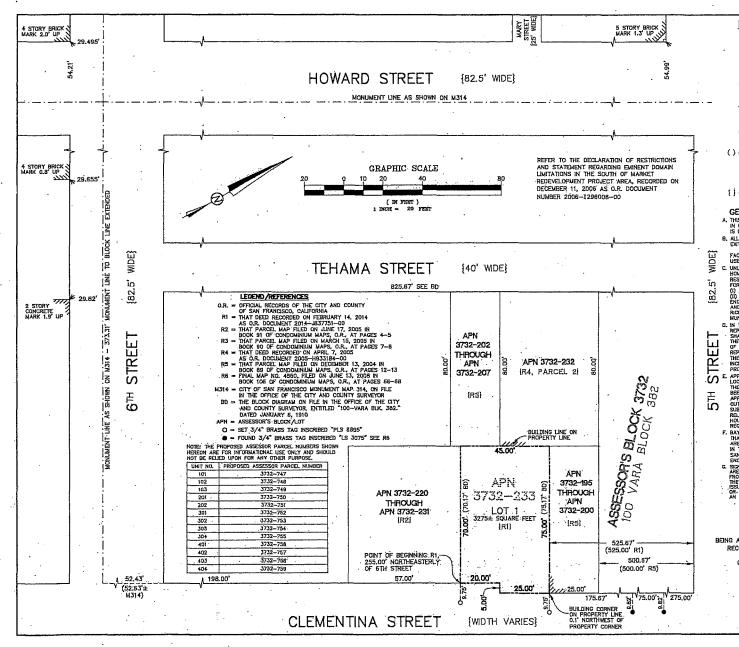
These estimated taxes and special assessments have been paid.

David Augustine, Tax Collector

Dated this 12th day of August. This certificate is valid for the earlier of 60 days from this date or December 31, 2016. If this certificate is no longer valid please contact the Office of Treasurer and Tax Collector to obtain another certificate.

City Hall - Room 140 • 1 Dr. Carlton B. Goodlett Place • San Francisco, CA 94102-4638





#### NOTES:

- 1. ALL DISTANCES ARE MEASURED IN FEET AND DECIMAL FEET.
- 2. ALL ANGLES ARE 90 DEGREES UNLESS OTHERWISE NOTED.
- 3. THE DISTANCES SHOWN FROM MONUMENT LINES TO RIGHT-OF-WAY LINES REPRESENT A BOUNDARY SOLUTION BASED ON THE ANALYSIS OF BOUNDARY EMDENCE INCLUDING A REVIEW OF DOCUMENTS AND FIELD MEASUREMENTS TO NONUMENTS AND IMPROVEMENTS.
- 4. THIS SURVEY SHOWS MONUMENTS OF RECORD OR NON-RECORD CONSISTENT WITH THE PURPOSE OF THE SURVEY, ALL MONUMENTS SHOWN ON ADJOINING OR SURROUNDING RECORD SURVEYS ARE SHOWN HEREON IF FOUND. IF NOT SHOWN, THEY WERE SEARCHED FOR BUT NOT FOUND, CITY MCNUMENT WAP WARKS WITHIN THE AREA OF THE SURVEY NOT SHOWN HEREON WERE EITHER NOT FOUND OR NOT ACCESSIBLE AT THE TIME OF THE SURVEY.
- 5. REFER TO THE NOTICE OF SPECIAL RESTRICTIONS UNCER THE PLANNING CODE RECORDED ON SEPTEMBER 30, 2013 AS O.R. DOCUMENT NUMBER 2013-J764508-00.
- RECORD/FILED INFORMATION FOUND TO BE IN DISCREPANCY WITH MEASURED VALUES. ALL OTHER ANGLES AND DISTANCES SHOWN HEREON HAVE BEEN VERIFIED BY MEASUREMENTS IN THE FIELD AND ARE NOT FOUND TO BE IN DISCREPANCY WITH
- RELEVANT RECORD INFORMATION.
- [] RECORD/FILED INFORMATION SUCH AS STREET WIDTHS, CEED OR MAP INFORMATION SHOWN FOR REFERENCE.

#### GENERAL NOTES:

- CENERAL NOTES: A. THE SUMP, SUMP, MAP PORTION OF A CONDOMINUM FLAM AS DESCREED IN THE SUMP, MAP PORTION OF A CONDOMINUM FLAM AS DESCREED IN LINE TO A MUNIMUM RECTORS 4120 AND 61365. THIS CONDOMINUM PROJECT IS LUITED TO A MUNIMUM RET OF THEMES DIRELING WITT B. ALL NORESS(S), EXPERSIS(S), AND FOR THE PROJECTION DUT(S), AND EXTING CONFORMENTS, SUMP TANTHAY(S) ON PASSAGEWAY(S), STAINWY(S), CORRIDOR(S), ELEVATOR(S), AND COMMON USE ACCESSIBLE FEATURE(S) AND FACILITES SUCH AS RESTROYS THAT THE BUILDING CODE REQURRES FOR COMON USE SHALL BE HELD IN COMMON MONOVED INTEREST. C. MULSS STOCHT AND AND REPLACEMENT OF COMMON THE ANALYSIC IN THE GOVERNING JOCIMENTS OF A CONDOMINUM HOMECOMMERS ASSOCIATION, NICLUDING ITS CONDITIONS, COMENNIS AT AND RESTRICTIONS, THE AND AND REPLACEMENT OF (0) ALL FORTING SECONDARY AND REPLACEMENT OF A CONDOMINUM RETAIL OF THE CONDUCT. REPARE, AND REPLACEMENT OF (0) ALL FORTING SECONDARY AND REPLACEMENT OF (0) ALL FORTING SECONDARY AND REPLACEMENT OF ENCODARY AND PRIVATELY MAINTAKED STREET TREES FRONTING THE PROPERTY, AND ANY OTHER CONDENSATION INFOSED ON PROPERTY OWNERS FRONTING A PUBLIC RECTOR CONSESSION TO THE PUBLIC WORKS CODE OR OTHER APPLICABLE MUNCPACING CODES.
- က 0

0

- PROPERTY

- PROPERTY. APPROVAL OF THIS MAP SHALL NOT BE DEEMED APPROVAL OF THE DESIGN, LOCATION, SZZ DENSTY OR USS OF ANY STRUCTURE(3) OR ANGLLARY AREAS OF THE PROPERTY ASSOCIATED WITH SIRUCTURE(3) OR ANGLLARY AREAS OF BEPROVAL CONSTITUTE, A WANGE OF THE SHOLWEST CONCALCION TO ARATE IN UNITANONE UNITOPAL COOL WULLTICK, ANY STRUCTURES CONSTRUCTED SUBSECUENT TO APPROVA OF THIS FIRML MAP SHALL COMPLY WITH ALL RELYARY I MUNCPAL, COOLS, IN EFFECT AT THE THEO OF ANY APPLICATION FOR HOUSING MOBILIES OF COOLS, IN EFFECT AT THE THE OF ANY APPLICATION FOR HOUSING MOBILIES AND COOLS, IN EFFECT AT THE THE OF ANY APPLICATION FOR HOUSING MOBILIES AND COOLS, IN EFFECT AT THE THE OF ANY APPLICATION FOR HOUSING MOBILIES AND COOLS, IN EFFECT AT THE THE OF ANY APPLICATION FOR HOUSING AND ADDINES AND OTHER ENCOLUCION ANY APPLICATION FOR HOUSING AND ADDINES AND OTHER ENCOLUCION ANY APPLICATION FOR HOUSING AND ADDINES AND OTHER ENCOLUCIONAL ON THE FLAN HIM ON HEREIN.
- REQUIRED FEMALES. F. BAY WINDOWS, FREE ESCAPES AND OTHER HOROACHUSTS (F ANY SHOWN HEREON, THAT DIST, OR THAT, NAY BE CONSTRUCTED) ONTO OR OVER CELEMINA STREET ARE PERMITED HIROCOL AND ARE SUBJECT TO THE RESTRICTIONS SET FORTH IN THE BINDING COLOR OF THE CITY AND COUNTY OF TO HIRD RESTRICTION OF THE CONSTRUCTED ON THE CITY AND COUNTY OF THE INTER BINDING COLOR OF THE CITY AND COUNTY OF THE INTER BINDING COLOR OF THE CITY AND COUNTY OF THE INTER BINDING COLOR OF THE CITY AND COUNTY OF THE INTER BINDING COLOR OF THE CITY AND COUNTY OF THE INTER BINDING COLOR OF THE CITY AND COUNTY OF THE INTER BINDING COLOR OF THE CITY AND COUNTY OF THE INTER BINDING COLOR OF THE CITY AND COUNTY OF THE INTER BINDING COLOR OF THE CITY AND COUNTY OF THE INTER BINDING COLOR OF THE CITY AND COUNTY OF THE INTER STORE OF THE CITY AND COUNTY OF THE CITY AND COUNTY OF THE INTER STORE OF THE CITY AND COUNTY OF THE CITY AND COUNTY OF THE CITY AND INTER STORE OF THE CITY AND COUNTY OF THE CITY AND COUNTY OF THE CITY AND INTER STORE OF THE CITY AND COUNTY OF THE CITY AND COUNTY OF THE CITY OF THE CITY AND INTER STORE OF THE CITY AND COUNTY OF THE CITY OF THE CITY AND COUNTY OF THE CITY OF THE CITY AND COUNTY OF THE CITY OF THE CITY OF THE CITY

#### FINAL MAP 8123

A THIRTEEN UNIT RESIDENTIAL CONDOMINIUM PROJECT BEING & SUBDIVISION OF THE REAL PROPERTY DESCRIBED IN THE DEED RECORDED FEBRUARY 14, 2014 AS DOCUMENT 2014-J837751-00 IN THE OFFICIAL RECORDS OF THE CITY AND COUNTY OF SAN FRANCISCO, STATE OF CALIFORNIA



LANGFORD LAND SURVEYING 424 PRESTON COURT LIVERMORE, CA 94551 PHONE (510) 530-5200 SHEET 2 OF 2 108/13-2946 DRAWING=2948CLEN.DWG APN 3732-233, 458 CLEMENTINA STREET