

San Francisco Subway Vision

Land Use & Transportation Committee

October 17, 2016 📈





San Francisco's 2016 Subway Vision

Ordinance 202-15 amended transportation code such that San Francisco maintain a Subway Vision

- Policy Guidance on Application of Subways
- Operator/Mode Neutral Local and Regional Thinking
- List of Subway Candidate Corridors
- Subway Vision will inform and be refined through ConnectSF Program

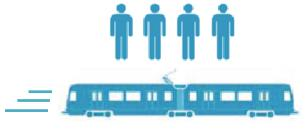
Characteristics of Subways

Features:

- Capacity
- Speed
- Reliability

Tradeoffs:

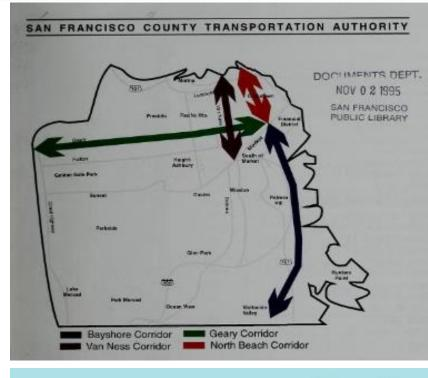
- Delivery Timeline
- Capital Cost
- Station Spacing & Access








Prior Plan Review







BART Metro: Sustainable Communities Operational Analysis









FINAL REPORT DECEMBER 2013

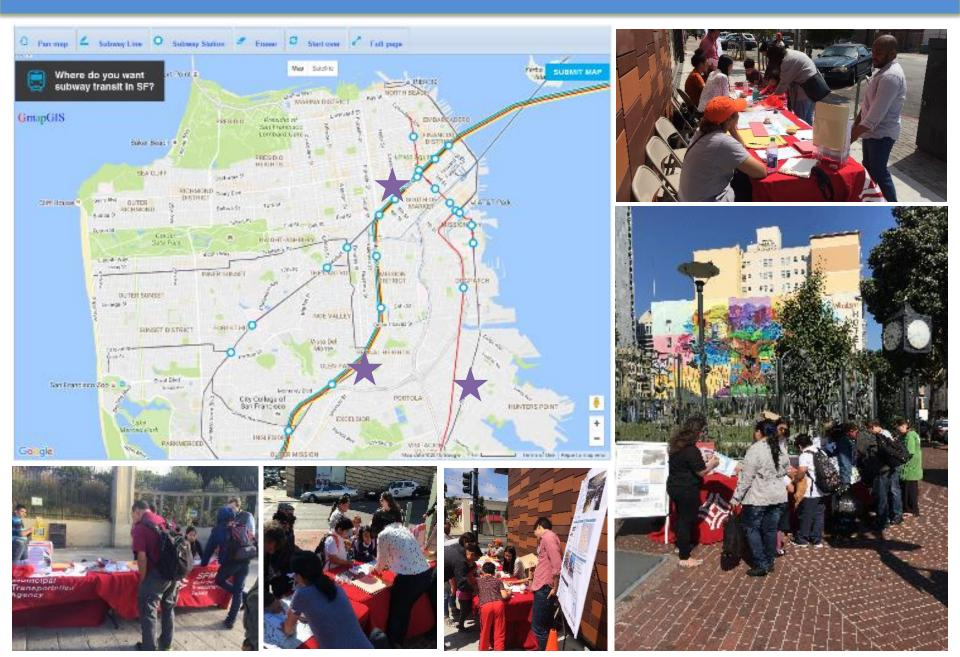




REGIONALRAIL




Outreach



Online Outreach Results



Subway Vision **Online Map Responses**

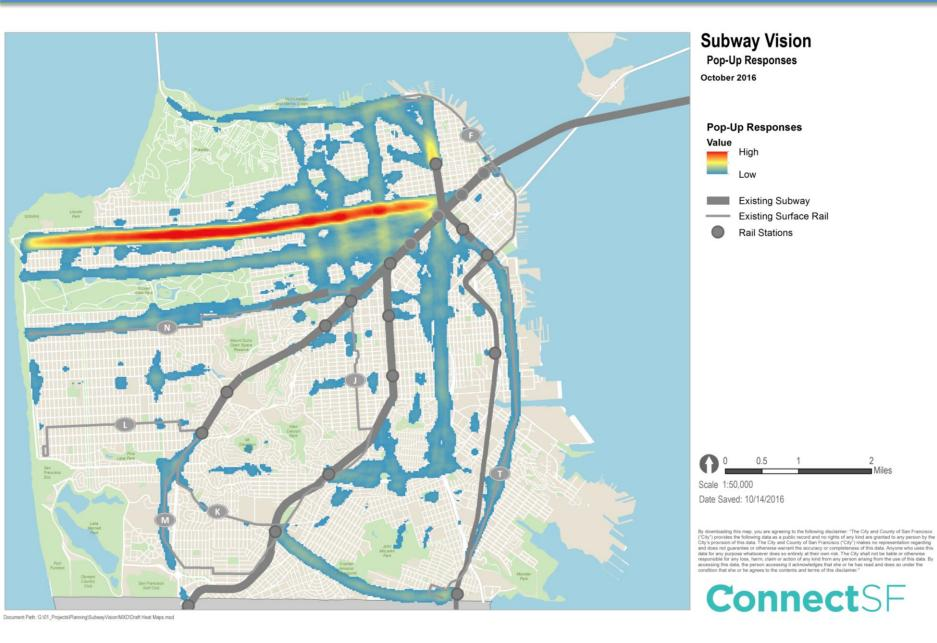




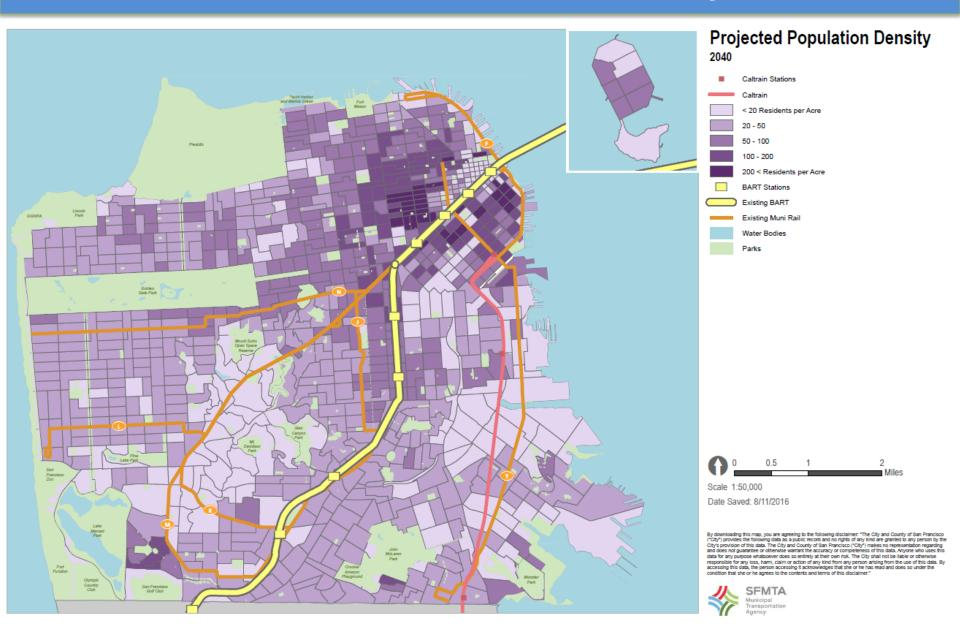
By downloading this map, you are spreeing to the following disclamer. "The City and County of Ban Prancisco City" provides the loading the City and Discretion of the City of the synthetic are granted to any person to the and dees not guaranties or otherwise warrant the accuracy or completences of this data. Anyone who uses this data for any purpose whatsoerer does so entriely at their own rist. The City shall not be lable or otherwise responsible for any loss, have, taken or action of any Mind them are present and for any bus, the city and a context of the sida. Anyone who uses this accessing his data, the period accessing it skinwakedges that the or the take red fits data. Anyone of this gata. Anyone of the great so the context and the or the take and does so under the constitution that ther or he agrees to be context and there of this data. Since of the gata.



Pop-Up Outreach Results



Needs Assessment & Analysis

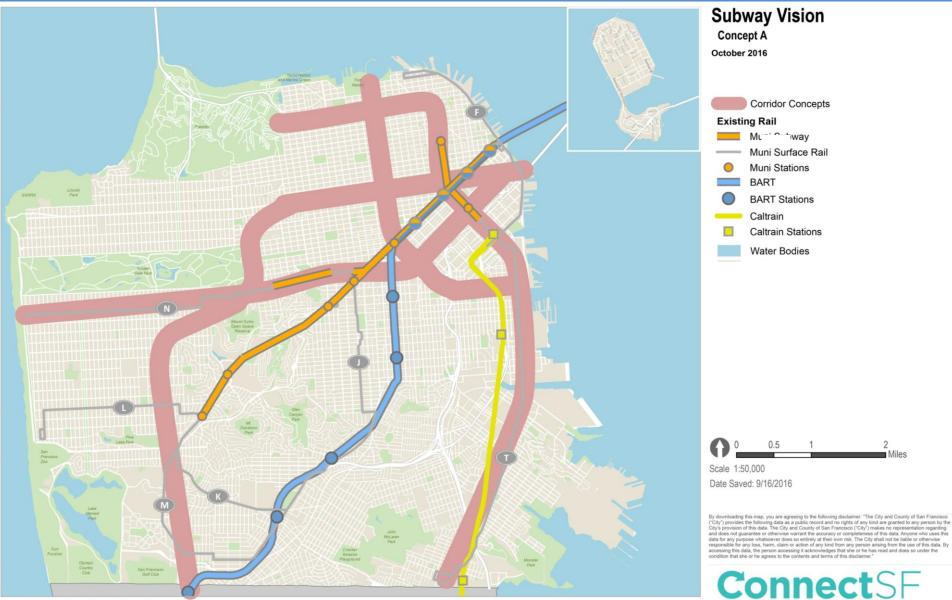


Corridors for Evaluation



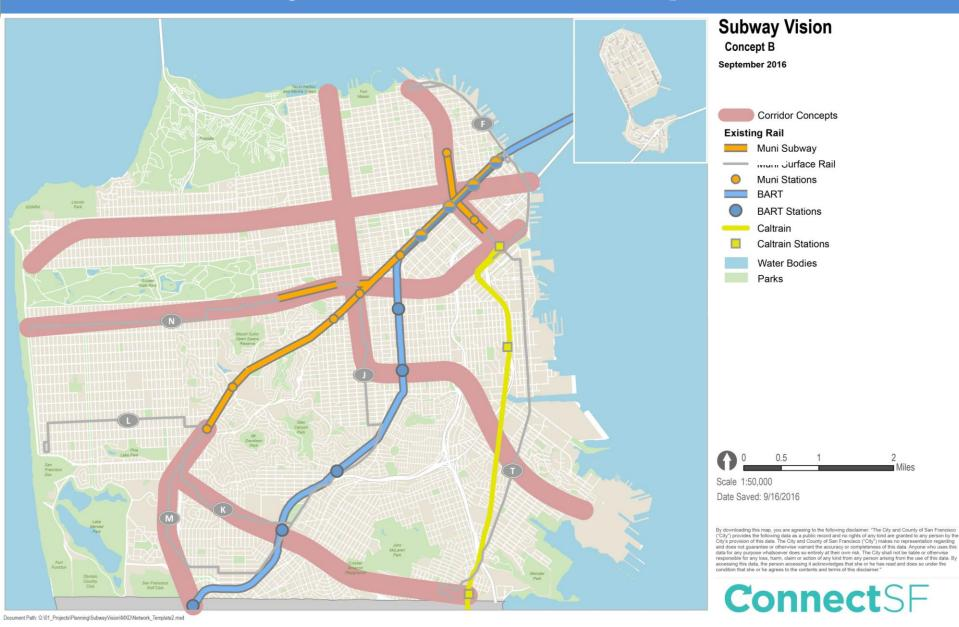
Cross Town – Connectors – Demand Based

Major Corridor Concepts



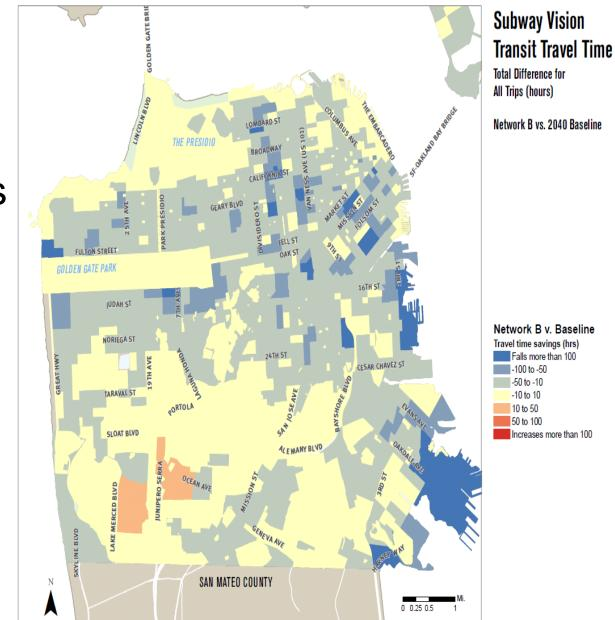
Document Path: G:I01_Projects\Planning\SubwayVision\MXD\Network_Template2.mxd

Major Corridor Concepts



System Performance Findings

- Travel Time Savings
- Reliability Improvements
- Increased
 Ridership
- Enhanced Accessibility
- Low Income Riders Benefit



Evaluation Metrics

EXIT

4



Transit Equity Strategy Communities



Travel Time

0



Developing the Subway Vision

- Vision
- Funding
- Land Use
- Inclusive & Thorough Outreach
- Enhanced Project Delivery
- Champions

Next Steps

• Final Subway Vision End of 2016



www.connectsf.org



Å	

EQUITY



ENVIRONMENTAL SUSTAINABILITY



ECONOMIC VITALITY

