File No.

161163

Committee Item No.8Board Item No.21

COMMITTEE/BOARD OF SUPERVISORS

AGENDA PACKET CONTENTS LIST

Committee: Land Use and Transportation

Date January 9, 2017

Board of Supervisors Meeting

Date January 31,2017

Cmte Board

Ŀ		Motion
		Resolution
X	X	Ordinance
X	X	Legislative Digest
		Budget and Legislative Analyst Report
		Youth Commission Report
X	X	Introduction Form
X	X	Department/Agency Cover Letter and/or Report
		Memorandum of Understanding (MOU)
	· 🗍 ·	Grant Information Form
\square	· 🔲	Grant Budget
		Subcontract Budget
		Contract/Agreement
		Form 126 - Ethics Commission
□ .		Award Letter
		Application
\Box		Form 700
		Vacancy Notice
<u> </u>		Information Sheet
		Public Correspondence
••		
OTH	ER	(Use back side if additional space is needed)
•		
X	X	CEQA Determination
X,	X	Planning Commission Resolution No. 19708
X	X	Notice of Public Hearing
		· · · · · · · · · · · · · · · · · · ·
	Ц	
	Ц	
		· · · · · · · · · · · · · · · · · · ·
	H	
. []		

Completed by:Alisa SomeraDateJanuary 6, 2017Completed by:Alisa SomeraDateJanuary 10, 20171381

FILE NO. 161163

ORDINANCE 7.

[Planning Code, Zoning Map - Sunnydale HOPE SF Zoning Map Amendments] 1 2 Ordinance amending the Planning Code by amending the Zoning Map Sheets SU-11 3 and HT-11 in connection with the Sunnydale HOPE SF project; adopting findings under 4 the California Environmental Quality Act; making findings of consistency with the 5 6 7 8 9 NOTE: 10 11 12 13 14 15 16 17 18 19 20 21 22 23 24 25

General Plan, as proposed for amendment, and the eight priority policies of Planning Code, Section 101.1; and adopting findings of public necessity, convenience, and welfare under Planning Code, Section 302. Unchanged Code text and uncodified text are in plain Arial font. Additions to Codes are in single-underline italics Times New Roman font. Deletions to Codes are in strikethrough italics Times New Roman font. Board amendment additions are in double-underlined Arial font. Board amendment deletions are in strikethrough Arial font. Asterisks (* * * *) indicate the omission of unchanged Code subsections or parts of tables. Be it ordained by the People of the City and County of San Francisco:

Section 1. Findings.

(a) The Board of Supervisors adopted a companion ordinance related to General Plan amendments for the Sunnydale HOPE SF project. This companion ordinance describes the project and includes findings under the California Environmental Quality Act (Public Resources Code Sections 21000 et seg.), and findings of consistency with the General Plan as amended, and the eight priority policies of Planning Code Section 101.1. The Board of Supervisors adopts as its own all of these findings for purposes of this ordinance. The companion ordinance on the General Plan amendments and the accompanying findings are on file with the Clerk of the Board of Supervisors in File No. 161309 and are incorporated herein by reference.

Supervisor Cohen **BOARD OF SUPERVISORS** (b) On November 17, 2016, in Resolution No. 19788, the Planning Commission adopted findings under Planning Code Section 302 determining that this ordinance serves the public necessity, convenience, and general welfare. The Board of Supervisors adopts as its own these findings. The Planning Commission Resolution is on file with the Clerk of the Board of Supervisors in File No. 161163 and is incorporated herein by reference.

Section 2. Under Sections 106 and 302(c) of the Planning Code, the following zoning use designation amendments to Sheet SU-11 of the Zoning Map are hereby approved:

Description of Property	Zoning District to be	Zoning District Hereby	
	Superceded	Approved	
Assessor's Block 6356,	NC-1 (Neighborhood	RM-1 (Residential, Mixed, Low	
Lots 061, 062, 063 ,064,	Commercial, Cluster)	Density)	
065, 066, 067 and 068			

Section 3. Under Sections 106 and 302(c) of the Planning Code, the following zoning use designation amendments to Sheet SU-11 of the Zoning Map are hereby approved:

Description of Property	Special Use District Hereby	
	Approved	
Assessor's Block 6356, Lots 061, 062, 063,	Sunnydale Hope SF Special Use	
064, 065, 066, 067, and 068; Block 6310, Lot	District	
001; Block 6311, Lot 001; Block 6312, Lot		
001; Block 6313, Lot 001; Block 6314, Lot		
001; Block 6315, Lot 001		

5.

Section 3. Under Sections 106 and 302(c) of the Planning Code, the following zoning use designation amendments to Sheet HT-11 of the Zoning Map are hereby approved:

Description of Property	Height and Bulk District	Height and Bulk District
	to be Superseded	Hereby Approved
Assessor's Block 6356,	40X .	40/65-X
Lots 061, 062, 063, 064,		
065, 066, 067, and 068;		
Block 6310, Lot 001; Block		
6311, Lot 001; Block 6312,		
Lot 001; Block 6313, Lot		
001; Block 6314, Lot 001;		
Block 6315, Lot 001		

Section 4. Effective Date. This ordinance shall become effective 30 days after enactment. Enactment occurs when the Mayor signs the ordinance, the Mayor returns the ordinance unsigned or does not sign the ordinance within ten days of receiving it, or the Board of Supervisors overrides the Mayor's veto of the ordinance.

APPROVED AS TO FORM: **DENNIS J. HERRERA, City Attorney**

Robb W. Kapla

n:\legana\as2016\1700205\01144389.docx

Deputy City Attorney

By:

Supervisor Cohen **BOARD OF SUPERVISORS**

Page 3

LEGISLATIVE DIGEST

[Planning Code, Zoning Map - Sunnydale HOPE SF Zoning Map Amendments]

Ordinance amending the Planning Code by amending the Zoning Map Sheets SU-11 and HT-11 in connection with the Sunnydale HOPE SF project; adopting findings under the California Environmental Quality Act; making findings of consistency with the General Plan, as proposed for amendment, and the eight priority policies of Planning Code, Section 101.1; and adopting findings of public necessity, convenience, and welfare under Planning Code, Section 302.

Existing Law

The City's Zoning Map, part of the Planning Code, assigns zoning districts and height and bulk districts to property across the City. Assessor's Block 6356, Lots 061, 062, 063, 064, 065, 066, 067 and 068 are designated as Neighborhood Commercial, Cluster (NC-1). Assessor's Block 6310, Lot 001; Block 6311, Lot 001; Block 6312, Lot 001; Block 6313, Lot 001; Block 6314, Lot 001; Block 6315, Lot 001 are designated as Residential, Mixed Districts, Low Density (RM-1). All of the parcels are set at 40-X height and bulk. Together, these properties encompass the Sunnydale HOPE SF (Housing Opportunities for People Everywhere San Francisco) project ("Project").

Amendments to Current Law

This Ordinance would amend the Zoning Map to accommodate the Project by first rezoning the NC-1 designated parcels to RM-1, then rezoning all the parcels to the Sunnydale Hope SF Special Use District and altering the height and bulk limits to 40/65-X.

Background Information

The Project is generally bounded by McLaren Park to the north, Crocker Amazon Park to the west, Hahn Street to the east, and Velasco to the south. The Project involves replacing all 775 existing public housing units and integrating 200 additional affordable housing units and up to 730 market-rate homes into the community for a total of approximately 1,770 units. The master plan includes all new streets and utility infrastructure, 3.6 acres of new open spaces, and approximately 60,000 square feet of new neighborhood serving spaces.

The Project is part of the City's HOPE SF program. HOPE SF is the nation's first large-scale public housing transformation collaborative aimed at disrupting intergenerational poverty, reducing social isolation, and creating vibrant mixed-income communities without mass displacement of current residents. Launched in 2007, HOPE SF is a human and real estate capital commitment by the City. HOPE SF, the City's signature anti-poverty and equity

FILE NO. 161163

initiative, is committed to breaking intergenerational patterns related to the insidious impacts of trauma and poverty, and to creating economic and social opportunities for current public housing residents through deep investments in education, economic mobility, health and safety.

This ordinance facilitates the orderly development of this site by rezoning the Project area to the Potrero Hope SF Special Use District to accommodate and regulate Project development. By separate legislation, the Board is considering a number of actions in furtherance of the Project, including the approval of amendments to the City's General Plan, Planning Code and Zoning Map, and approval of a Development Agreement.

n:\legana\as2016\1700205\01145068.docx



City Hall Dr. Carlton B. Goodlett Place, Room 244 San Francisco 94102-4689 Tel. No. 554-5184 Fax No. 554-5163 TDD/TTY No. 554-5227

November 1, 2016

Lisa Gibson Acting Environmental Review Officer Planning Department 1650 Mission Street, Ste. 400 San Francisco, CA 94103

BOARD of SUPERVISORS

Dear Ms. Gibson:

On October 25, 2016, Supervisor Cohen introduced the following proposed legislations:

File No. 161162

Ordinance amending the Planning Code to create the Sunnydale HOPE SF Special Use District to facilitate development of the Sunnydale HOPE SF project by modifying specific requirements related to permitted uses, dwelling unit density, building height and bulk standards, and parking and streetscape matters; adopting findings under the California Environmental Quality Act; making findings of consistency with the General Plan, as proposed for amendment, and the eight priority policies of Planning Code, Section 101.1; and adopting findings of public necessity, convenience, and welfare under Planning Code, Section 302.

File No. 161163

Ordinance amending the Planning Code by amending the Zoning Map Sheets SU-11 and HT-11 in connection with the Sunnydale HOPE SF project; adopting findings under the California Environmental Quality Act; making findings of consistency with the General Plan, as proposed for amendment, and the eight priority policies of Planning Code, Section 101.1; and adopting findings of public necessity, convenience, and welfare under Planning Code, Section 302.

File No. 161164

Ordinance approving a Development Agreement between the City and County of San Francisco, the Housing Authority of the City and County of San Francisco, and Sunnydale Development Co., LLC, for the Sunnydale HOPE SF Project at the approximately 50-acre site located in Visitacion Valley and generally bounded by McLaren Park to the north, Crocker Amazon Park to the west, Hahn Street to the east, and Velasco to the south; confirming the Development Agreement's compliance with, or waiving certain provisions of, Administrative Code, Chapters 14B, 29, and 56; approving the use of impact fees and exactions for improvements and other community benefits, as set forth in the Development Agreement, and waiving any conflicting fee provisions in Planning Code, Article 4; ratifying past actions taken in connection with the Development Agreement; authorizing further actions taken consistent with the Ordinance; making findings under the California Environmental Quality Act; and making findings of conformity with the General Plan, and with the eight priority policies of Planning Code, Section 101.1.

These legislations are being transmitted to you for environmental review.

Angela Calvillo, Clerk of the Board By: Alisa Somera, Legislative Deputy Director Land Use and Transportation Committee

Attachment

c: Joy Navarrete, Environmental Planning Jeanie Poling, Environmental Planning

> CEQA clearance under Planning Department Case No. 2010.0305E, for the Sunnydale HOPE SF EIR, certified July 9, 2015 (PC Motion 19409).

Digitally signed by Joy Navarret Discrete poly and the poly of the poly of the poly ou=Environmental Planning, email=joy.navarreteesfgov.org, Date: 2016.11.71 (03:305-600)

2



SAN FRANCISCO PLANNING DEPARTMENT

November 28; 2016

Ms. Angela Calvillo, Clerk Supervisor Malia Cohen Board of Supervisors City and County of San Francisco City Hall, Room 244 1 Dr. Carlton B. Goodlett Place San Francisco, CA 94102

Re:

Transmittal of Planning Department Case Number : 2010.0305 E GPA PCT PCM DEV GEN SHD Sunnydale HOPE SF Master Plan Project BOS File No: ________ (pending) Planning Commission Recommendation: <u>Approval</u>

Dear Ms. Calvillo and Supervisor Cohen,

On November 17, 2016 the San Francisco Planning Commission (hereinafter "Commission") conducted a duly noticed public hearing at a regularly scheduled meeting to consider the proposed Ordinances.

The 50-acre HOPE SF site is located in the Visitacion Valley neighborhood and is generally bounded by McLaren Park to the north, Crocker Amazon Park to the west, Hahn Street to the East and Velasco to the south. The subject amendments to the General Plan, Planning Code Text, Planning Code Map, and Development Agreement will enable the complete rehabilitation of this Housing Authority site, which include the following components: (1) construction of the public infrastructure to support the Project; (2) development of private, affordable housing on affordable parcels in accordance with an affordable housing plans to replace the existing Housing Authority affordable units and add additional affordable units; (3) development of private, market rate residential projects on market rate parcels; and (4) development of community improvements (e.g. open space areas, community facilities) throughout the Project. At completion, the Project would consist of up to 1,770 units (replacement affordable units, additional affordable units, and new market-rate units), completely reconfigured and reconstructed streets and new utility infrastructure, 3.6 acres of new open space and approximately 60,000 gsf of new neighborhood serving space. The Project would be constructed in multiple phases over 10 to 15 years.

The proposed Ordinances initiated by the Planning Commission and Board of Supervisors would amend the General Plan and the Planning Code and would enable the City to enter into a Development Agreement with the Project Sponsor, Mercy Housing and Related California, and the San Francisco Housing Authority. More specifically, the Ordinances would achieve the following:

1.

General Plan Amendments: The General Plan Amendments would amend Map 4 of the Urban Design Element, "Urban Design Guidelines for the Heights of Buildings", and Map 03 of the Recreation and Open Space Element, "Existing and Proposed Open Space".

www.sfplanning.org

1650 Mission St. Suite 400 San Francisco, CA 94103-2479

Reception: 415.558.6378

Fax: 415.558.6409

Planning Information: 415.558.6377

Transmital Materials

2.

3.

4.

2010.0305 E GPA PCT PCM DEV GEN SHD Sunnydale HOPE SF Master Plan Project

Planning Code Text Amendments: The Planning Code Text Amendments would add Section 249.75 to establish the Sunnydale HOPE SF Special Use District ("SUD"); and add Section 263.30 to establish Special Height Provisions for the Sunnydale HOPE SF Special Use District. Provisions in these new Planning Code sections would provide land use, building, and public improvement standards and design review procedures for the Project. The SUD would refer to a separate Design Standards and Guidelines ("DSG") document for fine-grained requirements for the project's build out.

Since the Board of Supervisor's initiation, Planning staff recommended additional edits to the proposed SUD language. The edits are to assure consistency between the SUD and the DA and to clarify that community serving uses are principally permitted. The Planning Commission's action approved these edits as indicated in their Resolution.

Zoning Map Amendments: The Map Amendments would (1) rezone the parcels on the southwest corner of Hahn and Sunnydale from NC-1 (Neighborhood Commercial, Cluster) to RM-1(Residential, Mixed, Low Density), (2) amend Sectional Map SU11 of the Zoning Map to assign the all of subject parcels to the new Sunnydale HOPE SF Special Use District, and (3) amend Sectional Map HT11 of the Zoning Map to reassign the all of the subject parcels from 40-X and 50-X to 40/65-X height designation.

The Development Agreement. The Development Agreement would be between the Project Sponsor, the City and County of San Francisco and the San Francisco Housing Authority and would establish development vesting rights on behalf of the Project Sponsor in exchange for the requirement to construct and operate community benefits, including but not limited to all new streets, 3.6 acres of open space, 60,000 gsf of community serving uses including retail.

The proposed Amendments were analyzed in *the Potrero HOPE SF Environmental Impact Report / Environmental Impact Statement* (the "EIR/EIS"). The Commission certified the EIR/EIS on July 9, 2015 with Motion No. 19704 and adopted CEQA findings on November 17, 2016 with Motion No. 19784.

At the November 17, 2016 hearing, the Commission voted to recommend <u>approval</u> of the proposed Ordinances. Please find attached documents relating to the Commission's action. A original hard copy of the General Plan Amendment Ordinance plus two duplicates will be delivered to the Clerk's Office following this transmittal.

If you have any questions or require further information please do not hesitate to contact me.

Sincerely,

Aaron D. Starr Manager of Legislative Affairs

SAN FRANCISCO PLANNING DEPARTMENT

Transmital Materials

2010.0305 E GPA PCT PCM DEV GEN SHD Sunnydale HOPE SF Master Plan Project

CC:

Yoyo Chan, Aide to Supervisor Malia Cohen Robb Kapla, Deputy City Attorney Alisa Somera, Office of the Clerk of the Board John Carroll, Office of the Clerk of the Board Leigh Lutenski, Office of Economic and Workforce Development

Attachments (one copy of the following): Planning Commission Resolution No. 19786 Planning Commission Resolution No. 19787 Planning Commission Resolution No. 19788 Planning Commission Resolution No. 19789

(General Plan Amendments) (Planning Code Text Amendments) (Zoning Map Amendments) (Development Agreement)

Planning Commission Executive Summary for Case No. 2010.0305 E GPA PCT PCM DEV GEN SHD

General Plan Draft Ordinance Planning Code Text Draft Ordinance Zoning Map Draft Ordinance

Planning Commission Motion No. 19785 (CEQA Findings)

I:\Citywide\Community Planning\Southeast BVHP\HOPE SF\BOS Transmita\Sunnydale - BOS transmittal.doc



SAN FRANCISCO PLANNING DEPARTMENT

Executive Summary

1650 Mission St. Suite 400

San Francisco, CA 94103-2479

HEARING DATE: NOVEMBER 17, 2016

Date:	November 11, 2016		
Case Nos.:	2010.0515 E GPA PCT PCM DEV GEN SHD	415.558.6378	
	2010.0305 E GPA PCT PCM DEV GEN SHD	Fax:	
Project Address:	Potrero HOPE SF	415.558.6409	
-	Sunnydale HOPE SF	Planning	
Zoning:	Potrero: RM-2 (Residential – Mixed, Moderate Density)	Information:	
	Sunnydale: RM-1 (Residential – Mixed, Low Density)	415.558.6377	
	Both: 40-X Height and Bulk Districts		
	Potrero: Showplace Square/Potrero Area Plan		
Block/Lot:	Potrero: Assessor's Block 4167/004 and 004A; 4220A/001; 4222A/, 001;		
	4285B/001, 4223/001; 4287/001A and 007		
	Sunnydale: Assessor's Block / Lots: Assessor's 6356/ 061, 062, 063, 064, 065,		
	066, 067 and 068; 6310/ 001; 6311/001; 6312/ 001; 6313/001; 6314/ 001;		
•	6315/001		
Project Sponsor:	Potrero: BRIDGE Housing Corporation		
	600 California Street, Suite 900		
	San Francisco, CA 94108		
	Sunnydale: Mercy Housing and Related California		
	1360 Mission Street, #300		
	San Francisco, CA 94103		
Staff Contact:	Mat Snyder – (415) 575-6891		
	mathew.snyder@sfgov.org		

SUMMARY

On November 17, 2016, the Planning Commission will consider a series of approval actions related to the Sunnydale HOPE SF and Potrero HOPE SF Master Plan Projects. Over the last year and a half, and more recently in the last couple of months, the Commission has taken various actions and heard informational hearings about the HOPE SF Program in general, and these two projects more specifically. Actions taken thus far have included Certification of the Sunnydale EIR, Certification of the Potrero EIR, Adoption of CEQA Findings and Adoption of General Plan Findings for Potrero, approval of zoning map changes for 1101 Connecticut Street (aka "Block X") for Potrero, and Initiation of General Plan amendments for both. The Commission has also heard information hearings about the HOPE SF Program in general in July 2015 and October 2015, and on each project individually prior to CEQA Certification for each. The following is a summary of actions that the Planning Commission will consider at the hearing, which are required to implement the Projects:

For both Projects:

1. Approval of Amendments to the General Plan

2. Approval of Planning Code Text Amendments (establishing new SUDs)

www.sfplanning.org

Potrero HOPE SF 2010.0515 E GPA PCT PCM DEV GEN SHD Sunnydale HOPE SF 2010.0305 E GPA PCT PCM DEV GEN SHD

- 3. Approval of Planning Code Map Amendments
- 4. Approval of Design Controls and Guidelines ("DSGs") documents
- 5. Approval of Development Agreements ("DAs")
- 6. Adoption of Shadow Findings (Planning Code Section 295)

For Sunnydale only:

- 1. Adoption of CEQA Findings
- 2. Adoption of Master General Plan Findings and Findings of Consistency with Planning Code Section 101.1

PROJECT BACKGROUND – HOPE SF

With the end of Hope VI Federal funding, which had been used for several previous San Francisco Housing Authority revitalization efforts, City officials recognized the need to find a new strategy to rebuild the City's largest Housing Authority sites. The Mayor and Board of Supervisors appointed a task force, which published "HOPE SF: Rebuilding Public Housing and Restoring Opportunities for its Residents" in 2007. This document initiated the HOPE SF Program and its guiding "HOPE SF Principles". Part of this strategy is to take advantage of the relatively underdeveloped character of Housing Authority sites by planning for greater densities. A portion of the additional densities would be low-income affordable housing, and market-rate housing that would help cross finance the reconstruction of Housing Authority units and reduce the concentration of poverty on the site. The HOPE SF Principles also dictate that the reconstruction of these sites specifically take into account the need for supportive non-residential uses, such as childcare and resident-serving retail. As yet another goal, HOPE SF seeks to mend the broken San Francisco street grid and lack of connectivity characterized by the Housing Authority sites by reasserting a development pattern more in keeping with surrounding neighborhoods.

The Sunnydale and Potrero project sponsor teams were selected on 2007. As selected Master Developers, their initial task was to engage with the Housing Authority residents and local communities in developing new site plans for the projects. This effort included hosting multiple meetings and other events over the course of about two years that looked at current conditions, residents' needs and desires, and establishing strategies to integrate the sites' into the surrounding City fabric. After the site plans had been prepared, the Projects began their environmental review processes and engagement with Planning staff on developing a set of development regulations that would implement the newly created visions.

PROJECT DESCRIPTION – SUNNYDALE

The Sunnydale site consists of approximately 50 acres in the Visitacion Valley and contains 93 residential buildings, 775 occupied public housing units, and a 29,500 square foot community center. The Sunnydale site is generally bounded by McLaren Park (Gleneagles Golf Course and Herz Playground) to the north, other portions of McLaren Park and Amazon Playground to the west, Parque Drive and Velasco Avenue to the south, and Hahn Street to the east. The Sunnydale site currently features broad curvilinear streets that do not relate to the surrounding street pattern and includes only six large super blocks.

The Sunnydale HOPE SF Master Plan project ("Project") includes demolishing all existing units, vacating

Potrero HOPE SF 2010.0515 E GPA PCT PCM DEV GEN SHD Sunnydale HOPE SF 2010.0305 E GPA PCT PCM DEV GEN SHD

portions of the right of way and building new streets that would better relate to the existing street grid. The Project would transform the six existing super blocks into about 34 new fine-grained blocks. The site is designed with a central "Hub" that would feature a series of parks, open spaces, a community center, space for retail, and other community-serving uses.

At completion, the Project would include up to 1,770 units, including Housing Authority replacement units (775 units), a mix of additional affordable units (a minimum of approximately 200 low-income units), and market rate units (up to 694 units). New buildings within Sunnydale would provide a consistent street wall with "eyes-on-the-street" active ground floor treatment. A variety of building types would be constructed throughout including individual townhomes, small apartment buildings and larger corridor apartment buildings. Approximately 1,437 parking spaces would be provided for the units. Approximately 60,000 gross square feet of community serving uses, including retail, would also be constructed.

The project would be constructed in at least three main phases over at about 25 years. Phasing timing would be contingent on market forces and the availability of financing.

PROJECT DESCRIPTION – POTRERO

The Potrero HOPE SF site consists of approximately 39 acres (including streets) and is located on the southern and eastern slopes of Potrero Hill. The site, currently known as Potrero Terrace and Potrero Annex features 61 low slung buildings that are constructed perpendicular to the site's steep slopes. The site's streets diverge from the typical Potrero Hill street grid and cross the site at a diagonal, creating four very large super blocks. This, along with the lack of typical street and pedestrian connectivity make the existing development feel disconnected from the rest of the neighborhood and City.

As a HOPE SF project, this development aims to remedy these issues. The Project includes demolishing all existing units vacating portions of the right of way that currently cross the site diagonally, and building new streets that would better continue the existing street grid. The Project would transform the four existing super blocks into about 19 new fine-grained blocks, add one major new park along with several smaller parks, plazas and pedestrian ways throughout. The site would feature a new "Main Street" along a newly established segment of 24th Street; this new segment of 24th Street would be aligned with commercial and community uses, and parks and open space.

At completion the Potrero HOPE SF Project would include up to 1,700 units, including Housing Authority replacement units (619 units), a mix of additional affordable units (a minimum of approximately 200 low-income units), and market rate units (maximum of 800 units). New buildings would provide a consistent street wall with "eyes-on-the-street" active ground floor treatment. A variety of building types including individual townhomes, small apartment buildings and larger corridor apartment buildings would be constructed throughout. Approximately 1,150 parking spaces would be provided for the units largely below grade.

The public realm would be enhanced with improved connectivity to the existing street grid by continuing Arkansas and Texas Streets where they currently dead end, and adding two new east-west streets. The Plan calls for pedestrian ways along Connecticut, 23rd, and elsewhere where the grade is too steep for

Potrero HOPE SF 2010.0515 E GPA PCT PCM DEV GEN SHD Sunnydale HOPE SF 2010.0305 E GPA PCT PCM DEV GEN SHD

vehicular traffic.

The project would be constructed in approximately five main phases over about 25 years. Phasing timing would be contingent on market forces and the availability of financing.

PLANNING COMMISSION REQUIRED ACTIONS FOR THE PROJECTS

As summarized above, the Planning Commission will be required to take several actions to approve the Project. Below are more detailed descriptions of the actions.

General Plan Amendments

On September 15, 2016, the Planning Commission adopted Resolutions 19737 and 19738 initiating General Plan amendments for Sunnydale and Potrero, respectively. The amendments would (a) amend Map 03, "Existing and Proposed Open Space" of the Recreation and Open Space Element so that new open space within the two sites are reflected in the map; and (b) amend Map 4, "Urban Design Guidelines for Heights of Buildings" of the Urban Design Element so that the two sites are shaded with the height designation of 50 – 88 feet.

Planning Code Text Amendments

On October 24, 2016, the Board of Supervisors initiated ordinances that would amend the Planning Code by adding new Special Use Districts ("SUDs") for Sunnydale (Planning Code Section 249.75) and Potrero (Planning Code Section 249.76). The new SUDs, which are almost identical in format, provide specific land use and development controls for the two sites. For most design controls, the SUDs refer to separate Design Standards and Guidelines documents, for which the Commission will also be taking action (see below). On top of providing specific design and land use controls, the SUDs also provide design review procedures for these multi-phased projects. The Design Review procedures include three aspects of review:

- (a) Phase Review: an overarching "phase" review is proposed to occur prior (or at least concurrently with) design of actual buildings and community facilities. The Phase review would assure that the Master Developers are moving forward with infrastructure and community improvement development at the same time as development of buildings per the established phasing plan and schedule of improvements.
- (b) Design Review Buildings: the design review of buildings would be similar to typical Planning Department review except that in-lieu of including 311 Notification and DR procedures, the Master Developers will be required to hold regular meetings with the community on the projects' ongoing progress. Consistent with other DA design review processes established for Treasure Island, ParkMerced, and Schlage Lock, the design review will include procedures for "Minor" and "Major" modifications, with only applications for Major Modifications being brought before the Planning Commission for approval. (The Director would also have the discretion of bringing Design Review applications to the Commission for review and comment.)
- (c) Design Review Community Improvements: the design review of parks, opens spaces, and community facilities would have a similar design review process as that for buildings. However, for parks that would be owned the Recreation and Parks Department, the design process would be led by RPD staff and Planning's review process would be superseded by RPD's process. It

1395

Potrero HOPE SF 2010.0515 E GPA PCT PCM DEV GEN SHD Sunnydale HOPE SF 2010.0305 E GPA PCT PCM DEV GEN SHD

should be noted that design for streets and rights-of-way would be facilitated by San Francisco Public Works and not by Planning; Planning, however, would continue to play a key role in reviewing designs for the streets.

On top of adding new Planning Code Section 249.75 and 249.76, the text amendments will add new Planning Code Section 263.30 and 263.31, which would address height controls for the two SUDs. The Sections would refer to the DSGs for more specifics of height restrictions on a block-by-block basis.

Proposed Changes to the SUDs since the Board of Supervisors Introduction

Since the Board of Supervisors introduced the Text Change Ordinances, staff has further reviewed the text with the Development Agreements, and is now proposing changes to the text to: (1) clarify what uses are principally permitted; (2) assure consistency between the SUD and the Development Agreement; and (3) provide additional provisions for interim uses that would serve the residents and further the phasing of the project while the projects are being implemented.

The additional language makes it clear that community-serving, such as child care, health clinics and other community facilities uses are principally permitted regardless of their size.

The additional language makes the community meeting, notification, and reporting requirements for each stage of review consistent with the process described in the DA. The overall intention is to require the Project Sponsors to be out in the community providing updates regularly in lieu of typical 311 notifications. Specifically, the DA requires at least one meeting per year regardless of progress on the Projects, and a pre-application community meeting be held prior to each application (Development Phase, Design Review for Buildings, and Design Review for Community Improvements). Such meetings would be conducted per Department standards. It is understood that meetings could be combined with other regularly scheduled meetings as long as they are noticed, held, and memorialized per Department procedures.

The additional language also includes provisions for interim uses, including temporary structures, where such structures would house resident-serving community uses, such as health clinics.

Finally, minor miscellaneous clarifications are provided.

Included in the attachments, are the SUD Ordinances as introduced by the BOS, followed by redlined proposed changes as described above. Staff is recommending that you approved the Ordinances, and recommend to the Board of Supervisors that they incorporate the changes now proposed by staff.

Planning Code Map Amendments

On October 24, 2016, the Board of Supervisors initiated ordinances that would map the new Sunnydale and Potrero HOPE SF SUDs and 40/65-X Height and Bulk Districts across the two sites on the Planning Code's official Special Use District and Height Zoning Maps. In addition, for Sunnydale, the parcels at the southeast corner of Hahn and Sunnydale (across Hahn from the Housing Authority-owned parcels and referred to as "Parcel Q") would be remapped from its current underlying Use District of NC-1 to RM-1 (the same Use designation as the rest of the Sunnydale site).

Potrero HOPE SF 2010.0515 E GPA PCT PCM DEV GEN SHD Sunnydale HOPE SF 2010.0305 E GPA PCT PCM DEV GEN SHD

Design Standards and Guidelines (DSG)

The primary documents that would regulate the physical development of the Projects are the Design Standards and Guidelines documents. These documents are proposed to be the key source for development controls for buildings and the public realm. Unlike the Planning Code, which largely assumes an established block, lot, and street pattern the DSGs also address street layout, open space and blocks, and establish overarching strategies for placement of uses and buildings relative to street and open space typologies. The DSGs would be incorporated into the Planning Code by reference. Any future substantive amendments to the DSGs would need to be approved by the Planning Commission.

Development Agreements

The Development Agreements between the City, the Housing Authority, and the two Master Developers will set forth vesting rights for the Master Developers and establish a set of committed public benefits for each of the two sites. Vested elements consist of: locations and numbers of buildings, land uses and height and bulk limits, permitted uses, provisions for vehicular access and parking, and provision for new open spaces and public improvements. The housing development plan is divided into affordable parcels, which contain public housing replacement units (approximately 619 for Potrero and 775 for Sunnydale), and new additional affordable units (approximately 150 for Potrero and 194 for Sunnydale) that will be constructed, owned and managed by the Developer, and market rate parcels, which are intended to be sold to independent private developers for the development of market rate units (approximately 800 for Potrero and 600 for Sunnydale). Development impact fees will not be assessed on the affordable parcels (per the Planning Code). For Potrero, market rate parcels will pay development impact fees equivalent to the Eastern Neighborhoods fees that would be used for public improvements on-site rather than for the greater Eastern Neighborhoods.

On top of the affordable housing described above, the City will receive a comprehensive package of public benefits, including but not limited to: new roadways (built to Better Streets standards), utilities, community services, parks, and open spaces. The project will be phased over a period of not more than 25 years.

Shadow Impact Finding

Pursuant to Planning Code Section 295, no net new shadow, as described within the Planning Code, is allowed to be created by new development on a Recreation and Park Department property, unless the Planning Commission, in consultation with Recreation and Park's General Manager and the Recreation and Park Commission, makes findings that the new shadows are insignificant. Incorporated into each of the environmental reviews for the two Projects are detailed shadow analyses prepared pursuant per Department standards. The analyses describe net new shadows¹ cast on adjacent parks (Potrero Recreation Center for the Potrero project, and McLaren Park (Gleneagles Golf Course and Herz Playground) for Sunnydale) by development proposed by the HOPE SF Program. For both projects, the

¹ Net new shadow is quantified as "net new shadow hours", which is calculated as the area of new shadow created by new development times the hours that such shadows are cast over the course a day. New shadow impacts are only considered for buildings over 40-feet.

Potrero HOPE SF 2010.0515 E GPA PCT PCM DEV GEN SHD Sunnydale HOPE SF 2010.0305 E GPA PCT PCM DEV GEN SHD

respective EIR/EISs found the new shadows to be insignificant. Planning staff is requesting that the Planning Commission adopt Shadow Impact Findings for both entire sites to enable development to move forward and obviating the need for separate shadow analyses and processes for each building permit.

Consistent with the EIR/EISs, Planning staff finds that the shadow impacts are neither significant nor adverse. For the Potrero Project and the adjacent Potrero Recreation Center, the shadow study has determined that less than one percent of additional shadow would be added to the park. It should be noted that maximum building heights on a number of the blocks have been reduced since the shadow study was completed, which means shadow impacts would be even less than studies.

For Sunnydale and the adjacent park, McLaren Park, the shadow study has determined that less than .1 percent of additional shadow would be added to McLaren Park from buildings taller than 40-feet. Additionally, no new shadow would be cast on the Herz Playground portion of McLaren Park.

ENVIRONMENTAL REVIEW

Environmental review has been completed for both Projects.

On July 9, 2015 by Motion No. 19409, the Planning Commission certified the Sunnydale EIR.

On December 10, 2015 by Motion No. 19529, the Planning Commission certified the Potrero EIR. The Planning Commission also adopted CEQA finding by Motion No. 19529 for the Potrero Project.

HEARING NOTIFICATION AND PUBLIC COMMENT

Below is a summary of the completed notifications of this hearing required under the Planning Code.

HEARING NOTIFICATION

ТҮРЕ	REQUIRED	REQUIRED NOTICE DATE	ACTUAL Notice Date	ACTUAL PERIOD
Classified News Ad 20 days		October 26, 2016	October 26, 2016	20 days
Posted Notice	[not required]			
Mailed Notice	10 days	November 7, 2016	November 4, 2016	14 days

As of the date of this Report, staff has not received any comments on either of the proposals.

The HOPE SF Program includes ongoing community engagement. For Potrero, the Master Developer holds regular monthly meetings with the site's residents and neighbors as part of its Community Building Group. In addition, the Master Developer frequently engages with local community groups such as the Potrero Boosters.

Similar to Potrero, the Sunnydale Master Developer holds regular meetings with residents and the local community. Specific to these master approvals, the Master Developer also held two meetings on July 30, 2016 and August 2, 2016 to discuss the entitlements.

Potrero HOPE SF 2010.0515 E GPA PCT PCM DEV GEN SHD Sunnydale HOPE SF 2010.0305 E GPA PCT PCM DEV GEN SHD

BASIS FOR RECOMMENDATION

Department staff is recommending that the Planning Commission adopt all of the subject Resolutions and Motions in furtherance of the Project:

- 1. The Projects and all Commission actions thereto would enable the HOPE SF Program to be implemented at the Potrero and Sunnydale sites. The HOPE SF Program is the City's signature affordable housing program, particularly towards the goal of addressing chronic poverty in the City's most disadvantaged communities.
- 2. The HOPE SF Program includes robust community-building components that include providing access to social services, including child care, job training, and other community programs.
- 3. The Projects would completely rebuild the two sites over several years. The newly constructed communities would include new parks, open spaces, streets, and infrastructure.
- 4. The proposed layout of the two HOPE SF sites are designed with new street networks that will be much more integrated into the surrounding neighborhoods. The new streets would be constructed to Better Streets standards.
- 5. The proposed site plans include new parks, open spaces, and other recreational and community facilities that will not only serve the site's residents but the larger neighborhood and City as well.
- 6. The proposed site plans break down the scale of blocks to a scale that is much more typical of San Francisco urban fabric. The new finer-grained block patterns will enable much easier access through the site for pedestrians and bicyclists.
- 7. The proposed SUDs and DSGs allow for a mix of uses that are essential for a vibrant community.
- 8. The proposed SUDs and DSGs provide controls and guidelines that will assure that buildings are varied and broken down to the human scale.
- 9. The proposed SUDs and DSGs provide controls that will assure that buildings face the street and open spaces with active uses provide eyes-on-the-street and an engaging public realm.
- 10. The Development Agreements provide certainty of the Projects' community benefits and the means to deliver them that is beyond what would otherwise be required by City Codes.
- 11. Shadow impacts from the new buildings on adjacent parks were studied as part of the EIR/EISs and found to be insignificant. The shadow findings provided as a part of these approvals confirm these conclusions and will enable more efficient delivery of the projects over time.
- 12. The Master Developers have been working very closely with their respective communities in developing the site plans in accordance with the HOPE SF Programs, and have plans going forward for ongoing community communication and engagement.

RECOMMENDATION: Approve both the Sunnydale HOPE SF Project and the Potrero HOPE SF Project.

Attachments:

For Sunnydale

1. Sunnydale Project Description Summary, Site Map and Phasing Map

- 2. Draft Motion adopting CEQA Findings
 - Exhibit A CEQA Findings

1399

Potrero HOPE SF 2010.0515 E GPA PCT PCM DEV GEN SHD Sunnydale HOPE SF 2010.0305 E GPA PCT PCM DEV GEN SHD

- 3. Draft Motion Adopting General Plan Findings and Findings of Consistency with Planning Code Section 101.1
 - Exhibit A General Plan and Planning Code Section 101.1 Findings
- 4. Draft Resolution Approving General Plan Amendments
 - Legislative Digest
 - Draft Ordinance Amending Map 4 of the Urban Design Element and Map 03 or the Recreation and Open Space Element
 - Revised Map 4 of the Urban Design Element
 - Revised Map 03 of the Recreation and Open Space Element
- 5. Draft Resolution Approving Planning Code Text Amendments
 - Legislative Digest
 - Draft Ordinance Amending the Planning Code by Adding Planning Code Section 249.75 and 263.30, the Sunnydale HOPE SF SUD
- 6. Draft Resolution Approving Map Amendments
 - Legislative Digest
 - Draft Ordinance Amending Map ZN11, SU11 and HT11
 - Maps Showing Revised Zoning
- 7. Draft Motion Approving the Sunnydale Design Standards and Guidelines Document
 - Draft Sunnydale Standards and Guidelines Document
- 8. Draft Motion Adopting Section 295 Findings
 - Shadow Analysis for Sunnydale
- 9. Draft Resolution Approving the Development Agreement
 - Draft Sunnydale Development Agreement between the City, and San Francisco Housing Authority, and Sunnydale Development Company, LLC including Exhibits

For Potrero

- 1. Potrero Project Description Summary, Site Map and Phasing Map
- 2. Draft Resolution Approving General Plan Amendments
 - Legislative Digest
 - Draft Ordinance Amending Map 4 of the Urban Design Element and Map 03 or the Recreation and Open Space Element
 - Revised Map 4 of the Urban Design Element
 - Revised Map 03 of the Recreation and Open Space Element
- 3. Draft Resolution Approving Planning Code Text Amendments
 - Legislative Digest

SAN FRANCISCO PLANNING DEPARTMENT

Potrero HOPE SF 2010.0515 E GPA PCT PCM DEV GEN SHD Sunnydale HOPE SF 2010.0305 E GPA PCT PCM DEV GEN SHD

- Draft Ordinance Amending the Planning Code by Adding Planning Code Section 249.75 and 263.30, the Potrero HOPE SF SUD
- 4. Draft Resolution Approving Map Amendments
 - Legislative Digest
 - Draft Ordinance Amending Map SU08 and HT08
 - Maps Showing Revised Zoning
- 5. Draft Motion Approving the Potrero Design Standards and Guidelines Document
 - Draft Potrero Standards and Guidelines Document
- 6. Draft Motion Adopting Shadow Findings
 - Shadow Analysis for Potrero
- 7. Draft Resolution Approving the Development Agreement
 - Draft Potrero Development Agreement between the City, and San Francisco Housing Authority, and Bridge Housing, including Exhibits

I:\Citywide\Community Planning\Southeast BVHP\HOPE SF\Potrero\Work Products in Progress\New folder\Hope SF - General Plan Amendments Initiation - Ex Summary.docx



SAN FRANCISCO PLANNING DEPARTMENT

Planning Commission Resolution No. 19788 Sunnydale Map Amendments

HEARING DATE: NOVEMBER 17, 2016

2010.0305 E GPA PCT PCM DEV GEN SHD

1650 Mission St. Suite 400 San Francisco, CA 94103-2479

Reception: 415.558.6378

Fax: 415.558.6409

Planning Information: 415.558.6377

 Project Address:
 Sunnydale Hope SF Master Plan Project

 Zoning:
 RM-1 (Residential – Mixed, Moderate Density)

 40-X Height and Bulk Districts

 Block/Lot:
 Assessor's Block/Lots: 6356/ 061, 062, 063, 064, 065, 066, 067 and 068; 6310/

 001; 6311/001; 6312/ 001; 6313/001; 6314/ 001; 6315/001

 Project Sponsor:
 Mercy Housing and Related California

 1360 Mission Street, #300
 San Francisco, CA 94103

Staff Contact:

Case No.:

Mat Snyder – (415) 575-6891 mathew.snyder@sfgov.org

APPROVING AMENDMENTS TO THE SAN FRANCISCO PLANNING CODE BY AMENDING ZONING SECTIONAL MAPS SU08 ANDD HT08, MAPPING THE NEW SUNNYDALE HOPE SF SPECIAL USE DISTRICT, AND MAKING VARIOUS FINDINGS, INCLUDING CEQA FINDINGS AND FINDINGS OF CONSISTENCY WITH THE GENERAL PLAN AND PLANNING CODE SECTION 101.1.

WHEREAS, Section 4.105 of the Charter of the City and County of San Francisco provides to the Planning Commission the opportunity to periodically recommend General Plan Amendments to the Board of Supervisors; and

Pursuant to Planning Code Section 302(b), on October 25, 2016, the San Francisco Board of Supervisors initiated Planning Code Map Amendments that would (1) amend Sectional Map ZN11 by reassigning from NC-1 (Neighborhood Commercial, Cluster) to RM-1 (Residential Mixed, Low-Density) for the following parcels: Assessor's Block / Lots: 6356 / 061, 062, 063, 064, 065, 066, 067 and 068; (2) amend Sectional Map SU11 of the Zoning Map to assign the all of subject parcels to the new Sunnydale HOPE SF Special Use District, and (3) amend Sectional Map HT11 of the Zoning Map to reassign all of the subject parcels from 40-X to a 40/65-X height designation.

The Planning Code Map Amendments would enable the Sunnydale Hope SF Project. HOPE SF is the nation's first large-scale public housing transformation collaborative aimed at disrupting intergenerational poverty, reducing social isolation, and creating vibrant mixed-income communities

www.sfplanning.org

Resolution No. 19788 November 17, 2016 Case No. 2010.0305 E GPA PCT <u>PCM</u> DEV GEN SHD Sunnydale HOPE SF Master Plan Project Approval of Map Amendments

without mass displacement of current residents. Launched in 2007, HOPE SF is a twenty-year human and real estate capital commitment by the City. HOPE SF, the City's signature anti-poverty and equity initiative, is committed to breaking intergenerational patterns related to the insidious impacts of trauma and poverty, and to creating economic and social opportunities for current public housing residents through deep investment in education, economic mobility, health and safety.

The Sunnydale HOPE SF Master Plan project ("Project") includes demolishing all existing units, vacating portions of the right of way and building new streets that would better relate to the existing street grid. The Project would transform the six existing super blocks into about 34 new fine-grained blocks. The site is designed with a central "Hub" that would feature a series of parks, open spaces, a community center, space for retail, and other community-serving uses.

At completion, the Project would include up to 1,770 units, including Housing Authority replacement units (775 units), a mix of additional affordable units (a minimum of approximately 200 low-income units), and market rate units (up to 694 units). New buildings within Sunnydale would provide a consistent street wall with "eyes-on-the-street" active ground floor treatment. A variety of building types would be constructed throughout including individual townhomes, small apartment buildings and larger corridor apartment buildings. Approximately 1,437 parking spaces would be provided for the units largely below grade. Approximately 60,000 gross square feet of community serving uses, including retail, would also be constructed.

This Resolution approving these Planning Code Map amendments is a companion to other legislative and other approvals relating to the Sunnydale HOPE SF Project, including General Plan Amendments, Planning Code Text Amendments, the approval of a Development Agreement, the approval of the Sunnydale Design Standards and Guidelines document, and Shadow Impact Findings pursuant to Planning Code section 295.

This Planning Code Map Amendment would map the newly created Sunnydale HOPE SF Special Use District, which would provide specific controls for the site regarding land use, and building design controls, largely by referring to a separate Sunnydale Design Standards and Guidelines document.

On July 9, 2015, the Planning Commission reviewed and considered the Final Environmental Impact Report / Environmental Impact Statement ("EIR/EIS") for the Sunnydale HOPE SF Project and found the Final EIR/EIS was adequate, accurate and objective, reflected the independent analysis and judgment of the Department and the Commission, and that the summary of comments and responses contained no significant revisions to the Draft EIR/EIS, and approved the Final EIR/EIS for the Project in compliance with CEQA, the CEQA Guidelines and Chapter 31.

On July 9, 2015, by Motion No. 19704, the Commission certified the Final Environmental Impact Report ("FEIR") as accurate, complete and in compliance with the California Environmental Quality Act ("CEQA"); and

On November 17, 2016, by Motion No. 19784, the Commission adopted findings in connection with its consideration of, among other things, the adoption of amendments to the General Plan and related zoning text and map amendments, under CEQA, the State CEQA Guidelines and Chapter 31 of the San Francisco Administrative Code and made certain findings in connection therewith, which findings are hereby incorporated herein by this reference as if fully set forth; and

On November 17, 2016, by Motion No. 19785, The Commission adopted findings establishing the Project, on balance, consistent with the General Plan and Planning Code Section 101.1; and

1403

Resolution No. 19788 November 17, 2016 Case No. 2010.0305 E GPA PCT <u>PCM</u> DEV GEN SHD Sunnydale HOPE SF Master Plan Project Approval of Map Amendments

A draft ordinance, substantially in the form attached hereto as Exhibit A, approved as to form, would amend Sectional Map ZN11, SU11, and HT11.

NOW THEREFORE BE IN RESOLVED, That the Planning Commission hereby finds that the Planning Code Map amendments promote the public welfare, convenience and necessity for the following reasons:

- 1. The Planning Code Map Amendments would help implement the City's HOPE SF Program, thereby addressing intergenerational poverty, social isolation of underserved communities and providing a framework for ongoing community building at the HOPE SF sites.
- 2. The Planning Code Map Amendments would help implement the City's HOPE SF Program, which in turn will provide employment opportunities for current public housing residents, and provide community facilities, including space for on-site services and programs.
- 3. The Planning Code Map Amendments would help implement the City's HOPE SF by enabling the creation of a mixed-use predominately residential neighborhood that would feature fully rebuilt infrastructure and community facilities. The new neighborhood would greatly improve the site's connectivity to and integration with the surrounding City fabric,
- 4. The Planning Code Map amendments would enable the construction of a new vibrant, safe, and connected neighborhood including new parks and open spaces; the newly mapped Special Use District would set forth design procedures that take into account the Project's multi-year phased build-out and the need for multi-agency coordination.
- 5. The Planning Code Amendments would help assure a dynamic urban form through its reference to the Design Controls and Guidelines document, which will set forth specific design requirements to address use activation along streets, the modulation and shape of buildings, and relationship between buildings and their surrounding streets and open spaces.

AND BE IT FURTHER RESOLVED, That the Planning Commission finds the Planning Code Map amendments are in general conformity with the General Plan as set forth in Planning Commission Motion 19785:

AND BE IT FURTHER RESOLVED, That the Planning Commission finds the Planning Code Map amendments in general conformity with Planning Code Section 101.1 as set forth in Planning Commission Motion 19785:

AND BE IT FURTHER RESOLVED, That pursuant to Planning Code Section 302, the Planning Commission recommends to the Board of Supervisors approval the Planning Code Text amendments.

1404

Resolution No. 19788 November 17, 2016 Case No. 2010.0305 E GPA PCT <u>PCM</u> DEV GEN SHD Sunnydale HOPE SF Master Plan Project Approval of Map Amendments

I hereby certify that the foregoing Resolution was ADOPTED by the San Francisco Planning Commission on November 17, 2016.

Jonas P. Ionin

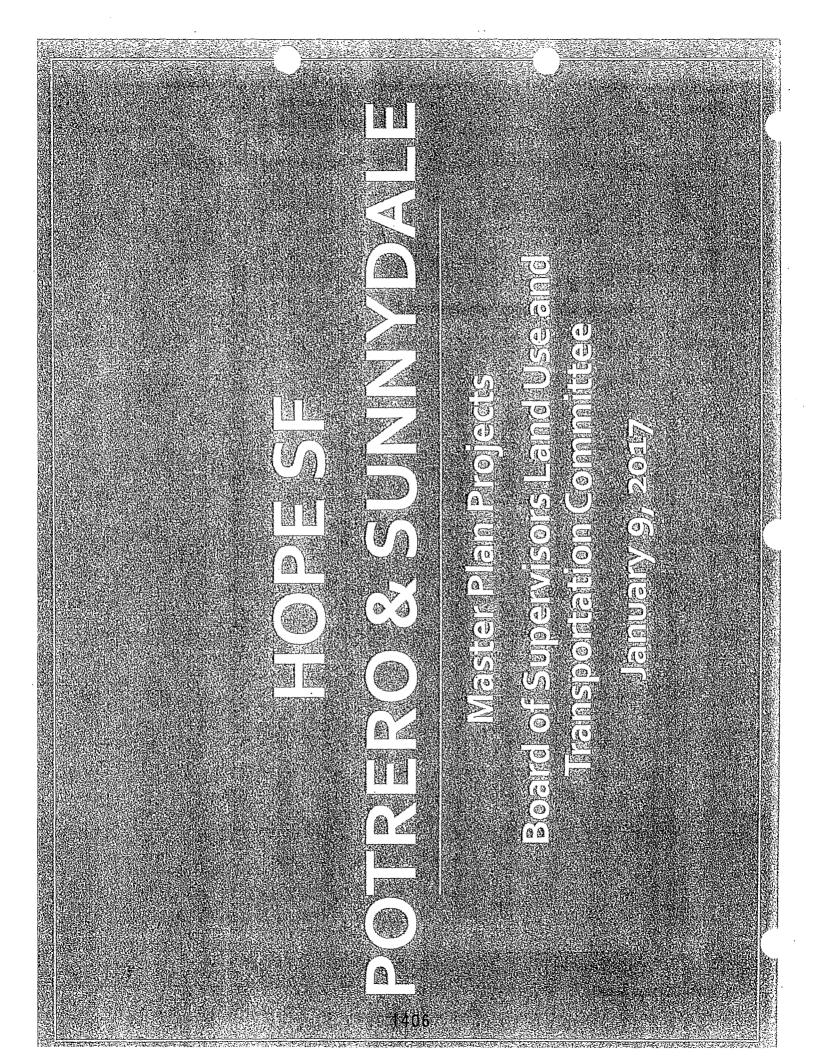
Commission Secretary

ADOPTED:

AYES:	Richards, Hillis, Johnson, Koppel, Melgar, Moore
NOES:	None
ABSENT:	Fong
~	

November 17, 2016

SAN FRANCISCO PLANNING DEPARTMENT



HOPE SF Initiative

What is the HOPE SF Initative?

- The collective impact initiative known as HOPE SF is the nation's first large-scale public housing transformation and reparations effort aimed at disrupting intergenerational poverty, reducing social isolation, and creating vibrant mixed-income communities without mass displacement of residents. We value:
 - Resident voice and peer leadership;
 - Healing communities through trauma-informed systems;
 - Public system transformation;
 - o Racial equity; and
 - Results through data and innovation.



Lombard Street ar

Sunnydale

Potrero

Alice


Griffith

unter's

HOPE SF Initiative

Community Snapshot by Site nearly 5,000 HOPE SF residents across four communities

Aspect	Hunters View	Alice Griffith	Potrero	Sunnydale
Residents (on-lease)	123 households 319 people Avg. Size 2.6	226 households 690 people Avg. Size 3.0	619 households 1,370 people Avg. Size 2.3-3.0	775 households 1,718 people Avg. Size 2.5
Ethnic Breakdown	47% African-American 17% Asian 16% Pacific Islander 10% Latino 9% White	65% African-American 14% Latino 13% Pacific Islander 7% Asian 1% White	58% African-American 21% Latino 6% Asian 5% Pacific Islander 3% White	39% African-American 20% White 17% Latino 16% Asian 7% Pacific Islander
Anchor Partners	John Stewart Co.; Bayview YMCA	McCormack Baron Salazar; Urban Strategies	Bridge Housing / Urban Services YMCA	Mercy Housing/ Related California/TURF/ VVSF/ Bayview YMCA
Core Activities	Service Connection • Needs Assessment • Family Plans • Referrals and follow up • Concentrated work in employment, housing, health, education, public safety • Community Events • Resident Leadership	Service Connection • Needs Assessment • Family Plans • Referrals and follow up • Concentrated work in employment, housing, health, education, public safety • Community Events • Resident Leadership	<u>Community Building</u> • Gardening Programs • Healthy Living • Healthy Generations • Outreach for key services/programs <u>Early Services Connection</u> • Needs Assessments • Family plans • Concentrated work in employment, health, education, public safety	Community Building • Intentional outreach for Collaborative Services • Wellness Activities • Support groups Early Services Connection • Needs Assessments • Family plans • Concentrated work in employment, health, education, public safety



HOPE SF Principles

- 1. Ensure no loss of public housing (1:1)
- 2. Create an economically integrated community
- Maximize the creation of new affordable housing
- 4. Involve residents at the highest levels



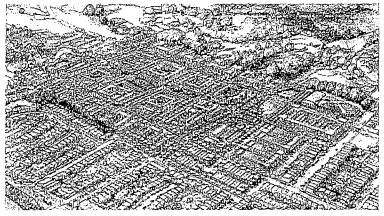
- of participation throughout the rebuilding process
- 5. Provide economic opportunities through the rebuilding process
- 6. Integrate the rebuilding process with neighborhood improvement plans
- 7 Create environmentally sustainable and accessible communities
- 8. Create a strong sense of community


HOPE SF Master Plan Approvals

- 1. Planning Code, Special Use District Ordinance
- 2. Zoning Map Code Amendment Ordinance
- 3. General Plan Amendment Ordinance
- 4. Development Agreement Ordinance
- 5. Housing Authority Contract Resolution

Actions taken by the Planning Commission:

- a. Certification of Final EIRs
- b. Adoption of Planning Code
 Section 295 Findings
- c. Adoption of CEQA Findings and Master General Plan 101.1 Findings






Potrero Central Park

HOPE SF Funding Plan

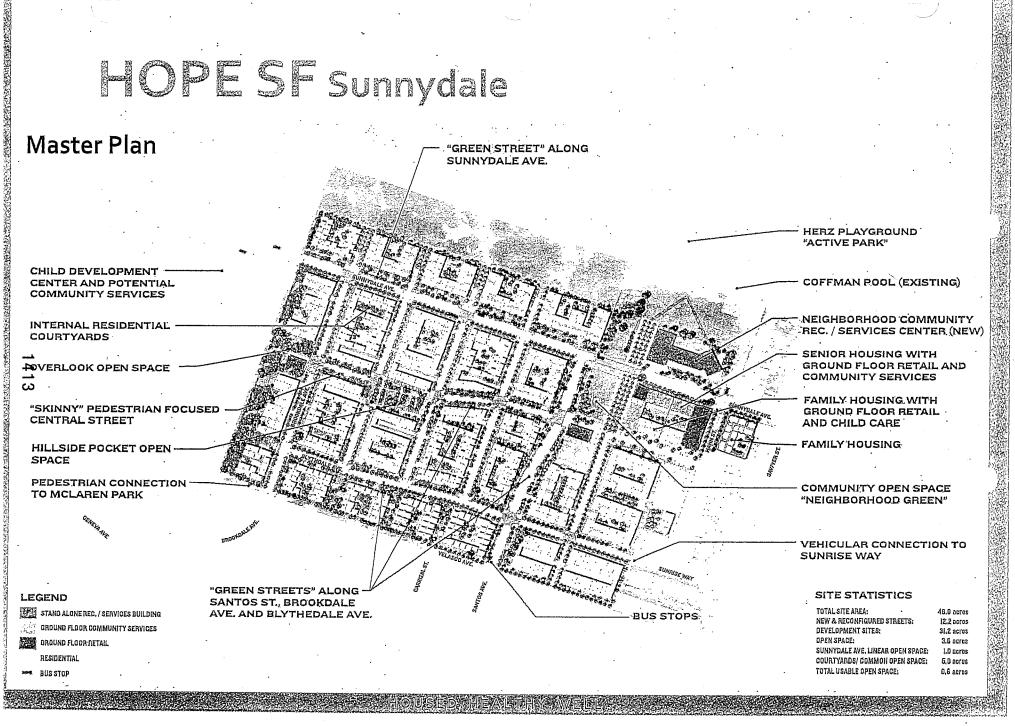
- The funding plan relies on multiple sources of funds, but primarily on the Housing Trust Fund and cross-subsidy from market rate parcel sales.
- The funding plan is phased over a long period and allows for continued affordable housing development at other sites around the City.
- Approval of City funding sources will undergo standard City annual approval processes on a phase-by-phase basis. The development timelines will be extended if there is not sufficient funding to achieve the current timelines.
 The DAs do not obligate the City financially, but outline the terms by which
 - the projects will be implemented once funding is secured for each phase.







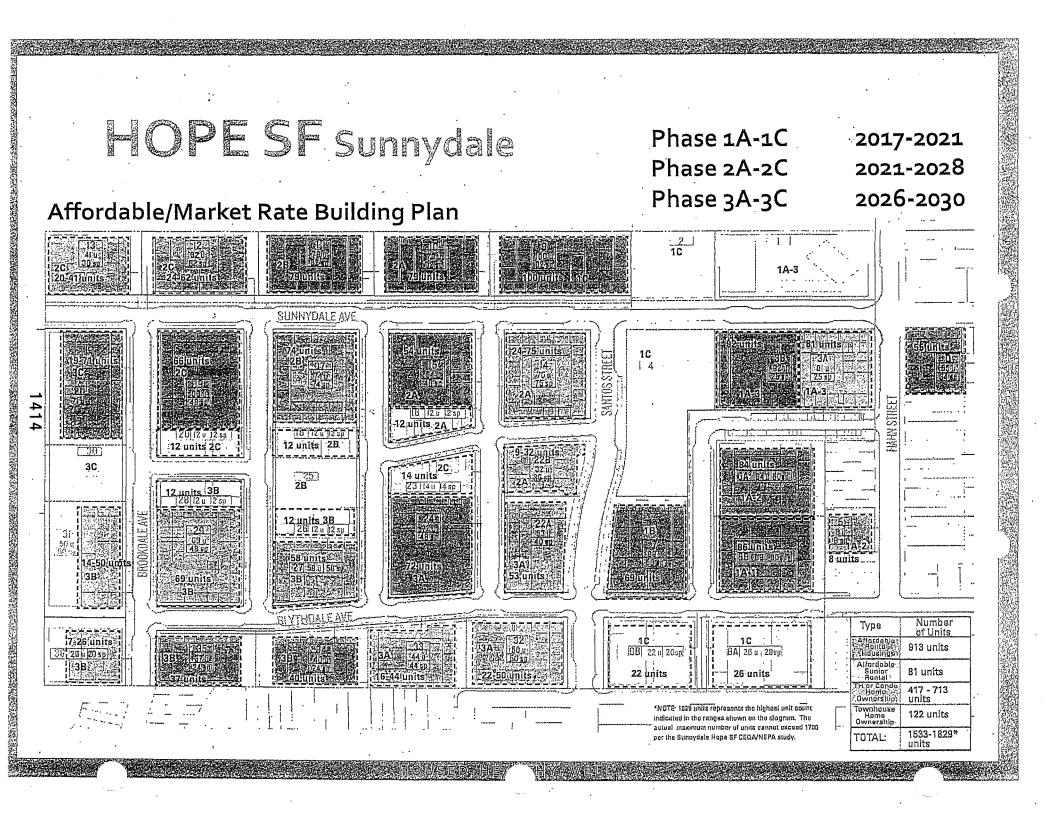


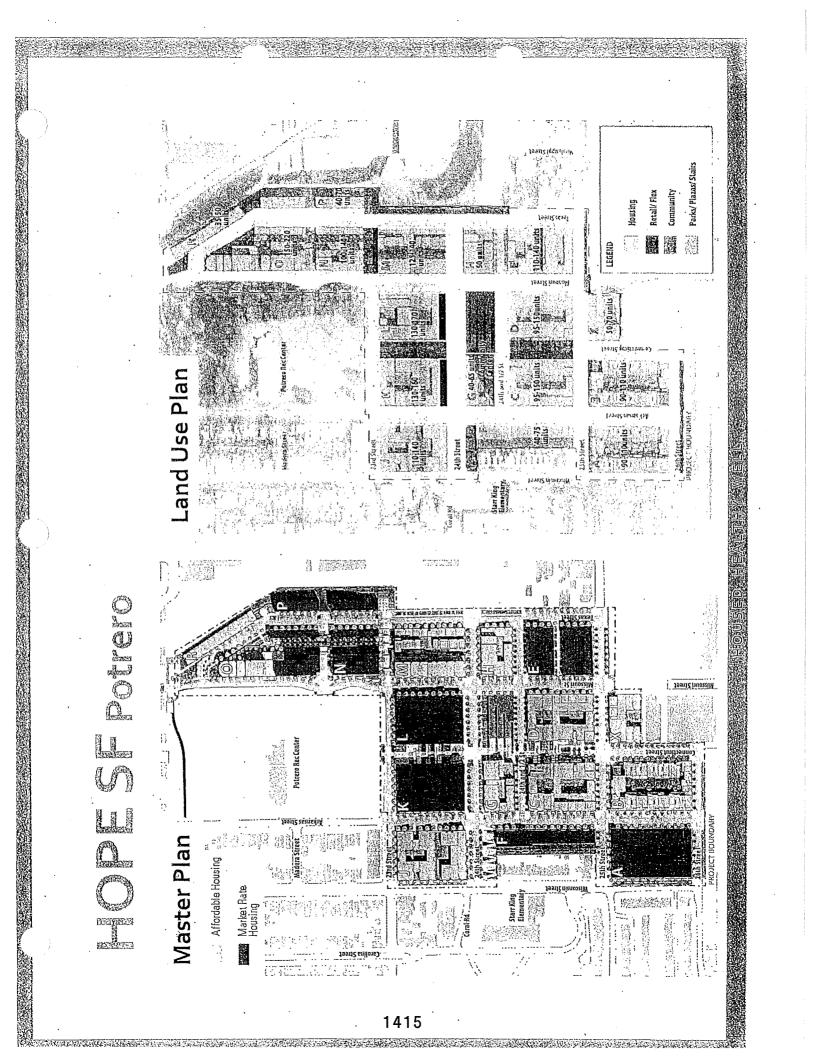


..

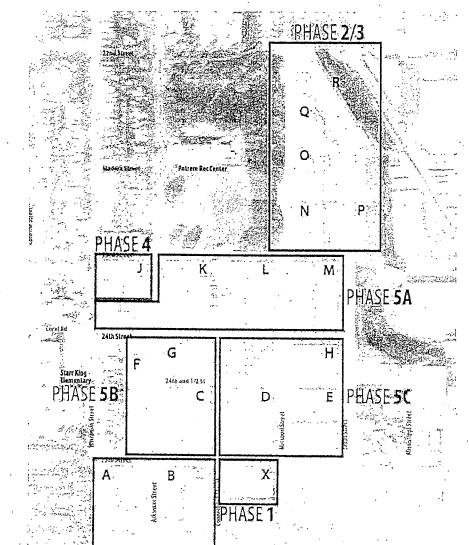
.

· .









PHASE 2

Phasing/Timeline

<u>Estimated</u> S	Start Dates
Phase 1	2016
Phase 2	2018
Phase 3	2020
Phase 4	2022
Phase 5A	2024
Phase 5B/C	2025

HOPE SF Approvals Schedule


- 0 Nov 17 Planning Commission *unanimous approval*
- Nov 17 Rec and Park Commission *unanimous approval*
- Dec 6 MTA Board *unanimous approval*


Jan g


- o Dec 8 SF Housing Authority Commission *unanimous approval*
 - Dec 13 PUC Commission *unanimous approval*
 - Board of Supervisors Land Use Committee
 - Jan 11 Board of Supervisors Budget and Finance Committee


12

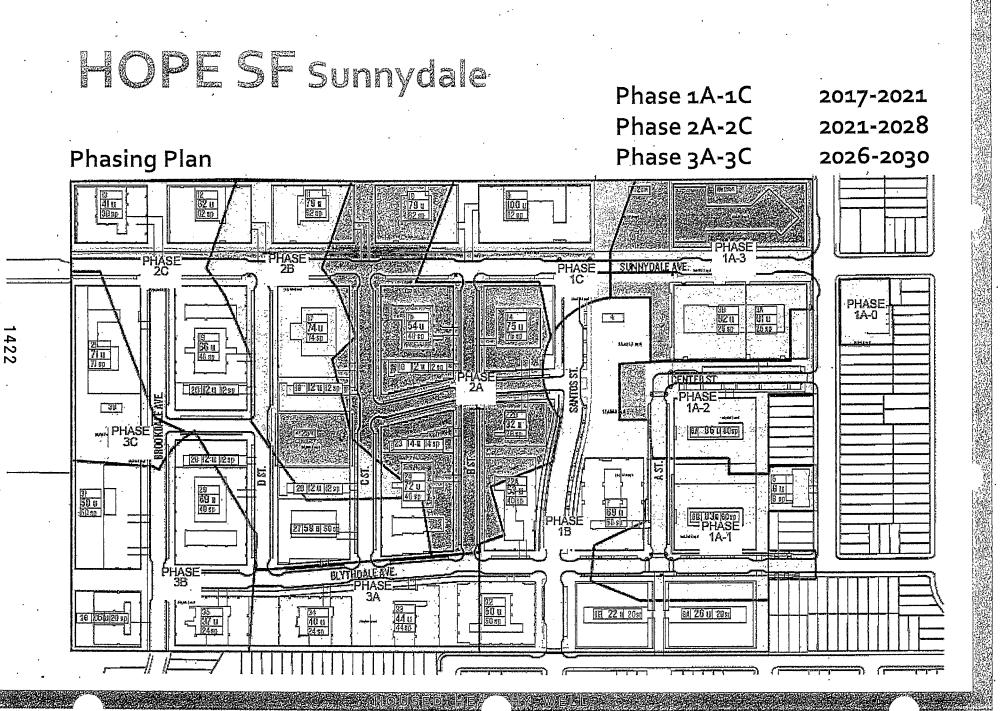
Jan 24 + 31 Full Board of Supervisors



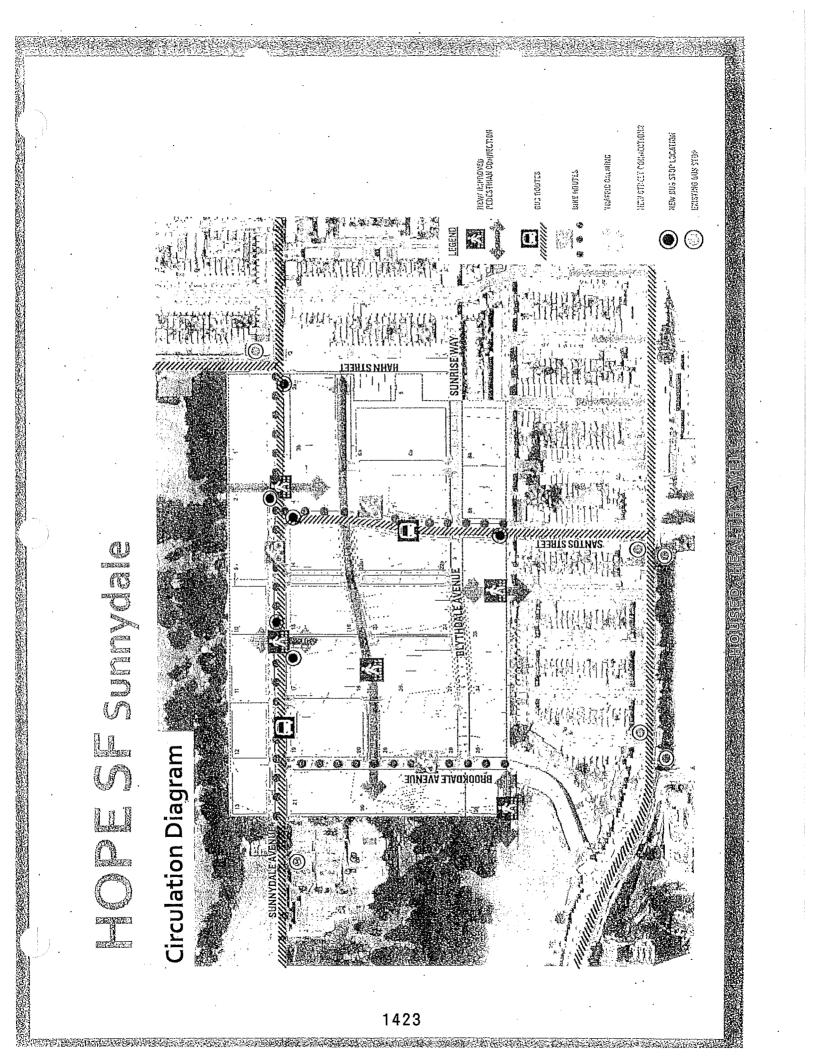




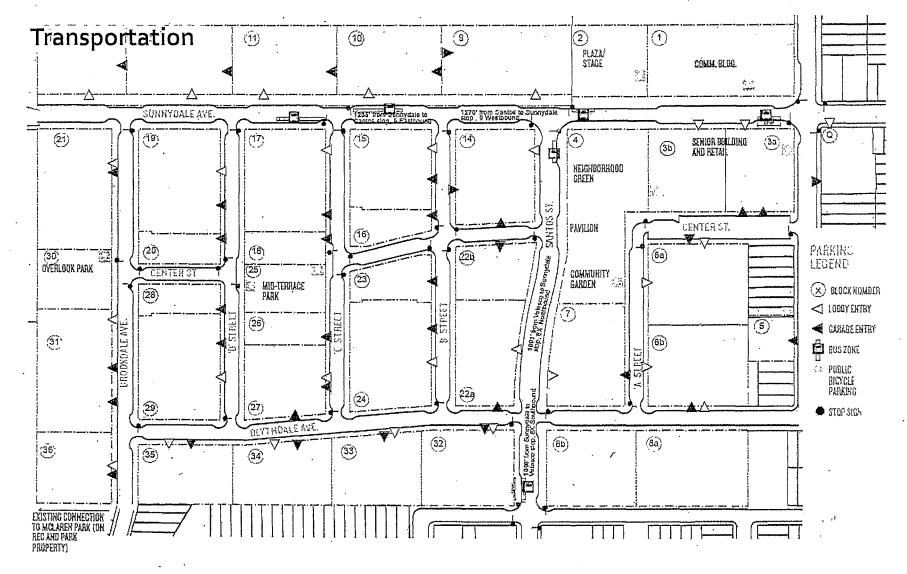




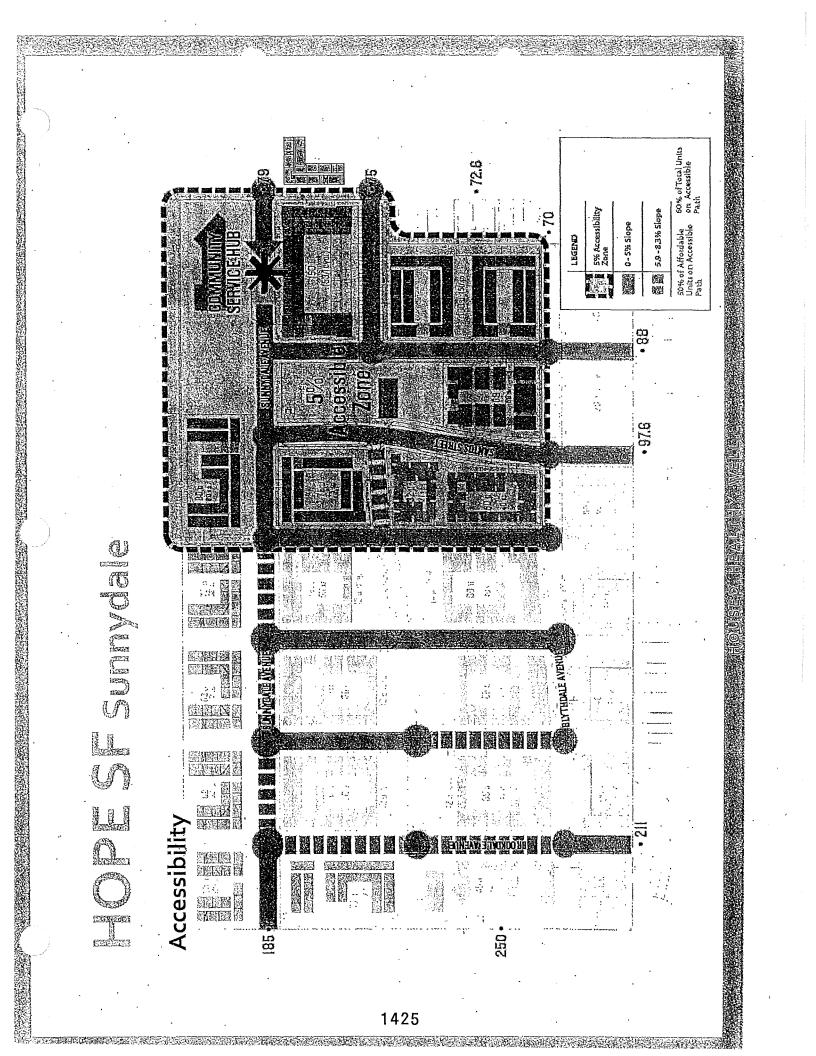
法法律的保持的法律保持



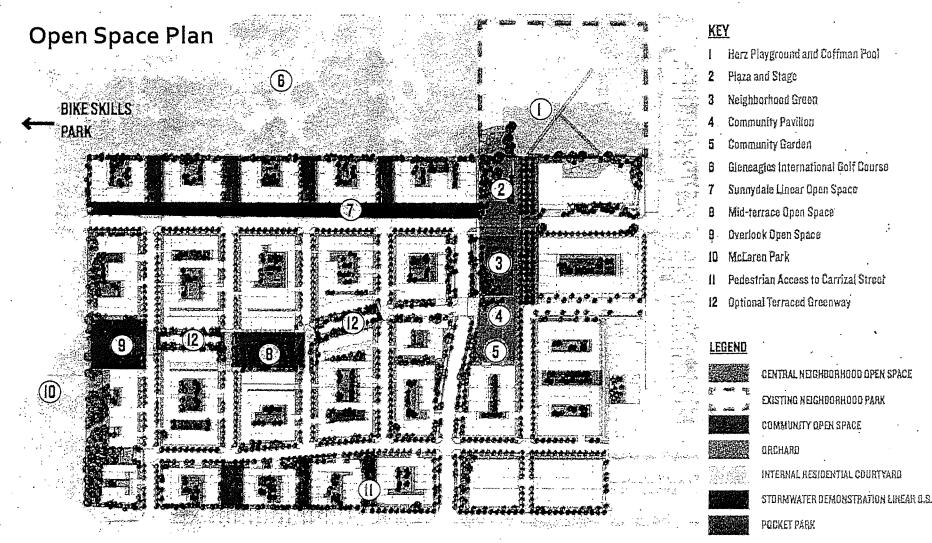
HOPE SF Sunnydale





1424

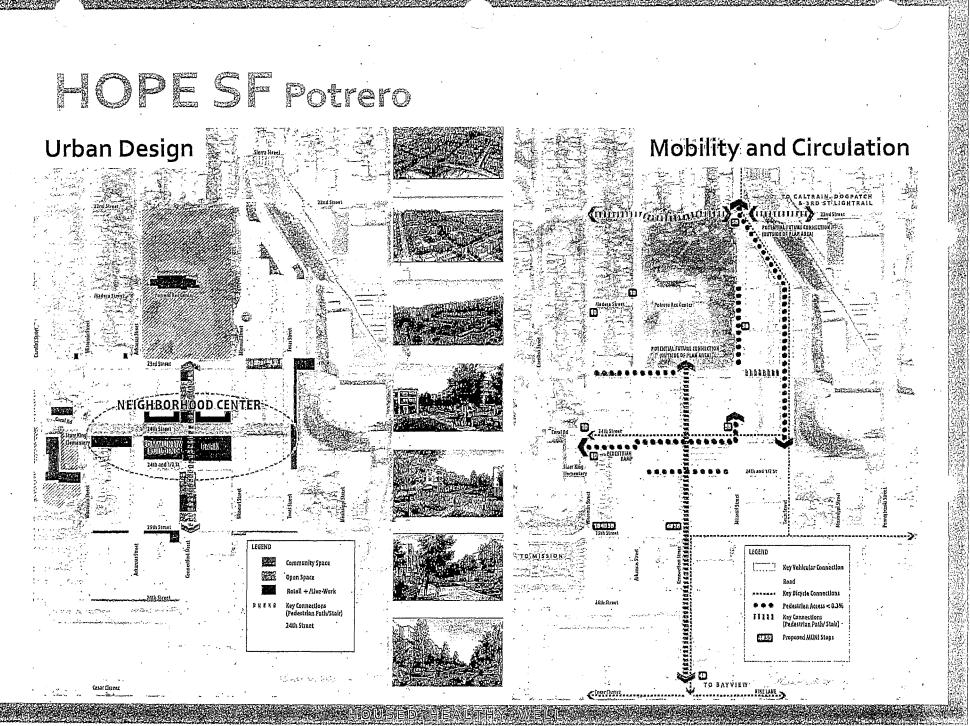


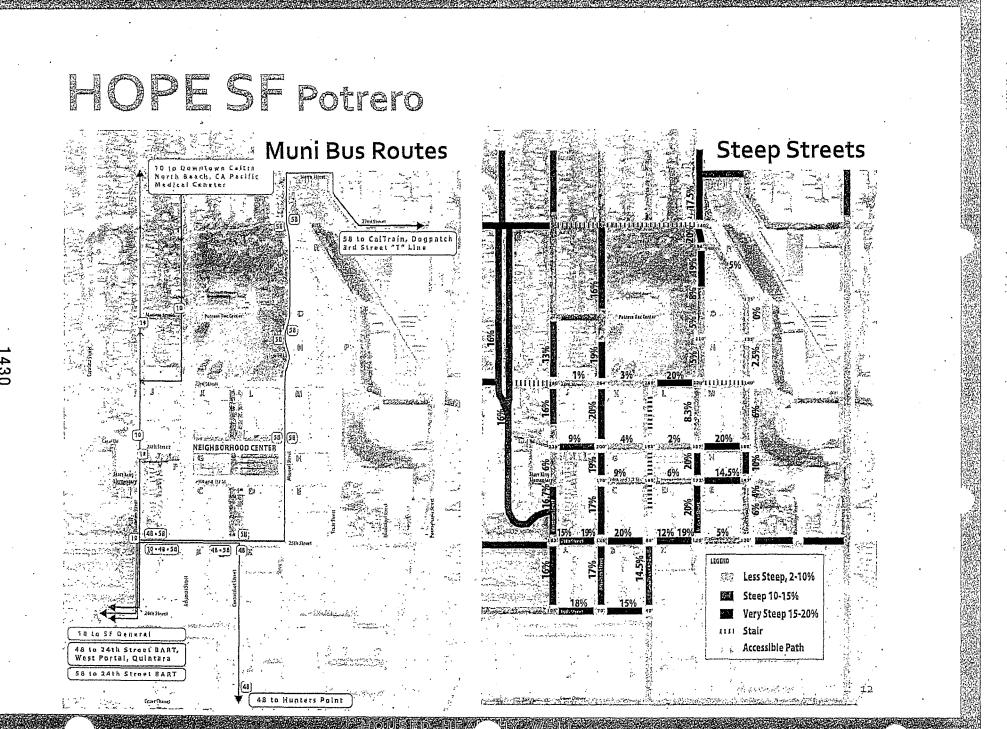
HOPE SF Sunnydale

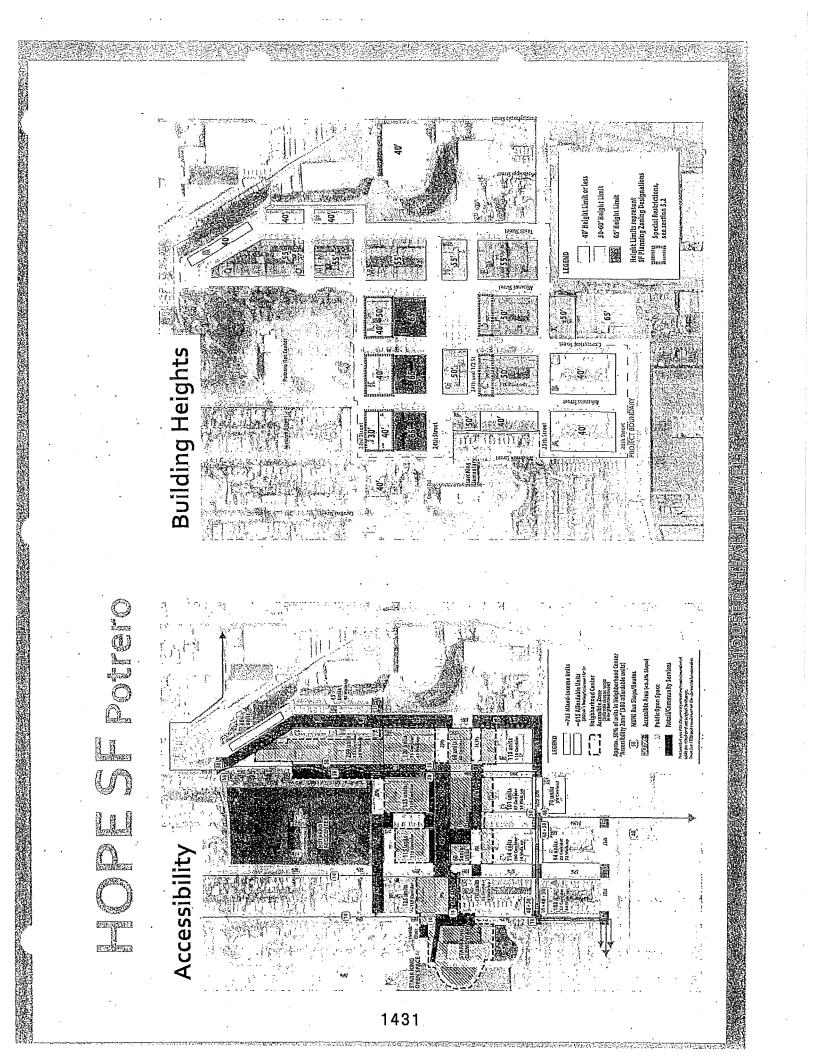












BOARD of SUPERVISORS



City Hall 1 Dr. Carlton B. Goodlett Place, Room 244 San Francisco 94102-4689 Tel. No. 554-5184 Fax No. 554-5163 TDD/TTY No. 554-5227

NOTICE OF PUBLIC HEARING

BOARD OF SUPERVISORS OF THE CITY AND COUNTY OF SAN FRANCISCO

LAND USE AND TRANSPORTATION COMMITTEE

NOTICE IS HEREBY GIVEN THAT the Land Use and Transportation Committee will hold a public hearing to consider the following proposals and said public hearing will be held as follows, at which time all interested parties may attend and be heard:

Date:	Monday,	January	9.	2017
			- ,	

Time: 1:30 p.m.

Location: Legislative Chamber, Room 250, located at City Hall 1 Dr. Carlton B. Goodlett Place, San Francisco, CA

Subject: Sunnydale HOPE SF Affordable Housing Development Project

File No. 161162. Ordinance amending the Planning Code to create the Sunnydale HOPE SF Special Use District to facilitate development of the Sunnydale HOPE SF project by modifying specific requirements related to permitted uses, dwelling unit density, building height and bulk standards, and parking and streetscape matters; adopting findings under the California Environmental Quality Act; making findings of consistency with the General Plan, as proposed for amendment, and the eight priority policies of Planning Code, Section 101.1; and adopting findings of public necessity, convenience, and welfare under Planning Code, Section 302.

File No. 161163. Ordinance amending the Planning Code by amending the Zoning Map Sheets SU-11 and HT-11 in connection with the Sunnydale HOPE SF project; adopting findings under the California Environmental Quality Act; making findings of consistency with the General Plan, as proposed for amendment, and the eight priority policies of Planning Code, Section 101.1; and adopting findings of public necessity, convenience, and welfare under Planning Code, Section 302.

File No. 161309. Ordinance amending the General Plan in connection with the Sunnydale HOPE SF project; adopting findings under the California Environmental Quality Act; making findings of consistency with the General Plan as proposed for amendment, and the eight priority policies of Planning Code, Section 101.1; and adopting findings of public necessity, convenience, and welfare under Planning Code, Section 340.

Land Use and Transportation Co.....ittee Sunnydale HOPE SF Project January 9, 2017 Hearing

In accordance with Administrative Code, Section 67.7-1, persons who are unable to attend the hearing on this matter may submit written comments to the City prior to the time the hearing begins. These comments will be made part of the official public record in this matter, and shall be brought to the attention of the members of the Committee. Written comments should be addressed to Angela Calvillo, Clerk of the Board, City Hall, 1 Dr. Carlton B. Goodlett Place, Room 244, San Francisco, CA 94102. Information relating to this matter is available in the Office of the Clerk of the Board. Agenda information relating to this matter will be available for public review on Friday, Friday, January 6, 2017.

omé

for Angela Calvillo Clerk of the Board

DATED: December 28, 2016 PUBLISHED/MALED/POSTED: December 30, 2016

CALIFORNIA NEWSPAPER SERVICE BUREAU

DAILY JOURNAL CORPORATION

Mailing Address : 915 E FIRST ST, LOS ANGELES, CA 90012 Telephone (800) 788-7840 / Fax (800) 464-2839 Visit us @ www.LegalAdstore.com

Alisa Somera CCSF BD OF SUPERVISORS (OFFICIAL NOTICES) 1 DR CARLTON B GOODLETT PL #244 SAN'FRANCISCO, CA 94102

COPY OF NOTICE

Notice Type: Ad Description

GPN GOVT PUBLIC NOTICE AS - Sunnydale HOPE SF Project

To the right is a copy of the notice you sent to us for publication in the SAN FRANCISCO EXAMINER. Thank you for using our newspaper. Please read this notice carefully and call us with ny corrections. The Proof of Publication will be filed with the County Clerk, if required, and mailed to you after the last date below. Publication date(s) for this notice is (are):

12/30/2016

The charge(s) for this order is as follows. An invoice will be sent after the last date of publication. If you prepaid this order in full, you will not receive an invoice.

0 0 0 0 4 3 1 6

n

1

6

EXM# 2961366

NOTICE OF PUBLIC HEARINGS BOARD OF SUPERVISORS OF THE CITY AND COUNTY OF SAN FRAN. CISCO NOTICE IS HEREBY GIVEN THA' the following Commit-tees will hold public hearings to consider the following proposals related to the SUNNYDALE HOPE SF AFFORDABLE HOUSING DEVELOPMENT PROJECT and said public hearings will be held as follows, at which time all Interested parties may atlend and be heard: LAND USE AND TRANS-PORTATION COMMITTEE MONDAY, JANIARY 9, 2017 - 1:30 PM LEGISLATVE CHAMBER, ROOM 250, CITY HALL 1 DR. CARLTON B, GOODLETT PLACE, SAN FRANCISCO, CA FIE No. 161163, Ordinames amending the Planning Code by annending the Zoning Map Sheets SU-11 and HT-11 in Connection with the Sunnydale HOPE SF project adopling findings under the California Environmental General Plan, as proposed for amendment, and the eight priority policies of Planning Code, Sector eight phone, Section Planning Code, Section 101.1; and adopting findings Juliant adopting findings of public necessity, conven-lence, and welfare under Planning Code, Section 302. File No. 161309, Ordinance amending the General Plan in connection with the Sunnydale HOPE SF project, adopting findings under the California Environmental Quality Act; making findings of consistency with the General Plan as proposed for amandment, and the eight priority policies of Planning. Code, Section the of clion

General Plan as proposed for amendmant, and the eight priority policies of Planning. Code, Section 101.1; and adopting findings of public necessity, conven-ience, and welfare under Planning Code, Section 340. BUDGET AND FINANCE COMMITTEE WEDNESDAY, JANUARY 11, 2017 - 10:00 AM LEGISLATIVE GHAMBER, ROOM 250, CITY HALL 1 DR. CARLTON B. GOODLETT PLACE, SAN FRANCISCO, CA File No. 161164, Ordinance approving a Development Agraement between the City and County of San Fran-clesc, the Housing Authority of the City and County of San Francisco, and Sunnydale Development Co, LLC, for the Stunydale HOPE SF Project at the approximately 50-acre site

located in Visitacion Valley and generally bounded by McLaren Park to the north, Crocker Anazon Park to the west, Hahn Street to the east, and Velasco to the south, confirming the Development Anapped 6 Devel opment Ann emenl's Development Agreements compliance with, or walving certain provisions of, Administrative Code, Chapters 14B, 29, and 56; approving the use of impact fees and exactions for improvements and other community benefits, as set forth in the Development Agreement, and walving any conflicting fee provisions in Planning Code, Article 4; ratifying past actions taken in connection with the Development Agreement; authorizing further actions taken consistent with the Developmental Quality Act; and making findings under the California Environmental Quality Act; and making findings of conformity with the General Plan, and with the eight plotity policies of Planning Code, Section 101.1. In accordance with Adminis-trative Code, Section 67.7-1, persons who are unable to altend the hearings on these matters may submit written comments to the City plor to the lime the hearing's begin. These comments should be made part of the official public record in these matters, and shall be brought to the atenytion of the members of the Committee Written comments should be matters are available in the Office of the Coard, City Hail, 1 Dr. Cation B. Goodlett Place, Room 244, San matters are available in the Office of the Clerk of the Ord, Agenda Information relating to these matters will be available for public review on Friday, Fiday, January 6, 2017. - Angela Calvillo, Clerk of the Board

BOARD of SUPERVISORS



City Hall Dr. Carlton B. Goodlett Place, Room 244 San Francisco 94102-4689 Tel. No. 554-5184 Fax No. 554-5163 TDD/TTY No. 554-5227

November 1, 2016

Lisa Gibson Acting Environmental Review Officer Planning Department 1650 Mission Street, Ste. 400 San Francisco, CA 94103

Dear Ms. Gibson:

On October 25, 2016, Supervisor Cohen introduced the following proposed legislations:

File No. 161162

Ordinance amending the Planning Code to create the Sunnydale HOPE SF Special Use District to facilitate development of the Sunnydale HOPE SF project by modifying specific requirements related to permitted uses, dwelling unit density, building height and bulk standards, and parking and streetscape matters; adopting findings under the California Environmental Quality Act; making findings of consistency with the General Plan, as proposed for amendment, and the eight priority policies of Planning Code, Section 101.1; and adopting findings of public necessity, convenience, and welfare under Planning Code, Section 302.

File No. 161163

Ordinance amending the Planning Code by amending the Zoning Map Sheets SU-11 and HT-11 in connection with the Sunnydale HOPE SF project; adopting findings under the California Environmental Quality Act; making findings of consistency with the General Plan, as proposed for amendment, and the eight priority policies of Planning Code, Section 101.1; and adopting findings of public necessity, convenience, and welfare under Planning Code, Section 302.

File No. 161164

Ordinance approving a Development Agreement between the City and County of San Francisco, the Housing Authority of the City and County of San Francisco, and Sunnydale Development Co., LLC, for the Sunnydale 1435 HOPE SF Project at the approximately 50-acre site located in Visitacion Valley and generally bounded by McLaren Park to the north, Crocker Amazon Park to the west, Hahn Street to the east, and Velasco to the south; confirming the Development Agreement's compliance with, or waiving certain provisions of, Administrative Code, Chapters 14B, 29, and 56; approving the use of impact fees and exactions for improvements and other community benefits, as set forth in the Development Agreement, and waiving any conflicting fee provisions in Planning Code, Article 4; ratifying past actions taken in connection with the Development Agreement; authorizing further actions taken consistent with the Ordinance; making findings under the California Environmental Quality Act; and making findings of conformity with the General Plan, and with the eight priority policies of Planning Code, Section 101.1.

These legislations are being transmitted to you for environmental review.

Angela Calvillo, Clerk of the Board on By: Alisa Somera, Legislative Deputy Director Land Use and Transportation Committee

Attachment

c: Joy Navarrete, Environmental Planning Jeanie Poling, Environmental Planning

BOARD of SUPERVISORS



City Hall 1 Dr. Carlton B. Goodlett Place, Room 244 San Francisco 94102-4689 Tel. No. 554-5184 Fax No. 554-5163 TDD/TTY No. 554-5227

November 1, 2016

Planning Commission Attn: Jonas Ionin 1650 Mission Street, Ste. 400 San Francisco, CA 94103

Dear Commissioners:

On October 25, 2016, Supervisor Cohen introduced the following legislations:

File No. 161162

Ordinance amending the Planning Code to create the Sunnydale HOPE SF Special Use District to facilitate development of the Sunnydale HOPE SF project by modifying specific requirements related to permitted uses, dwelling unit density, building height and bulk standards, and parking and streetscape matters; adopting findings under the California Environmental Quality Act; making findings of consistency with the General Plan, as proposed for amendment, and the eight priority policies of Planning Code, Section 101.1; and adopting findings of public necessity, convenience, and welfare under Planning Code, Section 302.

File No. 161163

Ordinance amending the Planning Code by amending the Zoning Map Sheets SU-11 and HT-11 in connection with the Sunnydale HOPE SF project; adopting findings under the California Environmental Quality Act; making findings of consistency with the General Plan, as proposed for amendment, and the eight priority policies of Planning Code, Section 101.1; and adopting findings of public necessity, convenience, and welfare under Planning Code, Section 302.

File No. 161164

Ordinance approving a Development Agreement between the City and County of San Francisco, the Housing Authority of the City and County of San Francisco, and Sunnydale Development Co., LLC, for the Sunnydale HOPE SF Project at the approximately 50-acre site located in Visitacion Valley and generally bounded by McLaren Park to the north. Crocker Amazon Park to the west. Hahn Street to the east, and Velasco to the south: confirming the Development Agreement's compliance with, or waiving certain provisions of, Administrative Code, Chapters 14B, 29, and 56; approving the use of impact fees and exactions for improvements and other community benefits, as set forth in the Development Agreement, and waiving any conflicting fee provisions in Planning Code, Article 4; ratifying past actions taken in connection with the Development Agreement: authorizing further actions taken consistent with the Ordinance; making findings under the California Environmental Quality Act; and making findings of conformity with the General Plan, and with the eight priority policies of Planning Code, Section 101.1.

The proposed ordinances are being transmitted pursuant to Planning Code, Section 302(b), for public hearing and recommendation. The ordinances are pending before the Land Use and Transportation Committee and will be scheduled for hearings upon receipt of your responses.

1438

Angela Calvillo, Clerk of the Board By: Alisa Somera, Legislative Deputy Director

Land Use and Transportation Committee

John Rahaim, Director of Planning Aaron Starr, Acting Manager of Legislative Affairs Scott Sanchez, Zoning Administrator Lisa Gibson, Acting Environmental Review Officer AnMarie Rodgers, Senior Policy Advisor Jeanie Poling, Environmental Planning Joy Navarrete, Environmental Planning

C:



City Hall 1 Dr. Carlton B. Goodlett Place, Room 244 San Francisco 94102-4689 Tel. No. 554-5184 Fax No. 554-5163 TDD/TTY No. 554-5227

MEMORANDUM

TO:

Barbara Smith, Acting Executive Director, Housing Authority Olson Lee, Director, Mayor's Office of Housing and Community Development

Todd Rufo, Director, Office of Economic and Workforce Development Tom Hui, Director, Department of Building Inspection

FROM: Alisa Somera, Legislative Deputy Director Land Use and Transportation Committee

DATE: November 1, 2016

BOARD of SUPERVISORS

SUBJECT: LEGISLATION INTRODUCED

The Board of Supervisors' Land Use and Transportation Committee has received the following proposed legislations, introduced by Supervisor Cohen on October 25, 2016:

File No. 161162

Ordinance amending the Planning Code to create the Sunnydale HOPE SF Special Use District to facilitate development of the Sunnydale HOPE SF project by modifying specific requirements related to permitted uses, dwelling unit density, building height and bulk standards, and parking and streetscape matters; adopting findings under the California Environmental Quality Act; making findings of consistency with the General Plan, as proposed for amendment, and the eight priority policies of Planning Code, Section 101.1; and adopting findings of public necessity, convenience, and welfare under Planning Code, Section 302.

File No. 161163

Ordinance amending the Planning Code by amending the Zoning Map Sheets SU-11 and HT-11 in connection with the Sunnydale HOPE SF project; adopting findings under the California Environmental Quality Act; making findings of consistency with the General Plan, as proposed for amendment, and the eight priority policies of Planning Code, Section 101.1; and adopting findings of public necessity, convenience, and welfare under Planning Code, Section 302.

File No. 161164

Ordinance approving a Development Agreement between the City and County of San Francisco, the Housing Authority of the City and County of San Francisco, and Sunnydale Development Co., LLC, for the Sunnydale HOPE SF Project at the approximately 50-acre site located in Visitacion Valley and generally bounded by McLaren Park to the north, Crocker Amazon Park to the west. Hahn Street to the east, and Velasco to the south; confirming the Development Agreement's compliance with, or waiving certain provisions of, Administrative Code, Chapters 14B, 29, and 56; approving the use of impact fees and exactions for improvements and other community benefits, as set forth in the Development Agreement, and waiving any conflicting fee provisions in Planning Code. Article 4: ratifying past actions taken in connection with the Development Agreement; authorizing further actions taken consistent with the Ordinance; making findings under the California Environmental Quality Act; and making findings of conformity with the General Plan, and with the eight priority policies of Planning Code, Section 101.1.

If you have comments or reports to be included with the files, please forward them to me at the Board of Supervisors, City Hall, Room 244, 1 Dr. Carlton B. Goodlett Place, San Francisco, CA 94102 or by email at: <u>alisa.somera@sfgov.org</u>.

c: Andrea Agho, Housing Authority

Velma Navarro, Housing Authority

Linda Martin-Mason, Housing Authority

Eugene Flannery, Mayor's Office of Housing and Community Development Sophie Hayward, Mayor's Office of Housing and Community Development Ken Rich, Office of Economic and Workforce Development Lisa Pagan, Office of Economic and Workforce Development William Strawn, Department of Building Inspection Carolyn Jayin, Department of Building Inspection

Print Form
Introduction Form By a Member of the Board of Supervisors or the Mayor
I hereby submit the following item for introduction (select only one):
1. For reference to Committee. (An Ordinance, Resolution, Motion, or Charter Amendment)
2. Request for next printed agenda Without Reference to Committee.
3. Request for hearing on a subject matter at Committee.
4. Request for letter beginning "Supervisor inquires"
5. City Attorney request.
6. Call File No. from Committee.
7. Budget Analyst request (attach written motion).
8. Substitute Legislation File No.
9. Reactivate File No.
10. Question(s) submitted for Mayoral Appearance before the BOS on
 A case check the appropriate boxes. The proposed legislation should be forwarded to the following: Small Business Commission Planning Commission Building Inspection Commission Note: For the Imperative Agenda (a resolution not on the printed agenda), use a Imperative Form.
Sponsor(s):
Cohen
Subject:
zoning Map Amendments - Hope SF sunnydale
The text is listed below or attached:
Attachted Signature of Sponsoring Supervisor:
For Clerk's Use Only: