REPORT TO THE BOARD OF SUPERVISORS ON THE AMENDMENTS TO THE HUNTERS POINT SHIPYARD REDEVELOPMENT PLAN AND THE BAYVIEW HUNTERS POINT REDEVELOPMENT PLAN

(AS UPDATED BY INCLUSION OF THE PLANNING DEPARTMENT'S FINDING OF GENERAL PLAN CONFORMITY, ATTACHED AS EXHIBIT B)

Prepared by:

The Office of Community Investment and Infrastructure, as the Successor Agency to the San Francisco Redevelopment Agency

April 4, 2017, as updated May 11, 2017

REPORT TO THE BOARD OF SUPERVISORS ON THE AMENDMENTS TO THE HUNTERS POINT SHIPYARD REDEVELOPMENT PLAN AND THE BAYVIEW HUNTERS POINT REDEVELOPMENT PLAN

INTRODUCTION

The Successor Agency to the Redevelopment Agency of the City and County of San Francisco, commonly known as the Office of Community Investment and Infrastructure ("Successor Agency" or "OCII"), has prepared this report ("Report") to the Board of Supervisors of the City and County of San Francisco ("Board of Supervisors") on the conforming amendments ("Plan Amendments") to the Hunters Point Shipyard Redevelopment Plan ("HPS Plan") and the Bayview Hunters Point Redevelopment Plan ("BVHP Plan") (collectively "Redevelopment Plans").

The Plan Amendments make conforming amendments to the Redevelopment Plans to reflect passage of Proposition O, the Hunters Point Shipyard/Candlestick Point Jobs Stimulus Proposition ("Proposition O"), which was approved by voters on November 8, 2016. Proposition O exempts the Candlestick Point and Hunters Point Shipyard Phase 2 Project (the "Project") from the office development limitations established by Proposition M, originally enacted by voters in 1986 and implemented by Planning Code Sections 320-325. The Plan Amendments implement Proposition O, which exempts only Zone 1 of the Bayview Hunters Point Shipyard Redevelopment Project Area ("BVHP Project Area") and Phase 2 of the Hunters Point Shipyard Redevelopment controls of Planning Code Sections 320-325 (Proposition M). The Plan Amendments do not change the land use controls under the Redevelopment Plans and do not alter the permitted square footage of office development under the Redevelopment Plans.

This Report is prepared pursuant to Section 33457.1 of the California Community Redevelopment Law, Health and Safety Code Sections 33000 *et seq.*, ("CRL"), which delineates the information that the Successor Agency must provide to the Board of Supervisors for its consideration of amendments to a redevelopment plan. Section 33457.1 provides as follows:

"To the extent warranted by a proposed amendment to a redevelopment plan, (1) the ordinance adopting an amendment to a redevelopment plan shall contain the findings required by Section 33367 and (2) the reports and information required by Section 33352 shall be prepared and made available to the public prior to the hearing on such amendment."

Because the scope of the Plan Amendments is minor and technical in nature—conforming the Redevelopment Plans to reflect passage of Proposition O with no changes to allowable land uses or any Project elements—the contents of the Report to the Board are limited, consistent with the

CRL, to the following: the reason for the Plan Amendments; description of the amendments will improve or alleviate blight: proposed method of financing/economic feasibility; the Planning Department's determination regarding conformity of the Plan Amendments to the General Plan (to be incorporated upon receipt); the report on the environmental review required by Section 21151 of the Public Resources Code; and the neighborhood impact report.

DESCRIPTION OF THE PLAN AMENDMENTS

Background

The Board of Supervisors adopted the HPS Plan on July 14, 1997 by Ordinance No. 285-97 and amended the HPS Plan on August 3, 2010 by Ordinance No. 211-10. On May 23, 2006, the Board of Supervisors amended the BVHP Plan by Ordinance No. 113-06 and on August 3, 2010 by Ordinance No. 210-10. The Redevelopment Plans establish the land use controls for the HPS Project Area and the BVHP Project Area. Maps delineating Candlestick Point and Hunters Point Shipyard Phase 2 are attached as Exhibit A.

The Redevelopment Plans already authorize the development of office, and research and development ("R&D") uses within the Project Areas. Specifically, the HPS Project Area is divided into Phase 1 and Phase 2 subareas and consists of several land use districts. Phase 2 is intended to be developed with a mix of uses including neighborhood-serving retail, businesses, office and residential uses. Section D of the HPS Plan provides that "The only sections of the Planning Code that shall apply, pursuant to the provisions of this Plan are Sections 101.1, 295, 314, and 320-325, as such sections are in effect as of the 2010 Plan Amendment Date." Section II.D.5 of the HPS Plan describes application of the office development limitations under Planning Code Sections 320-325 (Proposition M) to office development in the HPS Project Area.

The BVHP Project Area consists of two subareas: Zone 1 (also known as Candlestick Point) and Zone 2. Zone 1 consists of three land use districts and is intended to be developed with a mix of uses, including, residential, retail, parks and open space, and office uses. Section 4.3 of the BVHP Plan provides that "The only sections of the Planning Code that shall apply within Zone 1, pursuant to the provisions of this Redevelopment Plan are Sections 101.1, 295, 314, and 320-325, as such sections are in effect as of the 2010 Plan Amendment Date." Section 4.3.16 of the BVHP Plan describes application of the office development limitations under Planning Code Sections 320-325 to office development in Zone 1.

On November 8, 2016, San Francisco voters enacted Proposition O, exempting Zone 1 of the BVHP Project Area and Phase 2 of the HPS Project Area from the office development limitations of Planning Code Sections 320-325. The Redevelopment Plans currently still include references to Planning Code Section 320-325 as these code sections were not deleted by passage of Proposition O since local ballot measures may not amend redevelopment plans.

Purpose of the Plan Amendments

The conforming Plan Amendments would amend the Redevelopment Plans to achieve consistency with Proposition O, providing that Zone 1 of the BVHP Project Area and Phase 2 of the HPS Project Area shall not be subject to the office development limitation set forth in

Planning Code Sections 320-325 (Proposition M). Specifically, the Plan Amendments specify that Planning Code Section 324.1, which was added by Proposition O in 2016 and contains the exemption from the office limitations of Sections 320-325, shall apply to Zone 1 of the BVHP and Phase 2 of the HPS Project Area as of the effective date of the Plan Amendments. These limits, depending on the pace of growth elsewhere in the City over time, could affect the timing of delivery of office development within the Project. The Plan Amendments will help achieve the Redevelopment Plans' economic goals and objectives by ensuring that the pace of jobgenerating office development is not interrupted by the office development limitations and the job opportunities and the associated economic and community benefits of the HPS/CP Project can be delivered in a timely manner.

The Plan Amendments will help ensure a reasonable pace of development for the Project that will foster employment and other economic and community benefits as the Project progresses. The Plan Amendments, which only affect the timing of office development, allows the permitted office uses to proceed at a predictable and reliable pace without interruption by the office development limitations. The Plan Amendments increases benefits to the community by continuing the anticipated pace of construction of affordable housing, and providing for the efficient delivery of jobs, parks, open spaces, and community facilities that will serve the community. Further, the timely implementation of the permitted office uses as part of the Redevelopment Plans will facilitate the redevelopment and economic reuse of the Project Areas and correct environmental deficiencies within the Project Areas.

The Plan Amendments do not change the allowable land uses, land use controls, or the amount of permitted office development in the Redevelopment Plans. Rather, as further discussed in this Report, the Plan Amendments will help advance the delivery of jobs and community benefits by allowing development of the Project to proceed at a reasonable pace.

SCOPE OF THE REPORT

In accordance with Section 33457.1 of the CRL, this Report contains only the information required by Section 33352 of the CRL that is warranted by the Plan Amendments. Because the Plan Amendments, as described above, are minor and technical, and are limited to conforming the Redevelopment Plans to Proposition O's exemption of Zone 1 of the BVHP Project Area and Phase 2 of the HPS Project Area from the office development controls of Planning Code Sections 320-325, the contents of this Report are limited to the following:

- Reason for the Plan Amendments (subsection (a) of Section 33352 of the CRL);
- Description of how the Plan Amendments will improve or alleviate blighting conditions (subsection (b) of Section 33352 of the CRL);
- The proposed method of financing the redevelopment of the Project Area as applicable to the Plan Amendments (subsection (e) of Section 33352 of the CRL);
- The Planning Department's determination regarding conformity of the Plan Amendments to the General Plan, as required by Section 4.105 of the San Francisco Charter;

- The report on the environmental review required by Section 21151 of the Public Resources Code as applicable to the Plan Amendments (subsection (k) of Section 33352 of the CRL); and
- The neighborhood impact report (subsection (m) of Section 33352 of the CRL).

Other information that Section 33352 requires to support a new redevelopment plan is not necessary for the conforming Plan Amendments because of their minor and limited scope.

In approving the HPS Plan in 1997 and amending it in 2010, and amending the BVHP Plan in 2006 and 2010, the Board of Supervisors relied on information about the conditions of physical and economic blight within the Project Areas, the need for tax increment financing to carry out redevelopment in the Project Areas, and other factors justifying the establishment and amendment of the Project Areas. The Plan Amendments do not alter the Project Areas' boundaries, change financing limits, or extend the duration of the Redevelopment Plans. Moreover, the Plan Amendments do not change the allowable land uses, land use controls, or the amount of permitted office development in the Redevelopment Plans. The Plan Amendments do not alter the blight and financial determinations made at the time the Project Areas were originally adopted, but rather, provide an effective approach for alleviating blight and promoting the financial feasibility of the Redevelopment Plans.

The Plan Amendments do not contemplate changes in the specific goals, objectives or expenditures of OCII for the Project Areas.

REASON FOR THE PLAN AMENDMENTS

The purpose of the Plan Amendments is to implement Proposition O, which San Francisco voters passed on November 8, 2016, thereby exempting Zone 1 of the BVHP Project Area and Phase 2 of the HPS Project Area from the office development controls of Planning Code Sections 320-325 (Proposition M). The following objectives and goals, as described in Section II of the BVHP Plan and Section 1.2 of the HPS Plan, would be further advanced by the adoption of the Plan Amendments:

- A. Encourage land uses that will foster employment, business, and entrepreneurial opportunities. BVHP Plan, Section II.
- B. Provide for the development of economically vibrant and environmentally sound districts for mixed use, including cultural, educational and arts activities, research, industrial, and training. BVHP Plan, Section II.C. Encourage participation of area residents in the economic development that will occur. HPS Plan, Section 1.2.
- D. Eliminate blighting influences and correcting environmental deficiencies within the Project Area, including, abnormally high vacancies, abandoned, deteriorated and dilapidated buildings, incompatible land uses, depreciated or stagnant property values, and inadequate or deteriorated public improvements, facilities, and utilities. HPS Plan, Section 1.2.
- E. Remove structurally substandard buildings, removing impediments to land development. HPS Plan, Section 1.2.

F. Provide public parks, open space, and other community facilities. BVHP Plan, Section II.

DESCRIPTION OF HOW THE AMENDMENT WILL IMPROVE OR ALLEVIATE BLIGHT

As described in the HPS Plan, the Zone 2 of the HPS Project Area is characterized by conditions of blight. Physical conditions make buildings unsafe to live or work in and the HPS Project Area remains largely vacant and undeveloped. Similarly, the existing conditions of Zone 1 of the BVHP Area contains a mixture of vacant lands, surface parking lots, under-utilized park lands, and blighted industrial properties. The BVHP Project Area is served by inadequate public infrastructure and deficient public facilities, which have a detrimental effect on the neighborhoods within and around Zone 1 of the BVHP Project Area.

The Plan Amendments will alleviate the adverse physical and economic conditions in the Project Areas by ensuring an efficient and reliable pace of development for the substantial jobgenerating uses within the Project Areas (i.e. the office and research and development uses), strengthening the achievement of a coordinated mixed-use development plan, and improving the economic base of the Project Areas by establishing retail and other commercial functions in the Project Areas communities. In addition, the Plan Amendments will help eliminate blight as the timely implementation of the permitted office uses will improve or alleviate the physical and economic conditions of blight by allowing for a diversity of land uses, including office, residential and large open spaces and parks.

PROPOSED METHOD OF FINANCING / ECONOMIC FEASIBILITY OF AMENDMENT

The Plan Amendments do not propose any new capital expenditures by OCII, involve any new indebtedness or financial obligation of OCII, or change OCII's overall method of financing the redevelopment of the Project Areas. Instead, the Plan Amendments do not change the reliance on private enterprise to finance the Project. OCII will continue, however, to use tax increment financing and funds from all other available sources to carry out its enforceable obligations to pay for the costs of public infrastructure in the Project Areas. The Plan Amendments are expected to accelerate the pace of development which would generate more property taxes and consequently more tax increments than the existing, undeveloped conditions.

REPORT OF THE PLANNING DEPARTMENT

Neither the CRL nor local law requires formal Planning Commission review for redevelopment plan amendments that are consistent with the General Plan. Cal. Health & Safety Code § 33453; San Francisco Administrative Code § 2A.53 (e). The former Redevelopment Agency of the City and County of San Francisco ("Former Agency") entered into a Planning Cooperation Agreement, dated June 3, 2010 for reference purposes, with the Planning Department to define the roles of the parties in the implementation of the Project and to ensure that development of the Project is in accordance with the Redevelopment Plans. Section 5.6 of the Planning Cooperation Agreement specifically provides that: "[i]n connection with the certification of the Project EIR, the adoption of the Mitigation Measures and approval of the Design for Development, the Planning Commission made General Plan findings as required by the City's Charter that the Project, as a whole and in its entirety, is consistent with the General Plan and the Planning Principles set forth in Section 101.1 of the Planning Code...This General Plan Consistency Finding is intended to support all future approvals by the City, including the Planning Commission or the Department, that are consistent with the Redevelopments and the Design for Development."

The Planning Commission's prior General Plan Consistency Findings, made by Resolution No. 18101 (June 3, 2010), found the Project, on balance, in compliance with the General Plan and Planning Code Section 101.1. On April 5, 2017, the Planning Department determined that the Plan Amendments would not change these findings and therefore, are in conformity with the General Plan and consistent with Planning Code Section 101.1. The April 5, 2017 findings and Planning Commission Motion 18101, June 3, 2010, are attached as Exhibit B.

ENVIRONMENTAL REVIEW

On June 3, 2010, the Commission of the former Redevelopment Agency of the City and County of San Francisco ("Redevelopment Commission") by Resolution No. 58-2010 and the Planning Commission by Motion No. 18096, acting as co-lead agencies, certified the Final Environmental Impact Report ("FEIR") under the California Environmental Quality Act ("CEQA") for the Project. On July 14, 2010, the Board of Supervisors affirmed the Planning Commission's certification of the FEIR by Resolution No. 347-10 and that various actions related to the Project complied with CEQA. Subsequent to the certification of the FEIR, OCII and the Planning Commission prepared Addenda 1 through 4 to the FEIR analyzing certain Project modifications.

With assistance from the Planning Department, OCII has reviewed the EIR and the Plan Amendments and determined that development resulting from the Plan Amendments require no additional environmental review pursuant to State CEQA Guidelines Sections 15180, 15168, 15162, and 15163. All environmental effects of the Plan Amendments have been considered and analyzed in the prior environmental EIR and Addenda Nos. 1 through 4.

NEIGHBORHOOD IMPACT REPORT

The Plan Amendments do not impact or alter the Project's commitment to provide affordable housing. The Redevelopment Plans provide for the development of 10,500 residential units, approximately one-third which will be offered at below market rates. The process and requirements for the development of approximately 10,500 homes on the Project Site is designed to provide new housing opportunities for households of diverse income, ages, lifestyles and family size. OCII will promote the development of a wide variety of affordable housing including mixed-use development, development of new rental and ownership units and development and rehabilitation of existing rental and ownership units, infill development, and an array of senior housing possibilities. The housing opportunities within the Project Areas address the demand for housing suitable for families, seniors, young adults, and others with special needs. The amount and timing of this development is dependent on the amount and pace of the overall development in the Project.

The Plan Amendments do not change the number of residential units or the amount of affordable housing to be provided. Currently, a portion of the affordable housing project is underway in the Alice Griffith Neighborhood located in Zone 1 of the BVHP Project Area and the completion of 60-unit affordable rental development on Block 49 in the HPS Project Area. The Plan Amendments will not affect the provision of affordable housing in the Project Areas. Moreover, the Plan Amendments will not cause the destruction or removal of housing units from the low-and moderate-income housing market and no persons will be displaced, temporarily or permanently, from dwelling units as a result of the Plan Amendments.

As required under the BVHP Plan, OCII has implemented an Affordable Housing Program that is consistent with the City's Consolidated Housing Plan and the General Plan. Under the CRL, at least 15 percent of all new and substantially rehabilitated dwelling units developed within the BVHP Project Area by private or public entities other than OCII must be available at affordable housing cost to, and occupied by persons and families of extremely low, very low, low, or moderate income. The below market rate housing requirements of the Project exceed those required under the CRL and the City's affordable inclusionary housing laws. The BVHP Plan and HPS Plan require OCII to provide replacement housing, within four (4) years, when dwelling units for low or moderate income persons or families are destroyed or removed. The Plan Amendments do not alter the existing affordable housing obligations currently articulated under the Redevelopment Plans.

The means of financing the low- and moderate-income housing units are tax increment financing, revenue from the sales of public properties within the Project Areas, and development fees. The Plan Amendments do not change OCII's tax increment financing committed to affordable housing.

Exhibit A

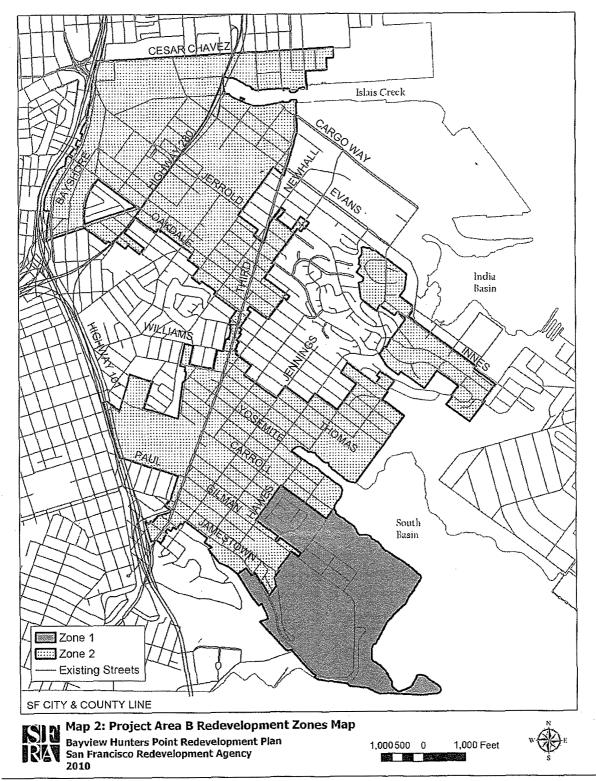
Map 2: Project Area B Redevelopment Zones, Bayview Hunters Point Redevelopment Plan

(delineating Zone 1, Candlestick Point)

Map 2: Land Use Districts Map, Hunters Point Shipyard Redevelopment Plan

(delineating Hunters Point Shipyard Phase 2)





Bayview Hunters Point Redevelopment Plan August 3, 2010 Project Area B Redevelopment Zones

Map 2: Land Use Districts Map

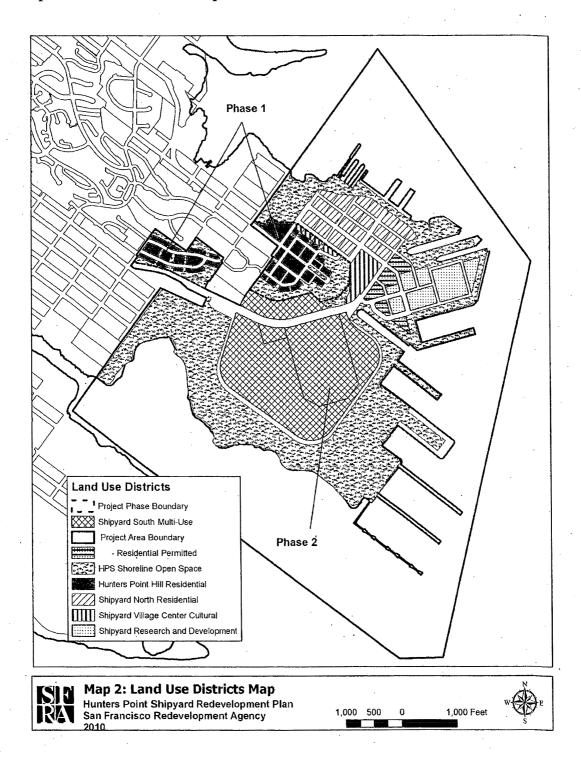


Exhibit B

Planning Department Finding of Conformity, April 5, 2017 (with Attachment D: Planning Commission Motion 18101, June 3, 2010)



SAN FRANCISCO PLANNING DEPARTMENT

General Plan Referral

1650 Mission St.

Suite 400 San Francisco,

		. CA 94103-2479
Date:	April 5, 2017	Reception:
Case No.	2017-003875GPR	415.558.6378
	Hunters Point Shipyard Redevelopment Plan and the	Fax:
	Bayview Hunters Point Redevelopment Plan	415.558.6409
Block/Lot No.:	See Attachments A and B, Maps of the Redevelopment Plan Areas	Planning Information: 415.558.6377
Project Applicant	Nadia Sesay, Interim Executive Director Office of Community Investment and Infrastructure One South Van Ness Avenue, Fifth Floor San Francisco, CA 94103 (415) 574-2415	
Project Agent	Marie Munson Senior Development Specialist Office of Community Investment and Infrastructure One South Van Ness Avenue, Fifth Floor San Francisco, CA 94103 (415) 574-2415	
Staff Contact:	Mat Snyder – (415) 575-6891 <u>mathew.snyder@sfgov.org</u>	
Recommendation:	Finding the project, on balance, is in conformity with the General Plan.	
Recommended By:	John Ranalm, Director of Planning	

PROJECT DESCRIPTION

The project proposes amendments ("Plan Amendments") to the Hunters Point Shipyard Redevelopment Plan ("HPS Plan") and the Bayview Hunters Point Redevelopment Plan ("BVHP Plan") (collectively, the "Redevelopment Plans") to implement Proposition O, passed by San Francisco voters on November 8, 2016, which exempts Zone 1 of the Bayview Hunters Point Redevelopment Project Area ("BVHP Project Area") and Phase 2 of the Hunters Point Shipyard Redevelopment Project Area ("HPS Project Area") (refer to the attached map) from the office development limitations of Planning Code Sections 320-325 originally enacted by voters in 1986 (Proposition M). The purpose of the amendments is to reflect passage of Proposition O, which established that Planning Code Sections 320-325 (Proposition M) does not apply to office development within Zone 1 of the BVHP Project Area and Phase 2 of the HPS Project Area. The Plan Amendments make no changes to the allowable land uses or the amount of permitted office development in the Redevelopment Plans. The actual text of the amendments are attached as Attachment C.

ENVIRONMENTAL REVIEW

On April 3, 2017, the Environmental Planning division of the Department determined the project is not defined as a project under CEQA Guidelines Sections 15060(c) and 15378 because it does not result in a physical change in the environment (Case No. 2017-003875GPR).

GENERAL PLAN COMPLIANCE AND BASIS FOR RECOMMENDATION

As noted above, the proposed amendments are to implement Proposition O, and does not contemplate any physical changes to the buildout of Zone 1 of the BVHP Plan Area and HPS Plan Area, as outlined in the current Redevelopment Plans and respective implementing documents, including but not limited to the Design for Development documents, Open Space Plan, Transportation Plan and Sustainability Strategy.

On June 3, 2010, the Planning Commission adopted master General Plan and Planning Code Section 101.1 Findings that found the development projects at Zone 1 of the BVHP Redevelopment Plan (aka Candlestsick Point) and the HPS Redevelopment Plan Areas, on balance, in compliance with the General Plan and Planning Code Section 101.1. (Planning Commission Motion No. 18101) The proposed amendments do not change these development projects and would not change these findings and therefore, are also consistent with the General Plan and Planning Code Section 101.1 Motion 18101 and the Master General Plan findings are attached as reference.

Attachments

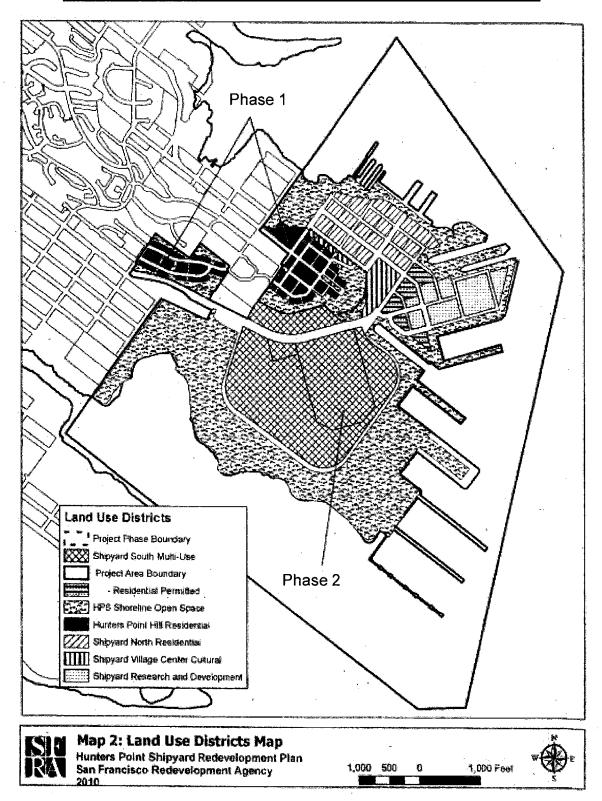
- A: Map of the Bayview Hunters Point Redevelopment Plan Area (including Zone 1)
- B: Map of the Hunters Point Shipyard Redevelopment Plan Area
- C: Conforming Amendment to the HPS and BVHP Redevelopment Plans to Conform with Proposition O
- D: Planning Commission Motion 18101 and attached Master General Plan Findings

RECOMMENDATION:Finding the Project, on balance, in-conformity
with the General Plan

ATTACHMENT A

Map of Project Phase Boundaries Hunters Point Shipyard Project Area

Map excerpted from Hunters Point Shipyard Redevelopment Plan, August 3, 2010: Map 2: Land Use District Maps



Map 2: Phase 2, Hunters Point Shipyard Redevelopment Project Area

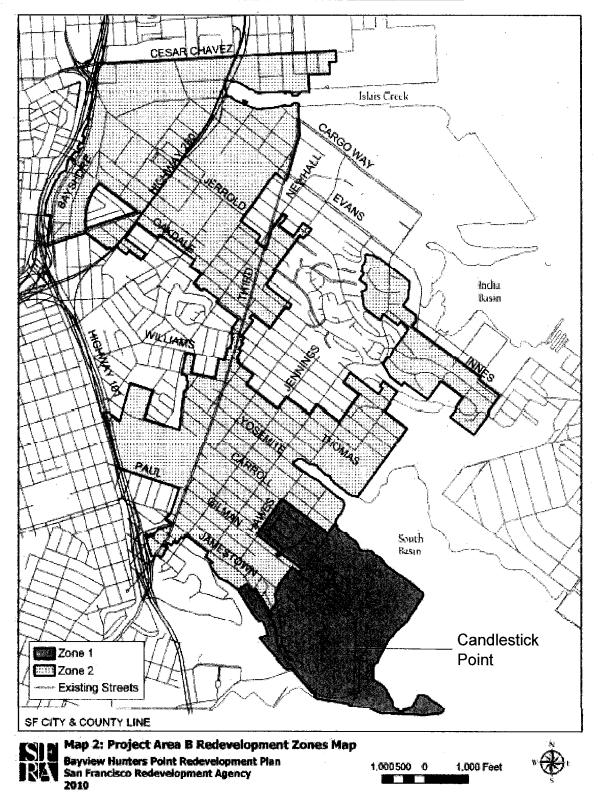
Hunters Point Shipyard Redevelopment Plan

March 21, 2017

Attachment B

Map of Candlestick Point (Zone 1) Bayview Hunters Point Project Area

Excerpted from Bayview Hunters Point Redevelopment Plan, August 3, 2010: Map 2 – Project Area B Redevelopment Zones



MAP 2 – Project Area B Redevelopment Zones

Bayview Hunters Point Redevelopment Plan March 21, 2017 Project Area B Redevelopment Zones

Attachment C

CONFORMING AMENDMENTS TO HPS AND BVHP REDEVELOPMENT PLANS TO CONFORM WITH PROPOSITION O

A. <u>Conforming Amendments to Hunters Point Shipyard Redevelopment Plan</u>

The following proposed amendments would conform the following provisions of the HPS Redevelopment Plan with Proposition O. Strikethrough is used to represent proposed deletions to language in the HPS Redevelopment Plan. <u>Underlined</u> text represents proposed additions or modifications to the existing language in the HPS Redevelopment Plan.

Proposed Amendment #1. The preface to the HPS Redevelopment Plan shall be amended as follows:

This Redevelopment Plan (this **"Plan"**) for the Hunters Point Shipyard Redevelopment Project Area (the **"Project Area"**) consists of the following text, maps and attachments: (a) the maps are: Map 1: Boundary Map; Map 2: Land Use Districts Map; Map 3: Existing Buildings; and Maps 4A, 4B and 4C: Street Plans; and (b) the attachments are: Attachment A: Legal Description of the Project Area; Attachment B: List of Public Improvements; Attachment C: Planning Code Section 314; Attachment D: Planning Code Section 295; and Attachment E: Planning Commission Resolution 18102 (subject to Section II.D.5 below), and Attachment F: Proposition O.

This Plan was adopted on July 14, 1997 (Ordinance No. 285-97) and amended on August 3, 2010 (Ordinance No. 211-10). This Plan was prepared in accordance with the California Community Redevelopment Law (as amended from time to time, the "CRL") and pursuant to Chapter 4.5 therein, which governs the redevelopment of closed military bases. During the preparation of this Plan, the Redevelopment Agency of the City and County of San Francisco (the "Agency") consulted with the Mayor's Hunters Point Shipyard Citizens Advisory Committee (the "CAC"), the San Francisco Planning Commission, and with other departments and offices of the City and County of San Francisco (the "City"). This Plan conforms with the General Plan of the City insofar as the General Plan applies to the Project. Any development within the jurisdiction of the Bay Conservation and Development Commission shall conform to the San Francisco Bay Plan.

The proposed redevelopment of the Project Area as described in this Plan is consistent with the San Francisco General Plan, the Bayview Hunters Point Area Plan, and the Hunters Point Shipyard Sub-Area Plan as adopted and amended by the Planning Commission on June 3, 2010, and is in conformity with the eight Priority Policies of Section 101.1 of the San Francisco Planning Code (the **"Planning Code"**)

This Plan sets forth the objectives and the basic land use controls within which specific redevelopment activities in the Project Area will be pursued. It is consistent with provisions of the CRL in effect at the date of adoption of this Plan and as of the <u>20102017</u> Plan Amendment Date.

Proposed Amendment #2. The introductory paragraph to Section II. D. (Standards for Development) shall be amended as follows:

D. Standards for Development

This Plan and the other Plan Documents, including the Hunters Point Shipyard Phase 1 Design for Development and Hunters Point Shipyard Phase 2 Design for Development, establish the standards for development in the Project Area and supersede the San Francisco Planning Code in its entirety, except as otherwise expressly provided herein. The only sections of the Planning Code that shall apply, pursuant to the provisions of this Plan, are: (a) Sections 101.1, 295, and 314, and 320-325 as such sections are in effect as of the 2010 Plan Amendment Date; (b) as to Phase 1 of the Project Area only, Sections 320-325 as such sections are in effect as of the 2010 Plan Amendment Date; and (c) as to Phase 2 of the Project Area only, Section 324.1 as that section is in effect as of the 2017 Plan Amendment Date. Both the Agency Commission and the Planning Commission must approve any amendment to the Hunters Point Phase 1 Design for Development or the Hunters Point Phase 2 Design for Development.

Proposed Amendment #3. Section II.D.5 (Office Development Limitations) of the HPS Redevelopment Plan shall be amended as follows:

5. Office Development Limitations

On November 8, 2016, voters enacted Proposition O (Planning Code Section 324.1), which exempts Phase 2 of the Project Area from the office development limits set forth in Planning Code Sections 320-325. Planning Code Sections 320 — 325 (Proposition M) shall apply to office development in <u>Phase 1 of</u> the Project Area, and Planning Code Section 324.1 shall apply to office development in <u>Phase 2 of the Project Area</u>. <u>Accordingly, the Sections 320-325 place a</u> cap on the annual amount of office development permitted in the City <u>shall apply to</u> Phase 1 but not Phase 2 of the Project Area.

By Resolution No. 18102, the Planning Commission adopted findings pursuant to Planning Code Section 321(b)(1) that the up to 5,000,000 square feet of office development contemplated in this Plan in particular promotes the public welfare. convenience and necessity, and in so doing considered the criteria of Planning Code Section 321(b)(3)(A)-(G). Proposition O states in part that "No project authorization or allocation shall be required for any Development on the Subject Property [Candlestick Point and Hunter's Shipyard Phase 2]. However, Development on the Subject Property that would require a project authorization or allocation but for this Section 324.1 shall be treated for all purposes as if it had been granted approval of a project authorization or allocation." The findings contained in Proposition O (2016) supersedes, as to Phase 2 of the Project Area. any part of Resolution No. 18102 (Attachment E) that would require an office authorization or allocation, compliance with Planning Code sections 320-325, or Planning Commission review or approval of office developments. are incorporated herein by reference and attached as Attachment E. Because the office uses necessary for fostering the Shipyard Research & Development District has been found to promote the public welfare, convenience and

necessity, the determination required under Section 321(b), where applicable, will be deemed to have been made for up to 5,000,000 square feet of office development projects undertaken pursuant to this Plan. To facilitate early job generation within the Project Area during the early phases of redevelopment under this Plan, the first 800,000 square feet of office development within the Project Area shall be given priority under Sections 320-325 over all office development proposed elsewhere in the City except within: (a) the Mission Bay South Project Area; (b) the Transbay Transit Tower (proposed for development on Lot 001 of Assessors Block 3720) (but not the remainder of the Transbay Redevelopment Project Area). As to the first 800,000 square feet of office development proposed pursuant to this Plan, no office development project contemplated may be disapproved either (i) for inconsistency with Planning Code Sections 320-325 or (ii) in favor of another office development project that is located outside the Project Area and subject to Planning Code Sections 320-325, except as provided in this Section II.D.5. Notwithstanding the above, for the first 800,000 square feet of office development proposed, no office development project will be approved that would cause the then applicable annual limitation contained in Planning Code Section 321 to be exceeded, and the Planning Commission shall consider the design of the particular office development project to confirm that it is consistent with the Planning-Commission's findings contained in Resolution No. 18102. Upon such determination, the Planning Commission shall issue a project authorization for such project. The Planning Commission's decision on the design of any particular office development project reviewed pursuant to this Section will be binding on the Agency.

Proposed Amendment #4. Section II.D.6 (Development Fees and Exactions) shall be amended as follows:

6. Development Fees and Exactions

The following provisions will apply to all property in the Project Area except parcels used for the development of affordable housing by Agency-sponsored entities. Development Fees and Exactions shall apply to the Project in the manner described below. Except as provided in this section and except as required by the Mitigation Measures, the School Facilities Impact Fee, the Child-Care Requirements, and the Art Requirement shall be the only Development Fees and Exactions that apply to the Project Area for the duration of this Plan. Water Capacity Charges and Wastewater Capacity Charges are Administrative Fees and not Development Fees and Exactions, and shall apply in the Project Area.

The School Facilities Impact Fee shall apply for the duration of this Plan, shall be administered as required by State law, and shall be increased for the duration of this Plan in accordance with State law but only to the extent permitted by State law.

The Art Requirement shall apply for the duration of this Plan and requires that any new office building in excess of 25,000 square feet constructed within the Project Area that receives an allocation under Planning Code Section 320-325 described in Section II.D.5 include one-half of one percent (0.5%) of the hard costs of initial construction (excluding costs of infrastructure and tenant improvements) (the "Art Fee Amount") for the installation and maintenance of works of art in the public realm within the Project Area. In the event that public spaces are not available at the time the Art Requirement is due, then the Art Fee Amount shall be paid to a fund administered by the Agency to be used for public art within the Project Area. The public realm within which art may be installed so as to comply with the Art Requirement includes: any areas on the site of the building and clearly visible from the public sidewalk or open space feature, on the site of any open space feature, or in any adjacent public property. The type and location of artwork proposed shall be reviewed by the Executive Director for consistency with the Hunters Point Shipyard Phase 1 or Phase 2 Design for Development and other Plan Documents.

The Child-Care Requirements shall apply for the duration of this Plan only to all commercial development over 50,000 square feet per Planning Code Section 314, as it existed on the 2010 Plan Amendment Date (attached and incorporated hereto as Attachment C). The Child-Care Requirements will be administered by the Agency to provide for these public benefits within the Project Area.

The Child-Care Requirements provide for compliance either by constructing Child-Care Facilities or, alternatively, payment of an in-lieu fee. For the duration of this Plan, development within the Project Area shall not be subject to any change to the provisions of the Child-Care Requirements that permit compliance through the construction of Child-Care Facilities. In addition, no new in lieu fee or increase in the existing in lieu fee related to the Child-Care Requirement shall apply to the Project Area for twelve (12) years following the date the first Building Permit is issued for a project in Phase 2 of the Project Area (as shown in Map 2) and, thereafter, will only be applicable if the new or increased in lieu fee relating to Child-Care Requirements is: (i) not increased at a rate greater than the annual increase in the Consumer Price Index commencing at the end of the 12year period during which the fee has been frozen as described above; (ii) generally applicable on a Citywide Basis to similar land uses; and (iii) not redundant of a fee, dedication, program, requirement, or facility described in the Plan Documents or in any applicable disposition and development agreement related to development within the Project Area.

Notwithstanding the foregoing, new or increased Development Fees and Exactions may be imposed to the extent required under the Public Health and Safety Exception and the Federal or State Law Exception.

Proposed Amendment #5. The following term shall be added to Section XI (Definitions):

XI. Definitions

2017 Plan Amendment Date means the date on which Ordinance No.adopting amendments to this Plan, approved on, 2017, becameeffective..

B. Conforming Amendments to Bayview Hunters Point Redevelopment Plan

The following proposed amendments would conform the following provisions of the BVHP Redevelopment Plan with Proposition O. Strikethrough is used to represent proposed deletions to language in the BVHP Redevelopment Plan. <u>Underlined</u> text represents proposed additions or modifications to the existing language in the BVHP Redevelopment Plan.

Proposed Amendment #1: Section 1.1.2 (Contents of this Redevelopment Plan) of the BVHP Redevelopment Plan shall be amended as follows:

This Redevelopment Plan consists of this text, the Project Area Boundary map (Map 1), the Legal Descriptions of Project Areas A and B (Attachments A & B), the Project Area B Redevelopment Zones map (Map 2), the Area B Activity Nodes map (Map 3), the Zone 1 Land Use Districts Map (Map 4), the Zone 2 Generalized Land Use Map (Map 5), the list of Authorized Public Improvements (Attachment C), the List of Blocks and Lots within Zone 1 as of the 2010 Plan Amendment Date (Attachment D), Planning Code Section 314 (Attachment E), Planning Code Section 295 (Attachment F), and Planning Commission Resolution 18102 (Attachment G) (subject to Section 4.3.16 below), and Proposition O (Attachment H). All attachments and maps are incorporated into this Redevelopment Plan by reference. This Redevelopment Plan was prepared by the Agency pursuant to the California Community Redevelopment Law (CRL), the California Constitution, and all applicable local codes and ordinances. The Project Area is in Bayview Hunters Point, City and County of San Francisco, State of California and includes all properties within the Project Area boundary shown on Map 1.

Proposed Amendment #2. Section 1.1.4 (Conformance with the General Plan) of the BVHP Redevelopment Plan shall be amended as follows:

The Redevelopment Plan is consistent with the General Plan of the City and County of San Francisco and its applicable elements, including the BVHP Area Plan and the Candlestick Point Sub-Area Plan, each as in effect on the 20102017 Plan Amendment Date. The Redevelopment Plan is also in conformity with the eight Priority Policies of Section 101.1 of the Planning Code in effect on the 20102017 Plan Amendment Date.

Proposed Amendment #3. The introductory paragraph of Section 4.3 (Standards and Procedures for Development in Zone 1) is amended as follows:

For Zone 1, this Redevelopment Plan and the other Plan Documents, including the Candlestick Point Design for Development, establish the standards for development and supersede the San Francisco Planning Code in its entirety, except as otherwise expressly provided herein. The only sections of the Planning Code that shall apply within Zone 1, pursuant to the provisions of this Redevelopment Plan, are Sections 101.1, 295, and 314, and 320-325, as such sections are in effect as of the 2010 Plan Amendment Date. Both the Agency Commission and the Planning Commission must approve any amendments to the Candlestick Point Design for Development.

Proposed Amendment #4. Section 4.3.15 (Development Fees and Exactions) shall be amended as follows:

4.3.15 Development Fees and Exactions

The following provisions will apply to all property in Zone 1 except parcels used for the development of affordable housing by Agency-sponsored entities. Development Fees and Exactions shall apply to the Project in the manner described below. Except as provided in this section and except as required by the Mitigation Measures, the School Facilities Impact Fee, the Child-Care Requirements, and the Art Requirement shall be the only Development Fees and Exactions that apply to the Zone 1 for the duration of this Redevelopment Plan. Water Capacity Charges and Wastewater Capacity Charges are Administrative Fees and not Development Fees and Exactions, and shall apply in the Project Area.

The School Facilities Impact Fee shall apply for the duration of this Redevelopment Plan, shall be administered as required by State law, and shall be increased for the duration of this Redevelopment Plan in accordance with State law, but only to the extent permitted by State law.

The Art Requirement shall apply for the duration of this Redevelopment Plan and requires that any new office building in excess of 25,000 square feet constructed within the Project Area that receives an allocation under Planning Code Section 320-325 described in section 4.3.16 include one-half of one percent (0.5%) of the hard costs of initial construction (excluding costs of infrastructure and tenant improvements) (the "Art Fee Amount") for the installation and maintenance of works of art in the public realm within Zone 1. In the event that public spaces are not available at the time the Art Requirement is due, then the Art Fee Amount shall be paid to a fund administered by the Agency to be used for public art within the Zone 1. The public realm within which art may be installed so as to comply with the Art Requirement includes: any areas on the site of the building and clearly visible from the public sidewalk or open space feature, on the site of any open space feature, or in any adjacent public property. The type and location of artwork proposed shall be reviewed by the Executive Director for consistency with the Candlestick Point Design for Development and other Plan Documents.

The Child-Care Requirements shall apply for the duration of this Redevelopment Plan only to all commercial development over 50,000 square feet per Planning Code Section 314, as it existed on the 2010 Plan Amendment Date (attached and incorporated hereto as Attachment E). The Child-Care Requirements will be administered by the Agency to provide for these public benefits within Zone 1.

The Child-Care Requirements provide for compliance either by constructing Child-Care Facilities or, alternatively, payment of an in-lieu fee. For the duration of this Redevelopment Plan, development within the Zone I shall not be subject to any change to the provisions of the Child-Care Requirements that permit compliance through the construction of Child-Care facilities. In addition, no new in lieu fee or increase in the existing in lieu fee related to the Child-Care Requirement shall apply to the Project Area for twelve (12) years following the date the first Building Permit is issued for a project in Zone 1 of Project Area B of the Project Area and, thereafter, will only be applicable if the new or increased in lieu fee relating to Child-Care Requirements is: (i) not increased at a rate greater than the annual increase in the Consumer Price Index commencing at the end of the 12-year period during which the fee has been frozen as described above; (ii) generally applicable on a Citywide Basis to similar land uses; and (iii) not redundant of a fee, dedication, program, requirement, or facility described in the Plan Documents or in any applicable disposition and development agreement related to development within Zone 1.

Notwithstanding the foregoing, new or increased Development Fees and Exactions may be imposed to the extent required under the Public Health and Safety Exception and the Federal or State Law Exception.

The parcels on Assessor Blocks 4917, 4918, 4934, and 4935 shall be subject to all fees and exactions under the City Planning Code in effect from time to time, except as otherwise provided pursuant to an Owner Participation Agreement or Development Disposition Agreement, if the Agency determines that the public benefits under an Owner Participation Agreement exceed those that would otherwise be obtained through imposition of the City Planning Code fees and exactions.

Proposed Amendment #5. Section 4.3.16 (Office Development Limitations) of the BVHP Redevelopment Plan is amended as follows:

4.3.16 Office Development Limitations

On November 8, 2016, voters enacted Proposition O, which exempts Zone 1 of this Redevelopment Plan from the office development limits set forth in Planning Code Sections 320-325. Planning Code Sections 320 - 325 (Proposition M) shall apply to office development in Zone 2 of this Redevelopment Plan and Planning Code Section 324.1 shall apply to office development in Zone 1 of this Redevelopment Plan. Accordingly, the Project Area. Sections 320-325 place a cap on the annual amount of office development permitted in the City shall apply in Zone 2 by not in Zone 1 of this Redevelopment Plan.

By Resolution No. 18102 (Attachment G), the Planning Commission adopted findings pursuant to Planning Code Section 321(b)(1) that the 150,000 square feet of office development contemplated in Zone 1 of this Redevelopment Plan in particular promotes the public welfare, convenience and necessity, and in so doing considered the criteria of Planning Code Section 321(b)(3)(A)-(G). <u>Proposition O states in part that "No project authorization or allocation shall be</u> required for any Development on the Subject Property [Candlestick Point and <u>Hunter's Shipyard Phase 2]. However, Development on the Subject Property that</u> would require a project authorization or allocation but for this Section 324.1 shall be treated for all purposes as if it had been granted approval of a project authorization or allocation." Proposition O (2016) supersedes, as to Zone 1 of this Redevelopment Plan, any portion of The findings contained in Resolution No. 18102 (Attachment G) that would require an office authorization or allocation, compliance with Planning Code sections 320-325, or Planning Commission review or approval of office developments. are incorporated herein by reference. Because the office uses contemplated by this Redevelopment Plan has been found to promote the public welfare, convenience and necessity, the determination required under Section 321(b), where applicable, will be deemed to have been made for up to 150,000 square feet of commercial development projects in Zone 1 undertaken pursuant to this Redevelopment Plan.

Proposition O did not exempt Zone 2 of the Project Area from the requirements of Proposition M (Sections 320-325). The permitted land uses and standards of development for Zone 2 are described in Section 5.

Proposed Amendment #6. The following term is added to Section 6.0 (Definitions) of the BVHP Redevelopment Plan:

6.0 Definitions

2017 Plan Amendment Date means the date on which Ordinance No.adopting amendments to this Plan, approved on, 2017, becameeffective..

ATTACHMENT D

PLANNING COMMISSION RESOLUTION No. 18101



SAN FRANCISCO PLANNING DEPARTMENT

Planning Commission Resolution No. 18101

HEARING DATE: JUNE 3, 2010

Date: Case No.: Project:	May 20, 2010 2007.0946BEMRTUZ Candlestick Point – Hunters Point Shipyard Phase 2 General Plan Findings and Planning Code Section 101.1
Location: Staff Contact:	Findings Candlestick Point and Hunters Point Shipyard Mat Snyder (415) 575-6891 mathew.snyder@sfgov.org
Recommendation:	Adopt the Findings

ESTABLISHING FINDINGS OF CONSISTENCY WITH THE GENERAL PLAN OF THE CITY AND COUNTY OF SAN FRANCISCO AND WITH SECTION 101.1 OF THE CITY PLANNING CODE FOR THE CANDLESTICK POINT HUNTERS POINT SHIPYARD PHASE 2 DEVELOPMENT PROJECT INCLUDING AMENDMENTS TO THE BAYVIEW HUNTERS POINT REDEVELOPMENT PLAN, THE HUNTERS POINT SHIPYARD REDEVELOPMENT PLAN AND FOR VARIOUS ACTIONS NECESSARY FOR THE IMPLEMENTATION OF THE PROJECT.

WHEREAS, The Planning Department ("Department"), Redevelopment Agency ("Agency"), the Office of Economic and Workforce Development ("OEWD") with many other City Departments have been working to transform Candlestick Point and the Hunters Point Shipyard from their current underutilized nature into a-vibrant, high-density, mixed-use, transitoriented neighborhoods that will provide public benefits to both the existing residents and the City as a whole;

The Bayview Hunters Point has one of the highest concentrations of very low-income residents and one of the highest unemployment rates in San Francisco, and public health in the area has generally been poor compared to the rest of San Francisco. Bayview Hunters Point has very few quality public parks and open spaces that provide active recreation facilities for neighborhood youth, and is in need of affordable housing and business and job opportunities for its residents. The area remains under-served by transit and basic neighborhood-serving retail and cultural amenities. The betterment of the quality of life for the residents of the Bayview Hunters Point community is one of the City's highest priorities;

Hunters Point Shipyard and Candlestick Point are part of the Bayview Hunters Point neighborhood and are in close proximity to one another, separated only by the Yosemite Slough and South Basin. Together, they comprise about 702 acres, and make up the largest area of underused land in the City. The Candlestick Point area comprises approximately 281 acres and Hunters Point Shipyard Phase 2 area comprises approximately 402 acres. Candlestick Point is 1650 Mission St. Suite 400 San Francisco, CA 94103-2479

Reception: 415.558.6378

Fac 415.558.6409

Planning Information: 415.558.6377

Case No 2007.0946BEMTZRU

Candlestick Point – Hunters Point Shipyard Phase 2 General Plan Findings and Planning Code Section 101.1 Findings

generally comprised of the 49ers Football Stadium and parking lot, the Candlestick Point State Recreation Area (CPSRA) (excluding the Yosemite Slough portion of the Park), the Alice Griffith Housing development, along with privately held parcels to the southwest of the stadium site between Bayview Hill and Jamestown Avenue, and privately held parcels between the stadium and the CPSRA. The Hunters Point Shipyard portion of the project is comprised of a majority of the former Naval Shipyard except for the portion currently being developed as "Phase 1", also often referred to as "Parcel A";

The Hunters Point Shipyard was once a thriving, major maritime industrial center that employed generations of Bayview Hunters Point residents. Following World War II, the Shipyard was a vital hub of employment in the Bayview Hunters Point, providing logistics support, construction and maintenance for the United States Department of the Navy. At its peak, the Shipyard employed more than 17,000 civilian and military personnel, many of whom lived in Bayview Hunters Point. The United States Navy ceased operations at the Shipyard in 1974 and officially closed the base in 1988. The Shipyard was then included on the Department of Defense's 1991 Base Realignment and Closure (BRAC) list. In 1993, following designation of the Shipyard by the City's Board of Supervisors as a redevelopment survey area, the City and the Redevelopment Agency began a community process to create a plan for the economic reuse of the Shipyard and the remediation and conveyance of the property by the Navy; and

In planning for the redevelopment of the Shipyard, the City and the Redevelopment Agency worked closely with the Hunters Point Citizen's Advisory Committee ("CAC"). The CAC is a group of Bayview Hunters Point community residents, business owners and individuals with expertise in specific areas, who are selected by the Mayor to oversee the redevelopment process for the Shipyard. The Agency has worked with the CAC and the community throughout the process of implementing revitalization activities regarding the Shipyard; and

In July 1997, the Board of Supervisors adopted a Redevelopment Plan for revitalization of the Shipyard. The Hunters Point Redevelopment Plan contemplated the development of a mix of residential, commercial, cultural, research and development and light industrial uses, with open space around the waterfront perimeter; and

Since its selection by the Redevelopment Agency, the Shipyard developer has worked with the City, the Agency, and the Navy to facilitate the redevelopment and economic reuse of the Shipyard. In 2003, the Shipyard developer and the Agency entered into the Hunters Point Shipyard Phase I Disposition and Development Agreement (DDA), under which the Shipyard developer is constructing infrastructure for up to 1,600 residential units on Parcel A of the Shipyard, of which approximately 30 percent will be affordable. The Phase I DDA also requires the Shipyard developer to create approximately 25 acres of public parks and open space on Parcel A.

As described above, Candlestick Point includes, among other things: (a) the City-owned stadium, currently named Candlestick Park, which is home to the San Francisco 49ers and is nearing the end of its useful life; (b) the Alice B. Griffith Housing Development, also known as Double Rock, and (c) the Candlestick Point State Recreation Area.

2

Case No 2007.0946BEMTZRU Candlestick Point – Hunters Point Shipyard Phase 2 General Plan Findings and Planning Code Section 101.1 Findings

In June, 1997, San Francisco voters adopted two measures (Propositions D and F) providing for the development by the 49ers or their development partners of a new stadium, a related 1,400,000 square foot entertainment and retail shopping center, and other conditional uses including residential uses. The voters approved up to \$100 million of lease revenue bonds to help finance the proposed development of the new stadium.

In June 2006, following a 10-year planning process, the Board of Supervisors adopted a Redevelopment Plan for the Bayview Hunters Point Project Area that includes Candlestick Point. The primary objective of the Redevelopment Plan is to revitalize the Bayview Hunters Point community through economic development, affordable housing and community enhancement programs for the benefit of existing residents and community-based businesses. The policies and programs of the Redevelopment Plan incorporate community goals and objectives expressed in a Concept Plan that the Bayview Hunters Point Project Area Committee ("PAC") adopted in 2000, following hundreds of community planning meetings. The PAC is a body that was formed in 1997 through a public election by Bayview Hunters Point voters to work with the Redevelopment Agency and the City and represent the interests of the Bayview Hunters Point community in planning for the area's future. The Agency has continued to work through the PAC and with the community throughout the process of implementing revitalization activities under the Redevelopment Plan.

The Alice B. Griffith Housing Development, built in the early 1960s and operated by the San Francisco Housing Authority, needs substantial improvement. An important component of the Project is to provide one-for-one replacement of Alice B. Griffith units at existing low income levels and to ensure that existing tenants have the right to move to the new upgraded units without being displaced until the replacement units are ready for occupancy.

In 1983, the City donated land at Candlestick Point to the State of California to form the Candlestick Point State Recreation Area with the expectation that the State would develop and implement a plan for improving the park land. The Recreation Area has the potential to be a tremendous open space recreational resource for the region and for the residents of Bayview Hunters Point. But it has not reached its potential due to limited State funding and a challenging configuration. The long-term restoration and improvement of the Candlestick Point State Recreation Area has been a long-term goal of the residents of Bayview Hunters Point, the City, and the State.

For over a decade, the redevelopment of Candlestick Point and the Shipyard has proceeded on parallel, though largely separate, paths. But over the last four years, the City and the Redevelopment Agency have been working with the Bayview Hunters Point community on redeveloping the two sites together. A primary objective of both the Hunters Point Shipyard Redevelopment Plan and the Bayview Hunters Point Redevelopment Plan is to create economic development, affordable housing, public parks and open space and other community benefits by development of these two areas provides a more coherent overall plan, including comprehensive public recreation and open space plans and integrated transportation plans, and

3

Case No 2007.0946BEMTZRU

Candlestick Point – Hunters Point Shipyard Phase 2 General Plan Findings and Planning Code Section 101.1 Findings

provides better ways to increase efficiencies to finance the development of affordable housing and the public infrastructure necessary to expedite the revitalization of both areas.

In May, 2007, the Board of Supervisors adopted and the Mayor approved a resolution approving a Conceptual Framework for the integrated development of Candlestick Point and Phase 2 of the Hunters Point Shipyard ("the Project"). The Conceptual Framework, which is the basis for the last three years of planning for the Project, envisioned a major mixed-use project, including hundreds of acres of new waterfront parks and open space, thousands of new housing units, a robust affordable housing program, extensive job-generating retail and research and development space, permanent space for the artist colony that exists in the Shipyard, and a site for a potential new stadium for the 49ers on the Shipyard.

In furtherance of the Conceptual Framework, in April 2007, the San Francisco Recreation and Parks Commission adopted a resolution requesting the Redevelopment Agency to include the existing stadium site under the Exclusive Negotiations Agreement. In May 2007, the Redevelopment Agency and the Shipyard developer (whose members were reconstituted) entered into a Second Amended and Restated Exclusive Negotiations and Planning Agreement related to Phase II of the Shipyard Redevelopment Plan, which extended the Shipyard developer's exclusive negotiating rights to cover Candlestick Point.

On June 3, 2008, the San Francisco voters approved Proposition G, an initiative petition measure named The Bayview Jobs, Parks, and Housing Initiative, regarding plans to revitalize the Project site. As set forth in Proposition G, the project is designed to revitalize the Project Site by (a) improving and creating hundreds of acres of public parks and open space, particularly along the waterfront, (b) significantly increasing the quality and quantity of affordable housing in southeastern San Francisco, including the complete rebuilding of the Alice Griffith Housing Development, (c) providing thousands of commercial and construction job opportunities for San Francisco residents and businesses, especially in the Bayview Hunters Point community, (d) supporting the creation of permanent space on the Shipyard for existing artists, (e) elevating the site into a regional center for green development and the use of green technology and sustainable building design, (f) providing extensive transportation improvements that will benefit southeastern San Francisco generally, (g) attracting and sustaining neighborhood serving retail and cultural amenities and services, and (h) offering a world-class waterfront stadium site opportunity as the City's last and best chance to keep the 49ers in San Francisco over the long term, but without requiring the revitalization project to be delayed if the 49ers do not timely decide to build a stadium in the project site or decide to build a new stadium elsewhere.

In October 2009, the State Legislature approved and the Governor signed and filed Senate Bill No. 792 (SB 792). SB 792, enacted as Chapter 2003 of the Statutes of 2009 in January of 2010, provides for the reconfiguration of the Candlestick Point State Recreation Area and improvement of the State park lands, in connection with the development of the Project.

The Project will include (a) 10,500 residential units, approximately 32 percent of which (3,345) will be offered at below market rates, (b) approximately 327 to 336 acres of new and improved public parks and open space, (c) 885,000 square feet of regional and neighborhood-serving retail space, (d) 255,000 square feet of new and renovated studio space for Shipyard

4

Case No 2007.0946BEMTZRU

Candlestick Point – Hunters Point Shipyard Phase 2 General Plan Findings and Planning Code Section 101.1 Findings

establishes and reconfigures the location of the lands subject to the Public Trust and lands free of the Public Trust, in furtherance of the Project and the reconfiguration of Candlestick Point State Recreation Area.

The Recreation and Park land transfer agreement provides for the transfer of City-owned land within the Candlestick site to the Redevelopment Agency for development of the Project, consistent with Proposition G.

The draft amendments to the Health Code and related amendments to the Public Works Code and the Building Code create a framework for the San Francisco Department of Public Health to oversee and monitor compliance with environmental requirements at the Hunters Point Shipyard.

The draft amendments to the Subdivision Code provide the terms and conditions under which subdivision and parcel maps will be approved in the Project area.

The proposed Tax Allocation Agreement provides for an irrevocable pledge of net available tax increment from the Project site to the Redevelopment Agency, for the purpose of financing the construction of public infrastructure and certain other public improvements in the Project site.

The Commission is not required to approve all of the Board Actions, but must consider whether the implementation of the Bayview Hunters Point and the Hunters Point Shipyard Plan Redevelopment Plans, as amended, which the Board actions contemplate, is consistent with the General Plan, as it is proposed to be amended, and with Planning Code Section 101.1.

The Commission has reviewed the analysis of the consistency of the Redevelopment Plans, as amended, and the various implementation actions with the City's General Plan, as it is proposed to be amended, and with Section 101.1 of the Planning Code, which consistency analysis has been prepared by Planning Department staff and is set forth in Exhibit A to this Resolution.

Case No 2007.0946BEMTZRU Candlestick Point – Hunters Point Shipyard Phase 2 General Plan Findings and Planning Code Section 101.1 Findings

NOW, THEREFORE, BE IT RESOLVED, That the Planning Commission finds that the amendments to the Bayview Hunters Point Redevelopment Plan, the Shipyard Redevelopment Plan, and the Board actions identified above as necessary to implement the Project are consistent with the General Plan, as it is proposed to be amended, and with Section 101.1 of the Planning Code as described in Exhibit A to this Resolution.

I hereby certify that the foregoing Resolution was ADOPTED by the San Francisco Planning Commission on June 3, 2010.

Linda D. Avery Commission Secretary

AYES: Commissioners Antonini, Borden, Lee, Miguel

NOES: Commissioners Moore, Olague, Sugaya

ABSENT: None

ADOPTED: June 3, 2010

Exhibit A

To Planning Commission Resolution No. 18101

Candlestick Point – Hunters Point Shipyard Phase 2 Development Project General Plan Findings and Planning Code Section 101.1 Findings

The following constitute findings that the Candlestick Point – Hunters Point Shipyard Phase 2 Development Project (the Project) is, on balance, consistent with the General Plan and Planning Code Section 101.1.

These findings consider, and are conditioned upon, all required Planning Commission actions related to the Project including, but not limited to, adoption of Planning Code text and map amendments (Planning Code Amendments); amendments to the General Plan, including amendments to the Bayview Hunters Point Area Plan, adoption of the Candlestick Point Sub-Area Plan, and adoption of the Hunters Point Shipyard Area Plan (General Plan Amendments); and adoption of the amendments to the Bayview Hunters Point Redevelopment Plan (BVHP Redevelopment Plan) and the Hunters Point Shipyard Redevelopment Plan (Shipyard Redevelopment Plan) and approval of the Candlestick Point and Hunters Point Shipyard Phase 2 Design for Development Documents and corresponding technical amendments to the Hunters Point Shipyard Phase 1 Design for Development Document.

Additionally, these findings will apply to other Project actions and related documents including, but not limited to the Planning Cooperation Agreement, Real Property Transfer Agreement between the Redevelopment Agency and the City and County of San Francisco for certain City property at Candlestick Point ("Recreation and Park Land Transfer Agreement"), Interagency Cooperation Agreement, amendments to the Subdivision Code, amendments to the Health Code and related amendments to the Public Works Code and Building Code and the Public Trust Exchange Agreement.

BAYVIEW HUNTERS POINT AREA PLAN

The Bayview Hunters Point Area Plan (BVHP Area Plan) provides broad principles, objectives, and policies for community development in the Bayview neighborhood. The BVHP Area Plan discusses the need to arrest the demographic decline of the African American population; provide economic development and jobs, particularly for local residents; eliminate health and environmental hazards including reducing land use conflicts; provide additional housing, particularly affordable housing; provide additional recreation, open space, and public service facilities, and better address transportation deficiencies by offering a wider range of transportation options.

As a part of the adopted General Plan amendments (Planning Commission Resolution No. 18098), the BVHP Area Plan was amended to implement the Project and reflect the fact that four years have passed since the BVHP Area Plan was last updated. Most significantly, a new Candlestick Point Subarea Plan was adopted as part of this Area Plan. Exhibit A to Resolution No. 18101 Hearing Date: June 3, 2010 Case No 2007.0946BEMTZRU Candlestick Point – Hunters Point Shipyard Phase 2 General Plan Findings and Planning Code Section 101.1 Findings

The Project, including General Plan Amendments / Planning Code text and map Amendments and all other Project documents referenced in these findings, are consistent with and implements the following BVHP Area Plan's Objectives and Policies.

- OBJECTIVE 1 STIMULATE BUSINESS, EMPLOYMENT, AND HOUSING GROWTH WITHIN THE EXISTING GENERAL LAND USE PATTERN BY RESOLVING CONFLICTS BETWEEN ADJACENT INDUSTRIAL AND RESIDENTIAL AREAS.
- OBJECTIVE 4 DEVELOP AND MAINTAIN A SYSTEM FOR THE EASY MOVEMENT OF PEOPLE AND GOODS, TAKING INTO ACCOUNT ANTICIPATED NEEDS OF BOTH LOCAL AND THROUGH TRAFFIC.
- POLICY 4.1 Develop a comprehensive network and schedule of roadway improvements to assure that Bayview maintains an adequate level of service at key intersections as the residential and work force population in the district increases.
- POLICY 4.2 Develop the necessary improvements in public transit to move people efficiently and comfortably between different neighborhoods of Bayview Hunters Point, to and from Candlestick Park, and to and from Downtown and other parts of the region.
- POLICY 4.5 Create a comprehensive system for pedestrian and bicycle circulation.
- POLICY 4.6 Provide convenient regional access to Candlestick Park stadium without negatively impacting nearby residential streets.
- OBJECTIVE 5 PRESERVE AND ENHANCE EXISTING RESIDENTIAL NEIGHBORHOODS.

POLICY 5.2 Conserve the existing supply of Federally subsidized lower income housing.

POLICY 5.3 Conserve and enhance the existing supply of public housing.

OBJECTIVE 6 ENCOURAGE THE CONSTRUCTION OF NEW AFFORDABLE AND MARKET RATE HOUSING AT LOCATIONS AND DENSITY LEVELS THAT ENHANCE THE OVERALL RESIDENTIAL QUALITY OF BAYVIEW HUNTERS POINT.

POLICY 6.1 Encourage development of new moderate density affordable ownership units, appropriately designed and located and especially targeted for existing Bayview Hunters Point residents.

Exhibit A to Resolution No. 18101 Case No 2007.0946BEMTZRU Hearing Date: June 3, 2010 Candlestick Point - Hunters Point Shipyard Phase 2 General Plan Findings and Planning Code Section 101.1 Findings POLICY 6.4 Encourage development of new affordable housing on the ridge portion of Hunters Point Shipyard to help improve the residential character and circulation pattern of the Hunters Point residential area. POLICY 6.5 In the vicinity of Bayview Hill, encourage well-sited housing development that complements the natural areas and open space, as well as provides for local economic development. STRENGTHEN THE ROLE OF BAYVIEW'S INDUSTRIAL SECTOR IN THE **OBJECTIVE 8** ECONOMY OF THE DISTRICT, THE CITY, AND THE REGION. POLICY 8.2 Achieve reuse of Hunters Point Shipyard. ENHANCE THE DISTINCTIVE AND POSITIVE FEATURES OF BAYVIEW **OBJECTIVE 10** HUNTERS POINT. POLICY 10.1 Better define Bayview's designated open space areas by enabling appropriate, quality development in surrounding areas. POLICY 10.3 Recognize, protect, and enhance cultural resources of native populations as an integral imprint on the land use pattern of Bayview Hunters Point. **OBJECTIVE 11** IMPROVE DEFINITION OF THE OVERALL URBAN PATTERN OF **BAYVIEW HUNTERS POINT** POLICY 11.1 Recognize and enhance the distinctive features of Bayview Hunters Point as an interlocking system of diverse neighborhoods. POLICY 11.2 Increase awareness and use of the pedestrian/bicycle trail system that links subareas in Bayview Hunters Point with the rest of the City. **OBJECTIVE 12** PROVIDE AND MAINTAIN ADEQUATELY LOCATED, WELL DESIGNED, FULLY EQUIPPED RECREATION FACILITIES AND ENCOURAGE THEIR USE. POLICY 12.1 Make better use of existing facilities. POLICY 12.3 Renovate and expand Bayview's parks and recreation facilities, as needed. **OBJECTIVE 13** PROVIDE CONTINUOUS PUBLIC OPEN SPACE ALONG THE SHORELINE OF BAYVIEW HUNTERS POINT UNLESS PUBLIC ACCESS CLEARLY CONFLICTS WITH MARITIME USES OR OTHER NON-OPEN SPACE USES REQUIRING A WATERFRONT LOCATION.

-3-

Case No 2007.0946BEMTZRU Candlestick Point – Hunters Point Shipyard Phase 2 General Plan Findings and Planning Code Section 101.1 Findings

POLICY 13.1	Assure that new development adjacent to the shoreline capitalizes on the unique waterfront location by improving visual and physical access to the water in conformance with urban design policies.
POLICY 13.2	Maintain and improve the quality of existing shoreline open space.
POLICY 13.3	Complete the San Francisco Bay Trail around the perimeter of the City which links open space areas along the shoreline and provides for maximum waterfront access.
POLICY 13.4	Provide new public open spaces along the shoreline at Islais Creek, Heron's Head, India Basin, Hunters Point Shipyard, and Candlestick Point/South Basin.
OBJECTIVE 14	ASSURE ADEQUATE NUMBERS, TYPES, AND LOCATIONS OF COMMUNITY FACILITIES AND SERVICES TO MEET THE NEEDS OF THE LOCAL COMMUNITY.
POLICY 14.1	Assure adequate maintenance programming and resident utilization of existing multi-purpose community facilities.
OBJECTIVE 15	COMBINES SOCIAL REVITALIZATION WITH PHYSICAL AND ECONOMIC REVITALIZATION EFFORTS.

The Project is consistent with and implements the Bayview Hunters Point Area Plan as it is proposed to be amended by the General Plan Amendment. It provides development that provides a wide range of job opportunities and a wide range of new housing types and affordability levels; includes the rebuilding of Alice Griffith assuring existing residents the ability to stay at the site; improves the shoreline and links the existing community to the Bay with a better network of connections and access; and enhances transportation opportunities. The Project will come with a robust package of community benefits including job training and placement programs for Bayview and San Francisco residents.

The Project calls for new fully integrated and holistically planned mixed use neighborhoods at Candlestick Point and Hunters Point Shipyard with different land programming than what was previously envisioned. However, in keeping generally with existing Objectives and Policies within the BVHP Area Plan, the Project includes complementary uses in near proximity to each other; a full complement of uses for residents, workers, and visitors; and thus, a reduced need for automobile trips. The Project includes a transportation system that can accommodate the increased density while reducing automobile use. The Project includes generous amount of open space programmed and designed for a broad range of users and activities along with a flexible approach to community facilities.

HOUSING ELEMENT

Case No 2007.0946BEMTZRU

Candlestick Point – Hunters Point Shipyard Phase 2 General Plan Findings and Planning Code Section 101.1 Findings

The principle objectives of the Housing Element are to provide new housing; retain the existing supply; enhance physical conditions and safety without jeopardizing use or affordability; support affordable housing production by increasing site availability and capacity; increase the effectiveness and efficiency of the affordable housing production system; protect the affordability of existing housing; expand financial resources for permanently affordable housing; ensure equal access; avoid or mitigate hardships imposed by displacement; reduce homelessness and the risk of homelessness in coordination with relevant agencies and providers; pursue place making and neighborhood building principles in increasing the supply of housing; and strengthen citywide affordable housing programs through coordinated regional and state efforts.

The Project is consistent with and implements the following objectives and policies of the Housing Element:

OBJECTIVE 1	TO PROVIDE NEW HOUSING, ESPECIALLY PERMANENTLY AFFORDABLE HOUSING, IN APPROPRIATE LOCATIONS WHICH MEETS IDENTIFIED HOUSING NEEDS AND TAKES INTO ACCOUNT THE DEMAND FOR AFFORDABLE HOUSING CREATED BY EMPLOYMENT DEMAND.
POLICY 1.5	Support development of affordable housing on surplus public lands.
POLICY 1.6	Create incentives for the inclusion of housing, particularly permanently affordable housing, in new commercial development projects.
POLICY 1.9	Require new commercial developments and higher educational institutions to meet the housing demand they generate, particularly the need for affordable housing for lower income workers and students.
OBJECTIVE 4	SUPPORT AFFORDABLE HOUSING PRODUCTION BY INCREASING SITE AVAILABILITY AND CAPACITY
POLICY 4.1	Actively identify and pursue opportunity sites for permanently affordable housing.
POLICY 4.2	Include affordable units in larger housing projects.
POLICY 4.6	Support a greater range of housing types and building techniques to promote more economical housing construction and potentially achieve greater affordable housing production.
POLICY 5.2	Support efforts of for-profit and non-profit organizations and other community-based groups and expand their capacity to produce and manage permanently affordable housing.

Case No 2007.0946BEMTZRU Candlestick Point – Hunters Point Shipyard Phase 2 General Plan Findings and Planning Code Section 101.1 Findings

POLICY 5.3 Create greater public awareness about the quality and character of affordable housing projects and generate community-wide support for new affordable housing. POLICY 6.2 Ensure that housing developed to be affordable is kept affordable. Monitor and enforce the affordability of units provided as a condition of POLICY 6.5 approval of housing projects. **OBJECTIVE 7** EXPAND THE FINANCIAL RESOURCES AVAILABLE FOR PERMANENTLY AFFORDABLE HOUSING. POLICY 7.1 Enhance existing revenue sources for permanently affordable housing. **OBJECTIVE 8** ENSURE EQUAL ACCESS TO HOUSING OPPORTUNITIES. POLICY 8.1 Encourage sufficient and suitable rental housing opportunities and emphasize permanently affordable rental units wherever possible. POLICY 8.3 Ensure affirmative marketing of affordable housing. POLICY 8.4 Encourage greater economic integration within housing projects and throughout San Francisco. POLICY 8.6 Increase the availability of units suitable for users with supportive housing needs. POLICY 8.8 Promote the adaptability and maximum accessibility of residential dwellings for disabled and elderly occupants. POLICY 8.9 Encourage the provision of new home ownership opportunities through new construction so that increased owner occupancy does not diminish the supply of rental housing. **OBJECTIVE 9** AVOID OR MITIGATE HARDSHIPS IMPOSED BY DISPLACEMENT POLICY 9.1 Minimize the hardships of displacement by providing essential relocation services. POLICY 9.2 Offer displaced households the right of first refusal to occupy replacement housing units that are comparable in size, location, cost, and rent control protection.

Exhibit A to Resolution No. 18101 Case No 2007.0946BEMTZRU Hearing Date: June 3, 2010 Candlestick Point - Hunters Point Shipyard Phase 2 General Plan Findings and Planning Code Section 101.1 Findings POLICY 11.2 Ensure housing is provided with adequate public improvements, services, and amenities. POLICY 11.3 Encourage appropriate neighborhood-serving commercial activities in residential areas, without causing affordable housing displacement. **POLICY 11.10** Include energy efficient features in new residential development and encourage weatherization in existing housing to reduce overall housing costs and the long-range cost of maintenance.

The Project is consistent with and implements the Housing Element in that it accommodates up to 10,500 units of high density housing at Candlestick Point and Hunters Point Shipyard combined. The Project will supply a greater percentage of units to be dedicated for work force and affordable housing than would otherwise be required in the Planning Code. The rebuilding of the Alice Griffith Housing development, including the provision of at least one-to-one replacement housing at the development's existing affordability levels while at the same time ensuring against displacement of existing residents, is a key feature of the Project. Finally, the Project includes a full complement of supporting uses, including jobcreating uses, recreational opportunities, and transportation alternatives.

COMMERCE AND INDUSTRY

The principle objectives for Commerce & Industry are to manage economic growth and change, maintain a sound and diverse economic base and fiscal structure, provide expanded employment opportunities for city residents particularly the unemployed and underemployed in a wide range of fields and levels, improve viability of existing businesses as well as attract new businesses – particularly in new industries, and assure entrepreneurial opportunities for local businesses.

The following objectives and policies are relevant to the Project:

OBJECTIVE 1 MANAGE ECONOMIC GROWTH AND CHANGE TO ENSURE ENHANCEMENT OF THE TOTAL CITY LIVING AND WORKING ENVIRONMENT.

POLICY 1.2 Assure that all commercial and industrial uses meet minimum, reasonable performance standards.

POLICY 1.3 Locate commercial and industrial activities according to a generalized commercial and industrial land use plan.

The land use maps within the Candlestick Point Sub-Area Plan and the Hunters Point Shipyard Area Plan establish where office, retail, research and development, and light-industrial uses can be located. The BVHP Redevelopment Plan and the Shipyard Redevelopment Plan identify square footage caps for

-7-

Case No 2007.0946BEMTZRU Candlestick Point – Hunters Point Shipyard Phase 2 General Plan Findings and Planning Code Section 101.1 Findings

commercial uses. These together serve as the commercial land use and density maps for Candlestick Point and Hunters Point Shipyard.

OBJECTIVE 2 MAINTAIN AND ENHANCE A SOUND AND DIVERSE ECONOMIC BASE AND FISCAL STRUCTURE FOR THE CITY. POLICY 2.1 Seek to retain existing commercial and industrial activity and to attract new such activity to the city. POLICY 2.3 Maintain a favorable social and cultural climate in the city in order to enhance its attractiveness as a firm location. **OBJECTIVE 3** PROVIDE EXPANDED EMPLOYMENT OPPORTUNITIES FOR CITY RESIDENTS, PARTICULARLY THE UNEMPLOYED AND ECONOMICALLY DISADVANTAGED. POLICY 3.1 Promote the attraction, retention and expansion of commercial and industrial firms which provide employment improvement opportunities for unskilled and semi-skilled workers. POLICY 3.2 Promote measures designed to increase the number of San Francisco jobs held by San Francisco residents. Emphasize job training and retraining programs that will impart skills POLICY 3.3 necessary for participation in the San Francisco labor market. POLICY 3.4 Assist newly emerging economic activities. IMPROVE THE VIABILITY OF EXISTING INDUSTRY IN THE CITY AND **OBJECTIVE 4** THE ATTRACTIVENESS OF THE CITY AS A LOCATION FOR NEW INDUSTRY. POLICY 4.1 Maintain and enhance a favorable business climate in the city.

 Exhibit A to Resolution No. 18101
 Hearing Date: June 3, 2010
 Candlestick Point – Hunters Point Shipyard Phase 2 General Plan Findings and Planning Code Section 101.1 Findings
 POLICY 4.2
 Promote and attract those economic activities with potential benefit to the City.
 POLICY 4.5
 Control encroachment of incompatible land uses on viable industrial activity.

OBJECTIVE 5 REALIZE SAN FRANCISCO'S FULL MARITIME POTENTIAL.

POLICY 5.8 Encourage maritime activity which complements visitor activity and resident recreation.

POLICY 5.9 Redevelop Hunters Point Shipyard to provide employment in the industrial, maritime industrial, research & development, and cultural sectors, consistent with the Hunters Point Shipyard Redevelopment Plan.

To ensure economic success along with greater overall job opportunities, the Project includes a wide possible range of commercial job-generating uses, including green technology, research and development, and light industrial uses. In addition, the proposed amendments to the Shipyard Redevelopment Plan also provide for cultural and maritime activities (a 300-slip marina) to take advantage of the shipyard's shoreline location.

The newly adopted HPS Area Plan and the amended BVHP Redevelopment Plan and amended Shipyard Redevelopment Plan together provide a revised land-use program for Hunters Point Shipyard that allows for light-industrial, research and development, and cultural uses, residential development, and maritime activities (i.e. a 300-slip marina) that are complementary to the mixed use nature of the Project and the visitor-attracting objectives for the shoreline.

OBJECTIVE 6 MAINTAIN AND STRENGTHEN VIABLE NEIGHBORHOOD COMMERCIAL AREAS EASILY ACCESSIBLE TO CITY RESIDENTS.

POLICY 6,1

Ensure and encourage the retention and provision of neighborhood-serving goods and services in the city's neighborhood commercial districts, while recognizing and encouraging diversity among the districts.

Case No 2007.0946BEMTZRU Candlestick Point – Hunters Point Shipyard Phase 2 General Plan Findings and Planning Code Section 101.1 Findings

POLICY 6.2 Promote economically vital neighborhood commercial districts which foster small business enterprises and entrepreneurship and which are responsive to economic and technological innovation in the marketplace and society

POLICY 6.4 Encourage the location of neighborhood shopping areas throughout the city so that essential retail goods and personal services are accessible to all residents.

POLICY 6.5 Discourage the creation of major new commercial areas except in conjunction with new supportive residential development and transportation capacity.

The General Plan Amendments and the amendments to the BVHP Redevelopment Plan and the Shipyard Redevelopment Plan provide for a balance of commercial and residential uses, and the need to assure robust multi-modal transportation.

POLICY 6.7	Promote high quality urban design on commercial streets.
POLICY 6.9	Regulate uses so that traffic impacts and parking problems are minimized.

The Project is consistent with and implements the Commerce and Industry Element by creating approximately 10,000 perm ant jobs and thousands of ongoing construction job opportunities throughout the build out of the Project. Both the Candlestick Point Subarea Plan and the Hunters Point Shipyard Area Plan contain policies that call for the commercial development on underutilized land that will include between 2.65 and 5 million square feet of research and development and office uses in addition to several other job creating uses. Furthermore, the Project includes a robust community benefit package of job training and placement commitments from the developer.

RECREATION AND OPEN SPACE ELEMENT

The principle objectives of the Recreation and Open Space Element are to preserve large areas of open space sufficient to meet the long-range needs of the Bay Region, develop and maintain a diversified and balanced citywide system of high quality public open space, provide a continuous public open space along the shoreline, and provide opportunities for recreation and the enjoyment of open space in every neighborhood.

The following objectives and policies are relevant to the Project:

OBJECTIVE 1 PRESERVE LARGE AREAS OF OPEN SPACE SUFFICIENT TO MEET THE LONG-RANGE NEEDS OF THE BAY REGION.

Exhibit A to Resolution No. 18101Case No 2007.0946BEMTZRUHearing Date: June 3, 2010Candlestick Point – Hunters Point Shipyard Phase 2
General Plan Findings and Planning Code Section
101.1 Findings

- POLICY 1.1 Protect the natural character of regional open spaces and place high priority on acquiring open spaces noted for unique natural qualities.
- POLICY 1.3 Increase the accessibility of regional parks by locating new parks near population centers, establishing low user costs, improving public transit service to parks and creating regional bike and hiking trails.

OBJECTIVE 2 DEVELOP AND MAINTAIN A DIVERSIFIED AND BALANCED CITYWIDE SYSTEM OF HIGH QUALITY PUBLIC OPEN SPACE.

- POLICY 2.1 Provide an adequate total quantity and equitable distribution of public open spaces throughout the City.
- POLICY 2.2 Preserve existing public open space.
- POLICY 2.3 Preserve sunlight in public open spaces.
- POLICY 2.6 Make open spaces accessible to people with special needs.

POLICY 2.7 Acquire additional open space for public use.

- POLICY 2.8 Develop a recreational trail system that links city parks and public open space, ridge lines and hilltops, the Bay and ocean, and neighborhoods, and ties into the regional hiking trail system.
- POLICY 2.9 Maintain and expand the urban forest.

POLICY 2.12 Expand community garden opportunities throughout the City.

POLICY 2.13 Preserve and protect significant natural resource areas.

OBJECTIVE 3 PROVIDE CONTINUOUS PUBLIC OPEN SPACE ALONG THE SHORELINE UNLESS PUBLIC ACCESS CLEARLY CONFLICTS WITH MARITIME USES OR OTHER USES REQUIRING A WATERFRONT LOCATION.

POLICY 3.1 Assure that new development adjacent to the shoreline capitalizes on its unique waterfront location, considers shoreline land use provisions, improves visual and physical access to the water, and conforms with urban design policies.

POLICY 3.2 Maintain and improve the quality of existing shoreline open space.

Case No 2007.0946BEMTZRU Candlestick Point - Hunters Point Shipyard Phase 2 General Plan Findings and Planning Code Section 101.1 Findings

POLICY 3.3	Create the Bay and Coastal Trails around the perimeter of the City which links open space along the shoreline and provides for maximum waterfront access.
POLICY 3.5	Provide new public open spaces along the shoreline.
OBJECTIVE 4	PROVIDE OPPORTUNITIES FOR RECREATION AND THE ENJOYMENT OF OPEN SPACE IN EVERY SAN FRANCISCO NEIGHBORHOOD.
POLICY 4.5	Require private usable outdoor open space in new residential development.
POLICY 4.6	Assure the provision of adequate public open space to serve new residential development.
POLICY 4.7	Provide open space to serve neighborhood commercial districts.

The Project is consistent with and implements the Recreation and Open Space Element in that it includes approximately 336 acres of open space to be created, preserved, or improved in conjunction with new development. The Project includes a wide mix of open space and recreational opportunities including an improved and reconfigured Candlestick Point State Recreation Area (as authorized through SB 792). The Project also includes a wide distribution of City parks that would include playing fields and courts, community gardens, and dog runs among other activities. Generous amounts of land are to be improved or restored as natural areas. The Project provides for a continuous series of open spaces along the shoreline

Provide open space to serve neighborhood commercial districts.

The Project does include tall buildings (towers) within both Candlestick Point and Hunters Point Shipyard. Design guidelines and development standards included in the Design for Development documents dictate careful and thorough consideration of the placement of towers relative to the open space network, so that impacts are minimized on balance. Any towers that could potentially impact properties under the jurisdiction of the Department of Recreation and Parks would be required to complete shadow studies to assure that they meet the requirements of Planning Code Section 295.

TRANSPORTATION

with the Bay Trail being one of its main features.

The Transportation Element is largely concerned with the movement of people and goods. It addresses the need for multi-modal streets and facilities, implementation of the City's transit-first policy, the need to limit parking and auto capacity on the roads, and ways to incentivize travel by transit, bike and by foot. It also addresses the relationship between transportation and land use and how the two should be coordinated to reduce the need for auto trips.

The following objectives and policies are relevant to the Project:

OBJECTIVE 1 MEET THE NEEDS OF ALL RESIDENTS AND VISITORS FOR SAFE, CONVENIENT AND INEXPENSIVE TRAVEL WITHIN SAN FRANCISCO

Case No 2007.0946BEMTZRU Candlestick Point – Hunters Point Shipyard Phase 2 General Plan Findings and Planning Code Section 101.1 Findings

AND BETWEEN THE CITY AND OTHER PARTS OF THE REGION WHILE MAINTAINING THE HIGH QUALITY LIVING ENVIRONMENT OF THE BAY AREA.

POLICY 1.1 Involve citizens in planning and developing transportation facilities and services, and in further defining objectives and policies as they relate to district plans and specific projects.

POLICY 1.2 Ensure the safety and comfort of pedestrians throughout the city.

POLICY 1.3 Give priority to public transit and other alternatives to the private automobile as the means of meeting San Francisco's transportation needs, particularly those of commuters.

- POLICY 1.4 Increase the capacity of transit during the off-peak hours.
- POLICY 1.5 Coordinate regional and local transportation systems and provide for interline transit transfers.
- POLICY 1. 6 Ensure choices among modes of travel and accommodate each mode when and where it is most appropriate.

OBJECTIVE 2 USE THE TRANSPORTATION SYSTEM AS A MEANS FOR GUIDING DEVELOPMENT AND IMPROVING THE ENVIRONMENT.

- POLICY 2.1 Use rapid transit and other transportation improvements in the city and region as the catalyst for desirable development, and coordinate new facilities with public and private development.
- POLICY 2.2 Reduce pollution, noise and energy consumption.

POLICY 2.4 Organize the transportation system to reinforce community identity, improve linkages among interrelated activities and provide focus for community activities.

- POLICY 2.5 Provide incentives for the use of transit, carpools, vanpools, walking and bicycling and reduce the need for new or expanded automobile and automobile parking facilities.
- POLICY 2.6 In conversion and re-use of inactive military bases, provide for a balanced, multi-modal transportation system that is consistent with and complementary to the planned land use and the local and regional transportation system.

Case No 2007.0946BEMTZRU Candlestick Point – Hunters Point Shipyard Phase 2 General Plan Findings and Planning Code Section 101.1 Findings

OBJECTIVE 9 IMPROVE BICYCLE ACCESS TO SAN FRANCISCO FROM ALL OUTLYING CORRIDORS.

POLICY 9.2 Where bicycles are prohibited on roadway segments, provide parallel routes accessible to bicycles or shuttle services that transport bicycles.

OBJECTIVE 11 ESTABLISH PUBLIC TRANSIT AS THE PRIMARY MODE OF TRANSPORTATION IN SAN FRANCISCO AND AS A MEANS THROUGH WHICH TO GUIDE FUTURE DEVELOPMENT AND IMPROVE REGIONAL MOBILITY AND AIR QUALITY.

POLICY 11.1 Maintain and improve the Transit Preferential Streets program to make transit more attractive and viable as a primary means of travel.

POLICY 11.3 Encourage development that efficiently coordinates land use with transit service, requiring that developers address transit concerns as well as mitigate traffic problems.

OBJECTIVE 12 DEVELOP AND IMPLEMENT PROGRAMS IN THE PUBLIC AND PRIVATE SECTORS, WHICH WILL SUPPORT CONGESTION MANAGEMENT AND AIR QUALITY OBJECTIVES, MAINTAIN MOBILITY AND ENHANCE BUSINESS VITALITY AT MINIMUM COST.

POLICY 12.1 Develop and implement strategies which provide incentives for individuals to use public transit, ridesharing, bicycling and walking to the best advantage, thereby reducing the number of single occupant auto trips.

POLICY 12.2 Build on successful efforts implemented at numerous private sector worksites, such as the downtown Transportation Brokerage Program and voluntary programs, and adapt such programs for application in new areas as appropriate.

POLICY 12.3 Implement private and public sector TDM programs which support each other and explore opportunities for private-public responsibility in program implementation.

POLICY 12.4 Encourage private and public sector cooperation in the promotion of alternative work programs designed to reduce congestion and the number of automobile trips.

OBJECTIVE 13 PROMOTE THE DEVELOPMENT OF MARKETING STRATEGIES THAT ENCOURAGE AND FACILITATE THE USE OF TRANSIT AND OTHER ALTERNATIVES TO THE SINGLE-OCCUPANT AUTOMOBILE FOR

Case No 2007.0946BEMTZRU Candlestick Point -- Hunters Point Shipyard Phase 2 General Plan Findings and Planning Code Section 101.1 Findings

SHOPPING, RECREATION, CULTURAL AND OTHER NON-WORK TRIPS.

POLICY 13.1 Encourage the use of alternatives to the automobile for all age groups in the advertisement of business, recreational and cultural attractions by identifying their proximity to transit facilities and significant landmarks.

OBJECTIVE 14 DEVELOP AND IMPLEMENT A PLAN FOR OPERATIONAL CHANGES AND LAND USE POLICIES THAT WILL MAINTAIN MOBILITY AND SAFETY DESPITE A RISE IN TRAVEL DEMAND THAT COULD OTHERWISE RESULT IN SYSTEM CAPACITY DEFICIENCIES.

POLICY 14.1 Reduce road congestion on arterials through the implementation of traffic control strategies, such as traffic signal-light synchronization (consistent with posted speed limits) and turn controls, that improve vehicular flow without impeding movement for pedestrians and bicyclists.

POLICY 14.2 Ensure that traffic signals are timed and phased to emphasize transit, pedestrian, and bicycle traffic as part of a balanced multi-modal transportation system.

POLICY 14.4 Reduce congestion by encouraging alternatives to the single occupant auto through the reservation of right-of-way and enhancement of other facilities dedicated to multiple modes of transportation.

POLICY 14.8 Implement land use controls that will support a sustainable mode split, and encourage development that limits the intensification of automobile use.

OBJECTIVE 15 ENCOURAGE ALTERNATIVES TO THE AUTOMOBILE AND REDUCED TRAFFIC LEVELS ON RESIDENTIAL STREETS THAT SUFFER FROM EXCESSIVE TRAFFIC THROUGH THE MANAGEMENT OF TRANSPORTATION SYSTEMS AND FACILITIES.

- POLICY 15.1 Discourage excessive automobile traffic on residential streets by incorporating traffic-calming treatments.
- OBJECTIVE 16 DEVELOP AND IMPLEMENT PROGRAMS THAT WILL EFFICIENTLY MANAGE THE SUPPLY OF PARKING AT EMPLOYMENT CENTERS THROUGHOUT THE CITY SO AS TO DISCOURAGE SINGLE-OCCUPANT RIDERSHIP AND ENCOURAGE RIDESHARING, TRANSIT AND OTHER ALTERNATIVES TO THE SINGLE-OCCUPANT AUTOMOBILE.

-15-

Case No 2007.0946BEMTZRU Candlestick Point – Hunters Point Shipyard Phase 2 General Plan Findings and Planning Code Section 101.1 Findings

POLICY 16.1 Reduce parking demand through the provision of comprehensive information that encourages the use of alternative modes of transportation. POLICY 16.3 Reduce parking demand through the provision of incentives for the use of carpools and vanpools at new and existing parking facilities throughout the City. POLICY 16.4 Manage parking demand through appropriate pricing policies including the use of premium rates near employment centers well-served by transit, walking and bicycling, and progressive rate structures to encourage turnover and the efficient use of parking. POLICY 16.5 Reduce parking demand through limiting the absolute amount of spaces and prioritizing the spaces for short-term and ride-share uses POLICY 16.6 Encourage alternatives to the private automobile by locating public transit access and ride-share vehicle and bicycle parking at more close-in and convenient locations on-site, and by locating parking facilities for singleoccupant vehicles more remotely. **OBJECTIVE 18** ESTABLISH A STREET HIERARCHY SYSTEM IN WHICH THE FUNCTION AND DESIGN OF EACH STREET ARE CONSISTENT WITH THE CHARACTER AND USE OF ADJACENT LAND. POLICY 18.2 Design streets for a level of traffic that serves, but will not cause a detrimental impact on adjacent land uses, or eliminate the efficient and safe movement of transit vehicles and bicycles. POLICY 18.4 Discourage high-speed through traffic on local streets in residential areas through traffic "calming" measures that are designed not to disrupt transit service or bicycle movement, including: Sidewalk bulbs and widenings at intersections and street entrances; Lane off-sets and traffic bumps; Narrowed traffic lanes with trees, landscaping and seating areas; and colored and/or textured sidewalks and crosswalks. POLICY 18.5 Mitigate and reduce the impacts of automobile traffic in and around parks and along shoreline recreation areas. GIVE FIRST PRIORITY TO IMPROVING TRANSIT SERVICE **OBJECTIVE 20** THROUGHOUT THE CITY, PROVIDING A CONVENIENT AND

Case No 2007.0946BEMTZRU Candlestick Point – Hunters Point Shipyard Phase 2 General Plan Findings and Planning Code Section 101.1 Findings

EFFICIENT SYSTEM AS A PREFERABLE ALTERNATIVE TO AUTOMOBILE USE.

POLICY 20.1 Give priority to transit vehicles based on a rational classification system of transit preferential streets

POLICY 20.2 Reduce, relocate or prohibit automobile facility features on transit preferential streets, such as driveways and loading docks, to avoid traffic conflicts and automobile congestion.

POLICY 20.3 Develop transit preferential treatments according to established guidelines.

POLICY 20.5 Place and maintain all sidewalk elements, including passenger shelters, benches, trees, newsracks, kiosks, toilets, and utilities at appropriate transit stops according to established guidelines.

POLICY 20.9 Improve inter-district and intra-district transit service.

POLICY 20.14 Engage new technologies that will emphasize and improve transit services on transit preferential streets.

OBJECTIVE 23 IMPROVE THE CITY'S PEDESTRIAN CIRCULATION SYSTEM TO PROVIDE FOR EFFICIENT, PLEASANT, AND SAFE MOVEMENT.

POLICY 23.1 Provide sufficient pedestrian movement space with a minimum of pedestrian congestion in accordance with a pedestrian street classification system.

POLICY 23.2 Widen sidewalks where intensive commercial, recreational, or institutional activity is present, sidewalks are congested and where residential densities are high.

POLICY 23.3 Maintain a strong presumption against reducing sidewalk widths, eliminating crosswalks and forcing indirect crossings to accommodate automobile traffic.

The Project does contemplate the narrowing of sidewalks on a portion of Ingalls to assure adequate room for continued light-industrial on-street loading and parking while increasing the road's capacity to handle additional traffic from the development. Such action is necessary to implement several important objectives and policies of the Commerce and Industry Element, including improving viability of existing industry and maintenance of a diverse economic base. To harmonize these policies with those designed to protect pedestrian circulation, the Project minimizes the narrowing along Ingalls to the extent feasible.

Case No 2007.0946BEMTZRU Candlestick Point – Hunters Point Shipyard Phase 2 General Plan Findings and Planning Code Section 101.1 Findings

- POLICY 23.4 Tow-away lanes should not be approved, and removal should be considered, if they impair existing and potential pedestrian usage and level of service on abutting sidewalks, as well as the needs of transit operation on the street.
- POLICY 23.5 Minimize obstructions to through pedestrian movement on sidewalks by maintaining an unobstructed width that allows for passage of people, strollers and wheelchairs.
- POLICY 23.6 Ensure convenient and safe pedestrian crossings by minimizing the distance pedestrians must walk to cross a street.

OBJECTIVE 24 IMPROVE THE AMBIENCE OF THE PEDESTRIAN ENVIRONMENT.

POLICY 24.2 Maintain and expand the planting of street trees and the infrastructure to support them.

POLICY 24.3 Install pedestrian-serving street furniture where appropriate.

- POLICY 24.5 Where consistent with transportation needs, transform streets and alleys into neighborhood-serving open spaces or "living streets", especially in neighborhoods deficient in open space.
- OBJECTIVE 26 CONSIDER THE SIDEWALK AREA AS AN IMPORTANT ELEMENT IN THE CITYWIDE OPEN SPACE SYSTEM.

OBJECTIVE 27 ENSURE THAT BICYCLES CAN BE USED SAFELY AND CONVENIENTLY AS A PRIMARY MEANS OF TRANSPORTATION, AS WELL AS FOR RECREATIONAL PURPOSES.

- POLICY 27.9 Identify and expand recreational bicycling opportunities.
- POLICY 27.10 Accommodate bicycles in the design and selection of traffic control facilities.
- POLICY 27.12 Ensure completion of the Bay Trail in San Francisco.
- OBJECTIVE 28 PROVIDE SECURE AND CONVENIENT PARKING FACILITIES FOR BICYCLES.
- POLICY 28.1 Provide secure bicycle parking in new governmental, commercial, and residential developments.

POLICY 28.2 Provide secure bicycle parking at existing city buildings and facilities and encourage it in existing commercial and residential buildings.

Case No 2007.0946BEMTZRU Candlestick Point – Hunters Point Shipyard Phase 2 General Plan Findings and Planning Code Section 101.1 Findings

POLICY 28.3	Provide parking facilities which are safe, secure, and convenient.
POLICY 28.5	Provide bicycle parking at major recreational facilities and at all large sports, cultural, or other heavily attended events.
OBJECTIVE 30	ENSURE THAT THE PROVISION OF NEW OR ENLARGED PARKING FACILITIES DOES NOT ADVERSELY AFFECT THE LIVABILITY AND DESIRABILITY OF THE CITY AND ITS VARIOUS NEIGHBORHOODS.
POLICY 30.1	Assure that new or enlarged parking facilities meet need, locational and design criteria.
POLICY 30.2	Discourage the proliferation of surface parking as an interim land use, particularly where sound residential, commercial or industrial buildings would be demolished pending other development.

The Candlestick Point Subarea Plan, the Hunters Point Shipyard Area Plan, the BVHP Redevelopment Plan and the Shipyard Redevelopment Plan generally discourage surface parking, except in connection with the football stadium. However, as recognized in these plans, in some instances, surface parking may be appropriate on an interim basis through the phasing of the Project.

POLICY 30.7 Limit and screen from view from public access areas parking facilities over the water, and near the water's edge where such parking interferes with public access. **OBJECTIVE 31** ESTABLISH PARKING RATES AND OFF-STREET PARKING FARE STRUCTURES TO REFLECT THE FULL COSTS, MONETARY AND ENVIRONMENTAL, OF PARKING IN THE CITY. POLICY 31.1 Set rates to encourage short-term over long term automobile parking. POLICY 31.3 Encourage equity between drivers and non-drivers by offering transit fare validations and/or cash-out parking programs where off-street parking is validated or subsidized. **OBJECTIVE 34** RELATE THE AMOUNT OF PARKING IN RESIDENTIAL AREAS AND NEIGHBORHOOD COMMERCIAL DISTRICTS TO THE CAPACITY OF THE CITY'S STREET SYSTEM AND LAND USE PATTERNS. POLICY 34.1 Regulate off-street parking in new housing so as to guarantee needed spaces without requiring excesses and to encourage low auto ownership in neighborhoods that are well served by transit and are convenient to neighborhood shopping.

-19-

Case No 2007.0946BEMTZRU Candlestick Point – Hunters Point Shipyard Phase 2 General Plan Findings and Planning Code Section 101.1 Findings

POLICY 34.3	Permit minimal or reduced off-street parking supply for new buildings in residential and commercial areas adjacent to transit centers and along transit preferential streets.
OBJECTIVE 35	MEET SHORT-TERM PARKING NEEDS IN NEIGHBORHOOD SHOPPING DISTRICTS CONSISTENT WITH PRESERVATION OF A DESIRABLE ENVIRONMENT FOR PEDESTRIANS AND RESIDENTS.
POLICY 35.1	Provide convenient on-street parking specifically designed to meet the needs of shoppers dependent upon automobiles.
POLICY 35.2	Assure that new neighborhood shopping district parking facilities and other auto-oriented uses meet established guidelines.

The Project is consistent with and implements the Transportation Element in that it establishes land use patterns with complementary uses in close proximity to one another and uses are sensibly limited to planned transit, pedestrian, bicycle, and other transportation improvements. The Project includes new streets and transportation facilities that emphasize travel by transit, bike and by foot. It includes robust pedestrian streetscape improvements that make travelling by bike and by foot safe, comfortable and enjoyable. In addition, these improvements reach into existing neighborhoods so as to form a single urban fabric and transportation network encompassing the new development and the surrounding areas. The Project includes a dedicated right-of-way for transit to assure its prominence and reliability, including a direct connection to Hunters Point Shipyard over a new bridge over Yosemite Slough. The Project's Transportations. Such transit improvements will serve existing neighborhoods as well as the new development. The Project limits the number of off-street parking spaces and manages parking and loading in a strategic way to assure land use efficiency and urban design considerations over parking convenience.

URBAN DESIGN PLAN

The Urban Design Element addresses the physical character and order of the City. It establishes objectives and polices dealing with the city pattern, conservation (both of natural areas and historic structures), major new developments, and neighborhood environment. It discusses meeting "human needs", largely by assuring quality living environments, and by protecting and enhancing those characteristics of development that make San Francisco special.

The following objectives and policies are relevant to the Project:

OBJECTIVE 1 EMPHASIS OF THE CHARACTERISTIC PATTERN WHICH GIVES TO THE CITY AND ITS NEIGHBORHOODS AN IMAGE, A SENSE OF PURPOSE, AND A MEANS OF ORIENTATION.

Case No 2007.0946BEMTZRU Candlestick Point – Hunters Point Shipyard Phase 2 General Plan Findings and Planning Code Section 101.1 Findings

POLICY 1.1 Recognize and protect major views in the city, with particular attention to those of open space and water. POLICY 1.2 Recognize, protect and reinforce the existing street pattern, especially as it is related to topography. POLICY 1.3 Recognize that buildings, when seen together, produce a total effect that characterizes the city and its districts. POLICY 1.4 Protect and promote large-scale landscaping and open space that define districts and topography. POLICY 1.5 Emphasize the special nature of each district through distinctive landscaping and other features. POLICY 1.6 Make centers of activity more prominent through design of street features and by other means. POLICY 1.7 Recognize the natural boundaries of districts, and promote connections between districts. CONSERVATION OF RESOURCES WHICH PROVIDE A SENSE OF **OBJECTIVE 2** NATURE, CONTINUITY WITH THE PAST, AND FREEDOM FROM OVERCROWDING. POLICY 2.1 Preserve in their natural state the few remaining areas that have not been

The Project calls for the reconfiguration of the Candlestick Point State Recreation Area as provided for in SB 792. While there would be a small net reduction in acreage to the State Park, the Candlestick Point Sub-Area Plan calls for full improvement of these shoreline park and open space areas, including substantial area that is currently unimproved, offers limited access, and is only used periodically for stadium parking. The Project thus enables a fully realized Candlestick Point State Recreation Area, consistent with the vision set forth in SB 792 and the State Parks General Plan. Furthermore, the Project would accommodate the creation of an additional 240 acres of parks and open space in addition to the Candlestick Point State Recreation Area.

developed by man.

POLICY 2.2 Limit improvements in other open spaces having an established sense of nature to those that are necessary, and unlikely to detract from the primary values of the open space.
POLICY 2.3 Avoid encroachments on San Francisco Bay that would be inconsistent with

the Bay Plan or the needs of the city's residents.

Exhibit A to Resolution No. 18101	Case No 2007.0946BEMTZRU
Hearing Date: June 3, 2010	Candlestick Point – Hunters Point Shipyard Phase 2
	General Plan Findings and Planning Code Section
· · ·	101.1 Findings

- POLICY 2.4 Preserve notable landmarks and areas of historic, architectural or aesthetic value, and promote the preservation of other buildings and features that provide continuity with past development.
- POLICY 2.7 Recognize and protect outstanding and unique areas that contribute in an extraordinary degree to San Francisco's visual form and character.
- POLICY 2.8 Maintain a strong presumption against the giving up of street areas for private ownership or use, or for construction of public buildings.
- POLICY 2.9 Review proposals for the giving up of street areas in terms of all the public values that streets afford.
- POLICY 2.10 Permit release of street areas, where such release is warranted, only in the least extensive and least permanent manner appropriate to each case.
- OBJECTIVE 3 MODERATION OF MAJOR NEW DEVELOPMENT TO COMPLEMENT THE CITY PATTERN, THE RESOURCES TO BE CONSERVED, AND THE NEIGHBORHOOD ENVIRONMENT.
- POLICY 3.1 Promote harmony in the visual relationships and transitions between new and older buildings.
- POLICY 3.3 Promote efforts to achieve high quality of design for buildings to be constructed at prominent locations.
- POLICY 3.4 Promote building forms that will respect and improve the integrity of open spaces and other public areas.
- POLICY 3.5 Relate the height of buildings to important attributes of the city pattern and to the height and character of existing development.
- POLICY 3.7 Recognize the special urban design problems posed in development of large properties.
- POLICY 3.8 Discourage accumulation and development of large properties, unless such development is carefully designed with respect to its impact upon the surrounding area and upon the city.
- OBJECTIVE 4 IMPROVEMENT OF THE NEIGHBORHOOD ENVIRONMENT TO INCREASE PERSONAL SAFETY, COMFORT, PRIDE AND OPPORTUNITY.
- POLICY 4.1 Protect residential areas from the noise, pollution and physical danger of excessive traffic.

Case No 2007.0946BEMTZRU Candlestick Point – Hunters Point Shipyard Phase 2 General Plan Findings and Planning Code Section 101.1 Findings

POLICY 4.2 Provide buffering for residential properties when heavy traffic cannot be avoided. POLICY 4.3 Provide adequate lighting in public areas. POLICY 4.4 Design walkways and parking facilities to minimize danger to pedestrians. POLICY 4.5 Provide adequate maintenance for public areas. POLICY 4.6 Emphasize the importance of local centers providing commercial and government services. POLICY 4.7 Encourage and assist in voluntary programs for neighborhood improvement. POLICY 4.8 Provide convenient access to a variety of recreation opportunities. POLICY 4.9 Maximize the use of recreation areas for recreational purposes. POLICY 4.10 Encourage or require the provision of recreation space in private development. POLICY 4.11 Make use of street space and other unused public areas for recreation, particularly in dense neighborhoods, such as those close to downtown, where land for traditional open spaces is more difficult to assemble. POLICY 4.12 Install, promote and maintain landscaping in public and private areas. POLICY 4.13 Improve pedestrian areas by providing human scale and interest.

The Project is consistent with and implements the Urban Design Element in that it enables the establishment of new vibrant mixed-use neighborhoods on currently underutilized land. Pursuant to the policies of the new Candlestick Point Sub-Area Plan, Bayview Hunters Point Area Plan, and amendments to the BVHP Redevelopment Plan and the Shipyard Redevelopment Plan, development patterns typical of San Francisco would be applied to the new neighborhoods. These would include but not be limited to: the extension of the existing street grid, incorporation of ample open space with a wide variety of configurations and programming, particular attention placed on the design of streets and other public realm elements, with particular attention given to how buildings interface with the public realm, and emphasis on pedestrian and bicyclist safety and comfort in the design of the streets.

The Project would be large scale in nature. However, the development standards and design guidelines contained in the Design for Development documents ensure that the development fits within its San Francisco context. Policies within these regulating plans call for fine-grained networks of typical San Francisco-sized blocks, a wide variety of building types and sizes, and the need to provide a human-scale

Case No 2007.0946BEMTZRU Candlestick Point – Hunters Point Shipyard Phase 2 General Plan Findings and Planning Code Section 101.1 Findings

interface with the street and public realm. To assure that large buildings and towers do not overwhelm their surroundings, the Design for Development documents contain policies that require a full host of design and siting considerations including, but not limited to, the following: (1) the effect of such buildings on shadows, wind, and views; (2) the aesthetic effect of large buildings and towers on the surrounding streets; (3) the perception of such buildings from afar; and (4) the relationship of such buildings to geographic features such as Bayview Hill, Hunters Point Hill, and the surrounding Bay.

In keeping with the Urban Design Element's preservation related objectives and policies, the Shipyard Redevelopment Plan and its associated documents calls for the preservation of several significant buildings and the construction of a heritage park that will, among other things, commemorate the Shipyard's history. The Project proposes that other cultural elements be incorporated into the design, including elements that will celebrate the local African-American population and the Shipyard's existing artists.

ENVIRONMENTAL PROTECTION ELEMENT

The Environmental Protection Element is concerned with protecting the natural environment within San Francisco's urban context. The element provides objectives and policies for the following topics: the Bay, ocean and shoreline, air, fresh water, land, flora and fauna, transportation noise, and energy.

The following objectives and policies are relevant to the Project:

OBJECTIVE 1	ACHIEVE A PROPER BALANCE AMONG THE CONSERVATION, UTILIZATION, AND DEVELOPMENT OF SAN FRANCISCO'S NATURAL RESOURCES.
Policy 1.1	Conserve and protect the natural resources of San Francisco.
Policy 1.2	Improve the quality of natural resources.
Policy 1.3	Restore and replenish the supply of natural resources.
Policy 1.4	Assure that all new development meets strict environmental quality standards and recognizes human needs.
OBJECTIVE 3	MAINTAIN AND IMPROVE THE QUALITY OF THE BAY, OCEAN, AND SHORELINE AREAS.
Policy 3.1	Cooperate with and otherwise support regulatory programs of existing regional, state, and federal agencies dealing with the Bay, ocean, and shorelines.
Policy 3.2	Promote the use and development of shoreline areas consistent with the General Plan and the best interests of San Francisco.

Case No 2007.0946BEMTZRU Candlestick Point – Hunters Point Shipyard Phase 2 General Plan Findings and Planning Code Section 101.1 Findings

OBJECTIVE 7 ASSURE THAT THE LAND RESOURCES IN SAN FRANCISCO ARE USED IN WAYS THAT BOTH RESPECT AND PRESERVE THE NATURAL VALUES OF THE LAND AND SERVE THE BEST INTERESTS OF ALL THE CITY'S CITIZENS. POLICY 7.1 Preserve and add to public open space in accordance with the objectives and policies of the Recreation and Open Space Element. POLICY 7.3 Require that filling of land adhere to the highest standards of soils engineering consistent with the proposed use. **OBJECTIVE 8** ENSURE THE PROTECTION OF PLANT AND ANIMAL LIFE IN THE CITY. Policy 8.1 Cooperate with and otherwise support the California Department of Fish and Game and its animal protection programs. Policy 8.2 Protect the habitats of known plant and animal species that require a relatively natural environment. Policy 8.3 Protect rare and endangered species. **OBJECTIVE 10** MINIMIZE THE IMPACT OF NOISE ON AFFECTED AREAS. **OBJECTIVE 11** PROMOTE LAND USES THAT ARE COMPATIBLE WITH VARIOUS TRANSPORTATION NOISE LEVELS. Policy 11.1 Discourage new uses in areas in which the noise level exceeds the noise compatibility guidelines for that use. Policy 11.3 Locate new noise-generating development so that the noise impact is reduced. **OBJECTIVE 15** INCREASE THE ENERGY EFFICIENCY OF TRANSPORTATION AND ENCOURAGE LAND USE PATTERNS AND METHODS OF TRANSPORTATION WHICH USE LESS ENERGY. POLICY 15.3 Encourage an urban design pattern that will minimize travel requirements among working, shopping, recreation, school and childcare areas.

The Project is consistent with and implements the Environmental Protection Element in that it calls for mixed-use, high density, transit-friendly, sustainable development. Moreover, the Project provides for the improvement and restoration of approximately 261 acres along the shoreline. A reconfiguration of the Candlestick Point State Park Recreation Area has been authorized under SB 792 to accommodate these improvements. The Candlestick Point – Hunters Point Shipyard Phase II Environmental Impact Report (

Case No 2007.0946BEMTZRU Candlestick Point – Hunters Point Shipyard Phase 2 General Plan Findings and Planning Code Section 101.1 Findings

CP-HPS II EIR) considers potential impacts to biological resources, air quality, noise emissions, hazardous material and shoreline related land uses, among many other topics. The CP-HPS II EIR concludes that any potential impacts to biological resources can be mitigated to less than significant levels. The CP-HPS II EIR reaches similar conclusions regarding hazardous material, water quality, and energy. Development of the neighborhoods envisioned in the amended Bayview Hunters Point Redevelopment Plan and Hunters Point Redevelopment Plan would be required to meet City, Regional, State and Federal regulations regarding the protection of potentially vulnerable biological resources, hazardous material clean-up, water quality, emission standards for air quality and noise. The CP- HPS II EIR identifies potential significant and unavoidable impacts regarding noise and air pollutant emissions; these impacts are largely traffic and construction related and are substantially due to the Project's scale and intensity. The Project and all related City approvals are nonetheless consistent with the Environmental Protection Element as the Project satisfies and implements the preponderance of Element's objectives and policies: the Project furthers the Element's emphasis on the need to coordinate land use and transportation and on efficient, compact, and sustainable development; the Project furthers the Element's encouragement of improving and restoring the shoreline and other open spaces.

COMMUNITY FACILITIES ELEMENT

The Community Facilities element addresses police facilities, neighborhood center facilities, fire facilities, library facilities, public health facilities, and touches upon educational facilities, institutional facilities (colleges, etc.) wastewater facilities, and solid waste facilities.

The following objectives and policies are relevant to the Project:

OBJECTIVE 3	ASSURE THAT NEIGHBORHOOD RESIDENTS HAVE ACCESS TO NEEDED SERVICES AND A FOCUS FOR NEIGHBORHOOD ACTIVITIES
POLICY 3.6	Base priority for the development of neighborhood centers on relative need.
OBJECTIVE 4	PROVIDE NEIGHBORHOOD CENTERS THAT ARE RESPONSIVE TO THE COMMUNITY SERVED.
POLICY 4.1	Assure effective neighborhood participation in the initial planning, ongoing programming, and activities of multi-purpose neighborhood centers
OBJECTIVE 5	DEVELOPMENT OF A SYSTEM OF FIREHOUSES WHICH WILL MEET THE OPERATING REQUIREMENTS OF THE FIRE DEPARTMENT IN PROVIDING FIRE PROTECTION SERVICES AND WHICH WILL BE IN HARMONY WITH RELATED PUBLIC SERVICE FACILITIES AND WITH ALL OTHER FEATURES AND FACILITIES OF LAND DEVELOPMENT AND TRANSPORTATION PROVIDED FOR A OTHER SECTIONS OF THE GENERAL PLAN

Case No 2007.0946BEMTZRU Candlestick Point – Hunters Point Shipyard Phase 2 General Plan Findings and Planning Code Section 101.1 Findings

OBJECTIVE 6 DEVELOPMENT OF A PUBLIC LIBRARY SYSTEM IN SAN FRANCISCO WHICH WILL MAKE ADEQUATE AND EFFICIENT LIBRARY SERVICE FREELY AVAILABLE TO EVERYONE WITHIN THE CITY, AND WHICH WILL BE IN HARMONY WITH RELATED PUBLIC SERVICE FACILITIES AND WITH ALL OTHER FEATURES AND FACILITIES OF LAND DEVELOPMENT AND TRANSPORTATION PROVIDED FOR IN OTHER SECTIONS OF THE GENERAL PLAN

The Project is consistent with and implements the Community Facilities Element in that it provides for mixed-use development that includes public uses and community facilities. The Project generally calls for a flexible approach to providing community facilities. It includes approximately 50,000 square feet at Hunters Point Shipyard, along with an additional 50,000 square feet at Candlestick Point that could be used for a wide range of community uses. Among the currently identified uses would be a fire station at Hunters Point Shipyard and a library reading room. The Project also includes a community benefit package that would address needs for educational and health facilities. Because of the long build-out of the Project, the ability to program individual parcels has been largely left open to assure that the appropriate community facility can be identified when the needs arise.

PUBLIC SAFETY ELEMENT

OBJECTIVE 2	REDUCE STRUCTURAL AND NON-STRUCTURAL HAZARDS TO LIFE SAFETY, MINIMIZE PROPERTY DAMAGE AND RESULTING SOCIAL, CULTURAL AND ECONOMIC DISLOCATIONS RESULTING FROM FUTURE DISASTERS.
POLICY 2.1	Assure that new construction meets current structural and life safety standards.
POLICY 2.3	Consider site soils conditions when reviewing projects in areas subject to liquefaction or slope instability.
POLICY 2.9	Consider information about geologic hazards whenever City decisions that will influence land use, building density, building configurations or infrastructure are made.
POLICY 2.12	Enforce state and local codes that regulate the use, storage and transportation of hazardous materials in order to prevent, contain and effectively respond to accidental releases.

The Project is consistent with and implements the Community Safety Element. All improvements, including infrastructure, buildings and open space improvements will be constructed to local seismic standards, taking into account, among other considerations, the geological condition of the soil and where applicable, remediation activity. The Project is proposed to be built to accommodate sea level rise due to global warming.

Case No 2007.0946BEMTZRU Candlestick Point – Hunters Point Shipyard Phase 2 General Plan Findings and Planning Code Section 101.1 Findings

ARTS ELEMENT

The Arts Element is concerned with, among other things, providing guiding principles for the City and County of San Francisco relative to the arts; validating and increasing the role of the arts as a major economic force in the region, and protecting arts organizations and artists through the adoption of policies that will withstand changes in political climate.

The following objectives and policies are relevant to the Project:

OBJECTIVE I-1	RECOGNIZE THE ARTS AS NECESSARY TO THE QUALITY OF LIFE FOR ALL SEGMENTS OF SAN FRANCISCO
POLICY I-3.3	Strive for the highest standards of design of public buildings and grounds and structures placed in the public right of way.
POLICY III-1.3	Protect and assist in the creation of artists' live/work spaces
POLICY III-2.2	Assist in the improvement of arts organizations' facilities and access in order to enhance the quality and quantity of arts offerings
OBJECTIVE VI-1	SUPPORT THE CONTINUED DEVELOPMENT AND PRESERVATION OF ARTISTS' AND ARTS ORGANIZATIONS' SPACES.
POLICY VI-1.6	Insure the active participation of artists and arts organizations in the planning and use of de-commissioned military facilities in San Francisco.
POLICY VI-1.11	Identify, recognize, and support existing arts clusters and, wherever possible, encourage the development of clusters of arts facilities and arts related businesses throughout the city.

The Project is consistent with and implements the Arts Element in that it provides for the preservation and improvement of the existing Hunters Point artist colony (Building 101) along with the reconstruction of other Shipyard artists studios so as to provide approximately 255,000 square feet of improved artist studio and related arts space. The Project locates this space within a central Hunters Point Shipyard village center cultural district with an emphasis on arts-related uses. In addition, the Design for Development documents, which include governing development standards and design guidelines governing the Project, require development of a high quality public realm.

AIR OUALITY ELEMENT

The Air Quality Element is concerned, in part, with reducing the level of pollutants in the air, thus protecting and improving public health, welfare and the quality of life of the citizens of San Francisco and

Case No 2007.0946BEMTZRU Candlestick Point – Hunters Point Shipyard Phase 2 General Plan Findings and Planning Code Section 101.1 Findings

the residents of the metropolitan region. It emphasizes that opportunities for economic growth in the area can be enhanced through implementation of transportation, land use and other policies in harmony with clean air goals.

The following objectives and policies are relevant to Project:

OBJECTIVE 3	DECREASE THE AIR QUALITY IMPACTS OF DEVELOPMENT BY COORDINATION OF LAND USE AND TRANSPORTATION DECISIONS.
POLICY 3.1	Take advantage of the high density development in San Francisco to improve the transit infrastructure and also encourage high density and compact development where an extensive transportation infrastructure exists.
POLICY 3.2	Encourage mixed land use development near transit lines and provide retail and other types of service oriented uses within walking distance to minimize automobile dependent development
POLICY 3.6	Link land use decision making policies to the availability of transit and consider the impacts of these policies on the local and regional transportation system
POLICY 3.8	Promote the development of non-polluting industries and insist on compliance with established industrial emission control regulations by existing industries.
POLICY 3.9	Encourage and require planting of trees in conjunction with new development to enhance pedestrian environment and select species of trees that optimize achievement of air quality goals
OBJECTIVE 5	MINIMIZE PARTICULATE MATTER EMISSIONS FROM ROAD AND CONSTRUCTION SITES.
POLICY 5.1	Continue policies to minimize particulate matter emissions during road and building construction and demolition.
OBJECTIVE 6	LINK THE POSITIVE EFFECTS OF ENERGY CONSERVATION AND WASTE MANAGEMENT TO EMISSION REDUCTIONS.
POLICY 6.2	Encourage recycling to reduce emissions from manufacturing of new materials in San Francisco and the region.

The Project is consistent with and implements the Air Quality Element in that it calls for mixed-use, high density, multi-modal, sustainable development that will enable efficient use of land and encourage travel by

Case No 2007.0946BEMTZRU Candlestick Point – Hunters Point Shipyard Phase 2 General Plan Findings and Planning Code Section 101.1 Findings

transit, bicycle and by foot, thereby reducing auto use. The Design for Development documents governing development of the Project encourage other sustainable features including storm water "low-impact" development, energy-saving design, and robust tree planting and landscaping through the streets and open spaces. While the CP-HPS II EIR identifies potential significant and unavoidable impacts regarding air pollutant emissions, the impacts are largely traffic related, which, in turn, is substantially due to the Project's scale. The Project is nonetheless consistent with the Air Quality Element because it satisfies and implements the preponderance of Element's objectives and policies; most importantly, the Project furthers the Element's emphasis on coordinating land use and transportation and on efficient and compact development.

Case No 2007.0946BEMTZRU Candlestick Point – Hunters Point Shipyard Phase 2 General Plan Findings and Planning Code Section 101.1 Findings

General Plan Priority Finding (Planning Code Section 101.1 Findings)

Planning Code Section 101.1(b) establishes eight priority policies and is a basis by which differences between competing policies in the General Plan are resolved. As described below, the Project is consistent with the eight priority policies set forth in Planning Code Section 101.1(b).

1. That existing neighborhood serving retail uses be preserved and enhanced and future opportunities for resident employment in or ownership of such businesses enhanced.

The Project will preserve and enhance existing neighborhood serving retail uses. The Project includes 885,000 square feet of retail use, including 250,000 square feet of neighborhood serving retail across Candlestick Point and Hunters Point Shipyard. The proposed new retail will not unduly compete with existing neighborhood commercial districts. Indeed, the substantial new residential, research and development, and office uses to be developed as part of the Project will provide additional patrons for existing neighborhood commercial districts, including Third Street. As a part of the CP-HPS II EIR, an urban decay analysis was conducted to assure that the proposed new retail would not unduly compete and cause urban decay to surrounding retail clusters. The analysis concluded that the project would not cause such decay.

2. That existing housing and neighborhood character be conserved and protected in order to preserve the cultural and economic diversity of our neighborhoods.

The Project includes new development on largely undeveloped and underutilized land; it does not call for the redevelopment of existing established neighborhoods. No existing dwelling units outside of Alice Griffith are being contemplated for demolition as part of the project. Alice Griffith will be rebuilt and will include replacement affordable housing units at the same affordable levels. The phasing of the reconstruction of Alice Griffith will ensure that eligible residents may move to their newly updated units from their existing homes without displacement off-site. Furthermore, the Project calls for the new developments to be integrated into the existing Bayview residential fabric by extending the existing street grid into the development, and extending proposed streetscape improvements into the existing neighborhood.

3. That the City's supply of affordable housing be preserved and enhanced.

The Project calls for development that would have a positive effect on the City's affordable housing stock. The Project would provide up to 10,500 new dwelling units. A

-31-

4.

5.

Case No 2007.0946BEMTZRU Candlestick Point – Hunters Point Shipyard Phase 2 General Plan Findings and Planning Code Section 101.1 Findings

large percentage (approximately 32%) of these new units would be below market rate and affordable to a range of incomes, including workforce housing units as well as units for very low, low, and moderate income households. A major component of new development would be the rebuilding of Alice Griffith. Alice Griffith units would be replaced on a one-to-one basis with new mixed income buildings. Phasing of construction would ensure that eligible residents may move to their newly upgraded units from their existing homes without displacement off-site. Alice Griffith would be improved with new housing structures, a more integrated street grid, community facilities and open space.

That commuter traffic not impede MUNI transit service or overburden our streets or neighborhood parking.

The Project's mix of adjacent and complementary land uses and the accompanying transportation and circulation network aim to reduce car usage and encourage walking, bicycling and transit usage. The Project includes significant transit infrastructure enhancements including dedicated transit lanes and transit-priority signaling; enhancements to several existing MUNI lines; and creation of several new lines, including a Bus Rapid Transit line; and new express buses. The capacity of selected street segments would be enhanced to accommodate peak demand associated with the proposed stadium. The Project includes Transportation Demand Management (TDM) measures, including management of the parking supply, that encourage residents, workers, and visitors to use alternative modes of transportation. Thus, on balance, while the Project will increase traffic in its vicinity, it will not impede MUNI transit service or overburden streets or neighborhood parking.

That a diverse economic base be maintained by protecting our industrial and service sectors from displacement due to commercial office development, and that future opportunities for resident employment and ownership in these sectors be enhanced.

The Project would not adversely affect the industrial sector or service sectors. To the contrary, the Project will enhance resident employment and economic opportunity. The Project would include up to 2,650,000 square feet for job-generating uses in a wide range of possible fields including research and development, green technology, life sciences, clean technology, general office, and light industrial. There is the potential for an additional 2,500,000 square feet of such uses if the stadium is not developed. The existing arts colony at Hunters Point Shipyard would be maintained and enhanced. Other jobs would be made available as part of the development's retail and significant open space components. No existing industrial uses would be removed by the project.

Case No 2007.0946BEMTZRU Candlestick Point – Hunters Point Shipyard Phase 2 General Plan Findings and Planning Code Section 101.1 Findings

6.

7.

That the City achieves the greatest possible preparedness to protect against injury and loss of life in an earthquake.

All new construction would be subject to the City's Building Code, Fire Code and other applicable safety standards. Thus, the Project would improve preparedness against injury and loss of life in an earthquake by prompting development that would comply with applicable safety standards, unlike many of the aging existing buildings, particularly at the Shipyard.

That landmarks and historic buildings be preserved.

Structures found to be eligible for listing on the National Register of Historic Places, including Dry Docks 2, 3, and 4, the pumphouses (Buildings 205 and 140), the Gatehouse (Building 204), and the Tool Building (Building 207) would be preserved as the Hunters Point Shipyard Dry Dock and Naval Shipyard Historic District. Furthermore, the Project calls for the establishment for a Heritage Park that, among other things, will celebrate and commemorate the working history of the Shipyard. Buildings identified potential contributors to the Historic District would be further evaluated to determine the feasibility of their preservation and adaptive reuse. Thus, the Project would not adversely affect the preservation of landmarks and historic buildings, particularly in light of the other Priority Policies calling for creation of opportunities for resident employment and affordable housing

8. That our parks and open space and their access to sunlight and vistas be protected from development.

The Project would not adversely affect existing open spaces or their access to sunlight and vistas. The Project would include approximately 336 acres of open space (roughly half the land area of the site) including the improved Candlestick Point State Recreation Area, and development of new dual use sports fields as part of the stadium alternative. A reconfiguration of the Candlestick Point State Recreation Area has been authorized through SB 792 that will help with its ongoing planning, operation, and maintenance, as well as its integration into the redevelopment of Candlestick Point and the Hunters Point Shipyard. Parks and open space would be programmed for a wide variety of passive and active recreational opportunities and would assure all residents, workers, and visitors will have nearby access to open space. The Project includes extension of the City's street grid in a manner that will help assure preservation of public views to the Bay. In addition, the Design for Development documents call for the careful placement of tall buildings to guard against undo shadow and wind impacts to the public realm.

-33-