BOARD of SUPERVISORS



City Hall Dr. Carlton B. Goodlett Place, Room 244 San Francisco 94102-4689 Tel. No. 554-5184 Fax No. 554-5163 TDD/TTY No. 554-5227

MEMORANDUM

LAND USE AND TRANSPORTATION COMMITTEE

SAN FRANCISCO BOARD OF SUPERVISORS

- TO: Supervisor Mark Farrell, Chair Land Use and Transportation Committee
- FROM: Erica Major, Assistant Clerk, Land Use and Transportation Committee
- DATE: October 24, 2017

SUBJECT: **COMMITTEE REPORT, BOARD MEETING** Tuesday, October 24, 2017

The following file should be presented as a **COMMITTEE REPORT** at the Board meeting, Tuesday, October 24, 2017. This item was acted upon at the Committee Meeting on Monday, October 23, 2017, at 1:30 p.m., by the votes indicated.

Item No. 41 File No. 170987

Resolution approving the Compromise Title Settlement and Land Exchange Agreement for Pier 70 between the City and the California State Lands Commission in furtherance of the Pier 70 Mixed Use Project located at Pier 70; and adopting findings under the California Environmental Quality Act.

REFERRED WITHOUT RECOMMENDATION AS A COMMITTEE REPORT

Vote: Supervisor Mark Farrell - Aye Supervisor Aaron Peskin - Aye Supervisor Katy Tang - Aye

c: Board of Supervisors Angela Calvillo, Clerk of the Board Alisa Somera, Legislative Deputy Director Jon Givner, Deputy City Attorney File No. <u>170987</u>

Committee Item No. <u>3</u> Board Item No. <u>4</u>।

COMMITTEE/BOARD OF SUPERVISORS

AGENDA PACKET CONTENTS LIST

Committee: Land Use and Transportation Committee Date October 23, 2017

Board of Su	pervisors Meeting	Date	ODTOMER 24, JUIT	
Cmte Board				
	Motion Resolution Ordinance Legislative Digest Budget and Legislative Analyst Report Youth Commission Report Introduction Form Department/Agency Cover Letter and MOU Grant Information Form Grant Budget Subcontract Budget Contract/Agreement Form 126 – Ethics Commission Award Letter Application Public Correspondence		port	
OTHER (Use back side if additional space is needed)				
	Exchange Agmt AB 418 Port Comm Reso No. 17-44 Committee Report Memo 101917 PIDA TN PWOR YMM WIGHT			
Completed Completed	by: Erica Major Date by: Frica Major Date		ber 19, 2017	

FILE NO. 170987

RESOLUTION NO.

[Public Trust Exchange Agreement - California State Lands Commission - Pier 70 Project]

Resolution approving the Compromise Title Settlement and Land Exchange Agreement for Pier 70 between the City and the California State Lands Commission in furtherance of the Pier 70 Mixed Use Project located at Pier 70; and adopting findings under the California Environmental Quality Act.

NOTE: Unchanged Code text and uncodified text are in plain Arial font. Additions to Codes are in <u>single-underline italics Times New Roman font</u>. Deletions to Codes are in <u>strikethrough italics Times New Roman font</u>. Board amendment additions are in <u>double-underlined Arial font</u>. Board amendment deletions are in <u>strikethrough Arial font</u>. Asterisks (* * * *) indicate the omission of unchanged Code subsections or parts of tables.

WHEREAS, California Statutes of 1968, Chapter 1333 ("Burton Act") and Charter,

Sections 4.114 and B3.581, empower the City and County of San Francisco, acting through

the San Francisco Port Commission ("Port"), with the power and duty to use, conduct,

operate, maintain, manage, regulate and control the lands within Port Commission jurisdiction;

and

WHEREAS, The Port owns approximately 72 acres along San Francisco's Central Waterfront, roughly bounded by Mariposa Street, Illinois Street, and 22nd Streets and the San Francisco Bay, known as Pier 70; and

WHEREAS, Pier 70 includes approximately 61.29 acres of land and approximately

10.42 acres of submerged lands; and

WHEREAS, Under the Burton Act and the City Charter, certain State lands granted to the City subject to the public trust for commerce, navigation and fisheries ("Public Trust") were placed within the administration and control of the City acting by and through the Port Commission; and

1

2

3

4

WHEREAS, Pier 70 consists of lands granted under the Burton Act and adjacent lands later acquired by the Port; and

WHEREAS, Under the agreement between the City and the State of California transferring the granted lands to the City ("Transfer Agreement"), the City agreed that lands later acquired by the Port would be held as assets of the Public Trust subject to the Burton Act; and

WHEREAS, The Port along with its development partners and interested stakeholders have been working for more than two decades to develop a land use plan to facilitate the beneficial development of Pier 70 and generate substantial revenue for the Port as part of a proposed mixed-use project ("Pier 70 Mixed Use Project"); and

WHEREAS, The Pier 70 area consists of five sub-areas including: 1) the ship repair yard, 2) the 20th Street Historic Core, 3) Crane Cove Park, 4) the 28-acre Waterfront Mixed Use Special Use District area, and 5) other development opportunities; and

WHEREAS, The extent to which the Public Trust covers lands at Pier 70 is subject to dispute, and the State and the Port disagree as to the existence of the Public Trust on certain of those lands; and

WHEREAS, The existing configuration of trust and non-trust lands at Pier 70 is such that the purposes of the Public Trust cannot by fully realized, and the Pier 70 Mixed Use Project cannot be developed due to the current trust configuration; and

WHEREAS, The California legislature, through Chapter 477 of the Statutes of 2011 (Assembly Bill 418) ("AB 418") authorized the Port, subject to applicable laws, to enter into an exchange agreement with the California State Lands Commission ("State Lands") to effectuate a Public Trust exchange in accordance with the terms of the statute, and to transfer, convey or otherwise grant interests in or rights to use or occupy all or any portion of the Pier 70 areas removed from the Public Trust pursuant to the exchange; and

Mayor Lee, Supervisor Cohen BOARD OF SUPERVISORS

Page 2

WHEREAS, The exchange authorized under AB 418 would resolve the Public Trust title uncertainties and reconfigure the Public Trust at Pier 70 in a manner that furthers the purposes of the Public Trust and provides a more useful configuration of Public Trust lands by placing the Public Trust along the entire shoreline of Pier 70 and on other lands of high value to the Public Trust, while removing the Public Trust from lands in the interior of Pier 70 that are cut off from the water, thereby removing impediments to their productive reuse and development; and

WHEREAS, To implement development of Pier 70, the Port and its development partners have negotiated, among other agreements, a Compromise Title Settlement and Land Exchange Agreement for Pier 70 (the "Exchange Agreement") between the Port and State Lands, a copy of which is in Board File No. 170987 and incorporated in this resolution by reference; and

WHEREAS, The Exchange Agreement implements the exchange through conveyances by which State Lands will take title to the lands from the Port and convey them back to the Port either subject to or free of the Public Trust; and

WHEREAS, Following these conveyances, the Port would hold the Public Trust lands as trustee, subject to the terms and conditions of the Burton Act and AB 418, and would hold the Trust termination lands as assets of the Public Trust, but free of the use and alienability restrictions of the Public Trust, the Burton Act and the Transfer Agreement; and,

WHEREAS, The Exchange Agreement makes conforming amendments to the Transfer Agreement to effectuate the exchange authorized by AB 418; and

WHEREAS, The Exchange Agreement contains provisions to ensure that public access is provided to Public Trust lands; and

WHEREAS, On August 24, 2017, the Planning Commission (1) reviewed and considered the Final Environmental Impact Report for the Pier 70 Mixed Use Project ("FEIR")

1

2

3

(Case No. 2014-001272ENV); (2) found the FEIR to be adequate, accurate and objective, thus reflecting the independent analysis and judgment of the Planning Department and the Planning Commission; and (3) by Motion No. 19976, certified the FEIR as accurate, complete and in compliance with the California Environmental Quality Act ("CEQA"), the CEQA Guidelines, and Chapter 31 of the San Francisco Administrative Code; and

WHEREAS, At the same hearing, the Planning Commission approved the Pier 70 Mixed Use Project and in so doing, adopted approval findings under CEQA by Motion No. 19977, including a Statement of Overriding Considerations (the "Pier 70 CEQA Findings"), and adopted a Mitigation Monitoring and Reporting Program ("MMRP"); and

WHEREAS, A copy of the Planning Commission Motions, the Pier 70 CEQA Findings, and the MMRP are in Board File No. 170930 and may be found in the records of the Planning Department at 1650 Mission Street, San Francisco, CA, and are incorporated in this resolution by reference as if fully set forth herein; and

WHEREAS, On September 26, 2017, by Resolution 17-44, the Port Commission approved the Exchange Agreement and authorized the Executive Director of the Port or her designee to execute, deliver and perform the Exchange Agreement, subject to obtaining Board of Supervisors approval of the Exchange Agreement; and

WHEREAS, The Board of Supervisors has reviewed the FEIR, the MMRP and the CEQA Findings, and finds that the approvals before the Board of Supervisors are within the scope of the FEIR and that no substantial changes in the Pier 70 Mixed Use Project or the circumstances surrounding the Pier 70 Mixed Use Project have occurred and no new information that could not have been known previously showing new significant impacts or an increase in severity in impacts has been discovered since the FEIR was certified; now, therefore be it

RESOLVED, That the Board of Supervisors adopts the Pier 70 CEQA Findings as its own and adopts the MMRP and imposes its requirements as a condition to this approval action; and be it

FURTHER RESOLVED, That in order to effectuate the beneficial development of Pier 70, the Board of Supervisors approves the Exchange Agreement and authorizes the Executive Director of the Port or her designee to execute, deliver and perform the Exchange Agreement in substantially the form in Board File No. 170987; and, be it

FURTHER RESOLVED, That the Board of Supervisors finds that the lands or interests in lands that will be impressed with the Public Trust will provide a significant benefit to the Public Trust and are useful for the Public Trust purposes authorized by AB 418; and, be it

FURTHER RESOLVED, That the Board of Supervisors authorizes and urges the Executive Director of the Port, prior to execution of the Exchange Agreement, to make changes and take any and all steps, including but not limited to, the attachment of exhibits and the making of corrections, as the Executive Director of the Port determines in consultation with the City Attorney, are necessary or appropriate to consummate the Exchange Agreement in accordance with this resolution; provided, however, that such changes and steps do not materially decrease the benefits to or materially increase the obligations or liabilities of the Port, and are in compliance with all applicable laws; and, be it

FURTHER RESOLVED, That the Board of Supervisors authorizes and urges all officers, employees, and agents of the Port and the City to take any and all steps as they deem necessary or appropriate, to the extent permitted by applicable law, in order to consummate the Exchange Agreement in accordance with this resolution and to implement the Exchange Agreement, including execution of subsequent documents and conveyance of real property to, and the acceptance of real property from, State Lands, or to otherwise

effectuate the purpose and intent of this resolution and the Port's performance under the Exchange Agreement; and, be it

FURTHER RESOLVED, That the Board of Supervisors authorizes the Executive Director of the Port or her designee to enter into any amendments or modifications to the Exchange Agreement that the Executive Director of the Port or her designee determines, in consultation with the City Attorney, are in the best interest of the Port, do not materially decrease the benefits to or materially increase the obligations or liabilities of the Port, and are in compliance with all applicable laws.

PORT COMMISSION CITY AND COUNTY OF SAN FRANCISCO

RESOLUTION NO. <u>17-44</u>

- WHEREAS, The Port owns approximately 72 acres along San Francisco's Central Waterfront, roughly bounded by Mariposa Street, Illinois Street, and 22nd Streets and the San Francisco Bay, known as Pier 70. Pier 70 includes approximately 61.29 acres of land and approximately 10.42 acres of submerged lands; and
 WHEREAS, Under the Burton Act and the City Charter, certain State lands granted to the City and County of San Francisco subject to the public trust for commerce, navigation and fisheries ("Public Trust") were placed within the administration and control of the City acting by and through the
- WHEREAS, Pier 70 consists of lands granted under the Burton Act and adjacent lands later acquired by the Port. Under the agreement between the City and the State of California transferring the granted lands to the City ("Transfer Agreement"), the City agreed that lands later acquired by the Port would be held as assets of the Public Trust subject to the Burton Act; and

Port Commission; and

- WHEREAS, The Port along with its development partners and interested stakeholders have been working for more than two decades to develop a land use plan to facilitate the beneficial development of Pier 70 and generate substantial revenue for the Port as part of a proposed mixeduse project (the "Pier 70 Mixed-Use Project"); and
- WHEREAS, The Pier 70 area consist of five sub-areas including: 1) the ship repair yard, 2) the 20th Street Historic Core, 3) Crane Cove Park, 4) the 28acre Waterfront Mixed-Use Special Use District area, and 5) other development opportunities; and
- WHEREAS, The extent to which the Public Trust covers lands at Pier 70 is subject to dispute, and the State and the Port disagree as to the existence of the Public Trust on certain of those lands; and
- WHEREAS, The existing configuration of trust and non-trust lands at Pier 70 is such that the purposes of the Public Trust cannot by fully realized, and the Pier 70 Mixed-Use Project cannot be developed due to the current trust configuration; and
- WHEREAS, The California legislature, through Chapter 477 of the Statutes of 2011 (Assembly Bill 418) ("AB 418") authorized the Port, subject to applicable laws, to enter into an exchange agreement with the

California State Lands Commission ("State Lands") to effectuate a Public Trust exchange in accordance with the terms of the statute, and to transfer, convey or otherwise grant interests in or rights to use or occupy all or any portion of the Pier 70 areas removed from the Public Trust pursuant to the exchange; and

WHEREAS, The exchange authorized under AB 418 would resolve the Public Trust title uncertainties and reconfigure the Public Trust at Pier 70 in a manner that furthers the purposes of the Public Trust and provides a more useful configuration of Public Trust lands by placing the Public Trust along the entire shoreline of Pier 70 and on other lands of high value to the Public Trust, while removing the Public Trust from lands in the interior of Pier 70 that are cut off from the water, thereby removing impediments to their productive reuse and development; and

- WHEREAS, To implement development of Pier 70, the Port and its development partners have negotiated, among other agreements, a Compromise Title Settlement and Land Exchange Agreement for Pier 70 (the "Exchange Agreement") between the Port and State Lands, as more particularly described in the staff memorandum to which this resolution is attached; and
- WHEREAS, The Exchange Agreement implements the exchange through conveyances by which State Lands will take title to the lands from the Port and convey them back to the Port either subject to or free of the Public Trust; and
- WHEREAS, Following these conveyances, the Port would hold the Public Trust lands as trustee, subject to the terms and conditions of the Burton Act and AB 418, and would hold the Trust termination lands as assets of the Public Trust, but free of the use and alienability restrictions of the Public Trust, the Burton Act and the Transfer Agreement; and
- WHEREAS, The Exchange Agreement makes conforming amendments to the Transfer Agreement to effectuate the exchange authorized by AB 418; and
- WHEREAS, The Exchange Agreement contains provisions to ensure that public access is provided to Public Trust lands; and
- WHEREAS, On August 24, 2017, the Planning Commission (1) reviewed and considered the Final Environmental Impact Report for the Pier 70 Mixed-Use Project ("FEIR") (Case No. 2014-001272ENV); (2) found the FEIR to be adequate, accurate and objective, thus reflecting the independent analysis and judgment of the Planning Department and the Planning Commission; and (3) by Motion No. 19976, certified the FEIR as accurate, complete and in compliance with the California

Environmental Quality Act ("CEQA"), the CEQA Guidelines, and Chapter 31 of the San Francisco Administrative Code; and

WHEREAS, At the same hearing, the Planning Commission approved the Pier 70 Mixed-Use Project and in so doing, adopted approval findings under CEQA by Motion No. 19977, including a Statement of Overriding Considerations (the "Pier 70 CEQA Findings"), and adopted a Mitigation Monitoring and Reporting Program ("MMRP"). A copy of the Planning Commission Motions, the Pier 70 CEQA Findings, and the MMRP are on file with the Port Commission Secretary and may be found in the records of the Planning Department at 1650 Mission Street, San Francisco, CA, and are incorporated in this resolution by reference as if fully set forth herein; and

WHEREAS, The Port Commission has reviewed the FEIR, the MMRP and the CEQA Findings, and finds that the approvals before the Port Commission are within the scope of the FEIR and that no substantial changes in the Pier 70 Mixed-Use Project or the circumstances surrounding the Pier 70 Mixed-Use Project have occurred and no new information that could not have been known previously showing new significant impacts or an increase in severity in impacts has been discovered since the FEIR was certified; now, therefore be it

- RESOLVED, That the Port Commission adopts the Pier 70 CEQA Findings as its own and adopts the MMRP and imposes its requirements as a condition to this approval action; and be it further
- RESOLVED, That in order to effectuate the beneficial development of Pier 70, the Port Commission approves the Exchange Agreement and authorizes the Executive Director or her designee to execute, deliver and perform the Exchange Agreement in substantially the form on file with the Port Commission Secretary, subject to obtaining Board of Supervisors approval of the Exchange Agreement; and, be it further
- RESOLVED, That the Port Commission finds that the lands or interests in lands that will be impressed with the Public Trust will provide a significant benefit to the Public Trust and are useful for the Public Trust purposes authorized by AB 418; and, be it further
- RESOLVED, That the Port Commission authorizes and urges the Executive Director, prior to execution of the Exchange Agreement, to make changes and take any and all steps, including but not limited to, the attachment of exhibits and the making of corrections, as the Executive Director determines in consultation with the City Attorney, are necessary or appropriate to consummate the Exchange Agreement in accordance with this resolution; provided, however, that such changes and steps do not materially decrease the benefits to or materially

increase the obligations or liabilities of the Port, and are in compliance with all applicable laws; and, be it further

RESOLVED, That all actions heretofore taken by the officers and employees of the Port with respect to the Exchange Agreement are approved, confirmed and ratified; and, be it further

RESOLVED, That the Port Commission authorizes and urges all officers, employees, and agents of the Port and the City to take any and all steps as they deem necessary or appropriate, to the extent permitted by applicable law, in order to consummate the Exchange Agreement in accordance with this resolution and to implement the Exchange Agreement, including execution of subsequent documents and conveyance of real property to, and the acceptance of real property from, State Lands, or to otherwise effectuate the purpose and intent of this resolution and the Port's performance under the Exchange Agreement; and, be it further

RESOLVED,

That the Port Commission authorizes the Executive Director or her designee to enter into any amendments or modifications to the Exchange Agreement that the Executive Director or her designee determines, in consultation with the City Attorney, are in the best interest of the Port, do not materially decrease the benefits to or materially increase the obligations or liabilities of the Port, and are in compliance with all applicable laws.

I hereby certify that the foregoing resolution was adopted by the San Francisco Port Commission at its meeting of September 26, 2017.

Amy Quesada	Digitally signed by Ainy Quesada DN: cn=Amy Quesada, c=Port of San Francisco, ou=Port Executive, email=amyquesada3sfport.com, c=US Date: 2017,10.11 12:46:26 - 07:00			
Secretary				

Recorded at the Request of and When Recorded Mail to:

[Insert]

California State Lands Commission 100 Howe Avenue, Suite 100-South Sacramento, California 95825-8202

STATE OF CALIFORNIA OFFICIAL BUSINESS: Document entitled to free Recordation Pursuant to Government Code Section 27383 NO TAX DUE

[Space Above for Recorder's Use]

SLC File No.: G 11-01/ AD

APNs: \

COMPROMISE TITLE SETTLEMENT AND LAND EXCHANGE AGREEMENT FOR PIER 70

This COMPROMISE TITLE SETTLEMENT AND LAND EXCHANGE AGREEMENT FOR PIER 70 ("**Agreement**") is dated for reference as of ______, 2017. The parties to the Agreement are the STATE OF CALIFORNIA, acting by and through the STATE LANDS COMMISSION ("**Commission**"), and the CITY AND COUNTY OF SAN FRANCISCO, acting by and through the SAN FRANCISCO PORT COMMISSION ("**Port**"). The Commission and the Port are each a "**Party**" and are referred to together as the "**Parties**." This Agreement is entered into pursuant to Chapter 477 of the Statutes of 2011 ("**AB 418**").

RECITALS

A. This Agreement concerns real property situated in the City and County of San Francisco ("**City**" or "**San Francisco**") within the area commonly known as Pier 70, which is more particularly described and depicted in <u>Exhibit A</u> ("**Pier 70 Area**"), together with certain submerged lands adjacent to the Pier 70 Area ("**Adjacent Submerged Lands**"). The Pier 70 Area includes lands that were historically tide or submerged lands (collectively "**tidelands**") subject to the common law public trust for commerce, navigation, and fisheries ("**Public Trust**"), as well as historic uplands that were not subject to the Public Trust and historic tidelands in which the Public Trust status is uncertain. The existence of the Public Trust on the Adjacent Submerged Lands is also in dispute. The purpose of this Agreement is to settle certain boundary and title disputes related to the Public Trust within the Pier 70 Area and the Adjacent Submerged Lands, and to establish and reconfigure the location of lands subject to the Public Trust and lands free of the Public Trust within the Pier 70 Area, through the conveyances provided for in this Agreement, subject to the terms and conditions of this Agreement.

B. The Pier 70 Area consists of the "**Public Trust Lands**," more particularly described in <u>Exhibit B</u>, and the "**Trust Termination Lands**," more particularly described in <u>Exhibit C</u>. The Adjacent Submerged Lands are more particularly described in <u>Exhibit D</u>. The Parties desire through this Agreement to establish or confirm the Public Trust on the Public Trust and the Adjacent Submerged Lands, and to terminate the Public Trust in the Trust Termination Lands, through a land exchange to be accomplished through certain conveyances as provided in this Agreement ("Exchange").

C. The extent to which the Pier 70 Area and the Adjacent Submerged Lands may be subject to the Public Trust is uncertain and subject to dispute, the resolution of which would require extensive land title and boundary litigation at great public expense. The circumstances giving rise to the Public Trust title uncertainties include the following:

1. Upon its admission to the Union on September 9, 1850, the State of California ("**State**"), by virtue of its sovereignty, received all right, title, and interest in tidelands within its boundaries, subject to the Public Trust. The Pier 70 Area includes lands that were tidelands at statehood, subject to the Public Trust. The Pier 70 Area also includes uplands that were above the ordinary high water line at statehood, and were therefore not subject to the Public Trust. The last natural location of the ordinary high water line cannot be determined with certainty.

2. Beginning in 1868, the State conveyed certain Pier 70 Area tidelands into private ownership pursuant to various state statutes, including Chapter 616 of the Statutes of 1866 ("Alvord Grant"), Chapter 362 of the Statutes of 1868 ("Pacific Rolling Mill Grant"), and Chapter 543 of the Statutes of 1868 ("BTLC Act"). Portions of those tidelands were subsequently filled and reclaimed. The Public Trust was terminated in the lands conveyed and filled pursuant to the BTLC Act in the manner recognized in *City of Berkeley v. Superior Court* (1980) 26 Cal.3d 516. The continued existence of the Public Trust on the lands conveyed pursuant to the Alvord Grant and Pacific Rolling Mill Grant is uncertain.

3. Certain areas within the Pier 70 Area were originally set aside by the State for street purposes ("**paper streets**"). The State withheld some of these paper streets from sale, which remain subject to the Public Trust. Other paper streets may have been conveyed into private ownership free of the Public Trust. Title to certain paper streets was quieted in a private owner in *California v. Bethlehem Steel et al.* (San Francisco Superior Court, Case No. 401394), without any Public Trust reservation or express termination. The State takes the position that the effect of this holding on the Public Trust is uncertain. In *California v. United States* (1955) 132 F.Supp. 208, the State's interest in certain other paper streets was found to have been taken by the United States during its occupation of the lands during World War II, but the effect of that decision on the Public Trust is uncertain.

4. The effect of the Alvord and Pacific Rolling Mill Grants, the BTLC Act, and the rulings in *California v Bethlehem Steel* and *California v. United States* on the continued existence of the Public Trust in the Adjacent Submerged Lands is also uncertain.

5. In 1969, the State granted its sovereign and other property interests within San Francisco to the Port in trust, pursuant to Chapter 1333 of the Statutes of 1968 ("**Burton Act**") and the Agreement Relating to Transfer of the Port of San Francisco from the State of

California to the City and County of San Francisco ("**Burton Act Transfer Agreement**"). Within and adjacent to the Pier 70 Area, the granted lands included certain lands that the State had previously purchased in its proprietary capacity from the United States, including certain historic uplands not subject to the Public Trust and certain former tidelands that had or may have been freed of the Public Trust. All of the lands the State granted to the Port are presently subject to the statutory trust imposed by the Burton Act and any additional restrictions on use and alienability created by the Burton Act Transfer Agreement ("Burton Act Trust").

6. In 1982, the Port acquired the remainder of the Pier 70 Area and the Adjacent Submerged Lands from Bethlehem Steel Corporation for \$1. These after-acquired lands are not subject to the alienation restrictions of the Burton Act Trust and consist of lands that are not or may not be subject to the Public Trust, but are held by the Port as assets of the Public Trust.

D. As a result of the foregoing boundary and title uncertainties and historical circumstances, most of the Pier 70 Area, including almost the entire Pier 70 waterfront, either is free of the Public Trust or its Public Trust status is uncertain. The Public Trust status of the Adjacent Submerged Lands is also in dispute.

E. The Pier 70 Area is vastly underutilized. With the exception of the portion of the Pier 70 Area that has been leased for drydock operations (which the Port intends to re-lease to a new operator for ship repair and related uses), the Pier 70 Area has been mostly vacant or used for interim nontrust uses since the Port acquired the lands. Most of the site is listed in the National Register of Historic Places as the Union Iron Works Historic District, which contains 44 contributing resources to one of the most important intact maritime industrial complexes west of the Mississippi River. A Port tenant is rehabilitating eight contributing historic buildings for future reuse ("**Historic Pier 70 project**"), but the remaining contributing historic resources on the site are vacant and in disrepair. Most of the land outside the drydock area is occupied by asphalt parking lots. None of the Pier 70 Area waterfront is publicly accessible today.

F. The Port is in the early stages of developing a public park along the northwestern portion of the Pier 70 waterfront ("**Crane Cove Park**"). The Port is also negotiating with a potential tenant for the master planned development of approximately 28 acres of the Pier 70 Area that, if approved, would provide a vibrant new mixed use community, including new parks and public access along the eastern portion of the Pier 70 Area waterfront ("**Pier 70 Waterfront project**"). The Pier 70 Area also includes a vacant parcel abutting Illinois Avenue that is cut off from the water ("**Parcel K**"), which the Port believes is no longer useful for Public Trust purposes.

G. The Trust Termination Lands within the Pier 70 Area consist of historic uplands and filled tidelands that have been cut off from access to the San Francisco Bay and are no longer useful for purposes of the Public Trust or the Burton Act Trust (collectively, "**Trust**"). The lands outside of the drydock area and the Historic Pier 70 project are blighted. The Historic Pier 70 project is restoring certain historic buildings with a use program that includes some nontrust uses in accordance with AB 418. However, the Pier 70 Area, including the Historic Pier 70 Project, is not capable of generating sufficient revenues from Trust uses or interim nontrust uses to provide the remaining infrastructure improvements, public facilities, and

remediation that would be needed to eliminate the blighted condition of the site or advance the purposes of the Trust.

H. Removal of the use and alienability restrictions of the Trust from the Trust Termination Lands and resolution of the title uncertainties related to the Public Trust would enable the beneficial development of the Pier 70 Area and generation of substantial revenue for the Port through the proposed Pier 70 Waterfront project.

I. To facilitate the productive reuse of lands within the Pier 70 Area, AB 418 authorizes the Commission to carry out an exchange of lands that will place or confirm the Trust on lands within the Pier 70 Area with substantial value for the Trust, and will terminate any Trust interest in Pier 70 Area lands that no longer are useful for Trust purposes.

J. In AB 418, the Legislature found that absent a trust exchange, substantial portions of the lands within the Pier 70 Area that are located along the waterfront or are otherwise of high value to the Trust could be sold into private ownership, cut off from public access, and used for purposes inconsistent with the Trust, and that certain interior lands not useful for trust purposes would be restricted by the Trust and could not be used for nontrust uses essential to the revitalization of the Pier 70 Area.

K. The exchange authorized by this Agreement will result in the configuration of Trust lands that maximizes the overall benefits to the Trust, without interfering with Trust uses or purposes. The exchange will place in the Trust the entire waterfront of the Pier 70 Area, as well as certain interior lands that have high Trust values as a visitor-serving park and open space, or for ship repair activities. The Public Trust Lands reflect a configuration of lands that is most advantageous to the Trust in light of all relevant considerations, including but not limited to the considerations set forth in Recitals _____ above. The exchange also calls for the Trust to be confirmed on the Adjacent Submerged Lands.

L. The Trust Termination Lands are either historic uplands or filled tidelands, have been cut off from navigable waters, and are no longer needed or required for the promotion of the Trust. The present Pier 70 area waterfront resulted from a highly beneficial program of harbor development. The Trust Termination Lands total approximately ______ acres, of which most already are or may be free of the Public Trust. This area constitutes a relatively small portion of the tidelands within the City that the State has granted to the City or other trustees within the City and County boundaries, which include over 1,000 acres of filled lands.

M. In interest of settlement, the Parties have conducted independent studies and evaluations of the title evidence, the principles of law, and the merits of their legal positions. The Commission has reviewed an appraisal and other information prepared to analyze monetary values of the Trust Termination Lands and the Public Trust Lands and has reached an independent conclusion regarding the economic values of these properties. Both Parties have concluded that the monetary value of land or interests in land to be received as Public Trust Lands is equal to or greater than the monetary value of the Trust interests to be terminated in the Trust Termination Lands.

N. The proposed street layout for the Pier 70 Area will provide pedestrian and vehicular access to the Public Trust Lands within the Pier 70 Area primarily by the existing

Trust segment of Illinois Street adjacent to Crane Cove Park, 20th Street (access to the Historic Pier 70 project, access to the Pier 70 Waterfront project leasehold, including the Waterfront Terrace park, and the drydock area), 22nd Street (access to the Pier 70 Waterfront project leasehold, including Slipways Commons and Waterfront Promenade parks), and an eastward extension of 19th Street and Georgia Street to provide access to Crane Cove Park and the drydock operations. Maryland Street will connect the drydock area and Historic Pier 70 project site with the Pier 70 Waterfront Site project. Maryland Street will also provide access to the ground level visitor-serving retail located along Slipway Commons. The portions of these streets within the Pier 70 Area are or will be impressed with the Trust as part of the exchange and will primarily serve the Trust purposes of access to shoreline improvements and shoreline circulation.

О. The Port prepared an Environmental Site Investigation to assess the environmental condition of the Pier 70 Area and a Feasibility Study/Remedial Action Plan ("RAP") to identify an appropriate remedial alternative, which the San Francisco Regional Water Quality Control Board ("Regional Board") approved in 2012. In accordance with the RAP, the Port prepared a Risk Management Plan ("RMP"), which the Regional Board approved, and recorded a Covenant and Environmental Restriction on Property, requiring compliance with the RMP, as Document No. 2016-K308328-00 ("CERP"). The RMP requires capping existing native soil with durable covers, long-term maintenance of those covers, and institutional controls to minimize potential health and environmental impacts. The RMP will be implemented through maintenance of existing building foundations and paved surfaces or, where new development is planned, the construction of new foundations, paved surfaces, and landscaping meeting the requirements for durable covers as set forth in the RMP. The Port, through binding agreements, has required or will require its lessees and successors to construct and maintain the required improvements as part of the Pier 70 Waterfront project, the Historic Pier 70 Project, any future drydock lease, and any other development projects within the Pier 70 Area, and the Port will implement the requirements in the development and operations of Crane Cove Park.

P. AB 418 provides that the Commission may require, as a condition of the exchange, that the Port agree to impress with the Trust the Adjacent Submerged Lands following completion of remediation of those lands or at a time the Commission determines is in the best interest of the State. This Agreement provides that all or part of the Adjacent Submerged Lands shall be added to the Trust as part of the exchange, or in one or more subsequent closings, upon request of the Executive Officer of the Commission ("**Executive Officer**") following a finding by the Commission that any portion of the Adjacent Submerged Lands is in a condition suitable to be impressed with the Trust.

Q. The exchange described in this Agreement is needed to confirm the State's sovereign interest in certain lands within the Pier 70 Area; to resolve the Trust status of certain disputed lands within the Pier 70 Area; to confirm or impress the Trust on the lands of greatest value to the Trust in the Pier 70 Area; to render development of the Pier 70 Area economically feasible by removing the Trust Termination Lands from the Public Trust and amending the Burton Act Transfer Agreement, permitting the Port to realize the economic benefit therefrom; and to allow the Public Trust Lands to be used to the greatest benefit of the people of this State.

R. As set forth in Sections 1 and 2, the land title transfers provided for in this Agreement will be accomplished through the following recorded conveyances, subject to the conditions of closing and other terms and conditions of this Agreement:

(i) The Port will convey by quitclaim deed its interests in the Public Trust Lands and Trust Termination Lands to the Commission;

(ii) After accepting the Public Trust Lands from the Port, the Commission will convey by patent the Public Trust Lands to the Port as sovereign lands subject to the Trust; and

(iii) After accepting the Trust Termination Lands from the Port, the Commission will convey by patent the Trust Termination Lands to the Port free of the Public Trust.

S. Under Public Resources Code 6102, the Commission is the successor to, and is vested with all the powers, duties, purposes, responsibilities and jurisdiction formerly vested in the Department of Finance as successor to the Surveyor General, Register of the State Land Office, and the State Land Office.

T. The Port approved this Agreement through Port Resolution ______, adopted by the Port on ______. The City's Board of Supervisors approved this Agreement through Resolution ______, adopted by the Board of Supervisors on ______. The Commission approved this Agreement at its meeting of ______.

AGREEMENT

In consideration of the foregoing recitals and the following conveyances and terms, the Parties hereby agree as follows:

1. <u>The Establishment of the Trust in the Public Trust Lands</u>. The Trust shall be established in the Public Trust Lands through the following conveyances and acceptances in accordance with and subject to the conditions of closing described in Section 14 and the other terms and conditions of this Agreement:

a. The Port shall convey, remise, release, and forever quitclaim to the Commission all of the Port's right, title, and interest in the Public Trust Lands by Quitclaim Deed in the form of **Exhibit E**.

b. Upon accepting the Public Trust Lands, the Commission shall convey, remise, release, and forever quitclaim, in trust, to the Port all of the State's right, title, and interest (including all right, title, and interest conveyed to the Commission by the Port) in the Public Trust Lands by Patent in the form of **Exhibit F.** The Port shall hold the Public Trust Lands as sovereign lands subject to the Trust.

2. <u>The Termination of the Public Trust in the Trust Termination Lands</u>. The Public Trust shall be terminated in the Trust Termination Lands through the following conveyances and acceptances, in accordance with and subject to the conditions of closing described in Section ______ and the other terms and conditions of this Agreement:

a. The Port shall convey, remise, release, and forever quitclaim to the Commission all of the Port's right, title, and interest in the Trust Termination Lands by Quitclaim Deed in the form of **Exhibit E**.

b. Upon accepting the Trust Termination Lands, the Commission shall convey, remise, release, and forever quitclaim to the Port all of the State's right, title, and interest (including all right, title, and interest conveyed to the Commission from Port) in the Trust Termination Lands by Patent in the form of **Exhibit G**. The Patent shall specifically release and terminate any Public Trust interest in the Trust Termination Lands.

3. <u>Amendment to the Burton Act Transfer Agreement</u>. At the Close of escrow, in accordance with Article XII of the Burton Act Transfer Agreement and AB 418, the Burton Act Transfer Agreement is hereby amended to add the following sentence to the first paragraph of Article VI:

Notwithstanding the foregoing, any property transferred to the City under the Act or acquired with funds derived from the transferred property, upon conveyance of the property to the City free of the public trust as part of a public trust exchange pursuant to Chapter 477 of the Statutes of 2011 (as amended from time to time, "AB 418"), shall be held by the City as an asset of the public trust, free of any use or alienation restrictions of the public trust or the Act, but subject to the requirements of AB 418, for so long as the City holds title to the property.

The City and County of San Francisco, acting by and through its Board of Supervisors, and the Executive Officer of the Commission, acting for and on behalf of the Commission, have executed this Agreement for the purpose of effectuating this amendment to the Burton Act Transfer Agreement.

4. <u>Procedures for Adjusting Exchange Boundaries</u>. The Port and the Commission anticipate that a number of development approvals within the Pier 70 Area, including the approval of final construction plans and specifications for infrastructure and final subdivision maps, will be obtained after the effective date of this Agreement, and potentially after the exchange conveyances have closed. The engineering and design information developed in connection with those approvals will assist in determining the precise locations of land parcel boundaries and of project infrastructure, including streets to be held subject to the Trust. Accordingly, minor adjustments to the boundaries between the Public Trust Lands and the Trust Termination Lands, as those boundaries are described in the exhibits to this Agreement, or as they may be described in deeds implementing this Agreement, may become necessary or desirable as more detailed site information is developed. Such a change (a "**Parcel Boundary Adjustment**") shall proceed in accordance with the following procedures:

a. The Port may request from the Executive Officer approval of a Parcel Boundary Adjustment. The Port shall provide the Executive Officer with any maps, legal descriptions, surveys, or other information necessary to review the proposed Parcel Boundary Adjustment. The Executive Officer shall approve the Parcel Boundary Adjustment if he or she finds in his or her sole discretion that the Parcel Boundary Adjustment would not constitute a material change in parcel boundaries. A material change shall include a significant change in the overall configuration of the Public Trust and Trust Termination Lands depicted on Exhibit H

("Trust Configuration"). If the Executive Officer determines that the proposed Parcel Boundary Adjustment would constitute a material change in parcel boundaries, he or she shall refer the Parcel Boundary Adjustment to the Commission, whose consideration of the referral shall proceed pursuant to Section 3(b).

b. The Commission may approve a Parcel Boundary Adjustment if it determines that the Parcel Boundary Adjustment, based on final legal descriptions, (1) would not constitute a significant change in the Trust Configuration, or (2) would constitute a significant change, but the Commission makes the findings set out in Section 7 below as to the revised Trust Configuration. The Commission shall not unreasonably delay or withhold its approval, subject to the required findings.

c. Following Executive Officer or Commission approval, Port and Commission staff shall cooperate in the actions necessary to effectuate the Parcel Boundary Adjustment, including, as necessary, the preparation of legal descriptions, deeds, and revised exhibits to this Agreement, at the Port's sole cost and expense. The Parties shall prepare, execute, and record a Memorandum of Parcel Boundary Adjustment including all revised exhibits, which shall upon recordation be deemed to replace the corresponding exhibits to this Agreement. If an approved Parcel Boundary Adjustment affects lands previously conveyed pursuant to this Agreement, the Port and the Commission shall cooperate in undertaking any conveyances, lot line adjustments or other actions necessary to effectuate the Parcel Boundary Adjustment as to such lands.

5. <u>State Minerals Reservation</u>. The Commission excepts from the conveyances made pursuant to Section 1 of this Agreement and reserves unto the State, its successors and assigns, forever, any and all minerals and any and all mineral rights in the lands of every kind and character now known to exist or hereafter discovered in the Public Trust Lands and Adjacent Submerged Lands hereafter conveyed to the Port pursuant to this Agreement. Such mineral rights shall include, but are not limited to, oil and gas rights, together with the sole, exclusive, and perpetual right to explore for, remove, and dispose of those minerals by any means or methods suitable to the State or to its successors and assigns, except that, this reservation shall not include the right of the State or its successors or assigns in connection with any mineral reservation, removal, or disposal activity, to do either of the following: (1) enter upon, use or damage the surface of the lands or interfere with the use of the surface by the grantee or by the grantee's successor, assigns or lessees; or (2) conduct any mining activities of any nature whatsoever above a plane located five hundred (500) feet below the surface of the lands without written permission of the Port or its successors or assigns.

6. <u>Street Layout</u>. The Port shall not approve a plan or permit for the construction of public streets within the Public Trust Lands ("**Trust Streets**") unless the Trust Streets materially conform to the configuration depicted in <u>Exhibit I</u>, or the Commission has approved a modification of the layout of Trust Streets and made the findings required by Section 3(b)(7) and Section 3(b)(8) of AB 418. In the event that the Commission approves such a modification, the Parties shall prepare, execute, and record a Memorandum of Modification, including a revised <u>Exhibit I</u>, which shall upon recordation be deemed to replace the corresponding exhibit to this Agreement.

7. <u>Adjacent Submerged Lands</u>. The Port shall reasonably cooperate with the Commission to take all necessary actions to impress or confirm the Trust on any portion of the Adjacent Submerged Lands upon receipt of the Executive Officer's written request following a finding by the Commission that the applicable portion of the Adjacent Submerged Lands is suitable to be impressed with the Trust. The Trust shall be impressed or confirmed on the applicable portion of the Adjacent Submerged Lands in one or more closings in which the Port shall quitclaim the lands to the Commission, subject to the Executive Officer's acceptance of the physical condition and condition of title of the lands to be conveyed, and the Commission shall convey the lands back to the Port by patent, subject to the Trust, in generally the same manner prescribed by this Agreement for the conveyance of the Public Trust Lands.

8. <u>Commission Findings</u>. The Commission, effective upon recordation of this Agreement, makes the following findings as required by AB 418 and to comply with Article X, section 3 of the California Constitution:

a. The Trust Termination Lands have been filled and reclaimed, are cut off from access to the waters of the San Francisco Bay, and are no longer in fact tidelands or navigable waterways, were part of a highly beneficial program of harbor development, are relatively useless for public trust purposes, and constitute a relatively small portion of the granted lands within the City.

b. The lands or interests in lands to be impressed with the Trust have a monetary value equal to or greater than the monetary value of the lands or interests in lands to be exchanged out of the Trust.

c. No substantial interference with Trust uses and purposes, including public rights of navigation and fishing, will ensue by virtue of the exchange.

d. The Public Trust Lands to be impressed with the Trust will provide a significant benefit to the Trust and are useful for the particular Trust purposes authorized by AB 418.

e. The configuration of Public Trust Lands within the Pier 70 Area, upon completion of the exchange, will consist solely of lands suitable to be impressed with the Trust.

f. The appropriate state agencies have approved an environmental site investigation and risk assessment of the Pier 70 Area and agree on subsequent actions and development standards needed to ensure appropriate management of potential risks as established by the RAP, the RMP, and the CERP; the Port has provided adequate financial assurances to ensure performance of any affirmative remedial actions required by the RAP, the RMP, and the CERP; that protect the State will be in place upon completion of the exchange.

g. The final layout of streets in the Pier 70 Area shall provide access to the Public Trust Lands and be consistent with the beneficial use of those lands.

h. Streets and other transportation facilities located on the Public Trust Lands will be designed to be compatible with the Trust and to serve primarily Trust purposes of access to shoreline improvements and shoreline circulation rather than serving nontrust purposes.

i. The Port and the City's Board of Supervisors have approved this Agreement after at least one public hearing and have found, based on supporting documentation, that the lands or interests in lands impressed with the Trust will provide a significant benefit to the Trust and are useful for the Trust purposes authorized by AB 418.

j. The surveys and legal descriptions required for the lands to be conveyed in the exchange will be approved by the Commission or by the Executive Officer prior to the closing.

k. The exchange complies with all of the requirements of AB 418.

1. The exchange is consistent with and furthers the purposes of the Public Trust, the Burton Act Trust, and AB 418.

m. The exchange is in the best interest of the statewide public.

9. <u>Additional Findings.</u> The Commission, effective upon execution and recordation of this Agreement, makes the following additional findings:

a. There is a good faith and bona fide dispute as to the State's interests within the Pier 70 Area. This Agreement is a compromise of the contested issues of law and evidence upon which the dispute is based, and is in lieu of the significant costs, delay, and uncertainties of title and boundary litigation, and is consistent with and authorized by the requirements of law.

b. There are title and boundary disputes over the Pier 70 Area. This Agreement is in settlement of a title and boundary problem and is therefore exempt from the California Environmental Quality Act ("CEQA") pursuant to Public Resources Code section 21080.11, the California Coastal Act pursuant to Public Resources Code section 30416(c), and the Subdivision Map Act pursuant to Government Code section 66412(e). The City and County of San Francisco has also completed a Final Environmental Impact Report for the Pier 70 Mixed-Use District Project, which was certified by the San Francisco Planning Department through Resolution on

10. Indemnification and Defense of Claims.

a. The Port shall indemnify, defend and hold harmless the State, its officers, agencies, commissions, and employees from and against any and all claims, liability, losses, attorneys' fees, costs and expenses (collectively "**Claims**"), including third party Claims and Claims by any governmental agency, relating to any hazardous materials that, as of the date of close of escrow pursuant to this Agreement, are located at, on, over, under, or flowing through any portion of the Public Trust Lands, Trust Termination Lands, or the Adjacent Submerged Lands that are conveyed at the closing (collectively "**Covered Trust Lands**"), provided, however, the obligation to indemnify under this Section shall not apply to the extent that (a) the

hazardous materials were present on the Covered Trust Lands during any period (prior to the closing) in which the State owned the fee in the Covered Trust Lands, or (b) the State or its agents released, generated, treated, stored, used, disposed of, deposited, abandoned or exacerbated the hazardous materials affecting the Covered Trust Lands. The Port and the Commission agree that if the State is a named insured in a pollution liability insurance policy obtained by the Port, the obligation to indemnify the State under this Section shall not become effective unless and until any proceeds from the policy are exhausted.

The Parties agree to use reasonable efforts to defend this Agreement, any b. deed, patent, agreement, or other instrument executed pursuant thereto, and any decision made by a Party to approve the foregoing, including the approval of any required findings related thereto, in any legal action challenging the validity or legality thereof. In any such action, the Port shall reimburse the Commission for all reasonable costs incurred in connection with such action, including but not limited to reasonable staff time and attorney's fees incurred by the Commission, and including but not limited to any award of attorney fees made by a court of competent jurisdiction against the Commission, on such reasonable terms and conditions as the Parties may establish by separate agreement; provided, however, that the Port's obligation to reimburse the Commission shall apply only to the extent that the Commission agrees to allow the Port to lead the defense (including a defense to an action in which the Port is not a party), reasonably cooperates therein, and does not take a position materially adverse to the Port; and provided further that the fee or expense (including any liability for an attorney's fees award) was incurred in connection with a claim that is part of the defense of the Commission and the Port. Nothing in this section limits the discretion of the Commission, at its sole cost and expense, to conduct its own defense, take the lead in its own defense, or take a position materially adverse to the Port.

11. <u>Initiation of Closing</u>. The Port shall initiate the closing for the exchange by establishing an escrow in San Francisco with a title company ("escrow agent" or "title company," as appropriate) agreed upon by the Parties and providing written notice to the Executive Officer. The notice shall include legal descriptions for the lands to be conveyed in the closing, a list of all documents required to close escrow with required signatories indicated, and drafts of all deeds, instruments, certificates of acceptance, title commitments, and other documents that are required for the closing and are within the Port's responsibility and control. The Parties shall use commercially reasonable efforts to close within 60 days after the Executive Officer's receipt of the notice, unless the closing requires Commission approval, in which case the Parties shall use commercially reasonable efforts to close within 120 days after the Executive Officer's receipt of the notice.

12. <u>Legal Descriptions</u>. It is a condition precedent to a Party's obligation to close escrow for the conveyance or acceptance of real property that the Party has approved the legal description for the real property, which approval shall not be unreasonably withheld. For the Commission, the Executive Officer may grant such approval; for the Port, the Executive Director may grant such approval.

13. Deposits into Escrow.

a. At or prior to closing, the Commission shall deposit the following documents into escrow:

i. A certified copy of the Minute Item for Calendar Item No. _____, the Commission public hearing on ______, showing the Commission's approval of this Agreement;

ii. The Executive Officer's written approval of (A) the condition of title to the Public Trust Lands as shown in pro forma title commitments in coverage amounts acceptable to the Executive Officer, (B) the form of title insurance to be issued, and (C) the physical condition of the Public Trust Lands;

iii. A signed and attested patent in the form of <u>Exhibit G</u>, transferring to the Port the Trust Termination Lands free of the Public Trust; and

iv. A signed and attested patent in the form of $\underline{Exhibit F}$, transferring to the Port the Public Trust Lands.

b. At or prior to closing, the Port shall deposit the following documents into escrow:

i. A certified copy of Port Resolution _____ adopted on _____, and the Board of Supervisors Resolution _____ adopted on _____, approving this Agreement and authorizing the Port Director to execute it on behalf of the Port;

ii. A signed and acknowledged quitclaim deed from the Port in the form of **Exhibit E**, transferring to the Commission all of the Port's right, title and interest in the Trust Termination Lands and the Public Trust Lands;

c. All patents and quitclaim deeds deposited into escrow shall include a certificate of approval duly executed by the grantee (which certificate may be deposited into escrow separately by the grantee), the appropriate attestations or acknowledgments, and any ancillary documents required by state law or the City's Assessor-Recorder, such as an executed Transfer Tax Affidavit and an executed Preliminary Change of Ownership Record.

d. The Parties shall submit to the escrow agent joint escrow instructions substantially conforming to the foregoing, together with any supplemental instructions necessary to effectuate the intent of this Agreement to which the Parties agree in writing.

14. Commission's Conditions Precedent.

a. <u>Adjacent Submerged Lands</u>. As a condition precedent to the Commission's obligation to close escrow on any portion of the Adjacent Submerged Lands, the Executive Officer shall have made a finding that the Adjacent Submerged Lands to be conveyed in the closing are suitable to be impressed with the Trust.

b. <u>Title Condition; Physical Condition</u>. As a condition precedent to the Commission's obligation to close escrow, the Executive Officer shall have approved the condition of title and the form of a CLTA title insurance policy to be issued by the title company, in the amount of coverage reasonably requested, for any Public Trust Parcel or Adjacent Submerged Lands to be conveyed in the closing ("**Trust Property**"), and shall have approved

the physical condition of the Trust Property, which approvals shall not be unreasonably withheld. Notwithstanding the foregoing, existing public rights-of-way, easements for the construction, operation, maintenance, and repair of underground utilities, and the CERP shall be deemed acceptable conditions of title.

15. <u>Records of Survey</u>. Immediately following the recordation of the patents and quitclaim deeds described in Section 13 above, the Port shall cause to be recorded in the Office of the City's Assessor-Recorder a record of survey, reviewed and approved by the Executive Officer and the City and County Surveyor, and based on field surveys, showing the boundaries of the Public Trust Lands, the Trust Termination Lands, and any Adjacent Submerged Lands conveyed in the closing. Such record of survey shall establish the physical boundaries and shall define same with sufficient controlling monuments appropriately placed.

16. <u>Close of Escrow and Recordation</u>. The joint escrow instructions for each closing shall direct the escrow agent to notify the Parties, upon the agent's receipt of all documents listed and described in the escrow instructions, of its intention to close escrow and to record this Agreement, if not already recorded, and all deeds and patents pertaining to that closing, in the manner specified in, and subject to the requirements of, the escrow instructions.

17. Judicial Confirmation of Validity of Settlement. The Port may choose to submit the settlement embodied in this Agreement to a court of competent jurisdiction to confirm the validity of the settlement or to quiet the Port's title by court judgment, as authorized by Section 12 of AB 418. The Commission shall cooperate with the Port in obtaining such a confirmatory judgment. Upon entry of a judgment confirming the validity of the settlement embodied in this Agreement, or quieting the Port's title in accordance with this Agreement, each Party shall be deemed to have waived any right to appeal from such judgment.

18. <u>Effect of a Judicial Finding of Invalidity</u>. A judicial determination that any portion of this Agreement is invalid shall not invalidate the remainder. If a court finally holds any term, provision, covenant, or condition of this Agreement to be invalid, void or unenforceable, the Parties shall amend this Agreement or take other action necessary to achieve the intent of this Agreement in a manner consistent with the ruling of the court.

19. Impacts of Sea Level Rise.

a. The exchange authorized by this Agreement is intended to establish with certainty the boundary between lands free of the Trust and lands subject to the Trust within the Pier 70 Area, which boundary is intended to be fixed and not subject to change by erosion, accretion, reliction, or submergence, whether due to natural or artificial causes. However, if lands established as free of the Public Trust by the exchange authorized by this Agreement should later become submerged or subject to the ebb and flow of the tide below the elevation of mean high water from waters of the San Francisco Bay, whether due to either erosion or sea level rise ("**Inundation**"), those lands, for so long as the condition of Inundation exists, shall be subject to an easement in favor of the Public Trust ("**Public Trust Easement**") provided, however, that the Public Trust Easement shall not attach until Inundation has existed continuously for five years. Prior to the attachment of the Public Trust Easement, neither the Public Trust Easement nor the Commission shall prevent the right of any owner of the inundated lands to reclaim or otherwise restore the lands to their pre-Inundation condition so long an owner

has begun activities to exercise this right within one year after Inundation. An owner's submittal of an application for any permit required for reclamation or restoration and reasonable efforts to complete the permitting process are sufficient, but not necessary, evidence that the owner has begun to exercise the right to reclamation or restoration provided herein. The Commission may delay the attachment of the Public Trust Easement for a specified period by resolution based upon its finding that reclamation or restoration could not be completed with the five-year period of Inundation specified herein,.

b. Nothing in this Agreement obligates the Commission to protect or cause to be protected any privately held uplands, including, but not limited to, constructing or causing to be constructed any protective structures that benefit any privately held uplands. Further, nothing in this Agreement shall be construed as creating any duty on the part of the Port or the Commission to the owners or lessees of any properties within the Pier 70 Area to provide protection against sea level rise, Inundation from any cause, avulsions, or tsunamis.

c. Nothing in this Section is intended to limit (a) rights a Party may have under applicable law to take actions to preserve the boundaries established by this Agreement, including without limitation the rights of a Party to undertake measures to protect its property, including lands freed from the Trust at the locations established pursuant to this Agreement, or to file an action within the applicable limitations period to preserve the title interests of such lands established by this Agreement, or (b) rights the public has under applicable law to navigate, fish, or otherwise use navigable waters on Inundated lands, including but not limited to any rights arising under *Bohn v. Albertson* (1951) 107 Cal.App.2d 738 and *People ex rel Baker v. Mack* (1971) 19 Cal.App.3d 1040.

20. <u>Agreement Not To Encumber</u>. Except to the extent consistent with the purposes of this Agreement, or as otherwise provided herein, the Port shall not sell, transfer, assign, mortgage, pledge, or hypothecate, whether by operation of law or otherwise, any of its right, title, or interest in or to any portion of the Public Trust Lands between the effective date of this Agreement and the closing on the exchange without the Commission's prior written consent. For purposes of this section, a lease or other grant of rights in the Public Trust Lands that is authorized by the Burton Act or AB 418 shall be deemed consistent with the purposes of this Agreement.

21. <u>Allocation of Costs and Expenses</u>. The Port shall pay the expenses and fees of the escrow agent, including those costs associated with document preparation and recordation of this Agreement, its deeds and patents, and any associated documents. The Port shall also pay expenses and fees associated with any title insurance policy for the Trust Termination Lands. Each Party will bear all other fees, costs, and expenses of any attorney, engineer, or other person that the Party employs or retains in connection with the transactions underlying this Agreement.

22. <u>Acceptance of Conveyances and Consent to Recording</u>. By their execution of this Agreement, the Parties each agree to accept the conveyance of rights, titles, and interests in land referred to in this Agreement and consent to the recording of this Agreement and related documents.

23. <u>Further Assurances</u>. Unless prohibited by law, the Parties will perform such other acts, and execute, acknowledge, and deliver all further conveyances and other instruments that

may be necessary to fully assure to the other Parties all of the respective properties, rights, titles, interests, remedies, powers, and privileges to be conveyed or provided for by this Agreement.

24. <u>Agreement for Compromise and Settlement</u>. It is expressly understood by the Parties that the provisions set forth in this Agreement have been agreed upon for purposes of compromising and settling disputed interests in the Public Trust Lands, Trust Termination Lands, and Adjacent Submerged Lands.

25. <u>No Admission or Effect if Agreement Not Made Effective</u>. If this Agreement does not become effective, or becomes effective but is declared by a final court judgment to be invalid, nothing in this Agreement shall constitute, or be construed as, an admission by any Party or evidence concerning the boundaries, physical character, or character of title or interest in the Pier 70 Area or in the Adjacent Submerged Lands.

26. <u>No Effect on Other Lands</u>. The provisions of this Agreement do not constitute, nor are they to be construed as, an admission by any Party or evidence concerning the boundaries, physical character, or character of title to or interest in any lands outside the Pier 70 Area and the Adjacent Submerged Lands.

27. <u>No Determination of Trust Consistency</u>. Nothing in this Agreement shall be construed as a determination by the Commission regarding the Public Trust consistency of any proposed or existing use of the Public Trust Lands or Adjacent Submerged Lands.

28. <u>Agreement Binding on Successors</u>. All the terms, provisions, and condition of this Agreement shall be binding upon and inure to the benefit of the respective heirs, administrators, executors, successors, and assigns of the Parties.

29. <u>Modification</u>. No modification, amendment, or alteration of this Agreement shall be valid unless in writing and signed by the Parties to this Agreement.

30. <u>No Effect on Other Government Jurisdiction</u>. This Agreement has no effect on the regulatory, environmental or other jurisdiction of any federal, state, local, or other government entity not a party to this Agreement.

31. <u>Headings</u>. The title headings of the sections of this Agreement are inserted for convenience only and shall not be considered in construing this Agreement.

32. <u>Notice</u>. Any notice required pursuant to this Agreement shall be in writing and given by delivering the notice in person, by commercial courier, or by sending it by registered or certified mail, or overnight mail, return receipt requested, with postage to the addresses shown below or to such other address as the applicable Party may provide. For the convenience of the Parties, notice also may be given by electronic mail in addition to one of the above methods, at the addresses listed below:

Commission:

State Lands Commission 100 Howe Avenue, Suite 100 South Sacramento, CA 95825-8202 Attn: Chief Counsel Email:

With copies to:

Office of the Attorney General State of California 1515 Clay Street, 20th Floor Oakland, CA 94612 Attn: Email:

Port:

Port of San Francisco Pier 1, The Embarcadero San Francisco, CA 94111 Attn:_____ Email:

With copies to:

Port of San Francisco Pier 1, The Embarcadero San Francisco, CA 94111 Attn: Port General Counsel Email:

33. <u>Approvals and Consents</u>. Unless otherwise provided in this Agreement, whenever an approval, consent or satisfaction is required of a Party, the approval, consent, or satisfaction shall be given on behalf of the Party by the representative listed below:

a. If the Party is the Commission: the Executive Officer of the Commission.

b. If the Party is the Port: the Executive Director of the Port.

34. <u>Correction of Technical Errors</u>. If by inadvertence, and contrary to the Parties' intention of, errors exist in any legal description, parcel boundaries, map, drawing, or other part of this Agreement or any exhibit hereto, the Parties affected by the error by mutual agreement may correct such error by memorandum reflecting their intent when approving and executing this Agreement. The Executive Officer and the Executive Director of the Port may approve and execute a "Memorandum of Correction" without amending this Agreement.

35. <u>Effective Date</u>. This Agreement shall become effective when fully executed. For purposes of bringing a validation action under Section 17, this Agreement shall be deemed

entered on the date signed by the Executive Officer, who shall be the last to sign before the Governor.

36. <u>Exhibits</u>. <u>Exhibit A</u> through <u>Exhibit I</u>, inclusive, are attached to and are incorporated by reference as parts of this Agreement.

Executed by a duly authorized officer of each Party on the date opposite each signature.

[SIGNATURES BEGIN ON FOLLOWING PAGE]

DATED: _____, 2018

STATE OF CALIFORNIA STATE LANDS COMMISSION

By:

Jennifer Lucchesi Executive Officer

Approved as to form:

DATED: , 2018

XAVIER BECERRA Attorney General of the State of California

By:

Deputy Attorney General

DATED: _____, 2018

PORT OF SAN FRANCISCO

By:

Elaine Forbes Executive Director

DATED: , 2018

Approved as to form: DENNIS J. HERRERA, City Attorney

By:

Eileen Malley Port General Counsel DATED: _____, 2018

LODGED WITH PORT COMMISSION SECRETARY 9/26/17 CITY AND COUNTY OF SAN FRANCISCO

By:_

Naomi Kelly San Francisco City Administrator

IN APPROVAL WHEREOF, I, Edmund G. Brown, Jr., Governor of the State of California, have set my hand and caused the Seal of the State of California to be hereunto affixed pursuant to section 6107 of the Public Resources Code of the State of California. Given under my hand at the City of Sacramento this _____, 2018.

By:

Edmund G. Brown Jr. Governor, State of California

Attest: SECRETARY OF STATE

By:

Alex Padilla Secretary of State

Signature Page - Compromise Title Settlement And Land Exchange Agreement For Pier 70

Exhibit **Name/Description** Legal Description and Plat of Pier 70 Area А Legal Description and Plat of Public Trust Lands В С Legal Description and Plat of Trust Termination Lands Legal Description and Plat of Adjacent Submerged Lands D Е Form of Port Quitclaim F Form of Public Trust Patent Form of Trust Termination Patent G Η Diagram of Trust Configuration Diagram of Trust Streets I

LIST OF EXHIBITS



Assembly Bill No. 418

CHAPTER 70

An act to amend and repeal Section 1946.7 of the Civil Code, relating to tenancy.

[Approved by Governor July 13, 2015. Filed with Secretary of State July 13, 2015.]

LEGISLATIVE COUNSEL'S DIGEST

AB 418, Chiu. Tenancy: termination: victims of violent crime.

Existing law, until January 1, 2016, authorizes a tenant to notify the landlord in writing that he or she or a household member, as defined, was a victim of an act of domestic violence or sexual assault and that the tenant intends to terminate the tenancy. Existing law requires that the tenant attach to the notice to terminate a tenancy a copy of a temporary restraining order or protective order that protects the tenant or household member from further domestic violence or sexual assault or to attach a report by a peace officer stating that the tenant or household member has filed a report alleging he or she or the household member is a victim of domestic violence or sexual assault.

Existing law authorizes the use of a tenant's security deposit to compensate a landlord for a tenant's default in the payment of rent. Existing law provides that existing law governing security deposits applies to these terminations.

This bill would extend these provisions indefinitely and would reduce the time limit for a tenant to give a notice of intent to vacate to the landlord under these provisions from 30 days to 14 days.

The people of the State of California do enact as follows:

SECTION 1. Section 1946.7 of the Civil Code, as amended by Section 1 of Chapter 130 of the Statutes of 2013, is amended to read:

1946.7. (a) A tenant may notify the landlord that he or she or a household member was a victim of an act that constitutes an act of domestic violence as defined in Section 6211 of the Family Code, sexual assault as defined in Section 261, 261.5, 262, 286, 288a, or 289 of the Penal Code, stalking as defined in Section 1708.7, human trafficking as defined in Section 236.1 of the Penal Code, or abuse of an elder or a dependent adult as defined in Section 15610.07 of the Welfare and Institutions Code, and that the tenant intends to terminate the tenancy.

(b) A notice to terminate a tenancy under this section shall be in writing, with one of the following attached to the notice:

(1) A copy of a temporary restraining order, emergency protective order, or protective order lawfully issued pursuant to Part 3 (commencing with Section 6240) or Part 4 (commencing with Section 6300) of Division 10 of the Family Code, Section 136.2 of the Penal Code, Section 527.6 of the Code of Civil Procedure, or Section 213.5 or 15657.03 of the Welfare and Institutions Code that protects the tenant or household member from further domestic violence, sexual assault, stalking, human trafficking, or abuse of an elder or a dependent adult.

(2) A copy of a written report by a peace officer employed by a state or local law enforcement agency acting in his or her official capacity stating that the tenant or household member has filed a report alleging that he or she or the household member is a victim of domestic violence, sexual assault, stalking, human trafficking, or abuse of an elder or a dependent adult.

(3) (A) Documentation from a qualified third party based on information received by that third party while acting in his or her professional capacity to indicate that the tenant or household member is seeking assistance for physical or mental injuries or abuse resulting from an act of domestic violence, sexual assault, stalking, human trafficking, elder abuse, or dependent adult abuse.

(B) The documentation shall contain, in substantially the same form, the following:

Tenant Statement and Qualified Third Party Statement under Civil Code Section 1946.7

Part I. Statement By Tenant

I, [insert name of tenant], state as follows:

I, or a member of my household, have been a victim of: [insert one or more of the following: domestic violence, sexual assault, stalking, human trafficking, elder abuse, or dependent adult abuse.]

The most recent incident(s) happened on or about: [insert date or dates.]

The incident(s) was/were committed by the following person(s), with these physical description(s), if known and safe to provide: [if known and safe to provide, insert name(s) and physical description(s).]

(signature of tenant)

(date)

Part II. Qualified Third Party Statement

I, [insert name of qualified third party], state as follows:

My business address and phone number are: [insert business address and phone number.]

Check and complete one of the following:

I meet the requirements for a sexual assault counselor provided in Section 1035.2 of the Evidence Code and I am either engaged in an office, hospital, institution, or center commonly known as a rape crisis center described in that section or employed by an organization providing the programs specified in Section 13835.2 of the Penal Code.

I meet the requirements for a domestic violence counselor provided in Section 1037.1 of the Evidence Code and I am employed, whether financially compensated or not, by a domestic violence victim service organization, as defined in that section.

I meet the requirements for a human trafficking caseworker provided in Section 1038.2 of the Evidence Code and I am employed, whether financially compensated or not, by an organization that provides programs specified in Section 18294 of the Welfare and Institutions Code or in Section 13835.2 of the Penal Code.

I am licensed by the State of California as a:

[insert one of the following: physician and surgeon, osteopathic physician and surgeon, registered nurse, psychiatrist, psychologist, licensed clinical social worker, licensed marriage and family therapist, or licensed professional clinical counselor.] and I am licensed by, and my license number is: [insert name of state licensing entity and license number.]

The person who signed the Statement By Tenant above stated to me that he or she, or a member of his or her household, is a victim of:

[insert one or more of the following: domestic violence, sexual assault, stalking, human trafficking, elder abuse, or dependent adult abuse.]

The person further stated to me the incident(s) occurred on or about the date(s) stated above.

I understand that the person who made the Statement By Tenant may use this document as a basis for terminating a lease with the person's landlord.

(signature of qualified third party) (date)

(C) The documentation may be signed by a person who meets the requirements for a sexual assault counselor, domestic violence counselor, or a human trafficking caseworker only if the documentation displays the letterhead of the office, hospital, institution, center, or organization, as appropriate, that engages or employs, whether financially compensated or not, this counselor or caseworker.

(c) The notice to terminate the tenancy shall be given within 180 days of the date that any order described in paragraph (1) of subdivision (b) was issued, within 180 days of the date that any written report described in paragraph (2) of subdivision (b) was made, or within the time period described in Section 1946.

(d) If notice to terminate the tenancy is provided to the landlord under this section, the tenant shall be responsible for payment of rent for no more than 14 calendar days following the giving of the notice, or for any shorter appropriate period as described in Section 1946 or the lease or rental agreement. The tenant shall be released from any rent payment obligation under the lease or rental agreement without penalty. If the premises are relet to another party prior to the end of the obligation to pay rent, the rent owed under this subdivision shall be prorated. Existing law governing the security deposit shall apply.

(e) Nothing in this section relieves a tenant, other than the tenant who is, or who has a household member who is, a victim of domestic violence, sexual assault, stalking, human trafficking, or abuse of an elder or a dependent adult and members of that tenant's household, from their obligations under the lease or rental agreement.

(f) (1) "Household member," as used in this section, means a member of the tenant's family who lives in the same household as the tenant.

(2) "Qualified third party," as used in this section, means a health practitioner, domestic violence counselor, as defined in Section 1037.1 of the Evidence Code, a sexual assault counselor, as defined in Section 1035.2 of the Evidence Code, or a human trafficking caseworker, as defined in Section 1038.2 of the Evidence Code.

(3) "Health practitioner," as used in this section, means a physician and surgeon, osteopathic physician and surgeon, psychiatrist, psychologist, registered nurse, licensed clinical social worker, licensed marriage and family therapist, or licensed professional clinical counselor.

(h) (1) A landlord shall not disclose any information provided by a tenant under this section to a third party unless the disclosure satisfies any one of the following:

(A) The tenant consents in writing to the disclosure.

(B) The disclosure is required by law or order of the court.

(2) A landlord's communication to a qualified third party who provides documentation under paragraph (3) of subdivision (b) to verify the contents of that documentation is not disclosure for purposes of this subdivision.

SEC. 2. Section 1946.7 of the Civil Code, as added by Section 2 of Chapter 130 of the Statutes of 2013, is repealed.

0

ECONOMIC AND WORKFORCE DEVELOPMENT. TODD RUFO, DIRECTOR



CITY AND COUNTY OF SAN FRANCISCO EDWIN M. LEE, MAYOR

To: Alisa Somera, Erica Major, Linda Wong

From: Sarah Dennis Phillips, OEWD

CC: Brad Benson, Christine Maher, Port


Date: October 6, 2017

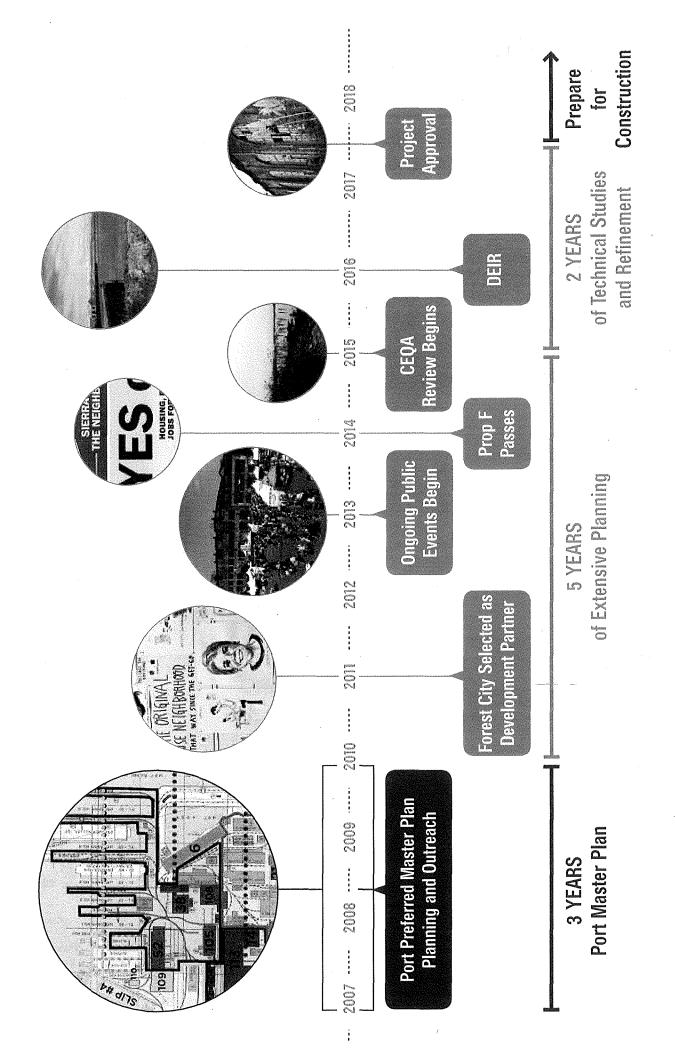
Re: Pier 70 Project (Board Files 170863, 170986, 170987, 170988)

On July 25th 2017, Mayor Lee and Supervisor Cohen introduced the Development Agreement Ordinance for the Pier 7 Project, Board File 170863. Please find attached a revised Development Agreement as a supporting document submittal for that file.

On September 12th 2017, Mayor Lee and Supervisor Cohen introduced the Disposition and Development Agreement Resolution, the Public Trust Exchange Resolution and the Memorandum of Understanding between the Port and other City Agencies regarding Interagency Cooperation Resolution for the Pier 70 Project, which are Board Files 170986, 170987, and 170988 respectively. Please find attached supporting document submittals for each file.

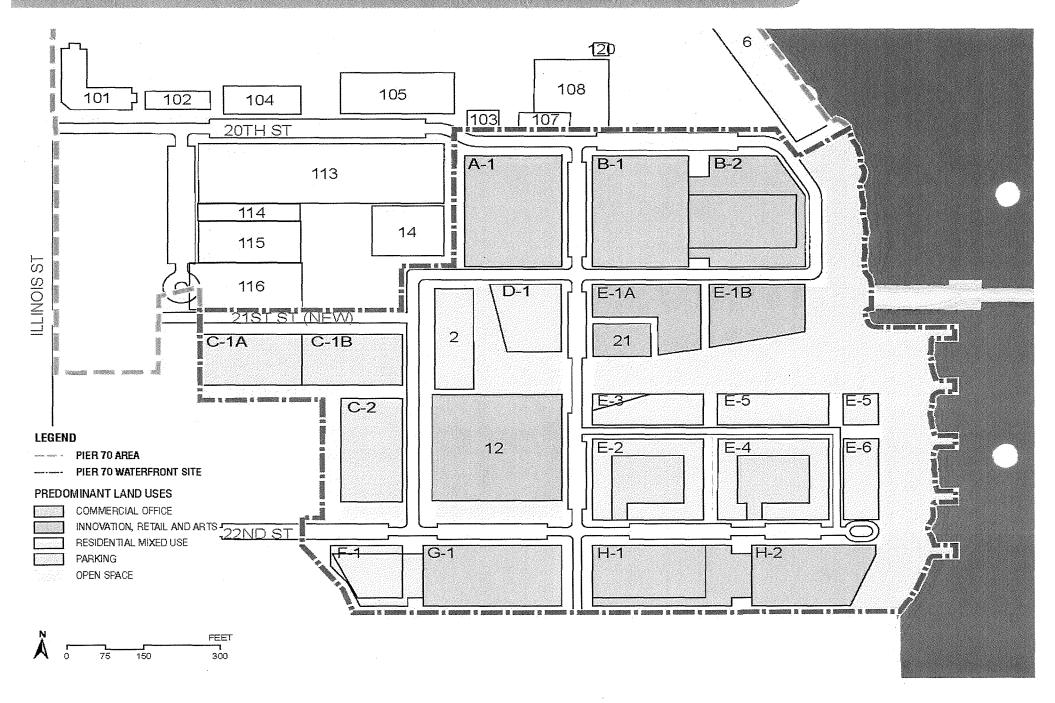
On September 12th 2017, Mayor Lee and Supervisor Cohen also introduced the Parcel K North Sale Ordinance, Board File 170983. Port staff is requesting a delay in the consideration of this item. Parcel K North will need other BOS approval in the near future, including a vacation of 12' of Michigan Street and approval of Tentative and Final Transfer Maps.







2013 TERM SHEET PLAN (ENDORSED BY BOARD OF SUPERVISORS)



SIERRA CLUB & THE NEIGHBORS SAY

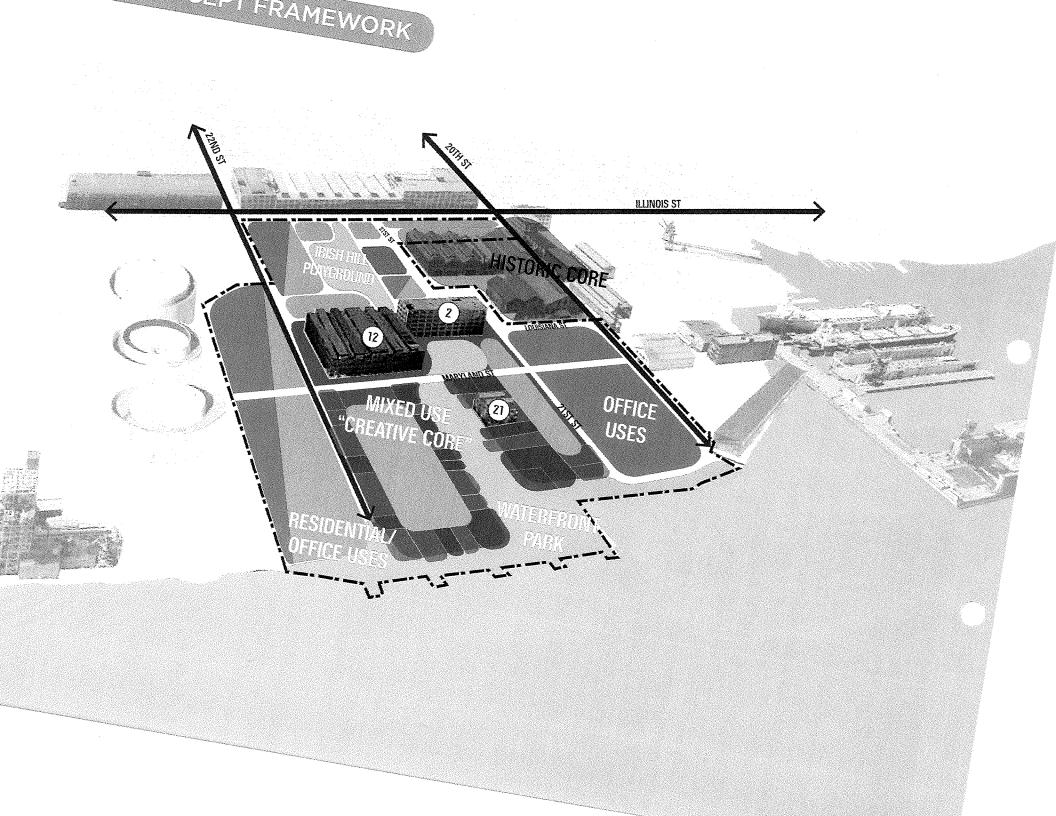


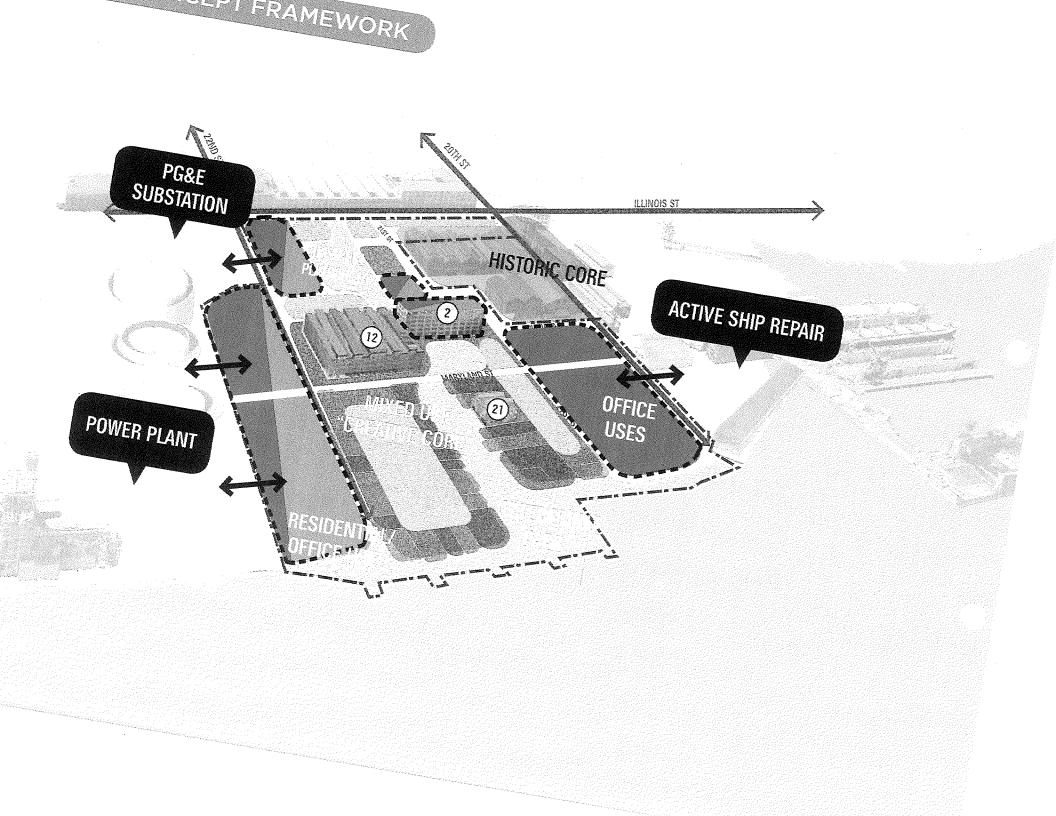
▶ PROP F (2014)

Passes with 73% support

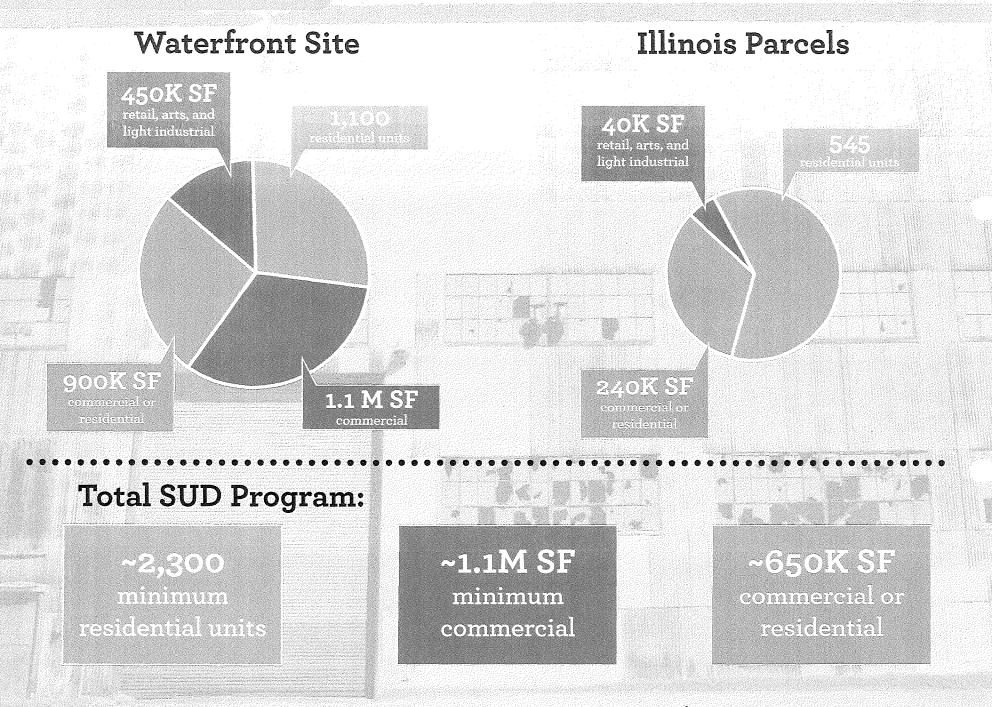
90' MAXIMUM HEIGHT
NINE ACRES OPEN SPACE
30% AFFORDABLE HOUSING
LOCAL HIRE COMMITMENT
REHABILITATE HISTORIC BUILDINGS
NOONAN ARTISTS COMMUNITY PRESERVED
1-2 MILLION SF COMMERCIAL SPACE
1,000-2,000 RESIDENTIAL UNITS





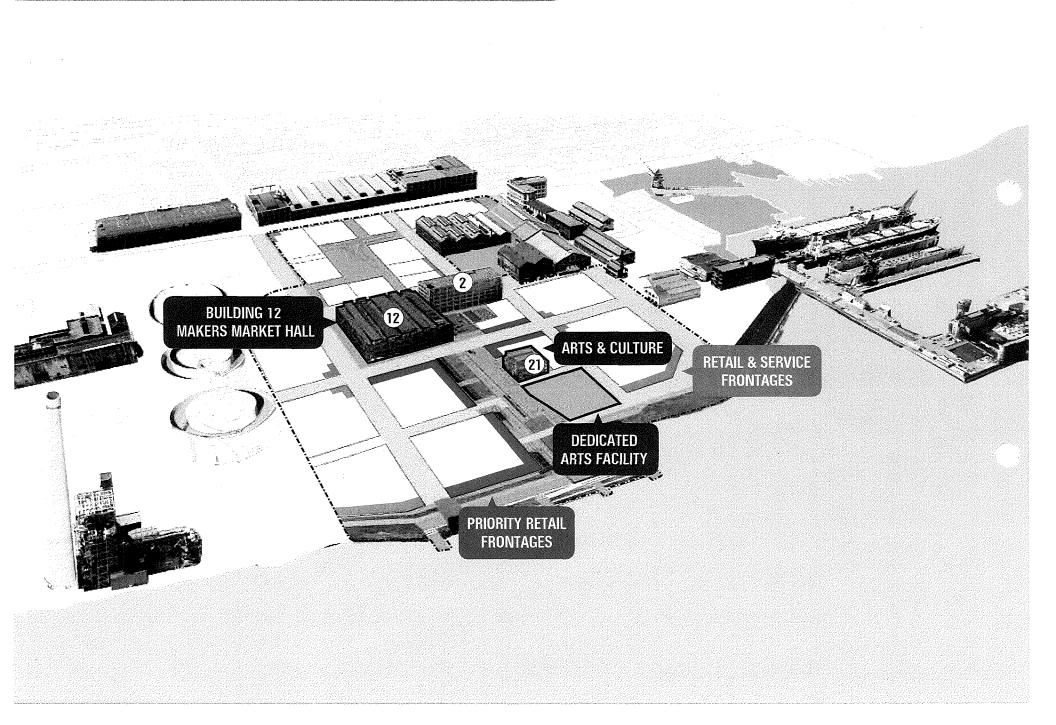



PRO BRANN OV ERVIEW





RETAIL, ARTS, AND LIGHT INDUSTRIAL





The Pier 70 D4D

regulates use, open space, streetscape & parking, and architectural design.

5

TABLE OF CONTENTS PROJECT OVERVIEW LAND USE-OPEN SPACE NETWORK 1.8 Partial And Public Spaces NUMA SOUTH SEALAND STREETS AND STREETSCAPES Secel New Orks Strats the Eventtics PARKING AND LOADING Bic (c) Parking and Car Share on the remain mercen stand Access-Schoolars Parking and Access

BUILDINGS

6

26

57

105

119

125

 ~ 1

Harone District and Calleral Percenters Halighe United and Calbrid Parket CPS Public Andre Morsaut and Architecture Lacathete Speedic Amaging and Munitertone LIGHTING, SIGNAGE & ART

348 63 - in the

術創

226

232 315


 $\mathbb{B}^{\mathbb{Z}}$

0,13

Spring and Wallacteria Funder Anti-

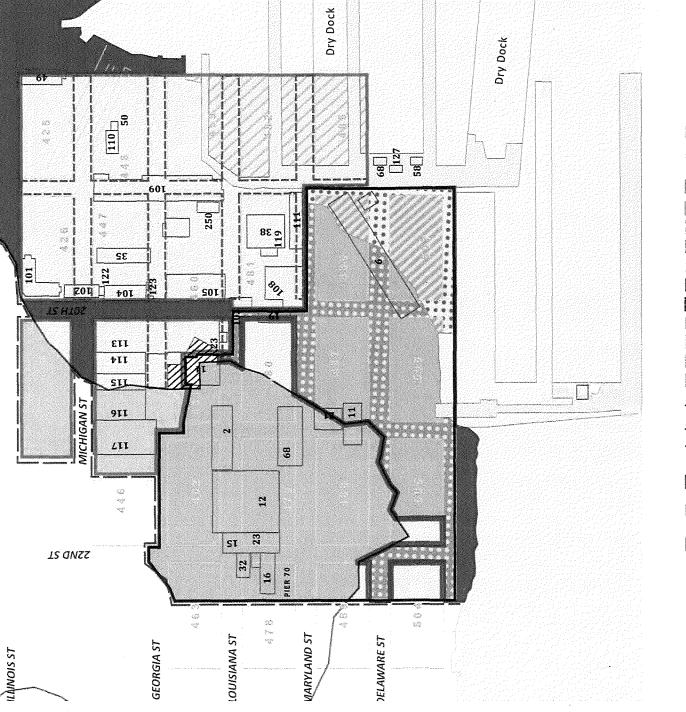
PIER 70 DEFINITIONS LONG FACADES: QUALIFYING STRATEGIES

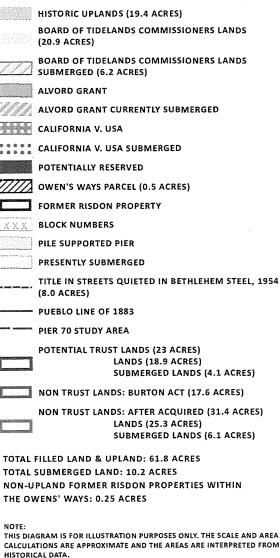
REFERENCE Saraho Statesty Examinations ourner anno ar communa Fealmain Frankrike Fealmiker



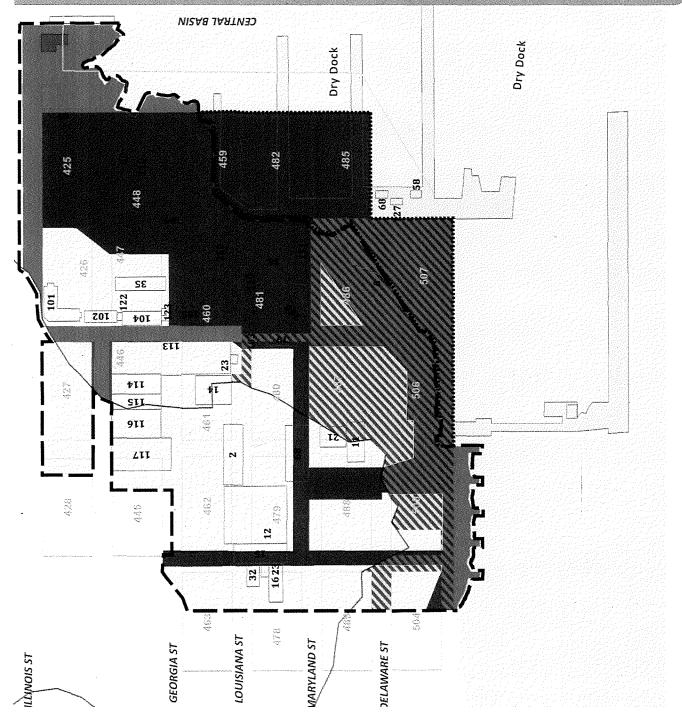



COMPLEX HISTORIC OWNERSHIP & PUBLIC TRUST LANDS





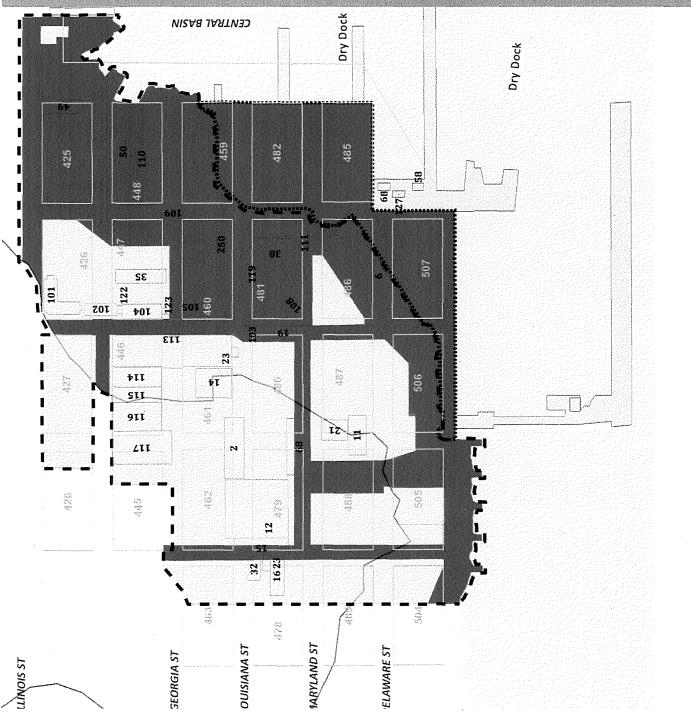
SB 418 - AUTHORIZING PUBLIC TRUST EXCHANGE

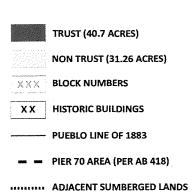




NOTE: THIS DIAGRAM IS FOR ILLUSTRATION PURPOSES ONLY. THE SCALE AND AREA CALCULATIONS ARE APPROXIMATE AND THE AREAS ARE INTERPRETED FROM HISTORICAL DATA.

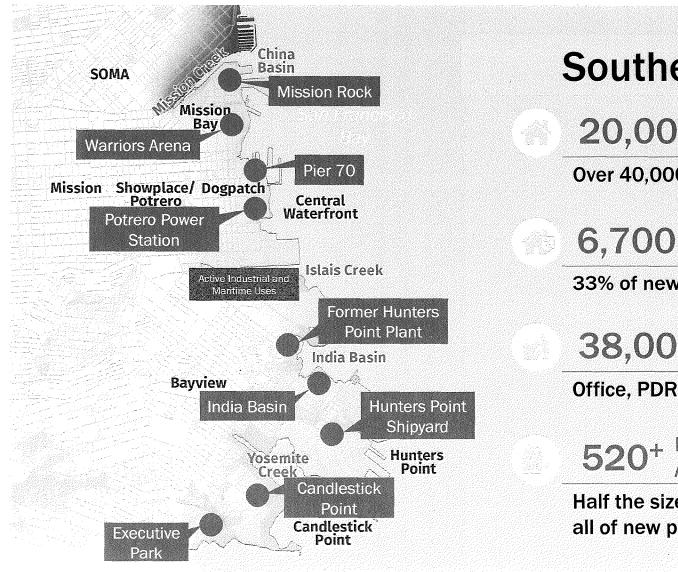
PIER 70 PROJECT POST EXCHANGE TRUST CONFIGURATION





NOTE:

THIS DIAGRAM IS FOR ILLUSTRATION PURPOSES ONLY. THE SCALE AND AREA CALCULATIONS ARE APPROXIMATE AND THE AREAS ARE INTERPRETED FROM HISTORICAL DATA.



Southern Bayfront

20,000 New Households

Over 40,000 new residents

Affordable Units

33% of new households to be affordable

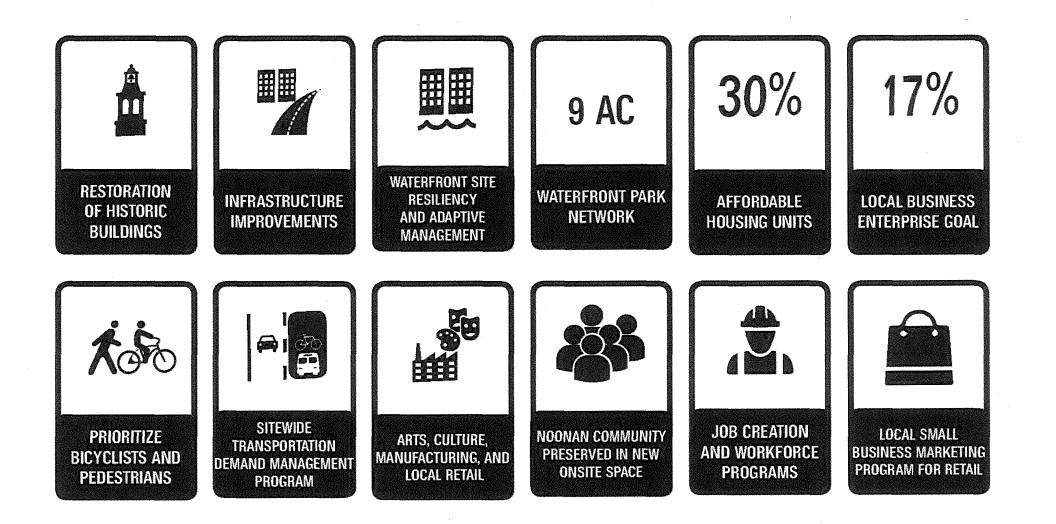
38,000 New Jobs

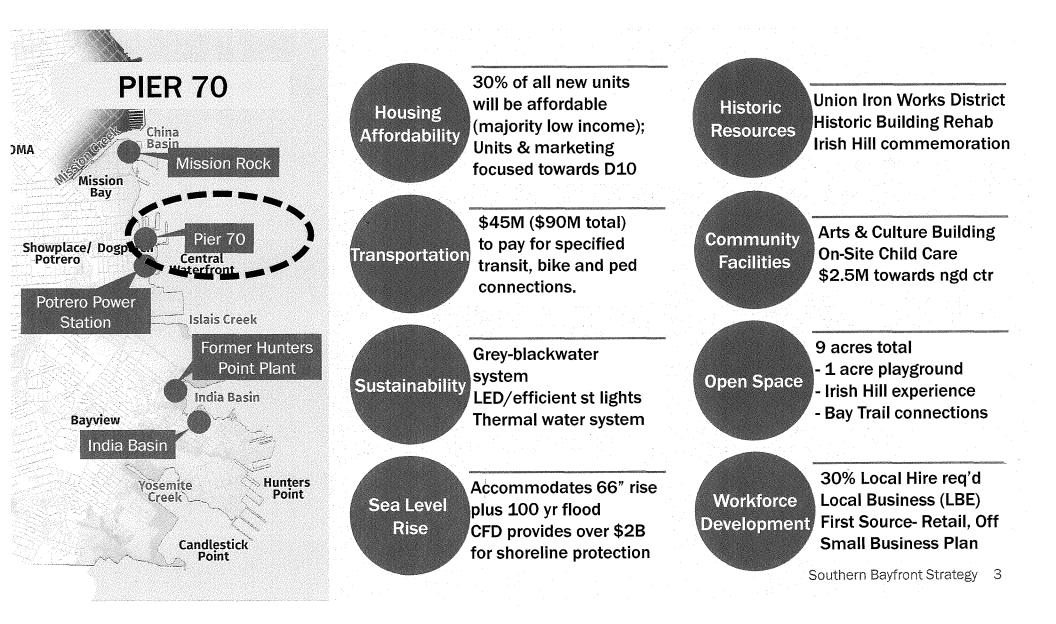
Office, PDR and retail

New and Renovated Acres of Open Space

Half the size of Golden Gate Park. Nearly all of new public open space in the City

Southern Bayfront Strategy 1





On August 24, 2017, the Planning Commission approved the following actions for the Pier 70 Mixed-Use Project:

- ➡ CERTIFICATION OF FINAL EIR
- ➡ ADOPTION OF CEQA FINDINGS & MMRP
 - SENERAL PLAN AMENDMENT
- ZONING MAP AMENDMENT UPDATE OF ZONING DISTRICT TO PIER 70 MIXED-USE DISTRICT UPDATE OF HEIGHT & BULK DISTRICTS TO 90-X
- PLANNING CODE TEXT AMENDMENT ESTABLISH PIER 70 SPECIAL USE DISTRICT (SUD)
- → APPROVAL OF DESIGN FOR DEVELOPMENT
- RECOMMENDATION FOR APPROVAL OF DEVELOPMENT AGREEMENT



Member, Board of Supervisors District 2



RECEIVED BOCHTY End County of San Francisco

MARK FARRELL

WY FB

DATE:October 19, 2017TO:Angela Calvillo
Clerk of the Board of SupervisorsMade S. JanuarFROM:Supervisor Mark Farrell, Chair, Land Use and Transportation CommitteeRE:Land Use and Transportation Committee
COMMITTEE REPORTS

Pursuant to Board Rule 4.20, as Chair of the Land Use and Transportation Committee, I have deemed the following matters are of an urgent nature and request they be considered by the full Board on Tuesday, October 24, 2017, as Committee Reports:

170930 General Plan - Pier 70 Mixed-Use District Project

Ordinance amending the General Plan to revise Maps 4 and 5 of the Urban Design Element to refer to the Pier 70 Mixed-Use Project Special Use District; adopting findings under the California Environmental Quality Act, and Planning Code, Section 340; and making findings of consistency with the General Plan, and the eight priority policies of Planning Code, Section 101.1.

170864 Planning Code, Zoning Map - Pier 70 Special Use District

Ordinance amending the Planning Code and the Zoning Map to add the Pier 70 Special Use District; making findings under the California Environmental Quality Act, and making findings of consistency with the General Plan, the eight priority policies of Planning Code, Section 101.1, and Planning Code, Section 302.

170987 Public Trust Exchange Agreement - California State Lands Commission - Pier 70 Project

Resolution approving the Compromise Title Settlement and Land Exchange Agreement for Pier 70 between the City and the California State Lands Commission in furtherance of the Pier 70 Mixed Use Project located at Pier 70; and adopting findings under the California Environmental Quality Act.

These matters will be heard in the Land Use and Transportation Committee at a Regular Meeting on Monday, October 23, 2017, at 1:30 p.m.

Office of the Mayor San Francisco



EDWIN M. LEE

TO: Angela Calvillo, Clerk of the Board of Supervisors FROM: Mayor Edwin M. Lee Public Trust Exchange Agreement - California State Lands Commission -RE: Pier 70 Project DATE: September 12, 2017

Attached for introduction to the Board of Supervisors is a resolution approving the Compromise Title Settlement and Land Exchange Agreement for Pier 70 between the City and the California State Lands Commission in furtherance of the Pier 70 Mixed Use Project located at Pier 70; and adopting findings under the California Environmental Quality Act.

Please note that this legislation is co-sponsored by Supervisor Cohen.

Should you have any questions, please contact Mawuli Tugbenyoh (415) 554-5168.