NOTICE TO BOARD OF SUPERVISORS OF APPEAL FROM ACTION OF THE CITY PLANNING COMMISSION

Notice is herek Planning Comn		appeal to the	Board of Supe	ervisors from the	following action	of the City
The property is	located at	218 27th Ave	enue			
	•					
·	(Atta		Planning Comn	nission Action mission's Decision	on)	
			e <mark>r 13, 2017</mark> opeal Filing Da	ite		
						1 3
		sion disapprove		n part an applicati	on for reclassifica	ition of
				n part an applicati		
X The Pla	anning Commis ization, Case N	sion approved i o. <u>2016-00</u>	n whole or in p 3258CUA	part an application	for conditional us	е
	lanning Comm		ved in whole	or in part an ap	plication for conc	litional use

Statement of Appeal:

THE THE TENT OF TH				
a) Set forth the part(s) of the decision the appeal is taken from:				
Please see attached.				
b) Set forth the reasons in support of you	ur appeal:			
Please see attached.				
r lease see allached.				
Person to Whom Notices Shall Be Mailed	Name and Address of Person Filing Appeal:			
	Alex Bernstein and			
Robia S. Crisp	Sonia Daccarett			
Name	Name			
Hanson Bridgett LLP				
425 Market Street, 26th Floor	2545 Lake Street			
San Francisco, CA 94105	San Francisco, CA 94121			
Address	Address			
(415) 995-5025	(415) 205-3240			
Telephone Number	Telephone Number			

Signature of Appellant or Authorized Agent ROBIA S. CRISP SENIOR COUNSEL REAL ESTATE/CONSTRUCTION DIRECT DIAL (415) 995-5806 DIRECT FAX (415) 995-3455 E-MAIL rcrisp@hansonbridgett.com



November 13, 2017

VIA HAND DELIVERY

Angela Calvillo Clerk of the Board San Francisco Board of Supervisors 1 Dr. Carlton B. Goodlett Place, Room 244 San Francisco, CA 94102

Re: Statement of Appeal; 218 27th Avenue; Conditional Use/Residential Demolition (Case No. 2016-0035258CUA)

This office represents Alex Bernstein and Sonia Daccarett, the owners of a single family home located at 2545 Lake Street, which abuts the property located at 218 27th Street, the subject of this appeal.

On behalf of our clients, we appeal the Planning Commission decision to approve a Conditional Use Application for the demolition and replacement of the existing, two-story single family home located at 218 217th Avenue with the construction of a four-story, three-unit building with three parking spaces on October 12, 2017 by Motion No. 20025 (the "Project").

More specifically, we appeal the Planning Commission's approval because it approved a four-story building that is out of scale, fails to maintain light to adjacent properties, and otherwise creates significant adverse shadow impacts and results in a loss of privacy to existing neighboring buildings. The reasons for this appeal are that the requisite findings, including those listed under Planning Code Sections 303 and 317, and the Proposition M priority policy findings, are not supported by substantial evidence.

On appeal, we request that you uphold the decision to approve the Project with certain modifications to the conditions of approval, to require: (1) the removal of side deck areas and the painting of the exterior of the north-facing wall in a white color or otherwise mitigating for the loss of light and privacy to adjacent neighbors; (2) limiting the hours of construction to 9:00 am to 5:00 pm; and (3) reducing the building height from 40 feet to 30 feet. The construction of three units within three stories is feasible and would allow the project to maintain the same density while significantly mitigating the impacts on the neighboring properties.

Concurrently with this appeal, we have filed an appeal of the Categorical Exemption Determination issued on June 21, 2016 and relied upon by the Planning Commission in approving the Project. Until such time as the City fully complies with the requirements of the California Environmental Quality Act, Public Resources Code Sections 21000 *et seq.*, and the City's CEQA Procedures codified in San Francisco Administrative Code Chapter 31, the subject approval cannot be affirmed.

Angela Calvillo November 13, 2017 Page 2

We will submit further briefing prior to the hearing scheduled for this appeal.

Very truly yours,

Robia S. Crisp

RSC

Attachments

cc: Alex Bernstein (Via Email alex@kingfisherinvestment.com)

Sonia Daccarett (Via Email sdaccarett@gmail.com)

Michael F. Donner, Esq.

To Whom It May Concern:

Several owner names on the neighborhood notification mailing list of this application were incorrect or outdated per the owners signing this appeal request. These are summarized below for your convenience and may be verified from the recorded conveyancing documents on file with the County Recorder's office.

Street Address	Block/Lot	Owner Name and Comment					
2539 Lake Street, #4	1386/052	Michael Ryan is the record owner although					
his mother was listed on the mailing list.							
239 26th Avenue	1386/007	Sharon Ihara is the record owner.					
2533 Lake Street husband (listed) is deceased.	1386/042	Nancy Fong is the record owner; her					
218 26th Avenue, #302 record owners.	1385/055	Brian Keegan and Emily Keegan are the					
225 26th Avenue, #3 although only husband was listed.	1386-069	Marcia Addison is the record owner					

The following are 21 appeal signature pages representing 34% of the property owners within 300 feet of the subject property.

y <u>U</u>

The undersigned declare that they are hereby subscribers to this Notice of Appeal and are owners of property affected by the proposed amendment or conditional use (that is, owners of property within the area that is the subject of the application for amendment or conditional use, or within a radius of 300 feet of the exterior boundaries of the property.

	Street Address, property owned	Assessor's Block & Lot	Printed Name of Owner(s)	Original Signature of Owner(s)
1.	210 27 TU AVG.	1386/039	John Mulligan	John Mil
2.	210 27 TU AVE.	1386/039	Karen Mulligan	Karen Mulligan
3.	2539 Lake St. #2	1386 050	Marian Schell	Manan Schell
4.	2539 Lake St. #2	1386 050	DON SKILES	Agy Skiles
	2542 LIKE ST	1386/40	ALEXBERNSEIN	A Dres Holeson
6.	2545 Lake ST	1386/40	Sonia DOCURETT	
	2539 Lake St. #1	1386/049	MARTIN KOSSE	Miller
8.	2537 Lake St. #1	1386/049	Dianno Younger Rosse	sof le
	2529 Jake ST#4	386 040	Michael Ryan	MA
10.	210-27世AVE	1386/039	PATRICK MULLICAN	12mg
11.				Control
12.	-			
13.		escale at the second		
14.				
15.		<u></u>		
16.				
17.				
18.				
19.				
20.				
21.				
22.		hannen erin erin erin erin erin erin erin		Example of the State of the Sta

City Planning Commission 8C.UA Case No. 2016-003258C.UA

The undersigned declare that they are hereby subscribers to this Notice of Appeal and are owners of property affected by the proposed amendment or conditional use (that is, owners of property within the area that is the subject of the application for amendment or conditional use; or within a radius of 300 feet of the exterior boundaries of the property.

If owners:

If ownership has changed and assessment roll has not been amended, we attach proof of ownership change. If for a tirm or composition and assessment roll has no habit of the organization is attached. If ownership has changed and assessment roll has not been amended, we arrach product of signing for a firm or corporation, proof of authorization to sign on behalf of the organization is attached.

S	igning for a firm or corporation.	ed and assessment proof of authorization	to sign on behalf of the	Original Signature
	Street Address	Assessor's	Printed Name of Office (5)	of Ownery 1/2 2003073
1.	2539 LAKE ST	APT # 3	SENDIO & TINE THE F	EL WIN
		,	AU LANDER AKENTON	of the same
2.	LT8274AVE	1332-026	Kimber y Cahull Boswell	450
3.	194 28th AVE	1331-018	Greg Ribin + Alanna Klei	n anglis alaile
4.	214 28th Ave	1387-221	Greg Cipin + Amina	Colon
5.	218 28th AVE	1387-0225	GARY GROSSMON	ST /
6.	246 28th AVE	1387-0221	MICHAEL BRUND /MEGAN HA	Dan Z. Junion
7.	275 26th Auc.	1386-14	RICHARD/PAULA JESSON	60 and bue
}.	231 27TH AVE	1387-005	EDWARD LAWA YEE	
	218 26 TH AVE #202	1385-053	GAYNOR STEWART	Environment of the second
) .	239 26 TH AVE	1386-007	Monson LEE	2327
	2645 LAKE ST	1383-0224	Richard & M.Ki Kellser	30
	MCARD college group de de de marco e communicación de proprio de designación de	Approaga to the second of the		
e emper				
·	TERREFORM AND AN EXCELLENGE OF THE PARTY OF			
				 - was a straight of programs are a shared an area are consequently and a shared an area and a shared and a shared an area and a shared and a shared an area and a shared an are
-	The control of the Co			
G entlement		Magning Compression of the September and Assessment September and September 2 of September 2015.		
	references and the second control of the particular and the second control of the second control of the second			
	assaudiner Miller Market Miller Miller Miller Merende und der eine der Anderstein der der Anderstein der Miller Mi	AND THE STATE OF T		
Etc.	yernemen datan dependensian Taxon hassa susum dayd o'd refl o'd rhan da'r han da'r han da'r da'r da'r da'r da'r	<u>and and the state of the state</u>		
epis e		encoding on the section of the second section of the second section of the second section of the		
	marketi capronale despublica de construcción de servición	In Planton - podnik primingskaza od con vak djelejší od bom upova platotikéh keze		
		· · · · · · · · · · · · · · · · · · ·		The state of the s
1	gagaga paranden nyaéthita katalapah nepistika na dinasi ilika dikakataka katalapan jang jangka katalapan jangka			

City Planning	Commission
Case No. 20	110-00022200A

The undersigned declare that they are hereby subscribers to this Notice of Appeal and are owners of property affected by the proposed amendment or conditional use (that is, owners of property within the area that is the subject of the application for amendment or conditional use, or within a radius of 300 feet of the exterior boundaries of the property.

If ownership has changed and assessment roll has not been amended, we attach proof of ownership change. If signing for a firm or corporation, proof of authorization to sign on behalf of the organization is attached.

	Street Address,	Assessor's	Printed Name of Owner(s)	Original Signature of Owner(s)
al .	property owned 2/0 27 ¹¹¹ AVG.	Block & Lot /386/039	John Mulligan	as me
7. 2.	210 27 ME.	1386/039	Koren Mulligan	Karen Mulligan
3.			Marian Echell	Manan Schell
4.			DON SKILES	Agy Skiles
5.	2545 LIKE ST	1386/40	ALEX BERUSTEIN	/ .
6.	2545 LIKE ST	1386/40	SONIA DOCURETT	- Besselligned lap
7.	252 ZLake St	1386/043	Toni jelso	Tonighas
8.	179 27th AVENUE	1331-012	GAY OUTEY	GEESAF TOE STATE OF THE STATE O
9.	253 26th Auc.	1386-058	Anna Piuski /Leonid Ping	Ki Mutu &
10.	219-27AV2	1387-002	King J. Juny	KING F. SUNB
11.	Sec 51 m	1386-026	BRIL SEANOR	Saraha
12.	266 27th Ave	1386-026	Afton Thatchor	AHATULES
13.	238 27TH AVE	1386-033	RAYMAND KWOKCHING	
14.				
15.				
16.				
17.				
18.				The second secon
19.	CALCIUM COMAN A PROMINE A MARKET PROGRAMMENT AND A STATE OF THE ANALYSIS AND A STATE O	Months of the Arthur pro-continuous polycopies (Albert Park 1988) Toronomorphy		en provincia de la companya del la companya de la companya del la companya de la
20.				And a second service of the second se
			all and the second seco	entry (no discussion or plants (the little discussion of plants and the chief of the discussion of the discussion of the chief of the c

3 of 21

City Planning Commission
Case No. 2016 - 003258 CUA

The undersigned declare that they are hereby subscribers to this Notice of Appeal and are owners of property affected by the proposed amendment or conditional use (that is, owners of property within the area that is the subject of the application for amendment or conditional use, or within a radius of 300 feet of the exterior boundaries of the property.

3.3			
Street Address, property owned	Assessor's Block & Lot	Printed Name of Owner(s)	Original Signature of Owner(s)
1. 210 27 THE.	1386/039	John Mulligan	as nul
2. 210 27 NE.	1386/039	Koven Mulligan	Haren Mulligan
3. 2539 Lake St. #2	1386 050	Marian Echell	Manan Schell
4. 2539 Lake St. #2	1386 050	DON SKILES	Agn Skiles
5. 2545 LIKE ST	1386/40	ALEXBERNSEIN	1 the tillagen
6. 2545 LIKE ST	1386/40	Sonia DocuRETT	
7. 2539 Lake St. #1	1386 049	MARTIN ROSSE	Mid for
8. 2539 Lake, St. #1	1386/049	Dianno Upunger Rosse	Diff lan
9. 2529 lake St#4	386 000	Michael Ryan	MM.
10.210-27 TH AVE	1386/039	PATRICK MULLICAN	Pthy
11/2610 Lake#6	13311045	L'aulette Jonus	Vanlette Gara
12. 2610 A Caly Ha	13314048	Ellent Craye	Ellet weigh
13ANNESS		11446	- TEMPONE
14.	子阿包		
15.	一定手座雙		
16.			(1)
17. 2610 CAKE ST 45	1331 044	BARBARA CANNELLA	Barbara Camella
18. 2610 CAKE ST #3	/33/ 042	TRA TINA RUSE	
19. 2610 LAKEST #2	1331 041	JOANNE WENSHEP	Saul D
20. 2610 Lake St 4/	1331 045	JON HOLLEHBECK	
21. 2610 (AKE ST 110	1331 049	COLLEGN HOY	Collen Hay
22. 2610 Lake ST #8	/331 047	Frank Kishton	72 Hith
23 2410 Loke ST #8	1331 047	SALLY 210LKOWSI	Sall Ziolkade
ViClark's Office Assessed Information to	No. 1 8 1 85	ang .	▼

City Planning Commission
Case No. 2016-003258 CUA

The undersigned declare that they are hereby subscribers to this Notice of Appeal and are owners of property affected by the proposed amendment or conditional use (that is, owners of property within the area that is the subject of the application for amendment or conditional use, or within a radius of 300 feet of the exterior boundaries of the property.

Ο.,	Street Address, property owned	Assessor's Block & Lot	Printed Name of Owner(s)	Original Signature of Owner(s)
1	210 27 NG.	1386/039	John Mulligan	at Me
2	210 27 TU AVE.	1386/039	Koven Mulligan	Laren Mulligan
3.			Marian Echell	
۵,	and the second and th	Anny file and qualitative or quantum members of the file and the property of the pro-	DON SKILES	an Stiles
4,	2545 LIKE ST	1386/40	ALEXBERNSTEIN	
	2545 LAKE ST	· · · · · · · · · · · · · · · · · · ·	Sonia DocuRETT	
6.	2533 Lake St	1386/40 1386-042	Nancy Fong	DocuSigned by:
7.		epopulation and analysis of the second secon	egrazzone-jerkuntunggege-retaktikakkenerrittiga beler energi in den sterrittiga jari illistrikken jari in dela	368C9E983265451
8.	250 26TH \$ AV	1385-073	Robert Walker	Pubit Will h
9.	219-27th Ave	1387-002	Shew M. Jung	Exers M gung
10.	2528 lake	1332-052	Joanne Schring	n Mas
	246 248 27TH AV	1386-031	JOSEPHINE WON	Deposition Won
				0.
		Palming of Element Community Communities on Community Company (Company)		#NA-MERGEN TO THE SECOND CONTRACTOR CONTRACT
				Madesquarinteroreamicaphopoliticaminologico il paintiti municipa evity in removempus populati endotro Majint i
		datah dadi Palin Paran Patan pagun Taran sebuah ayung sebuah sebagai s		**exempte of the distribution of the first constant and the constant of the distribution of the constant of the distribution of the constant o
16.			es de vogue general com part es és de la facilité de colon de la faction	
17.			amounted to the resident that the resident of the state o	
18.		elfogolgamentelfologogamentelesserien pologogamentelesserien et son et	The distribution of the distribution of the distribution products group of the product of the distribution	
9.				
				and the state of t
			PRETERMENT Minimater in the second description of the second seco	And delegative desires desires and desires desires desires desires desires desires delegatives delegat
reinu		ters underwinderste diefest diese die stelle eine werden einstelle senson was der seine felle.		5 of 21




The undersigned declare that they are hereby subscribers to this Notice of Appeal and are owners of property affected by the proposed amendment or conditional use (that is, owners of property within the area that is the subject of the application for amendment or conditional use, or within a radius of 300 feet of the exterior boundaries of the property.

Street Address, property owned 1. 210 27 NG. 2. 210 27 NG. 3. 2539 Lake St. *2 4. 2639 Lake St. *2	Assessor's Block & Lot /386/039 /386/039 1386 050	Printed Name of Owner(e) Soly Mulligan Kaven Mulligan Marian Schell Dod SKILES	Original Signature of Owner(s) Jan Mulligan Manan Schell Organ Seiles
5. 2545 LIKE ST 6. 2545 LIKE ST	1386/40	ALEX SERVISEIN Sonia DOCUMENT	/ WATHANA
7. 2539 Lake Set. #1	1386/40 1386/049	MARTIN ROSSE	A CONTRACTOR OF THE PARTY OF TH
8. 2537 Lake St. #1	1386 1049	Diagra Upunger Rosse	12 Bles
e. 2539 lake 5+44	1386 000	Michael Ryan	nus
10.210-27 TH AVE	1386/039	PATRICK MULLICAN	Para
11. 20326th NE	386-014	WILLIAM FEE	Wall E. See
12.	$\label{eq:continuous_definition} A denote by a continuous denoted by the continuous denoted by$	state the appear and who in the second speed and an invalid and an investment of the second and all the second	
	$\mathbf{H}_{\mathbf{a},\mathbf{b}} = \mathbf{H}_{\mathbf{a},\mathbf{b}}^{\mathbf{a}} + \mathbf{H}_{\mathbf{a},\mathbf{b}}^{\mathbf{a}}$		Elementeromagneter der Monkpalekspracketer der de Sommann der de Matter der der der der der der der der der d
14. Approximation of the provided distribution of the continuous and t	, and hymnortheological and a state of the second and propagately in part of	. April con tedaplate labelets (college designation above the public in souther an other finite) and public that the college of the College	www.doctatastrounderformen.com/marketerresischen mit zund mit zugen despferenterstellen Welche der Compt. A
	$16.23.8 mag merce in distillute the training of the polynomial e^{-i\phi^2 + i\phi^2 + i\phi^2} de^{-i\phi} de$	cate agentured of Arthritish PP to dig sum that is those for our equality the last of Arthritish Committee (see a supplementation of the Arthritish Committee (see a supplementation) and the A	. (IPS in the graph and described by remains on the limit of the law and property and the state of the law and th
16. Later and the contract of	And high of larged entropy bear discovery regularistic page pure.		ensisyen nembedatakear pidaggayak jajaningi sagangaya, hungay katalah kahilah nisipinta utoro
17.	$\label{eq:constraints} all and constraints are proportionally also as the constraints of the constraints o$	at encounterprinted in the medital contraction and engage popular designations are not as a company of the approximate approxi	
	$eq:proposed_$		Complete Committee (Committee Committee Commit
	The concept experience and an experience of the concept of the con	, or whether the property of the state of th	TO 1 THE AREA CONTROL AND AREA CONTROL OF THE STREET CONTROL C
	ery of miles did not not have an expense of the selection	idan verde alla del principal	The day is the financial of the financia
21. Teachtean ann inseint color in control de anne an ann ann ann ann ann ann ann an	Mental physical graph (material section) and the section of the se	Nasonan-National Matter of Assistance - Income System Commission - Public States Annual Assistance - Assistan	our want and with recipiols correct and other interesting of the distribution of the design of the
22. ** ********************************			$\label{eq:control_decomposition} \rho_{ij} = \frac{1}{2} \left($

City Planning Commission Case No. 2016-003253CUA

The undersigned declare that they are hereby subscribers to this Notice of Appeal and are owners of property affected by the proposed amendment or conditional use (that is, owners of property within the area that is the subject of the application for amendment or conditional use, or within a radius of 300 feet of the exterior boundaries of the property.

Street Address, property owned	Assessor's Block & Lot	Printed Name of Owner(s)	Original Signature of Owner(s)
1. 210 27 NG.	1386/039	John Mulligan	at me
2. 210 27 NE.	1386/039	Koven Mulligan	Haren Mulligan
3. 2539 Lake St. #2	1386 050	Marian Schell	Manan Schell
4. 2539 Lake St. #2	1386 050	DON SKILES	Jan Skiles
5. 2545 LIKE ST	1386/40	ALEXBERNSTEIN	A The said
6. 2545 LAKE ST	1386/40	Sonia DocuRETT	
7. 2539 Lake St. #1	1386 049	MARTIN ROSSE	Mid Han
8. 2539 Lake St. #1	1386/049	Dianne Upunger Rosse	Delf lu
9. 2539 lake St #4	1386 000	Michael Ryan	my
10.210-27 TH AVE	1386/039	PATRICK MULLICAN	PEn
11. 2316 Lake	1332/048	Louise Ure	Exmille
12. 25/4 LAKEST	1332/047	MARGERY SNYDER	Margery Snight
13. 25/5 Lake	1386/070	AdamMurray Shamon Donn	ry Francis
14.		and the state of t	**************************************
15.	consists of the second		
16.		content of the conten	чтон ши организация выполня на при
17.		PTIGE AND SECTION FROM THE CONTRACT AND ADDRESS AND AD	equandoscronocomprosocinhalamininti di Anamininti (il apuzza dascrendaren la Rigida del constituto del Rigida d
18.		47 Albah 1948-1979 - Washington Commission (Commission of American	aunta chi salka un chi sono en con con controlla cua controlla del contr
19			
20			
21.			
22			



The undersigned declare that they are hereby subscribers to this Notice of Appeal and are owners of property affected by the proposed amendment or conditional use (that is, owners of property within the area that is the subject of the application for amendment or conditional use, or within a radius of 300 feet of the exterior boundaries of the property.

	Street Address, property owned	Assessor's Block & Lot	Printed Name of Owner(s)	Original Signature of Owner(s)
ħ.	210 27 NE.	1386/039	John Mulligan	gh Me
2.	210 27" NE.	1386/039	Kover Mulligan	Haren Mulligan
3.	2539 Lake St. *2	1386 050	Marian Schell	Manan Schell
4.	2539 Lake St. *2		DON SKILES	Agn Skiles
	2545 LIKE ST	1386/40	Mixsensen	/ Mathann
6.	2545 Like St	1386/40	Some Decalety	
7.	2539 Lake St. #1	1384 049	MARTIN KOSSE	Malla
è. :	2537 Lake St. * 1	1386/049	Diving Upunger Riosse	Diff les
9. 4	1941 Jak 5 # 1	1386 000	Michael Ryan	min.
10.	210-27 TL AVE	1386/037	PATRICK MULLICAN	Paccalignes by
	2517 Lake Street	1386/071	Michael C. Murphy	Michael C. Morthy
12.	2509 Cake St	1386/046	Karen V. Choto	1 - 5174555674844444 - 1 906
13	and the second of the second o		Characteristics for the company of the first of the company of the	
14	K , any antition k is the constant of the		$\label{eq:continuous_problem} And expressions of problems of the continuous problems of the $	despite temperatura production and the second constraints of the second constraints and the second constraints of the second constraints and the second constraints of the second constraints and the second constraints are second constraints are second constraints and the second constraints are second constraints and the second constraints are second constraints and the second constraints are second constraints are second constraints and the second constraints are second constraints and the second constraints are second constraints and the second constraints are second constraints are second constraints and the second constraints are second constraints are second constraints are second constraints and the second constraints are sec
15	$\mathcal{U}_{i} = \frac{1}{2} \left(\frac{1}{2} \left$	ta probabilizatenilatenteapoletridarria, forzett i lad yann dynnolysmope	ं स्वराजनेत्रकोत्रकार ते प्रतिकृत्यान के निर्माणने क्षां विकास का विकास के लिए किया हो। स्वराजनेत करते विवासी -	spectroscopic description and an approximation of the proposition of
16	and depote the second contraction of the property of the prope	the second state of the second accordance to a Authority and according to	$g_{\mu\nu}(x) = -\frac{1}{2} (x) \left(\frac{1}{2} \left(1$	$V_{\mathcal{G}^{(p)}}(\varphi_{\mathcal{G}^{(p)}(\varphi_{\mathcal{G}^{(p)}}(\varphi_{\mathcal{G}^{(p)}}(\varphi_{\mathcal{G}^{(p)}}(\varphi_{\mathcal{G}^{(p)}}(\varphi_{\mathcal{G}^{(p)}}(\varphi_{\mathcal{G}^{(p)}(\varphi_{\mathcal{G}^{(p)}}(\varphi_{\mathcal{G}^{(p)}}(\varphi_{G$
17.				$\label{lem:continuous} + a - a - a - a - a - a - a - a - a - a$
18.				
19.	ed any fundation provided provided the entire of the entir	e candi di ing militari sen di tang ang piga majaman ang adam ng magang kan di sentamang kanang pilatah ke-	thm:prop:prop:prop:prop:prop:prop:prop:pro	
20.	$\phi_{0}^{2} a_{223} a_{14} a_{14} a_{14} a_{223} a_{14} a_$			
	Отримация и положения по по потерит по			have been a supplied to the supplied of the su
22.				

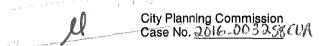
	10	City Planning Commission
19 3.F	II.	Case No. 2016-003258 CUA
The second second second		Case No. Bulk. Coloni

The undersigned declare that they are hereby subscribers to this Notice of Appeal and are owners of property affected by the proposed amendment or conditional use (that is, owners of property within the area that is the subject of the application for amendment or conditional use, or within a radius of 300 feet of the exterior boundaries of the property.

Street Address,	Assessor's	Printed Name of Owner(s)	Original Signature
property owned	Block & Lot		of Owner(s)
1. 210 27 NE.	1386/039	John Mulligan	at the
2 210 27" NE.	1386/039	Koven Mulliagen	Haren Mullisan
3. 2539 Lake St. +2	1386 050	Marian Schell	Manan Schell
4. 2539 Lake St. #2	1384 050	DON SKILES	Jan Skiles
5. 2545 LIKE ST	1386/40	ALEXBENTEIN	/ North
6. 2545 LAKE ST	1386/40	Sonia DocuRETT	
7. 2539 Lake St. #1	1386 049	MARTIN ROSSE	Mik / Jan
8. 2579 Lake St. #1	1386/049	Dunne Upunger Rosse	52. fla
9. 2541 Jake 5+44	1386 885	Michael Ryan	mm
10.210.27THAVE	1386/039	PATRICK MULLICAN	
11. 218 26th Avenue, #302	1385-055	Brian Keegan / Emily Kee gan	Docusioned by: BILL Emply League 200000000000000000000000000000000000
	$\label{eq:constraints} remarkage of distributions described by the distribution of t$	-Money-ulpanyayan yaki iski sa kidanda di di di di didanda ku ka di dalah dan yafan ang kan sayan sa manan kami	**************************************
	nematifectum extension and collections of the consequence		Oragina confessionemente este incluenta de la contrata del contrata de la contrata de la contrata del contrata de la contrata del la contrata del la contrata de la contrata del la contrata del la contrata de la contrata del la con
	sepectual and the sepect of the sepect of the sepect of the sepect of the september of the september of the sep		$\sim \frac{1}{10^{-3}} \frac{1}{10^{-3}$
15.	$d_{\mathcal{G}}(x,y) = d_{\mathcal{G}}(x) d_{\mathcal{G}}(x,y) + d_{\mathcal{G}}(x,y) + d_{\mathcal{G}}(x) d_{\mathcal{G}}(x) $	$^{(a)} in the intercolous planes in the requestion of the region of th$	
	TOTAL TO THE SERVICE OF T		
	Emiliana (ARP ARREST DE Large esta Espera (ARREST DE TRANSPER LA CONTRA LA C	com stances and confess transportances are not the continuent properties in the continuence of the continuence and the continuence of the continuence and the continuence of the continu	$eq:control_co$
	supply a classification in the content of the con	#Spggrpgsscoccoccinini (regionisses septiminis also relatings and polymologic photos recover and relating to be account.	Commission for the commission of the commission
	von einkonstelle frontein zu erstelle zu zu den der		
20.			
	n o manifest fill de anteninsk film kop op fan eine de alle de anteninsk film en eine film fan eine de an eine	and Charles and any other properties of the contract of the co	geng-producing my complete landy i Mingdone and more representative or intercognitively, also also also produced the complete of the complete
	obstricts by constraining and by constraining an assumption of the Garden State of the second section of the section of the second section of the sectio	/Acchainmeathrapy of the beauty design and the state of t	**Approximate of the home the propriety of the following the property of the hold of the following the property of the hold of the following the property of the following the followin
22.	$d_{ij} de de equation de distribution de dis$		

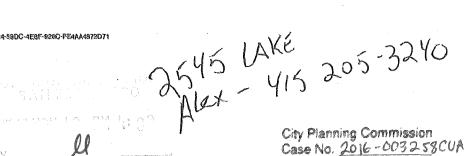
6.

	0 1004 NB00-N0N0000004	/A	N. Ext = 3240
are gradient		Committee Committee	posed and are owners of property thin the area that is the subject of
The control of the co		case No. 2016 - Constitution of A seeby subscribers to this Notice of A seeby subscribers to this Notice of A seeby subscribers to this Notice of A seeby subscribers to the Notice of the end	ppeal and are owners of property
affected by the proposed a	eclars that they are he mendment or condition	dies male man	CALL POLITICISCO CO. C.
	and the Control of th	r within a redius of 300 less of the critical state of the critical state of the organization to sign on behalf of the organization to sign on behalf of the organization.	ech proof of Outliness of Company
Street Address.	ion, proof of authorizati Assessor's Block & Lot	Printed Name of Owner(s)	Original Signature of Owner(A)
1. 2539 LAKE ST	APT#3	SENDINO & TING TIME	PET W
2. LIKZ+MANE	1332-024		NO TELL
3. 194 28th AVC	1331-018	Kinder W Colon Bosavell	- 1
4. 214 28th Ave	1387-221	Greg Rubin + Alanna K	lein yrs was alone
5. 218 28TH AVE	1387-0225	GARY GRASSMON	Calle
6. 246 28th Ave	1387-0224	MICHAEL BRUND /MEGAN!	HART Muh Ja Millach Pomus
2619 LAYEST.	A.	CHARLENE VENTER	U CONTRACTOR OF THE PARTY OF TH
2617 LAKEST	1387-023	SAMANTHA CCHAUKO	Mran Scharlamitch
).			
	with purpose and the first and the second finding and probability to the probability of the second s		
		والمراقبة والمرا	
The state of the s			
	early fulfill the county of the history of the fulfill of the county of the county of the county of the county	Auto a rest Project Conference (Conference Conference C	Mandad Margaretina (Tingua renormana parti di magazi di dilaggi unta di dingga pada Mandad patra memberata mentenga para mendapa malah Mandad



The undersigned declare that they are hereby subscribers to this Notice of Appeal and are owners of property affected by the proposed amendment or conditional use (that is, owners of property within the area that is the subject of the application for amendment or conditional use, or within a radius of 300 feet of the exterior boundaries of the property.

Street Address, property owned	Assessor's Block & Lot	Printed Name of Owner(s)	Original Signature of Owner(s)
1.2539 LAKEST, APPAS	1386 2051	TINGTING PEL	<u> </u>
2.	Mary in the state of the state	Management of the Control of the Con	
3			
4			
5			
6.		1	
7.	,		
8.			
9.	-		The state of the s
10.			
11.			
12			
13.		(·
14.			
15			
16.	Particle (Control of Control of C		WAR AND THE REAL PROPERTY OF THE PROPERTY OF T
17		,	
18			
19.		Name of the second seco	
20			
21			
22			



The undersigned declare that they are hereby subscribers to this Notice of Appeal and are owners of property affected by the proposed amendment or conditional use (that is, owners of property within the area that is the subject of the application for amendment or conditional use, or within a radius of 300 feet of the exterior boundaries of the property.

Street Address, property owned	Assessor's Block & Lot	Printed Name of Owner(s)	Original Signature of Owner(s)
1. 210 27 NG.	1386/039	John Mulligar	of Me
2. 210 27 NE.	1386/039	Koven Mulligan	Harro Mullegan
3. 2539 Lake St. #2	1386 050	Marian Schell	Manan Schell
4. 2539 Lake St. #2	1386 050	DON SKILES	Agn Shiles
5. 2545 LIKE ST	1386/40	ALEX SERPSTEIN	/ how thans
6. 2545 LAKE ST	1386/40	Sonia DocuRETT	
7. 2539 Lake. St. #1	1386 049	MARTIN KOSSE	11 de 1 on
8. 2539 Lake St. #1	1386/049	Dunne Upunger Rosse	sty les
9. 2529 lake St#4	1336 000	Michael Ryan	nn
10.210-27 THE	1386/039	PATRICK MULLICAN	PEnny
2534 Lake Street	1332-022A	Mary Gamba O'Regan	Docustioned by:
12. 453 26 m Are 42	THE way of high halo and Theoret The 2 NO CONTRACT AND THE PROPERTY AND A SHARE AND A SHAR	San Etmerman	Jank
13.			<u> </u>
	$\label{eq:controlled} Controlled description of the controlled$		Company of the Compan
15. ************************************	**************************************		
16,	The PPP company of the complete of the Additional Section 1.	All the holy has been an experienced in the holy and the little companying agreement and the little	
17.	To Continue and activities and activities and activities are activities and activities are activities and activities and activities are activities and activities and activities are activities and activities activities are activities and activities activities are activities activities and activities are activities		
18.	tickessing begresching der der besteht verbrieben der		
19.	$\label{eq:continuous_property} where the continuous property is a simple of the continuous property $		Programmer with the Common and the C
20.	. Hand to the control of the control		
21		The second secon	
22.	All Pirts and hearing comply purposes are not an interesting in the interesting of the in	dinantifazzainen ezerpekiniktikokonin oran hirraziakon eterpi peti delen eterpen ez irika arkennannen kilosat genra deskit auda	Anticlasias custima activa nerve Adequa faculta de aceditorel incorporation accidant acciditativa (PCP) (PCP) (PCP) - modif Alban (PCP) (PCP) (PCP) - modif Alban (PCP)
	tinting consideration to the control of the control		processors and the contract of



City Planning Commission Case No. 2016-003258CUA

The undersigned declare that they are hereby subscribers to this Notice of Appeal and are owners of property affected by the proposed amendment or conditional use (that is, owners of property within the area that is the subject of the application for amendment or conditional use, or within a radius of 300 feet of the exterior boundaries of the property.

If ownership has changed and assessment roll has not been amended, we attach proof of ownership change. If signing for a firm or corporation, proof of authorization to sign on behalf of the organization is attached.

Street Address, property owned	Assessor's Block & Lot	Printed Name of Owner(s)	Original Signature of Owner(s)
1. 225C 26th Ave	1386-069	Marcia Addison	Yanua W. Addison
2.			
3.			
4			
5.			
6			
7.			
8.			
9.			
10			
11.			
12.			
13	•	,	
14			
15			
16			
17			
18.			
19.			
21			
22.		L. Andrewson	
CC.			

V:\Clerk's Office\Appeals Information\Condition Use Appeal Process7 August 2011

City Planning Commission Case No. 2016-003258 CUA

The undersigned declare that they are hereby subscribers to this Notice of Appeal and are owners of property affected by the proposed amendment or conditional use (that is, owners of property within the area that is the subject of the application for amendment or conditional use, or within a radius of 300 feet of the exterior boundaries of the property.

			0 1 1 1 0 1 0 1 1 1 1
Street Address, property owned	Assessor's Block & Lot	Printed Name of Owner(s)	Original Signature of Owner(s)
1. 210 27 NE.		John Mulligan	ne me
4 control of the Cont	1386/039	. /	and the first of the contract of the state o
2. 210 27 ME.	1386/039	Kover Mulligan	Laren Mulligan
3. 2539 Lake St. #2	1386 050	Marian Echell	Manan Schell
4. 2539 Lake St, #2	1386 050	DON SKILES	Chan Skiles
5. 2545 LIKE ST	1386/40	ALEX SEXPSEIN	from the same
6. 2545 LAKE ST	1386/40	Sonia DoKURETT	
7. 2539 Lake St. #1	1386/049	MARTIN ROSSE	11/1/1/00
8. 2539 Lake St. #1	1386/049	Dunno Younger Rosse	Diff la
9. 2539 Jake 5+44	1386 686	Michael Ryan	MM.
10.210-27 TH AVE	1386/039	PATOICK MULLICAN	PEn
201 26th Avenue	1386-073	Campana Family Revocable	R Compan
12. 2526 Lake St	1332/051	JIHYUNG YOU	
13. 7526 Lake St.	1332/05/	RILPIARO SHIM	And & She
14.	encontrolled and the control of the	, which is the interpretation of the contract of the contra	
15.			The second secon
16.	the effect is such that a selection of the end proposition that is in the end and in 1995 in the		residential continues to the contract of the c
17.	1880 State State Conference Conference and Conference C	***************************************	
18.			
19.			
20.		The second secon	Annual Met (1994) is summers of the desirable desirable for the filter of the compact of the com
21.	VET-PERSON Constitution and Administration Symmetry (PSS) cannot be used of Pri-	PSPALAN-M to a situ ali shi haka kilan 1984-kilan az 200-kilan kilan (saga kilan yang milikiperan kengapan dap adalah ana di bawa adalah asa : :	And Antitives of Personance and Antiques Scientific Antiques and
	$\label{eq:condition} Cloud (A) = \frac{1}{2} (A + \frac{1}{2} ($	AREA Might with the Committee of the Com	Chamber of the control of the contro
22.	Name and the second	All other scanners are consistent of the Constitution of the Const	

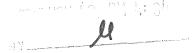
City Planning Commission Case No. 2016-003258 CVA

The undersigned declare that they are hereby subscribers to this Notice of Appeal and are owners of property affected by the proposed amendment or conditional use (that is, owners of property within the area that is the subject of the application for amendment or conditional use, or within a radius of 300 feet of the exterior boundaries of the property.

	Street Address, property owned	Assessor's Block & Lot	Printed Name of Owner(s)	Original Signature of Owner(s)
1.	210 27 NG.	1386/039	John Mulligan	gh Mil
2.	210 27 TU AVE.	1386/039	Karen Mulligan	Haren Mulligan
3.			Marian Echell	Manan Schell
4.			DON SKILES	Agy Skiles
	2545 LIKE ST	1386/40	ALEXBERYSTEIN	/(-
6.	2545 LAKE ST	1386/40	Sonia DocuRETT	PoouSigned by:
7.	2527 Lake Street	1386 - 043	Toni Jelso	Tonidos
	226 28TH AVE	1387-022Q	GARY FRANK	8EE/GF31/E474/B
9.	230 28TH AVE	1387-0229	DAVID JULIAN	68
10.		Management American		
11.				
12.				
13.				
		Territoria de la compansión de la compan		
		v-reconstated and recommendated and confusion are stated as		
		Material Material		en e
		And the state of t		
		Annual Control of the		mathem (4) - (4) harmoning agreement and a regulated by a successor of the property of the description of the successor of the description of the successor of
		Market progress supported to the Control of the State		N\$4/70
	•			
<i>LL.</i> _				

The undersigned declare that they are hereby subscribers to this Notice of Appeal and are dwners or property affected by the proposed amendment or conditional use (that is, owners of property within the area that is this subject of the application for amendment or conditional use, or within a radius of 300 feet of the exterior boundaries of the property.

Original Signature of Owner(s)	Comen Mulling	Manan Schell			Mar Her	Dr. Muri	Par my	The Sunt	STENATURE 1	
Printed Name of Owner(s) Original Signal Si	Kover Mullipan	Marian Schill	MEX BERNSEIN	Swin Decaler	HACTIN KOSSE	Michael Kilan	- 4	Davis Louie of	INAME	
Assessor's Block & Lot	1386/039	1386 050	1381/40	1386/40	1386/049	1386 049	1386 [039	1387/008	8 WULLOT	
Street Address, property owned	2 20 27 ME.	3. 3530 Lake St. #2	スツアンシス	9. 256 LAR ST	1. 2539 Late St. #1	8. 2531 Lake, St. # 1 11con 1/2, 1-44	10.210-27 THANK	11/343-2746 Ave	Thomas c.	



City Planning Commission
Case No. 2016-003258CVA

The undersigned declare that they are hereby subscribers to this Notice of Appeal and are owners of property affected by the proposed amendment or conditional use (that is, owners of property within the area that is the subject of the application for amendment or conditional use, or within a radius of 300 feet of the exterior boundaries of the property.


## A A A	Karaman and K	The State of the S	200 11 11 11 11 11 11 11 11 11 11 11 11 1
Street Address, property owned	Assessor's Block & Lot	Printed Name of Owner(s)	Onginal Signature of Owner(s)
		A 1.	المنافقة والما
1. 210 27 ME.	1386/039	John Mulligan	of me
2. 210 27 AVE.	1386/039	Karen Mulliagn	Karen Mulligan
*	7		
3. 2539 Lake 8t. *2	1386 050	Marian Schell	Manan Schell
4. 2539 Lake St. #2	1386 050	DON SKILES	Jan Skiles
5 2545 LIKE ST	1386/40	ALEXBERTSEIN	7x 1/2
	•	<u> </u>	1 114h 1881-111
6. 2545 LIKE ST	1386/40	Sonia DocuRETT	ALL SHOWS
7. 2539 Lake St. #1	1386/049	MARTIN ROSSE	Mid Han
8. 2537 Lake St. #1	1386 1049	Dunn Upunger Rosse	B. Alle
	1052	1 🔌 1	11111
9. 1539 lake 57#4	356 000	Michael Ryan	
10.210-27 TH AVE	1386/039	PATRICK MULLICAN	Pan
2534 Lake Street	1332-022A	Mary Gamba O'Regan	Dooußigned by:
The state of the s		et 17 de junt formation et la mengaphi produções de la contra MAA de la dedicabilitat	DEC2287C346O48F
		Assessment of the Control of the Con	
	$- \phi_{\rm total} = \phi_{\rm total} $		$deg_{\rm collection}(x) designated a design of the first collection and the first collection and$
15.		1985 parameter and the control of th	The value of the contract of the first the contract of the con
16.			
	2 + 4 + 4 + 4 + 4 + 4 + 4 + 4 + 4 + 4 +	Tidentatistis on nit to "color to the actual or actual or actual or factors on the color of the	ADDITION OF THE PROPERTY OF A PROPERTY AND A PROPERTY OF THE P
17. comprehensive the latter of the comprehensive and the comprehe			Notice was present and conference was a supplementation of your was was assumed as a similar polytopic property.
	, and the state of	nametagrama a net to como more estado de como especial proposada de como de co	
19:			
20.			
		The Republic of the Prince of the Lie coulding and investment of the Prince of the Company and the Company of t	-tend deprinting for all mortal globals reading and reports are shall department of the second specific and state of the second
21.			$+ \alpha_1 + \alpha_2 + \alpha_3 + \alpha_4 + \alpha_5 + \alpha_$
22 setti mala amananteriori pro contrata anticologica anticologica de la contrata del contrata de la contrata de la contrata del contrata de la contrata del la contrata del la contrata de la contrata del la contrata de la contrata del la contrata del la contrata del la contra			



City Planning Commission Case No. 2016-003259WA

The undersigned declare that they are hereby subscribers to this Notice of Appeal and are owners of property affected by the proposed amendment or conditional use (that is, owners of property within the area that is the subject of the application for amendment or conditional use, or within a radius of 300 feet of the exterior boundaries of the property.

Street Address, property owned	Assessor's Block & Lot	Printed Name of Owner(s)	Original Signature of Owner(s)
1. 210 27 NG.	1386/039	John Mulliagen	of me
2. 210 27" AVE.	1386/039	Koven Mulligan	Laren Mulligan
3. 2539 Lake St. +2	1386 050	Marian Schell	Manan Schell
4. 2539 Lake St. #2	1384 1050	DON SKILES	Agn Skiles
5. 2545 UKE ST	1386/40	ALIX SELVITEIN	1 horthon
6. 2545 LAKE ST	1386/40	Sonia Decalety	
7. 2539 Lake St #1	1366/049	MARTIN ROSSE	Il Il fan
8. 2539 Lake St. #1	1386/049	Dunne Upunger Rosse	still lan
9. 2599 lake \$#4	1386 000	Michael Ryan	me
10.210-27世AVE	1386/039	PATRICK MULLICAN	
201 26th Avenue	1386-073	Campana Family Revocable Trust	R Compan
12		napanganapakatanny yangan periodipat katif diselektra plane periodipan periodipan negatian negatian negatian p	
13.	Problem and the control of the contr		Contractions to the contraction of the special symplectical and the contraction of the co
	$eq:continuous_continuous$		
	Attraction and the factor of the second of t	was obtained and the property of the propert	
	A more responsibilitation and AMON consumer statement from AMA become light in	internation of the first to the first of the	
17. as representative to the contractive to the property of the contractive to the contra			
18.	n-scale autorifiere e transition e environment for description description of the	- and the company of	equipment and the state of the control of the contr
19,			
20.	«Military resistance Junesis di propins response de Provision de Australia de Provision de Provi		complements described to the property of the complement of the com
21.			
22.			
	amingationis received together destruction and accommendation		



City Planning Commission Case No. <u>2016-- 00 3 258 CUR</u>

The undersigned declare that they are hereby subscribers to this Notice of Appeal and are owners of property affected by the proposed amendment or conditional use (that is, owners of property within the area that is the subject of the application for amendment or conditional use, or within a radius of 300 feet of the exterior boundaries of the property.

Street Address. property owned	Assessor's Block & Lot	Printed Name of Owner(s)	Original Signature of Owner(s)
1. 210 27 TO AVE.	1386/039	John Mylligan	of me
2. 210 27 ME.	1386/039	Koven Mulligan	Haren Mulligan
3. 2539 Lake St. #2	1386 050	Marian Echell	Manan Schell
4. 2539 Lake St. #2	1386 1050	DON SKILES	Chyn Skiles
5. 2545 LIKE ST	1386/40	ALEX SERPSEIN	/ With theater
6. 2545 LIKE ST	1386/40	Sonia Vacalett	The state of the s
7. 2539 Lake St. #1	1386/049	MARTIN KOSSE	Million
8. 2539 Lake St. #1	1386 049	Dunno Younger Rosse	It of her
9. 2539 lake St#4	356 000	Michael Ryan	ung
10.210-27 TH AVE	1386/037	PATRICK MULLICAN	V Pleased by
11. 205 26th Avenue	1386/048	Deborah Hatch	Dub Hate
12.	-strateful Million and application accordates to the layer of participates to the layer of the l		
13.			$*p_1 + \dots + diddel p_1 p_2 p_3 + diddel de $
14,			
15.	$\textbf{quite monotone} = (A \otimes i \otimes i \otimes i \wedge A \otimes i \otimes i \wedge A \otimes$	- And the second	
16.			mail North-American College (Company) was the proposed of the College of the Coll
17.	Milliotate folialists sur utilise approximate in the first of the season and the season folialists of the season fol	учланта и по писобила намеряю потримента намера намера намера на принципа на п	· vyglasticnint to collicular jedynogy jedyn projekting godyn jedin Decolle volny onlystesska fri in 1888 - 1982 - 1
18.	superandmentabilities of the activation of the property of the control of the con		erenet-material de magne e-material de control de contr
19.	with a share with the single parties and the state of the	engagement or compression for the state of t	notation established envision (and included pulsable des anothers and to proportion of the proportion and the second of the contract of the co
20.			And the contraction of the contr
	Leadining the the state of the	extensibilities in the property of the posterior of the p	
22.			

	i	1.0	100	
00				
\mathcal{U}	. or manufer to			

City Planning Commission
Case No. 2016 - 003258CUA

The undersigned declare that they are hereby subscribers to this Notice of Appeal and are owners of property affected by the proposed amendment or conditional use (that is, owners of property within the area that is the subject of the application for amendment or conditional use, or within a radius of 300 feet of the exterior boundaries of the property.

Street Address, property owned	Assessor's Block & Lot	Printed Name of Owner(s)	Original Signature of Owner(s)
1. 210 27 WE.	1381/039	John Mulligan	of me
2. 210 27 NE.	1386/039	Karen Mulligan	Harren Mulligan
3. 2539 Lake St. +2	1586 050	Marian Schell	
4 2539 Lake St. #2	1386 050	DON SKILES	Agn Skiles
5. 2545 LIKE ST	1381/40	ALEXSEXPSEIN	/ hostillana
e. 2545 LIKE ST	1386/40	Sonia DocuRETY	
7. 2589 Lake St * 1	1386/049	MARTIN KOSSE	Mid for
8. 2539 Lake St. */	1386/049	Diane Upunger Rosse	Diff las
9. 254 Jake St#4	386 000	Michael Ryan	my
10.210-27 THE AVE	1386/037	PATRICK MULLICAN	
11. 2544 Lake Street	1332-053	Robert Martin Melissa Mart	Robert Martin Atelissa Martin
12. 239 26 #164	con-marked the discount house with a different disposition of the filling content of the state.	Sharon Shara	Jan Ch W
			dependings was achieved, while global through more removed youngered at the State of free days or other leads on.
V manifold the first to be considered and the constraint of the co	they was any wholespeers who if we the forest the count of completely the fight of the		
15.	$, 0 \leq 0 \leq p \leq$	"we was a distribute graph many of the demonstration of the contract the contract of the contr	
16.	alleford Africaniferrous reported for the perspectable for industrial (and policy last in 1883)		
17.			the control of the co
20, and the contract of the co		Translate to an internal control of monthly and a compared to any analysis and the particular conference of the conferen	
21	egistan delikum delemisi kan delphin kelen minun mahani da man delemente		
22.			

A	4 4 0	City Planning Commission
, U	the state of the s	Case No. 2016-003258CVA

The undersigned declare that they are hereby subscribers to this Notice of Appeal and are owners of property affected by the proposed amendment or conditional use (that is, owners of property within the area that is the subject of the application for amendment or conditional use, or within a radius of 300 feet of the exterior boundaries of the property.

Street Address, property owned	Assessor's Block & Lot	Printed Name of Owner(s)	Original Signature of Owner(s)
1. 210 27 NG.	1386/039	John Mullian	Of Me
2 210 27 ME.	1386/039	Koven Mulligan	Harren Mulligan
3. 2539 Lake St. #2	1386 050	Marian Schell	Manan Schell
4. 2539 Lake St. #2	1386 050	DON SKILES	Agn Skiles
5. 2545 CIKE ST	1386/40	ALEX SELVITEIN	I how theren
6. 2545 LIKE ST	1386/40	Sonia DocuRETT	
7. 2539 Lake St #1	1386/049	MARTIN KOSSE	11/0/ /on
8. 2539 Lake St. #1	1386 049	Dunn Vourger Rosse	It of les
9. 2529 Jake St#4	1386 oug	Michael Ryan	MI
10.210-27 TH AVE	1386/039	PATRICK MULLICAN	1 Para
11. 2515 Lake Street	1386-070	Adam Murray	Okem Munag
12.	o kaladak ki	quasiprior proceedings proceeding a physical process and a distribution of the distr	en kenesal kala asak kala kesasa pengapan penda asak didikak kilang mengalan intekni ekonomi kenesa pengasa ma
13.	continued accomplished and property according to the contractive of th		$\frac{1}{2} \left(\frac{1}{2} \left$
14.	- and an analysis of the second secon	, and the property of the control of	
	_delitions_ministrated@littlediracy.com/collects/100481/delitions.com/collects	$w_{i}(x) = 0.0000000000000000000000000000000000$	$d_{11}(d_{12},\ldots,d_{p+1}) \wedge d_{11} \wedge d_{21} + d_{22}(d_{12},\ldots,d_{p+1}) \wedge d_{11}(d_{12},\ldots,d_{p+1}) \wedge d_{12}(d_{12},\ldots,d_{p+1}) \wedge d$
16.	$\cdots = q^{m-1} \cdot \delta_1 q \cdot \delta_2 \cdot q \cdot q \cdot q \cdot m \cdot m \cdot m \cdot q \cdot q \cdot q \cdot q$		
17.	· ***		TO propriet the Continue of th
18.			
19.			
20.			
21.	i, in a state of the state of t	Audalitissee 4 (Single-Programmer Advisory reports (Single-States) and one of the control of the	
22.			



SAN FRANCISCO PLANNING DEPARTMENT

Subject to: (Select only if applicable)

- ☐ Affordable Housing (Sec. 415)
- ☐ Jobs Housing Linkage Program (Sec. 413)
- ☐ Downtown Park Fee (Sec. 412)
- ☐ First Source Hiring (Admin. Code)
- Child Care Requirement (Sec. 414)
- □ Other

1650 Mission St. Suite 400 San Francisco, CA 94103-2479

Reception: **415.558.6378**

Fax: 415.558.6409

Planning Information: 415.558.6377

Planning Commission Motion No. 20025

HEARING DATE: OCTOBER 12, 2017

Case No.:

2016-003258CUA

Project Address:

218 27TH AVENUE

Zoning:

RM-1 (Residential, Mixed, Low Density)

40-X Height and Bulk District

Block/Lot:

1386 / 038

Project Sponsor:

218 27th Avenue LLC

c/o The Toboni Group 3364 Sacramento Street

San Francisco, CA 94118

Staff Contact:

Laura Ajello – (415) 575-9142 or laura.ajello@sfgov.org

ADOPTING FINDINGS RELATING TO THE APPROVAL OF CONDITIONAL USE AUTHORIZATION PURSUANT TO PLANNING CODE SECTIONS 303 AND 317 TO DEMOLISH AN EXISTING TWO-STORY, SINGLE-FAMILY DWELLING AND CONSTRUCT A NEW FOURSTORY, 3-UNIT BUILDING WITHIN THE RM-1 (RESIDENTIAL, MIXED, LOW DENSITY) DISTRICT AND A 40-X HEIGHT AND BULK DISTRICT.

PREAMBLE

On August 15, 2016, 218 27th Avenue LLC (hereinafter "Project Sponsor") filed an application with the Planning Department (hereinafter "Department") for Conditional Use Authorization under Planning Code Sections 303 and 317 to demolish an existing two-story, single-family dwelling and construct a new four-story, 3-unit building within the RM-1 (Residential, Mixed, Low Density) District and a 40-X Height and Bulk District.

On October 12, 2017, the San Francisco Planning Commission (hereinafter "Commission") conducted a duly noticed public hearing at a regularly scheduled meeting on Conditional Use Application No. 2016-003258CUA.

On June 21, 2016, the Project was determined to be exempt from the California Environmental Quality Act ("CEQA") as Class 1 and Class 3 Categorical Exemptions under CEQA as described in the determination contained in the Planning Department files for this Project. During the CEQA review, it was determined that the subject building is not a historic resource.

The Commission has heard and considered the testimony presented to it at the public hearing and has further considered written materials and oral testimony presented on behalf of the applicant, Department staff, and other interested parties.

MOVED, that the Commission hereby authorizes the Conditional Use requested in Application No. 2016-003258CUA, subject to the conditions contained in "EXHIBIT A" of this motion, based on the following findings:

FINDINGS

Having reviewed the materials identified in the preamble above, and having heard all testimony and arguments, this Commission finds, concludes, and determines as follows:

- 1. The above recitals are accurate and constitute findings of this Commission.
- 2. Site Description and Present Use. The project is located on the east side of 27th Avenue, between California and Lake Streets, Lot 038 in Assessor's Block 1386. The property is located within the RM-1 (Residential, Mixed, Low Density) District and a 40-X Height and Bulk District. The subject property has approximately 25 feet of frontage on 27th Avenue and is approximately 120 feet deep. The large flat rectangular-shaped parcel is currently occupied by a two-story, single-family dwelling constructed circa 1917, which covers approximately 50% of the lot.
- 3. Surrounding Properties and Neighborhood. The project site is located on a key lot near the corner of Lake Street in the Outer Richmond neighborhood. The subject site is located in an RM-1 District and is surrounded by two- to 12-unit residential structures ranging in height from three to four stories. Immediately adjacent to the subject property to the north is a three-story, seven-unit building and immediately to the south is a three-story, four-unit residential building. Directly across the street are a three-story, three-family dwelling and a four-story, six-unit building. Immediately behind and to the east of the subject property is a four-story, four-unit structure. While the adjacent properties are within the RM-1 (Residential, Mixed, Low Density) District, the surrounding neighborhood to the north and west are within the RH-1 (Residential, House, One-Family) District. The subject property is also within .25-miles of stops for the 1-California and 1AX-California A Express and 29-Sunset MUNI transit lines.
- 4. Project Description. The project proposes the demolition of the existing two-story, single-family dwelling and the construction of a four-story, 40-foot tall, three-family residential building. The three units, designed as two-story townhouses, would range in size from approximately 1,390 square feet to 2,265 square feet. Each unit will have one off-street parking space and one Class 1 bicycle parking space in the garage on the ground floor. The project is not seeking any exceptions or variances from the Planning Code. However, the applicant is requesting that the Planning Commission approve a 12-foot front setback at the top floor whereas the Department recommends a 15-foot setback to comply with Residential Design Guidelines with respect to

building scale at the street. The Department recommends approval of the project with the condition that the top floor setback be increased to a minimum of 15 feet.

Pursuant to Planning Code 317(c), "where an application for a permit that would result in the loss of one or more Residential Units is required to obtain Conditional Use Authorization by other sections of this Code, the application for a replacement building or alteration permit shall also be subject to Conditional Use requirements." This report includes findings for a Conditional Use Authorization in addition to Demolition Criteria established in Planning Code Section 317. The design of the new structure is analyzed in the Design Review Checklist.

- 5. Public Comment. As of October 2, 2017, the Department had received one email, from a board member of the Planning Association for the Richmond, opposing the height of the proposed four-story building within the context of the surrounding neighborhood predominantly consisting of three-story structures.
- 5. **Planning Code Compliance:** The Commission finds that the Project is consistent with the relevant provisions of the Planning Code in the following manner:
 - A. Residential Demolition Section 317. Pursuant to Planning Code Section 317, Conditional Use Authorization is required for applications proposing to demolish a residential unit in an RM-1 Zoning District. This Code Section establishes criteria that Planning Commission shall consider in the review of applications for Residential Demolition.

As the project requires Conditional Use Authorization per the requirements of the Section 317, the additional criteria specified under Section 317 have been incorporated as findings in Subsection 8 "Additional Findings pursuant to Section 317" below.

B. Front Setback Requirement. Planning Code Section 132 states that the minimum front setback depth shall be based on the average of adjacent properties or a Legislated Setback.

There is no required front setback for the subject property, based on the location of the adjacent building at 222 27th Avenue. The project proposes no front setback. The four proposed Juliet balconies on the second and third floors have metal safety railings that project less than one foot over the sidewalk into the public right-of-way. These horizontal projections meet the requirements of Planning Code Section 136(c), which regulates permitted obstructions into yards and over streets.

C. Rear Yard Requirement. Planning Code Section 134 requires a rear yard equal to 45 percent of the total depth, at grade and above, for properties containing dwelling units in RH-3 Zoning Districts. Planning Code Section 134(c)(1) allows for the reduction in the rear yard requirement to the average between the depths of the rear building walls of the two adjacent buildings. In the case of any lot that abuts along one of its side lot lines upon a lot with a building that fronts on another street or alley, the lot on which it so abuts shall be disregarded, and the forward edge of the required rear yard shall be reduced to a line on the subject lot which is at the depth of the rear building wall of the one adjacent building fronting on the same street or alley.

The subject property is approximately 120 feet in depth and therefore the 45 percent requirement is 54 feet. The subject property abuts along its north lot line a corner building that also fronts another street (Lake Street); therefore, that lot is disregarded in the consideration of a reduction in the rear yard requirement. The subject property abuts along its south side lot line a building with a rear yard setback of approximately 33.5 feet. Accordingly, the project provides a corresponding rear yard of approximately 30 feet (25% of the lot depth) including a one story permitted extension, which complies with the rear yard requirements of the Planning Code. The permitted extension consists of a one-story portion of the proposed building with a deck above projecting into the required rear yard by approximately 3.5 feet. This structure meets the requirements of Planning Code Section 136(25)(b)(i), which allows structures to project up to 12 feet into the required rear yard provided that they shall be no taller than ten feet and not encroach into the 25% rear yard area.

D. **Useable Open Space.** Planning Code Section 135 requires 100 square feet of useable open space for each dwelling unit if all private, or a total of 400 square feet of common usable open space.

The replacement structure contains three dwelling units. Each unit has access to approximately 745 square feet of common open space in the rear yard as well as private balconies and roof decks totaling approximately 904 square feet. As such, all dwelling units have access to usable open space which exceeds the minimum required by Section 135 of the Planning Code.

E. Dwelling Unit Exposure. Planning Code Section 140 requires that at least one room of all dwelling units face onto a public street or public alley at least 30 feet in width, a side yard at least 25 feet in width, a rear yard meeting the requirements of the Code or other open area that meets minimum requirements for area and horizontal dimensions.

All proposed dwelling units have direct exposure onto the public street or conforming rear yard.

F. Street Frontages. Section 144 of the Planning Code requires that no more than one-third of the width of the ground story along the front lot line, or along a street side lot line, or along a building wall that is setback from any such lot line, shall be devoted to entrances to off-street parking, except that in no event shall a lot be limited by this requirement to a single such entrance of less than ten feet in width.

The Project proposes a Code-complying garage door width of nine feet.

G. Off-Street Parking. Planning Code Section 151 requires one parking space for each dwelling unit and a maximum of 150 percent of the required number of spaces where three or more spaces are required.

The Project will provide three (3) off-street parking spaces.

H. Bicycle Parking. Planning Code Section 155.2 requires at least one Class 1 bicycle parking space for each dwelling unit and one Class 2 bicycle parking space for every 20 dwelling units.

The project requires three Class 1 bicycle parking spaces and no Class 2 bicycle parking spaces. The project proposes three Class 1 bicycle parking spaces, located in the garage.

I. Height. Planning Code Section 260 requires that all structures be no taller than the height prescribed in the subject height and bulk district. For properties in RM-1 Zoning Districts, height is measured at the center of the building starting from curb to a point 40 feet high at the required front setback.

The existing building has a height of approximately 21 feet, as measured from curb to the midpoint of its pitched roof. The proposed four-story, three-family dwelling will be approximately 40 feet high and per Code the rearmost portion of the building is reduced to 30 feet in height.

J. Child Care Requirements for Residential Projects. Planning Code Section 414A requires that any residential development project that results in at least one net new residential unit shall comply with the imposition of the Residential Child Care Impact Fee requirement.

The Project proposes new construction of a three-unit residential building. Therefore, the Project is subject to the Residential Child Care Impact Fee and must comply with the requirements outlined in Planning Code Section 414A.

- 7. Planning Code Section 303 establishes criteria for the Planning Commission to consider when reviewing applications for Conditional Use approval. On balance, the project does comply with said criteria in that:
 - A. The proposed new uses and building, at the size and intensity contemplated and at the proposed location, will provide a development that is necessary or desirable, and compatible with, the neighborhood or the community.

As conditioned, the use and size of the proposed project is compatible with the immediate neighborhood. The proposal would demolish an existing single-family dwelling that contains three bedrooms and has approximately 1,200 square feet of floor area, excluding the basement level. The new building will contain one 2-bedroom and two 3-bedroom dwelling units ranging in size from approximately 1,390 square feet to 2,265 square feet. As conditioned, the siting of the new building will be in conformity with the requirements of the Planning Code and consistent with the objectives of the Residential Design Guidelines.

- B. The proposed project will not be detrimental to the health, safety, convenience or general welfare of persons residing or working in the vicinity. There are no features of the project that could be detrimental to the health, safety or convenience of those residing or working the area, in that:
 - Nature of proposed site, including its size and shape, and the proposed size, shape and arrangement of structures;

As conditioned, the four-story massing at the street front is appropriate given the context of the immediate neighborhood. The proposed new construction is entirely within the buildable area as prescribed by the Planning Code and Residential Design Guidelines.

ii. The accessibility and traffic patterns for persons and vehicles, the type and volume of such traffic, and the adequacy of proposed off-street parking and loading;

The proposed garage is designed to accommodate the three required off-street parking spaces, in addition to the three required Class 1 bicycle parking spaces.

iii. The safeguards afforded to prevent noxious or offensive emissions such as noise, glare, dust and odor;

As the proposed project is residential in nature, unlike commercial or industrial uses, the proposed residential use is not expected to produce noxious or offensive emissions.

iv. Treatment given, as appropriate, to such aspects as landscaping, screening, open spaces, parking and loading areas, service areas, lighting and signs;

The façade treatment and materials of the new building have been appropriately selected to be compatible with the surrounding neighborhood.

C. That the use as proposed will comply with the applicable provisions of the Planning Code and will not adversely affect the General Plan.

As conditioned, the Project complies with all relevant requirements and standards of the Planning Code and is consistent with objectives and policies of the General Plan as detailed below.

D. That the use as proposed would provide development that is in conformity with the purpose of the applicable Residential District.

The proposed project is consistent with the stated purpose of RM-1 Districts which are characterized by a mixture of dwelling types that for the most part reflect the traditional lot patterns, with 25- to 35-foot building widths and rarely exceed 40 feet in height. Additionally, as conditioned the project is in conformance with the Planning Code requirements for dwellings in RM-1 Zoning District.

- 8. Additional Findings pursuant to Section 317. Section 317 of the Planning Code establishes criteria for the Planning Commission to consider when reviewing applications to demolish or convert Residential Buildings. On balance, the Project does comply with said criteria in that:
 - i. Whether the property is free of a history of serious, continuing code violations;

A review of the Department of Building Inspection and the Planning Department databases showed no active enforcement cases or notices of violation for the subject property.

ii. Whether the housing has been maintained in a decent, safe, and sanitary condition;

The existing dwelling appears to be in decent, safe, and sanitary condition with no active Code violations.

iii. Whether the property is an "historical resource" under CEQA;

Although the existing building is more than 50 years old, a review of supplemental information resulted in a determination that the property is not an historical resource.

iv. Whether the removal of the resource will have a substantial adverse impact under CEQA;

The structure is not an historical resource and its removal will not have a substantial adverse impact.

v. Whether the Project converts rental housing to other forms of tenure or occupancy;

The existing single-family dwelling proposed for demolition is currently vacant. The project plans to convert the new dwelling units into condominiums.

vi. Whether the Project removes rental units subject to the Rent Stabilization and Arbitration Ordinance;

The Planning Department cannot definitively determine whether or not the single-family home is subject to the Rent Stabilization and Arbitration Ordinance. This is the purview of the Rent Board; however, the Department can confirm that there are no tenants living in the dwelling.

vii. Whether the Project conserves existing housing to preserve cultural and economic neighborhood diversity;

Although the project proposes the demolition of an existing dwelling, the new construction project will result in three family-sized dwellings, containing more habitable square feet and bedrooms.

viii. Whether the Project conserves neighborhood character to preserve neighborhood cultural and economic diversity;

As conditioned, the Project conserves neighborhood character with appropriate scale, design, and materials, and improves cultural and economic diversity by constructing three family-sized dwellings that are consistent with the RM-1 Zoning District.

ix. Whether the Project protects the relative affordability of existing housing;

The project removes an older dwelling unit, which is generally considered more affordable than more recently constructed units. However, the project also results in two additional units, greater habitable floor area, and more bedrooms that contribute positively to the City's housing stock.

x. Whether the Project increases the number of permanently affordable units as governed by Section 415;

The Project is not subject to the provisions of Planning Code Section 415, as the project proposes fewer than ten units.

xi. Whether the Project locates in-fill housing on appropriate sites in established neighborhoods;

As conditioned, the Project has been designed to be in keeping with the scale and development pattern of the established neighborhood character.

xii. Whether the project increases the number of family-sized units on-site;

The Project proposes enhanced opportunities for family-sized housing on-site by constructing three family-sized dwelling units whereas the property currently contains only one family-sized dwelling.

xiii. Whether the Project creates new supportive housing;

The Project does not create supportive housing.

xiv. Whether the Project is of superb architectural and urban design, meeting all relevant design guidelines, to enhance existing neighborhood character;

The overall scale, design, and materials of the proposed building are consistent with the block-face and compliment the neighborhood character with a compatible design.

xv. Whether the Project increases the number of on-site dwelling units;

The Project would add two additional dwelling units to the site.

xvi. Whether the Project increases the number of on-site bedrooms.

The existing dwelling contains three bedrooms. The proposal includes two 3-bedroom units and a single two-bedroom unit, a net increase of five bedrooms.

xvii. Whether or not the replacement project would maximize density on the subject lot; and,

The project will not maximize the allowed density on-site by providing three dwelling units. Four residential units are permitted at this site.

xviii. If replacing a building not subject to the Residential Rent Stabilization and Arbitration Ordinance, whether the new project replaces all the existing units with new dwelling units of a similar size and with the same number of bedrooms.

The Planning Department cannot definitively determine whether or not the single-family home is subject to the Rent Stabilization and Arbitration Ordinance. This is the purview of the Rent Board; however, the Department can confirm that there are no tenants living in the dwelling.

9. **General Plan Compliance.** The Project is, on balance, consistent with the following Objectives and Policies of the General Plan:

HOUSING ELEMENT

OBJECTIVE 2:

RETAIN EXISTING HOUSING UNITS, AND PROMOTE SAFETY AND MAINTENANCE STANDARDS, WITHOUT JEOPARDIZING AFFORDABILITY.

Policy 2.1:

Discourage the demolition of sound existing housing, unless the demolition results in a net increase in affordable housing.

The project proposes demolition of a sound residential structure containing a three-bedroom single-family dwelling. However, the new building will contain three dwelling units and results in a net increase of family-sized housing.

OBJECTIVE 3:

PROTECT THE AFFORDABILITY OF THE EXISTING HOUSING STOCK, ESPECIALLY RENTAL UNITS.

Policy 3.1:

Preserve rental units, especially rent controlled units, to meet the City's affordable housing needs.

Policy 3.3:

Maintain balance in affordability of existing housing stock by supporting affordable moderate ownership opportunities.

Policy 3.4:

Preserve "naturally affordable" housing types, such as smaller and older ownership units.

The existing single family dwelling is currently vacant. The Planning Department cannot definitively determine whether or not the single-family home is subject to the Rent Stabilization and Arbitration Ordinance. This is the purview of the Rent Board; however, the Department can confirm that there are no tenants living in the dwelling. The new construction project will result in an increase in the number of both units and bedrooms of the property.

OBJECTIVE 11:

SUPPORT AND RESPECT THE DIVERSE AND DISTINCT CHARACTER OF SAN FRANCISCO'S NEIGHBORHOODS.

Policy 11.1:

Promote the construction and rehabilitation of well-designed housing that emphasizes beauty, flexibility, and innovative design, and respects existing neighborhood character.

Policy 11.2:

Ensure implementation of accepted design standards in project approvals.

Policy 11.3:

Ensure growth is accommodated without substantially and adversely impacting existing residential neighborhood character.

Policy 11.5:

Ensure densities in established residential areas promote compatibility with prevailing neighborhood character.

As conditioned, the proposed new construction conforms to the Residential Design Guidelines and is appropriate in terms of material, scale, proportions and massing for the surrounding neighborhood. Furthermore, the proposal results in an increase in the number of dwelling units, while maintaining general compliance with the requirements of the Planning Code.

URBAN DESIGN

OBJECTIVE 1:

EMPHASIS OF THE CHARACTERISTIC PATTERN WHICH GIVES TO THE CITY AND ITS NEIGHBORHOODS AN IMAGE, A SENSE OF PURPOSE, AND A MEANS OF ORIENTATION.

Policy 1.2:

Recognize, protect and reinforce the existing street pattern, especially as it is related topography.

As conditioned, the project proposes new construction that will reinforce the existing street pattern as the building scale is appropriate for the subject block's street frontage.

Policy 1.3:

Recognize that buildings, when seen together, produce a total effect that characterizes the city and its districts.

As conditioned, the proposed façade and massing are compatible with the existing neighborhood character and development pattern, particularly by proposing a building of similar mass, width and height as the existing structures along the block-face.

- 10. Planning Code Section 101.1(b) establishes eight priority-planning policies and requires review of permits for consistency with said policies. On balance, the project does comply with said policies in that:
 - A. That existing neighborhood-serving retail uses be preserved and enhanced and future opportunities for resident employment in and ownership of such businesses be enhanced.
 - Existing neighborhood-serving retail uses would not be displaced or otherwise adversely affected by the proposal, as the existing building does not contain commercial uses.
 - B. That existing housing and neighborhood character be conserved and protected in order to preserve the cultural and economic diversity of our neighborhoods.

The project is compatible with the existing housing and neighborhood character of the immediate vicinity. As conditioned, the project proposes a height and scale compatible with the adjacent neighbors and is consistent with the Planning Code, while providing three family-sized dwellings.

- C. That the City's supply of affordable housing be preserved and enhanced,
 - As conditioned, the proposed three-family dwelling adds appropriately scaled and family-sized units to the city's housing stock.
- D. That commuter traffic not impede MUNI transit service or overburden our streets or neighborhood parking.
 - The project meets the density, off-street parking and bicycle parking requirements of the Planning Code and is therefore not anticipated to impede transit service or overburden our streets with neighborhood parking.
- E. That a diverse economic base be maintained by protecting our industrial and service sectors from displacement due to commercial office development, and that future opportunities for resident employment and ownership in these sectors be enhanced.
 - The Project will not displace any service or industry establishment. The project will not affect industrial or service sector uses or related employment opportunities. Ownership of industrial or service sector businesses will not be affected by this project.
- F. That the City achieve the greatest possible preparedness to protect against injury and loss of life in an earthquake.
 - The Project is designed and will be constructed to conform to the structural and seismic safety requirements of the City Building Code. This proposal will not impact the property's ability to withstand an earthquake.
- G. That landmarks and historic buildings be preserved.
 - A landmark or historic building does not occupy the Project site.
- H. That our parks and open space and their access to sunlight and vistas be protected from development.
 - The project will have no negative impact on existing parks and open spaces. The Project does not have an impact on open spaces.
- 11. The Project is consistent with and would promote the general and specific purposes of the Code provided under Section 101.1(b) in that, as designed, the Project would contribute to the character and stability of the neighborhood and would constitute a beneficial development.
- 12. The Commission hereby finds that approval of the Conditional Use authorization would promote the health, safety and welfare of the City.

DECISION

That based upon the Record, the submissions by the Applicant, the staff of the Department and other interested parties, the oral testimony presented to this Commission at the public hearings, and all other written materials submitted by all parties, the Commission hereby APPROVES Conditional Use Application No. 2016-003258CUA subject to the following conditions attached hereto as "EXHIBIT A" in general conformance with plans on file, dated September 8, 2017, and stamped "EXHIBIT B", which is incorporated herein by reference as though fully set forth.

APPEAL AND EFFECTIVE DATE OF MOTION: Any aggrieved person may appeal this Conditional Use Authorization to the Board of Supervisors within thirty (30) days after the date of this Motion No. 20025. The effective date of this Motion shall be the date of this Motion if not appealed (After the 30-day period has expired) OR the date of the decision of the Board of Supervisors if appealed to the Board of Supervisors. For further information, please contact the Board of Supervisors at (415) 554-5184, City Hall, Room 244, 1 Dr. Carlton B. Goodlett Place, San Francisco, CA 94102.

Protest of Fee or Exaction: You may protest any fee or exaction subject to Government Code Section 66000 that is imposed as a condition of approval by following the procedures set forth in Government Code Section 66020. The protest must satisfy the requirements of Government Code Section 66020(a) and must be filed within 90 days of the date of the first approval or conditional approval of the development referencing the challenged fee or exaction. For purposes of Government Code Section 66020, the date of imposition of the fee shall be the date of the earliest discretionary approval by the City of the subject development.

If the City has not previously given Notice of an earlier discretionary approval of the project, the Planning Commission's adoption of this Motion, Resolution, Discretionary Review Action or the Zoning Administrator's Variance Decision Letter constitutes the approval or conditional approval of the development and the City hereby gives **NOTICE** that the 90-day protest period under Government Code Section 66020 has begun. If the City has already given Notice that the 90-day approval period has begun for the subject development, then this document does not re-commence the 90-day approval period.

I hereby certify that the Planning Commission ADOPTED the foregoing Motion on October 12, 2017.

Jonas P. Ionin

Commission Secretary

AYES:

Hillis, Johnson, Koppel, Melgar and Richards

NAYS:

None

ABSENT:

Fong, Moore

ADOPTED:

October 12, 2017

EXHIBIT A

AUTHORIZATION

This authorization is for a conditional use to demolish a two-story single-family dwelling and to construct a four-story, two-family dwelling located at 218 27th Avenue, Lot 038 in Assessor's Block 1386, pursuant to Planning Code Sections 303 and 317(d) within the RH-3 District and a 40-X Height and Bulk District; in general conformance with plans, dated September 8, 2017, and stamped "EXHIBIT B" included in the docket for Case No. 2016-003258CUA and subject to conditions of approval reviewed and approved by the Commission on October 12, 2017 under Motion No 20025. This authorization and the conditions contained herein run with the property and not with a particular Project Sponsor, business, or operator.

RECORDATION OF CONDITIONS OF APPROVAL

Prior to the issuance of the building permit or commencement of use for the Project the Zoning Administrator shall approve and order the recordation of a Notice in the Official Records of the Recorder of the City and County of San Francisco for the subject property. This Notice shall state that the project is subject to the conditions of approval contained herein and reviewed and approved by the Planning Commission on October 12, 2017 under Motion No 20025.

PRINTING OF CONDITIONS OF APPROVAL ON PLANS

The conditions of approval under the 'Exhibit A' of this Planning Commission Motion No. 20025 shall be reproduced on the Index Sheet of construction plans submitted with the Site or Building permit application for the Project. The Index Sheet of the construction plans shall reference to the Conditional Use authorization and any subsequent amendments or modifications.

SEVERABILITY

The Project shall comply with all applicable City codes and requirements. If any clause, sentence, section or any part of these conditions of approval is for any reason held to be invalid, such invalidity shall not affect or impair other remaining clauses, sentences, or sections of these conditions. This decision conveys no right to construct, or to receive a building permit. "Project Sponsor" shall include any subsequent responsible party.

CHANGES AND MODIFICATIONS

Changes to the approved plans may be approved administratively by the Zoning Administrator. Significant changes and modifications of conditions shall require Planning Commission approval of a new Conditional Use authorization.

Conditions of Approval, Compliance, Monitoring, and Reporting PERFORMANCE

- 1. Validity. The authorization and right vested by virtue of this action is valid for three (3) years from the effective date of the Motion. The Department of Building Inspection shall have issued a Building Permit or Site Permit to construct the project and/or commence the approved use within this three-year period.
 - For information about compliance, contact Code Enforcement, Planning Department at 415-575-6863, www.sf-planning.org
- 2. Expiration and Renewal. Should a Building or Site Permit be sought after the three (3) year period has lapsed, the project sponsor must seek a renewal of this Authorization by filing an application for an amendment to the original Authorization or a new application for Authorization. Should the project sponsor decline to so file, and decline to withdraw the permit application, the Commission shall conduct a public hearing in order to consider the revocation of the Authorization. Should the Commission not revoke the Authorization following the closure of the public hearing, the Commission shall determine the extension of time for the continued validity of the Authorization.
 - For information about compliance, contact Code Enforcement, Planning Department at 415-575-6863, www.sf-planning.org
- 3. Diligent pursuit. Once a site or Building Permit has been issued, construction must commence within the timeframe required by the Department of Building Inspection and be continued diligently to completion. Failure to do so shall be grounds for the Commission to consider revoking the approval if more than three (3) years have passed since this Authorization was approved.
 - For information about compliance, contact Code Enforcement, Planning Department at 415-575-6863, www.sf-planning.org
- 4. Extension. All time limits in the preceding three paragraphs may be extended at the discretion of the Zoning Administrator where implementation of the project is delayed by a public agency, an appeal or a legal challenge and only by the length of time for which such public agency, appeal or challenge has caused delay.
 - For information about compliance, contact Code Enforcement, Planning Department at 415-575-6863, www.sf-planning.org
- 5. Conformity with Current Law. No application for Building Permit, Site Permit, or other entitlement shall be approved unless it complies with all applicable provisions of City Codes in effect at the time of such approval.
 - For information about compliance, contact Code Enforcement, Planning Department at 415-575-6863, www.sf-planning.org

DESIGN

6. **Building Scale.** The fourth floor shall be set back a minimum of fifteen (15) feet as measured from the front building wall.

For information about compliance, contact the Case Planner, Planning Department at 415-558-6378, www.sf-planning.org

- Roof Deck. The Project Sponsor shall remove the roof deck proposed above the fourth floor and submit revised plans to the Planning Department prior to Planning approval of the building permit.
 - For information about compliance, contact the Case Planner, Planning Department at 415-558-6378, www.sf-planning.org
- 8. Roof Access. The Project Sponsor shall revise the project plans to limit access to the roof above the fourth floor to the minimal requirements as required by the Building Code. Revised plans shall be submitted to the Planning Department prior to Planning approval of the building permit application. The design shall be as approved by the Planning Department.

 For information about compliance, contact the Case Planner, Planning Department at 415-558-6378, www.sf-planning.org
- 9. Inoperable Windows. The Project Sponsor shall submit a revised north elevation to the Planning Department prior to Planning approval of the building permit application that specifies that the frosted windows shall be inoperable.
 For information about compliance, contact the Case Planner, Planning Department at 415-558-6378, www.sf-planning.org
- 10. Arborist Required. The Project Sponsor shall retain an arborist to observe construction and recommend measures to ensure the health of trees located on adjacent lots.
 For information about compliance, contact the Case Planner, Planning Department at 415-558-6378, www.sf-planning.org
- 11. Front Entry Deck and Stair Screening. The Project Sponsor shall submit revised site plan, floor plans and north elevation to the Planning Department prior to Planning approval of the building permit application depicting the addition of an opaque privacy screen or panel at the front entry stair and deck. The design and location of the screening shall be as approved by the Planning Department.
 - For information about compliance, contact the Case Planner, Planning Department at 415-558-6378, www.sf-planning.org
- 12. Garbage, composting and recycling storage. Space for the collection and storage of garbage, composting, and recycling shall be provided within enclosed areas on the property and clearly labeled and illustrated on the building permit plans. Space for the collection and storage of recyclable and compostable materials that meets the size, location, accessibility and other standards specified by the San Francisco Recycling Program shall be provided at the ground level of the buildings.
 - For information about compliance, contact the Case Planner, Planning Department at 415-575-9087, www.sf-planning.org

PARKING AND TRAFFIC

- 13. Bicycle Parking. The Project shall provide no fewer than three (3) Class 1 bicycle parking spaces as required by Planning Code Sections 155.1 and 155.2.
 For information about compliance, contact Code Enforcement, Planning Department at 415-575-6863, www.sf-planning.org
- 14. Parking Requirement. Pursuant to Planning Code Section 151, the Project shall provide three (3) independently accessible off-street parking spaces.

 For information about compliance, contact Code Enforcement, Planning Department at 415-575-6863, www.sf-planning.org

PROVISIONS

15. Child Care Fee - Residential. The Project is subject to the Residential Child Care Fee, as applicable, pursuant to Planning Code Section 414A.

For information about compliance, contact the Case Planner, Planning Department at 415-575-9087, www.sf-planning.org

MONITORING - AFTER ENTITLEMENT

www.sf-planning.org

- 16. **Enforcement.** Violation of any of the Planning Department conditions of approval contained in this Motion or of any other provisions of Planning Code applicable to this Project shall be subject to the enforcement procedures and administrative penalties set forth under Planning Code Section 176 or Section 176.1. The Planning Department may also refer the violation complaints to other city departments and agencies for appropriate enforcement action under their jurisdiction. For information about compliance, contact Code Enforcement, Planning Department at 415-575-6863, www.sf-planning.org
- 17. Revocation due to Violation of Conditions. Should implementation of this Project result in complaints from interested property owners, residents, or commercial lessees which are not resolved by the Project Sponsor and found to be in violation of the Planning Code and/or the specific conditions of approval for the Project as set forth in Exhibit A of this Motion, the Zoning Administrator shall refer such complaints to the Commission, after which it may hold a public hearing on the matter to consider revocation of this authorization.

 For information about compliance, contact Code Enforcement, Planning Department at 415-575-6863,

OPERATION

18. Garbage, Recycling, and Composting Receptacles. Garbage, recycling, and compost containers shall be kept within the premises and hidden from public view, and placed outside only when being serviced by the disposal company. Trash shall be contained and disposed of pursuant to garbage and recycling receptacles guidelines set forth by the Department of Public Works.

For information about compliance, contact Bureau of Street Use and Mapping, Department of Public Works at 415-554-5810, http://sfdpw.org

- 19. Sidewalk Maintenance. The Project Sponsor shall maintain the main entrance to the building and all sidewalks abutting the subject property in a clean and sanitary condition in compliance with the Department of Public Works Streets and Sidewalk Maintenance Standards.

 For information about compliance, contact Bureau of Street Use and Mapping, Department of Public Works, 415-695-2017, http://sfdpw.org
- 20. Community Liaison. Prior to issuance of a building permit to construct the project and implement the approved use, the Project Sponsor shall appoint a community liaison officer to deal with the issues of concern to owners and occupants of nearby properties. The Project Sponsor shall provide the Zoning Administrator with written notice of the name, business address, and telephone number of the community liaison. Should the contact information change, the Zoning Administrator shall be made aware of such change. The community liaison shall report to the Zoning Administrator what issues, if any, are of concern to the community and what issues have not been resolved by the Project Sponsor.

For information about compliance, contact Code Enforcement, Planning Department at 415-575-6863, www.sf-planning.org

CHECK NUMBER:

56743

CHECK DATE: 11-10-17

REF. #	INV. #	INV. DATE	INV. AMOUNT	INV. DESCRIPTION	AMT, PAID
18154	35114.1-11017b	11-07-17	597.00	Appeal fee - Conditional Use	597.00
				Authorization (35114.1)	
				,	
					1
	<i>:</i>				,
,					
	r				
				,	
•					

CHECK DATE November 10, 2017

First Republic Bank 111 Pine Street San Francisco, CA 91111 HANSON BRIDGETT LLP

425 MARKET STREET, 26TH FLOOR 415-777-3200 SAN FRANCISCO, CA 94105

CHECK NO. **56743**

11-8166/3210

CHECK AMOUNT

597.00

AY FIVE HUNDRED NINETY-SEVEN AND 00/100 Dollar(s)

) THE RDER OF San Francisco Planning Department 1650 Mission Street, Suite 400 San Francisco, CA 94103

VOID AFTER 180 DAYS

TWO SIGNATURES BEQUIBED IF OVER \$5,000.00