File No.

170922

Committee Item No. 2 Board Item No. 23

COMMITTEE/BOARD OF SUPERVISORS

AGENDA PACKET CONTENTS LIST

Committee: Land Use and Transportation

Date <u>November 13, 2017</u>

Board of Supervisors Meeting

Date Norember 28,2017

Cmte Board

		Motion
		Resolution
X	X	Ordinance
X	X	Legislative Digest
\Box		Budget and Legislative Analyst Report
		Youth Commission Report
		Introduction Form
X	X	Department/Agency Cover Letter and/or Report
		Memorandum of Understanding (MOU)
<u> </u>	<u> </u>	Grant Information Form
		Grant Budget
		Subcontract Budget
		Contract/Agreement
		Form 126 - Ethics Commission
		Award Letter
		Application
	<u> </u>	Form 700
		Vacancy Notice
		Information Sheet
		Public Correspondence
OTHE	ER	(Use back side if additional space is needed)
X	X	Historic Preservation Commission Resolution Nos. 854, 881
X	X	Landmark Designation case Report
X	X	Article 10 Landmark Designation Application
X	X	Notice of Public Hearing
Ц		
Ц		
H		
<u>,</u> Ц		

Completed by:Alisa SomeraDateNovember 9, 2017Completed by:Alisa SomeraDateNovember 11, 201722712271

FILE NO. 170922

ORDINANC. JO.

25

[Planning Code - Landmark Designation of 2731-2735 Folsom Street (aka Gaughran House)]

Ordinance amending the Planning Code to designate 2731-2735 Folsom Street (aka Gaughran House), Lot No. 031 in Assessor's Parcel Block No. 3640, as a Landmark under Article 10 of the Planning Code; affirming the Planning Department's determination under the California Environmental Quality Act; and making public necessity, convenience and welfare findings under Planning Code, Section 302, and findings of consistency with the General Plan, and the eight priority policies of Planning Code, Section 101.1.

NOTE: Unchanged Code text and uncodified text are in plain Arial font. Additions to Codes are in <u>single-underline italics Times New Roman font</u>. Deletions to Codes are in <u>strikethrough italies Times New Roman font</u>. Board amendment additions are in <u>double-underlined Arial font</u>. Board amendment deletions are in <u>strikethrough Arial font</u>. Asterisks (* * * *) indicate the omission of unchanged Code subsections or parts of tables.

Be it ordained by the People of the City and County of San Francisco:

Section 1. Findings.

(a) CEQA and Land Use Findings.

(1) The Planning Department has determined that the proposed Planning Code amendment is subject to a Categorical Exemption from the California Environmental Quality Act (California Public Resources Code section 21000 et seq., "CEQA") pursuant to Section 15308 of the Guidelines for Implementation of the statute for actions by regulatory agencies for protection of the environment (in this case, landmark designation). Said determination is on file with the Clerk of the Board of Supervisors in File No. 170922 and is incorporated herein by reference.

Historic Preservation Commission BOARD OF SUPERVISORS

Page 1

(2) Pursuant to Planning Code Section 302, the Board of Supervisors finds that the proposed landmark designation of 2731-2735 Folsom Street (aka Gaughran House), Lot No. 031, in Assessor's Parcel Block 3640, will serve the public necessity, convenience and welfare for thereasons set forth in Historic Preservation Commission Resolution No. 881, recommending approval of the proposed designation, which is incorporated herein by reference.

(3) The Board finds that the proposed landmark designation of 2731-2735 Folsom Street (aka Gaughran House), Lot No. 031, in Assessor's Parcel Block 3640 is consistent with the San Francisco General Plan and with Planning Code Section 101.1(b) for the reasons set forth in Historic Preservation Commission Resolution No. 881, recommending approval of the proposed designation, which is incorporated herein by reference.

(b) General Findings.

(1) Pursuant to Section 4.135 of the Charter of the City and County of San Francisco, the Historic Preservation Commission has authority "to recommend approval, disapproval, or modification of landmark designations and historic district designations under the Planning Code to the Board of Supervisors."

(2) The Designation report was prepared by Page & Turnbull and reviewed by Planning Department Preservation staff. All preparers meet the Secretary of the Interior's Professional Qualification Standards and the report was reviewed for accuracy and conformance with the purposes and standards of Article 10.

(3) The Historic Preservation Commission, at its regular meeting of March 15, 2017, reviewed Department staff's analysis of 2731-2735 Folsom Street's (aka Gaughran House) historical significance per Article 10 as part of the Landmark Designation Case Report dated March 15, 2017.

Historic Preservation Commission BOARD OF SUPERVISORS

1

2

3

(4) On March 15, 2017, the Historic Preservation Commission passed Resolution No. 854, initiating designation of 2731-2735 Folsom Street (aka Gaughran House), Lot No. 031 in Assessor's Parcel Block 3640, as a San Francisco Landmark pursuant to Section 1004.1 of the San Francisco Planning Code. Such motion is on file with the Clerk of the Board in File No. 170922 and incorporated herein by reference.

(5) On July 19, 2017, after holding a public hearing on the proposed designation and having considered the specialized analyses prepared by Planning Department staff and the Landmark Designation Case Report, the Historic Preservation Commission recommended approval of the proposed landmark designation of 2731-2735 Folsom Street (aka Gaughran House), Lot No. 031, in Assessor's Parcel Block 3640, in Resolution No. 881. Such resolution is on file with the Clerk of the Board in File No. 170922.

(6) The Board of Supervisors hereby finds that 2731-2735 Folsom Street (aka Gaughran House), Lot No. 031, in Assessor's Parcel Block 3640, has a special character and special historical, architectural, and aesthetic interest and value, and that its designation as a Landmark will further the purposes of and conform to the standards set forth in Article 10 of the San Francisco Planning Code.

Section 2. Designation.

Pursuant to Section 1004 of the Planning Code, 2731-2735 Folsom Street (aka Gaughran House), Lot No. 031, in Assessor's Parcel Block 3640, is hereby designated as a San Francisco Landmark under Article 10 of the Planning Code.

Section 3. Required Data.

Historic Preservation Commission BOARD OF SUPERVISORS

Page 3

(a) The description, location, and boundary of the Landmark site consists of the City parcel located at 2731-2735 Folsom Street (aka Gaughran House), Lot No. 031, in Assessor's Parcel Block 3640, in San Francisco's Mission neighborhood.

(b) The characteristics of the Landmark that justify its designation are described and shown in the Landmark Designation Case Report and other supporting materials contained in Planning Department Case Docket No. 2016-010894DES. In brief, 2731-2735 Folsom Street (aka Gaughran House), Lot No. 031, in Assessor's Parcel Block 3640, is eligible for local designation under National Register of Historic Places Criterion A and C (as it is associated with events that have made a significant contribution to the broad patterns of our history, embodies distinctive characteristics of a type, period, or method of construction, and represents the work of a master architect). Specifically, designation of 2731-2735 Folsom Street is proper given it is significant for its association with the development of the Mission District as a streetcar suburb, is a fine example of residential Beaux-Arts style architecture, and is notable as the work of local master architect James Francis Dunn.

(c) The particular features that shall be preserved, or replaced in-kind as determined necessary, are those generally shown in photographs and described in the Landmark Designation Case Report, which can be found in Planning Department Docket No. 2016-010894DES, and which are incorporated in this designation by reference as though fully set forth. Specifically, the following features shall be preserved or replaced in kind:

(1) All exterior elevations, form, massing, structure, roofline, architectural ornament and materials of 2731-2735 Folsom Street, identified as:

(A) Three-story building with slightly pitched hip roof;

(B) Asymmetrical primary (west) façade;

(C) Wood shiplap cladding:

(D) Rusticated ground level cladding;

Historic Preservation Commission BOARD OF SUPERVISORS

Historia BOAR

1	(E) Location, size, and shape of fenestration openings on primary
2	façade;
3	(F) Original wood-sash and wood-frame single-hung windows with ogee
4	lugs;
5	(G) Ground level openings with dentil and rope moldings and keystone
6	cartouches;
7	(H) Molded belt course with acanthus leaves and geometric details;
8	(I) Wood stair to first story entries;
9	(J) Partially glazed doors with transom windows; leaded stained glass
10	window within entry vestibule;
11	(K) Double-height engaged Corinthian columns; capitals with female
12	masks;
13	(L) Egg and dart molding above rounded bay transom windows;
14	(M) Molded balcony with iron railing;
15	(N) Elongated quatrefoil windows;
16	(O) Entablature with projecting cornice, acanthus modillions, dentil
17	course, ribbon of textured plaster with x-motifs pinned with florettes, and a thin rope molding;
18	(P) Double-height rounded bay;
19	(Q) Domed turret above double-height rounded bay; and
20	(R) Form, massing and simple-drop style horizontal siding at secondary
21	(north, south and east) elevations.
22	
23	Section 4. Effective Date. This ordinance shall become effective 30 days after
24	enactment. Enactment occurs when the Mayor signs the ordinance, the Mayor returns the
25	
1	

Historic Preservation Commission BOARD OF SUPERVISORS

Page 5

ordinance unsigned or does not sign the ordinance within ten days of receiving it, or the Board of Supervisors overrides the Mayor's veto of the ordinance.

	OVED AS TO FORM: IIS J. HERRERA, City Attorney
By:	AT
	ANDREARINAESOUIDE

Attorney

n:\land\as2017\0900449\01217610.doc

Deputy City

Historic Preservation Commission BOARD OF SUPERVISORS

LEGISLATIVE DIGEST

[Planning Code - Landmark Designation of 2731-2735 Folsom Street (aka Gaughran House)]

Ordinance amending the Planning Code to designate 2731-2735 Folsom Street (aka Gaughran House), Lot No. 031 in Assessor's Parcel Block No. 3640, as a Landmark under Article 10 of the Planning Code; affirming the Planning Department's determination under the California Environmental Quality Act; and making public necessity, convenience and welfare findings under Planning Code, Section 302, and findings of consistency with the General Plan, and the eight priority policies of Planning Code, Section 101.1.

Existing Law

Under Article 10, Section 1004 of the Planning Code, the Board of Supervisors may, by ordinance, designate an individual structure that has special character or special historical, architectural or aesthetic interest or value as a City landmark. Once a structure has been named a landmark, any construction, alteration, removal or demolition for which a City permit is required necessitates a Certificate of Appropriateness from the Historic Preservation Commission ("HPC"). (Planning Code Section 1006; Charter of the City and County of San Francisco, Section 4.135.) Thus, landmark designation affords a high degree of protection to historic and architectural structures of merit in the City. There are currently more than 260 individual landmarks in the City under Article 10, in addition to other structures and districts in the downtown area that are protected under Article 11. (See Appendix A to Article 10.)

Amendments to Current Law

This ordinance amends the Planning Code to add a new historic landmark to the list of individual landmarks under Article 10: 2731-2735 Folsom Street (aka Gaughran House).

The ordinance finds that 2731-2735 Folsom Street is eligible for designation as a City landmark under National Register of Historic Places Criteria A and C (as it is associated with events that have made a significant contribution to the broad patterns of our history, embodies distinctive characteristics of a type, period, or method of construction, and represents the work of a master architect). Specifically, designation of 2731-2735 Folsom Street is proper given it is significant for its association with the development of the Mission District as a streetcar suburb, is a fine example of residential Beaux-Arts style architecture, and is notable as the work of local master architect James Francis Dunn.

As required by Section 1004, the ordinance lists the particular exterior features that shall be preserved, or replaced in-kind as determined necessary.

Page 1

Background Information

Following receipt of a Community-Sponsored Article 10 Landmark Designation Application by the Planning Department, the landmark designation was initiated by the HPC pursuant to its authority under the Charter to recommend approval, disapproval, or modification of landmark designations and historic district designations under the Planning Code to the Board of Supervisors. The HPC held a hearing to initiate the landmark designation of 2731-2735 Folsom Street on March 15, 2017. On July 19, 2017, the HPC held a public hearing on the proposed designation and considered the Landmark Designation Case Report prepared by Page & Turnbull, which was reviewed by Department Staff Shannon Ferguson and Tim Frye, all of which meet the Secretary of the Interior Professional Qualification Standards. At such hearing, the HPC voted to recommend approval of the designation of 2731-2735 Folsom Street as a City landmark under Article 10 of the Planning Code to the Board of Supervisors.

n:\land\as2017\0900449\01205321.docx



SAN FRANCISCO PLANNING DEPARTMENT

Historic Preservation Commission Resolution No. 854

HEARING DATE MARCH 15, 2017

RESOLUTION TO INITIATE DESIGNATION OF 2731-2735 FOLSOM STREET (AKA GAUGHRAN HOUSE), LOT 031 IN ASSESSOR'S BLOCK 3640, AS ARTICLE 10 LANDMARK.

- 1. WHEREAS, Historic Preservation Consultant Page & Turnbull prepared the Landmark Designation Report for 2731-2735 Folsom Street (aka Gaughran House) on behalf of property owners Sean Lundy and Carol Wai, which was reviewed by Department Staff Shannon Ferguson and Tim Frye, who meet the Secretary of Interior's Professional Qualification Standards, for accuracy and conformance with the purposes and standards of Article 10; and
- 2. WHEREAS, the Historic Preservation Commission, at its regular meeting of March 15, 2017, reviewed Department staff's analysis of 2731-2735 Folsom Street's historical significance per Article 10 as part of the Landmark Designation Case Report dated March 15, 2017; and
- 3. WHEREAS, the Historic Preservation Commission finds that 2731-2735 Folsom Street nomination is in the form prescribed by the HPC and contains supporting historic, architectural, and/or cultural documentation; and

THEREFORE BE IT RESOLVED, that the Historic Preservation Commission hereby initiates designation of 2731-2735 Folsom Street, Assessor's Block 3640, Lot 031 as a Landmark pursuant to Article 10 of the Planning Code with the following conditions:

- 1. Include information from the South Mission Survey on the development of the neighborhood and analyze 2731-2735 Folsom Street for its potential significance of being located in an area developed as one of the Mission's early street-car suburbs;
- 2. Analyze the integrity of secondary elevations and include drawings from the recent remodel to compare original and existing conditions;
- 3. Include the massing, form and the style of simple-drop horizontal siding on the secondary elevations in the character-defining features. Delete gold leaf and metal railings from the character-defining features as these elements are contemporary features.

1650 Mission St. Suite 400 San Francisco, CA 94103-2479

Reception: 415.558.6378

Fax: 415.558.6409

Planning Information: 415.558.6377

www.sfplanning.org

Resolution No. 854 March 15, 2017

Case No. 2016-010894DES 2731-2735 Folsom Street

I hereby certify that the foregoing Resolution was adopted by the Historic Preservation Commission at its meeting on March 15, 2017.

Jonas P. Ionin

Commission Secretary

AYES: Hyland, Hasz, Johnck, Johns, Matsuda, Pearlman, Wolfram

NAYS: None

ABSENT: None

ADOPTED: March 15, 2017

SAN FRANCISCO PLANNING DEPARTMENT



SAN FRANCISCO PLANNING DEPARTMENT

HEARING DATE:	July 19, 2017
CASE NUMBER:	2016-010894DES
PROJECT ADDRESS	2731-2735 Folsom Street
BLOCK/LOT	3640/031 '
TO:	Historic Preservation Commission
FROM:	Shannon Ferguson Preservation Planner, 415-575-9074
REVIEWED BY:	Tim Frye Historic Preservation Officer, 415-575-6822
RE:	Landmark Recommendation Resolution

1650 Mission St. Suite 400 San Francisco, CA 94103-2479

Reception: 415.558.6378

Fax: 415.558.6409

Planning Information: **415.558.6377**

On March 15, 2017, the Historic Preservation Commission (HPC) adopted Resolution No. 854 to initiate Article 10 landmark designation of 2731-2735 Folsom Street, known historically as Gaughran House (subject property). Under Article 10, initiation and recommendation are two distinct steps of the landmark designation process which require separate hearings and resolutions. The item before the HPC is consideration of a Resolution to Recommend Article 10 landmark designation of the subject property to the Board of Supervisors.

Please note, at the March 15, 2017 hearing, the HPC requested the historic preservation consultant analyze the subject property for its potential significance of being located in an area developed as one of the Mission's early, prototypical residential neighborhoods, or street-car suburb and include information from the South Mission Historic Resource Survey and Mission Context Statement on the development of the neighborhood. The HPC also requested the character-defining features be refined to include the form, massing and simple-drop style horizontal siding at secondary (north, south and east) elevations and omit contemporary features including "gold leaf" and metal stair railings.

The attached revised Landmark Designation Report includes information on the development of the Mission neighborhood and has found the subject property to be significant under Criterion A (associated with events that have made a significant contribution to the broad patterns of our history) for its association with the development of the Mission District as a streetcar suburb in addition to its significance under Criterion C (embodies distinctive characteristics of a type, period, or method of construction and represents the work of a master architect) as fine example of residential Beaux-Arts style architecture, and notable as the work of local master architect James Francis Dunn. The revised report also includes refinements to the character-defining features as requested.

www.sfplanning.org

CASE NO. 2016-010894DES Landmark Designation Ordinance

2

Attached is a draft Resolution to recommend to the Board of Supervisors designation of 2731-2735 Folsom Street, known historically as Gaughran House as a San Francisco landmark under Article 10 of the Planning Code, Section 1004.1. Also attached is a revised Designation Ordinance reflecting the changes detailed above.

The Planning Department (Department) recommends adopting the Resolution.

ATTACHMENTS: Draft Resolution Resolution 854 Revised Designation Ordinance Revised Landmark Designation Fact Sheet Revised Landmark Designation Report

SAN FRANCISCO PLANNING DEPARTMENT



SAN FRANCISCO PLANNING DEPARTMENT

Historic Preservation Commission Resolution No. 881

HEARING DATE JULY 19, 2016

Case No. Project:

Staff Contact:

Reviewed By:

2016-010894DES 2731-2735 Folsom Street (Gaughran House) Recommendation to Board of Supervisors Shannon Ferguson (415) 575-9074 <u>shannon.ferguson@sfgov.org</u> Tim Frye – (415) 575-6822 <u>tim.frye@sfgov.org</u> 1650 Mission St. Suite 400 San Francisco, CA 94103-2479

Reception: 415.558.6378

Fax: 415.558.6409

Planning Information: 415.558.6377

RESOLUTION TO RECOMMEND TO THE BOARD OF SUPERVISORS ARTICLE 10 LANDMARK DESIGNATION OF 2731-2735 FOLSOM STREET (AKA GAUGHRAN HOUSE), ASSESSOR'S BLOCK 3640, LOT 031 IN, AS LANDMARK NO. XXX

- WHEREAS, Historic Preservation Consultant Page & Turnbull, who meets the Secretary of Interior's Professional Qualification Standards, prepared the Landmark Designation Report for 2731-2735 Folsom Street (aka Gaughran House) on behalf of property owners Sean Lundy and Carol Wai, which was reviewed by Department Staff Shannon Ferguson and Tim Frye, who meet the Secretary of Interior's Professional Qualification Standards, for accuracy and conformance with the purposes and standards of Article 10; and
- WHEREAS, the Historic Preservation Commission, at its regular meeting of March 15, 2017 reviewed Department staff's analysis of 2731-2735 Folsom Street (aka Gaughran House) historical significance per Article 10 as part of the Landmark Designation Case Report dated April 2017 and;
- 3. WHEREAS, the Historic Preservation Commission initiated Landmark designation process through Resolution 854 with conditions to include information from the South Mission Survey on the development of the neighborhood and analyze 2731-2735 Folsom Street for its potential significance of being located in an area developed as one of the Mission's early street-car suburbs; analyze the integrity of secondary elevations and include drawings from the recent remodel to compare original and existing conditions; include the massing, form and the style of simple-drop horizontal siding on the secondary elevations in the character-defining features; delete gold leaf and metal railings from the character-defining features as these elements are contemporary features.
- 4. WHEREAS, the Historic Preservation Commission finds that the 2731-2735 Folsom Street (aka Gaughran House) nomination has been revised to address the conditions mentioned above, is in the form prescribed by the Historic Preservation Commission and contains supporting historic, architectural, and/or cultural documentation; and

www.sfplanning.org

Resolution No. 881 July 19, 2017

Case No. 2016-010894DES 2731-2735 Folsom Street (Gaughran House)

- 5. WHEREAS, the Historic Preservation Commission finds that 2731-2735 Folsom Street (aka Gaughran House) is significant for its association with the development of the Mission District as a streetcar suburb, is a fine example of residential Beaux-Arts style architecture, and is notable as the work of local master architect James Francis Dunn; and
- 6. WHEREAS, the Historic Preservation Commission finds that 2731-2735 Folsom Street (aka Gaughran House) meets two of the Historic Preservation Commission's priorities for designation which are the designation of underrepresented Landmark property types including landscapes; and the designation of buildings located in geographically underrepresented areas; and
- 7. WHEREAS, the Historic Preservation Commission finds that 2731-2735 Folsom Street (aka Gaughran House) meets the eligibility requirements per Section 1004 of the Planning Code and warrants consideration for Article 10 landmark designation; and
- 8. WHEREAS, the Historic Preservation Commission finds that the boundaries and the list of exterior and interior character-defining features, as identified in the Landmark Designation Report, should be considered for preservation under the proposed landmark designation as they relate to the building's historical significance and retain historical integrity; and
- 9. WHEREAS, the proposed designation is consistent with the General Plan priority policies pursuant to Planning Code sections 101.1 and 302; and furthers Priority Policy No. 7, which states that historic buildings be preserved; and
- WHEREAS, the Department has determined that landmark designation is exempt from environmental review, pursuant to CEQA Guidelines Section 15308 (Class Eight - Categorical); and

THEREFORE BE IT RESOLVED, that the Historic Preservation Commission hereby recommends to the Board of Supervisors approval of landmark designation of 2731-2735 Folsom Street (aka Gaughran House), Assessor's Block 3640, Lot 031 pursuant to Article 10 of the Planning Code.

I hereby certify that the foregoing Resolution was adopted by the Historic Preservation Commission at its meeting on July 19, 2017.

Christine L. Silva Acting Commission Secretary

AYES: Johns, Johnck, Pearlman, Matsuda, Wolfram

NAYS: None

ABSENT: Hyland, Hasz

ADOPTED: July 19, 2017

SAN FRANCISCO PLANNING DEPARTMENT



SAN FRANCISCO PLANNING DEPARTMENT

Landmark Designation Case Report

Hearing Date:	March 15, 2017
Case No.:	2016-010894DES
Project Address:	2731, 2733, 2735 Folsom Street
Zoning:	RH-2
Block/Lots:	3640/031
Property Owner:	Sean Lundy, Carol Wai
	2731-2735 Folsom Street
	San Francisco, CA 94110
Staff Contact:	Shannon Ferguson – (415) 575-9074
	shannon.ferguson@sfgov.org
Reviewed By:	Tim Frye – (415) 575-6822
	tim.frye@sfgov.org

1650 Mission St. Suite 400 San Francisco, CA 94103-2479

Reception: 415.558.6378

Fax: 415.558.6409

Planning Information: 415,558,6377

PROPERTY DESCRIPTIONS & SURROUNDING LAND USE AND DEVELOPMENT

2731-2735 Folsom Street, known as the Gaughran House, is located on the west side of Folsom Street between 23rd and 24th streets. 2731-2735 Folsom Street is a three-story, wood frame, three-unit, multifamily, residential building with a rectangular plan. It was designed in the Beaux-Arts style by architect James Francis Dunn (1874-1921) and constructed in 1900 for James Gaughran. The attached Community-Sponsored Article 10 Landmark Designation Application contains a detailed exterior building description on pages 1-15.

The subject property is located in the South Mission neighborhood. This neighborhood was surveyed as part of the South Mission Survey (adopted by the Historic Preservation Commission on November 17, 2011). The subject property is adjacent to the National Register-eligible Shotwell Street Victoriana Historic District, which was identified as resembling an "ideal" Victorian-era suburban neighborhood with mostly high-style architecture and detached, single-family dwellings for the 19th-century middle classes. Located between very early streetcar lines on Howard (South Van Ness Avenue) and Folsom Streets, the area developed as one of the Mission's early, prototypical residential neighborhoods:

PROJECT DESCRIPTION

The case before the Historic Preservation Commission is the consideration of the initiation of a Community-Sponsored Article 10 Landmark Designation Application for 2731 Folsom Street as a San Francisco Landmark under Article 10 of the Planning Code, Section 1004.1, and recommending that the Board of Supervisors approve of such designation.

ENVIRONMENTAL REVIEW STATUS

The Planning Department has determined that actions by regulatory agencies for protection of the environment (specifically in this case, landmark designation) are exempt from environmental review, pursuant to CEQA Guidelines Section 15308 (Class Eight - Categorical).

www.sfplanning.org

Case Number 2016-010894DES 2731-2735 Folsom Street

GENERAL PLAN POLICIES

The Urban Design Element of the San Francisco General Plan contains the following relevant objectives and policies:

OBJECTIVE 2: Conservation of Resources that provide a sense of nature, continuity with the past, and freedom from overcrowding.

POLICY 4: Preserve notable landmarks and areas of historic, architectural or aesthetic value, and promote the preservation of other buildings and features that provide continuity with past development.

Designating significant historic resources as local landmarks will further continuity with the past because the buildings will be preserved for the benefit of future generations. Landmark designation will require that the Planning Department and the Historic Preservation Commission review proposed work that may have an impact on character-defining features. Both entities will utilize the Secretary of Interior's *Standards for the Treatment of Historic Properties* in their review to ensure that only appropriate, compatible alterations are made.

SAN FRANCISCO PLANNING CODE SECTION 101.1 – GENERAL PLAN CONSISTENCY AND IMPLEMENTATION

Planning Code Section 101.1 – Eight Priority Policies establishes and requires review of permits for consistency with said policies. On balance, the proposed designation is consistent with the priority policies in that:

a. The proposed designation will further Priority Policy No. 7, that landmarks and historic buildings be preserved. Designation of 2731-2735 Folsom Street will help to preserve an important historical resource that is significant as a notable work of local master architect James Francis Dunn (1874-1921) and is a fine example of residential Beaux-Arts architecture.

BACKGROUND / PREVIOUS ACTIONS

The Community-Sponsored Article 10 Landmark Designation Application was prepared by Page & Turnbull and submitted by Sean Lundy and Carol Wai, the property owners, to the Department in October 2016. A final draft of the landmark designation report was received by the Department in February 2017.

2731-35 Folsom Street is included in the 1976 Department of City Planning Architectural Quality Survey (1976 DCP Survey) with a rating of "4". The subject property was also documented as part of the South Mission Historic Resource Survey (adopted November 17, 2011) and given a survey rating of "3CS" meaning the property appears eligible for the California Register as an individual property through survey evaluation.

If the Historic Preservation Commission decides to initiate Article 10 landmark designation of the subject property, the item will be considered again by the Historic Preservation Commission at a subsequent hearing. At that time the Historic Preservation Commission may adopt a resolution recommending that

the Board of Supervisors support the designation. The nomination would then be considered at a future Board of Supervisors hearing for formal Article 10 landmark designation.

APPLICABLE PRESERVATION STANDARDS

ARTICLE 10

Section 1004 of the Planning Code authorizes the landmark designation of an individual structure or other feature or an integrated group of structures and features on a single lot or site, having special character or special historical, architectural or aesthetic interest or value, as a landmark. Section 1004.1 also outlines that landmark designation may be initiated by the Board of Supervisors or the Historic Preservation Commission and the initiation shall include findings in support. Section 1004.2 states that once initiated, the proposed designation is referred to the Historic Preservation Commission for a report and recommendation to the Board of Supervisors to approve, disapprove or modify the proposal.

Pursuant to Section 1004.3 of the Planning Code, if the Historic Preservation Commission approves the designation, a copy of the resolution of approval is transmitted to the Board of Supervisors and without referral to the Planning Commission. The Board of Supervisors shall hold a public hearing on the designation and may approve, modify or disapprove the designation.

In the case of the initiation of a historic district, the Historic Preservation Commission shall refer its recommendation to the Planning Commission pursuant to Section 1004.2(c). The Planning Commission shall have 45 days to provide review and comment on the proposed designation and address the consistency of the proposed designation with the General Plan, Section 101.1 priority policies, the City's Regional Housing Needs Allocation, and the Sustainable Communities Strategy for the Bay Area. These comments shall be sent to the Board of Supervisors in the form of a resolution.

Section 1004(b) requires that the designating ordinance approved by the Board of Supervisors shall include the location and boundaries of the landmark site, a description of the characteristics of the landmark which justify its designation, and a description of the particular features that should be preserved.

Section 1004.4 states that if the Historic Preservation Commission disapproves the proposed designation, such action shall be final, except upon the filing of a valid appeal to the Board of Supervisors within 30 days.

ARTICLE 10 LANDMARK CRITERIA

The Historic Preservation Commission on February 4, 2009, by Resolution No. 001, adopted the National Register Criteria as its methodology for recommending landmark designation of historic resources. Under the National Register Criteria, the quality of significance in American history, architecture, archaeology, engineering, and culture is present in districts, sites, buildings, structures, and objects that possess integrity of location, design, setting, feeling, materials, workmanship, and association, and that are associated with events that have made a significant contribution to the broad patterns of our history; or that are associated with the lives of persons significant in our past; or that embody the distinctive characteristics of a type, period, or method of construction, or that represent the work of a master, or that possess high artistic values, or represent a significant and distinguishable entity whose components may

lack individual distinction; or properties that have yielded, or may likely yield, information important in prehistory or history.

PUBLIC / NEIGHBORHOOD INPUT

There is no known public or neighborhood opposition to designation of 2731-2735 Folsom Street as an Article 10 landmark. The Department will provide any public correspondence received after the submittal of this report in the Historic Preservation Commission's correspondence folder.

PROPERTY OWNER INPUT

The property owner is supportive of landmark designation.

STAFF ANALYSIS

The case report and analysis under review was prepared by Department preservation staff. The Department has determined 2731-2735 Folsom Street meets the requirements for Article 10 eligibility as an individual landmark. The justification inclusion is outlined below under the Significance and Integrity sections of this case report.

SIGNIFICANCE

2731-35 Folsom Street is significant as a notable work of local master architect James Francis Dunn (1874-1921) and is a fine example of residential Beaux-Arts architecture. The building is clearly identifiable as a James Dunn building, especially with its intricately molded balcony topped by an elaborate wrought iron railing – a feature that Dunn frequently used in his apartment building designs. His other signature design preferences are also present, including: a rusticated ground floor, a tripartite composition, molded surrounds, exuberant surface ornamentation, and arched openings and that are also hallmarks of the Beaux-Arts style. In designing 2731-35 Folsom Street, Dunn combined formal compositional elements with playful decorative detailing.

The Community-Sponsored Landmark Designation Application fails to analyze the subject property for its potential significance of being located in an area developed as one of the Mission's early, prototypical residential neighborhoods, or street-car suburb. At the very least, discussion of the development of the Mission neighborhood should be included in the neighborhood development section of the Community-Sponsored Landmark Designation Application.

Staff recommends information from the South Mission Historic Resource Survey and Mission Context Statement on the development of the neighborhood be included in the application and the subject property analyzed for its potential significance of being located in an area developed as one of the Mission's early street-car suburbs.

INTEGRITY

The building was originally constructed in its current location in 1900. The building has not been moved and retains integrity of location. The building retains integrity of setting because the subject block remains primarily residential. The building retains integrity of feeling as it continues to express itself as a Beaux-Arts residence constructed in 1900, and it retains integrity of association as the majority of character-defining features linking the building to architect James Dunn have been retained. With its

intricately designed decorative details, the primary façade retains its original materials and evidence of workmanship.

The Community-Sponsored Landmark Designation Application states that the secondary facades of the subject property do not retain integrity because they have been altered, but does not offer a complete analysis for this conclusion, nor does the application include drawings from the recent remodel completed by the current owners that could be used for comparison of original and existing conditions. Based on Staff analysis and site visit, the subject property retains sufficient integrity including alterations to secondary elevations. Although the secondary elevations have been altered (likely the windows types and locations as well as siding have been altered), they still retain their original massing and form and are clad in a compatible style of simple-drop siding. Therefore the secondary elevations retain integrity.

Staff recommends that the integrity of secondary facades be analyzed and drawings from the recent remodel be included to compare original and existing conditions.

CHARACTER-DEFINING FEATURES

Whenever a building, site, object, or landscape is under consideration for Article 10 landmark designation, the Historic Preservation Commission is required to identify character-defining features of the property. This is done to enable owners and the public to understand which elements are considered most important to preserve the historical and architectural character of the proposed landmark.

The Community-Sponsored Landmark Designation Application lists the character-defining features on page 34. The Application limits the character-defining features to the primary (west) façade of the building and does not include secondary facades. As discussed above, secondary (north, south and east) elevations retain integrity; therefore features on secondary elevations should be included in the character-defining features. "Gold-leaf" and the metal stair railings are also listed as character-defining features in the Community-Sponsored Landmark Designation Application. However, both elements are contemporary features and are not character-defining.

Staff recommends the character-defining features include the massing, form and the style of simple-drop horizontal siding on the secondary elevations. Staff also recommends "gold leaf" and metal stair railings deleted from the character-defining features as these elements are contemporary features.

Based on staff analysis, the character-defining features should be revised as follows:

Character defining features include the form, massing, structure, architectural ornament and materials identified as:

- Three-story building with slightly pitched hip roof
- Asymmetrical primary façade
- Wood shiplap cladding
- Rusticated ground level cladding
- Location, size, and shape of fenestration openings
- Original wood-sash and wood-frame single-hung windows with ogee lugs
- Ground level openings with dentil and rope moldings and keystone cartouches

Case Number 2016-010894DES 2731-2735 Folsom Street

- Molded belt course with acanthus leaves and geometric details
- Wood stair to first story entries
- Partially glazed doors with transom windows; leaded stained glass window within entry vestibule
- Double-height engaged Corinthian columns; capitals with female masks
- Egg and dart molding above rounded bay transom windows
- Molded balcony with iron railing
- Elongated quatrefoil windows
- Entablature with projecting cornice, acanthus modillions, dentil course, ribbon of textured plaster with x-motifs pinned with florettes, and a thin rope molding
- Double-height rounded bay
- Domed turret above double-height rounded bay
- Form, massing and simple-drop style horizontal siding at secondary (north, south and east) elevations

BOUNDARIES OF THE LANDMARK SITE

Encompassing all of and limited to Lot 031 on the Assessor's Block 3640 on the east side of Folsom Street, between 23rd and 24th streets.

PLANNING DEPARTMENT RECOMMENDATION

Based on the Department's analysis, 2731-2735 Folsom Street meets the requirements for Article 10 eligibility as an individual landmark as it embodies the distinctive characteristics of a type, period, or method of construction, and represents the work of a master.

However, it is important to note that the subject property does not meet the Historic Preservation Commission's priorities for designation which are:

1. The designation of underrepresented Landmark property types including landscapes

The subject property is a multi-family residence designed in the Beaux-Arts style. Three nearby multi- family residences have been designated as Landmarks (#208 McCormick House located at 4040-4042 17th Street was constructed in 1902 in Queen Anne style; #191 Oakley Residence and Flats located at 200-202 Fair Oaks was constructed in 1886 in the Italianate style, and #206 Howard/26th Street Cottages located at 3274-3294 26th Street was constructed in 1905 in the Craftsman style), though none in the Beaux-Arts style. There are numerous single family residences designated as landmarks, four in the vicinity of the subject property.

- 2. The designation of buildings of Modern design The subject building is not a Modern style building.
- 3. The designation of buildings located in geographically underrepresented areas The subject property is not located in an area that is geographically underrepresented in landmark buildings. There are eight landmarks located in the Mission neighborhood: #245 The New Mission Theater located at 2550 Mission Street; #166, Trinity Presbyterian Church at 3261 23rd Street; #234 Mission Branch Library at 3359 24th Street; #74 Stone House located at 1348 South

7

Van Ness Avenue; #125 Havens Mansion & Carriage House located at 1381 South Van Ness Avenue; #206 Howard/26th Street Cottages located at 3274-3294 26th Street; #191 Oakley Residence and Flats located at 200-202 Fair Oaks Street; and #189 Frank G. Edwards House located at 1366 Guerrero Street.

4. The designation of properties with strong cultural or ethnic associations. The subject building does not appear to have any cultural or ethnic associations.

Although the subject property does not meet the Historic Preservation Commission's priorities for designation, it still meets the eligibility requirements for Article 10 designation as a notable work of local master architect James Francis Dunn and a fine example of residential Beaux-Arts architecture. As a Community-Sponsored and funded Landmark Designation Application, the Department recommends the Historic Preservation Commission initiate Article 10 Landmark designation for 2731-2735 Folsom Street

Under Article 10, The Historic Preservation Commission may recommend approval, disapproval or approval with modifications of the proposed initiation of 2731-2735 Folsom Street landmark designation. If the Historic Preservation Commission approves initiation, a second hearing will be held to consider whether or not to recommend the landmark designation to the Board of Supervisors. A copy of the motion of recommendation is then transmitted to the Board of Supervisors, which will hold a public hearing on the designation and may approve, modify or disapprove the designation (Section 1004.4). If the Historic Preservation Commission disapproves the proposed designation, such action shall be final, except upon the filing of a valid appeal to the Board of Supervisors within 30 days (Section 1004.5).

ATTACHMENTS

- A. Exhibits
- B. Draft Resolution initiating designation
- C. Draft Ordinance
- D. Landmark Designation Fact Sheet
- E. Historic Landmark Designation Application prepared by Page & Turnbull

SAN FRANCISCO PLANNING DEPARTMENT




SAN FRANCISCO PLANNING DEPARTMENT

Community-Sponsored Article 10 Landmark Designation Application

Staff Contact:

Reviewed By:

Shannon Ferguson – (415) 575-9074 shannon.ferguson@sfgov.org Timothy Frye – (415) 575-6822 tim.frye@sfgov.org



1650 Mission St. Suite 400 San Francisco, CA 94103-2479

Reception: 415.558.6378

Fax: 415.558.6409

Planning Information: **415.558.6377**

Historic Name:	Gaughran House
Address:	2731-2735 Folsom Street
Block/Lot:	3640/031
Zoning:	RH-2
Year Built:	1900
Architect:	James Francis Dunn
Applicant:	Sean Lundy & Carol Wai, Property Owners
Prior Historic	The building was documented in South Mission Historic Resources Survey and
Studies: given a survey rating of "3CS" or appears eligible for the California R	
	individual property through survey evaluation. The 1976 Survey gave the building
	a survey rating of 4 out of 5 for its architecture.
Prior HPC Actions:	None

www.sfplanning.org

March 15, 2017; Revised July 19, 2017

 Significance Criteria
 Events: Associated with events that have made a significant contribution to the broad patterns of our history

 Architecture:
 Embodies the distinctive characteristics of a type, period, or method of construction, and represents the work of a master.

 Statement of
 2731-2735 Folsom Street is significant for its association with the development of the Mission District as a streetcar suburb, as a notable work of local master architect James Francis Dunn (1874-1921), and as a fine example of residential Beaux-Arts architecture.

 The following is excernted from the Community-Sponsored Article 10 Landmark

The following is excerpted from the Community-Sponsored Article 10 Landmark Designation Application:

<u>Events</u>

The construction, architectural design, and location of the subject building are directly associated with transit developments that occurred in the latter half of the nineteenth century. The period of 1864-1906, often termed the "Gilded Age," was one of the most significant periods of population growth and development in the Mission District. Installation of mass transit lines (and the expansion of city utilities) enabled the Mission District to become San Francisco's first southerly "streetcar suburb." Streetcar lines initially began as horse-car routes that ran from downtown down Valencia, Mission, Howard and Folsom streets. From 1865 to 1883, extensive and reliable streetcar service of the Mission District was established on major north-south routes, including Folsom Street. The improved mass transit system transported neighborhood residents to and from downtown work places and shopping areas.

Naturally, the lots in close proximity to the streetcar routes were developed to take advantage of the convenience of transit. 2731-35 Folsom Street is a reflection of the mixed, primarily middle-class socioeconomic identity of the Mission District prior to the 1906 earthquake and fires. The building was constructed as a multi-unit flat, rather than a single-family residence. The building's location provided direct proximity to the Folsom Street streetcar line, which began as a horse-car route and transitioned to electrified streetcars in the 1890s, not long before the building at 2731-35 Folsom Street was constructed in 1900.

Architecture

James Dunn (1874-1921) was a self-taught architect, having studied building and design journals. He is known to have travelled the U.S., and it is likely that he visited France as well. By 1897, he partnered with Albert Schroepfer and had a San Francisco office at 3rd and Market streets. Dunn actively designed residential and some commercial buildings from 1897 to 1921 – first as part of his partnership with Albert Schroepfer, then independently, and finally with Daniel Kearns. Dunn was a member of the San Francisco Chapter of the AIA and belonged to the Union League Club. The Architect and Engineer journal ran several pieces by or about Dunn, including his lead piece, "Apartment

SAN FRANCISCO PLANNING DEPARTMENT

March 15, 2017; Revised July 19, 2017

Houses" in a special September 1919 apartment house issue, and his April 1919 article, "Poor Designing One Reason for Apathy in Apartment House Building." James Dunn is considered a master architect in San Francisco due to the number of commissions completed and their respective degrees of architectural excellence. Dunn is best is known as a designer of multi-unit residential buildings in the Beaux-Arts style. His designs often featured curved balconies and bay windows, delicate ironwork, and exuberant ornamentation, including animal and human faces. Decorative details like cartouches and shields are common. Dunn used eagles or phoenixes to support balconies and cornices. Many of his buildings have a broad, heavily ornamented cornice and a rusticated first story topped with a belt course, defining the ground level from the upper, full-living levels. Although Dunn often designed his buildings with Beaux-Arts influences, he also experimented with Art Nouveau, Mission Revival, Moorish, Classical Revival, French Renaissance, and Baroque styles. The Alhambra Apartments at 860 Geary Street (1913) have been illustrated and reproduced in architectural journals. Located at the edge of the Tenderloin, the building features a dome, scalloped Moorish windows, and multicolored tile columns. The Chambord Apartments (1922) sit atop Nob Hill at 1298 Sacramento Street. "Few San Francisco apartment houses would have been as at home in Paris as the Chambord," architectural historian Michael Corbett wrote about Dunn's most famous apartment house. Dunn died before this final building was completed. His former partner, Schroepfer, finished the 11-story Chambord. In the early 1980s, the building was restored using Dunn's original scheme, emulating details from other Dunn buildings. The Chambord Apartments building is San Francisco Landmark #106. The building is clearly identifiable as a James Dunn building, especially with its intricately molded balcony topped by an elaborate wrought iron railing - a feature that Dunn frequently used in his apartment building designs. His other signature design preferences are also present, including: a rusticated ground floor, a tripartite composition, molded surrounds, exuberant surface ornamentation, and arched openings. He combines formal compositional elements with playful decorative detailing, such as his use of women's faces. Beaux-Arts is a style that became popular in San Francisco around the turn of the twentieth century. In San Francisco, as in other cities in the United States, the classical design and planning principles of the Ecole des Beaux-Arts were translated into architecture and city planning through the City Beautiful Movement.

The World's Columbia Exposition, held in Chicago in 1893, popularized Beaux-Arts Classicism across the United States. Also known as the "White

City," the Exposition was an early example of Beaux-Arts planning and architecture in the United States that impacted the course of planning and design during the decade before and after the turn-of-the-twentieth-century. The influence of the Beaux-Arts planning and design principles exhibited in Chicago began to manifest itself in the architecture of San Francisco that same decade. According to Splendid Survivors, "During the rest of the 1890s, although little building actually occurred in downtown San Francisco, the City of Paris, the Ferry Building, the Emporium, and the Call Building all ... promoted the image of the City Beautiful." After the 1906 earthquake and fires, the City of San Francisco was poised for reconstruction. By this time, many Beaux-Arts-trained architects were already practicing in the city. It was the designs created by these architects that helped shape the new character of San Francisco (moving away from the Victorian-era architectural styles). Increasingly, architects incorporated Beaux-Arts features such as paired columns, surface ornamentation, elaborate decorative detailing, and rusticated ground levels into their designs. In 1915, San Francisco held its own exposition - the Panama-Pacific International Exposition (PPIE) - modeled on Chicago's exposition held 22 years earlier. The PPIE showcased visionary Beaux-Arts buildings designed by local and nationally-known architects that were constructed out of temporary, lightweight materials. At the same time, the San Francisco Civic Center was planned as a monumental City Beautiful core, classically detailed and symmetrically ordered. By the outbreak of the First World War, San Francisco had a Beaux-Arts Civic Center planned in accordance with the precepts of the City Beautiful Movement. After the PPIE, construction in San Francisco slowed down due to WWII, and by the early 1920s, Beaux-Arts Classicism had begun to transition into the Moderne. The elements that lend 2731-2735 Folsom Street its Beaux-Arts character include decorative shields, cartouches, Corinthian engaged columns, and a rusticated first story. The engaged column capitals creatively feature women's faces. The molded surrounds of the third story windows are intricately designed (the northern vertically oriented quatrefoil window includes a human form). The heavy entablature consists of multiple layers of detailed ornamentation, including a dentil course. The cornice's modillions are pressed with an organic floral pattern. The primary façade also features arched openings and clearly defined levels – both characteristics in keeping with the Beaux-Arts style. Although the first story is not masonry, rusticated stone is mimicked by using stucco to heavily exaggerate the joints. The first story, with its stucco rustication and molded belt course, is clearly distinguished from the second and third stories.

SAN FRANCISCO PLANNING DEPARTMENT

March 15, 2017; Revised July 19, 2017


Article 10 Landmark Designation Application 2731-2735 Folsom Street

Character-Defining	Character defining features include the form, massing, structure, architectural
Features	ornament and materials identified as:
•	 Three-story building with slightly pitched hip roof Asymmetrical primary façade
×	Wood shiplap cladding
	Rusticated ground level cladding
	 Location, size, and shape of fenestration openings
	 Original wood-sash and wood-frame single-hung windows with ogee lugs
	 Ground level openings with dentil and rope moldings and keystone cartouches
	Molded belt course with acanthus leaves and geometric details.
	Wood stair to first story entries
	• Partially glazed doors with transom windows; leaded stained glass window within entry vestibule
	 Double-height engaged Corinthian columns; capitals with female masks Egg and dart molding above turret transom windows
	 Molded balcony with iron railing
	 Elongated quatrefoil windows
	Entablature with projecting cornice, acanthus modillions, dentil course,
	ribbon of textured plaster with x-motifs pinned with florettes, and a thin rope molding
	Double-height rounded bay
	 Domed turret above double-height rounded bay
	• Form, massing and simple-drop style horizontal siding at secondary
•	(north, south and east) elevations

2297

Article 10 Landmark Designation Application 2731-2735 Folsom Street

Additional Photos



Detail of primary (west) façade




Detail of entry to upper floors

SAN FRANCISCO PLANNING DEPARTMENT


Article 10 Landmark Designation Application 2731-2735 Folsom Street



Detail of rounded bay



Detail of rusticated base

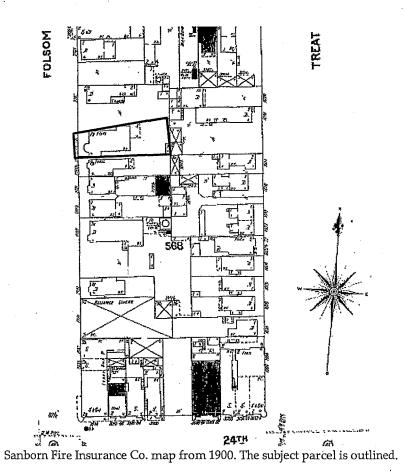


North elevation



East (rear) elevation

SAN FRANCISCO PLANNING DEPARTMENT





Aerial view with subject property outlined. Source: Google

SAN FRANCISCO PLANNING DEPARTMENT



SAN FRANCISCO PLANNING DEPARTMENT

Planning Department 1650 Mission Street Suite 400 San Francisco, CA 94103-9425

T: 415.558.6378 F: 415.558.6409

APPLICATION FOR

Historic Landmark Designation

Landmark designation is authorized by Section 1004 of the San Francisco Planning Code. The designation process includes a review of the Landmark Designation Application by the Planning Department and the Historic Preservation Commission. Final approval is made by the San Francisco Board of Supervisors.

PRESERVING SAN FRANCISCO HISTORY

Since 1967, San Francisco's Historic Preservation Program has helped preserve important facets of the city's history. The list of designated city landmarks and landmark districts includes iconic architectural masterpieces, monuments to historic events, and places associated with cultural and social movements that have defined our city. However, there are still many more untold stories to celebrate through landmark designation.

PROPERTIES ELIGIBILE FOR LANDMARK DESIGNATION

Most San Francisco landmarks are buildings. But a landmark can also be a structure, site, feature or area of special historical, architectural or aesthetic interest. Collections of properties can also be designated as landmark districts.

Landmarks can be significant for a variety of reasons. The criteria are based on those used by the National Register of Historic Places. They include:

- Properties significant for their association with historic events, including the city's social and cultural history
- Properties significant for their association with a person or group important to the history of the city, state or country
- Properties significant for their architecture or design
- Properties that are valued as visual landmarks, or that have special character or meaning to the city and its residents
- Collections of properties or features that are linked by history, plan, aesthetics or physical development.

INCENTIVES FOR LANDMARK DESIGNATION

Landmark designation recognizes the property as a significant element of San Francisco history. There are also various incentives, including the following:

- Eligibility for the Mills Act program, which can result in property tax reduction
- Eligibility to use the California Historical Building Code
- Eligibility for land use incentives under the San Francisco Planning Code

1

• Eligibility to display a plaque regarding the building's landmark status

HOW TO APPLY TO DESIGNATE A LANDMARK

Any member of the public may nominate a property for landmark designation. The application must contain supporting historic, architectural and/or cultural documentation. More information about the Planning Department's Historic Preservation program can also be found here: http://www.sf-planning.org/index.aspx?page=1825

THE LANDMARK DESIGNATION PROCESS

The landmark designation process is a multi-step process. This includes the following:

- 1. Set a preliminary application review meeting with Planning Department Preservation staff. The meeting will focus on reviewing the draft designation application. Preservation staff can provide advice for improving the application, including any additional research which may be needed.
- Submit the completed final application for review. Once it is determined to be complete, Preservation staff will place the application on the agenda for a Historic Preservation Commission (HPC) hearing.
- During the hearing, the HPC will hear public testimony and determine if the property meets the criteria for landmark designation. If so, the Commission will vote to initiate landmark designation and schedule a follow-up hearing.
- If the landmark designation is for a district, the Planning Commission will provide its review and comment on the proposed designation prior to the HPC making a final recommendation to the Board of Supervisors.
- 5. At the second hearing, the HPC will hear public testimony and vote on whether to recommend landmark designation to the Board of Supervisors.
- 6. An HPC recommendation supporting landmark designation will be forwarded to the Board of Supervisors and will be heard by its Land Use and Economic Development Committee. This is a public hearing where the owner(s) and members of the public can offer testimony.
- 7. The Land Use and Economic Development Committee will forward its recommendation on the designation to the full Board of Supervisors for a first reading. The Board of Supervisors will vote on the designation. A majority of Supervisors must vote in favor of the landmark designation for it to be approved. This is a public hearing, although no public testimony will be heard.
- 8. At a following Board of Supervisors hearing the proposed designation will have a second reading. This is a public hearing, although no public testimony will be heard. If the majority of Supervisors remain in favor of the landmark designation, the designating ordinance is sent to the Mayor for final signature.

	1					1
REPORT PRODUCTION		HEAR	INGS & ENGA	GEMENT	•	CLOSURE
	estates [1.1.5 PR	$1 \le 1 \le 1$	a shi shi	$1.1 \pm 1.2 \pm 1.2$	
landmark ca Report rep	OUTREACH	HPC HPC 1 2	bos bos Submit ințro	Land Use	BOS BOS MAYOI	r Notify Media

COMPLETING THE APPLICATION

Please fill out all of the sections of the application. Use the checklist at the end of this application to ensure that all required materials are included. If more space is needed, please feel free to attach additional sheets as necessary. If you are unsure how to answer any of the questions, please contact Planning Department preservation staff.

Please submit the completed application to: San Francisco Planning Department Attn: Landmark Designation Application 1650 Mission Street, Suite 400 San Francisco, CA 94103-9425

Historic Landmark Designation Application

1. Current Owner / Applicant Information	Date: August 2016
PROPERTY OWNER'S NAME:	
Sean Lundy and Carol Wai	
PROPERTY OWNER'S ADDRESS:	TELEPHONE:
2731-35 Folsom Street	
San Francisco, CA 94110	EMAIL:
	sean.lundy@gmail.com

APPLICANT'S NAME:	
	SAME AS ABOVE
APPLICANT'S ADDRESS:	TELEPHONE:
	EMAIL
	· · · · · ·

• · · · ·	SAME AS ABOVE	•
ADDRESS:	TELEPHONE:	
	EMAIL:	
•		

2. Location of the Proposed Landmark

STREET ADDRESS OF PROJECT:	ZIP CODE:
2731-35 Folsom Street	94110
CROSS STREETS:	
23rd Street (north) and 24th Street (south)	

ASSESSORS BLOCK/LOT:	LOT DIMENSIONS:	LOT AREA (SQ FT):	ZONING DISTRICT:	HEIGHT/BULK DISTRICT:	•
3640-031	60x122x49x123	4,974	RH-2	40-x	
		· · ·			

OTHER ADDRESS / HISTORIC ADDRESS: (if applicable)	ZIP CODE:	

3. Property Information

HISTORIC NAME OF PROPERTY (IF APPLICABLE)	DATE OF CO	NSTRUCTION:		SOURCE FOR DATE OF CONSTRUCTION: Sanborn Fire Insurance Co. map
ARCHITECT OR BUILDER:	·	ARCHITECTURAL STYLE	•	
James Dunn		Beaux-Arts		
SOURCE OF INFORMATION FOR ARCHITECT OR BUILDER		HISTORIC USE	PRESENT	USE
The California Architect and Building News (vol XX r	no 9) Sept.20, 1899	Residential	Resid	dential
	SURVEY NAME: 1. 1976 DCP Survey	2. South Mission Historic Resource Survey	SURVEY F	

4. Statement of Significance

The proposed landmark is significant for the following reason(s). Please check all that apply:

It is associated with significant events or patterns, or reflects important aspects of social or cultural history

D It is associated with a person or persons important to our history

It is significant for its architecture or design, or is a notable work of a master builder, designer or architect

D It is valued as a visual landmark, or has special character or meaning to the city and its residents

It contains archaeological deposits that have the potential to yield important information about history or prehistory

Please summarize why the property or district should be designated a San Francisco Landmark. Whenever possible, include footnotes or a list of references that support the statement of significance. Copies of historic photographs, articles or other sources that directly relate to the property should also be attached.

2731-35 Folsom Street is significant for its architecture as a notable work of James Dunn and as an excellent example of residential Beaux-Arts architecture.

Please see Continuation Report.

5. Property / Architecture Description

Please provide a detailed description of the exterior of the building and any associated buildings on the property. This includes the building's shape, number of stories, architectural style and materials. For example, is the building clad with wood, brick or stucco? What materials are the windows and exterior doors made of? Please be sure to include descriptions of the non-publicly visible portions of the building. Attach photographs of the property, including the rear facade.

2731-35 Folsom Street is located on the east side of Folsom Street between 23rd and 24th streets. The detached residence faces Folsom Street; to the south is 2737 Folsom Street, to the north is 2721 Folsom Street, and to the east is1030 Treat Avenue.

Please see Continuation Report.

6. Neighborhood or District Description

Please provide a narrative describing the buildings both adjacent to, and across the street from, the subject property. This includes describing their architectural styles, number of stories, exterior materials (e.g., wood or stucco cladding) and landscape features, if any. Attach representative photographs.

If the application is for a landmark district, please provide similar information describing the architectural character of the district. Also be sure to include a map outlining the boundaries of the district, as well as a list of all properties including their addresses, block and lot numbers, and dates of construction. This information may be gathered using the San Francisco Property Information Map, available here: <u>http://ec2-50-17-237-182.compute-1.amazonaws.com/PIM/</u>

According to the San Francisco Property Information Map, 2731-35 Folsom Street is located within the Mission. The subject property sits in the southern portion of the neighborhood.

Please see Continuation Report.

7. Building Permits and History of Alterations

Please list all building permits from the date of construction to present. Be sure to include any alterations or additions to the building. These include changes such as window replacement, construction of a new garage, or installation of roof dormers. Also attach photocopies of building permits. Copies of building permits are available from the Department of Building Inspection, 1660 Mission Street, 4th Floor (http://sfdbi.org/record-request-form).

**Note: Do not complete this section if the application is for a landmark district

PERMIT:	DATE:	
1.		Please see Continuation Report.
2.		
3.		
4.		
5.		
6.		
7.		
8.		

Please describe any additional alterations that are not included in this table. For example, have any obvious changes been made to the property for which no building permit record is available?

Please see Continuation Report.

8. Ownership History Table

Please list all owners of the property from the date of construction to present. Building ownership may be researched at the San Francisco Assessor-Recorder's Office, located at City Hall, Room 190.

*Note: Do not complete this section if the application is for a landmark district

OWNER: DATES (FROM - TO):	NAME(S):	OCCUPATION:
	Please see Continuation Report.	
2.		
3.		
4.		
5.		
6.		
7.	·	
8		

If the property is significant for its association with a person important to history, please be sure to expand on this information in Section 9.

9. Occupant History Table

Please list occupants of the property (if different from the owners) from the date of construction to present. It is not necessary to list the occupants for each year. A sample of every five to seven years (e.g, 1910, 1917, 1923, etc.) is sufficient. For multi-unit buildings, please use a representative sampling of occupants. A chronological list of San Francisco city directories from 1850 – 1982 is available online. Choosing the "IA" link will take you to a scan of the original document: http://www.sfgenealogy.com/sf/sfdatadir.htm

Beginning with the year 1953, a "reverse directory" is available at the back of each volume, allowing you to look up a specific address to see the occupants.

*Note: Do not complete this section if the application is for a landmark district

OCCUP: DATES (FR	ЭМ ТО)!	NAME(S);	<u></u>		OCCUPATION:	
1.		Plea	se see Continuation Re	port.		
2.						
3.						
4.						
5.						
6.						
7.	· · · · · · · · · · · · · · · · · · ·					
8.						

If the property is significant for having been used by an occupant, group or tenant important to history, please expand on this information below.

2731-35 Folsom Street is not significant for an association with a person important to history. The building is also not significant for having been used by an occupant, group, or tenant important to history. Please see Continuation Report for individual occupancy tables for 2731, 2733, and 2735 Folsom Street.

10. Public Information Release

Please read the following statements and check each to indicate that you agree with the statement. Then sign below in the space provided.

- I understand that submitted documents will become public records under the California Public Records Act, and that these documents will be made available upon request to members of the public for inspection and copying.
- I acknowledge that all photographs and images submitted as part of the application may be used by the City without compensation.

Date:

Signature:

Submittal Checklist

Use the checklist below to ensure that all required materials are included with your application.

	CKLIST:				
		Photographs of subject property, including the front, rear and visible side facades			
	J	Description of the subject property (Section 5)			
	V	Neighborhood description (Section 6) with photos of adjacent properties and properties across the street			
		Building permit history (Section 7), with copies of all permits			
ан тала Т	V	Ownership history (Section 8)			
		Occupant history (Section 9)			
	I	Historic photographs, if available			
		Original building drawings, if available			
		Other documentation related to the history of the property, such as newspaper articles or other references			

2731-35 Folsom Street San Francisco, California

TABLE OF CONTENTS

INTRODUCTION	1
I. ARCHITECTURAL DESCRIPTION	2
2731-35 FOLSOM STREET	2
SURROUNDING NEIGHBORHOOD	15
II. THE MISSION DISTRICT- NINETEENTH CENTURY & STREETCAR NEIGHBORHOOD DEVELOPMENT	18
III. 2731-35 FOLSOM STREET DEVELOPMENT HISTORY	20
SITE DEVELOPMENT	
CONSTRUCTION CHRONOLOGY	26
IV. OWNERSHIP HISTORY TABLE	28
V. OCCUPANT HISTORY TABLE	29
VI. MASTER ARCHITECT: JAMES FRANCIS DUNN (1874-1921)	30
VII. ARCHITECTURE: BEAUX-ARTS STYLE	33
VIII. DESIGNATION CRITERIA	34
IX. STATEMENT OF SIGNIFICANCE	34
X. PERIOD OF SIGNIFICANCE	35
XI. INTEGRITY	36
XII. BOUNDARIES OF LANDMARK SITE	36
XIII. CHARACTER-DEFINING FEATURES	36
XIV. PROPERTY INFORMATION	37
XV. REFERENCES CITED	37
PUBLISHED WORKS	
PUBLIC RECORDS	
INTERNET SOURCES (accessed July 2016)	
XVI. APPENDIX	38
BUILDING PERMIT APPLICATIONS	38

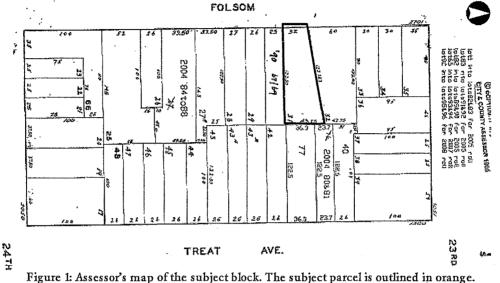
May 30, 2017

Page & Turnbull, Inc.

2731-35 Folsom Street San Francisco, California

INTRODUCTION

This Historic Landmark Designation Continuation Report has been prepared at the request of Sean Lundy and Carol Wai for 2731-35 Folsom Street (APN 3640/031) in San Francisco's Mission neighborhood. The multi-family residence was designed in 1899 and completed in 1900 by master architect James Dunn for James Gaughran, the original owner.



Source: San Francisco Assessor's Office. Edited by Page & Turnbull.

This report follows the outline provided by the San Francisco Planning Department for Historic Landmark Designation. Page & Turnbull prepared this report using research collected at various local repositories, including the San Francisco Department of Building Inspection, the San Francisco Assessor's Office, and the San Francisco Public Library History Center. All photographs in this report were taken by Page & Turnbull in July 2016 unless otherwise noted.

The subject property is not currently listed on the National Register of Historic Places or the California Register of Historical Resources, nor is it listed in the California Historical Resources Information System (CHRIS) database. 2731-35 Folsom Street <u>is</u> included in the 1976 Department of City Planning Architectural Quality Survey (1976 DCP Survey) with a rating of "4". The survey looked at the entire City and County of San Francisco to identify and rate architecturally significant buildings and structures on a scale of "-2" (detrimental) to "+5" (extraordinary). No research was performed and the potential historical significance of a resource was not considered when a rating was assigned.¹

The subject property was documented as part of the South Mission Historic Resource Survey and given a survey rating of "3CS" meaning the property appears eligible for the California Register as an individual property through survey evaluation.² The South Mission Survey included the documentation and assessment of nearly 3,800 individual buildings in the area bounded approximately by 20th Street to the north, Cesar Chavez Street to the south, Potrero Avenue to the east, and Guerrero Street to the west.

¹ The 1976 DCP Survey has not been officially recognized by the San Francisco Planning Department as a valid local register of historic resources for the purposes of the California Environmental Quality Act (CEQA).

² The survey was adopted by the San Francisco Historic Preservation Commission on November 17, 2011.

I. ARCHITECTURAL DESCRIPTION

2731-35 FOLSOM STREET

2731-35 Folsom Street is located on the east side of Folsom Street between the intersections with 23rd and 24th streets (Figures 1 and 2). The detached residence faces Folsom Street; to the south is 2737-41 Folsom Street and to the north is 2721 Folsom Street.³ The subject property features a shallow, concrete paved area at the front (west), which is contained by a contemporary iron fence. The wood-frame building sits on a flat parcel; the foundation is not visible. The low-pitched hip roof is composite-shingle-clad. The primary façade features a parapet and the southern half of the rear façade features an open gable. The three-story, multi-family residence is best described as Beaux-Arts in style, with a stucco-clad rusticated first story (ground level) and exuberant ornamentation. The building features a domed turret, an iron balconette, elaborate entablature, and Corinthian engaged columns. These elements are limited to the wood-shiplap-clad primary façade; the north, east, and south façades are not ornamented. Unlike the original wood windows on the primary façade, the secondary façades feature replacement vinyl windows set within wood casings. The secondary façades are all clad in replacement simple-drop composite wood siding.



Figure 1: 2731-35 Folsom Street marked by an orange star. Source: Google Maps, 2016. Edited by Page & Turnbull.




Figure 2: 2731-35 Folsom Street outlined in orange. Source: Google Maps, 2016. Edited by Page & Turnbull.

2

³ The building at 2721 Folsom Street is located at the far northern edge of its lot. This has created a large open area that separates 2721 Folsom Street and 2731-35 Folsom Street.

Primary (West) Façade

The Beaux-Arts features of 2731-35 Folsom Street are limited to the primary façade (Figure 3 and Figure 4). The building's first story at ground level includes the primary entry to Unit 2735, which is recessed within an arched opening topped with a keystone cartouche. The partially glazed wood door is set within a dentil molded wood frame (Figure 5). North (left) of the Unit 2735 entry, beneath the exterior stairs to the second level, is a one-over-one single-hung wood sash arched window with ogee lugs. The window, similar to other windows on the first story of the primary façade, is deeply recessed within a wood dentil and rope molded frame with a stepped sill. South (right) of the Unit 2735 entry is the ground level of the three-story rounded bay. Three windows are set into the rounded bay base; the north and central windows are topped with a keystone cartouche (Figures 6 and 7). South of the bay is an arched pass-through that provides access to the south façade and backyard. The corridor is blocked by a contemporary metal security gate (Figure 8). The rustication of the stucco first story (ground level) distinguishes it from the second and third stories. A molded belt course with acanthus leaves and geometric details serves to further define and visually separate the ground and upper levels.




Figure 3: Primary (west) façade of 2731-35 Folsom Street.

3

2731-35 Folsom Street San Francisco, California




Figure 4: Ground level of primary façade.




Figure 5: Entry to Unit 2735.

Figure 6: Ground level rounded bay base.

2731-35 Folsom Street San Francisco, California




Figure 7: Central window of rounded bay base.

Figure 8: Security gate leading to south façade and backyard.

A staircase located at the north side of the primary façade provides access to a second story landing. The staircase consists of wood steps and a double-sided metal railing. The stair landing leads to two partially glazed wood doors sheltered within an arched entry area, flanked by two-story Corinthian engaged columns. The doors are topped with individual transoms labeled with unit numbers 2731 and 2733 (Figures 9 and 10). To the south of the doors is a fixed leaded stained glass window with a ribbon motif (Figure 11). The entry area features carved wood moldings and dentil trim. To the south of the entry area is the rounded bay (Figure 12). At the second story, double height Corinthian engaged columns separate three wood windows that wrap around the rounded bay body. Each window consists of one fixed curved glass pane topped with a fixed leaded stained glass transom, each set within an elaborately molded surround (Figure 13). They are topped with an ornate entablature that contains egg and dart molding.

2731-35 Folsom Street San Francisco, California



Figure 9: Exterior stairs leading to second story.



Figure 10: Recessed entry area to Units 2731 and 2733.




Figure 11: Fixed leaded stained glass window within entry area.

2731-35 Folsom Street San Francisco, California



Figure 12: Double height Corinthian engaged columns.

Figure 13: Second story rounded bay window with transom.

A molded balcony with an iron railing sits above the entry area between the second and third stories (Figures 14 and 15). A third story one-over-one single-hung wood casement window with ogee lugs sits above the (inaccessible) balcony. Two Corinthian engaged columns continue upwards from the second story and flank the balcony and window (Figure 16). The Corinthian capitals feature female masks. Mid façade of the third story is an elongated quatrefoil window set within a stretched surround (Figure 17). The fixed pane of the wood window is a narrow oval; however, the molded surround outlines a vertically elongated quatrefoil shape. To the south of the window, the rounded bay continues to ascend towards the building's entablature. Three one-over-one single-hung curved glass windows with ogee lugs wrap around the bay body (Figure 18). To the south of the bay is a second fixed quatrefoil window with a less fanciful surround.

2731-35 Folsom Street San Francisco, California



Figure 14: Molded balcony with flanking engaged columns.




Figure 15: Balcony detail.



Figure 16: North side of primary façade.




Figure 17: Vertically elongated quatrefoil surround with oval pane (north of bay).

2731-35 Folsom Street San Francisco, California




Figure 18: Bay flanked by oval windows in elongated quatrefoil surrounds (south window has a simpler surround).

The building's ornate entablature on the primary façade features various Beaux-Arts details. The projecting cornice protrudes in a half circle to accommodate the bay. A molded edge shields modillions carved to resemble acanthus leaves (Figure 19). Below the eave, in the frieze, runs a dentil course set above a ribbon of textured plaster with evenly spaced X-motifs pinned with florettes. The architrave is smooth with a thin gold-painted rope molding (Figure 20). The rounded bay on the primary façade is topped with a composite-shingle-clad turret dome (not visible from the street due to trees blocking visibility). The dome is visible from a 3-D Google maps view (Figure 21).

2731-35 Folsom Street San Francisco, California




Figure 19: Entablature detail.




Figure 20: Entablature detail.




Figure 21: Aerial photograph from Google Maps, 2016.

South Façade

The south façade faces the neighboring building at 2737-41 Folsom Street; a wood fence wall in a contemporary style separates the lots. A shed-roofed projection at the western portion of the building juts south from the main building mass to create a passageway to the backyard (Figure 22). The first story (ground level) of the south façade consists of two paired casement windows, a casement window, and one partial height casement window (Figure 23). The second story consists of one east-facing casement window on the projection and three south-facing casement windows (two of which are paired). The third story consists of one east-facing casement window on the projection, four south-facing casement windows (two of which are paired), and one south-facing partial-height casement window. Air vents are placed intermittently (Figure 24).




Figure 22: South façade with projection and passageway, view facing west.



Figure 23: First story fenestration of south façade, facing east.

11




Figure 24: Second and third story fenestration of south façade.

Rear (East) Façade

The rear façade faces the backyard (discussed in the Landscape section below). The three-story façade can be divided into a south (left) side and a north (right) side. The south side sits under a gable, while the north side projects beyond the south and has a flat roof without an attic space (Figure 25). The doors of the south façade are wood.

The south side's first story (ground level) features a glazed full-height fixed window and outward swinging paired doors (Figure 26). North of the doors is a concrete passageway set underneath a three-story wood exterior staircase (Figure 27). The passageway leads to a fully glazed door set at the juncture of the south and north sides. The passageway also wraps around to a wood door that opens into a storage space set underneath the exterior stairs (Figure 28). The second story of the south façade consists of three paired casement windows and a fully glazed door (Figure 29). The third story includes a partial height awning window, two full-height windows, and two fully glazed doors (Figure 30).




Figure 25: Rear (east) façade with south (left) and north (right) sides.




Figure 26: South side ground level entry, passageway and storage area underneath exterior

Historic Landmark Designation Continuation Report



Figure 27: Exterior three-story stairs.




Figure 28: Storage door and south façade access door.



Figure 29: South side fenestration.


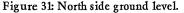


Figure 30: South side fenestration.

2731-35 Folsom Street San Francisco, California

The north side of the rear façade projects beyond the south side and thus has a south-facing portion. This south-facing portion consists of full composite siding on the first story, a fully glazed door and a large casement window on the second story, and two paired casement windows on the third story. The east-facing portion features fully glazed paired doors and a full height window on the first story (Figure 31). The second story features three paired casement windows. The third story features two unaligned windows (one rectangular casement window and one square awning window) (Figure 32).








Figure 32: North side fenestration.

North Façade

The north façade faces the open space between the subject property and the building at 2721 Folsom Street. There are three planes, which all have different rooflines; the east (left) plane has a raised section, the central plane has a shed roof, and the west (right) plane is a low-pitched hipped roof. The central projecting plane features a west-facing fully glazed door (first story) and two west-facing casement windows (one at the second story, one at third story) (Figure 33). The west plane of the north façade features one fully glazed north-facing door (ground level) and four north-facing casement windows (two unaligned at the second story, two at the third story) (Figure 34).⁴

⁴ First story doors were not able to be closely examined due to access limitations.

2731-35 Folsom Street San Francisco, California





Figure 33: North façade.



SURROUNDING NEIGHBORHOOD

The subject property sits in the southern central portion of the Mission District (Figure 35).

2731-35 Folsom Street San Francisco, California

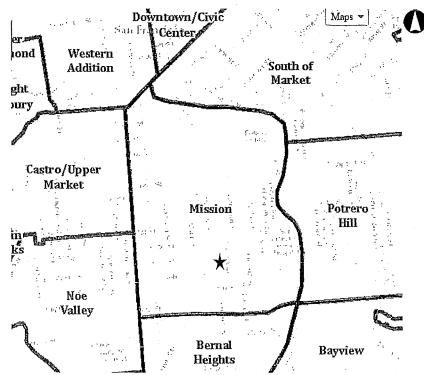


Figure 35: Map of the Mission neighborhood boundary. Subject property marked by an orange star. Source: San Francisco Property Information Map, 2016. Edited by Page & Turnbull.

The 2000 block of Folsom Street is residential, consisting of single-family houses and apartment buildings. Nearby, 24th Street is a commercial corridor of the neighborhood. Building heights in the area surrounding the subject property range from one to three stories, and are typically rectangular in shape. Many include angled or boxed bay windows. Buildings constructed before 1920 are clad with wood, while those constructed later are clad with stucco.

To the north of 2731-35 Folsom Street is 2721 Folsom Street (Figure 36). The building is located on a quadrilateral lot with 60 feet of frontage on the east side of Folsom Street, between 23rd and 24th streets. Built circa 1870, 2721 Folsom Street is a two-story, wood-frame single-family residence designed in the Italianate style. The west-facing rectangular-plan building, clad in wood siding, is capped with a flat roof. The foundation is not visible. Typical fenestration consists of double-hung vinyl-sash windows. Entrances include recessed, partially-glazed double wood doors with a fanlight. The primary entry includes a recessed paneled porch accessed through a triangular-pediment portico supported by fluted Corinthian-order columns. Architectural features include arched molded surrounds, bracketed hoods, and triangular pediments at the windows; and a paneled frieze, dentils, and a cornice at the roofline. Site features include an ornamental metal fence atop a low stucco-clad wall, as well as a landscaped garden.

To the south of 2731-35 Folsom Street is 2737-41 Folsom Street, built ca. 1865 (Figure 37). This multi-family residence is rectangular-plan, clad in vinyl siding with a formstone ground level. A door sits at ground level and an exterior stair provides access to two second story doors.

2731-35 Folsom Street San Francisco, California




Figure 36: 2721 Folsom Street, looking northeast. Source: Page & Turnbull DPR Form, 2008.




Figure 37: 2737-41 Folsom Street, looking southeast. Source: Google Maps, 2016.

To the west of 2731-35 Folsom Street are 2732 and 2728 Folsom Street (Figure 38). The buildings are located just across the street from the subject property. 2732 Folsom Street, built in 1886, is a one-story, wood frame, single-family residence designed in the Italianate style. The building is rectangular in plan and clad in channel-drop wood siding. Typical fenestration consists of double-hung wood-sash windows with colonettes and paneling, some set within an angled bay. Entrances include a flush wood door with a bracketed hood, recessed and accessed by a flight of wood stairs. 2728 Folsom Street was built ca. 1900. Similarly rectangular-plan and clad in wood shiplap siding, 2728 Folsom Street is a one-story, wood frame, single-family residence designed in the Queen Anne style. It is capped with a gabled roof.



Figure 38: 2732 and 2728 Folsom Street. Source: Google Maps, 2016.

. 17

II. THE MISSION DISTRICT- NINETEENTH CENTURY & STREETCAR NEIGHBORHOOD DEVELOPMENT

In 1776, Father Francisco Palou founded Mission Dolores, which still stands at the southwest corner of Dolores and Sixteenth streets. After the Mexican government secularized the California missions in 1833, what is now the Mission District passed into the hands of several prominent Californio families. California was incorporated into the United States with the Treaty of Guadalupe Hidalgo in 1848. For almost a decade after statehood, what is now the Mission District remained a rural area outside jurisdiction of the city of San Francisco. In 1850, a financier named Charles L. Wilson constructed a plank toll road along the current route of Mission Street between downtown and Sixteenth Street. The toll road provided the first reliable route from the Mexican/American settlement at Yerba Buena Cove to the patchwork settlement that had grown up around Mission Dolores.

Soon after the completion of the plank road San Francisco annexed the land now comprising the Mission District as part of the Consolidation Act of 1856. Steadily improving transportation during the second half of the nineteenth century allowed better access to the area. The largely underdeveloped land provided the opportunity for horse-racing tracks, and the popularity of the racecourse entertainments drew more people to the area, which in turn led to the construction of new roads and began to increase property values.⁵ The Mission District also served as a major source of agriculture. John Center, a figure who was later dubbed the "father of the Mission," developed a thriving fruit and vegetable trade to meet the influx of residents.⁶ Center was a major landholder who subdivided large expanses of land to facilitate new streets and housing, and was also active in developing streetcar lines.

San Francisco's status as a major port and a manufacturing and financial center was cemented in the latter half of the nineteenth century. The period of 1864-1906, often termed the "Gilded Age," was also one of the most significant periods of growth for the Mission District. Installation of mass transit service to outlying areas like the Mission District was a key factor in the city's residential expansion. In the 1860s, horse-car routes were extended from downtown along the north-south routes of Valencia, Mission, Howard and Folsom streets. The transit innovation of the electric streetcar was implemented in the 1890s. During that decade, horse-cars in the Mission District were replaced by electric lines, including on Mission, Howard, and Folsom Streets, with the Folsom line extending from the Embarcadero southward into Bernal Heights.⁷ The Folsom Street line became known as Line 36 in 1914 (Figure 39).⁸


⁵ Horatio Stoll, "Growth and Development of the Mission: Wonderful Record of Sixty Years," San Francisco Call, July 18, 1908.

⁶ Horatio Stoll, "Growth and Development of the Mission," San Francisco Call, July 18, 1908.

⁷ City and County of San Francisco Planning Department, "City Within A City: Historic Context Statement for San Francisco's Mission District," November 2007, p. 31.

⁸ Philip Hoffman, San Francisco's Market Street Railway, Arcadia Publishing (March 2005) p. 77.

2731-35 Folsom Street San Francisco, California



With the Bay Bridge and Hills Bros. Coffee in the background, the No. 36 two-man car 1561 is on Folsom near Steuart in 1939. (Courtesy Will Whitaker.)

Figure 39: Folsom Street Line 36 car (1939). Source: Philip Hoffman, San Francisco's Market Street Railway (2005) p. 77.

Residential development in the Mission District grew as transit routes continued to be improved throughout the latter half of the nineteenth century. Following the arrival of effective mass transit, speculators and homestead associations began to plat the district, laying out a grid of streets as far south as what is now Cesar Chavez Street (previously Army Street). The 1886-89 and 1899-1900 Sanborn Insurance Company maps of San Francisco provide detailed cartographic images of the Mission District, including the streetcar routes.⁹ The expansion of city utilities such as water, gas, and eventually electricity also facilitated residential development. While the 1906 earthquake and fires destroyed almost all buildings north of 20th Street, the area surrounding the subject building remained largely intact. Most properties were rebuilt along the streetcar lines. Nevertheless, by the midtwentieth century, the Mission District was transformed by automobility. From 1941 to 1950, every one of the Mission's streetcar lines was removed and replaced by bus routes.¹⁰ The Folsom Street (36) line went out of service by 1945.¹¹

The Mission District grew into a collection of dense neighborhoods representing a variety of classes and cultures. According to San Francisco historian Chris Carlsson, "The socioeconomic level of the Mission neighborhood was generally middle-class although not as affluent as other Victorian streetcar suburbs such as the Western Addition."¹² A mixed building stock developed, reflecting a range of Victorian styles that were popular in the later nineteenth century. Some large-scale development in the vicinity was carried out by major real estate companies such as the Real Estate Associates and San Francisco Homestead Union. However, there were also many individual developments that created an eclectic collection of building types within the Mission District. Popular architectural styles included the Italianate style (mid-1860s to 1870s) and the Stick-Eastlake and Queen Anne styles (1880s to 1890s). A few dwellings were constructed in the Shingle style during this time, but it was less common, as well as occasional Classical Revival and Beaux-Arts style residences.¹³

^{9&}quot;City Within A City," p. 31.

¹⁰ "City Within A City," p. 64.

¹¹ Chris Arvin, "Where the Streetcars Used to Go." http://sfstreetcars.co/

¹² Chris Carlsson, "Armory," Found SF, http://www.foundsf.org/index.php?title=Armory

^{13 &}quot;City Within A City," p. 49.

2731-35 Folsom Street San Francisco, California

III. 2731-35 FOLSOM STREET DEVELOPMENT HISTORY

SITE DEVELOPMENT

Mission District lots in close proximity to streetcar routes were developed in the latter half of the nineteenth century to take advantage of transit convenience. According to "City Within a City: Historic Context Statement for San Francisco's Mission District," published by the San Francisco Planning Department, the Folsom Street line was electrified in the 1890s. The subject block of Folsom Street between 23rd and 24th Streets was nearly completely built out with residences, both single-family and flats, by 1900. Sanborn Fire Insurance Company maps show that the subject lot was one of the very last to be developed (Figure 42 – Figure 43). 2731-35 Folsom Street held a prime location in direct proximity to the recently electrified Folsom Street streetcar line (Figure 45 – Figure 46). The location provided ease of access to workplaces and different parts of the city.

Completed in 1900, the subject building reflected the mixed, primarily middle-class socioeconomic identity of the Mission prior to the 1906 earthquake and fires. The building was constructed as a three-unit flat, rather than a single-family residence. City directory research revealed that oftentimes, multiple people lived in a unit. Although it was designed as a flats building for middle-class renters, 2731-35 Folsom featured intricate Beaux-Arts detailing. Constructed during the height of San Francisco's Gilded Age, the building stood out amongst other, primarily Italianate style, buildings on the block. Folsom streetcar riders would have enjoyed the relative opulence of 2731-35 Folsom Street as they rode past.

Although no original building permit is on file at the San Francisco Department of Building Inspection, the site development of 2731-35 Folsom Street is reflected in Spring Valley Water Works water tap records, Sanborn Fire Insurance Co. maps, an 1899 development progress update from *California A rchitect and Building News*, and historic photographs. The update below reports a project on Folsom Street near 23rd Street involving carpentry work, etc., and indicates the permit was filed September 7, 1899 and was signed September 8, 1899 (Figure 40). It appears the estimated cost of the project was \$3,720.

Folsom near 23d: Carpentry woak, etc: o, James Gaughran; a, J. F. Dunn; c, Richard Sinnott & Co; signed, Sept. 8; filed, Sept. 7; cost \$3720.

Figure 40: Development progress update news clipping. Source: California Architect and Building News, vol. xx, no. 9 (September 20, 1899).

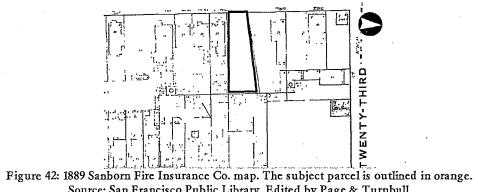
Water tap records from the Spring Valley Water Works include an Application for Service Installation for 2731-35 Folsom Street (Figure 41). The Agreement states that water will be provided at the rate of "3 families"-worth. The owner is listed as James Gaughran. The Application and Agreement is dated October 24, 1899.

2731-35 Folsom Street San Francisco, California

LOGATION TO THE SPRING VALLEY V		-	
for account of			- *
	(Signed) By	، بر	Owner Architeet-Plumber-Agent
and a set of the set o	CHE EDIADE ATT. Valley Water Works, at the instructive of visit come too S. Short by Rich de to get action, and of the an above may take Water Horts man	6. 114-92 1. 114-92	2 56 To days

Figure 41: Spring Valley Water Works service application and agreement for 2731-35 Folsom Street. Source: San Francisco Public Library.

The 1889 fire insurance map by the Sanborn Fire Insurance Co. reflects that the boundaries of the subject property were established but (at the time of record) the building had not yet been constructed (Figure 42).



Source: San Francisco Public Library. Edited by Page & Turnbull.

2731-35 Folsom Street San Francisco, California

By 1900, the Sanborn map illustrates that the building had been constructed. The footprint mostly mirrors that of the existing building today (the projecting rear staircase has since been enclosed as livable space). The 1900 Sanborn depicts a shingled roof (x), two stories and basement (2B), and a three-story shingled-roof rear projection that may have been an exterior staircase.¹⁴ A one-story shingled-roof outbuilding sits on the southeast corner of the property (Figure 43 and 44).

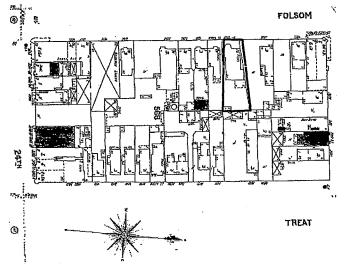


Figure 43: 1900 Sanborn Fire Insurance Co. map. The subject parcel is outlined in orange. Source: San Francisco Public Library. Edited by Page & Turnbull.

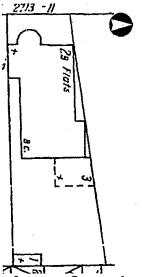


Figure 44: Detail of 1900 Sanborn Fire Insurance Co. map showing subject parcel. Source: San Francisco Public Library. Edited by Page & Turnbull.

A 1938 aerial photograph by Harrison Ryker shows the footprint reflected in the 1900 Sanborn map (Figures 45 and 46). It is unclear if the east projection is a covered exterior stairway or an addition.

¹⁴ What was recorded as two stories and basement is now interpreted as three stories, given that the first (ground) level now contains livable space.



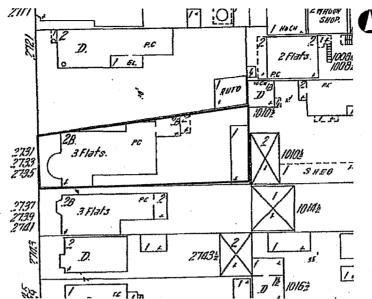
Figure 45: Detail of the 1938 aerial photograph by Harrison Ryker with arrow pointing to 2731-35 Folsom Street. Red arrow pointing to streetcar. Source: David Rumsey Collection. Edited by Page & Turnbull.

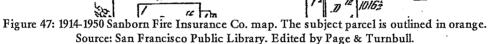


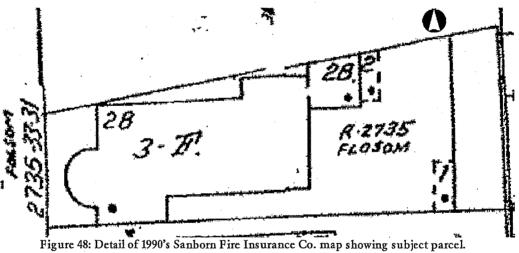
Figure 46: Zoomed-in detail of the 1938 aerial photograph by Harrison Ryker with arrow pointing to 2731-35 Folsom Street. Streetcar lines visible down Folsom Street. Source: David Rumsey Collection. E dited by Page & Turnbull.

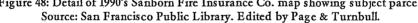
The Sanborn map from 1950 shows the east projecting exterior stairs were enclosed as livable space and a two-story shingled-roof exterior staircase was constructed (Figure 47). This occurred at an unknown date between 1938 and 1950. In the 1950 map, the main building mass is newly labeled with a "PC" representing a patent chimney. It also appears the outbuilding at the southeast corner of the lot was extended (also visible in the 1938 aerial photograph). The 1990's Sanborn map reflects a change in roofing material from shingle (x) to composite (•). The outbuilding also appears to have been downsized (Figure 48).

2731-35 Folsom Street San Francisco, California









In 1976, the Ladies Junior League conducted an architectural survey that included the subject property. They completed a brief form and took photographs of the primary façade (Figures 49 and 50). The volunteer surveyor noted that the appeal to pretension appeased at a new scale. The subject building was also documented in 2008 as part of a larger South Mission Historic Resource Survey conducted by the San Francisco Planning Department (with assistance from Page & Turnbull). The photographs below were included with the Department of Parks and Recreation (DPR) 523A (Primary Record) form. They reflect the building in decline and disrepair (Figures 51 to 53).

24

Historic Landmark Designation Continuation Report




Figure 49: Ladies Junior League 1976 Architectural Survey. Source: San Francisco Property Information Map.



Figure 50: Ladies Junior League 1976 Architectural Survey. Source: San Francisco Property Information Map.



Figure 51: Page & Turnbull 2008 DPR 523A form. Source: South Mission Historic Resource Survey.

Figure 52: Page & Turnbull 2008 DPR 523A form. Source: South Mission Historic Resource Survey.

Figure 53: Page & Turnbull 2008 DPR 523A form. Source: South Mission Historic Resource Survey.

CONSTRUCTION CHRONOLOGY

The following provides a timeline of construction activity at 2731-35 Folsom Street, based on building permit applications on file with the San Francisco Department of Building Inspection and available online through the San Francisco Property Information Map. Permits have been attached (see Appendix). Only permits with statuses as "complete" have been included.

Date Filed	Permit# and/ or Application#	Owner	Architect/Builder	Scope of Alterations
7/23/1928	172259	F. G. Hamilton	Illegible	Raise foundation 1 foot. New back stairs. \$300.
4/24/1959	199512	Gene and May Spediacer		Remove all dry rot, open ground floor for further inspection of decay. Replace front and rear stairs. Extend main stairs to roof with self closing fire door. \$7,000.
3/17/1964	264906	Giorgi Realty Agents	Mayer B.	Illegible. \$256.
9/11/1972	377564	Harry Friehauf	Tony (last name illegible)	Remove debris under steps. Loosen windows (stuck). Bathroom paint. Renail steps. Remove unapproved heater.
5/8/1974	88637	Harry Friehauf		Comply with DAHI notice. \$1,000.
8/23/1978	439883	Edward and Paula Yoshioka		Comply with BBI report. \$5,000.
12/31/1984	Permit# 527110 Application# 8413555	Neil H. Bleuler		3-story rear staircase will be removed (wood) and replaced. \$2,000.

2335

2731-35 Folsom Street San Francisco, California

2731-35 Folsom Street San Francisco, California

Date Filed	Permit# and/or Application#	Owner	Architect/Builder	Scope of Alterations
7/23/2008	Application# 200807237406			Comply with complaint #200448382. Repair dry rot at rear stairs. Less than 50% at rear. No change to windows or doors. \$800.
11/21/2008	200811217162			Comply with NOV #20048382. Replace 3- story rear stairs. \$1,200. Permit in triage.
12/6/2012	Permit# 1281317	Wells Fargo Home Mortgage	Contractor: Momentum Builders Architect: MH Architect	Removed stairs in front of building and replace with like kind. To comply with NOV 200922446. Incorporate old railing onto new railing for historic value. Remove front gate. \$25,000.
1/29/2013	Application# 201301248710	Wai Ahead LLC	Contractor: Castle Construction Architect: TKA	NOV correction PA in- kind egress stair replacement with minor modifications for code compliance. Front and rear stair. NOV correction item #'s 201175573, 201176254. 201271741. 200922446, 200448382 & 20126580. \$22,000.
6/20/2013	Application# 201306200016	Wai Ahead LLC	Contractor: Pegasus Builders	Exploratory demo, remove sheetrock for new insulation & electrical & living areas. Replace with new sheetrock & paint all 3 units. \$15,000.
9/17/2013	Application# 201309177003	Wai Ahead LLC	Contractor: Castle Construction Architect: Troy Kashanipour	Foundation replacement, interior remodel at 1st story and associated structural work, remodel kitchen & bathrooms, add bath. \$180,000.00

27

2731-35 Folsom Street San Francisco, California

Date Filed	Permit# and/or Application#	Owner	Architect/Builder	Scope of Alterations
11/15/2013	Application# 201310250260	Wai Ahead LLC	Contractor: Castle Construction Architect: Troy Kashanipour	Interior remodel at 2nd & 3rd story, associated structural remodel kitchens & bath, add 1/2 bath at 2nd story. All work within envelope of bldg., no expansion. \$550,000

The building permit applications reflect several modifications to the front and rear exterior stairs (1928, 1959, 1984, 1987, 2008, 2012). They also describe significant interior alterations; kitchens, baths, and living spaces have been completely renovated. The foundation of the building was replaced in 2013 when the bulk of the interior updates were performed. The permit applications do not reflect changes to the secondary facades: the replacement of the original wood windows with vinyl, the addition of simple-drop composite siding.

IV. OWNERSHIP HISTORY TABLE

Owner History

The following information has been gathered using sales records held at the San Francisco Assessor-Recorder's Office, building permit applications, and San Francisco city directories.

Years	Owner(s)	
1899-1917	James Gaughran	
1917-1920	Frances Gaughran	
1920	Matilda Marcen	
1921-1924	Frank and Annie Tournich	
1924-1940	Mary E. Hamilton	
1940-1964	J. Erdelata	
1957-1959	Gene and May Spediacer	
1960	Russell Bertuccelli	
1963	Tony C. and Myriam Guell	
1964	Giorgi Realty Agents	
1964-1976	Harry and Tanya Friehauf	
1976-1981	Edward and Paula Yoshioka	
1984	Neil H. Bleuler	
1987-2006	Joe Atsus	
2012	Wells Fargo Home Mortgage	
2012-2014	Wai Ahead	
2014-present	Sean Lundy and Carol Wai	

2731-35 Folsom Street is not significant for an association with a person or persons important to history. Research did not uncover additional information about the building's original owner, James Gaughran.

V. OCCUPANT HISTORY TABLE

Occupant History

The following occupancy information has been gathered using San Francisco City Directories. Owners were rarely documented as having lived at this property. It is likely that the property was an investment type acquisition due to the lack of owner occupancy.

		Occupants	
Years	2731 Folsom Street	2733 Folsom Street	2735 Folsom Street
1933	Mrs. Lucille Shockey	Unknown	Unknown
1940	Unknown	Unknown	Harry Fergad
1953	Tony Deluma and Anthony Esquer	Marjorie V. Patterson	Boyd E. Bennet and Jas F. Hayden
1954	Mrs. Frances Cole, Mrs. Mary Delema, and Josefina Delzado	Alf Martinez	Boyd E. Bennet
1955-56	Mrs. Frances Cole	John P. Severa	Mrs. Marjorie V. Patterson
1957	Mrs. Frances Cole 2731a: Vacant 2731b: Carlos Medina	John P. Severa	Margaret J. Mitchum and Marjorie Patterson
1958	Raymond Squeri 2731a: Alexandria Olquin 2731b: Carlos Medina	John P. Severa	Mrs. Marjorie Patterson, Dante M. Lavagnino, Margaret J. Mitchum
1959	Gloria J. Cole	John P. Severa	Mrs. Marjorie Patterson, Dante M. Lavagnino, Margaret J. Mitchum
1960	Vacant	Vacant	Vacant
1961	Frank V. Saldate	Rev. Elias Belgado and William Olmstead	Larry E. Court
1962	Frank V. Saldate	William Castillo	Reydalgo Brand
1963	Piofalo Guell	William Castillo	Alfredo Labro
1964-1965	Vacant	Vacant	No Return
1966	Vacant	Vacant	Fred Amistosso
1967	Mrs. Alice Gregory	Vacant	Fred Amistosso
1968	Fernando E. Suncin	Vacant	Fred Amistosso
1969-1970	No Return	Waldo Welch	Fred Amistosso
1971	Vacant	Mrs. Eileen Bailey	Fred Amistosso
1972	Jeannette Campbell	Mrs. Eileen Bailey	Joaquin Salazar
1973	Donna K. Lighthall	Vacant	Joaquin Salazar
1974	Vacant	Vacant	Joe Pitney
1975	Fred Lass	E. Poole	Orville H. Pitney
1976	Edw. H. Yoshioka	E. Poole	Orville H. Pitney
1977	Edw. H. Yoshioka	E. Poole	N. Salazar
1978	Edw. H. Yoshioka	Irma Encinas	Claire Mortimer
1979	No Directory	No Directory	No Directory
1980	Edw. H. Yoshioka	Irma Encinas	J. Long

29

.

2731-35 Folsom Street San Francisco, California

	Occupants		
Years	2731 Folsom Street	2733 Folsom Street	2735 Folsom Street
1981	Edw. H. Yoshioka	Irma Encinas	Jean Metcalf
1982	Davis, Bob	Billy Wilcox	Raymond Bucko
2014-2016	Sean Lundy and Carol Wai	Unknown	Unknown

2731-35 Folsom Street is not significant for having been used by an occupant, group, or tenant important to history.

VI. MASTER ARCHITECT: JAMES FRANCIS DUNN (1874-1921)

Born to Irish immigrants, James Francis Dunn was born and raised in predominately Irish, working class South of Market neighborhood.¹⁵ He was a self-taught architect, having studied building and design journals. He is known to have travelled the U.S., and it is likely that he visited France as well. By 1897, he partnered with Albert Schroepfer and had a San Francisco office at 3rd and Market streets. Dunn actively designed residential and some commercial buildings from 1897 to 1921 – first as part of his partnership with Albert Schroepfer, then independently, and finally with Daniel Kearns.¹⁶ Dunn was a member of the San Francisco Chapter of the AIA and belonged to the Union League Club. The *Architect and Engineer* journal ran several pieces by or about Dunn, including his lead piece, "Apartment Houses" in a special September 1919 apartment house issue, and his April 1919 article, "Poor Designing One Reason for Apathy in Apartment House Building."

James Dunn is considered a master architect in San Francisco due to the number of commissions completed and their respective degrees of architectural excellence. Dunn is best is known as a designer of multi-unit residential buildings (Figures 54 to 61). His designs often featured curved balconies and bay windows, delicate ironwork, and exuberant ornamentation, including animal and human faces. Decorative details like cartouches and shields are common. Dunn used eagles or phoenixes to support balconies and cornices. Many of his buildings have a broad, heavily ornamented cornice and a rusticated first story topped with a belt course, defining the ground level from the upper, full-living levels.

Although Dunn often designed his buildings with Beaux-Arts influences, he also experimented with Art Nouveau, Mission Revival, Moorish, Classical Revival, French Renaissance, and Baroque styles. The Alhambra Apartments at 860 Geary Street (1913) have been illustrated and reproduced in architectural journals. Located at the edge of the Tenderloin, the building features a dome, scalloped Moorish windows, and multicolored tile columns. The Chambord Apartments (1922) sit atop Nob Hill at 1298 Sacramento Street. "Few San Francisco apartment houses would have been as at home in Paris as the Chambord," architectural historian Michael Corbett wrote about Dunn's most famous apartment house.¹⁷ Dunn died before this final building was completed.¹⁸ His former partner, Schroepfer, finished the 11-story Chambord. In the early 1980s, the building was restored using Dunn's original scheme, emulating details from other Dunn buildings. The Chambord Apartments building is San Francisco Landmark #106.

 ¹⁵ The 1910 United States Federal Census states that Dunn's mother and father were both born in Ireland.
 ¹⁶ Dave Weinstein, "French Connection / S.F. architect's designs recall the boulevard buildings of the City of Light," *The Chromide* (May 14, 2005).

¹⁷ Ibid.

¹⁸ Dunn died in 1921 at age 47 due to an illness. A related and Engineer penned a short piece on Dunn, "Passing of 2 California Architects."

2731-35 Folsom Street San Francisco, California

James Francis Dunn Residential Projects Extant in San Fran	icisco
Address	
1347 McAllister Street	1900
2415-17 Franklin Street	1900
2250 Vallejo Street	1901
2134 Green Street	1901
405 Baker Street	1904
91 Central Avenue	1905
1677-81 Haight Street	1906
1201-19 Leavenworth Street	1908
1201 Pine Street	1909
961 Pine Street	1912
Alhambra Apartments- 860 Geary Street	1913
798 Post Street	1913
2411 Webster Street	1914
630 Leavenworth Street	1917
1250 Pine Street	1919
625 Hyde Street	1920
Chambord Apartments- 1298 Sacramento Street	1922

The following photographs were taken in 1976 as part of the Ladies Junior League architectural survey.




Figure 54: 1347 McAllister Street (1900)




Figure 55: 2415-17 Franklin Street (1900)

2731-35 Folsom Street San Francisco, California




Figure 56: 1677-81 Haight Street (1906)




Figure 57: 961 Pine Street (1912)



Figure 58: 860 Geary Street (1913)




Figure 59: 2411 Webster Street (1914)

2731-35 Folsom Street San Francisco, California




Figure 60: 625 Hyde Street (1920)




Figure 61: 1298 Sacramento Street (1922)

VII. ARCHITECTURE: BEAUX-ARTS STYLE

Development of the Beaux-Arts Style

Beaux-Arts is a style that became popular in San Francisco around the turn of the twentieth century. As there were few formal architectural education programs in the United States in the nineteenth century, many Americans turned to the Ecole des Beaux-Arts in Paris for their education and training. Upon returning to the United States, the newly-trained architects brought back with them the styles and attitudes of the Ecole's rigorously classical program. In San Francisco, as in other cities in the United States, the classical design and planning principles of the Ecole des Beaux-Arts were translated into architecture and city planning through the City Beautiful Movement.

The World's Columbia Exposition, held in Chicago in 1893, popularized Beaux-Arts Classicism across the United States. Also known as the "White City," the Exposition was an early example of Beaux-Arts planning and architecture in the United States that impacted the course of planning and design during the decade before and after the turn-of-the-twentieth-century. As a clean and orderly microcosm of an ideal city, with grand buildings, lagoons, and ample open space, the Exposition provided a tangible example to the rest of the country of what the chaotic American city could become.

The influence of the Beaux-Arts planning and design principles exhibited in Chicago began to manifest itself in the architecture of San Francisco that same decade. According to *Splendid Survivors*, "During the rest of the 1890s, although little building actually occurred in downtown San Francisco, the City of Paris, the Ferry Building, the Emporium, and the Call Building all... promoted the image

Historic Landmark Designation Continuation Report

2731-35 Folsom Street San Francisco, California

of the City Beautiful."¹⁹ After the 1906 earthquake and fires, the City of San Francisco was poised for reconstruction. By this time, many Beaux-Arts-trained architects were already practicing in the city. It was the designs created by these architects that helped shape the new character of San Francisco (moving away from the Victorian-era architectural styles). Increasingly, architects incorporated Beaux-Arts features such as paired columns, surface ornamentation, elaborate decorative detailing, and rusticated ground levels into their designs.²⁰

In 1915, San Francisco held its own exposition – the Panama-Pacific International Exposition (PPIE) – modeled on Chicago's exposition held 22 years earlier. The PPIE showcased visionary Beaux-Arts buildings designed by local and nationally-known architects that were constructed out of temporary, lightweight materials. At the same time, the San Francisco Civic Center was planned as a monumental City Beautiful core, classically detailed and symmetrically ordered. By the outbreak of the First World War, San Francisco had a Beaux-Arts Civic Center planned in accordance with the precepts of the City Beautiful Movement. After the PPIE, construction in San Francisco slowed down due to WWII, and by the early 1920s, Beaux-Arts Classicism had begun to transition into the Moderne.²¹

VIII. DESIGNATION CRITERIA

Check all criteria applicable to the significance of the property that are documented in the report. The criteria checked are the basic justification for *why* the resource is important.

 $\underline{\mathbf{X}}$ Association with events that have made a significant contribution to the broad patterns of our history.

_Association with the lives of persons significant in our past.

 $\underline{\mathbf{X}}$ _Embody distinctive characteristics of a type, period, or method of construction, or that represent a significant and distinguishable entity whose components may lack individual distinction.

Has yielded or may be likely to yield information important in history or prehistory.

IX. STATEMENT OF SIGNIFICANCE

2731-35 Folsom Street is characteristic of pre-1906 construction that occurred following improved transit routes in the Mission District, which is considered the first southerly "streetcar suburb" of San Francisco. It is also significant both as a notable work of local master architect James Francis Dunn (1874-1921) and as an excellent example of residential Beaux-Arts architecture.

Events

The construction, architectural design, and location of the subject building are directly associated with transit developments that occurred in the latter half of the nineteenth century. The period of 1864-1906, often termed the "Gilded Age," was one of the most significant periods of population growth and development in the Mission District. Installation of mass transit lines (and the expansion of city utilities) enabled the Mission District to become San Francisco's first southerly "streetcar suburb." Streetcar lines initially began as horse-car routes that ran from downtown down Valencia,

¹⁹ Charles Hall Page and Associates, Splendid Survivors: San Francisco's Downtown Architectural Heritage (San Francisco: California Living Books, 1979), 29.

²⁰ Many of the most recognizable Beaux-Arts buildings in San Francisco are civic or commercial. Examples include the Hibernia Bank Building (1892), City Hall (1915), the old Main Library (1917), the Palace of Fine Arts (1915, rebuilt 1965) the War Memorial Opera House (1932).
²¹ Ibid., 38.

Historic Landmark Designation Continuation Report

2731-35 Folsom Street San Francisco, California

Mission, Howard and Folsom streets. From 1865 to 1883, extensive and reliable streetcar service of the Mission District was established on major north-south routes, including Folsom Street. The improved mass transit system transported neighborhood residents to and from downtown work places and shopping areas.

Naturally, the lots in close proximity to the streetcar routes were developed to take advantage of the convenience of transit. 2731-35 Folsom Street is a reflection of the mixed, primarily middle-class socioeconomic identity of the Mission District prior to the 1906 earthquake and fires. The building was constructed as a multi-unit flat, rather than a single-family residence. The building's location provided direct proximity to the Folsom Street streetcar line, which began as a horse-car route and transitioned to electrified streetcars in the 1890s, not long before the building at 2731-35 Folsom Street was constructed in 1900.

Architecture

2731-35 Folsom Street is an exceptional building among Dunn's many commissions. Representing his considerable mastery of various styles, the building is identifiable as a Dunn building. His signature design preferences are present, including: a rusticated ground floor, a tripartite composition, molded surrounds, exuberant surface ornamentation, and arched openings. He combines formal compositional elements with playful decorative detailing (such as his use of women's faces).

2731-35 Folsom Street is significant as a residential example of the Beaux-Arts architectural style. The subject building is distinguished within the Mission neighborhood as an example of Beaux-Arts architecture, and is also notable within the greater context of San Francisco. A classical style similar to other styles of Renaissance classical inspiration, Beaux-Arts is unique in its exuberant surface ornamentation. The major features and detailed ornamentation of the primary, visible façade of 2731-35 Folsom Street retain a high degree of artistic style and physical integrity.²² Residential Beaux-Arts buildings often feature façades with quoins, pilasters, and/or columns (usually paired with Ionic or Corinthian capitals); decorative garlands, floral patterns, and/or shields; masonry walls (usually smooth, light-colored stone); a rusticated first story (stonework joints exaggerated); and symmetry throughout.²³

The elements that lend 2731-35 Folsom Street its Beaux-Arts character include decorative shields, cartouches, Corinthian engaged columns, and a rusticated first story. The engaged column capitals creatively feature women's faces. The molded surrounds of the third story windows are intricately designed (the northern vertically oriented quatrefoil window includes a human form). The heavy entablature consists of multiple layers of detailed ornamentation, including a dentil course. The cornice's modillions are pressed with an organic floral pattern. The primary façade also features arched openings and clearly defined levels – both characteristics in keeping with the Beaux-Arts style. Although the first story is not masonry, rusticated stone is mimicked by using stucco to heavily exaggerate the joints. The first story, with its stucco rustication and molded belt course, is clearly distinguished from the second and third stories.

X. PERIOD OF SIGNIFICANCE

The period of significance for 2731-35 Folsom Street is 1900, the year the building was constructed.

²² Although no original drawings or turn of the century historic photographs exist, the building's primary façade appears to maintain all original features. The secondary façades have been modified; original wood siding and wood windows have been replaced (see Construction Chronology). The original design of these façades is unknown.

²³ Virginia and Lee McAlester, Field Guide to American Houses (New York: Alfred A. Knopf, 1986), 379.

2731-35 Folsom Street San Francisco, California

XI. INTEGRITY

The seven aspects of integrity are location, design, materials, workmanship, setting, feeling and association in relation to the period of significance established above. Cumulatively, the building retains sufficient integrity to convey its Beaux-Arts architectural design by master architect James Francis Dunn.

Location, Feeling, Setting, Association

The building was originally constructed at its current location in 1900. The building has not been moved and retains integrity of location. The building retains integrity of setting because the subject block remains primarily residential. The building retains integrity of feeling as it continues to express itself as a Beaux-Arts residence constructed in 1900, and it retains integrity of association as the majority of character-defining features linking the building to James Dunn have been retained. Therefore, 2731-35 Folsom Street retains its location, feeling, setting and association.

Design, Materials, Workmanship

The primary façade retains integrity of design, materials and workmanship. The primary façade retains the design features present during the ca. 1900 period of significance (see section above, "Building Description"), as well as original materials and evidence of workmanship.

XII. BOUNDARIES OF LANDMARK SITE

Encompassing all of and limited to Lot 031 on the Assessor's Block 3640 on the east side of Folsom Street, between 23rd and 24th Street.

XIII. CHARACTER-DEFINING FEATURES

The following is a list of the character-defining features to be preserved that represent the Beaux Arts style. These features include form, massing, structure, architectural ornament and materials identified as:

- Three-story building with slightly pitched hip roof
- Asymmetrical primary façade
- Wood shiplap cladding
- Rusticated ground level cladding
- Location, size, and shape of fenestration openings
- Original wood-sash and wood-frame single-hung windows with ogee lugs
- Ground level openings with dentil and rope moldings and keystone cartouches
- Molded belt course with acanthus leaves and geometric details
- Wood stair to first story entries
- Partially glazed doors with transom windows; leaded stained glass window within entry vestibule
- Double-height engaged Corinthian columns; capitals with female masks
- Egg and dart molding above rounded bay transom windows
- Molded balcony with iron railing
- Elongated quatrefoil windows

Historic Landmark Designation Continuation Report

- Entablature with projecting cornice, acanthus modillions, dentil course, ribbon of textured plaster with x-motifs pinned with florettes, and a thin rope molding
- Double-height rounded bay
- Domed turret above double-height rounded bay
- Form, massing and simple-drop style horizontal siding at secondary (north, south and east) elevations

XIV. PROPERTY INFORMATION

Please reference the Historic Landmark Designation Application Form.

XV. REFERENCES CITED

PUBLISHED WORKS

- Charles Hall Page and Associates. Splendid Survivors: San Francisco's Downtown Architectural Heritage. San Francisco: California Living Books, 1979.
- Callwell, Robert. "Transit in San Francisco: A Selected Chronology, 1850-1995." San Francisco Municipal Railway Communications Department. San Francisco: September 1999.

Hoffman, Philip. San Francisco's Market Street Railway. Arcadia Publishing, 2005.

- McAlester, Virginia and Lee. Field Guide to American Houses. New York: Alfred A. Knopf, 1986.
- Richards, Rand. Historic San Francisco: A Concise History and Guide. San Francisco: Heritage House Publishers, 2001.

San Francisco Planning Department, "Central Mission Shotwell Street Historic District," San Francisco: November 2010.

- San Francisco Planning Department. "City Within a City: Historic Context Statement for San Francisco's Mission District." San Francisco: November 2007.
- San Francisco Planning Department. "Preservation Bulletin No. 9: Landmarks." San Francisco: January 2003.
- San Francisco Planning Department. "San Francisco Preservation Bulletin No. 16: City and County of San Francisco Planning Department CEQA Review Procedures for Historic Resources." San Francisco: October 2004.

Staff of the National Register of Historic Places. "How to Apply the National Register Criteria for Evaluation." U.S. Department of the Interior, National Park Service. 2002.

PUBLIC RECORDS

Building Permit Applications at the San Francisco Department of Building Inspection.

Deeds and Sales Leases. San Francisco Assessor/Recorder's Office.

Ryker, Harrison. "San Francisco Aerial Views." David Rumsey Historical Map Collection. 1938. San Francisco Property Information Map.

San Francisco Public Library: San Francisco History Center (City Directories and Sanborn Fire Insurance Maps).

2731-35 Folsom Street San Francisco, California

INTERNET SOURCES (accessed July 2016)

Dunn, James F. "Poor Designing One Reason for Apathy in Apartment House Building." A rehitect and Engineer, volume LVII no1 (April 1919), p47.

"James Francis Dunn (1874-1921)." http://noehill.com/architects/dunn.aspx.

"Passing of 2 Architects." Architect and Engineer, volume 64-67 (1921) p113.

- Mafi, Nick. "San Francisco's Most Expensive Home on Sale for 28 Million." Architectural Digest, (December 3, 2015).
- "Two Interesting San Francisco Houses." Architect and Engineer, volume LXIII (November 2, 1920), p61-67.

Weinstein, Dave. "French Connection / S.F. architect's designs recall the boulevard buildings of the City of Light." *The Chronicle* (May 14, 2005).

XVI. APPENDIX

BUILDING PERMIT APPLICATIONS

Scanned front and back pages of building permit applications currently on file with the San Francisco Department of Building Inspection.


Dunn, James F. "Apartment Houses." A rchitect and Engineer, volume LVII no3 (September 1919), p43-81.

出の言語では anthha :: :::::: 110.04 Nò PUESTIC AGE .3 APPLICATION INCOMENT AND ADDRESS NOT THE PROPERTY ΩĒ 0 and Owner 2 5 To make additions, alterations or repairs to building 7 Location 3 9: 2 4 a crow Street Estimated Cost, \$ 300 . Jii 23 .28 Filed 110 5.45 2.5 ---, a Referred to Inspector. ., For Report, ł MI. 27 1128 71 : : . 1. A. 1 ·** Ŷ, ional 73 G SUPERINTENDENT OF THE SUPERINTENDENT OF THE SUPERINTENDENT OF THE SUPERINTENDENT OF THE Chief Building Inspector.

of Auildine Insp N. 6. & K.-72105 ALTERATION ELANKS Will comply with Section 228, Ordinance 1165; Section 102a for Sub-Floors; Ordinance 7791 to notify Inspector before latting. Ť. WRITE IN INK-FILE TWO COPIES TO THE HONORABLE: THE BOARD OF PUBLIC WORKS OF THE CITY AND COUNTY OF SAN FRANCISCO Gentlemen: The undersigned respectfully petition your Honorable Board (or permission to do the following work ut corner . - ::; 1443 side of. feét 21 33 4 abom of street WRITE PLAINLY FULL DESCRIPTION OF WORK TO BE DONE Raise Foundation 1 ft new Back Stairs Alles Grades Entrance 300000 Estimated : ost of work, \$ Puullins Building to be used as I here y agree to save, indemnify and keep harmless the City and County of San Francisco and its Increase against all liabilities, judgments, costs and expenses which may in anywise accrue against said city and county in consequence of the granting of this permit, and all costs and damages which may secrue from the use or occupancy of any sidewalk, street or sub-sidewalk place by virtue thereof and will in all things strictly consply with the conditions of this permit. + & Hamilton 21 + 0 Bradrick Name of Architect 6uner Owner Address ... Address Name of Fuilder... Gumes Por & Remode Address Renez Inspector. 1. Annalista an Alexander

VFFICIAL COPY 5-6-59 Approved: frow ided Approved: BLDG. FORM REFER TO: Zone Zuel Bureau of Engineering Π of superficial floor over . BBI Struct. Engineer Boiler Inspector APPLICATIO CPC Setback. ELLIS ... SOX Art Commission . . Π Dept. of Public Health ' Gener May J AL USE SHO Department of Public Health 1959 FOR PERMIT TO MAKE Approved. Approved: ADDITIONS, ALTERATIONS or REPAIRS CORRECT ALL VIOLATIONS LISTLD ON IN LOMPLAINT 8.89 TO BUILDING Approved: 1- Remove all dry tot. opan ground floor for further insportion of 100 acop Location 2751-35 Folsom St Electrical Inspector VI. Approved: 2 - Roplace front & man stains. 3- Hermbor of units approved on const how thoy all bade 2 moans of ograss. Total Cos Art Commission Approved: Approved: 4 - Ertend main starra to rouf with classe fire duor self clasing. Bureau of Fire Prevention & Public Safety Boller Inspector 5 - No stractant, bearing Approved: partifien to bo remalled Approved: Building Inspector, Buresu of Building Inspection Superintendent Bureau of Building Inspection I agree to comply with all conditions or stipula-tions of the various Bureaus or Departments noted hereon. 99512 Permit No. MAY 8 1959 Issued Owner's Authorized Agent #88 Structural Engineer, Bureau of Building Inspection Bureau of Engineering ۰.

OFFICIAL L. <u>7777</u> SANF 1671 71 AL PERMIT BUREAU FAS Write in Ink-File Two Copies RECEIVED CITY AND COUNTY OF SAN FRAM CENTRAL PERMIT BUREAU 1955 APR 28 PM 2-55 APPLICATION FOR BUILDING PERMIT ADDITIONS, ALTERATIONS OF THE SUM OF THE SUM 숺 THEF POF PUBLIC WORKS COP NT O DEPARTMENT OF PUBLIC WORKS DEPART PECIIOIBLDG. FORM BUILDING 3 ADDITIONS, ALTERATIONS OR REPATHS 19_5 9 Application is hereby made to the Department of Public Works of San Francisco for permission to build in accordance with the plans and specifications submitted herewith and according to the description and for the purpose hereinafter set forth: (I) Location (3) No. (4) Basemen (2) Total Co of storie Yes or No (6) No. of families. (5) Present use of buildin (8) No. of families (7) Proposed use of building. (9) Type of construction 1, 2, 3, 4, or 5 (11) Any other building on lot NO (Must be shown on plot plan if answer is Yes.) Yes or No (12) Does this alteration create an additional floor of occupancy いたないというにない (13) Does this alteration create an additional story to the building. Νο Yes or No <u>e</u> (14) Electrical work to be performed Plumbing work to be performed Yes or No Yes or No 1500 .sq. ft. (16) Height of building. (15) Ground floor area of building. (17) Describe Work to be done (in addition to reference to drawings & specifications). w, RT. AINT ticans . 1 : ÷ 1.1 (18) No portion of building or structure or scaffolding used during construction, to be closer than 6'0" to any wire containing more than 750 volts. See Sec. 385, California Penal Code. Juspei (19) Supervision of construction by. Addr (20) General contractor. California License No Address ų., (21) Architect California Certificate No ۰, Address (22) Engineer California Certificate No. ٠. Addres (23) I hereby certify and agree that if a permit is issued for the construction described in this applica-tion, all the provisions of the permit and all laws and ordinances applicable thereto will be complied with. I further agree to save San Francisco and its officials and employees harmless from all costs and damages which may accrue from use or occupancy of the sidewalk, street or subsidewalk space or from anything else in connection with the work included in the permit. The foregoing covenant shall be bind-ing upon the owner of said property, the applicant, their heirs, successors and assignees. 5 (24) Owner ÇC 10 (For Contact by Bureau) 26 -AI/ Address. Owner's Authorized Agent to be Owner's Authorized Architect, Engineer or General Contractor. By è. 2351



OFFICIAL SAN FRANCISCO 8 COP DEPARTMENT Q.F BUILDING INSPECTION يبيكة الملاتين with two Ou CITY AND COUNTY OF BAN FRANCISCO DEPARTMENT OF PUBLIC WORKS APPERCATION FOR BUILDING PERMIT DLDG. TORN AUXITIONS, ALTRIATIONS OF REPAIRS rises of Fablic Works of State in the De at le tiltiget hervielth at then and for the surplus hardentice and forthe (I) Location 2231-33-3 24 (1) Total Cost (1). 2.47 26(8) Re. of Stories (d) Hannandt of Collin (i) Present Use of Bellin (7) Proposed Use of building. . 3 (4) Type of construction 8 and the second 1.1.1.4.0 (II) Any other building on lot. (nine in shown on pick plan if someth is yes.) desit. (13) Data this alteration create an additional story to the building? 1 للاز فعلاقته **78 4 #** (13) Does this alteration croute a horizontal extension to the building? (14) Doss this alteration constitute a change of occupancy (18) Electrical work to be performed. ...(16) Flumbing work to be performe (17) Automobile ronway to be altered or installed (18) Sidewalk over sub-sidewalk space to be suparised or altere 396 61 30 [19] Will struct space in used during construction ?.. (20) Write in description of all work to be performed under this application : (Reference to plans is not sufficient) men Bus Addison 304.3 (21) Supervision of construction by ... 21 (22) General Contractor. ... California License No. /Gd. / Address (23) Archibect or Engineer (for design) California Certificate, No. Address. (24) Architect or Engineer. (for construction) Galifornia Cortificate No. 1.13 Address I hereby certify and agree that if a permit is issued for the construction described in this application, all the provisions of the parmit and all laws and ordinances applicable thereto will complied with. I further agree to save San Francisco and its officials and amployees harphil from all costs and damages which may accrue from use or occupancy of the sidewalk space or from anything else in connection with the work indicate in the parmit of foregoing covenant shall be binding upon the owner of said property, the significant, their interpret and escipance and else of the sidewalk their interpret and escipance of said property. (25) SUCCESSORS and assignees. Real (26) Öwner (Phone The Board Address to fit Jule the By 3063 Address Owner's Authorized Arent to be Owner's Authorized Archinet, Enginess of Gessiel Contribut. CERTIFICATE OF FINAL COMPLETION AND OB PERMIT OF OCCUPANCE AN OBTAINED ON COMPLETION OF WORK OR ALTERATION INVOLVING AN ENE MENT OF THE BUILDING OR A CHANGE OF OCCUPANCY PURSUANT TO SE AND 800, SAN FRANCISCO BUILDING CODE, BEFORE BUILDING IS OCCUPIED ΠŔ N ENLARGE TO SEC. SO Pursuant to Sec. 804, San Francisco Building Code, the building permit shall be posted on you owner is responsible for approved plans and application being kopt at building site. () č. بي يحد ورفيه شرو بليه مشاور بسيان 2353

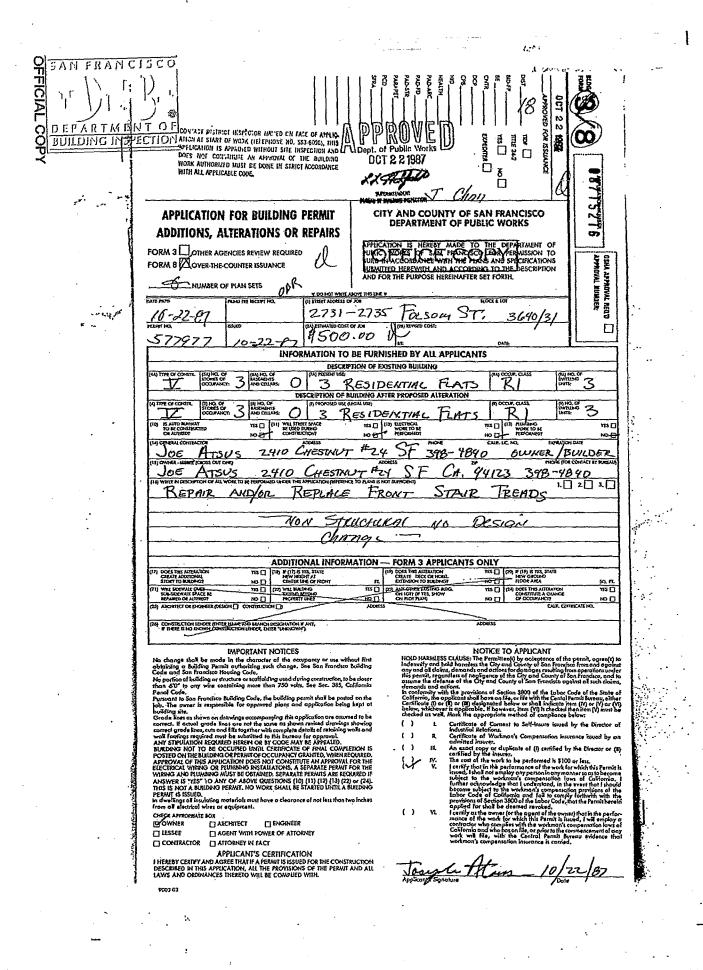
FOR DEPARTMENTAL USE ONLY CITY AND COUNTY OF SAN FRANCISCO FORM FEB 7 - 1973 DEPARTMENT OF PUBLIC WORKS OFFICIAL SAM FRANCISCO و ال **APPLICATION FOR BUILDING PERMIT** PPROVER 4 ADDITIONS, ALTERATIONS OR REPAIRS Dipl. Public Horiz DEPARTMEN COPY MAY 8 019/3 PUBLIC WORKS BUILDING INSPECTION 413704 CORDANCE WITH Alfred Golding CAN LEAST THE PLANS AND SPECIFICATIONS SI DUTYER HEREN AND ACCORDING ICANOH TO THE DESCRIPTION AND FOR THE FURPOSE HEREINAPTER SET FORTH 8 (1) STREET ADDRESS OF JOB DATE PILED SEP 11 1972 FILING FEE RECEIPT NO. the second 7731 3. 70057 DI ESTIMATED COST OF JON PERMIT HY 30 1973 20 DESCRIPTION OF EXISTING BUILDING N D ISAI NUMBER OF STORIES ST OF OCCUPANCY, 3 AND CELLARS: 0 (TA) PRESENT USE OCCUP. CLASS FAMILIZI APTS 10 20 30 40 50 DESCRIPTION OF BUILDING AFTER PROPOSED ALTERATION PI NO. OF AT TYPE OF CONSTR 1-hr [] NO SI NUMBER OF STORIES OF OCCUPANCY: (6) NUMBER OF -BASEMENTS AND CELLARS (7) PROPOSED USE SLDG. CODE 3 0 APTS (11A) DOES THIS ALTERATION CREATE A HORIZONTAL EXTENSION TO BUILDING? 1 D 2 D 3 D 4 D 5 X DOES THIS ALTERATION YES D CREATE ADDITIONAL STORY TO BUILDING? NOV HILL IF YES, STATE NEW GROUND FLOOR AREAT ÷ YES D 1101 IF YES, STATE NEW HEIGHT AT CENTER LINE OF FRONT YES (IDA) NO X NO 22 SQ. FT. 115) WILL BUILDING EXTEND BEYOND PROPERTY LINE? (16) IF AUTO RUNWAY TO BE CONSTRUCTED OR ACTERED? (17) WILL STREET SPACE NE USED DURING σ WILL SIDEWALK OVER SUS-SIDEWALK SPACE BE REPAIRED OR ALTERED? 71.1 HO P NOYO YES D NO 2 NO SC YES I 1200 DOES THIS ALTERATION CONSTITUTE A CHANGE OF OCCUPANCYT (21) ELECTRICAL WORK TO BE PERFORMED7 (22) FLUMBING WORK TO BE PERFORMED? (19) ANY OTHER EXISTING BIDD ON LOTY (IF YES, SHOW ON PLOT FLAN) ם סא NDX NO 2 CALIF. LICENSE NO. 123) GENERAL GONTRACTOR 124) ARCHITECT OF ENGINEER (FOR DESIGN ADDRESS CAUF, CERTIFICATE NO CALIE, CERTIFICATE NO (25) ARCHITECT OR ENGINEER (FOR CONSTRUCTION) ADDRESS . (26) CONSTRUCTION LENDER TENTER NAME AND BRANCH DESIGNATION IF ANY IF THERE IS NO KNOWN CONSTRUCTION LENDER, ENTER "UNKNOWN"). DDRESS h 1.6 1180 . . PHONE FOR CONTACT BY BUREAU (27) OWNER - LEGERE 128055 ADDRESS 610 MA IN DISCHIPT BE PERFORMED UNDER amor there is 1010 71.46 . . . - 1 WAR IN. 11ph 1 25 HIATIR 2 . : 181 1 Mille 47 ONFORM DAHI REPORT 70 IMPORTANT NOTICES No choose shall be made in the character of the occupancy or use without first obtaining a Building Permit outfurizing such change. See Sec. 103, 104.8, 104.8, 104.0, 602, 602, 602.1; Sen Francisco Building Code and Sec. 104, Son Francisco Housing Code. No portion of building or structure or scatfolding used during construction, to be closer than 60° to any wire containing more than 750 volts. See Sec. .955, Collifornite Penal Code. Pursuant to Sec. 302,8,6, San Francisco Building Code, the building permit theil be ported on the Job. The owner is reaponable for opproved plans and application being kept of building site. Grade Inas: a shown on drawings accompanying this application or a summat to be correct, if edual grade lings are not the some as shown revised drawings thewing scripter grade Inas, curs and fills together with complete data of oppraval. ANY STRULATION REQUIRED HEREIN OR BY CONF MAY ST IMPORTANT NOTICES APPLICANT'S CERTIFICATION I HEREBY CERTIFY AND AGREE THAT IF A PERMIT IS ISSUED FOR THE CON-STRUCTION DESCRIBED IN THIS APPLICATION, ALL THE PROVISIONS OF THE PERMIT AND ALL LAWS AND ORDINANCES THERETO WILL BE COMPLIED WITH. I CERTIFY THAT IN THE PERFORMANCE OF THE ABOYE WORK I SHALL NOT EMPLOY ANY PERSON IN VIOLATION OF THE LABOR CODE OF CALIFORNIA RELATING TO WORKMEN'S COMPENSATION INSURANCE. I FURTHER AGREE TO SAVE SAN FRANCISCO AND ITS OFFICIALS AND EM-PLOYEES HARMLESS FROM ALL COSTS AND DAMAGES WHICH MAY ACCRUE ROM USE OR OCCUPANCY OF THE SIDEWALK, STREET OR SUB-SIDEWALK SPACE OR ROM ANYTHING ELSE IN CONNECTION WITH THE WORK INCLUD-ED IN THE PERAIT. THE FOREGOING COVENANT SHALL BE BINDING UPON THE OWNER OF SAID PROPERTY, THE APPLICANT, THER HERS, SUCCESSORS AND ASSIGNEES. epproval. ANY STIPULATION REGUIRED HEREIN OR BY CODE MAY BE APPEALED. BUILDING NOT TO BE OCCUPIED UNTIL CERTIFICATE OF FINAL COMPLETION IS POSTED ON THE BUILDNIG OR PERAIT OF OCCUPANCY GRANTED, WHEN REGUIRED. APPROVAL OF THIS APPLICATION DOES NOT CONSTITUTE AN APPROVAL FOR THE ELECTRICAL WIRING OR PLUMBING INSTALLATIONS. A SEPARATE PERMIT FOR THE WIRING AND PLUMBING MUST BE OBTAINED. SEPARATE PERMIT FOR THE WIRING AND THUMBING MUST BE OBTAINED. SEPARATE PERMIT FOR THE WIRING AND THUMBING MUST BE OBTAINED. SEPARATE PERMIT FOR THE WIRING AND THUMBING MUST BE OBTAINED. SEPARATE PERMIT FOR THE WIRING AND THUMBING MUST BE OBTAINED. SEPARATE PERMIT FOR THE WIRING AND THUMBING MUST BE OBTAINED. SEPARATE PERMIT FOR THE WIRING AND THUMBING MUST BE OBTAINED. SEPARATE PERMIT FOR THE WIRING AND THUMBING MUST BE OBTAINED. SEPARATE PERMIT FOR THE WIRING AND THUMBING MUST BE OBTAINED. SEPARATE PERMIT FOR THE WIRING AND THUMBING MUST BE OBTAINED. SEPARATE PERMIT FOR THE WIRING AND THUMBING MUST BE OBTAINED. SEPARATE PERMIT FOR THE WIRING AND THUMBING MUST BE OBTAINED. SEPARATE PERMIT FOR THE WIRING AND THUMBING MUST BE OBTAINED. SEPARATE PERMIT FOR THE WIRING AND THUMBING MUST BE OBTAINED. IN SI IS NOT A BUILDING PERMIT, NO WORK SHALL BE STARTED UNTIL A BUILDING PERMIT IS ISSUED. NER OR AUTHORIZED SIGNATURE OF O CHECK APPROPRIATE BOX: D OWNER TI ARCHITECT E ENGINEER 🗋 LESSEE Automatic reality is assured in a second and the second se AGENT WITH POWER OF ATTORNEY 2. CONTRACTOR ATTORNEY IN FACT

FORM DEPARTMENT OF PUBLIC WORKS SAN FRANCISCO OFFICIAL COP MAY -3 1974 APPLICATION FOR BUILDING PERMIT W 1.) ~ ſ ADDITIONS, ALTERATIONS OR REPAIRS 0 OF FUILLE WORKS DEPART GEOPY TO SUILD IN ACCORDANCE WITH OF BAR PALE N: A 432065 BUILDING PLANS AND SPECIFICATIONS S ITTED HEREWITH AND ACCORDING TO THE DESCRIPTION AND FOR THE PURPOSE HEREINASTER SET FORTH-IL STREET ADDRESS OF JOR 2731-5 Foldom 3 0 COM OF X - 1.0.00 74 DESCRIPTION OF EXISTING BUILDING CONSTRE 14 CI N BA GAUNTIMER MUNICIPAL OF STORIES 3 LAND CELLUS: OF STORIES 3 LAND CELLUS: O PE OF COMMENT DWG. UNITS 3 OCCUP. CLASS apt DESCRIPTION OF BUILDING AFTER PROPOSED ALTERATION N ET US MUNELOF (7) MOROSED USE: DECUP, CLASS ä 16: NUMBER OF DWG. UNITS 3 3 0 QF6 10 20 30 40 (11) IF YES STATE NEW GROUND FLOOR AREA TES D (NOI IF YES STATE NEW HERCHT AT NO C CENTER LINE OF FICHT (11A) DOES THIS ALTERATION CREATE & HOUZONITAL EXTENSION TO BUILDING? DES THIS ALTERATION REATE ADDITIONAL TORY TO BUILDINGT 1014 YES D NO YES D 117) WILL STREET SPACE BE LISED DURING CONSTRUCTIONT LI SIDEWALK OVER IL SIDEWALK SPACE BE PAIRED OK ALTERIDT YES _ _ _ ITAI WILL BUILDING EXTEND BEYOND NO _ PROPERTY LINET YES L 1161 IS AUTO RUNWAY TO BE CONSTRUCTED NO 2 OR ALTERED? TES C CONSTANT (22) PLUMBING WORK TO BE WEDT NO C NO E Y OTHER EXISTING ALDG. N LOTT (IF TES, SHOW I MOT PLAN) YES [] [20] DOES THIS ALTERATI CONSTITUTE & CHANGE NO TI OF OCCUPANCY YES 2 | 211 ELECTRICAL WORK TO BE NO 5 PERFORMED? YES OF YES S NO C NO D VERAL CONTRACTOR ADDRESS CALLE, LICENSE NO. SELF HITECT OK ENGINEER (FOR DESIGN) CALIF. CERTIFICATE NO. HITECT OR ENGINEER IFOR CONSTRUCTION ADDRESS CALIF. CERTIFICATE NO STRUCTION LENDER ;ENTER NAME AND BRANCH DESIGNATION IF AN HERE IS NO KNOWN CONSTRUCTION LENDER ENTER UNKNOWN ADDRESS ifr. ODZESS PHONE (FOR CONTACT BY BUREAU) 3637 mission St. SF. THIS APPLICATION DEFENCE TO MANS IS W FILLER 206-1016 NOT SUFFICIENTS Comply with DAH notice complete work started Uniw Put # 413704 IMPORTANT NOTICES APPLICANT'S CERTIFICATION shell be made in the character of the occupancy or use without ing a Building Permit authorizing such change. See Sec. 103, 104.8, 144.C, 502, 502.1, San Francisco Building Code and Sec. 104, San Journal Code. I HEREBY CERTIFY AND AGREE THAT IF A FERMIT IS ISSUED FOR THE CON-STRUCTION DESCRIBED IN THIS APPLICATION, ALL THE PROVISIONS OF THE PERMIT AND ALL LAWS AND ORDINANCES THERETO WILL BE COMPLIED WITH. bLC, 502, 5021, San Francisco punning louingi Code. 1 of building or itructure or scalfolding used during continuction, 1 of building or itructure or scalfolding used than 750 volts. See Sec mine Penol Code. 2 Sec. 302.AS, Son Francisco Building Code, the building permit mated on the fok. The owner is responsible for approved place and being kept at building size. 1 a shown on drawings occumpanying this application are assumed ct. If actual grade lines are not the same as shown revised densings rest grade lines, cots and fills together with complete deals of ult and wall toothigs required must be submitted to this bureas for I CERTIFY THAT IN THE PERFORMANCE OF THE ABOVE WORK I SHALL NOT EMPLOY ANY PERSON IN VIOLATION OF THE LABOR CODE OF CALIFORNIA RELATING TO WORKMEN'S COMPENSATION INSURANCE. I FURTHER AGREE TO SAVE SAN FRANCISCO AND ITS OFFICIALS AND EM-RIOYES HARMLESS FROM ALL COSTS AND DAMAGES WHICH MAY ACCEVE FROM USE OR OCCUPANCY OF THE SIDEWALK STREET OR SUB-SIDEWALK SPACE OR FROM ANTIFINING ELSY IN CONNECTION WITH THE WORK INCLUD ED IN THE PERAIT. THE FORECOING COVEMANT MALL DE BINDING UPON THE OWNER OF SAVE PROPERTY. THE APPLICANT THEM HERS, SUCCESSORS AND ASSIGNEED LATION REQUIRED HEREIN OR BY CODE MAY BE APPEALED. VOT TO BE OCCUPIED UNTIL CERTIFICATE OF FINAL COMPETION ON THE BUILDING OR FERMIT OF OCCUPANCY GRANTED, WHEN APPROVAL OF THIS APPLICATION DOES NOT CONSTITUTE AN FOR THE ELECTRICAL WIRING OR PLUMBING INSTALLATIONS. A FORT THE ELECTRICAL WIRING OR PLUMBING MUST BE OBTINED, FRAIT FOR THE WIRING AND PLUMBING MUST BE OBTINED, FRAITS ARE REQUIRED IF ANSWER IS "YES" TO ANY OF ABOVE (15) (16) (17) (20) (21) or (22). T A BUILDING PERMIT. NO WORK SHALL BE STARTED UNTIL A ERMIT IS ISSUED. - 1 UL un SIGNATURE OF OWNER OR ANTHORIZED ADD CHECK APPROPRIATE BOX. TOWNER - ARCHITECT ENGINEER C LESSE all insufating materials must have a clearance of not less than all electrical wires or equipment. AGENT WITH, POWER OF ATTORNEY CONTRACTOR C ATTORNEY IN FACT

OFFICIAL SA -5 E Ű. COP DERATT MENT OF PARTMENTAL USE ONLY BUILDING INSPECTION AUG 29 1978 DAUG 2 9 1978 CITY AND COUNTY OF SAN FRANCISCO DEPARTMENT OF PUBLIC WORKS そ **APPLICATION FOR BUILDING PERMIT** ADDITIONS, ALTERATIONS OR REPAIRS APPBOVED SAN ALASSO FOR FERMISSION TO BURD IN ACCORD MC WORD 2809015 SEP 5 1978 PLANS AND SPECIFICATIONS SUBMITTED HEIGHIGH AND WOLDOWING TO THE DESCRIPTION AND FOR THE PURPOSE HERENAFTERSET FORTH. ÷, 2731-35 **ATION** Tolsom 1.12 = once AUG 23 1978 **BING** 780 TESTIMATED COST-OF NO 37883 CT - 173 DESCRIPTION OF EXISTING BUILDING WINK CONSE IN DAD Monthe DADT. Hours SA) NUMBER OF SIGNES OF OCCUPA 5 10 20 10 AD 50 ${}^{\sim}$ DESCRIPTION OF BLILDING AFTER PROPOSED ALTERATION Construct Front Construction
 Constend
 Construction
 Construction
 Construction
 Constr OF CONSTR. 1-+ D AL ati Q., 102030403 FT зÖ SCEWAIXOVER SCEWAIX SPACE LE MEDICIRALITENEO? йство 19**0**, 180 ഷ് ANY OTHER POSTING RD ON LOTT OF YES, SHOW HOR 1075 CONTRACTOR A VICHIECE OF ENGINEER (DEOCH D . CONSTRUCTION D) ADDRESS CALE CONSTRUCTION LENDER (E DESCRICTION # AN 642 Aver 2731 With ميد HOLD HARMLESS CLAUSE The Permittees B HOLD, HARMLESS CLAUSE: The Permitted by encodence of this permit, a Twelf to intending and hold harmless the City and County of San Francisco from and are not any all of a new denames and encloses for during at suf, any by any reference under this permit reperformed on the city and County of San Francisco, and the arms the deficient of the City and County of San Francisco spinst all encloses. Zomando could are interesting spinst all encloses. Zomando could are interesting. ÷. .7 - 4: ±-, meh.chime .co ands and set IMPORTANT NOTICES APPLICANT'S CERTIFICATION ange skall be made in the character of the componyoruse without first obtaining Sag Remit authorizing such change. See Sec. 102, 104,8, 104,821, 104,02, 502, San Transition Belding: Code and Sao, 104, San Transition Belding Code ritis of building or structure or scattlefoling used during construction, to be classif Star for an one was a star one start of the start of I HEREBY CERTIFY AND AGREE THAT IF A FERMIT IS ISSUED FOR THE CONSTRUCTION DESCREED IN THIS APPLICATION, ALL THE PROVISIONS OF THE PERMIT AND ALL LAWS AND ORDRIANCES THERETO WILL BE COMPLED WITH, a Boilding Permit puthoda 502.1, Son Francisco Build No portion of building or st than 50° to any wire co Penal Co Lode. ni to Sec. 302:A.B. San Francisco Building Code, the building permit shall be on the job. The owner is responsible for appeared place and application being NOTICE TO APPLICANT posted on the job. The a huge of bolding site. Grade State of shown of the provisions of Societ 3000 of the tabor Code of the Societ of Scant shall have on the or file with the Cantral Pomiti Spready single or (9) designated belower shall indicate them (9) or (9) or (91) below, codes. Check one of the following methods of compliance Check one of the follow $\langle \rangle$ Certificate of Consent to Self-Insure . issued by the £ c. is lockated Balancour, Carificate of Warkman's, Comparison insurance into an accurate insurance, An most copy or deplotte of () carified by the Director carified by the deplotte of () carified by the Director the cost of the source to be parformed is (100 car less. 1 circly that in the parformators of the work for which the R haved, 11 had not semply any person in any manore to a the subject to the workman's compensation loss of California I: under the loss of the loss's carbon and in the loss and the loss of the loss's carbon any within the loss of California of fail is comply farther with its poorts Socian 3200 of the lobor Code, that the Pernit harvin oppl shall be demand trivoked. of locks $\langle \rangle$ ٤. ed by **۵**۲., () 'or (8) ia. Hunher uld become recons of electrical wires or equipment. Socien sour -shell be deemed rivoked. I cently as the owner (ar the nerfocaments of the work for whi munities with I ogent of the owner) that in the ich this Permit is issued. I will employ 1) ٧L CI OWNER CI ARCHITECT DENGNER D LESSEE AGENT WITH POWER OF ATTORNEY CONTRACTOR DATTORNEY INFACT Neg SALL ..

OFFICIAL COPY	Image: State of the second state in the second state of
· •	(15) OWNER LESSE (CROSS OUT ONE) NETL H. ELEVER. NETL H. ELEVER. NO BOX 1/229 SF, CA 94101 (15) WATE IN DESCRIPTION OF ALL WORL TO BE PERDANED INDER THIS APPLICATION (REFERENCE TO MAYS IS NOT SUFFICIENT)
λ.	THREE-STORY REAR-STAIRCASE WILL BE REMOVED (WOOD 2000)
ŗ	ADDITIONAL INFORMATION FORM 3 APPLICANTS ONLY
·	IMPORTANT NOTICES No chonge shall be made in the character of the occupancy or use without first obtaining a Building Permit authorizing tuch change. See San Francisco Building Code and San Francisco Having Code. No portion of Building or structure or scaffolding used during construction, to be closer than 80° to any wire containing more than 750 wills. See Sec. 305, Collionnia Penal Code. Pursuant to Son Francisco Building code, the building permit shall be posted on the building stre. Grade fines as shown on drawings accompanying this application are assumed to be
	correct. If actual grade lines are not the some as thewn revited drawings chowing correct grade lines, cuts and fills together with complete details of retaining walls and wall together with complete details of retaining walls and wall together with together with complete details of retaining walls and ANY STIPULATION REQUIRED HEREIN OR BY CODE MAY BE APPRALED. BUILDING NOT TO BE OCCUPIED UNIT. CERTIFICATE OF FINAL COMPLETION IS POSTED ON THE BUILDING OR PERMIT OF OCCUPANCY GRANTED, WHEN REQUIRED. APPROVAN COT TO BE OCCUPIED UNIT. CERTIFICATE OF FINAL COMPLETION IS APPROVAN COT TO BE OCCUPIED UNIT. CERTIFICATE OF FINAL COMPLETION IS APPROVAN COT TO BE OCCUPIED UNIT. CERTIFICATE OF FINAL COMPLETION IS APPROVAN COT TO BE OCCUPIED UNIT. CERTIFICATE OF FINAL COMPLETION IS APPROVAN COT TO BE OCCUPIED UNIT. FAN APPROVANCY OR AN TED, WHEN REQUIRED. APPROVAN COT TO BE OCCUPIED UNIT. FAN APPROVANCY OR AN TED, WHEN REQUIRED. APPROVAN CONT ON BE OCCUPIED UNIT. FAN APPROVANCY ON THE SUBJECT OF THIS APPLICATION DO STATUS APPROVANCY OF THIS APPLICATION DO STATUS APPROVANCY OF THIS APPLICATION DO STATUS APPLICATION APPLICATION APPLICATION DO STATUS APPLICATION APPLIC
· ·	EIECTRICAL WRING OR FULMAING INSTALLATONS, A SEPARATE PERMIT FOR THE WIRING AND PLUMAING MIST BE OBTAINED, SEPARATE PERMITS ARE REQUIRED IF ANSWER IS "YES" TO ANY OF ABOVE QUESTIONS (IN Q11) [12] (21] (22) or (24). THIS IS NOT A BUILDING FERMIT, NO WORK SHALL BE STARTED UNTIL A BUILDING PERMIT IS ISSUED. In dwellings oll involuting materials must have a clearance of not less than two inches from all indicated when to subcente the subject of the vorked.
	Child Appropriate BOA ARCHITECT ENGINEER monte of the work for which the Termin is basided, I will employ a contractor who compensation lows of Collifornia and who has on the common compensation lows of Collifornia and who has on the common compensation lows of Collifornia and who has on the common compensation lows of Collifornia and who has on the common compensation lows of Collifornia and who has on the common compensation lows of Collifornia and who has on the common compensation lows of Collifornia and who has on the common compensation lows of Collifornia and who has on the common compensation lows of Collifornia and who has on the common common compensation low work with the Control Permit Bissued Port and the compensation lows of the common compensation lows of the compensation lows of the common compensation lows of the common compensation lows of the compensating lows of the compensation lows of the co
-	

3 -2357



OFFICIAL COPY 5AN 手推到的CISCO ٦ľ PAD-STR SFRA PARAPET Ş ç CNIN ŝ PAD-PD ã TISP PARTE DEPREMENT OF for Concrete of OCT FO2 12 **TITLE 24-2** ş ž ISSUMNCI 0 10.01 ATLICATION NUMBE the original. A BOT R: in car 5 CITY AND COUNTY OF SAN FRANCISCO DEPARTMENT OF PUBLIC WORKS 323 APPLICATION FOR BUILDING PERMIT ADDITIONS, ALTERATIONS OR REPAIRS APPLICATION IS HEREBY MADE TO THE DEPARTMENT OF PUBLIC WORKS OF SAN FRANCISCO FOR PERMISSION TO FORM 3 Dother Agencies Review Required APPLICATION IS OF SAM FRANCISCO FOR PERMIT BUILD IN TROOTRIMME MATHERE PLANS AND SPECI SUBJATE OF THE PURPOSE HEREINATER SET FORTH 벙 OSHA APPS quality PTON IA APPROVAL REOD <u>0</u>B NUMBER OF PLAN SETS 7 ţ DATE ACT INCOME NO 200113 2731-35 Facsom 31 3640 2 due 250.00 INFORMATION TO BE FURNISHED BY ALL APPLICANTS DESCRIPTION OF EXISTING BUILDING 5 2 3 FAMILY RESIDENTIAL DESCRIPTION OF BUILDING AFTER PROPOSED ALTERATION 2 19 NOROSED US (1990) HR COLORSTE 7 ÷ IN NOTON Ø KESTLENTIM -IAR 3 FAMILY B TIS [] (11) WELSTMET SHO BE USED DUENG CONSTRUCTION ş IS AUTO BURNAY TES [(12) ELECTRICAL WORK TO M YES [[12] PILLWARG 125 [NO.2 AUF, UC. NO. A CONTRACTOR 400345 owner LIFOR CONTACT CHOSS OUT O \overline{C} TOSEPH 94/10 398-4840 Sr. 050 1. 2 2 3. SEPAR EXISTINC ADDITIONAL INFORMATION -- FORM 3 APPLICANTS ONLY TES [] (10) # (17) IS TES, STATE NEW HEIGHT AT CENTER UNE OF HOM 725 🗌 NEW CROWN (19) DOES THIS ALTERATION CREATE DECL ON HORE EXTENSION TO BUILDING DOES THE ALICENERAT CREATE ADDITIONAL STORY TO RAILONGT WALSOCHALE STACE AC SUBSOCHALE STACE AC REPARED OR ALIERED NO CONTRACTOR но<u>г</u> 765 [] 50. HT. 1723 [] TES ITS (24) DOES THIS ALT NOB CONSTRUCTION UNDER NTD BROUD WAY Å/A C1716 94/11 505 IMPORTANT NOTICES . No change shall be made in the tharater of the ecoparity or use without first obtaining a boilding Fermit outledfing ust, change, Sea Son Francisco Building Code and San Francisco Nouring Code. No portice of buildings or structured arcticit diding used during construction, to be dorer than SO' to any wirk containing more than 750 yolt. See Sec. 383, California Panel Code. IMPORTANT NOTICES . NOTICE TO APPLICANT NUICE IV APPLICATI HOLD MAKMLESS CLAUSE: The Parmited() by exceptions of the permit, agree() to indemnify and held harminst the Chy and County of San Francisco San and against any and did Claudin, denands and arthoris for demossive resulting (area personions under this permit, respectives by negligence of the Chy and County of San Francisco, and to guarant, the adjument of the Chy and County of San Francisco, and to guarant, the adjument of the Chy and County of San Francisco, and the San and San and San and County of San Francisco, and the San and San and County of San Francisco applications of the Chy and County of San Francisco, and the San and San and San and County of San Francisco, and the San and San a . . definition of the Gry and County of the remeasure operation of edition. The opticant has provided been call, or this with the Cambrid Point David the opticant has been call, or this with the Cambrid Point David (I) or (II) or (II) designated below or shall inflations have (IV) or Harver's applicable. It havever, im (VI) is sheeded than have (V well, Mark the oppropriate method of compliance below well. Mark the oppropriate method of the Calciumus insues below. is any similar with ala, the opplica rate (i) or (ii) or which over is a woll, Mar or cas, wont to San Francisca Building Code, the building permit shall be posted on the The owner is responsible for opproved plans and opplication being kept of dima sta. (b) The emer is responsible for opproved plans and application being kept of building site. Grade first bit shown on drawings accompanying this applicationare assumed to be emert. If actual grade farse are not the same as theorn refined drawings showing camed grade lines, cuts and TIB together with complete draits of motiving wells and well fortigin regulated must be uschinted in this bereau for approved. Buildings and the substitution of the barreau for approved. NUDDING NOT TO BE OCCUPED UNTIL CERTIFICATE OF FINAL GOMPLETION IS ECOTED ON THE BUILDING OR PREMATOR TO COLUMNATION SAME TO HIM A REFORMED APPROVAL OF THIS APPLICATION DOES NOT CONSTITUET AN APPROVAL FOR THE ECOTECIAL THIS APPLICATION DOES NOT CONSTITUET AN APPROVAL FOR THE ECOTECIAL THIS APPLICATION DOES NOT CONSTITUET AN APPROVAL FOR THE ECOTECIAL THIS APPLICATION DOES NOT CONSTITUET AN APPROVAL FOR THE ECOTECIAL THIS APPLICATION DOES NOT CONSTITUET AN APPROVAL FOR THE APPROVAL OF THIS APPLICATION DOES NOT CONSTITUET AN APPROVAL FOR THE ECOTECIAL THIS APPLICATION DOES NOT CONSTITUET AN APPROVAL FOR THE ANSWER STRESS TO ANY OF ABOVE QUESTIONS (10) (11) (12) (13) (23) (23) or (24), THIS IS NOT A SUIDING FERMAT. NO WORK SHALL BE STARTED UNTIL A SUIDING FERMITY IS SUIDING. Confilicate of Consont to Self-Invite invest by the Director of Industrial Relation. Cartificate of Workman's Compensation Invites issued by an admitted insure. () Ó <u>ل</u>ت Equilibre of presence a compression instantice spaces of pre-admitted instantial compression and the compression of the compression instantial many is any presence of the compression of the before accessing the transmission of the compression of the before compression of the technic compression of the province of spring for the technic compression of the populated for the technic compression. ŢĮ. () 31L, jų V HAD IN THAT IS USUAL AND A COMMENT AND A COMPANY IS USUAL AND A COMP . abb bioi headerstail, a : (.,):: VL CHECK ADDAOTRIATE BOX tily as the owner (or the spent of the owner) that in the perfor-ice of the work (or which this Permit is Isseed, I will employ a matter who complete with the workmen's compensation lows of 🗆 ENGINEER BOWNER DAGENT WITH POWER OF ATTORNEY CONTRACTOR ATTORNEY IN FACT APPLICANT'S CERTIFICATION INEGEN CERTIFICATION ESCREDE IN THIS APPLICATION, ALL THE PROVISIONS OF THE FORMIT AND ALL LAWS AND ROMAINCES THEREOF VILL BE COMPLED WITH. .Date ÷.,. 9003-03 مستد ، ۱۹۹۸ .

P. TY MADEL TO G 1:1 a • . • DEPARTMENTOF 4 BUILDING MISPECTION <u>а. н</u>., PAD-STR PARAPET ñ PAD-ARC PAD-PD 8 FOR ISSUANCE ∞ ANCELLED ON: 11-27-90 BUILDING ENLARGEMENT DESCRIPTION . OTIFIED: (thus / 201 dres es Hor DECK AILED ON: 11-7-90 0 Date RAL MALCOTTE 900457 CITY AND COUNTY OF SAN FRANCISCO APPLICATION FOR BUILDING PERMIT DEPARTMENT OF PUBLIC WORKS DA ADDITIONS, ALTERATIONS OR REPAIRS APPLACET FIGENELACCOP DYARMANT OF APPLACE WORKS OF SAN FRANCISCO DE DYARMANT OF PUBLIC WORKS OF SAN FRANCISCO TO PERMISSION TO PUBLIC WARKS OF SAN FRANCISCO TO PERMISSION TO SUMMITTED HEREVITHIN AND ACCORDANG TO THE DESCRIPTION AND FOR THE PURPOSE HERENAFTER SET FORTH. to FORM 3 DOTHER AGENCIES REVIEW REQUIRED CANAN OSHA APPROVAL REO'D APPROVAL NUMBER: FORM 8 OVER THE COUNTER ISSUANCE + PRE-APPL MUMBER OF PLAN SETS MATERIACS OATE P -----211509 FOLSOWST ò 2731-35 3640. 911 24 1,100 . (ESCIP INFORMATION TO BE FORMSHED BY ALL APPLICANTS (m.2 3. Hs DESCRIPTION OF EXISTING BURDING LEGAL LEC DATATERA USE DISTUNIT RESID. APAN CEPTION OF BUILDING AFTER PROPOSED ALTERATION THA 3 UNIT RESIDADAT О 1#fz TES [] [11] WEL STREET SPAC TES [] [12] ELECTRCAL MORE TO RE NO ET PERODUCT 715 [] 97.5 E ÷. Selecter NOB . TOABE SE 06500 398-4840 NER TSeven PH Focsory St -4840 DECK EXTENSION E THILD FLOOR AT SECOND 5.2.2 1 . . . ADDITIONAL INFORMATION -FORM 3 APPLICANTS ONLY (15) DOES THE ALTERATION CREATE DECK OR HOREL SETTINGON FO BURDING? m HOOSE AREA STATE VES CI (TA) # (E7) & TEL STATE 50 FL 115 [] 10<u>F</u> 10 10 P TEL SHOW ET LETON WELSCEWALE DAME SLE ROEWALE SPACE RE REFAILED DE ADEREST NE net 103 NO DE ----<u>AIA</u> ۶Å TSUS CA.94111 CI7166 66 BROHDWAY JOSEPH NOTICE TO APPLICANT NUILE IV AT F INC. 11 (HOLD HARMESS CLUSSE: The Premiserial by conceptionse of the pre-indensity and bold laumers the Circ and County of Son francisco from any and all down and booking for downey of county of Son fran-the premit, reporters of new Ground beat for the Circ and County of Son francisco source the digensity of the Circ and County of Son francisco pagatars UMPORTANT NOTICES de in the character of the occupant must putbolizing such charage. See Se Howing Code. coloning a Building Code and Soa Francis No parties of building Soa 60° to part visions of Section 3800 of the Labor Code of the hell have an life, or life with the Central Perma Borec designment before or shall indicate item (M) or (Lable. If however, item (M) is checked then item (M a oppositione section of a complement before de. In Son Francisco Building Code, the building permit sh where is responsible for approved plans and apple thing them. It is repossible into objective points that optication are contracted to be start. If could prode takes our not the source or borns remised drawings that with an end yield have to not of this source with couple to detail of marking units and a finalized must be unbained to this burster to constrain the Internet and Reformed income to detail the internet internet Reformed and the unbained to this burster to constrain the Reformed and the unbained to this burster to constrain the Reformed and the unbained to this burster to constrain the Reformed and the unbained to this burster to constrain the Reformed and the unbained to this burster to constrain the Reformed and the unbained to this source to be a source of the Reformed and the source of the Reformation to the source of the Reformation that the reformation to the source of the Reformation to the Reformation to the Reformation to the source of the Reformation to the Reformation to the Reformation to the source of the Reformation to the Reform some a. with complete to this bureou CODE MAY DE MAY BE APPENDED. TECATE OF FRALE COMP ANCT GRANTED, WHEN R ONSTITUTE AN ANAL 1 } () he of () consided by sh be performed is \$100 or less E OBTAINED, SEPARATE PERMITS ARE RECORDED F ABOYE QUESTIONS (10) (11) (12) (13) (22) & (24). I, NO WORK SHALL BE STARTED UNTIL A KIRDING 9 motericles must have a blearance of not less than two inches. N. w) shot in the perfor CHECK IN 0 Owve DENGHEET DENGHEET DIESSEE DAGENT WITH POWER OF ATTORNEY CONTRACTOR DATIONNEY IN FACT LINIDORE AT THE LINE AND A LINE AND ALL HEREBY CERTIFY A ų 0.0 C 0

REMENTUR ING INSPECTION 2 iii Ø ment appears ce, it is • original. GANCELLED ON $\hat{\mathbf{\omega}}$ BUILDING ENLARGEMENT document a notice, i f the origi NOTIFIED: DESCRIPTION 5. atro MAILED ON: 28.9 Õ 0.03 2 the image of this do as sharp than this no e to the quality of t DRIJONTEL С 5 Date AM 55 2 0 2 1 MAUGH CITY AND COUNTY OF SAN FRANCISCO APPLICATION FOR BUILDING PERMIT 1 5 ADDITIONS, ALTERATIONS OR REPAIRS 2 蓉 ADE TO THE DEPARTMENT OF INCISCO FOR PERMISSION TO THE GAL IND SPECIFICATIONS COMPANY OF THE DESCRIPTION INTERNAL SETFORTH. FORM 3 TOTHER AGENCIES REVIEW REQUIRED less due t APPROVAL NUMBER: VIED FORM B OVER-THE-COUNTER ISSUANCE Oh AND FOR THE PURPOSE HER **NEMBOAR** KNUMBER OF PLAN SETS Wa-1725 (M) 000 2 10 , BEO D 2731-35 FOLSOM ST. 235663 3640 31 1.500 (States) (m.L. H 3 Apro En 3 fts DESCRIPTION OF EXISTING BUILDING CEGAL HSI O 3 UNIT RESIDENTIAL DESCRIPTION OF BUILDING AFTER PROPOSED ALTERATION 3 IHA DWELLING 3 POSTO LISE (LEGAL USE) THE UNIT 17 KESIDEN1142 nis 🗖 TRELIP 125 17 133 YES [TO BE CONSTRUCT HECTRCAL WORL TO BE HERORARD? NO 10 12 юg HO EH KNOWN 398-4840 6 いたないは、日本の時になったいというない 1. 2 2 3. DELKS AKE P. TOP SRD FIORR P WD ZND CODIE LEVE ADDITIONAL INFORMATION --FORM 3 APPLICANTS ONLY IN B LOT IS YES, STATE NEW HEIGHT AT CENTER LINE OF FR CHEATE ADDITIONAL TEL H (19) DOES THIS ALTERATION CREATE DECK OR HORE ENTENSION TO BURDRAD 125 [* HEW GROUND юD ノスら 115 O 34. II. 113 🗋 TES D POR ANTONIA EDSTRIG HE ORIGIN (F 125, SHOW HOWALK OVER VES [] 1 TATION HO B NOP NO 🖂 NO G 57 CI7166 BROADINAY NEPH 2411 ONE NOTICE TO APPLICANT WIESS CAUSE: The Permittee(i) by acceptonce of the permit, egrec(i) to and hold harmbas the City and County of Son francisco fran and agoint I dams, demands and activate of damages returning frances permittee, and in , ergendent of negligence of the City and County of Son francisco goint and their children and artiform. IMPORTANT NOTICES No change shall be made in the changes of the occupancy or use without first changes and the standard standard standard standard standard standard Code and Son Frankiss (hyunge Code. No posterol building or invertue or scallading used during continuction, table dosor for the one with scalabiling more than 730 volts. See Sec. 305, California enventity ond envend all do this paret regardless of negligance of the City and County & Son Francisco, and in and many of the City and County & Son Francisco organization to chain.
 red transport of the City and County & Son Francisco organization to chain.
 red transport of the City and County & Son Francisco organization to chain.
 red and the count of the city and County and the City of City of City of City of City of City of City and County and City of City of City and City of Code. Wort to San Francisco Building Code, the building permit shall be posted on the The ensue is responsible for approval plans and application being kept at b), The reverse is responsible for approved plans and application being step to building dive. Grad Alinu as shown on drawingt accompanying this application is a summed to be carried, the links of the summer and the step of the summer and the carried plant into use and the together with carried to the fortable with any step of the summer and the summer and the summer of the summer and the summer and the summer and the summer builties of the summer and the summer and the summer and any structures and the summer and the summer and the summer builties of the summer and the summer and the summer and the builties of the summer and the summer and the summer and the builties of the summer and the summer and the summer and the builties of the summer and the summer and the summer and the builties of the summer and the summer and the summer and the builties of the summer and the summer and the summer and the builties of the summer and the summe () ()K. ()£1, -11. V. S SI NOT A BUILDARS FERMUL NOT THOSE a character of not less then two inches Jewing to Lipulating materials will have a character of not less then two inches to a classical wises or aquipment. ECCATHORIZET BOX GYNEE BARCHIECT ENGINEER GYNEE BARCHIECT ENGINEER CHECKAPH LESIEE AGENT WITH POWER OF ATTORNEY CONTIACION ATTORNEY IN FACT APPLICANT'S CERTIFICATION INERCITY AND AGREE THAT IF A PERMIT IS USUED FOR THE CONSTRUCTION DESCRIED IN THIS APPLICATION, ALL THE PROVINSIONS OF THE PERMIT AND ALL LWYS AND GROIMANCES THEREITO WILL BE COMPUED WITH. 900303

SAN.		
OFFICIAL		
•		_ ·
	ADDITIONS, ALTERATIONS OR REPAIRS	
	FORM 3 OTHER AGENCIES REVIEW REQUIRED BUILDING INSPECTION OF SAN FRANCISCO FOR PERMISSION TO BUILD IN ACCORDANCE WITH THE PLANS AND SPECIFICATIONS SUBMITTED HEREWITH AND ACCORDING TO THE DESCRIPTION AND FOR THE	
	NUMBER OF PLAN SETS 1-1-98 PURPOSE HEBBEN FFICE TH COPY	
	DUTE ALL NUMPER NEW PING. INSTRUCT ADDRESS OF ADD NUMPER NEW PING. INSTRUCT ADDRESS OF ADD NUMPER NEW PING. INSTRUCT ADDRESS OF A	
	\$29499 8-18-97 1,800 02 m DATE	
	INFORMATION TO BE FURNISHED BY ALL APPLICANTS LEGAL DESCRIPTION OF EXISTING BUILDING UNTERPORT ALL APPLICANTS UNTERPORT A	
	DESCRIPTION OF BUILDING AFTER PROPOSED ALTERATION	
	International and a state of the state of th	
	LARAA WAR CONTRACTOR CONTRACTOR ON CONTRACTOR OF CONTRACTOR OF CONTRACTOR CONTRACTOR OF CONTRACTOR O	
	HL JUBEPH ATCUS 2735 TO/SOM. DEPENDENTION ALLIGHT DUR NOW WANT DUR	
	- Rolling Plum BING FITURE.	
		-
	ADDITIONAL INFORMATION 175 DOES THE ALTERATION DEVICE ADDIVINUES OF 175 DIFFERENCE DEVICE ADDIVINUES OF 175 DIFFERENCE DEVICE ADDIVINUES OF 175 DIFFERENCE DEVICE THE ALTER ADDIVINUES OF 175 DIFFERENCE DEVICE THE ADDIVINUES OF 175 DIFFERENCE DEV	
	In MUL DORMAN COMMINSION YES DI DORMANOO YES DI DORMANOO YES DI COSTINUE ACUAL YES DI CO	
	раумонтерсток вижеел разона сонатистока доонатистока дооналистока д	<u> </u>
	IMPORTANT NOTICES NOTICE TO APPLICANT No prantice shall be made to the descent of the occupancy of use without that obtaining a Bublice HOLD HARMZ ESS CLAUSE: The committee table to some anothing the promittee table to be accurate to the promittee table.	
	Cool. We portion is building or shucture or scalibiling used during construction, to be closer than 60° to hyp while containing more than 750 vols. See Sec. 335, California Penal Code.	
	Pursuant to San Francisco Building Code, the building permit shall be posted on the job. The owner is responsible for approximate being permits and the posted on the job. The owner is responsible to approximate being and application being permits and application being permits and the posted on the specific and that have coverage under (I), or (II) designated before or shall indicate item (IV) and the specific and that have coverage under (I), or (IV), which are it is applicable. It indexer item (IV) is checked are well, what the approximate before item (IV) is checked are well. Want the approximate before.	
	and files together with complete details of resizing waits and wall lootings required must be attributed to the complete details of resizing waits and wall lootings required must be attributed to the company to the complete details of consent to set feature for workers' () L have and with mention a contractice of consent to set feature for workers' compression, as provided by Section 3700 of the Labor Code, for the performance of the most for which the performance of the most for which the performance of the performance of the most for which the performance of the performance of the performance of the most for which the performance of the peri	_
	BULLINK OUT INGE DOCUMED DURITIC EXHIBITATE OF RIAL COMPLETION IS POSTED ON THE BULLINK GO FERMIN CONCOUNTS AND REALTED AND RELIVIED. APPROVAL OF THIS APPLICATION OF COUNTING AND RELIVIED IN A APPROVAL OR THE ELECTICAL WINKING OR FULKINGS A SEPARATE FERMITS ARE RECURRED IN WINKING AND PLURISHING KAST BE ORTINGES. SEPARATE FERMITS ARE RECURRED IF WINKING AND PLURISHING KAST BE ORTINGES. SEPARATE FERMITS ARE RECURRED IF WINKING AND PLURISHING KAST BE ORTINGES. SEPARATE FERMITS ARE RECURRED IF WINKING AND PLURISHING KAST BE ORTINGES. SEPARATE FERMITS ARE RECURRED IF WINKING AND PLURISHING KAST BE ORTINGES. SEPARATE FERMITS ARE RECURRED IF WINKING AND PLURISHING KAST BE ORTINGES. SEPARATE FERMITS ARE RECURRED IF WINKING AND PLURISHING KAST BE ORTINGES. SEPARATE FERMITS ARE RECURRED IF WINKING AND PLURISHING KAST BE ORTINGES. SEPARATE FERMITS ARE RECURRED IF WINKING AND PLURISHING KAST BE ORTINGES. SEPARATE FERMITS ARE RECURRED IF WINKING AND PLURISHING KAST BE ORTINGES. SEPARATE FERMITS ARE RECURRED IF WINKING AND PLURISHING KAST BE ORTINGES. SEPARATE FERMITS ARE RECURRED IF WINKING AND PLURISHING KAST BE ORTINGES. SEPARATE FERMITS ARE RECURRED IF WINKING AND PLURISHING KAST BE ORTINGES. SEPARATE FERMITS ARE RECURRED IF WINKING AND PLURISHING KAST BE ORTINGES. SEPARATE FERMITS ARE RECURRED IF WINKING AND PLURISHING KAST BE ORTINGES. SEPARATE FERMITS ARE RECURRED IF WINKING AND PLURISHING KAST BE ORTINGES. SEPARATE FERMITS ARE RECURRED IF WINKING AND PLURISHING KAST BE ORTINGES. SEPARATE FERMITS ARE RECURRED IF WINKING AND PLURISHING KAST BE ORTINGES. SEPARATE FERMITS ARE RECURRED IF WINKING AND PLURISHING KAST BE ORTINGES. SEPARATE FERMITS ARE RECURRED IF WINKING AND PLURISHING KAST BE ORTINGES. SEPARATE FERMITS ARE RECURRED IF WINKING AND PLURISHING KAST BE ORTINGES. SEPARATE FERMITS ARE RECURRED IF WINKING AND PLURISHING KAST BE ORTINGES. SEPARATE FERMITS ARE RECURRED IF WINKING AND PLURISHING KAST BE ORTINGES. SEPARATE FERMITS ARE RECURRED IF WINKING AND PLURISHING KAST BE ORTINGES. SEPARATE FERMINES ARE RECURRE	
	THIS IS NOT A BUILDING PERMIT. NO WORK SHALL BE STARTED UNTIL A BUILDING PORY NUMBER (1712 - 17 VIV(1 0 V V V) PERMIT IS USSUED. () III. The cost of the work to be done is \$100 or less.	
	CHECK APPROPRIATE BOX DOWNERS DIARDITECT Labor Code of California, 1 Konten activation (a low in the contents of the DOWNERS DIARDITECT Labor Code of California, 1 Kontents and State Code of California and (a low code or the bacteria and state of the DOWNERS DIARDITECT Labor Code of California and (a low code or the bacteria and decision)	
	QLESSEE QAGRYT 3000 01 PM Labor Code, that he permit here napoled for shall be deemed revolued. SCONTRACTOR EDISINEER () V. Lority as the owner (or has gets of the owner) that the permit has shaded. I will employ a contractor who complete with the years () as explored and the permit has shaded. I will employ a contractor who complete with the years () as explored and the permit has shaded. I will employ a contractor who complete with the years () as explored and the permit has shaded. I will employ a contractor who complete with the years () as explored and the permit has shaded. I will employ a contractor who complete with the permit has shaded. I will employ a contractor who complete with the permit has shaded. I will employ a contractor who complete with the permit has shaded. I will employ a contractor who complete with the permit has shaded. I will employ a contractor who complete with the permit has shaded. I will employ a contractor who complete with the permit has shaded. I will employ a contractor who complete with the permit has shaded. I will employ a contractor who complete with the permit has shaded. I will employ a contractor who complete with the permit has shaded. I will employ a contractor who complete with the permit has shaded. I will employ a contractor who complete with the permit has shaded. I will employ a contractor who complete with the permit has shaded. I will employ a contractor who complete with the permit has shaded. I will employ a contractor who complete with the permit has shaded. I will employ a contractor who complete with the permit has shaded. I will employ a contractor who complete with the permit has shaded. I will employ a contractor who complete with the permit has shaded. I will employ a contractor who complete with the permit has shaded. I will employ a contractor who complete withemploy a contractor who complete withemploy a contractor who com	
	HEREBY CENTRY AND ALLACE THAT IS A PERMIT IS ISSUED FOR THE CONSTRUCTION DESCREED IN THIS APPLICATION ALLI HE PROVIDENCES THE PERMIT AND ALL LAWS AND GROWINGS THEREFOR WILL BE COMPLETE WITH STOLED (FREE) THE DESCRETE WILL BE COMPLETE WITH	
	Signature of Applicant or Agent Dave 1	

.

(

.

.

.

••

SAN .	, î.			
AL				and the second sec
	IC'III (NI		hat Form	
Y				ano ** motos su
	1	RESIDENTIAL NON ATOUL LILAL REPAIN YORK OLL	AUG 1	
		TERMIN OF LEATING AND AN AND A CARE FOR A CARE FOR A CARE FOR ANY ADDREED AND A CARE FOR ANY ADDREED AND A CARE FOR A CARE FOR ANY ADDREED AND A CARE FOR	0 FOR ISSU	
		Annie Staly Digena jednik stali sta	<u>S</u>	······································
	N/V		i? §	·
	APPLICATION FOR BUILDING PERMIT ADDITIONS, ALTERATIONS OR REPAIRS	CITY AND COUNTY OF SAN FF DEPARTMENT OF BUILDING IN		
	FORM 3 OTHER AGENCIES REVIEW REQUIRED	APPLICATION IS HEREBY MADE TO THE BUILDING INSPECTION OF SAN F PERMISSION TO BUILD IN ACCORDA	RANCISCO FOR	·
		PLANS AND SPECIFICATIONS SUBMITTE ACCORDING TO THE DESCRIPTION	D HEREWITH AND A STAND AND FOR THE	
	NUMBER OF PLAN SETS	PURPOSE HEREINAFTER SET FORTH.	D HEREWITH AND AND FOR THE AND FOR THE AND FOR THE	
	BATTE FALLS FLORE RECEIPT NO. (1) STREET ADDA		D HEREWITH AND AND FOR THE AND FOR THE	•
	Manual Marian Contract Marian	COST DF JOB 60. COST OF JOB 60.		
		BE FURNISHED BY ALL APPLICANTS		-
-	WITHE OF CONSTR. INUNO. OF IGAINO, OF IDA PRESENT U	SCRIPTION OF EXISTING BUILDING	R-1 - UNTS: 3	
	DESCRIPTION OF	BUILDING AFTER PROPOSED ALTERATION	R-	
	TORECONSTRUCTION OF THE STATE	YES O IND SLECTACK	WORKTOKE YES-R	_
	UNDERGAL CONTRACTOR UNDERGAL CONTRACTOR SINGE T	NO DI TONOBRE NO DI	не исликат NO Ц слик. ис. но. 561658 3/51/0/	
	TURCHINE JOSSICITONE	VE 7414 SEINII	101030	
	RE-MODEL EXISTING	BATHROOM	<u>no</u>	
		•		
	AD			
	TIT DOES THE ALTERATION CREATE ADDITIONAL REDAKT YES DI NEW REDAT AT CASTER ADDITIONAL REDAKT NO. 20 NOTESTICAS OF BRICKT	(19) DOES THIS ALTERATION YES C	ROB PULIS TES, STATE REW ORCINO FLOGRAREA SO.FT.	
	TO WILL SUPPORT OF A STATE OF A S	FI. EXTENSION TO SUDAND* NO YES JOJ ANT PORTELESTING BOD ANT DT AR VIS, SHOW YES YES NO JOH PLOT PLAYS, SHOW NO JOH PLOT PLAYS, MON ADDRESS JOH NO JOH	CALLS CERTIFICATION YES D CONSTITUTE A CAUSSIC YES D CALLS CERTIFICATE NO -29 CALLS CERTIFICATE NO.	
-	TOSEDH HISUS ATT CHIMEN	- 2733 Facsau Str. 9	4110 CM66	
	IMPORTANT NOTICES	NOTICE TO	D APPLICANT	
	No change shall be made in the character of the occupancy or use without first obta Parmit sufficiently such change. See San Francisco Bulling Code and San Fra- Code.	neusco Housing and hold harmless the Gry and County of Sa demands and actions for gamages resulting	by acceptance of the permit, agree(s) to indemnity in Francisco from and against any and all claims, from operations under this permit, regardless of hoses, and to assume the delease of the City and	
	No portion of building or structure or scalididing used during construction, to be clu- arry ware containing mote than 750 volts. See Sec. 385, California Perral Code. Pursuant to San Francisco Building Code, the building permit shat be posted o armer is responsible for approved plans and applicables being kept al building sam.	In the job. The applicant shall have coverage under (1), or (0).	s, demands or actions. CO of the Labor Code of the State of California, the desonated below or shall indicate from (111), or (111).	
	Grade lines as shown on drawings accompanying this application are assumed it actual grade those are not me same as shown rawsed drawings showing correct g and first ingethor with complete cleaks of relaying waits and wait locates not	to correct II Mark the appropriate motified of compliance being after the second	ne lo'iowng declarations:	
	AUDITION OF THE REPORT OF A PROVING AN AND A PROVING A PROVINCE AND	comparisation, as provided by Sec the work for which this permit is as		
	ON THE BUILDING OR PERMIT OF DOCUPANCY GRAVIED, WHEN REQUIRED APPROVAL OF THIS APPLICATION DOES NOT CONSTITUTE AN APPROV ELECTRACU WINNING OR PULINBWIG INSTALLATIONS A SEPARATE PERMIT WINING AND PLUNBWIG INST BE CORTAINED. SEPARATE PERMITS ARE ANEWER IS VERSIONAL WAST BE CORTAINED.	A state and the manufal Honols	compensation insurance, as required by Soction performance of the work for which this permit is unsurance carrier and perkey runnbet are: INDERMENTY	
	WIRNG AND PLUMBING MUST BE OBTAINED. SEPARATE PERIATS ARE ANSWER IS YES' TO ANY OF ABOVE QUESTIONS (10) (11) (12) (13) (22) OR (2 THIS IS NOT A BUILDING PERMIT, NO WORK SHALL BE STARTED UNTIL PERMIT IS ISSUED.	A BUILDING Policy Number	35017A	
	in dwatings all insulang malanals must have a clearance of not loss than two electrical wires of equipment.	 () It. The cost of the work to be done is. unches from all () IV. I could that in the performance of employ any person in any mail 	\$100 or loss. The work for which this permits issued, I shall not miler so as to become subject to the workers I further accornelogge that i understand that in the	
	CHECK APPROPRIATE BOX DOWNER DARCHITECT DLEBSEE DAGENT	event that I should become sub- Labor Code of California and fed 3800 of the Labor Code, that the p	It is the workers' compensation provisions of the to comply lattivith with the provisions of Section erms herein applied for shall be deemed revoked.	
		() V Leently as the owner (or the agen for which this pormal is issued, workers' componention taws of Ca	I for the owner) that in the performance of the work we employ a contractor who complies with the lifetnes and who, may to the commencement of an	
	I HEREBY CERTIFY AND AGREE THAT IF A PERMIT IS ISSUED FOR THE CO DESCRIBED IN THIS APPLICATION, ALL THE PROVISIONS OF THE PERMIT A AND ORDINANCES THERETO WILL BE COMPLED WITH.	INSTRUCTION ND ALL LAWS NO ALL LAWS	this form with the Cantital Pormit Bureau	
	9003-03 (REV. 1/96)	Signature of Appicant or Agent	Date	

BLDG. FORM OFFICIAL SAN FRANCISCO **RESIDENTIAL NON-STRUCTURAL** PPROVE REPAIR WORK ONLY 3 8 8 ŗ REPAIR IN KIND OR BETTER; BUILDING INSPECTOR MAY Dept. of Building Insp. ø REQUIRE ADDITIONAL PERMIT(S) AND/OR PLANS FOR ANY STRUCTURAL WORK OR FOR ANY WORK BEYOND SCORE DEPAR MENT OF O. 6 ISEUADOE JUL 2 4 2006 OF THIS PERMIT, OBSERVED DURING INSPECTION. Q BUILDING INSPECTION PROVIDE SMOKE DETECTOR(S) PER SEC. 310.9.1 (UBC) APPL VALUATION EXCEEDS \$1000. Kee ACTING GIRECTOR DEPT. OF BUILDING INSPECTION CITY AND COUNTY OF SAN FRANCISCON APPLICATION FOR BUILDING PERMIT NUMBER DEPARTMENT OF BUILDING INSPECTION ADDITIONS, ALTERATIONS OR REPAIRS 7357 APPHCHTIONIS LEREDY MADE FOTHEREPARTMENT OF EULONG INSPECTION SAN BEACTSOD FOR PERMISSION TO BUILD IN ACCORDANCE WITH THE PLANS . AND SPECIFICATIONS SUBMITTED HEREWITH AND FORM 3 D QATHER AGENCIES REVIEW REQUIRED FORM 8 LOVER THE COUNTER ISSUARS OSHA APPHOVAL REQ'D APPROVAL NUMBER: ACCORDING TO THE DESCRIPTION AND FOR THE PURPOSE OBR) HEREINAFTER SET FORTH. TOO NOT WRITE ABOVE THIS UNS TO NUMBER OF PLAN SETS -2735 Colsum 631 3649 FILING FEE RECEIPT NO. (1) STREET ADDRESS OF JOSL 1 DATERLED 166 33 2 att 0 PERMITHO ISSUED ATED COST DF JO 1 400.00 724.06 Ď 109305 1 A. Contes BY DATE: 7 INFORMATION TO BE FURNISHED BY ALL APPLICANTS LEGAL DESCRIPTION OF EXISTING BUILDING OWELLING (5A) NO. OF Stories of Occupancy: BA) DECUP. CLASS (4A) TYPE OF CONSTR. (6A) ND. OF BASEMENTS AND CELLARS (TA) PRESENT USE: 3 MIS: O MULTI UNIT KESID. DESCRIPTION OF BUILDING AFTER PROPOSED ALTERATION E. WINITS: · (5) HO. OF STORIES OF OCCUPANCY: 3 (7) PROPOSED USE (LEGAL USE) (B) OCCUP. CLASS (4) TYPE OF CON (9)NO. OF DWELLING In ~ (+ KESIE ′ ----L TUCT ITEN PLUMBING UTO BUNWA (11) WILL STREET SP/ BE USED DURING CONSTRUCTION? (12) FEFCTBICAL YES YES 0 YES CL YES Ģ TO BE CONSTRUCTED OR ALTERED? WORK TO BE PERFORMED? WORK TO BE PERFORMED? 110 ò 180 EXPIRATION DATE (14) GENERAL CONTRAC PHON PPLICABLE Ø PHONE IFOR CORTACT BY DEPTA BIRC SEP ICROSS OF a-5360 EP4 4.110 41s --.574 REPAIR 451 ER 'c 10 IVING AL (Uprin) ROOM INTOLON ()NI
 YES
 (18) F (12 S-YES, STATE

 NO
 CENTRA LAKE OF RROWT

 YES
 (22) WIL-SUNDING

 YES
 CENTRA LAKE OF RROWT

 NO
 FROPERTY UNE?

 CONSTRUCTION D)
 CONSTRUCTION D)
 ADDITIONAL INFORMATION (19) DOES THIS ALTERATION CREATE DECK OR HORIZ. EXTENSION TO BUILDING (20) IF (19) IS YES, STATE NEW ENDURING FLOOR AREA (17) DOES THIS ALTERATION O YES CREATE ADDITIONAL HEIGHT DR STORY TO BUILDING? YES CI NO EXTENSION TO BUILDING? (23) ANY OTHER EDSTING BLDG. DHOT? (FYES, SNOW NO EXTENSION (FYES, SNOW ON PLOT PLAN) Q 50. FT. 110 (21) WILL SIDEWALK OVER . SUB-SIDEWALK SPACE BE REPAIRED OR ALTERED? (24) DOES THIS ALTERATION CONSTITUTE & CHANGE OF OCCUPANCY? YES D YES 🖸 ND Еľ 110 e CALIF.CERTIFICATE NO (25) ARCHITECT OR ENGINEER (DESIGN CI APPLICABLE のや (25) CONSTRUCTION LENDER TENTER NAME AND BRANCH DESIGNATION IF ANY IF THERE IS NO KNOWN CONSTRUCTION LENDER, ENTER "UNKNOWN" ADDRES PLICABCE NOTICE TO APPLICANT HOLD HVANLESS CLAUSE. The permittee(s) by acceptance of the permit, agree(s) to indemnify and hold harmless the City and County of San Francisco from and against any and all claim, demands and actions for damage resuring term operations under it his permit, regardless of noglemen of the City and County of San Francisco, and to assume the delense of the City and County of San Francisco against all IMPORTANT NOTICES No change shall be made in the character of the occupancy or use without first obtaining a Building Permit authorizing such change. See San Francisco Building Code and San Francisco Housing Permit Code, No portion of building or structure or scatfolding used during construction, to be closer than 60° to any wire containing more than 750 volus See Sec 385, California Penel Code, such claims, domands or actions, In contermity with the provisions of Section 3800 of the Labor Code of the State of California, the applicant shat have covariage under (η_i or (η_i) designated below or shall indicate item (η_i), or (η_i), whichever is significable. If however item (η_i) is checked item (η_i) must be checked as well. Mark the appropriate method of compliance below. Pursuant to San Francisco Building Code, the building permit shall be posted on the job. The owner is responsible for approved plans and application being kept al building site. Grade lines as shown on drawings accompanying this application are assumed to be corroct. If actual grade lines are not the same as shown revised drawings showing correct grade lines, core and life together with complete details of relating walls and wall soulings required must be submitted to this department for approva. I hereby aftirm under penalty of perjury one of the following declarations: Have and will maintain a certificate of consent to self-inure for worker's compensation, as provided by Section 3200 of the Labor Code, for the performance the work for which this permit is issued. 0 ANY STIPULATION REQUIRED HEREIN OR BY CODE MAY BE APPEALED. BUILDING NOT TO BE OCCUPIED UNTIL CENTRICATE OF FINAL COMPLETION IS POSTED ON THE BUILDING OR PERMIT OF OCCUPANCY GRANTED, WHEN REQUIRED. I have and wit malinian workers' comportantion insurance, as required by Saction 3700 of the Labor Code, for the performance of the work for which this permit is issued. My workers' compensation insurance carrier and policy number are: () ١L APPROVAL OF THIS APPLICATION DOES NOT CONSTITUTE AN INSORIUS WIRING OR PLUMBING INSTALLATIONS. A SEPARATE PERMIT FOR THE WIRING AND PLUMBING MUST BE OSTAINED. SEPARATE PERMITS ARE BEQUIRED IF ANSWER IS PYES' TO ANY OF ABOVE OUESTIONS (10) (11) (12) (13) (22) OR (24). Carrier Policy Number THIS IS NOT A BUILDING PERMIT, NO WORK SHALL BE STARTED UNTIL A BUILDING PERMIT IS III. The cost of the work to be done is \$100 or less. 1. The coards in an other outs of the work for which this permit is issued, I shall not employ any percon in any manner so as to become subject to the worker's compensation have of California. I further acknowledge that I understand that in the event that I should become subject to the worker's compensation provisions of the Labor Code of California and fail to comply formith with the provisions of the Labor Code of California and fail to comply formith with the provisions of the Labor Code, that the permit herein app3ed for shall be deemed revoked. In dwettings all insulating materials must have a clearance of not less than two inches from at electrics? when or equipment. CHECK APPROPRIATE BOX (2) OWNER DARCHITECT DLESSEE DAGENT CONTRACTOR ENGINEER I certify as the trainer (or the agent for the own which this permit is issued, I will employ a con compensation laws of California and who are 13 APPLICANT'S CERTIFICATION IHEREBY CERTIFY AND AGREE THAT IF A REMAIN IS ISSUED FOR THE CONSTRUCTION DESCRIBED IN THIS APPLICATION, ALL THE PROVISIONS OF THE PERIMIT AND ALL LAWS AND ORDUNANCES THERETO YILL BE COMPLED WITH. anya 24 OL. 9003-03 (REV, 1/02) 2364

<u>0</u>	AN	-		
OFFICIAI	/314	•		
<u></u>	٦,F			
Þ	1		THE REPORT OF THE POINT OF THE	
o D	EP7		INT OF PPROVED	
	UILD		PECTION Dent of Building Insp 10	
Ľ.			SEP 2 3 2000 SEP 2 3 2000	
			SEP 2 3 2000 STUDY AND UP SET TO A STUDY AND FOR ANY STUDY AND STOPE OF	
		-	DIRECTOR	
•			DIRECTOR CEFERMIT OBSERVED COMMUNICATED TOX DEPT OF BUILDING INSPECTION AND SMOKE DETEOTORIES PER SEC. STOLET IF VALUA-	
		-	DEPT OF BOILDING ING THE AND COUNTY OF SAN FRANCISCO	-
			DIFECTOR INSPECTION AND SMOKE DIFECTORIES PER SEC. SHOP IF VALUATION OF BUILDING INSPECTION AND ESTIMATION FOR BUILDING PERMIT ADDITIONS, ALTERATIONS OR REPAIRS DEPARTMENT OF BUILDING INSPECTION	
			APPLICATION FOR BUILDING PERMIT ADDITIONS, ALTERATIONS OR REPAIRS APPLICATION IS HEREBY MADE TO THE DEPARTMENT OF APPLICATION IS HEREBY MADE TO THE DEPARTMENT OF APPLICATION FOR BUILDING INSPECTION	
			FORM 8 O OVER-THE-COUNTER ISSUANCE	
			FORM 8 OVER-THE-COUNTER ISSUANCE DATE PLANS AND SPECIFICATIONS SUBMITTED HEREWITH AND ACCORDING TO THE DESCRIPTION AND FOR THE PURPOSE HEREINATE SET OF THE DESCRIPTION AND FOR THE DESCRIPTI	
		T	DATE PALED / PALING FEE RECEIPTING UNATIONAL OF JOB	
			9/23/00 2735 Tasoms 3640 31 "	
	•		refer to: 1912237 9-1300 2000 400 (m) Revise cost.	
			INFORMATION TO BE FURNISHED BY ALL APPLICANTS	
			/ LEGAL DESCRIPTION OF EXISTING BUILDING 3/LS, 3/APF, /8 AMS.	
		ward 70 ¹⁷ 0	Interpretations in anno of animo of property use 3 UNIT BUILDING another and animo of animo of animo of the second animo of th	
			DESCRIPTION OF BUILDING AFTER PROPOSED ALTERATION	•
			141 MAGGECONSTR. BING OF 16100.00 101 MAGGERSTS DISEALUSE 3 UTV IT ISCHE, 181000000 DASS COMP. OF DISEALUSE 3 UTV IT ISCHE, 181000000 DASS COMP. OF DISEALUSE 3 UTV IT ISCHE, 181000000 DASS COMP. OF DISEALUSE 3	
			The started branese how we started that the started and the started and the started branese how we started be and the started and the started between the started by the st	
			Image: Total construction YES YES <td></td>	
			SHIRE INC. 647 21° AUE 94/21 387-0917 56/658 3/31/01	
		1	The and the second of the more proceeding the for contract of the second	
		· · · · ·	(10) WHETE IN DESCRIPTION OF ALL MORE TO BE PERFORMED WHOLE THIS APPLICATION (REFERENCE TO PLUSIES KNT) SUFFICESHT)	-
			KEMUDEL, BATHROOM, WORK on W W 2735 Folson.	
			(NEW FICTURES EFF (N) SHEET EDOCKS)	
		· *	ADDITIONAL INFORMATION	
			ORISTORYTO BULLONG? NO CENTER UNE OF FRONT rt. ExtEnsion to bulcond? NO Ploton Assist Construction Ploton Assist Construction BO Fr. 011 WILL SOCEMUL SOCEM	
			empositive socie e YES 0] Constituite a clusse e YES 0] Constituite a clusse YES 0] Constite a clusse YES 0] Constituite a clusse YES 0] Const	
			BEPHATSIB 2733 FOCSOM ST. 94110 C. MEG	
	•		IMPORTANT NOTICES NOTICE TO APPLICANT	
			No change shall be made in the character of the occupancy or use without first obtaming a Building Permit autimizing such charge. See San Frencisco Building Code and San Frencisco Housing Code.	
		Ī	Code. No portion of building or structure or scaffolding used during construction, to be closer than 6 0' to any wine containing more than 750 viets. See See 385, California Panal Code.	
			Pursuant to San Francisco Building Code, the building parmit shall be posted on the job owner is responsible for approximable for approximation approximation for the format of the form	
			Grade lines as shown on drawings accompanying this application are assumed to be correct. If Mark the appropriate milliod of compliance below, addue to the same as shown environment of drawings showing correct and the next state.	
			and liss logatinar with complete details of relation walls and wall footings roduced must be submitted to this dopantment for approval.	
			BUILDING NOT TO BE OCCUPIED UNTIL CERTIFICATE OF FINAL COMPLETION IS POSTED	
		-	ON THE BUILDING OR PERMIT OF OCCUPANCY GRANTED, WHEN REQUIRED. APPROVAL OF THIS APPLICATION DOES NOT CONSTITUTE AN APPROVAL FOR THE	
			ELECTRICAL WIRING ON PLUMBING INSTALLATIONS. A SEPARATE PERMIT FOR THE WIRING AND PLUMBING MUST BE OBTAINED SEPARATE PERMITS ARE REQUIRED IF ANSWERIS, YES' TO ANY OF ABOVE DUESTIONS (10) (11) (12) (13) (20) (20) (21)	
			ANSWERDS TEST ID ANY OF ABOVE DUESTIDINS (10) (11) (12) (13) (22) OR (24) THIS IS NOT A BUILDING PERMIT. NO WORK SHALL BE STARTED UNTIL A BUILDING PERMITS ISSUED () III, The cost of the work to be done is \$100 or lass.	
			in develops at insulang materials must have a cleanance of not less than two inches from at 1 V. I confy that in the performance of the work for which this permit is issued, I shall not inches the advectory of the state of the	
			COMPANIANTE POY	
			JACHITECT Labor Code that labo	
			LICONTRACTOR JENGINEER () V I could as the owner (or the agent lor the owner) that in the performance of the work for which this permit is sessed, I will employ a contractor who complete with the work after contractorial makes of contractor who complete with the	
			APPLICANT'S CERTIFICATION works delige submit han by circle and with the certain and with the	
			AND ORDINANCES THERE TO WILL BE COUPLED WITH	
			sold-da (REV 1.66)	
	•			

•

SAN FRANCISCO	
B LT MAT MILLET OT BOUND HELDINE ADDIT	NTIAL NON-STRUCTURAL A REPAIR WORK ONLY A OR BETTER BUILDING INSPECTOR MAY B IONAL PERMIT(S) AND/OR PLANS FOR B AL WORK OR FOR ANY WORK BEYOND C THIS PERMIT C DETECTOR(S) PER SECTION 907 2 10 5 C TION EXCEEDS \$1000 00 C
PROVIDE SMOKE	DETECTOR(S) PER SECTION 907 2 10 5 TION EXCEEDS \$1000 00
W 200449382 1415	SE 06 CT
APPLICATION FOR BUILDING FERMIT ADDITIONS, ALTERATIONS OF REPAIR	CITY AND COUNTY OF SAN FRANCISCO
ADDITIONS MITTERTURY SOR REPAIR DIRECTORY BUILDING FORM 3 OTHER AGENCIES REVIEW REQUIRE	D BUILDING INSPECTION OF SAN FRANCISCO FOR
FORM 8 X OVER THE COUNTER ISSUANCE	AND SPECIFICATIONS SUBMITTED HEREWITH AND ACCORDING TO THE DESCRIPTION AND FOR THE PURPOSE HEREINAFTER SET FORTH WRITE ABOVE THIS LEVE ¥ 2731- 2735 ESSOF JOB ESSOF JO
DATE FILED FILMO FEE RECEPT KD (I) STREET ADDR	AND SPECIFICATIONS SUBMIT TED HEHEWITH AND ACCORDING TO THE DESCRIPTION AND FOR THE PURPOSE HEREINAFTER SET FORTH WRITE ABOVE THIS LANE V 2731- 2735 ESSOFJON BLOCK ALOT BLOCK ALOT BLOCK ALOT
7/23/078 277 PERMIT NO 1 16 11 19 JUL 2 3 2008 8 00	The Boost That all I
INFORMATION T	O BE FURNISHED BY ALL APPLICANTS
(4A) TYPE OF CONSTR (5A) NO OF (6A) HO OF (7A) PRESEN	Chiption of Existing Building
	BUILDING AFTER PROPOSED ALTERATION 774
IT STORES OF 3 ARSHMATS D RC STORES OF 3 AND CELLARS D RC STORES OF 3 AND CELLARS D RC STORES FRACE	Identel APT APP-2 UNTS 3
OR ALTERED? NO ES CONSTRUCTION?	VES CI WORK TO SE VES CI WORK TO SE VES CI NO XI PERFORMENT NO XI PERFORMENT NO XI ZE PHONE CALIFUC NO EXPRATION DATE
Poy Owner (15) OWNER LESSE (CRICGE CHICKE) ADDRESS DUD CHICKEN 2731 Fr	ZP BIRGE PHONE (FOR CONTACT BY DEPT)
(10) WRITE IN DESCRIPTION OF ALL WORK TO BE PERFORMED UNDER THIS APPLICATION (REFER	
Sens than 50% @ peak	
NO CHANNER TO	sour or windows
	DITIONAL INFORMATION
(17) DOES THIS ALTERATION OREATE ADDITIONAL KEICHT YES CI (18) YES STATE NEW HEIGHT AT	(10) DOES THIS ALTERATION CREATE DEEX OR HARIZ YES CI (20) IF (10) IS YES STATE NEW GROUND
CONTRACTOR DESCRIPTION DESCRIP	FT EXTENSION TO BUILDONG? NO TAL FLOOR AFEA S0 FT VER C201AW OTHER DOSTING BUDOL PROVIDED THE ALTERATION C201AW OTHER DOSTING AT EACH ADDRESS C201AW OTHER TO STANDARD
(25) CONSTRUCTION LENDER (ENTER NAME AND BRANCH DESIGNATION IF ANY IF THERE IS NO KNOWN CONSTRUCTION LENDER ENTER "UNWOWN)	AODRESS
IMPORTANT NOTICES No change shell be made in the character of the occupancy or servicitous finit obtail in Permit authoriting such change See San Francisco Building Gode and San Francisco	NOTICE TO APPLICANT g & Holding HOLD HARMLESS CLAUSE The permittee(a) by acceptance of the permit by each to indem fy a d Housi g h id harmless the City and Cox by of Sa. Factors for marks grainet any and all carm demands a d
Code No portio el bifol gratinica a scattola gradidantegio structio to bicler a y wive contabiling more bran 750 volta See Sec 365 Californi Per al Cod	action for damages reaching it is no perside a unite this permit equivaless of adjustments of the City and Do try of Bon Francisco and the assume the piers so this City a County of Son Francesco against eit ch of Irms demands cit in
P reserve to Ban Francisco Bu King Code the building permit shill be possed the job owner is responsible for approved plane and applicatio being kept at building site Grade know as shown or drawings accompanying this policatio as assumed to build actual grade ince are not be sense as shown existed drawings showing control grade i	¹⁰ applicant shall have cover age u de (i) o (i) d signated below o shall all cate term (iii) o (iv) (v) which were large could be (if nonverse) it and (v) is checked it and (v) mult be checked as well. Mark the match of a complex as below.
d faits together with complete details of with 1 g well nd well hooting and lived must submitted to this department for experiment ANY STIPLIANTON REQUIRED HEREIN OR BY COOR MAY BE APPEALED	D D
BUILDING NOT TO BE OCCUPED UNIT CENTREATE OF FINAL CONFLICTION IS PC ON THE RULDING ON PERMIT OF OCCUPANCY GRANTED WHEN RECURRED APPROVAL OF THE APPLICATION DOES NOT CONSTITUTE AN APPROVAL FOR THE	It have a divit mentain workers compensation insure ce as included by Social 3700 of the Labo Code for the performance of the work for which this permit is studd. My workers ELECTRICAL compensation is use a certain and packy number res
WRING OR PLUMBING INSTALLATIONS A BEPARATE PERMIT FOR THE WRING AN MUST BE OBTINED BEPARATE PERMITS ARE REQUIRED IF ANSWER IS "YES" TO A Above Cuestions ((d) (11) (12) (13) (22) (24) THIS IS NOT A BUILDING PERMIT. NO WORK SHALL BE STARTED UNTIL A BUILDING	WY OF Policy N raber
1534.ED I divedings all insulating motorials music bave a dis na ce of of issuinan two (chea fr electings) where or aquipment	()/ IV i pertify that I the performance of the work for which this permit is issued i shall not employ
CHECK APPROPRIATE BOX	compty isotherin with the providents of Beccino 3800 of the Labor Code that the permit hyperin applied for shall be deemed revioled V i carity as the owner (o. the agent to the owner) that is it performs are of the work for
APPLICANTS CERTIFICATION I HEREBY CENTRY AND ADDRE THAT IF A FEMALTS ISSUED FOR THE CONSTRUCT DESCRIBED IN THE APPLICATION ALL THE PROVISIONS OF THE FEMALT AND ALL	which this perform is estuad I will employ a contractor who complies with the workson compensation takes all callwhome and who prior to the commensation and the prior the commensation of the an completed conjust this form with the Central Permet B resu
DESCRIBED IN THE APPLICATION ALL THE PHODISIONS DE THE PERMIT AND ALL I AND ORDINANCES THERETO WILL BE COMPLED WITH 9003-03 (REV 1/02)	SG 1 1 Application Ag ne Card
	2366

	SAN FRAI	NCISCO APPROVED III 88	
		DEC - 6 2012	
	ODEPARTM	DEC - 6 2012	
		Nonosetti Manager	
	×	TOMC. HUI, S.E., ACTING DIRECTOR	
		M 16 DEPT. OF BUILDING INSPECTION	
		APPLICATION FOR BUILDING PERMIT CITY AND COUNTY OF SAN FRANCISCO	
		APPLICATION FOR BUILDING PERMIT ADDITIONS, ALTERATIONS OR REPAIRS ADDITIONS, ALTERATIONS OR REPAIRS APPLICATION IS HEREBY MADE TO THE DEPARTMENT OF	
		FORM 3 TO OTHER AGENCIES REVIEW REQUIRED BUILDING INSPECTION OF SAN FRANCISCO FOR PERMISSION TO BUILD IN ACCORDANCE WITH THE PLANS	
		FORM 8 OVER-THE COUNTER ISSUANCE	
		- NUMBER OF PLAN SETS () HEREINAFTEN BET FORTH. 2731-2735 761-57	
		FORM 8 A OVER-THE COUNTER ISSUANCE AND SPECIFICATIONS SUBMITTED HEREWITH AND ACCORDING TO THE DESCRIPTION AND FOR THE PURPOSE HEREINATER SET FORTH. Image: And sets and se	
		12-512 Still 2731 Folson ste 7640-031	
		1281311 12-6-12 25K m 222,000 un 12/6/12	
		INFORMATION TO BE FURNISHED BY ALL APPLICANTS	
		V 3 BURSTER 3 ANDELLAR V RESIDENTIAN 3ULT RATION	
		Momentum Buildors 2762 Filbort St 94/23 750317 4/30/2017	
į.		Wells Farso Mone Mort. 794 Paris St Syn Legnard CA 510-297-7951	
		118) WATTE IN DESCRIPTION DE 40 WHOR TO BE PREPRISED UNDER THAT APPLICATION POPPERATE TO PRIME SO NOT BUIFFICIENT)	
		Kind. To Comply with Nov #200922446.	
		Incorporate performante and railing for history value.	ţ
		Reinoue front gate.	
		ADDITIONAL INFORMATION	
		CREATE ADDITIONAL HEREIT YES C2. HEW NEBERT AT CREATE DECK OF HORIZ. YES C3. HEW EXCLUD Or etory to Bullowey no. 524- Center Line of Homit Ft. Extension to Bullowey no. 524- Roor Asia 64. Ft.	
		121 WILL SECRETAL KOMEN CONTROL A LA MARCINES CONTROL A LA MARCINES CONTROL A LA MARCINES CONTROL A LA MARCINES SUN FACILIZATION NO ALTERNATION N	
		(2) MOVIECT OR DEGREEN (EDCORE) CONSTRUCTION (D) ADDRESS	
			r
		IMPORTANT NOTICES In Visit of the permitting of the compared o	
		Ho particle of building or structure or scalibiding used during construction, to be closer than 60° to Ho particle of building or structure or scalibiding used during construction, to be closer than 60° to Ho particle of building or structure or scalibiding used during construction, to be closer than 60° to Ho particle of building or structure or scalibiding used during construction, to be closer than 60° to Ho particle of building or structure or scalibiding used during construction, to be closer than 60° to Ho particle of building or structure or scalibiding used during construction, to be closer than 60° to Ho particle of building or structure or scalibiding used during construction, to be closer than 60° to Ho particle of building or structure or scalibiding used during construction, to be closer than 60° to Ho particle of building or structure or scalibiding used during construction, to be closer than 60° to Ho particle of building or structure or scalibiding used during construction, to be closer than 60° to Ho particle of building or structure or scalibiding used during construction, to be closer than 60° to Ho particle of building or structure or scalibiding or structure or structure or scalibiding or structure or scalibiding or structure or structure or scalibiding or structure or scalibiding or structure or scalibiding or structure or scalibiding or scalibiding or structure or scalibiding or scalibididing	
		enty wile containing more than 100 yolds Saw San 2005, California Penel Code.	
		Pursuant to Ban Franchico Bulling Code, the bulling permit and be possible for the job. The create it independent is approved plane and application being logist at publicing else. Create it many new provide and the possible for an ensured to be correct. If approximate is applicable to application plane and application in a second second plane (V), cor (V) designated before or after that have (V) as checked is (V), cor (V) designated before or after that have (V) as checked is (V), cor (V) designated before or after that have (V) as checked is (V), cor (V) designated before or after that have (V) as checked is (V), cor (V) designated before or after that have (V) as checked is (V), cor (V) designated before or after that have (V) as checked is (V), cor (V),	
		schall gewählnen benu zwar ein falle state ein einem verdend Gelandige schwarg geste hat von der eine schwarg de schwarg geste ein schwarg eine schwarg de schwarg geste ein schwarg eine schwarg eine Schwarg eine schwarg eine s	
		NURLING NOT TO BE OCCUPIED UNTIL CERTIFICATE OF FAML COMPLETION IS POSITED	
		CM THE BUILDING OR PERMIT OF OCCUPANCY GRAVITED, WHEN RESULTED, APPROVAL OF THE APPROVAL OF THE APPLOY OF DUCTORS AND THE APPROVAL OF THE APPLOY OF DUCTORS AND THE APPLOY OF	
		WEIND OR PLANEDD INSTALLTORS A BEENATE FORTHER WIDDE AND PLINEEING ANDRA CURETAINED SEMANTE PENINTE ARE RECLINED IN ANSWER IS YEEP TO ANY OF ADDR CURETIONS ON (11) (13) (13) (23) CO (24).	
		THES IN MOT A MULCOMES PERMIT. HIS WORK SHALL BE STATTED UNTE A SULLIMAD FERMIT IS [] II. The cost of the work to be designed at the cost of the work to be designed at the cost of the section of the se	
		in dealings all statisfic metaling metaling metaling metaling metaling metaling metaling and the statistic statistic metaling metaling and the statistic statistic metaling metaling and the statistic statistic statistics and the statistic statistics and the statistic statistics and the statistics a	
		CONTRACTOR DENDEER () V. Londby as the owner for the performance of the work for the performance of the work for which the performance of the work	
		I HENERY CERTIFY AND AGINE THAY IF A PERMIT IS ISSUED FOR THE CONSTRUCTION	
		S003-00 (REV. 1/02) Deta	
	1	2367	

.

FICIAL O DEPARTA	I CI S.CO	Dept. of Buildin SEP 17 20			<i>NEE ENDER</i>	BLDG. 3/8 FORM SEP 17
Ъ[· · · · · · · · · · · · · · · · · · ·		the		· ·	
	NN	TOM C. HUI, S. AOTING DIRECT OF BUILDING IN	ng			
		BUILDING PERMIT ATIONS OR REPAIRS	DEPART	ND COUNTY OF SAN IMENT OF BUILDING Is hereby made to ti Pection of San Fran	INSPECTION IE DEPARTMENT OF	104 NUMBER
	FORM 3 CO OTHER AGE	NCIES REVIEW REQUIRED	PERMISSION AND SPECIFIC	TO BUILD IN ACCORDAN ACTIONS SUBMITTED HE TO THE DESCRIPTION A	ICE WITH THE PLANS REWITH AND	
	9	DI AN SETS 5	HEREINAFTER	SET FORTH.	WFOR INEFORME.	APPROVAL RE
		HECEPTING. (1) STREET ADDRESS	IOT WRITE ABOVE TI		(ALUT	
,	9/17/13 PERMITING ISSUED	2735 F	olsom st	B) REVISED COST.	40/031	APPROVAL REQTO CO
	1304004 9-	17-13 \$150,0		- dilla	D ARE 9/17/	3
•		INFORMATION TO I	BE FURNISHED		TS	
	(44) TYPE OF CONSTR. (SA) NO. OF STORIES OF DOCUPANCY: 3	(6A) NO. OF (7A) PRESENT			(BA) OCCUPI CLASS	(BA) NO. OF DWELLING 2
		DESCRIPTION OF BI	JILDING AFTER P	ROPOSED ALTERATIO		
	(4) TYPE OF CONSTR. (5) NO. OF STORIES OF OCCUPANOT: 3	AND CELLARS: 0 3 UN	INT REGIL	ENTIAL	CO DECUR CLASS	UNITS: 3
	(10) IS AUTO RUNWAY TO BE CONSTRUCTED OR ALTERED?	YES Q (11) WILL STREET SPACE BE USED DURING CONSTRUCTION?	TES CI (12) EI WORK NO PERFO	COTOIPAS	YESXI (13) PLUMBINA WORK TO BE NO D PERFORMENT	YESXA NO D
	(14) DENERAL CONTRACTOR	Realities 70	FAT	7/5 6017548 ~	the second s	EXPIRATION DATE
	(15 WINER - 1455EE (CROSS OUT ONE)	ADDRESS	21P	BTRC#	PHONE (FOR CONTA	CT BY DEPT.)
	(18) WHITE IN DESCRIPTION OF ALL WORD	C 500 SPEAP			7405	415.299.7912
-	FOUNDATION R	EPLACEMENT	· · · · ·			
	INTEPIOR REM		STDRY A	ND ASSOCIAT	ED STRUCT	UPAL WORK
	PEMODEL KITC	HENG AND BAT	IRCOMS,	ADD BATH		
		ADI	HTIONAL INFORM	INTION		
	(17) DOES THIS ALTERATION CREATE ADDITIONAL HEIGHT	YES [] (18) IF (17) IS YES, STATE	(19) DO CREATE	ES THIS ALTERATION DECK OR HORIZ.	YES (1) (20) IF (18) IS YES, NEW GROUND	STATE
	(24) Writt Constituted & Course	NO XO VES [1] (22) WILL BUILDING EXTERO BEYOND		KON TO BUILDING? IY DIHEH EXISTING BLDD. 7 (df Yes, skow 17 plan)	NO XI FLOOR AREA YES CI (24) DOES THIS ALL CONSTITUTE A	ERATION YES CI
	REPAIRED ON ALTERED? (25) ARCHITECT ON ENGINEER (DESIGN C	NO (X) PROPERTY LINE?	ADDRESS		NO X OF OCCUPANC CALLE, CENTER	17 NU Va
	120) CONSTRUCTION LENDER (ENTER NAM 17 THERE IS NO KNOWA CONSTRUCTION I	HE AND BRANCH DESIGNATION IF ANY.	ST SUITE 4	ADDRESS	07_0276	646
		ITANT NOTICES	······································	NOTIC	TO APPLICANT	
		occupancy or two without first obtaining a Balidin	the City at	ALESS CLAUSE. The permittee(a) by an id County of San Francisco from and an	ceptance of the permit, agree(s) to pittle any and all cisiens, demands	and autions for democrats
	nonteining more than 750 voite. See Sec 385, 54		way way Assume th	rom operations under this permit, roga a defense of the Oily and County of Ban ity with the provisions of Section 3800	Francisco ageinat all such cleima,	demanda or actions,
	responsible for approved plans and application	diding permit struk be posised on the job. The owner being kept at bolicing wite. In this application are assumed to be correct. If ac	Live work whichever	ny with an particular of becaut accord w's compensation coverage inder () o is applicable. It however that (V) is of compliance below,	r (ii) deslokted below or skall ind	cabe dana fill), (16), or (V),
	Anies are soft the sales as shown, resided drawin dataits of rateining walls and well footings must	ops abovelog corract grade Rener, cots and fills, and the submitted in Edu department for approval.	complete	the period of periods of the period of the p	following declarations:	
		TE OF FULL COMPLETION & POSTED ON THE BUILD		I have and will maintain a contilicate m by Section 3700 of the Labor Code, for	consent to soll-insure for worker the performance of the work for w	a companyation, as provided which this permit is inspect.
	FLICHBING INSTALLATIONS, A BEPARATE PERMI	NEO. Istitute an Approxal for the electrical wiri) T for the wiring and plumbing anothe ortau 15 "tes" to any dr andye questions (10) (11) (12	e chi Iel,	i have and will maketake worker's com Code, for the performance of the work instigatos carrier and policy number a	ter which this permit is issued. Hy	y Section 3700 of the Labor Worker's Compensation
	DR [24].	IL BE STARTED UNITE, A BUILDANG PERMIT IS ISSUE	0.	Carrier Policy Number		
	in cheelings, all insulting materials must have whos of souldment.	n closence of not lose they two lockes from all ale	that when	The cost of the work to be done is \$100 I cently that is the performance of the	work for which this permit is issue	d, i abağınd amploy
	CHEXAPPOPRIATE EOX	ICHITECT	•	any person in any manner so as to bec I further solvrowindge that I understan companization provisions of the Labor	that in the avent that i should be body of California and fail to compi	come subject to the worker's y forthwith with the
	O LESSEE O AC O CONTRACTOR O EN	ient Igineer	() \$	provisions of Section 3800 of the Labor Leastify as the swaper (or the agent for	Code, that the permit herein apple the permet's that in the performance	od for shall be deemed revoked. of the work for which
	I REMERY GENTIFY AND ADREE THAT IF A PERM Application, All the provisions of the per	T'S CERTIFICATION It is issued for the construction described int and all laws and originalizes thereig v	IN THIS	this permit is instead, I will employ a co of Gullionia and who, prior to the com- with the permit Sursey.	niracion who complies with the sec	ricer's companyation is wa
	COMPLIED WITH.	···· ···· ···· ···· ···· ···· ····		Applicant or Agent		\$17413
	Rey DIV13		OFFICE COPY	n A Lonaris an Liffert?	2	- + 1

i

. ...

OFFICIAL OFFICIAL COPY	JAN 2 9 2013
	TOM C. HUI, S.E.
	APPLICATION FOR BUILDING PERMIT ADDITIONS, ALTERATIONS OR REPAIRS APPLICATION IS HEREBY MADE TO THE DEPARTMENT OF
	FORM 3 COTHER AGENCIES REVIEW REQUIRED BUILDING INSPECTION OF SAN FRANCISCO FOR
	FORM 8 D OTHER AGENCIES REVIEW REQUIRED PERMISSION TO BUILD IN ACCORDANCE WITH THE PLANS FORM 8 D OVER-THE COUNTER ISSUANCE AND SPECIFICATIONS SUBMITTED HEREMITH AND ACCORDING TO THE DESCRIPTION AND FOR THE PURPOSE
	FORM 8.12 OVER-THE COUNTER ISSUANCE AND SPECIFICATIONS SUGMITTED HEREWITH AND AND SPECIFICATIONS SUGMITTED HEREWITH AND AND FOR THE DESCRIPTION AND FOR THE PURPOSE HEREINAFTER SET FORTH. MILLING VID NOT WHITE ADDRET MARKED & ADD FOR THE UP ADDRET MARKED & ADD FOR THE DESCRIPTION AND FOR THE PURPOSE HEREINAFTER SET FORTH. MILLING INTERNET PURPOSE (1-29-13)
	FORM 0. ZO OVER-THE COUNTER ISSUANCE AND SPECIFICATIONS SUBMITTED HEREWITH AND ACCORDING TO THE DESCRIPTION AND FOR THE PURPOSE
	1285008 1-29-13 -15000 pr 222,000 - 1/29/13
	INFORMATION TO BE FURNISHED BY ALL APPLICANTS
-	
	V-B ADDRESS OF BUILDING AFTER PROPOSED ALTERATION
	NTHEOFOCIATING BAND, OF BAND, OF AND AND A PARTMENT - 3 DWELLING R-2 WILLING 3
	(12)第14/17 21/2014/21 12 12 12 12 12 12 12 12 12 12 12 12 1
•	POWERNAL COMMAND SS VOIMAN \$ SF. MANNE CHEUCHA BORNADONNE PEGALSCAS CASTLE CONSTRANCTION SF. AMININ 742941 11/30/13
	WAIAHEAD LLC 500 SPEAR # 303 SF CA 94105 415.299.7912
	(13 WATE IN CACHENDING ALL NOW TO REPORTED AND AND AND AND AND AND AND AND AND AN
	MODIFICATIONS FOR CODE COMPLIANCE. FRONT FEAR STAIR
	NOV COPPECTION ITEMS ON THE FOLLOWING COMPLAINTS: 2011 755735 2011 76254: 20127174: 200922446: 200448382: 201265801
	201176254; 20127174; 200922446; 200448382; 20126580
	ADDATEONAL INFORMATION 10700551753.417543000 CHART ADDATES 10700551753.417543000 CHART ADDATES 1070051755 1070051755 1070051755 1070051755 1070051755 1070051755 1070051755 1070051755 1070051755 1070051755 1070051755 1070051755 1070051755 1070051755 107005175 107005175 107005175 1070051755 107005175 107005 107005175 107005175 107005175 107005175 107005175 107005175 107005175 107005175 107005175 107005175 107005175 107005175 107005175 107005175 107005175 107005175 107005175 107005175 107005 107005175 107005175 107005175 107005175 107005175 107005 107005175 107005175 107005 1070
	DR BITGHY TO BULLOWNY NO ANT EXAMPLE OF FRONT FT. EXTREMON TO BULLOWNY NO ANT PLAN AND AND ANT
	ADVINCE ON ADVINCE OF NO. ADVINCE OF
	TFA 2325 3RD ST GULUEEUS SF CA 94107 027646
	IMPORTANT NOTICES NOTICE TO APPLICANT Notice to apply the second
ب	No parties of fulling or structure or scattering and darty construction, in is down that IV to Require of fulling or structure or scattering of the City or County of San Provider, and the City of County of
	The second secon
	actival grants have you want to some as there may all denoting descring point later. City and the significant set on the source of the following including only and having point later of the source of the following including and the source of the following and the source of the following including and the source of the following and the source of
	ANY STRULATOR REQUIRED HEREN OR BY CODE HAY BE APPEALED. READERS NOT TO BE OCCUPED WITH COSTINGATE OF FINAL COMPLETION IF PORTED ON THE BLACK OCCUPED WITH COSTINGATE OF FINAL COMPLETION IF PORTED ON THE BLACK OF CONCLUSING AND IN A STRUCT OF THE ADDRESS OF THE DESTINGTION OF THE DESTINGT OF TH
	IRALDWEINE NOT TO BE OCCUPEED UNTL DESTIFICATE OF FINAL CONCEPTIONED FORTED (.) I. Ibase and will institute workaal expression insurance, at required by Dealog 2000 of the Lator Code, for the partments of the work the partments APPROVAL CF THE APPLICATEDE DOES NOT CONSTITUTE AN APPROVAL FOR THE ELECTICAL WINNES ON PLIANEDS BERTALATIONS A BEPARTE FINAL TOST THE WINDOW AND FOR THE ELECTICAL WINNES ON PLIANEDS BERTALATIONS A BEPARTE FINAL FOR THE WINDOW AND FOR THE ELECTICAL WINNES ON PLIANEDS BERTALATIONS A BEPARTE FINAL FOR THE WINDOW AND FOR THE ELECTICAL WINNES ON PLIANEDS BERTALATIONS A BEPARTE FINAL FOR THE WINDOW AND FOR THE ELECTICAL WINNES ON PLIANEDS BERTALATIONS A BEPARTE FINAL FOR THE WINDOW AND FOR THE ELECTICAL CONTENT.
	ASCINE OLIGENTICING (15) (15) (15) (15) (15) (15) (15) (15)
	by deadlogs and backdading materiality materiality materials of an experiment background of an experiment of
~.	CREAR APPROPRIATE BOX CONSIGNATION OF A DEVICE
	INTERANCE OF THE AND ADDRESS THAT IS A PERMIT IS DESILDED FOR THE CONSTITUTION DESCRIPTION IN THE APPRILT IS DESILDED FOR THE CONSTITUTION AND DESCRIPTION IN LISE CONFLICTION IN LISE CONFLICTION AND ALL LIANDS AND DESCRIPTION IN LISE CONFLICTION IN LISE CONFLICTION AND ALL LIANDS AND DESCRIPTION IN LISE CONFLICTION IN LISE CONFLICTION AND ALL LIANDS AND DESCRIPTION IN LISE CONFLICTION IN LISE CONFLICTION AND ALL LIANDS
2	OFFICE COPY 2369

	• • • • • • • • • • • • • • • • • • •	
JI JI		· · ·
DEPARTA BUILDING II	A E N T O F MSPECTION JUN 2 0 2013	
	JUN 2 0 2013	
	N/V ACTING DIRECTION ACTING DIRECTION	:
	APPLICATION FOR BUILDING PERMIT ADDITIONS, ALTERATIONS OR REPAIRS ADDITIONS OF REPAIRS	•
	FORM S COTHER AGENCIES REVIEW REQUIRED APPLICATION IS HEREBY MADE TO THE DEPARTMENT OF SUBJECTION OF SAN FRANCISCO FOR PERMISSION TO BUILD IN ACCORDANCE WITH THE PLANS	
	FORM 8 1 OVER-THE COUNTER ISSUANCE, AND SPECIFICATIONS SUBMITTED HEREWITH AND ACCORDING TO THE DESCRIPTION AND FOR THE PURPOSE	:
	NUMBER OF PLAN SETS VOONT WATE ANOVE THIS LINE V	
	6/20/13 2731-2735 Folsom ST 3640/031	·.
	1296379 6-20-13 #5,000 FLATE 6/20/13	
		•
	DESCRIPTION OF BUILDING AFTER PROPOSED ALTERATION (11/2)	
	58 interest of 3 interest of 3 confirmed Approx April 2 interest of 3 confirmed interest of 3 confirme	
	TO RECOMMENDED TO DI ELECTRONICE VIA DE MONTOR VIA DE MONTOR VIA DE MONTOR VIA DE MONTOR VIA DE DI MARCANEST IO DE TRANSMET IN DI DI ELECTRONICE VIA DI DI MARCANEST IO DE TRANSMET IN ELECTRONICE DI MARCANEST IO DE PEGASSAS Buildars SS DORMAN AUE SF CA 742941 11/30/13	
	113 DIMER LIDBE (MOMBAUTOR) ADDRESS 500 SPEAK ST #302 BITCH MOMBAUTOR) / WAI-AHEAD LLC 2737-2735 FOLS AN ST SFCA 415-299-7412	
	(14) WHITE HOSSING TO BE ALL WOR TO BE ADDINES THE AMERICAN THE AMERICAN POLICIES TO PLACE BIND ELEMENTS OF THE ADDING ALL WOR TO BE ADDING TO BE AD	
•	ELECTRICAL @ LIVINGING AREAS. REPLACE of NEW Sheetnam 1. MAIN/P ALL SWATS	
	ADDITICINAL INFORMATION (77) DEPENDENTING ALTERATION (77) DEPEND	
	DIS STORY TO BULGARDY NO 22 RECORDER TO BUT FILLING FINANT FT. EXTENSION TO BULGARDY NO 22 RECORDER TABLES AND	•
	(23) MONTER OR EXCHER DEMAND CONTRECTOR (3) ADDRESS CALE CONTRACTE ID.	•
	INPORTANT NOTICES NOTICE TO APPLICANT	
	No charge shall be made in the charatter of the constancy or see effects first elevating & Delify Parally withouting such always. Here the Paralles halling Cade and Den Presches Neurois (County of the Paralles Sec County of the Paralle	
	No province of building or structures are scalabiling used during construction, to be closer than 90° to structure and memory and the structure and th	
	OutData have as determined as a determined as a constrained to be served. If a served of the served	
	ANY STRULATED NECLIFED HEREIN OF BY CODE MAY BE APPEALED. BULEWED NOT TO BE CODERED WITL CENTRATE OF FRAM, COMPLETION IS POSTED ON THE BULEWED APPEALED OF DOCUMED UNTL CENTRATE OF FRAM, COMPLETION IS POSTED ON THE BULEWED APPEALED OF DOCUMENT OF FORMATION STRUCTURES () I T. These and will mainted organization transmiss, an inspired by Section 3700 of the Completion of t	
	APPROVAL OF THE AVELATION DOES NOT CONSTITUTE AN APPROVAL FOR THE ELECTRICAL WINNE OF PLANENDA INSTALLATIONE, A SEMANTIFY PERMIT FOR THE WINNE AND PLANENG MUIT BE DEPANDED BEFANDER PROVIDE PUBLICER OF ANDRESS IN "YOF TO MAY OF ACOVER CONSTITUTE (11) (12) (13) (12) (12) (12) (12) (12) (12) (12) (12	: ?
	THER IN NOT A detailable PERMIT, NO WORK SHILL BE STATTED UNTIL A BUILDING PERMIT IS () 10, The sould at the work to be deep is \$100 or last.	1 •
	HNUERS HNUERS	• •
**************************************	CONTRACTOR DEPONDER APPLICANTS CERTIFICATION V. Losses are for the spectra for the professional day used for APPLICANTS CERTIFICATION Applications and provide the spectra for a second sec	1
	DESCRIPTION ALL THE PROVINCING OF THE PERMIT AND ALL LAWS AND CROMMANCES THEORETIC WILL BE COMPLEED WITH, RODGING SPECK, 1000	
	2370	ì

OFFICIAL OF BUILDING IN	SPECTION Tom C. Hui
	TOM C. HUI, S.E. DIRECTOR DEPT. OF BUILDING INSPECTION APPLICATION FOR BUILDING PERMIT ADDITIONS, ALTERATIONS OR REPAIRS FORM 3 - CTOTHER AGENCIES REVIEW REQUIRED FORM 4 - CONSTRAINTS CONTOR TO THE DESCRIPTION AND FOR THE PLANS ACCORDING TO THE ACCORDING TO THE DESCRIPTION AND FOR THE PLANS ACCORDING TO THE DESCRIPTION AND FOR THE PLANS ACCORDING TO THE PLANS ACCORDING TO THE PLANS ACCORDING TO THE ACCORDING TO THE PLANS ACCORDING TO THE ACCORDING TO
	Image: State of the state o
	(4) TYPE OF CONSTR. (5) NO. OF BUNERS OF BUNERS OF BUNERS OF BUNERS OF BUNERS OF BUNERS OF BUNERS OF DECEMPTONICS AND RESOF DECEMPTONICS AND RESOF
	INTERIOR REMODEL AT SECOND & THIRD STORY, ASSOCIATED STRUCTURAL REMODEL LITCHENS & BATH, ADD'BATH AT 2ND STORY BATH AT ALL WORK WITHIN ENEVELOP OF RLDG, NO EXPANSION. WORK @ WITTIN ENEVELOP OF RLDG, NO EXPANSION. WORK @ WITTIN ENEVELOP OF RLDG, NO EXPANSION. MORE DWIT 2733 - 2735 ONLY, UNIT PER FLOOR (E) SC ADDITIONAL INFORMATION 100 DESTING ALTERNOON 100 D
- -	OR STORY TO BULLOWING: NO. 201 EXEMPT LINE OF FROM T EXEMPT LINE OF FROM T EXEMPT LINE OF FROM T EXEMPT LINE OF FROM TO BULLOWING: NO. 201 HELDOR ANEA SULF.1. (21) WILL BUDGHALK OTHER YES D (22) ANY OTHER EXISTING BLUB, WILL BULLOWING: YES D (22) ANY OTHER EXISTING BLUB, WILL BULLOWING: YES D (23) ANY OTHER EXISTING BLUB, WILL BULLOWING: YES D (24) ANY OTHER EXISTING BLUB, WILL BULLOWING: YES D
	Authorizing used change of sharking Code and Ban Prancisco Naviery Code. He partice of Indiding or sharking to construction is to be dealer than 00° to my were structured in the code of the state of the state of the state of the code of the state of the st
	PLUSHING DEFULITION: A DEPARTMENT FOR THE WORKING AND FLUSHMENT KALLT DE OFFINALI. PLUSHING DEFULITION: A DEPARTMENT FOR THE WORKING AND FLUSHMENT DE OFFINALI. DEFINART FLANKT SUB-TERTO DEFINIT AL REDUCTIÓN FOR THE RESULT. DEFINART FLANKT SUB-TERTO DEFINIT AL REDUCTIÓN FOR THE RESULT. DEFINART FLANKT SUB-TERTO DEFINIT AL REDUCTIÓN FOR THE RESULT. DEFINART FLANKT SUB-TERTO DEFINIT AL REDUCTIÓN FOR THE RESULT. DEFINART FLANKT SUB-TERTO DEFINIT AL REDUCTIÓN FOR THE RESULT. DEFINART FLANKT SUB-TERTO DEFINIT AL REDUCTIÓN FOR THE RESULT. DEFINART FLANKT SUB-TERTO DEFINIT AL REDUCTIÓN FOR THE RESULT. DEFINART FLANKT SUB-TERTO DEFINIT AL REDUCTIÓN FOR THE RESULT. DEFINART FLANKT SUB-TERTO DEFINITION DEFINI
• .	APPLICANT'S CERTIFICATION I RESERV CERTIFICATION DESCRIPTION DESCRIPTION DESCRIPTION DESCRIPTION OF THE CONSTRUCTION OF THE CONSTRUCTION OF THE CONSTRUCTION OF THE CONSTRUCTION OF THE CONST



SAN FRANCISCO PLANNING DEPARTMENT

July 26, 2017

Honorable Supervisor Hilary Ronen Ms. Angela Calvillo, Clerk Board of Supervisors City and County of San Francisco City Hall, Room 244 1 Dr. Carlton B. Goodlett Place San Francisco, CA 94102

Re:

Transmittal of Planning Department Case Number 2016-010894DES: 2731-2735 Folsom Street Landmark Designation (Gaughran House) BOS File No: _______ (pending) Historic Preservation Commission Recommendation: <u>Approval</u>

Dear Ms. Calvillo,

On July 19, 2017 the San Francisco Historic Preservation Commission (hereinafter "HPC") conducted a duly noticed public hearing at a regularly scheduled meeting to consider a recommendation for landmark designation of 2731-2735 Folsom Street, known historically as the Gaughran House, to the Board of Supervisors. At the hearing, the HPC voted to <u>approve</u> a resolution to recommend landmark designation pursuant to Article 10 of the Planning Code.

The proposed amendments have been determined to be categorically exempt from environmental review under the California Environmental Quality Act Section 15060(c)(2).

Please find attached documents relating to the HPC's action. If you have any questions or require further information please do not hesitate to contact me.

www.sfplanning.org 2372

Sincerely, Aaron D. Starr

Manager of Legislative Affairs

cc: Erica Major, Office of the Clerk of the Board Andrea Ruiz-Esquide, City Attorney's Office Nate Allbee, Legislative Aide

Attachments (one copy of the following): Draft Article 10 Landmark Designation Ordinance Historic Preservation Commission Resolution Nos. 854, 881 Planning Department Memo dated July, 19, 2017 Planning Department Case Report dated March 15, 2017 Article 10 Landmark Designation Report BOARD OF SUPERVISORS SAN FRANCISCO 2017 JUL 26 AH 10: 28

1650 Mission St. Suite 400 San Francisco, CA 94103-2479

> Reception: 415.558.6378

Fax: 415.558.6409

Planning Information: 415.558.6377 **BOARD of SUPERVISORS**



City Hall 1 Dr. Carlton B. Goodlett Place, Room 244 San Francisco 94102-4689 Tel. No. 554-5184 Fax No. 554-5163 TDD/TTY No. 554-5227

NOTICE OF PUBLIC HEARING

BOARD OF SUPERVISORS OF THE CITY AND COUNTY OF SAN FRANCISCO LAND USE AND TRANSPORTATION COMMITTEE

NOTICE IS HEREBY GIVEN THAT the Land Use and Transportation Committee will hold a public hearing to consider the following proposal and said public hearing will be held as follows, at which time all interested parties may attend and be heard:

Date: November 13, 2017

Time: 1:30 p.m.

Location: Legislative Chamber, Room 250, located at City Hall 1 Dr. Carlton B. Goodlett Place, San Francisco, CA

Subject: File No. 170922. Ordinance amending the Planning Code to designate 2731-2735 Folsom Street (aka Gaughran House), Lot No. 031 in Assessor's Parcel Block No. 3640, as a Landmark under Article 10 of the Planning Code; affirming the Planning Department's determination under the California Environmental Quality Act; and making public necessity, convenience and welfare findings under Planning Code, Section 302, and findings of consistency with the General Plan, and the eight priority policies of Planning Code, Section 101.1.

In accordance with Administrative Code, Section 67.7-1, persons who are unable to attend the hearing on this matter may submit written comments to the City prior to the time the hearing begins. These comments will be made part of the official public record in this matter, and shall be brought to the attention of the members of the Committee. Written comments should be addressed to Angela Calvillo, Clerk of the Board, City Hall, 1 Dr. Carlton B. Goodlett Place, Room 244, San Francisco, CA 94102. Information relating to this matter is available in the Office of the Clerk of the Board. Agenda information relating to this matter will be available for public review on Friday, November 10, 2017.

Angela Calvillo Clerk of the Board

DATED/MAILED/POSTED: November 3, 2017

BOARD of SUPERVISORS



City Hall 1 Dr. Carlton B. Goodlett Place, Room 244 San Francisco 94102-4689 Tel. No. 554-5184 Fax No. 554-5163 TDD/TTY No. 544-5227

PROOF OF MAILING

Legislative File No. 170922

Description of Item(s):

Ordinance amending the Planning Code to designate 2731-2735 Folsom Street (aka Gaughran House), Lot No. 031 in Assessor's Parcel Block No. 3640, as a Landmark under Article 10 of the Planning Code; affirming the Planning Department's determination under the California Environmental Quality Act; and making public necessity, convenience and welfare findings under Planning Code, Section 302, and findings of consistency with the General Plan, and the eight priority policies of Planning Code, Section 101.1.

I, <u>Alisa Somera</u>, an employee of the City and County of San Francisco, mailed the above described document(s) by depositing the sealed items with the United States Postal Service (USPS) with the postage fully prepaid as follows:

Date:	November 2, 2017
Time:	2:54 p.m.
USPS Location:	Repro Pick-up Box in the Clerk of the Board's Office (Rm 244)
Mailbay/Mailalat Diak Lin	Times (if appliable): NI/A

Mailbox/Mailslot Pick-Up Times (if applicable): N/A

Alisa Comer Signature:

Instructions: Upon completion, original must be filed in the above referenced file.