File No.	171251	•	Committee Item No.	3
_			Board Item No.	12

COMMITTEE/BOARD OF SUPERVISORS

AGENDA PACKET CONTENTS LIST

Committee:	Land Use and Transportation Committe	ee Date	January 29 20)18
· ·	pervisors Meeting		FEISRUARY 13	
Cmte Board	pervisors incenting	Date_	TOISHOPINY 3	, == 10
	Motion		•	
HH	Resolution			
	Ordinance			•
	Legislative Digest			
Η Η	Budget and Legislative Analyst Rep	ort.		
님 님	Youth Commission Report	OIL .		
	Introduction Form	•	•••	
	· · · · · · · · · · · · · · · · · · ·	dlar Da	nort	
	Department/Agency Cover Letter an MOU	id/or Re	port .	
	Grant Information Form			
	Grant Budget			
	Subcontract Budget			
	Contract/Agreement	•		
	Form 126 – Ethics Commission			
	Award Letter			•
	Application			•
ЦіЦ	Public Correspondence	:		
OTHER	(Use back side if additional space is	s needed	d)	
N N	CEQA Determination			
	Planning Resolution			
	DPW order 186045		•	
H H				
	•	· · · · · · · · · · · · · · · · · · ·		
		•		-
H H	•			
H. H				.
H . H		-		
Camandata d I	hu Viotor Volume D-4-	المراجعة الم	on/04/0040	
Completed I	· · · · · · · · · · · · · · · · · · ·		ary 24, 2018	
Completed I	by: Date)		

NOTE:

[Underground District - Second Street]

Ordinance creating Underground District No. 361 on Second Street from Bryant Street to Townsend Street; and affirming the Planning Department's determination under the California Environmental Quality Act.

Unchanged Code text and uncodified text are in plain Arial font.

Additions to Codes are in <u>single-underline italics Times New Roman font</u>.

Deletions to Codes are in <u>strikethrough italics Times New Roman font</u>.

Board amendment additions are in <u>double-underlined Arial font</u>.

Board amendment deletions are in strikethrough Arial font.

Asterisks (* * * *) indicate the omission of unchanged Code subsections or parts of tables.

Be it ordained by the People of the City and County of San Francisco:

Section 1. The Planning Department has determined that the actions contemplated in this ordinance comply with the California Environmental Quality Act (California Public Resources Code Sections 21000 et seq.). Said determination is on file with the Clerk of the Board of Supervisors in File No. 171251 and is incorporated herein by reference. The Board of Supervisors affirms this determination.

Section 2. Following a public hearing on May 24, 2017, on June 22, 2017, the Department of Public Works issued Order No. 186045 approving the establishment of an underground district on Second Street between Bryant and Townsend streets. Said Order is on file with the Clerk of the Board of Supervisors in File No. 171251.

Section 3. In accordance with the provisions of Sections 900 et seq. of Article 18 of the Public Works Code, the Board of Supervisors does hereby create the following underground district:

Underground District No. 361

Second Street

District covering Second Street from the northwesterly line of Bryant Street to the northwesterly line of Townsend Street.

Section 4. The undergrounding of utility facilities within this underground district is in the general public interest because it will eliminate a heavy concentration of overhead wires. The construction of the Second Street Improvement Project presents an opportune time to underground the utility facilities in this district.

Section 5. All work in connection with the undergrounding of utility facilities lying within this underground district is to be completed in accordance with the Public Works undergrounding program and is subject to the laws related to the establishment and completion of underground districts contained in Article 18 of the Public Works Code. Such work shall be commenced and completed at such times and in such stages as the Department of Public Works shall establish.

Section 6. Effective Date. This ordinance shall become effective 30 days after enactment. Enactment occurs when the Mayor signs the ordinance, the Mayor returns the ordinance unsigned or does not sign the ordinance within ten days of receiving it, or the Board of Supervisors overrides the Mayor's veto of the ordinance.

APPROVED AS TO FORM:
DENNIS J. HERRERA, City Attorney

By:
WILLIAM K. SANDERS
Deputy City Attorney

By:
MOHAMMED NURU
Director of Public Works

Supervisor Kim
BOARD OF SUPERVISORS

. 14

. 25

RECOMMENDED:

Ву:

JOHN F THOMAS
Deputy Director for Infrastructure
Design and Construction and
City Engineer

n:\legana\as2017\1800203\01229249.docx

Supervisor Kim BOARD OF SUPERVISORS

BOARD of SUPERVISORS



City Hall Dr. Carlton B. Goodlett Place, Room 244 San Francisco 94102-4689 Tel. No. 554-5184 Fax No. 554-5163 TDD/TTY No. 554-5227

December 5, 2017

File No. 171251

Lisa Gibson Acting Environmental Review Officer Planning Department 1650 Mission Street, Ste. 400 San Francisco, CA 94103

Dear Ms. Gibson:

On November 28, 2017, Supervisor Kim introduced the following proposed legislation:

File No. 171251

Ordinance creating Underground District No. 361 on Second Street from Bryant Street to Townsend Street; and affirming the Planning Department's determination under the California Environmental Quality Act.

This legislation is being transmitted to you for environmental review.

Angela Calvillo, Clerk of the Board

∠By: Alisa Somera, Legislative Deputy Director Land Use and Transportation Committee

Attachment

Joy Navarrete, Environmental Planning Laura Lynch, Environmental Planning

Not defined as a project under CEQA Sections 15378 and 15060(c)(2) because it does not result in a physical change in the environment. Any physical changes proposed may need environmental review.

Navarrete



Edwin M. Lee Mayor

Mohammed Nuru Director.

San Francisco Public Works 1 Dr. Carlton B. Goodlett Pl. Room 348 San Francisco, CA 94102 tel 415-554-6920

sfpublicworks.org facebook.com/sfpublicworks twitter.com/sfpublicworks twitter.com/mrcleansf

DPW Order No: 186045

DIRECTOR'S DECISION REGARDING DEPARTMENT OF PUBLIC WORKS REQUEST TO CREATE AN UNDERGROUND DISTRICT ALONG SECOND STREET FROM BRYANT STREET TO TOWNSEND STREET

APPLICANT:

SAN FRANCISCO PUBLIC WORKS Infrastructure, Design, & Construction Division 30 Van Ness Ave., 5th Fl. San Francisco, CA 94102

DESCRIPTION OF REQUEST:

UNDERGROUND DISTRICT ALONG SECOND

BACKGROUND:

STREET

- 1. After five years of working its way through the community-led East SoMa Area Plan, the Second Street Improvement Project is being reconstructed as a primary pedestrian, bicycle, and transit thoroughfare and a green connector for the neighborhood, with construction expected to begin in October 2017. During the public outreach process in 2012 and 2013, the community requested that the overhead utilities on Second Street from Bryant to Townsend streets be undergrounded.
- 2. On May 24, 2017, Department of Public Works ("DPW") Hearing Officer David Reyla conducted a hearing on the proposal to create an underground district along Second Street.
- 3. At the hearing, Cristina Olea, DPW Project Manager, presented a brief description of the Second Street Improvement Project and noted that the right-of-way along Second Street was going to be demolished in order to construct the Project, and that the undergrounding of utility facilities within this underground district is in the general public interest because it will eliminate a heavy concentration of overhead wires.
- 4. A letter was sent to all fronting property owners stating the intent of the undergrounding, and noted that conversion from overhead to underground service connections would be a cost borne by the property owner.
- 5. Supervisor Kim has previously sent a letter to property owners expressing support for the project.
- 6. At the hearing, one member of the community testified to express that they support the undergrounding and requested that the pole fronting their building (1 South Park) be removed as part of the undergrounding.
- 7. One email was received from a building owner on Second Street requesting additional information about the undergrounding process. The questions were answered via email by Michael Rieger, DPW Project Manager.

RECOMMENDATION: APPROVE the proposal to create an underground district along Second Street between Bryant and Townsend streets. It is in the general public interest because it will eliminate a heavy concentration of overhead wires and there is a greater opportunity to complete the work with the construction of the Second Street Improvement Project.

The Director of Public Works has reviewed the Hearing Officer's recommendation. The Director of Public Works hereby adopts the hearing officer's recommendation.

X Sen Journette

Sanquinetti, Jerry Bureau Manager Signed by: Sanguinetti, Jerry

6/22/2017

x Path D. Dim

Thomas, John Deputy Director and City Engineer

X Mohammed Nuru

Nuru, Mohammed Director, DPW Signed by: Nuru, Mohammed

BOARD of SUPERVISORS



City Hall
Dr. Carlton B. Goodlett Place, Room 244
San Francisco 94102-4689
Tel. No. 554-5184
Fax No. 554-5163
TDD/TTY No. 554-5227

December 5, 2017

File No. 171251

Lisa Gibson Acting Environmental Review Officer Planning Department 1650 Mission Street, Ste. 400 San Francisco, CA 94103

Dear Ms. Gibson:

On November 28, 2017, Supervisor Kim introduced the following proposed legislation:

File No. 171251

Ordinance creating Underground District No. 361 on Second Street from Bryant Street to Townsend Street; and affirming the Planning Department's determination under the California Environmental Quality Act.

This legislation is being transmitted to you for environmental review.

Angela Calvillo, Clerk of the Board

By: Alisa Somera, Legislative Deputy Director Land Use and Transportation Committee

Attachment

c: Joy Navarrete, Environmental Planning Laura Lynch, Environmental Planning

BOARD of SUPERVISORS



City Hall
1 Dr. Carlton B. Goodlett Place, Room 244
San Francisco 94102-4689
Tel. No. 554-5184
Fax No. 554-5163
TDD/TTY No. 554-5227

MEMORANDUM

TO:

Mohammed Nuru, Director, Public Works

Harlan Kelly, Jr., General Manager, Public Utilities Commission

FROM:

Res

Alisa Somera, Legislative Deputy Director Land Use and Transportation Committee

DATE:

December 5, 2017

SUBJECT:

LEGISLATION INTRODUCED

The Board of Supervisors' Land Use and Transportation Committee has received the following proposed legislation, introduced by Supervisor Kim on November 28, 2017:

File No. 171251

Ordinance creating Underground District No. 361 on Second Street from Bryant Street to Townsend Street; and affirming the Planning Department's determination under the California Environmental Quality Act.

If you have comments or reports to be included with the file, please forward them to me at the Board of Supervisors, City Hall, Room 244, 1 Dr. Carlton B. Goodlett Place, San Francisco, CA 94102 or by email at: alisa.somera@sfgov.org.

c: David Steinberg, Public Works
Jeremy Spitz, Public Works
Jennifer Blot, Public Works
John Thomas, Public Works
Lena Liu, Public Works
Juliet Ellis, Public Utilities Commission
Donna Hood, Public Utilities Commission
John Scarpulla, Public Utilities Commission

Print Form

For Clerk's Use Only:

Introduction Form

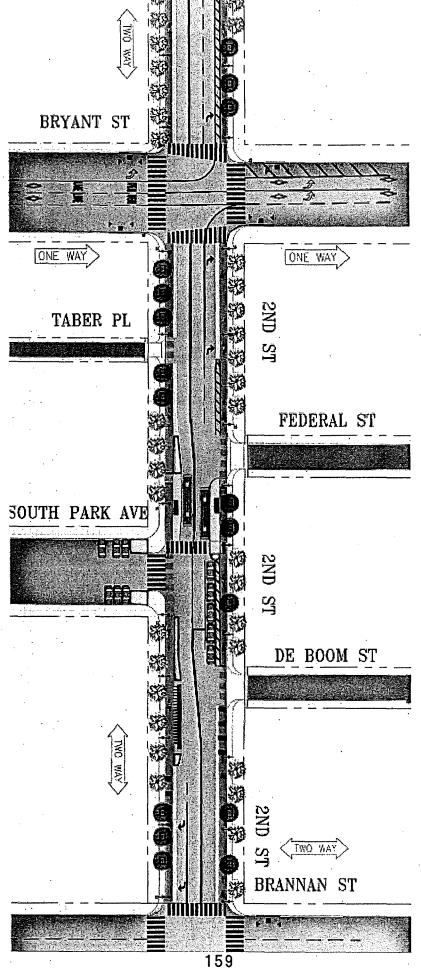
By a Member of the Board of Supervisors or the Mayor

I hereby submit the following item for introduction (select only one): X1. For reference to Committee. (An Ordinance, Resolution, Motion, or Charter Amendment) 2. Request for next printed agenda Without Reference to Committee. 3. Request for hearing on a subject matter at Committee. inquires" 4. Request for letter beginning "Supervisor 5. City Attorney request. from Committee. 6. Call File No. 7. Budget Analyst request (attach written motion). 8. Substitute Legislation File No. 9. Reactivate File No. 10. Question(s) submitted for Mayoral Appearance before the BOS on Please check the appropriate boxes. The proposed legislation should be forwarded to the following: **Small Business Commission** ☐ Youth Commission Ethics Commission ☐ Planning Commission ☐ Building Inspection Commission Note: For the Imperative Agenda (a resolution not on the printed agenda), use a Imperative Form. Sponsor(s): Supervisor Kim Subject: Ordinance creating Underground District No. 361 on Second Street from Bryant Street to Townsend Street; and affirming the Planning Department's determination under the California Environmental Quality Act. The text is listed below or attached: Please see attached. Signature of Sponsoring Supervisor:

158




SECOND STREET IMPROVEMENT PROJECT Market to King streets



160

Project Partners





SEMTA

Municipal Transportation Agency



Services of the San Francisco Public Utilities Commission











Shared Goals

- Improve safety along the corridor
- Provide a more attractive pedestrian environment
- Provide a dedicated bicycle facility
- Facilitate Muni operations



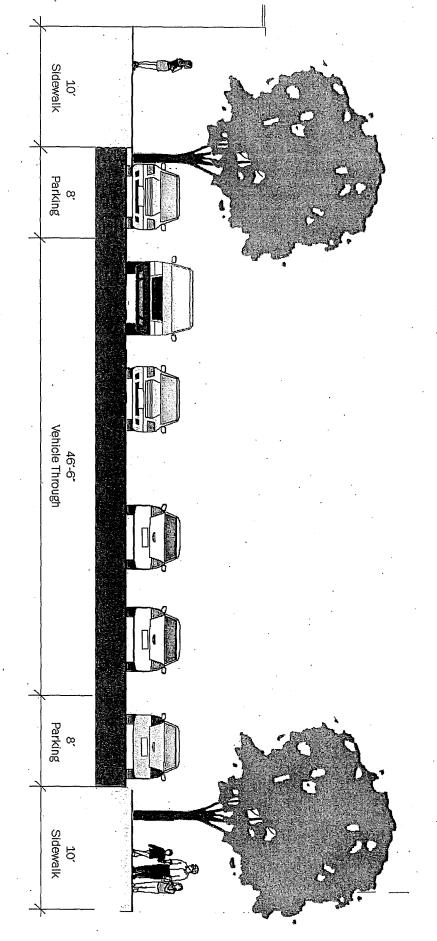
Key Elements of the Project

- Repaving
- Curb Ramps
- Pedestrian Improvements
 - Widened Sidewalks, Traffic Signal Upgrades, Raised
 Crosswalks
- Bicycle Facility
- Landscaping
- Streetscape Amenities
- Utility Undergrounding



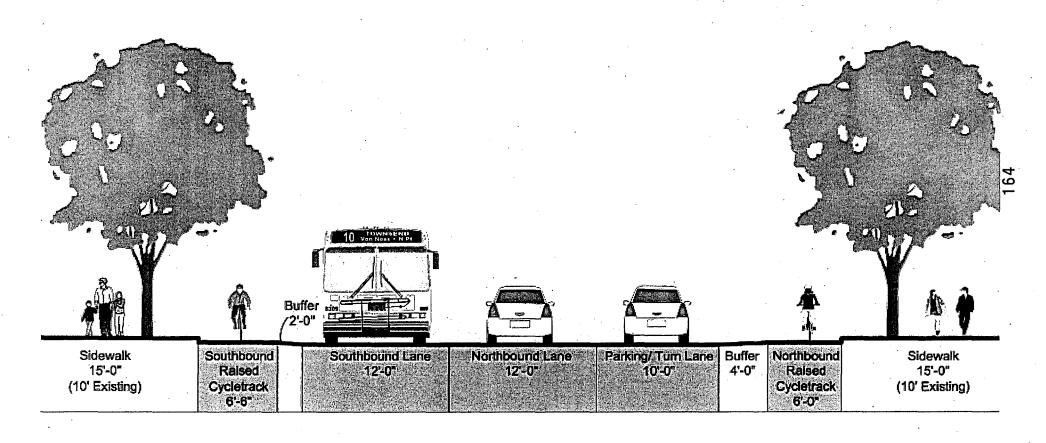


Existing Conditions Harrison to Townsend



One-Way Cycletrack


Harrison to Townsend








BeforeSecond Street at South Park Looking North






After Second Street at South Park Looking North






BeforeSecond Street at Townsend Looking South

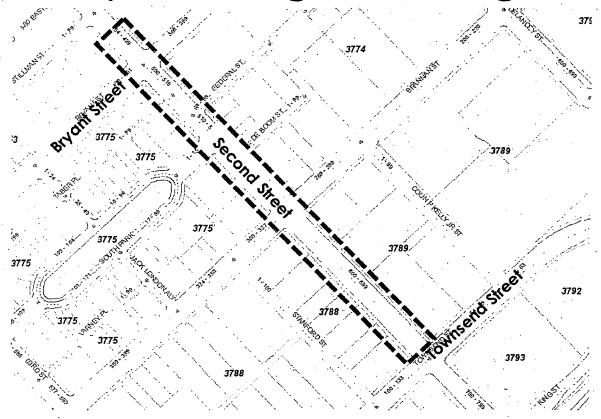




After Second Street at Townsend Looking South



Utility Undergrounding District



Second Street Improvement Project: Proposed Utility Undergrounding District

 Only two of the eight blocks of Second Street currently have overhead utilities



Utility Undergrounding Process

- May 2012 May 2013 Community outreach process yielded requests for undergrounding
- December 2016 Letter sent to affected property owners by Supervisor Kim's office
- May 2017 Undergrounding District Public Hearing
- June 2017 Undergrounding District approved by Public Works Director
- November 2017 Undergrounding District Ordinance introduced at the Board



Project Funding

Total Project Construction Cost: Approx. \$20 million

- One Bay Area Grant
 - Federal Funding
 - Programmed by the SFCTA
- Prop. K
- Eastern Neighborhoods and Transit Center District Funds

Undergrounding Costs: Approx. \$2 million

- Eastern Neighborhoods District Funds
- Property owners will pay for conversion costs





Public Outreach

- Four community meetings (August 2012 May 2013)
- Accessibility workshop
- Door-to-door outreach to businesses and residents
- Presentations to homeowners and neighborhood associations
- Meetings with key stakeholders along Second Street:
 - Transbay Transit Center team
 - Waterfront Transportation Assessment
 - San Francisco Fire Department
 - Giants



174

Project Schedule

March 2013 – Apr 2016

Environmental review

• June 2015 - Dec 2016

Develop construction drawings

• Jan 2017 – Sept 2017

Advertise and award

Oct 2017 – Sept 2019

Construction



Transportation Impact Study

- 29 Intersections in SoMa Studied
 - No Project, Project Conditions, 2040
 Conditions and Variants
- Southbound routes to Folsom and Harrison ramps:
 - First Street or New Montgomery-Howard-Hawthorne streets (implemented 2016)
 - Northbound traffic to use Third Street
- Mitigations
 - Howard & New Montgomery signal length increase to 90 seconds
 - Howard and Hawthorne signal length increase to 90 seconds
 - New left-turn lane on Hawthorne at Folsom (Implemented 2016)

