OWNER'S STATEMENT THE UNDERSIGNED OWNER HAVING RECORD TITLE INTEREST NECESSARY TO CONSENT TO THE PREPARATION AND FILING OF THIS MAP TITLED FINAL MAP NO 9228 COMPRISING SEVETEEN (17) SHEETS BY OUR SIGNATURES HERETO WE HEREBY CONSENT TO THE PREPARATION AND RECORDATION OF SAID MAP AS SHOWN HEREON OWNER HEREBY IRREVOCABLY OFFERS TO THE CITY FOR DEDICATION THE EASEMENTS LISTED ON TABLE A ON SHEET 8. AND SHALL ADDITIONALLY OFFER EACH BY A SEPARATE INSTRUMENT. OWNER: TREASURE ISLAND DEVELOPMENT AUTHORITY, A CALIFORNIA NON-PROFIT PUBLIC BENEFIT CORPORATION IN ITS CORPORATE CAPACITY AND AS TRUSTEE OF THE PUBLIC TRUST FOR FISHERIES, NAVIGATION AND COMMERCE

NOTARY PUBLIC

A NOTARY PUBLIC OR OTHER OFFICER COMPLETING THIS CERTIFICATE VERIFIES ONLY THE IDENTITY OF THE INDIVIDUAL WHO SIGNED THE DOCUMENT TO WHICH THIS CERTIFICATE IS ATTACHED, AND NOT THE TRUTHFULNESS, ACCURACY, OR VALIDITY OF THAT DOCUMENT

STA	TE OF <u>Californi</u>	u)	
COL	INTY OF San Fran	مننى)	
	3/7.2	4	Laurea	SKO

PERSONALLY APPEARED, Robert P. Beck. WHO PROVED TO ME ON THE BASIS OF SATISFACTORY EVIDENCE TO BE THE PERSON(S) WHOSE NAME(S) (S) ARE SUBSCRIBED TO THE WITHIN INSTRUMENT AND ACKNOWLEDGED TO ME THAT (E) SHE/THEY EXECUTED THE SAME IN (E) /HER/THEIR AUTHORIZED CAPACITY(IES), AND THAT BY HIS/HER/THEIR SIGNATURE(S) ON THE INSTRUMENT THE PERSON(S). OR THE ENTITY UPON BEHALF OF WHICH THE PERSON(S) ACTED, EXECUTED

I CERTIFY UNDER PENALTY OF PERJURY UNDER THE LAWS OF THE STATE OF CALIFORNIA THAT THE FOREGOING PARAGRAPH IS TRUE AND CORRECT.

WITNESS MY HAND AND OFFICIAL SEAL:
NOTARY'S SIGNATURE:
V/ /

NOTARY PUBLIC. STATE OF CA COMMISSION No.: 2188 411 MY COMMISSION EXPIRES: 3 26 21

COUNTY OF PRINCIPAL PLACE OF BUSINESS: San Francisco

OWNER'S ACKNOWLEDGMENT

STATE OF

A NOTARY PUBLIC OR OTHER OFFICER COMPLETING THIS CERTIFICATE VERIFIES ONLY THE IDENTITY OF THE INDIVIDUAL WHO SIGNED THE DOCUMENT TO WHICH THIS CERTIFICATE IS ATTACHED, AND NOT THE TRUTHFULNESS, ACCURACY, OR VALIDITY OF THAT DOCUMENT

COUNTY OF)	
ON	201, BEFORE ME,	, A

PERSONALLY APPEARED, WHO PROVED TO ME ON THE BASIS OF SATISFACTORY EVIDENCE TO BE THE PERSON(S) WHOSE NAME(S) IS/ARE SUBSCRIBED TO THE WITHIN INSTRUMENT AND ACKNOWLEDGED TO ME THAT HE/SHE/THEY EXECUTED THE SAME IN HIS/HER/THEIR AUTHORIZED CAPACITY(IES), AND THAT BY HIS/HER/THEIR SIGNATURE(S) ON THE INSTRUMENT THE PERSON(S), OR THE ENTITY UPON BEHALF OF WHICH THE PERSON(S) ACTED, EXECUTED

I CERTIFY UNDER PENALTY OF PERJURY UNDER THE LAWS OF THE STATE OF CALIFORNIA

THAT THE POREGOING PARAGRAPH IS TRUE AND CORRECT.
VITNESS MY HAND AND OFFICIAL SEAL:
NOTARY'S SIGNATURE:

NOTARY PUBLIC, STATE OF CA COMMISSION No.:
MY COMMISSION EXPIRES:
COUNTY OF PRINCIPAL PLACE OF BUSINESS:

OWNER'S STATEMENT

THE UNDERSIGNED OWNER AND TRUSTEE ARE PARTIES HAVING RECORD TITLE INTEREST NECESSARY TO CONSENT TO THE PREPARATION AND FILING OF THIS MAP, TITLED FINAL MAP NO. 9228, COMPRISING SEVENTEEN (17) SHEETS. BY OUR SIGNATURES HERETO WE HEREBY CONSENT TO THE PREPARATION AND RECORDATION OF SAID MAP AS SHOWN HEREON, OWNER HEREBY IRREVOCABLY OFFERS TO THE CITY FOR DEDICATION THE

LOT G IN FEE, WHICH OWNER SHALL ADDITIONALLY OFFER TO THE CITY BY SEPARATE INSTRUMENT

THE EASEMENTS LISTED IN TABLE B ON SHEET 8, WHICH OWNER SHALL ADDITIONALLY OFFER TO THE CITY BY SEPARATE INSTRUMENTS.

WITHIN EACH OF THE EASEMENTS LISTED IN TABLE A AND TABLE B ON SHEET 8, THE IMPROVEMENTS REQUIRED PURSUANT TO THAT CERTAIN PUBLIC IMPROVEMENT AGREEMENT BETWEEN THE CITY AND COUNTY OF SAN FRANCISCO. THE TREASURE ISLAND DEVELOPMENT AUTHORITY, AND TREASURE ISLAND SERIES I, LLC, PRESENTED TO THE BOARD OF SUPERVISORS WITH THIS MAP, WHICH IMPROVEMENTS OWNER SHALL ADDITIONALLY OFFER TO THE CITY BY SEPARATE INSTRUMENTS.

OWNER: TREASURE ISLAND SERIE	S 1, LLC, A DELAWARE LIMITED HABILITY COMPANY
1	EANY NAME: Sondy Goldberg
TITLE AUTICUZED REPLE	SEIRTHE Vice President

OWNER'S ACKNOWLEDGMENT

A NOTARY PUBLIC OR OTHER OFFICER COMPLETING THIS CERTIFICATE VERIFIES ONLY THE IDENTITY OF THE INDIVIDUAL WHO SIGNED THE DOCUMENT TO WHICH THIS CERTIFICATE IS ATTACHED, AND NOT THE TRUTHFULNESS, ACCURACY, OR VALIDITY OF THAT DOCUMENT

STATE OF CALIFORNIA

COUNTY OF STAFFRACE	IZCO	<u>!</u>)	Emerald Rose	
ON MARCH 14	201 🙎	BEFORE ME,	Eloca-Utioses	, /

PERSONALLY APPEARED. Christefier Mean and Sand Goddlerg
WHO PROVED TO ME ON THE BASIS OF SATISFACTORY EVIDENCE TO BE THE PERSON(S)
WHOSE NAME(S), IS/ARE SUBSCRIBED TO THE WITHIN INSTRUMENT AND ACKNOWLEDGED TO ME THAT HE/SYE/THEY EXECUTED THE SAME IN HIS/HER/THEIR AUTHORIZED CAPACITY(IES), AND THAT BY HIS/HER/THEIR SIGNATURE(S) ON THE INSTRUMENT THE PERSON(S), OR THE ENTITY UPON BEHALF OF WHICH THE PERSON(S) ACTED, EXECUTED

I CERTIFY UNDER PENALTY OF PERJURY UNDER THE LAWS OF THE STATE OF CALIFORNIA

WITNESS MY HAND AND OFFICIAL SEAL

NOTARY PUBLIC. STATE OF CA COMMISSION No.: 2069216 MY COMMISSION EXPIRES: May 23, 2018 COUNTY OF PRINCIPAL PLACE OF BUSINESS: SONFRONGISCO, CA

CERTIFICATE OF PUBLIC IMPROVEMENT AGREEMENT

THE SUBDIVIDERS AND THE CITY HAVE NEGOTIATED A PUBLIC IMPROVEMENT AGREEMENT PURSUANT TO GOVERNMENT CODE SECTION 66462(A)(1) AND THE TREASURE ISLAND AND YERBA BUENA ISLAND SUBDIVISION CODE AND PRESENTED IT TO THE BOARD OF SUPERVISORS WITH THIS MAP.

BY: MOHAMMED NURU
DIRECTOR OF ST DIRECTOR OF PUBLIC WORKS AND ADVISORY AGENCY CITY AND COUNTY OF SAN FRANCISCO STATE OF CALIFORNIA

RECORDER'S STATEMENT

STATE OF CALIFORNIA

FILED THIS, DAY OF, 20	1, ATM, IN BOOK OF
MAPS AT PAGES	AT THE REQUEST OF BKF ENGINEERS.
BY:	
COUNTY RECORDER CITY AND COUNTY OF SAN FRANCISCO	

TAX STATEMENT

I, ANGELA CALVILLO, CLERK OF THE BOARD OF SUPERVISORS OF THE CITY AND COUNTY OF SAN FRANCISCO, STATE OF CALIFORNIA, DO HEREBY STATE THAT THE SUBDIVIDER HAS FILED A STATEMENT FROM THE TREASURER AND TAX COLLECTOR OF THE CITY AND COUNTY OF SAN FRANCISCO. SHOWING THAT ACCORDING TO THE RECORDS OF HIS OR HER OFFICE THERE ARE NO LIENS AGAINST THIS SUBDIVISION OR ANY PART THEREOF FOR UNPAID STATE, COUNTY, MUNICIPAL OR LOCAL TAXES, OR SPECIAL ASSESSMENTS COLLECTED AS TAXES.

DATED DAY OF . 201

CLERK OF THE BOARD OF SUPERVISORS CITY AND COUNTY OF SAN FRANCISCO STATE OF CALIFORNIA

SURVEYOR'S STATEMENT

THIS MAP WAS PREPARED BY ME OR UNDER MY DIRECTION AND IS BASED UPON A FIELD APPROVED AS TO FORM SURVEY IN CONFORMANCE WITH THE REQUIREMENTS OF THE SUBDIVISION MAP ACT AND LOCAL ORDINANCE, AT THE REQUEST OF THE OWNERS LISTED HEREIN, IN JANUARY 2018. I HEREBY STATE THAT ALL THE MONUMENTS ARE OF THE CHARACTER AND OCCUPY THE POSITIONS INDICATED OR THAT THEY WILL BE SET IN THOSE POSITIONS BEFORE DECEMBER 2019, AND THAT THE MONUMENTS ARE, OR WILL BE, SUFFICIENT TO ENABLE THE SURVEY TO BE RETRACED, AND THAT THIS FINAL MAP SUBSTANTIALLY CONFORMS TO THE CONDITIONALLY APPROVED TENTATIVE MAP.

BY: Aly Call DATE: 3-14-18
ALEX CALDER, PLS 8863 CALDER PIS 886

CITY AND COUNTY SURVEYOR'S STATEMENT

I HEREBY STATE THAT I HAVE EXAMINED THIS MAP; THAT THE SUBDIVISION AS SHOWN IS SUBSTANTIALLY THE SAME AS IT APPEARED ON THE TENTATIVE MAP, AND ANY APPROVED ALTERATIONS THEREOF; THAT ALL PROVISIONS OF THE CALIFORNIA SUBDIVISION MAP ACT AND ANY LOCAL ORDINANCES APPLICABLE AT THE TIME OF APPROVAL OF THE TENTATIVE MAP, HAVE BEEN COMPLIED WITH: AND THAT LAM SATISFIED THIS MAP IS TECHNICALLY CORRECT

BRUCE R. STORRS, CITY AND COUNTY SURVEYOR



CLERK'S STATEMENT

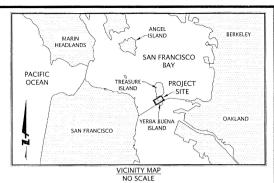
I. ANGELA CALVILLO, CLERK OF THE BOARD OF SUPERVISORS OF THE CITY AND COUNTY OF SAN FRANCISCO, STATE OF CALIFORNIA, HEREBY STATE THAT SAID

IMPROVEMENTS IN ACCORDANCE WITH THE RECOMMENDATIONS IN THE PUBLIC WORKS ORDER FOR THIS MAP AND SUBJECT TO THE CITY ENGINEER'S NOTICE OF COMPLETION OF THE REQUIRED IMPROVEMENTS AND SUBSEQUENT BOARD OF SUPERVISORS ACTION, ACKNOWLEDGED THAT THE DIRECTOR OF THE DIVISION OF REAL ESTATE SHALL ACCEPT OFFERS FOR THE FASEMENTS AND THE EASEMENT AGREEMENTS BY SEPARATE INSTRUMENT IN ACCORDANCE WITH THE TERMS OF THE TREASURE ISLAND/YERBA BUENA ISLAND DEVELOPMENT AGREEMENT (ORDINANCE NO. 95-11) AND RELATED APPROVALS, AND REJECTED THE OFFER OF PROPERTY IN FEE FOR LOT G IDENTIFIED IN THE OWNER'S STATEMENT

IN TESTIMONY WHEREOF, I HAVE HEREUNTO SUBSCRIBED MY HAND AND CAUSED THE SEAL OF THE OFFICE TO BE AFFIXED.

BY:	DATE:

CLERK OF THE BOARD OF SUPERVISORS CITY AND COUNTY OF SAN FRANCISCO STATE OF CALIFORNIA



DENNIS I.	HERRERA	. CITY AT	TORNEY
	<11	ř	

DEPUTY CITY ATTORNEY

BOARD OF SUPERVISOR'S APPROVAL

	, 201, THE BOARD OF SUPERVISORS OF THE CITY AND SCO, STATE OF CALIFORNIA APPROVED AND PASSED
MOTION NO	, A COPY OF WHICH IS ON FILE IN THE OFFICE OF THE

BOARD OF SUPERVISOR'S IN FILE NO. ___

	 	 -

APPROVALS			•		
THIS MAP IS APPROVED	THIS	DAY OF		201	-

BY ORDER NO. DATE: 3/29/18

DIRECTOR OF PUBLIC WORKS AND ADVISORY AGENCY CITY AND COUNTY OF SAN FRANCISCO

STATE OF CALIFORNIA CERTIFIED BY: JOHN THOMAS CITY ENGINEER

CITY AND COUNTY OF SAN FRANCISCO STATE OF CALIFORNIA

FINAL MAP NO. 9228

YERBA BUENA ISLAND, PID 9228 - PHASE NO. 1

BEING A SUBDIVISION OF A PORTION OF YERBA BUENA ISLAND TOGETHER WITH A PORTION OF THE SURROUNDING WATERS OUT 300 YARDS FROM THE LOW WATER MARK OF YERBA BUENA ISLAND DESCRIBED AS: BEING A RESUBDIVISION OF THE LANDS OF TREASURE ISLAND SERIES 1 LLC, AS DESCRIBED IN THAT CERTAIN QUITCLAIM DEED RECORDED ON FEBRUARY 22, 2016-K206332, BEING A PORTION OF LOT 23 OF FINAL TRANSFER MAP NO. 8674, RECORDED DECEMBER 7, 2015 IN BOOK FF AT PAGES 177-192: TOGETHER WITH THE LANDS OF TREASURE ISLAND

DEVELOPMENT AUTHORITY BEING LOTS 24, 25, S, T, U, V AND X, AS SHOWN ON SAID FINAL TRANSFER MAP NO. 8674, AND A PORTION OF PARCEL SPT1.1, PARCEL SPT1.4 AND PARCEL SPT1.6 AS SHOWN ON RECORD OF SURVEY 8639, RECORDED NOVEMBER 10, 2015 IN BOOK FF OF MAPS AT PAGES 152 THROUGH 173.

IANUARY 2018



BKF ENGINEERS

255 SHORELINE DRIVE, SUITE 200 REDWOOD CITY, CA 94065 650-482-6300

SHEET 1 OF 17 SHEETS

THIS MAP IS SUBJECT TO THE TERMS AND CONDITIONS OF THE

THE IRREVOCABLE OFFERS, EASEMENTS AND IMPROVEMENTS MADE ON THIS MAP AND BY SEPARATE INSTRUMENTS ARE IDENTIFIED UNDER THE OWNERS' STATEMENTS ON SHEET! AND DESCRIBED IN MORE DETAIL ON SHEET 8.

RIGHTS AND EASEMENTS FOR COMMERCE, NAVIGATION AND FISHERY,

THE ACT OF THE LEGISLATURE OF OCTOBER 12, 1997 (1997 CAL. STAT. CH. 898, PAGE 6444) AND AS SAME MAY BE AMENDED AND THE EFFECT OF ANY FAILURE TO COMPLY THEREWITH.

THE AGREEMENT BETWEEN DEPARTMENT OF PUBLIC WORKS, DIVISION OF HIGHWAYS, DIVISION OF TOLL CROSSINGS AND THE CALIFORNIA TOLL BRIDGE AUTHORITY OF THE STATE OF CALIFORNIA AND THE SAN FRANCISCO PORT AUTHORITY, RECORDED FEBRUARY 27, 1969, IN BOOK B315, PAGE 786 AS INSTRUMENT NO. R45666 OF OFFICIAL RECORDS.

IN CONNECTION THEREWITH A QUITCLAIM DEED FROM THE STATE OF CALIFORNIA, ACTING BY AND THROUGH ITS DIRECTOR OF TRANSPORTATION, TO THE CITY AND COUNTY OF SAN FRANCISCO, TREASURE ISLAND DEVELOPMENT AUTHORITY WAS RECORDED MARCH 21, 2014 AS INSTRUMENT NO. 2014-1853 3031 OF OFFICIAL RECORDS.

SAID AGREEMENT AFFECTS PORTIONS OF PARCEL FOUR, EXCLUDING ANY PORTION OF PARCEL FOUR DESCRIBED IN THE ABOVE QUITCLAIM DEED RECORDED MARCH 21, 2014 AS INSTRUMENT NO. 2014-J853031 OF OFFICIAL RECORDS.

CONSTRUCTION EASEMENT RECORDED FEBRUARY 14, 1963 AS BOOK A542, PAGE 874, INSTRUMENT NO. L67470 OF OFFICIAL RECORDS.

COMMUNICATION EASEMENT, RECORDED JANUARY 7, 1966 AS BOOK B6, PAGE 29 OF OFFICIAL RECORDS. MODIFIED AND RECORDED FEBRUARY 10, 2016 AS INSTRUMENT NO. 2016 K200003 OF OFFICIAL RECORDS.

COMMUNICATION EASEMENT, RECORDED JUNE 24, 1969 AS BOOK B347, PAGE 264 OF OFFICIAL RECORDS.

COMMUNICATION EASEMENT, RECORDED DECEMBER 14, 1971 AS BOOK B586, PACE 946 OF OFFICIAL RECORDS. MODIFIED AND RECORDED FEBRUARY 10, 2016 AS INSTRUMENT NO. 2016/200003 OF OFFICIAL RECORDS.

COMMUNICATION EASEMENT, RECORDED APRIL 19, 1977 AS INSTRUMENT NO Z096273, BOOK C350, PAGE 552 OF OFFICIAL RECORDS.

COMMUNICATION EASEMENT, RECORDED NOVEMBER 9, 1979 AS INSTRUMENT NO. C46224, BOOK C894, PAGE 692 OF OFFICIAL RECORDS.

ABUTTER'S RIGHTS RELINQUISHED, EASEMENTS GRANTED FOR UTILITIES AND FOR INGRESS AND EGRESS AS DEFINED IN THE TERMS AND CONDITIONS OF THE QUITCLAIM DEED RECORDED OCTOBER 26, 2000 IN REEL H751, IMAGE 410, AS INSTRUMENT NO. 2000-C855531 OF OFFICIAL RECORDS.

DISPOSITION & DEVELOPMENT AGREEMENT, RECORDED AUGUST 10, 2011, IN BOOK K457, PAGE 142 AS INSTRUMENT NO. 2011-J235239 OF OFFICIAL RECORDS.

MODIFIED AND RECORDED NOVEMBER 5, 2015 AS INSTRUMENT NO. 2015-K153304 OF OFFICIAL RECORDS. MODIFIED AND RECORDED NOVEMBER 24, 2015 AS INSTRUMENT NO. 2015-K159593 OF OFFICIAL RECORDS.

MODIFIED AND RECORDED FEBRUARY 22, 2016 AS INSTRUMENT NO. 2016-K206337 OF OFFICIAL RECORDS.

DEVELOPMENT AGREEMENT, RECORDED AUGUST 10, 2011, IN BOOK K457, PAGE 143 AS INSTRUMENT NO. 2011-J235240 OF OFFICIAL RECORDS.

ASSIGNMENT AND ASSUMPTION AGREEMENT, RECORDED NOVEMBER 24, 2015 AS INSTRUMENT NO. 2015-K159593 OF OFFICIAL RECORDS.

EASEMENTS RESERVED FOR ROADWAYS, UTILITIES AND ACCESS AS DEFINED IN THE TERMS AND CONDITIONS OF THE QUITCLAIM DEED RECORDED NOVEMBER 27, 2013 AS INSTRUMENT NO. 2013-798283 OF OFFICIAL RECORDS.

ECONOMIC DEVELOPMENT CONVEYANCE MEMORANDUM OF AGREEMENT BETWEEN THE UNITED STATES OF AMERICA AND THE TREASURE ISLAND DEVELOPMENT AUTHORITY FOR THE CONVEYANCE OF THE NAVAL STATION TREASURE ISLAND, AS DISCLOSED BY THE SHORT FORM NOTICE OF AGREEMENT RECORDED JULY 9, 2014 AS INSTRUMENT NO. 2014-J905758 OF OFFICIAL RECORDS.

RELEASE OF AGREEMENT FOR VERTICAL DEVELOPMENT RECORDED MAY 29, 2015 AS INSTRUMENT NO. 2015-K068763 OF OFFICIAL RECORDS.

COMPROMISE TITLE SETTLEMENT AND LAND EXCHANGE AGREEMENT FOR TREASURE ISLAND AND YERBA BUENA ISLAND RECORDED JANUARY 14, 2015 AS INSTRUMENT NO. 2015-K005565 OF OFFICIAL RECORDS.

AS MODIFIED BY THE FIRST MEMORANDUM OF PARCEL BOUNDARY ADJUSTMENT AND PHASING REVISION PURSUANT TO THE COMPROMISE TITLE SETTLEMENT AND LAND EXCHANGE ACREEMENT FOR TREASURE ISLAND AND YERBA BUENA ISLAND, RECORDED OCTOBER 23, 2015 AS INSTRUMENT NO. 2015-K148759 OF OFFICIAL RECORDS.

COVENANT TO RESTRICT USE OF PROPERTY ENVIRONMENTAL RESTRICTION

PORTION OF YERBA BUENA ISLAND, SAN FRANCISCO, CALIFORNIA, RECORDED MAY 29, 2015 AS INSTRUMENT NO. 2015-K068757 OF OFFICIAL RECORDS.

ACCESS RIGHTS RESERVED, ACCESS RESERVED OVER ROADWAYS, AND UTILITY EASEMENTS RESERVED AND ENVIRONMENTAL RESTRICTION PURSUANT TO CIVIL CODE SECTION 1471 AS DEFINED IN THE TERMS AND CONDITIONS OF THE QUITCLAIM DEED FOR THE INITIAL CONVEYANCE TREASURE ISLAND, RECORDED MAY 29, 2015 AS INSTRUMENT NO. 2015-K068758 OF OFFICIAL RECORDS.

ACCESS RIGHTS RESERVED, ACCESS RESERVED OVER ROADWAYS, AND UTILITY EASEMENTS RESERVED PURSUANT TO CIVIL CODE SECTION 1471 AS DEFINED IN THE TERMS AND CONDITIONS OF THE QUITCLAIM DEED FOR THE INITIAL CONVEYANCE TREASURE ISLAND, RECORDED MAY 29, 2015 AS INSTRUMENT NO. 2015-KO68759 OF OFFICIAL RECORDS.

ASSIGNMENT OF EASEMENTS, CONTRACTS, LICENSES AND PERMITS RECORDED MAY 29, 2015 AS INSTRUMENT NO. 2015-K068761 OF OFFICIAL RECORDS: AN UNRECORDED PERMIT DATED AUGUST 5, 1937 FOR CABLE PURPOSES IN FAVOR OF THE POSTAL TELEGRAPH-CABLE COMPANY.
AN UNRECORDED LICENSE DATED DECEMBER 30, 1886 FOR TELEPHONE SUBMARINE CABLE, POLES AND WIRES IN FAVOR OF SUNSET TELEPHONE-TELEGRAPH COMPANY.

REVOCABLE PERMITS DATED MAY 17, 1938 TO PACIFIC TELEPHONE AND TELEGRAPH COMPANY.

AN EASEMENT FOR COMMUNICATION CABLE LINES, ASSOCIATED FACILITIES AND INCIDENTAL PURPOSES DATED JUNE 10, 1974 IN FAVOR OF THE WESTERN UNION TELEGRAPH COMPANY.

AN ASSIGNMENT OF RENTS UPON THE TERMS AND PROVISIONS, RECORDED RECORDED MAY 29, 2015 AS INSTRUMENT NO. 2015-K068762 OF OFFICIAL RECORDS.

MODIFICATIONS THEREOF RECORDED JANUARY 28, 2016 AS INSTRUMENT NO. 2016K195717 OF OFFICIAL RECORDS.

EASEMENTS RESERVED BY TIDA FOR UTILITIES WITHIN STREET AREAS AND FOR UTILITIES AND PUMP/LIFT STATIONS OUTSIDE STREET AREAS AS DEFINED IN THE TERMS AND CONDITIONS OF THE QUITCLAIM DEED RECORDED NOVEMBER 10, 2015 AS INSTRUMENT NO. 2015K154698 OF OFFICIAL RECORDS.

ASSIGNMENT AND ASSUMPTION AGREEMENT RECORDED NOVEMBER 24, 2015 AS INSTRUMENT NO. 2015-K159593 OF OFFICIAL RECORDS.

UNRECORDED MEMORANDUM OF UNDERSTANDING DATED AS OF OCTOBER 1, 2015, EXECUTED BY AND AMONG THE TREASURE ISLAND DEVELOPMENT AUTHORITY, THE CITY AND COUNTY OF SAN FRANCISCO, ACTING BY AND THROUGH ITS FIRST SOURCE HIRING ADMINISTRATION AND TREASURE ISLAND COMMUNITY DEVELOPMENT, LLC, AS DISCLOSED BY THE ASSIGNMENT AND ASSUMPTION AGREEMENT REFERRED TO BELOW.

ASSIGNMENT AND ASSUMPTION AGREEMENT (TREASURE ISLAND/YERBA BUENA ISLAND) RECORDED NOVEMBER 24, 2015 AS INSTRUMENT NO. 2015-K159593 OF OFFICIAL RECORDS.

TEMPORARY ACCESS EASEMENT RECORDED FEBRUARY 22, 2016 AS INSTRUMENT NO. 2016-K206336 OF OFFICIAL RECORDS, ONLY THOSE PORTIONS WITHIN THE POILINDARY OF THIS MAP ARE SHOWN

MEMORANDUM MEMORIALIZING LOCATION OF RESERVED EASEMENTS ON YERBA BUENA ISLAND, RECORDED FEBRUARY 09, 2018 AS INSTRUMENT NO. 2018-K57005 OF OFFICIAL RECORDS.

SURVEYOR'S NOTES

- 1. THE AMBULATORY MEAN HIGH WATER LINE HAS BEEN REESTABLISHED HEREON VIA DIGITAL REPRODUCTION.
- 2. THE AMBULATORY MEANDER LINE AT MEAN LOW WATER HAS BEEN REESTABLISHED HEREON BASED ON THE RECORD OF SURVEY FILED IN BOOK AA MAPS 85 - 95, AS THIS SURVEY DESCRIBES A DILICENT EFFORT TO RESOLVE DISCREPANCIES WITH THE PRIOR RECORDS OF THE LINE. NOTE THAT THE LINE IS NOT SHOWN HEREON IN ITS ENTIRETY FOR CLARITY PURPOSES, HOWEVER, THIS SURVEY TIES THE LINE IN THREE LOCATIONS, SEE DETAILS ON SHEETS 11, 12, AND 16 HEREIN.
- 3. THE AMBULATORY "300 YARDS BEYOND LOW WATER MARK" LINE HAS BEEN REESTABLISHED HEREON BASED ON OFFSETTING AND SMOOTHING OF THE MEANDER LINE AT MEAN LOW WATER DESCRIBED IN NOTE 2 ABOVE. NOTE THAT THIS LINE IS DERIVED FROM CA CHAPTER 81 OF STATUTES, SECTION 1 (1897) WHICH STATES IN PART "AN ACT RELINQUISHING TO THE UNITED STATES OF AMERICA THE TITLE OF THIS STATE TO CERTAIN LANDS... ALL THE RICHT AND TITLE OF THE STATE OF CALIFORNIA IN AND TO THE PARCELS OF LAND EXTENDING FROM HIGH-WATER MARK OUT TO THREE HUNDRED YARDS BEYOND LOW-WATER MARK... ARE HEREBY GRANTED, RELEASED, AND CEDED TO THE UNITED STATES.." ALSO NOTE THAT A PORTION OF THESE LANDS CEDED VIA THE AFOREMENTIONED STATUTE WERE LATER QUITCLAMED FROM THE UNITED STATES.." ALSO NOTE THAT A PORTION OF THESE LANDS CEDED VIA THE AFOREMENTIONED STATUTE WERE LATER QUITCLAMED FROM THE UNITED STATES. THE ARRICA ACTING BY AND THROUGH THE DEPARTMENT OF THE NAVY TO THE TREASURE ISLAND DEVELOPMENT AUTHORITY (DOCUMENT NUMBER 2015-K068758 RECORDED MAY 29. 2015).
- 4. LOTS 19, 21 AND A PORTION OF LOT 23 OF THE FINAL TRANSFER MAP NO. 8674 ARE OMITTED FROM THIS PHASE AND WILL BE SUBDIVIDED UNDER A FUTURE PHASED FINAL MAP IN ACCORDANCE WITH SUBDIVISION MAP ACT \$66456.1 (SEE SHEETS 3 THROUGH 6 HEREIN).

REFERENCES

- SEE "MAP OF NAVAL RESERVATION ON YERBA BUENA ISLAND CALIFORNIA HELD UNDER AUTHORITY OF PRESIDENTIAL RESERVATION OF NOVEMBER 6, 1850, CONFIRMED BY STATE STATUTE ON MARCH 2, 1897, AND EXTENDED BY STATE ACT OF MARCH 9, 1897" - SURVEYED UNDER THE DIRECTION OF JOHN GREATHEAD, DATED MAY 1933, REVISED SEPTEMBER 1933, DRAWING NUMBER C-1672-5.
- SEE RECORD OF SURVEY MAP, FILED JULY 15, 2003, IN BOOK AA OF SURVEY MAPS 85-95, IN THE OFFICE OF THE COUNTY SURVEYOR.
- SEE RECORD OF SURVEY MAP NO. 6422, FILED FEBRUARY 08, 2012, IN BOOK DD OF SURVEY MAPS 191-195, IN THE OFFICE OF THE COUNTY SUBVEYOR
- SEE RECORD OF SURVEY MAP NO. 8080, FILED APRIL 04, 2014, IN BOOK EE OF SURVEY MAPS 147-157, IN THE OFFICE OF THE COUNTY SURVEYOR.
- SEE RECORD OF SURVEY MAP NO. 8433, FILED NOVEMBER 10, 2015, IN BOOK FF OF SURVEY MAPS 149-151, IN THE OFFICE OF THE COUNTY SURVEYOR
- . SEE RECORD OF SURVEY MAP NO. 8639, FILED NOVEMBER 10, 2015, IN BOOK FF OF SURVEY MAPS 152-173, IN THE OFFICE OF THE COUNTY SUBVEYOR
- SEE FINAL TRANSFER MAP NO 8674, FILED DECEMBER 07, 2015, IN BOOK FF OF SURVEY MAPS 177-192, IN THE OFFICE OF THE COUNTY SURVEYOR.
- SEE JUDGEMENT CONFIRMING VALIDITY OF EXCHANGE AGREEMENT AND QUIETING TITLE RECORDED DECEMBER 21, 2015 AS DOCUMENT NUMBER 2015-K179280.

PROPOSED ASSESSOR PARCEL NUMBERS

PROPOSED ASSESSOR PARCEL NUMBERS ARE FOR INFORMATIONAL PURPOSES ONLY AND ARE NOT TO BE RELIED UPON FOR ANY OTHER PURPOSE.

	L	OT INFORMATION	ON TABLE	
LOTS	SQ.FT.±	APN	TRUST STATUS	LAND USE
Α	42,256	1939-083	TRUST	ROADWAY
В	89,741	1939-084	TRUST	ROADWAY
С	77,847	1939-085	TRUST	ROADWAY
D	60,664	8947-002	TRUST	OPEN SPACE
E	98,416	8950-002	TRUST	HILLTOP PARE
F	94,162	8953-002	TRUST	HILLTOP PAR
G	1,801	8954-003	NON-TRUST	PUC
Н	39,376	8958-003	TRUST	HILLTOP PARI
I	58,042	1939-086	TRUST	HILLTOP PARK
*3	1,106,399	1939-087	TRUST	OPEN SPACE
*K	735,745	1939-088	TRUST	OPEN SPACE
L	67,028	1939-089	TRUST	OPEN SPACE
М	262,552	1939-090	FUTURE TRUST	HISTORIC
N	95,263	1939-091	FUTURE TRUST	HISTORIC
*0	5,864,568	1939-092	TRUST	WATER PARCE
*р	4,414,218	1939-093	TRUST	WATER PARCE
1	603	8958-002	TRUST	HILLTOP PARK
2	99,363	8949-002	FUTURE TRUST	HOTEL

* INDICATES APPROXIMATE AREA BASED ON A PORTION OF THE PARCEL'S BOUNDARY BEING THE MEAN HIGH WATER LINE OR 300 YARDS BEYOND THE LOW-WATER MARK LINE. (SEE SURVEYOR'S NOTES 1, 2 & 3 ON THIS SHEET)

"NOT A PART" LOTS AREA TABLE						
LOTS	SQ.FT.±					
FTM LOT 19	282,758					
FTM LOT 21	61,345					
FTM LOT 23 (PORTION)	231,763					

FINAL MAP NO. 9228

YERBA BUENA ISLAND, PID 9228 - PHASE NO. 1

BEING A SUBDIVISION OF A PORTION OF YERBA BUENA ISLAND TOGETHER WITH A PORTION OF THE SURROUNDING WATERS OUT 300 YARDS FROM THE LOW WATER MARK OF YERBA BUENA ISLAND DESCRIBED AS: BEING A RESUBDIVISION OF THE LANDS OF TREASURE ISLAND SERIES I LLC, AS DESCRIBED IN THAT CERTAIN QUITCLAIM DEED RECORDED ON FEBRUARY 22, 2016-K206332, BEING A PORTION OF LOT 23 OF FINAL TRANSFER MAP NO. 8674, RECORDED DECEMBER 7, 2015 IN BOOK FF AT PACES 177-192; TOGETHER WITH THE LANDS OF TREASURE ISLAND DEVELOPMENT AUTHORITY BEING LOTS 24, 25, 5, T, U, V AND X, AS SHOWN ON SAID FINAL TRANSFER MAP NO. 8674, AND A PORTION OF PARCEL SPT1.1, PARCEL SPT1.4 AND PARCEL SPT1.6 AS SHOWN ON RECORD OF SURVEY 8639, RECORDED NOVEMBER 10, 2015 IN BOOK FF OF MAPS AT PAGES 152 THROUGH 173.

JANUARY 2018



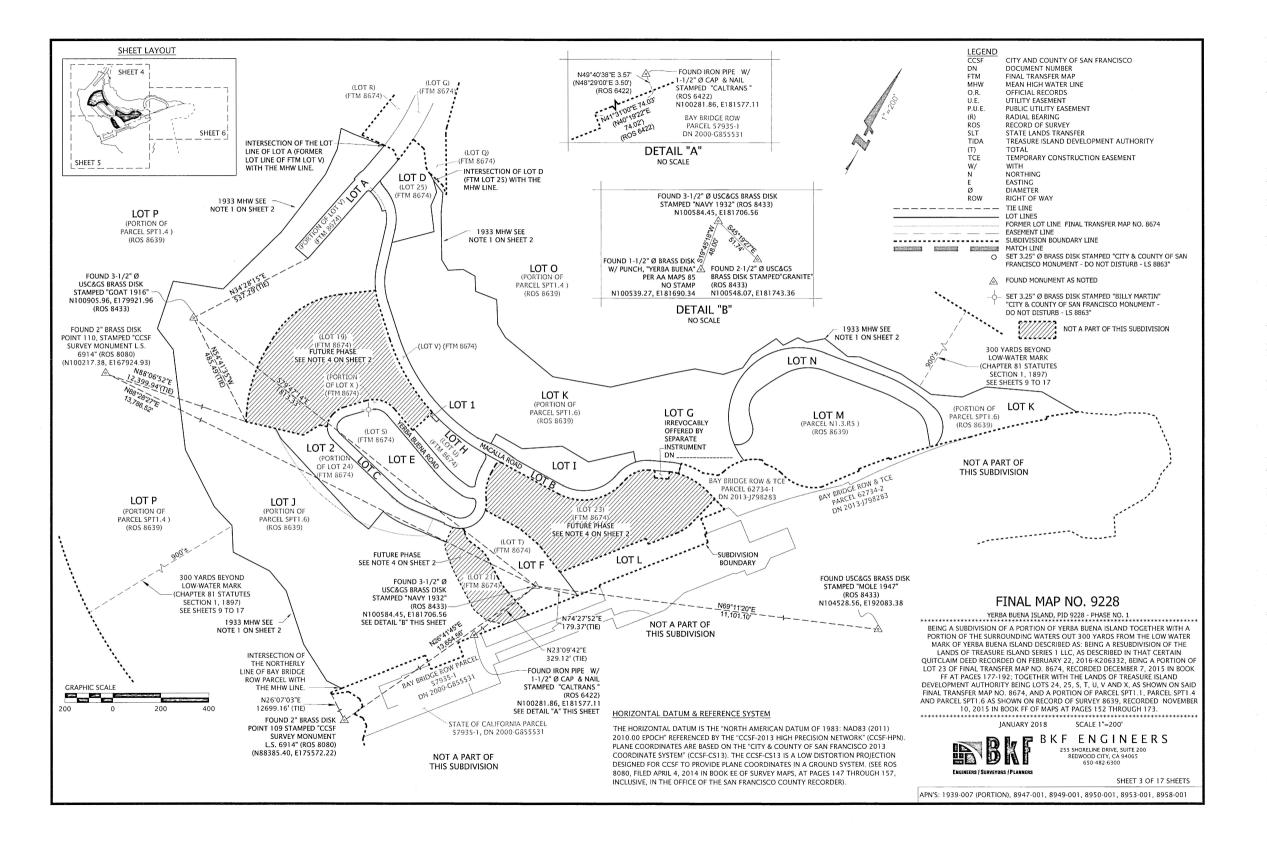
BKF ENGINEERS

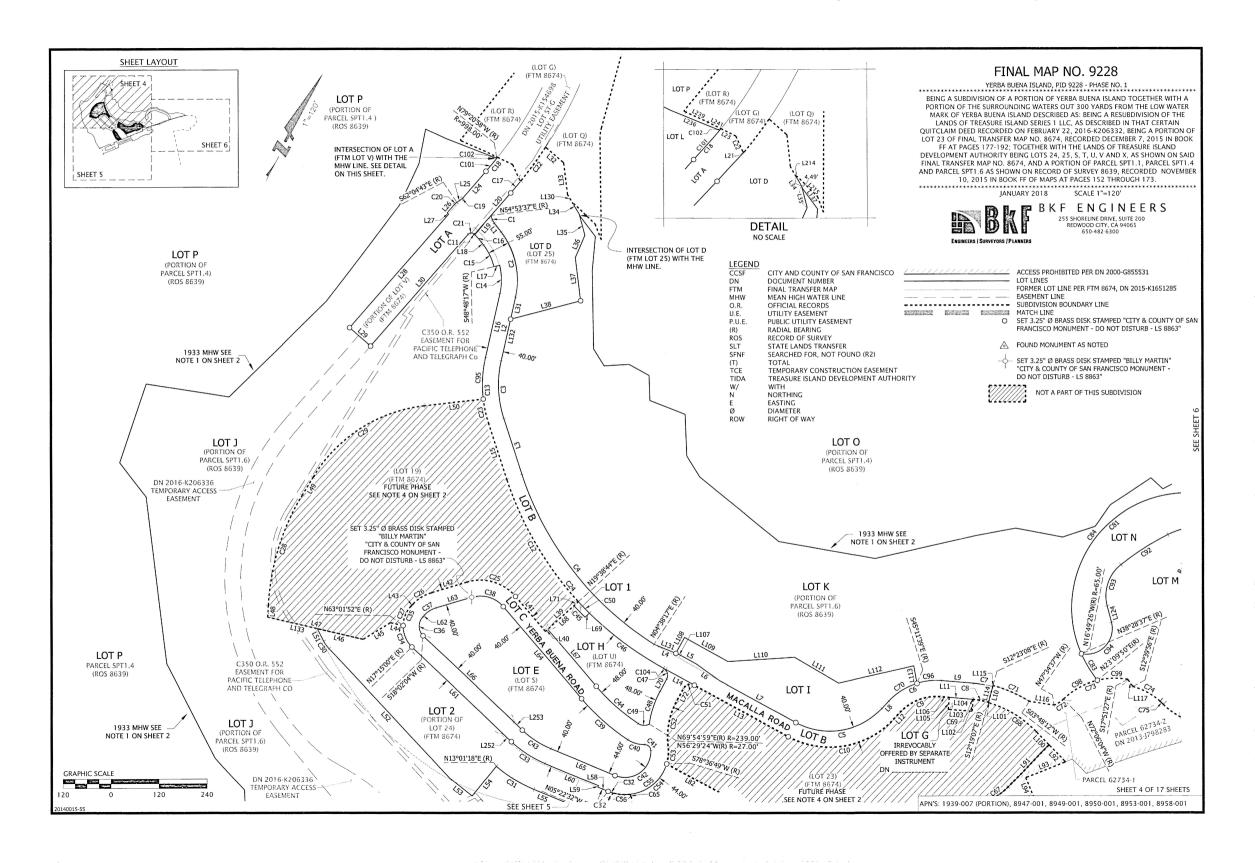
255 SHORELINE DRIVE, SUITE 200 REDWOOD CITY, CA 94065 650-482-6300

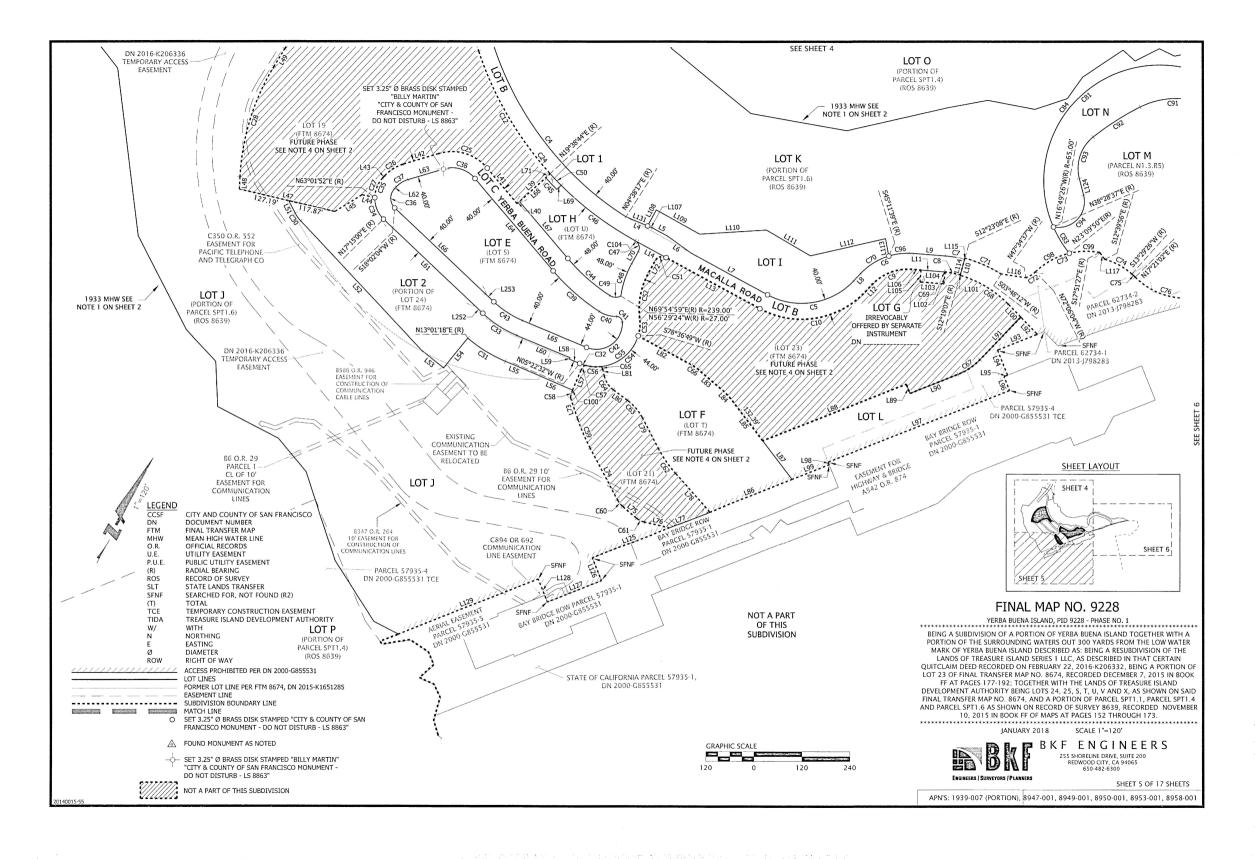
SHEET 2 OF 17 SHEETS

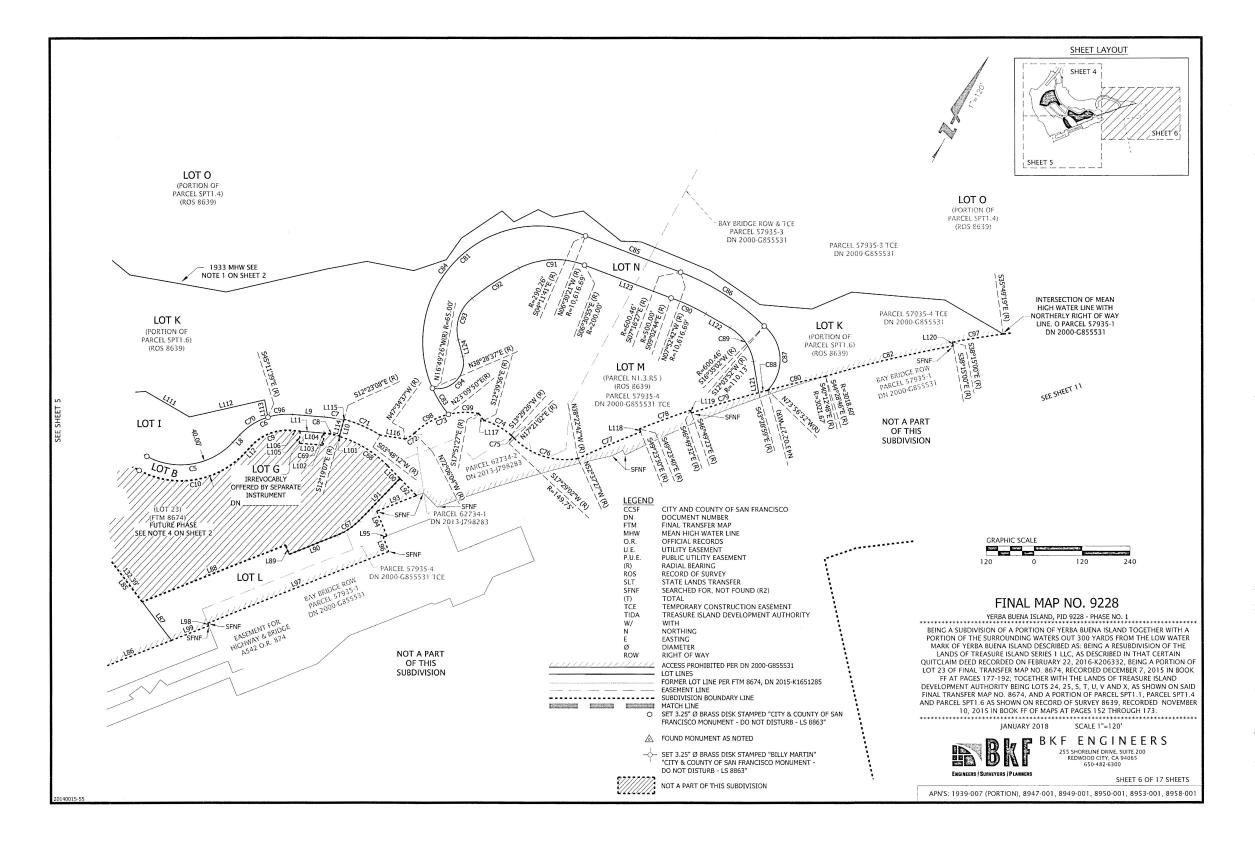
APN'S: 1939-007 (PORTION), 8947-001, 8949-001, 8950-001, 8953-001, 8958-001

20140015-









	LINE TABLE	
INE NO.	DIRECTION	LENGTH
L1 (T)	N65°26'16"W	28.00'
L2	N15'14'53"W	163.74'
L3	N45°54'24"W	146.17'
L4	S84*57'15"W	71.51'
L5	N89*23'08"W	44.11'
L6	N82*10'55"W	71.65'
L7	N89*24'11"W	218.02'
L8	S15'05'09"W	25.26'
L9	S66'36'20"W	81.38'
L10	N12*44'12"W	44.31'
LII	S66*36'20"W	81.38'
L12	S15'05'09"W	25.26'
L13	N89'24'11"W	267.04'
L14	N89*24'11"W	80.95'
L15	S45'54'24"E	146.17'
L16	S15'14'53"E	163.74
L17	N48'48'17"E	15.00'
L18	S65'26'16"E	9.21'
L19	N13'05'00"E	63.60'
L20	N13'05'00"E	75.05'
L21	N89'18'55"W	3.30'
L22	N52'41'57"W	42.58'
L23	S87'53'59"W	41.70'
L24	S13'05'00"W	88.60'
L25	S27'05'55"W	
	S13'03'44"W	14.27' 28.27'
L26		
L27	S76'56'15"E	4.96'
L28	S13'05'00"W	377.97'
L29	S76'55'00"E	69.75'
L30	N13'05'00"E	372.00'
L31	N15'14'53"W	56.53'
L32	N76'55'31"W	59.74'
L33	N34*51'46"W	80.34'
L34	N58*47'21"W	29.13'
L35	N42'59'20"W	55.54'
L36	N04'51'11"W	61.24'
L37	N34*51'46"W	108.84
L38	N47'08'38"E	181.24'
L39	S19'38'44"W	111.71'
L40	N19'38'44"E	8.01'
L41	S68'10'42"E	115.70'
L42	N45'20'23"E	92.73'
L43	N14'43'49"E	6.63'
L44	S75*19'29"W	32.40'
L45	S30*19'29"W	80.64'
L46	S75'19'29"W	117.87
L47(T)	S75'19'29"W	245.06'

	LINE TABLE	
INE NO.	DIRECTION	LENGTH
L49	N03'06'25"E	51.80'
L50	N55'28'31"E	148.06'
L51	N54'52'19"W	35.11'
L52	N70'58'07"W	443.16'
L53	N79'08'39"W	71.19'
L54	S10'51'21"W	96.54'
L55	S84'37'28"W	76.01'
L56	S85'27'32"W	106.44'
L57	S05°22'32"E	53.40'
L58	S84'37'28"W	27.63'
L59	N05'22'32"W	4.00'
L60	S84'37'28"W	145.44'
L61	N74*26'15"W	314.22'
L62	N14'43'49"E	6.63'
L63	N45'20'23"E	92.73'
L64	S68'10'42"E	303.00'
L65	S84'37'28"W	173.07'
L66	S74*26'15"E	313.52'
L67	S68'10'42"E	187.61'
L68	S19'38'44"W	88.70'
L69	N18'16'53"E	15.00'
L70	N00'35'49"E	34.74
L71	S19'38'44"W	15.00'
L72	500'35'49"W	34.71'
		-
L73 L74	S46'34'45"E S55'45'12"E	57.12'
L74 L75	578*40'02"E	146.05'
		46.07'
L76	N75'52'28"E	63.27'
L77	N40'19'22"E	109.46'
L78	N69'48'28"W	128.62'
L79	N55'20'16"W	85.97'
L80	N81'21'18"W	44.39'
L81	N40'44'59"W	16.31'
L82	N89*24'12"W	153.35'
L83	N77'20'32"W	85.58'
L84	N71'13'12"W	21.33'
L85	N65'05'53"W	132.40'
L86	N40*19'22"E	220.87'
L87	N65'05'53"W	121.49'
L88	N40'19'22"E	385.66'
L89	N49'40'38"W	25.00'
L90	S40'19'22"W	129.72'
L91	\$15'50'06"W	147.53'
L92	N71'59'09"W	59.43'
L93	N40'19'22"E	107.08'
L94	N49'40'38"W	67.61'
L95	N40'19'22"E	9.50'
L96	N49'40'38"W	37.50'

L97 L98 L99	DIRECTION N40'19'22"E	LENGTH
L98 L99	N40'19'22"E	
L99		487.51'
	N49'40'38"W	7.10'
	N40'19'22"E	100.06'
L100	N71°59'09"W	45.27'
L101	S12'44'24"E	1.15'
L102	N23°23'40"W	30.00'
L103	N66'36'20"E	60.00'
L104	S66'36'20"W	58.19'
L105	S23'23'40"E	30.01'
L106	N66'36'20"E	23.19'
L107	S84°57'15"W	12.83'
L108	N00'34'04"E	45.93'
L109	S88'40'26"E	124.45'
L110	N58'15'07"E	166.92'
LIII	S87'31'40"E	127.62'
L112	N49'07'40"E	192.79'
L113	S38'20'07"E	44.42'
L114	S12'44'24"E	40.00
L115	S12'44'24"E	3.16'
L116	N70'36'06"E	62.48'
L117	S64'01'13"E	21.38'
L118	N50'23'18"W	8.20'
L119	S47'46'04"E	7.22'
L120	N38*15'00"W	9.84'
L121	N37*34'12"W	79.61'
L122	N88'09'52"W	69.58'
L123	S82*45'58"W	231.39'
L124	S42'22'16"E	43.49'
L125	N40'19'22"E	206.62'
L126	N49*40'38"W	62.00'
L127	N40'19'22"E	145.50'
L128	S49'40'38"E	62.00'
L129	N40'19'22"E	375.97'
L130	N58'47'21"W	27.05'
L131	S84*57'15"W	58.68
L132	N15'14'53"W	107.21'
L133	S75'19'29"W	127.19'

SEE SHEET 9 FOR LINE	
ABLE CONTINUATION	

CURVE TABLE							
CURVE NO.	LENGTH	RADIUS	DELTA				
C1	20.65'	39.00'	30'19'54"				
C2	173.44'	198.00'	50'11'23"				
C3	148.22'	277.00'	30'39'31"				
C4	550.90'	800.00'	39'27'19"				
C5	234.59'	178.00	75'30'40"				
C6	145.67'	162.00'	51'31'11"				
C7	48.42'	252.00'	11'00'32"				
C8	40.98'	212.00'	11'04'33"				
C9	109.70'	122.00'	51'31'11"				
C10	287.31'	218.00'	75*30'40"				
C11	1.89'	169.00'	0*38'30"				
C12	358.42'	840.00'	24*26'51"				
C13	169.62'	317.00'	30*39'31"				
C14	71.55'	158.00'	25'56'50"				
C15	60.50'	143.00'	24'14'33"				
C16	25.93'	169.00'	8'47'26"				
C17	39.70'	1080.00'	2*06'22"				
C18	45.54'	998.00'	2*36'52"				
C19	4.16'	17.00'	14'00'55"				
C20	7.84'	30.25'	14'51'33"				
C21	16.07'	10.00'	92'02'47"				
C22	104.73'	1080.00'	5'33'23"				
C23	62.97'	317.00'	11'22'56"				
C24 (T)	630.81'	840.00'	43'01'37"				
C25	133.44'	115.00'	66'28'55"				
C26	56.09'	105.00'	30'36'34"				
C27	54.58'	74.99'	41'42'07"				
C28	292.76'	600.00'	27'57'23"				
C29	343.66'	376.00'	52'22'06"				
C30	23.88'	85.00'	16'05'48"				
C31	111.10'	346.00'	18*23'49"				
C32	13.89'	109.00'	7"18'09"				
C33	100.47'	275.00'	20'55'55"				
C34	59.92'	74.99'	45'46'53"				
C35 (T)	114.50'	74.99'	87'29'00"				
C36	52.95'	34.99'	86'42'01"				
C37	34.73'	65.00'	30'36'34"				
C38	87.02'	75.00'	66'28'55"				
C39	154.52'	535.00'	16'32'54"				
C40	44.95'	75.00'	34'20'32"				
C41	23.12'	15.00'	88'19'48"				
C42	130.88'	65.00'	115'21'49"				
C43	85.85'	235.00'	20'55'55"				
C44	140.66'	487.00'	16'32'54"				
C45	40.36'	855.00'	2.42,12,				
C46	232.38'	840.00'	15'51'03"				
C47	31.25'	20.00'	89'31'50"				
C48	86.26'	239.00'	20'40'49"				
	L	L					

	CURV	E TABLE	
CURVE NO.	LENGTH	RADIUS	DELTA
C49	29.11'	27.00'	61'45'48"
C50	40.00'	840.00'	2'43'43"
C51	31.42'	20.00'	90.00,00
C52	118.13'	191.00'	35'26'10"
C53	44.62'	109.00'	23'27'11"
C54	126.96'	109.00'	66'44'19"
C55 (T)	227.27'	109.00'	119'27'50"
C56	41.80'	109.00'	21'58'11"
C57	16.62'	30.00'	31'44'02"
C58	19.07'	85.00'	12'51'05"
C59	80.06'	500.02'	9'10'27"
C60	20.00'	50.00'	22'54'50"
C61	22.22'	50.00'	25*27'30"
C62	75.76'	300.00'	14'28'12"
C63	59.03'	130.00'	26.01,03
C64	42.52'	60.00'	40'36'19"
C65	8.02'	20.00'	22'58'36"
C66	21.05'	100.00'	12'03'40"
C67	66.25'	155.00'	24'29'16"
C68	141.91'	278.89'	29'09'17"
C69	1.81'	212.00'	0'29'18"
C70	84.03'	162.00'	29'43'12"
C71	99.19'	343.53'	16'32'34"
C72	28.09'	65.62'	24'31'27"
C73 (T)	174.69'	184.51'	54'14'37"
C74	77.79'	170.40'	26'09'21"
C75	11.53'	149.75'	4'24'43"
C76	173.57'	178.45'	55'43'44"
C77	170.42'	3020.69'	3'13'57"
C78	135.80'	3028.89'	2'34'08"
	176.14'		3'20'24"
C79 C80	149.12'	3021.67' 3021.67'	2'49'39"
C80	695.71'		137'19'42"
		290.26'	
C82	328.20' 77.58'	3018.60' 290.26'	6'13'46"
C84 (T)	773.28'	290.26'	152:38'29"
C85	254.33'	10616.69'	1.55,51,
C86	250.03'	600.46'	23.21,30,
C87	180.66'	110.13'	93'59'36"
C88	23.33'	3021.67'	0.36,35,
C89	105.96'	120.00'	50'35'40"
C90	94.96'	500.00'	10'52'52"
C91	169.30'	200.00'	48'30'06"
C92	139.86'	696.00'	11'30'48"
C93	114.91'	100.00'	65'50'28"
C94	131.08'	65.00'	115'32'50"
C95	106.65'	317.00'	19'16'35"

61.64' 162.00' 21'47'59"

CURVE TABLE						
CURVE NO.	LENGTH	RADIUS	DELTA			
C97	128.34'	3028.42'	2.25,41			
C98	98.22'	184.51'	30'29'57"			
C99	76.47'	184.51'	23'44'40"			
C100	0.26'	85.00'	0'10'28"			
C101	42.38'	998.00'	2'25'58"			
C102	3.16'	998.00'	0'10'54"			
C103	27.60'	100.00'	15'48'43"			
C104	6.88'	840.00'	0'28'10"			

LEGEND (T)

FINAL MAP NO. 9228

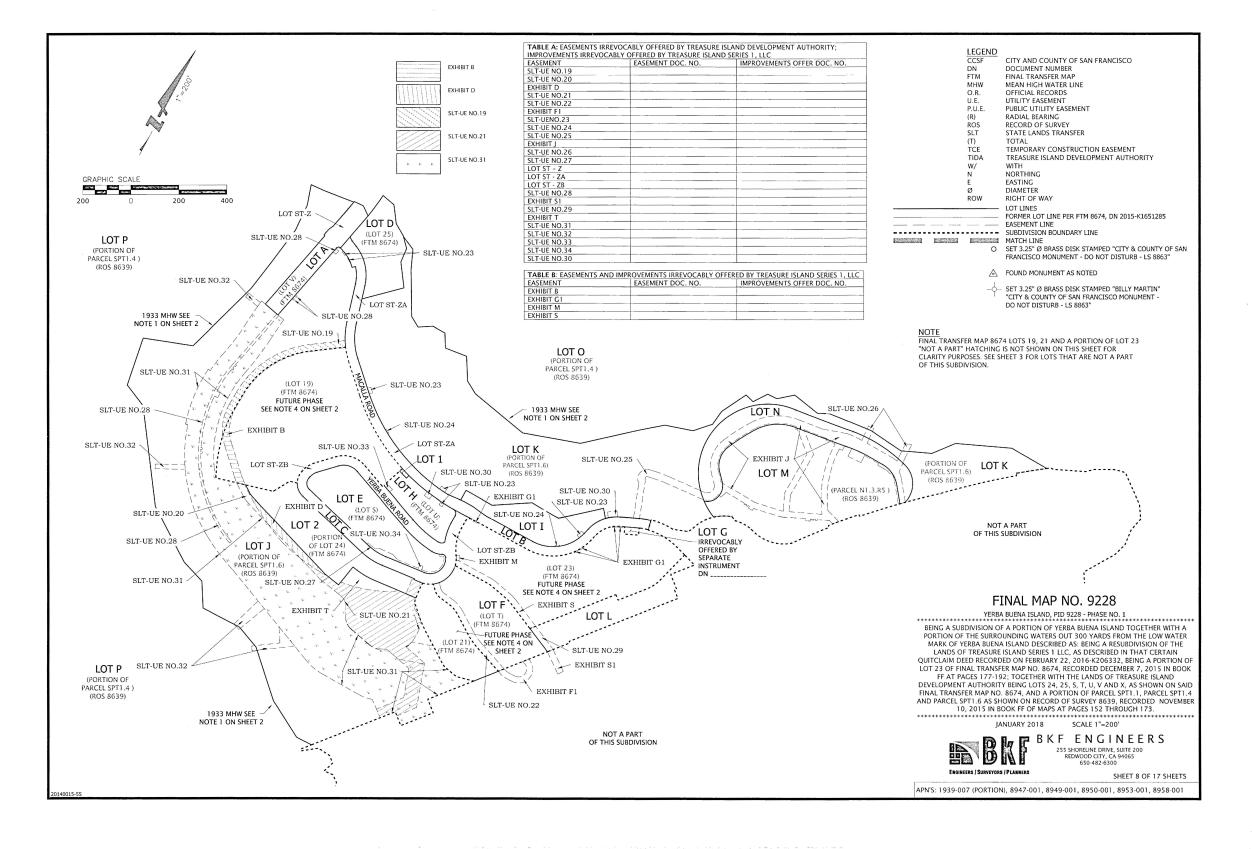
YERBA BUENA ISLAND, PID 9228 - PHASE NO. 1

BEING A SUBDIVISION OF A PORTION OF YERBA BUENA ISLAND TOGETHER WITH A PORTION OF THE SURROUNDING WATERS OUT 300 YARDS FROM THE LOW WATER MARK OF YERBA BUENA ISLAND DESCRIBED AS: BEING A RESUBDIVISION OF THE LANDS OF TREASURE ISLAND SERIES 1 LLC, AS DESCRIBED IN THAT CERTAIN LANDS OF TREASURE ISLAND SERIES 1 LLC, AS DESKRIBED IN THAT CERTAIN QUITCLAIM DEED RECORDED ON FERBUARY 22, 2016-K206332, BEING A PORTION OF LOT 23 OF FINAL TRANSFER MAP NO. 8674, RECORDED DECEMBER 7, 2015 IN BOOK FF AT PAGES 177-192; TOGETHER WITH THE LANDS OF TREASURE ISLAND DEVELOPMENT AUTHORITY BEING LOTS 24, 25, 5, T, U, V AND X, AS SHOWN ON SAID FINAL TRANSFER MAP NO. 8674, AND A PORTION OF PARCEL SPT1.1, PARCEL SPT1.4 AND PARCEL SPT1.6 AS SHOWN ON RECORD OF SURVEY 8639, RECORDED NOVEMBER 10, 2015 IN BOOK FF OF MAPS AT PAGES 152 THROUGH 173.

JANUARY 2018 SCALE = N.T.\$.



SHEET 7 OF 17 SHEETS



	LINE TABLE			LINE TABLE			LINE TABLE			
LINE NO.	DIRECTION	LENGTH	LINE NO.	DIRECTION	LENGTH	LINE NO.	DIRECTION	LENGTH	LINE NO.	Ī
L134	S12'45'37"E	55.07'	L170	N03'29'41"E	572.92'	L207	S64'09'25"E	8.40'	L243	
L135	N89'19'54"W	16.69'	L171	S54'11'44"W	17.00'	L208	540*19'22"W	49.36'	L244	I
L136	S22'48'34"E	112.60'	L172	N89°59'42"W	12.64'	L209	S88'58'02"W	69.09'	L245	-
L137	N64'50'32"W	65.62'	L173	S65'55'31"W	134.39'	L210	S17'37'41"E	334.74'	L246	Ī
L138	N22'45'05"W	85.80'	L174	S48'04'42"W	38.77'	L211	S12'43'23"E	196.57'	L247	
L139	N28'51'31"W	195.90'	L175	S62*40'50"W	86.94'	L212	S28'32'06"E	253.69'	L248	I
L140	N59'14'03"W	50.61'	L176	S78'20'02"W	43.70'	L213	N53'00'13"E	70.73'	L249	Ī
L141	S58'27'09"W	62.28'	L177	N51'40'47"W	145.96'	L214	S65'04'05"W	3.01'	L250	Ī
L142	N88'37'47"W	57.46'	L178	N33'07'45"W	59.57'	L215	N73'53'01"W	72.11'	L251	Ī
L143	N29'52'40"W	63.64'	L179	N12'50'33"E	61.54'	L216	N49'08'57"W	42.38'	L252	Ī
L144	S83'23'44"W	94.54'	L180	N05*39'02"W	66.61'	L217	S60'20'03"E	180.38'	L253	Ī
L145	N30'16'24"W	104.33'	L181	N17'12'33"E	60.78'	L218	S46'00'35"E	235.29'		
L146	N59'51'51"W	61.59'	L182	N32'06'09"E	148.54'	L219	S67'44'14"E	108.60'		
L147	N78'28'07"W	255.68'	L183	N31'46'19"W	84.68'	L220	N89'42'26"E	171.38'		
L148	S72'07'14"W	244.15'	L184	N52'59'28"E	72.23'	L221	S30°27'45"E	113.00'		
L149	S49*08'14"W	257.28'	L185	N65'10'40"E	64.59'	L222	S69*31'56"E	87.99'		
L150	S51*10'20"W	102.77'	L186	S88'57'21"E	59.70'	L223	S70*37'28"E	108.12'		
L151	S72*59'59"W	119.95'	L187	N55'20'48"E	343.34'	L224	S55'05'29"E	265.54'		
L152	S43*16'17"W	85.86'	L188	N43'07'54"E	83.06'	L225	S34°54'07"E	423.71'		
L153	S07'22'37"W	65.80'	L190	N89'27'13"E	22.44'	L226	S65'25'42"E	108.35'		
L154	S28'07'04"W	122.18'	L191	N02'37'35"W	183.21'	L227	S09'23'35"E	208.17'		
L155	N75'27'07"W	40.64'	L192	S87'18'31"W	68.06'	L228	S70*57'54"W	209.99'		
L156	S34'44'46"W	68.15'	L193	N02'41'29"W	459.44'	L229	S17'12'26"W	290.54'		
L157	S88'18'54"W	42.29'	L194	N88'34'00"E	128.01'	L230	S17'45'17"W	51.48'		
L158	S50'25'48"W	76.16'	L195	N07'56'29"E	148.17'	L231	S09'40'03"W	118.10'		
L159	N79'26'13"W	120.73'	L196	N74'05'19"E	79.85'	L232	S09'01'26"W	185.46'		
L160	S64'08'17"W	50.84'	L197	N11°49'37"E	203.19'	L233	S02'44'26"E	114.91'		
L161	S84'22'08"W	186.01'	L198	N87*22'51"E	189.17'	L234	S17'05'55"E	88.57'		
L162	N83'37'36"W	151.06'	L199	S24'01'28"E	96.57'	L235	S86'45'48"W	60.39'		
L163	S66'46'07"W	129.97'	L200	S65'55'34"E	227.92'	L236	S83'20'51"W	132.19'		
L164	S39'10'33"W	107.38'	L201	N68'00'48"E	105.60'	L237	S87'53'59"W	41.70'		
L165	S66'50'25"W	234.79'	L202	S81'00'25"E	314.41'	L238	N87'53'58"W	5.92'		
L166	N87'49'53"W	168.20'	L203	S65'59'40"E	212.82'	L239	S85'36'01"W	60.44'		
L167	N45'47'00"E	44.56'	L204	N68'42'24"E	373.81'	L240	S44'25'46"E	40.73'		
L168	N51*29'05"E	58.31'	L205	N79'46'29"E	138.73'	L241	S87'53'59"W	36.54'		
L169	N11'14'17"E	109.09	L206	S81'09'54"E	9.17'	L242	S12'16'46"E	59.46'		

FINAL MAP NO. 9228

YERBA BUENA ISLAND, PID 9228 - PHASE NO. 1

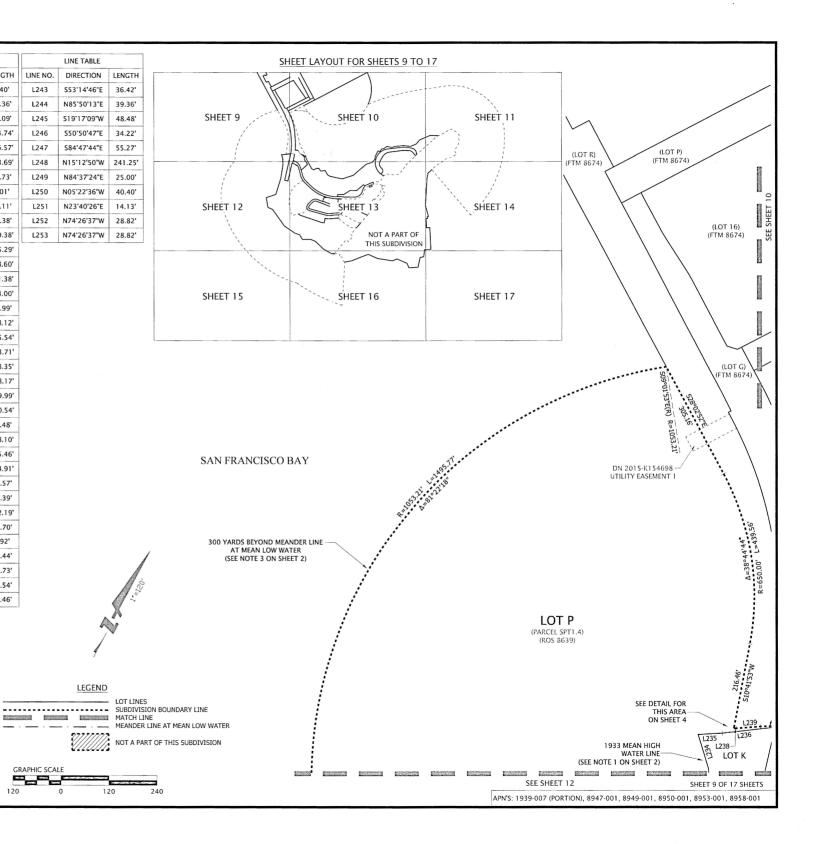
BEING A SUBDIVISION OF A PORTION OF YERBA BUENA ISLAND TOGETHER WITH A PORTION OF THE SURROUNDING WATERS OUT 300 YARDS FROM THE LOW WATER MARK OF YERBA BUENA ISLAND DESCRIBED AS: BEING A RESUBDIVISION OF THE LANDS OF TREASURE ISLAND SERIES I LLC, AS DESCRIBED IN THAT CERTAIN QUITCLAIM DEED RECORDED ON FEBRUARY 22, 2016-K206332, BEING A PORTION OF LOT 23 OF FINAL TRANSFER MAP NO. 8674, RECORDED DECEMBER 7, 2015 IN BOOK FF AT PAGES 177-192; TOGETHER WITH THE LANDS OF TREASURE ISLAND DEVELOPMENT AUTHORITY BEING LOTS 24, 25, 5, T, U, V AND X, AS SHOWN ON SAID FINAL TRANSFER MAP NO. 8674, AND A PORTION OF PARCEL SPT1.1, PARCEL SPT1.4 AND PARCEL SPT1.6 AS SHOWN ON RECORD OF SURVEY 8639, RECORDED NOVEMBER 10, 2015 IN BOOK FF OF MAPS AT PAGES 152 THROUGH 173.

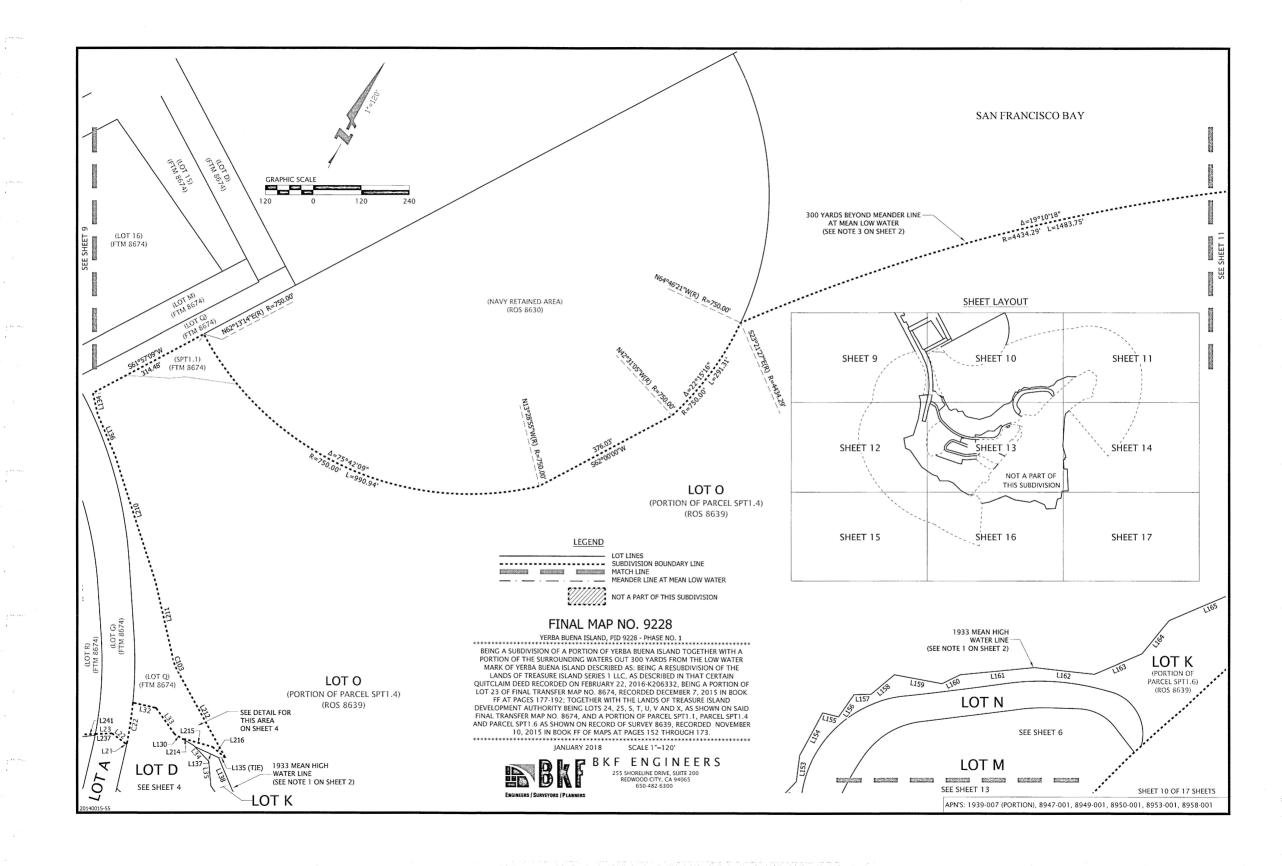
IANUARY 2018 SCALE 1"=120'

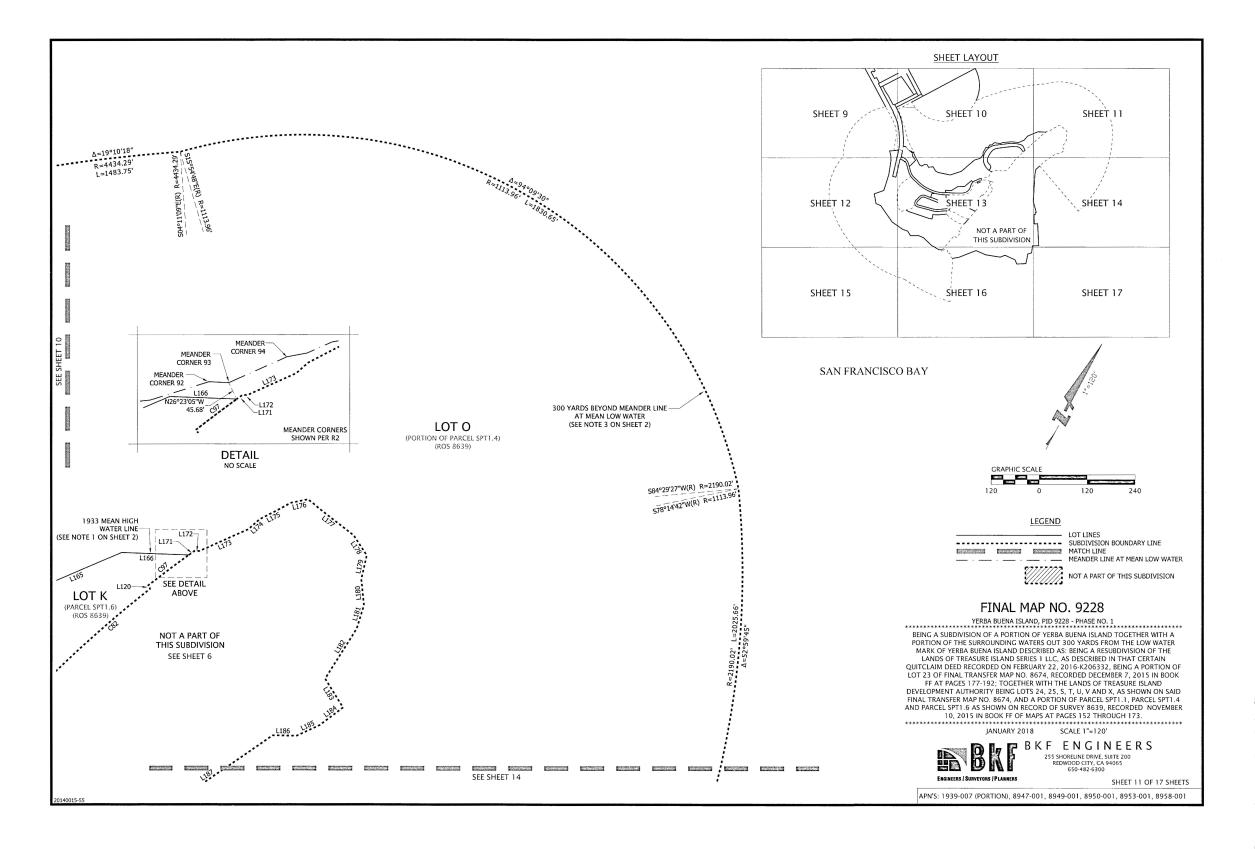


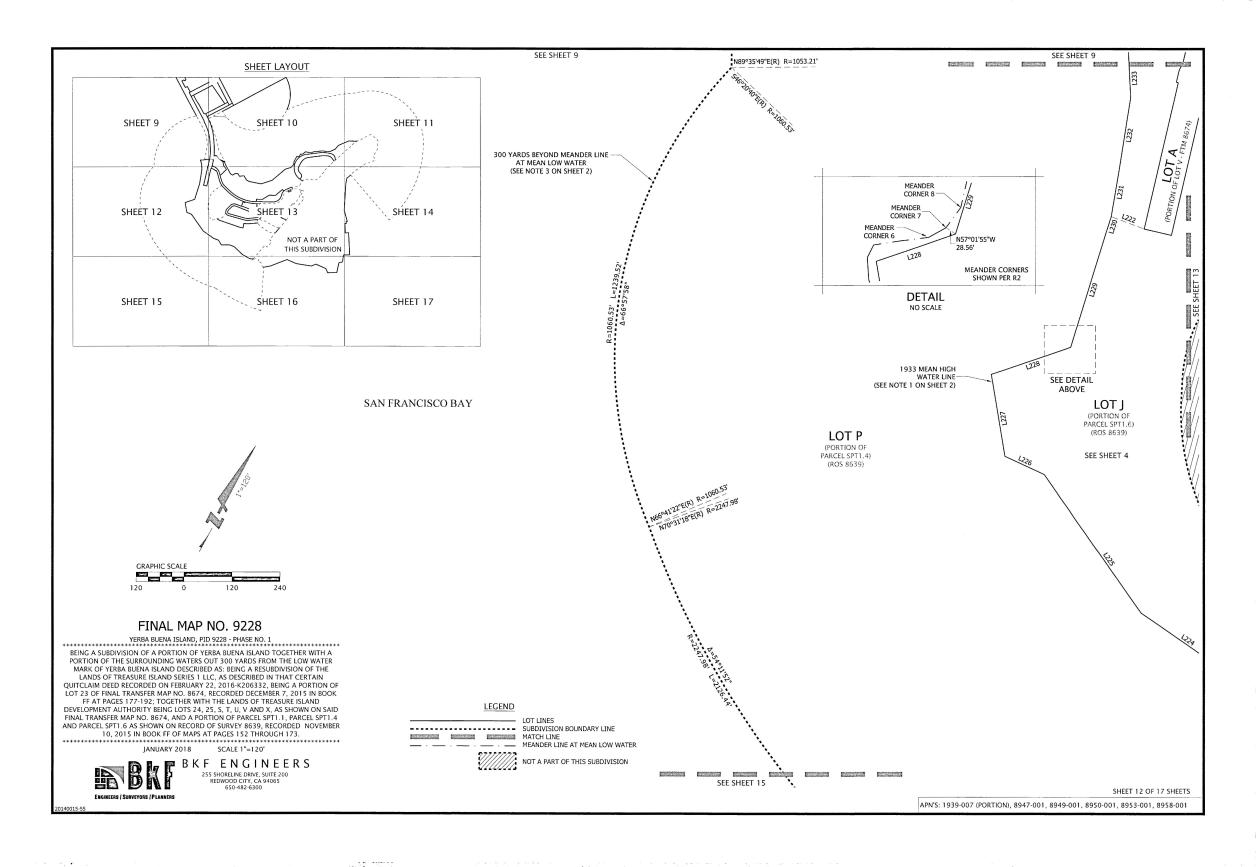
BKF ENGINEERS

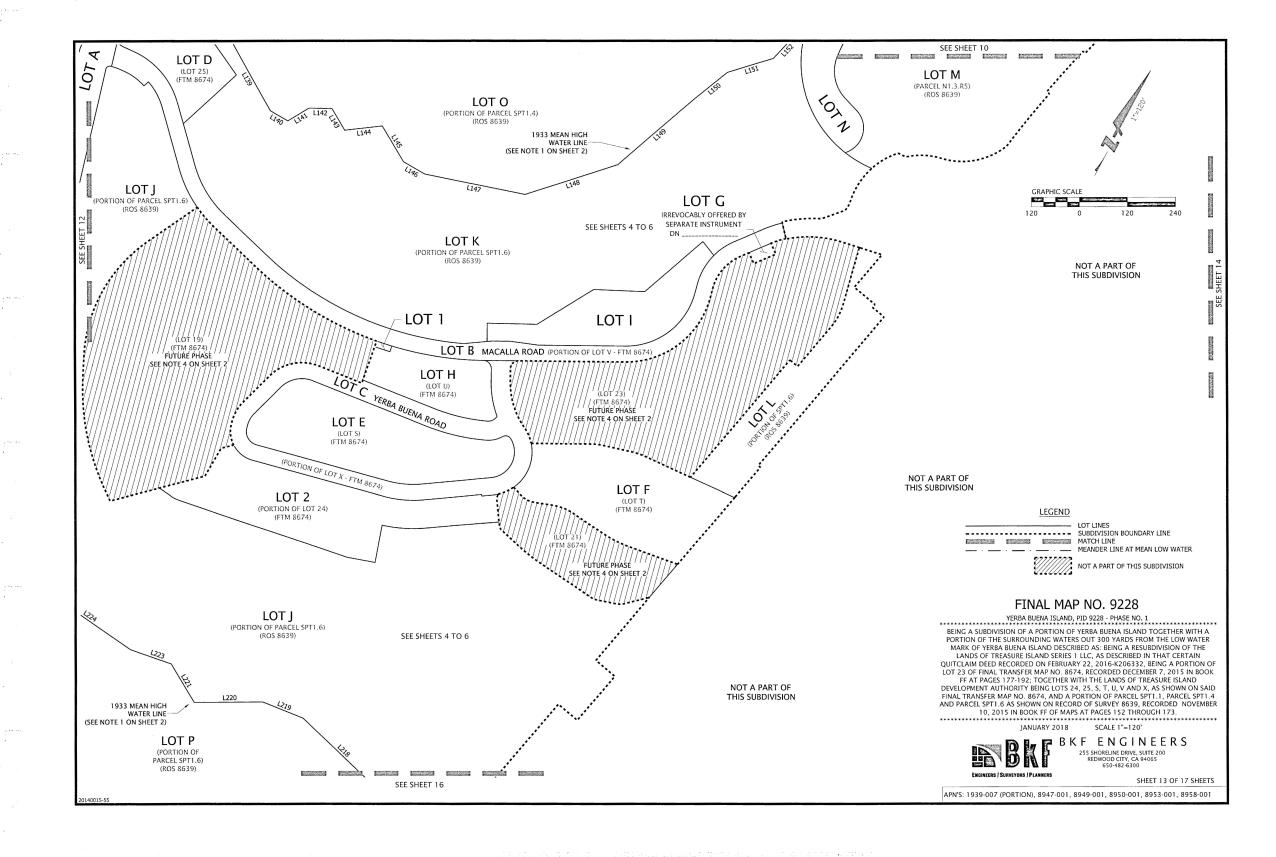
255 SHORELINE DRIVE, SUITE 200

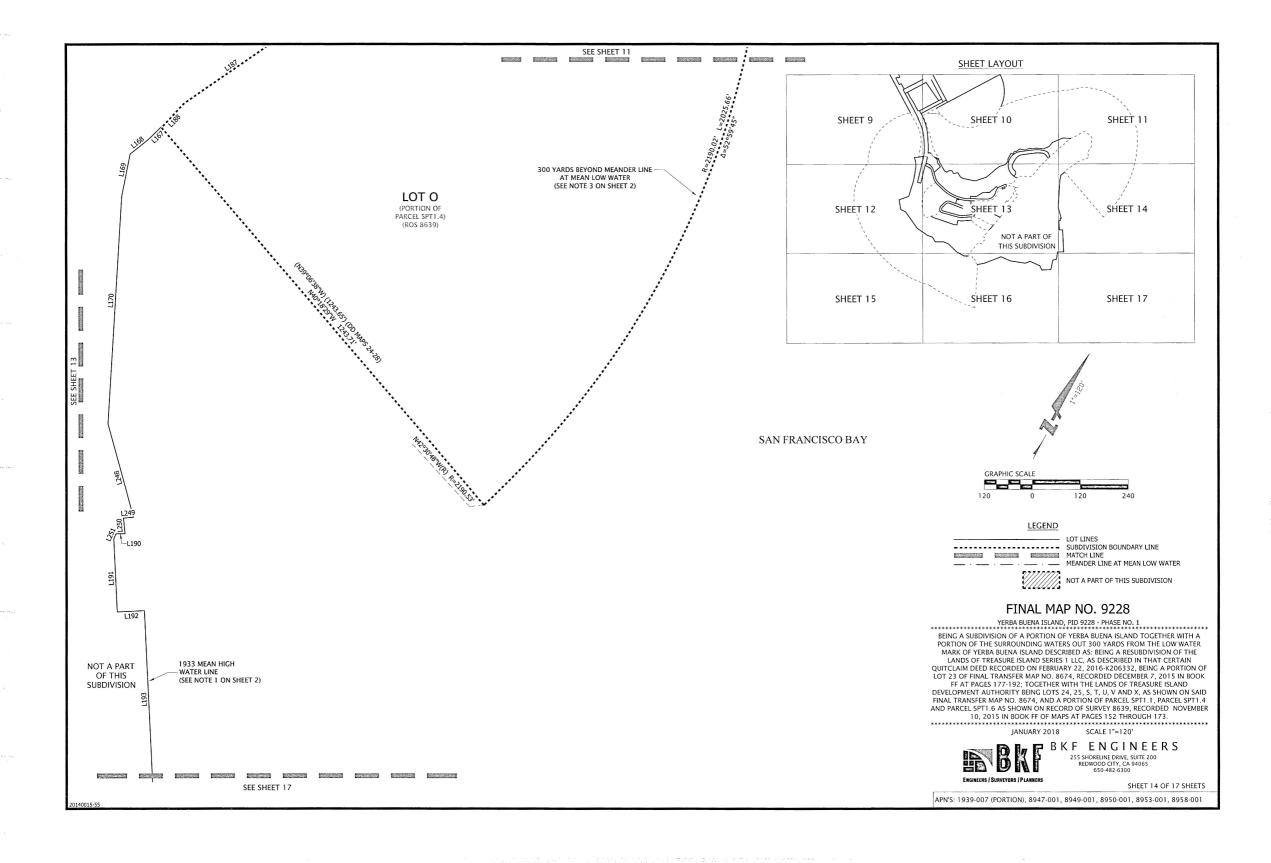


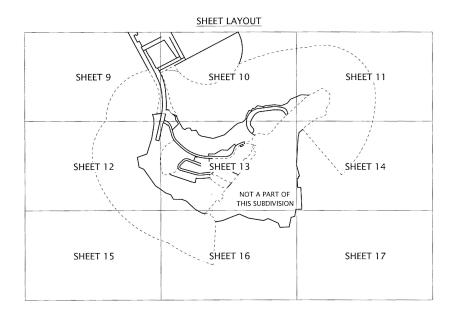


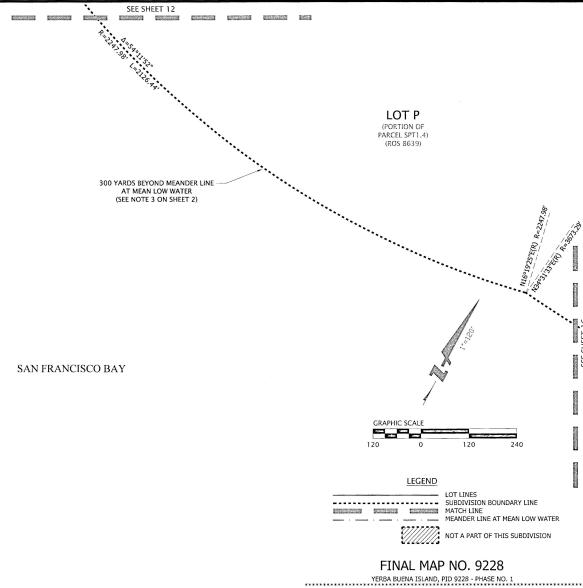












BEING A SUBDIVISION OF A PORTION OF YERBA BUENA ISLAND TOGETHER WITH A PORTION OF THE SURROUNDING WATERS OUT 300 YARDS FROM THE LOW WATER MARK OF YERBA BUENA ISLAND DESCRIBED AS: BEING A RESUBDIVISION OF THE LANDS OF TREASURE ISLAND SERIES 1 LLC, AS DESCRIBED IN THAT CERTAIN QUITCLAIM DEED RECORDED ON FEBRUARY 22, 2016-K206332, BEING A PORTION OF LOT 23 OF FINAL TRANSFER MAP NO. 8674, RECORDED DECEMBER 7, 2015 IN BOOK FF AT PAGES 177-192; TOGETHER WITH THE LANDS OF TREASURE ISLAND
DEVELOPMENT AUTHORITY BEING LOTS 24, 25, S, T, U, V AND X, AS SHOWN ON SAID
FINAL TRANSFER MAP NO. 8674, AND A PORTION OF PARCEL SPT1.1, PARCEL SPT1.4
AND PARCEL SPT1.6 AS SHOWN ON RECORD OF SURVEY 8639, RECORDED NOVEMBER

10, 2015 IN BOOK FF OF MAPS AT PAGES 152 THROUGH 173. 10, 2013 IN BOOK FF OF MAPS AT FACES 132 THROUGH 173.

JANUARY 2018

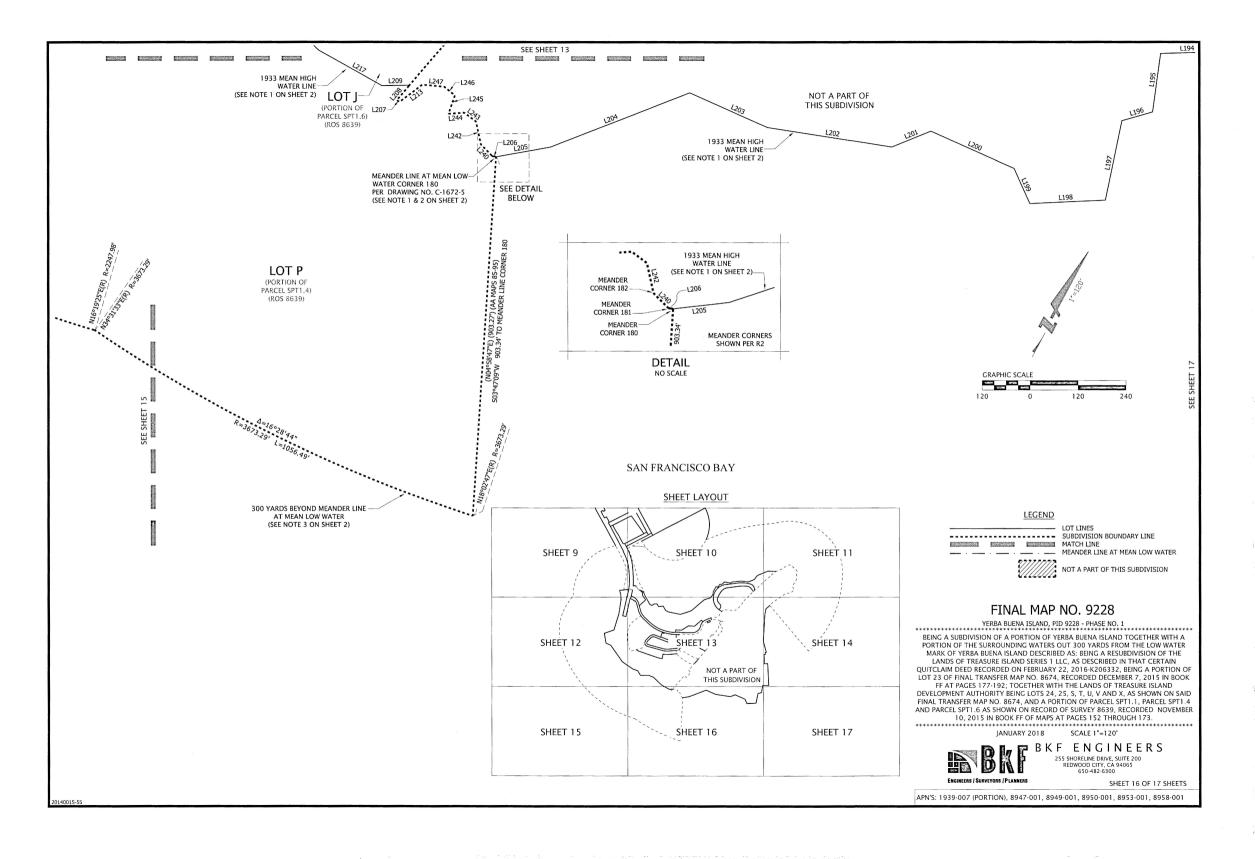
SCALE 1"=120'

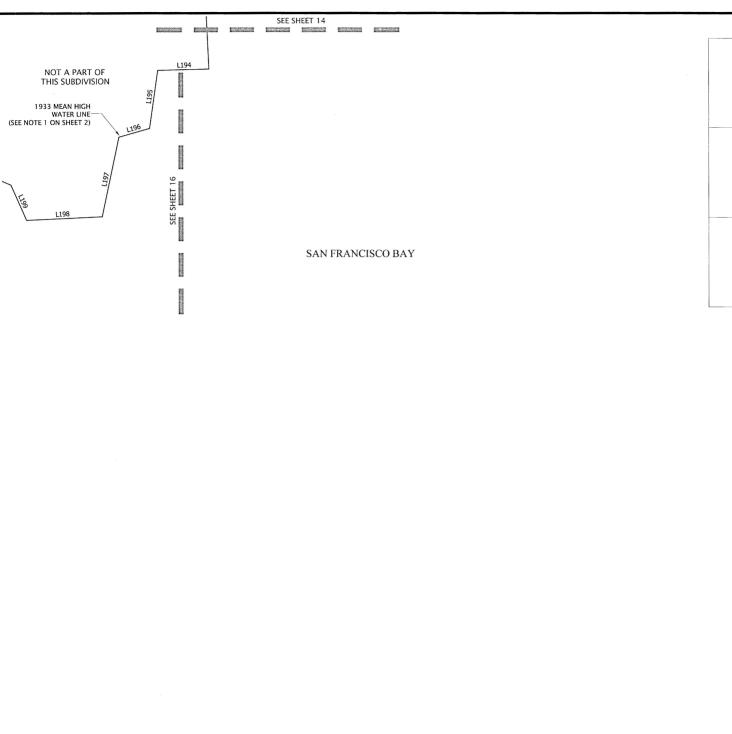


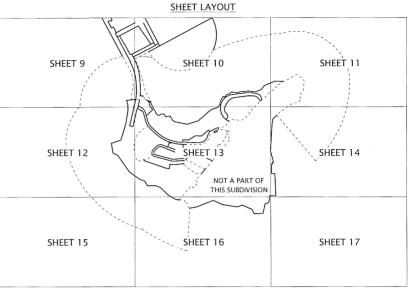
BKF ENGINEERS

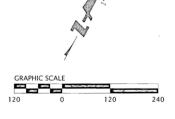
255 SHORELINE DRIVE, SUITE 200 REDWOOD CITY, CA 94065 650-482-6300

SHEET 15 OF 17 SHEETS









LEGEND LOT LINES

SUBDIVISION BOUNDARY LINE MATCH LINE --- MEANDER LINE AT MEAN LOW WATER NOT A PART OF THIS SUBDIVISION

FINAL MAP NO. 9228

YERBA BUENA ISLAND, PID 9228 - PHASE NO. 1

BEING A SUBDIVISION OF A PORTION OF YERBA BUENA ISLAND TOGETHER WITH A PORTION OF THE SURROUNDING WATERS OUT 300 YARDS FROM THE LOW WATER MARK OF YERBA BUENA ISLAND DESCRIBED AS: BEING A RESUBDIVISION OF THE LANDS OF TREASURE ISLAND SERIES 1 LLC, AS DESCRIBED IN THAT CERTAIN QUITCLAIM DEED RECORDED ON FEBRUARY 22, 2016-K206332, BEING A PORTION OF LOT 23 OF FINAL TRANSFER MAP NO. 8674, RECORDED DECEMBER 7, 2015 IN BOOK FF AT PAGES 177-192: TOGETHER WITH THE LANDS OF TREASURE ISLAND DEVELOPMENT AUTHORITY BEING LOTS 24, 25, S. T, U, V AND X, AS SHOWN ON SAID FINAL TRANSFER MAP NO. 8674, AND A PORTION OF PARCEL SPT1.1, PARCEL SPT1.4 AND PARCEL SPT1.6 AS SHOWN ON RECORD OF SURVEY 8639, RECORDED NOVEMBER

10, 2015 IN BOOK FF OF MAPS AT PAGES 152 THROUGH 173.

JANUARY 2018



BKF ENGINEERS

255 SHORELINE DRIVE, SUITE 200 REDWOOD CITY, CA 94065 650-482-6300

SCALE 1"=120'

SHEET 17 OF 17 SHEETS