#### NO RECORDING FEE

RECORDING REQUESTED BY and When Recorded Mail To:

City and County of San Francisco Director of Property 25 Van Ness Avenue Suite 400 San Francisco, CA 94102

APN: 8958-003

Situs: Final Map No. 9228, Lot H

#### OFFER OF IMPROVEMENTS

TREASURE ISLAND SERIES 1, LLC, a Delaware limited liability company ("TI Series 1"), and its successors and assigns, does hereby irrevocably offer to the City and County of San Francisco ("the City"), a municipal corporation and the Treasure Island Development Authority ("TIDA"), a California public benefit corporation, (collectively "Offerees"), and their successors and assigns, all of the improvements required pursuant to that certain Public Improvement Agreement for Yerba Buena Island dated as of [MARCH CALIMITE] between TI Series 1 and the Offerees.

The property where the improvements are located is shown on <u>Exhibit A</u> hereto, constituting TIDA property located in the City.

It is understood and agreed that: (i) the Offerees and their successors or assigns shall incur no liability or obligation whatsoever hereunder with respect to such offer of public improvements, and except as may be provided by separate instrument, shall not assume any responsibility for the offered improvements, unless and until such offer has been accepted by the appropriate action of the Board of Supervisors and/or the TIDA Board of Directors, and (ii) either Offeree, at its sole discretion, may accept one or more components of the improvements, without prejudicing either Offeree's discretion subsequently to accept or not accept other components, and (iii) upon acceptance of all or one or more components of this offer of public improvements by formal action of the Offeree, the accepting Offeree shall own and be responsible for maintenance of the accepted public facilities and improvements, except as such responsibility may be imposed on another by operation of law, as may be described in a master street encroachment permit authorized pursuant to Public Works Code § 786(b), or a similar agreement, pertaining to one or more of the public improvements offered hereby, or as excluded from acceptance for maintenance and liability in the formal action of the Offeree.

The provisions hereof shall inure to the benefit of and be binding upon the heirs, successors, assigns, and personal representatives of the parties hereto.

[SIGNATURES ON FOLLOWING PAGE]

IN WITNESS WHEREOF, the undersigned has executed this instrument of, 2018.	this <u>22</u>	day
GRANTOR:		
TREASURE ISLAND SERIES 1, LLC A Delaware limited liability company		

By:
Name: Sandy Goldberg
Title: Authorized Signatory

By:
Name: Christopher Meany
Title: Authorized Signatory

# **NOTARY ACKNOWLEDGMENT**

A notary public or other officer completing this certificate verifies only the identity of the individual who signed the document to which this certificate is attached, and not the truthfulness, accuracy, or validity of that document

State of California	
County of San Francisco	
to me on the basis of satisfactory evidence to the within instrument and acknowledged to r his/her/their authorized capacity(ies), and the	Renee Adams, Notary who proved to be the person(s) whose name(s) is/are subscribed to me that he/she/they executed the same in at by his/her/their signature(s) on the instrument the the person(s) acted, executed the instrument.
I certify under PENALTY OF PERJURY un foregoing paragraph is true and correct.	der the laws of the State of California that the
WITNESS my hand and official seal.	
Receil alms  Signature of Notary Public	RENEE ADAMS Commission # 2127673 Notary Public - California San Francisco County My Comm. Expires Oct 21, 2019
(Notary Seal)	

A notary public or other officer completing this certificate verifies only the identity of the individual who signed the document to which this certificate is attached, and not the truthfulness, accuracy, or validity of that document.

State of CALIFORNIA County of SAN FRANCISCO

On **March 22, 2018** before me, EMERALD ROSE BLOOM-JOHNSON, notary public, personally appeared CHRISTOPHER MEANY, who proved to me on the basis of satisfactory evidence to be the person whose name is subscribed to the within instrument and acknowledged to me that he executed the same in his authorized capacity, and that by his signature on the instrument the person, or the entity upon behalf of which the person acted, executed the instrument.

I certify under PENALTY OF PERJURY under the laws of the State of California that the foregoing paragraph is true and correct

WITNESS my hand and official seal.

Signature

EMERALD ROSE BLOOM-JOHNSON
Commission # 2069216
Notary Public - California
San Francisco County
My Comm. Expires May 23, 2018

(Seal)

# Exhibit A

**Legal Description** 

[Attached]

October 12, 2017 Project No. 20140015-50



### SLT-UE #33 LEGAL DESCRIPTION

All that certain real property situate in the City and County of San Francisco, State of California, being a portion of Lot U as shown on that certain Final Transfer Map No. 8674 recorded December 7, 2015, as Document No. 2015K165185, Official Records of said County, and being more particularly described as follows:

**BEGINNING** at the common corner of Lot X (Yerba Buena Road), Lot U and Lot 19 as shown on said map (see sheet 13 of 16);

Thence along the common line of said Lot X (Yerba Buena Road) and said Lot U, South 68°10'42" East, 11.89 feet to the **TRUE POINT OF BEGINNING** of this description;

Thence leaving said common line, North 21°49'18" East, 15.00 feet;

Thence South 68°10'42" East, 25.00 feet;

Thence South 21°49'18" West, 15.00 feet to said common line;

Thence along said common line, North 68°10'42" West, 25.00 feet to the **TRUE POINT OF BEGINNING** 

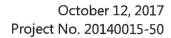
Containing 375 square feet more or less.

Horizontal Datum & Reference System

The horizontal datum is the North American Datum of 1983: NAD 83 (2011) Epoch 2010.00 referenced by the "CCSF-2013 High Precision Network" (CCSF-HPN). Plane coordinates are based on the "City & County of San Francisco 2013 coordinate system (CCSF-CS13). CCSF-CS13 is a low distortion projection designed for CCSF to provide plane coordinates in a ground system. See ROS 8080, filed April 4, 2014, in Book EE of Survey Maps at pages 147-157 in the Office of the Recorder of the City and County of San Francisco.

A plat showing the above described parcel is attached hereto and made a part hereof.

255 Shoreline Drive Suite 200 Redwood City California 94065 phone 650.482.6300 fax 650.482.6399 www.bkf.com









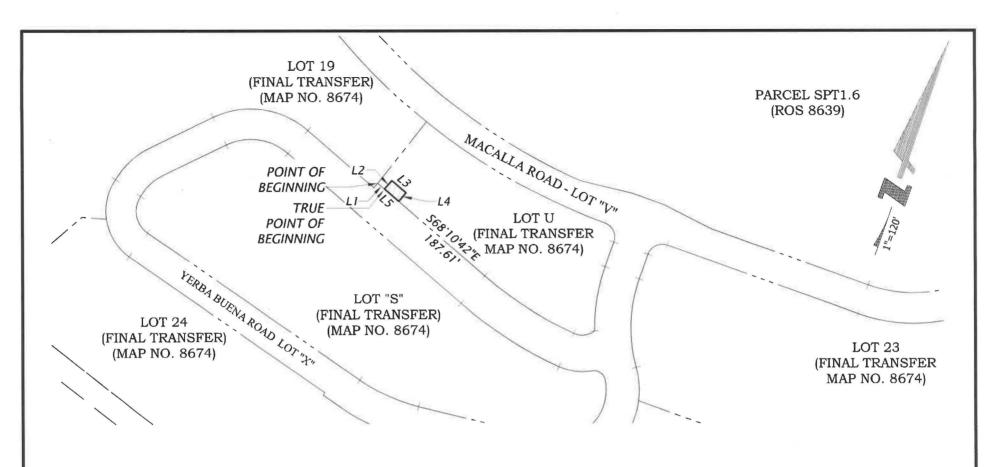
This legal description was prepared by me or under my direction in conformance with the requirements of the Professional Land Surveyors' Act.

Alex Calder

Alex M. Calder, PLS 8863

10/12/2017 Date

**END OF DESCRIPTION** 




**ABBREVIATIONS** 

(R) SQ.FT. RADIAL BEARING SQUARE FEET

EASEMENT AREA | 375 SQ.FT.±

Line Table		
Line #	Direction	Length
L1	S68'10'42"E	11.89
L2	N21°49'18"E	15.00
L3	S68°10'42"E	25.00
L4	521°49'18"W	15.00
L5	N68°10'42"W	25.00





255 SHORELINE DR SUITE 200 REDWOOD CITY, CA 94065 650-482-6300 650-482-6399 (FAX) Subject SLT-UE#33
PLAT TO ACCOMPANY DESCRIPTION
Job No. 20140015
By DCJ Date 01/09/17 Chkd.AMC
SHEET 3 OF 3