NO RECORDING FEE

RECORDING REQUESTED BY and When Recorded Mail To:

City and County of San Francisco Director of Property 25 Van Ness Avenue Suite 400 San Francisco, CA 94102

APN: 1939-087 (Lot J), 1939-093 (Lot P)

Situs: Final Map No. 9228, Portions of Lots J and P

OFFER OF IMPROVEMENTS

TREASURE ISLAND SERIES 1, LLC, a Delaware limited liability company ("TI Series 1"), and its successors and assigns, does hereby irrevocably offer to the City and County of San Francisco ("the City"), a municipal corporation and the Treasure Island Development Authority ("TIDA"), a California public benefit corporation, (collectively "Offerees"), and their successors and assigns, all of the improvements required pursuant to that certain Public Improvement Agreement for Yerba Buena Island dated as of [HARCM 19, 19] between TI Series 1 and the Offerees.

The property where the improvements are located is shown on $\underline{\text{Exhibit A}}$ hereto, constituting TIDA property located in the City.

It is understood and agreed that: (i) the Offerees and their successors or assigns shall incur no liability or obligation whatsoever hereunder with respect to such offer of public improvements, and except as may be provided by separate instrument, shall not assume any responsibility for the offered improvements, unless and until such offer has been accepted by the appropriate action of the Board of Supervisors and/or the TIDA Board of Directors, and (ii) either Offeree, at its sole discretion, may accept one or more components of the improvements, without prejudicing either Offeree's discretion subsequently to accept or not accept other components, and (iii) upon acceptance of all or one or more components of this offer of public improvements by formal action of the Offeree, the accepting Offeree shall own and be responsibility may be imposed on another by operation of law, as may be described in a master street encroachment permit authorized pursuant to Public Works Code § 786(b), or a similar agreement, pertaining to one or more of the public improvements offered hereby, or as excluded from acceptance for maintenance and liability in the formal action of the Offeree.

The provisions hereof shall inure to the benefit of and be binding upon the heirs, successors, assigns, and personal representatives of the parties hereto.

[SIGNATURES ON FOLLOWING PAGE]

IN WITNESS WHEREOF, the undersigned has executed this instrument this 22^{-d} day of _______, 2018.

GRANTOR:

TREASURE ISLAND SERIES 1, LLC A Delaware limited liability company

By: Name: Sandy Goldberg Title: Authorized Signatory By: Name: Christopher Meany Title: Authorized Signatory

NOTARY ACKNOWLEDGMENT

A notary public or other officer completing this certificate verifies only the identity of the individual who signed the document to which this certificate is attached, and not the truthfulness, accuracy, or validity of that document

State of California

County of San Francisco

On <u>March 22</u>, 2018 before me, <u>Renee Adams</u>, Notary Public, personally appeared <u>Sandy Goldberg</u> who proved to me on the basis of satisfactory evidence to be the person(s) whose name(s) is/are subscribed to the within instrument and acknowledged to me that he/she/they executed the same in his/her/their authorized capacity(ies), and that by his/her/their signature(s) on the instrument the person(s), or the entity upon behalf of which the person(s) acted, executed the instrument.

I certify under PENALTY OF PERJURY under the laws of the State of California that the foregoing paragraph is true and correct.

WITNESS my hand and official seal.

Receldams

Signature of Notary Public

(Notary Seal)



A notary public or other officer completing this certificate verifies only the identity of the individual who signed the document to which this certificate is attached, and not the truthfulness, accuracy, or validity of that document.

State of CALIFORNIA County of SAN FRANCISCO

On **March 22, 2018** before me, EMERALD ROSE BLOOM-JOHNSON, notary public, personally appeared CHRISTOPHER MEANY, who proved to me on the basis of satisfactory evidence to be the person whose name is subscribed to the within instrument and acknowledged to me that he executed the same in his authorized capacity, and that by his signature on the instrument the person, or the entity upon behalf of which the person acted, executed the instrument.

I certify under PENALTY OF PERJURY under the laws of the State of California that the foregoing paragraph is true and correct

WITNESS my hand and official seal.

Signature



Exhibit A

Legal Description

[Attached]



SLT-UE #32 LEGAL DESCRIPTION

All that certain real property situate in the City and County of San Francisco, State of California, being a portion of Lot 24 and Parcel SPT1.6 as shown on that certain Final Transfer Map No. 8674 recorded December 7, 2015, as Document No. 2015K165185, Official Records of said County, and being more particularly described as follows:

Area 1

BEGINNING at the southeasterly corner of Lot V (Macalla Road) as shown on said map (see sheet 10 of 16), at the easterly terminus of that certain course shown as "N76°55'00"W, 69.75 feet";

Thence along the southern line of said Lot V (Macalla Road) North 76°55'00" West, 69.75 feet to the southwesterly corner of Lot V (Macalla Road) as shown on said map (see sheet 11 of 16);

Thence continuing westerly along the prolongation of said line, 20.24 feet to the beginning of a non-tangent curve concave easterly, whose radius point bears South 82°00'07" East;

Thence along said curve having a radius of 2,030.00 feet, through a central angle of 00°14'26", for an arc length of 8.53 feet and being the **TRUE POINT OF BEGINNING** of this description;

Thence continuing southerly along said curve through a central angle of 00°33'55", a distance of 20.02 feet to a point hereafter known as **Point A**;

Thence North 79°40'10" West, 63.87 feet;

Thence North 10°19'50" East, 20.00 feet;

Thence South 79°40'10" East, 62.87 feet to the TRUE POINT OF BEGINNING.

Containing 1,267 square feet or 0.029 acres, more or less.

Area 2

BEGINNING at said **Point A**, said point also being the beginning of a curve concave easterly, whose radius point bears South 82°48'28" East;

255 Shoreline Drive Suite 200 Redwood City California 94065 phone 650.482.6300 fax 650.482.6399 www.bkf.com

Sheet 1 of 8

December 14, 2017 Project No. 20140015-50



Thence southerly along last said curve having a radius of 2,030.00 feet, through a central angle of 02°28'43", for an arc length of 87.82 feet to the beginning of a reverse curve;

Thence along said curve having a radius of 1,070.00 feet, through a central angle of 08°30'05", for an arc length of 158.76 feet to the beginning of a reverse curve;

IOO+

Thence along said curve having a radius of 646.00 feet, through a central angle of 07°50'03", for an arc length of 88.33 feet;

Thence North 82°50'42" West, 10.00 feet to the beginning of a non-tangent curve concave easterly, whose radius point bears South 84°35'31" East;

Thence southerly along said curve having a radius of 656.00 feet, through a central angle of 21°44'26", for an arc length of 248.91 feet;

Thence North 72°47'39" East, 10.00 feet to the beginning of a non-tangent curve concave northeasterly, whose radius point bears North 73°40'52" East;

Thence southeasterly along said curve having a radius of 646.00 feet, through a central angle of 14°56'29", for an arc length of 168.46 feet and being the **TRUE POINT OF BEGINNING** of this description;

Thence continuing southeasterly along last said curve through a central angle of 01°46'52", a distance of 20.08 feet to a point hereafter known as **Point B**;

Thence South 62°59'12" West, 125.12 feet;

Thence North 27°00'48" West, 20.00 feet;

Thence North 62°59'12" East, 123.33 feet to the TRUE POINT OF BEGINNING.

Containing 2,483 square feet more or less.

Area 3

BEGINNING at said **Point B**; said point also being the beginning of a curve concave northeasterly, whose radius point bears North 56°57'31" East;

Thence southeasterly along last said curve having a radius of 646.00 feet, through a central angle of 26°09'19", for an arc length of 294.90 feet to the beginning of a compound curve;

255 Shoreline Drive Suite 200 Redwood City California 94065 phone 650.482.6300 fax 650.482.6399 www.bkf.com

Sheet 2 of 8



Thence along said curve having a radius of 970.00 feet, through a central angle of 10°33'04", for an arc length of 178.63 feet;

SURVEYORS PLANNERS Thence Sou description:



Thence South 66°57'26" East, 169.94 feet to the **TRUE POINT OF BEGINNING** of this description;

Thence continuing southeasterly along last said line, South 66°57'26" East, 40.87 feet to a point hereafter known as **Point C**;

Thence South 22°34'31" West, 137.05 feet;

Thence North 71°36'17" West, 30.75 feet;

Thence North 18°23'43" East, 139.99 feet to the TRUE POINT OF BEGINNING.

Containing 4,953 square feet more or less.

Area 4

BEGINNING at said Point C;

Thence South 66°57'26" East, 96.89 feet to the **TRUE POINT OF BEGINNING** of this description;

Thence continuing southeasterly along last said line, South 66°57'26" East, 104.54 feet;

Thence South 55°31'46" West, 178.16 feet;

Thence North 34°28'14" West, 20.00 feet;

Thence North 55°31'46" East, 118.82 feet;

Thence North 31°47'13" West, 68.25 feet to the TRUE POINT OF BEGINNING.

Containing 5,025 square feet more or less.

Containing a total area of 13,728 square feet more or less.

Horizontal Datum & Reference System

The horizontal datum is the North American Datum of 1983: NAD 83 (2011) Epoch 2010.00 referenced by the "CCSF-2013 High Precision Network" (CCSF-HPN). Plane coordinates are based on the "City & County of San Francisco 2013 coordinate system

Sheet 3 of 8

255 Shoreline Drive Suite 200 Redwood City California 94065 phone 650.482.6300 fax 650.482.6399 www.bkf.com





December 14, 2017 Project No. 20140015-50

(CCSF-CS13). CCSF-CS13 is a low distortion projection designed for CCSF to provide plane coordinates in a ground system. See ROS 8080, filed April 4, 2014, in Book EE of Survey Maps at pages 147-157 in the Office of the Recorder of the City and County of San Francisco.



A plat showing the above described parcel is attached hereto and made a part hereof.

This legal description was prepared by me or under my direction in conformance with the requirements of the Professional Land Surveyors' Act.

Aluf Caldee

Alex M. Calder, PLS 8863

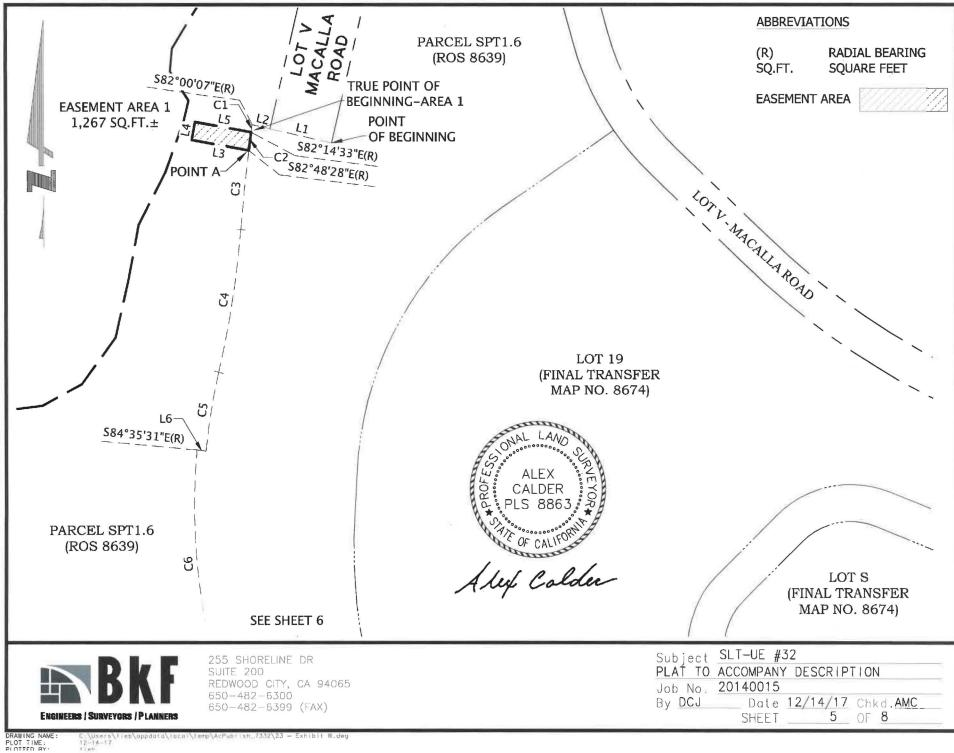


<u>12/14/2017</u> Date

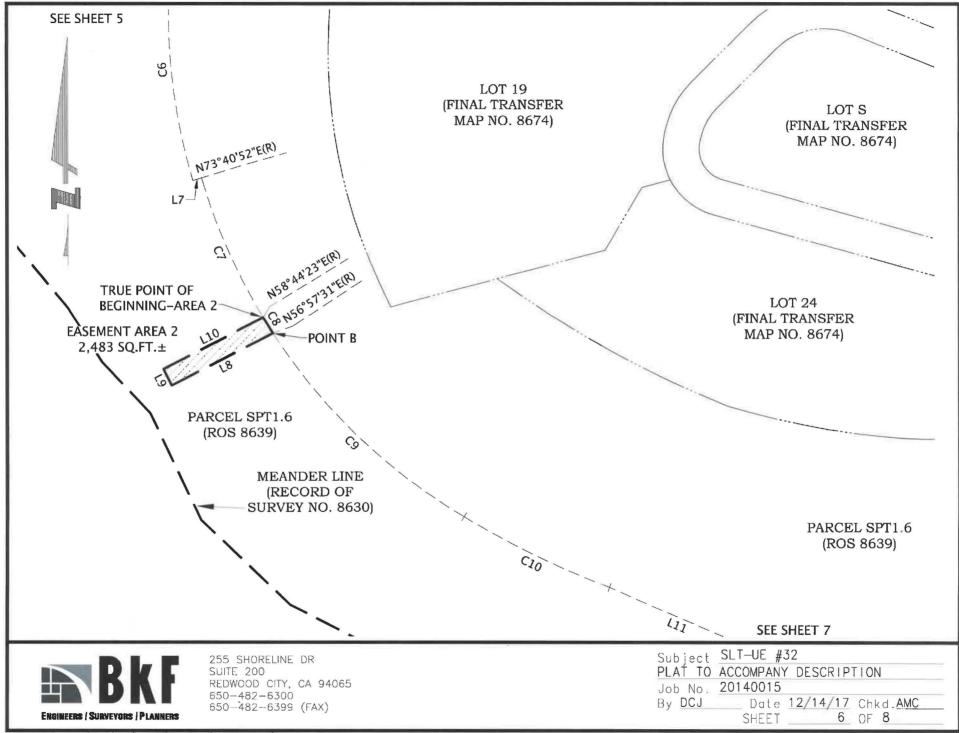
END OF DESCRIPTION

255 Shoreline Drive Suite 200 Redwood City California 94065 phone 650,482.6300 fax 650.482.6399 www.bkf.com

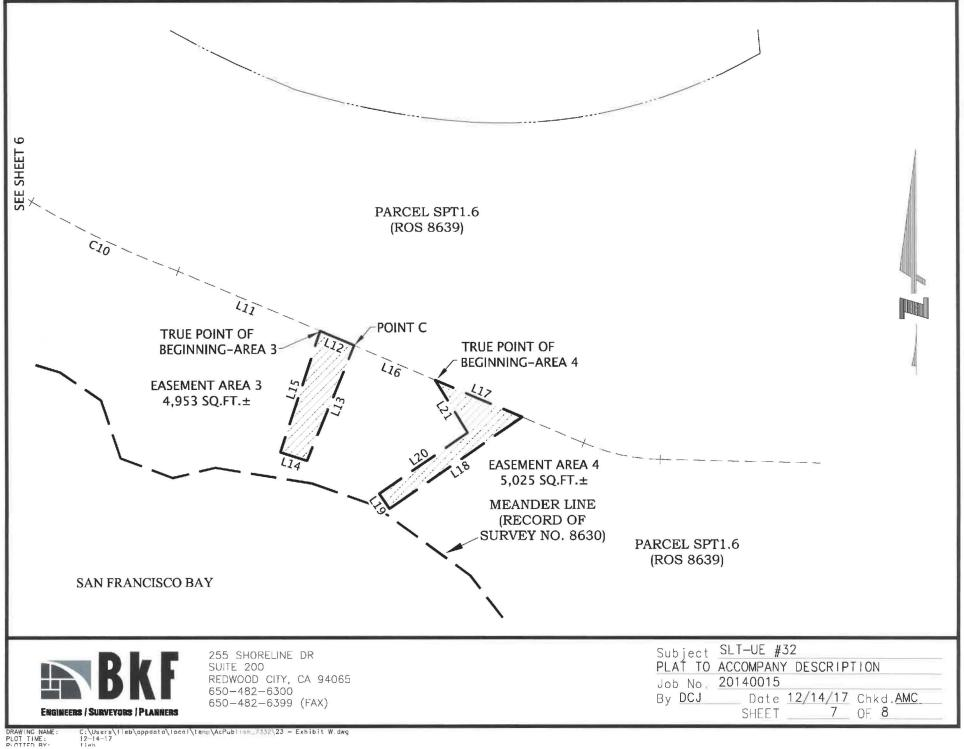
Sheet 4 of 8



C: Users/lisb(oppdata/locn)/temp/AcPublish_7332/23 - Exhibit W.dwg $^{12-14-17}_{\rm lisb}$



DRAWING NAME: C:\Users\ficb\appdata\local\temp\AcPublish_7332\23 - Exhibit W.dwg PLOT TIME: 12-14-17 PLOTTED RY: ficb



C:\Users\fieb\appdata\local\temp\AcPublish_7332\23 - Exhibit W.dwg 12-14-17 Jian

Line Table		
Line #	Direction	Length
L1	N76° 55' 00"W	69.75
L2	N76° 55' 00"W	20.24
L3	N79° 40' 10"W	63.87
L4	N10° 19' 50"E	20.00
L5	S79° 40' 10"E	62.87
L6	N82° 50' 42"W	10.00
L7	N72° 47' 39"E	10.00
L8	S62° 59' 12"W	125.12
L9	N27° 00' 48"W	20.00
L10	N62° 59' 12"E	123.33
L11	S66° 57' 26"E	169.94
L12	S66° 57' 26"E	40.87

Line Table			
Line #	Direction	Length	
L13	S22° 34' 31"W	137.05	
L14	N71° 36' 17"W	30.75	
L15	N18° 23' 43"E	139.99	
L16	S66° 57' 26"E	96.89	
L17	N66° 57' 26"W	104.54	
L18	S55° 31' 46"W	178.16	
L19	N34° 28' 14"W	20.00	
L20	N55° 31' 46"E	118.82	
L21	N31° 47' 13"W	68.25	

	Curv	∕e ⊤able	
Curve #	Length	Radius	Delta
C1	8.53	2030.00	0°14'26"
C2	20.02	2030.00	0°33'55"
C3	87.82	2030.00	2°28'43"
C4	158.76	1070.00	8°30'05"
C5	88.33	646.00	7°50'03"
C6	248.91	656.00	21°44'26'
C7	168.46	646.00	14°56'29"
C8	20.08	646.00	1°46'52"
C9	294.90	646.00	26°09'19'
C10	178.63	970.00	10°33'04'



255 SHORELINE DR SUITE 200 REDWOOD CITY, CA 94065 650-482-6300 650-482-6399 (FAX)

Subject	SLT-UE #32
PLAŤ TO	ACCOMPANY DESCRIPTION
Job No.	20140015
By DCJ	Date 12/14/17 Chkd.AMC
	SHEET8_ OF 8

DRAWING NAME: C:\Users\fieb\appdata\local\temp\AcPublish_7332\23 - Exhibit W.dwg PLOT TIME: 12-14-17 PLOTTED RY fieh