#### NO RECORDING FEE

RECORDING REQUESTED BY and When Recorded Mail To:

City and County of San Francisco Director of Property 25 Van Ness Avenue Suite 400 San Francisco, CA 94102

APN: 1939-088

Situs: Final Map No. 9228, Lot K

#### **OFFER OF IMPROVEMENTS**

TREASURE ISLAND SERIES 1, LLC, a Delaware limited liability company ("TI Series 1"), and its successors and assigns, does hereby irrevocably offer to the City and County of San Francisco ("the City"), a municipal corporation and the Treasure Island Development Authority ("TIDA"), a California public benefit corporation, (collectively "Offerees"), and their successors and assigns, all of the improvements required pursuant to that certain Public Improvement Agreement for Yerba Buena Island dated as of [MARCAT 29, 2013] between TI Series 1 and the Offerees.

The property where the improvements are located is shown on <u>Exhibit A</u> hereto, constituting TIDA property located in the City.

It is understood and agreed that: (i) the Offerees and their successors or assigns shall incur no liability or obligation whatsoever hereunder with respect to such offer of public improvements, and except as may be provided by separate instrument, shall not assume any responsibility for the offered improvements, unless and until such offer has been accepted by the appropriate action of the Board of Supervisors and/or the TIDA Board of Directors, and (ii) either Offeree, at its sole discretion, may accept one or more components of the improvements, without prejudicing either Offeree's discretion subsequently to accept or not accept other components, and (iii) upon acceptance of all or one or more components of this offer of public improvements by formal action of the Offeree, the accepting Offeree shall own and be responsibility may be imposed on another by operation of law, as may be described in a master street encroachment permit authorized pursuant to Public Works Code § 786(b), or a similar agreement, pertaining to one or more of the public improvements offered hereby, or as excluded from acceptance for maintenance and liability in the formal action of the Offeree.

The provisions hereof shall inure to the benefit of and be binding upon the heirs, successors, assigns, and personal representatives of the parties hereto.

[SIGNATURES ON FOLLOWING PAGE]

IN WITNESS WHEREOF, the undersigned has executed this instrument this  $22^{-d}$  day of <u>March</u>, 2018.

# **GRANTOR:**

TREASURE ISLAND SERIES 1, LLC A Delaware limited liability company

By: Name: Sandy Goldberg Title: Authorized Signatory By:

Name: Christopher Meany Title: Authorized Signatory

### NOTARY ACKNOWLEDGMENT

A notary public or other officer completing this certificate verifies only the identity of the individual who signed the document to which this certificate is attached, and not the truthfulness, accuracy, or validity of that document

State of California

County of San Francisco

On <u>March 22</u>, 2018 before me, <u>Renee Adams</u>, Notary Public, personally appeared <u>Sandy Goldberg</u> who proved to me on the basis of satisfactory evidence to be the person(s) whose name(s) is/are subscribed to the within instrument and acknowledged to me that he/she/they executed the same in his/her/their authorized capacity(ies), and that by his/her/their signature(s) on the instrument the person(s), or the entity upon behalf of which the person(s) acted, executed the instrument.

I certify under PENALTY OF PERJURY under the laws of the State of California that the foregoing paragraph is true and correct.

WITNESS my hand and official seal.

lever adome

Signature of Notary Public

(Notary Seal)



A notary public or other officer completing this certificate verifies only the identity of the individual who signed the document to which this certificate is attached, and not the truthfulness, accuracy, or validity of that document.

State of CALIFORNIA County of SAN FRANCISCO

On **March 22, 2018** before me, EMERALD ROSE BLOOM-JOHNSON, notary public, personally appeared CHRISTOPHER MEANY, who proved to me on the basis of satisfactory evidence to be the person whose name is subscribed to the within instrument and acknowledged to me that he executed the same in his authorized capacity, and that by his signature on the instrument the person, or the entity upon behalf of which the person acted, executed the instrument.

I certify under PENALTY OF PERJURY under the laws of the State of California that the foregoing paragraph is true and correct

WITNESS my hand and official seal.

Signature

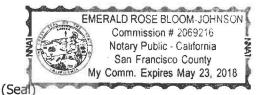
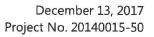


Exhibit A

1

Legal Description

[Attached]



## SLT-UE #25 LEGAL DESCRIPTION

### EASEMENT



FARS

All that certain real property situate in the City and County of San Francisco, State of California, being a portion of Parcel SPT1.6 as shown on that certain Final Transfer Map No. 8674 recorded December 7, 2015, as Document No. 2015K165185, Official Records of said County, and being more particularly described as follows:

**BEGINNING** on the common line of Lot V (Macalla Road) and Parcel SPT1.6 of that certain Final Transfer Map No. 8674 recorded December 7, 2015, as Document No. 2015K165185, Official Records of said county (see sheet 16 of 16), at the westerly terminus of that certain course shown as "N66°36'20"E 81.38 feet",

Thence along said common line, North 66°36'20" East, 56.05 feet to the **TRUE POINT OF BEGINNING** of this description;

Thence leaving said common line, North 19°12'33" West, 147.23 feet to the beginning of a non-tangent curve concave easterly, whose radius point bears North 33°53'53" East;

Thence northerly along said curve having a radius of 39.00 feet, through a central angle of 135°17'13", for an arc length of 92.09 feet;

Thence North 79°11'06" East, 22.69 feet to the beginning of a tangent curve to the right;

Thence along said curve having a radius of 535.00 feet, through a central angle of 06°38'44", for an arc length of 62.05 feet;

Thence North 85°49'50" East, 143.97 feet to the common line of Parcel SPT1.6 and Parcel N1.3.R5 as shown on that certain Record of Survey Map 8639 recorded November 10, 2015, as Document No. 2015K154702, Official Records of said County, and to the beginning of a non-tangent curve concave northeasterly, whose radius point bears North 47°29'04" East;

Thence southeasterly along said common line of said Parcel SPT1.6 and Parcel N1.3.R5 along said curve having a radius of 290.26 feet, through a central angle of 7°47'32", for an arc length of 39.48 feet to the beginning of a non-tangent curve concave northerly whose radius point bears North 13°31'35" West;

Thence leaving said common line of said Parcel SPT1.6 and Parcel N1.3.R5, westerly along said curve having a radius of 60.00 feet, through a central angle of 9°21'25", for an arc length of 9.80 feet;

Sheet 1 of 3

255 Shoreline Drive Suite 200 Redwood City California 94065 phone 650.482.6300 fax 650.482.6399 www.bkf.com



Thence South 85°49'50" West, 160.73 feet to the beginning of a tangent curve to the left;

**ENGINEERS** SURVEYORS PLANNERS Thence along said curve having a radius of 505.00 feet, through a central angle of 06°38'44", for an arc length of 58.57 feet;



Thence South 79°11'06" West, 22.69 feet to the beginning of a tangent curve to the left;

Thence along said curve having a radius of 9.00 feet, through a central angle of 144°56'00", for an arc length of 22.77 feet;

Thence South 19°12'33" East, 162.28 feet to said common line between SPT1.6 and Lot V;

Thence along last said common line, South 66°36'20" West, 25.07 feet to the **TRUE POINT OF BEGINNING**.

Containing 12,789 square feet more or less.

Horizontal Datum & Reference System

The horizontal datum is the North American Datum of 1983: NAD 83 (2011) Epoch 2010.00 referenced by the "CCSF-2013 High Precision Network" (CCSF-HPN). Plane coordinates are based on the "City & County of San Francisco 2013 coordinate system (CCSF-CS13). CCSF-CS13 is a low distortion projection designed for CCSF to provide plane coordinates in a ground system. See ROS 8080, filed April 4, 2014, in Book EE of Survey Maps at pages 147-157 in the Office of the Recorder of the City and County of San Francisco.

A plat showing the above described parcel is attached hereto and made a part hereof.

This legal description was prepared by me or under my direction in conformance with the requirements of the Professional Land Surveyors' Act.

Aluf Calder

Alex M. Calder, PLS 8863



<u>12/13/2017</u> Date

**END OF DESCRIPTION** 

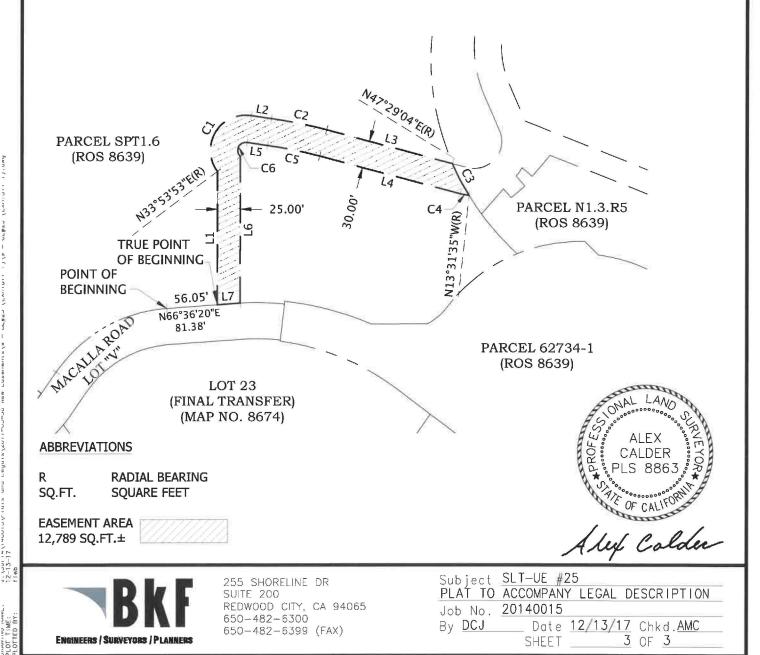
255 Shoreline Drive Suite 200 Redwood City California 94065 phone 650.482.6300 fax 650.482.6399 www.bkf.com

Sheet 2 of 3

Line Table			
Line #	Direction	Length	
L1	N19°12'33"W	147.23	
L2	N79°11'06"E	22.69	
L3	N85°49'50"E	143.97	
L4	S85°49'50"W	160.73	
L5	S79°11'06"W	22.69	
L6	S19°12'33"E	162.28	
L7	S66°36'20"W	25.07	

Curve Table					
Curve #	Length	Radius	Delta		
C1	92.09	39.00	135°17'13"		
C2	62.05	535.00	6°38'44"		
C3	39.48	290.26	7°47'32"		
C4	9.80	60.00	9°21'25"		
C5	58.57	505.00	6°38'44"		
C6	22.77	9.00	144°56'00"		

1"=100'



TIME