

Redevelopment Plan Amendments for the Candlestick Point / Hunters Point Shipyard Phase 2 Project

June 26, 2018

Agenda

- 1. Rationale for Amendments & Project Background
- 2. Summary of Amendments
- 3. Community and Public Outreach
- 4. Approval Actions



Shipyard Phase 1 (Lennar)

Candlestick Point / Shipyard Phase 2 (FivePoint)

Project Changes: Why & What

WHY:

2010 Assumptions:

- 49ers were to stay in SF and build new stadium in Shipyard ("Stadium Alternative" in DDA)
- Non-stadium Alternative was included in DDA with Housing and some Office/R&D space as back-up

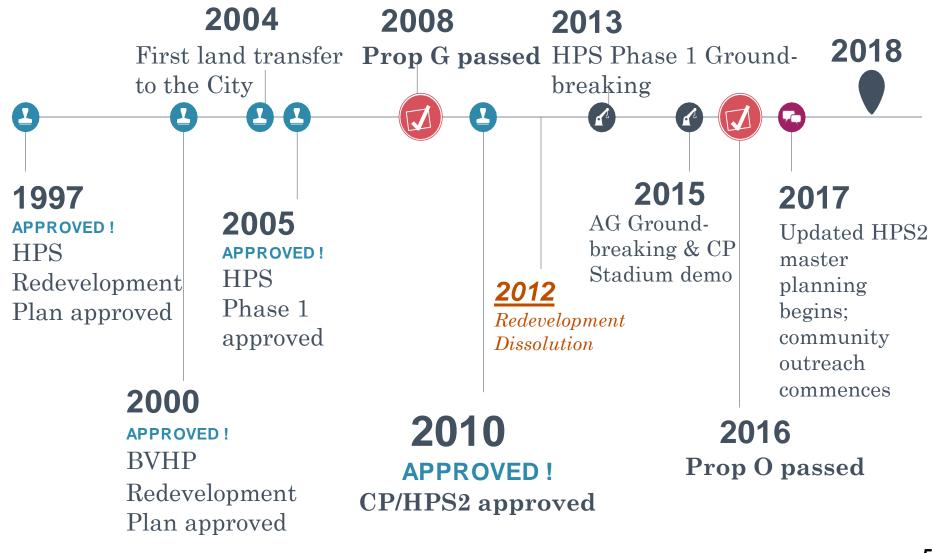
• <u>2018:</u>

- o 49ers are in Santa Clara
- Non-stadium Alternative isn't as refined as needed
- Developer proposal:
 - More robust mix of land uses to maximize uses in Redevelopment Plan
 - Maintain historic street-grid in the Shipyard Phase 2
 - Eco-grid potential

WHAT:

Redevelopment Plan Amendments to conform entitlement amounts

Project Background



Current CP/HPS2 Project

Housing:

- 10,500 Housing Units
- 32% Affordable in a "Housing Ladder" serving 0-160% AMI
 - Alice Griffith Public Housing Revitalization
 - OCII 100% Affordable sites serving families, seniors, special needs
 - Developer Inclusionary Housing up to 120% AMI
 - Developer Workforce Housing up to 160% AMI

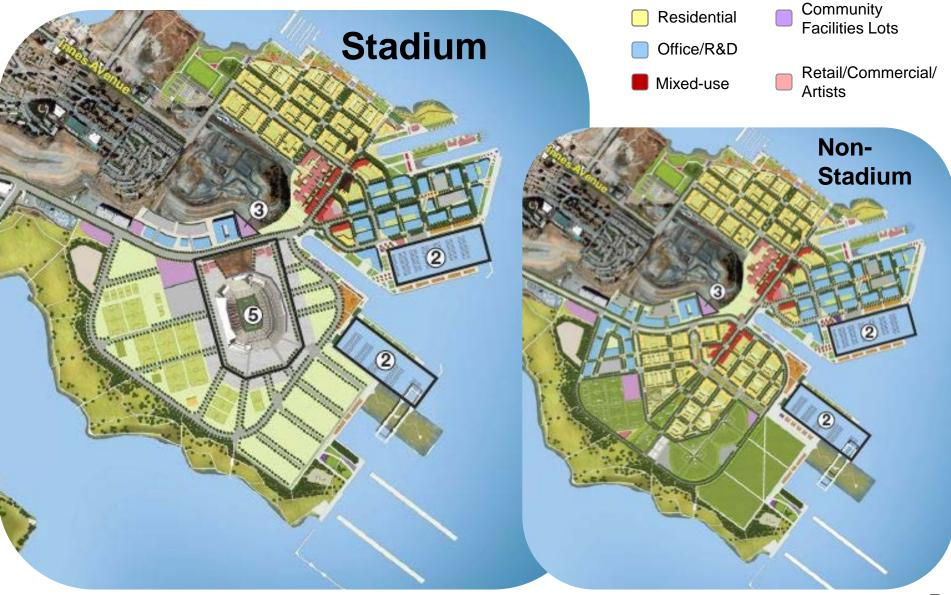
• <u>New Neighborhoods:</u>

- Mix of uses: commercial, retail, hotel, community facilities
- New infrastructure with sustainability goals and sea level rise protections
- 300+ acres of parks and open space
- Comprehensive Transportation Plan serving Project and surrounding area

<u>Community Benefits:</u>

- Financial Contributions: Workforce, Health & Wellness, Education etc
- Community Real Estate: Artist Complex, Community Facility Lots, Community Retail Space
- Construction Assistance Program
- Contracting & Workforce Programs (SBE, Local Hire, etc)

2010 Stadium & 2010 Non-Stadium





HPS2 PROPOSED SHIPYARD LAND USE



^{*}Ground floor neighborhood retail/makerspace/PDR space is allowed per redevelopment plan. To the extent permitted by the Hunters Point Shipyard Redevelopment Plan and underlying site conditions, institutional uses may be developed on any block within The Shipyard.

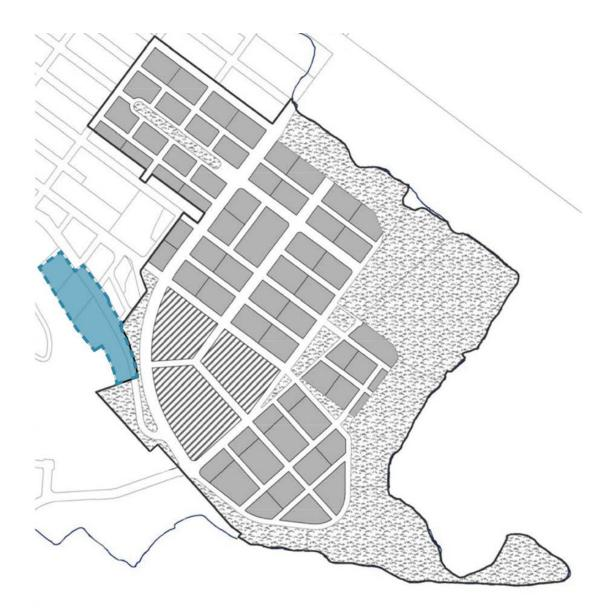
HPS & BVHP Redevelopment Plan Amendments - Highlights

- Land Use Districts: names changed to match new HPS2 vision
- Land Use Entitlement Sq. Ft.: adjustments within existing caps to permit a more diverse land use mix
- Transferable Sq. Ft. to CP: 118,500 sq. ft. of R&D/Office uses to be transferable from HPS2 to Candlestick Point
- **Convertible Sq. Ft.:** land uses can be further shifted within approved uses, subject to further analysis and approval
- Jamestown Parcel: shift of a parcel not owned by Developer to Zone 2 of BVHP Project Area (Planning Code jurisdiction)

The HPS2 Vision calls for 4 Districts and 4 Key Features



BVHP Redevelopment Plan: Jamestown Parcel



Land Use Entitlement Adjustments within HPS & BVHP Redevelopment Plans

- *Reduction* in R&D/Office square footage
- Reallocation across other uses: Hotel, Retail, Institutional
- No Changes to Performance Venue, Artists, Community Use, or total Residential Units

Land Use	2010	2018	Net Change	
R&D/Office	5,150,000	4,415,000	-735,000	
Hotel, Retail, Institutional	1,115,000	1,850,000	+735,000	
Performance Venue, Artists, Community Use	482,000	482,000	0	
TOTAL	6,747,000	6,747,000	0	

Redevelopment Plan Land Use Entitlement Changes

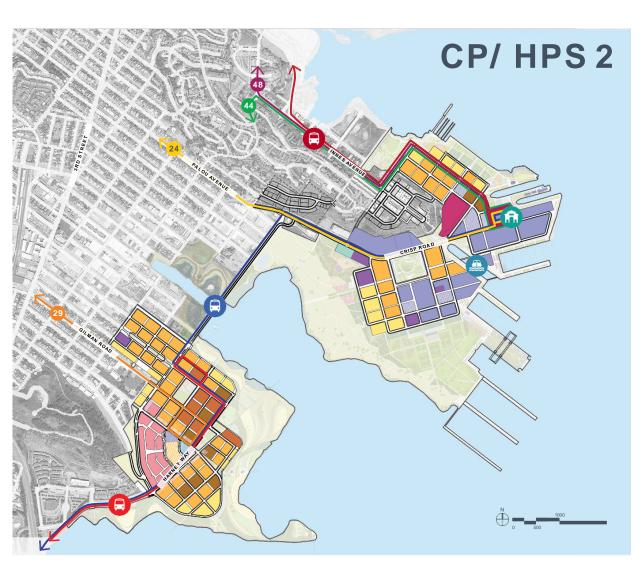
	2010 Rodovolonmont Plans				2018 As Proposed			+/-
	Redevelopment Plans			Г	AS FIODOSED			T /-
	HPS 1	CP/HPS2	Total		HPS 1	CP/HPS2	Total	Total Net Change
Housing Units	1,600	10,500	12,100		1,428	10,672	12,100	0
Non-Residential Sq. Ft.								
Artist Studio		255,000	255,000			255,000	255,000	0
Community Use	52,000	100,000	152,000		52,000	100,000	152,000	0
FAC/Performance Venue		75,000	75,000			75,000	75,000	0
Hotel		150,000	150,000			270,000	270,000	+120,000
Institution		-	-			410,000	410,000	+410,000
R&D/Office		5,150,000	5,150,000			4,415,000	4,415,000	-735,000
Regional Retail		635,000	635,000			735,000	735,000	+100,000
Neighborhood Retail	80,000	250,000	330,000		9,000	351,000	360,000	+30,000
Maker Space		-	-			75,000	75,000	+75,000
Non-Residential Sq. Ft. Totals	132,000	6,615,000	6,747,000		61,000	6,686,000	6,747,000	0

Parks & Open Space: 2018



- Sports Fields & Courts
- Active Play Areas
- Passive Open Space
- Dog Parks
- Blue Greenway / Bay Trail extension

Transportation Plan: 2018

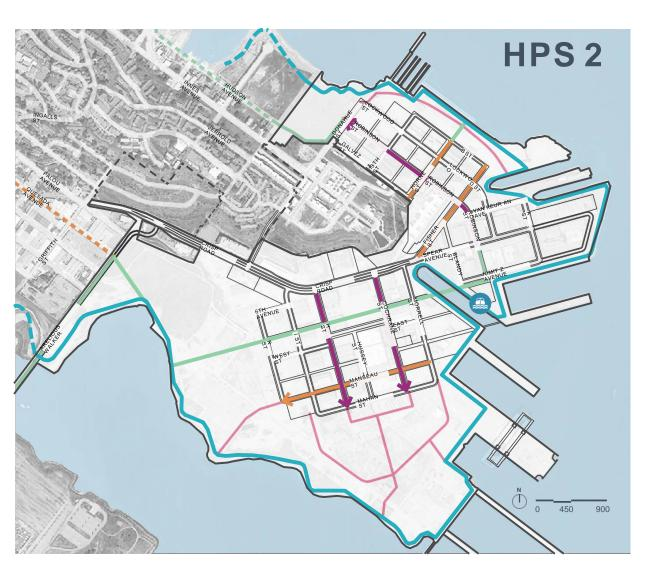


PUBLIC TRANSPORTATION



Note: Transit maps are conceptual only.

Transportation Plan: 2018



BICYCLE/ PEDESTRIAN

LEGEND



Note: Bicycle facilities through Shoreline Open Space Area to be designed with corresponding park improvements.



Telecom

Solar Energy & Battery Storage Recycled Water Treatment Facility Geothermal Heating & Cooling

Community & Public Outreach

- AUG 2017: HPS CAC
- OCT 2017: Community Open House #1
- NOV 2017: HPS CAC
- JAN 2018: Community Open House #2
- FEB 2018: HPS CAC
- MAR 2018:
 - HPS CAC
 - o Parks, Recreation & Open Space Advisory Committee
 - Recreation & Parks Commission
 - MTA Board Policy & Governance Subcommittee
 - OCII Commission
 - Historic Preservation Commission
 - Planning Commission

• APR 2018:

MTA CAC - Operations & Customer Service Subcommittee

Approvals to Date

• APR 2018:

- HPS CAC
- OCII Commission
- Planning Commission

• MAY 2018:

- o MTA Board
- o Oversight Board

• JUN 2018:

State Lands Commission

Actions

 Ordinances adopting amendments to Hunters Point Shipyard and Bayview Hunters Point Redevelopment Plans

Thank You