File No.	180490	Committee Item No.	7
•		Board Item No.	

### **COMMITTEE/BOARD OF SUPERVISORS**

AGENDA PACKET CONTENTS LIST

	AGENDATIANCE GOTTENTO EIGT
Committee: J	Land Use and Transportation Committee Date July 23, 2018
Board of Sur	pervisors Meeting Date
Cmte Board	
	Motion
	Resolution
	Ordinance
	Legislative Digest
	Budget and Legislative Analyst Report
	Youth Commission Report
	Introduction Form
	Department/Agency Cover Letter and/or Report
	MOU
	Grant Information Form
	Grant Budget
	Subcontract Budget
	Contract/Agreement
	Form 126 – Ethics Commission
	Award Letter
	Application
	Public Correspondence
OTHER	(Hee back side if additional appear is product)
OTHER	(Use back side if additional space is needed)
	City Atty Ltr 051518
	PC Reso No. 20119
	PC Motion No. 20182
	PC Reso No. 20183
	PC Reso No. 20184
	PC Reso No. 20185
	PC Reso No. 20186
	PC Reso No. 20187
	PC Exec Summary 2011.1356EMTZU 051018
	PC Case Rpt 2011.1356E,M,T,Z and U
	PLN Ltr 051418
	Hearing Notice 062918
<u> </u>	PPT Planning Dept 071618
Completed b	

Ordinance amending the General Plan by adding the Central South of Market (SoMa) Area Plan, generally bounded on its western portion by Sixth Street, on its eastern portion by Second Street, on its northern portion by the border of the Downtown Plan Area, and on its southern portion by Townsend Street; making conforming amendments to the Commerce and Industry Element, the Housing Element, the Urban Design Element, the Land Use Index, and the East SoMa and West SoMa Area Plans; and making environmental findings, including adopting a statement of overriding considerations, and findings of consistency with the General Plan, and the eight

[General Plan Amendments - Central South Of Market Area Plan]

priority policies of Planning Code, Section 101.1.

Unchanged Code text and uncodified text are in plain Arial font.

Additions to Codes are in single-underline italics Times New Roman font.

Deletions to Codes are in strikethrough italics Times New Roman font.

Board amendment additions are in double-underlined Arial font.

Board amendment deletions are in strikethrough Arial font.

Asterisks (\* \* \* \*) indicate the omission of unchanged Code subsections or parts of tables.

Be it ordained by the People of the City and County of San Francisco:

Section 1. Findings.

NOTE:

- (a) Section 4.105 of the Charter of the City and County of San Francisco provides that the Planning Commission shall periodically recommend to the Board of Supervisors, for approval or rejection, proposed amendments to the General Plan.
- (b) On May 14, 2018, the Board of Supervisors received from the Planning

  Department the proposed General Plan amendments, including the addition of the Central

South of Market (SoMa) Area Plan. These amendments are on file with the Clerk of the Board of Supervisors in File No. 180490 and are incorporated herein by reference.

- (c) Section 4.105 of the City Charter further provides that if the Board of Supervisors fails to Act within 90 days of receipt of the proposed General Plan amendments, then the proposed amendments shall be deemed approved.
- (d) San Francisco Planning Code Section 340 provides that the Planning Commission may initiate an amendment to the General Plan by a resolution of intention, which refers to, and incorporates by reference, the proposed General Plan amendments. Section 340 further provides that Planning Commission shall adopt the proposed General Plan amendments after a public hearing if it finds from the facts presented that the public necessity, convenience and general welfare require the proposed amendment or any part thereof. If adopted by the Commission in whole or in part, the proposed amendments shall be presented to the Board of Supervisors, which may approve or reject the amendments by a majority vote.
- (e) After a duly noticed public hearing on March 1, 2018, by Resolution No. 20119, the Planning Commission initiated amendments to the proposed General Plan. Said motion is on file with the Clerk of the Board of Supervisors in Board File No. 180490 and incorporated herein by reference.
- (f) On May 10, 2018 after a duly noticed public hearing, the Planning Commission certified the Final Environmental Impact Report (EIR) for the proposed Central SoMa Area Plan (the Project) by Motion No. 20182, finding the Final EIR reflects the independent judgment and analysis of the City and County of San Francisco, is adequate, accurate and objective, contains no significant revisions to the Draft EIR, and the content of the report and the procedures through which the Final EIR was prepared, publicized, and reviewed comply with the provisions of the California Environmental Quality Act (CEQA) (Public Resources

Code Section 21000 et seq.), the CEQA Guidelines (14 Cal. Code Regs. Section 15000 et seq.) and Chapter 31 of the San Francisco Administrative Code. Copies of the Planning Commission Motion and Final EIR are on file with the Clerk of the Board in File No. 180490 and are incorporated herein by reference.

- (g) The Project evaluated in the Final EIR includes the proposed amendments to the General Plan as well as Planning Code and Zoning Map amendments related to the Central SoMa Area Plan. The proposed General Plan amendments are within the scope of the Project evaluated in the Final EIR.
- (h) At the same hearing during which the Planning Commission certified the Final EIR, the Planning Commission adopted findings under CEQA regarding the Project's environmental impacts, the disposition of mitigation measures, and project alternatives, as well as a statement of overriding considerations (CEQA Findings) and adopted a mitigation monitoring reporting program (MMRP), by Resolution No. 20183.
- (i) The Planning Commission then adopted the proposed General Plan amendments by Resolution No. 20184, finding in accordance with Planning Code Section 340 that the public necessity, convenience, and general welfare required the proposed amendments.
- (j) The letter from the Planning Department transmitting the proposed General Plan amendments to the Board of Supervisors, the Final EIR, the CEQA Findings, the MMRP, the Central SoMa Area Plan and all other related General Plan amendments, and the Planning Commission's Resolution approving the proposed General Plan Amendments are on file with the Clerk of the Board of Supervisors in File No. 180490. These and any and all other documents referenced in this Ordinance have been made available to the Board of Supervisors and may be found in either the files of the Planning Department, as the custodian of records, at 1650 Mission Street in San Francisco, or in File No. 180490 with the Clerk of the

Board of Supervisors at 1 Dr. Carlton B. Goodlett Place, San Francisco, and are incorporated herein by reference.

- (k) The Board of Supervisors has reviewed and considered the Final EIR and the environmental documents on file referred to herein. The Board of Supervisors has reviewed and considered the CEQA Findings, and hereby adopts them as its own and incorporates them by reference as though such findings were fully set forth in this Ordinance.
- (I) The Board of Supervisors adopts the MMRP as a condition of this approval, and endorses those mitigation measures that are under the jurisdiction of other City Departments, and recommends for adoption those mitigation measures that are enforceable by agencies other than City agencies, all as set forth in the CEQA Findings and MMRP.
- (m) The Board of Supervisors finds that no substantial changes have occurred in the proposed Project that would require revisions in the Final EIR due to the involvement of new significant environmental effects or a substantial increase in the severity of previously identified significant effects, no substantial changes have occurred with respect to the circumstances under which the proposed Project is to be undertaken that would require major revisions to the Final EIR due to the involvement of new environmental effects or a substantial increase in the severity of effects identified in the Final EIR, and no new information of substantial importance to the proposed Project has become available which indicates that (1) the Project will have significant effects not discussed in the Final EIR, (2) significant environmental effects will be substantially more severe, (3) mitigation measure or alternatives found not feasible that would reduce one or more significant effects have become feasible or (4) mitigation measures or alternatives that are considerably different from those in the Final EIR would substantially reduce one or more significant effects on the environment.
- (n) The Board of Supervisors finds, pursuant to Planning Code Section 340, that the proposed General Plan amendments will serve the public necessity, convenience and general

2

welfare for the reasons set forth in Planning Commission Resolution No. 20184 and incorporates those reasons herein by reference.

(o) The Board of Supervisors finds that the proposed General Plan amendments are, on balance, in conformity with the General Plan, as amended by this Ordinance, and the priority policies of Planning Code Section 101.1 for the reasons set forth in Planning Commission Resolution No. 20184, and the Board hereby adopts those findings as its own.

Section 2. The Board of Supervisors hereby approves the Central SoMa Area Plan, an amendment to the General Plan, as recommended to the Board of Supervisors by the Planning Commission in Resolution No. 20184 and as on file with the Clerk of the Board in File No. 180490.

Section 3. The General Plan is hereby amended by revising the East SoMa Area Plan, as follows:

- (a) Map 1, "Eastern Neighborhoods Planning Areas" is hereby amended by revising it in accordance with the map found on file with the Clerk of the Board in File No.
  - (b) The East SoMa Area Plan is further revised, as follows:

#### 1. LAND USE

Recently, this area has seen a vast amount of change, especially in housing development. Between 2002 and 2006, approximately 1,550 new residential units were constructed, primarily as market-rate ownership and live/work lofts. Additionally, "dot com" businesses moved into the area, many of which displaced existing jobs and residences. On occasion conflicts

into the area, many of which displaced existing jobs and residences. On occasion conflicts have arisen between some of these new office or residential uses and previously existing industrial uses, due to noise or other by-products of industrial businesses. This section addresses the need to retain space for existing businesses and residential uses, while allowing space for new development, especially affordable housing, to be built.

#### **OBJECTIVE 1.1**

# ENCOURAGE PRODUCTION OF HOUSING AND OTHER MIXED-USE DEVELOPMENT IN EAST SOMA WHILE MAINTAINING ITS EXISTING SPECIAL MIXEDUSE CHARACTER

#### Service Light Industrial (SLI)

The existing SLI district generally centered around 3rd and 4th Streets between Townsend and Harrison, was designed to protect and facilitate the expansion of commercial, manufacturing and other light industrial activities, as well as arts activities. However, the area has seen a significant amount of market-rate live/work development, which formerly was not subject to the prohibition on market-rate housing in this district. This mix of high-end ownership housing and industrial uses has created a number of land use conflicts.

An important new factor in thinking about the future of this area is the planned new Central Subway. The Central Subway, expected to be in operation by 2016, will extend the new surface light rail serving Visitacion Valley, Bayview, Central Waterfront and Mission Bay north underneath Fourth Street through SoMa, Union Square and Chinatown. Stations will be developed at Brannan/Bryant Streets, Howard/Folsom Streets and Market Street/Union Square.

For several reasons, it is difficult at present to arrive at appropriate new land use controls for this part of East SoMa: 1) The coming of the Central Subway gives new importance to the Fourth Street corridor as a potential location for higher density uses. More information is needed—particularly

about the city's office space needs into the future — before moving forward on new land use controls for this area. 2) New development envisioned along Fourth Street around the planned new rail stations should be planned very specifically to integrate with the stations. More information is needed on the exact locations and attributes of these stations. 3) The Western SoMa planning process will not be completed for between one and two years after expected adoption of this East SoMa Plan. Fourth Street serves as the boundary between the two planning areas and SLI zoning currently exists on both sides of the boundaries. This part of the East SoMa Plan should be better integrated with the emerging Western SoMa Plan.

Rather than replacing the existing SLI zoning in East SoMa, this Plan leaves the existing zoning in place to allow the Planning Department to develop a strategic set of land use controls better suited to Fourth Street's future role as a major north-south transit corridor. The process to develop new land use controls for this area should commence after adoption of the Eastern Neighborhood Plans, but be coordinated with the Western SoMa Plan as well as a comprehensive study of the future growth needs of downtown.

Mixed Use Residential (MU-R)

\* \* \* \*

The existing "RSD" district, primarily between 5th and 6th and Folsom and Howard Streets, extending along Folsom to 3rd Street, currently serves as a significant housing opportunity area between the higher density Yerba Buena area and the low scale, light industrial area of Western SoMa. The new land use controls proposed in this plan, designated as "Mixed Use Residential," will replace the existing RSD district and continue to emphasize residential as a required component of all new development. Additionally, conditional use requirements that previously allowed a 40 foot height bonus for additional housing will be removed. Instead, heights will be increased, where appropriate, and the amount of additional affordable housing required will be defined. (See the Housing Chapter for additional information.)

South Park District (SPD)

The South Park District is a small-scale mixed use district surrounding South Park. The SPD is characterized by small-scale, continuous frontage commercial, retail and residential structures that ring the park. The SPD will retain the majority of the existing controls, but in addition will allow small scale offices uses.

**POLICY 1.1.1** 

Retain the existing zoning in the SLI-zoned area of East SoMa. Revisit land use controls in this area once more is known about future needs for downtown San Francisco, the specific configuration of the Central Subway and the outcome of the Western SoMa planning process. Make land use decisions considering the context of East SoMa at multiple geographic scales, including the immediate neighborhood, all of SoMa, the city, and the region.

**POLICY 1.1.3** 

Encourage housing development, especially affordable housing, by requiring housing and an increased inclusionary requirement in the area between 5th and 6th and Folsom and Howard Streets, extending along Folsom to 3rd Street by allowing residential uses everywhere in the Plan Area and requiring substantial amounts of affordable housing.

**POLICY 1.1.4** 

Retain the existing flexible zoning in the area *currently*-zoned *SLRMUG*, but also allow small offices.

**POLICY 1.1.9** 

Require active commercial uses and encourage a more neighborhood commercial character along *4th and* 6th Streets.

#### 2. HOUSING

East SoMa has historically been a valuable source of sound, low-cost housing, due to its older housing stock and large number of rental properties. The area is, however, becoming less affordable – rents are rising, and the new housing being added to the area has been almost exclusively market-rate and owner-occupied. The 2000 census counted nearly 40% of households as financially burdened, meaning they pay housing costs equal to or exceeding 30% of their household income, more than any other portion of the Eastern Neighborhoods and much more than across the City as a whole. Renters—who made up almost 90% of East SoMa's households at the last census—and households composed of people new to the city such as immigrants, young people, artists and students, are especially financially burdened.

#### **OBJECTIVE 2.1**

ENSURE THAT A SIGNIFICANT PERCENTAGE OF NEW HOUSING CREATED IN THE EAST SOMA IS AFFORDABLE TO PEOPLE WITH A WIDE RANGE OF INCOMES

East SoMa has two zoning districts which currently require greater affordability than other districts in the City, and these greater affordability requirements should be not only continued, but strengthened.

1) In the existing RSD district, height increases are enabled in exchange for additional affordable units. However, the current controls do not specify how much additional housing is appropriate, and as a result, developments in the RSD often do not maximize affordability within their project. Tightened requirements in the RSD would enable some certainty around the number of affordable housing units that would be produced.

5

6 7 8

10 11

9

12 13

14 15

16

17

18<sup>1</sup>

20

2122

23

24

25

2) In the existing SLI district, residential development is only permitted if it is 100 percent affordable. An exception is provided for SRO units, which are may be developed for sale or rent at market rate. Eliminating this exception would help to increase opportunities for affordable housing development in the SLI district of East SoMa.

Single Resident Occupancy (SRO) units – defined by the Planning Code as units consisting of no more than one room at a maximum of 350 square feet - represent an important source of affordable housing in East SoMa, representing 25% of its housing stock. (As of 2008 there were There are an estimated 457 SRO Hotels in San Francisco with over 20,000 residential units, with most located in the Mission, Tenderloin, Chinatown, and South of Market). SRO units have generally been considered part of the city's stock of affordable housing, and as such, City law prohibits conversion of SROs to tourist hotels. SROs serve as an affordable housing option for elderly, disabled, and single-person households, and in recognition of this, the Plan adopts several new policies to make sure they remain a source of continued affordability. In recognition of the fact that SROs serve small households, the Plan exempts SRO developments from meeting unit-mix requirements. In recognition of the fact that SROs truly are living spaces, and to prevent the kind of sub-standard living environments that can result from reduced rear yards and open spaces, this Plan requires that SROs adhere to the same rear yard and exposure requirements as other types of residential uses. Finally, the Plan calls for sale and rental prices of SROs to be monitored regularly to ensure that SROs truly remain a source of affordable housing, and that policies promoting them should continue.

**POLICY 2.1.3** 

Eliminate the provision in the existing SLI zoning which permits market rate SRO units.

**POLICY 2.1.4** 

Ensure areas that were zoned to ensure greater affordability, such as the SLI and RSD, are held to higher standards of affordability than traditional housing areas.

#### **OBJECTIVE 2.3**

## ENSURE THAT NEW RESIDENTIAL DEVELOPMENTS SATISFY AN ARRAY OF HOUSING NEEDS WITH RESPECT TO TENURE, UNIT MIX and COMMUNITY SERVICES.

The need for housing in East SoMa covers the full range of tenure type (ownership versus rental) and unit mix (small versus large units). While there is a market for housing at a range of unit types, recent housing construction has focused on the production of smaller, ownership units. Yet <code>90%a high percentage</code> of residents in East SoMa are renters. The Housing Element of the City's General Plan recognizes that rental housing is more immediately accessible, and often more affordable than for-sale housing, and existing city policies regulate the demolition and conversion of rental housing to other forms of occupancy. New development in the East Soma area should provide rental opportunities for new residents.

#### 3. BUILT FORM

\* \* \* \*

Along with these challenges, East SoMa also has many unique places, including *South Park*, the South End historic district, and intimate neighborhood alleys that deserve celebration. The entire plan area is quintessentially mixed use, with housing and retail side by side with PDR and offices. The vision for development in East SoMa builds on this established pattern, emphasizing rather than diminishing its mixed use character, its definable development patterns, and its many historical structures. At the same time, the vision foresees a more pedestrian friendly environment, with new buildings framing the street that enhance the neighborhood's character and are constructed of quality and ecologically

sustainable materials. Fostering pedestrian interest is paramount -- dictating how buildings should meet the street, as well as their perceived size, scale and mass. An enjoyable, walkable, friendly, green, and definable urban fabric for residents and visitors alike should be the standard against which all proposals are weighed.

#### **POLICY 3.1.4**

Heights should reflect the importance of key streets in the city's overall urban pattern, while respecting the lower scale development that surrounds *South Park and* the residential enclaves throughout the plan area.

\* \* \* \*

South Park is an oasis in an otherwise very urban environment that is transitioning from its industrial past to its increasingly residential and mixed use future. It is a prime example of how an intimate relationship between buildings, the street, and open spaces, can meld into a truly enjoyable pedestrian environment. Because of this, building heights around South Park are kept lower, maximizing sun access to the park, and preserving the existing relationship between building height and street width. Similar logic dictates that dDevelopment along the many alleys, both in the Residential Enclaves and throughout the rest of East SoMa, should reflect the more intimate scale of these rights-of-way, ensuring a pedestrian-friendly, neighborhood-friendly environment.

#### **POLICY 3.1.12**

Establish and require height limits and upper story setbacks to maintain adequate light and air to sidewalks and frontages along alleys.

\* \* \* \*

Alley controls will apply to <u>all-the following</u> streets and alleys within the plan area: <u>Clementina, Tehama, Minna, Natoma, Moss, Russ, Harriet, Shipley, Columbia Square, Clara,</u> <u>Falmouth, Mary, Welsh, Freelon, Zoe, Ritch, Clyde, South Park, Stanford, Federal, and De Boom</u> <u>Streets; Varney, Talber, and Bryant Places; Jack London and Clyde Alleys.</u>

#### 8. HISTORIC RESOURCES

\* \* \*

The South of Market Area has developed an eclectic mix of commerce, industry, and increasingly, entertainment and residential living spaces. Within this diverse mix of land uses, East SoMa is distinguished by the existence of individually significant properties. Within the East Soma Area Plan there are a number of City Landmarks, including the South End Historic District, the James Lick Baths/People's Laundry, Saint Patrick's Church, the Audiffred Building, Oriental Warehouse, Rincon Annex, St. Joseph's Church, Edwin Klockars Blacksmith, Rincon Hill, and a number of private residences. Various other significant properties and districts relating to the Filipino and gay "leather" community have been identified through informational surveys and context statements. It is expected that additional historic surveys in the East Soma Area Plan will document a substantial number of previously unknown resources.

#### Significant and Contributory Buildings in the South End Historic District

## I. LIST OF SIGNIFICANT BUILDINGS LOCATED OUTSIDE OF THE DESIGNATED SOUTH END HISTORIC DISTRICT.

	T	I
Assessor's Block/Lot	E or W SOMA?	Address
<del>3787/31</del>	E	475 Brannan St.
<del>3776/41</del>	£	539 Bryant St.
3777/48	#	673 Bryant St.

1
2
3
4
5
6
7
8
9
10
11
12
13
14
15
16
17
18
19
20
21
22
23
24

3520/30C	#	1477-1479 Emberly Alley (City
		<del>Landmark No. 199)</del>
<del>3517/13</del>	#	1400 Folsom St.
<del>3520/30B</del>	#	1477 Folsom St. (City
		Landmark No. 199)
<del>3520/54-59</del>	#	1489 Folsom St. (City
		Landmark No. 199)
<del>3757/67</del>	₩.	1275 Harrison St.
<del>3520/51</del>	#	1440 Harrison St.
<del>3755/27</del>	#	7 Heron St.
<del>3731/94</del>	E	1035 Howard St .
<del>3731/74</del>	E	1049 Howard St.
<del>3731/128-149</del>	E	1097 Howard St.
<del>3727/14</del>	## <b>/</b>	1126 Howard St.
3728/14	<i>₩</i>	1234 Howard St.
<del>3517/35</del>	<i>77</i> /	1401 Howard St. (City
		Landmark No.120)
<del>3517/34</del>	<del>1</del> 47	1415 Howard St.
<del>3728/89</del>	14V	1235 Mission St.
<del>3786/263-307</del>	₩.	310 Townsend St.
<del>3786/15</del>	₩	350 Townsend St.
3785/2A	<i>₩</i>	410 Townsend St.

3777/1	E	500 Fourth St.
3787/52-139	£	601 Fourth St.
<del>3726/11</del>	E	182 Sixth St.
<del>3726/2</del>	E	106 Sixth St.
3732/124	E	201 Sixth St.
<del>3785/7</del>	E	665 Sixth St.
<del>3754/18</del>	£	335 Seventh St.
<del>3729/82</del>	<i>#</i>	201 Ninth St.
3509/14	<i>₩</i>	165 Tenth St. (City Landmark
		No. 246)
<del>3525/93-111</del>	<i>₩</i>	465 Tenth St.
3520/29	#	319 Eleventh St. (City
		Landmark No. 199)
<del>3520/28</del> <i>A</i>	<i>₩</i>	333 Eleventh St. (City
		Landmark No. 199)

## II. LIST OF CONTRIBUTORY BUILDINGS LOCATED WITHIN THE DESIGNATED SOUTH END HISTORIC DISTRICT.

Assessor's Block/Lot	In or out of SE HD?	Address
3774/73	<del>In</del>	274 Brannan St.
<del>3789/9</del>	<del>In</del>	275 Brannan St.
3775/8	300 Brannan St.	300 Brannan St.
3788/37	<del>In</del>	301 Brannan St.
3774/8	<u>In</u>	333 Bryant St.

1
2
3
4
5
6
7
8
9
10
11
12
13
14
15
16
17
18
19
20
21
22
23
24

<del>3774/75-118</del>	<del>In</del>	355 Bryant St.
<del>3774/67</del>	<del>In</del>	385 Bryant St.
<del>3789/10</del>	<del>In</del>	52 Colin P. Kelly St.
<del>3794/23</del>	<del>In</del>	128 King St. (City Landmark
		No. 229)
<del>3794/15</del>	<del>In</del>	101 Townsend St.
<del>3794/14</del>	<del>In</del>	111 Townsend St.
<del>3794/10</del>	H	115 Townsend St.
3794/22	In In	135 Townsend St.
3788/9	In	136 Townsend St.
<del>3794/21</del>	H	139 Townsend St.
3788/94	<del>In</del>	144 Townsend St.
<del>3788/10</del>	In	148 Townsend St.
<del>3788/12</del>	$I_{\mathcal{H}}$	166 Townsend St.
<del>3764/71-197</del>	In.	461 Second St.
3775/1	<del>In</del>	500 Second St.
<del>3775/2</del>	<del>In</del>	512 Second St.
3775/4	<del>In</del>	522 Second St.
3774/123-132	<del>In</del>	533 Second St.
3774/44	<del>In</del>	536 Second St.
<del>3775/5</del>	<del>In</del>	544 Second St.
<del>3774/191</del>	<u>In</u>	545 Second St.
3774/45	<u>In</u>	555 Second St.

3789/7	<del>In</del>	625 Second St.
3788/38	<del>In</del>	634 Second St.
3788/2	<del>In</del>	640 Second St.
3788/49-73	<del>In</del>	650 Second St.
<del>3788/43,44</del>	<del>In</del>	670 Second St.
<del>3788/6</del>	<del>In</del>	698 Second St.
<del>3789/858-971</del>	<del>In</del>	699 Second St.
<del>3788/45</del>	<del>In</del>	625 Third St.
3787/8	<del>In</del>	660 Third St.
<del>3788/41</del>	<del>In</del>	665 Third St.
<del>3788/15</del>	<del>In</del>	685 Third St.

Section 4. The General Plan is hereby amended by deleting the map of the South End Historic District found in Chapter 8 of the East SoMa Area Plan.

Section 5. The General Plan is hereby amended by revising the Western SoMa Area Plan as follows:

- (a) Map 1, "Eastern Neighborhoods Planning Areas" is hereby amended by revising it in accordance with the map found on file with the Clerk of the Board in File No. 180490.
  - (b) The Western SoMa Area Plan is further revised, as follows:

LAND USE

**OBJECTIVE 1.5** 

#### **OBJECTIVE 1.5**

SUPPORT CONTINUED EVALUATION OF LAND USES NEAR MAJOR TRANSIT
INFRASTRUCTURE IN RECOGNITION OF CITYWIDE AND REGIONAL SUSTAINABLE
GROWTH NEEDS.

The easternmost portion of the plan area is rich with existing and planned public transit infrastructure, including the SFMTA's Central Subway project, Caltrain (planned for improved High-Speed Rail-like service through electrification), and myriad muni transit services planned for enhancement. This area is also adjacent to existing burgeoning job, housing, and visitor areas in East Soma, Yerba Buena, Transit Center, and Mission Bay. The City must continue evaluating how it can best meet citywide and regional objectives to direct growth to transit-oriented locations and whether current controls are meeting identified needs.

#### **POLICY 1.5.1**

Continue to explore and re-examine land use controls east of 6th Street, including as part of any future evaluation along the 4th Street corridor.

#### TRANSPORTATION AND THE STREET NETWORK

#### **POLICY 4.23.2**

Create a visible pedestrian network that connects to other areas.

It is important that pedestrian facilities not only feature connections within the area, but also links to surrounding areas (e.g., Downtown, East SoMa, *Central SoMa*, Showplace Square, Mission and Market-Octavia). A network of way-finding signage should be introduced to help orient the pedestrian.

Section 6. The General Plan is hereby amended by revising the Commerce and Industry Element as follows:

(a) Amend Map 1, "Generalized Commercial and Industrial Land Use Plan", as follows:

- (1) Add a boundary around the Central SoMa Plan area;
- (2) Remove the colorization from the Plan Area; and
- (3) Add a reference that states "See the Central SoMa Area Plan."
- (b) Amend Map 2, "Generalized Commercial and Industrial Density Plan," as follows:
  - (1) Add a boundary around the Central SoMa Plan area;
  - (2) Remove the colorization from the Plan Area; and
  - (3) Add a reference that states "See the Central SoMa Area Plan."

Section 7. The General Plan is hereby amended by revising the Housing Element, as follows:

- (a) Amend Part II, Objectives & Policies, Map 1 as follows:
- (1) Remove the red boundary of the Central SoMa Plan, replace with a black boundary showing the adopted Plan area, and fill the area in red; and
  - (2) In the legend remove the "Pending Adoption" text and icon.

Section 8. The General Plan is hereby amended by revising the Urban Design Element, as follows:

- (a) Amend Map 4 "Urban Design Guidelines for Height of Buildings," as follows: in the notes area below the legend, add a note saying "Add a boundary area around the Central SoMa Plan area with a line that leads to a reference that states 'See the Central SoMa Plan."
- (b) Amend Map 5, "Urban Design Guidelines for Bulk of Buildings," as follows: in the notes area below the legend, add a note saying "Add a boundary area around the Central SoMa Plan area with a line that leads to a reference that states 'See the Central SoMa Plan."

Section 9. The General Plan is hereby amended by revising the Land Use Index as follows:

The Land Use Index shall be updated as necessary to reflect the amendments set forth in Sections 2 through 8, above.

Section 10. Effective Date. This ordinance shall become effective 30 days after enactment. Enactment occurs when the Mayor signs the ordinance, the Mayor returns the ordinance unsigned or does not sign the ordinance within ten days of receiving it, or the Board of Supervisors overrides the Mayor's veto of the ordinance.

Section 11. Scope of Ordinance. In enacting this ordinance, the Board of Supervisors intends to amend only those words, phrases, paragraphs, subsections, sections, articles, numbers, punctuation marks, charts, diagrams, or any other constituent parts of the Municipal Code that are explicitly shown in this ordinance as additions, deletions, Board amendment additions, and Board amendment deletions in accordance with the "Note" that appears under the official title of the ordinance.

APPROVED AS TO FORM: DENNIS J. HERRERA, City Attorney

By:

VICTORIA WONG Deputy City Attorney

n:\legana\as2018\1200444\01275832.docx

#### **LEGISLATIVE DIGEST**

[General Plan Amendments - Central South Of Market Area Plan]

Ordinance amending the General Plan by adding the Central South of Market (SoMa) Area Plan, generally bounded on its western portion by Sixth Street, on its eastern portion by Second Street, on its northern portion by the border of the Downtown Plan Area, and on its southern portion by Townsend Street; making conforming amendments to the Commerce and Industry Element, the Housing Element, the Urban Design Element, the Land Use Index, and the East SoMa and West SoMa Area Plans; and making environmental findings, including adopting a statement of overriding considerations, and findings of consistency with the General Plan, and the eight priority policies of Planning Code, Section 101.1.

#### **Existing Law**

State law requires cities and counties to prepare and adopt a comprehensive, long-term General Plan for development. The General Plan may address any subjects that, in the judgment of the Board of Supervisors, relate to the physical development of the City.

The City's General Plan contains the following elements: Land Use Index, Housing, Commerce and Industry, Recreation and Open Space, Transportation, Urban Design, Environmental Protection, Community Facilities, Community Safety, Arts, and Air Quality. It also contains several area plans, such as the Downtown, East SoMa, and Western SoMa Area Plans. The Board of Supervisors amends these elements and plans from time to time to reflect changed circumstances.

The East SoMa Area Plan, part of the Eastern Neighborhoods Program, adopted in 2008, provides land use controls and proposed community improvements for the eastern part of the SoMa neighborhood. The Western SoMa Area Plan, adopted in 2013 and integrated into the Eastern Neighborhoods Program, provides land use controls and proposed community improvements for the western part of the SoMa neighborhood.

#### Amendments to Current Law

The proposed legislation would amend the General Plan to add the Central SoMa Area Plan. The Central SoMa Plan Area would be bounded by 2nd Street and 6th Street, and Market Street and Townsend Street, exclusive of those areas that are part of the Downtown Plan that make up much of the area north of Folsom Street.

The proposed legislation includes various conforming map and text amendments to the Commerce and Industry Element, Housing Element, Urban Design Element, and Land Use Index of the General Plan to reflect the Central SoMa Plan.

The proposed legislation would also amend the East SoMa Area Plan and Western SoMa Area Plan, including amendments to the boundaries of these other Plan Areas to accommodate establishment of the Central SoMa Area Plan.

#### **Background Information**

This General Plan Amendments ordinance is a companion to other legislative approvals relating to the Central SoMa Plan, including amendments to the Planning Code, Administrative Code, Business and Tax Regulations Code, and Zoning Map.

The purpose of Central SoMa Plan is to accommodate growth in jobs and housing, provide public benefits, and respect and enhance the neighborhood's character. The Plan would provide Goals, Objectives, Policies, and related contextual information for Central SoMa. The Plan contains the following eight Goals:

- 1. Accommodate a Substantial Amount of Jobs and Housing
- 2. Maintain the Diversity of Residents
- 3. Facilitate an Economically Diversified and Lively Jobs Center
- 4. Provide Safe and Convenient Transportation that Prioritizes Walking, Bicycling, and Transit
- 5. Offer an Abundance of Parks and Recreational Opportunities
- 6. Create an Environmentally Sustainable and Resilient Neighborhood
- 7. Preserve and Celebrate the Neighborhood's Cultural Heritage
- 8. Ensure that New Buildings Enhance the Character of the Neighborhood and the City

n:\legana\as2018\1200444\01275810.docx

### **Planning Commission Motion No. 20182**

**HEARING DATE: MAY 10, 2018** 

1650 Mission St. Suite 400 San Francisco, CA 94103-2479

Reception: 415.558.6378

Fax:

415.558.6409

Planning Information: 415.558.6377

Case No.:

2011.1356E

Project Address:

Central SoMa Plan

Zoning: Block/Lot: Various Various

Project Sponsor:

San Francisco Planning Department

Steve Wertheim- (415) 558-6612

steve.wertheim@sfgov.org

Staff Contact:

Elizabeth White- (415) 575-6813

elizabeth.white@sfgov.org

ADOPTING FINDINGS RELATED TO THE CERTIFICATION OF A FINAL ENVIRONMENTAL IMPACT REPORT FOR THE PROPOSED CENTRAL SOMA PLAN.

MOVED, that the San Francisco Planning Commission (hereinafter "Commission") hereby CERTIFIES the final Environmental Impact Report identified as Case No. 2011.1356E, the "Central SoMa Plan" (hereinafter "Project"), based upon the following findings:

- The City and County of San Francisco, acting through the Planning Department (hereinafter "Department") fulfilled all procedural requirements of the California Environmental Quality Act (Cal. Pub. Res. Code section 21000 et seq., hereinafter "CEQA"), the State CEQA Guidelines (Cal. Admin. Code Title 14, section 15000 et seq., (hereinafter "CEQA Guidelines") and Chapter 31 of the San Francisco Administrative Code (hereinafter "Chapter 31").
  - A. The Department determined that an Environmental Impact Report (hereinafter "EIR") was required and provided public notice of that determination by publication in a newspaper of general circulation on April 24, 2013.
  - B. The Department held a public scoping meeting on May 15, 2013 in order to solicit public comment on the scope of the Project's environmental review.
  - C. On December 14, 2016, the Department published the Draft Environmental Impact Report (hereinafter "DEIR") and provided public notice in a newspaper of general circulation of the availability of the DEIR for public review and comment and of the date and time of the Planning Commission public hearing on the DEIR; this notice was mailed to the Department's list of persons requesting such notice.
  - D. On December 14, 2016, copies of the DEIR were mailed or otherwise delivered to a list of persons requesting it, to those noted on the distribution list in the DEIR, and to government agencies, the latter both directly and through the State Clearinghouse.

- E. Notice of Completion was filed with the State Secretary of Resources via the State Clearinghouse on December 14, 2016.
- 2. The Commission held a duly advertised public hearing on said DEIR on January 26, 2017 at which opportunity for public comment was given, and public comment was received on the DEIR. The period for acceptance of written comments ended on February 13, 2017.
- 3. The Department prepared responses to comments on environmental issues received at the public hearing and in writing during the 60-day public review period, prepared revisions to the text of the DEIR in responses to comments received or based on additional information that became available during the public review period, and corrected errors in the DEIR. This material was presented in the Responses to Comments document, published on March 28, 2018, distributed to the Commission and all parties who commented on the DEIR, and made available to others upon request at the Department.
- 4. A Final Environmental Impact Report (hereinafter "FEIR") has been prepared by the Department, consisting of the DEIR, any consultations and comments received during the review process, any additional information that became available, and the Responses to Comments document all as required by law.
- 5. Project EIR files have been made available for review by the Commission and the public. These files are available for public review at the Department at 1650 Mission Street, Suite 400, and are part of the record before the Commission.
- 6. On May 10, 2018, the Commission reviewed and considered the information contained in the FEIR and hereby does find that the contents of said report and the procedures through which the FEIR was prepared, publicized, and reviewed comply with the provisions of CEQA, the CEQA Guidelines, and Chapter 31 of the San Francisco Administrative Code.
- 7. The project sponsor has indicated that the presently preferred alternative is the Central SoMa Plan.
- 8. The Planning Commission hereby does find that the FEIR concerning File No. 2011.1356E: Central SoMa Plan reflects the independent judgement and analysis of the City and County of San Francisco, is adequate, accurate and objective, and that the Responses to Comments document and the errata dated April 5, 2018 and May 9, 2018 contains no significant revisions to the DEIR that would require recirculation of the document pursuant to CEQA Guideline section 15088.5, and hereby does CERTIFY THE COMPLETION of said FEIR in compliance with CEQA, the CEQA Guidelines and Chapter 31 of the San Francisco Administrative Code.
- 9. The Commission, in certifying the completion of said FEIR, hereby does find that the project described in the Environmental Impact Report:
  - A. Will result in the following significant and unavoidable project-specific environmental impacts, which cannot be mitigated to a level of insignificance:

- a. Central SoMa Plan development, including proposed open space improvements and street network changes, would conflict with an applicable land use plan, policy, or regulation of an agency with jurisdiction over the project adopted for the purpose of avoiding or mitigating and environmental effect. Specifically, the Plan could result in traffic noise along Howard Street (under the two-way option for Howard and Folsom streets) that exceeds the noise standards in the General Plan's Environmental Protection Element.
- b. Central SoMa Plan development would result in the demolition or substantial alteration of individually identified historic architectural resources and/or contributors to a historic district or conservation district, including as-yet unidentified resources, a substantial adverse change in the significance of a historical resource as defined in CEQA Guidelines section 15064.5.
- c. Central SoMa Plan development, including the proposed open space improvements and street network changes, would result in a substantial increase in transmit demand that would not be accommodated by local transit capacity, and would cause a substantial increase in delays resulting in adverse impacts on local and regional transit routes.
- d. Central SoMa Plan development, including the proposed open space improvements and street network changes, would result in crosswalk overcrowding at the following intersections:
  - i. Third/Mission
  - ii. Fourth/Mission
  - iii. Fourth/Townsend
- e. Central SoMa Plan development would result in an increased demand for on-street commercial and passenger loading and a reduction in on-street loading supply such that the loading demand during the peak hour of loading activities would not be accommodated within on-street loading supply, would impact existing passenger loading/unloading zones, and may create hazardous conditions or significant delay that may affect transit, other vehicles, bicycles, or pedestrians.
- f. Construction activities associated with Central SoMa Plan development, including the proposed open space improvements and street network changes, would result in substantial interference with pedestrian, bicycle, or vehicle circulation and accessibility to adjoining areas, and would result in potentially hazardous conditions.
- g. Central SoMa Plan development, including the proposed street network changes, would generate noise that would result in exposure of persons to noise levels in excess of standards in the San Francisco General Plan or Noise Ordinance (Article 29 of the Police Code), and would result in a substantial permanent increase in ambient noise above existing levels.

- h. Central SoMa Plan development, including the proposed street network changes and open space improvements, would result in construction activities in the Plan Area that could expose persons to substantial temporary or periodic increase in noise levels substantially in excess of ambient levels.
- i. The operation of subsequent individual development projects in the Central SoMa Plan Area and the proposed street network changes (but not the proposed open space improvements) would violate an air quality standard, contribute to an existing or projected air quality violation, and/or result in a cumulatively considerable net increase of criteria pollutants for which the project region is in nonattainment under an applicable federal or state ambient air quality standard.
- j. Central SoMa Plan development, including the proposed street network changes, would result in operational emissions of fine particulate matter (PM2.5) and toxic air contaminants that would result in exposure of sensitive receptors to substantial pollutant concentrations.
- k. Subsequent future development under the Plan could alter wind in a manner that substantially affects public areas.
- B. Will contribute considerably to the following cumulative environmental impacts, which cannot be mitigated to a level of insignificance:
  - a. Central SoMa Plan development, including the proposed open space improvements and street network changes, would contribute considerably to significant cumulative land use impact. Specifically, one-way and two-way options for Folsom and Howard Streets could make a considerable contribution to cumulative traffic noise levels, which would exceed the noise standards in the General Plan's Environmental Protection Element.
  - Central SoMa Plan development would contribute considerably to significant cumulative historical resources impacts because the Plan could result in demolition and/or alteration of historical resources.
  - c. Central SoMa Plan development, including the proposed open space improvements and street network changes, would contribute considerably to significant cumulative transit impacts on local and regional transit providers.
  - d. Central SoMa Plan development, including the proposed open space improvements and street network changes, would contribute considerably to significant cumulative pedestrian impacts.
  - e. Central SoMa Plan development, including the proposed open space improvements and street network changes, would contribute considerably to significant cumulative loading impacts.

- f. Central SoMa development, including the proposed street network changes and open space improvements, would result in cumulative noise impacts.
- g. Central SoMa development, including the proposed street network changes, but not open space improvements, would contribute considerably to criteria air pollutant impacts under cumulative 2040 conditions.
- h. Central SoMa Plan development, including the proposed street network changes but not open space improvements, would result in exposure of sensitive receptors to substantial levels of fine particulate matter (PM25) and toxic air contaminants under 2040 cumulative conditions.

I hereby certify that the foregoing Motion was ADOPTED by the Planning Commission at its regular meeting of May 10, 2018.

Jonas P. Iorin

Commission Secretary

AYES:

Moore, Koppel, Johnson, Richards, Hillis, Melgar, and Fong

NOES:

None

ABSENT:

None

ADOPTED:

May 10, 2018

#### CITY AND COUNTY OF SAN FRANCISCO



DENNIS J. HERRERA City Attorney

#### OFFICE OF THE CITY ATTORNEY

PETER R. MILIANICH
Deputy City Attorney

Direct Dial:

(415) 554-4620

Email:

peter.miljanich@sfcityatty.org

May 15, 2018

VIA EMAIL

Angela Calvillo Clerk of the Board of Supervisors City Hall Room 244 San Francisco, CA 94102

Members of the Planning Commission 1660 Mission St. San Francisco, CA 94103

Re: General Plan Amendments - Central South of Market Area Plan

Dear Commissioners and Ms. Calvillo:


At the request of Planning Department staff, we are submitting to the Clerk of the Board the attached ordinance amending the General Plan, with two clerical corrections. This ordinance was approved by the Planning Commission on May 10, 2018, but omitted the two following clerical corrections:

- 1. On page 18, line 19, the words "Central SoMa" have been corrected to appear in single-underline italics Times New Roman font ("<u>Central SoMa</u>"), rather than strikethrough italics Times New Roman font.
- 2. On page 20, line 8, the following words have been added at the end of the paragraph: "not sign the ordinance within ten days of receiving it, or the Board of Supervisors overrides the Mayor's veto of the ordinance."

Very truly yours,

DENNIS J. HERRERA City Attorney

Peter R. Miljanich Deputy City Attorney



PLAN & IMPLEMENTATION STRATEGY

HE CIV

Board of Supervisors - Land Use & Transportation Committee Hearing July 9, 2018

180184 [80617 7/16/18

In army Enportation

## TODAY'S PRESENTATION

## 1 Overview of the Central SoMa Plan


- » Plan vision & goals
- » Public Benefits package

## 2 Plan Evolution

- » Changes from 2016 Draft Plan through May 10th Planning Commission Adoption
- 3 Planning Commission Recommendations
- 4 Conclusion

## **TODAY'S ACTIONS**

- 1. Amendments to the General Plan (180490)
- 2. Amendments to the Planning Code and Administrative Code (180184)
- 3. Amendments to the Zoning Map (180185)
- 4. Approval of the Housing Sustainability District (180453)
- 5. Amendments to the Special Tax Financing Law (180612)



## **CENTRAL SOMA PLAN - CONTENTS**

### **General Plan**

## Planning Code & Administrative Code

### **Zoning Map**

## Implementation Program

(adopted by reference)

- Creation of the Central SoMa Plan
- Amendments to East SoMa & Western SoMa Plans
- Planning Code: creation of the Central SoMa Special Use District (SUD)
- Admin Code: PDR protection
- Amendments to Height and Bulk District Maps
- Amendments to Zoning Use District Maps
- Implementation Matrix
- Public Benefits Program
- Guide to Urban Design
- Key Development Sites Guidelines
- Key Streets Guidelines


## **CENTRAL SOMA PLAN - CONTENTS**

## **Special Tax District**

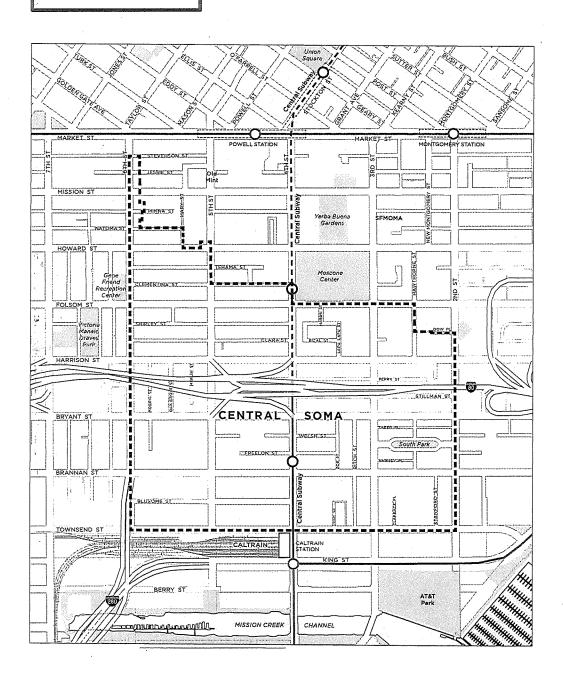
Housing
Sustainability District

- Amendments to Administrative Code Special Tax Financing Law
- Resolutions of Intention (ROIs) and Ordinances to establish the Central SoMa Special Tax District\*
- Amendments to Business & Tax Regulations and Planning Codes to create a Central SoMa Housing Sustainability District (HSD), pursuant to California AB73

<sup>\*</sup> Trailing legislation



#### **PLAN AREA**



#### **PLAN VISION**

# A sustainable neighborhood: socially, economically, environmentally

■ Central Subway under construction, expected to open in 2019

BART/Muni Metro Subway

Muni Metro (Surface)


# PLAN STRATEGY

Accommodate Demand

Provide Public Benefits

급

Respect and Enhance Neighborhood Character



#### **PLAN PHILOSOPHY**

#### keep what's great







Diversity of Residents and Jobs

Diversity of Buildings and Architecture

Abundant Local and Regional Transit

Renowned Culture and Nightlife

#### address what's not



Unaffordable Rents



Unsafe and Unpleasant Streets




Lack of Public Parks and Greenery



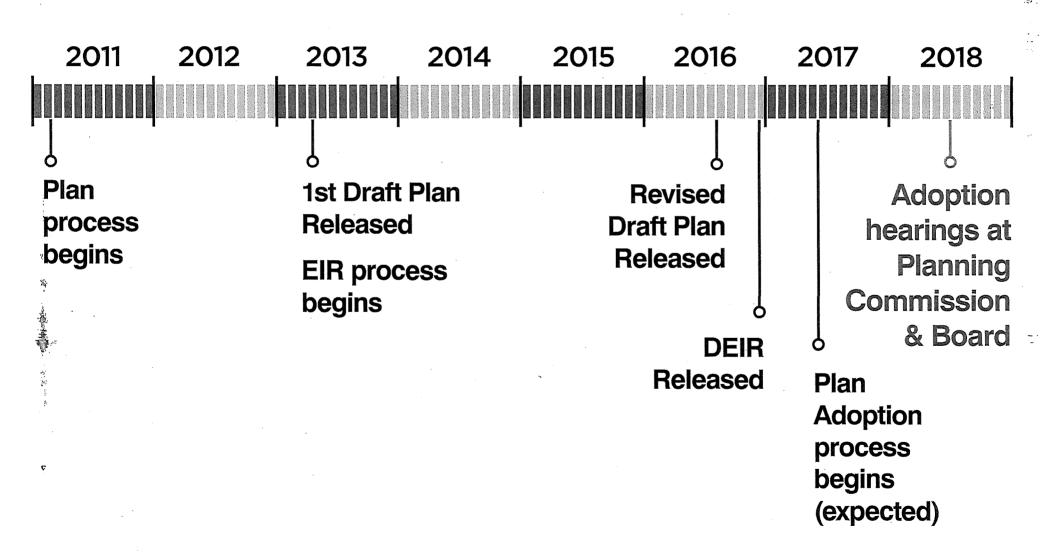
Inefficient Zoning and Insufficient Funding

#### **PLAN GOALS**

- 1. Accommodate a Substantial Amount of Jobs and Housing
- 2. Maintain the Diversity of Residents
- 3. Facilitate an Economically Diversified and Lively Jobs Center
- 4. Provide Safe and Convenient Transportation that Prioritizes Walking, Bicycling, and Transit
- 5. Offer an Abundance of Parks and Recreational Opportunities
- 6. Create an Environmentally Sustainable and Resilient Neighborhood
- 7. Preserve and Celebrate the Neighborhood's Cultural Heritage
- 8. Ensure that New Buildings Enhance the Character of the Neighborhood and the City




#### **PLAN TIMELINE**



#### **OUTREACH PROCESS: 2011 - 2018**







- 15 public workshops, office hours, charrettes, walking tours
- Public surveys
- 17 hearings at Planning Commission
   & Historic Preservation Commission
- 2 informational hearings at Board of Supervisors (Land Use Committee)





#### **OUTREACH: ADVOCACY GROUPS (PARTIAL LIST)**

77 Dow Place HOA

Alliance for Better District 6

Arden HOA

**Asian Neighborhood Design** 

**California Culture and Music Association** 

**Central City SRO Collaborative** 

**Central Subway Outreach Committee** 

**Clementina Cares** 

**Eastern Neighborhoods Citizens Advisory Committee** 

Filipino-American Development Foundation

**Good Jobs for All** 

**Housing Action Coalition (HAC)** 

One Bluxome HOA

Rincon Hill /South Beach/Mission Bay Neighborhood

**Association** 

San Francisco Bicycle Coalition

San Francisco Planning and Urban Research (SPUR)

San Francisco Senior and Disability Action

San Francisco Youth Commission

SF BLU HOA

**SoMa Community Coalition** 

**SoMa Community Collaborative** 

**SoMa Community Stabilization Fund Citizens** 

**Advisory Committee** 

SoMa Pilipinas

South Beach/Mission Bay Merchants Association

South of Market Action Network (SOMCAN)

South of Market Business Association (SOMBA)

**South of Market Leadership Council** 

**South of Market Project Area Committee (SOMPAC)** 

**TODCO** 

Walk SF

We Are SoMa


Western Soma Taskforce

Yerba Buena Alliance

Yerba Buena Community Benefit District

**YIMBY Action** 

# **VISUALIZATION - EXISTING DEVELOPMENT**




3-D Model of Existing Buildings (2016)



#### **VISUALIZATION - POTENTIAL DEVELOPMENT**

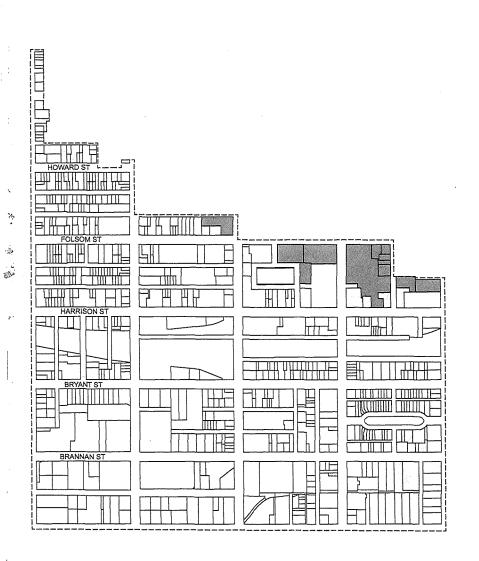
Central SoMa Development Potential Anticipated Projects Outside of Central SoMa

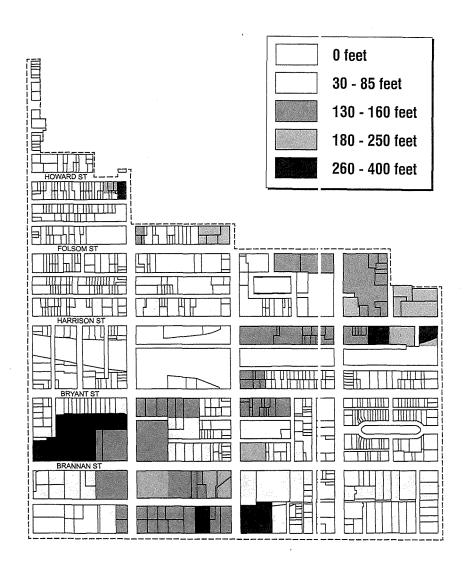


3-D Model of Potential Development

Digital Model by Skidmore, Owings, & Merrill

#### **EXISTING AND PROPOSED DEVELOPMENT CAPACITY**





**Existing Development Capacity** 

Proposed Development Capacity

#### **PUBLIC BENEFITS PACKAGE**

## No Plan = \$500 million in Public Benefits Central SoMa Plan = \$2.2 Billion in Public Benefits

400% increase due to the Plan

Plus ~\$1 billion in increased General Fund tax revenues

#### PUBLIC BENEFITS PACKAGE

	Affordable Housing 33 percent of total units	\$940 million
	Transit investment in both local and regional service	\$500 million
	Parks and Recreation transformative improvements such as parks, plazas, and recreation centers	\$185 million
	Production, Distribution, & Repair (including Arts) no net loss of PDR space due to the Plan	\$180 million
A STATE OF THE PARTY OF THE PAR	Complete Streets safe and comfortable streets for people walking and biking	\$110 million

(continued on next page)

#### PUBLIC BENEFITS PACKAGE (CONTINUED)

Community Services & Cultural Preservation funding towards community facilities and programs (e.g. health clinics, job training) and preservation of the Old Mint and other historic buildings	\$110 million
Environmental Sustainability a healthy, resilient, green, and resource-efficient neighborhood	\$70 million
Schools and Childcare funding to support growing population	\$65 million
TOTAL	\$2.16 billion



#### PUBLIC BENEFITS: FUNDING SOURCES

#### **FUNDING SOURCE** AMOUNT \$836 million Direct provision of benefits (e.g. on-site BMR units) Central SoMa Special Tax District (NEW) \$354 million Eastern Neighborhoods Infrastructure Fee \$240 million \$220 million **Transportation Sustainability Fee** \$210 million **Jobs-Housing Linkage Fee** Affordable Housing Fee \$180 million Central SoMa Infrastructure Fee (NEW) \$40 million **School Impact Fee** \$26 million **Child Care Fee** \$32 million Central SoMa Community Facilities Fee (NEW) \$20 million TOTAL \$2.16 billion



#### **NEW FUNDING SOURCES: RESIDENTIAL (2018 RATES)**

NEW REQUIREMENT	TIER A (15'-45' height increase)	TIER B (50'-85' height increase)	TIER C (90'+ height increase)
Central SoMa Community Infrastructure Fee (\$/GSF)	<b>\$0</b>	\$10	<b>\$</b> 0
Mello-Roos Special Tax District (CFD; \$/GSF/yr)	<b>\$0</b>	CONDO: \$3.30 (2% escalation)	CONDO: \$5.50 (2% escalation)
		RENTAL: \$0	RENTAL: \$0
Community Facilities Fee (\$/GSF)		\$1.30	

NOTE: Projects must meet all existing requirements (e.g. affordable housing, Eastern Nbhds Fee, etc.)



#### **NEW FUNDING SOURCES: NON-RESIDENTIAL (2018 RATES)**

NEW REQUIREMENT	TIER A & B (15'-85' height increase)	TIER C (90'+ height increase)
Central SoMa Community Infrastructure Fee (\$/GSF)	Office >50k sq ft: \$21.50 All other projects: \$41.50	Office >50k sq ft: \$0 All other projects: \$20
Mello-Roos Special Tax District (CFD; \$/GSF/yr)	\$0	\$:2.75 (4% escalation annually for 25 years, 2:% thereafter)
Transferable Development Rights (Floor Area Ratios)	0	1.25 FAR
Community Facilities Fee (\$/GSF)	\$1.7	75
POPOS	1 sq ft for every 50 G	SF of development
Production, Distribution, and Repair (PDR)  Office >50k: greater of 0.4 FAR or Sec. 202.8 (Production)		FAR or Sec. 202.8 (Prop X)

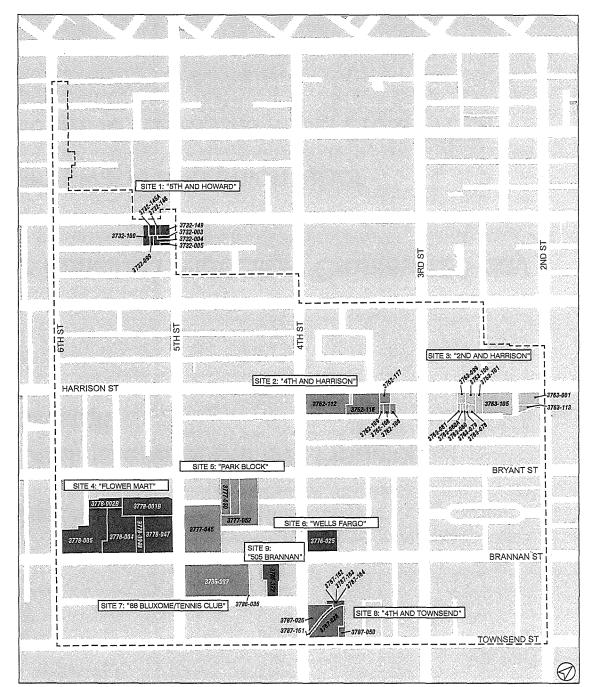
NOTE: Projects must meet all existing requirements (e.g. affordable housing, Eastern Nbhds Fee, etc.)

#### **KEY DEVELOPMENT SITES**

#### **PURPOSE**

Larger sites where we have crafted more flexible / site-specific zoning in exchange for a greater amount of public benefits, including:

- affordable housing
- parks & recreational facilities
- community facilities
- low-rent / extra PDR
- bike & ped improvements



#### **CENTRAL SOMA HSD OVERVIEW**

 Enacts California AB73 (Chiu) to create the first Housing Sustainability District in the state

#### BENEFITS

- Incentivizes & streamlines housing production: Creates 1/20-day ministerial process
- Incentivizes use of prevailing wage and union labor
- Qualifies SF for 'zoning incentive payments' from State (TBD)

#### **CENTRAL SOMA HSD MEETS AB73 REQUIREMENTS**

- District must provide 20% BMR units (Central SoMa provides 33%)
- District must have an approved EIR to address environmental impacts
- Projects must provide 10% on-site BMR units
- Projects must meet wage and labor standards
  - » Pay prevailing wages (projects <75 units)</p>
  - » Use skilled and trained workforce (projects 75+ units)



#### CENTRAL SOMA LOCAL PROGRAM (Sec. 343)

- Projects that are NOT eligible:
  - » Projects over 160 ft (unless 100% affordable)
  - » Article 10 or 11 historic properties
  - » Properties containing existing units
  - » Projects with >25,000 GSF of office space



#### CENTRAL SOMA LOCAL PROGRAM (Sec. 343)

- 120-Day Review Process:
  - » Before applying: demonstrate compliance with EIR Mitigation Measures
  - » Design review
  - » Informational hearing
  - » Progress requirement: once approved, must seek a site/ building permit within 36 months of approval, or seek an extension

#### SPECIAL TAX DISTRICT - LEGISLATIVE ACTION

### Administrative Code Chapter 43, Section 10: Special Tax Financing Law

Proposed amendments would enable the City to spend Central SoMa Special Tax revenues on eligible Facilities and Services\*, which may include, but are not limited to:

- Grants to nonprofit/public social service organizations
- Environmental sustainability, including air quality mitigation and technical studies/guidelines
- Park programming and activation





#### PLAN EVOLUTION DURING ADOPTION PROCESS


#### **KEY AREAS**

- Jobs-Housing Balance
- Public Benefits Package
- Development Requirements


#### **JOBS - HOUSING BALANCE**

#### WHAT WE HEARD

- Maximize housing production, especially affordable units
- Streamline the production process
- Produce / protect affordable housing units upfront through aggressive site acquisition







#### **JOBS - HOUSING BALANCE**

#### **HOW THE PLAN EVOLVED**

- Housing production is now maxed out at the EIR cap (+17%, from 7100 to 8300 units)
- Central SoMa will be the state's 1st Housing Sustainability District (HSD) under AB73
- Some Key Sites are pursuing land dedication for affordable housing
- Continuing to work with MOHCD to leverage City programs:
  - » Acquisition / rehabilitation to stabilize existing units
  - » Securing additional housing locations in the broader SOMA neighborhood

#### WHAT WE HEARD

- Maximize affordable housing (also see previous section)
- Provide funding for social/cultural programming (not just facilities)
- Plan for future capital needs at Yerba Buena Gardens
- Fund neighborhood cleaning & maintenance
- Work with SFUSD to support existing schools and plan for future growth
- Support development of Good Jobs (e.g. living wage and/or unionized) for low-income households
- Keep the Prop X Conditional Use for PDR replacement

#### **HOW THE PLAN EVOLVED**

- Increased housing = +230 more affordable units (2900 total)
- Additional \$70 million for public benefits from CFD (see below)
- A Good Jobs goal was added to General Plan amendments

ADDITIONAL FUNDING CATEGORIES	\$/YR	\$/25 YRS
Social & cultural programming (continue SoMa Stabilization Fund)	\$1,000,000	\$25 million
Park and greenery maintenance and activation	\$600,000	\$15 million
Capital for cultural amenities (e.g. Yerba Buena Gardens)	N/A	\$15 million
Neighborhood cleaning	\$350,000	\$8.75 million
Bessie Carmichael School supplemental services	\$250,000	\$6.25 million
TOTAL		\$70 million

#### OTHER TOPICS REQUIRING DISCUSSION

- Eastern Neighborhoods Community Advisory Committee (CAC) & SoMa Stabilization CAC
  - » Because adjusting the CAC will require significant consideration of responsibilities and allocation of funding from projects, this will return to the Planning Commission and the Board as trailing legislation.
- Staff are working with SFUSD to assess future school capacity needs and how growth here and Citywide may be accommodated
- The Good Jobs goal may need to be fleshed out through trailing legislation

#### OTHER TOPICS REQUIRING DISCUSSION (CONT.)

- NOTE: There is no need for a Conditional Use requirement for PDR replacement under Prop X, since PDR replacement is explicitly required.
  - » In addition, any CU requirement applied to housing would make them ineligible for the Housing Sustainability District, affecting ~75% of units impacted (up to 1/2 of total units)



#### **DEVELOPMENT REQUIREMENTS**

#### WHAT WE HAVE HEARD

- Changing financial market has made some projects less feasible, particularly rental housing
- Want greater flexibility / exceptions (e.g. similar to a Planned Unit Development)



#### **DEVELOPMENT REQUIREMENTS**

#### **HOW THE PLAN EVOLVED**

- Dropped the Mello-Roos Special Tax on rental housing to improve financial feasibility (\$1.75/sq ft)
- NOTE: Kept current zoning structure (no PUD-type exceptions possible)
  - » However, site-specific exceptions were crafted for individual Key Sites in Section 329(e).





#### PLANNING COMMISSION RECOMMENDATIONS - 5/10/18 ADOPTION HEARING

Change	Rationale
POPOS Design Exceptions	To allow greater flexibility and diversity of POPOS design.
Passenger & Freight Loading	To streamline and improve processes for reviewing passenger and freight loading.
Transportation Demand Management	To allow some relief for projects that have been designed assuming the same level of grandfathering as the citywide TDM ordinance.
Active Uses on Ground Floors	To allow some flexibility for micro-retail and hotel uses.
Alternate Uses in PDR Replacement Space	To support other desirable uses that cannot pay high rents.





#### PLANNING COMMISSION RECOMMENDATIONS - 5/10/18 ADOPTION HEARING

Change	Rationale
Key Development Sites	To craft exceptions to specific key sites, and to add an additional key site (505 Brannan Street)
Park Fee Waiver at 598 Brannan Street	To enable construction of a park on land currently owned by SFPUC.
Central SoMa Mello- Roos Special Tax District	To establish the purpose and application of the proposed Mello-Roos Special Tax District in Central SoMa.
SoMa Stabilization Fund	To allow Mello-Roos tax revenues to accrue to the fund.
Community Advisory Committee (CACs)	To split the existing Eastern Neighborhoods CAC into two more manageable geographies.
Other Clarifying Amendments	To correct and clarify the code amendments.

#### **TODAY'S ACTIONS**

- 1. Amendments to the General Plan (180490)
- 2. Amendments to the Planning Code and Administrative Code (180184)
- 3. Amendments to the Zoning Map (180185)
- 4. Approval of the Housing Sustainability District (180453)
- 5. Amendments to the Special Tax Financing Law (180612)





#### CENTRAL SOMA

**PLAN & IMPLEMENTATION STRATEGY** 

Board of Supervisors - Land Use & Transportation Committee Hearing July 9, 2018



#### **TODAY'S PRESENTATION**

#### 1 Overview of the Central SoMa Plan

- » Plan vision & goals
- » Public Benefits package

#### 2 Plan Evolution


- » Changes from 2016 Draft Plan through Planning Commission Adoption
- 3 Planning Commission Recommendations
- 4 Conclusion

#### TODAY'S ACTIONS

#### Hearing to consider:

- 1. Amendments to the General Plan
- 2. Amendments to the Zoning Map
- 3. Approval of the Implementation Program
- 4. Approval of the Housing Sustainability District (HSD)

**Note:** Amendments to the Planning Code and Administrative Code were referred on 7/9 from Rules Committee to Land Use & Transportation, to be heard on 7/16.



#### CENTRAL SOMA PLAN - CONTENTS

#### **General Plan**

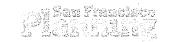
Planning Code & Administrative Code

**Zoning Map** 

Implementation Program

- Creation of the Central SoMa Plan
- Amendments to East SoMa & Western SoMa Plans
- Planning Code: creation of the Central SoMa Special Use District (SUD)\*
- Admin Code: PDR protection and Special Tax Financing Law\*
- Amendments to Height and Bulk District Maps
- Amendments to Zoning Use District Maps
- Implementation Matrix
- Public Benefits Program
- Guide to Urban Design
- Key Development Sites Guidelines
- Key Streets Guidelines

<sup>\*</sup> Considered at Rules Committee on 7/9



#### **CENTRAL SOMA PLAN - CONTENTS**


#### **Special Tax District**


Housing
Sustainability District

- Resolutions of Intention (ROIs) and Ordinances to establish the Central SoMa Special Tax District\*
- Amendments to Business & Tax Regulations and Planning Codes to create a Central SoMa Housing Sustainability District (HSD), pursuant to California AB73

<sup>\*</sup> Will be considered at GAO Committee on 7/18

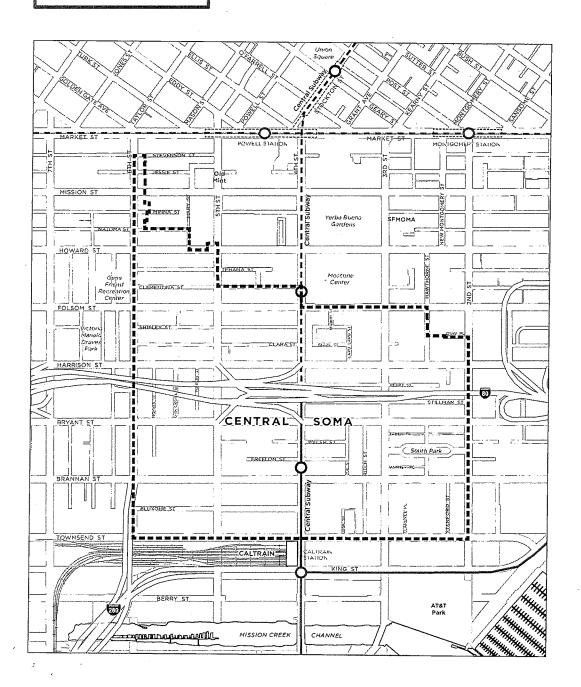
## PLAN STRATEGY







#### **PLAN AREA**



#### **PLAN VISION**

A sustainable neighborhood: socially, economically, environmentally

Central Subway under construction, expected to open in 2019

BART/Muni Metro Subway

Muni Metro (Surface)

#### g See Preecisco

#### **PLAN PHILOSOPHY**

#### keep what's great







Diversity of Residents and Jobs

Diversity of Buildings and Architecture

Abundant Local and Regional Transit

Renowned Culture and Nightlife

#### address what's not







Unsafe and Unpleasant Streets



Lack of Public Parks and Greenery



Inefficient Zoning and Insufficient Funding

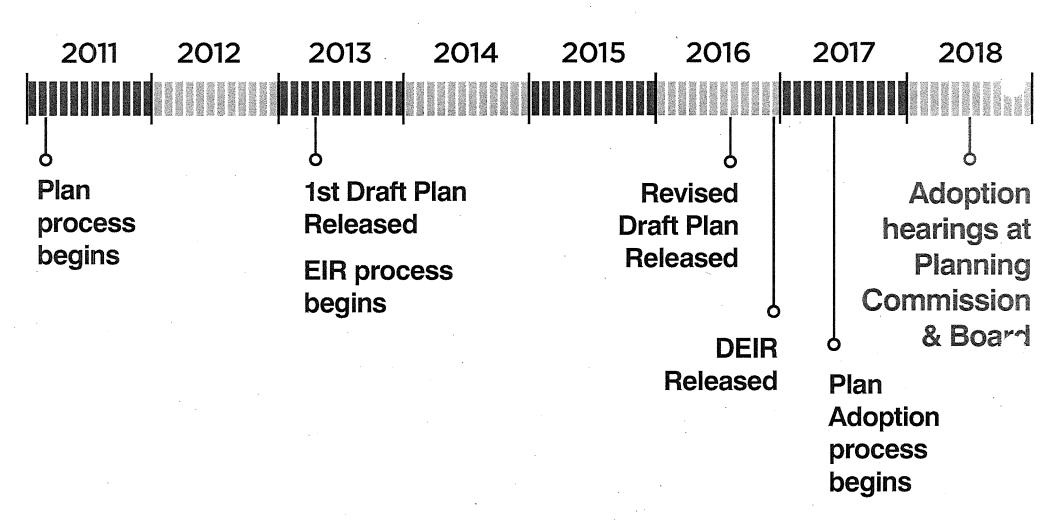
#### **PLAN GOALS**

- Goal 1 Accommodate a Substantial Amount of Jobs and Housing
- **Goal 2** Maintain the Diversity of Residents
- **Goal 3** Facilitate an Economically Diversified and Lively Jobs Center
- Goal 4 Provide Safe and Convenient
  Transportation that Prioritizes
  Walking, Bicycling, and Transit


#### PLAN GOALS


- Goal 5 Offer an Abundance of Parks and Recreational Opportunities
- Goal 6 Create an Environmentally Sustainable and Resilient Neighborhood
- Goal 7 Preserve and Celebrate the Neighborhood's Cultural Heritage
- Goal 8 Ensure that New Buildings Enhance the Character of the Neighborhood and the City


#### **PLAN TIMELINE**



#### OUTREACH PROCESS: 2011 - 2018

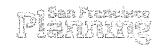






- 15 public workshops, public surveys, office hours, charrettes, walking tours
- 17 hearings at Planning Commission
   & Historic Preservation Commission
- 2 informational hearings at Board of Supervisors (Land Use Committee)





#### **OUTREACH: ADVOCACY GROUPS (PARTIAL LIST)**

77 Dow Place HOA

Alliance for Better District 6

Arden HOA

Asian Neighborhood Design

California Culture and Music Association

**Central City SRO Collaborative** 

**Central Subway Outreach Committee** 

Clementina Cares

**Eastern Neighborhoods Citizens Advisory Committee** 

Filipino-American Development Foundation

Good Jobs for All

**Housing Action Coalition (HAC)** 

One Bluxome HOA

Rincon Hill /South Beach/Mission Bay Neighborhood Association

San Francisco Bicycle Coalition

San Francisco Planning and Urban Research (SPUR)

San Francisco Senior and Disability Action

San Francisco Youth Commission

SF BLU HOA

**SoMa Community Coalition** 

**SoMa Community Collaborative** 

SoMa Community Stabilization Fund Citizens

**Advisory Committee** 

**SoMa Pilipinas** 

South Beach/Mission Bay Merchants Association

**South of Market Action Network (SOMCAN)** 

**South of Market Business Association (SOMBA)** 

**South of Market Leadership Council** 

South of Market Project Area Committee (SOMPAC)

**TODCO** 

Walk SF

We Are SoMa


Western Soma Taskforce

Yerba Buena Alliance

Yerba Buena Community Benefit District

**YIMBY Action** 

# VISUALIZATION - EXISTING DEVELOPMENT



3-D Model of Existing Buildings (2016)



#### VISUALIZATION - POTENTIAL DEVELOPMENT

Central SoMa Development Potential Anticipated Projects Outside of Central SoMa

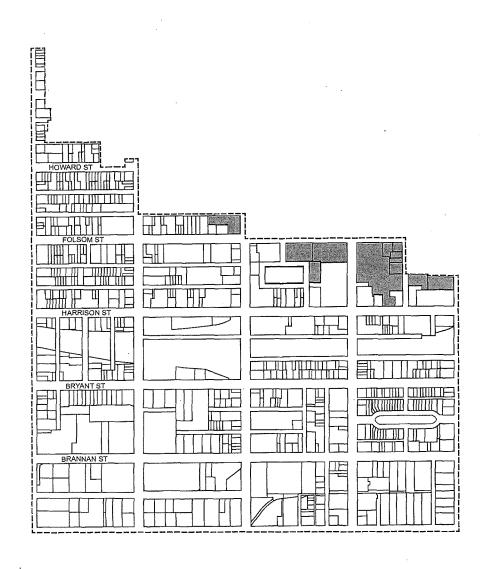


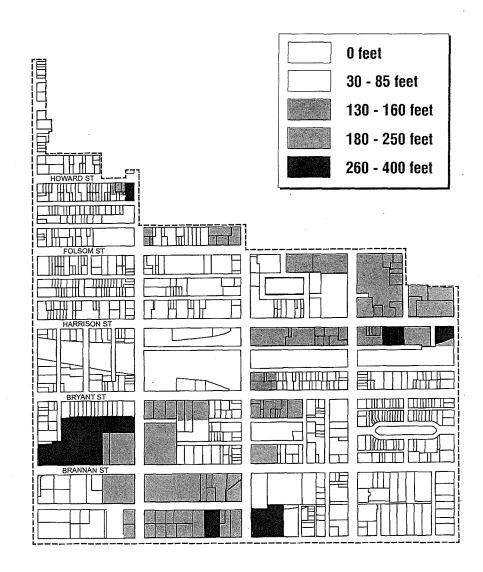
3-D Model of Potential Development

Digital Model by Skidmore, Owings, & Merrill



#### **EXISTING AND PROPOSED DEVELOPMENT CAPACITY**





Existing Development Capacity

Proposed Development Capacity



### No Plan = \$500 million in Public Benefits Central SoMa Plan = \$2.2 Billion in Public Benefits

400% increase due to the Plan

Plus ~\$1 billion in increased General Fund tax revenues



#### PUBLIC BENEFITS PACKAGE

	Affordable Housing 33 percent of total units	\$940 million
	Transit investment in both local and regional service	\$500 million
	Parks and Recreation transformative improvements such as parks, plazas, and recreation centers	\$185 million
PTI	Production, Distribution, & Repair (including Arts) no net loss of PDR space due to the Plan	\$180 million
Sign of the state	Complete Streets safe and comfortable streets for people walking and biking	\$110 million

(continued on next page)



#### PUBLIC BENEFITS PACKAGE (CONTINUED)

Community Services & Cultural Preservation funding towards community facilities and programs (e.g. health clinics, job training) and preservation of the Old Mint and other historic buildings	\$110 million
Environmental Sustainability a healthy, resilient, green, and resource-efficient neighborhood	\$70 million
Schools and Childcare funding to support growing population	\$65 million
TOTAL	\$2.16 billion



#### PUBLIC BENEFITS: FUNDING SOURCES

#### FUNDING SOURCE AMOUNT

Direct provision of benefits (e.g. on-site BMR units)	\$836 million
Central SoMa Special Tax District (NEW)	\$354 million
Eastern Neighborhoods Infrastructure Fee	\$240 million
Transportation Sustainability Fee	\$220 million
Jobs-Housing Linkage Fee	\$210 million
Affordable Housing Fee	\$180 million
Central SoMa Infrastructure Fee (NEW)	\$40 million
School Impact Fee	\$26 million
Child Care Fee	\$32 million
Central SoMa Community Facilities Fee (NEW)	\$20 million
TOTAL	\$2.16 billion



#### **NEW FUNDING SOURCES: RESIDENTIAL (2018 RATES)**

NEW REQUIREMENT	TIER A (15'-45' height increase)	TIER B (50'-85' height increase)	TIER C (90'+ height increase)
Central SoMa Community Infrastructure Fee (\$/GSF)	\$0	\$10	\$0
Mello-Roos Special Tax District (CFD; \$/GSF/yr)	\$0	CONDO: \$3.30 (2% escalation)	CONDO: \$5.50 (2% escalation)
		RENTAL: \$0	RENTAL: \$0
Community Facilities Fee (\$/GSF)		\$1.30	

NOTE: Projects must meet all existing requirements (e.g. affordable housing, Eastern Nbhds Fee, etc.)



#### **NEW FUNDING SOURCES: NON-RESIDENTIAL (2018 RATES)**

NEW REQUIREMENT	TIER A & B (15'-85' height increase)	TIER C (90'+ height increase)
Central SoMa Community Infrastructure Fee (\$/GSF)	Office >50k sq ft: \$21.50 All other projects: \$41.50	Office >50k sq ft: \$0 All other projects: \$20
Mello-Roos Special Tax District (CFD; \$/GSF/yr)	<b>\$</b> 0	\$2.75 (4% escalation annually for 25 years, 2% thereafter)
Transferable Development Rights (Floor Area Ratios)	0	1.25 FAR
Community Facilities Fee (\$/GSF)	\$1.75	
POPOS	1 sq ft for every 50 GSF of development	
Production, Distribution, and Repair (PDR)	Office >50k: greater of 0.4 FAR or Sec. 202.8 (Prop X)	

NOTE: Projects must meet all existing requirements (e.g. affordable housing, Eastern Nbhds Fee, etc.)

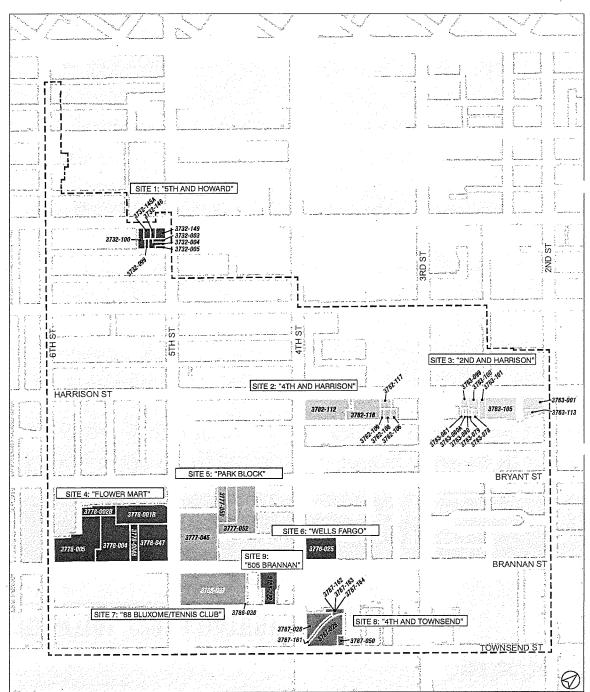


#### **KEY DEVELOPMENT SITES**

#### **PURPOSE**

Larger sites where we have crafted more flexible / site-specific zoning in exchange for a greater amount of public benefits, including:

- affordable housing
- parks & recreational facilities
- community facilities
- low-rent / extra PDR
- bike & ped improvements



#### **CENTRAL SOMA HSD OVERVIEW**

 Enacts California AB73 (Chiu) to create the first Housing Sustainability District in the state

#### BENEFITS

- Incentivizes & streamlines housing production: Creates 120-day ministerial process
- Incentivizes use of prevailing wage and union labor
- Qualifies SF for 'zoning incentive payments' from State (TBD)



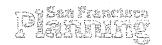
#### CENTRAL SOMA HSD MEETS AB73 REQUIREMENTS

- District must provide 20% BMR units (Central SoMa provides 33%)
- District must have an approved EIR to address environmental impacts
- Projects must provide 10% on-site BMR units
- Projects must meet wage and labor standards
  - » Pay prevailing wages (projects <75 units)</p>
  - » Use skilled and trained workforce (projects 75+ units)



#### CENTRAL SOMA LOCAL PROGRAM (Sec. 343)

- Projects that are NOT eligible:
  - » Projects over 160 ft (unless 100% affordable)
  - » Article 10 or 11 properties
  - » Properties containing existing units
  - » Projects with >25,000 GSF of office space



#### CENTRAL SOMA LOCAL PROGRAM (Sec. 343)

- 120-Day Review Process:
  - » Before applying: demonstrate compliance with EIR Mitigation Measures
  - » Design review
  - » Informational hearing at Planning Commission
  - » Progress requirement: once approved, must seek a site/ building permit within 36 months of approval, or seek an extension

## SIOZINOLIONI SOLO ZOLAOOV



#### PLAN EVOLUTION DURING ADOPTION PROCESS

#### **KEY AREAS**


- Jobs-Housing Balance
- Public Benefits Package
- Development Requirements




#### **JOBS - HOUSING BALANCE**

#### WHAT WE HEARD

- Maximize housing production, especially affordable units
- Streamline the production process
- Produce / protect affordable housing units upfront through aggressive site acquisition









#### **JOBS - HOUSING BALANCE**

#### HOW THE PLAN EVOLVED

- Housing production is now maxed out at the EIR cap (+17%, from 7100 to 8300 units)
- Central SoMa will be the state's 1st Housing Sustainability District (HSD) under AB73
- Some Key Sites are pursuing land dedication for affordable housing
- Continuing to work with MOHCD to leverage City programs:
  - » Acquisition / rehabilitation to stabilize existing units
  - » Securing additional housing locations in the broader SOMA neighborhood

#### **PUBLIC BENEFITS**

#### WHAT WE HEARD

- Maximize affordable housing (also see previous section)
- Provide funding for social/cultural programming (not just facilities)
- Plan for future capital needs at Yerba Buena Gardens
- Fund neighborhood cleaning & maintenance
- Work with SFUSD to support existing schools and plan for future growth
- Support development of Good Jobs (e.g. living wage and/or unionized) for low-income households
- Keep the Prop X Conditional Use for PDR replacement



#### **PUBLIC BENEFITS**

#### **HOW THE PLAN EVOLVED**

- Increased housing = +230 more affordable units (2900 total)
- Additional \$70 million for public benefits from CFD (see below)
- A Good Jobs goal was added to General Plan amendments

ADDITIONAL FUNDING CATEGORIES	\$/YR	\$/25 YRS
Social & cultural programming (continue SoMa Stabilization Fund)	\$1,000,000	\$25 million
Park and greenery maintenance and activation	\$600,000	\$15 million
Capital for cultural amenities (e.g. Yerba Buena Gardens)	N/A	\$15 million
Neighborhood cleaning	\$350,000	\$8.75 million
Bessie Carmichael School supplemental services	\$250,000	\$6.25 million
TOTAL		\$70 million

#### **PUBLIC BENEFITS**

#### OTHER TOPICS REQUIRING DISCUSSION

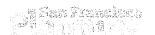
- Eastern Neighborhoods Community Advisory Committee (CAC) & SoMa Stabilization CAC
  - » Because adjusting the CAC will require significant consideration of responsibilities and allocation of funding from projects, this will return to the Planning Commission and the Board as trailing legislation.
- Staff are working with SFUSD to assess future school capacity needs and how growth here and Citywide may be accommodated
- The Good Jobs goal may need to be fleshed out through trailing legislation



#### **PUBLIC BENEFITS**

# OTHER TOPICS REQUIRING DISCUSSION (CONT.)

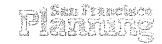
- NOTE: There is no need for a Conditional Use requirement for PDR replacement under Prop X, since PDR replacement is explicitly required.
  - » In addition, any CU requirement applied to housing would make them ineligible for the Housing Sustainability District, affecting ~75% of units impacted (up to 1/2 of total units)



#### **DEVELOPMENT REQUIREMENTS**

#### WHAT WE HAVE HEARD

- Changing financial market has made some projects less feasible, particularly rental housing
- Want greater flexibility / exceptions (e.g. similar to a Planned Unit Development)



### **DEVELOPMENT REQUIREMENTS**

#### HOW THE PLAN EVOLVED

- Dropped the Mello-Roos Special Tax on rental housing to improve financial feasibility (\$1.75/sq ft)
- NOTE: Kept current zoning structure (no PUD-type exceptions possible)

# ROISSIMMOD GNANTAIL




# PLANNING COMMISSION RECOMMENDATIONS - 5/10/18 ADOPTION HEARING

- POPOS Design Exceptions
- Passenger & Freight Loading
- TDM Grandfathering
- Active Uses on Ground Floors
- Alternate Uses in PDR Replacement Space



## PLANNING COMMISSION RECOMMENDATIONS - 5/10/18 ADOPTION HEARING

- Key Site Guidelines
- Park Fee Waiver for Park at 598 Brannan Street
- Central SoMa Special Tax District
- Public Oversight: Eastern Neighborhoods CAC & SoMa Stabilization CAC
- Other clarifying amendments




# **TODAY'S ACTIONS**

## Hearing to consider:

- 1. Amendments to the General Plan
- 2. Amendments to the Zoning Map
- 3. Approval of the Implementation Program
- 4. Approval of the Housing Sustainability District (HSD)

**Note:** Amendments to the Planning Code and Administrative Code were referred on 7/9 from Rules Committee to Land Use & Transportation, to be heard on 7/16.







# SAN FRANCISCO FLOWER MART 180617

SUBALITTED IN COUM 7/16/18

June 29, 2018

Dear President Cohen and Members of the SF Board of Supervisors,

My name is Jeanne Boes, General Manager and Chief Operations Officer of the San Francisco Flower Mart LLC (SFFM). SFFM is the master tenant of the historic wholesale flower market at 6<sup>th</sup> & Brannan Streets in SoMa. I represent our members/ownership group and our 50+ tenants which make up the San Francisco Flower Mart. I am writing to express our support for the Central SoMa Plan and the Flower Mart Project.

To give you a brief history, the San Francisco Flower Mart has operated in the City of San Francisco since 1912. We were founded by groups of immigrant flower farmers to the Bay Area, Chinese, Italian and Japanese farmers of California cut flowers and plants. We have relocated our market four times over the years in SF, going from selling at the foot of Lotta's Fountain to our current location at 6<sup>th</sup> and Brannan Streets. These farmers even supported and worked their Japanese neighbors' farms during World War II, when Japanese Americans were relocated to internment camps. We have always stayed together in SF!

We are now at another transition in our life in the City, preparing to relocate to a temporary location at 2000 Marin Street, as our partner Kilroy Realty builds-out the new Flower Mart. We are eternally grateful for the support of both Supervisor Jane Kim, and Supervisor Aaron Peskin. These Supervisors worked tirelessly to assure that the temporary location of the SFFM will be at 2000 Marin Street and not at Piers 19 & 23 on the crowded, busy Embarcadero. This temporary site will assure the viability of our tenants during the buildout of the new Flower Mart at 6<sup>th</sup> & Brannan Streets.

Here is a snapshot of the SF Flower Mart. We are part of a \$26 billion US Industry; with retail sales in the US totaling \$7,500,000,000. This means we generate hundreds of millions of dollars annually in the City of San Francisco.

We house over 50 small businesses in the market (vendors), 26 of these vendors qualify as "Legacy Businesses" in SF. They are purveyors of cut flowers, potted plants, blooming plants and floral supply products. Products in our market at one time were only from the immediate Bay Area, now flowers come from all over the world. These products are delivered to our marketplace via the aid of the trucking and transportation industry. We are heavily reliant on semi-trucks and box trucks to receive and distribute our products.

In addition to showing our full support for the Plan and the Project, we want to bring attention to couple of very important issues as they relate to the viability of the wholesale flower market, parking and zoning requirements.



#### SAN FRANCISCO FLOWER MART

We employ over 350 blue-collar workers in the Flower Mart, and most of these workers drive their vehicles to work. They currently park on the surrounding streets and alley ways, with no cost to them. Our business depends on the use of personal vehicles -- vans, and box trucks. We are heavily reliant on transportation; public transportation is not an option for our vendors. In addition to the inaccessibility of public transit during our early morning hours, our vendors often arrive with trucks full of product. We operate during the hours of:

12 am to 3 pm, Monday, Wednesday and Friday
5 am to 3 pm, Tuesday, Thursday and Saturday
Our peak hours of operation run from 5-6 am to 12-1 pm Monday-Friday.

We have over 4,300 registered buyers ("Badgeholders"), most of which are small business owners, who operate in every surrounding county of the Bay Area, including SF. Our customers load their vehicles with the product they purchase at the SFFM and deliver the product back to their businesses via personal vehicles, small trucks, or vans. Currently, our parking lot holds 144 customer cars and trucks and is often double parked to accommodate demand. Our vendors park their box trucks on the streets surrounding the market.

In the New Flower Mart Project we have been promised 150 car spaces and 25 truck parking spaces within the parking garage dedicated to the SFFM -- there is no way we can operate with less than that. In addition to those spaces within the project, we will also need to use the parking and loading spaces proposed on the streets surrounding the market for the early morning and late night hours.

Another issue that has been brought to our attention is the zoning requirement for PDR use to have transparent windows and doors on 60% of the ground floor street frontage. Looking at the current design and customer flow, either the windows would look into the refrigeration units causing temperature variations along with sunlight which would damage the product. Our perishable products need regulated stable environments to maximize shelf life. The other option would have the windows opening into the back-of-house of the vendor's operation, resulting in a lack of privacy and security. This requirement would negatively affect the operations of our vendors in the market.

We urge you to approve the Central SoMa Plan, and the Flower Mart Project, which will allow our vendors to continue to grow and thrive for another 100 years in SF. Please also consider the exceptions for the Flower Mart Project related to the two issues described above.

Respectfully,

Jeanne Boes

General Manager, Chief Operations Officer

SAN FRANCISCO FLOWER MART LLC

#### Central SoMa Zoning Analysis - Suggested Planning Code Amendments

The table below identifies issues in the proposed Central SoMa Planning Code amendments ordinance (BOS File No. 180184) that are of particular concern to the proposed Flower Mart Project. Suggested revisions are indicated in red.

Topic	<b>Draft Planning</b>	Issue	Suggested Revision			
	Code Section:					
	SFFM Proposed Amendments not Addressed by Planning Commission					
Parking	Proposed § 329(e)(3)(B)	The proposed ordinance does not provide an exception from the parking standards for the Key Sites, even though those properties are required to provide large PDR spaces, the future tenants of which are likely to require large amounts of parking.  In particular, the success of the replacement Wholesale Flower Market will depend in large part on the provision of adequate parking (as required by KRC's agreement with the Wholesale Flower Market tenants) to accommodate a high volume of wholesale customers moving large amounts of goods. We propose the addition of an exception that would allow Key Sites to receive an exception to provide additional parking for wholesale /distribution uses.	Proposed § 329(e)(3)(B) should be amended to allow Key Sites to seek an exception from the maximum accessory parking requirements in order to provide sufficient parking for large scale wholesale and distribution uses.  (B) Exceptions the requirement that POPOS be open to the sky established in Section 138(d)(2)(B); or the commercial orientation of large sites established in Section 249.78(c)(6):, or the accessory parking maximums set forth in Section 151.1, such that the Key Site identified in Section 329(e)(2)(F) may provide accessory parking for Wholesale Sales and Distribution uses up to a rate of one car per each 750 square feet of Gross Floor Area.			
Transparent Fenestration of PDR	Proposed §§ 249.78(c)(1)(E) and 329(e)(3)(B)	The Proposed § 249.78(c)(1)(E) applies the transparency and fenestration requirements of existing Code Section 145.1 to PDR uses.  The types of uses that occupy PDR space often involve machinery, noise, and abnormal operating hours, and are not the type of uses enhanced by ground floor transparency—nor are they the kinds of uses for which ground floor windows would enhance the pedestrian environment.	Proposed § 329(e)(3)(B) should be amended to allow Key Sites to seek an exception from the requirement that PDR uses meet the transparency and fenestration requirements contained in § 249.78(c)(1)(E).  (B) Exceptions the requirement that POPOS be open to the sky established in Section 138(d)(2)(B); or the commercial orientation of large sites established in Section 249.78(c)(6): or the requirement that PDR uses meet the transparency and fenestration requirements established in Section 249.78(c)(1)(E).			

POPOS	Amended § 138; Proposed § 329(e)(3)(B)	Under proposed § 329(e)(3)(B), Key Sites may seek an exception from "the requirement that POPOS be open to the sky established in Section 138(d)(2)(B)." But it is § 138(d)(2)(E)(i) that requires at grade open space to be open to the sky.  Proposed § 138(d)(2)(B) requires that projects "on sites of 40,000 square feet or more and located south of Bryant Street shall provide the required open space outdoors and may not pay an in-lieu fee."	Proposed § 329(e)(3)(B) regarding open space exceptions that should be corrected as follows:  (B) Exceptions the requirement that POPOS be open to the sky established in Section 138(d)(2)(BE)(i); or the commercial orientation of large sites established in Section 249.78(c)(6).
POPOS & Open Space In-Lieu Fee	Amended § 426	As amended, § 426 states that an in-lieu fee is required for each square foot of POPOS and non-residential open space that is required but not provided.	Amended § 426 should be revised such that an in lieu fee would not be required where a project obtains an exception only from the qualitative standards of the POPOS requirements, but where the project provides the amount of POPOS mandated by the Code. We suggest the following amendment:  In the CMUO District, the usable open space requirement of Section 135.3 and the POPOS requirement of Section 138 may be satisfied through payment of a fee of \$890 for each square foot of required usable open space not provided. Payment of a fee shall not be required for any square footage of usable open space or POPOS that is provided in the amount required, but for which a variance or exception is granted for design standards otherwise applicable to such open space or POPOS.
Living and Solar Roofs	Proposed §§ 249.78(d)(3) and 329(e)(3)(B)	Proposed § 249.78(d)(3) requires that Central SoMa buildings that are 160-feet-tall or less provide at least 50% of the roof area as living roof and comply with Building Code Section 5.201.1.2, which sets forth the requirements for solar systems on non-residential buildings.	Proposed § 329(e)(3)(B) should allow for a Key Sites exception from the living roof and solar requirements as long as a comparable amount of required living roof and/or solar system area is provided elsewhere on the property.  (B) Exceptions the requirement that POPOS be open to the sky established in Section 138(d)(2)(B); or the commercial orientation of large sites established in Section 249.78(c)(6): or the living and solar roofs requirements established in Section 249.78(d)(3), so long as a comparable amount of required living and/or solar roof area is provided elsewhere on the property.

Tower Separation	Proposed §§ 132.4(d)(3) and 329(e)(3)(B)	Proposed § 329(e)(3)(B) states that Key Sites can seek an exception for the tower separation requirements in § 132.4, and Planning staff has advised that Key Sites are not required to meet the 4 criteria listed in proposed § 132.4(d)(3) in order to obtain this exception. However, this should be clarified in the Code language.	Proposed § 132.4(d)(3) should be amended to clarify that Key Sites can obtain an exception from the tower separation requirements without meeting the four criteria set forth in proposed § 132.4(d)(3)(B):  Through the procedures of Section 329, the Planning Commission may reduce the separation required under subsection (A) if it finds that a Tower project meets all of the following criteria. Key Sites, as identified in § 329(e)(2), are not required to comply with the following criteria in order to obtain a reduction of the Building Separation requirements set
			forth in subsection (A), as the Key Sites are eligible for a general exception from the Building Separation requirements pursuant to $\S$ 329(e)(3)(B).
Key Sites Exceptions, Generally	Proposed § 329(d)(12)	The proposed language eliminates the ability of Central SoMa SUD projects to seek the PUD exceptions under § 304, which are currently available to LPA projects pursuant to existing § 329(d)(12).  The Central SoMa Plan requires or encourages a mix of PDR, office, retail, and residential in a relatively dense environment, all while striving for	Revise amended § 329(d)(12) to allow Key Sites projects to seek PUD-type exceptions (as set forth in § 304) via an LPA:  Where not specified elsewhere in this <u>Ssubsection</u> (d), modification of other Code requirements <u>which that</u> could otherwise be modified as a Planned Unit Development (as set forth in Section 304), irrespective of the zoning district in which the property is located, <u>except that such modifications shall not be permitted for non-Key Sites projects in the Central SoMa Special Use District. Those projects on Key Sites, as</u>
		a dense, walkable, and transit-oriented neighborhood. Some measure of flexibility in applying prescriptive Code standards is necessary in order to facilitate building typologies and mixes of uses that are relatively novel.	identified in subsection (e) below, may obtain exceptions from those Code requirements that could be otherwise be modified as a Planned Unit Development.

# DEPARTMENT OF HOUSING AND COMMUNITY DEVELOPMENT DIVISION OF HOUSING POLICY DEVELOPMENT

2020 W. El Camino Avenue, Suite 500 Sacramento, CA 95833 (916) 263-2911 / FAX (916) 263-7453 www.hcd.ca.gov

July 6, 2018

San Francisco Board of Supervisors 1 Dr. Carlton B. Goodlett Place City Hall, Room 244 San Francisco, CA 94102-4689

RE: Housing Sustainability District Ordinance

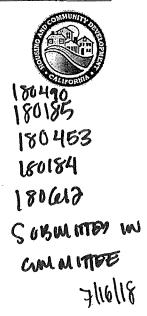
Dear Members of the Board of Supervisors:

Thank you for submitting the City and County of San Francisco's ("San Francisco") proposed ordinance establishing a housing sustainability district in central south of Market ("HSD-Central SOMA"). This letter serves as the preliminary determination by the Department of Housing and Community Development (HCD) required pursuant to Government Code (Gov. Code) section 66202.

HCD has preliminarily determined that the proposed HSD-Central SOMA ordinance addresses the requirements of housing sustainability districts, pursuant to Gov. Code, §§ 66200 through 66210. Please note that HCD's determination is only preliminary and may be subject to change for reasons including, but not limited to, the preparation of guidelines, new information in an adopted ordinance, certification of compliance, or other subsequent submittals (Gov. Code, § 66209). In addition, HCD has not conducted a full review of any design review standards for consistency with Gov. Code § 66207. Finally, please be aware that the Legislature has not appropriated funds for a zoning incentive payment and as a result, San Francisco is not entitled to a zoning incentive payment pursuant to Gov. Code, § 66202, subdivision (a)(2) or § 66204, subdivision (b) at this time.

Once the proposed HSD-Central SOMA ordinance takes effect, please submit an acknowledgement of such to HCD. Additionally, in the event the Legislature appropriates funds for zoning inventive payments, San Francisco should submit an application for a zoning incentive payment, including all of the information required by Gov. Code, §§ 66202, subdivisions (a) and (b), and 66204, subdivision (b).

HCD commends San Francisco for its leadership in advancing the state's housing goals, including with this implementation of AB 73 (Chiu) to streamline and incentivize housing production. Streamlining and production incentives such as housing sustainability districts are critical tools to increase housing supply and affordability, while conserving existing housing stock affordable to lower income households. HCD applauds San Francisco's long-standing commitment, innovation and success in promoting the development, conservation and preservation of affordable housing.



San Francisco Board of Supervisors Housing Sustainability District Ordinance Page 2

If HCD can provide any additional assistance, or if you or your staff have any questions, please contact Paul McDougall, Housing Policy Manager, at paul.mcdougall@hcd.ca.gov.

Sincerely,

Zachary Olmstead

Deputy Director



#### San Francisco | San Jose | Oakland

July 6, 2018

Land Use & Transportation Committee San Francisco Board of Supervisors City Hall, Room 244 1 Dr. Carlton B. Goodlett Place San Francisco, CA 94102

RE: July 9, 2018 Agenda Items Nos. 6, 7 & 8

Central SoMa Plan Amendments to the General Plan, Planning Code and Zoning Maps (Board File Nos. 180490, 180185, 180453)

Dear Supervisors Tang, Kim and Safaí:

Thank you for the opportunity to weigh in with SPUR's support for the Central SoMa Plan. SPUR is very pleased to see that the approval of the Central SoMa Plan and its implementing actions are finally before you. We urge you to approve this ambitious plan as quickly as possible. The city has been working with the community for several years to get this Plan completed, and it is time to get it across the finish line.

Why should the Central SoMa Plan be approved? What do we see are its merits?

1. Central SoMa is the right location for jobs: Central SoMa is an area that is key to San Francisco and to the region. It lies adjacent to the Financial District, an existing dense jobs center, and it holds the most links to regional transportation infrastructure. Downtown San Francisco is the area in the region with the lowest rate of driving to work and one of the few places within the region where people can and do commute by public transportation.

This is therefore the right place — from an environmental standpoint, a jobs agglomeration standpoint and others — for accommodating a significant amount of growth for both jobs and housing, but particularly for the 40,000 jobs this Plan contemplates.

2. The Central SoMa Plan helps to address the housing shortage and the affordability crisis: With recent amendments, this plan now accommodates 8,300 homes, which is an increase from what was originally planned. Additionally, the housing sustainability district, which uses David Chiu's AB 73 from last year, will help expedite the production of these units which have already been considered through this planning process.

We would also support future efforts to add housing in the Central SoMa Plan and elsewhere in San Francisco and the region without coming at the expense of jobs in regional-transit locations.

3. The Central SoMa Plan provides for unprecedented public benefits: The growth accommodated by this Plan is expected to one day fund up to \$2 billion in public benefits towards affordable housing, transportation, open space, sustainability and many other needs for the city and this neighborhood. These benefits will be transformative...once the Plan is approved and once that development moves forward. But we have been waiting for the plan's completion for long enough. In the meantime, the economy has been shifting, construction costs have been rising and the feasibility of development moving forward is now shakier than it was a few years ago.

In that spirit, now is better than later. Displacement of both residents and businesses from San Francisco is happening in part because there is more competition for homes and office space. Quote unquote "normal" office jobs for nonprofits, engineering and architecture firms and other businesses are being shifted to downtown Oakland in the best case, but also to more suburban locations or other regions, because of the increased cost to lease office space in San Francisco.

The Central SoMa Plan is a thoughtful and ambitious plan to improve the neighborhood for residents, workers and visitors. It will increase housing opportunities, provide significant affordability, expand green space, transform the experience of being on the street, maintain a vital mix of uses, allow a diverse mix of businesses to remain in San Francisco and more. SPUR urges you to support this Plan as quickly as possible in order to set in motion the processes that will bring these benefits to Central SoMa, San Francisco and the region.

Thank you for your consideration. Let me know if you have any questions.

Kristy Wang

Community Planning Policy Director

cc: SPUR Board of Directors

Mayor Mark Farrell and staff

Supervisor London Breed and staff

John Rahaim, Lisa Chen / Planning Department



T 510.836.4200 E 510.836.4205

410 12th Street, Suite 250 Oakland, Ca 94607 www.lozeaudrury.com richard@lozeaudrury.com

June 26, 2018

Via E-mail and First Class Mail

Board of Supervisors City and County of San Francisco 1 Dr. Carlton B. Goodlett Place City Hall, Room 244 San Francisco, CA 94102-4689 Board.of.Supervisors@sfgov.org

Re: Central SOMA Neighbors and SFBlu Objection to Designating the One Vassar Project as a Key Development Site in Central SOMA Plan

Dear Supervisors,

I am writing on behalf of the Central SoMa Neighbors ("CSN") and SFBlu to object to the proposal to designate the One Vassar Project, located at 400 2<sup>nd</sup> Street, as a "key development site" pursuant to the Central SOMA Plan. The purpose of designating key development sites in the Central SOMA Plan is to "maximize public benefits" at certain large underutilized lot areas within the Plan area and to "ensure that their development directly *delivers* critical public benefits." Central SOMA Plan and Implementation Strategy, Part II, Draft Key Development Site Guidelines, p. 170 (emphasis added). Key sites that are included in the final Central SOMA Plan would be subjected to a streamlined approval process in exchange for delivering critical public benefits. CSN and SFBlu oppose the inclusion of the One Vassar Project as a key development site in the Central SOMA Plan because rather than delivering public benefits, the One Vassar Project, as currently proposed, will adversely affect the 2<sup>nd</sup> and Harrison area.

First, CSN and SFBlu do not believe the potential public benefits cited in the Implementation Strategy are likely to come to fruition. No commitments have been forthcoming from the developer of the site. The excessive height limits proposed for this Project are not necessary to secure potential public benefits from this site. Indeed, CSN and SFBlu do not believe there is any public benefit in constructing a large hotel at this site. Numerous other hotel projects already are underway or will be spurred on by the Central SOMA Plan in other more appropriate locations. Accelerating the approval of this controversial Project will lessen the likelihood that public pressure would be brought to bear to ensure any heightened public benefits from the Project.

Second, rather than provide public benefits to the area around 2<sup>nd</sup> Street and Harrison Street, the One Vassar Project and its 4,000 plus commercial and residential occupants will

San Francisco Board of Supervisors June 26, 2018 Page 2 of 2

overwhelm the surrounding neighborhood and degrade the quality of life of existing residents. CSN and SFBlu are concerned that the number of occupants envisioned by this Project in this location is out of balance with the surrounding area. In order to restore consistency in this portion of the Central SOMA Plan, the One Vassar Project parcel should be limited to a maximum height of 130-feet. CSN and SFBlu believe that height limit would better balance the number of commuters and visitors accessing the Project, be more in keeping with adjacent projects, and ensure that the Project provides public benefits rather than disproportionately overwhelm public transit and the local neighborhood.

Third, it is CSN's and SFBlu's understanding that the One Vassar project does not intend to further a clear public benefit of ensuring good jobs in either the construction or operation of the Project. CSN and SFBlu are extremely concerned that identifying this site at this planning stage for special treatment as a key development site is premature. It is our understanding that the Planning Commission has endorsed the preparation of Community Good Jobs Employment Plans ("Good Jobs Plans") for any non-residential development over 25,000 square-feet. See, e.g. <a href="https://hoodline.com/2018/05/planning-commission-unanimously-approves-central-soma-plan">https://hoodline.com/2018/05/planning-commission-unanimously-approves-central-soma-plan</a>. These Good Job Plans would be subject to public review and comment prior to a project being considered for approval by the Planning Department. The Good Jobs Plan would provide details of a project's strategy for providing permanent jobs for SOMA residents paying good living wages and benefits. The plan would also explain how a project planned to engage with the local, concerned community and other civic and labor organizations. Prior to identifying this site as a key development site, the City should require the One Vassar Project to prepare a Good Jobs Plan in order to identify and lock in actual public benefits to the community of this oversized development proposal, not merely the potential for such benefits.

Given the current likelihood that the One Vassar Project, as currently designed and envisioned will more likely bestow significant burdens rather than benefits on this portion of Central SOMA, CSN and SFBlu respectfully request that the Board of Supervisors remove this site from the list of key development sites currently proposed in the Central SOMA Plan.

Sincerely,

Richard T. Drury

Lozeau Drury LLP

on behalf of Central SoMa Neighbors and SFBlu

RE: Land Use And Transportation Committee

File Nos. **180185** and **180490** 

CJ

I received a notice of public hearing from the Clerk of the Board of Supervisors. My name is spelled Paul Tieck, not Paul Tiger.

The area being discussed at the July 9 public hearing is within walking distance of the Caltrain station. This area should not have any height limit at all. Securing a permit to build any kind of structure should not take three years. This is more than twice the 16 months it took to build the Empire State Building. The hundreds of pages of obstruction for the sake of obstruction that is cluttering the planning code needs to be replaced with an easy – to – understand set of incentives and guidelines for getting quick approval of a development project.

The minimum requirements for securing a building permit should be proof of liability insurance,

an engineering plan for making sure that the foundation of the proposed new building will stay in one place

a way has been figured out to prevent damage to the foundations of neighboring structures during construction of the project,

having a licensed contractor lined up to carry out the proposed project, showing in writing that a plan for managing traffic around the construction site has been agreed upon.



If half or more of the area of a proposed new project is set aside for long – term residential use, it should get priority of review over other projects that will have less than half of the area set aside for residential use.


#### Any residential project that

meets the minimum requirements for a building permit as outlined above, is located within a third of a mile of a major transit hub { like Caltrain }, comes with a plan in writing to provide affordable replacement housing for any people currently living on the site,

and comes with a written agreement to set aside at least 15% of the new units as affordable to people within the surrounding neighborhood earning less than half of the median income for the area

should be given over - the - counter approval.

A residential unit that has someone living in it should be taxed at a lower rate than a vacant residential unit, or any space that is not used for residential purposes.



Stacking new housing units dozens of stories high results in much less community displacement. When a big highrise residential structure is completed, it will have hundreds of empty units in it. There will be empty housing units on the market. The new highrise will create **vacuum** in the housing market.

Paul Zioch 7/7/2013 [PG3]

#### BOARD of SUPERVISORS



City Hall

1 Dr. Carlton B. Goodlett Place, Room 244
San Francisco 94102-4689
Tel. No. 554-5184
Fax No. 554-5163
TDD/TTY No. 554-5227

# NOTICE OF PUBLIC HEARING BOARD OF SUPERVISORS OF THE CITY AND COUNTY OF SAN FRANCISCO LAND USE AND TRANSPORTATION COMMITTEE

NOTICE IS HEREBY GIVEN THAT the Land Use and Transportation Committee will hold a public hearing to consider the following proposals and said public hearing will be held as follows, at which time all interested parties may attend and be heard:

Date:

Monday, July 9, 2018

Time:

1:30 p.m.

Location:

Legislative Chamber, Room 250, located at City Hall 1 Dr. Carlton B. Goodlett Place, San Francisco, CA

Subjects:

File No. 180185. Ordinance amending the Zoning Map of the Planning Code to create the Central South of Market (SoMa) Special Use District and make other amendments to the Height and Bulk District Maps and Zoning Use District Maps consistent with the Central SoMa Area Plan, encompassing an area generally bounded on its western portion by Sixth Street, on its eastern portion by Second Street, on its northern portion by the border of the Downtown Plan Area (an irregular border that generally jogs along Folsom, Howard and Stevenson Streets), and on its southern portion by Townsend Street; affirming the Planning Department's determination under the California Environmental Quality Act; and making findings of consistency with the General Plan, and the eight priority policies of Planning Code, Section 101.1.

File No. 180490. Ordinance amending the General Plan by adding the Central South of Market (SoMa) Area Plan, generally bounded on its western portion by Sixth Street, on its eastern portion by Second Street, on its northern portion by the border of the Downtown Plan Area, and on its southern portion by Townsend Street; making conforming amendments to the Commerce and Industry Element, the Housing Element, the Urban Design Element, the Land Use Index, and the East SoMa and West SoMa Area Plans; and making environmental findings, including adopting a statement of overriding considerations, and findings of consistency with the General Plan, and the eight priority policies of Planning Code, Section 101.1.

Paul Tiger 370 Turk St. #159 San Francisco, CA 94102

> Land Use and Transportation Committee File Nos. 180185 and 180490 June 28, 2018 Page 2

In accordance with Administrative Code, Section 67.7-1, persons who are unable to attend the hearing on these matters may submit written comments to the City prior to the time the hearing begins. These comments will be made part of the official public record in these matters, and shall be brought to the attention of the members of the Committee. Written comments should be addressed to Angela Calvillo, Clerk of the Board, City Hall, 1 Dr. Carlton B. Goodlett Place, Room 244, San Francisco, CA 94102. Information relating to these matters are available in the Office of the Clerk of the Board. Agenda information relating to these matters will be available for public review on Friday, July 6, 2018.

Angela Calvillo, Clerk of the Board

DATED/PUBLISHED/MAILED/POSTED: June 28, 2018



1 510,836 4200 F 510,836,4203 410 12th Street, Suite 250 Oakland, Ca 94607

www.lozeaudrury.com richard-ğ lozeaudrury.com

June 26, 2018

Board of Supervisors City and County of San Francisco 1 Dr. Carlton B. Goodlett Place City Hall, Room 244 San Francisco, CA 94102-4689 Board.of.Supervisors@sfgov.org Via E-mail and First Class Mail

0 ARD OF SUPERSON
2010 JUN 28 PM 2: 58

Re: Central SOMA Neighbors and SFBlu Objection to Designating the One Vassar Project as a Key Development Site in Central SOMA Plan

Dear Supervisors,

I am writing on behalf of the Central SoMa Neighbors ("CSN") and SFBlu to object to the proposal to designate the One Vassar Project, located at 400 2<sup>nd</sup> Street, as a "key development site" pursuant to the Central SOMA Plan. The purpose of designating key development sites in the Central SOMA Plan is to "maximize public benefits" at certain large underutilized lot areas within the Plan area and to "ensure that their development directly *delivers* critical public benefits." Central SOMA Plan and Implementation Strategy, Part II, Draft Key Development Site Guidelines, p. 170 (emphasis added). Key sites that are included in the final Central SOMA Plan would be subjected to a streamlined approval process in exchange for delivering critical public benefits. CSN and SFBlu oppose the inclusion of the One Vassar Project as a key development site in the Central SOMA Plan because rather than delivering public benefits, the One Vassar Project, as currently proposed, will adversely affect the 2<sup>nd</sup> and Harrison area.

First, CSN and SFBlu do not believe the potential public benefits cited in the Implementation Strategy are likely to come to fruition. No commitments have been forthcoming from the developer of the site. The excessive height limits proposed for this Project are not necessary to secure potential public benefits from this site. Indeed, CSN and SFBlu do not believe there is any public benefit in constructing a large hotel at this site. Numerous other hotel projects already are underway or will be spurred on by the Central SOMA Plan in other more appropriate locations. Accelerating the approval of this controversial Project will lessen the likelihood that public pressure would be brought to bear to ensure any heightened public benefits from the Project.

Second, rather than provide public benefits to the area around 2<sup>nd</sup> Street and Harrison Street, the One Vassar Project and its 4,000 plus commercial and residential occupants will

San Francisco Board of Supervisors June 26, 2018 Page 2 of 2

overwhelm the surrounding neighborhood and degrade the quality of life of existing residents. CSN and SFBlu are concerned that the number of occupants envisioned by this Project in this location is out of balance with the surrounding area. In order to restore consistency in this portion of the Central SOMA Plan, the One Vassar Project parcel should be limited to a maximum height of 130-feet. CSN and SFBlu believe that height limit would better balance the number of commuters and visitors accessing the Project, be more in keeping with adjacent projects, and ensure that the Project provides public benefits rather than disproportionately overwhelm public transit and the local neighborhood.

Third, it is CSN's and SFBlu's understanding that the One Vassar project does not intend to further a clear public benefit of ensuring good jobs in either the construction or operation of the Project. CSN and SFBlu are extremely concerned that identifying this site at this planning stage for special treatment as a key development site is premature. It is our understanding that the Planning Commission has endorsed the preparation of Community Good Jobs Employment Plans ("Good Jobs Plans") for any non-residential development over 25,000 square-feet. See, e.g. <a href="https://hoodline.com/2018/05/planning-commission-unanimously-approves-central-soma-plan">https://hoodline.com/2018/05/planning-commission-unanimously-approves-central-soma-plan</a>. These Good Job Plans would be subject to public review and comment prior to a project being considered for approval by the Planning Department. The Good Jobs Plan would provide details of a project's strategy for providing permanent jobs for SOMA residents paying good living wages and benefits. The plan would also explain how a project planned to engage with the local, concerned community and other civic and labor organizations. Prior to identifying this site as a key development site, the City should require the One Vassar Project to prepare a Good Jobs Plan in order to identify and lock in actual public benefits to the community of this oversized development proposal, not merely the potential for such benefits.


Given the current likelihood that the One Vassar Project, as currently designed and envisioned will more likely bestow significant burdens rather than benefits on this portion of Central SOMA, CSN and SFBlu respectfully request that the Board of Supervisors remove this site from the list of key development sites currently proposed in the Central SOMA Plan.

Sincerely,

Richard T. Drury Lozeau Drury LLP

on behalf of Central SoMa Neighbors and SFBlu





60000

MEMORANDUM

Date:

July 2, 2018

To:

Supervisor Jane Kim

cc:

Barbara Lopez

Christine Linnenbach
Carlton Linnenbach

From:

Steven L. Vettel

Re:

Central SOMA Planning Code amendments

Subject:

Amendments relative to 636 Fourth Street

I understand that an issue has arisen as to whether certain amendments to Board File 180184 relative to the bulk and setback requirements for a proposed residential tower at 636 Fourth Street can be enacted by the Board of Supervisors without referral back to the Planning Commission. I am writing on behalf of the Linnenbach family, the sponsors of the 636 Fourth Street project (the "Project"), to explain why we do not believe there is a legal requirement for such a referral back in this case.

1. The proposed amendments were previously considered by the Planning Commission. Attached hereto is a summary of the several Planning Commission hearings during which the issue of the orientation of the proposed tower on the Project site, including its tower separation from 505 Brannan Street, were discussed during public testimony and in the Commissioners' deliberations. The attachment includes minute cites to the video recordings of the hearings. The precise amendments at issue, including tower separation, tower setback, tower size and tower length, were provided to the Planning Department on May 1, 2018, via my email to Steve Wertheim. We also presented the proposed amendments to the Planning Commission in writing and in my and Christine Linnenbach's oral testimony during its May 10, 2018, hearing. At that hearing, the Commissioners had 30 staff recommended amendments before them, as well as the amendments we proposed. Staff did not provide the Commissioners with an explanation of the vast majority of these staff amendments (unlike our testimony that directly explained the





Date: July 2, 2018

proposed amendments). Nonetheless, I understand the City Attorney has determined that all 30 of those amendments were adequately considered by the Commission on May 10. Given the perfunctory nature of the Commission's consideration of staff's amendments, we believe the Commission did consider our proposed amendments relative to 636 Fourth Street, likely believing they were included in the 30 staff recommendations and therefore did not warrant specific discussion. On several occasions the Commissioners directed staff to bring them amendments that would improve the Plan's jobs-housing balance, as these amendments do.

2. Even if not adequately considered by the Commission, the Board of Supervisors is authorized to make non-material modifications to Planning Code provisions without referral back to the Commission. Planning Code Section 302(d) provides: "In acting upon any proposed amendment to the text of the [Planning] Code, the Board of Supervisors may modify said amendment but shall not take final action upon any material modification that has not been approved or disapproved by the Planning Commission." The amendments proposed for the 636 Fourth Street Project are not "material modifications" of the Central SOMA Code amendments requiring referral back. The Central SOMA Code amendments legislation is 194 pages in length. The legislation will regulate land uses in a 17-block area and enable 33,000 new jobs and 8,300 dwelling units. In comparison, the 636 Fourth Street amendments concern the orientation and bulk of a single building. Should the amendments be enacted, the height of the Project would remain unchanged at 250 feet, and the dwelling unit count would potentially increase by only approximately 40 units (0.5% of the enabled 8,300 units). The floor plate of the tower would increase by 500 square feet, and the horizontal length of the tower would increase by 15 feet. These minor changes to the physical characteristics of a single building are not "material modifications" of the legislation requiring referral back.

For sake of analogy, the Planning Department has a rule of thumb that approved projects may increase in unit count by 5% without requiring referral back to the Planning Commission for a new hearing on the modified project. The 636 Fourth Street amendments would not come close to increasing the development density in the Central SOMA area by 5% or more.



MEMORANDUM Page 3 Date: July 2, 2018

Similarly, CEQA provides standards for when modifications to a project are material enough to require additional CEQA review. CEQA Guidelines Section 15162 states:

- (a) When an EIR has been certified or a negative declaration adopted for a project, no subsequent EIR shall be prepared for that project unless the lead agency determines, on the basis of substantial evidence in the light of the whole record, one or more of the following:
- (1) Substantial changes are proposed in the project which will require major revisions of the previous EIR or negative declaration due to the involvement of new significant environmental effects or a substantial increase in the severity of previously identified significant effects;
- (2) Substantial changes occur with respect to the circumstances under which the project is undertaken which will require major revisions of the previous EIR or negative declaration due to the involvement of new significant environmental effects or a substantial increase in the severity of previously identified significant effects; or
- (3) New information of substantial importance, which was not known and could not have been known with the exercise of reasonable diligence at the time the previous EIR was certified as complete or the negative declaration was adopted, shows any of the following:
- (A) The project will have one or more significant effects not discussed in the previous EIR or negative declaration;
- (B) Significant effects previously examined will be substantially more severe than shown in the previous EIR;
- (C) Mitigation measures or alternatives previously found not to be feasible would in fact be feasible and would substantially reduce one or more significant effects of the project, but the project proponents decline to adopt the mitigation measure or alternative; or
- (D) Mitigation measures or alternatives which are considerably different from those analyzed in the previous EIR would substantially reduce one or more significant effects on the environment, but the project proponents decline to adopt the mitigation measure or alternative.

The minor modifications to the Code represented by the proposed 636 Fourth Street amendments would not fall within any of these situations requiring further CEQA review.

# 636 Fourth Street Project: Planning Commission hearings during which tower separation, setbacks, tower size and horizontal dimensions were discussed

#### February 1, 2018 [tower separation and increasing size of 636 Fourth Street project]

http://sanfrancisco.granicus.com/MediaPlayer.php?view\_id=20&clip\_id=29695

- 2:00 Steve Vettel
- 2:17 Commissioners Melgar
- 2:23 Commissioner Richards
- 2:35 Director Rahaim
- 2:36 Commissioner Moore

#### March 15, 2018

In general public comment, Christine Linnenbach presented Steve Vettel's March 14, 2018 letter addressing tower separation, height and unit count at 636 Fourth Street to the Commissioners.

#### March 22, 2018 [tower separation and increasing size of 636 Fourth Street project]

http://sanfrancisco.granicus.com/MediaPlayer.php?view\_id=20&clip\_id=30100

- 2:09 Steve Vettel following up on letter dated March 14, 2018
- 2:15 Commissioner Moore

#### April 12, 2018 [tower separation]

http://sanfrancisco.granicus.com/MediaPlayer.php?view id=20&clip id=30263

- 1:22 Tara Sullivan/RJR (counsel for 505 Brannan)
- 1:38 Commissioner Richards
- 1:47 Commissioner Koppel
- 1:49 Commissioner Moore
- 1:50 Commissioner Richards

# May 10, 2018 [tower separation, setbacks from streets and property lines, tower size and tower horizontal dimension]

http://sanfrancisco.granicus.com/MediaPlayer.php?view id=20&clip id=30502

- 5:58 Steve Vettel introduces the code amendments referencing the reduced setbacks on 4th and Bluxome Streets, the tower resulting shift to the southeast, the proposed 13,000 sf tower floorplate with a longer horizontal dimension than previously proposed
- 6:42 Christine Linnenbach follows up on Steve's comments to provide the written proposed code amendments for 636 Fourth Street to the Commissioners

6:43:40 Christine hands the code amendments to Jonas Ionin, the Commission Secretary, and requests that the documents be put in the record and that Mr. Ionin give copies directly to the Commissioners and the Director. Mr. Ionin retrieved the code amendments from Christine and handed them directly to the Commissioners

The Commissioners did not directly address the amendments presented by Vettel and Linnenbach during their deliberations. But neither did the Commission discuss at the hearing the 30 other amendments proposed by Planning Department staff on pages 239 to 244 of the staff, including designating 505 Brannan as a key site:

http://commissions.sfplanning.org/cpcpackets/2011.1356EMTZU\_Central%20SoMa.pdf

30840\6761127.1

#### **BOARD of SUPERVISORS**



# City Hall 1 Dr. Carlton B. Goodlett Place, Room 244 San Francisco 94102-4689 Tel. No. 554-5184 Fax No. 554-5163 TDD/TTY No. 554-5227

# NOTICE OF PUBLIC HEARING BOARD OF SUPERVISORS OF THE CITY AND COUNTY OF SAN FRANCISCO LAND USE AND TRANSPORTATION COMMITTEE

NOTICE IS HEREBY GIVEN THAT the Land Use and Transportation Committee will hold a public hearing to consider the following proposals and said public hearing will be held as follows, at which time all interested parties may attend and be heard:

Date:

Monday, July 9, 2018

Time:

1:30 p.m.

Location:

Legislative Chamber, Room 250, located at City Hall 1 Dr. Carlton B. Goodlett Place, San Francisco, CA

Subjects:

File No. 180185. Ordinance amending the Zoning Map of the Planning Code to create the Central South of Market (SoMa) Special Use District and make other amendments to the Height and Bulk District Maps and Zoning Use District Maps consistent with the Central SoMa Area Plan, encompassing an area generally bounded on its western portion by Sixth Street, on its eastern portion by Second Street, on its northern portion by the border of the Downtown Plan Area (an irregular border that generally jogs along Folsom, Howard and Stevenson Streets), and on its southern portion by Townsend Street; affirming the Planning Department's determination under the California Environmental Quality Act; and making findings of consistency with the General Plan, and the eight priority policies of Planning Code, Section 101.1.

File No. 180490. Ordinance amending the General Plan by adding the Central South of Market (SoMa) Area Plan, generally bounded on its western portion by Sixth Street, on its eastern portion by Second Street, on its northern portion by the border of the Downtown Plan Area, and on its southern portion by Townsend Street; making conforming amendments to the Commerce and Industry Element, the Housing Element, the Urban Design Element, the Land Use Index, and the East SoMa and West SoMa Area Plans; and making environmental findings, including adopting a statement of overriding considerations, and findings of consistency with the General Plan, and the eight priority policies of Planning Code, Section 101.1.

Land Use and Transportation Committee File Nos. 180185 and 180490 June 28, 2018 Page 2

In accordance with Administrative Code, Section 67.7-1, persons who are unable to attend the hearing on these matters may submit written comments to the City prior to the time the hearing begins. These comments will be made part of the official public record in these matters, and shall be brought to the attention of the members of the Committee. Written comments should be addressed to Angela Calvillo, Clerk of the Board, City Hall, 1 Dr. Carlton B. Goodlett Place, Room 244, San Francisco, CA 94102. Information relating to these matters are available in the Office of the Clerk of the Board. Agenda information relating to these matters will be available for public review on Friday, July 6, 2018.

Angela Calvillo, Clerk of the Board

DATED/PUBLISHED/MAILED/POSTED: June 28, 2018

#### **BOARD of SUPERVISORS**



City Hall
1 Dr. Carlton B. Goodlett Place, Room 244
San Francisco 94102-4689
Tel. No. 554-5184
Fax No. 554-5163
TDD/TTY No. 554-5227

#### **PROOF OF MAILING**

Legislative File No.	180185 and 180490			
Description of Items: Planning Code, Zoning Map - Central South of Market Special Use District and General Plan Amendments - Central South of Market Area Plan - 227 Notices Mailed				
I, <u>Jocelyn Wong</u> , an employee of the City and County of San Francisco, mailed the above described document(s) by depositing the sealed items with the United States Postal Service (USPS) with the postage fully prepaid as follows:				
Date:	June 29, 2018			
Time:	11:03 am			
USPS Location:	Repro Pick-up Box in the Clerk of the Board's Office (Rm 244)			
Mailbox/Mailslot Pick-Up Times (if applicable): N/A				
Signature:				

Instructions: Upon completion, original must be filed in the above referenced file.

#### Somera, Alisa (BOS)

From:

melinda\_vazquez@dailyjournal.com

Sent:

Wednesday, June 27, 2018 11:15 AM

To:

Somera, Alisa (BOS)

Subject:

Confirmation of Order 3148963 for AS - 07.09.18 Land Use - 180490 & 180185 Central

SoMa Plan & SUD

#### Dear Customer:

The order listed below has been received and processed. If you have any questions regarding this order, please contact your ad coordinator or the phone number listed below.

Customer Account Number: 120503

Type of Notice

: GPN - GOVT PUBLIC NOTICE

Ad Description

: AS - 07.09.18 Land Use - 180490 & 180185 Central SoMa Plan & SUD

Our Order Number

: 3148963

Newspaper

: SAN FRANCISCO EXAMINER 10%

Publication Date(s)

: 06/28/2018

Thank you.

MELINDA VAZQUEZ
DAILY JOURNAL CORPORATION
CALIFORNIA NEWSPAPER SERVICE BUREAU
Phone: (800) 788 7840 / (213)229-5300

Fax: (800) 540 4089 / (213)229-5481

# CALIFORNIA NEWSPAPER SERVICE BUREAU DAILY JOURNAL CORPORATION

Mailing Address: 915 E FIRST ST, LOS ANGELES, CA 90012 Telephone (800) 788-7840 / Fax (800) 464-2839 Visit us @ www.LegalAdstore.com

ALISA SOMERA CCSF BD OF SUPERVISORS (OFFICIAL NOTICES) 1 DR CARLTON B GOODLETT PL #244 SAN FRANCISCO, CA 94102

#### COPY OF NOTICE

Notice Type:

**GPN GOVT PUBLIC NOTICE** 

Ad Description

AS - 07.09.18 Land Use - 180490 & 180185 Central

SoMa Plan & SUD

To the right is a copy of the notice you sent to us for publication in the SAN FRANCISCO EXAMINER. Thank you for using our newspaper. Please read this notice carefully and call us with ny corrections. The Proof of Publication will be filed with the County Clerk, if required, and mailed to you after the last date below. Publication date(s) for this notice is (are):

06/28/2018

The charge(s) for this order is as follows. An invoice will be sent after the last date of publication. If you prepaid this order in full, you will not receive an invoice.

EXM# 3148963

NOTICE OF PUBLIC HEARING
BOARD OF SUPERVISORS
OF THE CITY AND
COUNTY OF SAN FRANCISCO
LAND USE AND TRANSPORTATION COMMITTEE
MONDAY, JULY 9 2018 1:30 PM
CITY HALL, CHAMBER
ROOM, ROOM 250
1 DR. CARLTON B.
GODLETT PLACE, SAN
FRANCISCO, CA
NOTICE IS HEREBY GIVEN
THAT the Land Use and
Transportation Committee
will hold a public hearing to
consider the following
proposals and said public
hearing will be held as
follows, at which time all
interested parties may attend
and be heard: File No.
180490. Ordinance amending the General Plan by
adding the Central South
of Market (SoMa) Area
Plan, generally bounded on
its western portion by Sixth
Street, on its eastern portion
by Second Street, on its
northern portion by the
border of the Downtown Plan
Area, and on its southern
portion by Townsend Street;
making conforming amendments to the Commerce and
Industry Element, the Land
Use Index, and the East
SoMa and West SoMa Area
Plans; and making environmental findings, including
adopting a statement of
overriding considerations,
and findings of consistency
with the General Plan, and
the eight priority policies of
Planning Code, Section
101.1. File No. 180185.
Ordinance amending the
Zoning Map of the
Planning Code to create
the Central South of
Market (SoMa) Special Use
District and make other
amendments to the Height
and Bulk District Maps
consistent with the Central
SoMa Area Plan, encomassing an area generally
bounded on its western
portion by Sixth Street, on its
eastern portion by Second
Street, on its northern portion
by the border of the
Downtown Plan Area (an
irregular border that
generally jogs along Folson,
Howard and Stevenson
Streets), and on its southern
portion by Townsond Street;
howard and Stevenson
Streets), and on its southern
portion by Townsond Street
howard and Stevenson
Streets), and on its southern
portion by Stxth Street, on its
eastern portion by Second
Street, on its northern portion
by the border of the
Downtown Plan Area (an
irregular border that
generally jogs along Folson,
Streets), an Streets), and on its southern portion by Townsend Street; affirming the Planning Department's determination under the California Environmental Quality Act; and making findings

consistency with the General Plan, and the eight priority policies of Planning Code, Section 101.1 In accordance with Administrative Code, Section 67.7-1, persons who are unable to attend the hearing on these matters may submit written comments to the City prior to the time the hearing begins. These comments will be made part of the official public record in these matters, and shall be brought to the attention of the members of the Committee. matters, and shall be brought to the attention of the members of the Committee. Written comments should be addressed to Angela Calvillo, Clerk of the Board, City Hall, 1 Dr. Carlton B. Goodlett Place, Room 244, San Francisco, CA 94102. Information relating to this matter is available in the Office of the Clerk of the Board. Agenda information relating to this matter will be available for public review on Friday, July 6, 2018. - Angela Calvillo, Clerk of the Board.



#### SAN FRANCISCO EXAMINER

835 MARKET ST, SAN FRANCISCO, CA 94103 Telephone (415) 314-1835 / Fax (510) 743-4178

ALISA SOMERA CCSF BD OF SUPERVISORS (OFFICIAL NOTICES) 1 DR CARLTON B GOODLETT PL #244 SAN FRANCISCO, CA - 94102

#### PROOF OF PUBLICATION

(2015.5 C.C.P.)

State of California County of SAN FRANCISCO

Notice Type: GPN - GOVT PUBLIC NOTICE

Ad Description:

AS - 07.09.18 Land Use - 180490 & 180185 Central SoMa

I am a citizen of the United States and a resident of the State of California; I am over the age of eighteen years, and not a party to or interested in the above entitled matter. I am the principal clerk of the printer and publisher of the SAN FRANCISCO EXAMINER, a newspaper published in the English language in the city of SAN FRANCISCO, county of SAN FRANCISCO, and adjudged a newspaper of general circulation as defined by the laws of the State of California by the Superior Court of the County of SAN FRANCISCO, State of California, under date 10/18/1951, Case No. 410667. That the notice, of which the annexed is a printed copy, has been published in each regular and entire issue of said newspaper and not in any supplement thereof on the following

06/28/2018

Executed on: 06/28/2018 At Los Angeles, California

I certify (or declare) under penalty of perjury that the foregoing is true and correct.

EXM#: 3148963

NOTICE OF PUBLIC HEARING BOARD OF SUPERVISORS OF THE CITY AND COUNTY OF SAN FRAN-CISCO

OF THE CITY AND
COUNTY OF SAN FRANCISCO
LAND USE AND TRANSPORTATION COMMITTEE
MONDAY, JULY 9 2018 1:30 PM
CITY HALL, CHAMBER
ROOM, ROOM 250
1 DR. CARLTON B.
GODLETT PLACE, SAN
FRANCISCO, CA
NOTICE IS HEREBY GIVEN
THAT the Land Use and
Transportation Committee
will hold a public hearing to
consider the following
proposals and said public
hearing will be held as
follows, at which time all
interested parties may attend
and be heard: File No.
180490. Ordinance amending the General Plan by
adding the Central South
of Market (SoMa) Area
Plan, generally bounded on
its western portion by
Street, on its
ordinance on the search portion
by Second Street, on its
ordinance on the search portion
by Second Street, on its
ordinance on the search portion
by Second Street, on its
ordinance on the search portion
by Second Street, on its
ordinance on the search portion
by Townsend Street;
making conforming amendments to the Commerce and
Industry Element, the Land
Use Index, and the East
SoMa and West SoMa Area
Plans; and making environmental indings, including Downtown Plain over that generally jogs along Folsom, Howard and Stevenson Streets, and on its southern portion by Townsend Street, affirming the Planning Department's determination under the California Environmental Quality Act; and making findings of

consistency with the General Plan, and the eight priority policies of Planning Code, Section 101.1 In accordance policies of Planning Code, Section 101.1 In accordance with Administrative Code, Section 67.7-1, persons who are unable to attend the hearing on these matters may submit written comments to the City prior to the time the hearing begins. These comments will be made part of the official public record in these matters, and shall be brought to the attention of the members of the Committee. Written comments should be addressed to Angela Calvillo, Clerk of the Board, City Hall, 1 Dr. Cartton B. Goodlett Place, Room 244, San Francisco, CA 94102. Information relating to this matter is available in the Office of the Clerk of the Board, Agenda information relating to this matter will be available for public review on Friday, July 6, 2018. - Angela Calvillo, Clerk of the Board May 14, 2018

Ms. Angela Calvillo, Clerk Honorable Mayor Farrell Honorable Supervisor Kim Board of Supervisors City and County of San Francisco City Hall, Room 244 1 Dr. Carlton B. Goodlett Place San Francisco, CA 94102 1650 Mission St. Suite 400 San Francisco, CA 94103-2479

Reception: 415.558.6378

Fax: 415.558,6409

Planning Information: 415.558.6377

Re:

Transmittal of Planning Department Case Number 2011.1356EMTZU: CEQA Findings, Central SoMa Amendments to the General Plan, Planning Code, Administrative Code, and Zoning Maps, and Implementation Program

BOS File No: \_\_\_\_\_ (pending)

Planning Commission Recommendation: Approval with modifications

Dear Ms. Calvillo, Mayor Farrell, and Supervisor Kim,

On May 10, 2018 the San Francisco Planning Commission (hereinafter "Commission") conducted a duly noticed public hearing at a regularly scheduled meeting to consider the General Plan Amendment, Planning Code and Administrative Code Amendment, Zoning Map Amendment, and Implementation Program related to the Central SoMa Plan Area. At the hearing, the Commission voted to approve and/or recommend <u>approval with modifications</u> to the various ordinances.

Also at the May 10 hearing, the Commission heard the proposed CEQA Findings, setting forth the basis for approving the Central SoMa Plan and its implementing actions, and the economic, social and other policy considerations, which support the rejection of alternatives in the EIR, which were not incorporated into the project. The Findings also provide for adoption by the Planning Commission all of the mitigation measures in the EIR. The Findings also identify the significant adverse environmental impacts of the project that have not been mitigated to a level of insignificance by adoption of mitigation measures, and contain a Statement of Overriding Considerations, setting forth the specific reasons in support of the approval of the implementing actions and the rejection of alternatives not incorporated into the project.

At the May 10 hearing, the Commission voted to recommend <u>adoption</u> of the proposed CEQA Findings.

Please find attached documents relating to the Commission's actions. The redlined version of the General Plan Amendment, along with two photo copies will be delivered to the Clerk of the Board

following this transmittal. If you have any questions or require further information please do not hesitate to contact me.

Sincerely,

Steve Wertheim Principal Planner

cc:

Andres Power, Senior Advisor, Mayor's Office, Barbara Lopez, Aide to Supervisor Kim Moses Corrette, Aide to Supervisor Kim Vicky Wong, Deputy City Attorney Peter Miljanich, Deputy City Attorney

#### Attachments (one copy of the following):

- Planning Commission Motion No. M-20182 (Case No. 2011.1356E CEQA Findings)
- Planning Commission Resolution No. R-20183 (Case No. 2011,1356E CEQA Findings)
- Planning Commission Resolution No. R-20184 (Case No. 2011.1356M General Plan Amendments)
- Planning Commission Resolution No. R-20185 (Case No. 2011.1356T Planning Code and Administrative Code Amendments)
- Planning Commission Resolution No. R-20186 (Case No. 2011.1356Z Zoning Map Amendments)
- Planning Commission Resolution No. R-20187 (Case No. 2011.1356U Implementation Program)
- Planning Commission Executive Summary for Case No. Case No. 2011.1356EMTZU
- Planning Commission Case Report for Case No. Case No. 2011.1356E
- Planning Commission Case Report for Case No. Case No. 2011.1356M
- Planning Commission Case Report for Case No. Case No. 2011.1356T
- Planning Commission Case Report for Case No. Case No. 2011.1356Z
- Planning Commission Case Report for Case No. Case No. 2011.1356U

# Planning Commission Resolution No. 20183

**HEARING DATE MAY 10, 2018** 

Project Name:

Central SoMa Plan - CEQA Findings

Record No.:

2011.1356EMTZU

Staff Contact:

Steve Wertheim, Principal Planner, Citywide Planning

(415) 558-6612; steve.wertheim@sfgov.org

1650 Mission St. Suite 400 San Francisco, CA 94103-2479

Reception: 415.558.6378

Fax:

415.558.6409

Planning Information: 415.558.6377

ADOPTING ENVIRONMENTAL FINDINGS PURSUANT TO THE CALIFORNIA ENVIRONMENTAL QUALITY ACT, INCLUDING FINDINGS OF FACT, FINDINGS REGARDING SIGNIFICANT IMPACTS AND SIGNIFICANT AND UNAVOIDABLE IMPACTS, EVALUATION OF MITIGATION MEASURES AND ALTERNATIVES, AND A STATEMENT OF OVERRIDING CONSIDERATIONS RELATED TO APPROVALS FOR THE CENTRAL SOUTH OF MARKET AREA PLAN ("CENTRAL SOMA PLAN").

#### **PREAMBLE**

The San Francisco Planning Department, the Lead Agency responsible for the implementation of the California Environmental Quality Act ("CEQA"), has undertaken a planning and environmental review process for the proposed Central SoMa Plan and related approval actions ("Project") and provided appropriate public hearings before the Planning Commission.

The desire for a Central SoMa Plan began during the Eastern Neighborhoods planning process. In 2008 the City adopted the Eastern Neighborhoods Plan, including new land use controls and proposed community improvements for the eastern part of the South of Market neighborhood (SoMa), as well as the Central Waterfront, Mission, and Showplace Square/Potrero Hill neighborhoods. At that time, the City determined that the development potential of the industrially zoned part of East SoMa, coupled with the improved transit to be provided by the Central Subway, necessitated a subsequent, focused planning process that took into account the city's growth needs and City and regional environmental goals. The Central SoMa Plan is the result of that subsequent process.

The Western SoMa Area Plan, adopted in 2013, also explicitly recognized the need to increase development capacity near transit in Objective 1.5, which states that the City should "Support continued evaluation of land uses near major transit infrastructure in recognition of citywide and regional sustainable growth needs." The explanatory text in Objective 1.5 concludes that "The City must continue evaluating how it can best meet citywide and regional objectives to direct growth to transit-oriented locations and whether current controls are meeting identified needs."

The Objective's implementing Policy 1.5.1 states that the City should "Continue to explore and re-examine land use controls east of 6th Street, including as part of any future evaluation along the 4th Street corridor." The Central SoMa Plan is intended to fulfill the Western SoMa Plan's Objective 1.5 and Policy 1.5.1.

The process of creating the Central SoMa Plan began in 2011. Throughout the process, the Central SoMa Plan has been developed based on robust public input, including ten public open houses; ten public hearings at the Planning Commission; two public hearings at the Board of Supervisor's Land Use & Transportation Committee; additional hearings at the Historic Preservation Commission, Arts Commission, and Youth Commission; a "technical advisory committee" consisting of multiple City and regional agencies; a "storefront charrette" (during which the Planning Department set up shop in a retail space in the neighborhood to solicit community input on the formulation of the plan); two walking tours, led by community members; two community surveys; an online discussion board; meetings with over 30 neighborhoods groups and other community stakeholders; and thousands of individual meetings, phone calls, and emails with stakeholders.

The Central SoMa Plan Area runs from 2nd Street to 6th Street, Market Street to Townsend Street, exclusive of those areas that are part of the Downtown Plan that comprise much of the area north of Folsom Street. The vision of the Central SoMa Plan is to create a sustainable neighborhood by 2040, where the needs of the present are met without compromising the ability of future generations to meet their own needs. The Central SoMa Plan seeks to achieve sustainability in each of its aspects – social, economic, and environmental. The Plan's philosophy is to keep what is already successful about the neighborhood, and improve what is not. Utilizing the Plan's philosophy to achieve the Plan's vision will require implementing the following three strategies:

- Accommodate growth;
- Provide public benefits; and
- Respect and enhance neighborhood character.

Implementing the Plan's strategies will require addressing all the facets of a sustainable neighborhood. To do so, the Plan seeks to achieve eight Goals:

- 1. Accommodate a Substantial Amount of Jobs and Housing
- 2. Maintain the Diversity of Residents
- 3. Facilitate an Economically Diversified and Lively Jobs Center
- 4. Provide Safe and Convenient Transportation that Prioritizes Walking, Bicycling, and
- 5. Offer an Abundance of Parks and Recreational Opportunities
- 6. Create an Environmentally Sustainable and Resilient Neighborhood
- 7. Preserve and Celebrate the Neighborhood's Cultural Heritage
- 8. Ensure that New Buildings Enhance the Character of the Neighborhood and the City.

The Plan would implement its vision, philosophy, and goals by:

- Accommodating development capacity for up to 33,000 jobs and 8,300 housing units by removing much of the area's industrially-protective zoning and increasing height limits on many of the area's parcels;
- Maintaining the diversity of residents by requiring that over 33% of new housing units
  are affordable to low- and moderate-income households and requiring that these new
  units are built in SoMa;
- Facilitating an economically diversified and lively jobs center by requiring most large sites to be jobs-oriented, by requiring production, distribution, and repair uses in many projects, and by allowing retail, hotels, and entertainment uses in much of the Plan Area;
- Providing safe and convenient transportation by funding capital projects that would improve conditions for people walking, bicycling, and taking transit;
- Offering an abundance of parks and recreational opportunities by funding the construction and improvement of parks and recreation centers in the area and requiring large non-residential projects to provide publicly-accessible open space;
- Creating an environmentally sustainable and resilient neighborhood by requiring green roofs and use of non-greenhouse gas energy sources, while funding projects to improve air quality, provide biodiversity, and help manage stormwater;
- Preserving and celebrating the neighborhood's cultural heritage by helping fund the rehabilitation and maintenance of historic buildings and funding social programs for the neighborhood's existing residents and organizations; and
- Ensuring that new buildings enhance the character of the neighborhood and the city by implementing design controls that would generally help protect the neighborhood's mid-rise character and street fabric, create a strong street wall, and facilitate innovative yet contextual architecture.

These core policies and supporting discussion have been incorporated into the Central SoMa Plan, which is proposed to be added as an Area Plan in the General Plan. The Central SoMa Plan and conforming amendments to the General Plan, together with proposed Planning Code, Administrative Code, and Zoning Map Amendments and an Implementation Document, provide a comprehensive set of policies and implementation programming to realize the vision of the Plan. The Implementation Document describes how the Plan's policies will be implemented, outlines public improvements, funding mechanisms, and interagency coordination that the City must pursue to implement the Plan, and provides controls for key development sites and key streets and design guidance for new development.

Since the Central SoMa Plan process began in 2011, the Planning Department has undertaken the environmental review process required by CEQA. Pursuant to and in accordance with the requirements of Section 21083.9 of the Public Resources Code and Section 15082 of the CEQA Guidelines, the Department, as lead agency, published and circulated a Notice of Preparation ("NOP") on April 24, 2013, which notice solicited comments regarding the scope of the environmental impact report ("EIR") for the proposed project. The NOP and its 30-day public review comment period were advertised in a newspaper of general circulation in San Francisco and mailed to governmental agencies, organizations and persons interested in the potential

impacts of the proposed project. The Department held a public scoping meeting on May 15, 2013 at The Mendelson House, located at 737 Folsom Street, San Francisco, CA 94107.

During the approximately 30-day public scoping period that ended on May 24, 2013, the Department accepted comments from agencies and interested parties that identified environmental issues that should be addressed in the EIR. Comments received during the scoping process were considered in preparation of the Draft EIR.

Pursuant to Section 15063 of the CEQA Guidelines, the Department published an Initial Study on February 12, 2014 in order to focus the scope of the EIR. The Department made the Initial Study available for a 30-day public review period beginning on February 12, 2014 and ending on March 14, 2014. The Department considered the comments received on the Initial Study when preparing the Draft EIR.

The Department prepared the Draft EIR, which describes the Draft EIR Project and the environmental setting, analyzes potential impacts, identifies mitigation measures for impacts found to be significant or potentially significant, and evaluates alternatives to the Draft EIR Project. The Draft EIR assesses the potential construction and operational impacts of the Draft EIR Project on the environment, and the potential cumulative impacts associated with the Draft EIR Project in combination with other past, present, and future actions with potential for impacts on the same resources. The analysis of potential environmental impacts in the Draft EIR utilizes significance criteria that are based on the guidance prepared by Department's Environmental Planning Division regarding the environmental effects to be considered significant. The Environmental Planning Division's guidance is, in turn, based on CEQA Guidelines Appendix G, with some modifications.

The Department published a Draft EIR on December 14, 2016, and circulated the Draft EIR to local, state, and federal agencies and to interested organizations and individuals for public review. On December 14, 2016, the Department also distributed notices of availability of the Draft EIR; published notification of its availability in a newspaper of general circulation in San Francisco; posted the notice of availability at the San Francisco County Clerk's office; and posted notices at locations within the project area. The Commission held a public hearing on January 26, 2017, to solicit testimony on the Draft EIR during the public review period. A court reporter, present at the public hearing, transcribed the oral comments verbatim, and prepared written transcripts. The Department also received written comments on the Draft EIR, which were sent through mail, fax, hand delivery, or email. The Department accepted public comment on the Draft EIR until February 13, 2017.

The Department then prepared the Comments and Responses to Comments on Draft EIR document ("RTC"). The RTC document was published on March 28, 2018, and includes copies of all of the comments received on the Draft EIR and written responses to each comment. In addition to describing and analyzing the physical, environmental impacts of the revisions to the Project, the RTC document provided additional, updated information, clarification, and modifications on issues raised by commenters, as well as Planning Department staff-initiated text changes to the Draft EIR.

The Final Environmental Impact Report ("Final EIR"), which includes the Draft EIR, the RTC document, the errata dated May 3, 2018, the Appendices to the Draft EIR and RTC document, and all of the supporting information, has been reviewed and considered. The RTC documents and appendices and all supporting information do not add significant new information to the Draft EIR that would individually or collectively constitute significant new information within the meaning of Public Resources Code Section 21092.1 or CEQA Guidelines Section 15088.5 so as to require recirculation of the Final EIR (or any portion thereof) under CEQA. The RTC documents and appendices and all supporting information contain no information revealing (1) any new significant environmental impact that would result from the Project or from a new mitigation measure proposed to be implemented, (2) any substantial increase in the severity of a previously identified environmental impact, (3) any feasible project alternative or mitigation measure considerably different from others previously analyzed that would clearly lessen the environmental impacts of the Project, but that was rejected by the project sponsor, or (4) that the Draft EIR was so fundamentally and basically inadequate and conclusory in nature that meaningful public review and comment were precluded.

On May 10, 2018, by Motion No. 20182, the Commission reviewed and considered the Final EIR for the Project and found the contents of said report and the procedures through which the Final EIR was prepared, publicized, and reviewed complied with CEQA, the CEQA Guidelines, and Chapter 31 of the San Francisco Administrative Code.

On May 10, 2018, by Motion No. 20182, the Commission found that the Final EIR was adequate, accurate, and objective, that it reflected the independent analysis and judgment of the Department and the Planning Commission, and that the summary of comments and responses contained no significant revisions to the Draft EIR, and certified the completion of the Final EIR for the Project in compliance with CEQA, the CEQA Guidelines, and Chapter 31.

The Planning Department prepared proposed Findings, as required by CEQA, regarding the alternatives, mitigation measures, and significant impacts analyzed in the Final EIR, and overriding considerations for approving the Project and a proposed mitigation monitoring and reporting program ("MMRP"), attached as Exhibit B, which material was made available to the public and this Planning Commission for the Planning Commission's review, consideration, and actions.

The Commission, in certifying the Final EIR, found that the Project described in the Final EIR:

- A. Will result in the following significant and unavoidable project-specific environmental impacts, which cannot be mitigated to a level of insignificance:
  - a. Central SoMa Plan development, including proposed open space improvements and street network changes, would conflict with an applicable land use plan, policy, or regulation of an agency with jurisdiction over the project adopted for the purpose of avoiding or mitigating and environmental effect. Specifically, the Plan could result in traffic noise along Howard Street (under the two-way option

for Howard and Folsom streets) that exceeds the noise standards in the General Plan's Environmental Protection Element.

- b. Central SoMa Plan development would result in the demolition or substantial alteration of individually identified historic architectural resources and/or contributors to a historic district or conservation district located in the Plan area, including as-yet unidentified resources, a substantial adverse change in the significance of a historical resource as defined in CEQA Guidelines section 15064.5.
- c. Central SoMa Plan development, including the proposed open space improvements and street network changes, would result in a substantial increase in transmit demand that would not be accommodated by local transit capacity, and would cause a substantial increase in delays resulting in adverse impacts on local and regional transit routes.
- d. Central SoMa Plan development, including the proposed open space improvements and street network changes, would result in crosswalk overcrowding at the following intersections:
  - i. Third/Mission
  - ii. Fourth/Mission
  - iii. Fourth/Townsend
- e. Central SoMa Plan development would result in an increased demand for onstreet commercial and passenger loading and a reduction in on-street loading supply such that the loading demand during the peak hour of loading activities would not be accommodated within on-street loading supply, would impact existing passenger loading/unloading zones, and may create hazardous conditions or significant delay that may affect transit, other vehicles, bicycles, or pedestrians.
- f. Construction activities associated with Central SoMa Plan development, including the proposed open space improvements and street network changes, would result in substantial interference with pedestrian, bicycle, or vehicle circulation and accessibility to adjoining areas, and would result in potentially hazardous conditions.
- g. Central SoMa Plan development, including the proposed street network changes, would generate noise that would result in exposure of persons to noise levels in excess of standards in the San Francisco General Plan or Noise Ordinance (Article 29 of the Police Code), and would result in a substantial permanent increase in ambient noise above existing levels.

- h. Central SoMa Plan development, including the proposed street network changes and open space improvements, would result in construction activities in the Plan Area that could expose persons to substantial temporary or periodic increase in noise levels substantially in excess of ambient levels.
- i. The operation of subsequent individual development projects in the Central SoMa Plan Area and the proposed street network changes (but not the proposed open space improvements) would violate an air quality standard, contribute to an existing or projected air quality violation, and/or result in a cumulatively considerable net increase of criteria pollutants for which the project region is in nonattainment under an applicable federal or state ambient air quality standard.
- j. Central SoMa Plan development, including the proposed street network changes, would result in operational emissions of fine particulate matter (PM2.5) and toxic air contaminants that would result in exposure of sensitive receptors to substantial pollutant concentrations.
- k. Subsequent future development under the Plan could alter wind in a manner that substantially affects public areas.
- B. Will contribute considerably to the following cumulative environmental impacts, which cannot be mitigated to a level of insignificance:
  - a. Central SoMa Plan development, including the proposed open space improvements and street network changes, would contribute considerably to a significant cumulative land use impact. Specifically, one-way and two-way options for Folsom and Howard Streets could make a considerable contribution to cumulative traffic noise levels, which would exceed the noise standards in the General Plan's Environmental Protection Element.
  - b. Central SoMa Plan development would contribute considerably to significant cumulative historical resources impacts because the Plan could result in demolition and/or alteration of historical resources.
  - c. Central SoMa Plan development, including the proposed open space improvements and street network changes, would contribute considerably to significant cumulative transit impacts on local and regional transit providers.
  - d. Central SoMa Plan development, including the proposed open space improvements and street network changes, would contribute considerably to significant cumulative pedestrian impacts.
  - e. Central SoMa Plan development, including the proposed open space improvements and street network changes, would contribute considerably to significant cumulative loading impacts.

- f. Central SoMa development, including the proposed street network changes and open space improvements, would result in cumulative noise impacts.
- g. Central SoMa development, including the proposed street network changes, but not open space improvements, would contribute considerably to criteria air pollutant impacts under cumulative 2040 conditions.
- h. Central SoMa Plan development, including the proposed street network changes but not open space improvements, would result in exposure of sensitive receptors to substantial levels of fine particulate matter (PM2.5) and toxic air contaminants under 2040 cumulative conditions.

The Planning Commission Secretary is the custodian of records for the Planning Department materials, located in the File for Case No. 2011.1356EMTZU, at 1650 Mission Street, Fourth Floor, San Francisco, California, 94103.

On May 10, 2018, the Commission conducted a duly noticed public hearing at a regularly scheduled meeting on Case No. 2011.1356EMTZU to consider the various approvals necessary to implement the Project, including approvals of General Plan, Planning Code, Administrative Code, and Zoning Map Amendments, and approval of the Implementation Program. The Commission has heard and considered the testimony presented to it at the public hearing and has further considered written materials and oral testimony presented on behalf of the Project, the Planning Department staff, expert consultants, and other interested parties.

MOVED, that the Planning Commission has reviewed and considered the Final EIR and the entire record of this proceeding, including the comments and submissions made to the Commission and the Department's responses to those comments and submissions, and, based on substantial evidence, hereby adopts these Environmental Findings required by CEQA attached hereto as Exhibit A, including a Statement of Overriding Considerations and rejecting alternatives as infeasible, and adopts the MMRP, included as Exhibit B, as a condition of approval for each and all of the approval actions described above.

I hereby certify that the Planning Commission ADOPTED the foregoing Motion on May 10, 2018.

Commission Secretary

AYES:

Hillis, Melgar, Fong, Johnson, Koppel, Moore, Richards

NOES:

None

ABSENT:

None

ADOPTED:

May 10, 2018



# ATTACHMENT A

# Central SoMa Plan California Environmental Quality Act Findings: Findings of Fact, Evaluation of Mitigation Measures and Alternatives, and Statement of Overriding Considerations

1650 Mission St. Suite 400 San Francisco, CA 94103-2479

Reception: 415.558.6378

Fax: 415.558.6409

Planning Information: 415.558.6377

# SAN FRANCISCO PLANNING COMMISSION

In determining to approve the Central SoMa Plan and related approval actions (referred to herein as the Plan or Project), the San Francisco Planning Commission (Commission) makes and adopts the following findings of fact and decisions regarding mitigation measures and alternatives and a statement of overriding considerations based on substantial evidence in the whole record of this proceeding and under the California Environmental Quality Act (CEQA), California Public Resources Code Sections 21000 et seq., particularly Sections 21081 and 21081.5, the Guidelines for Implementation of CEQA, 14 California Code of Regulations Sections 15000 et seq. (CEQA Guidelines), particularly Sections 15091 through 15093, and Chapter 31 of the San Francisco Administration Code.

# **SECTION I**

# Introduction

This document is organized as follows:

- **Section I** provides a description of the Project, the environmental review process for the Project, the Planning Commission actions to be taken, and the location of records;
- Section II identifies the impacts found not to be significant that do not require mitigation;
- Section III identifies potentially significant impacts that can be avoided or reduced to less-thansignificant levels through mitigation;
- Section IV identifies significant impacts that cannot be avoided or reduced to less-than significant levels;

- Section V discusses why a subsequent or supplemental environmental impact report is not required, including to address changes to the Plan that have evolved during the environmental review process and any issues that were raised during the public comment period;
- Section VI discusses and evaluates the different project alternatives and the economic, legal, social, technological, and other considerations that support the rejection as infeasible of the alternatives analyzed; and
- Section VII presents a statement of overriding considerations setting forth specific reasons in support of
  the actions for the Project and the rejection as infeasible of the alternatives not incorporated into the
  Project.
- Section VIII contains a statement of incorporation by reference to incorporate the Final EIR into these Findings.

Attached to these findings as Exhibit B is the Mitigation Monitoring and Reporting Program (MMRP) for the mitigation measures that have been proposed for adoption. The MMRP is required by Public Resources Code Section 21081.6 and CEQA Guidelines Section 15091. It provides a table setting forth each mitigation measure listed in the Final EIR that is required to reduce or avoid a significant adverse impact. Exhibit B also specifies the agency responsible for implementation of each measure and establishes monitoring actions and a monitoring schedule.

These findings are based upon substantial evidence in the entire record before the Planning Commission. The references set forth in these findings to certain pages or sections of the Draft Environmental Impact Report (Draft EIR) or Responses to Comments Document (RTC) are for ease of reference and are not intended to provide an exhaustive list of the evidence relied upon for these findings.

# I.A Project Description

The Central SoMa Plan is a comprehensive plan for the area surrounding much of southern portion of the Central Subway transit line, a 1.7-mile extension of the Third Street light rail line that will link the Caltrain Depot at Fourth and King Streets to Chinatown and provide service within the South of Market (SoMa) area. The Plan Area includes roughly 230 acres that comprise 17 city blocks, as well as the streets and thoroughfares that connect SoMa to its adjacent neighborhoods: Downtown, Mission Bay, Rincon Hill, and the Mission District.

The Plan Area is bounded by Second Street on the east, Sixth Street on the west, Townsend Street on the south, and by an irregular border that generally jogs along Folsom, Howard and Stevenson Streets to the north that represents the border of the Downtown Plan Area. The project analyzed in the EIR includes street network changes throughout the Plan Area, including specific designs within, and in some cases beyond, the Plan Area for the following streets: Howard, Folsom, Harrison, Bryant, Brannan, Third, and Fourth Streets. In addition, open space improvements would also occur within and outside of the Plan Area.

The Plan envisions Central SoMa becoming a sustainable neighborhood, one in which the needs of the present may be met without compromising the ability of future generations to meet their own needs. The Plan's sponsor, the City and County of San Francisco (the City), endeavors to address the social, economic, and environmental aspects of sustainability through a planning strategy that accommodates anticipated population and job growth, provides public benefits, and respects and enhances neighborhood character. That

strategy has informed the current draft of the Central SoMa Plan, which comprehensively addresses a wide range of topics that include: land use; transportation infrastructure; parks, open space and recreation facilities; ecological sustainability; historic preservation; urban design and urban form; and financial programs and implementation mechanisms to fund public improvements.

The Plan seeks to encourage and accommodate housing and employment growth by (1) removing land use restrictions to support a greater mix of uses while also emphasizing office uses in portions of the Plan Area; (2) amending height and bulk districts to allow for taller buildings; (3) modifying the system of streets and circulation within and adjacent to the Plan Area to meet the needs and goals of a dense, transit-oriented, mixuse district; and (4) creating new, and improving existing, open spaces.

The Plan also proposes project-level changes to certain individual streets analyzed in this EIR, including Howard, Folsom, Harrison, Bryant, Brannan, Third, and Fourth Streets. The EIR analyzes two different options for the couplet of Howard Street and Folsom Street. Under the One-Way Option, both streets would retain a one-way configuration (except Folsom Street east of Second Street, which would retain its existing two-way operation). Under the Two-Way Option, both streets would be converted into two-way operation, and some modifications to Harrison Street would also occur.

Plan policies include a call for public realm improvements, including planning for new open spaces; changes to the street and circulation system; policies to preserve neighborhood character and historic structures; and strategies that aim to improve public amenities and make the neighborhood more sustainable. The Plan also includes financial programs to support its public improvements through the implementation of one or more new fees, in addition to taxes or assessments on subsequent development projects.

In accordance with CEQA Guidelines Section 15124, an EIR must present a statement of objectives sought by the proposed project. Objectives define the project's intent, explain the project's underlying purpose, and facilitate the formation of project alternatives. In this EIR, the Plan's eight goals are used as the project objectives. The eight goals are:

- 1. Accommodate a substantial amount of jobs and housing;
- 2. Maintain the diversity of residents;
- 3. Facilitate an economically diversified and lively jobs center;
- 4. Provide safe and convenient transportation that prioritizes walking, bicycling, and transit;
- 5. Offer an abundance of parks and recreational opportunities;
- 6. Create an environmentally sustainable and resilient neighborhood;
- 7. Preserve and celebrate the neighborhood's cultural heritage; and
- 8. Ensure that new buildings enhance the character of the neighborhood and the city.

Consistent with its goal to increase the capacity for jobs and housing (Goal 1), the Plan includes the objective of increasing the area where space for jobs and housing can be built (Objective 1.1). The Plan would accomplish this by retaining existing zoning that supports capacity for new jobs and housing, and replacing existing zoning that restricts the capacity for office and residential development with zoning that enables office and residential development.

The Plan would result in the following land use zoning changes (as shown in Figures 1A and 1B of the legislative packet's Exhibit IV.1 – Zoning Map Amendments Case Report):

- North of Harrison Street, the Mixed Use, Residential (MUR) use district west of Fifth Street would be converted to Mixed Use General (MUG). The MUR, Western SoMa-Mixed Use General (WS-MUG), and Light Industrial (M-1) use districts east of Fifth Street would be converted to Central SoMa Mixed Use Office (CMUO). The existing zoning districts either limit or do not permit office uses, whereas the MUG and CMUO zoning designations would allow for greater flexibility in the mix of land uses, including office development as well as new all-commercial buildings in the CMUO use district.
- The parcels in the block bounded by Third, Folsom, Hawthorne, and Harrison Streets currently designated C-3-O (Downtown Office) would retain this designation.
- South of Harrison Street, existing use districts would all be converted to CMUO, except for parcels currently designated South Park District (SPD) and the West SoMa Service, Arts, Light Industrial (WS-SALI) area west of Fourth Street between Harrison and Bryant Streets, which would retain their current zoning designations. Use districts in this area that would be converted to CMUO include Residential Enclave (RED), Service/Light Industrial (SLI), M-1, Public (P), West SoMa Mixed Use Office (WS-MUO), and Service Secondary Office (SSO), as well as the area south of Bryant Street currently designated WS-SALI. These existing use districts either limit or restrict office uses or, when office uses are allowed, restrict other uses, such as entertainment or residential uses. Converting these use districts to CMUO would permit a mix of land uses that allow for greater flexibility, as the CMUO district generally allows office, residential, and most other uses without limitation.

Changes to height limits under the Plan would include the following (as shown in Figures 2A and 2B of the legislative packet's Exhibit IV.1 – Zoning Map Amendments Case Report)::

- Within the Plan Area north of Harrison Street, height limits on most parcels would remain between 45 and 85 feet, though there would be several adjustments, both higher and lower, within this range.
- The Plan would substantially increase the height limit for the north side of Harrison Street between Second and Third Streets, from the current range of 85–130 feet to a range of 130–200 feet.
- Other substantial height increases north of Harrison Street would include the southwest corner of
  Fourth and Clementina Streets, which would increase from the current range of 55–130 feet to 180 feet;
  and the southwest corner of Fifth and Howard Streets, which would increase from the current range
  of 45–85 feet to 180–300 feet.
- South of Harrison Street, proposed amendments to permitted height limits are concentrated on the south side of Harrison Street between Second and Fourth Streets, where current height limits would be increased from 40–85 feet to 130–350 feet.
- Substantial height increases would also be concentrated south of Bryant Street, from east of Fourth Street to Sixth Street. Many sites within this area would increase from the current height limit of 30-85 feet to 130-400 feet.
- Lower height limits would be maintained around South Park, along the west side of Fourth Street between Bryant and Brannan Streets, along most of the neighborhood's alleys, and along the south side of the I-80 freeway between Fourth and Sixth Streets.

Based on the change in zoning and height limits, the Plan includes capacity for approximately 16 million square feet of new development within the Plan Area. This includes nearly capacity for 8,300 units and approximately 33,000 new jobs.

To ensure that the proposed zoning changes foster the development of a neighborhood that is consistent with the Plan's other goals, the Plan contains numerous objectives, policies, and implementation measures that limit and condition development. In particular, these relate to Goal 2, maintain the diversity of residents; Goal 3, facilitate an economically diversified and lively jobs center; Goal 7, preserve and celebrate the neighborhood's cultural heritage; and Goal 8, ensure that new buildings enhance the character of the neighborhood and the city.

To ensure that removal of protective zoning proposed by the Plan does not result in a loss of Production, Distribution, and Repair (PDR) uses in the Plan Area (Plan Objective 3.3), the Plan would maintain a portion of the current SALI use district. The Plan also contains policies and implementation measures that would limit conversion of PDR space in former industrial districts, require PDR space as part of large commercial developments, and provide incentives to fund, build, and protect PDR uses. The result would be the protection of approximately 3 million square feet of PDR space.

To implement the circulation and streetscape principles in the Plan, the EIR studied changes in the street network to support an attractive pedestrian and cycling environment and to lessen the impact of traffic on transit performance, while accommodating regional and through traffic on a limited number of streets where necessary. Specific proposals have been developed for Folsom, Harrison, Third, Fourth, Bryant, and Brannan Streets, extending as far west as Eleventh Street (in the case of Howard and Folsom Streets) and east to The Embarcadero (Folsom Street only). The proposals include widening sidewalks on all of the neighborhood's major thoroughfares, increasing the number of and safety of street crossings by facilitating signalized midblock crossings and sidewalk bulbouts that shorten the length of crosswalks, creating protected bicycle on Howard, Folsom, Brannan, Townsend, and 5th Streets, and transit-only lanes on Folsom, Brannan, 3rd, and 4th Streets. Under the two-way option, Howard and Folsom Streets would be converted from one-way traffic to two-way operations.

The Plan also includes proposals to upgrade existing parks and create new parks and open spaces, including a new one-acre park in the block bounded by 4th, 5th, Bryant, and Brannan Streets, and a new ½ acre linear park on Bluxome Street between 4th and 5th Streets, and new recreational amenities (such as skate ramps and basketball courts) underneath the I-80 freeway between 4th and 6th Streets. The Plan also helps fund construction of a new recreation center, and up to four acres of privately-owned public open space.

The Plan also includes proposals to create a more sustainable and resilient neighborhood (through such strategies as requiring living roofs and use of 100% renewable electricity), preserve important historical and cultural features (such as landmarking important individual resources and districts), and promote high-quality urban design (through the Plan's architectural requirements and the Central SoMa Guide to Urban Design, as shown in the legislative packet Exhibit V.3C).

In addition, pursuant to Assembly Bill 73, which took effect January 1, 2018, the City is analyzing the possibility of including a Housing Sustainability District (HSD) in the Plan Area. The Final EIR analyzes the potential creation of an HSD based on the assumption that all or part of the Plan Area could be included in an HSD.

#### I.B Environmental Review

The Planning Department determined that an EIR was required for the Project. The Planning Department published the Draft EIR and provided public notice of the availability of the Draft EIR for public review and comment on December 14, 2016.

On December 14, 2016, a Notice of Completion and copies of the Draft EIR were distributed to the State Clearinghouse. Notices of availability for the Draft EIR of the date and time of the public hearings were posted on the Planning Department's website on December 14, 2016.

The Planning Commission held a duly noticed public hearing on the Draft EIR on January 26, 2017. At this hearing, public comment was received on the Draft EIR. The Planning Department accepted public comments on the Draft EIR from December 14, 2016, to February 13, 2017.

The Planning Department published the Response to Comments on the Draft EIR on March 28, 2018. This document includes responses to environmental comments on the Draft EIR made at the public hearing on January 26, 2017, as well as written comments submitted on the Draft EIR from December 14, 2016, to February 13, 2017. The Response to Comments document also contains text changes to the Draft EIR made by EIR preparers to correct or clarify information presented in the Draft EIR, including changes to the Draft EIR text made in response to comments. The Response to Comments document was distributed to the Planning Commission and to all parties who commented on the Draft EIR, was posted on the Planning Department's website, and was available to others upon request at the Planning Department's office.

A Final EIR has been prepared by the Planning Department consisting of the Draft EIR, background studies and materials, all comments received during the review process, the Responses to Comments document and all errata memoranda. The Draft EIR, the Responses to Comments document, and all appendices thereto comprise the EIR referenced in these findings.

In certifying the EIR, the Planning Commission found that none of the information added after the publication of the Draft EIR, including an analysis of the Plan refinements, triggered the need for recirculation of the EIR under CEQA Guidelines Section 15088.5. Nor does the adoption of the Plan with the revisions of the Final EIR trigger the need for a supplemental or subsequent EIR under CEQA Guidelines Section 15162, as discussed in Section VI.

# I.C Approval Actions

Implementation of the Plan would require the following approvals and other action:

- Amendments to the General Plan (various elements and figures) to conform to the concepts of the Central SoMa Plan. Planning Commission recommendation; Board of Supervisors Approval;
- Determination of consistency of the proposed General Plan amendments and rezoning with the General Plan and Planning Code Section 101.1 Priority Policies. Planning Commission;
- Amendment of the Planning Code to conform to the concepts of the Central SoMa Plan. *Planning Commission recommendation; Board of Supervisors Approval;*

- Amendment of the Planning Code and Zoning Maps to change mapped use districts and height limits throughout the Plan Area. *Planning Commission recommendation; Board of Supervisors Approval;* and
- Approval of the Implementation Program to implement the concepts in the Central SoMa Plan.
   Planning Commission recommendation; Board of Supervisors Approval; and
- Approval of alterations to street rights-of-way, including, for example, the configuration of travel lanes, sidewalk widths, and bicycle lanes, addition of crosswalks, and alley way improvements that are part of the Plan's proposals for the street network and public realm. San Francisco Transportation Agency; Department of Public Works.

# I.D Location of Records

The record upon which all findings and determinations related to the Project are based includes the following:

- Central SoMa Plan.
- The EIR, and all documents referenced in or relied upon by the EIR.
- All information (including written evidence and testimony) provided by City staff to the Planning Commission relating to the EIR, the proposed approvals and entitlements, the Project, and the alternatives (Options) set forth in the EIR.
- All information (including written evidence and testimony) presented to the Planning Commission by the environmental consultant and subconsultants who prepared the EIR, or incorporated into reports presented to the Planning Commission.
- All information (including written evidence and testimony) presented to the City from other public agencies relating to the Project or the EIR.
- All applications, letters, testimony and presentations presented to the City by the project sponsor and its consultants in connection with the Project.
- All information (including written evidence and testimony) presented at any public hearing or workshop related to the Project and the EIR.
- For documentary and information purposes, all locally-adopted land use plans and ordinances, including, without limitation, General Plans, specific plans and ordinances, together with environmental review documents, findings, mitigation monitoring programs and other documentation relevant to planned growth in the area.
- The Mitigation Monitoring and Reporting Program.
- All other documents comprising the record pursuant to Public Resources Code Section 2116.76(e)

The public hearing transcript, a copy of all letters regarding the Final EIR received during the public review period, the entire administrative record, including all studies and submitted materials and background documentation for the Final EIR, are located at the Planning Department, 1650 Mission Street, Suite 400, San Francisco. Jonas P. Ionin, Commission Secretary, is the custodian of these documents and materials.

# I.E Findings About Significant Environmental Impacts and Mitigation Measures

The following Sections II, III, and IV set forth the findings about the determinations of the Final EIR regarding significant environmental impacts and the mitigation measures proposed to address them. These findings provide written analysis and conclusions regarding the environmental impacts of the Project and the mitigation measures included as part of the Final EIR and adopted as part of the Project.

In making these findings, the opinions of the Planning Department and other City staff and experts, other agencies and members of the public have been considered. These findings recognize that the determination of significance thresholds is a judgment within the discretion of the City and County of San Francisco; the significance thresholds used in the Final EIR are supported by substantial evidence in the record, including the expert opinion of the Final EIR preparers and City staff; and the significance thresholds used in the Final EIR provide reasonable and appropriate means of assessing the significance of the adverse environmental effects of the Project.

These findings do not attempt to describe the full analysis of each environmental impact contained in the Final EIR. Instead, a full explanation of these environmental findings and conclusions can be found in the Final EIR and these findings hereby incorporate by reference the discussion and analysis in the Final EIR supporting the determination regarding the Project impacts and mitigation measures designed to address those impacts. In making these findings, the determinations and conclusions of the Final EIR relating to environmental impacts and mitigation measures, are hereby ratified, adopted and incorporated in these findings, except to the extent any such determinations and conclusions are specifically and expressly modified by these findings.

As set forth below, the mitigation measures set forth in the Final EIR and the attached MMRP are hereby adopted and incorporated to substantially lessen or avoid the potentially significant impacts of the Project. Accordingly, in the event a mitigation measure recommended in the Final EIR has inadvertently been omitted in these findings or the MMRP, such mitigation measure is nevertheless hereby adopted and incorporated in the findings below by reference. In addition, in the event the language describing a mitigation measure set forth in these findings or the MMRP fails to accurately reflect the mitigation measure in the Final EIR due to a clerical error, the language of the mitigation measure as set forth in the Final EIR shall control. The impact numbers and mitigation measure numbers used in these findings reflect the numbers contained in the Final EIR.

In Sections II, III, and IV below, the same findings are made for a category of environmental impacts and mitigation measures. Rather than repeat the identical finding dozens of times to address each and every significant effect and mitigation measure, the initial finding obviates the need for such repetition because in no instance are the conclusions of the Final EIR, or the mitigation measures recommended in the Final EIR for the Project, except as specifically set forth in Section VI below, being rejected.

# **SECTION II**

# Impacts Found Not to Be Significant, thus Requiring No Mitigation

Based on substantial evidence in the whole record of this proceeding, the Commission finds that the implementation of the Plan would not result any significant environmental impacts in the following areas: Aesthetics; Population and Housing; Greenhouse Gas Emissions; Shadow; Recreation; Utilities and Service Systems; Public Services; Geology and Soils; Hydrology and Water Quality (except sea level rise and combined sewer system); Mineral and Energy Resources; and Agricultural and Forest Resources. Each of these topics is analyzed and discussed in detail including, but not limited to, in EIR Chapters: IV.B; IV.H; IV.I; and Appendix B (the Initial Study). Under CEQA, no mitigation measures are required for impacts that are less than significant (Pub. Res. Code § 21002; CEQA Guidelines §§ 15126.4, subd. (a)(3), 15091).

As more fully described in the Final EIR and based on the evidence in the whole record of this proceeding, it is hereby found that implementation of the Plan would not result in any significant impacts in the following areas and that these impact areas therefore do not require mitigation. The statements below provide a brief summary of the analyses and explanations contained in the Final EIR, and do not attempt to include all of the information that is provided in the Final EIR. Such information can be found in EIR Chapters: IV.B; IV.H; IV.I; and Appendix B (the Initial Study), which is incorporated herein by this reference and in the summaries below.

# II.A Land Use and Land Use Planning

**Impact LU-1:** Development under the Plan, and proposed open space improvements and street network changes would not physically divide an established community.

#### II.B Aesthetics

**Impact AE-1:** Development under the Plan, including the proposed open space improvements and street network changes, would not substantially degrade the visual character or quality of the Plan Area or substantially damage scenic resources.

Impact AE-2: Development under the Plan, including the proposed open space improvements and street network changes, would alter public views of the Plan Area from short-, mid-, and long-range vantage points and alter views into the surrounding neighborhoods from within the Plan Area, but would not adversely affect public views or have a substantial adverse effect on scenic vistas.

**Impact AE-3:** Development under the Plan, including the proposed open space improvements and street network changes, would not create a new source of substantial light or glare in the Plan Area that would adversely affect day or nighttime views or substantially impact other people or properties.

**Impact C-AE-1:** Development under the Plan, including the proposed street network changes and open space improvements, in combination with past, present and reasonably foreseeable future projects, would alter the visual character and public views of and through SoMa, but would not adversely affect visual character, scenic vistas, or scenic resources or substantially increase light and glare.

# II.C Cultural and Paleontological Resources

Impact CP-2: Neither the proposed open space improvements nor street network changes would adversely affect historic architectural resources in a way that would result in a substantial adverse change in the significance of a historical resource as defined in CEQA Guidelines Section 15064.5.

**Impact CP-6:** Development under the Plan, including the proposed open space improvements and street network changes, would not directly or indirectly destroy a unique paleontological resource or site or unique geological feature.

**Impact CP-7:** Development under the Plan, including the proposed open space improvements and street network changes, would not disturb human remains, including those interred outside of formal cemeteries.

**Impact C-CP-2:** The proposed open space improvements and street network changes within the Plan Area, in combination with past, present, and reasonably foreseeable future projects in the vicinity, would not contribute considerably to significant cumulative historical resources impacts.

**Impact C-CP-4:** Development under the Plan, including the proposed open space improvements and street network changes, in combination with past, present, and reasonably foreseeable future projects in the vicinity, would not directly or indirectly destroy a unique paleontological resource or site or unique geological feature, and would not disturb human remains, including those interred outside of formal cemeteries.

# **II.D** Transportation and Circulation

**Impact TR-1:** Development under the Plan, including the proposed open space improvements and the street network changes, would not cause substantial additional VMT or substantially increase automobile travel.

**Impact TR-2:** Development under the Plan, including the proposed open space improvements and the street network changes, would not result in traffic hazards.

**Impact TR-5:** Development under the Plan, including the proposed open space improvements and street network changes, would not result in potentially hazardous conditions for bicyclists, or otherwise substantially interfere with bicycle accessibility.

While the Plan's impacts on bicycle facilities and circulation would be less than significant, Improvement Measure I-TR-5a: Protected Bicycle Lane Public Education Campaign, and Improvement Measure I-TR-5b: Protected Bicycle Lane Post-Implementation Surveys, may be recommended for consideration by City decision makers to further reduce the less-than-significant impacts related to potential conflicts between bicyclists and pedestrians, transit, trucks, and autos.

Impact TR-7: Development under the Plan, including the proposed open space improvements and the street network changes, would not result in a substantial parking deficit that would create hazardous conditions or significant delays affecting transit, bicycles, or pedestrians, and where particular characteristics of the Plan demonstrably render use of other modes infeasible.

**Impact C-TR-1:** Development under the Plan, including the proposed open space improvements and the street network changes, in combination with past, present, and reasonably foreseeable development in San Francisco, would not result in significant impacts related to VMT.

**Impact C-TR-2:** Development under the Plan, including the proposed open space improvements and the street network changes, in combination with past, present, and reasonably foreseeable development in San Francisco, would not result in significant impacts related to traffic hazards.

Impact C-TR-5: Development under the Plan, including the proposed open space improvements and the street network changes, in combination with past, present, and reasonably foreseeable development in San Francisco, would not result in cumulative bicycle impacts.

**Impact C-TR-7:** Development under the Plan, including the proposed open space improvements and the street network changes, in combination with past, present, and reasonably foreseeable development in San Francisco, would not result in cumulative parking impacts.

**Impact C-TR-9:** Development under the Plan, including the proposed open space improvements and the street network changes, in combination with past, present, and reasonably foreseeable development in San Francisco, would not result in significant cumulative construction-related transportation impacts.

# II.E Air Quality

**Impact AQ-1:** Development under the Plan, including the proposed open space improvements and proposed street network changes, would not conflict with or obstruct implementation of the 2010 Clean Air Plan.

**Impact AQ-2:** The Plan would not violate an air quality standard or contribute substantially to an existing or projected air quality violation, or result in a cumulatively considerable net increase of any criteria pollutant for which the project region is in nonattainment under an applicable federal or State ambient air quality standard.

**Impact AQ-7:** Implementation of the Plan would not expose a substantial number of people to objectionable odors affecting a substantial number of people.

#### II.F Wind

**Impact C-WI-1:** Development under the Plan, combined with past, present, and reasonably foreseeable future projects, would not result in cumulative significant impacts related to wind.

#### II.G Shadow

**Impact SH-1:** Development under the Plan would not create new shadow in a manner that substantially affects existing outdoor recreation facilities or other public areas.

**Impact C-SH-1:** Implementation of the Plan, in combination with past, present and reasonably foreseeable future projects in the vicinity, would not contribute considerably to a significant cumulative impact on shadow conditions.

# II.H Population and Housing

**Impact PH-1:** Development under the Plan and proposed street network changes would not induce substantial population growth, either directly or indirectly.

**Impact PH-2:** Development under the Plan and proposed street network changes would not generate housing demand beyond projected housing forecasts.

**Impact PH-3:** Development under the Plan and proposed street network changes would not displace a large number of housing units or people or necessitate the construction of replacement housing outside of the Plan Area.

**Impact C-PH-1:** Development under the Plan and proposed street network changes would not make a considerable contribution to any cumulative impact on population or housing.

#### II.I Greenhouse Gas Emissions

Impact C-GG-1: The Plan and development pursuant to the Plan would generate greenhouse gas emissions, but not at levels that would result in a significant impact on the environment or conflict with the City's GHG reduction strategy, *Plan Bay Area*, or AB 32, and would not result in cumulatively considerable GHG emissions.

**Impact C-GG-2:** The proposed street network changes and open space improvements would generate greenhouse gas emissions during construction, but not at levels that would result in a significant impact on the environment, and the proposed changes would be consistent with the City's GHG Reduction Strategy, *Plan Bay Area*, and the AB 32 Scoping Plan. The proposed street network changes and open spaces therefore would not result in cumulatively considerable GHG emissions.

# II.J Recreation and Public Space

**Impact RE-1:** Development under the Plan and the proposed street network changes would result in an increase in the use of existing parks and recreational facilities, but would not result in substantial deterioration or physical degradation of such facilities, and would result in the expansion of recreational facilities and enhance existing recreational resources.

Impact C-RE-1: Development under the Plan and the proposed street network changes, in combination with other past, present, or reasonably foreseeable projects would not result in a considerable contribution to cumulative impacts on recreational resources.

# II.K Utilities and Service Systems

**Impact UT-1:** Development under the Plan and proposed street network changes would not require or result in the construction of substantial new water treatment facilities and the City would have sufficient water supply available from existing entitlements.

**Impact UT-2:** Development under the Plan could require or result in the expansion or construction of new wastewater treatment or stormwater facilities, exceed capacity of the wastewater treatment provider when combined with other commitments, or exceed the wastewater treatment requirements of the Regional Water Quality Control Board.

**Impact UT-3:** Development under the Plan and proposed street network changes would continue to be served by a landfill with sufficient permitted capacity to accommodate solid waste generated by subsequent development in the Plan Area and would comply with federal, state, and local statutes and regulations related to solid waste.

**Impact C-UT-1:** Development under the Plan and proposed street network changes, in combination with past, present, and reasonably foreseeable future projects in the vicinity, could contribute considerably to a significant cumulative impact on wastewater facilities, but would not contribute to cumulative impacts on other utilities and services.

#### **II.L** Public Services

**Impact PS-1:** Development under the Plan and proposed street network changes would not increase the demand for police service or fire protection service such that new or physically altered facilities, the construction of which could cause significant environmental impacts, would be required in order to maintain acceptable levels of service.

**Impact PS-2:** Development under the Plan and proposed street network changes would not directly or indirectly generate school students and increase enrollment in public schools such that new or physically altered facilities would be required.

Impact C-PS-1: Development under the Plan and proposed street network changes, combined with past, present, and reasonably foreseeable future projects in the vicinity, would not result in a considerable contribution to cumulative impacts on police, fire, and school district services such that new or physically altered facilities, the construction of which could cause significant environmental impacts, would be required in order to maintain acceptable levels of service.

# II.M Biological Resources

**Impact BI-2:** Development under the Plan and the proposed street network changes could interfere with the movement of migratory or native resident bird species.

Because all development in the Plan Area would be required to comply with *Planning Code* Section 139, Standards for Bird-Safe Buildings, development under the Plan would ensure that potential impacts related to

bird hazards would be less than significant. Neither the proposed street network changes nor the proposed open spaces would result in a substantial increase in the potential for bird strikes, as neither would result in the construction of large structures or structures that would constitute bird hazards. None of the proposed open spaces in the Plan area, including the potential park on SFPUC property, would be large enough to be considered an Urban Bird Refuge.

Although development under the Plan and the proposed street network changes would have a less-than-significant effect, implementation of Improvement Measure I-BI-2 would further reduce the Plan's less-than-significant impacts related to bird strikes, and the effect would be less than significant.

**Impact BI-3:** Development under to the Plan and the proposed street network changes, would not substantially interfere with the movement of fish or impede the use of native wildlife nursery sites.

**Impact BI-4:** Development under the Plan and proposed street network changes would not conflict with the City's local tree ordinance.

**Impact C-BI-1:** Development under the Plan and proposed street network changes, in combination with other past, present or reasonably foreseeable projects, would not result in a considerable contribution to cumulative impacts on biological resources.

# II.N Geology and Soils

Impact GE-1: Development under the Plan and the proposed street network changes would not expose people or structures to potential substantial adverse effects, including the risk of loss, injury, or death involving rupture of a known earthquake fault, seismic groundshaking, seismically induced ground failure, or landslides.

**Impact GE-2:** Development under the Plan and the proposed street network changes would not result in substantial erosion or loss of top soil.

**Impact GE-3:** Neither development under the Plan nor the proposed street network changes would be located on a geologic unit or soil that is unstable, or that could become unstable as a result of the project.

**Impact GE-4:** Neither development under the Plan nor the proposed street network changes would create substantial risks to life or property as a result of location on expansive soils.

**Impact C-GE-1:** Development under the Plan and the proposed street network changes, in combination with other past, present, and reasonably foreseeable future projects, would not result in a considerable contribution to cumulative impacts related to geologic hazards.

# II.O Hydrology and Water Quality

**Impact HY-1:** Development under the Plan and the proposed street network changes could violate water quality standards or otherwise substantially degrade water quality.

Water quality impacts related to violation of water quality standards or degradation of water quality due to discharge of construction related stormwater runoff during implementation of individual development projects pursuant to the Plan would be less than significant with implementation of erosion control measures in compliance with Article 4.1 of the San Francisco Public Works Code. Where the proposed street network changes require excavation of soil, they would be also be required to implement erosion control measures in accordance with Article 4.1 of the San Francisco Public Works Code. Therefore, water quality impacts related to violation of water quality standards or degradation of water quality due to discharge of construction related stormwater runoff would also be less than significant for the proposed street network changes and open space improvements.

#### Construction-Related Groundwater Dewatering

If any groundwater produced during construction dewatering required discharge to the combined sewer system, the discharge would be conducted in accordance with Article 4.1 of the Public Works Code, as supplemented by Order No. 158170, which regulates the quantity and quality of discharges to the combined sewer system. The discharge permit would contain appropriate discharge standards and may require installation of meters to measure the volume of the discharge. Although the groundwater could contain contaminants related to past site activities, as well as sediment and suspended solids, the groundwater would be treated as necessary to meet permit requirements prior to discharge. With discharge to the combined sewer system in accordance with regulatory requirements, water quality impacts related to a violation of water quality standards or degradation of water quality due to discharge of groundwater during construction of individual development projects pursuant to the Plan would be less than significant.

The proposed street network changes and open space improvements would likely require only shallow excavation and thus would not extend to the groundwater table that is generally encountered 5 feet or more below ground surface, with the possible exception of the southwestern portion of the Plan area (south of Harrison Street and west of Fourth Street). In the event that groundwater dewatering would be required, the amount of dewatering would be minimal and the groundwater would be discharged to the combined sewer system in accordance with Article 4.1 of the San Francisco Public Works Code, supplemented by Order No. 158170, as discussed above. Therefore, impacts related to discharges of groundwater during construction of the proposed street network changes and open space improvements would also be less than significant.

#### Long-Term Groundwater Dewatering

Likewise, if any groundwater produced during other dewatering required discharge to the combined sewer system, the discharge would be conducted in accordance with Article 4.1 of the Public Works Code, as supplemented by DPW Order No. 158170. As an alternative to discharge to the combined sewer system, the extracted groundwater could be used on-site for non-potable purposes under the City's voluntary non-potable water program, if it is of suitable quality. With reuse of the groundwater produced during permanent dewatering for individual development projects implemented pursuant to the Plan, or discharge to the combined sewer system in accordance with regulatory requirements, long-term groundwater discharges would not violate water quality standards or degrade water quality and this impact would be less than significant. Further, reuse of groundwater for non-potable purposes such as landscape irrigation, toilet and urinal flushing, and custodial uses would reduce the potable water demand of individual development projects, thereby incrementally reducing potable water use.

The proposed street network changes and open space improvements would likely require only shallow excavation and thus would not extend to the groundwater table that is generally encountered 5 feet or more below ground surface, with the possible exception of the southwestern portion of the Plan area (south of Harrison Street and west of Fourth Street). Further, the proposed street network changes would not include construction of any facilities that would require long-term dewatering to relieve hydrostatic pressure. Therefore, the proposed street network changes and open space improvements would have less-than-significant water quality impacts.

**Impact HY-2:** Development under the Plan and the proposed street network changes would not substantially deplete groundwater supplies or interfere substantially with groundwater recharge such that there would be a net deficit in aquifer volume or a lowering of the local groundwater table level.

**Impact HY-3:** Development under the Plan and the proposed street network changes would not alter the existing drainage pattern of the area in a manner that would result in substantial erosion, siltation, or flooding on- or off-site.

**Impact HY-4:** Development under the Plan and the proposed street network changes would not contribute runoff water which would exceed the capacity of existing or planned stormwater drainage systems or provide substantial additional sources of polluted runoff.

Impact HY-5: Development under the Plan and the proposed street network changes would not expose people, housing, or structures, to substantial risk of loss due to existing flooding risks and would not redirect or impede flood flows.

**Impact HY-6:** Development under the Plan, including the proposed open space improvements and street network changes, would not exacerbate future flood hazards in a manner that could expose people or structures to a significant risk of loss, injury, or death.

**Impact HY-7:** Development under the Plan and the proposed street network changes would not expose people or structures to a significant risk of loss, injury or death involving inundation by seiche, tsunami, or mudflow.

**Impact C-HY-1:** Development under the Plan and the proposed street network changes, in combination with past, present, and reasonably foreseeable future projects in the site vicinity, could result in a considerable contribution to cumulative impacts on hydrology and water quality.

Impact C-HY-2: Operation of individual development projects through implementation of the Plan, in combination with past, present, and foreseeable future development in San Francisco, would not exceed the wastewater treatment requirements of the Southeast Treatment Plant (SEP); violate water quality standards or waste discharge requirements; otherwise substantially degrade water quality; or result in an increase in the frequency of combined sewer discharges from the City's combined sewer system.

Impact C-HY-3: Development under the Plan, including the proposed open space improvements and street network changes, in combination with past, present, and reasonably foreseeable future projects, would not exacerbate future flood hazards that could expose people or structures to a significant risk of loss, injury, or death.

#### II.P Hazards and Hazardous Materials

**Impact HZ-1:** Development under the Plan and the proposed street network changes would not create a significant hazard through routine transport, use, or disposal of hazardous materials.

Impact HZ-2: Development under the Plan and construction of the proposed street network changes could occur on site(s) identified on a list of hazardous materials sites compiled pursuant to *Government Code* Section 65962.5. Excavation could also require the handling of potentially contaminated soil and groundwater, potentially exposing workers and the public to hazardous materials, or resulting in a release into the environment during construction.

Impacts related to closure of hazardous materials handling facilities (including underground storage tanks) would be less than significant due to compliance with Article 21 of the San Francisco Health Code, which specifies procedures ensure that must be followed when a hazardous materials handling facility is closed. Implementation of the requirements of the Maher Program (Article 22A of the San Francisco Health Code), Voluntary Remedial Action Program (California Health and Safety Code Sections 101480 through 101490) and the Local Oversight Program (Title 23 of the California Code of Regulations, Chapter 16) would ensure that impacts associated with construction within contaminated soil and groundwater would be less than significant. In addition, a generator of hazardous wastes would be required to follow state and federal regulations for manifesting the wastes, using licensed waste haulers, and disposing the materials at a permitted disposal or recycling facility. With implementation of these regulatory requirements, impacts related to disposal of hazardous wastes would be less than significant.

Furthermore, if any groundwater produced during construction dewatering required discharge to the combined sewer system, the discharge would be conducted in compliance with Article 4.1 of the San Francisco Public Works Code, as supplemented by Order No. 158170, which specifies conditions and criteria for discharge of groundwater. This article also prohibits discharge of hazardous wastes into the combined sewer system. The discharged water would have to be sampled during dewatering to demonstrate that discharge limitations in the ordinance are met. If the groundwater does not meet discharge requirements, on-site pretreatment may be required before discharge to the sewer system. If standards could not be met with on-site treatment, off-site disposal by a certified waste hauler would be required. Long-term dewatering could also be required to alleviate hydrostatic pressure on below-ground features such as parking garages. Much of the groundwater produced during this dewatering could be put to beneficial reuse in the buildings for nonpotable purposes (such as toilet flushing) as described in Topic 15, Hydrology and Water Quality. However, some of it could also be discharged to the combined sewer in accordance with Article 4.1 of the San Francisco Public Works Code, as supplemented by Order No. 158170. With implementation of the regulatory requirements described above, impacts related to the discharge of contaminated groundwater would be less than significant.

**Impact HZ-4:** Development under the Plan and the proposed street network changes would not result in adverse effects related to hazardous emissions or handling of acutely hazardous materials within one-quarter mile of an existing school.

**Impact HZ-5:** Development under the Plan and the proposed street network changes would not impair implementation of or physically interfere with an adopted emergency response plan or emergency evacuation plan.

**Impact HZ-6:** Development under the Plan and the proposed street network changes would not expose people or structures to a significant risk of loss, injury or death involving fires.

**Impact C-HZ-1:** Development under the Plan and the proposed street network changes, in combination with past, present, and reasonably foreseeable future projects in the site vicinity, would not result in a considerable contribution to cumulative impacts related to hazardous materials.

# **II.Q** Mineral and Energy Resources

**Impact ME-1:** Development under the Plan and the proposed street network changes would not result in the loss of availability of a known mineral resource or locally-important mineral resource recovery.

**Impact ME-2:** Development under the Plan and the proposed street network changes would not result in the use of large amounts of fuel, water, or energy, or use these in a wasteful manner.

**Impact C-ME-1:** Development under the Plan and the proposed street network changes, in combination with other past, present or reasonably foreseeable projects would result in less-than significant impacts to mineral and energy resources.

# II.R Agricultural and Forest Resources

Impact AF-1: Development under the Plan and the proposed street network changes would not (a) convert Prime Farmland, Unique Farmland, or Farmland of Statewide Importance; (b) conflict with existing zoning for agricultural use, or a Williamson Act contract; (c) conflict with existing zoning for or cause rezoning of forest land or timberland; (d) result in the loss of forest land or conversion of forest land to non-forest use; or (e) involve other changes in the existing environment that, due to their location or nature, could result in conversion of Farmland to non-agricultural use or forest land to non-forest use.

Impact C-AF-1: Development under the Plan and the proposed street network changes, in combination with other past, present or reasonably foreseeable projects would not result in impacts to agricultural and forest resources.

# **SECTION III**

# Findings of Potentially Significant Impacts That Can Be Avoided or Reduced to a Less-than-Significant Level

CEQA requires agencies to adopt mitigation measures that would avoid or substantially lessen a project's identified significant impacts or potential significant impacts if such measures are feasible.

The findings in this Section III and in Section IV concern mitigation measures set forth in the Final EIR. These findings discuss mitigation measures as proposed in the Final EIR and recommended for adoption by the Board of Supervisors, which can be implemented by City agencies or departments.

As explained previously, Exhibit B, attached, contains the Mitigation Monitoring and Reporting Program (MMRP) required by Public Resources Code Section 21081.6 and CEQA Guidelines Section 15091. The full text of the mitigation measures is contained in the MMRP, which also specifies the agency responsible for implementation of each measure, establishes monitoring actions and a monitoring schedule.

The Planning Commission finds that, based on the record before it, the mitigation measures proposed for adoption in the Final EIR are feasible, and that they can and should be carried out by the identified agencies at the designated time. This Planning Commission urges other agencies to adopt and implement applicable mitigation measures set forth in the Final EIR that are within the jurisdiction and responsibility of such entities. The Planning Commission acknowledges that if such measures are not adopted and implemented, the Project may result in additional significant unavoidable impacts. For this reason, and as discussed in Section VI, the Planning Commission is adopting a Statement of Overriding Considerations as set forth in Section VII.

All mitigation measures set forth in the Final EIR and MMRP are agreed to and adopted by the Planning Commission.

# III.A Cultural and Paleontological Resources

## III.A.1 Impact CP-3

Impact CP-3: Construction activities in the Plan Area would result in a substantial adverse change in the significance of a historical resource as defined in CEQA Guidelines Section 15064.5, through indirect construction damage to historic architectural resources.

Construction activities such as pile driving can generate vibration that could cause structural damage in nearby buildings. Pile driving, and possibly other construction activity could damage historical resources, particularly unreinforced masonry structures. Should the damage materially impair an historic resource, this effect would be considered a substantial adverse change in the significance of a historical resource and would be a potentially significant impact under CEQA.

Based on the Final EIR and the entire administrative record, the City finds the potentially significant impact listed above would be reduced to a less-than-significant level with implementation of Mitigation Measures M-CP-3a: Protect Historical Resources from Adjacent Construction Activities and M-CP-3b: Construction Monitoring Program for Historical Resources, as set forth in the attached MMRP and will be implemented as provided therein.

# III.A.2 Impact CP-4

Impact CP-4: Development under the Plan, including the proposed open space improvements and street network changes, would cause a substantial adverse change in the significance of an archeological resource pursuant to CEQA Guidelines Section 15064.5.

Significant prehistoric and historic-period archeological resources are present, or likely to be present, in the Plan Area and vicinity and currently unknown resources are also likely to be in the Plan Area and vicinity.

The entire Plan Area and vicinity is within the part of San Francisco that burned following the 1906 earthquake and is generally covered by up to 5 feet of artificial fill consisting of earthquake debris. Therefore, in general, any project-related ground disturbance deeper than 5 feet has the potential to affect archaeological resources. Earthwork, ground stabilization, or other subsurface construction activities undertaken by subsequent individual development projects allowed under the Plan (including open space and streetscape improvements) that would require deeper foundations due to poor underlying soils and/or taller structures being proposed could damage or destroy prehistoric or historic-period archeological resources. The ground-disturbing construction activities could adversely affect the significance of an archeological resource under CRHR Criterion 4 (has yielded, or has the potential to yield, information important to the prehistory or history of the local area, California or the nation) by impairing the ability of such resources to convey important scientific and historical information. These effects would be considered a substantial adverse change in the significance of an archeological resource and would therefore be a potentially significant impact under CEQA.

Based on the Final EIR and the entire administrative record, the City finds the potentially significant impacts listed above would be reduced to a less-than-significant level with implementation of Mitigation Measures M-CP-4a: Project-Specific Preliminary Archeological Assessments and M-CP-4b: Procedures for Accidental Discovery of Archeological Resources, as set forth in the attached MMRP and will be implemented as provided therein.

## III.A.3 Impact CP-5

Impact CP-5: Development under the Plan, including the proposed open space improvements and street network changes, could cause a substantial adverse change in the significance of a tribal cultural resource pursuant to CEQA Guidelines Section 21084.3.

Earthwork, ground stabilization, or other subsurface construction activities undertaken by subsequent individual development projects allowed under the Plan (including open space and streetscape improvements) could damage or destroy tribal cultural resource sites. These effects would be considered a substantial adverse change in the significance of a tribal cultural resource and would therefore be a potentially significant impact under CEQA.

Based on the Final EIR and the entire administrative record, the City finds the potentially significant impact listed above would be reduced to a less-than-significant level with implementation of **Mitigation Measure M-CP-5: Project-Specific Tribal Cultural Resource Assessment**, as set forth in the attached MMRP and will be implemented as provided therein.

# III.A.4 Impact C-CP-4

Impact C-CP-3: Development under the Plan, including the proposed open space improvements and street network changes, in combination with past, present, and reasonably foreseeable future projects in the vicinity, could cause a substantial adverse change in the significance of an archeological resource pursuant to Section 15064.5 or a tribal cultural resource pursuant to CEQA Guidelines Section 21084.3.

Ground-disturbing activities of projects allowed under the Plan, including the proposed open space improvements and street network changes, in combination with past, present, and reasonably foreseeable future

projects in the vicinity, could encounter previously recorded and unrecorded archeological resources (which may also be considered tribal cultural resources), or human remains, resulting in a significant cumulative impact on archeological resources. These effects would be considered a substantial adverse change in the significance of an archeological resource pursuant to CEQA Guidelines Section 15064.5, and in the significance of a tribal cultural resource pursuant to CEQA Guidelines Section 21084.3. Therefore, development under the Plan could contribute considerably to a significant cumulative impact.

Based on the Final EIR and the entire administrative record, the City finds the Plan's contribution to cumulative archeological and tribal cultural resource impacts listed above would be reduced to a less-than-significant level with implementation of **Mitigation Measures M-CP-4a**, **M-CP-4b**, and **M-CP-5**, as set forth in the attached MMRP and will be implemented as provided therein.

# **III.B** Transportation and Circulation

## III.B.1 Impact TR-8

Impact TR-8: Development under the Plan, including the proposed open space improvements and street network changes, could result in significant impacts on emergency vehicle access.

Development under the Plan, in combination with the proposed street network changes, has the potential to impact emergency vehicle access primarily by creating conditions that would substantially affect the ability of drivers to yield the right-of-way to emergency vehicles, or preclude the ability of emergency vehicles to access streets within the transportation study area. Plans for development projects are required to undergo multidepartmental City review to ensure that proposed vehicular access and streetscape improvements do not impede emergency vehicle access to the proposed project's site or surrounding areas. The proposed street network changes would be required to undergo more detailed design and review. As part of that work, there is a preliminary review conducted by SFMTA's Transportation Advisory Staff Committee (TASC) and the San Francisco Fire Department, along with other City agencies. The TASC review ensures that any safety issues, including emergency vehicle access, are resolved prior to permit issuance.

The Plan's proposed street network changes would result in fewer mixed-flow travel lanes on a number of streets, which would reduce the available capacity for vehicles and thereby increase the number of vehicles in the remaining travel lanes, reduce the roadway width available for drivers to pull over to allow emergency vehicles to pass (e.g., due to raised buffers associated with cycle tracks), and result in additional vehicle delay on these streets. It is likely that the increased number of vehicles in the remaining travel lanes and increased levels of traffic congestion would occasionally impede emergency vehicle access in the Plan Area during periods of peak traffic volumes, and would be a significant impact on emergency vehicle access.

Based on the Final EIR and the entire administrative record, the City finds the potentially significant impact listed above would be reduced to a less-than-significant level with implementation of Mitigation Measures M-TR-3a: Transit Enhancements, M-TR-8: Emergency Vehicle Access Consultation; M-NO-1a: Transportation Demand Management for New Development Projects, and M-AQ-5e: Central SoMa Air Quality Improvement Strategy, as set forth in the attached MMRP and will be implemented as provided therein.

#### III.B.2 Impact C-TR-8

Impact C-TR-8: Development under the Plan, including the proposed open space improvements and street network changes, in combination with past, present, and reasonably foreseeable development in San Francisco, could contribute considerably to significant cumulative emergency vehicle access impacts.

Cumulative growth in housing and employment within Central SoMa and San Francisco would result in an increased demand of emergency response calls, and would also increase the number of vehicles on Central SoMa streets, and result in increased vehicle delays. The Plan's proposed street network changes, in combination with street network changes of other cumulative projects, would result in fewer mixed-flow travel lanes on a number of study area streets, which would reduce the available capacity for vehicles, and would thereby increase the number of vehicles in the remaining travel lanes and result in additional vehicle delay on these streets. This would be a significant cumulative impact on emergency vehicle access. Implementation of the Plan could contribute considerably to cumulative emergency vehicle access conditions in Central SoMa.

Based on the Final EIR and the entire administrative record, the City finds the potentially significant cumulative emergency vehicle access impact would be reduced to a less-than-significant level with implementation of **Mitigation Measures M-TR-3a**, **M-TR-8**, **M-NO-1a** as modified herein, **and M-AQ-5e**, as set forth in the attached MMRP and will be implemented as provided therein.

#### **III.C** Noise and Vibration

# III.C.1 Impact NO-3

Impact NO-3: Development under the Plan, including the proposed street network changes, would result in construction activities that could expose persons to temporary increases in vibration substantially in excess of ambient levels.

Construction activities undertaken by subsequent individual development projects allowed under the Plan (including street network changes) could potentially expose people to the impacts of excess groundborne vibration or noise levels. With the exception of pile driving, most construction activities would generate ground-borne vibration levels that would not exceed the FTA criterion of 0.5 in/sec PPV for structural damage to typical construction (reinforced concrete), a less-than-significant vibration impact. If pile driving is required, vibration levels at adjacent buildings could exceed the FTA's criterion of 0.5 in/sec PPV for structural damage, resulting in a significant vibration impact. Potential effects of groundborne vibration on historic resources is discussed in Section III.A.1, Impact CP-1.

Based on the Final EIR and the entire administrative record, the City finds the potentially significant impact listed above would be reduced to a less-than-significant level with implementation of Mitigation Measures M-NO-2b: Noise and Vibration Control Measures during Pile Driving, M-CP-3a: Protect Historical Resources from Adjacent Construction Activities, and M-CP-3b: Construction Monitoring Program for Historical Resources, as set forth in the attached MMRP and will be implemented as provided therein

# III.D Air Quality

# III.D.1 Impact AQ-4

Impact AQ-4: Development under the Plan, but not the proposed street network changes and open space improvements, would result in construction activities that could violate an air quality standard, contribute to an existing or projected air quality violation, or result in a cumulatively considerable net increase of any criteria pollutant for which the project region is in nonattainment under an applicable federal or State ambient air quality standard.

#### a) Street Network Changes and Open Space Improvements

Construction activities to implement the street network changes and open space improvements would be subject to the Construction Dust Control Ordinance. Compliance with the regulations and procedures set forth in the San Francisco Dust Control Ordinance would ensure that potential dust-related construction air quality impacts from the street network changes and open space improvements would be less than significant.

Construction activities to implement the street network changes and open space improvements would not generate emissions of criteria air pollutants that exceed criteria air pollutant significance thresholds. Therefore, construction criteria pollutant emissions from street network changes and open space improvements would be less than significant.

### b) Subsequent Development

Implementation of the Plan would allow for development of new office, residential, retail, and other uses, at a greater intensity than is currently allowed under existing land use controls. Most development projects in the Plan Area would entail demolition and removal of existing structures and/or parking lots, excavation, and site preparation and construction of new buildings.

#### **Construction Dust**

Construction activities undertaken by subsequent individual development projects allowed under the Plan that generate dust include building and parking lot demolition, excavation, and equipment movement across unpaved construction sites. Subsequent development would be subject to the regulations and procedures set forth in the San Francisco Dust Control Ordinance. Therefore, potential dust-related construction air quality impacts would be less than significant.

#### **Construction Emissions**

Emissions generated during construction activities would include exhaust emissions from heavy duty construction equipment, trucks used to haul construction materials to and from sites, and worker vehicle emissions. Construction activities of the larger projects in the Plan Area could potentially generate emissions of criteria air pollutants that would exceed criteria air pollutant significance thresholds. An analysis of construction emissions using CalEEMod showed that high rise residential developments in excess of 500 units and general office developments in excess of 825,000 square feet would have the potential to result in construction-related

ROG emissions in excess of 54 pounds per day. The amount of construction period emissions would vary depending on project characteristics. For example, a project proposing less than 500 units or 825,000 square feet of non-residential use that requires substantial excavation (e.g., due to contaminated soils and/or to accommodate below-grade parking) may also exceed the construction significance criteria. Therefore, construction of subsequent individual development projects that exceed the criteria air pollutant significance thresholds would result in a significant impact. Implementation of Mitigation Measures M-AQ-4a: Construction Emissions Analysis and M-AQ-4b: Construction Emissions Minimization Plan, would reduce construction-related emissions to a less-than-significant level.

Based on the Final EIR and the entire administrative record, the City finds the potentially significant impact listed above would be reduced to a less-than-significant level with implementation of **Mitigation Measures M-AQ-4a** and **M-AQ-4b**, as set forth in the attached MMRP and will be implemented as provided therein.

#### III.D.2 Impact AQ-6

Impact AQ-6: Development under the Plan, including proposed open space improvements and street network changes, would result in construction activities that could expose sensitive receptors to substantial levels of fine particulate matter (PM2.5) and toxic air contaminants generated by construction equipment.

Within the APEZ, construction activities undertaken by subsequent individual development projects allowed under the Plan would adversely affect populations that are already at a higher risk for adverse long-term health risks from existing sources of air pollution. The Plan would also indirectly generate additional vehicle trips that would result in additional parcels meeting the APEZ criteria. Construction activities using off-road diesel equipment and vehicles in these areas would expose sensitive receptors to substantial levels of air pollution, and would be a significant impact.

The proposed street network changes and open space improvements would be publicly-funded projects and therefore subject to the conditions of the Clean Construction Ordinance to reduce diesel emissions, and thereby reduce related potential health risks. However, the Plan would indirectly generate additional vehicle trips that would result in additional areas meeting the APEZ health risk criteria. Construction activities on, or adjacent to, these parcels would adversely affect populations already at a higher risk for adverse long-term health risks, and would be a significant impact.

Based on the Final EIR and the entire administrative record, the City finds the potentially significant impacts listed above would be reduced to a less-than-significant level with implementation of **Mitigation Measures M-AQ-6a**: Construction Emissions Minimization Plan, and M-AQ-6b: Implement Clean Construction Requirements, as set forth in the attached MMRP and will be implemented as provided therein.

# **III.E** Biological Resources

#### III.E.1 Impact BI-1

Impact BI-1: Development under to the Plan and the proposed street network changes has the potential to adversely affect special-status species and to interfere with the movement of wildlife species.

Given the limited quality of potential habitat, neither development within the Plan area nor the proposed street network changes would interfere substantially with migratory corridors. The proposed street network changes may require the relocation or removal of trees within the existing sidewalk of these streets; and demolition or renovation of existing buildings and construction of new buildings could also result in removal of existing trees. Tree removal at the start of construction could result in impacts on nesting birds, however this impact would be less than significant with compliance with the *California Fish and Game Code* and the Migratory Bird Treaty Act.

The Plan area provides limited potential roosting habitat for two special-status bat species, western red bat (*Lasiurus blossevillii*) and Townsend's big-eared bat (*Corynorhinus townsendii*). While the potential for their occurrence within the Plan area is low, it is possible that these bat species could be found in trees or underutilized buildings. Development under the Plan including the proposed street network changes and open space improvements could result in a potentially significant impact on special-status bats.

Based on the Final EIR and the entire administrative record, the City finds the potentially significant impact listed above would be reduced to a less-than-significant level with implementation of **Mitigation Measure M-BI-1: Pre-Construction Bat Surveys**, as set forth in the attached MMRP and will be implemented as provided therein.

#### III.F Hazards and Hazardous Materials

# III.F.1 Impact HZ-3

Impact HZ-3: Demolition and renovation of buildings as part of individual development projects implemented pursuant to the Plan could potentially expose workers and the public to hazardous building materials including asbestos-containing materials, lead-based paint, polychlorinated biphenyls (PCBs), bis (2-ethylhexyl) phthalate (DEHP), and mercury, or result in a release of these materials into the environment during construction.

The Plan area was nearly completely rebuilt during by the first two decades of the 20th century, after the 1906 earthquake and fire. Many of the existing buildings may contain hazardous building materials, including asbestos-containing materials, lead-based paint, and electrical equipment containing PCBs. Most of the existing buildings could also include fluorescent light ballasts containing PCBs or DEHP, and fluorescent light tubes containing mercury vapors. All of these materials were commonly employed until the second half of the 20th century. If a building is demolished or renovated as part of a development project implemented pursuant to the Plan, workers and the public could be exposed to hazardous building materials if they were not abated prior to demolition. Compliance with regulatory requirements and implementation of required procedures

would ensure that potential impacts due demolition or renovation of structures with asbestos-containing materials and lead-based paint would be less than significant.

Other hazardous building materials that could be present within the Plan area include electrical transformers that could contain PCBs, fluorescent light ballasts that could contain PCBs or DEHP, and fluorescent light tubes that could contain mercury vapors. Disruption of these materials could pose health threats for construction workers if not properly disposed of and would be a potentially significant impact.

Based on the Final EIR and the entire administrative record, the City finds the potentially significant impact listed above would be reduced to a less-than-significant level with implementation of **Mitigation Measure M-HZ-3: Hazardous Building Materials Abatement**, as set forth in the attached MMRP and will be implemented as provided therein.

# **SECTION IV**

# Significant Impacts That Cannot Be Avoided or Reduced to a Less-than-Significant Level

Based on substantial evidence in the whole record of these proceedings, the City finds that, where feasible, changes or alterations have been required, or incorporated into, the Plan and proposed street network changes to reduce the significant environmental impacts listed below as identified in the Final EIR. Although all of the mitigation measures set forth in the Mitigation Monitoring and Reporting Plan (MMRP), attached as Exhibit B, are adopted, for some of the impacts listed below, despite the implementation of feasible mitigation measures, the effects remain significant and unavoidable.

It is further found, as described in this Section IV below, based on the analysis contained within the Final EIR, other considerations in the record, and the significance criteria identified in the Final EIR, that because some aspects of the Project could cause potentially significant impacts for which feasible mitigation measures are not available to reduce the impact to a less-than-significant level, those impacts remain significant and unavoidable. It is also recognized that although mitigation measures are identified in the Final EIR that would reduce some significant impacts, certain measures, as described in this Section IV below, are uncertain or infeasible for reasons set forth below, and therefore those impacts remain significant and unavoidable or potentially significant and unavoidable.

Thus, the following significant impacts on the environment, as reflected in the Final EIR, are unavoidable. As more fully explained in Section VII, below, under Public Resources Code Section 21081(a)(3) and (b), and CEQA Guidelines 15091(a)(3), 15092(b)(2)(B), and 15093, it is found and determined that legal, environmental, economic, social, technological and other benefits of the Project override any remaining significant adverse impacts of the Project for each of the significant and unavoidable impacts described below. This finding is supported by substantial evidence in the record of this proceeding. This finding is supported by substantial evidence in the record of this proceeding.

#### IV.A Land Use and Land Use Planning

#### IV.A.1 Impact LU-2

Impact LU-2: Development under the Plan, including proposed open space improvements and street network changes, would conflict with an applicable land use plan, policy, or regulation of an agency with jurisdiction over the project (including, but not limited to the general plan, specific plan, local coastal program, or zoning ordinance) adopted for the purpose of avoiding or mitigating an environmental effect. Specifically, the Plan could result in traffic noise along Howard Street (under the two-way option for Howard and Folsom Streets) that exceeds the noise standards in the General Plan's Environmental Protection Element.

The Plan would not conflict substantially with the great majority of policies in the *General Plan, Planning Code, Plan Bay Area, Climate Action Plan, Bicycle Plan, Better Streets Plan,* or *Transit First Policy,* and other regulations that were adopted for the purpose of avoiding or mitigating an environmental effect.

Implementation of the Plan could result in siting sensitive receptors in close proximity to noise sources by changing zoning to allow uses that may generate high noise levels, such as PDR and Places of Entertainment, in proximity to new and existing residences. This may conflict with the *General Plan's* Environmental Protection Element, Policy 11.1: Discourage new uses in areas in which the noise level exceeds the noise compatibility guidelines for that use.

Implementation of the Plan could result in increased traffic noise levels, which could conflict with the *General Plan*'s Environmental Protection Element Policy 9.6: Discourage changes in streets which will result in greater traffic noise in noise-sensitive areas. This impact relates specifically to the potential for implementation of the Plan to result in increased traffic noise levels on Howard Street under the two-way option for Howard and Folsom Streets.

The EIR identifies and analyzes Mitigation Measures M-NO-1a: Transportation Demand Management for New Development Projects and M-NO-1b: Siting of Noise-Generating Uses to address this impact. The EIR finds that implementation of Mitigation Measure M-NO-1b would reduce noise from noise-generating uses to less-than-significant levels. However, while implementation of Mitigation Measure M-NO-1a would reduce traffic noise on Howard Street under the two-way option for Howard and Folsom Streets, it may not be sufficient to reduce the impact to a less-than-significant level. Therefore, the potential for a significant conflict with the General Plan's Environmental Protection Element Policy 9.6 would remain significant and unavoidable with mitigation.

# IV.A.2 Impact C-LU-1

Impact C-LU-1: Development under the Plan, including the proposed open space improvements and street network changes, in combination with past, present, and reasonably foreseeable future projects in the vicinity, would contribute considerably to a significant cumulative land use impact. Specifically, the Plan, under both the one-way and two-way options for Folsom and Howard Streets, could make a considerable contribution to cumulative traffic noise levels which would exceed the noise standards in the General Plan's Environmental Protection Element.

In general, the Plan, and particularly the proposed street network changes and open space improvements, would improve linkages within the Plan Area and serve to enhance the physical connection between and through various parts of the Plan Area. None of the individual projects in the Plan Area is expected to preclude or interfere with proposed public realm improvements, and many would contribute positively to pedestrian connections, new infrastructure, and/or include open space enhancements. Therefore, the Plan would not combine with these projects and plans and so as to result in significant cumulative impacts related to dividing established communities.

However, implementation of the Plan could result in a significant unavoidable impact with respect to increased traffic noise, which would conflict with a General Plan policy adopted for the purpose of mitigating or avoiding an environmental effect. The Plan, including both the one-way and two-way operation of Folsom and Howard Streets would make a considerable contribution to cumulative traffic noise levels. The EIR identifies and analyzes Mitigation Measures M-NO-1a: Transportation Demand Management for New Development Projects to address this impact, and concludes that no additional mitigation measures for new development projects have been identified to reduce this impact to less than significant. Therefore, the project's contribution to cumulative traffic noise impacts would remain significant and unavoidable with mitigation.

#### IV.B Cultural and Paleontological Resources

#### IV.B.1 Impact CP-1

Impact CP-1: Development under the Plan would result in the demolition or substantial alteration of individually identified historic architectural resources and/or contributors to a historic district or conservation district located in the Plan Area, including as-yet unidentified resources, a substantial adverse change in the significance of a historical resource as defined in CEQA Guidelines Section 15064.5.

The EIR finds that development under the Plan would result in the demolition or substantial alteration of individually identified historic architectural resources and/or contributors to a historic district or conservation district located in the Plan Area, including as-yet unidentified resources, causing a substantial adverse change in the significance of a historical resource as defined in CEQA Guidelines Section 15064.5. The EIR concludes that such impacts could occur as a result of individual development projects under the Plan. The EIR also concludes that development under the Plan in combination with past, present, and reasonably foreseeable future projects in the vicinity could result in the demolition and/or alteration of historical resources, thereby contributing considerably to a cumulative historical resources impact.

The EIR identifies and analyzes Mitigation Measures M-CP-1a: Mandatory Consultation Regarding Avoidance or Minimization of Effects on Historical Resources; M-CP-1b: Documentation of Historical Resource(s); M-CP-1c: Oral Histories; M-CP-1d: Interpretive Program; and M-CP-1e: Video Recordation to address this impact. The EIR finds that, while the foregoing mitigation measures would reduce the adverse impacts of the Plan on historical resources, they would not reduce the impacts to a less-than-significant level because it cannot be stated with certainty that no historical resources would be demolished or otherwise

adversely affected in the Plan Area with implementation of the Plan. Therefore, the impact would remain significant and unavoidable with mitigation.

#### IV.B.2 Impact C-CP-1

Impact C-CP-1: Development under the Plan, in combination with past, present, and reasonably foreseeable future projects in the vicinity, could result in demolition and/or alteration of historic resources, thereby contributing considerably to significant cumulative historical resources impacts.

The EIR finds that development under the Plan may contribute to the loss of individual historic resources and contributors to historic districts by encouraging demolition and alteration of such resources in the Plan Area. These impacts could combine with similar impacts in areas outside the Plan Area to result in significant cumulative impacts in the number of individually eligible historic resources within the SoMa neighborhood and cumulative effects to historic districts that overlap within the Plan Area and adjacent areas. The proposed Plan could contribute considerably to this impact, and several mitigation measures have been identified and analyzed that could mitigate this impact to less than significant, including Mitigation Measures M-CP-1a through M-CP-1e, as noted above. However, because it is uncertain whether or not these mitigation measures could reduce impacts to a less-than-significant level, this impact would remain significant and unavoidable with mitigation.

# **IV.C** Transportation and Circulation

# IV.C.1 Impact TR-3

Impact TR-3: Development under the Plan, including the proposed open space improvements and street network changes, would result in a substantial increase in transit demand that would not be accommodated by local transit capacity, and would cause a substantial increase in delays resulting in adverse impacts on local and regional transit routes.

Development associated with the Plan would generate 4,160 transit trips during the a.m. peak hour, and 4,430 transit trips during the p.m. peak hour. The EIR finds that development under the Plan, including the proposed open space improvements and street network changes, would result in significant adverse transit impacts on Muni capacity and East Bay regional transit screenlines, and would result in transit delays for Muni, Golden Gate Transit, and SamTrans buses. The EIR identifies and analyzes Mitigation Measures M-TR-3a: Transit Enhancements, M-TR-3b: Boarding Improvements, and M-TR-3c, Signalization and Intersection Restriping at Townsend/Fifth Streets to address this impact. The EIR finds that even with implementation of these mitigation measures, impacts would not be reduced to a less-than-significant level. Implementation of Mitigation Measures M-TR-3a, M-TR-3b, and M-TR-3c would reduce the effect of increased ridership and could reduce the travel time impacts or mitigate them to less-than-significant levels. However, because it is not known how much additional funding would be generated for transit service as part of these mitigation measures, or whether SFMTA would provide additional service on the impacted routes to fully mitigate the Plan's impacts, the impacts remain significant and unavoidable with mitigation.

#### IV.C.2 Impact TR-4

Impact TR-4: Development under the Plan, including the proposed open space improvements and street network changes, would not result in pedestrian safety hazards nor result in a substantial overcrowding on sidewalks or at corner locations, but would result in overcrowding at crosswalks.

Development associated with the Plan would generate about 10,550 pedestrian trips (4,430 transit and 6,120 walk and other modes trips) during the p.m. peak hour. New development under the Plan would result in a substantial increase in pedestrians, bicyclists, and vehicle trips in Central SoMa, which could increase the potential for conflicts between modes. However, some of the development projects would include pedestrian improvements, as required under the *Better Streets Plan*, and ongoing City projects such as the Vision Zero effort focused on eliminating traffic deaths by 2024. The proposed street network changes include numerous improvements to the pedestrian network including sidewalk widening to meet the standards in the *Better Streets Plan* where possible, corner sidewalk extensions, pedestrian signal timing upgrades, signalized midblock pedestrian crossings, and opening currently closed crosswalks. Impacts of the Plan related to pedestrian safety hazards would be less than significant.

Implementation of the street network changes, in combination with the additional pedestrians generated by development under the Plan, would result in significant pedestrian LOS impacts at the west and east crosswalks at the intersections of Third/Mission and Fourth/Mission, and at the west crosswalks at the intersections of Fourth/Townsend and Fourth/King during the midday and/or p.m. peak hours. The EIR identifies and analyzes Mitigation Measure M-TR-4: Upgrade Central SoMa Area Crosswalks, to address this impact. The EIR finds that even with implementation of this mitigation measure, because the feasibility of the crosswalk widening beyond the current width is uncertain due to roadway or other physical constraints (e.g., presence of bus stops or platforms), the pedestrian impact at the crosswalks due to implementation of the Plan would remain significant and unavoidable with mitigation.

# IV.C.3 Impact TR-6

Impact TR-6: Development under the Plan, including the proposed open space improvements and street network changes, would result in an increased demand of on-street commercial and passenger loading and a reduction in on-street commercial loading supply such that the loading demand during the peak hour of loading activities would not be accommodated within on-street loading supply, would impact existing passenger loading/unloading zones, and may create hazardous conditions or significant delay that may affect transit, other vehicles, bicycles, or pedestrians.

Implementation of the street network changes associated with the Plan would remove on-street commercial loading spaces and passenger loading/unloading zones on a number of streets either permanently or during peak periods. The EIR finds that development under the Plan, including the proposed open space improvements and street network changes, would result in significant impacts on commercial vehicle loading/unloading activities and passenger loading/unloading activities.

The EIR identifies and analyzes Mitigation Measures M-TR-6a: Driveway and Loading Operations Plan (DLOP) and M-TR-6b: Accommodation of On-Street Commercial Loading Spaces and Passenger Loading/Unloading Zones to address this impact.

The EIR finds that these mitigation measures would reduce the potential for disruption to traffic and transit circulation, and impacts on pedestrians and bicycles in the Plan Area as a result of commercial loading activities. However, replacement of on-street loading and passenger loading/unloading zones may not always be possible due to conditions such as existing parking prohibitions or availability of general on-street spaces that could be converted to commercial loading spaces, or pedestrian circulation area on adjacent sidewalks. Thus, the feasibility of providing replacement commercial loading spaces of similar length on the same block and side of the street or within 250 feet on adjacent side streets cannot be assured in every situation where loading spaces are removed as a result of the street network changes. Locations adjacent to transit-only lanes would also not be ideal for loading spaces because they may introduce new conflicts between trucks and transit vehicles. Given these considerations, the potential locations for replacing all on-street commercial loading spaces on streets where circulation changes are proposed (i.e., Folsom, Howard, Harrison, Bryant, Brannan, Third and Fourth Streets) are limited, and it is unlikely that a sufficient amount of spaces could be provided to offset the net loss in supply and ensure that conflicts between trucks, bicyclists, and other vehicles do not occur. Similarly, for passenger loading/unloading zones, replacement may not always be possible due to conditions such as existing parking prohibitions or lack of general on-street spaces that could be converted to passenger loading spaces. As such, the feasibility of providing replacement passenger loading/unloading zones of similar length that would serve the affected properties, particularly the Moscone Center, hotels, and the Bessie Carmichael School/Filipino Education Center, cannot be assured. For these reasons, loading impacts, particularly during peak hour of loading activities, would remain significant and unavoidable with mitigation.

# IV.C.4 Impact TR-9

Impact TR-9: Construction activities associated with development under the Plan, including the proposed open space improvements and street network changes, would result in substantial interference with pedestrian, bicycle, or vehicle circulation and accessibility to adjoining areas, and would result in potentially hazardous conditions.

In general, the analysis of construction impacts is specific to individual projects, and includes a discussion of temporary roadway and sidewalk closures, relocation of bus stops, effects on roadway circulation due to construction trucks, and the increase in vehicle trips, transit trips and parking demand associated with construction workers. Construction-related transportation impacts associated with individual development, open space, or transportation projects are temporary and generally of short-term duration (e.g., typically between two and three years), and are conducted in accordance with City requirements to ensure that they do not substantially affect transit, pedestrian, or bicycle conditions or circulation in the area. However, given the magnitude of projected development anticipated to occur, and the uncertainty concerning construction schedules, construction activities associated with multiple overlapping projects under the Plan could result in multiple travel lane closures, high volumes of trucks in the local vicinity, and travel lane and sidewalk closures. These in turn could disrupt or delay transit, pedestrians, or bicyclists, or result in potentially hazardous

conditions (e.g., high volumes of trucks turning at intersections). As such, the EIR finds that construction-related transportation impacts would be significant.

The EIR identifies and analyzes Mitigation Measure M-TR-9: Construction Management Plan and Construction Coordination to address this impact. The EIR finds that implementation of Mitigation Measure M-TR-9 would minimize, but would not eliminate, the significant impacts related to conflicts between construction activities and pedestrians, transit, bicyclists, and vehicles. Other measures, such as imposing sequential (i.e., non-overlapping) construction schedules for all projects in the vicinity, were considered but deemed infeasible due to potentially lengthy delays in implementation of subsequent projects. As such, construction-related transportation impacts would remain significant and unavoidable with mitigation.

#### IV.C.5 Impact C-TR-3

Impact C-TR-3: Development under the Plan, including the proposed open space improvements and street network changes, in combination with past, present, and reasonably foreseeable development in San Francisco, would contribute considerably to significant cumulative transit impacts on local and regional transit providers.

Implementation of the Plan would result in significant cumulative impacts, or contribute considerably to cumulative impacts, on capacity utilization on multiple Muni downtown screenlines and corridors, and Central SoMa cordons and corridors. Under 2040 cumulative conditions, development under the Plan would contribute considerably to BART ridership for travel from the East Bay during the a.m. peak hour and to the East Bay during the p.m. peak hours, and the BART East Bay screenlines would operate at more than the 100 percent capacity utilization standard. All other regional screenlines and transit providers ware not projected to exceed the capacity utilization standard under 2040 cumulative conditions. Implementation of the Plan would contribute considerably to significant cumulative impacts, as a result of increased congestion and transit delay on Muni, Golden Gate Transit, and SamTrans routes that operate within the Central SoMa transportation study area.

The EIR identifies and analyzes Mitigation Measures M-TR-3a: Transit Enhancements, M-TR-3b: Boarding Improvements, and M-TR-3c: Signalization and Intersection Restriping at Townsend/Fifth Streets) to address this impact. The EIR finds that the feasibility of identified mitigation measures is uncertain and may not be adequate to mitigate cumulative impacts to less-than-significant levels. Therefore, implementation of the Plan, in combination with past, present and reasonably foreseeable development in San Francisco, would contribute considerably to the significant and unavoidable with mitigation cumulative local and regional transit impacts.

# IV.C.6 Impact C-TR-4

Impact C-TR-4: Development under the Plan, including the proposed open space improvements and street network changes, in combination with past, present, and reasonably foreseeable development in San Francisco, would contribute considerably to significant cumulative pedestrian impacts.

The Plan's proposed street network changes, in combination with other cumulative projects would improve the pedestrian network in Central SoMa and enhance pedestrian safety, including for seniors and persons with

disabilities. Under 2040 cumulative conditions, impacts related to cumulative pedestrian safety hazards would be less than significant.

Under year 2040 cumulative conditions, the Plan would contribute considerably to significant cumulative pedestrian impacts at one or more crosswalks at the intersections of Third/Mission, Third/Howard, Fourth/Mission, Fourth/Howard, Fourth/Folsom, Fourth/Harrison, Fourth/Bryant, Fourth/Brannan, Fourth/Townsend, and Fourth/King during the midday and/or p.m. peak hours. The EIR identifies and analyzes Mitigation Measure M-TR-4: Upgrade Central SoMa Area Crosswalks, to address this impact. The EIR finds that because the feasibility of the crosswalk widening beyond the current width is uncertain due to roadway or other physical constraints (e.g., presence of bus stops or platforms), the pedestrian impact at the crosswalks due to implementation of the Plan would remain significant and unavoidable. Therefore, implementation of the Plan, in combination with past, present and reasonably foreseeable development in San Francisco, would contribute considerably to the significant and unavoidable with mitigation cumulative pedestrian impacts.

#### IV.C.7 Impact C-TR-6

Impact C-TR-6: Development under the Plan, including the proposed open space improvements and street network changes, and the associated increased demand of on-street loading in combination with past, present, and reasonably foreseeable development in San Francisco, would contribute considerably to significant cumulative loading impacts.

Implementation of the street network changes associated with the Plan would remove on-street commercial loading spaces and passenger loading/unloading zones on a number of streets either permanently or during peak periods. These conditions would worsen with cumulative projects that also remove on-street commercial loading spaces and passenger loading/unloading zones, resulting in significant cumulative impacts. The EIR identifies and analyzes Mitigation Measures M-TR-6a: Driveway and Loading Operations Plan (DLOP) and M-TR-6b: Accommodation of On-Street Commercial Loading Spaces and Passenger Loading/Unloading Zones to address this impact. The EIR finds that because the feasibility of providing replacement commercial loading spaces and passenger loading/unloading zones of similar lengths is uncertain, loading impacts due to implementation of the Plan would remain significant and unavoidable. Therefore, implementation of the Plan, in combination with past, present and reasonably foreseeable development in San Francisco, would contribute considerably to the significant and unavoidable with mitigation cumulative loading impacts.

#### IV.D Noise and Vibration

# IV.D.1 Impact NO-1

Impact NO-1: Development under the Plan, including the proposed street network changes, would generate noise that would result in exposure of persons to noise levels in excess of standards in the San Francisco

General Plan or Noise Ordinance (Article 29 of the *Police Code*), and would result in a substantial permanent increase in ambient noise above existing levels.

#### **Traffic Noise Impacts**

Noise modeling was undertaken for 149 street segments to evaluate changes in traffic noise between existing conditions and each of the three development scenarios: (1) Existing + Growth Attributed to the Plan; (2) Existing + Growth Attributed to the Plan with Street Improvements (Folsom/Howard one-way); and (3) Existing + Growth Attributed to the Plan with Street Improvements (Folsom/Howard two-way). The results of the traffic noise modeling revealed that effects of Plan-generated growth on the existing noise environment would be relatively limited.

Under the Existing + Growth Attributed to the Plan scenario, traffic increases would result in noise increases of 2.5 dBA or less. Therefore, traffic generated by anticipated Plan Area development alone would not result in a substantial permanent increase in ambient noise levels, and would not expose persons to noise levels in excess of standards in the *San Francisco General Plan*. When compared to the three dBA perceptibility threshold, a 2.5 dBA noise increase would have a less-than-significant impact on existing residential and other noise-sensitive uses. The proposed open space improvements would generate little, if any, new vehicular traffic and, accordingly, would result in little or no increase in indirect traffic-generated noise.

Under the Existing + Growth Attributed to the Plan with Street Improvements (Folsom/Howard one-way) scenario, traffic increases would result in would result in noise increases of 2.4 dBA or less along study segments; these increases of less than three dBA would not be noticeable and would be less than significant.

Under the Existing + Growth Attributed to the Plan with Street Improvements (Folsom/Howard two-way) scenario, two street segments would experience an increase in traffic noise of three dBA or more. The two-way Folsom and Howard Street network changes would result in noise increases of 3.1 dBA and 5.2 dBA along Howard Street between 10th and 11th Streets and Howard Street west of 11th Street, respectively. This would be a significant impact. At all other locations under this scenario, traffic noise increases would be less than three dBA and thus would be less than significant.

The EIR identifies and analyzes Mitigation Measures M-NO-1a: Transportation Demand Management for New Development Projects to reduce this impact. The EIR finds that while implementation of Mitigation Measure M-NO-1a would reduce traffic noise on Howard Street under the two-way option for Howard and Folsom Streets, it may not be sufficient to reduce the impact to a less-than-significant level. Therefore, noise impacts associated with implementation of the Plan and the two-way option for Howard and Folsom Streets would remain significant and unavoidable with mitigation.

Mitigation Measure M-NO-1a requires project sponsors to develop and implement a Transportation Demand Management (TDM) Plan pursuant to the Planning Department's TDM Program. One of the benefits of the TDM Program is to provide more certainty to project sponsors in the development review process. Under the TDM program, because a project sponsor knows its TDM requirements before submitting a development application, it can take those requirements into account when designing and financing the project. However, the TDM requirements proposed in the Central SoMa Plan legislation are substantially greater than those originally adopted in Planning Code Section 169. As a result, many development projects that submitted a development application prior to the introduction of the Central SoMa legislation were designed and financed

in ways that make it infeasible for those projects to meet the Central SoMa TDM requirements. Construction of these projects is integral to achieving the goals of the Central SoMa Plan.

For these reasons, the Commission hereby finds that Mitigation Measure M-NO-1a is infeasible to the extent it applies to projects with completed development applications or environmental evaluation applications on file with the Planning Department before January 1, 2018.

The Commission hereby adopts Mitigation Measure M-NO-1a as modified below. With these modifications, the Commission finds that Mitigation Measure M-NO-1a is feasible.

Mitigation Measure M NO 1a: Transportation Demand Management for New Development Projects. To reduce vehicle noise from subsequent development projects in the Plan Area, the project sponsor and subsequent property owners (excluding 100 percent affordable housing projects) shall develop and implement a TDM Plan for a proposed project's net new uses (including net new accessory parking spaces) as part of project approval. The scope and number of TDM measures included in the TDM Plan shall be in accordance with Planning Department's TDM Program Standards for the type of development proposed, and accompanying appendices, except that projects with complete development applications or Environmental Evaluation Applications (EEAs) on file with the Planning Department before January 1, 2018 shall meet a minimum of 75% of the TDM requirements in the Planning Department's TDM Program Standards. The TDM Program Standards and accompanying appendices are expected to be refined as planning for the proposed TDM Ordinance continues. Each subsequent development project's TDM Plan for proposed net new uses shall conform to the most recent version of the TDM Program Standards and accompanying appendices available at the time of the project Approval Action, as Approval Action is defined in Section 31.04(h) of the San Francisco Administrative Code. The Planning Department shall review and approve the TDM Plan, as well as any subsequent revisions to the TDM Plan. The TDM Plan shall target a reduction in the vehicle miles traveled (VMT) rate (i.e., VMT per capita), monitor and evaluate project performance (actual VMT), and adjust TDM measures over time to attempt to meet VMT target reduction. This measure is applicable to all projects within the Plan Area that do not otherwise qualify for an exemption under Article 19 of the CEQA Guidelines. This measure is superseded for those projects that are already required to fully comply with the TDM Program Standards (i.e., without reductions in target requirements) in the Plan Area. The TDM Plan shall be developed in consultation with the Planning Department and rely generally on implementation of measures listed in the Planning Department TDM Program Standards and accompanying appendices in effect at the time of the Project Approval Action. The TDM program may include, but is not limited to the types of measures, which are summarized below for explanatory example purposes. Actual development project TDM measures shall be applied from the TDM Program Standards and accompanying appendices, which describe the scope and applicability of candidate measures in detail:

- 1. Active Transportation: Provision of streetscape improvements to encourage walking, secure bicycle parking, shower and locker facilities for cyclists, subsidized bike share memberships for project occupants, bicycle repair and maintenance services, and other bicycle-related services;
- 2. Car-Share: Provision of car-share parking spaces and subsidized memberships for project occupants;
- 3. Delivery: Provision of amenities and services to support delivery of goods to project occupants;

- 4. Family-Oriented Measures: Provision of on-site childcare and other amenities to support the use of sustainable transportation modes by families;
- 5. High-Occupancy Vehicles: Provision of carpooling/vanpooling incentives and shuttle bus service;
- 6. Information: Provision of multimodal wayfinding signage, transportation information displays, and tailored transportation marketing services;
- 7. Land Use: Provision of on-site affordable housing and healthy food retail services in underserved areas; and
- 8. Parking: Provision of unbundled parking, short-term daily parking provision, parking cash out offers, and reduced off-street parking supply.

#### Noise Generating Sources

Development of certain commercial uses in proximity to existing residential uses would increase the potential for noise disturbance or conflicts. Depending on the type of commercial activities, noise generated from the sources such as loading/unloading activities, delivery trucks, garbage trucks, PDR and light industrial uses, could result in a substantial permanent, temporary or periodic increase in ambient noise levels, creating noise conflicts between residential and commercial uses. The EIR identifies and analyzes **Mitigation Measure M-NO-1b: Siting of Noise-Generating Uses** to address this impact. The EIR finds that implementation of Mitigation Measure M-NO-1b and compliance with the Section 2909 of the Noise Ordinance would render impacts less than significant with respect to potential conflicts between new noise-generating uses and noise-sensitive land uses.

#### Noise Compatibility of Future Uses

The Plan proposes to permit nighttime entertainment uses within a limited area, south of Harrison Street between Fourth and Sixth Streets, where the Plan would establish a new Central SoMa SUD. Because entertainment uses typically generate nighttime noise and residential uses require quieter nighttime noise levels, noise conflicts could result where these land uses are in proximity to one another and where buildings may not be sufficiently insulated to prevent the intrusion of excessive noise. The EIR identifies and analyzes Mitigation Measure M-NO-1b: Siting of Noise-Generating Uses to address this impact. The EIR finds that implementation of Mitigation Measure M-NO-1b and compliance with the San Francisco Building Code, Administrative Code, Planning Code, and Police Code, and Regulation of Noise from Places of Entertainment would reduce noise impacts to the maximum extent feasible, consistent with the General Plan, and would reduce the potential for noise conflicts between new entertainment and residential uses to a less-than-significant level.

# IV.D.2 Impact NO-2

Impact NO-2: Development under the Plan, including the proposed street network changes and open space improvements, would result in construction activities in the Plan Area that could expose persons to substantial temporary or periodic increases in noise levels substantially in excess of ambient levels.

Development that could result from implementation of the Plan would result in construction of new buildings, demolition, or retrofitting (if applicable) near existing residential or other noise-sensitive uses. The noise levels associated with construction equipment such as pile driving and concrete saws would exceed the ambient noise levels of approximately 70 to 75 dBA, and, absent noise controls, would exceed the limit specified in the *Police Code* of 80 dBA at 100 feet. This would be a significant impact. Similar noise levels could be reached with operation of multiple pieces of construction equipment, on the same site or on multiple sites, depending on their distance from sensitive receptors. Similarly, the duration of noise experienced by receptors may be increased due to overlapping construction projects. The EIR identifies and analyzes Mitigation Measures M-NO-2a: General Construction Noise Control Measures and M-NO-2b: Noise and Vibration Control Measures during Pile Driving to address this impact.

The EIR finds implementation of Mitigation Measures M-NO-2a and M-NO-2b would reduce the noise impact from future construction throughout the Plan Area to a less-than-significant level from individual construction sites. However, a number of projects have environmental applications on file and are dependent upon the Central SoMa Plan's proposed zoning. It is possible that such projects, some of which are located in close proximity to each other, could be under construction at the same time. The combined effect of these noise impacts may result in noise levels for which available feasible mitigation measures may not be sufficient to reduce the impact to less than significant. Therefore, this impact remains significant and unavoidable with mitigation.

#### IV.D.3 Impact C-NO-1

Impact C-NO-1: Development under the Plan, including the proposed street network changes and open space improvements, in combination with past, present, and reasonably foreseeable future projects, would result in cumulative noise impacts.

Noise modeling was undertaken for 149 street segments to evaluate changes in traffic noise between 2040 conditions and each of the three development scenarios: (1) 2040 Cumulative + Growth Attributed to the Plan; (2) 2040 Cumulative + Growth Attributed to the Plan with Street Improvements (Folsom/Howard one-way); and (3) 2040 Cumulative + Growth Attributed to the Plan with Street Improvements (Folsom/Howard two-way). The results of the traffic noise modeling revealed that effects of Plan-generated and cumulative traffic growth would be relatively minimal overall.

Under the 2040 Cumulative + Growth Attributed to the Plan scenario, traffic noise increases would generally be less than three dBA. One street segment on Fifth Street between Bryant and Brannan Streets would experience a noise increase greater than three dBA; this would be a significant cumulative impact. However, the Plan contribution would be minimal (less than 0.5 dBA) and thus not a considerable contribution to the significant cumulative impact.

Under the 2040 Cumulative + Growth Attributed to the Plan with Street Improvements (Folsom/Howard one-way) scenario, a significant cumulative impact would occur on Fourth Street between Bryant and Brannan Streets and on Bryant Street east of Fourth Street. Under the 2040 Cumulative + Growth Attributed to the Plan with Street Improvements (Folsom/Howard two-way) scenario, significant cumulative impacts would occur on Howard Street west of Fifth Street, Fourth Street between Bryant and Brannan Streets, and on Bryant Street east of Fourth Street. Therefore, the Plan growth plus the street network changes with both one-way and two-

way options for Folsom and Howard Streets would make a considerable contribution to cumulative significant traffic noise impacts. Therefore, this impact remains significant and unavoidable.

#### IV.E Air Quality

Impact AQ-3: Operation of subsequent individual development projects in the Plan Area and street network changes, but not proposed open space improvements, would violate an air quality standard, contribute to an existing or projected air quality violation, and/or result in a cumulatively considerable net increase of criteria pollutants for which the project region is in nonattainment under an applicable federal or State ambient air quality standard.

Development of individual development projects within the Plan Area could generate vehicle trips and other operational emissions, such as emissions from natural gas combustion, landscape maintenance activities, and painting that would result in a significant increase in criteria air pollutants. With regard to proposed street network changes, these projects would include conversion of Howard and Folsom Streets to accommodate additional travel modes including bicycles and transit, reduction in travel lanes and installation of transit only lanes and bicycle facilities on Third Street and Fourth Street, creation of transit only lanes on Bryant Street and Harrison Street and minor reconfiguration to Brannan Street. Given the number of proposed street network changes, it is conservatively judged that the street network changes would result in significant criteria air pollutant emissions as a result of slower moving vehicle speeds, which would result in an increase in vehicle emissions. The EIR identifies and analyzes Mitigation Measures M-NO-1a: Transportation Demand Management for New Development Projects, M-AQ-3a: Education for Residential and Commercial Tenants Concerning Low-VOC Consumer Products, and M-AQ-3b: Reduce Operational Emissions, to address this impact.

The EIR finds that implementation of these mitigation measures is required for future individual development projects in the Plan Area that would exceed BAAQMD screening criteria. However, without specific detail on the size and extent of these projects, it is not possible to estimate emissions or the effectiveness or feasibility of the mitigation measures. Additionally, local government has no authority over vehicle emissions standards, which are established by federal and state law. Existing emissions laws and regulations, including the federal Corporate Average Fuel Economy requirements and California's Clean Car (Pavley) Standards to reduce greenhouse gas emissions, would result in declining vehicle emissions over time. However, no feasible mitigation exists for criteria air pollutant emissions resulting from slower vehicle speeds (and increased idling times) that may occur as a result of the proposed street network changes. Therefore, this impact remains significant and unavoidable with mitigation. It should be noted that the identification of this significant impact does not preclude the finding of future less-than-significant impacts for subsequent projects that comply with applicable screening criteria or meet applicable thresholds of significance.

Impact AQ-5: Development under the Plan, including proposed street network changes, would result in operational emissions of fine particulate matter (PM25) and toxic air contaminants that would result in exposure of sensitive receptors to substantial pollutant concentrations.

The EIR finds that Plan traffic would incrementally expand the geographic extent of the Air Pollutant Exposure Zone (APEZ), adding to the APEZ all of the approximately 40 parcels north of the I-80 freeway that are currently outside the zone (these parcels are largely concentrated near Second and Folsom Streets and along Shipley Street

between Fifth and Sixth Streets), and also adding to the APEZ a large number of parcels south of the freeway, including South Park. As a result of Plan-generated traffic, including the proposed street network changes, excess cancer risk within the APEZ would increase by as much as 226 in a million and PM2.5 concentrations would increase by up to 4.54 μg/m<sup>3</sup> at individual receptor points, which substantially exceed the thresholds identified in the EIR. The EIR also finds that both existing and new stationary sources, as well as other nonpermitted sources in the Plan Area, could result in potential health risks (primarily lifetime cancer risk) to sensitive receptors, which would be expected to consist mostly of persons living in residential projects developed in the Plan Area, particularly if these projects were to include sources of TACs. Among these sources would be diesel-powered emergency generators, which are generally required to be installed in buildings with occupiable floors above 75 feet in height. Finally, the EIR finds that indirect traffic generated by the Plan, as well as the reconfiguration of the street network in the Plan Area, would add and relocate vehicle emissions that would change the geographic extent and severity of the APEZ, significantly exacerbating existing localized air quality conditions. With Plan traffic, the additional parcels that would be added to the APEZ are not currently subject to Health Code Article 38; therefore, new sensitive use projects proposed on these lots would be exposed to substantial pollutant concentrations resulting from Plan-generated traffic, which would result in a significant impact. The EIR identifies and analyzes Mitigation Measure M-NO-1a: Transportation Demand Management for New Development Projects, to address the impact associated with Plan-generated traffic. Additionally, the EIR identifies and analyzes Mitigation Measures M-AQ-5a: Best Available Control Technology for Diesel Generators and Fire Pumps; M-AQ-5b: Siting of Uses that Emit Particulate Matter (PM2.5), Diesel Particulate Matter, or Other Toxic Air Contaminants; M-AQ-5c: Update Air Pollution Exposure Zone for San Francisco Health Code Article 38; M-AQ-5d: Land Use Buffers around Active Loading Docks; and M-AQ-5e: Central SoMa Air Quality Improvement Strategy, to address these impacts.

The EIR notes that Mitigation Measures M-AQ-5a and M-AQ-5b would reduce emissions of PM25 and other TACs from new stationary sources to less-than-significant levels. Mitigation Measure M-AQ-5c and M-AQ-5d would protect new sensitive land uses from emissions associated with truck activity areas and on sites not currently subject to Article 38, thereby reducing exposure of new sensitive land uses from Plan-generated traffic emissions to less than significant. Mitigation Measure M-AQ-5e would establish a strategy to reduce the exposure of residents and other sensitive land uses to TACs generated by the Plan. However, mobile sources generated by the Plan would significantly affect the geography and severity of the Air Pollutant Exposure Zone. Mitigation Measure M-NO-1a would reduce the number of vehicle trips generated by the Plan, but because the degree to which trips (and thereby emissions) could be reduced by these measures cannot be reliably estimated. In addition, vehicle emissions are regulated at the state and federal level, and local jurisdictions are preempted from imposing stricter emissions standards for vehicles. For this reason, and because no other feasible mitigations are available, the impact of traffic-generated TACs on existing sensitive receptors remains significant and unavoidable with mitigation.

Impact C-AQ-1: Development under the Plan, including proposed street network changes, but not open space improvements, in combination with past, present, and reasonably foreseeable future projects in the vicinity, under cumulative 2040 conditions, would contribute considerably to criteria air pollutant impacts.

BAAQMD considers criteria air pollutant impacts to be cumulative by nature. Operational criteria air pollutant emissions of the Plan (assessed using the Plan-level thresholds from the BAAQMD), addressed

individually and cumulatively in the EIR, would not make a considerable contribution to regional emissions of criteria air pollutants, given the Plan's consistency with the Clean Air Plan and the modest growth in VMT compared to population growth, and would not result in intersection volumes that would trigger a concern with regard to localized CO concentrations. However, as discussed above, subsequent individual development projects and proposed street network changes could emit criteria air pollutants or result in increased vehicle delays, thereby increasing vehicle emissions in excess of the project-level significance criteria, resulting in a considerable contribution to cumulative air quality impacts. Potential open space improvements in the Plan Area would be considerably smaller in size and less than 20 acres, and would therefore not make a considerable contribution to criteria pollutant emissions. Therefore, cumulative operational criteria air pollutant impacts from open space improvements would be less than significant.

The EIR identifies and analyzes Mitigation Measures M-NO-1a: Transportation Demand Management for New Development Projects, M-AQ-3a: Education for Residential and Commercial Tenants Concerning Low-VOC Consumer Products, M-AQ-3b: Reduce Operational Emissions, M-AQ-5a: Best Available Control Technology for Diesel Generators and Fire Pumps, Mitigation Measure M-AQ-5e: Central SoMa Air Quality Improvement Strategy, M-AQ-4a: Construction Emissions Analysis, and M-AQ-4b: Construction Emissions Minimization Plan to address this impact.

The EIR finds that even with implementation of these mitigation measures, impacts with respect to subsequent development projects in the Plan Area and the proposed street network changes under 2040 cumulative conditions would remain significant and unavoidable with mitigation. However, the identification of this significant impact does not preclude the finding of future less-than-significant impacts for subsequent projects that comply with applicable screening criteria or meet applicable thresholds of significance.

Impact C-AQ-2: Development under the Plan, including proposed street network changes, but not open space improvements, in combination with past, present, and reasonably foreseeable future projects in the vicinity, under cumulative 2040 conditions, would contribute considerably to criteria air pollutant impacts. (Significant and Unavoidable with Mitigation)

The EIR finds that the Plan would indirectly result in traffic emissions and emissions from stationary sources that would have a significant effect on sensitive receptors. These emissions would contribute considerably to cumulative health risk effects within the Plan Area and vicinity. Therefore, the Plan would result in a significant cumulative impact with respect to PM 2.5 and TAC emissions. In addition, the results of the cumulative health risk assessment indicate that Plan-generated traffic would increase the geographic extent of the APEZ under 2040 cumulative conditions, as compared to existing conditions. Within the APEZ, Plangenerated traffic would increase excess cancer risk by more than seven per one million persons exposed, while PM25 concentrations would increase by up to 0.17  $\mu$ g/m3 at individual receptor points. Therefore, Plangenerated traffic would significantly affect both the geography and severity of health risks within the Plan Area under 2040 cumulative conditions, resulting in a considerable contribution to cumulative health risk impacts. The proposed street network changes would not generate new vehicle trips but would relocate vehicle trips, thereby potentially exacerbating this impact. The proposed open space improvements would not be of sufficient magnitude to draw large numbers of users from outside the immediate neighborhood and would be expected to generate little, if any, motor vehicle travel. Therefore, the proposed open space improvements would not make a considerable contribution to cumulative health risk impacts.

The EIR identifies and analyzes Mitigation Measure M-NO-1a: Transportation Demand Management for New Development Projects, and Mitigation Measure M-AQ-4a: Construction Emissions Analysis, to address this impact. The EIR also identifies and analyzes Mitigation Measures M-AQ-5a: Best Available Control Technology for Diesel Generators and Fire Pumps; M-AQ-5b: Siting of Uses that Emit Particulate Matter (PM2s), Diesel Particulate Matter, or Other Toxic Air Contaminants; and M-AQ-5c: Update Air Pollution Exposure Zone for San Francisco Health Code Article 38, to address this impact as well. Finally, the EIR identifies and analyzes Mitigation Measure M-AQ-6b: Implement Clean Construction Requirements, to address this impact.

The EIR finds that even with implementation of these mitigation measures, cumulative impacts with respect to subsequent development projects and proposed street network changes, and emissions of TACs generated by development occurring pursuant to the Plan under 2040 cumulative conditions would result in significant cumulative impacts to existing sensitive receptors; therefore, this impact remains significant and unavoidable with mitigation.

#### IV.F Wind

#### IV.F.1 Impact WI-1

Impact WI-1: Subsequent future development anticipated under the Plan could alter wind in a manner that substantially affects public areas.

Wind tunnel testing was performed to generally define the pedestrian wind environment that currently exists, and would exist with Plan implementation, on sidewalks and open spaces around the Plan Area. For this program-level wind testing, wind tunnel models did not include detailed landscape features in open areas or specific building articulation beyond basic setbacks. The results indicate that the Plan could result in four new exceedances of the 26 mph hazard criterion, resulting in a significant impact. Because building designs, large street trees, and street furniture were not included in the wind tunnel model, the test results reported are conservative and likely to indicate higher wind speeds than would actually occur. It is expected that the landscaping features and building articulation would be expected to eliminate the five hazard criterion exceedances that were identified in the Plan model.

The EIR identifies and analyzes Mitigation Measure M-WI-1: Wind Hazard Criterion for the Plan Area to address this impact. The EIR finds that implementation of Mitigation Measure M-WI-1 would reduce the potential for a net increase in wind hazard exceedances and the hours of wind hazard exceedances. However, it cannot be stated with certainty that each subsequent development project would be able to meet the one-hour wind hazard criterion of 26 miles per hour equivalent wind speed performance standard without substantial modifications to the project's design and program such that the project would not be able to be developed to allowable building heights proposed by the Plan. Therefore, this impact remains significant and unavoidable with mitigation. This determination does not preclude the finding that specific development projects would result in less-than-significant wind impacts depending on the design and site conditions.

# **SECTION V**

# Why Subsequent Environmental Analysis or Recirculation Is Not Required

For the reasons set forth below and elsewhere in the Administrative Record, none of the factors are present that would necessitate recirculation of the Final EIR under CEQA Guideline Section 15088.5 or the preparation of a subsequent or supplemental EIR under CEQA Guideline Section 15162. The Response to Comments document thoroughly addressed all public comments that the Planning Department received on the Draft EIR. In response to these comments, the Department added new and clarifying text to the EIR and modified some mitigation measures.

The Response to Comments document, which combined with the Draft EIR and the Errata comprise the Final EIR, analyzed all of these changes, including the Project, and determined that these changes did not constitute new information of significance that would alter any of the conclusions of the EIR. Further, additional changes to the Project have been incorporated into the project after publication of the Response to Comments document. These changes have been addressed orally by staff or in staff reports, which statements and reports are incorporated herein by reference, and based on this information, the Planning Department has determined that these additional changes do not constitute new information of significance that would alter any of the conclusions of the EIR.

Based on the information set forth above and other substantial evidence in light of the whole record on the Final EIR, the Commission determines that (1) the Project is within the scope of the project description analyzed in the Final EIR; (2) approval of Project will not require important revisions to the Final EIR due to the involvement of new significant environmental effects or a substantial increase in the severity of previously identified significant effects; (3) taking into account the Project and other changes analyzed in the Final EIR, no substantial changes have occurred with respect to the circumstances under which the Project are undertaken which would require major revisions to the Final EIR due to the involvement of new significant environmental effects, or a substantial increase in the severity of effects identified in the Final EIR; and (4) no new information of substantial importance to the Project has become available which would indicate (a) the Project or the approval actions will have significant effects not discussed in the Final EIR, (b) significant environmental effects will be substantially more severe; (c) mitigation measures or alternatives found not feasible which would reduce one or more significant effects have become feasible; or (d) mitigation measures or alternatives which are considerably different from those in the Final EIR would substantially reduce one or more significant effects on the environment. Consequently, there is no need to recirculate the Final EIR under CEQA Guideline Section 15162.

#### **SECTION VI**

# **Evaluation of Project Alternatives**

This section describes the EIR alternatives and the reasons for rejecting the Alternatives as infeasible. This Article also outlines the Project's purposes and provides the rationale for selecting or rejecting alternatives, and describes the Project alternative components analyzed in the EIR.

CEQA mandates that an EIR evaluate a reasonable range of alternatives to the project, which would "feasibly attain most of the basic objectives of the project, but would avoid or substantially lessen effects of the project, and evaluate the comparative merits of the project" (CEQA Guidelines Section 15126.6(a)).

CEQA requires that every EIR evaluate a "No Project" alternative as part of the range of alternatives analyzed in the EIR. The Central SoMa Plan EIR's No Project analysis was prepared in accordance with CEQA Guidelines Sections 15126.6(e)(3)(A) and (C).

Alternatives provide a basis of comparison to the Project in terms of beneficial, significant, and unavoidable impacts. This comparative analysis is used to consider reasonable feasible options for minimizing environmental consequences of the Preferred Project.

#### VI.A Alternatives Rejected and Reasons for Rejection

The Alternatives set forth in the Final EIR and listed below are hereby rejected as infeasible based upon substantial evidence in the record, including evidence of economic, legal, social, technological, and other considerations described in this Section, in addition to those described in Section VII below, which are hereby incorporated by reference, that make these alternatives infeasible. These determinations are made with the awareness that CEQA defines "feasibility" to mean "capable of being accomplished in a successful manner within a reasonable period of time, taking into account economic, environmental, legal, social, and technological factors." (CEQA Guidelines § 15364.) Under CEQA case law, the concept of "feasibility" encompasses (i) the question of whether a particular alternative promotes the underlying goals and objectives of a project; and (ii) the question of whether an alternative is "desirable" from a policy standpoint to the extent that desirability is based on a reasonable balancing of the relevant economic, environmental, social, legal, and technological factors.

#### VI.A.1 No Project Alternative (Alternative 1)

Under the No Project Alternative, development within the Plan area would proceed consistent with existing land use controls, including the East SoMa Area Plan and existing use and height and bulk districts. The No Project Alternative would not include implementation of the Plan's proposed street network changes, nor would the open spaces or open space improvements set forth in the Plan be expected to be implemented Although both the East SoMa Plan and the Western SoMa Plan call for increasing the amount of open space in their respective plan areas, neither adopted area plan identifies specific park sites or open space improvements to facilitate these plans' respective policy objectives. Therefore, no specific open space or street network

improvements are assumed under the No Project Alternative other than efforts currently under way or recently completed, such as the proposed Sixth Street Improvement Project along the western boundary of the Plan Area (which would include widened sidewalks and street tree planting), and the new Annie Alley Plaza (off of Mission Street between Second and Third Streets) and portions of San Francisco Public Works' SoMa Alleyway Improvement Project that are located in the western portion of the Plan Area, along Minna, Natoma, Tehama, Clementina, Shipley, and Clara Streets. Individual development projects under the No Project Alternative are assumed to meet Better Streets Plan requirements. The No Project Alternative has been identified as the environmentally superior alternative.

If the No Project Alternative were implemented, in the area of Land Use and Land Use Planning, changes in land use would be expected to occur more slowly under the No Project Alternative, compared to those with implementation of the Plan because, without changes in use districts (e.g., SLI to CMUO) and increased height limits, there would be less incentive to redevelop many of the parcels in the Plan Area. Moreover, as shown in Table VI-1, less overall development would occur in the Plan Area, compared with that forecast under the Plan. This alternative would not involve any construction within, or alter the physical or operational characteristics of, current public rights of way or open space areas. Consequently, the No Project Alternative would not include new mid-block crosswalks or other improvements that would improve connectivity within and adjacent to the Plan Area.

Under this alternative, impacts would be the same in the topic area of Cultural and Paleontological Resources, although less than significant construction-related impacts on architectural historical resources and impacts to human remains and tribal cultural resources would be lessened, and significant but mitigable impacts to archeological resources would be avoided.

Transportation and Circulation impacts would differ somewhat from the Plan. VMT and traffic hazard impacts would be the same as under the Plan, while regional transit capacity utilization under this alternative would be less than significant and transit capacity impacts would be significant and unavoidable. Pedestrian impacts under this alternative would remain significant and bicycle impacts would remain less than significant, as under the Plan. Loading impacts would be reduced to a less than significant level under this alternative; parking impacts would remain less than significant; and emergency vehicle access impacts would be less than significant as compared to the less than significant with mitigation under the Plan. Construction impacts to transit would be expected to be less than significant with project-specific mitigation.

Noise and Vibration impacts from traffic would be lessened, but overall cumulative traffic noise impacts would be significant and unavoidable, as with the Plan. It is anticipated that construction noise and vibration impacts would be less than significant with project-specific mitigation, similar to the Plan.

In the area of Air Quality and Greenhouse Gas Emissions, this alternative would have similar impacts to the Plan, including significant and unavoidable impacts related to traffic-generated toxic air contaminants. Furthermore, to the extent that development under this alternative that is precluded in the Plan Area occurs in less dense areas and areas less well-served by transit, this development could generate substantially greater air quality and greenhouse gas impacts than under the Plan.

This alternative would avoid the Plan's impacts in the topic areas of Aethetics (less than significant under the Plan) and Wind (significant and unavoidable under the Plan). The Plan's less than significant Shadow impacts would also be reduced. Hydrology and Water Quality (sea level rise and combined sewer system) impacts would remain less than significant, as under the Plan.

The No Project Alternative is hereby rejected as infeasible because, although it would eliminate some of the Project's significant and unavoidable impacts, it would fail to meet most of the basic objectives of the Project. The No Project Alternative would not accommodate a substantial amount of growth, allowing up to approximately 2,400 residential units, and thus would not alleviate the demand for housing or pressure on rents. Nor would this alternative allow the Plan Area to accommodate a substantial amount of new jobs. Increasing housing and jobs capacity is necessary to accommodate some of the City and region's substantial demand for growth in a transit-rich, walkable, and bike-able location. While any development under the current zoning would still pay the City's applicable development impact fees for any new development, the reduced development would pay lower total fees, which would not be enough to support the same level of improvements for the neighborhood. Under the No Project Alternative, the City would generate only a small percentage of the funding necessary to improve conditions for people walking, bicycling, and taking transit. As a result, the City would be unable to improve pedestrian conditions by widening sidewalks, creating new crosswalks, and improving existing crossings as envisioned by the Plan. Nor would the No Project Alternative allow the City to fund protected bicycle lanes on many of the neighborhood's streets, as envisioned by the Plan. Nor would it allow the City to fund transit improvements to serve this neighborhood to the same extent. Under the No Project Alternative the City would generate much less funding necessary to offer parks and recreational opportunities in this neighborhood compared to the Plan. And under the No Project Alternative, reduced development in this transit-rich location would result in a lesser reduction of greenhouse gas emissions from driving as well as a lesser reduction of pressure on undeveloped greenfield locations that have high environmental benefit. Furthermore, under the No Project Alternative, existing historic buildings would not be able to sell Transferable Development Rights to fund their rehabilitation and maintenance, which could result in less preservation of historic resources. Nor would the No Project Alternative support the designation of historically significant and contributory buildings under Planning Code Articles 10 and 11. Under the No Project Alternative there would be no funding to build new facilities for community services such as health care clinics and job training centers. For these reasons, the No Project Alternative is not a feasible alternative.

A proposal to include a Mello-Roos Community Facilities District (CFD) in the Central SoMa Plan is also under consideration. This CFD would provide funding towards regional transit; funding for maintenance and operations of parks and open space; funding for environmental sustainability and resilience strategies such as neighborhood greening, air quality improvements, and stormwater management; funding to help preserve the Old Mint; and funding for cultural and social programming. The No Project Alternative would not include this CFD, and thus not provide for these public services and quality of life improvements. For this additional reason, the No Project Alternative is hereby rejected as infeasible economically, socially and from an urban planning perspective because it does not meet the City's goals to create an economically diversified and lively jobs center, provide safe and convenient transportation that prioritizes walking, bicycling, and transit, offer an abundance of parks and recreational opportunities, create an environmentally sustainable and resilient neighborhood, and accommodate a substantial amount of jobs and housing.

# VI.A.2 Reduced Heights Alternative (Alternative 2)

The Reduced Heights Alternative would result in implementation of the same land use districts and General Plan amendments as under the Plan, except for text and height amendments that relate to maximum permitted building heights as well as building bulk (regulated through the use of floor-plate size restrictions and required setbacks) within Plan Area height districts. The Reduced Heights Alternative would permit

fewer tall buildings south of the elevated Interstate 80 freeway than would be allowable under the Plan. Both the Reduced Heights Alternative and the Project would increase height limits along much of Fourth, Harrison, and Bryant Streets from 65 feet to 85 feet. However, the Reduced Heights Alternative would allow for four towers of 160 feet or more in height south of the freeway, whereas the Plan would allow up to 10 towers in this area. Also, on the south side of Harrison Street between Second and Fourth Streets, the Reduced Heights Alternative would allow future buildings at heights no greater than 130 feet, whereas the Plan would allow for four towers 160 feet tall and greater. The Reduced Heights Alternative would include the same street network changes and open space improvements that are proposed under the Plan. This alternative assumes that most of the same sites would be developed as under the Plan, although the reduced heights make some development infeasible, and on other sites the development would occur at a lower intensity, resulting in less development than that assumed under the Plan. Overall, the Reduced Heights Alternative would result in a decrease of development potential of approximately 25% within the Plan Area.<sup>1</sup>

If the Reduced Heights Alternative were implemented, it would not reduce to a less-than-significant level any of the significant impacts of the Project. Land use and land use planning impacts would be similar to the Plan, including a significant and unavoidable conflict with General Plan policy regarding traffic noise. The alternative's impacts on would be the same as under the Plan. Although the Reduced Heights Alternative would have a somewhat lesser impact than the Plan in the topic area of Transportation and Circulation, none of the significant impacts would be reduced to less-than significant levels. Shadow impacts, which were less than significant under the Plan, would be substantially lessened under this alternative. The Reduced Heights Alternative would have the same impacts as the Plan in the topic areas of Aesthetics, Cultural and Paleontological Resources, Noise and Vibration, Air Quality and Greenhouse Gas Emissions, Wind and Hydrology and Water Quality (combined sewer system and sea level rise).

The Reduced Heights Alternative is hereby rejected as infeasible because it would not eliminate any of the significant and unavoidable effects associated with the Plan, and it would not meet several of the basic project objectives to the same extent that the Project would. Under the Reduced Heights Alternative, the capacity of the Plan Area to accommodate jobs and housing would be increased from the current capacity, but would be approximately 75% of the amount allowed by the Plan. Therefore, this alternative would not alleviate the demand for housing or pressure on rents to the same degree as the Plan. Nor would this alternative allow the Plan Area to support the creation of as many jobs as the Plan would. Increasing housing and jobs capacity is necessary to accommodate some of the City and region's substantial demand for growth in a transit-rich, walkable, and bike-able location. Under the Reduced Heights Alternative, while new development would still pay the City's applicable development impact fees, the reduced development would pay a lower total amount of fees, which would not be enough to support the same level of improvements for the neighborhood. The City would not generate the funding necessary to improve conditions for people walking, bicycling, and taking transit to the same extent as the Plan. As a result, the City would be unable to improve pedestrian conditions by widening sidewalks, creating new crosswalks, and improving existing crossings to the extent

<sup>&</sup>lt;sup>1</sup> Calculation based on the Planning Department's *Buildout Analysis for Central SoMa* (accessed January 25, 2018, on file and available for public review as part of Case File No. 2011.1356E at the Planning Department, 1650 Mission Street, Suite 400, San Francisco, CA, 94103), which includes a parcel-level analysis of development potential in the Plan Area that was utilized for the EIR. For purposes of this analysis, the parcel-level development potential of the proposed Reduced Heights Alternative was compared against the proposed project.

that the Plan would. Nor would it allow the City to fund transit improvements to serve this neighborhood to the same extent. Under the Reduced Heights Alternative the City would not be able to generate funding necessary to offer parks and recreational opportunities in this neighborhood in the same abundance as the Plan. And under the Reduced Heights Alternative, reduced development in this transit-rich location would result in a lesser reduction of greenhouse gas emissions from driving as well as a lesser reduction of pressure on undeveloped greenfield locations that have high environmental benefit. Furthermore, under the Reduced Heights Alternative there would be reduced funding to build new facilities for community services such as health care clinics and job training centers. For these reasons, the No Project Alternative is not a feasible alternative.

A proposal to include a Mello-Roos Community Facilities District (CFD) in the Central SoMa Plan is also under consideration. This CFD would provide funding towards regional transit; funding for maintenance and operations of parks and open space; funding for environmental sustainability and resilience strategies such as neighborhood greening, air quality improvements, and stormwater management; funding to help preserve the Old Mint; and funding for cultural and social programming. As the CFD would be expected to apply to the tallest buildings, which will be particularly limited under the Reduced Heights Alternative, it can be expected that under the Reduced Height alternative, the CFD would provide substantially less funding compared to the Plan for these public services and quality of life improvements. For this additional reason, the Reduced Heights Alternative is hereby rejected as infeasible.

#### VI.A. 3 Modified TODCO Plan (Alternative 3)

The Modified TODCO Plan Alternative would result in a substantial amount of zoning that would not allow housing south of the freeway, as well reduced heights in some areas where housing would be anticipated.

Of the total of 15 million square feet of office development that this alternative assumes would occur in San Francisco over the next 20 years, the Modified TODCO Plan proposes that up to about five million square feet be accommodated in the southern portion of the Plan Area (from the north side of Harrison Street south), with the remainder foreseen to be developed in the Financial District, including the Transit Center District east of the Plan Area and the existing C-3 use districts northeast of the Plan Area; Mission Bay and the Central Waterfront, including Pier 70 and the Seawall Lot 337/Pier 48 site where large mixed-use developments are proposed; and, to a lesser extent, in the Civic Center/Mid-Market area. Thus, assuming these other neighborhoods could accommodate this level of growth, the Modified TODCO Plan envisions that the Plan Area would be anticipated to accommodate less growth in office employment, but citywide office job growth would likely be comparable to city and regional forecasts.

The Modified TODCO Plan would have a somewhat different boundary than the Plan. In particular, the Modified TODCO Plan would exclude the SoMa Neighborhood Commercial Transit (NCT) parcels within the Plan Area fronting along the east side of Sixth Street between Stevenson Street and just north of Folsom Street and would include certain additional parcels outside the Plan Area south of Mission Street, east of Sixth Street, and west of Third Street, including, but not limited to, the 5M development site, Moscone Center, and Yerba Buena Gardens.

In addition, the Modified TODCO Plan proposes a number of use district changes within its plan boundary. The primary difference would be that the Modified TODCO Plan would extend the Western SoMa Plan's Folsom Street Neighborhood Commercial Transit (F-NCT) district two blocks east to Fourth Street. The

Modified TODCO Plan would also slightly vary the distribution of CMUO and MUG use districts between Folsom and Harrison Streets and Fourth and Sixth Streets. Between Harrison and Bryant Streets, south of where the elevated I-80 freeway passes, the Modified TODCO Plan would designate the blocks between Second and Fourth Streets as Western SoMa MUO (WMUO), rather than the Central SoMa Plan's CMUO allowing office use but prohibiting residential units on parcels abutting the freeway. Between Fourth and Sixth Streets, both the Modified TODCO Plan and the Central SoMa Plan would retain the Western SoMa Plan's Service-Arts-Light Industrial (SALI) zoning.

In contrast to the Central SoMa Plan, between Bryant and Townsend Streets, the Modified TODCO Plan would retain nearly one-half of the existing SALI use district between Fourth and Sixth Streets, and retain all of the existing Residential Enclave (RED) use district parcels between Fourth and Fifth Streets. The Modified TODCO Plan would convert the remainder of the existing SALI use district between Bryant and Townsend Streets to CMUO (allowing office use and residential), with the exception of one parcel along the west side of Fifth Street between Brannan and Bluxome Streets that would be converted to WMUO, but which would permit student housing. Between Second and Fourth Streets, the Modified TODCO Plan would, like the Plan, designate most of the area CMUO (retaining the South Park District), but would also create a new Fourth Street Neighborhood Commercial (4-NCT) use district, similar to the F-NCT but allowing office and other commercial uses above the second story while requiring that second-story commercial uses be neighborhood-serving.

The Modified TODCO Plan also proposes a number of use district changes within the Modified TODCO Plan Area, but outside the Central SoMa Plan Area. North of the Central SoMa Plan Area between Fourth and Sixth Streets, the Modified TODCO Plan proposes to convert a number of parcels currently designated C-3-S to MUG. The Modified TODCO Plan also would convert the existing C-3-S portions of the two blocks of Yerba Buena Gardens and Moscone Center, bounded by Mission, Third, Folsom and Fourth Streets as a new Yerba Buena Gardens Special Use District (SUD). South of the boundary of the Central SoMa Plan Area (and the Modified TODCO Plan Area), the Modified TODCO Plan would designate a parcel located at the southeast corner of Fourth and Townsend Streets (the site of the Caltrain station) as WMUO<sup>2</sup>.

In addition, the Modified TODCO Plan proposes a number of PDR/Arts protections. Specifically, the Modified TODCO Plan proposes to incorporate all the provisions of Proposition X (passed by the voters in November 2016), which will require, among other provisions, Conditional Use authorization in the Central SoMa Plan Area (among other plan areas) for conversion of at least 5,000 square feet of a PDR use, or at least 2,500 square feet of an Arts Activity use; and in addition, in SALI, SLI, CMUO and MUG districts would require replacement of the space proposed for conversion on-site as part of the new project. The Modified TODCO Plan would also extend its requirements for MUG districts to the current and future WS-MUG and CMUO districts within the Central SoMa Plan Area, as well as a number of other areas within SoMa.

Within the Modified TODCO Plan Area, including that encompassed by the Central SoMa Plan Area, the Modified TODCO Plan proposes no height limit increases for any new development above the existing height limits currently in effect, except as specified for certain major development sites within the Central SoMa Plan Area. At those major development sites, the Modified TODCO Plan would increase height limits to the same heights limits proposed at those sites under the Central SoMa Plan.

<sup>&</sup>lt;sup>2</sup> The Caltrain station is the subject of a separate Planning Department planning process, the Fourth and King Streets Railyards Study.

Like the proposed Plan, the Modified TODCO Plan proposes a new park in the area of Fifth and Bryant Streets. While the Plan proposes evaluating park use of a mid-block property owned by the San Francisco Public Utilities Commission (SFPUC), the Modified TODCO Plan proposes a park that would occupy both sides of Fifth Street between Bryant and Brannan Streets, providing about 1.4 acres of parkland on either side of Fifth Street (2.8 acres total)—twice the size of the SFPUC parcel.

Additional components of the Modified TODCO Plan include a proposal to modify the existing SoMa Youth and Family Zone by incorporating into the zone provisions regarding senior citizens, expanding the area subject to the zone's inclusionary housing provisions, and increasing the emphasis on the provision of affordable housing (the Plan does not propose any changes to the existing SoMa Youth and Family Zone); as well as a specific proposal for affordable senior housing atop the Central Subway Moscone Center station being built at the northwest corner of Fourth and Folsom Streets.

The Modified TODCO Plan Alternative would have the same impacts as the Plan in the topic areas of Land Use and Land Use Planning, Aesthetics, Transportation and Circulation, and Noise and Vibration.

The Modified TODCO Plan Alternative would, like the Plan, have significant and unavoidable impacts on Cultural and Paleontological Resources, but unlike the Plan would not provide protection for identified historic resources under Articles 10 and 11. This alternative would avoid some of the Plan's construction-related impacts to architectural historic resources, which were less than significant under the Plan. The Modified TODCO Plan Alternative would have many of the same impacts as the Plan in the topic area of Air Quality and Greenhouse Gas Emissions. It would have a somewhat lesser but still significant and unavoidable impact on operational criteria air pollutants and could have a substantially greater impact on air quality and greenhouse gases due to the shift of development from the Plan Area to other parts of the Bay Area that are less dense and less well-served by transit.

The Modified TODCO Plan Alternative would avoid the Plan's significant and unavoidable Wind impacts in a majority of the Plan Area. However, wind effects at major development sites in the Plan Area would remain significant and unavoidable.

This alternative's Shadow impacts, which under the Plan would be less than significant, would be lessened near major development sites and therefore, as under the Plan, would be less than significant. The Modified TODCO Plan Alternative would also lessen the less-than-significant Hydrology and Water Quality (sea level rise and combined sewer system) effects of the Plan.

The Modified TODCO Plan Alternative is hereby rejected as infeasible because it would not avoid any of the significant and unavoidable effects associated with the Plan and would not meet several of the basic project objectives to the same extent that the Project would. Under this alternative, the capacity of the Plan Area to accommodate jobs and housing would be increased, but development capacity would be approximately 80% of the amount allowed by the Plan because of the increase in industrially-protective zoning and reduced heights, as discussed above.<sup>3</sup> By accommodating less growth in this high-demand area, this alternative would not alleviate the demand for housing or pressure on rents to the same degree as the Plan. Nor would this alternative allow the Plan Area to support the creation of as many jobs as the Plan would. Increasing housing

<sup>&</sup>lt;sup>3</sup> Calculation based on the Planning Department's *Buildout Analysis for Central SoMa* (January 25, 2018), which includes a parcellevel analysis of development potential in the Plan Area that was utilized for the EIR. For purposes of this analysis, the parcellevel development potential of the proposed Modified TODCO Alternative was compared against the proposed project.

and jobs capacity is necessary to accommodate some of the City and region's substantial demand for growth in a transit-rich, walkable, and bike-able location. In addition, under the Modified TODCO Plan Alternative, while any development would still pay the City's applicable development impact fees, the reduced development would pay lower total fees, which would not support the same level of improvements for the neighborhood. The City would not generate the funding necessary to improve conditions for people walking, bicycling, and taking transit to the same extent. This lower level of funding would not allow the City to improve pedestrian conditions to the same extent by widening sidewalks, creating new crosswalks, and improving existing crossings. Nor would it allow the City to fund protected bicycle lanes on many of the neighborhood's streets. Nor would it allow the City to fund transit improvements to serve this neighborhood to the same extent. Furthermore, under the Modified TODCO Plan Alternative the City would not be able to generate funding necessary to offer parks and recreational opportunities in this neighborhood in the same abundance as the Plan. Additionally, reduced development in this transit-rich location will not result in the same benefit of reduction of greenhouse gas emissions from driving as well as reduction of pressure on undeveloped greenfield locations that have high environmental benefit. Under the Modified TODCO Alternative there would also be reduced funding to build new facilities for community services such as health care clinics and job training centers. For these reasons, the Modified TODCO Plan Alternative is not a feasible alternative.

A proposal to include a Mello-Roos Community Facilities District (CFD) in the Central SoMa Plan is also under consideration. This CFD would provide funding towards regional transit; funding for maintenance and operations of parks and open space; funding for environmental sustainability and resilience strategies such as neighborhood greening, air quality improvements, and stormwater management; funding to help preserve the Old Mint; and funding for cultural and social programming. The Modified TODCO Alternative would provide less funding compared to the Plan for these public services and quality of life improvements. For this additional reason, the Modified TODCO Alternative is hereby rejected as infeasible.

#### VI.A. 4 Land Use Variant (Alternative 4)

The Land Use Variant is a variant of the Plan that would not permit residential uses in the WS-SALI and WS MUO use districts in the area roughly bounded by Bryant, Townsend, Fourth and Sixth Streets. Although this area would be zoned CMUO as proposed under the Plan, the prohibition on new housing adopted as part of the Western SoMa Plan would remain in effect. The intention of the Land Use Variant is to minimize potential land use conflicts in this approximately four-block area between new housing and existing and future commercial and entertainment uses. The Land Use Variant would allow for development at the same heights and same locations as under the Plan; only the above-described land use changes would be different within the area covered by the Land Use Variant. All other aspects of the Land Use Variant would be the same as under the Plan, including the street network changes proposed under the Plan. This would not result in a decrease of overall development potential within the Plan Area, but would reduce potential for housing by approximately 1,500 units, representing 18% of the Plan's potential.4

The Land Use Variant's impacts would be the same as the Plan's in the topic areas of Land Use and Land Use Planning, Aesthetics, Cultural and Paleontological Resources, Transportation and Circulation, Air Quality and

<sup>&</sup>lt;sup>4</sup> Calculation based on the Planning Department's *Buildout Analysis for Central SoMa* (January 25, 2018), which includes a parcellevel analysis of development potential in the Plan Area that was utilized for the EIR. For purposes of this analysis, the parcellevel development potential of the proposed Land Use Variant was compared against the proposed project.

Greenhouse Gas Emissions, Wind, Shadow, and Hydrology and Water Quality (sea level rise and combined sewer system). Noise and Vibration impacts would also be similar, although under this variant there would be less potential for conflicts between entertainment and residential uses, although that impact would remain less than significant with mitigation, as under the Plan.

The Land Use Variant is hereby rejected as infeasible for because it would not avoid any of the significant and unavoidable effects associated with the Plan and would not meet several of the basic project objectives to the same extent that the Plan would. Under this alternative, the capacity of the Plan Area to accommodate housing would be increased from the current zoning, but would be approximately 82% of the amount allowed by the Plan. By accommodating less housing in this high-demand area, this alternative would not alleviate the demand for housing or pressure on housing rents to the same degree as the Plan. Increasing housing capacity is necessary to accommodate some of the City and region's substantial demand for growth in a transit-rich, walkable, and bike-able location. By not permitting housing in a large portion of the Plan Area, this alternative would not help facilitate a fully mixed-use community that provides a diversity of amenities to fully serve the neighborhood's needs.

#### VI.A.5 Land Use Plan Only Alternative (Alternative 5)

The Land Use Plan Only Alternative assumes the same policies and *Planning Code* and *General Plan* amendments would be implemented as with the Plan, except that this alternative would exclude implementation of the Plan's proposed street network changes. As such, development assumptions for this alternative would be the same as those for the Plan, including the addition, by 2040 in the Plan Area, of approximately 8,300 households, 14,700 residents and approximately 33,000 jobs. Total floor area developed by 2040 in the Plan Area under this alternative would also be the same as the Plan, at 16 million square feet. Aside from the No Project Alternative, the Land Use Plan Only Alternative has been identified as the environmentally superior alternative.

The impacts of the Land Use Plan Only Alternative would be the same as under the Plan in the topic area of Hydrology and Water Quality (sea level rise and combined sewer system). This alternative would avoid the Plan's significant and unavoidable conflict with General Plan policy regarding traffic noise in the Land Use and Land Use Planning topic area. In the Cultural and Paleontological Resources topic area, this alternative would lessen the Plan's less-than-significant impacts on in the areas of archeological resources, human remains and tribal cultural resources, and would avoid the Plan's less-than-significant construction-related impacts on architectural historical resources. Other Cultural and Paleontological Resources would remain the same.

Transportation and Circulation impacts would differ somewhat from under the Plan. This alternative's impacts would be lessened compared to the Plan in that the Land Use Plan Only Alternative would avoid increased delays on some transit lines. However, this alternative would cause significant delays on other lines during both AM and PM peak hours. The Land Use Plan Only Alternative would result in significant bicycle-related impacts, as compared to the less-than-significant with mitigation impacts of the Plan. This is because the Land Use Plan Only Alternative would exclude the Plan's bicycle improvements and could result in greater potential for bicycle conflicts with vehicles and pedestrians. In addition, the Land Use Plan Only Alternative would result in a greater number of significant impacts at a number of crosswalk locations under existing plus Plan and under 2040 conditions. The Land Use Plan Only Alternative's impacts on loading would, unlike the Plan, be less than significant with mitigation, and its impacts on emergency vehicle access would be less than significant, unlike the Plan's impacts, which would be less than significant with mitigation.

The Land Use Plan Only Alternative would avoid the Plan's significant and unavoidable traffic noise impact on Howard Street west of Tenth Street under existing plus Plan conditions for the Howard and Folsom Streets two-way option. This alternative would also result in a significant cumulative increase in traffic noise on Fifth Street between Bryant and Brannan Streets that would not occur under the Plan. This alternative would avoid significant cumulative traffic noise impacts of the Plan on Howard St (west of Fifth St), on Fourth Street between Bryant and Brannan Streets, on Fifth Street between Brannan and Townsend Streets and on Bryant Street east of Fourth Street. Other noise impacts would be similar to the Plan.

In addition, the Land Use Plan Only Alternative's Air Quality and Greenhouse Gas Emissions impacts would vary somewhat from the Plan's. This alternative would reduce congestion-related omissions to a less-than-significant level, but emissions from subsequent development would remain significant and unavoidable. The overall impact of this alternative on operational criteria air pollutants would also remain significant and unavoidable, although this alternative, unlike the Plan, would not reduce the number of mixed-flow travel lanes and therefore would not have the Plan's potential to result in increased vehicle congestion. Impacts from construction emissions of criteria pollutants would be marginally less than the Plan's less than significant Impacts. As under the Plan, impacts from vehicle-generated particulates and toxic air contaminants would be significant and unavoidable and construction-related toxic air contaminant impacts would be marginally less and remain less than significant with mitigation.

The Land Use Plan Only Alternative is hereby rejected as infeasible because under the Land Use Plan Only Alternative, the City would not fulfill its goal to provide safe and convenient transportation that prioritizes walking, bicycling, and transit. The City would not improve pedestrian conditions by making improvements associated with the Plan's street network changes, including widening sidewalks, creating new crosswalks, and improving existing crossings. Nor would it allow the City to provide protected bicycle lanes on many of the neighborhood's streets. Finally, the City would not facilitate transit enhancements in the neighborhood, such as transit-only lanes.

# VI.A.6 Alternatives Considered but Rejected

The TODCO Group submitted its TODCO Plan to the City for consideration in October 2016 after the draft Central SoMa Plan was revised in August 2016. All aspects of the October 2016 TODCO Plan were included and analyzed as the "Modified TODCO Plan" in the Alternatives Chapter of the Draft EIR, with the exception of the TODCO Plan's proposed height limits. The October 2016 TODCO Plan proposed changes in height limits at certain major development sites within the Central SoMa Plan Area that would be greater than that proposed for those same sites in the Central SoMa Plan. Specifically, under the TODCO Plan, the proposed 250-foot height limits at the Academy of Art Student Housing site and the Fourth and Harrison Streets site would be greater than the height limit for those sites proposed under the Central SoMa Plan (160 feet, and 240 feet, respectively). In addition, at the Second and Harrison Street site, the proposed height limits of 400 feet under the TODCO Plan would be greater than the 350-foot height limit for that site proposed under the Central SoMa Plan.

The TODCO Plan alternative was not selected because it could result in greater shadow and wind impacts than the Plan, the No Project Alternative, and the Reduced Heights Alternative. Specifically, given that the TODCO Plan proposes higher height limits on two parcels on Harrison Street as compared to the Plan, shadow effects on Yerba Buena Gardens, Alice Street Community Gardens, Jessie Square, Yerba Buena Lane,

and Mint Plaza may be greater than under the Plan. These higher heights could also result in greater pedestrian-level winds.

Furthermore, this alternative would not avoid any of the significant and unavoidable effects associated with the Plan and would not meet several of the basic project objectives to the same extent that the Project would. Under this alternative, the capacity of the Plan Area to accommodate jobs and housing would be increased, but would be approximately 80% of the amount allowed by the Plan. By accommodating less growth in this high-demand area, this alternative would not alleviate the demand for housing or the pressure on rents to the same degree as the Plan. Increasing housing capacity is necessary to accommodate some of the City and region's substantial demand for growth in a transit-rich, walkable, and bike-able location.

#### **SECTION VII**

# Statement of Overriding Considerations

Pursuant to CEQA Section 21081 and CEQA Guidelines Section 15093, the City hereby finds, after consideration of the Final EIR and the evidence in the record, that each of the specific overriding economic, legal, social, technological and other benefits of the Project as set forth below independently and collectively outweighs these significant and unavoidable impacts and is an overriding consideration warranting approval of the Project. Any one of the reasons for approval cited below is sufficient to justify approval of the Project. Thus, even if a court were to conclude that not every reason is supported by substantial evidence, this determination is that each individual reason is sufficient. The specific reasons for this finding, based on substantial evidence in the record, constitute the following Statement of Overriding Considerations. The substantial evidence supporting the various benefits can be found in the Final EIR and the preceding findings, which are incorporated by reference into this Section, and in the documents found in the administrative record, as described in Section I.

On the basis of the above findings and the substantial evidence in the whole record of this proceeding, the Planning Commission specifically finds that there are significant benefits of the Project in spite of the unavoidable significant impacts. The Commission further finds that, as part of the process of obtaining project approval, all significant effects on the environment from implementation of the Project have been eliminated or substantially lessened where feasible. The Planning Commission acknowledges that if any of the mitigation measures identified in Exhibit B herein that fall within the authority of other City agencies are not adopted and implemented, the Project may result in other significant unavoidable impacts, in addition to those identified in Section IV, above. For these reasons the Planning Commission is adopting a Statement of Overriding Considerations.

Furthermore, the Commission has determined that any remaining significant effects on the environment found to be unavoidable are acceptable due to the following specific overriding economic, technical, legal, social, and other considerations:

A. Central SoMa is a 230-acre area that sits adjacent to downtown, has excellent transit access, and contains a substantial amount of developable land. As such, the neighborhood is well positioned to accommodate needed employment, housing, and visitor facilities in the core of the city and Bay Area region. It

is also a neighborhood with an incredible history and a rich, ongoing, cultural heritage. As it grows and evolves over the next 25 years, Central SoMa has the opportunity to become a complete, sustainable, and vital neighborhood without losing what makes it special and unique today. The Central SoMa Plan (the "Plan") contains the goals, objectives, and policies to guide this growth and evolution such that the results serve the best interests of San Francisco – in the present and the future.

B. The Plan is an important evolution in the planning of this neighborhood. The desire for a Central SoMa Plan began during the Eastern Neighborhoods planning process. In 2008 the City adopted the Eastern Neighborhoods Plan, including new land use controls and proposed community improvements for the eastern part of the South of Market neighborhood (SoMa), as well as the Central Waterfront, Mission, and Showplace Square/Potrero Hill neighborhoods. At that time, the City determined that the development potential of the industrially zoned part of East SoMa, coupled with the improved transit to be provided by the Central Subway, necessitated a subsequent, focused planning process that took into account the city's growth needs and City and regional environmental goals. The Central SoMa Plan is the result of that subsequent process, and is an important tool to guide development in the Central SoMa area.

Similarly, the Western SoMa Area Plan, adopted in 2013, explicitly recognized the need to increase development capacity near transit in Objective 1.5, which states that the City should "Support continued evaluation of land uses near major transit infrastructure in recognition of citywide and regional sustainable growth needs." The explanatory text in Objective 1.5 concludes that "The City must continue evaluating how it can best meet citywide and regional objectives to direct growth to transit-oriented locations and whether current controls are meeting identified needs." The Objective's implementing Policy 1.5.1 states that the City should "Continue to explore and re-examine land use controls east of 6th Street, including as part of any future evaluation along the 4th Street corridor." The Central SoMa Plan is intended to fulfill the Western SoMa Plan's Objective 1.5 and Policy 1.5.1 and is important to allow development near major transit infrastructure.

- C. The Plan accommodates a substantial amount of jobs and housing. Specifically, the Plan would enable up to 8,300 new housing units and approximately 30,000 new jobs. Currently, the City and region are undergoing tremendous growth pressure. Economically, there is the continuing national and regional shift from an economy based on things to one based on ideas. These knowledge sector businesses tend to cluster in regions and the Bay Area is the world's leading knowledge region. The result is that job growth in the Bay Area the past several years has nearly doubled that of the rest of the nation, and commensurately so has the demand for housing. Simultaneously, there is increasing demand among both younger and older generations to live in walkable, transit-oriented, amenity-rich locations. In this largely suburban and auto-dependent region, many of the accessible and dynamic urban neighborhoods are in San Francisco. This Plan facilitates this kind of development in the Central SOMA area.
- D. Cumulatively, demands for urban neighborhoods have created an ongoing and strong demand for space in San Francisco one that outstrips the supply of new space. When demand is high relative to supply, the price inevitably goes up. In 2018, prices have risen to a level that is socially unsustainable rents for housing are the highest in the country, and greatly exceed what can be afforded by the majority of today's San Franciscans. Rents for commercial space are similarly unaffordable, pushing out non-profit organizations, mom-and-pop businesses, artists and industrial businesses. Fortunately, Central SoMa is an appropriate location for such development. The area is served by some of the region's best transit, including BART and Caltrain, Muni Metro and many bus lines, in addition to the Central Subway currently under construction.

Flat streets and a regular grid pattern can make destinations easy to reach for people walking and bicycling. There is already an incredibly strong cluster of technology companies that new and growing companies want to locate near. There is also a diversity of other uses, including thousands of residential units, local- and regional-serving retail, cultural and entertainment facilities, hotels, and production/distribution/repair businesses. Simultaneously, there is substantial opportunity to increase density in Central SoMa. There are numerous undeveloped or underdeveloped sites, such as surface parking lots and single-story commercial buildings. Recognizing this opportunity, the Plan facilitates approximately 16 million square feet in new development, relatively evenly split between space for housing and jobs. Such an increase in development, at this appropriate location, is an important and necessary step towards accommodating the demand for growth in San Francisco. By doing so, the Plan can help increase the upward pressure on rents for for residential and non-residential uses and thereby foster a more economically and socially sustainable neighborhood, city, and region.

- E. The Plan strives to maintain the existing diversity of residents and encourage continuing diversity. SoMa already has an incredibly diverse population, in terms of race, income, unit size, and ownership status. Implementation of this Plan would maintain that diversity by ensuring that at least 33% of new units are affordable to low- and moderate-income families. In doing so, the Plan meets the City's target for provision of such units established in 2014's Proposition K. The Plan would enable production of at least 2,700 affordable units. Such units would be expected to be provided through a range of mechanisms, including direct provision by new development on-site and off-site, and provision by the City through in-lieu and Jobs-Housing Linkage Fees. Whereas typically City-funded projects could be built anywhere within the City, the Plan requires that these units would be built within SoMa, therefore supporting the diversity of residents. The Plan maintains the City's requirements that a mix of unit sizes be created in new development, thus supporting a range from smaller units to family-sized units. Finally, the Plan includes strategies meant to create a balance of rental and for-sale units.
- F. The Plan facilitates an economically diversified and lively jobs center. By requiring its large sites to be commercially-oriented, the implementation of this Plan would create a jobs center in this location, expected to result in at least 30,000 new jobs. Locating jobs in this transit-rich location is a more effective use of our transit investments, given jobs are of greater density than housing, that people are more likely to walk from transit to their jobs than to their homes, and because lower-paid workers can save on not having to purchase their own vehicles. Locating jobs here can also support the economic synergies of co-location by bridging the job centers of Downtown and Mission Bay. Locating jobs in new buildings will also relieve pressure on other spaces citywide particularly for non-profit offices and other organizations that cannot compete for rent with technology companies. It is also important to locate jobs at this location because only ten percent of San Francisco's land is zoned to allow office, whereas 90 percent can accommodate housing. While many of these jobs would be expected to be for office workers, the Plan would support the diversity of jobs by requiring Production, Distribution, and Repair uses in many new developments, requiring ground floor retail and other commercial uses on many of the major streets, and allowing hotel and entertainment uses that facilitate a 24-hour neighborhood with accompanying amenities.
- G. The Plan provides safe and convenient transportation that prioritizes walking, bicycling, and transit. The neighborhood's streets were built to accommodate industrial uses and move trucks and cars through quickly by having many lanes of fast-moving traffic, narrow sidewalks, limited street crossings, and almost no

bicycle lanes and transit-protected lanes. Implementation of this Plan would redistribute the street right-of-way to better serve people walking, bicycling, and taking transit by widening sidewalks on all of the neighborhood's major thoroughfares, increasing the number of and safety of street crossings by facilitating signalized mid-block crossings and sidewalk bulbouts that shorten the length of crosswalks, creating protected bicycle on Howard, Folsom, Brannan, Townsend, and 5th Streets, and transit-only lanes on Folsom, Brannan, 3rd, and 4th Streets.

- H. The Plan offers parks and recreational opportunities. Implementation of the Plan would facilitate a variety of improvements to offer additional public parks and recreational opportunities, from improving and expanding Gene Friend Recreation Center to creating multiple new parks, including a new one-acre park in the block bounded by 4th, 5th, Bryant, and Brannan Streets; a new ½ acre linear park on Bluxome Street between 4th and 5th Streets; and new recreational amenities (such as skate ramps and basketball courts) underneath the I-80 freeway between 4th and 6th Streets. The Plan also helps fund construction of a new recreation center, and up to four acres of privately-owned public open space.
- I. The Plan creates an environmentally sustainable and resilient neighborhood. Implementation of this Plan will result in a substantial number of new buildings, infrastructure investment, and public benefits within the Plan Area, leading to dramatic opportunities for significant improvements to environmental quality. Given current State and City regulations, new buildings are required to be greener and more resilient than buildings from earlier eras. The Plan would further require additional cost-effective regulations for new development, such as living roofs and the use of 100 percent greenhouse gas-free electricity. Implementation of the Plan's street improvements would shift mode share away from personal vehicles. Finally, directing regional development to this central, transit-rich location will result in a reduction of greenhouse gas emissions from driving as well as reduction of pressure on undeveloped greenfield locations that have high environmental benefit.
- J. The Plan ensures that new buildings enhance the character of the neighborhood and the city. The Plan's height and bulk requirements ensure that the area largely maintain the feel of a mid-rise district, where the perceived height of the building is similar to the width of the street it faces. Towers would be allowed in select locations along the edge of Downtown/Rincon Hill and around the Caltrain station, and would ensure that the overall development pattern is complementary to the overall city skyline. Where towers are permitted, they will be required to be slender and appropriately spaced from other towers. Design guidance contained in the Plan is intended to ensure that new buildings are in keeping with the best aspects of SoMa's design heritage.
- K. The Plan preserves and celebrates the neighborhood's cultural heritage by supporting the designation and protection of historically significant and contributory buildings under *Planning Code* Articles 10 and 11. Pursuant to Article 10, the following buildings are under consideration for City landmark status: 228-248 Townsend Street, and 457 Bryant Street, 500-504 Fourth Street. In addition, pursuant to Article 10, creation of the Clyde and Crooks Warehouse Historic District and the designation of numerous properties in that district as contributory is being considered. Pursuant to Article 11, expansion of the boundaries of the Kearny-Market-Mason-Sutter Conservation District and designation of 55 Fifth Street as a contributory building in that district are being considered; and creation of the Mint-Mission Conservation District and designation of properties in that district as contributory and significant are being considered. In addition, the designation of 27 other properties as significant and contributory pursuant to Article 11 is being considered. Eligible historic

properties will be able to sell their Transferable Development Rights, which would help to fund the rehabilitation and preservation of those properties.

L. If the City decides to include a Community Facilities District, implementation of the Plan will result in a re-envisioning of the streets, sidewalks, and open spaces of the Plan Area—not only to be more vibrant and safer, but also to complement the neighborhood's environmental health and resilience. Strategies include supporting maintenance and operations of Victoria Manalo Draves park and other new parks and recreation centers in the Plan Area and the incorporation of elements beneficial to environmental sustainability and resilience, such as trees, green infrastructure for stormwater management, and energy efficient street lights. With the CFD, the Plan would also preserve and celebrate the neighborhood's cultural heritage. Implementation of the Plan will help preserve the neighborhood's tangible heritage by helping fund the rehabilitation of the Old Mint. It will also help the neighborhood's intangible resources continue to thrive by funding ongoing social and cultural programming, helping fund the rehabilitation and/or creation of new cultural facilities, and require space for industrial and arts uses.

Having considered these Project benefits and considerations, the Planning Commission finds that the Project's benefits outweigh the unavoidable adverse environmental effects, and that the adverse environmental effects that cannot be mitigated to insignificant levels are therefore acceptable.

#### **SECTION VIII**

# Incorporation by Reference

The Final EIR is hereby incorporated into these Findings in its entirety. Without limitation, this incorporation is intended to elaborate on the scope and nature of the mitigation measures, the basis for determining the significance of impacts, the comparative analysis of alternatives, and the reasons for approving the Project in spite of the potential for significant and unavoidable adverse environmental effects.

Motion No
May 10, 2018
Mitigation Monitoring/Reporting Program
Central SoMa Plan
Case No. 2011.1356E
Page 1 of 46

#### TABLE A: MITIGATION MEASURES ADOPTED AS CONDITIONS OF APPROVAL

#### (TO BE IMPLEMENTED BY THE CITY AND COUNTY OF SAN FRANCISCO)

This table identifies Plan-level mitigation measures to be implemented by the City and County of San Francisco. Subsequent development projects within the Central SoMa Plan area, street network changes, and open space improvements would be required to comply with applicable mitigation measures listed in Table B. Measures with uncertain feasibility of being accomplished within a reasonable period of time, taking into account economic, environmental, legal, operational, social, and technological factors, are denoted with an asterisk (\*).

Mitigation Measures	Responsibility for Implementation	Mitigation Schedule	Monitoring/Report Responsibility	Status/Date Completed		
A. Land Use						
No mitigation measures required to be implemented by the City and County of San Francisco.						
B. Aesthetics						
No mitigation measures required to be implemented by the City and County of San Francisco.						
C. Cultural and Paleontological Resources						
No mitigation measures required to be implemented by the City and County of San Francisco.						
D. Transportation and Circulation				Communication of the communica		
*M-TR-3a: Transit Enhancements <sup>1</sup> . The following are City and County and sponsors of subsequent development projects actions that would reduce the transit impacts associated with implementation of the Central SoMa Plan.	San Francisco Municipal Transportation Agency (SFMTA).	Ongoing	SFMTA, San Francisco County Transportation Agency, and Planning Department.	Ongoing		
Enhanced Transit Funding. To accommodate project transit demand, the SFMTA, and other City agencies and departments as appropriate, shall seek sufficient operating and capital funding, including through the following measures:						
<ul> <li>Establish fee-based sources of revenue.</li> <li>Establish a congestion-charge scheme for downtown San Francisco, with all or a portion of the revenue collected going to support improved local and regional transit service on routes that serve Downtown and the Central SoMa Plan Area.</li> <li>Area Plan funding for transit enhancements.</li> </ul>						
Transit Corridor Improvement Review. During the design phase, the SFMTA shall review each street network project that contains portions of Muni transit routes where significant transit delay impacts have been identified (routes 8 Bayshore, 8AX Bayshore Express, 8BX Bayshore Express, 10 Townsend, 14 Mission, 14R Mission Rapid, 27 Bryant, 30 Stockton, 45 Union-Stockton, and 47 Van Ness). Through this review, SFMTA shall incorporate feasible street network design modifications that would meet the performance criteria of maintaining accessible transit service,						

<sup>&</sup>lt;sup>1</sup> M-TR-3a: Transit Enhancements is identified in Table A (Mitigation Measures to be implemented by City and County of San Francisco) and Table B (Mitigation Measures to be implemented by the project sponsor).

Motion No.	
	May 10, 2018
Mitigation Monitoring/Repo	rting Progran
Cent	ral SoMa Plar
Case N	Jo. 2011.1356I
	Page 2 of 46

#### TABLE A: MITIGATION MEASURES ADOPTED AS CONDITIONS OF APPROVAL

#### (TO BE IMPLEMENTED BY THE CITY AND COUNTY OF SAN FRANCISCO)

This table identifies Plan-level mitigation measures to be implemented by the City and County of San Francisco. Subsequent development projects within the Central SoMa Plan area, street network changes, and open space improvements would be required to comply with applicable mitigation measures listed in Table B. Measures with uncertain feasibility of being accomplished within a reasonable period of time, taking into account economic, environmental, legal, operational, social, and technological factors, are denoted with an asterisk (\*).

Mitigation Measures	Responsibility for Implementation	Mitigation Schedule	Monitoring/Report Responsibility	Status/Date Completed
enhancing transit service times, and offsetting transit delay. Such features could include, but shall not be limited to, transit-only lanes, transit signal priority, queue jumps, stop consolidation, limited or express service, corner or sidewalk bulbs, and transit boarding islands, as determined by the SFMTA, to enhance transit service times and offset transit delay. Any subsequent changes to the street network designs shall be subject to a similar review process.				
Transit Accessibility. To enhance transit accessibility, the Planning Department and the SFMTA shall establish a coordinated planning process to link land use planning and development in Central SoMa to transit and other sustainable transportation mode planning. This shall be achieved through some or all of the following measures:				
<ul> <li>Implement recommendations of the Better Streets Plan that are designed to make the pedestrian environment safer and more comfortable for walk trips throughout the day, especially in areas where sidewalks and other realms of the pedestrian environment are notably unattractive and intimidating for pedestrians and discourage walking as a primary means of circulation. This includes traffic calming strategies in areas with fast-moving, one-way traffic, long blocks, narrow sidewalks and tow-away lanes, as may be found in much of the Central SoMa area.</li> <li>Implement building design features that promote primary access to buildings from transit stops and pedestrian areas, and discourage the location of primary access points to buildings through parking lots and other auto-oriented entryways.</li> </ul>				
Develop Central SoMa transportation implementation programs that manage and direct resources brought in through pricing programs and development-based fee assessments, as outlined above, to further the multimodal implementation and maintenance of these transportation improvements.				
<ul> <li>Sponsors of development projects with off-street vehicular parking facilities with 20 or more vehicular parking spaces shall ensure that recurring vehicle queues do not substantially affect public transit operations on the public right-of-way near the off-street vehicular parking facility. A vehicle queue is defined as one or more vehicles (destined to the parking facility) blocking any portion of any public street, alley or sidewalk for a consecutive period</li> </ul>				

Motion No.	
	May 10, 2018
Mitigation Monitoring/Repo	rting Program
Cent	ral SoMa Plar
Case N	To. 2011.1356E
	Page 3 of 46

#### (TO BE IMPLEMENTED BY THE CITY AND COUNTY OF SAN FRANCISCO)

Mitigation Measures	Responsibility for Implementation	Mitigation Schedule	Monitoring/Report Responsibility	Status/Date Completed
of three minutes or longer on a daily or weekly basis.				
If a recurring queue occurs, the owner/operator of the parking facility shall employ abatement methods as needed to abate the queue. Appropriate abatement methods will vary depending on the characteristics and causes of the recurring queue, as well as the characteristics of the parking facility, the street(s) to which the facility connects, and the associated land uses (if applicable).				
Suggested abatement methods include but are not limited to the following: redesign of facility to improve vehicle circulation and/or onsite queue capacity; employment of parking attendants; installation of LOT FULL signs with active management by parking attendants; use of valet parking or other space-efficient parking techniques; use of off-site parking facilities or shared parking with nearby uses; use of parking occupancy sensors and signage directing drivers to available spaces; transportation demand management strategies such as those listed in the San Francisco Planning Code TDM Program.				
If the Planning Director, or his or her designee, suspects that a recurring queue is present, the Department shall notify the property owner in writing. Upon request, the owner/operator shall hire a qualified transportation consultant to evaluate the conditions at the site for no less than seven days. The consultant shall prepare a monitoring report to be submitted to the Department for review. If the Department determines that a recurring queue does exist, the facility owner/operator shall have 90 days from the date of the written determination to abate the queue.				
Muni Storage and Maintenance. To ensure that Muni is able to service additional transit vehicles needed to serve increased demand generated by development in Central SoMa, the SFMTA shall provide maintenance and storage facilities.				
*M-TR-3b: Boarding Improvements. The SFMTA shall implement boarding improvements, such as the construction of additional bus bulbs or boarding islands where appropriate, that would reduce the boarding times to mitigate the impacts on transit travel times on routes where Plan ridership increases are greatest, such as the 8 Bayshore, 8AX/8BX Bayshore Expresses, 10 Townsend, 14 Mission, 14R Mission Rapid,	SFMTA	Upon submittal of a Planning entitlement application for any size project that	SFMTA and Planning Department.	Considered complete with implementation of boarding improvements.

Motion No	
May 10, 201	18
Mitigation Monitoring/Reporting Program	n
Central SoMa Pla	ìI
Case No. 2011.1356	į
Page 4 of 4	46

#### (TO BE IMPLEMENTED BY THE CITY AND COUNTY OF SAN FRANCISCO)

Mitigation Measures	Responsibility for Implementation	Mitigation Schedule	Monitoring/Report Responsibility	Status/Date Completed
27 Bryant, 30 Stockton, 45 Union-Stockton, and 47 Van Ness routes. These boarding improvements, which would reduce delay associated with passengers boarding and alighting, shall be made in combination with Mitigation Measure M-TR-3c, Signalization and Intersection Restriping at Townsend/Fifth Streets, which would serve to reduce delay associated with traffic congestion along the transit route.		would result in the approval under the Plan of a total of 75,000 square feet of residential and/or commercial development in the area bounded by Townsend, Fifth, Brannan, and Fourth Streets, SFMTA shall identify and initiate planning for boarding improvements to be made.		
*M-TR-3c: Signalization and Intersection Restriping at Townsend/Fifth Streets. The SFMTA shall design and construct a new traffic signal at the intersection of Townsend/Fifth Streets, and reconfigure the Townsend Street eastbound approach to provide one dedicated left-turn lane (with an exclusive left turn phase) adjacent to a through lane. This reconfiguration would require restriping of the two existing travel lanes at the eastbound approach to this intersection.	SFMTA	Upon submittal of a Planning entitlement application for any size project that would result in the approval under the Plan of a total of 75,000 square feet of residential and/or commercial development in the area bounded by Townsend, Fifth, Brannan, and	SFMTA and Planning Department.	Considered complete with the signal installation and implementation of restriping at Fifth/Townsend Streets.

Motion No
May 10, 201
Mitigation Monitoring/Reporting Program
Central SoMa Pla
Case No. 2011.1356
Page 5 of 4

#### (TO BE IMPLEMENTED BY THE CITY AND COUNTY OF SAN FRANCISCO)

Mitigation Measures	Responsibility for Implementation	Mitigation Schedule	Monitoring/Report Responsibility	Status/Date Completed
		Fourth Streets, SFMTA shall initiate planning for signalizing and intersection restriping at Townsend/Fifth Streets. If infeasible due to construction coordination and timing for SFMTA's streetscape projects, then upon the SFMTA or Public Works completion of construction of major streetscape changes along Townsend or Fifth streets.		
*M-TR-4: Upgrade Central SoMa Area Crosswalks. As appropriate and feasible, the SFMTA shall widen and restripe the crosswalks to the continental design when there is a street network improvement that upgrades sidewalk widths.  With either the Howard/Folsom One-Way Option or Howard/Folsom Two-Way Option street network changes, the SFMTA shall, as feasible, widen the following crosswalks:  • At the intersection of Third/Mission widen the east and west crosswalks.  • At the intersection of Fourth/Mission widen the east crosswalk, and widen the west crosswalk.	SFMTA	Included in the design of any SFMTA streetscape improvement project and implemented as part of streetscape construction.	SFMTA and Planning Department.	Considered complete with the implementation of crosswalk upgrades.

Motion No
May 10, 2018
Mitigation Monitoring/Reporting Program
Central SoMa Plan
Case No. 2011.1356E
Page 6 of 46

#### (TO BE IMPLEMENTED BY THE CITY AND COUNTY OF SAN FRANCISCO)

Mitigation Measures	Responsibility for Implementation	Mitigation Schedule	Monitoring/Report Responsibility	Status/Date Completed
At the intersection of Fourth/Townsend widen the west crosswalk.		,		
*M-TR-6b: Accommodation of On-street Commercial Loading Spaces and Passenger Loading/Unloading Zones. <sup>2</sup> The SFMTA shall develop a curb management strategy (strategy) for Central SoMa or within proximity of the street network changes that articulates curb use priorities for different types of streets, while safely managing loading demands. This strategy should guide the approach to any affected commercial and passenger loading/unloading zones (loading zones) during any City agency's development of detailed plans for each segment of the proposed street network changes. Replacement of loading zones will be considered, to the extent feasible.	SFMTA	Prior to final design of each SFMTA street network project.	SFMTA and Planning Department.	Considered complete upon completion of plans for each segment of the street network project and following that an evaluation of any affected loading zones has occurred.
The SFMTA and the Planning Department shall develop protocols for ongoing assessment of commercial and passenger loading needs on the affected streets, and for review of new development projects along the affected street segments to identify needed changes to the street network design (e.g., when a new driveway to a development site is required), or need for additional on-street commercial and passenger loading spaces.				
Sponsors of development projects that provide more than 100,000 square feet of residential or commercial uses with frontages along a public right-of-way identified on the High Injury Network, with an existing or proposed bicycle facility, or a public right-of-way that includes public transit operations shall develop a Passenger Loading Plan. The plan shall address passenger loading activities and related queueing effects associated with for-hire services (including taxis, and Transportation Network Companies) and vanpool services, as applicable. Elements of this Passenger Loading Plan may include but would not be limited to the following measures:				
<ul> <li>Coordination with for-hire vehicle companies to request passenger loading zones are incorporated into companies' mobile app device to better guide passengers and drivers where to pick up or drop off.</li> </ul>				
<ul> <li>Designated on-site and on-street loading zones that are clearly marked with adequate signage to permit passenger loading space and allow no other</li> </ul>				

<sup>&</sup>lt;sup>2</sup> M-TR-6b: Accommodation of On-street Commercial Loading Spaces and Passenger Loading/Unloading Zones is identified in Table A (Mitigation Measures to be implemented by City and County of San Francisco) and Table B (Mitigation Measures to be implemented by the project sponsor).

Motion No
May 10, 201
Mitigation Monitoring/Reporting Program
Central SoMa Plan
Case No. 2011.13561
Page 7 of 4

#### (TO BE IMPLEMENTED BY THE CITY AND COUNTY OF SAN FRANCISCO)

Mitigation Measures	Responsibility for Implementation	Mitigation Schedule	Monitoring/Report Responsibility	Status/Date Completed
vehicles to stop/park for any duration of time. For these zones, set specific time limits restricting vehicles to stopped/parked over a certain period of time (e.g., three minutes) and alert passengers that their driver will depart/arrive within the allotted timeframe.				
<ul> <li>Notifications and information to visitors and employees about passenger loading activities and operations, including detailed information on vanpool services and locations of pick-up/drop-off of for-hire services.</li> </ul>				
<ul> <li>Detailed roles and responsibilities for managing and monitoring the passenger loading zone(s) and properly enforcing any passenger vehicles that are in violation (e.g., blocking bicycle lane, blocking a driveway, etc.).</li> </ul>				
The plan shall be reviewed and approved by the Environmental Review Officer or designee of the Planning Department and the Sustainable Streets Director or designee of the SFMTA. The plan shall be evaluated by a qualified transportation professional, retained by the Project Sponsor after a building(s) reaches 50% occupancy and once a year going forward until such time that the SFMTA determines that the evaluation is no longer necessary or could be done at less frequent intervals. The content of the evaluation report shall be determined by SFMTA staff, in consultation with the Planning Department, and generally shall include an assessment of on-street loading conditions, including actual loading demand, loading operation observations, and an assessment of how the project meets this mitigation measure. The evaluation report may be folded into other mitigation measure reporting obligations. If ongoing conflicts are occurring based on the assessment, the evaluation report shall put forth additional measures to address ongoing conflicts associated with loading operations. The evaluation report shall be reviewed by SFMTA staff, which shall make the final determination whether ongoing conflicts are occurring. In the event that ongoing conflicts are occurring, the above plan requirements may be altered (e.g., the hour and day restrictions listed above, number of loading vehicle operations permitted during certain hours listed above).				
E. Noise and Vibration				

Motion No.	
	May 10, 2018
Mitigation Monitoring/Repo	rting Program
Cent	ral SoMa Plar
Case N	Jo. 2011.1356E
	Page 8 of 46

#### (TO BE IMPLEMENTED BY THE CITY AND COUNTY OF SAN FRANCISCO)

Mitigation Measures	Responsibility for Implementation	Mitigation Schedule	Monitoring/Report Responsibility	Status/Date Completed
F. Air Quality		profit to the China		
M-AQ-5c: Update Air Pollution Exposure Zone for San Francisco Health Code Article 38. The Department of Public Health is required to update the Air Pollution Exposure Zone Map in San Francisco Health Code Article 38 at least every five years. The Planning Department shall coordinate with the Department of Public Health to update the Air Pollution Exposure Zone taking into account updated health risk methodologies and traffic generated by the Central SoMa Plan.	Planning Department and Department of Public Health (DPH).	Ongoing at 5-year intervals.	Planning Department and Department of Public Health.	Ongoing at 5-year intervals.
M-AQ-5e Central SoMa Air Quality Improvement Strategy.  The Central SoMa Plan is expected to generate \$22 million in revenue dedicated to greening and air quality improvements. A portion of these monies shall be dedicated to identifying and exploring the feasibility and effectiveness of additional measures that would reduce the generation of, and/or exposure of such emissions to persons whose primary residence is within the Plan Area and whose residence does not provide enhanced ventilation that complies with San Francisco Health Code Article 38.  Objective 6.5 of the Plan calls for improvements to air quality, with specific strategies to support reduced vehicle miles traveled, increased greening around the freeway to improve air quality and use of building materials and technologies that improve indoor and outdoor air quality. The Planning Department, in cooperation with other interested agencies or organizations, shall consider additional actions for the Central SoMa Plan Area with the goal of reducing Plan-generated emissions and population exposure including, but not limited to:  • Collection of air quality monitoring data that could provide decision makers with information to identify specific areas of the Plan where changes in air quality have occurred and focus air quality improvements on these areas  • Additional measures that could be incorporated into the City's Transportation Demand Management program with the goal of further reducing vehicle trips  • Incentives for replacement or upgrade of existing emissions sources  • Other measures to reduce pollutant exposure, such as distribution of	Planning Department, in cooperation with other interested agencies or organizations.	Strategy will be developed within four years of the Central SoMa Plan adoption.	Planning Department, in cooperation with other interested agencies or organizations.	Ongoing for the duration of the Central SoMa Plan.

Motion No
May 10, 201
Mitigation Monitoring/Reporting Program
Central SoMa Pla
Case No. 2011.1356
Page 9 of 4

#### (TO BE IMPLEMENTED BY THE CITY AND COUNTY OF SAN FRANCISCO)

Mitigation Measures	Responsibility for Implementation	Mitigation Schedule	Monitoring/Report Responsibility	Status/Date Completed		
portable air cleaning devices						
Public education regarding reducing air pollutant emissions and their health						
effects						
The Department shall develop a strategy to explore the feasibility of additional air quality improvements within four years of plan adoption.			,			
G. Wind		ACT CONTRACTOR OF THE STATE OF		Design Was Indian		
No mitigation measures required to be implemented by the City and County of San Francisco.						
H. Shadow	The state of the s	The second second second second		Commence State of the Commence		
No mitigation measures required to be implemented by the City and County of San Francisco	No mitigation measures required to be implemented by the City and County of San Francisco.					
I. Hydrology and Water Quality (Combined Sewer System and Sea Level Rise)						
No mitigation measures required to be implemented by the City and County of San France	cisco.					
Biological Resources (from Initial Study)	100					
No mitigation measures required to be implemented by the City and County of San France	cisco.					
Hazardous Materials (from Initial Study)						
No mitigation measures required to be implemented by the City and County of San Francisco.						

Motion No
May 10, 201
Mitigation Monitoring/Reporting Program
Central SoMa Plan
Case No. 2011.1356
Page 10 of 4

#### (TO BE IMPLEMENTED BY PROJECT SPONSOR)

Mitigation Measures	Responsibility for Implementation	Mitigation Schedule	Monitoring/Report Responsibility	Status/Date Completed
A. Land Use				
M-LU-2: Conflict with General Plan Environmental Protection Element Noise Standards.  Implement Mitigation Measures NO-1a, Transportation Demand Management, and Mitigation Measure NO-1b, Siting of Noise-Generating Uses, for new development		See Mitigation N	Measures NO-1a and NO-1b.	omenican in Program Asserts Asserts Asserts and Program Program (Asserts Asserts Asserts Asserts Asserts Assert
projects.				
B. Aesthetics				
No mitigation measures required to be implemented by the Project Sponsor.				
C. Cultural and Paleontological Resources				
Mitigation Measure M-CP-1a: Mandatory Consultation Regarding Avoidance or Minimization of Effects on-Historical Resources. The project sponsor of a subsequent development project in the Plan Area shall consult with the Planning Department at the time of submittal of an environmental evaluation application or consolidated development application to determine whether there are feasible means to avoid a substantial adverse change in the significance of an historic architectural resource (including historic districts), whether previously identified or identified as part of the project's historical resources analysis. Pursuant to CEQA Guidelines Section 15064.5(b), "[s]ubstantial adverse change in the significance of a historical resource means physical demolition, destruction, relocation, or alteration of the resource or its immediate surroundings such that the significance of a historical resource would be materially impaired." If avoidance is not feasible, the project sponsor shall consult with Planning Department staff to determine whether there are feasible means to reduce effects on historic architectural resource(s). Avoidance and minimization measures shall seek to retain the resource's character-defining features, and may include, but are not limited to: retention of character-defining features, building setbacks, salvage, or adaptive reuse. In evaluating the feasibility of avoidance or reduction of effects, the Planning Department shall consider whether avoidance or	Project sponsor and qualified historic preservation expert for each subsequent project undertaken in the Central SoMa Plan Area.	Prior to approval of project environmental document.	Planning Department	Considered complete when environmental document approved by Environmental Review Officer.

Motion No
May 10, 201
Mitigation Monitoring/Reporting Program
Central SoMa Plan
Case No. 2011.1356
Page 11 of 4

#### (TO BE IMPLEMENTED BY PROJECT SPONSOR)

Mitigation Measures	Responsibility for Implementation	Mitigation Schedule	Monitoring/Report Responsibility	Status/Date Completed
reduction can be accomplished successfully within a reasonable period of time, taking into account economic, environmental, legal, social and technological factors, along with the Central SoMa Plan policies and project objectives. The applicability of each factor would vary from project to project, and would be determined by staff on a case-by-case basis.  Should Planning Department staff determine through the consultation process that avoidance or reduction of effects on historic architectural resources is infeasible, Measures M-CP-1b, M-CP-1c, M-CP-1d, and/or M-CP-1e, shall be applicable.	·	·		
M-CP-1b: Documentation of Historical Resource(s). Where avoidance of effects to a less-than-significant level is not feasible, as described in M-CP-1a, the project sponsor of a subsequent development project in the Plan Area shall undertake historical documentation prior to the issuance of demolition or site permits. To document the buildings more effectively, the sponsor shall prepare Historic American Buildings Survey (HABS)-level photographs and an accompanying HABS Historical Report, which shall be maintained on-site, as well as in the appropriate repositories, including but not limited to, the San Francisco Planning Department, San Francisco Architectural Heritage, the San Francisco Public Library, and the Northwest Information Center. The contents of the report shall include an architectural description, historical context, and statement of significance, per HABS reporting standards. The documentation shall be undertaken by a qualified professional who meets the standards for history, architectural history, or architecture (as appropriate), as set forth by the Secretary of the Interior's Professional Qualification Standards (36 Code of Federal Regulations, Part 61). HABS documentation shall provide the appropriate level of visual documentation and written narrative based on the importance of the resource (types of visual documentation typically range from producing a sketch plan to developing measured drawings and view camera (4x5) black and white photographs). The appropriate level of HABS documentation and written narrative shall be determined by the Planning Department's Preservation staff. The report shall be reviewed by the Planning	Project sponsor and qualified historic preservation expert for each subsequent project undertaken in the Central SoMa Plan Area.	Prior to the start of any demolition or adverse alteration on a designated historic resource.	Planning Department (Preservation Technical Specialist).	Considered complete upon submittal of final HABS documentation to the Preservation Technical Specialist.

Motion No
May 10, 2018
Mitigation Monitoring/Reporting Program
Central SoMa Plar
Case No. 2011.13561
Page 12 of 46

#### (TO BE IMPLEMENTED BY PROJECT SPONSOR)

Mitigation Measures	Responsibility for Implementation	Mitigation Schedule	Monitoring/Report Responsibility	Status/Date Completed
Department's Preservation staff for completeness. In certain instances, Department Preservation staff may request HABS-level photography, a historical report, and/or measured architectural drawings of the existing building(s).				
M-CP-1c: Oral Histories. For projects that would demolish a historical resource or contributor to a historic district for which Planning Department preservation staff determined that such a measure would be effective and feasible, the project sponsor shall undertake an oral history project prior to demolition or adverse alteration of the resource that includes interviews of people such as residents, past owners, or former employees. The project shall be conducted by a professional historian in conformance with the Oral History Association's Principles and Standards (http://alpha.dickinson/edu/oha/pub_eg.html). In addition to transcripts of the interviews, the oral history project shall include a narrative project summary report containing an introduction to the project, a methodology description, and brief summaries of each conducted interview. Copies of the completed oral history project shall be submitted to the San Francisco Public Library, Planning Department, or other interested historical institutions.	Project sponsor and qualified historic preservation expert for each subsequent project undertaken in the Central SoMa Plan Area.	Prior to the start of any demolition or adverse alteration on a designated historic resource.	Professional historian, Planning Department (Preservation Technical Specialist).	Considered complete upon submittal of completed oral histories to the San Francisco Public Library or other interested historical institution.
M-CP-1d: Interpretive Program. For projects that would demolish a historical resource or contributor to a historic district for which Department Preservation staff determined that such a measure would be effective and feasible, the project sponsor shall work with Department Preservation staff or other qualified professional to institute an interpretive program on-site that references the property's history and the contribution of the historical resource to the broader neighborhood or historic district. An example of an interpretive program is the creation of historical exhibits, incorporating a display featuring historic photos of the affected resource and a description of its historical significance, in a publicly accessible location on the project site. This may include a website or publically-accessible display. The contents of the interpretative program shall be determined by the Planning Department Preservation staff. The development of the interpretive displays should be overseen by a qualified professional who meets the standards for history, architectural history, or architecture	Project sponsor and qualified historic preservation individual for each subsequent project undertaken in the Central SoMa Plan Area.	Prior to the start of any demolition or adverse alteration of a designated historic resource.	Planning Department (Preservation Technical Specialist).	Considered complete upon installation of display.

.018
ran
Plar
56E
f 46

#### (TO BE IMPLEMENTED BY PROJECT SPONSOR)

Mitigation Measures	Responsibility for Implementation	Mitigation Schedule	Monitoring/Report Responsibility	Status/Date Completed
(as appropriate) set forth by the Secretary of the Interior's Professional Qualification Standards (36 Code of Federal Regulations, Part 61). An outline of the format, location and content of the interpretive displays shall be reviewed and approved by the San Francisco Planning Department's Preservation staff prior to issuance of a demolition permit or site permit. The format, location and content of the interpretive displays must be finalized prior to issuance of any Building Permits for the project.				
M-CP-1e: Video Recordation. For projects that would demolish a historical resource or contributor to a historic district for which Department Preservation staff determined that such a measure would be effective and feasible, the project sponsor shall work with Department Preservation staff or other qualified professional, to undertake video documentation of the affected historical resource and its setting. The documentation shall be conducted by a professional videographer, preferably one with experience recording architectural resources. The documentation shall be narrated by a qualified professional who meets the standards for history, architectural history, or architecture (as appropriate), as set forth by the Secretary of the Interior's Professional Qualification Standards (36 Code of Federal Regulations, Part 61). The documentation shall use visuals in combination with narration about the materials, construction methods, current condition, historic use, and historic context of the historical resource.	Project sponsor and qualified historic preservation individual for each subsequent project undertaken in the Central SoMa Plan Area.	Prior to the start of any demolition or adverse alteration of a designated historic resource.	Qualified videographer, Planning Department (Preservation Technical Specialist).	Considered complete upon submittal of completed video documentation to the San Francisco Public Library or other interested historical institution.
Archival copies of the video documentation shall be submitted to the Planning Department, and to repositories including but not limited to the San Francisco Public Library, Northwest Information Center, and California Historical Society. This mitigation measure would supplement the traditional HABS documentation, and would enhance the collection of reference materials that would be available to the public and inform future research.				
The video documentation shall be reviewed and approved by the San Francisco Planning Department's Preservation staff prior to issuance of a demolition permit or site permit or issuance of any Building Permits for the project.				

Motion No
May 10, 2018
Mitigation Monitoring/Reporting Progran
Central SoMa Plai
Case No. 2011.13561
Page 14 of 40

#### (TO BE IMPLEMENTED BY PROJECT SPONSOR)

Mitigation Measures	Responsibility for Implementation	Mitigation Schedule	Monitoring/Report Responsibility	Status/Date Completed
M-CP-3a: Protect Historical Resources from Adjacent Construction Activities. The project sponsor of a development project in the Plan Area shall consult with Planning Department Environmental Planning/Preservation staff to determine whether buildings constitute historical resources that could be adversely affected by construction-generated vibration. For purposes of this measure, nearby historic buildings shall include those within 100 feet of a construction site for a subsequent development project if pile driving would be used at that site; otherwise, it shall include historic buildings within 25 feet if vibratory and vibration-generating construction equipment, such as jackhammers, drill rigs, bulldozers, and vibratory rollers would be used. If one or more historical resources is identified that could be adversely affected, the project sponsor shall incorporate into construction specifications for the proposed project a requirement that the construction contractor(s) use all feasible means to avoid damage to adjacent and nearby historic buildings. Such methods may include maintaining a safe distance between the construction site and the historic buildings (as identified by the Planning Department Preservation staff), using construction techniques that reduce vibration (such as using concrete saws instead of jackhammers or hoe-rams to open excavation trenches, the use of non-vibratory rollers, and hand excavation), appropriate excavation shoring methods to prevent movement of adjacent structures, and providing adequate security to minimize risks of vandalism and fire. No measures need be applied if no vibratory equipment would be employed or if there are no historic buildings within 100 feet of the project site.	Project sponsor and qualified historic preservation individual for each applicable subsequent project undertaken in the Central SoMa Plan Area.	Prior to the start of any demolition, construction or earth movement.	Planning Department (ERO and, optionally, Preservation Technical Specialist).	Considered complete upon acceptance by Planning Department of construction specifications to avoid damage to adjacent and nearby historic buildings.
M-CP-3b: Construction Monitoring Program for Historical Resources. For those historical resources identified in Mitigation Measure M-CP-3a, and where heavy equipment would be used on a subsequent development project, the project sponsor of such a project shall undertake a monitoring program to minimize damage to historic buildings and to ensure that any such damage is documented and repaired. The monitoring program, which shall apply within 100 feet where pile driving would be used and within 25 feet otherwise, shall include the following components, subject to access being granted by the owner (s) of adjacent properties, where applicable. Prior to	Project sponsor and construction contractor for each applicable subsequent project undertaken in the Central SoMa Plan Area.	Prior to and during construction activity identified by Planning Department as potentially damaging to historic	Planning Department (Preservation Technical Specialist).	Considered complete upon submittal to Planning Department of post-construction report on construction monitoring program and effects, if any, on proximate historical resources.

Motion No
May 10, 2018
Mitigation Monitoring/Reporting Program
Central SoMa Plan
Case No. 2011.13561
Page 15 of 46

#### (TO BE IMPLEMENTED BY PROJECT SPONSOR)

Mitigation Measures	Responsibility for Implementation	Mitigation Schedule	Monitoring/Report Responsibility	Status/Date Completed
the start of any ground-disturbing activity, the project sponsor shall engage a historic architect or qualified historic preservation professional to undertake a preconstruction survey of historical resource(s) identified by the San Francisco Planning Department within 125 feet of planned construction to document and photograph the buildings' existing conditions. Based on the construction and condition of the resource(s), the consultant shall also establish a standard maximum vibration level that shall not be exceeded at each building, based on existing condition, character-defining features, soils conditions, and anticipated construction practices (a common standard is 0.2 inch per second, peak particle velocity). To ensure that vibration levels do not exceed the established standard, the project sponsor shall monitor vibration levels at each structure and shall prohibit vibratory construction activities that generate vibration levels in excess of the standard. Should owner permission not be granted, the project sponsor shall employ alternative methods of vibration monitoring in areas under control of the project sponsor.		building(s).		
Should vibration levels be observed in excess of the standard, construction shall be halted and alternative construction techniques put in practice, to the extent feasible. (For example, pre-drilled piles could be substituted for driven piles, if feasible based on soils conditions; smaller, lighter equipment might be able to be used in some cases.) The consultant shall conduct regular periodic inspections of each building during ground-disturbing activity on the project site. Should damage to either building occur, the building(s) shall be remediated to its pre-construction condition at the conclusion of ground-disturbing activity on the site.				
M-CP-4a: Project-Specific Preliminary Archeological Assessment. This archeological mitigation measure shall apply to any project involving any soils-disturbing or soils-improving activities including excavation, utilities installation, grading, soils remediation, compaction/chemical grouting to a depth of 5 feet or greater below ground surface, for which no archeological assessment report has been prepared.  Projects to which this mitigation measure applies shall be subject to Preliminary Archeology Review (PAR) by the San Francisco Planning Department archeologist.	Project sponsor, Planning Department's archeologist or qualified archaeological consultant, and Planning Department Environmental Review Officer (ERO) for each	During the environmental review of subsequent projects.	Planning Department (ERO; Department's archeologist or qualified archaeological consultant).	Considered complete upon submittal of PAR to ERO.

Motion No
May 10, 201
Mitigation Monitoring/Reporting Program
Central SoMa Plan
Case No. 2011.1356
Page 16 of 4

#### (TO BE IMPLEMENTED BY PROJECT SPONSOR)

Mitigation Measures	Responsibility for Implementation	Mitigation Schedule	Monitoring/Report Responsibility	Status/Date Completed
Based on the PAR, the Environmental Review Officer (ERO) shall determine if there is a potential for effect to an archeological resource, including human remains, and, if so, what further actions are warranted to reduce the potential effect of the project on archeological resources to a less-than-significant level. Such actions may include project redesign to avoid the potential to affect an archeological resource; or further investigations by an archeological consultant, such as preparation of a project-specific Archeological Research Design and Treatment Plan (ARDTP) or the undertaking of an archeological monitoring or testing program based on an archeological monitoring or testing plan. The scope of the ARDTP, archeological testing or archeological monitoring plan shall be determined in consultation with the ERO and consistent with the standards for archeological documentation established by the Office of Historic Preservation (OHP) for purposes of compliance with CEQA (OHP Preservation Planning Bulletin No. 5). Avoidance of effect to an archeological resource is always the preferred option.	subsequent project undertaken in the Central SoMa Plan Area.			
M-CP-4b: Procedures for Accidental Discovery of Archeological Resources. This mitigation measure is required for projects that would result in soil disturbance and are not subject to Mitigation Measure M-CP-4a.  Should any indication of an archeological resource, including human remains, be encountered during any soils-disturbing activity of the project, the project head foreman and/or project sponsor shall immediately notify the ERO and shall immediately suspend any soils-disturbing activities in the vicinity of the discovery until the ERO has determined what additional measures should be undertaken.  If the ERO determines that an archeological resource may be present within the project site, the project sponsor shall retain the services of an archeological consultant from the pool of qualified archeological consultants maintained by the San Francisco Planning Department archeologist. The archeological consultant shall advise the ERO as to whether the discovery is an archeological resource, retains sufficient integrity, and is of potential scientific/historical/cultural significance. If an archeological resource is present, the archeological consultant shall identify and evaluate the archeological	Project sponsor, contractor, Planning Department's archeologist or qualified archaeological consultant, and Planning Department Environmental Review Officer (ERO) for each subsequent project undertaken in the Central SoMa Plan Area.	During soil- disturbing activities.	Planning Department (ERO; Planning Department archeologist).	Considered complete upon ERO's approval of FARR.

Motion No
May 10, 2018
Mitigation Monitoring/Reporting Program
Central SoMa Plan
Case No. 2011.1356E
Page 17 of 46

#### (TO BE IMPLEMENTED BY PROJECT SPONSOR)

Mitigation Measures	Responsibility for Implementation	Mitigation Schedule	Monitoring/Report Responsibility	Status/Date Completed
resource. The archeological consultant shall make a recommendation as to what action, if any, is warranted. Based on this information, the ERO may require, if warranted, specific additional measures to be implemented by the project sponsor.				
Measures might include preservation in situ of the archeological resource, an archeological monitoring program, an archeological testing program, or an archeological treatment program. If an archeological treatment program, archeological monitoring program or archeological testing program is required, it shall be consistent with the Planning Department's Environmental Planning (EP) division guidelines for such programs. The ERO may also require that the project sponsor immediately implement a site security program if the archeological resource is at risk from vandalism, looting, or other damaging actions. If human remains are found all applicable state laws will be followed as outlined in Impact CP-7 and an archeological treatment program would be implemented in consultation with appropriate descendant groups and approved by the ERO.		·		
The project archeological consultant shall submit a Final Archeological Resources Report (FARR) to the ERO that evaluates the historical significance of any discovered archeological resource and describes the archeological and historical research methods employed in the archeological monitoring/data recovery program(s) undertaken. Information that may put at risk any archeological resource shall be provided in a separate removable insert within the final report.				
Copies of the Draft FARR shall be sent to the ERO for review and approval. Once approved by the ERO, copies of the FARR shall be distributed as follows: California Archeological Site Survey Northwest Information Center (NWIC) shall receive one copy and the ERO shall receive a copy of the transmittal of the FARR to the NWIC. The Environmental Planning Division of the San Francisco Planning Department shall receive one bound copy, one unbound copy, and one unlocked, searchable PDF copy on a CD of the FARR along with copies of any formal site recordation forms (CA DPR 523 series) and/or documentation for nomination to the National Register of Historic Places/California Register of Historical Resources. In instances of high public interest or interpretive value, the ERO may require a different final report content, format, and				

Motion No
May 10, 2018
Mitigation Monitoring/Reporting Program
Central SoMa Plar
Case No. 2011.1356F
Page 18 of 46

### (TO BE IMPLEMENTED BY PROJECT SPONSOR)

Mitigation Measures	Responsibility for Implementation	Mitigation Schedule	Monitoring/Report Responsibility	Status/Date Completed
distribution from that presented above.				
Mitigation Measure M-CP-5: Project-Specific Tribal Cultural Resource Assessment. This tribal cultural resource mitigation measure shall apply to any project involving any soils-disturbing or soils-improving activities including excavation, utilities installation, grading, soils remediation, compaction/chemical grouting to a depth of 5 feet or greater below ground surface.  Projects to which this mitigation measure applies shall be reviewed for the potential to affect a tribal cultural resource in tandem with the preliminary archeology review of the project by the San Francisco Planning Department archeologist. For projects requiring a mitigated negative declaration or environmental impact report, the Planning Department "Notification Regarding Tribal Cultural Resources and CEQA" shall be distributed to the department's tribal distribution list. Consultation with California Native American tribes regarding the potential of the project to affect a tribal cultural resource will occur at the request of any notified tribe. For all projects subject to this mitigation measure, if staff determines that the proposed project may have a potential significant adverse effect on a tribal cultural resource, then the following shall be required as determined warranted by the ERO.	Planning Department's archeologist, California Native American tribal representative, Planning Department-qualified archeological consultant.	During the environmental review of subsequent projects.	Planning Department archeologist, Planning Department-qualified archeological consultant, project sponsor.	Considered complete if no Tribal Cultural Resource is discovered or Tribal Cultural Resource is discovered and either preserved in-place or project effects to Tribal Cultural Resource are mitigated by implementation of Planning Department approved interpretive program.
If staff determines that preservation-in-place of the tribal cultural resource is both feasible and effective, based on information provided by the applicant regarding feasibility and other available information, then the project archeological consultant shall prepare an archeological resource preservation plan. Implementation of the approved plan by the archeological consultant shall be required when feasible. If staff determines that preservation-in-place of the Tribal Cultural Resource is not a sufficient or feasible option, then the project sponsor shall implement an interpretive program of the resource in coordination with affiliated Native American tribal representatives. An interpretive plan produced in coordination with affiliated Native American tribal representatives, at a minimum, and approved by the ERO shall be required to guide the interpretive program. The plan shall identify proposed locations for installations or displays, the proposed content and materials of those displays or				

Motion No
May 10, 2018
Mitigation Monitoring/Reporting Program
Central SoMa Plar
Case No. 2011.13561
Page 19 of 46

#### (TO BE IMPLEMENTED BY PROJECT SPONSOR)

Mitigation Measures	Responsibility for Implementation	Mitigation Schedule	Monitoring/Report Responsibility	Status/Date Completed
installation, the producers or artists of the displays or installation, and a long-term maintenance program. The interpretive program may include artist installations, preferably by local Native American artists, oral histories with local Native Americans, artifacts displays and interpretation, and educational panels or other informational displays.				
D. Transportation and Circulation				
*M-TR-3a: Transit Enhancements <sup>3</sup> . The following are City and County and sponsors of subsequent development projects that would reduce the transit impacts associated with implementation of the Central SoMa Plan.  Enhanced Transit Funding. To accommodate project transit demand, the SFMTA, and other City agencies and departments as appropriate, shall seek sufficient operating and capital funding, including through the following measures:  • Establish fee-based sources of revenue.  • Establish a congestion-charge scheme for downtown San Francisco, with all or a portion of the revenue collected going to support improved local and regional transit service on routes that serve Downtown and the Central SoMa Plan Area.  • Area Plan funding for transit enhancements.  Transit Corridor Improvement Review. During the design phase, the SFMTA shall review each street network project that contains portions of Muni transit routes where significant transit delay impacts have been identified (routes 8 Bayshore, 8AX Bayshore Express, 8BX Bayshore Express, 10 Townsend, 14 Mission, 14R Mission Rapid, 27 Bryant, 30 Stockton, 45 Union-Stockton, and 47 Van Ness). Through this review, SFMTA shall incorporate feasible street network design modifications that would meet the performance criteria of maintaining accessible transit service, enhancing transit service times, and offsetting transit delay. Such features could	Sponsors of subsequent development projects with off-street vehicular parking facilities with 20 or more vehicular parking spaces shall ensure that recurring vehicle queues do not substantially affect public transit operations on the public right-of-way near the off-street vehicular parking facility.	Ongoing	Planning Department and project sponsor.	Ongoing

<sup>&</sup>lt;sup>3</sup> M-TR-3a: Transit Enhancements is identified in both Table A (Mitigation measures to be implemented by City and County of San Francisco) and Table B (Mitigation Measures to be implemented by the project sponsor).

Motion No
May 10, 2018
Mitigation Monitoring/Reporting Program
Central SoMa Plan
Case No. 2011.1356F
Page 20 of 46

#### (TO BE IMPLEMENTED BY PROJECT SPONSOR)

Mitigation Measures	Responsibility for Implementation	Mitigation Schedule	Monitoring/Report Responsibility	Status/Date Completed
include, but shall not be limited to, transit-only lanes, transit signal priority, queue jumps, stop consolidation, limited or express service, corner or sidewalk bulbs, and transit boarding islands, as determined by the SFMTA, to enhance transit service times and offset transit delay. Any subsequent changes to the street network designs shall be subject to a similar review process.				
Transit Accessibility. To enhance transit accessibility, the Planning Department and the SFMTA shall establish a coordinated planning process to link land use planning and development in Central SoMa to transit and other sustainable transportation mode planning. This shall be achieved through some or all of the following measures:				
<ul> <li>Implement recommendations of the Better Streets Plan that are designed to make the pedestrian environment safer and more comfortable for walk trips throughout the day, especially in areas where sidewalks and other realms of the pedestrian environment are notably unattractive and intimidating for pedestrians and discourage walking as a primary means of circulation. This includes traffic calming strategies in areas with fast-moving, one-way traffic, long blocks, narrow sidewalks and tow-away lanes, as may be found in much of the Central SoMa area.</li> <li>Implement building design features that promote primary access to buildings from transit stops and pedestrian areas, and discourage the location of primary access points to buildings through parking lots and other auto-oriented entryways.</li> </ul>	·			
<ul> <li>Develop Central SoMa transportation implementation programs that manage and direct resources brought in through pricing programs and development- based fee assessments, as outlined above, to further the multimodal implementation and maintenance of these transportation improvements.</li> </ul>				
<ul> <li>Sponsors of development projects with off-street vehicular parking facilities with 20 or more vehicular parking spaces shall ensure that recurring vehicle queues do not substantially affect public transit operations on the public right-of-way near the off-street vehicular parking facility. A vehicle queue is defined as one or more vehicles (destined to the parking facility) blocking</li> </ul>				

Motion No
May 10, 201
Mitigation Monitoring/Reporting Program
Central SoMa Pla
Case No. 2011.1356
Page 21 of 4

#### (TO BE IMPLEMENTED BY PROJECT SPONSOR)

Mitigation Measures	Responsibility for Implementation	Mitigation Schedule	Monitoring/Report Responsibility	Status/Date Completed
any portion of any public street, alley or sidewalk for a consecutive period of three minutes or longer on a daily or weekly basis.				
If a recurring queue occurs, the owner/operator of the parking facility shall employ abatement methods as needed to abate the queue. Appropriate abatement methods will vary depending on the characteristics and causes of the recurring queue, as well as the characteristics of the parking facility, the street(s) to which the facility connects, and the associated land uses (if applicable).				
Suggested abatement methods include but are not limited to the following: redesign of facility to improve vehicle circulation and/or onsite queue capacity; employment of parking attendants; installation of LOT FULL signs with active management by parking attendants; use of valet parking or other space-efficient parking techniques; use of off-site parking facilities or shared parking with nearby uses; use of parking occupancy sensors and signage directing drivers to available spaces; transportation demand management strategies such as those listed in the San Francisco Planning Code TDM Program.				
If the Planning Director, or his or her designee, suspects that a recurring queue is present, the Department shall notify the property owner in writing. Upon request, the owner/operator shall hire a qualified transportation consultant to evaluate the conditions at the site for no less than seven days. The consultant shall prepare a monitoring report to be submitted to the Department for review. If the Department determines that a recurring queue does exist, the facility owner/operator shall have 90 days from the date of the written determination to abate the queue.				
Muni Storage and Maintenance. To ensure that Muni is able to service additional transit vehicles needed to serve increased demand generated by development in Central SoMa, the SFMTA shall provide maintenance and storage facilities.				
M-TR-6a: Driveway and Loading Operations Plan (DLOP). Sponsors of development projects that provide more than 100,000 square feet of residential, office, industrial, or	Project sponsors of subsequent projects	Prior to the approval of any	SFMTA and Planning Department.	Considered complete for each subsequent

Motion No
May 10, 2018
Mitigation Monitoring/Reporting Program
Central SoMa Plar
Case No. 2011.1356E
Page 22 of 46

#### (TO BE IMPLEMENTED BY PROJECT SPONSOR)

Mitigation Measures	Responsibility for Implementation	Mitigation Schedule	Monitoring/Report Responsibility	Status/Date Completed
commercial uses shall prepare a DLOP, and submit the plan for review and approval by the Planning Department and the SFMTA in order to reduce potential conflicts between driveway operations, including loading activities, and pedestrians, bicycles and vehicles, and to maximize reliance of on-site loading spaces to accommodate new loading demand. The DLOP shall be submitted along with a building permit and approval should occur prior to the certificate of occupancy.  Prior to preparing the DLOP, the project sponsor shall meet with the Planning Department and the SFMTA to review the proposed number, location, and design of the on-site loading spaces, as well as the projected loading demand during the entitlement/environmental review process. In addition to reviewing the on-site loading spaces and projected loading demand, the project sponsor shall provide the Planning Department and SFMTA a streetscape plan that shows the location, design, and dimensions of all existing and proposed streetscape elements in the public right-of-way. In the event that the number of on-site loading spaces does not accommodate the projected loading demand for the proposed development, the project sponsor shall pursue with the SFMTA conversion of nearby on-street parking spaces to commercial loading spaces, if determined feasible by the SFMTA.	undertaken in the Central SoMa Plan Area of more than 100,000 square feet of residential or commercial uses; SFMTA; Planning Department	building permit.		development project upon approval of a DLOP.
The DLOP shall be revised to reflect changes in accepted technology or operation protocols, or changes in conditions, as deemed necessary by the Planning Department and the SFMTA. The DLOP shall include the following components, as appropriate to the type of development and adjacent street characteristics:				
• Loading Dock Management. To ensure that off-street loading facilities are efficiently used, and that trucks that are longer than can be safely accommodated are not permitted to use a building's loading dock, the project sponsor of a development project in the Plan Area shall develop a plan for management of the building's loading dock and shall ensure that tenants in the building are informed of limitations and conditions on loading schedules and truck size. The management plan could include strategies such as the use of an attendant to direct and guide trucks, installing a "Full" sign at the garage/loading dock driveway, limiting activity during peak hours, installation				

Motion No
May 10, 2018
Mitigation Monitoring/Reporting Program
Central SoMa Plan
Case No. 2011.1356E
Page 23 of 46

#### (TO BE IMPLEMENTED BY PROJECT SPONSOR)

Mitigation Measures	Responsibility for Implementation	Mitigation Schedule	Monitoring/Report Responsibility	Status/Date Completed
of audible and/or visual warning devices, and other features. Additionally, as part of the project application process, the project sponsor shall consult with the SFMTA concerning the design of loading and parking facilities.  • Garage/Loading Dock Attendant. If warranted by project-specific conditions, the project sponsor of a development project in the Plan Area shall ensure that building management employs attendant(s) for the project's parking garage and/or loading dock, as applicable. The attendant would be stationed as determined by the project-specific review analysis, typically at the project's driveway to direct vehicles entering and exiting the building and avoid any safety-related conflicts with pedestrians on the sidewalk during the a.m. and p.m. peak periods of traffic, bicycle, and pedestrian activity, with extended hours as dictated by traffic, bicycle and pedestrian conditions and by activity in the project garage and loading dock. Each project shall also install audible and/or visible warning devices, or comparably effective warning devices as approved by the Planning Department and/or the SFMTA, to alert pedestrians of the outbound vehicles from the parking garage and/or loading dock, as applicable.  • Large Truck Access. The loading dock attendant shall dictate the maximum size of truck that can be accommodated at the on-site loading area. In order to accommodate any large trucks (i.e., generally longer than 40 feet) that may require occasional access to the site (e.g., large move-in trucks that need occasional access to the site (e.g., large move-in trucks that need occasional access to the site (e.g., large move-in trucks that need occasional access to the site of the commodation of on-street accommodation, time of day restrictions for accommodating larger vehicles, and procedures to reserve available curbside space on adjacent streets from the SFMTA.  • Trash/Recycling/Compost Collection Design and Management. When designs for buildings are being developed, the project sponsor or represent				

1ay 10, 2018
ng Program
l SoMa Plan
2011.1356E
age 24 of 46

#### (TO BE IMPLEMENTED BY PROJECT SPONSOR)

Mitigation Measures	Responsibility for Implementation	Mitigation Schedule	Monitoring/Report Responsibility	Status/Date Completed
trash/recycling/compost bins, frequency of collections, and procedures for collection activities, including the location of Recology trucks during collection. The location of the trash/recycling/compost storage room(s) for each building shall be indicated on the building plans prior to submittal of plans to the Building Department. Procedures for collection shall ensure that the collection bins are not placed within any sidewalk, bicycle facility, parking lane or travel lane adjacent to the project site at any time.				
<ul> <li>Delivery Storage. Design the loading dock area to allow for unassisted delivery systems (i.e., a range of delivery systems that eliminate the need for human intervention at the receiving end), particularly for use when the receiver site (e.g., retail space) is not in operation. Examples could include the receiver site providing a key or electronic fob to loading vehicle operators, which enables the loading vehicle operator to deposit the goods inside the business or in a secured area that is separated from the business.</li> </ul>				
The final DLOP and all revisions shall be reviewed and approved by the Environmental Review Officer or designee of the Planning Department and the Sustainable Streets Director or designee of the SFMTA. The DLOP will be memorialized in the notice of special restrictions on the project site permit.				
*M-TR-6b: Accommodation of On-street Commercial Loading Spaces and Passenger Loading/Unloading Zones. <sup>4</sup> The SFMTA shall develop a curb management strategy (strategy) for Central SoMa or within proximity of the street network changes that articulates curb use priorities for different types of streets, while safely managing loading demands. This strategy should guide the approach to any affected commercial and passenger loading/unloading zones (loading zones) during any City agency's development of detailed plans for each segment of the proposed street network	SFMTA, Planning Department, and sponsors of subsequent development projects that provide more than 100,000 square feet of residential or commercial uses with	Prior to receipt of final Certificate of Occupancy.	SFMTA, Planning Department, and project sponsor.	Plan considered complete upon approval by SFMTA and the Planning Department. Monitoring ongoing.

<sup>&</sup>lt;sup>4</sup> M-TR-6b: Accommodation of On-street Commercial Loading Spaces and Passenger Loading/Unloading Zones is identified in Table A (Mitigation Measures to be implemented by City and County of San Francisco) and Table B (Mitigation Measures to be implemented by the project sponsor) as the responsibility for implementation is shared by both parties.

Motion No
May 10, 2018
Mitigation Monitoring/Reporting Program
Central SoMa Plan
Case No. 2011.1356E
Page 25 of 46

#### (TO BE IMPLEMENTED BY PROJECT SPONSOR)

Mitigation Measures	Responsibility for Implementation	Mitigation Schedule	Monitoring/Report Responsibility	Status/Date Completed
changes. Replacement of loading zones will be considered, to the extent feasible.  The SFMTA and the Planning Department should develop protocols for ongoing assessment of commercial and passenger loading needs on the affected streets, and for review of new development projects along the affected street segments to identify needed changes to the street network design (e.g., when a new driveway to a development site is required), or need for additional on-street commercial and passenger loading spaces.  Sponsors of development projects that provide more than 100,000 square feet of residential or commercial uses with frontages along a public right-of-way identified on the High Injury Network, with an existing or proposed bicycle facility, or include public transit operations shall develop a Passenger Loading Plan. The plan shall address passenger loading activities and related queueing effects associated with forhire services (including taxis, and Transportation Network Companies) and the vanpool services, as applicable. Elements of this Passenger Loading Plan may include but would not be limited to the following measures:  • Coordination with for-hire vehicle companies to request passenger loading zones are incorporated into companies' mobile app device to better guide passengers and drivers where to pick up or drop off.  • Designated on-site and on-street loading zones that are clearly marked with adequate signage to permit passenger loading space and no other vehicles to stop/park for any duration of time. For these zones, set specific time limits restricting vehicles to stopped/parked over a certain period of time (e.g., three minutes) and alert passengers that their driver will depart/arrive within the allotted timeframe.  • Notifications and information to visitors and employees about passenger loading activities and operations, including detailed information on the vanpool services and locations pick-up/drop-off of for-hire services.	frontages along a public right-of-way identified on the High Injury Network, with an existing or proposed bicycle facility, or public right-of-way that includes public transit operations, shall develop a Passenger Loading Plan.			

	Motion No
	May 10, 201
Mi	tigation Monitoring/Reporting Progran
	Central SoMa Plan
	Case No. 2011.13561
	Page 26 of 4

#### (TO BE IMPLEMENTED BY PROJECT SPONSOR)

Mitigation Measures	Responsibility for Implementation	Mitigation Schedule	Monitoring/Report Responsibility	Status/Date Completed
that are in violation (e.g., blocking bicycle lane, blocking a driveway, etc.).				
The plan shall be reviewed and approved by the Environmental Review Officer or designee of the Planning Department and the Sustainable Streets Director or designee of the SFMTA. The plan shall be evaluated by a qualified transportation professional, retained by the Project Sponsor after a building(s) reaches 50% occupancy and once a year going forward until such time that the SFMTA determines that the evaluation is no longer necessary or could be done at less frequent intervals. The content of the evaluation report shall be determined by SFMTA staff, in consultation with the Planning Department, and generally shall include an assessment of on-street loading conditions, including actual loading demand, loading operation observations, and an assessment of how the project meets this mitigation measure. The evaluation report may be folded into other mitigation measure reporting obligations. If ongoing conflicts are occurring based on the assessment, the plan evaluation report shall put forth additional measures to address ongoing conflicts associated with loading operations. The evaluation report shall be reviewed by SFMTA staff, which shall make the final determination whether ongoing conflicts are occurring. In the event that the ongoing conflicts are occurring, the above plan requirements may be altered (e.g., the hour and day restrictions listed above, number of loading vehicle operations permitted during certain hours listed above, etc.).				
Mitigation Measure M-TR-8: Emergency Vehicle Access Consultation.  For street network projects that reduce the number of available vehicle travel lanes for a total distance of more than one block where transit-only lanes are not provided:  Street network projects shall be designed to comply with adopted city codes regarding street widths, curb widths, and turning movements. To the degree feasible while still accomplishing safety-related project objectives, SFMTA shall design street network projects to include features that create potential opportunities for cars to clear travel lanes for emergency vehicles. Examples of such features include: curbside loading zones, customized signal timing, or other approaches developed through ongoing consultation between SFMTA and the San Francisco Fire Department.	SFMTA	Prior to final design of each SFMTA street network project.	SFMTA and Planning Department.	Considered complete upon adoption of street network project design.

2018
ran
Plar
56I
f 46

#### (TO BE IMPLEMENTED BY PROJECT SPONSOR)

Mitigation Measures	Responsibility for Implementation	Mitigation Schedule	Monitoring/Report Responsibility	Status/Date Completed
Mitigation Measure M-TR-9: Construction Management Plan and Construction Coordination. Construction Management Plan—For projects within the Plan Area, the project sponsor shall develop and, upon review and approval by the SFMTA and Public Works, implement a Construction Management Plan, addressing transportation-related circulation, access, staging and hours of delivery. The Construction Management Plan would disseminate appropriate information to contractors and affected agencies with respect to coordinating construction activities to minimize overall disruption and ensure that overall circulation in the project area is maintained to the extent possible, with particular focus on ensuring transit, pedestrian, and bicycle connectivity. The Construction Management Plan would supplement and expand, rather than modify or supersede, any manual, regulations, or provisions set forth by the SFMTA, Public Works, or other City departments and agencies, and the California Department of Transportation.	Project sponsor of each subsequent project undertaken in the Central SoMa Plan Area.	Prior to the start of each project's construction, and throughout the construction period.	SFMTA, SF Public Works, and Planning Department.	Considered complete upon approval of each construction management plan and completion of each project's construction.
If construction of the proposed project is determined to overlap with nearby adjacent project(s) as to result in transportation-related impacts, the project sponsor or its contractor(s) shall consult with various City departments such as the SFMTA and Public Works, and other interdepartmental meetings as deemed necessary by the SFMTA, Public Works, and the Planning Department, to develop a Coordinated Construction Management Plan. The Coordinated Construction Management Plan, to be prepared by the contractor, would be reviewed by the SFMTA and would address issues of circulation (traffic, pedestrians, and bicycle), safety, parking and other project construction in the area. Based on review of the construction logistics plan, the project may be required to consult with SFMTA Muni Operations prior to construction to review potential effects to nearby transit operations.  The Construction Management Plan and, if required, the Coordinated Construction				
Management Plan, shall include, but not be limited to, the following:  Restricted Construction Truck Access Hours—Limit construction truck movements during the hours between 7:00 and 9:00 a.m. and between 4:00 and 7:00 p.m., and other times if required by the SFMTA, to minimize disruption to vehicular traffic,				

Motion No
May 10, 2018
Mitigation Monitoring/Reporting Program
Central SoMa Plar
Case No. 2011.1356F
Page 28 of 46

#### (TO BE IMPLEMENTED BY PROJECT SPONSOR)

Mitigation Measures	Responsibility for Implementation	Mitigation Schedule	Monitoring/Report Responsibility	Status/Date Completed
<ul> <li>including transit during the a.m. and p.m. peak periods.</li> <li>Construction Truck Routing Plans—Identify optimal truck routes between the regional facilities and the project site, taking into consideration truck routes of other development projects and any construction activities affecting the roadway network.</li> <li>Coordination of Temporary Lane and Sidewalk Closures—The project sponsor shall coordinate travel lane closures with other projects requesting concurrent lane and sidewalk closures through interdepartmental meetings, to minimize the extent and duration of requested lane and sidewalk closures. Travel lane closures shall be minimized especially along transit and bicycle routes, so as to limit the impacts to transit service and bicycle circulation and safety.</li> <li>Maintenance of Transit, Vehicle, Bicycle, and Pedestrian Access—The project sponsor/construction contractor(s) shall meet with Public Works, SFMTA, the Fire Department, Muni Operations and other City agencies to coordinate feasible measures to include in the Coordinated Construction Management Plan to maintain access for transit, vehicles, bicycles and pedestrians. This shall include an assessment of the need for temporary transit stop relocations or other measures to reduce potential traffic, bicycle, and transit disruption and pedestrian circulation effects during construction of the project.</li> <li>Carpool, Bicycle, Walk and Transit Access for Construction Workers—The construction contractor shall include methods to encourage carpooling, bicycling, walk and transit access to the project site by construction workers (such as providing transit subsidies to construction workers, providing secure bicycle parking spaces, participating in free-to-employee ride matching program from www.511.org, participating in emergency ride home program through the City of San Francisco (www.sferh.org), and providing transit information to construction workers parking shall be identified as well as the person(s) responsible for monitoring t</li></ul>				

Motion No
May 10, 201
Mitigation Monitoring/Reporting Program
Central SoMa Pla
Case No. 2011.1356
Page 29 of 4

#### (TO BE IMPLEMENTED BY PROJECT SPONSOR)

Mitigation Measures	Responsibility for Implementation	Mitigation Schedule	Monitoring/Report Responsibility	Status/Date Completed
of the proposed parking plan. The use of on-street parking to accommodate construction worker parking shall be discouraged. All construction bid documents shall include a requirement for the construction contractor to identify the proposed location of construction worker parking. If on-site, the location, number of parking spaces, and area where vehicles would enter and exit the site shall be required. If off-site parking is proposed to accommodate construction workers, the location of the off-site facility, number of parking spaces retained, and description of how workers would travel between off-site facility and project site shall be required.  • Project Construction Updates for Adjacent Businesses and Residents—To minimize construction impacts on access for nearby institutions and businesses, the project sponsor shall provide nearby residences and adjacent businesses with regularly-updated information regarding project construction, including construction activities, peak construction vehicle activities (e.g., concrete pours), travel lane closures, and lane closures. At regular intervals to be defined in the Construction Management Plan and, if necessary, in the Coordinated Construction Management Plan, a regular email notice shall be distributed by the project sponsor that shall provide current construction information of interest to neighbors, as well as contact information for specific construction inquiries or concerns.				
E. Noise and Vibration	The state of the s	40.00		
Mitigation Measure M-NO-1a: Transportation Demand Management for New Development Projects. Transportation Demand Management for New Development Projects. To reduce vehicle noise from subsequent development projects in the Plan Area, the project sponsor and subsequent property owners (excluding 100 percent affordable housing projects) shall develop and implement a TDM Plan for a proposed project's net new uses (including net new accessory parking spaces) as part of project approval. The scope and number of TDM measures included in the TDM Plan shall be in accordance with Planning Department's TDM Program Standards for the type of development proposed, and accompanying appendices in the Planning Department's TDM Programs and Standards, except that projects with complete development	Project sponsor and subsequent property owners of development projects in the Central SoMa Plan Area.	Project sponsor to submit TDM Plan to Planning Department for review prior to project consideration for approval.	Planning Department	TDM Plan to be approved as part of project approval; implementation to continue on ongoing basis, with reporting as required by text of TDM Plan.

	Motion No
	May 10, 2018
Mitigation Mo	onitoring/Reporting Program
	Central SoMa Plar
	Case No. 2011.13561
	Page 30 of 46

#### (TO BE IMPLEMENTED BY PROJECT SPONSOR)

applications or Environmental Evaluation Applications (EEAs) on file with the Planning Department before January 1, 2018 shall meet a minimum of 75% of the TDM requirements in the Planning Department's TDM Program Standards. The TDM Program Standards and accompanying appendices are expected to be refined as planning for the proposed TDM Ordinance continues. Each subsequent development project's TDM Plan for proposed net new uses shall conform to the most recent version of the TDM Program Standards and accompanying appendices available at the time of the project Approval Action, as Approval Action is defined in Section 31.04(h) of the San Francisco Administrative Code. The Planning Department shall review and approve the TDM Plan, as well as any subsequent revisions to the TDM Plan. The TDM Plan shall target a reduction in the vehicle miles traveled (VMT) rate (i.e., VMT per capita), monitor and evaluate project performance (actual VMT), and adjust TDM measures over time to attempt to meet VMT target reduction. This measure is applicable to all projects within the Plan Area that do not otherwise qualify for an exemption under Article 19 of the CEQA Guidelines. This measure is superseded for those projects that are already required to fully comply with the TDM Program Standards (i.e., without reductions in target requirements) in the Plan Area. The TDM Plan shall be developed in consultation with the Planning Department and rely generally on implementation of measures listed in the Planning Department TDM Program Standards and accompanying appendices in effect at the time of the Project Approval Action. The TDM program may include, but is not limited to the types of measures, which are summarized below for explanatory example purposes. Actual development project TDM measures shall be applied from the TDM Program Standards and accompanying appendices, which describe the scope and applicability of candidate measures in detail:  1. Active Transportation: Provision of streetscape improvements to encourage walking, se		

Motion No
May 10, 201
Mitigation Monitoring/Reporting Program
Central SoMa Plan
Case No. 2011.1356
Page 31 of 4

#### (TO BE IMPLEMENTED BY PROJECT SPONSOR)

Mitigation Measures	Responsibility for Implementation	Mitigation Schedule	Monitoring/Report Responsibility	Status/Date Completed
project occupants;  3. Delivery: Provision of amenities and services to support delivery of goods to project occupants;  4. Family-Oriented Measures: Provision of on-site childcare and other amenities to support the use of sustainable transportation modes by families;  5. High-Occupancy Vehicles: Provision of carpooling/vanpooling incentives and shuttle bus service;  6. Information: Provision of multimodal wayfinding signage, transportation information displays, and tailored transportation marketing services;  7. Land Use: Provision of on-site affordable housing and healthy food retail services in underserved areas; and  8. Parking: Provision of unbundled parking, short-term daily parking provision, parking cash out offers, and reduced off-street parking supply.  M-NO-1b: Siting of Noise-Generating Uses. To reduce potential conflicts between existing sensitive receptors and new noise-generating uses, for new development including PDR, Place of Entertainment, or other uses that may require the siting of new emergency generators/fire pumps or noisier-than-typical mechanical equipment, or facilities that generate substantial nighttime truck and/or bus traffic that would potentially generate noise levels substantially in excess of ambient noise (either short-term during the nighttime hours, or as a 24-hour average), the Planning Department shall require the preparation of a noise analysis that includes, at a minimum, a site survey to identify potential noise-sensitive uses within 900 feet of, and that have a direct line-of-sight-to, the project site, and including at least one 24-hour noise measurement (with maximum noise level readings taken so as to be able to accurately describe maximum levels reached during nighttime hours), prior to the first project approval action. The analysis shall be prepared by persons qualified in acoustical analysis and/or engineering and shall demonstrate that the proposed use would meet the noise standard identified in San Francisco Police Code Article 29. Should any concerns be pres	Planning Department; project sponsor of each subsequent noisegenerating project, as specified in mitigation measure, in the Central SoMa Plan Area; acoustical consultant	Analysis to be completed during environmental review of subsequent projects in the Plan Area.	Planning Department and Department of Building Inspection (DBI).	Considered complete upon project approval of subsequent development projects by Planning Department/ Planning Commission or approval of final plan set by DBI if Planning Department identifies project-specific noise reduction measures.

Motion No
May 10, 2018
Mitigation Monitoring/Reporting Program
Central SoMa Plan
Case No. 2011.1356E
Page 32 of 46

### (TO BE IMPLEMENTED BY PROJECT SPONSOR)

Mitigation Measures	Responsibility for Implementation	Mitigation Schedule	Monitoring/Report Responsibility	Status/Date Completed
incorporation of noise reduction measures as recommended by the noise assessment prior to the first project approval action.				
<ul> <li>M-NO-2a: General Construction Noise Control Measures. To ensure that project noise from construction activities is reduced to the maximum extent feasible, the project sponsor of a development project in the plan area that is within 100 feet of noise-sensitive receptors shall undertake the following:</li> <li>Require the general contractor to ensure that equipment and trucks used for project construction utilize the best available noise control techniques (e.g., improved mufflers, equipment redesign, use of intake silencers, ducts, engine enclosures and acoustically-attenuating shields or shrouds), wherever feasible.</li> <li>Require the general contractor to locate stationary noise sources (such as compressors) as far from adjacent or nearby sensitive receptors as possible, to muffle such noise sources, and to construct barriers around such sources and/or the construction site, which could reduce construction noise by as much as 5 dBA. To further reduce noise, the contractor shall locate stationary equipment in pit areas or excavated areas, if feasible.</li> <li>Require the general contractor to use impact tools (e.g., jack hammers, pavement breakers, and rock drills) that are hydraulically or electrically powered wherever possible to avoid noise associated with compressed air exhaust from pneumatically powered tools. Where use of pneumatic tools is unavoidable, an exhaust muffler on the compressed air exhaust shall be used, along with external noise jackets on the tools, which could reduce noise levels by as much as 10 dBA.</li> <li>Include noise control requirements in specifications provided to construction contractors. Such requirements could include, but are not limited to, performing all work in a manner that minimizes noise to the extent feasible; use of equipment with effective mufflers; undertaking the most noisy activities during times of least disturbance to surrounding residents and occupants, as feasible; and selecting haul routes that avoid residential buildings to the extent that such ro</li></ul>	Project sponsor of each subsequent project in the Central SoMa Plan Area; construction general contractor.	During construction period.	Planning Department, Department of Building Inspection (as requested and/or on complaint basis), Police Department (on complaint basis).	Considered complete at the completion of construction for each subsequent project.

Motion No
May 10, 2018
Mitigation Monitoring/Reporting Program
Central SoMa Plan
Case No. 2011.1356
Page 33 of 4

#### (TO BE IMPLEMENTED BY PROJECT SPONSOR)

Mitigation Measures	Responsibility for Implementation	Mitigation Schedule	Monitoring/Report Responsibility	Status/Date Completed
feasible.  • Prior to the issuance of each building permit, along with the submission of construction documents, submit to the Planning Department and Department of Building Inspection (DBI) a list of measures that shall be implemented and that shall respond to and track complaints pertaining to construction noise. These measures shall include (1) a procedure and phone numbers for notifying DBI and the Police Department (during regular construction hours and off-hours); (2) a sign posted onsite describing noise complaint procedures and a complaint hotline number that shall be answered at all times during construction; (3) designation of an on-site construction complaint and enforcement manager for the project; and (4) notification of neighboring residents and non-residential building managers within 300 feet of the project construction area at least 30 days in advance of extreme noise generating activities (defined as activities generating anticipated noise levels of 80 dBA or greater without noise controls, which is the standard in the Police Code) about the estimated duration of the activity.				
<ul> <li>M-NO-2b: Noise and Vibration Control Measures During Pile Driving. For individual projects that require pile driving, a set of site-specific noise attenuation measures shall be prepared under the supervision of a qualified acoustical consultant. These attenuation measures shall be included in construction of the project and shall include as many of the following control strategies, and any other effective strategies, as feasible:</li> <li>The project sponsor of a development project in the Plan Area shall require the construction contractor to erect temporary plywood or similar solid noise barriers along the boundaries of the project site to shield potential sensitive receptors and reduce noise levels;</li> <li>The project sponsor of a development project in the Plan Area shall require the construction contractor to implement "quiet" pile-driving technology (such as predrilling of piles, sonic pile drivers, and the use of more than one pile driver to shorten the total pile driving duration), where feasible, with consideration of</li> </ul>	Project sponsor of each subsequent project in the Central SoMa Plan Area and construction general contractor.	Prior to and during the period of pile- driving.	Project sponsor; Planning Department and construction contractor; Department of Building Inspection (as requested and/or on complaint basis).	Considered complete after implementation of noise attenuation measures during pile-driving activities and submittal of final noise monitoring report to Planning Department.

Motion No	
	May 10, 201
Mitigation Monitoring/Repor	ting Progran
Centr	ral SoMa Plai
Case N	o. 2011.1356
	Page 34 of 4

#### (TO BE IMPLEMENTED BY PROJECT SPONSOR)

Mitigation Measures	Responsibility for Implementation	Mitigation Schedule	Monitoring/Report Responsibility	Status/Date Completed
geotechnical and structural requirements and soil conditions (including limiting vibration levels to the FTA's 0.5 inches per second, PPV to minimize architectural damage to adjacent structures);  • The project sponsor of a development project in the Plan Area shall require the construction contractor to monitor the effectiveness of noise attenuation measures by taking noise measurements, at a distance of 100 feet, at least once per day during pile-driving; and  • The project sponsor of a development project in the Plan Area shall require that the construction contractor limit pile driving activity to result in the least disturbance to neighboring uses.				
M-NO-3: Construction-Generated Vibration.  Implement Mitigation Measures M-NO-2b, Noise and Vibration Control Measures during Pile Driving, M-CP-3a, Protect Historical Resources from Adjacent Construction Activities, and M-CP-3b, Construction Monitoring Program for Historical Resources.	S	ee Mitigation Measure	s M-NO-2b, M-CP-3a, and M-C	CP-3b.
F. Air Quality	The second secon			
M-AQ-3: Violation of an Air Quality Standard, Contribute to an Existing or Projected Air Quality Violation, and/or Result in a Cumulatively Considerable Net Increase in Criteria Air Pollutants.  Implement Mitigation Measure M-NO-1a, Transportation Demand Management for Development Projects.	See Mitigation Measure M-NO-1a.			
M-AQ-3a: Education for Residential and Commercial Tenants Concerning Low-VOC Consumer Products. Prior to receipt of any certificate of final occupancy and every five years thereafter, the project sponsor shall develop electronic correspondence to be distributed by email or posted on-site annually to tenants of the project that encourages the purchase of consumer products and paints that are better for the environment and generate less VOC emissions. The correspondence shall encourage	Project sponsor of each subsequent project in the Central SoMa Plan Area; subsequent project owner; Homeowners'	Prior to receipt of final Certificate of Occupancy and every five years thereafter.	Planning Department and Department of Building Inspection (DBI).	Project sponsor to submit written information to Planning Department prior to DBI issuance of Certificate of Occupancy; Sponsor or Owner to

Motion No
May 10, 201
Mitigation Monitoring/Reporting Program
Central SoMa Plan
Case No. 2011.13561
Page 35 of 4

#### (TO BE IMPLEMENTED BY PROJECT SPONSOR)

Mitigation Measures	Responsibility for Implementation	Mitigation Schedule	Monitoring/Report Responsibility	Status/Date Completed
environmentally preferable purchasing and shall include contact information and links to SF Approved.	Association (for condominium projects).			continue submittals at 5- year intervals (ongoing).
<ul> <li>M-AQ-3b: Reduce Operational Emissions. Proposed projects that would exceed the criteria air pollutant thresholds in this EIR shall implement the additional measures, as applicable and feasible, to reduce operational criteria air pollutant emissions. Such measures may include, but are not limited to, the following:</li> <li>For any proposed refrigerated warehouses or large (greater than 20,000 square feet) grocery retailers, provide electrical hook-ups for diesel trucks with Transportation Refrigeration Units at the loading docks.</li> <li>Use low- and super-compliant VOC architectural coatings in maintaining buildings. "Low-VOC" refers to paints that meet the more stringent regulatory limits in South Coast Air Quality Management District Rule 1113; however, many manufacturers have reformulated to levels well below these limits. These are referred to as "Super-Compliant" architectural coatings.</li> <li>Implement Mitigation Measure M-AQ-5a, Best Available Control Technology for Diesel Generators and Fire Pumps.</li> <li>Other measures that are shown to effectively reduce criteria air pollutant emissions onsite or offsite if emissions reductions are realized within the SFBAAB. Measures to reduce emissions onsite are preferable to offsite emissions reductions.</li> </ul>	Project sponsor of each subsequent project in the Central SoMa Plan Area; subsequent project owner, as applicable based on mitigation measure; Homeowners' Association (for condominium projects).	For warehouses and large grocers, prior to issuance of building permit.  Ongoing for maintenance use of architectural coatings.  For generators and fire pumps, see Mitigation Measure M-AQ-5a.  For other measures, schedule to be determined by Planning Department.	Planning Department and Department of Building Inspection.	For warehouses and large grocers, considered complete upon approval of final construction plan set.  Ongoing for maintenance use of architectural coatings.  For generators and fire pumps, see Mitigation Measure M-AQ-5a.  For other measures, schedule to be determined by Planning Department.
M-AQ-4a: Construction Emissions Analysis. Subsequent development projects that do not meet the applicable screening levels or that the Planning Department otherwise determines could exceed one or more significance thresholds for criteria air pollutants shall undergo an analysis of the project's construction emissions. If no significance thresholds are exceeded, no further mitigation is required. If one or more significance thresholds are exceeded, Mitigation Measure M-AQ-4b would be applicable to the project.	Project sponsors of projects in Central SoMa Plan Area that do not meet applicable screening levels; Planning Department	During environmental review.	Planning Department (ERO, Air Quality technical staff).	Considered complete upon approval of analysis by ERO.
M-AQ-4b: Construction Emissions Minimization Plan. If required based on the analysis described in Mitigation Measure M-AQ-4a or as required in Impact AQ-6 the	Project sponsor of applicable projects in	Prior to the start of diesel equipment	Planning Department (ERO, Air Quality	Considered complete upon Planning Department

Motion No
May 10, 2018
Mitigation Monitoring/Reporting Program
Central SoMa Plan
Case No. 2011.13561
Page 36 of 46

#### (TO BE IMPLEMENTED BY PROJECT SPONSOR)

Mitigation Measures	Responsibility for Implementation	Mitigation Schedule	Monitoring/Report Responsibility	Status/Date Completed
project sponsor shall submit a Construction Emissions Minimization Plan (Plan) to the Environmental Review Officer (ERO) for review and approval by an Environmental Planning Air Quality Specialist. The Plan shall be designed to reduce air pollutant emissions to the greatest degree practicable.	Central SoMa Plan Area; Planning Department.	use on site.	technical staff).	review and acceptance of Construction Emissions Minimization Plan.
The Plan shall detail project compliance with the following requirements:				·
All off-road equipment greater than 25 horsepower and operating for more than 20 total hours over the entire duration of construction activities shall meet the following requirements:				
a) Where access to alternative sources of power are available, portable diesel engines shall be prohibited;			`	
b) All off-road equipment shall have:				
<ul> <li>i. Engines that meet or exceed either U.S. Environmental Protection Agency or California Air Resources Board Tier 2 off-road emission standards (or Tier 3 off-road emissions standards if NOx emissions exceed applicable thresholds), and</li> </ul>				
ii. Engines that are retrofitted with an ARB Level 3 Verified Diesel Emissions Control Strategy (VDECS), and				
iii. Engines shall be fueled with renewable diesel (at least 99 percent renewable diesel or R99).				
c) Exceptions:				
i. Exceptions to 1(a) may be granted if the project sponsor has submitted information providing evidence to the satisfaction of the ERO that an alternative source of power is limited or infeasible at the project site and that the requirements of this exception provision apply. Under this circumstance, the sponsor shall submit documentation of compliance with 1(b) for onsite power generation.			·	
ii. Exceptions to 1(b)(ii) may be granted if the project sponsor has submitted information providing evidence to the satisfaction of the ERO that a particular piece of off-road equipment with an ARB Level 3 VDECS (1) is				

Motion No
May 10, 201
Mitigation Monitoring/Reporting Program
Central SoMa Plan
Case No. 2011.13561
Page 37 of 40

#### (TO BE IMPLEMENTED BY PROJECT SPONSOR)

Mitigation Measures			Responsibility for Implementation	Mitigation Schedule	Monitoring/Report Responsibility	Status/Date Completed
due to expecte create a safety compelling erretrofitted with documentation apply. If grant with the requiration iii. If an exception provide the nestep down sch	d operating modes, (3) ins hazard or impaired visibil tergency need to use off-roh an ARB Level 3 VDECS at to the ERO that the requied an exception to 1(b)(ii), rements of 1(c)(iii).	oduce desired emissions re- talling the control device we ity for the operator, or (4) the ad equipment that are not and the sponsor has submit rements of this exception per the project sponsor shall control  (ii), the project sponsor shall desired equipment as provided by  DOWN SCHEDULE*	ould here is a  ted rovision omply all			
Compliance Alternative	Engine Emission Standard	Emissions Control				
1	Tier 2**	ARB Level 2 VDECS				
2	Tier 2	ARB Level 1 VDECS	,			
sponsor would need to a not be able to supply off Compliance Alternative able to supply off-road e Compliance Alternative	e requirements of 1(b) cannot be meet Compliance Alternative 1. 4-road equipment meeting Compliance 4 would need to be met. Should equipment meeting Compliance 3 would need to be met. standards are required if NOx expressions.	Should the project sponsor liance Alternative 1, then the project sponsor not be Alternative 2, then				

Motion No
May 10, 201
Mitigation Monitoring/Reporting Program
Central SoMa Plan
Case No. 2011.1356
Page 38 of 40

#### (TO BE IMPLEMENTED BY PROJECT SPONSOR)

Mitigation Measures	Responsibility for Implementation	Mitigation Schedule	Monitoring/Report Responsibility	Status/Date Completed
2. The project sponsor shall require the idling time for off-road and on-road equipment be limited to no more than two minutes, except as provided in exceptions to the applicable State regulations regarding idling for off-road and on-road equipment. Legible and visible signs shall be posted in multiple languages (English, Spanish, Chinese) in designated queuing areas and at the construction site to remind operators of the two minute idling limit.	,			
The project sponsor shall require that construction operators properly maintain and tune equipment in accordance with manufacturer specifications.				
4. The Plan shall include estimates of the construction timeline by phase with a description of each piece of off-road equipment required for every construction phase. Off-road equipment descriptions and information may include, but is not limited to, equipment type, equipment manufacturer, equipment identification number, engine model year, engine certification (Tier rating), horsepower, engine serial number, and expected fuel usage and hours of operation. For the VDECS installed: technology type, serial number, make, model, manufacturer, ARB verification number level, and installation date and hour meter reading on installation date. For off-road equipment not using renewable diesel, reporting shall indicate the type of alternative fuel being used.		·		
5. The Plan shall be kept on-site and available for review by any persons requesting it and a legible sign shall be posted at the perimeter of the construction site indicating to the public the basic requirements of the Plan and a way to request a copy of the Plan. The project sponsor shall provide copies of Plan as requested.				
6. Reporting. Quarterly reports shall be submitted to the ERO indicating the construction phase and off-road equipment information used during each phase including the information required in Paragraph 4, above. In addition, for off-road equipment not using renewable diesel, reporting shall indicate the type of alternative fuel being used.				
Within six months of the completion of construction activities, the project sponsor shall submit to the ERO a final report summarizing construction activities. The final report shall indicate the start and end dates and duration of each construction				

Motion No
May 10, 201
Mitigation Monitoring/Reporting Program
Central SoMa Plan
Case No. 2011.1356
Page 39 of 4

### (TO BE IMPLEMENTED BY PROJECT SPONSOR)

Mitigation Measures	Responsibility for Implementation	Mitigation Schedule	Monitoring/Report Responsibility	Status/Date Completed
phase. For each phase, the report shall include detailed information required in Paragraph 4. In addition, for off-road equipment not using renewable diesel, reporting shall indicate the type of alternative fuel being used.  7. Certification Statement and On-site Requirements. Prior to the commencement of construction activities, the project sponsor shall certify (1) compliance with the Plan, and (2) all applicable requirements of the Plan have been incorporated into contract specifications.  M-AQ-5: Operational Emissions of Fine Particulate Matter and Toxic Air Contaminants that would Expose Sensitive Receptors to Substantial Pollutant Concentrations  Implement Mitigation Measure M-NO-1a, Transportation Demand Management (TDM) for Development Projects.	See Mitigation Measure M-NO-1a.			
M-AQ-5a: Best Available Control Technology for Diesel Generators and Fire Pumps All diesel generators and fire pumps shall have engines that (1) meet Tier 4 Final or Tier 4 Interim emission standards, or (2) meet Tier 2 emission standards and are equipped with a California Air Resources Board Level 3 Verified Diesel Emissions Control Strategy. All diesel generators and fire pumps shall be fueled with renewable diesel, R99, if commercially available. For each new diesel backup generator or fire pump permit submitted for the project, including any associated generator pads, engine and filter specifications shall be submitted to the San Francisco Planning Department for review and approval prior to issuance of a permit for the generator or fire pump from the San Francisco Department of Building Inspection. Once operational, all diesel backup generators and Verified Diesel Emissions Control Strategy shall be maintained in good working order in perpetuity and any future replacement of the diesel backup generators, fire pumps, and Level 3 Verified Diesel Emissions Control Strategy filters shall be required to be consistent with these emissions specifications. The operator of the facility shall maintain records of the testing schedule for each diesel backup generator and fire pump for the life of that diesel backup generator and fire pump for review to the	Project sponsors of projects in the Central SoMa Plan Area with new diesel generators and/or fire pumps; Planning Department.	For specifications, prior to issuance of building permit for diesel generator or fire pump.  For maintenance, ongoing.	Planning Department (ERO, Air Quality technical staff).	Equipment specifications portion considered complete when equipment specifications approved by ERO.  Maintenance portion is ongoing and records are subject to Planning Department review upon request.

Motion No
May 10, 201
Mitigation Monitoring/Reporting Program
Central SoMa Plan
Case No. 2011.1356
Page 40 of 4

### (TO BE IMPLEMENTED BY PROJECT SPONSOR)

Mitigation Measures	Responsibility for Implementation	Mitigation Schedule	Monitoring/Report Responsibility	Status/Date Completed
Planning Department within three months of requesting such information.				
M-AQ-5b: Siting of Uses that Emit Particulate matter (PM25), Diesel Particulate Matter, or Other Toxic Air Contaminants. To minimize potential exposure of sensitive receptors to diesel particulate matter or substantial levels of toxic air contaminants as part of everyday operations from stationary or area sources (other than the sources listed in M-AQ-5a), the San Francisco Planning Department shall require, during the environmental review process of such projects, but not later than the first project approval action, the preparation of an analysis by a qualified air quality specialist that includes, at a minimum, a site survey to identify residential or other sensitive receptors within 1,000 feet of the project site. For purposes of this measure, sensitive receptors are considered to include housing units; child care centers; schools (high school age and below); and inpatient health care facilities, including nursing or retirement homes and similar establishments. The assessment shall also include an estimate of emissions of toxic air contaminants from the source and shall identify all feasible measures to reduce emissions. These measures shall be incorporated into the project prior to the first approval action.	Project sponsors of projects in the Central SoMa Plan Area with stationary equipment other than diesel generators and fire pumps that emit PM2.5, diesel particulate, or other toxic air contaminants, as determined by the Planning Department.	Prior to first project approval action.	Planning Department (ERO, Air Quality technical staff).	Considered complete upon ERO review and approval of air quality analysis and implementation of any required measures to reduce emissions.
Mitigation Measure M-AQ-5d: Land Use Buffers around Active Loading Docks. Locate sensitive receptors as far away as feasible from truck activity areas including loading docks and delivery areas.	Project sponsor of any project in the Central SoMa Plan Area with sensitive receptors.	Prior to approval of final plan set.	Planning Department and Department of Building Inspection.	Considered complete upon approval of final plan set.
M-AQ-6a: Construction Emissions Minimization Plan. All projects within the Air Pollutant Exposure Zone and newly added Air Pollutant Exposure Zone lots identified in Figure IV.F-2 shall comply with M-AQ-4b, Construction Emissions Minimization Plan.	Project sponsor of applicable projects in the Central SoMa Plan Area identified by the Planning Department.	See Mitigation Measure M-AQ-4b.		
M-AQ-6b: Implement Clean Construction Requirements. Construction of street network changes and open space improvements adjacent to newly added air pollution exposure zone lots identified in Figure IV.F-2 shall comply with the Clean Construction requirements for projects located within the APEZ.	Planning Department, San Francisco Public Works, for sites in the Central SoMa Plan Area	During construction of each applicable street network and	Planning Department	Considered complete at the end of construction for each applicable street network and open space

Motion No
May 10, 2018
Mitigation Monitoring/Reporting Program
Central SoMa Plan
Case No. 2011.1356E
Page 41 of 46

### (TO BE IMPLEMENTED BY PROJECT SPONSOR)

Mitigation Measures	Responsibility for Implementation	Mitigation Schedule	Monitoring/Report Responsibility	Status/Date Completed
	identified by the Planning Department.	open space improvement project.		improvement project.
G. Wind				
*M-WI-1: Wind Hazard Criterion for the Plan Area. In portions of the Central SoMa Plan area outside the C-3 Use Districts, projects proposed at a roof height greater than 85 feet shall be evaluated by a qualified wind expert as to their potential to result in a new wind hazard exceedance or aggravate an existing pedestrian-level wind hazard exceedance (defined as the one-hour wind hazard criterion of 26 miles per hour equivalent wind speed). If the qualified expert determines that wind-tunnel testing is required due to the potential for a new or worsened wind hazard exceedance, the project shall adhere to the following standards for reduction of ground-level wind speeds in areas of substantial pedestrian use:  New buildings and additions to existing buildings shall be shaped (e.g., include setbacks, or other building design techniques), or other wind baffling measures shall be implemented, so that the development would result in the following with respect to the one-hour wind hazard criterion of 26 miles per hour equivalent wind speed:  No increase, compared to existing conditions, in the overall number of hours during which the wind hazard criterion is exceedances and elimination of existing exceedances, as long as there is no net increase in the number of exceedance locations proximate to the project site; OR  Any increase in the overall number of hours during which the wind hazard criterion is exceeded shall be evaluated in the context of the overall wind effects of anticipated development that is in accordance with the Plan. Such an evaluation shall be undertaken if the project contribution to the wind hazard exceedance at one or more locations relatively distant from the individual project	Project sponsors of projects in the Central SoMa Plan Area in excess of 85 feet in rooftop height.	During the environmental review process for subsequent development projects.	Planning Department	Considered complete upon approval of final construction plan set.

18
n
ar
śΕ
46

### (TO BE IMPLEMENTED BY PROJECT SPONSOR)

Mitigation Measures	Responsibility for Implementation	Mitigation Schedule	Monitoring/Report Responsibility	Status/Date Completed			
site is minimal and if anticipated future Plan area development would substantively affect the wind conditions at those locations. The project and foreseeable development shall ensure that there is no increase in the overall number of hours during which the wind hazard criterion is exceeded.  o New buildings and additions to existing buildings that cannot meet the one-hour wind hazard criterion of 26 miles per hour equivalent wind speed performance standard of this measure based on the above analyses, shall minimize to the degree feasible the overall number of hours during which the wind hazard criterion is exceeded.							
H. Shadow							
No mitigation measures identified to be implemented by the Project Sponsor.							
I. Hydrology (Sea Level Rise and Combined Sewer System)							
No mitigation measures identified to be implemented by the Project Sponsor.							
Biological Resources (from Initial Study)							
M-BI-1: Pre-Construction Bat Surveys: Conditions of approval for building permits issued for construction within the Plan Area shall include a requirement for preconstruction special-status bat surveys when trees with a diameter at breast height equal to or greater than 6 inches are to be removed or vacant buildings that have been vacant for six months or longer are to be demolished. If active day or night roosts are found, a qualified biologist (i.e., a biologist holding a CDFW collection permit and a Memorandum of Understanding with the CDFW allowing the biologist to handle and collect bats) shall take actions to make such roosts unsuitable habitat prior to tree removal or building demolition. A no disturbance buffer shall be created around active bat roosts being used for maternity or hibernation purposes at a distance to be determined in consultation with CDFW. Bat roosts initiated during construction are presumed to be unaffected, and no buffer would necessary.	Project sponsor of subsequent development projects in Central SoMa Plan Area with large trees to be removed and/or vacant buildings to be demolished; and qualified biologist, CDFW.	Prior to issuance of demolition or building permits when trees would be removed or buildings demolished as part of an individual project.	Planning Department; CDFW if applicable	Considered complete upon issuance of demolition or building permits.			

Motion No
May 10, 201
Mitigation Monitoring/Reporting Program
Central SoMa Pla
Case No. 2011.1356
Page 43 of 4

### (TO BE IMPLEMENTED BY PROJECT SPONSOR)

Mitigation Measures	Responsibility for Implementation	Mitigation Schedule	Monitoring/Report Responsibility	Status/Date Completed
Hazardous Materials (from Initial Study)				
M-HZ-3: Hazardous Building Materials Abatement. The project sponsor of any development project in the Plan Area shall ensure that any building planned for demolition or renovation is surveyed for hazardous building materials including, electrical equipment containing polychlorinated biphenyl (PCBs), fluorescent light ballasts containing PCBs or bis(2-ethylhexyl) phthalate (DEHP), and fluorescent light tubes containing mercury vapors. These materials shall be removed and properly disposed of prior to the start of demolition or renovation. Light ballasts that are proposed to be removed during renovation shall be evaluated for the presence of PCBs and in the case where the presence of PCBs in the light ballast cannot be verified, they shall be assumed to contain PCBs, and handled and disposed of as such, according to applicable laws and regulations. Any other hazardous building materials identified either before or during demolition or renovation shall be abated according to federal, State, and local laws and regulations.	Project sponsor of subsequent development projects in Central SoMa Plan Area with buildings to be demolished.	Prior to issuance of demolition permit.	Planning Department	Considered complete upon ERO review and acceptance of hazardous materials building survey report and remediation plan.

Motion No
May 10, 201
Mitigation Monitoring/Reporting Program
Central SoMa Plan
Case No. 2011.1356
Page 44 of 4

### TABLE C: PROPOSED IMPROVEMENT MEASURES ADOPTED AS CONDITIONS OF APPROVAL

### (TO BE IMPLEMENTED BY CITY AND COUNTY OF SAN FRANCISCO)

This table identifies Plan-level improvement measures to be implemented by the City and County of San Francisco. Subsequent development projects, street network changes, and open space improvements within the Central SoMa Plan area would be required to comply with the applicable improvement measure listed in Table D.

Improvement Measures	Responsibility for Implementation	Mitigation Schedule	Monitoring/Report Responsibility	Status/Date Completed
D. Transportation and Circulation				
Improvement Measure I-TR-5a: Protected Bicycle Lane Public Education Campaign. To further reduce potential conflicts between bicyclists and pedestrians, transit and other vehicles, the SFMTA could develop and implement a protected bicycle lane public education campaign to develop safety awareness by providing information to the public through outreach channels such as media campaigns, brochures, and websites. This campaign would be in addition to the existing SFMTA bicycle safety outreach, specifically geared to Central SoMa and protected bicycle lanes. Elements of the education campaign could include:  Clarifying rules of the road for protected bicycle lanes.  Improving pedestrian awareness about where to wait and how to cross the protected bike lane (i.e., on the sidewalk or buffer zone, rather than in the separate lane or adjacent to parked vehicles).  Ensuring that the San Francisco Police Department officers are initially and repeatedly educated on traffic law as it applies to bicyclists and motorists.  Providing safety compliance education for bicyclists coupled with increased enforcement for violations by bicyclists.  The public education campaign could include a webpage, as well as instruction videos	SFMTA	Prior to Planning Department approval of 20 percent of the Central SoMa Plan development, as estimated in the EIR.	SFMTA and Planning Department.	Considered complete with the implementation of cycle track public education campaign.
The public education campaign could include a webpage, as well as instruction videos with information for cyclists, motorists, and pedestrians. The public education should be coordinated, to the extent possible, with community organizations including South of Market Community Action Network (SOMCAN), San Francisco Bicycle Coalition (SFBC), and neighborhood business groups.			-	
Improvement Measure I-TR-5b: Protected Bicycle Lane Post-Implementation Surveys. Following implementation of the protected bicycle lanes on Howard, Folsom, Brannan, Third and Fourth Streets, the SFMTA could conduct motorist, pedestrian, bicycle, and business surveys to understand how the protected bicycle lanes are performing, and to make adjustments to the design and supplemental public education campaign. In addition to the user surveys, the post-implementation assessment could include before/after photos, bicyclist ridership and traffic volume counts, video analysis of behavior of bicyclists, pedestrians, and drivers, assessment of vehicle queuing, and compliance with new signs/signals. The information would be used as input for subsequent design and implementation of protected bicycle lanes on other streets in San Francisco, as well as documenting the effectiveness of the	SFMTA	Within one year of installation of one or more cycle tracks specified in the mitigation measure.	SFMTA and Planning Department.	Considered complete with the implementation of Cycle Track Surveys.

Motion No	)
	May 10, 201
Mitigation Monitoring/Rep	orting Program
Cer	ntral SoMa Pla
Case	No. 2011.1356
	Page 45 of 4

### TABLE C: PROPOSED IMPROVEMENT MEASURES ADOPTED AS CONDITIONS OF APPROVAL

### (TO BE IMPLEMENTED BY CITY AND COUNTY OF SAN FRANCISCO)

This table identifies Plan-level improvement measures to be implemented by the City and County of San Francisco. Subsequent development projects, street network changes, and open space improvements within the Central SoMa Plan area would be required to comply with the applicable improvement measure listed in Table D.

Improvement Measures	Responsibility for Implementation	Mitigation Schedule	Monitoring/Report Responsibility	Status/Date Completed
protected bicycle lane.				

Motion No
May 10, 2018
Mitigation Monitoring/Reporting Program
Central SoMa Plan
Case No. 2011.1356E
Page 46 of 46

# TABLE D: PROPOSED IMPROVEMENT MEASURES TO BE IMPLEMENTED AS PART OF SUBSEQUENT PROJECTS WITHIN THE PLAN AREA, AS DETERMINED TO BE APPLICABLE DURING SUBSEQUENT PROJECT REVIEW.

### (TO BE IMPLEMENTED BY PROJECT SPONSOR)

This table identifies improvement measures applicable to subsequent development projects. During subsequent project review, the Planning Department would determine the applicability of the improvement measure and prepare a project-specific Mitigation and Monitoring Reporting Program to be adopted with each subsequent project.

Improvement Measures	Responsibility for Implementation	Mitigation Schedule	Monitoring/Report Responsibility	Status/Date Completed
Biological Resources (from Initial Study)	erromatic de disconeración país Los destados de disconeración			
<ul> <li>I-BI-2: Night Lighting Minimization. In compliance with the voluntary San Francisco Lights Out Program, the Planning Department could encourage buildings developed pursuant to the draft Plan to implement bird-safe building operations to prevent and minimize bird strike impacts, including but not limited to the following measures:</li> <li>Reduce building lighting from exterior sources by: <ul> <li>Minimizing the amount and visual impact of perimeter lighting and façade uplighting and avoid up-lighting of rooftop antennae and other tall equipment, as well as of any decorative features;</li> <li>Installing motion-sensor lighting;</li> <li>Utilizing minimum wattage fixtures to achieve required lighting levels.</li> </ul> </li> <li>Reduce building lighting from interior sources by: <ul> <li>Dimming lights in lobbies, perimeter circulation areas, and atria;</li> <li>Turning off all unnecessary lighting by 11:00 p.m. through sunrise, especially during peak migration periods (mid-March to early June and late August through late October);</li> <li>Utilizing automatic controls (motion sensors, photo-sensors, etc.) to shut off lights in the evening when no one is present;</li> <li>Encouraging the use of localized task lighting to reduce the need for more extensive overhead lighting;</li> <li>Scheduling nightly maintenance to conclude by 11:00 p.m.;</li> <li>Educating building users about the dangers of night lighting to birds.</li> </ul> </li> </ul>	Planning Department, working with project sponsors of each subsequent development project in the Central SoMa Plan Area.	Prior to issuance of building permit, and during project operation.	Planning Department	Considered complete upon approval of building plans by Planning Department.  Planning Department may engage in follow-up discussions with project sponsors, as applicable.



# Planning Commission Resolution No. 20184

**HEARING DATE MAY 10, 2018** 

1650 Mission St. Suite 400 San Francisco, CA 94103-2479

Reception: 415.558.6378

+ax: 415.558.6409

Planning Information: 415.558.6377

Project Name:

Central SoMa Plan - General Plan Amendments

Record No.:

2011.1356EMTZU

Staff Contact:

Steve Wertheim, Principal Planner, Citywide Planning

(415) 558-6612; steve.wertheim@sfgov.org

RESOLUTION ADOPTING AMENDMENTS TO THE SAN FRANCISCO GENERAL PLAN TO ADD THE CENTRAL SOUTH OF MARKET AREA PLAN, AND MAKING FINDINGS OF PUBLIC NECESSITY, CONVENIENCE, AND WELFARE, FINDINGS OF CONSISTENCY WITH THE GENERAL PLAN AND PLANNING CODE SECTION 101.1, AND FINDINGS UNDER THE CALIFORNIA ENVIRONMENTAL QUALITY ACT.

WHEREAS, Section 4.105 of the Charter of the City and County of San Francisco mandates that the Planning Commission ("Commission") shall periodically recommend to the Board of Supervisors for approval or rejection proposed amendments to the General Plan in response to changing physical, social, economic, environmental, or legislative conditions.

WHEREAS, the Commission, at a duly noticed public hearing on March 1, 2018 and in accordance with Planning Code Section 340(c), initiated the General Plan Amendments for the Central South of Market Area Plan ("Central SoMa Plan") by Planning Commission Resolution No. 20119.

WHEREAS, this Resolution adopting and recommending that the Board of Supervisors approve the General Plan Amendments is a companion to other legislative approvals relating to the Central SoMa Plan, including recommendations that the Board of Supervisors approve Planning Code, Administrative Code, and Zoning Map Amendments.

WHEREAS, the desire for a Central SoMa Plan began during the Eastern Neighborhoods planning process. In 2008 the City adopted the Eastern Neighborhoods Plan, including new land use controls and proposed community improvements for the eastern part of the South of Market neighborhood (SoMa), as well as the Central Waterfront, Mission, and Showplace Square/Potrero Hill neighborhoods. At that time, the City determined that the development potential of the industrially zoned part of East SoMa, coupled with the improved transit to be provided by the Central Subway, necessitated a subsequent, focused planning process that took into account the city's growth needs and City and regional environmental goals. The Central SoMa Plan is the result of that subsequent process.

WHEREAS, the Western SoMa Area Plan, adopted in 2013, also explicitly recognized the need to increase development capacity near transit in Objective 1.5, which states that the City should "Support continued evaluation of land uses near major transit infrastructure in recognition of citywide and regional sustainable growth needs." The explanatory text in Objective 1.5 concludes that "The City must continue evaluating how it can best meet citywide and regional objectives to direct growth to transit-oriented locations and whether current controls are meeting identified needs." The Objective's implementing Policy 1.5.1 states that the City should "Continue to explore and re-examine land use controls east of 6th Street, including as part of any future evaluation along the 4th Street corridor." The Central SoMa Plan is intended to fulfill the Western SoMa Plan's Objective 1.5 and Policy 1.5.1.

WHEREAS, the process of creating the Central SoMa Plan began in 2011. Since that time, the Planning Department released a draft Plan and commenced environmental review as required by the California Environmental Quality Act ("CEQA") in April 2013, released an Initial Study in February of 2014, released a revised Draft Plan and Implementation Strategy in August 2016, released the Draft Environmental Impact Report in December 2016, and released Responses to Comments on the Draft Environmental Impact Report in March 2018.

WHEREAS, throughout the process, the Central SoMa Plan has been developed based on robust public input, including ten public open houses; fourteen public hearings at the Planning Commission; two public hearings at the Board of Supervisor's Land Use & Transportation Committee; additional hearings at the Historic Preservation Commission, Arts Commission, and Youth Commission; a "technical advisory committee" consisting of multiple City and regional agencies; a "storefront charrette" (during which the Planning Department set up shop in a retail space in the neighborhood to solicit community input on the formulation of the plan); two walking tours, led by community members; two community surveys; an online discussion board; meetings with over 30 neighborhoods groups and other community stakeholders; and thousands of individual meetings, phone calls, and emails with stakeholders.

WHEREAS, the Central SoMa Plan Area runs from 2nd Street to 6th Street, Market Street to Townsend Street, exclusive of those areas that are part of the Downtown Plan that comprise much of the area north of Folsom Street. The vision of the Central SoMa Plan is to create a sustainable neighborhood by 2040, where the needs of the present are met without compromising the ability of future generations to meet their own needs. The Central SoMa Plan seeks to achieve sustainability in each of its aspects – social, economic, and environmental. The Plan's philosophy is to keep what is already successful about the neighborhood, and improve what is not. Utilizing the Plan's philosophy to achieve the Plan's vision will require implementing the following three strategies:

- Accommodate growth;
- Provide public benefits; and
- Respect and enhance neighborhood character.

WHEREAS, implementing the Central SoMa Plan's strategies will require addressing all the facets of a sustainable neighborhood. To do so, the Plan seeks to achieve eight Goals:

- 1. Accommodate a Substantial Amount of Jobs and Housing
- 2. Maintain the Diversity of Residents
- 3. Facilitate an Economically Diversified and Lively Jobs Center
- 4. Provide Safe and Convenient Transportation that Prioritizes Walking, Bicycling, and Transit
- 5. Offer an Abundance of Parks and Recreational Opportunities
- 6. Create an Environmentally Sustainable and Resilient Neighborhood
- 7. Preserve and Celebrate the Neighborhood's Cultural Heritage
- 8. Ensure that New Buildings Enhance the Character of the Neighborhood and the City

WHEREAS, these core policies and supporting discussion have been incorporated into the Central SoMa Plan, which is proposed to be added as an Area Plan in the General Plan. The General Plan Amendments, together with proposed Planning Code, Administrative Code, and Zoning Map Amendments and an Implementation Document, provide a comprehensive set of policies and implementation programming to realize the vision of the Plan. The Implementation Document describes how the Plan's policies will be implemented, outlines public improvements, funding mechanisms, and interagency coordination that the City must pursue to implement the Plan, and provides controls for key development sites and key streets and design guidance for new development.

WHEREAS, policies envisioned for the Central SoMa Plan are consistent with the existing General Plan. However, a number of conforming amendments to the General Plan are required to further achieve and clarify the vision and goals of the Central SoMa Plan, to reflect its concepts throughout the General Plan, and to generally update the General Plan to reflect changed physical, social, and economic conditions in this area.

WHEREAS, a draft ordinance, substantially in the form attached hereto as Exhibit II.3, and approved as to form by the City Attorney's office, would add the Central SoMa Area Plan to the General Plan and make a number of conforming amendments to various elements of the General Plan, including the East SoMa Area Plan, Western SoMa Area Plan, Commerce and Industry Element, Housing Element, and Urban Design Element. The Central SoMa Plan is attached hereto as Exhibit II.4. An updated map of the Eastern Neighborhoods Planning Areas is attached hereto as Exhibit II.5. A memo summarizing proposals to amend the Central SoMa Plan since consideration by the Planning Commission on March 1, 2018 is attached hereto as Exhibit II.6.

WHEREAS, on May 10, 2018, after a duly noticed public hearing, the Commission reviewed and considered the Final Environmental Impact Report for the Central SoMa Plan ("FEIR") and found the FEIR to be adequate, accurate, and objective, thus reflecting the independent analysis and judgment of the Department and the Commission, and that the summary of comments and responses contained no significant revisions to the Draft EIR, and by Motion No. 20182 certified the FEIR for the Central SoMa Plan as accurate, complete, and in compliance with CEQA, the CEQA Guidelines, and Chapter 31 of the San Francisco Administrative Code.

WHEREAS, on May 10, 2018, by Resolution No. 20183, the Commission approved CEQA Findings, including a statement of overriding considerations, and adoption of a Mitigation

Monitoring and Reporting Program ("MMRP"), under Case No. 2011. 1356E, for approval of the Central SoMa Plan.

WHEREAS, on May 10, 2018, the Commission conducted a duly noticed public hearing at a regularly scheduled meeting on General Plan Amendments.

WHEREAS, Planning Department staff recommends adoption of this Resolution adopting the General Plan Amendments.

NOW, THEREFORE, BE IT RESOLVED, that pursuant to Planning Code Section 340(d), the Commission finds from the facts presented that the public necessity, convenience, and general welfare require the proposed General Plan Amendments for the following reasons:

- 1. The General Plan Amendments would add the Central SoMa Plan, which will accommodate development capacity for up to 33,000 jobs and 8,300 housing units by removing much of the Plan Area's industrially-protective zoning and increasing height limits on many of the Plan Area's parcels.
- 2. The General Plan Amendments would add the Central SoMa Plan, which will maintain the diversity of residents by requiring that more than 33% of new housing units are affordable to low- and moderate-income households, and by requiring that these new units be built in SoMa.
- 3. The General Plan Amendments would add the Central SoMa Plan, which will facilitate an economically diversified and lively jobs center by requiring most large sites to be jobsoriented, by requiring production, distribution, and repair uses in many projects, and by allowing retail, hotels, and entertainment uses in much of the Plan Area.
- 4. The General Plan Amendments would add the Central SoMa Plan, which will provide safe and convenient transportation by funding capital projects that will improve conditions for people walking, bicycling, and taking transit.
- 5. The General Plan Amendments would add the Central SoMa Plan, which will offer parks and recreational opportunities by funding the construction and improvement of parks and recreation centers in the area and requiring large, non-residential projects to provide publicly-accessible open space.
- 6. The General Plan Amendments would add the Central SoMa Plan, which will create an environmentally sustainable and resilient neighborhood by requiring green roofs and use of non-greenhouse gas emitting energy sources. A proposal to include a Mello-Roos Community Facilities District (CFD) in the Central SoMa Plan is also under consideration. This CFD would provide funding for environmental sustainability and resilience strategies to improve air quality, provide biodiversity, and help manage stormwater. The CFD would also help to create an environmentally sustainable and resilient neighborhood.

- 7. The General Plan Amendments would add the Central SoMa Plan, which will preserve and celebrate the neighborhood's cultural heritage by helping to fund the rehabilitation and maintenance of historic buildings. The CFD under consideration in the Central SoMa Plan would provide funding to help preserve the Old Mint for cultural and social programming for the neighborhood's existing residents and organizations. The CFD would also help to preserve and celebrate the neighborhood's cultural heritage.
- 8. The General Plan Amendments would add the Central SoMa Plan, which will ensure that new buildings enhance the character of the neighborhood and the City by implementing design controls that would generally help protect the neighborhood's mid-rise character and street fabric, create a strong street wall, and facilitate innovative yet contextual architecture.

AND BE IT FURTHER RESOLVED, that the Commission finds the General Plan Amendments, on balance, consistent with the General Plan as proposed for amendment and with the eight priority policies of Planning Code Section 101.1(b), as follows (note, staff comments are in *italics*):

 That existing neighborhood-serving retail uses be preserved and enhanced and future opportunities for resident employment in or ownership of such businesses enhanced.

The Plan will have positive effects on neighborhood-serving retail uses. The Plan will provide a large market for existing and new businesses by supporting the creation of new office space, hotel uses, and housing units in a high-density environment. The Plan will support pedestrian traffic by facilitating improvements to walking conditions by widening sidewalks, increasing and improving crossings, and limiting curb cuts. The Plan will require ground floor commercial uses on many of the Plan Area's major streets, and will prohibit competing non-neighborhood serving uses, such as office, from the ground floor. The Plan will increase opportunity for neighborhood-serving retail in retail space by limiting formula retail uses and requiring "micro-retail" uses of 1,000 square feet or less in large new developments.

2. That existing housing and neighborhood character be conserved and protected in order to preserve the cultural and economic diversity of our neighborhoods.

The Plan will not affect existing City regulations and programs to protect existing housing, including the City's substantial existing restrictions on evictions and demolitions. Additionally, the Plan will ensure that at least 33% of all new housing developed in the Central SoMa Plan area is affordable to low- and moderate-income households, thereby helping to maintain the area's economic diversity. The Plan will further protect the neighborhood's economic diversity by reinforcing the area's existing mixed land use pattern. The Plan will facilitate the development of a mix of residential and non-residential buildings whose ground floors will consist of a mix of retail, community services, and production, distribution, and repair uses. The CFD under consideration for inclusion in the Central SoMa Plan would provide funding for cultural programming and the creation and rehabilitation of important cultural facilities, such as Yerba Buena Gardens, which will help protect the cultural diversity of the neighborhood.

The Plan will protect neighborhood character by imposing physical development standards, such as the creation of height and bulk limits that maintain a largely mid-rise neighborhood. Under the Plan, the perceived height of most buildings will be the same as the width of the street, and a limited number of towers will be permitted in appropriate locations at important intersection nodes, such as adjacent to Downtown/Rincon Hill and near the Caltrain Station. The Plan will also direct development away from existing historic districts in the southeastern part of the Plan Area (e.g., South Park and the South End Historic District) and the established residential neighborhood in the northwestern part of the Plan Area. The Plan will also protect neighborhood character by preserving historic buildings and restricting consolidation of small lots on "fine-grained blocks" containing character-enhancing buildings.

3. That the City's supply of affordable housing be preserved and enhanced.

The Plan will ensure that over 33% of new or rehabilitated housing built in the Plan Area would be affordable to low- and moderate-income households by directing nearly \$1 billion in public benefits towards this need, including \$400 million in direct funding to the Mayor's Office of Housing and Community Development. This will result in construction of more than 2,500 affordable housing units within SoMa. Up to 10% of the fee revenue collected from in-lieu and Jobs-Housing Linkage fees may be spent on acquisition and rehabilitation of existing affordable housing.

4. That commuter traffic not impede MUNI transit service or overburden our streets or neighborhood parking.

On balance, the Plan will not result in commuter traffic impeding Muni transit service or overburdening the streets or neighborhood parking. Given the expected density of jobs, commuter traffic is expected to increase in the Plan Area. However, the Plan Area is served by a wealth of local and regional transit, including BART, Caltrain, and Muni Metro (including the new Central Subway). The City expects to allocate as much as \$500 million to transit improvements to support the area. The City will allocate approximately two-thirds of this funding to Muni. If adopted, the CFD under consideration for inclusion in the Central SoMa Plan would provide approximately one-third of this funding to enhance regional transit systems and support extensive improvements to pedestrian and bicycle infrastructure. The Plan is designed to shift the way people travel away from use of private vehicles to more sustainable modes of transportation.

In addition to supporting the development of public transit, the Plan substantially decreases the amount of parking required for both residential and office uses, which will discourage commuter traffic, in conjunction with the City's existing Transportation Demand Management requirements.

The Plan will also support growth in one of the most transit-oriented locations in the region, thereby accommodating growth in a place where people can take transit in lieu of driving. If this growth is not accommodated in Central SoMa, it will occur in areas of the region that are not as well served by transit systems. This would increase citywide and regional auto traffic, congestion, and related impacts on safety, public health, and environmental quality.

5. That a diverse economic base be maintained by protecting our industrial and service sectors from displacement due to commercial office development, and that future opportunities for resident employment and ownership in these sectors be enhanced.

The Plan will protect the industrial or service sectors. The Plan includes a "no net loss" policy for production, distribution, and repair (PDR) uses in those areas where the industrially protective zoning is being removed. The Plan requires that large office projects provide new PDR space, either on-site, off-site, or by preservation of existing spaces otherwise at risk of displacement. The Plan also includes incentives for new developments to provide PDR space at below-market rents, thereby serving a wider range of businesses and employees.

6. That the City achieves the greatest possible preparedness to protect against injury and loss of life in an earthquake.

The Plan will improve preparedness to protect against injury and loss of life in an earthquake. The Plan will facilitate a substantial amount of new construction that will comply with all current Building Code, Fire Code, and other applicable safety standards. The Plan will also facilitate the sale of Transferable Development Rights from historic buildings, which will generate funding that may be used to upgrade the structural resiliency of those buildings.

7. That landmarks and historic buildings be preserved.

The Plan will support preservation of over sixty structures not currently protected by local ordinance through designation under Articles 10 and 11 of the Planning Code. The buildings proposed for protection under the Central SoMa Plan are the best representation of the architectural, historical, and cultural contributions of the people of Central SoMa, today and of generations past. Recognition and preservation of these properties supports the distinct vibrancy and economy of Central SoMa's built environment and its residents. The Plan will provide access to process- and financial-based incentives for designated properties to help maintain the historic character of the Plan Area. Local designation will require the Historic Preservation Commission and other decision-making entities to review changes that affect the historic character of these buildings and ensure that only appropriate, compatible alterations are made. The CFD under consideration for inclusion in the Central SoMa Plan would provide funding for rehabilitation of the Old Mint.

8. That our parks and open space and their access to sunlight and vistas be protected from development.

On balance, the Plan would not negatively affect the area's existing parks and open space or their access to sunlight. The Plan imposes height limits to direct the construction of the highest new buildings away from the existing parks in and around the Plan Area, including Yerba Buena Gardens, South Park, Gene Friend Recreation Center, and Victoria Manalo Draves Park. Any new shadow will be limited and would not substantially affect the use and enjoyment of parks and open spaces in the Plan Area. Because the area is flat, there are no long-range City vistas from the

area's parks and open spaces, and the Plan will not adversely affect public views. The Plan would require large, non-residential projects to provide publicly-accessible open space, and will result in a net increase of public open space and recreational facilities in an area of the city substantially lacking such amenities. The CFD under consideration for inclusion in the Central SoMa Plan would provide an estimated \$25 million towards the creation and enhancement of open space and recreational facilities.

AND BE IT FURTHER RESOLVED, that the Commission finds that the General Plan Amendments, including the Central SoMa Plan and associated approvals, are in general conformity with the General Plan as it is proposed to be amended. The General Plan Amendments, including the new Central SoMa Plan and proposed amendments to applicable zoning controls, will articulate and implement many of the Goals, Objectives, and Policies described in the General Plan, including the Air Quality, Commerce and Industry, Environmental Protection, Housing, Recreation and Open Space, Transportation, and Urban Design Elements. The General Plan Amendments are consistent with the following Objectives and Policies of the General Plan, as it is proposed to be amended, as follows (note, staff comments are in *italics*):

### **AIR QUALITY ELEMENT**

- Objective 3: Decrease the air quality impacts of development by coordination of land use and transportation decisions.
  - Policy 3.1: Take advantage of the high density development in San Francisco to improve the transit infrastructure and also encourage high density and compact development where an extensive transportation infrastructure exists.
  - Policy 3.2: Encourage mixed land use development near transit lines and provide retail and other types of service oriented uses within walking distance to minimize automobile dependent development.
  - Policy 3.4: Continue past efforts and existing policies to promote new residential development in and close to the downtown area and other centers of employment, to reduce the number of auto commute trips to the city and to improve the housing/job balance within the city.
  - Policy 3.6: Link land use decision making policies to the availability of transit and consider the impacts of these policies on the local and regional transportation system.

The Plan supports this Objective and these Policies by directing substantial growth to an area with some of the region's best transit, including BART, Caltrain, and Muni Metro (including the new Central Subway).

### **COMMERCE AND INDUSTRY ELEMENT**

 Objective 1: Manage economic growth and change to ensure enhancement of the total city living and working environment. o Policy 1.3: Locate commercial and industrial activities according to a generalized commercial and industrial land use plan.

The Plan supports this Objective and Policy by continuing to locate commercial and industrial activity in an area of the City where such activities have historically occurred and been permitted by zoning controls, in an area that is accessible by many modes of transportation from throughout the City and region.

- Objective 2: Maintain and enhance a sound and diverse economic base and fiscal structure for the City.
  - o Policy 2.1: Seek to retain existing commercial and industrial activity and to attract new such activity to the city.
  - o Policy 2.3: Maintain a favorable social and cultural climate in the city in order to enhance its attractiveness as a firm location.

The Plan supports this Objective and these Policies by enabling the growth of commercial activity, the preservation of industrial activity, and a range of other economic activities, all in a socially and culturally diverse and attractive area.

### **ENVIRONMENTAL PROTECTION ELEMENT**

- Objective 12: Establish the City and County of San Francisco as a model for energy management.
  - o Policy 12.1: Incorporate energy management practices into building, facility, and fleet maintenance and operations.
- Objective 15: Increase the energy efficiency of transportation and encourage land use patterns and methods of transportation which use less energy.
  - o Policy 15.1: Increase the use of transportation alternatives to the automobile.
  - Policy 15.3: Encourage an urban design pattern that will minimize travel requirements among working, shopping, recreation, school and childcare areas.
- Objective 16: Promote the use of renewable energy sources.
  - o Policy 16.1: Develop land use policies that will encourage the use of renewable energy sources.

The Plan supports these Objectives and Policies by facilitating the efficient and intelligent use of energy for both of buildings and transportation. For buildings, the Plan requires that 100% of their electricity comes from renewable sources, and increases the number of buildings that are required to utilize solar power. For transportation, the Plan locates new development in an area where a high percentage of trips will be taken by energy efficient modes of transportation, including walking, bicycling, and transit.

### **HOUSING ELEMENT**

 Objective 1: Identify and make available for development adequate sites to meet the City's housing needs, especially permanently affordable housing.

- o Policy 1.1: Plan for the full range of housing needs in the City and County of San Francisco, especially affordable housing.
- o Policy 1.2 Focus housing growth and infrastructure-necessary to support growth according to community plans.
- o Policy 1.3: Work proactively to identify and secure opportunity sites for permanently affordable housing.
- o Policy 1.4: Ensure community based planning processes are used to generate changes to land use controls.
- Policy 1.8: Promote mixed use development, and include housing, particularly permanently affordable housing, in new commercial, institutional or other single use development projects.
- Policy 1.10: Support new housing projects, especially affordable housing, where households can easily rely on public transportation, walking and bicycling for the majority of daily trips.

The Plan supports this Objective and these Policies by substantially increasing the amount of housing potential through a community based planning process, ensuring that over 33% of new units created pursuant to the Plan are affordable to low- and moderate-income households, and doing so in a location where new residents can rely on public transportation, walking, and bicycling for the majority of daily trips. Additionally, the Plan includes multiple strategies to secure permanently affordable housing sites, including as part of new large commercial developments.

- Objective 2: Retain existing housing units, and promote safety and maintenance standards, without jeopardizing affordability.
  - Policy 2.1: Discourage the demolition of sound existing housing, unless the demolition results in a net increase in affordable housing.
- Objective 3: Protect the affordability of the existing housing stock, especially rental units.
  - Policy 3.2: Promote voluntary housing acquisition and rehabilitation to protect affordability for existing occupants.
- Objective 7: Secure funding and resources for permanently affordable housing, including innovative programs that are not solely reliant on traditional mechanisms or capital.
  - Policy 7.4: Facilitate affordable housing development through land subsidy programs, such as land trusts and land dedication.
  - o Policy 7.6: Acquire and rehabilitate existing housing to maximize effective use of affordable housing resources.

The Plan supports these Objectives and Policies by maintaining existing prohibitions and limitations on housing demolition, facilitating and funding acquisition and rehabilitation of existing housing to create permanently affordable housing, and facilitating land dedication for affordable housing.

• Objective 10: Ensure a streamlined, yet thorough, and transparent decision-making process.

- Policy 10.1: Create certainty in the development entitlement process, by providing clear community parameters for development and consistent application of these regulations.
- Policy 10.2: Implement planning process improvements to both reduce undue project delays and provide clear information to support community review.
- Policy 10.3: Use best practices to reduce excessive time or redundancy in local application of CEQA.

The Plan supports this Objective and these Policies by creating clear controls for housing, by limiting discretionary actions and streamlining the approval process for typical code-conforming projects, removing some requirements for Conditional Use permits, and enabling projects to utilize Community Plan Evaluations under CEQA.

- Objective 11: Support and respect the diverse and distinct character of San Francisco's neighborhoods.
  - Policy 11.1: Promote the construction and rehabilitation of well-designed housing that emphasizes beauty, flexibility, and innovative design, and respects existing neighborhood character.
  - o Policy 11.7: Respect San Francisco's historic fabric, by preserving landmark buildings and ensuring consistency with historic districts.

The Plan supports this Objective and these Policies by including design requirements and guidelines for new development, as well as protections for both historic buildings and districts. The Plan also restricts consolidation of small lots in "fine-grained" areas containing characterenhancing buildings.

- Objective 12: Balance housing growth with adequate infrastructure that serves the City's growing population.
  - o Policy 12.1: Encourage new housing that relies on transit use and environmentally sustainable patterns of movement.
- Objective 13: Prioritize sustainable development in planning for and constructing new housing.
  - o Policy 13.1: Support "smart" regional growth that locates new housing close to jobs and transit.
  - Policy 13.3: Promote sustainable land use patterns that integrate housing with transportation in order to increase transit, pedestrian, and bicycle mode share.
  - Policy 13.4: Promote the highest feasible level of "green" development in both private and municipally-supported housing.

The Plan supports these Objectives and Policies by locating housing and job growth in an area with some of the best transit access in the region, by funding improvements for people walking and bicycling, and by proactively supporting environmental sustainability and resilience in new buildings and on publicly-owned rights-of-way and parks. The CFD under consideration for

inclusion in the Central SoMa Plan would also help fund these environmental sustainability and resilience improvements on publicly-owned rights of way.

### RECREATION AND OPEN SPACE ELEMENT

- Objective 1: Ensure a well-maintained, highly utilized, and integrated open space system.
  - Policy 1.1: Encourage the dynamic and flexible use of existing open spaces and promote a variety of recreation and open space uses, where appropriate.
  - o Policy 1.2: Prioritize renovation in highly-utilized open spaces and recreational facilities and in high needs areas.
- Objective 2: Increase recreational and open space to meet the long-term needs of the City and Bay region.
  - o Policy 2.1: Prioritize acquisition of open space in high needs areas.
  - Policy 2.12: Expand the Privately-owned Public Open Spaces (POPOS) requirement to new mixed-use development areas and ensure that spaces are truly accessible, functional and activated.

The Plan supports these Objectives and Policies by helping to fund the operations and improvement of existing parks and recreation centers while facilitating the development of new parks, recreation centers, and POPOS in this high-need area. The CFD under consideration for inclusion in the Central SoMa Plan would provide \$25 million to fund the development of new parks, recreation centers, and open spaces and would provide \$20 million to fund the rehabilitation, operations, and maintenance of existing parks and recreation centers.

- Objective 3: Improve access and connectivity to open space.
  - Policy 3.1: Creatively develop existing publicly-owned right-of-ways and streets into open space.

The Plan supports this Objective and Policy by transforming part of an existing public right-ofway (Bluxome Street) into open space. The Plan requires mid-block alleys that will facilitate the creation of a network of new pedestrian connections that are not accessible to motor vehicles.

- Objective 5: Engage communities in the stewardship of their recreation programs and open spaces.
  - Policy 5.1: Engage communities in the design, programming and improvement of their local open spaces, and in the development of recreational programs.

The Plan supports this Objective and Policy by continuing to ensure the role of community members in the design and programming of local open spaces, as well as creating new open spaces that would require community stewardship.

- Objective 6: Secure long-term resources and management for open space acquisition, and renovation, operations, and maintenance of recreational facilities and open space.
  - Policy 6.1: Pursue and develop innovative long-term funding mechanisms for maintenance, operation, renovation and acquisition of open space and recreation.

The Plan supports this Objective and Policy by using impact fees to fund the acquisition, construction, and improvement of new open space and recreational facilities. If adopted, the CFD under consideration for inclusion in the Central SoMa Plan would also help fund the acquisition, construction, programming, and maintenance of these open spaces and recreational facilities.

### TRANSPORTATION ELEMENT

- Objective 1: Meet the needs of all residents and visitors for safe, convenient and
  inexpensive travel within San Francisco and between the city and other parts of
  the region while maintaining the high quality living environment of the Bay
  Area.
  - Policy 1.3: Give priority to public transit and other alternatives to the private automobile as the means of meeting San Francisco's transportation needs, particularly those of commuters.
  - o Policy 1.6: Ensure choices among modes of travel and accommodate each mode when and where it is most appropriate.
  - Policy 1.8: Develop a flexible financing system for transportation in which funds may be allocated according to priorities and established policies without unnecessary restriction.
- Objective 2; Use the transportation system as a means for guiding development and improving the environment.
  - Policy 2.1: Use rapid transit and other transportation improvements in the city and region as the catalyst for desirable development, and coordinate new facilities with public and private development.
- Objective 11: Establish public transit and the primary mode of transportation in San Francisco and as a means through which to guide future development and improve regional mobility and air quality.
  - Policy 11.2: Continue to favor investment in transit infrastructure and services over investment in highway development and other facilities that accommodate the automobile.
  - Policy 11.3: Encourage development that efficiently coordinates land use with transit service, requiring that developers address transit concerns as well as mitigate traffic problems.

The Plan supports these Objectives and Policies by directing development to an area with one of the region's best transit networks, including BART, Caltrain, and Muni Metro (including the new Central Subway), as well as myriad bus lines serving all parts of the City and region. The City expects to allocate an estimated \$500 million in revenues collected under the Plan to enhancement and further expansion of the transit system. If adopted, the CFD under

consideration for inclusion in the Central SoMa Plan would provide approximately one-third of this funding to enhance regional transit systems and support extensive improvements to pedestrian and bicycle infrastructure. The Plan supports walking and bicycling by facilitating improvements to all of the neighborhood's major streets. The Plan discourages driving by reducing lanes and giving priority for the limited rights-of-way to other modes of transportation.

- Objective 16: Develop and implement programs that will efficiently manage the supply of parking at employment centers throughout the city so as to discourage single-occupant ridership and encourage ridesharing, transit and other alternatives to the single-occupant automobile.
  - Policy 16.5: Reduce parking demand through limiting the absolute amount of spaces and prioritizing the spaces for short-term and rideshare uses.

The Plan supports this Objective and Policy by strictly limiting parking in new residential and non-residential development and requiring the full implementation of the City's Transportation Demand Management strategies, which will discourage parking and prioritize other means of transportation.

- Objective 18: Achieve street safety for all.
  - Policy 18.1: Prioritize safety in decision making regarding transportation choices, and ensure safe mobility options for all in line with the City's commitment to eliminate traffic fatalities and severe injuries.
- Objective 19: Establish a street hierarchy system in which the function and design
  of each street are consistent with the character and use of adjacent land.
  - o Policy 19.2: Design streets for a level of traffic that serves, but will not cause a detrimental impact on adjacent land uses, nor eliminate the efficient and safe movement of transit vehicles and bicycles.
- Objective 24: Design every street in San Francisco for safe and convenient walking.
  - o Policy 24.1: Every surface street in San Francisco should be designed consistent with the Better Streets Plan for safe and convenient walking, including sufficient and continuous sidewalks and safe pedestrian crossings at reasonable distances to encourage access and mobility for seniors, people with disabilities and children.
  - o Policy 24.2: Widen sidewalks where intensive commercial, recreational, or institutional activity is present, sidewalks are congested, where sidewalks are less than adequately wide to provide appropriate pedestrian amenities, or where residential densities are high.
  - o Policy 24.6: Ensure convenient and safe pedestrian crossings by minimizing the distance pedestrians must walk to cross a street.
  - Policy 24.7: Ensure safe pedestrian crossings at signaled intersections by providing sufficient time for pedestrians to cross streets at a moderate pace.

The Plan supports these Objectives and Policies by facilitating improvements that will transform an area that is unpleasant and often unsafe for people walking, bicycling, and taking transit into an area that is safe and comfortable for all. This includes strategies to widen sidewalks, add midblock crossings, decrease the length of crosswalks, create protected bicycle lanes, and create protected bus lanes. The CFD under consideration for inclusion in the Central SoMa Plan would also help fund improvements to pedestrian and bicycle infrastructure. The Plan also includes the "Key Streets Guidance" that helps prioritize street improvements where they are most needed.

- Objective 25: Improve the ambience of the pedestrian environment.
  - o Policy 25.2: Maintain and expand the planting of street trees and the infrastructure to support them.
  - o Policy 25.3: Install pedestrian-serving street furniture where appropriate.
  - Policy 25.4: Preserve pedestrian-oriented building frontages.

The Plan supports this Objective and these Policies by requiring street trees and funding other greening and street furniture improvements. The CFD under consideration for inclusion in the Central SoMa Plan would provide additional funding for these improvements. Additionally, the Plan includes multiple strategies to preserve and enhance pedestrian-oriented building frontages, including requiring active commercial uses on many streets, banning and limiting curb cuts, and restricting lot consolidation in fine-grained, pedestrian-oriented areas.

- Objective 29: Ensure that bicycles can be used safely and conveniently as a primary means of transportation, as well as for recreational purposes.
  - Policy 29.1: Expand and improve access for bicycles on city streets and develop a well-marked, comprehensive system of bike routes in San Francisco.

The Plan supports this Objective and Policy by facilitating the creation of a number of protected bicycle lanes within and adjacent to the Plan Area, thereby helping to expand and increase the safety of the City's bicycle network. The CFD under consideration for inclusion in the Central SoMa Plan would provide additional funding for improvements to pedestrian and bicycle infrastructure.

- Objective 42: Enforce a parking and loading strategy for freight distribution to reduce congestion affecting other vehicular traffic and adverse impacts on pedestrian circulation.
  - o Policy 42.1: Provide off-street facilities for freight loading and service vehicles on the site of new buildings sufficient to meet the demands generated by the intended uses. Seek opportunities to create new offstreet loading facilities for existing buildings.
  - Policy 42.5: Loading docks and freight elevators should be located conveniently and sized sufficiently to maximize the efficiency of loading and unloading activity and to discourage deliveries into lobbies or ground floor locations except at freight-loading facilities.

The Plan supports this Objective and these Policies by requiring new development to plan for parking and loading through development of a Driveway and Loading Operations Plan and coordinating with City agencies on management strategies for movement of goods and people, both on-site and off-site.

### **URBAN DESIGN ELEMENT**

- Objective 1: Emphasis of the characteristic pattern which gives to the city and its neighborhoods an image, a sense of purpose, and a means of orientation.
  - Policy 1.3: Recognize that buildings, when seen together, produce a total effect that characterizes the city and its districts.

The Plan supports this Objective and Policy through establishment of height and bulk limits that harmonize and reinforce the larger City context – including the evolving skyline, centers of activity and access, and natural and manmade landmarks – by supporting the area's existing midrise form with the addition of a limited number of towers in appropriate locations. Additionally, the Plan supports maintaining the neighborhood character through guidance on form and materials provided in the "Guide to Urban Design."

- Objective 2: Conversation of resources which provide a sense of nature, continuity with the past, and freedom from overcrowding.
  - Policy 2.4: Preserve notable landmarks and areas of historic, architectural
    or aesthetic value, and promote the preservation of other buildings and
    features that provide continuity with past development.

The Plan supports this Objective and Policy by supporting the preservation of notable landmarks and restricting lot consolidation in areas where buildings are historic or are otherwise deemed to enhance neighborhood character.

- Objective 3: Moderation of major new development to complement the city pattern, the resources to be conserved, and the neighborhood environment.
  - Policy 3.6: Relate the bulk of buildings to the prevailing scale of development to avoid an overwhelming or dominating appearance in new construction.
  - Policy 3.7: Recognize the special urban design problems posed in development of large properties.

The Plan supports this Objective and Policy through establishment of height and bulk limits that harmonize and reinforce the larger City context – including the evolving skyline, centers of activity and access, and natural and manmade landmarks – by supporting the area's existing midrise form with the addition of a limited number of towers in appropriate locations. Additionally, the Plan specifically addresses development on the area's largest sites through the "Key Development Sites Guidelines."

AND BE IT FURTHER RESOLVED, that the Commission adopts and incorporates by reference as though fully set forth herein the CEQA Findings set forth in Commission Motion No. 20182.

AND BE IT FURTHER RESOLVED, that the Commission adopts and incorporates by reference as though fully set forth herein the Mitigation Monitoring and Reporting Program, the requirements of which are made conditions of this approval.

AND BE IT FURTHER RESOLVED, that pursuant to Planning Code Section 340(d), the Planning Commission finds from the facts presented that the public necessity, convenience, and general welfare require the proposed amendments to the General Plan.

AND BE IT FURTHER RESOLVED, that the Commission adopts the General Plan Amendments, the Central SoMa Plan, and the updated map of the Eastern Neighborhoods Planning Areas as reflected in an ordinance approved as to form by the City Attorney attached hereto as Exhibits II.3, II.4, and II.5, respectively, and incorporated herein by reference, and recommends their approval by the Board of Supervisors.

I hereby certify that the foregoing Resolution was adopted by the Commission at its meeting on May 10, 2018.

Ionas P. Ionin

Commission Secretary

AYES:

Hillis, Melgar, Fong, Johnson, Koppel, Moore, Richards

NOES:

None

ABSENT:

None

ADOPTED:

May 10, 2018

# EXHIBIT II.3 GENERAL PLAN AMENDMENTS DRAFT ORDINANCEORDINANCE

FILE NO.

### ORDINANCE NO.

1	[General Plan Amendments - Central South Of Market Area Plan]
2	
3	Ordinance amending the General Plan by adding the Central South of Market (SoMa)
4	Area Plan, generally bounded on its western portion by 6th Street, on its eastern
5	portion by 2nd Street, on its northern portion by the border of the Downtown Plan Area
6	and on its southern portion by Townsend Street; making conforming amendments to
7	the Commerce and Industry Element, the Housing Element, the Urban Design Element,
8	the Land Use Index, and the East SoMa and West SoMa Area Plans; and making
9	environmental findings, including adopting a statement of overriding considerations,
10	and findings of consistency with the General Plan and the eight priority policies of
11	Planning Code Section 101.1.
12	NOTE: Unchanged Code text and uncodified text are in plain Arial font.
13	Additions to Codes are in single-underline italics Times New Roman font.  Deletions to Codes are in strikethrough italics Times New Roman font.  Board amendment additions are in double-underlined Arial font.
14 15	Board amendment deletions are in strikethrough Arial font. Asterisks (* * * *) indicate the omission of unchanged Code subsections or parts of tables.
16	
17	Be it ordained by the People of the City and County of San Francisco:
18	
19	Section 1. Findings.
20	(a) Section 4.105 of the Charter of the City and County of San Francisco provides that
21	the Planning Commission shall periodically recommend to the Board of Supervisors, for
22	approval or rejection, proposed amendments to the General Plan.
23	(b) On, 2018, the Board of Supervisors received from the Planning
24	Department the proposed General Plan amendments, including the addition of the Central
25	

1	South of Market (SoMa) Area Plan. These amendments are on file with the Clerk of the Board
2	of Supervisors in File No and are incorporated herein by reference.
3	
4	(c) Section 4.105 of the City Charter further provides that if the Board of Supervisors
5	fails to Act within 90 days of receipt of the proposed General Plan amendments, then the
6	proposed amendments shall be deemed approved.
7	(d) San Francisco Planning Code Section 340 provides that the Planning Commission
8	may initiate an amendment to the General Plan by a resolution of intention, which refers to,
9	and incorporates by reference, the proposed General Plan amendments. Section 340 further
10	provides that Planning Commission shall adopt the proposed General Plan amendments after
11	a public hearing if it finds from the facts presented that the public necessity, convenience and
12	general welfare require the proposed amendment or any part thereof. If adopted by the
13	Commission in whole or in part, the proposed amendments shall be presented to the Board of
14	Supervisors, which may approve or reject the amendments by a majority vote.
15	(e) After a duly noticed public hearing on, 2018, by Resolution
16	No, the Planning Commission initiated amendments to the proposed General
17	Plan. Said motion is on file with the Clerk of the Board of Supervisors in Board File No.
18	and incorporated herein by reference.
19	(f) On, 2018 after a duly noticed public hearing, the Planning
20	Commission certified the Final Environmental Impact Report (EIR) for the proposed Central
21	SoMa Area Plan (the Project) by Motion No, finding the Final EIR reflects
22	the independent judgment and analysis of the City and County of San Francisco, is adequate,
23	accurate and objective, contains no significant revisions to the Draft EIR, and the content of
24	the report and the procedures through which the Final EIR was prepared, publicized, and
25	reviewed comply with the provisions of the California Environmental Quality Act (CEQA)

1	(Public Resources Code Section 21000 et seq.), the CEQA Guidelines (14 Cal. Code Regs.
2	Section 15000 et seq.) and Chapter 31 of the San Francisco Administrative Code. Copies of
3	the Planning Commission Motion and Final EIR are on file with the Clerk of the Board in File
4	No and are incorporated herein by reference.
5	(g) The Project evaluated in the Final EIR includes the proposed amendments to the
6	General Plan as well as Planning Code and Zoning Map amendments related to the Central
7	SoMa Area Plan. The proposed General Plan amendments are within the scope of the Project
8	evaluated in the Final EIR.
9	(h) At the same hearing during which the Planning Commission certified the Final EIR,
10	the Planning Commission adopted findings under CEQA regarding the Project's
11	environmental impacts, the disposition of mitigation measures, and project alternatives, as
12	well as a statement of overriding considerations (CEQA Findings) and adopted a mitigation
13	monitoring reporting program (MMRP), by Resolution
14	(i) The Planning Commission then adopted the proposed General Plan amendments
15	by Resolution, finding in accordance with Planning Code Section 340 that the
16	public necessity, convenience, and general welfare required the proposed amendments.
17	(j) The letter from the Planning Department transmitting the proposed General Plan
18	amendments to the Board of Supervisors, the Final EIR, the CEQA Findings, the MMRP, the
19	Central SoMa Area Plan and all other related General Plan amendments, and the Planning
20	Commission's Resolution approving the proposed General Plan Amendments are on file with
21	the Clerk of the Board of Supervisors in File No These and any and all other
22	documents referenced in this Ordinance have been made available to the Board of
23	Supervisors and may be found in either the files of the Planning Department, as the custodian
24	of records, at 1650 Mission Street in San Francisco, or in File No with the
25	

- (k) The Board of Supervisors has reviewed and considered the Final EIR and the environmental documents on file referred to herein. The Board of Supervisors has reviewed and considered the CEQA Findings, and hereby adopts them as its own and incorporates them by reference as though such findings were fully set forth in this Ordinance.
- (I) The Board of Supervisors adopts the MMRP as a condition of this approval, and endorses those mitigation measures that are under the jurisdiction of other City Departments, and recommends for adoption those mitigation measures that are enforceable by agencies other than City agencies, all as set forth in the CEQA Findings and MMRP.
- (m) The Board of Supervisors finds that no substantial changes have occurred in the proposed Project that would require revisions in the Final EIR due to the involvement of new significant environmental effects or a substantial increase in the severity of previously identified significant effects, no substantial changes have occurred with respect to the circumstances under which the proposed Project is to be undertaken that would require major revisions to the Final EIR due to the involvement of new environmental effects or a substantial increase in the severity of effects identified in the Final EIR, and no new information of substantial importance to the proposed Project has become available which indicates that (1) the Project will have significant effects not discussed in the Final EIR, (2) significant environmental effects will be substantially more severe, (3) mitigation measure or alternatives found not feasible that would reduce one or more significant effects have become feasible or (4) mitigation measures or alternatives that are considerably different from those in the Final EIR would substantially reduce one or more significant effects on the environment.
- (n) The Board of Supervisors finds, pursuant to Planning Code Section 340, that the proposed General Plan amendments will serve the public necessity, convenience and general

1	welfare for the reasons set forth in Planning Commission Resolution No and
2	incorporates those reasons herein by reference.
3	(o) The Board of Supervisors finds that the proposed General Plan amendments are,
4	on balance, in conformity with the General Plan, as amended by this Ordinance, and the
5	priority policies of Planning Code Section 101.1 for the reasons set forth in Planning
6	Commission Resolution No, and the Board hereby adopts those findings as
7	its own.
8	
9	Section 2. The Board of Supervisors hereby approves the Central SoMa Area Plan, an
10	amendment to the General Plan, as recommended to the Board of Supervisors by the
11	Planning Commission in Resolution No and as on file with the Clerk of the
12	Board in File No
13	
14	Section 3. The General Plan is hereby amended by revising the East SoMa Area Plan
15	as follows:
16	(a) Map 1, "Eastern Neighborhoods Planning Areas" is hereby amended by revising it
17	in accordance with the map found on file with the Clerk of the Board in File No.
18	
19	(b) The East SoMa Area Plan is further revised, as follows:
20	* * * *
21	1. LAND USE
22	* * * *
23	Recently, this area has seen a vast amount of change, especially in housing
24	development. Between 2002 and 2006, approximately 1,550 new residential units were constructed,
25	primarily as market-rate ownership and live/work lofts. Additionally, "dot com" businesses moved

1	into the area, many of which displaced existing jobs and residences. On occasion conflicts
2	have arisen between some of these new office or residential uses and previously existing
3	industrial uses, due to noise or other by-products of industrial businesses. This section
4	addresses the need to retain space for existing businesses and residential uses, while
5	allowing space for new development, especially affordable housing, to be built.
6	OBJECTIVE 1.1
7	ENCOURAGE PRODUCTION OF HOUSING AND OTHER MIXED-USE
8	DEVELOPMENT IN EAST SOMA WHILE MAINTAINING ITS EXISTING SPECIAL MIXED-
9	USE CHARACTER
10	* * * *
11	Service Light Industrial (SLI)
12	The existing SLI district generally centered around 3rd and 4th Streets between Townsend and
13	Harrison, was designed to protect and facilitate the expansion of commercial, manufacturing and other
14	light industrial activities, as well as arts activities. However, the area has seen a significant amount of
15	market-rate live/work development, which formerly was not subject to the prohibition on market-rate
16	housing in this district. This mix of high-end ownership housing and industrial uses has created a
17	number of land use conflicts.
18	An important new factor in thinking about the future of this area is the planned new Central
19	Subway. The Central Subway, expected to be in operation by 2016, will extend the new surface light
20	rail serving Visitacion Valley, Bayview, Central Waterfront and Mission Bay north underneath Fourth
21	Street through SoMa, Union Square and Chinatown. Stations will be developed at Brannan/Bryant
22	Streets, Howard/Folsom Streets and Market Street/Union Square.
23	For several reasons, it is difficult at present to arrive at appropriate new land use controls for
24	this part of East SoMa: 1) The coming of the Central Subway gives new importance to the Fourth Street

corridor as a potential location for higher density uses. More information is needed -- particularly

about the city's office space needs into the future — before moving forward on new land use controls for this area. 2) New development envisioned along Fourth Street around the planned new rail stations should be planned very specifically to integrate with the stations. More information is needed on the exact locations and attributes of these stations. 3) The Western SoMa planning process will not be completed for between one and two years after expected adoption of this East SoMa Plan. Fourth Street serves as the boundary between the two planning areas and SLI zoning currently exists on both sides of the boundaries. This part of the East SoMa Plan should be better integrated with the emerging Western SoMa Plan.

Rather than replacing the existing SLI zoning in East SoMa, this Plan leaves the existing zoning in place to allow the Planning Department to develop a strategic set of land use controls better suited to Fourth Street's future role as a major north-south transit corridor. The process to develop new land use controls for this area should commence after adoption of the Eastern Neighborhood Plans, but be coordinated with the Western SoMa Plan as well as a comprehensive study of the future growth needs of downtown.

### Mixed Use Residential (MU-R)

The existing "RSD" district, primarily between 5th and 6th and Folsom and Howard Streets, extending along Folsom to 3rd Street, currently serves as a significant housing opportunity area between the higher-density Yerba Buena area and the low-scale, light industrial area of Western SoMa. The new land use controls proposed in this plan, designated as "Mixed Use Residential," will replace the existing RSD district and continue to emphasize residential as a required component of all new development. Additionally, conditional use requirements that previously allowed a 40 foot height bonus for additional housing will be removed. Instead, heights will be increased, where appropriate, and the amount of additional affordable housing required will be defined. (See the Housing Chapter for additional information.)

2	South Park District (SPD)
3	The South Park District is a small-scale mixed use district surrounding South Park. The SPD is
4	characterized by small-scale, continuous frontage commercial, retail and residential structures that
5	ring the park. The SPD will retain the majority of the existing controls, but in addition will allow small
6	scale offices uses.
7	* * *
8	POLICY 1.1.1
9	Retain the existing zoning in the SLI-zoned area of East SoMa. Revisit land use controls in this
10	area once more is known about future needs for downtown San Francisco, the specific configuration of
11	the Central Subway and the outcome of the Western SoMa planning process. Make land use decisions
12	considering the context of East SoMa at multiple geographic scales, including the immediate
13	neighborhood, all of SoMa, the city, and the region.
14	* * *
15	POLICY 1.1.3
16	Encourage housing development, especially affordable housing, by requiring housing
17	and an increased inclusionary requirement in the area between 5th and 6th and Folsom and Howard
18	Streets, extending along Folsom to 3rd Street by allowing residential uses everywhere in the Plan Area
19	and requiring substantial amounts of affordable housing.
20	POLICY 1.1.4
21	Retain the existing flexible zoning in the area eurrently zoned SLRMUG, but also allow
22	small offices.
23	* * *
24	POLICY 1.1.9
25	

Require active commercial uses and encourage a more neighborhood commercial character along *4th and* 6th Streets.

### 2. HOUSING

East SoMa has historically been a valuable source of sound, low-cost housing, due to its older housing stock and large number of rental properties. The area is, however, becoming less affordable – rents are rising, and the new housing being added to the area has been almost exclusively market-rate and owner-occupied. The 2000 census counted nearly 40% of households as financially burdened, meaning they pay housing costs equal to or exceeding 30% of their household income, more than any other portion of the Eastern Neighborhoods and much more than across the City as a whole. Renters—who made up almost 90% of East SoMa's households at the last census— and households composed of people new to the city such as immigrants, young people, artists and students, are especially financially burdened.

### **OBJECTIVE 2.1**

ENSURE THAT A SIGNIFICANT PERCENTAGE OF NEW HOUSING CREATED IN THE EAST SOMA IS AFFORDABLE TO PEOPLE WITH A WIDE RANGE OF INCOMES

East SoMa has two zoning districts which currently require greater affordability than other districts in the City, and these greater affordability requirements should be not only continued, but strengthened.

1) In the existing RSD district, height increases are enabled in exchange for additional affordable units. However, the current controls do not specify how much additional housing is appropriate, and as a result, developments in the RSD often do not maximize affordability within their project. Tightened requirements in the RSD would enable some certainty around the number of affordable housing units that would be produced.

2) In the existing SLI district, residential development is only permitted if it is 100 percent affordable. An exception is provided for SRO units, which are may be developed for sale or rent at market rate. Eliminating this exception would help to increase opportunities for affordable housing development in the SLI district of East SoMa. Single Resident Occupancy (SRO) units – defined by the Planning Code as units consisting of no more than one room at a maximum of 350 square feet - represent an important source of affordable housing in East SoMa, representing 25% of its housing stock. (As of 2008 there were There are an estimated 457 SRO Hotels in San Francisco with over 20,000 residential units, with most located in the Mission, Tenderloin, Chinatown, and South of Market). SRO units have generally been considered part of the city's stock of affordable housing, and as such, City law prohibits conversion of SROs to tourist hotels. SROs serve as an affordable housing option for elderly, disabled, and single-person households, and in recognition of this, the Plan adopts several new policies to make sure they remain a source of continued affordability. In recognition of the fact that SROs serve small households, the Plan exempts SRO developments from meeting unit-mix requirements. In recognition of the fact that SROs truly are living spaces, and to prevent the kind of sub-standard living environments that can result from reduced rear yards and open spaces, this Plan requires that SROs adhere to the same rear yard and exposure requirements as other types of residential uses. Finally, the Plan calls for sale and rental prices of SROs to be monitored regularly to ensure that SROs truly remain a source of affordable housing, and that policies promoting them should continue.

22 \* \* \* \*

1

2

3

4

5

6

7

8

9

10

11

12

13

14

15

16

17

18

19

20

21

25

23 *POLICY 2.1.3* 

24 Eliminate the provision in the existing SLI zoning which permits market rate SRO units.

POLICY 2.1.4

Ensure areas that were zoned to ensure greater affordability, such as the SLI and RSD, are held to higher standards of affordability than traditional housing areas.

# **OBJECTIVE 2.3**

# ENSURE THAT NEW RESIDENTIAL DEVELOPMENTS SATISFY AN ARRAY OF HOUSING NEEDS WITH RESPECT TO TENURE, UNIT MIX and COMMUNITY SERVICES.

The need for housing in East SoMa covers the full range of tenure type (ownership versus rental) and unit mix (small versus large units). While there is a market for housing at a range of unit types, recent housing construction has focused on the production of smaller, ownership units. Yet \$\frac{90\%a high percentage}{a}\$ of residents in East SoMa are renters. The Housing Element of the City's General Plan recognizes that rental housing is more immediately accessible, and often more affordable than for-sale housing, and existing city policies regulate the demolition and conversion of rental housing to other forms of occupancy. New development in the East Soma area should provide rental opportunities for new residents.

#### 3. BUILT FORM

Along with these challenges, East SoMa also has many unique places, including *South Park*, the South End historic district, and intimate neighborhood alleys that deserve celebration. The entire plan area is quintessentially mixed use, with housing and retail side by side with PDR and offices. The vision for development in East SoMa builds on this established pattern, emphasizing rather than diminishing its mixed use character, its definable development patterns, and its many historical structures. At the same time, the vision foresees a more pedestrian friendly environment, with new buildings framing the street that enhance the neighborhood's character and are constructed of quality and ecologically

1	sustainable materials. Fostering pedestrian interest is paramount dictating how buildings
2	should meet the street, as well as their perceived size, scale and mass. An enjoyable,
3	walkable, friendly, green, and definable urban fabric for residents and visitors alike should be
4	the standard against which all proposals are weighed.
5	* * *
6	POLICY 3.1.4
7	Heights should reflect the importance of key streets in the city's overall urban
8	pattern, while respecting the lower scale development that surrounds <i>South Park and</i> the
9	residential enclaves throughout the plan area.
10	* * *
11	South Park is an oasis in an otherwise very urban environment that is transitioning from its
12	industrial past to its increasingly residential and mixed use future. It is a prime example of how an
13	intimate relationship between buildings, the street, and open spaces, can meld into a truly enjoyable
14	pedestrian environment. Because of this, building heights around South Park are kept lower,
15	maximizing sun access to the park, and preserving the existing relationship between building height
16	and street width. Similar logic dictates that dDevelopment along the many alleys, both in the
17	Residential Enclaves and throughout the rest of East SoMa, should reflect the more intimate
18	scale of these rights-of-way, ensuring a pedestrian-friendly, neighborhood-friendly,
19	environment.
20	* * *
21	POLICY 3.1.12
22	Establish and require height limits and upper story setbacks to maintain
23	adequate light and air to sidewalks and frontages along alleys.
24	* * * *

25

Alley controls will apply to <u>all-the following</u> streets and alleys within the plan area: Clementina, Tehama, Minna, Natoma, Moss, Russ, Harriet, Shipley, Columbia Square, Clara, Falmouth, Mary, Welsh, Freelon, Zoe, Ritch, Clyde, South Park, Stanford, Federal, and De Boom Streets; Varney, Talber, and Bryant Places; Jack London and Clyde Alleys.

# 8. HISTORIC RESOURCES

The South of Market Area has developed an eclectic mix of commerce, industry, and increasingly, entertainment and residential living spaces. Within this diverse mix of land uses, East SoMa is distinguished by the existence of individually significant properties. Within the East Soma Area Plan there are a number of City Landmarks, including the South End Historie District, the James Liek Baths/People's Laundry, Saint Patrick's Church, the Audiffred Building, Oriental Warehouse, Rincon Annex, St. Joseph's Church, Edwin Klockars Blacksmith, Rincon Hill, and a number of private residences. Various other significant properties and districts relating to the Filipino and gay "leather" community have been identified through informational surveys and context statements. It is expected that additional historic surveys in the East Soma Area Plan will document a substantial number of previously unknown resources.

Significant and Contributory Buildings in the South End Historic District

I. LIST OF SIGNIFICANT SOUTH END HISTORIC		TSIDE OF THE DESIGNATED
Assessor's Block/Lot	E or W SOMA?	Address
<del>3787/31</del>	E	475 Brannan St.
<del>3776/41</del>	E	539 Bryant St.
3777/48	₩.	673 Bryant St.

1	3520/30C	₩	1477-1479 Emberly Alley (City
2			Landmark No. 199)
3	<i>3517/13</i>	₩	1400 Folsom St.
4	3520/30B	₩	1477 Folsom St. (City
5			Landmark No. 199)
6	<del>3520/54-59</del>	₩	1489 Folsom St. (City
7			<del>Landmark No. 199)</del>
8	<del>3757/67</del>	₩	1275 Harrison St.
9	3520/51	<i>₩</i>	1440 Harrison St.
10	<del>3755/27</del>	<i>₩</i>	7 Heron St.
11			
12	<del>3731/94</del>	E	1035 Howard St .
13	<del>3731/74</del>	E	1049 Howard St.
14			
15	<del>3731/128-149</del>	E	1097 Howard St.
16	3727/14	₩	1126 Howard St.
17	3728/14	₩	1234 Howard St.
18	<del>3517/35</del>	₩	1401 Howard St. (City
19			<del>Landmark No.120)</del>
20	3517/34	₩	1415 Howard St.
21	3728/89	₩	1235 Mission St.
22	<del>3786/263-307</del>	₩	310 Townsend St.
23	<del>3786/15</del>	<b>1</b> 4/-	350 Townsend St.
24	3785/2A	₩	410 Townsend St.
25	<b></b>		

1	3777/1	E	500 Fourth St.
2	<del>3787/52-139</del>	E	601-Fourth St.
3	<del>3726/11</del>	£	182 Sixth St.
4	<del>3726/2</del>	E	106 Sixth St.
5	<del>3732/124</del>	E	201 Sixth St.
6	3785/7	E	665 Sixth St.
7	<del>3754/18</del>	E	335 Seventh St.
8	<del>3729/82</del>	₩	201 Ninth St.
9	<del>3509/14</del>	₩	165 Tenth St. (City Landmark
10			No. 246)
11	<del>3525/93-111</del>	₩	465 Tenth St.
12	<del>3520/29</del>	₩	319 Eleventh St. (City
13			<del>Landmark No. 199)</del>
14	3520/28A	₩	333 Eleventh St. (City
15			<del>Landmark No. 199)</del>

# H. LIST OF CONTRIBUTORY BUILDINGS LOCATED WITHIN THE DESIGNATED SOUTH END HISTORIC DISTRICT.

Assessor's Block/Lot	In or out of SE HD?	Address
3774/73	<del>In</del>	274 Brannan St.
<del>3789/9</del>	<del>In</del>	275 Brannan St.
<del>3775/8</del>	300 Brannan St.	300 Brannan St.
<del>3788/37</del>	<del>In</del>	301 Brannan St.
<del>3774/8</del>	<del>In</del>	333 Bryant St.

1	3774/75-118	<del>In</del>	355 Bryant St.
2	<del>3774/67</del>	<del>In</del>	385 Bryant St.
3	<del>3789/10</del>	<del>In</del>	52 Colin P. Kelly St.
4	<del>3794/23</del>	<del>In</del>	128 King St. (City Landmark
5			No. 229)
6	<del>3794/15</del>	<del>In</del>	101 Townsend St.
7	3794/14	<del>In</del>	111 Townsend St.
8			
9	<del>3794/10</del>	<del>In</del>	115 Townsend St.
10	3794/22	<u>In</u>	135 Townsend St.
11	<del>3788/9</del>	<del>In</del>	136 Townsend St.
12	<del>3794/21</del>	<del>In</del>	139 Townsend St.
13	3788/9A	<del>In</del>	144 Townsend St.
14	<del>3788/10</del>	<del>In</del>	148 Townsend St.
15	<del>3788/12</del>	<del>In</del>	166 Townsend St.
16	<del>3764/71-197</del>	<del>In</del>	461 Second St.
17	<del>3775/1</del>	<del>In</del>	500 Second St.
18	<del>3775/2</del>	<del>In</del>	512 Second St.
19	3775/4	In	522 Second St.
20	<del>3774/123-132</del>	<del>In</del>	533 Second St.
21	3774/44	<del>In</del>	536 Second St.
22	3775/5	<del>In</del>	544 Second St.
23	<del>3774/191</del>	<del>In</del>	545 Second St.
24	3774/45	<del>In</del>	555 Second St.
25			

1	<del>3774/31</del>	<del>In</del>	599 Second St.
2	<del>3789/8</del>	<del>In</del>	601 Second St.
3	3789/7	<del>In</del>	625 Second St.
4	<del>3788/38</del>	<del>In</del>	634 Second St.
5	<del>3788/2</del>	<del>In</del>	640 Second St.
6	<del>3788/49-73</del>	<del>In</del>	650 Second St.
7	3788/43,44	<del>In</del>	670 Second St.
8	<del>3788/6</del>	<del>In</del>	698 Second St.
9	<del>3789/858-971</del>	<del>In</del>	699 Second St.
10	<del>3788/45</del>	<del>In</del>	625 Third St.
11	3787/8	<del>In</del>	660 Third St.
12	<del>3788/41</del>	<del>In</del>	665 Third St.
13	<del>3788/15</del>	<del>In</del>	685 Third St.

14 15

Section 4. The General Plan is hereby amended by deleting the map of the South End Historic District found in Chapter 8 of the East SoMa Area Plan.

17 18

16

Section 5. The General Plan is hereby amended by revising the Western SoMa Area Plan as follows:

20

19

(a) Map 1, "Eastern Neighborhoods Planning Areas" is hereby amended by revising it in accordance with the map found on file with the Clerk of the Board in File No.

22

21

23

(b) The Western SoMa Area Plan is further revised, as follows:

2425

**LAND USE** 

1	OBJECTIVE 1.5
2	SUPPORT CONTINUED EVALUATION OF LAND USES NEAR MAJOR TRANSIT
3	INFRASTRUCTURE IN RECOGNITION OF CITYWIDE AND REGIONAL SUSTAINABLE
4	GROWTH NEEDS.
5	The easternmost portion of the plan area is rich with existing and planned public transit
6	infrastructure, including the SFMTA's Central Subway project, Caltrain (planned for improved High-
7	Speed Rail-like service through electrification), and myriad muni transit services planned for
8	enhancement. This area is also adjacent to existing burgeoning job, housing, and visitor areas in East
9	Soma, Yerba Buena, Transit Center, and Mission Bay. The City must continue evaluating how it can
10	best meet citywide and regional objectives to direct growth to transit-oriented locations and whether
11	current controls are meeting identified needs.
12	POLICY 1.5.1
13	Continue to explore and re-examine land use controls east of 6th Street, including as part of any
14	future evaluation along the 4th Street corridor.
15	TRANSPORTATION AND THE STREET NETWORK
16	POLICY 4.23.2
17	Create a visible pedestrian network that connects to other areas.
18	It is important that pedestrian facilities not only feature connections within the area, but
19	also links to surrounding areas (e.g., Downtown, East SoMa, Central SoMa, Showplace
20	Square, Mission and Market-Octavia). A network of way-finding signage should be introduced
21	to help orient the pedestrian.
22	
23	Section 6. The General Plan is hereby amended by revising the Commerce and
24	Industry Element as follows:
25	(a) Amend Map 1, "Generalized Commercial and Industrial Land Use Plan", as follows:

1 .	(1) Add a boundary around the Central SoMa Plan area;
2	(2) Remove the colorization from the Plan Area; and
3	(3) Add a reference that states "See the Central SoMa Area Plan."
4	(b) Amend Map 2, "Generalized Commercial and Industrial Density Plan," as follows:
5	(1) Add a boundary around the Central SoMa Plan area;
6	(2) Remove the colorization from the Plan Area; and
7	(3) Add a reference that states "See the Central SoMa Area Plan."
8	
9	Section 7. The General Plan is hereby amended by revising the Housing Element, as
10	follows:
11	(a) Amend Part II, Objectives & Policies, Map 1 as follows:
12	(1) Remove the red boundary of the Central SoMa Plan, replace with a black
13	boundary showing the adopted Plan area, and fill the area in red; and
14	(2) In the legend remove the "Pending Adoption" text and icon.
15	
16	Section 8. The General Plan is hereby amended by revising the Urban Design
17	Element, as follows:
18	(a) Amend Map 4 "Urban Design Guidelines for Height of Buildings," as follows: in the
19	notes area below the legend, add a note saying "Add a boundary area around the Central
20	SoMa Plan area with a line that leads to a reference that states "See the Central SoMa Plan."
21	(b) Amend Map 5, "Urban Design Guidelines for Bulk of Buildings," as follows: in the
22	notes area below the legend, add a note saying "Add a boundary area around the Central
23	SoMa Plan area with a line that leads to a reference that states "See the Central SoMa Plan."
24	
25	

1	Section 9. The General Plan is hereby amended by revising the Land Use Index as
2	follows:
3	The Land Use Index shall be updated as necessary to reflect the amendments set forth
4	in Sections 2 through 8, above.
5	
6	Section 10. Effective Date. This ordinance shall become effective 30 days after
7	enactment. Enactment occurs when the Mayor signs the ordinance, the Mayor returns the
8	ordinance unsigned or does
9	
10	Section 11. Scope of Ordinance. In enacting this ordinance, the Board of Supervisors
11	intends to amend only those words, phrases, paragraphs, subsections, sections, articles,
12	numbers, punctuation marks, charts, diagrams, or any other constituent parts of the Municipal
13	Code that are explicitly shown in this ordinance as additions, deletions, Board amendment
14	additions, and Board amendment deletions in accordance with the "Note" that appears under
15	the official title of the ordinance.
16	
17	APPROVED AS TO FORM:
18	DENNIS J. HERRERA, City Attorney
19	By:
20	VICTORIA WONG Deputy City Attorney
21	n:\land\as2018\1200444\01254018.docx
22	
23	
24	
25	

# EXHIBIT II.4 -CENTRAL SOMA PLAN

#### Central SoMa Plan

#### PLAN PURPOSE

Central SoMa is a 230-acre area that sits adjacent to downtown, has excellent transit access, and contains a substantial amount of developable land. As such, the neighborhood is well positioned to accommodate needed employment, housing, and visitor facilities in the core of the city and Bay Area region. It is also a neighborhood with an incredible history and a rich, ongoing, cultural heritage. As it grows and evolves over the next 25 years, Central SoMa has the opportunity to become a complete, sustainable, and vital neighborhood without losing what makes it special and unique today. The Central SoMa Plan contains the goals, objectives, and policies to guide this growth and evolution such that the results serve the best interests of San Francisco – in the present and the future.

#### PLAN AREA BOUNDARY

The Central SoMa Plan Area runs from 2nd Street to 6th Street, Market Street to Townsend Street, exclusive of those areas that are part of the Downtown Plan (see Figure A) which comprise much of the area north of Folsom Street. It is an "Eastern Neighborhoods Plan" comprised entirely of areas formerly part of the East SoMa Plan Area and Western SoMa Plan Area, whose boundaries shall be adjusted accordingly. The Central SoMa Plan Area boundaries were created to include areas within easy walking distance (i.e., two blocks) of the Central Subway's 4th Street alignment.

#### PLAN VISION

The vision of the Central SoMa Plan is to create a sustainable neighborhood by 2040, where the needs of the present are met without compromising the ability of future generations to meet their own needs. The Central SoMa Plan seeks to achieve sustainability in each of its aspects – social, economic, and environmental. Additionally, achieving sustainability in Central SoMa should complement movements towards sustainability in the city, region, nation, and planet.

#### PLAN PHILOSOPHY

Achieving neighborhood sustainability requires keeping what is already successful about the neighborhood, and improving what is not. On the sustainable side of the ledger, assets include the diversity of residents (in every sense), its central location complemented by abundant regional and local transit, the unique character of the collection of buildings that constitute the neighborhood, its rich economic heritage as an industrial center for a century and more recently a hub of innovation in media and technology, and the cultural and nightlife amenities that make this a regional and worldwide destination. On the non-sustainable side of the ledger include an equally impressive and daunting list of challenges: rents that are unaffordable to the vast majority of residents and businesses; streets that are unsafe and unpleasant for people walking and bicycling; a distinct lack of green coupled with an noisy and often polluted environment; and land that is not effectively being utilized to provide space for jobs

and housing in a fashion that can greatly reduce the emissions of greenhouse gases per person and add to the stock of space to help meet demand.

# PLAN STRATEGY

Utilizing the Plan's philosophy to achieve the Plan's vision will require implementing the following three strategies:

- Accommodate growth
- Provide public benefits
- Respect and enhance neighborhood character

This Plan asserts that Central SoMa should play a major role in accommodating the City's share of anticipated regional growth in jobs and housing. Accommodating substantial growth here can help address the local and regional issues of high rents, sprawl, and congestion, and the global issue of greenhouse gas emissions. The addition of millions of square feet of residential and commercial space is certain to help relieve price pressure. Simultaneously, dense development in this transit-rich, temperate, and walkable neighborhood can drastically reduce the amount of greenhouse gas emission per person from both buildings (e.g., for heating and cooling) and transportation (in terms of the amount of miles traveled in private vehicles), while reducing pressures for growth in more outlying areas of the region.

While new growth can have economic and environmental benefits, new residents and workers also place a strain on the neighborhood's infrastructure. In an era where other levels of government are either unwilling or unable to fund the needs of its urban communities, it is necessary that new growth address its own impacts. Fortunately, Central SoMa includes some of the world's most valuable land. The rents commanded by this land enable new development to ameliorate and mitigate its impacts while meeting other City objectives. New development does so through the direct provision of public benefits, through the payment of impact fees, and through taxes. The public benefits created by new development can include affordable housing, transit service, parks and recreational amenities, safe and convenient streets for people walking and biking, child care, schools, community services, space for production, distribution, and repair jobs, preservation of cultural resources, and amenities to support environmental sustainability and resilience.

Given the desirability of land in Central SoMa, there's likely demand for buildings of heights currently only seen in the downtown. While such heights could come with substantial public benefits, they could also come at the expense of what makes the neighborhood great in the first place – its character. And its character is a huge part of what makes the neighborhood socially and economically sustainable. Central SoMa should not be like downtown – just like it should not be like Mission Bay, or the Richmond, or any other neighborhood in San Francisco. It should just be the best Central SoMa it can be. Therefore, this plan attempts to both accommodate a substantial amount of growth and retain much of the character of the district. Respecting and enhancing the neighborhood's character includes measures such as requiring active ground floors that promote positive social interactions and commerce, design requirements that

ensure ample light and air reach all sidewalks, and banning the consolidation of certain lots so as to maintain the diversity of buildings and building styles in the neighborhood.

#### PLAN GOALS

Implementing the Plan's strategy will require addressing all the facets of a sustainable neighborhood. Doing so can be accomplished by meeting all of the Plan's eight Goals:

- 1. Accommodate a Substantial Amount of Jobs and Housing
- 2. Maintain the Diversity of Residents
- 3. Facilitate an Economically Diversified and Lively Jobs Center
- 4. Provide Safe and Convenient Transportation that Prioritizes Walking, Bicycling, and Transit
- 5. Offer an Abundance of Parks and Recreational Opportunities
- 6. Create an Environmentally Sustainable and Resilient Neighborhood
- 7. Preserve and Celebrate the Neighborhood's Cultural Heritage
- 8. Ensure that New Buildings Enhance the Character of the Neighborhood and the City

Each of these eight Goals receives its own chapter in the Central SoMa Plan. For each Goal there is a context section intended to explain existing conditions – and why meeting the Goal is necessary. There is also a list of the Objectives and Policies whose implementation would enable the Plan to meet the Goal. And finally there is a summary section that shows how meeting the Goal would help fulfill the Plan's vision.

# Goal #1: Accommodate a Substantial Amount of Jobs and Housing

#### CONTEXT

Since its inception, San Francisco has seen more than its share of tumultuous economic times: the Gold and Silver Rushes (and busts), the earthquake and fire of 1906, the influx of World War II, population decline due to suburbanization, the Dot Com boom and bust. They have all left lasting shrines and scars on this city.

As of the writing of this Plan in 2017, San Francisco is having another one of those "moments". This moment reflects the culmination of major environmental, economic, and social trends that are simultaneously working at multiple geographic levels and timeframes.

Environmentally, there is an increasing awareness of the need to reduce greenhouse gas emissions in recognition of the consequences of climate change. At the State level, this led to the adoption of Senate Bill (SB) 375 in 2008. SB 375 mandated the State's regions identify how they would combine transportation investments and land use policy to reduce greenhouse gas emissions. At the regional level, this mandate led to the adoption of Plan Bay Area in 2013, which determined that meeting the State's targets would require densification and investment in "Priority Development Areas" that exhibit and/or have the potential to combine density of development with excellent transit service. At the local level, the City identified a number of such "Priority Development Areas" that span much of the eastern half of the city.

Economically, there is the continuing national and regional shift from an economy based on things to one based on ideas. Nationally, in the aftermath of the Great Recession (2007-2009), job growth has been led by "knowledge" sector businesses such as high tech. These knowledge sector businesses tend to cluster in regions — and the Bay Area is the world's leading knowledge region. The result is that job growth in the Bay Area the past several years has nearly doubled that of the rest of the nation, and commensurately so has the demand for housing. Bay Area job growth has been particularly high in the last six years (2010-2015), concurrent with the development of this Plan, as the region moved from the nadir to the peak of the current business cycle.

After rapid suburbanization in the decades after World War II, cities such as San Francisco have seen long-term population and job growth since the 1980s, despite temporary peaks and dips along the way. This trend has accelerated in recent years, as both "Millennials" and Baby Boomers have shown a strong preference for cities. This trend has focused demand on those portions of the Bay Area where jobs can be easily accessed by transit, daily needs can be met by walking, and there are a range of amenities and options nearby. In this largely suburban and auto-dependent region, many of the accessible and dynamic urban neighborhoods are in San Francisco.

Cumulatively, these trends have created an ongoing and strong demand for space in San Francisco. Accommodating this demand would require building additional space for jobs, housing, and other needed facilities. However, building in San Francisco is a challenging and time-consuming process. New buildings often require years of review and deliberation before they are even allowed to be constructed, and construction itself can take one to three years, depending on the size of the building.

When demand is high relative to supply, the price inevitably goes up. In 2017, prices have risen to a level that is socially unsustainable – rents for housing are the highest in the country, and greatly exceed what can be afforded by the majority of today's San Franciscans. Rents for commercial space are similarly unaffordable, pushing out non-profit organizations, mom-and-pop businesses, artists and industrial businesses.

To some degree, the intensity of this "moment" will pass when the current business cycle inevitably cools. However, the other environmental, economic, and social factors that have created this moment are likely to persist over a longer timeframe than the typical 5-10 year business cycle. They are also national or even global forces exogenous to San Francisco – and thus the demand they exert are beyond the ability to control locally.

By contrast, what is within our ability to control locally is increasing the capacity for jobs and housing in San Francisco, and to ensure that new growth provides public benefits to improve the lives of residents and workers. The City has been planning for such growth over the last 20 years, through major Redevelopment and Area Plans as Mission Bay, Hunters Point, Rincon Hill, Eastern Neighborhoods, Market & Octavia, and the Transit Center District. The results of these Plans can be seen in the cranes and construction sites dotting San Francisco. However, there is still substantial demand for development of space for jobs and housing in transit-rich, walkable, amenity-laden neighborhoods.

Fortunately, Central SoMa is an appropriate location for such development. The area is served by some of the region's best transit, including BART and Caltrain, Muni Metro and many bus lines, in addition to the Central Subway currently under construction. Flat streets and a regular grid pattern can make destinations easy to reach for people walking and bicycling (as facilitated by improvements discussed in Goal #4). There is already an incredibly strong cluster of technology companies that new and growing companies want to locate near. There is also a diversity of other uses, including thousands of residential units, local-and regional-serving retail, cultural and entertainment facilities, hotels, and production/distribution/repair businesses. Simultaneously, there is substantial opportunity to increase density in Central SoMa. There are numerous undeveloped or underdeveloped sites, such as surface parking lots and single-story commercial buildings.

#### **OBJECTIVES AND POLICIES**

The Objectives and Policies below are intended to fulfill the Plan's Goal of increasing the capacity for jobs and housing in Central SoMa.

# Objective 1.1: Ensure that there is sufficient land area where space for jobs and housing can be built

Central SoMa includes two types of areas: one that has always allowed development of new residential and non-residential space (including office), and one that has prevented the creation of new space since the late 1980s. To be able to increase the capacity for jobs and housing in Central SoMa, it is necessary to increase the area where new development can occur.

# Policy 1.1.1: Retain zoning that supports capacity for new jobs and housing.

Central SoMa has large areas where development has historically been allowed to occur. The City should maintain the ability for development to occur in these areas.

# Policy 1.1.2: Limit zoning that restricts capacity for new jobs and housing.

The Plan Area includes a substantial amount of area whose zoning generally does not allow either new housing or new commercial space such as office. These districts should be replaced with zoning that permits new housing and office uses, except in limited locations as discussed in Goal #3.

# Objective 1.2: Ensure that developable land has, collectively, sufficient capacity for jobs and housing

The amount of development allowed on a piece of land is controlled in a number of ways, foremost being the limits on how tall and how bulky a building can be, and secondarily through strict density controls.

# Policy 1.2.1: Set height limits on parcels as appropriate to fulfill this Objective.

In Central SoMa, the typical height limit on the major streets has been 65-85 feet, although it has been up to 130 feet on a handful of parcels adjacent to the downtown. However, there are several areas along major streets where height limits have been held substantially lower – including as low as 30 feet along the freeway. Despite this, there are numerous locations where the wide streets and urban context support higher densities and building heights above 85 feet, as long as they are complemented by appropriate controls on building massing. To be able to increase the capacity for jobs and housing in Central SoMa, it is necessary to increase the allowable heights at these locations.

#### Policy 1.2.2: Allow physical controls for height, bulk, setbacks, and open space to determine density.

Throughout much of Central SoMa, residential developments are not subject to density controls, and the controls for non-residential uses are not a substantial impediment to the amount of development that can occur. However, density controls for non-residential uses would arbitrarily restrict development in excess of what is necessary to achieve a livable neighborhood and as called for through the Plan's urban design and building envelope controls. To be able to increase the capacity for jobs in Central SoMa, it is

necessary to lift these density controls in a way that supports development but still fulfills all of the design controls for new buildings articulated in Goal #8 of this Plan.

#### Goal #2: Maintain the Diversity of Residents

#### CONTEXT

SoMa has always played an important role in housing low- and moderate-income San Franciscans in various forms, from the single-room occupancy (SRO) hotels that historically primarily housed single men and residential towers dedicated to housing seniors, to the modest family-oriented housing that has lined the alleys. In more recent decades, a substantial amount of market-rate housing (generally affordable to those with higher incomes) has been created, as well as conversions of older warehouses. These buildings included condominiums, apartment buildings, and live-work lofts. The neighborhood also includes a homeless population, many of whom come to the neighborhood to use the services available here, including a large shelter currently located at 5th and Bryant Streets.

The result is that today SoMa has an incredibly diverse population, in terms of race, income, and unit size. This diversity is a critical part of its neighborhood character. Respecting this neighborhood character requires that the variety provided by the existing residents should be maintained, and that future development would replicate this pattern to the highest degree possible. However, doing so will be a substantial challenge, given current market conditions that favor those with higher incomes in the competition for both existing units and new units.

#### **OBJECTIVES AND POLICIES**

The Objectives and Policies below are intended to fulfill the goal of maintaining the diversity of residents in Central SoMa.

# Objective 2.1: Maintain the existing stock of housing

In the effort to address San Francisco's lack of housing, it is important to preserve as many of the existing units as possible.

Policy 2.1.1: Continue implementing controls that maintain the existing supply of housing.

The City's current policy is to limit the loss of housing due to the merger or demolition of units and the conversion of units to non-residential uses. The City should continue to implement these policies, and seek new strategies that accomplish their goal.

# Objective 2.2: Maintain the affordability of the existing housing stock

Central SoMa contains a substantial stock of affordable housing, including 100 percent affordable buildings (mostly clustered around the Moscone Center in the former Yerba Buena Redevelopment Area) and rent controlled buildings (including many in the more residentially-focused area west of 5th Street

and north of the freeway). The Plan supports the preservation of this housing and the protection of tenants who occupy this housing. It also supports programs to expand the stock of affordable housing.

# Policy 2.2.1: Continue implementing controls and strategies that help maintain the existing supply of affordable housing.

The City seeks to maintain the existing supply of affordable housing through measures that keep people in their homes, such as rent control and eviction protections. The City also seeks to ensure that affordable units stay both affordable and habitable, through such strategies as the Rental Assistance Demonstration Program. The City should continue to implement such policies and programs, and seek new strategies that accomplish their goal.

# Policy 2.2.2: Support the conversion of existing housing into permanently affordable housing.

Through the "Small Sites" program, the City is currently seeking to expand the existing supply of affordable housing by purchasing units and making them permanently affordable. The City should continue to implement such programs, and seek new strategies that accomplish their goal.

# Objective 2.3: Ensure that at least 33 percent of new housing is affordable to very low, low, and moderate-income households

Through the adoption of Proposition K in 2014, San Francisco has set a target that 33 percent of all new housing is affordable to very low, low, and moderate income households. The Central SoMa Plan aims to ensure that new housing development meets this target through a number of mechanisms, including affordability requirements on new market-rate housing development and non-residential development and development of publicly-owned sites.

# Policy 2.3.1: Set affordability requirements for new residential development at rates necessary to fulfill this Objective.

Housing in San Francisco is some of the most expensive in the nation, and new housing is unaffordable to a large percentage of the population. To promote income diversity of residents living in new housing, the City requires market-rate housing projects to provide affordable housing by paying a fee or, in the alternative, providing on-site or off-site affordable housing. Within the Plan Area, these affordable housing requirements should be set to ensure that that market-rate housing projects contribute their fair share towards meeting the City's overall affordability targets.

#### Policy 2.3.2: Require contribution to affordable housing from commercial uses.

Commercial uses, such as offices, hotels, and retail, generate a demand for a range of housing types, including affordable housing. The City already requires commercial development of 25,000 square feet or more to contribute to the development of affordable housing (typically through the payment of a fee). The

City should continue requiring that these commercial developments contribute to the development of affordable housing, and facilitate additional mechanisms to do so, such as provision of land for affordable housing.

# Policy 2.3.3: Ensure that affordable housing generated by the Central SoMa Plan stays in the neighborhood.

New residential and commercial development in the Central SoMa Plan area will generate a substantial amount of affordable housing, either by paying a fee to the City, building it directly (within the building or nearby) or dedicating land for the City to build on. To fulfill the goal of maintaining the diversity of residents, it is necessary that any fees collected by the City be invested within or near the neighborhood. Additionally, any land dedicated to the City for affordable housing should similarly be within or near the neighborhood.

# Policy 2.3.4: Allow affordable housing sites to sell any unused development rights.

Affordable housing development typically is built to heights of 85 feet or below, where it can benefit from cheaper construction costs. In areas where height limits exceed 85 feet, this means that the affordable housing is not utilizing its full development capacity. The City should support the financial feasibility of affordable housing developments by allowing affordable housing developments to sell their unused development rights.

# Objective 2.4: Support housing for other households that cannot afford market rate housing

There is a large swath of the population whose income disqualifies them from "affordable" housing under existing programs at the federal, state and local levels, but who often cannot afford prevailing prices for market-rate housing. The lack of availability and production of housing affordable to these households is a large factor in the decrease in San Francisco's middle class in recent years.

# Policy 2.4.1: Continue implementing strategies that support the development of "gap" housing.

The development of housing above moderate income is challenging, because such housing lacks access to federal tax incentives – often making it more expensive to build than affordable housing. That being said, the City has developed strategies to create more housing in this "gap," including through funding created through 2015's Proposition A, the 2017 revisions to the affordable housing requirements for market-rate housing development, and down payment assistance loan programs. The City should continue to implement such strategies, and continue to seek new ways that accomplish their goal.

### Objective 2.5: Support housing for a diversity of household sizes and tenures

The diversity of SoMa's housing is not just about incomes, but the size and tenure of households as well. The Central SoMa Plan aims to ensure that new units are reflective of this broad mix.

### Policy 2.5.1: Continue requiring family-sized units.

Central SoMa has traditionally been a neighborhood with a diverse mix of housing sizes, from small single-room-occupancy units to larger homes for families. By contrast, new development often wants to provide mostly smaller units (studios and one-bedrooms) that do not meet the needs of families. The City's current policy in Central SoMa is to require that new residential development contain a high percentage of family-sized units with two or more bedrooms. The City should continue to implement this policy, and seek new strategies that accomplish its goal.

#### Policy 2.5.2: Continue to incentivize rental units.

Rental housing provides greater access to the housing market than for-sale units, which typically require large down payments and long bank loans. Much of San Francisco's housing diversity is attributable to the fact that it is predominantly a rental city – almost two-thirds of households rent their homes. Yet in new housing, for-sale units are often more profitable, which drives the market to produce more of them. Recognizing this, the City has created incentives to produce rental housing, including having lower affordable housing requirements. The City should continue to implement this policy, and seek new strategies that accomplish its goal.

# <u>Objective 2.6:</u> Support services – schools, child care, and community services – necessary to serve local residents

To maintain a diversity of residents it is necessary to provide the services they need; including schools, child care, and community services. The Central SoMa Plan aims to ensure that sufficient amenities are available to residents.

# Policy 2.6.1: Help fund public schools.

The San Francisco Unified School District already collects impact fees from new development. This funding is utilized for capital improvements of existing schools and for new ones, including the proposed new school in Mission Bay. Development in the Plan Area should continue to contribute to the School District's funding.

#### Policy 2.6.2: Help facilitate the creation of childcare facilities.

San Francisco is suffering from a lack of licensed childcare. This is due to a lack of funding and a difficulty in finding space that meets the strict requirements for childcare centers. From the funding

standpoint, the City currently supports the creation of childcare through both the Child Care Impact Fee and the Eastern Neighborhoods Impact Fee. Development in the Plan Area should contribute to child care via these fees. From a space standpoint, the City should work with development in the Plan Area to promote the creation of new, appropriately designed childcare centers.

# Policy 2.6.3: Help facilitate the creation of new community services.

"Community services" include space for non-profit and government organizations that provide services to the community, such as health clinics and job training. The City should support these uses in Central SoMa, including creation of an impact fee on new development to help provide community facilities and working with the Mayor's Office of Housing and Community Development to site those resources.

#### Goal #3: Facilitate an Economically Diversified and Lively Jobs Center

#### **CONTEXT**

SoMa has been a commercial center for San Francisco for well over a century. Historically an industrial district, such businesses now sit cheek by jowl with offices, retail, hotels, and entertainment venues. This combination creates an environment that is both incredibly lively and unique in San Francisco.

Moving forward, Central SoMa is also well positioned to be a center for job growth. As discussed in Goal #1, it is well located, being served by some of the region's best transit and having a lot of developable land. Much of that demand will be for office-oriented jobs, particularly in the "knowledge-sector" industries that drive our economy. However, in allowing for that growth it is important that the neighborhood maintains and grows its other sectors. By doing so it can sustain its unique diversity of economic activities and the liveliness that SoMa is known for.

#### **OBJECTIVES AND POLICIES**

The Objectives and Policies below are intended to fulfill the goal of facilitating an economically diversified and lively jobs center.

#### Objective 3.1: Ensure the Plan Area accommodates significant space for job growth

As discussed in Goal #1, San Francisco has an affordability crisis for both residential and non—residential uses. This crisis is due to robust regional economy and commensurate demand for commercial space for those jobs and housing for the workers. Previous City planning efforts have attempted to address the housing crisis by identifying areas to meet our housing needs – including over 100,000 units by 2040.

By contrast, previous planning efforts have not identified areas to meet the expected jobs growth of at least another 100,000 jobs in the same timeframe. Accommodating these jobs in transit-rich job centers has important social, economic, and environmental benefits. Being in job centers enables the companies and workers to benefit from the synergies of co-location and infrastructure. Locating jobs near transit reduces car usage and thus greenhouse gas emissions and traffic congestion – even to a higher degree than locating housing near transit (commuters are most likely to use transit when stations are very close to their jobs than when transit is very close to their homes but their jobs are more distant).

Central SoMa is well positioned to accommodate a substantial amount of jobs that would otherwise go to more suburban, car-oriented locations. The Plan Area has some of the best transit in the region, being proximal to two regional train lines (BART and Caltrain), Muni Metro (including the under-construction

Central Subway), and myriad regional and local bus lines. By being located between the existing jobs centers of downtown and Mission Bay, the Plan Area not only is proximal to other jobs, but actually better ties those two areas together. The 2017 update to Plan Bay Area even more greatly emphasizes San Francisco as a preferable place regionally to grow jobs as well as housing, and within the City this Plan Area sits within a regionally-recognized Priority Development Area that is particularly ideal for jobs compared to other parts of the City and region. The success of the region in meeting its state-mandated environmental (i.e., GHG) goals and its mobility goals hinges on directing job growth to these transit-served areas.

While accommodating the growth of jobs is important, it is just as important that these are "good jobs" that pay a living wage. Many of the office jobs in the tech sector and even the PDR jobs are certain to be good jobs, particularly in that they pay well relative to education. However, it is important that the City supports good jobs across all sectors, including construction workers, hotel workers, and other professions.

# Policy 3.1.1: Require non-residential uses in new development on large parcels.

Many of the parcels of land in Central SoMa are quite large – reflecting its industrial heritage. And like industrial development of the past, modern companies seek buildings with large floors, which facilitate flexibility and intra-company communication. Given the limited availability of such large parcels in the city near excellent local and regional transit, and the need to identify appropriate transit-served space for job growth, the City should promote non-residential development at these locations. Even if circumstances, such as market or broader regulatory factors, require forgoing near-term development on these major parcels, ensuring that these parcels are "land-banked" for significant jobs-oriented development is a necessary long-term strategy for the economic and environmental health of the city and region. These large parcels need not be exclusively non-residential, but they should feature a significant percentage (e.g. at least half) of non-residential and job space.

#### <u>Policy 3.1.2: Limit restrictions on non-residential development.</u>

Central SoMa includes areas whose zoning precludes non-residential development beyond ground floor retail, so as to direct new development towards being residential. While housing is still appropriate in these locations, the City should support the development of significant non-residential uses in these areas as well, given their adjacency to the downtown and to excellent transit (including Central Subway and Caltrain).

#### Policy 3.1.3: Support living wage jobs across all sectors

The City already implements multiple programs that facilitate living wage jobs for workers. This includes job training programs to help prepare local residents for jobs in growing sectors such as construction, health care, hospitality, and technology. This also includes the City's First Source Hiring Program (which

requires that developers, contractors, and employers utilize good faith efforts toward employing economically disadvantaged San Franciscan residents in new entry-level positions on applicable projects) and Local Hire program (that requires hiring of local residents for locally-funded construction projects). The City should continue to implement such policies and programs, and seek new strategies that accomplish their goal, such as working to support unionization of hotel workers and implementation of 2017 Assembly Bill 73, which allows streamlined approval of certain residential projects that pay prevailing wage to construction workers.

#### Objective 3.2: Support the growth of office space

About 60 percent of all jobs in the city are located in offices – and the percentage is growing (in keeping with national trends). There is a wide range of jobs that utilize office space, including technology, non-profits (civic, advocacy, community service, research), legal, finance, and the administrative side of all industries, just to name a few. Additionally, a lot of other jobs, including many scientific and "hands-on" kinds of jobs depend on significant amounts of office space as part of their operations to function effectively.

# Policy 3.2.1: Facilitate the growth of office.

The City should support the development of office space in Central SoMa. Office space typically has a high amount of jobs per square foot, and thus benefits from proximity to the neighborhood's excellent transit. This office space can also support the success of these knowledge-sector companies that are driving the overall economy (including the need for local-serving jobs throughout the city, like health care, education, and retail). Increasing the supply of office space will also support non-profits and other organizations that have been challenged to find space in the city, forcing some to move elsewhere in the Bay Area (such as Oakland) or out of the region altogether.

# Objective 3.3: Ensure the removal of protective zoning does not result in a loss of PDR in the Plan Area

The production, distribution, and repair (PDR) sector is critical to San Francisco. Companies in the PDR sector tend to provide high-paying jobs for people without a four-year college degree. PDR also provides economic diversity and therefore greater ability to weather recessions. PDR companies also serve the needs of local residents and businesses – after all, you cannot offshore your auto repair or your parcel delivery service.

As discussed above, SoMa's legacy is as a home for blue-collar jobs. Over the decades, the nature of the economy – local, regional and national – has changed, being more service-oriented than production-oriented. The PDR sector in Central SoMa is emblematic of the neighborhood's cultural history.

# Policy 3.3.1: Maintain zoning that restricts non-PDR development in certain locations.

Central SoMa contains substantial areas that protect PDR uses by not allowing office or housing. As discussed in Goal #1, the Plan is proposing to allow new development in much of this area. However, the City should maintain some of this PDR-protective zoning along the freeway west of 4th Street, because of its proximity to other PDR areas to the west and lot configuration and location that is challenging for other development.

# Policy 3.3.2: Limit conversion of PDR space in formerly industrial districts.

The Central SoMa Plan is intended to facilitate the development of new construction of housing and office in areas where they currently are not allowed. However, where existing buildings are to remain in these areas, the City requires (through approval of Proposition X in 2016) that some amount of PDR space are maintained. Similarly, when new buildings are constructed, the City requires that some amount of replacement PDR space is provided. The City should continue to maintain the requirement to maintain and/or provide PDR space.

# Policy 3.3.3: Require PDR space as part of large commercial development.

Given the amount of new development expected, maintaining the existing PDR presence in Central SoMa will necessitate requiring PDR space as part of new development, regardless of whether PDR space exists on the site prior to redevelopment. Such PDR space can be designed to be highly compatible with large commercial space, given the larger floors, building materials that are less conductive of sound and vibration, and higher tolerance for truck deliveries at all hours. The City should consider alternative means of satisfying this requirement, such as allowing off-site construction of PDR space and/or protection of existing PDR space at risk of displacement due to being located in districts that do not protect PDR.

# Policy 3.3.4: Provide incentives to fund, build, and/or protect PDR.

Existing measures to support PDR include protecting industrial land, providing technical and real estate assistance to PDR businesses, funding arts organizations and programs through the existing 1% Art Program's Public Art Trust, and supporting new construction through creative mechanisms that leverage local and federal funding. The City should continue its commitment to the PDR sector, and explore new strategies to build and/or protect PDR space, such as requiring higher ceiling heights in development containing PDR.

# Objective 3.4: Facilitate a vibrant retail environment that serves the needs of the community

Central SoMa already contains a diversity of retail uses, including stores, restaurants, and personal services like beauty salons and dry cleaners. These help meet the needs of residents, workers, and visitors. They also provide a level of positive activity on the streets that make them safer and more pleasant.

# Policy 3.4.1: Allow retail throughout the Plan Area.

Currently, retail uses can be located anywhere in the Plan Area, and this allowance should continue.

# Policy 3.4.2: Require ground-floor retail along important streets.

Retail uses are currently required at the ground floors of buildings on 4th Street between Bryant and Townsend Streets, and on 6th Street between Market and Folsom Streets. The City should extend this requirement along important pedestrian thoroughfares, including Folsom Street and the rest of 4th Street.

# Policy 3.4.3: Support local, affordable, community-serving retail.

One of the many unique characteristics of the neighborhood is its diversity of retail offerings, in terms of types, prices, and independence. By contrast, new development often will seek to fill its retail space with chain stores, businesses aimed at higher income clientele, and/or businesses that cater to tourists and other visitors. While such uses have a place in the neighborhood, the City should ensure that there is also space for those retail uses that are local, contribute to neighborhood character, affordable, and/or community serving. This should be done by considering limitations on formula retail and stand-alone big box stores and by requiring micro-retail in larger development sites.

#### Objective 3.5: Support development of hotels

Hotels are important to the wellbeing of San Francisco – enabling our tourism sector to flourish while also supporting important civic functions through room taxes. Simultaneously, hotels can make very good neighbors, providing lively ground floors, near 24-hour activity, and customers for local shops and restaurants. Hotels are particularly important in Central SoMa, given the area's proximity to the Moscone Convention Center and its transit accessibility.

#### Policy 3.5.1: Allow hotels throughout the growth-oriented parts of the Plan Area.

Currently, there are parts of the Plan Area where hotels are not permitted, even if they otherwise allow residential and commercial growth. Where hotels are permitted, they are typically restricted to "boutique" sizes of 75 rooms or less. However, the City is in need of multiple new hotels to meet demand, particularly new "conference sized" hotels of at least 500 rooms plus meeting facilities. As such, the City should support increasing the area where hotels are permissible to include those areas where new growth is anticipated, and to remove the cap on room count.

### Objective 3.6: Recognize the importance of nightlife uses in creating a complete neighborhood

Nightlife is an essential part of what makes San Francisco a lively, world-class city. SoMa has a long tradition of being a destination for nightlife, reflecting its central location and industrial legacy with flexible building types, historically cheaper rents and relatively fewer residential neighbors. Even as the neighborhood evolves, it is important to ensure that these uses can continue to thrive as a place for people to have fun, while being mindful of the potential for conflicts between these and sensitive uses like housing.

# Policy 3.6.1: Allow nightlife where appropriate.

Currently, many nightlife uses are permitted in much of the Plan Area, including restaurants, bars, and venues for arts performances. Nightclubs are permitted in the area west of 4th Street and south of Harrison, and are permissible with a Conditional Use Permit in much of the rest of the neighborhood. The City should support continuing allowances for nightlife uses.

# Goal #4: Provide Safe and Convenient Transportation that Prioritizes Walking, Bicycling, and Transit

#### CONTEXT

Central SoMa is served by a widely spaced grid of major streets that form large blocks, often subdivided by narrow streets and alleys in patterns that vary from block to block. While the narrow streets and alleys typically serve only very local needs, the continuous grid of major streets connects city neighborhoods and links the city to the region via Interstates 80, 280 and 101. The major streets in SoMa have multiple lanes, widely spaced traffic signals, and are often one-way – all strategies to move automobiles and trucks through the district at rapid speeds.

While the existing street pattern still works for traffic circulation in off-peak hours, as traffic congestion has worsened over the decades, these streets are now often snarled with automobiles, trucks, transit, and taxis/ridesharing services. The resulting traffic is a substantial source of air and noise pollution and disproportionate rates of traffic injury, degrading the quality of life for residents, workers and visitors to the area.

Whether at congested times or not, the present design of the major streets does not serve pedestrians well and will certainly not accommodate the pedestrian needs of the new residents, workers and visitors contemplated by this Plan. Design that primarily accommodates the needs of motor vehicles relegates the needs of people walking to a secondary status. The result is unsafe and unpleasant conditions for pedestrians: many sidewalks do not meet minimum city standards; signalized or even marked crosswalks are few and far between; many crosswalks at major intersections are closed to pedestrians; and long crossing distances increase exposure to traffic. The combination of high traffic speeds and volumes and poor pedestrian infrastructure is reflected in the high rate of pedestrian injuries seen throughout the Plan Area.

The existing conditions are also quite poor for people riding bicycles, and discourage others from cycling in this neighborhood. On most streets, bicycles are expected to share lanes with much heavier and faster moving motor vehicles. Where bicycle lanes exist, they place cyclists between moving traffic and parked cars and do not protect cyclists from right-turning vehicles at intersections. Insufficient facilities for people riding bicycles are reflected in the high rate of injuries to bicyclists seen throughout the Plan Area.

For people on transit, the story is more mixed. The Plan Area is well served by regional transit systems with dedicated rights-of-way, such as BART and Caltrain. Transit service to the neighborhood will be greatly improved with the completion of the Central Subway project, providing frequent and rapid north-south service through the heart of Central SoMa. Myriad local and regional bus lines serve the area. However, those buses that share the street network with other vehicles are often delayed by traffic.

As San Francisco continues to grow, conditions will only worsen unless substantial changes are made both to the design of the streets and to the way people travel. The Central SoMa Plan provides a timely opportunity to rethink how people get to and move through the neighborhood. Pedestrian improvements combined with traffic calming could enhance both livability and public health. With a comprehensive network of high-quality bicycle routes, the area's flat topography and relatively good weather could encourage more bicycling, relieving some demand on transit and for additional car trips. The dense network of transit options makes the neighborhood a great candidate for even higher ridership, if proper measures are put into place to enhance the reliability and speed of transit. As well, while the neighborhood continues to grow, investment in additional capacity and new connections will be needed to enhance and expand the existing transit network to meet the needs of the future. All of these improvements rely on shifting the way people travel from private automobile into these other modes.

The goal of providing safe and convenient transportation in Central SoMa is admittedly daunting, considering the existing conditions. Fortunately, several other complementary strategies being implemented or undertaken by the City support this effort, in both the near and long term, including:

- The Better Streets Plan, which facilitates improvements to sidewalks and other pedestrian amenities;
- The Bicycle Plan, which delivers improvements in the bicycle network;
- Vision Zero, which provides infrastructure improvements at key locations designed to minimize conflicts between motor vehicles and people walking and bicycling;
- Muni Forward, which implements local transit improvements;
- The aforementioned Central Subway, which will connect BART and Caltrain (in addition to running from Chinatown to the Bayview);
- The electrification of Caltrain, which will facilitate more frequent service;
- The implementation of High Speed Rail service to San Francisco, creating convenient connections between the economic centers of the State; and
- The implementation of the City's Transportation Demand Management program.

Multiple major studies and transportation planning efforts will inform future transportation investment. These studies will identify future investments necessary to support the continued evolution of SoMa and prioritize the public benefit resources that come out of the Plan. These include:

- Connect SF: This effort, launched in 2016, will produce a 50-year vision of the City's transportation network and will culminate in a new, updated Transportation Element of the General Plan and a refreshed set of major investment priorities.
- Core Capacity Study: This regional study led by the Metropolitan Transportation
   Commission (MTC) was started in 2015. It is investigating near, medium and long-term
   strategies to meet the growing needs of transportation connections between San Francisco
   and the East Bay (i.e., the Transbay corridor) as well as core aspects of travel to and from the
   "Core" of San Francisco (which includes downtown, SoMa, and Mission Bay).

# **OBJECTIVES AND POLICIES**

The Objectives and Policies below are intended to fulfill the goal of providing safe and convenient transportation that prioritizes walking, bicycling, and transit.

# Objective 4.1: Provide a safe, convenient, and attractive walking environment on all the streets in the Plan Area

As a major convention and tourism destination, employment center, and residential area, Central SoMa attracts thousands of people daily, the overwhelming majority of whom will either begin or end their trip as pedestrians. And as anticipated development occurs, new workers, visitors and residents will join the thousands already there and place additional demand on the already inadequate pedestrian infrastructure. A transformation of the streets and sidewalk will be required to accommodate people on foot and give them enjoyable paths to travel, linger, shop, and socialize. Streets are not just for movement, but for slowing down to socialize and take in the rhythms of the City. A complete, high quality, walking network is necessary to make all aspects of the transportation system function well.

# Policy 4.1.1 Ensure streets throughout the Plan Area are designed in accordance with the City's Vision Zero policy.

Vision Zero is San Francisco's road safety policy. The City adopted Vision Zero as a policy in 2014, committing to build better and safer streets, educate the public on traffic safety, enforce traffic laws, and adopt policy changes that save lives. The goal is to create a culture that prioritizes traffic safety and to ensure that mistakes on roadways do not result in serious injuries or death. The result of this collaborative citywide effort will be safer more livable streets as San Francisco works to eliminate traffic fatalities by 2024. Vision Zero recommends that streets be improved with safety treatments that include but are not limited to: new traffic signals; leading pedestrian intervals; paint treatments such as continental crosswalks; corner sidewalk extensions; turn restrictions; protected bicycle facilities and audible/accessible pedestrian signals. The City should implement all improvements in Central SoMa in keeping with the vision and strategies of Vision Zero, with particular focus on any High Injury Corridors.

# Policy 4.1.2: Ensure sidewalks on major streets meet Better Streets Plan standards.

Adequate sidewalk width is an essential ingredient in making walking a safe, convenient, and attractive transportation option. In addition to accommodating pedestrian movement, sidewalks should be wide enough for amenities such as trees or other landscaping and fixed or moveable seating. The Better Streets Plan recommends fifteen feet as the optimal sidewalk width for most major streets in the Plan Area, with twelve feet as the minimum. Some locations that attract extremely high pedestrian volumes (e.g. next to transit stops or large office buildings) should have even wider sidewalks than fifteen feet in order to maintain safe and pleasant walking conditions. Most major streets in the Plan Area do not meet even the minimum recommended sidewalk width. The City should improve the major streets such that they all meet Better Streets Plan standards.

#### Policy 4.1.3: Prohibit new curb cuts on key major streets and limit them elsewhere.

In sensitive places, access to parking and loading degrades the pedestrian experience, transit operations, bicyclist safety, and general circulation. Additionally, curb cuts remove valuable sidewalk space for trees, bicycle parking, landscaping, and other amenities. For these reasons, curb cuts should be limited along major streets, and off-street parking and loading should be accessed from alleys and narrow streets, where conflicts are reduced.

### Policy 4.1.4: Provide signalized crosswalks across major streets.

Long distances between crosswalks inconvenience people walking and reduce the viability and attractiveness of walking as a transportation option. They also provide powerful incentives for some pedestrians to risk crossing against traffic, and are thus a serious safety concern. The current practice of providing signalized crosswalks at intersections of two major streets means that crosswalks are usually over 800 feet apart on major east-west streets, and 550 feet apart on major north-south streets. North of Market Street, an area renowned worldwide for its walkability, crosswalks are at most 425 feet apart in the east-west direction and not more than 275 feet apart in the north-south direction. To create a more pedestrian-friendly environment, the City should provide an additional signalized crosswalk roughly halfway between each major intersection, wherever possible. This would produce distances between crosswalks roughly equivalent to those found north of Market Street. In addition, providing crosswalks at the intersections of major and narrow streets would enhance the role of the narrow streets in the pedestrian network.

# Policy 4.1.5: Ensure there are crosswalks at all signalized intersections.

Several signalized intersections of major streets in the area prohibit people walking from crossing one leg of the intersection, resulting in inconvenient and potentially unsafe detours for pedestrians in dense areas and along major corridors, such as 3rd and 4th Streets. Existing City policy recommends opening such closed crosswalks. The City should open closed crosswalks in the Plan Area whenever possible.

# Policy 4.1.6: Ensure there are safe intersections at freeway ramps.

The Plan Area has five freeway ramps: four serving I-80 at each intersection of 4th, 5th, Harrison, and Bryant Streets, and one serving I-280 at 6th and Brannan. Each of these intersections presents challenges, as cars used to traveling unobstructed at rapid speeds suddenly enter a street grid with more complex traffic patterns and must be attentive to people walking and bicycling. The City should work with Caltrans to improve these transitions to better serve the needs of all modes of transportation.

Policy 4.1.7: Provide corner sidewalk extensions to enhance pedestrian safety at crosswalks, in keeping with the Better Streets Plan.

Sidewalk corner extensions ("bulb-outs") shorten the length of crosswalks and make pedestrians waiting to cross more visible to drivers. The Better Streets Plan recommends installing sidewalk corner extensions on certain street types to enhance safety and to provide additional space for amenities such as benches and landscaping. The City should work to implement this recommendation of the Better Streets Plan.

Policy 4.1.8: Ensure safe and convenient conditions on narrow streets and alleys for people walking.

SoMa's narrow streets and alleys provide an important, quieter alternative to walking on the busier major streets. Yet many of these streets do not have inviting environments for people on foot, including insufficient (or even absent) sidewalks. On these streets, the City should enhance and improve the experience for people walking.

Policy 4.1.9: Ensure there are street trees and street furnishings on sidewalks wherever possible, in keeping with the Better Streets Plan.

Landscaping and street furnishings, such as fixed or moveable seating, are important in creating an inviting environment for walking and public life. The Better Streets Plan discusses strategies for locating amenities to create attractive and functional pedestrian environments. The City should continue implementing its recommendations in the Plan Area.

Policy 4.1.10: Expand the pedestrian network wherever possible through creation of new narrow streets, alleys, and mid-block connections.

Existing City policy and zoning regulations require midblock paths through large lots in certain zoning districts. These requirements should be retained where they exist and extended to any new zoning districts created in Central SoMa.

<u>Policy 4.1.11: Use public art, lighting, and other amenities to improve the pedestrian experience beneath elevated freeways.</u>

The unwelcoming environment beneath the freeway creates an imposing physical and psychological barrier that divides the Plan Area into two halves. This noisy, dark, car-dominated environment makes walking from one side of the freeway to the other an unpleasant or even intimidating experience. The City

should use public art, enhanced lighting, and other streetscape amenities to help improve this dreary condition. To facilitate the addition of art, the City should also encourage new development to locate their required public art in this area.

# Objective 4.2: Make cycling a safe and convenient transportation option throughout the Plan Area for all ages and abilities

As a mode of transportation, bicycles have many advantages: they require no fuel, produce no emissions, and facilities to accommodate their use are generally less expensive and space intensive than other transportation modes. Central SoMa (and SoMa in general) is flat, sunny, and well situated for bicycle travel, and thus has a much higher bicycle mode share than other parts of the City despite poor cycling infrastructure. The use of bicycles can be increased with the provision of a comprehensive network of safe and convenient bike routes, as well as destination amenities such as secure parking and shower facilities.

Policy 4.2.1: Ensure that the bicycle network is in accordance with the City's Vision Zero policy and Bicycle Strategy.

Within the Plan Area, as of 2017 there are bicycle lanes on 2nd, Howard, Folsom, and Townsend Streets. These bicycle routes within and leading to the Plan Area should be provided with best-practice safety features in accordance with the City's Vision Zero policy and Bicycle Strategy, including but not limited to protected bicycle lanes, dedicated signals at signaled intersections, turn boxes, and high-performance pavement materials and signage.

Policy 4.2.2: Minimize gaps in the existing bicycle network by providing bicycle routes through the Plan Area, designed for safety in accordance with the City's Vision Zero policy and Bicycle Strategy.

In order to ensure that cycling is an attractive transportation option, people must be able to cycle close to their destination safely. In the north-south direction, the bicycle network as of 2017 includes two-way facilities on 2<sup>nd</sup> and 5<sup>th</sup> Streets, which are more than half a mile apart. Given the density of housing, jobs and visitor destinations in the area, this gap should be filled with new routes on 3<sup>rd</sup> and/or 4<sup>th</sup> Streets. In the east-west direction, the bicycle network as of 2017 includes two-way facilities on Townsend Street and on the Folsom/Howard couplet, which similarly are more than half a mile apart. This gap should be filled, potentially with a new two-way route on Brannan Street. All new bicycle routes should be provided with state-of-the-art safety features in accordance with the City's Vision Zero policy and Bicycle Strategy, with particular focus on any High Injury Corridors, including but not limited to protected cycle tracks, dedicated signals at signaled intersections, turn boxes, and high-performance pavement materials and signage.

Policy 4.2.3: Provide additional bicycle infrastructure, such as bicycle parking, to support ridership.

In addition to safe and convenient cycling routes, increasing the proportion of trips taken by bicycles depends on other supportive facilities including bicycle parking. The City should study additional methods for increasing on- and off-street bicycle parking. Space needs for bike-sharing stations should also be considered a key component in the design of streets as well as major new developments and open spaces.

#### Objective 4.3: Ensure that transit serving the Plan Area is adequate, reliable and pleasant

Public transportation is fundamental to accommodating the movement of large populations of workers and residents to, within and through the City. The levels of density and activity proposed for Central SoMa are possible only when the majority of its workers, visitors, and residents use transit to move about. A circulation network that prioritizes transit will support the creation of the public spaces, walking environment and bicycle network that are envisioned for the area. Moreover, several Central SoMa streets are part of the central hub of San Francisco's and the region's transit network, and service delays or problems in the Plan Area can radiate throughout the network. For these reasons it is critical to facilitate transit movements in the area.

#### Policy 4.3.1: Provide a robust network of lanes that are exclusively for transit.

Dedicated transit lanes expedite surface transit movement, improve transit travel time, and support more efficient operating costs by allowing for more reliable and consistent headways, especially during peak hours. Existing dedicated transit lanes within the plan area are located along portions of 3rd, 4th and Mission Streets. The City should provide new dedicated transit lanes on other major streets in the Plan Area as necessary. Such dedicated transit lanes should be designed with "self-enforcing" elements, wherever possible, to discourage or prevent use by unauthorized private vehicles. These include curbs, channelizers and colored or textured pavements.

# Policy 4.3.2: Support funding for maintaining a state of good repair of the existing fleet and infrastructure.

As the Plan Area develops, it will contain a higher percentage of the city's jobs and residents than it does today. As such, it should contribute commensurately to ensuring that the existing fleet and infrastructure is able to move those workers and residents throughout the city.

# Policy 4.3.3: Support funding to implement the Muni Forward program.

The Muni Forward program is the City's ongoing effort to modernize and rationalize the transit system, including an emphasis on the most heavily traveled lines. Many of these heavily traveled lines serve Central SoMa. As such, new development in the Plan Area should contribute their share towards implementing the Muni Forward program.

#### Policy 4.3.4: Support funding to meet future needs for local and regional transit service to the Plan Area.

As a jobs center, a substantial portion of workers coming to Central SoMa will do so from the surrounding counties. Many of these workers will rely on transit systems that even today are facing capacity constraints – including BART, which is the regional transit workhorse, especially in the Transbay corridor. Caltrain too, which directly serves the Plan Area, is straining under booming ridership. As such, development in Central SoMa should support necessary transit investments, serving as a source of local money to advance critical improvements in expanding service and capacity to serve SoMa and to leverage larger regional, state, and federal contributions for major projects.

Policy 4.3.5: Study adjustment of transit services to serve the demand from the increase in jobs and housing in the neighborhood.

As the area develops, transit service needs are likely to evolve as well. As such, the City should study adjustments to the transit network and levels of service to the Plan Area to ensure that it adequately serves evolving needs, particularly in the area south of the freeway, which is expected to experience the most growth and transformation from low-intensity to high-density uses.

#### Objective 4.4: Encourage mode shift away from private automobile usage

Implementing the Objectives above can provide the physical improvements necessary to encourage efficient and environmentally sustainable modes of transportation, and commensurate reduction in private automobile trips. This mode shift will also require providing only as much parking as is appropriate for the urban context and availability of transportation alternatives. Other strategies should also provide incentives to choose more sustainable modes of transportation.

#### Policy 4.4.1: Limit the amount of parking in new development.

The availability and price of parking play an important role in individual mode choice – plentiful and cheap parking encourages automobile use. Existing off-street parking maximums should be retained and strengthened, reflective of the plentiful availability of transit options and investments planned and underway.

Policy 4.4.2: Utilize Transportation Demand Management strategies to encourage use of alternatives to the private automobile.

The City has successfully used Transportation Demand Management (TDM) tools in the downtown area to achieve very high pedestrian, transit and bicycle mode shares, and in 2017 expanded TDM requirements to the whole city. Development in Central SoMa should employ TDM measures for all new development, such as parking management and pricing, free or discounted transit passes, coordination of

private shuttle services, and coordination of car sharing and bicycle sharing distribution, discounts, and related programs.

### Objective 4.5: Accommodate regional, through, and delivery traffic where necessary, but mitigate the impacts of such traffic on local livability and circulation

For the foreseeable future, some streets in Central SoMa will serve as citywide and regional auto connections, mainly because of their relation to freeway access points. There is also pressure on the streets caused by demand from ride sharing and e-commerce. These important demands on the street should be balanced with other necessary street functions.

Policy 4.5.1: Maintain the ability of certain streets to accommodate through-traffic while ensuring they meet minimum needs for safety and comfort of all road users.

Bryant and Harrison Street should continue to accommodate through-traffic in SoMa. However, increasing livability and protecting local circulation on these streets may require some reduction in vehicle capacity, a reduction that may to a certain extent be balanced by shifting local travel to other modes.

#### Policy 4.5.2: Design buildings to accommodate delivery of people and goods with a minimum of conflict.

The movement of people and goods will continue to be important in the neighborhood. The rise of ride sharing has created new demands to accommodate convenient loading at both residential and non-residential buildings. The uptick in internet sales means residential buildings will need to accommodate increased deliveries. Additionally, Central SoMa will continue to be a neighborhood with many businesses, and these businesses will need loading capacity for goods. All of these trends are supportive of the goal of enabling people to live without private automobiles. The City should ensure that loading is considered and prioritized in the context of street redesign projects and on-street parking management. Off-street loading facilities, particularly for larger projects, should not compromise the interface of buildings with the public realm.

#### Goal #5: Offer an Abundance of Parks and Recreational Opportunities

#### CONTEXT

Central SoMa currently suffers from a shortage of public parks and recreational opportunities relative to number of residents, workers and visitors to the area. This is largely due to its industrial history. Within the Plan Area there is only one outdoor recreational space: South Park. There are also smaller indoor and outdoor passive spaces as well as private indoor gyms. Importantly, there are three large public facilities just outside the Plan Area that serve the people of Central SoMa: Yerba Buena Gardens, Gene Friend Recreation Center, and Victoria Manalo Draves Park. Given the superior public transit in Central SoMa, area residents have access to a broad range of other recreational opportunities in the City. However, given the length of blocks and limited number of facilities, substantial portions of the Plan Area lack easy access to playgrounds, public sports courts, and quiet spaces for more contemplative activities.

By increasing the population in Central SoMa, the need for parks and recreational opportunities will only increase. Fortunately, the Central SoMa Plan presents an excellent opportunity to build new parks and recreational facilities, provide the funding to maintain them, and the activity to keep them well used. Seizing these opportunities will require dedicated and strategic focus.

#### **OBJECTIVES AND POLICIES**

The Objectives and Policies below are intended to fulfill the goal of offering an abundance of parks and recreational opportunities in Central SoMa.

#### Objective 5.1: Maximize the benefit provided by existing parks and recreational facilities

The existing parks in and around Central SoMa, though modest in size, provide important resources. However, they will need investment to enhance their long-term viability. It is also likely that new parks and recreational opportunities will not be built until several years after adoption of the Plan. Therefore, it is necessary to ensure that existing parks and recreational centers are optimized.

#### Policy 5.1.1: Support funding for the rehabilitation of Gene Friend Recreation Center.

The Gene Friend Recreation Center is a park and recreational center at the northwest corner of 6th and Folsom Streets, just outside the Plan Area. It serves the residents and workers of SoMa with indoor and outdoor basketball, weight room, lawn area, playground, and indoor space for dancing, art, and events. The Recreation and Parks Department is currently developing a renovation plan to update the facilities and increase capacity. As an important resource for the community, new development in Central SoMa should contribute to the funding of this important project.

Policy 5.1.2: Support funding for improved programming at Victoria Manalo Draves Park.

Victoria Manalo Draves Park lies half a block west of the Plan Area between Folsom and Harrison Streets. At 2.5 acres, the park is the largest green space in the SoMa neighborhood and enjoys abundant sunlight due to its southern orientation and wide street frontages. Despite the opportunity, it is currently not being utilized to its full potential, often due to a lack of programming and other forms of activation. Added density will increase the demand for outdoor recreation and green spaces. To best utilize this resource, new development in Central SoMa Plan should contribute funding to the programming and reconfiguration of this park in order to maximize active uses.

#### Policy 5.1.3: Explore funding for the rehabilitation of Yerba Buena Gardens.

Yerba Buena Gardens the name for a series of parks, recreational spaces, and cultural amenities built atop the Moscone Convention Center, spanning the two blocks between 3<sup>rd</sup> Street and 4<sup>th</sup> Street from Mission Street to Folsom Street, as well as additional space north on the north side of Mission Street. Recreational amenities in Yerba Buena Gardens include large plazas, lawns, gardens, a playground, a bowling alley, a skating rink, and a historic carousel. These amenities directly serve the northern part of the Plan Area, in addition to being a regional and even international attraction.

At the time of the writing of this Plan in 2017, responsibility for maintenance, capital investment, and operations of Yerba Buena Gardens is being transferred from the Office of Community Investment and Infrastructure (successor to the Redevelopment Agency) to other City agencies. This transfer includes the loss of some existing funding streams and uncertainty about future funding streams. As the City identifies and implements funding strategies for Yerba Buena Gardens, it should explore the role of new development in Central SoMa in contributing to the lasting wellbeing of this world-class attraction.

#### Policy 5.1.4: Explore additional strategies to fund existing parks and recreation centers.

In addition to City money, there are often other sources available to fund existing parks and recreation centers. This includes federal and state funding, as well as other grants and potential partnerships. The City should explore ways to receive this money in support of the parks and recreation centers that serve Central SoMa.

#### Objective 5.2: Create new public parks

New public parks in Central SoMa are needed to provide much needed green space, a respite from the busy streets, and opportunities for active recreation for children, adults, and even dogs.

Policy 5.2.1: Create a new public park in the highest growth portion of the Plan Area.

Most of the new development of jobs and housing proposed by the Plan is slated to occur in the southwest portion of the Plan Area, generally between the I-80 freeway and Townsend Street west of 3rd Street. Currently, this area does not have any public parks. The City has identified an opportunity for a park on the block bounded by 4th, 5th, Bryant, and Brannan Streets making use of the publicly-owned parcel at 639 Bryant Street, which is used by SFPUC as a storage lot. A park on the interior of this site could, like South Park, be accessed by numerous streets and alleys and activated by adjacent uses such as ground floor retail and PDR. The City should work towards the creation of a park at this location.

#### Policy 5.2.2: Create a new linear park along Bluxome Street between 4th and 5th Street.

Bluxome Street between 4th and 5th Streets offers an opportunity to repurpose underutilized street right-of-way as a new park. Bluxome Street is functionally an alley and does not serve major circulation purposes, but is extraordinarily wide (70') compared to other SoMa alleys (typically 35'-40'). The wide street is currently devoted primarily to angled parking. The City should rebalance the right-of-way allocation by expanding the pedestrian area on one side of the street and consolidating the vehicular area to two lanes of traffic and one parallel parking lane. This would allow nearly one-half acre of open space to be created on the block. Coordination with the adjacent development will provide a strong connection to this space and help make it successful.

# Policy 5.2.3: Pursue the creation of a large new park within or near Central SoMa to serve the burgeoning greater SoMa area.

In many neighborhoods, a large multi-acre park serves as the common gathering and recreational center for the whole community and helps define the neighborhood (e.g., Washington Square for North Beach, Alamo Square for the Western Addition, Bernal Heights Park for Bernal, and Dolores Park for the Mission and Castro). These Parks provide relief from the urban environment that only a large space can. Yerba Buena Gardens and Victoria Manalo Draves currently play that role in SoMa, but as the neighborhood grows the need for a new large park will also grow. The City should pursue the creation of such a signature, neighborhood-defining park within the vicinity of Plan Area, such as on a portion of the Caltrain Railyards.

#### Objective 5.3: Create new public recreational opportunities

Public recreational facilities, such as spaces for athletics and cultural activities, are essential outlets for residents and workers to engage in fun, exercise and stimulating activity. Facilities for active recreation, such as basketball courts and skateparks, can be located in parks, but they can also be in buildings or other spaces not suitable for traditional neighborhood parks. As such, with forethought and creativity, there are more opportunities for incorporating recreational facilities into this highly urban area.

<u>Policy 5.3.1:</u> Increase the amount of public recreation center space, including the creation of a new public recreation center.

The Plan Area is presently served by the Gene Friend Recreation Center at 6th and Folsom just outside the Plan boundary. However, as the residential and worker population grows in the greater SoMa neighborhood, there will likely be demand for an additional Recreation Center. The City should pursue the creation of such a facility within or near the Plan Area to serve this expected demand and coordinate the amenities and offerings with those available at Gene Friend.

#### Policy 5.3.2: Develop public recreational facilities under the I-80 freeway.

There is currently ample unutilized land under I-80 between 4th and 6th Streets. With such projects as the SoMa West Skatepark and Dog Run, the City has demonstrated that a public recreational facility under a freeway can simultaneously meet the community's recreational needs and create safer and more pleasant conditions for pedestrians. As such, the City should work with Caltrans to pursue the potential for providing similar facilities underneath I-80.

# Objective 5.4: Utilize the street right-of-way for additional green spaces, gathering and recreational opportunities

In a dense neighborhood such as Central SoMa, it is important to utilize every opportunity to provide respites and gathering spaces. One opportunity to do so is by utilizing space on the narrow streets and alleys, including new mid-block connections.

Policy 5.4.1: Where appropriate, promote pedestrian-only or shared-street design concepts for narrow streets, alleys, and mid-block connections.

Central SoMa's narrow-streets and alleys are important for pedestrian circulation, but often carry a low volume of cars. Even more of these public rights-of-way will be created as part of the development of large parcels in the Plan Area. Where appropriate, these areas should be designed to be pedestrian-only or "shared streets," where vehicular use is minimized. On such streets, the City should increase green spaces and provide amenities for gathering, such as benches and tables. Where streets are fully pedestrian-only, the City could provide additional recreational amenities, such as playgrounds.

Policy 5.4.2: Improve 2nd and Folsom Streets as Green Connections per the City's Green Connections Plan.

The Green Connections plan aims to increase access to parks, open spaces, and the waterfront by envisioning a network of "green connectors" – city streets that will be upgraded to make it safer and more pleasant to travel to parks by walking, biking, and other forms of active transportation. Within the Central SoMa plan area, 2nd and Folsom Streets are identified as Green Connections. These streets should be improved in accordance with the Green Connections Design Toolkit.

# Objective 5.5: Augment the public open space and recreation network with privately-owned public open spaces (POPOS)

Planning Code requirements adopted in the Eastern Neighborhoods in 2008 require all non-residential development to provide open space, but unlike the Downtown, none of this space has been required to be publicly accessible. By contrast, privately-owned public open spaces (POPOS) have been a staple of the downtown for over 30 years, providing important gathering places and interesting public spaces. However, by nature of their upper-floor location and limited hours, their primary function has been to serve the daytime needs of downtown office workers. The Recreation and Open Space Element, updated in 2014, specifically recommends expanding the POPOS requirements outside the Downtown to other mixed use areas, like Central SoMa, in order to augment the open space and recreation system.

# Policy 5.5.1: Require new non-residential development and encourage residential development to provide POPOS that address the needs of the community.

To help address the demand for parks and recreational amenities created by new development, POPOS should be required in new non-residential development and encouraged in new residential development. These POPOS should be designed to help meet the needs of the community through such strategies as being at street level, inviting, open extended hours, and featuring needed amenities like play areas, community gardens and dog runs. The City should preference that these POPOS be open to the sky, except where there are particularly unpleasant environmental conditions, the outdoor space would undermine the experience for people walking, or where they provide an active recreational amenity that will benefit from being indoors. POPOS can also contribute to the environmental sustainability goals by managing storm water and providing other environmental benefits.

# Objective 5.6: Ensure the neighborhood's parks and recreation offerings function as a network and complement the facilities of the broader SoMa area

The implementation of the Objectives and Policies described above will result in a substantial increase in the amount of space dedicated to parks and recreational facilities within Central SoMa. To maximize their value to the community, it is important that these spaces function as a network that systematically addresses needs.

# Policy 5.6.1: Design the parks and recreational opportunities in a systematic manner to serve the community's needs.

There are many different needs that can be addressed by parks and recreation facilities. This includes playgrounds for children of varying age groups, fields and courts for playing sports, dog play areas, multipurpose recreation buildings to serve a variety of activities, and passive spaces for multiple kinds of social gathering and personal time. The parks and recreational facilities currently serving Central SoMa should be programmed to address this diversity of needs that will continue to evolve with time, tastes, and population changes. This would entail developing and implementing a parks and recreation strategy for the Plan Area and/or larger South of Market area. This strategy could identify the neighborhood needs in

the context of both existing and planned facilities and population, as well as identifying potential locations to meet these needs.

#### Goal #6: Create an Environmentally Sustainable and Resilient Neighborhood

#### CONTEXT

Central SoMa is poised to become a truly sustainable (healthy, green, efficient), resilient, and regenerative neighborhood where urban development gives more to the environment than it takes. In such a community, buildings use 100 percent greenhouse gas-free energy (much of it generated within the neighborhood); carbon emissions and fossil fuels are completely eliminated; non-potable water is captured, treated, and re-used within the district to conserve potable water and eliminate waste; nature is a daily experience, with greening and biodiversity thriving on streets, buildings, and parks; and zero solid waste is sent to the landfill.

To achieve this bold vision, the City is committed to advancing livability and environmental performance through innovative and neighborhood-scale systems, projects, and programs. Creative partnerships between residents, organizations, businesses, and government entities help ensure sustainability targets are achieved and progress is tracked over time. The results will be palpable to the daily experiences of people living, working, and visiting the neighborhood, and will place Central SoMa at the forefront of action on global climate change.

All of this will require an intentional and substantial shift from today's conditions and business-as-usual approaches. At a time of ever-increasing awareness of the threats of climate change, considerable greenhouse gas emissions are generated from inefficient and fossil-fuel based energy use in buildings and vehicle transportation. While recent drought conditions have heightened concerns about the City's water supply, a substantial amount continues to be wasted every day through inefficient use and disposal. Reflective of its industrial and auto-dominated history, the neighborhood is severely lacking in quality pedestrian environments and nature. With substantial low-lying areas built on fill, the neighborhood is also at risk from earthquakes and flooding, which could be exacerbated by sea level rise in the long term. And while the City is a world leader in waste diversion from landfills, there is still work to be done at the very local level to achieve our goal of

zero waste. Finally, Central SoMa has been identified by the State's Office of Environmental Health Hazard Assessment's Cal Enviroscreen tool as an area disproportionately exposed to and at risk from high pollution levels, in part because of its proximity to an elevated, regional freeway corridor. Because the area also includes a higher proportion of disadvantaged residents, it is especially important that the Objectives and Policies of the Plan incorporate environmental justice considerations that help protect the community from poor health. These include efforts to improve air quality, as well to create public facilities, facilitate access to healthy food, provide safe and sanitary housing, promote physical activity, and foster civic engagement.

While the litany of environmental challenges is daunting, there is also tremendous opportunity in Central SoMa. Implementation of this Plan will result in a substantial number of new buildings, infrastructure

investment, and public benefits within the Plan Area, leading to dramatic opportunities for significant improvements to environmental quality. Given current State and City regulations, new buildings are required to be greener and more resilient than buildings from earlier eras. However, additional cost-effective regulations for new development, such as living roofs and the use of 100 percent greenhouse gas-free electricity can help ensure that individual projects are environmentally sustainable and resilient to a degree that provides restorative benefits to the larger neighborhood. Similarly, implementation of this Plan will result in a re-envisioning of the streets, sidewalks, and open spaces of the Plan Area—not only to be more vibrant and safer, but also to complement the neighborhood's environmental health and resilience. Strategies include the incorporation of beneficial elements, such as trees, green infrastructure for stormwater management, and energy efficient street lights. Finally, the Plan establishes a framework for innovation, to enable the latest and greatest technologies and design approaches to be applied to the built environment, like passive design and district-scale utility systems that service multiple buildings to heighten efficiencies.

#### OBJECTIVES AND POLICIES TO FULFILL THIS GOAL

The Objectives and Policies below are intended to fulfill the Plan's Goal of creating an environmentally sustainable and resilient neighborhood in Central SoMa.

# <u>Objective 6.1:</u> Develop a comprehensive strategy for creating an environmentally sustainable and resilient neighborhood

In many policy areas, the City is a national and global leader in environmental sustainability and resiliency. That being said, many of the City's policies and programs are implemented independently from one another. Moving from current conditions to an environmentally sustainable and resilient neighborhood will necessitate a huge shift in existing practices across a number of topic areas. Achieving this shift will require the establishment of a comprehensive strategy that can serve as a blueprint over many years of implementation. By focusing on the neighborhood scale, the City can be more targeted and opportunistic than citywide strategies, while benefiting from economies of scale not available at the level of the individual buildings. Coordinated implementation can also leverage neighborhood-scale resources and expertise, by providing a platform for community members, institutions, and businesses to engage with city leaders and utility providers to meet ambitious sustainability goals and tangible quality of life improvements.

Policy 6.1.1: Create an implementing entity within the City. Currently, numerous City departments are involved in implementing disparate strategies aimed at meeting San Francisco's myriad of environmental sustainability and resiliency goals. Neither the goals nor the strategies are typically neighborhood-specific or approached in relation to each other, so opportunities for efficiency and co-benefits are often missed. To ensure the effective implementation of the City's comprehensive strategy, an implementing entity should be identified within the City's government. This entity will be able to operate at the neighborhood level across all topic areas, and thus be able to identify possible synergies and unique opportunities that

would not be apparent under the existing system. This team would work closely with all relevant agencies and community partners to facilitate the sharing of knowledge and to realize District-specific strategies.

#### Policy 6.1.2: Provide guidance to private and public entities

Effective implementation will require the ongoing participation of a number of public and private entities. To coordinate their actions, the City should create a sustainable neighborhoods guide, including the vision, objectives, policies, and implementation measures necessary to create an environmentally sustainable and resilient neighborhood, as well as technical resources, precedents, and guidelines. Such a document should aim to facilitate a comprehensive understanding of the issues and the strategies proposed to address them, whereas such information is currently diffused across multiple documents and agencies.

Policy 6.1.3: Ensure that environmental sustainability and resiliency is considered holistically in public investment decisions.

The City has multiple bodies designed to guide investment in public areas, including street improvements and the creation and improvement of parks. The City should make sure that the goal of environmental sustainability and resiliency is factored into all of these decisions for Central SoMa by including the implementing team into relevant processes, such as the Interagency Plan Implementation Team (IPIC) and the Streets Design Advisory Team (SDAT).

Policy 6.1.4: Ensure that property owners, developers, and tenants have the opportunity to maximize environmental sustainability and resilience.

The City has an important role in shaping new residential and commercial development to ensure that it meets development and design standards. The City should leverage its involvement in this process to provide advice, direction, and encouragement to new development to maximize its environmental sustainability and resilience. The City should also work proactively with owners of existing buildings as to their role in the neighborhood's environmental sustainability and resiliency, including opportunities to invest in efficiency upgrades through green technologies and techniques, and to engage residents, workers, and visitors on how individual actions cumulatively have major impacts.

Policy 6.1.5: Continue to evolve the requirements and recommendations with changing needs and technologies.

Achieving true environmental sustainability and resiliency will require a major shift in the way we currently treat energy, water, refuse, landscaping, etc. In implementing this comprehensive strategy, it may become apparent that certain necessary strategies are not economically, physically, or technologically possible at a given time. However, there is rapid innovation occurring globally in the field of sustainability, as populations around the world struggle with similar issues as Central SoMa. As such,

the City should continue to monitor changes in the field, educate partners, and upgrade requirements as necessary, to help fulfill the vision of this Goal.

#### Objective 6.2: Minimize greenhouse gas emissions

Global climate change, caused by excess greenhouse gas emissions, may be the single largest environmental issue for the present century. It is already affecting weather patterns and ecosystems, causing sea level rise, and population migrations. No single entity is responsible for climate change, and no single entity can solve it—the collective action of billions of people across the planet is required.

Recognizing this concern, San Francisco has established aggressive goals for reduction of greenhouse gases. Compared to 1990 levels, the City already achieved its target of 20 percent reduction by 2012 and 25 percent reduction by 2017, and is seeking to reach 40 percent reduction by 2025 and 80 percent reduction by 2050. The City is aiming for all buildings to use 100 percent renewable electricity by 2030 and to reduce energy consumption in existing commercial buildings by 2.5 percent annually. The City also wants to shift transportation away from automobile usage, having already met its goal that 50 percent of all trips within San Francisco be taken by other means by 2017, and seeking to reach 80 percent by 2050.

To help meet these targets, the City has instituted a suite of requirements. The City can build on these measures in Central SoMa through targeted strategies on buildings, utilities, and transportation. These additional measures are necessary to help San Francisco and the State meet its aggressive targets for reducing greenhouse gases. Increased greening in the Plan Area, as discussed under Objective 6.4 below, will also support the reduction of greenhouse gases.

#### Policy 6.2.1: Maximize energy efficiency in the built environment.

In San Francisco, about half of all greenhouse gas emissions are produced by building systems and equipment (e.g., heating, cooling, appliances, lighting, etc.). The easiest way to reduce building emissions is by increasing the efficiency of energy use. As such, the City should continue implementing current measures for new and existing buildings, such as 1) requiring all newly constructed buildings (and major renovations) to meet or exceed California's Title-24 Energy Code by up to 10 percent; 2) requiring all existing commercial buildings larger than 10,000 square feet of conditioned space to complete energy benchmarking, have an energy audit conducted by a qualified professional, and share key data about building performance with the City; and 3) requiring homes to be retrofit with energy efficiency measures at the time of sale. The City should also ensure that buildings have every opportunity to exceed existing requirements, and should seek new ways to further increase efficiency. The City should also ensure that street lighting is as efficient as possible.

Policy 6.2.2: Maximize onsite renewable energy generation.

Renewable energy harnesses the sun, wind, and movement of water without depleting the source. The field of local renewable energy generation is rapidly evolving, and solar energy is already an economically viable alternative to non-renewable energy sources such as fossil fuels. Recognizing this, the City recently passed legislation that requires most new development projects to include solar installations on 15 percent of their roof area (photo voltaic and/or solar thermal hot water). Because Central SoMa's buildings and climates are especially suited to solar power, the City should expand this potential to larger roof areas and building facades. To exemplify the maximization of onsite renewable energy generation, the City could undertake a demonstration project on a public building within the Plan Area.

#### Policy 6.2.3: Satisfy 100 percent of electricity demand using greenhouse gas-free power supplies.

After maximizing energy efficiency and onsite renewable energy generation, many buildings will still need to purchase electricity. Any purchase of electricity from greenhouse gas-emitting sources (coal, natural gas, etc.) will contribute to climate change, even if that electricity is generated far from San Francisco. As such, the City should require that buildings in Central SoMa purchase the remainder of their electricity from greenhouse gas-free power sources.

#### Policy 6.2.4: Explore strategies to reduce fossil fuel use in buildings.

In addition to electricity, buildings use fossil fuels such as natural gas and oil for heating, cooling, and cooking. The City should explore economically viable alternatives to these fossil fuels, and potentially develop requirements for all-electric systems and/or use of renewable energy sources in lieu of these fossil fuels.

#### Policy 6.2.5: Minimize transportation-based greenhouse gas emissions.

In San Francisco, moving people and goods generates about 40 percent of all greenhouse gas emissions. The City has already instituted numerous strategies to shift travel mode away from private automobiles, such as investing in new transportation infrastructure (e.g., the Central Subway and new bicycle lanes) and requiring large development to provide shuttles, transit passes, and/or other strategies to reduce driving, while simultaneously constraining supply through the reduction of parking allowed in new development. The City should continue implementing these measures. In addition, the City should seek ways to further minimize transportation-based greenhouse gas emissions in Central SoMa, such as facilitating electric vehicle use through the provision of ample charging stations and other infrastructure, and exploring ways to curb emissions from idling trucks.

#### Objective 6.3: Minimize water waste

The recent multi-year severe drought conditions in California only exacerbate the need to address the extreme inefficiencies of our current patterns of water use and vulnerability of our potable water supplies. Recognizing this, the City and State have both developed targets around water usage. The State has established a goal of 20 percent reduction in per capita water use by 2020 from the per capita urban water use in 2010—a target that San Francisco has already achieved through strategies discussed in the policies below.

The Central SoMa Plan Area is well positioned to lead the City's effort towards a more sustainable water policy, due to factors such as:

- The large amount of new development that can utilize the best technologies and practices for water efficiency, as well as implement on-site infrastructure systems for non-potable water capture, storage, and re-use systems; both within individual buildings and ideally between multiple projects.
- The large number of streetscape projects will provide numerous opportunities to implement technologies and best practices for capturing, treating, and reusing stormwater as a non-potable water source for irrigation and street cleaning.

#### Policy 6.3.1: Efficiently use potable water.

Because there will always be a demand for potable water for drinking, bathing, and cooking, and because water is a precious resource, it is imperative that it is used in the most efficient way possible. The City already requires that all new buildings install efficient fixtures; that existing properties repair plumbing leaks and replace inefficient plumbing fixtures (toilets, urinals, faucets, and showerheads) with high-efficiency models by 2017 or upon major improvements; and that all projects with 1,000 square feet or more of new or modified landscape area design, install, and maintain efficient irrigation systems, utilize low water-use plantings, and calculate a water budget. The City should continue implementing these requirements, and should seek additional strategies to increase potable water efficiency and conservation in Central SoMa.

#### Policy 6.3.2: Increase non-potable water use in buildings.

Upwards of 75 percent of building functions do not require potable water, including toilet flushing, irrigation, and building cooling systems. Since 1991, the City has required new construction and major alterations in large parts of the city (including all of Central SoMa) to install dual plumbing ("purple pipes") for use with future recycled water sources. In 2015 the City started requiring the largest of these buildings (250,000 square feet and greater) to start capturing and treating non-potable water onsite and utilizing it via the dual plumbing system, and for buildings 40,000 square feet or more to study the

potential to do so. The City should continue these requirements, and seek ways to make this requirement more efficient by linking multiple buildings into the same non-potable system, an opportunity which is particular to Central SoMa due to the large scale of future development and the concentration of major new development in a small geographic area. The City should also explore additional ways to shift from potable to non-potable water use in building.

#### Policy 6.3.3: Increase non-potable water use in parks, open spaces, sidewalks, and streets.

Landscaping and street cleaning are two water-intensive uses for which non-potable water could be substituted for potable water. In major public open spaces in Central SoMa, the City should capture and use stormwater for irrigation and toilet flushing. The City should also install sufficient non-potable water filling stations to satisfy all street cleaning needs in the neighborhood.

#### Objective 6.4: Support biodiversity, access to nature, and a healthy ecosystem

Reflecting its urbanized, industrial past, there is very little natural habitat or greening in Central SoMa. Nearly 90 percent of the neighborhood is covered in impervious surfaces, and there is substantially less tree coverage in SoMa than elsewhere in the city. Additionally, the existing plants in the Plan Area are generally not supportive of local wildlife, such as birds and butterflies. As a result, today's residents, workers, and visitors have very little access to nature, which studies have shown is essential to mental and physical health and to human development.

The City has very few targets and programs regarding biodiversity and natural habitat. Present requirements of new development are limited to street tree planting and bird-safe building design. In Central SoMa, there is an opportunity to greatly surpass existing requirements, by maximizing the quantity and quality of greening in both public spaces and private property.

#### Policy 6.4.1: Maximize greening of parks, streets, and other publicly-accessible spaces.

The City's Urban Forest Plan seeks to maximize street trees and sidewalk gardens. The City's Better Streets Plan already requires that new development provide street trees every 20 feet. The City should continue this policy, while following the Urban Forest Plan by filling in the gaps along street frontages where new development is not occurring. The City should pay special attention to greening efforts around the freeway corridor, which could provide substantial benefits in terms of air quality, habitat creation, and beautification. The City should also require that open spaces are maximally greened, including within privately-owned public open spaces (POPOS) that are to be provided as part of new commercial development.

#### Policy 6.4.2: Maximize greening of rooftops and walls.

Buildings cover well over half of the land in Central SoMa and typically have large flat roofs. Almost all the roofs and walls of these buildings are devoid of any plant life. This provides a tremendous opportunity for greening and biodiversity – particularly from new buildings, which can be designed appropriately to handle the logistics of watering and soil loads. The City should therefore require a substantial portion of the roofs of new buildings be "living," including locally appropriate plants, open space, stormwater management, and urban agriculture. To demonstrate the feasibility and efficacy of such living roofs, the City should build a "demonstration" roof on a public building within the Plan Area. To maximize efficient use of space, the City should also encourage living walls on buildings wherever possible.

#### Policy 6.4.3: Ensure that greening supports habitat and biodiversity.

Supporting biodiversity and access to nature requires not only quantity of greening, but quality and location. As such, the City should ensure plantings in the neighborhood's new buildings, open spaces, sidewalks, and streets are native, habitat supportive, and climate appropriate species. In addition, individual green areas should be planned with consideration of adjacent opportunities to create green connections and corridors. The City should also continue implementing its landmark bird-safe buildings standards.

#### Objective 6.5: Improve air quality

San Francisco's air quality has improved over the past decades, in part due to cleaner fuels and trends away from an industrial economy. Additionally, the State, region, and City have all developed regulations and implementation strategies to reduce impacts from a myriad of contaminants from a range of sources (such as vehicles, construction practices, and off-gassing materials). That being said, relative to other neighborhoods, Central SoMa has a high volume of emissions from car and truck traffic — both from its surface streets, which have been designed primarily for heavy vehicular traffic, and the elevated regional freeway that bisects it. There are also higher building emissions from diesel generators and fire pumps relative to less developed neighborhoods. Commensurately, the area has a higher incidence of air pollution-related hospitalization rates. Additionally, there is the potential for higher heat levels due to the high concentrations of constructed, non-reflective surfaces and lack of greenery in the neighborhood. These areas continue to be concerns that the City should seek to address.

#### Policy 6.5.1: Support a reduction in vehicle miles traveled.

As discussed thoroughly in Goal #4, a key priority is to shift travel demand in Central SoMa towards transit and non-polluting modes such as walking and bicycling. While such measures are important to the efficiency, safety, and attractiveness of the transportation network, they simultaneously have a tremendous benefit in improving local air quality. The City should make sure that the air quality benefits of such transportation improvements are prominently featured in any discussion of the merits of these policies.

#### Policy 6.5.2: Utilize greening to reduce pollution and heat.

In addition to beautification and biodiversity benefits, many trees and plants are natural filters for pollution and capable of absorbing heat. The City should therefore support substantial greening efforts in Central SoMa that maximize air quality improvements, as discussed under Objective 6.4 above.

#### Policy 6.5.3: Improve air quality around the freeway.

Given the sheer volume of vehicles and its elevated nature, the area around the I-80 freeway continues to have the worst air quality in the Plan Area related to pollutants, including fine and ultra-fine particulate matter. The City should work diligently to improve the air quality in this area, through such measures as reducing emission sources, intensive greening in and around the corridor, and technological solutions, such as air filtering systems and material surfaces.

# Policy 6.5.4: Utilize healthier buildings materials and technologies that improve indoor and outdoor air quality.

Building materials and operations can off-gas toxins and pollutants that impact health. The City already has standards for building interiors that require the use of zero or low-emitting materials and requires enhanced filtration systems for areas of poor air quality, such as Central SoMa. The City should continue these policies, and should provide expertise to buildings in Central SoMa for regarding additional ways that buildings can support healthy indoor and outdoor air quality through filtration systems and other evolving technologies.

#### Objective 6.6: Ensure a flood-resilient neighborhood

Portions of Central SoMa already experience frequent urban flooding during extreme storms. Climate change is expected to exacerbate flooding by increasing the severity of storms and by raising the overall sea level. Low-lying portions of Central SoMa (particularly the southwest portion of the Plan Area) are susceptible to both temporary flooding and permanent inundation. This area lies on the north shore of Mission Bay at the end of the historic Hayes Creek and marsh. Simultaneously, the area is adjacent to Mission Creek, which is expected to rise (along with the Bay) several feet by the end of the century and potentially place parts of Central SoMa below future sea level.

In part to reduce flooding impacts and avoid combined sewage discharges into the Bay, the SFPUC has been undertaking a \$20 billion Sewer System Improvement Program. It will upgrade conventional piped systems ("grey infrastructure") for reliability and regulatory compliance while implementing innovative "green infrastructure" projects (typically rain gardens and bioswales that use soil and plants to restore and mimic natural processes) to manage stormwater in a manner that creates healthier urban environments. In 2016, the City also released a Sea Level Rise Action Plan to establish a baseline understanding of end-of-century vulnerability and outline immediate next steps for improving the capacity to adapt in areas near

the Bay and ocean. Both efforts recognize the need to improve local flood-resilience in Central SoMa, while pursuing larger citywide strategies and measures. In general, Central SoMa's infill nature, with a mix of new and existing buildings, makes adaptation more complicated than at some of the City's wholesale redevelopment sites along the waterfront.

Policy 6.6.1: Develop a comprehensive sea level rise and flood management strategy for Central SoMa and adjacent at-risk areas.

To address risks to the neighborhood, the City should develop a comprehensive sea level rise and flooding strategy for Central SoMa and areas similarly affected by Mission Creek. This can be done as part of, or folded into, the City's larger effort to create a citywide Adaption Plan for Sea Level Rise and Urban Flooding. It should include a hydrology study and a strategy for stormwater storage and conveyance, as well as design guidelines for flood-resistant buildings.

#### Policy 6.6.2: Reduce building vulnerability to sea level rise and extreme storms.

The City already requires buildings to manage a portion of their stormwater on site, and to comply with City's Floodplain Management Ordinance and Building and Subdivision standards. The City should to continue to implement these requirements and efforts to reflect future sea level rise conditions in adopted 100-year flood levels. In the meantime, due to the rapid pace of development in Central SoMa, the City should create neighborhood-specific flood resistant design guidelines for buildings. These design guidelines should be reflective of other City goals, such as ensuring vibrant sidewalks and active ground floors.

#### Policy 6.6.3: Maximize stormwater and flood management using streets, sidewalks, and open spaces.

Major storms have shown that they can overwhelm the City's combined sewage and stormwater system, forcing polluted water to stay on the surface and/or discharge into the Bay. Recognizing this, the city's streets and sidewalks should be designed to effectively convey stormwater to centralized storage facilities. Simultaneously, landscaping in the sidewalks and in open spaces should be designed to include green infrastructure that slows flows and enhances water quality.

#### Objective 6.7: Maximize earthquake resilience

Earthquake preparedness has been a policy focus for over a hundred years. Given the opportunity provided by the large number of new buildings, Central SoMa should be at the forefront of earthquake resilience.

#### Policy 6.7.1: Ensure the ability of new and existing buildings to withstand a major seismic event.

San Francisco's Building Code includes strict measures to ensure seismic preparedness and safety. The City should continue implementing these measures. The City should also make property owners aware of

ongoing City efforts towards seismic preparedness, such as the soft-story ordinance and comprehensive Resilient SF strategy.

#### Policy 6.7.2: Secure sufficient power and water supplies to withstand a 72-hour emergency.

The best place to house people after a major seismic event (or other disaster) is in their own homes, or at least in their own neighborhoods. Working populations also need the ability to temporarily reside in their office buildings for up to 72 hours, if needed. Doing so requires that these buildings not only withstand a disaster, but have sufficient power and water to weather the first few days after the event. The City should explore strategies for supporting such onsite capacity in Central SoMa, including district scale energy.

#### Objective 6.8: Help achieve zero solid waste

Through its recycling and composting programs, San Francisco met the State-mandated 50 percent landfill diversion by 2000 and achieved the locally mandated 75 percent landfill diversion by 2010. The City has a zero waste target by 2020 and should utilize Central SoMa as a model for how to achieve this goal.

#### Policy 6.8.1: Maximize recycling and composting of solid waste from all buildings.

Meeting a goal of zero solid waste requires that individuals sort and dispose of their refuse into recyclables, compostables, and trash. To overcome the behavioral challenges in achieving this goal, the City requires that buildings provide adequate and equally accessible space onsite for the collection, sorting, and storage of all three streams, and requires that all multi-family residential and commercial buildings have on-site staff to facilitate source separation and tenant education. The City should continue enforcing these requirements, and should further facilitate this process by developing refuse facilities design guidelines for new buildings.

#### Policy 6.8.2: Maximize recycling and reuse of construction and demolition materials.

All buildings that are required to comply with the Green Building Code and/or LEED must already recycle 75 percent of their construction and demolition debris. The City should continue to implement this requirement and seek ways to encourage all other buildings to improve diversion rates, in part through onsite sorting in advance of collection.

#### Policy 6.8.3: Reduce litter in streetscapes and parks.

In terms of volume, litter is a minimal part of the waste stream. However, it is the most visible form of solid waste, and therefore should be reduced to the greatest degree possible in the neighborhood. To do so, the City should establish tamper-proof, durable, and well-designed refuse systems for sidewalks, parks, and open spaces in Central SoMa. All privately-owned public open spaces should be required to provide three-stream collection systems.

#### Goal #7: Preserve and Celebrate the Neighborhood's Cultural Heritage

#### **CONTEXT**

SoMa was once the domain of longshoremen, warehousemen, merchant mariners, day laborers, immigrant farm workers, and other manual workers (most of whom were men) who contributed immeasurably to the prosperity and economic development of the West. Many were newcomers—beginning with the Irish, Germans, and Scandinavians in the nineteenth century. These groups were followed by waves of Greeks, Eastern European Jews, Ukrainians, and Japanese during the early twentieth century. Dustbowl refugees arrived during the Depression, and Central Americans, African-Americans, and Filipinos took up residence during the post-World War II era.

The industrialization of SoMa was the result of the neighborhood's proximity to the waterfront, in addition to its regional highway and rail links, and has been referred to as San Francisco's back porch—the place where the unglamorous service businesses and industrial enterprises could conveniently set up shop. The topography of South of Market allowed for flat and wide thoroughfares, making the transportation of goods via wagon and eventually train and truck much easier.

During the Gold Rush era, SoMa served as the most productive industrial zone on the West Coast. In the years following the gold rush, the area evolved into a mixed-use neighborhood. This is in part attributed to the fact that residential uses were developed in conjunction with industrial facilities, to provide convenient access for industrial workers who could not yet afford public transit.

The 1906 earthquake and fire destroyed almost every building and structure in SoMa and dramatically changed the socio-economic characteristics of the entire area. After the 1906 earthquake, economic forces led to the reconstruction of the neighborhood as a predominantly light industrial district, which caused the residential population to plummet. In its place, SoMa developed an eclectic mix of commerce, industry, and increasingly, entertainment and residential living spaces.

The ongoing evolution and reinvention of SoMa has resulted in many important tangible and intangible cultural assets. There are several historic districts and a myriad of individually significant buildings. The neighborhood has been an important center for two culturally important communities: Filipinos and the lesbian, gay, bisexual, transgender, and queer (LGBTQ) community. Additionally, there are many important businesses, organizations, festivals and events, and communities.

Collectively, these cultural assets create an inimitable sense of place and a connection to its past, as well as a social and economic fabric that can be shared across generations. Protecting this cultural heritage, particularly as the neighborhood changes and develops, is necessary to safeguard the neighborhood's unique identity and to ensure a high quality-of-life for its current and future inhabitants. Doing so requires

thoughtful strategies that, properly implemented, encourage a deeper awareness of our shared and multifaceted history while conveying a sense of what is possible in the future.

#### **OBJECTIVES AND POLICIES**

The Objectives and Policies below are intended to fulfill the goal of preserving and celebrating the neighborhood's history.

#### Objective 7.1: Ensure that the history of the neighborhood is adequately documented

Adequately documenting the neighborhood's history requires recording Central SoMa's rich history via both a historic context statement and survey.

#### Policy 7.1.1: Complete and adopt a Central SoMa Historic Context Statement.

Historic Context Statements are documents that chronicle the historical development of a neighborhood. A Central SoMa Historic Context Statement should be completed and adopted to record the important history of this neighborhood in one place.

#### Policy 7.1.2: Complete and adopt a Central SoMa Historic Resources Survey.

Assessing the value of a building, landscape, or feature requires a Historic Resources Survey to determine whether it is significant for local, state, or national historical registers. The research and analysis contained in such a Survey is helpful to the Planning Department, community, property owners, and decision-makers, as the documentation provides up-front information about a property's historic status. Such a Historic Resources Survey should be undertaken in Central SoMa.

# Objective 7.2: Support the preservation, recognition, and wellbeing of the neighborhood's cultural heritage resources

The term "cultural heritage" is understood to mean tangible properties or intangible assets that express the ways of living developed by a community and passed on from generation to generation. These elements are rooted in the community's history and are important in maintaining the continuing cultural identity of the community. Tangible cultural heritage includes objects, buildings, sites, structures, cultural landscapes, or districts that are significant in architectural, engineering, scientific, economic, agricultural, educational, social, political, military, or cultural annals of San Francisco, the state of California, or the nation. Intangible cultural heritage includes the practices, representations, expressions, knowledge, or skills that communities, groups and, in some cases, individuals recognize as part of their cultural heritage. Intangible cultural heritage, transmitted from generation to generation, is constantly recreated by communities and groups in response to their environment, their interaction with nature and their history, and provides them with a sense of identity and continuity, thus promoting respect for cultural diversity

and human creativity. These two categories of cultural heritage resources – "tangible" or "intangible" – require different approaches for identification, protection, and management.

# <u>Policy 7.2.1: Facilitate the creation and implementation of a SoMa Pilipinas – Filipino Cultural Heritage Strategy.</u>

The South of Market is home to the largest concentration of Filipinos in San Francisco, and is the cultural center of the regional Filipino community. The Filipino community has deep roots in the neighborhood, beginning in the 1920s and becoming a predominant presence in the 1960s. The Filipino culture is a critical part of the neighborhood's diversity, strength, and resilience. Having survived Redevelopment in the 1960s-1980s, the community is still subject to the threat of displacement given the current market forces that are driving up housing and commercial rents. To rectify this issue, in 2016 the City created SoMa Pilipinas – Filipino Cultural Heritage District. This CHD includes all of Central SoMa north of Brannan Street, and extends into other parts of SoMa as far west as 11th Street. Because of its substantial overlap with the Plan Area, the Planning Department should collaborate with the community to develop and implement a strategy to stabilize, promote, and increase the visibility of SoMa's Filipino community.

# Policy 7.2.2: Facilitate the creation and implementation of other social or cultural heritage strategies, such as for the LGBTQ community.

Through its long and tumultuous history, Central SoMa has been home to many important social and cultural communities. The City should continue exploring opportunities to recognize and support these communities, whether through neighborhood-specific programs or as part of citywide efforts. For example, the Historic Preservation Commission adopted the Citywide LGBTQ Historic Context Statement in 2015. The LGBTQ community also has a long-standing presence in SoMa (e.g., by 1956, the two most prominent national organizations dedicated to improving the social status of gays and lesbians were both headquartered within the Central SoMa). This Historic Context Statement can be used by community history advocates and the Planning Department to provide a foundation for the protection, identification, interpretation, and designation of historically and culturally significant LGBTQ-related sites and places, within SoMa and citywide.

# Objective 7.3: Ensure the neighborhood's tangible and intangible industrial and arts legacy is not lost

Central SoMa has been an important industrial area since the Gold Rush. Much of the industrial jobs are now gone, due to the overall shift in the American economy towards services and the movement of many of those remaining industrial companies to the periphery of the city and region. Yet there is still an important blue-collar presence in Central SoMa reflected not only in its buildings but in the surprising diversity of practices, knowledge, and skills still extant, from the Flower Mart to auto repair shops to metal fabricators to artists' studios.

#### Policy 7.3.1: Implement strategies that maintain PDR jobs in the neighborhood.

As Central SoMa continues to grow, there is potential for its PDR jobs to be priced out. The City should help maintain the neighborhood's share of PDR jobs (as discussed in more detail in Objective 3 of Goal #3). Maintaining PDR jobs helps support the preservation of intangible heritage assets, such as the practices, representations, expressions, knowledge, or skills represented within SoMa's current and legacy industrial uses.

Policy 7.3.2: Support the preservation of buildings and features that reflect the industrial and arts legacy of the neighborhood.

Protecting the neighborhood's industrial legacy is not just about the people working there, but also the context of where the work and daily life occurred. As such, important historic industrial buildings and features should be preserved and maintained in conformance with the Secretary of the Interior's Standards and via the mechanisms described elsewhere in this Goal.

# Objective 7.4: Prevent demolition of or insensitive alterations to cultural heritage resources in the built environment

San Francisco's heritage is visible in its historic built environment, which includes objects, buildings, sites, structures, and landscapes. These resources provide visual and tangible continuity to the events, places, people, and architecture of San Francisco's storied past. Culturally significant buildings contribute to the City's diverse housing and commercial stock, and to the human scale and pedestrian orientation of its neighborhoods. These buildings are also important to quality-of-life in the City, and they help to make it attractive to residents, visitors, and businesses. Because of their importance, the Central SoMa Plan aims to prevent the demolition or insensitive alteration that would undermine the contributions that these cultural heritage resources make to the neighborhood and the City.

Policy 7.4.1: Protect Landmark-worthy cultural heritage properties through designation to Article 10 of the Planning Code.

Article 10 of the Planning Code contains a list of individual resources and districts that are protected City Landmarks. The Plan Area currently contains 29 such buildings, which are designated as either individual Landmarks or contributors to a Landmark District. The City has identified six buildings as eligible individual Landmarks and 11 additional buildings that are eligible contributors to a Landmark District, based upon review of the existing cultural resource surveys and community outreach efforts. These buildings should be protected through designation in Article 10 of the Planning Code.

Policy 7.4.2: Protect "Significant" and "Contributory" cultural heritage properties through designation to Article 11 of the Planning Code.

Article 11 of the Planning Code contains lists of individual buildings and districts considered historically and architecturally significant and contributing buildings in the downtown area. The City should extend Planning Code Article 11 designations into the Plan Area, to afford qualifying buildings the benefits, such as the ability to participate in the City's "Transfer of Development Rights" (TDR) program, once designated. The City has identified 27 buildings as eligible "Significant" or "Contributory" buildings, based upon review of the existing cultural resource surveys and community outreach efforts.

# Objective 7.5: Support mechanisms for the rehabilitation and maintenance of cultural heritage properties

Preserving cultural resources requires more than just legal protections – it requires a plan, funding sources, and a supportive body of experts, community members, and decision-makers. Fortunately, there is a wide variety of local, state, and federal mechanisms that can facilitate and encourage the preservation and rehabilitation of cultural resources.

#### Policy 7.5.1: Support funding for the rehabilitation of the Old Mint.

The City-owned Old Mint at 5th and Mission is one of San Francisco's most significant buildings. A survivor of the 1906 earthquake and fire, it was listed as a National Historic Landmark, the National Park Service's highest honor, on July 4, 1961. It is also in a state of significant disrepair and in need of substantial and immediate rehabilitation. Funding generated from the Central SoMa Plan should contribute, as part of a broader community partnership, to identify a program strategy, to fund a rehabilitation and restoration plan, and to ensure it remains a facility for public use.

# Policy 7.5.2: Enable "Significant" and "Contributing" buildings underbuilt per applicable zoning to sell Transferable Development Rights.

Transfer of Development Rights (TDR) is an effective method for creating economic benefit for buildings designated "Significant" or "Contributing" in Article 11 of the Planning Code. It creates economic value for buildings by enabling them to sell unused development rights where there is a difference between what is allowed and the actual size of the building. In San Francisco, this tool has primarily been utilized in the downtown (C-3) zoning districts and adjacent districts. The City should extend this tool into the Plan Area. Facilitating the TDR program would support the protection of these buildings by reducing development pressure and providing an economic incentive for the preservation and maintenance of designated cultural resources.

Policy 7.5.3: Require large new development projects to purchase Transferable Development Rights.

In addition to extending the right to sell TDR to Central SoMa, major new developments should be required to purchase TDR as well. As such, this would create a mechanism by which new developments in Central SoMa directly support the preservation and maintenance of the neighborhood's historic buildings.

#### Policy 7.5.4: Support additions over wholesale demolition to preserve cultural heritage properties.

Regardless of historic designation status, the City should support new development and the preservation of cultural heritage properties though application of Standards 9 and 10 of the Secretary of the Interior's Standards. Supporting sensitive, well-designed additions to historic buildings is one way to increase square footage and to benefit from the preservation of cultural resources. As such, the City should support additions rather than wholesale demolition when such demolitions are physically feasible.

# Policy 7.5.5: Encourage the use of existing strategies and incentives that facilitate the preservation and rehabilitation of designated cultural heritage properties.

Cultural heritage properties already benefit from a wide range of strategies and incentives to support preservation and maintenance. This includes measures to increase available revenue, including the Mills Act, Federal Historic Preservation Tax Incentives, and façade easements. This also includes additional flexibility from Planning Code and Building Code requirements through exemptions granted by the Zoning Administrator or via application of the California Historic Building Code. The City should continue encouraging the application of these strategies and incentives to Central SoMa's cultural resources.

### Objective 7.6: Support retention of fine-grained developed pattern and character-enhancing buildings

Buildings that have cultural heritage significance are not the only buildings of merit in Central SoMa. There are many buildings that exhibit high levels of visual cohesion and contextual architectural expression. Collectively, these buildings also form development patterns that are emblematic of the history of SoMa and that make the neighborhood visually interesting.

# Policy 7.6.1: Restrict the consolidation of small- and medium-sized lots with character-enhancing buildings.

The Plan Area has myriad development patterns, ranging from "fine-grained" blocks where the lots are as little as 25 feet wide, to monumental blocks where individual lots are hundreds of feet in length. The most pleasant blocks to experience are presently those areas where the pattern of fine-grained parcels is combined with older buildings that enhance, individually and as a group, the character and activity of SoMa. As such, these historic development patterns should be preserved by restricting the consolidation of these lots into larger lots.

#### Policy 7.6.2: Incentivize retention of character-enhancing buildings.

Character-enhancing buildings received a "6L" California Historic Resources Status Code (CHRSC) in the historic survey. As such, these buildings were determined not to be eligible for the same level of protection as historically or architecturally significant resources. However, because they are character-enhancing, the City should consider strategies to incentivize their retention.

#### Goal #8: Ensure that New Buildings Enhance the Character of the Neighborhood and the City

#### **CONTEXT**

While many existing residential, historic, public, and large commercial buildings in Central SoMa are likely to remain in the foreseeable future, there is also a substantial amount of land on which new development is likely to occur.

New buildings and landscapes will change the neighborhood in many ways. The design of ground floors can control how interesting and safe a street will be for people walking. The size and massing of buildings as perceived from the street can be inviting if scaled appropriately, alienating if too small or too far removed, or intimidating if too large, looming or impervious. The collection of the buildings as viewed from the distance can either enhance or detract from the overall skyline and sense of the City's landscape. The architecture of a building can either engage people with intimate details and support a feeling of a cohesive and dynamic neighborhood or only coolly express its own internal interests without enriching its context.

Within the existing neighborhood, there are already numerous good and bad examples for each of these issues. The goal of the Central SoMa Plan is to ensure that each new building enhances the character of the neighborhood and the city as a whole by having engaging ground floor, appropriate scale, great architecture and a beneficial contribution to the skyline.

#### **OBJECTIVES AND POLICIES**

The Objectives and Policies below are intended to fulfill the goal of ensuring that new buildings enhance the character of the neighborhood and the city.

# Objective 8.1: Ensure that the ground floors of buildings contribute to the activation, safety, and dynamism of the neighborhood

The most important part of a building is the ground floor, where it interfaces with the street and other public spaces. Most people never actually go inside or assess the vast majority of the buildings they encounter – but they are, often subconsciously, aware of how the ground floors shape their daily experience of the neighborhood. People will seek out streets that feel interesting and richly textured, enabling them to engage with friends, people-watch, view items in shop windows or activity inside businesses, and safely avoid undesired encounters.

#### Policy 8.1.1: Require that ground floor uses actively engage the street.

When ground floors are dominated by internally oriented or non-public uses like parking and offices, people walking by or in adjacent public spaces do not feel the ability to engage with their environment and feel socially disconnected and disinterested. Recognizing this, the City has already instituted requirements for ground floors, such as that they must be lined with active uses, and not with parking or storage. The City also requires a high amount of building transparency on the ground floor, high ceilings, and supports frequent placement of doors. The City should consider additional measures to increase ground floor activity, such as requiring retail in certain locations (as discussed in Goal #3), allowing production, distribution, and repair uses (PDR) if they properly activate the street, and prohibiting uses on the ground floor that do not interface well with the street, such as offices.

# Policy 8.1.2: Design building frontages and public open spaces with furnishings and amenities to engage a mixed-use neighborhood.

As discussed elsewhere in this document, Central SoMa is one of the most lively and diverse neighborhoods in the City, containing residents, many different kinds of work activities, and visitors at all hours of the day. Buildings and open spaces should reflect and enhance this experience through the design and inclusion of amenities. Projects should include fixtures, furnishings, art, utilities, and programming at the ground floor or adjacent open space to invite and support more active and consistent use of public areas including alleys, open spaces, and sidewalks. These smaller elements help connect interior and exterior uses and support more impromptu and flexible activities on the ground floor that can evolve with the neighborhood.

#### Policy 8.1.3: Ensure buildings are built up to the sidewalk edge.

When buildings are set back from the sidewalk – such as in a suburban strip mall environment – people on foot feel exposed on both sides and detached from their surroundings, leaving adjacent street traffic as the defining experience. By contrast, most buildings in Central SoMa should be at the property line, or set back in instances where there is opportunity and desire to widen the sidewalk or create public space for active usage. In the case of purely residential buildings with walk-up units, the ground floors should be designed in accordance with the Ground Floor Residential Design Guidelines, such as incorporating setbacks to allow for livable interior spaces, stoops, landscaping, and appropriate public-private transition.

#### Policy 8.1.4: Minimize parking and loading entrances.

Frequent parking and loading entrances diminish the ability to have active, safe, and dynamic ground floors – particularly on retail-focused streets. Therefore, parking and loading entrances in buildings should be limited, and as necessary directed towards the narrow streets and alleys with fewer pedestrians and fewer retail uses.

#### Objective 8.2: Ensure that the overall development pattern is complementary to the skyline

San Francisco is renowned for its physical beauty and unique sense of place. These qualities are defined by buildings and streets laid upon hills and valleys, the San Francisco Bay and Pacific Ocean, and signature landmarks poised at picturesque locations. The city's urban form at this scale is an essential characteristic of San Francisco's identity and should be enhanced by the Central SoMa Plan.

#### Policy 8.2.1: Set height limits, bulk controls, and architectural guidelines mindful of important views.

From other vantage points, the proposed heights in Central SoMa should be subservient to the dramatic hills around it – including the built "hill" of the downtown high-rise district. Changes proposed in the northwest and southeast part of the Plan Area should be in keeping with the buildings immediately adjacent and/or within a block. In the southwest part of the Plan Area, there is a potential to create a new development pattern that would become, for the first time, noticeable from a distance. However, this new pattern should consist of a small cluster of buildings spaced apart from each other and achieving heights half as high, at most, of buildings downtown. As such, this area would serve as more of a "foothill," complementing rather than detracting from the overall skyline. The tallest of these buildings should demarcate the 4th and Townsend intersection, identifying the Caltrain station and intersection of multiple light rail lines as a key node of city importance, and serve to distinguish the area on the skyline through both height and distinctive architecture.

# Objective 8.3: Reinforce the character of Central SoMa as a mid-rise district with tangible "urban rooms"

The diversity of buildings in Central SoMa is reflective of the many roles it has played in the city's history. One of the most common building forms is the "mid-rise" building of five to eight stories (65 to 85 feet), characteristic of its industrial and warehouse legacy. These mid-rise buildings have proven to have great longevity, because their large floors and high ceilings are attractive to a range of uses. This includes modern office uses, which desire flexibility with workspace arrangements that accommodate expansive collaborative and informal environments, while simultaneously discouraging the proliferation of individual offices.

In SoMa, these mid-rise buildings create a comfortable "urban room" — which is when the perceived height of the building is approximately equivalent to the width of the street. In the Plan Area, major streets are 82.5 feet wide and the narrow minor streets are typically 35 feet wide. This combination of mid-rise buildings whose heights are similar to the street width sets Central SoMa apart from adjacent high-rise districts.

#### Policy 8.3.1: Set height limits to enable mid-rise development.

Currently, height limits on major streets are too low to support mid-rise development. These height limits should be adjusted to enable mid-rise development, except where there is an important civic asset that lower heights would benefit.

#### Policy 8.3.2: Require new buildings to reinforce the urban room.

Buildings in Central SoMa should be designed to be mindful of creating and preserving the urban room. This predominantly requires that buildings have a strong presence along the street, rather than being set back off the property line – a condition which diminishes its boundary and thus its feeling as a "room."

#### Policy 8.3.3: Require buildings whose height exceeds the street width to step back at the upper stories.

Buildings that exceed the height of the urban room will contribute to the neighborhood's mid-rise character if the predominance of their mass and height is not visible or dominant from the street. Additionally, there should be sufficient light, air, and sense of openness between buildings. Therefore, the City should require massing and design strategies that reduce the apparent mass of buildings above a height of 85 feet and should require adequate spacing between towers.

#### Policy 8.3.4: Limit the distribution and bulk of new towers and focus them at important nodes.

By efficiently using land, new towers (i.e., buildings taller than 160 feet in height) are helpful to fulfilling the Plan's goal to increase the capacity for jobs and housing (as discussed in Goal #1). However, as a mid-rise district, such towers should not be permitted to dominate the landscape. To do so, the number of towers should be limited. Additionally, these towers should be located at important nodes in the Plan Area, such as the intersection of the Central Subway and Caltrain and the intersection of 5th and Brannan.

# Policy 8.3.5: Limit heights in areas with a high concentration of historic buildings and areas of unique character.

The southeastern portion of the Plan Area features two unique concentrations of historic resources – the South Park block and the western portion of the South End Historic District. In order to preserve the unique character and scale of these areas, the City should not increase height limits in either, including the area identified for expansion of the South End Historic District (as discussed in Goal # 7).

# Policy 8.3.6: Minimize the impact of shadows on public spaces to the extent feasible, balanced with other core objectives.

Sunlight is an important factor in people's attraction to and enjoyment of public spaces. Planning Code Section 295, adopted pursuant to Proposition K in 1984, protects Recreation and Park Department parks from new shading that might be significant and adverse to the use of those parks. South Park is the only Recreation and Park Department property in the Plan Area. However, there are other important public open spaces that require attention as well, despite a lack of formal protection. The City should propose height districts to minimize shadow impacts on South Park, Yerba Buena Gardens, and the Bessie Carmichael School yard. On other public spaces, particularly new spaces either discussed in Goal #5 or those that may be created in the future, shadows should be minimized to the degree that such sculpting of

the buildings does not sacrifice other important Plan objectives, especially those regarding optimizing land use. These future open spaces will be funded and activated by new development, without which they would not exist, and are being proposed in the context of the Plan's overall urban form and land use parameters. Some shading from buildings enabled by this Plan is inherent in the creation of these open spaces. As such, new buildings should be sculpted to maximize sunlight to these spaces without unduly impacting the development capacity of the sites intended by this Plan.

# Policy 8.3.7: Utilize new buildings to diminish the dominant presence of the freeway in the neighborhood.

The elevated I-80 freeway slices through the Plan Area. While the freeway structure is relatively low (30-50 feet), it looms large above the low-slung buildings on either side and creates a physical and psychological divider of the neighborhood. Where the City is increasing development potential, it should allow buildings to be taller than the freeway. This will help diminish the presence of the freeway while integrating the areas on either side.

# Objective 8.4: Ensure that narrow streets and alleys maintain their intimateness and sense of openness to the sky

Every block in Central SoMa is blessed with one or more narrow streets and alleys, whose widths are typically 35 feet or less. The patterns and layouts of these streets changes from block to block, creating unique and distinguishing configurations.

Historically, the buildings along these narrow streets and alleys have been lower in height – reflecting their smaller scale "urban room." The result is that the alleys have provided a sense of openness, intimateness, and reprieve in this dense neighborhood of wide streets and large buildings. The scale of these streets is an essential ingredient to the livability of the district.

#### Policy 8.4.1: Require new buildings facing alleys and narrow streets to step back at the upper stories.

While a central tenet of the Plan is support for increasing capacity for housing and jobs in the neighborhood, the intent of this Plan is also to ensure that the narrow streets and alleys maintain their sense of openness to the sky and lower scale so that future generations can continue to enjoy their benefit. Therefore, the City should ensure that new buildings facing alleys and narrow streets step back at the upper stories. As well, in parts of the Plan Area that contain high concentrations of older and small-scale residential uses along alleys (e.g., the northwest part of the Plan area), building height limits should be kept relatively lower than on the major streets surrounding them.

# Objective 8.5: Ensure that large development sites are carefully designed to maximize public benefit

Central SoMa includes a number of large, underutilized sites (parcels or groups of adjacent parcels that are 30,000 to well over 100,000 square feet) that represent a substantial portion of the overall development in the Plan Area. Because of their size, these sites have the potential to deliver substantial public benefits if carefully designed.

Policy 8.5.1: Provide greater direction and flexibility for large development sites in return for improved design and additional public benefits.

The City should develop guidelines and requirements for large development sites where there is potential for additional public benefits and where alternative organization or massing on the site would better achieve the goals of the Plan. These guidelines and requirements should lay out how these specific sites could provide desirable community benefits, such as public open space and recreational facilities, dedicated sites for affordable housing development, and other benefits critical to achieving the goals of the Plan.

#### Policy 8.5.2: Limit the length of new buildings.

Development on large lots could lead to buildings that have very long street frontages. Such buildings can have a negative impact on the surrounding environment by feeling too imposing or creating a sensation of monotony or homogeneity to the street environment. The City already has controls to prevent such conditions by requiring mass reductions for buildings longer than 200 feet and mid-block alleys on lots longer than 300 feet. The City should continue to implement these controls in Central SoMa.

#### Objective 8.6: Promote high quality architecture that enhances the neighborhood

Perhaps the most lasting aspect of a building is its architecture – its form, materials, programming, and all the other ways it engages people. Achieving high quality architecture in Central SoMa is critical, given its central location, the substantial number of new buildings expected (some of which will be quite large), and the rich history and diversity of the buildings in the neighborhood.

#### Policy 8.6.1: Conform to the City's Urban Design Guidelines.

The City is in the process of adopting Urban Design Guidelines that will apply to all new development within San Francisco. These Guidelines will give direction on a number of important design issues, including site design, massing, open space, fenestration and facade development, and ground floor design. To promote design excellence, at a minimum all projects in Central SoMa should conform to the City's Urban Design Guidelines.

#### Policy 8.6.2: Promote innovative and contextually-appropriate design.

Central SoMa is currently an organic collection of buildings built at different scales, in different times and for different purposes. It is also a neighborhood steeped in a history of invention and creativity, including

in technology, industry and the arts. Given this eclectic and innovative environment, new development in Central SoMa should promote innovative design that also respects its context. This innovation can be evident in the choice or choices of materials, structure, sustainability features, form, landscape, and expression of uses or concept.

#### Policy 8.6.3: Design the upper floors to be deferential to the "urban room".

As discussed above, the height limits and bulk controls in Central SoMa will support its character as a mid-rise district with a strong urban room. The architecture, including materials, facade patterns, and proportions, of new development should be designed to reinforce this character.

#### Policy 8.6.4: Design buildings to be mindful of wind.

Like much of San Francisco, Central SoMa is subject to strong winds, which generally emanate from the west. Tall buildings and exposed structures can strongly affect the wind environment for pedestrians. A building that stands alone or is much taller than the surrounding buildings can intercept and redirect winds that might otherwise flow overhead and bring them down the vertical face of the building. These winds and resulting turbulence may create conditions that are unpleasant on the neighborhoods sidewalks, streets, and open spaces. The City should require that buildings be designed to minimize new wind impacts at the ground level.

#### Policy 8.6.5: Ensure large projects integrate with existing urban fabric and provide a varied character.

Central SoMa has a number of large development sites due to the area's industrial legacy. Many of these sites could feature multiple sizable buildings. Due to their scale, development on these sites has the potential to dominate and stand apart from their surroundings and form homogeneous and insular collections of buildings or campuses. Instead, projects proposed on these sites should be designed to integrate with the surrounding urban fabric, reflecting and enhancing the existing development patterns. Additionally, they should provide a varied character and avoid design cues that suggest a "campus" environment.

#### Objective 8.7: Establish clear rules for development

In developing new buildings, there are instances in which a flexible process creates a lack of clarity for all parties – community, developers, and the City – as to what is possible. While in some cases this may lead to superior outcomes, in many cases the only result is distrust and uncertainty until a decision is made very far into the process, resulting in lost time and money. The Plan would not be considered successful if neither the community nor property owners have certainty about how development will proceed and have certain guarantees regarding physical, programmatic and public benefit parameters.

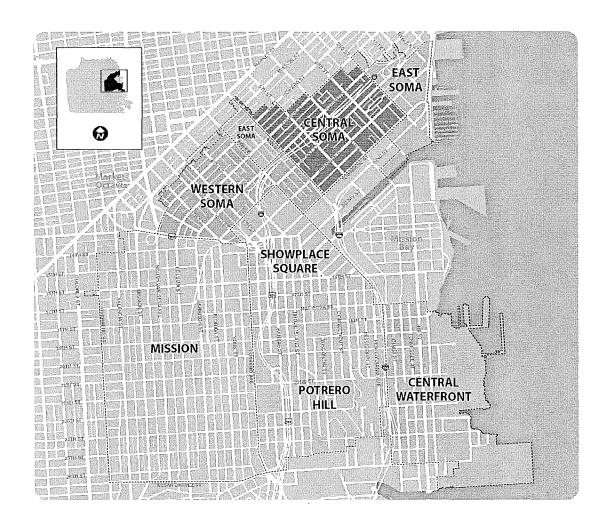
# Policy 8.7.1: Whenever possible, delineate via the Planning Code what is allowed and not allowed in new development.

To maximize certainty for all parties, the rules for new development should be unambiguously established in the Planning Code. This can be accomplished by minimizing allowance for exceptions and exemptions from Planning Code controls, and by clearly laying out conditions and criteria for when exceptions to the basic controls may be warranted – particularly on large sites (as discussed above). Open-ended, subjective conditions allowing exceptions for "design excellence" or ill-defined "public benefits" should be avoided in favor of objective criteria and clear direction.

# EXHIBIT II.5 MAPS OF THE EASTERN NEIGHBORHOODS PLAN AREAS

### Map of the Eastern Neighborhoods Plan Areas

This map is intended to replace Map 1 of the East SoMa Area Plan (per Section 3(a) of the General Plan Amendments) and Map 1 of the Western SoMa Area Plan (per Section 5(a) of the General Plan Amendments).



**Eastern Neighborhoods Planning Areas** 

### **Planning Commission** Resolution No. 20185

**HEARING DATE MAY 10, 2018** 

1650 Mission St. Suite 400 San Francisco, CA 94103-2479

Reception: 415.558,6378

415.558.6409

**Planning** Information: 415.558.6377

Project Name:

Central SoMa Plan - Planning Code and Administrative Code

Amendments

Record No .:

2011.1356EMTZU [Board File. No 180184]

Staff Contact:

Steve Wertheim, Principal Planner, Citywide Planning

(415) 558-6612; steve.wertheim@sfgov.org

RESOLUTION ADOPTING AND RECOMMENDING THAT THE BOARD OF SUPERVISORS APPROVE AMENDMENTS WITH MODIFICATIONS TO THE SAN FRANCISCO PLANNING CODE AND ADMINISTRATIVE CODE TO GIVE EFFECT TO THE CENTRAL SOUTH OF MARKET AREA PLAN, AND MAKING FINDINGS OF PUBLIC NECESSITY, CONVENIENCE, AND WELFARE, FINDINGS OF CONSISTENCY WITH THE GENERAL PLAN AND PLANNING CODE SECTION 101.1, AND FINDINGS UNDER THE CALIFORNIA ENVIRONMENTAL QUALITY ACT.

WHEREAS, on February 27, 2018, Mayor Mark Farrell and Supervisor Jane Kim introduced an ordinance for Planning Code and Administrative Code Amendments pursuant to the Central South of Market Plan ("Central SoMa Plan").

WHEREAS, pursuant to Planning Code Section 302(b), on February 27, 2018, the San Francisco Board of Supervisors initiated the aforementioned Planning Code and Administrative Code Amendments.

WHEREAS, on April 10, 2018, Mayor Mark Farrell and Supervisor Jane Kim introduced a substitute ordinance for Planning Code and Administrative Code Amendments pursuant to the Central South of Market Plan ("Central SoMa Plan").

WHEREAS, pursuant to Planning Code Section 302(b), on April 10, 2018, the San Francisco Board of Supervisors initiated the aforementioned Planning Code and Administrative Code Amendments.

WHEREAS, this Resolution adopting and recommending that the Board of Supervisors approve the Planning Code and Administrative Code Amendments is a companion to other legislative approvals relating to the Central SoMa Plan, including recommendations that the Board of Supervisors approve General Plan Amendments, Zoning Map Amendments, and an Implementation Program.

## Case No. 2011.1356EMTZU Planning Code and Administrative Code Amendments

WHEREAS, The Planning Code and Administrative Code Amendments, together with proposed General Plan and Zoning Map Amendments and the Implementation Program document, provide a comprehensive set of policies and implementation programming to realize the vision of the Plan. The Planning Commission incorporates by reference the general findings and overview concerning the Central SoMa Plan as set forth in Planning Commission Resolution No. 20184 governing General Plan Amendments.

WHEREAS, the Planning Code governs permitted land uses and planning standards in the City. The main function of the Administrative Code is to provide for the legislative basis for, direction to, and limitations on executive agencies of the City and the performance of their duties that are not addressed in the Charter or other City codes. Thus, conforming amendments to the Planning Code and Administrative Code are required in order to implement the Plan. An ordinance, attached hereto as Exhibit III.3, has been drafted to revise the Administrative Code and Planning Code to implement the proposed Central SoMa Plan and its related documents. This ordinance amends Administrative Code Section 35; adds Planning Code Sections 128.1, 132.4, 175.1, 249.78, 263.32, 263.33, 263.34, 413.7, 432, 433, and 848; amends Sections 102, 124, 134, 135, 135.3, 138, 140, 145.1, 145.4, 151.1, 152, 152.1, 153, 155, 163, 169.3, 181, 182, 201, 206.4, 207.5, 208, 211.2, 249.36, 249.40, 249.45, 260, 261.1, 270, 270.2, 303.1, 304, 307, 329, 401, 411A.3, 413.10, 415.3, 415.5, 415.7, 417.5, 419, 419.6, 423.1, 423.2, 423.3, 423.5, 426, 427, 429.2, 603, 608.1, 802.1, 802.4, 803.3, 803.4, 803.5, 803.9, 809, 813, 825, 840, 841, 842, 843, 844, 845, 846, 847, 890.37, 890.116, and 890.124; and removes Sections 263.11, 425, 802.5, 803.8, 815, 816, 817, and 818, to implement the Area Plan. The City Attorney's Office has reviewed the draft ordinance and approved it as to form. A memorandum summarizing additional proposals to amend the Planning Code and Administrative Code Amendments since consideration by the Planning Commission on March 1, 2018 is attached hereto as Exhibit III.6.

WHEREAS, on May 10, 2018, after a duly noticed public hearing, the Commission reviewed and considered the Final Environmental Impact Report for the Central SoMa Plan ("Final EIR") and found the Final EIR to be adequate, accurate, and objective, thus reflecting the independent analysis and judgment of the Department and the Commission, and that the summary of comments and responses contained no significant revisions to the Draft EIR, and by Motion No. 20182 certified the Final EIR for the Central SoMa Plan as accurate, complete, and in compliance with CEQA, the CEQA Guidelines, and Chapter 31 of the San Francisco Administrative Code.

WHEREAS, on May 10, 2018, by Resolution No. 20183, the Commission approved CEQA Findings, including a statement of overriding considerations, and adoption of a Mitigation Monitoring and Reporting Program ("MMRP"), under Case No. 2011. 1356E, for approval of the Central SoMa Plan.

WHEREAS, on May 10, 2018, the Commission conducted a duly noticed public hearing at a regularly scheduled meeting on Planning Code and Administrative Code Amendments.

WHEREAS, Planning Department staff recommends adoption of this Resolution adopting and recommending that the Board of Supervisors approve the Planning Code and Administrative Code Amendments.

# Case No. 2011.1356EMTZU Planning Code and Administrative Code Amendments

NOW, THEREFORE, BE IT RESOLVED, that the Commission finds from the facts presented that the public necessity, convenience, and general welfare require the proposed Planning Code and Administrative Code Amendments for the following reasons:

- 1. The Planning Code and Administrative Code Amendments will help implement the Central SoMa Plan, which will accommodate development capacity for up to 33,000 jobs and 8,300 housing units by removing much of the Plan Area's industrially-protective zoning and increasing height limits on many of the Plan Area's parcels.
- 2. The Planning Code and Administrative Code Amendments will help implement the Central SoMa Plan, which will maintain the diversity of residents by requiring that more than 33% of new housing units are affordable to low- and moderate-income households, and by requiring that these new units be built in SoMa.
- 3. The Planning Code and Administrative Code Amendments will help implement the Central SoMa Plan, which will facilitate an economically diversified and lively jobs center by requiring most large sites to be jobs-oriented, by requiring production, distribution, and repair uses in many projects, and by allowing retail, hotels, and entertainment uses in much of the Plan Area.
- 4. The Planning Code and Administrative Code Amendments will help implement the Central SoMa Plan, which will provide safe and convenient transportation by funding capital projects that will improve conditions for people walking, bicycling, and taking transit.
- 5. The Planning Code and Administrative Code Amendments will help implement the Central SoMa Plan, which will offer parks and recreational opportunities by funding the construction and improvement of parks and recreation centers in the area and requiring large, non-residential projects to provide publicly-accessible open space.
- 6. The Planning Code and Administrative Code Amendments will help implement the Central SoMa Plan, which will create an environmentally sustainable and resilient neighborhood by requiring green roofs and use of non-greenhouse gas emitting energy sources. A proposal to include a Mello-Roos Community Facilities District ("CFD") in the Central SoMa Plan is also under consideration. This CFD would provide funding for environmental sustainability and resilience strategies to improve air quality, provide biodiversity, and help manage stormwater. The CFD would also help to create an environmentally sustainable and resilient neighborhood.
- 7. The Planning Code and Administrative Code Amendments will help implement the Central SoMa Plan, which will preserve and celebrate the neighborhood's cultural heritage by helping to fund the rehabilitation and maintenance of historic buildings. The CFD under consideration for addition to the Central SoMa Plan would provide funding to help preserve the Old Mint and for cultural and social programming for the neighborhood's existing residents and organizations. The CFD would also help to preserve and celebrate the neighborhood's cultural heritage.

## Case No. 2011.1356EMTZU Planning Code and Administrative Code Amendments

8. The Planning Code and Administrative Code Amendments will help implement the Central SoMa Plan, which will ensure that new buildings enhance the character of the neighborhood and the City by implementing design controls that would generally help protect the neighborhood's mid-rise character and street fabric, create a strong street wall, and facilitate innovative yet contextual architecture.

AND BE IT FURTHER RESOLVED, that the Commission adopts and incorporates by reference as though fully set forth herein the CEQA Findings set forth in Commission Resolution No. 20183.

AND BE IT FURTHER RESOLVED, that the Commission adopts and incorporates by reference as though fully set forth herein the Mitigation Monitoring and Reporting Program, the requirements of which are made conditions of this approval.

AND BE IT FURTHER RESOLVED, that the Commission finds the Planning Code and Administrative Code Amendments are in general conformity with the General Plan as set forth in Planning Commission Resolution No. 20184.

AND BE IT FURTHER RESOLVED, that the Commission finds the Planning Code and Administrative Code Amendments are in general conformity with Planning Code Section 101.1 as set forth in Planning Commission Resolution No. 20184.

AND BE IT FURTHER RESOLVED, that the Commission adopts the Planning Code and Administrative Code Amendments as reflected in an ordinance approved as to form by the City Attorney attached hereto as Exhibit III.3, and incorporated herein by reference, and recommends their approval with modifications by the Board of Supervisors. The proposed modifications are as follows:

- 128.1(c): Reverse the terms "Development Lot" and "Transfer Lot".
- 132.4(d)(1)(B)(iv): Increase allowed streetwall architectural modulation from five feet to eight feet.
- 135.3: Clarify that satisfaction of POPOS under 138 satisfies the open space requirements of 135.3.
- 138(a)(2): Eliminate the requirement for retail uses to provide POPOS.
- 138(d)(2), (2)(A), (2)(B), and (e)(2): Update references to point to appropriate subsections.
- 138(d)(2)(E)(i): Allow up to 10% of outdoor POPOS to be under a cantilevered portion of the building if the building is at least 20 feet above grade.
- 138(d)(2)(F)(ii): Allow up to 25% of indoor POPOS to have ceiling height of less than 20 feet.
- 140(a): In the Central SoMa SUD, allow units above 85' in height to meet exposure requirements if they are 15' back from the property line; allow 10% of units at or below 85' to have an exposure of 15'x15' instead of 25'x25'; and do not require the increase in setback at every horizontal dimension that increases of 5' at each subsequent floor.
- 154 and 155: Allow approval of the "Driveway and Loading Operations Plans" (DLOP) per Section 155(u) to meet the freight loading requirements of Sections 152.1, 154. And 155.
- 155(r)(2)(II): Update reference to point to 329(e)(3)(B).
- 155(u): Require a Passenger Loading Plan, per the MMRP.

# Case No. 2011.1356EMTZU Planning Code and Administrative Code Amendments

- 169.3: Amend the TDM language to require projects that submitted applications before September 4, 2016 to meet 75% of the TDM requirements.
- 249.78(c)(1) and 329(d): Allow "active uses" to only be to a depth of 10 feet from the street (as opposed to the current standard of 25 feet) for 1) micro-retail uses on minor streets, 2) along minor streets as there is a doorway every 25 feet, and 3) at corners for lots less than 50 feet in width
- 249.78(c)(1)(D): Add that hotels are allowed as an active commercial use per 145.4(c).
- 249.78(c)(5)(B): Expand the uses allowed to fulfill the PDR requirements of large office projects to also include nonprofit community services, city-owned public facilities, and Legacy Businesses.
- 263.32, 263.33, 263.34: Clarify that projects that comply with these sections do not need a Conditional Use approval.
- 263.32(b)(1): Clarify that sites that donate land for affordable housing are eligible for this Special Height Exception
- 263.32(c)(3): Clarify that sites that utilize this Special Height Exception to exceed 160 feet are still subject to controls in Section 270 for mid-rise projects and not towers.
- Table 270(h): For Perry Street, make the Base Height "none".
- 329(d): Add a subsection referencing the ability to grant exceptions for wind per the controls contained in Section 249.78(d)(7).
- 329(d): Add a subsection referencing the ability to grant tower separation exceptions per the controls contained in Section 132.4(d)(3)(B).
- 329(d): Add a subsection enabling exceptions for the freight loading requirements of Sections 154 and 155.
- 329(d): Add a subsection allowing for exceptions for exposure requirements under Section 140.
- 329(e)(2): Add Block 3786 Lot 322 as a Key Site.
- 329(e)(3): Clarify that Key Sites may utilize the exceptions granted in 329(d).
- 329(e)(3)(A): Include donation of land for affordable housing and construction of affordable units as qualified amenity.
- 329(e)(3)(B): Limit certain exceptions to specific Key Development Sites, as discussed in the Key Development Sites Guidelines.
- 406: Include a waiver that allows land dedication of space for and construction of a public park on Block 3777 to count against various fees, including the TSF and Central SoMa Fee (such a waiver already exists for the Eastern Neighborhoods Infrastructure Impact Fees).
- 411A: Provide a \$5/gsf exception from the Transportation Sustainability Fee (TSF) for projects within the Central SoMa SUD (pending the adoption of a \$5/gsf increase by proposed legislation contained in Board File No. 180117).
- 418.7(a): Update SoMa Stabilization Fund to allow funding to accrue from the Central SoMa Community Facilities District.
- 434: Add a Section that describes the purpose, applicability, and requirements of the Central SoMa Mello-Roos Community Facilities District (CFD). This CFD should be applicable to projects that (1) includes new construction or net additions of more than 40,000 gross square feet, (2) the project site includes residential development in Central SoMa Development Tiers B and C and non-residential development in Central SoMa Development Tier C, and (3) the project proposed project is greater, in terms of square footage, than what would have been allowed without the Central SoMa Plan.
- 848: Add a cross-reference in the CMUO table to the residential lot coverage requirements in 249.78.

# Case No. 2011.1356EMTZU Planning Code and Administrative Code Amendments

Administrative Code 10E.2: Amend the Eastern Neighborhoods CAC to create two CACs –
one for the three SoMa Plan Areas (East SoMa, Central SoMa, and Western SoMa) and one
for the other three Plan Areas (Mission, Showplace Square/Potrero Hill, and Central
Waterfront).

I hereby certify that the foregoing Resolution was adopted by the Commission at its meeting on May 10, 2018.

Jonas P. Ionin

Commission Secretary

AYES:

Hillis, Melgar, Fong, Johnson, Koppel, Moore, Richards

NOES:

None

ABSENT:

None

ADOPTED:

May 10, 2018

# EXHIBIT III.3 PLANNING CODE AND ADMINISTRATIVE CODE AMENDMENTS DRAFT ORDINANCE

### ORDINANCE NO.

[Administrative, Planning Codes - Central South of Market Area Plan] 1 2 Ordinance amending the Administrative and Planning Codes to give effect to the 3 Central South of Market Area Plan, encompassing an area generally bounded on its 4 western portion by Sixth Street, on its eastern portion by Second Street, on its northern 5 portion by the border of the Downtown Plan Area (an irregular border that generally 6 jogs along Folsom, Howard and Stevenson Streets), and on its southern portion by 7 Townsend Street; making approval findings under the California Environmental Quality 8 Act, including adopting a statement of overriding considerations; and making findings 9 of consistency with the General Plan, and the eight priority policies of Planning Code, 10 Section 101.1, and findings of public necessity, convenience, and welfare under 11 Planning Code, Section 302. 12 NOTE: **Unchanged Code text and uncodified text** are in plain Arial font. 13 Additions to Codes are in single-underline italics Times New Roman font. Deletions to Codes are in strikethrough italics Times New Roman font. 14 Board amendment additions are in double-underlined Arial font. Board amendment deletions are in strikethrough Arial font. 15 Asterisks (\* \* \* \*) indicate the omission of unchanged Code subsections or parts of tables. 16 17 Be it ordained by the People of the City and County of San Francisco: 18 19 Section 1. Environmental and Planning Code Findings. 20 (a) On , 2018, after a duly noticed public hearing, the Planning 21 Commission certified the Final Environmental Impact Report (EIR) for the proposed Central 22 South of Market (SoMa) Area Plan (the Project) by Motion No. , finding that 23 the Final EIR reflects the independent judgment and analysis of the City and County of San 24 Francisco, is adequate, accurate, and objective, and contains no significant revisions to the 25

Draft EIR, and that the content of the report and the procedures through which the Final EIR
was prepared, publicized, and reviewed comply with the California Environmental Quality Act
(CEQA) (Public Resources Code Section 21000 et seq.), the CEQA Guidelines (14 Cal. Code
Regs. Section 15000 et seq.), and Chapter 31 of the Administrative Code. Copies of the
Planning Commission Motion and the Final EIR are on file with the Clerk of the Board in File
No and are incorporated herein by reference.
(b) The Project evaluated in the Final EIR includes the proposed amendments to the
Planning Code and Zoning Map as well as amendments to the General Plan, adopting the
Central SoMa Area Plan and other related amendments. The proposed Planning Code and
Zoning Map amendments set forth in this ordinance are within the scope of the Project
evaluated in the Final EIR.
(c) At the same hearing during which the Planning Commission certified the Final EIR,
the Planning Commission adopted findings under CEQA regarding the Project's
environmental impacts, the disposition of mitigation measures, and project alternatives, as
well as a statement of overriding considerations (CEQA Findings) and adopted a mitigation
monitoring reporting program (MMRP), by Resolution No
(d) At the same hearing, the Planning Commission, in Resolution No,
recommended the proposed Planning Code and Zoning Map amendments for approval and
adopted findings that the actions contemplated in this ordinance are consistent, on balance,
with the City's General Plan and eight priority policies of Planning Code Section 101.1. The
Board adopts these findings as its own. A copy of said Resolution is on file with the Clerk of
the Board of Supervisors in File No, and is incorporated herein by reference.
(e) Pursuant to Planning Code Section 302, the Board of Supervisors finds that this
Planning Code Amendment will serve the public necessity, convenience, and welfare for the

reasons set forth in Planning Commission Resolution No. \_\_\_\_\_\_, and the Board incorporates such reasons herein by reference.

- (f) The Board of Supervisors has reviewed and considered the Final EIR and the environmental documents on file referred to herein. The Board of Supervisors has reviewed and considered the CEQA Findings, and hereby adopts them as its own and incorporates them by reference as though such findings were fully set forth in this ordinance.
- (g) The Board of Supervisors adopts the MMRP as a condition of this approval, and endorses those mitigation measures that are under the jurisdiction of other City Departments, and recommends for adoption those mitigation measures that are enforceable by agencies other than City agencies, all as set forth in the CEQA Findings and MMRP.
- (h) The Board of Supervisors finds that no substantial changes have occurred in the proposed Project that would require revisions in the Final EIR due to the involvement of new significant environmental effects or a substantial increase in the severity of previously identified significant effects, no substantial changes have occurred with respect to the circumstances under which the proposed Project is to be undertaken that would require major revisions to the Final EIR due to the involvement of new environmental effects or a substantial increase in the severity of effects identified in the Final EIR, and no new information of substantial importance to the proposed Project has become available which indicates that (1) the Project will have significant effects not discussed in the Final EIR, (2) significant environmental effects will be substantially more severe, (3) mitigation measure or alternatives found not feasible that would reduce one or more significant effects have become feasible or (4) mitigation measures or alternatives that are considerably different from those in the Final EIR would substantially reduce one or more significant effects on the environment.

Section 2. General Findings

(a) Findings Regarding Setback Requirement on Fourth Street. The increased
development in Central SoMa is likely to cause congestion and crowding for pedestrians on
the Central SoMa Plan Area's sidewalks, particularly near the intersection of the Central
Subway and Caltrain, due to the increased concentration of commuters using Muni and
Caltrain at that location. In most of the Plan Area, pedestrian congestion will be ameliorated
by widening sidewalks to the widths identified in the Better Streets Plan, pursuant to Planning
Code Section 138.1. However, the sidewalks on 4th Street between Bryant and Townsend
Streets cannot be widened to the extent recommended by the Better Streets Plan because
the Central Subway will run at grade in the middle of the street. Therefore, requiring the
buildings on 4th Street between Bryant Street and Townsend Street be set back five feet at
ground level will alleviate this impact to pedestrian congestion and crowding.

- (b) Findings Regarding Micro-Retail Uses in the Central SoMa Special Use District. The Plan seeks to provide small retail spaces, referred to as "micro-retail," to ensure that space is available for small, non-Formula Retail establishments, which are more likely to offer non-traditional and unique merchandise for residents and visitors. The micro-retail space requirements provide for a diversity of retail land uses, which will help preserve Central SoMa's distinct neighborhood character and help fulfill the City's Priority Policy of the General Plan that existing neighborhood-serving retail uses be preserved and enhanced and that opportunities for resident employment in and ownership of neighborhood-serving retail establishments be enhanced. In addition, the Board hereby incorporates by reference and adopts the findings set forth in Planning Code Section 303.1(a), which further support the provision of non-Formula Retail micro-retail spaces in the Central SoMa Plan Area.
  - (c) Findings Regarding Privately-Owned Public Open Space (POPOS).
- (1) Adequate open space is of vital importance to the desirability of downtown and South of Market as a place to visit, work or shop.

- (2) New non-residential development increases demands on the City's existing limited parks, recreational facilities, and open spaces, contributing to overcrowding of those facilities.
- (3) Publicly-accessible open space and recreation facilities are essential to creating and maintaining an attractive central business district and to generally create an environment appealing for workers, shoppers, and visitors. The economic sustainability and well-being of the City is dependent on the reputation of its commercial and visitor areas as pleasant and amenity-filled. Businesses choose to locate in San Francisco because of its balance of high-accessibility to other businesses and services and its livability. The skilled and creative workforce sought by businesses growing in San Francisco values spending time in an interesting and amenity-filled walkable urban environment. These spaces directly enhance the economic value of the commercial properties themselves.
- (4) New non-residential development increases the demand for parks, recreational facilities, and open space. These amendments provide for open space demanded as a result of new non-residential development. These amendments also provide for a reduction in open space requirements where recreational and open space amenities are provided by other means. Also, to ensure that these publicly accessible spaces mitigate the impacts described above, truly supplement the public open space system, and provide welcoming environments to all members of the public, indoor and upper-story spaces are discouraged in favor of outdoor, street-level spaces, except where a specific recreational amenity is provided that is necessarily indoors or the project location makes outdoor space undesirable (e.g., adjacent to a freeway). Further, limited amounts of food and beverage service retail are permitted in larger spaces created pursuant to this ordinance to ensure that these spaces are active and attractive to workers, visitors, and shoppers, as well as provide some revenue for the property owners.

(5) To ensure that the requirements of this ordinal	nce provide sufficient flexibility
for project sponsors to address the context of their particular site	es and address the impacts of
their developments, project sponsors are given options to meet	the requirements other than
by setting aside space on their project sites. These options inclu	ide (depending on zoning
district) provision of off-site open space and payment of fees in	lieu of providing any space.
Reasonable geographic latitude is given in provision of off-site s	paces. In-lieu fee amounts
are set based on the reasonably comparable costs of acquiring	land in the area of the
development and improving the property to the same high stand	lard of investment as would be
expected in a highly-trafficked public space in a high-density urb	pan area (i.e., significantly
higher cost per square foot for more intensive amenity, hardsca	pe, and engineering
investment than relatively cheaper expansive lawns and landsca	ape areas common in less
dense more outlying neighborhoods). These in-lieu fees are bas	sed on costs identified in
Downtown San Francisco Park, Recreation, and Open Space D	evelopment Impact Fee
Nexus Study by Hausrath Economics from April 2012.	

- (6) The San Francisco Infrastructure Level of Service Analysis (2014) ("LOS Analysis"), p. 22, concludes that four acres of open space are necessary for every 1,000 "Service Population Units." Each employee is equivalent to 0.19 "Service Population Units" (Hausrath Economics Group, "Phoenix Park and EDU Factors Study," A Report to City of Phoenix Planning Department, Sept. 1998, cited in San Francisco Citywide Nexus Analysis (2014) at p. 14 n. 22.) Thus, every 1,000 additional employees creates a demand for 0.76 acres of open space (4.0 acres/1,000 employees x 0.19 = 0.76 acres/1,000 workers).
- (7) Development under the Central SoMa Plan is expected to add 8.5 million gross square feet (gsf) of new non-residential building space, based on the Planning Department's *Buildout Analysis for Central SoMa* (January 25, 2018).

1	(8) This 8.5 million gsf would result in approximately 40,000 jobs (assuming an
2	employment density of approximately 220 gsf per worker). ("Central SoMa Growth Allocation
3	by TAZ - August 2016.")
4	(9) Because, as noted above, every 1,000 additional employees creates a
5	demand for 0.76 acres of open space, the Central SoMa Plan would create demand for an
6	additional 30.4 acres of open space.
7	(10) The San Francisco Citywide Nexus Analysis (2014) ("Citywide Nexus
8	Analysis"), at p. 15, states that the cost to construct new open space is approximately \$10.3
9	million per acre. Therefore providing 30.4 acres of new open space in Central SoMa would
10	cost the City approximately \$313 million.
11	(11) Non-residential development projects in Central SoMa pay the Eastern
12	Neighborhoods Infrastructure Impact Fee (Fee), of which 6% is dedicated to open space. As
13	of 2018, the maximum Fee paid by non-residential uses was \$19.81 per gsf; 6% of which is
14	\$1.19 per gsf. As such, non-residential projects in Central SoMa are expected to generate
15	approximately \$10 million towards open space, leaving an unfunded portion of nearly \$300
16	million.
17	(12) The Central SoMa Plan POPOS program would yield approximately four
18	acres of open space, based on the proposed requirement of 1 gsf of POPOS for every 50 gsf
19	of non-residential development and the expectation of 8.5 million of gsf of non-residential
20	development. At a cost of \$10.3 million per acre, these four acres of POPOS would be the
21	equivalent of approximately \$40 million of additional open space fees.
22	(13) Therefore, expanding the POPOS requirement to the Central SoMa Plan

Area is an essential part of the City's overall strategy to meet the demand for open space

generated by new residents and workers.

23

24

1 Section 3. The Administrative Code is hereby amended by revising Chapter 35, to 2 read as follows: 3 CHAPTER 35: RESIDENTIAL, HOTEL, AND HNDUSTRIALPDR COMPATIBILITY AND 4 5 PROTECTION 6 SEC. 35.1. SHORT TITLE. 7 This Chapter <u>35</u> may be referred to as the Residential and <u>Industrial PDR</u> Compatibility 8 and Protection Ordinance. SEC. 35.2. DECLARATION OF POLICY. 9 10 It shall be the policy of the City and County of San Francisco (City) to protect its 11 existing and future industrial businesses Production, Distribution, and Repair (PDR) Uses from potentially incompatible adjacent and nearby development provided that such industrial-Uses 12 13 are conducted and maintained in a manner consistent with proper and accepted customs and 14 standards and in accordance with all applicable federal, state, and local laws and regulations. 15 The City and County of San Francisco encourages the use of best available control technologies 16 and best management practices whenever possible to further reduce the potential for 17 incompatibility with other uses, including residential. 18 Furthermore, it shall be the policy of the City and County of San Francisco to support the 19 health, safety, and welfare of protect the future residents of and overnight visitors to industrial Industrial, PDR, and mixed-use neighborhoods by providing for a notification process 20 21 so that such residents and overnight visitors are made aware of some of the possible consequences of moving to or staying in an industrial or mixed use such neighborhoods and by 22 23 encouraging and, if possible, requiring, features in any new residential or hotel construction 24 designed to promote the compatibility of residential and hotel and adjacent or nearby industrial

*PDR* uses.

1	SEC. 35.3. DEFINITIONS.
2	For the purposes of this Chapter 35, the following definitions shall apply.
3	(a) "Adjacent Property" means all real property inside or within 150 feet of an Industrial Use
4	Zoning District.
5	$\frac{(b)}{(b)}$ "Eligible $\frac{1}{(b)}$ Use" means any legally existing, including legally non-
6	conforming, or future <i>Industrial PDR</i> Use, conducted or maintained for <i>industrial PDR</i> purposes,
7	in a manner consistent with proper and accepted customs and standards, as established and followed
8	by similar industrialPDR uses in the same neighborhood if such uses exist, and in accordance with al
9	applicable federal, state, and local laws and regulations.
10	"Hotel Use" is as defined in Planning Code Section 102.
11	(c) "Industrial PDR Use" means any industrial use as is as defined in the Planning Code
12	Section 102., including, but not limited to, Automotive as defined in Planning Code Section 223, Anima
13	Services as defined in Planning Code Section 224, Wholesaling, Storage, Distribution and Open Air
14	Handling of Materials and Equipment as defined in Planning Code Section 225, Manufacturing and
15	Processing as defined in Planning Code Section 226. Other Uses as defined in Planning Code Section
16	227, and Light Manufacturing. Wholesale Sales, Storage as defined in Planning Code Section 890.54.
17	Upon adoption of the permanent Eastern Neighborhoods Zoning Controls. "Industrial Use" shall also
18	include Production, Design, and Repair Uses ("PDR Uses"), as defined in the zoning controls,
19	including, but not limited to, Publishing, Audio/Visual, Arts, Fashion, Transport, Food/Event, Interior
20	Design. Construction, Equipment, Motor Vehicles, and Other PDR uses.
21	(d)—"Industrial PDR Use Zoning District" means a zoning district designated in Planning
22	Code Section 201 as an Industrial District, Production Distribution Repair District, or Eastern
23	Neighborhoods Mixed Use DistrictC-M (Heavy Commercial), M-1 (Light Industrial), M-2 (Heavy
24	Industrial), SPD (South Park), RSD (Residential/Service Mixed Use), SLR (Service/Light
25	Industrial/Residential Mixed Use), SLI (Service/Light Industrial), SSO (Service/Secondary Office), or

1	MB-CI (Mission Bay-Commercial Industrial). Upon adoption of the permanent Eastern Neighborhoods
2	Zoning Controls, "Industrial Use Zoning District" shall also include a zoning district within the
3	Eastern Neighborhoods Plan Area in which PDR is a principally permitted use, including, but not
4	limited to, zoning districts designated PDR Zone, Employment and Business Development Zone, or
5	Urban Mixed Use Zone.
6	"Property" means all real property inside a PDR Use Zoning District.
7	(e) "Residential Use" is as defined in Planning Code Section 102 means the use of any real
8	property as a dwelling unit or units, regardless of whether it is a primary residence.
9	(f)—"Transfer" means, but is not limited to, the following: sale or lease.
10	"Transferee" means a purchaser or lessee of all or any portion of a Property, and includes but
11	is not limited to the purchaser or lessee's partners, assigns, successors, representatives, and heirs.
12	"Transferee" shall not mean a guest at a Hotel or Motel.
13	"Transferor" means an owner of a Property who sells or leases all or any portion of the
14	structure to a Transferee, and includes but is not limited to the owner's partners, assigns, successors,
15	and representatives.
16	SEC. 35.4. PROTECTION OF INDUSTRIAL PDR USES.
17	No Eligible Industrial PDR Use shall be or become a public or private nuisance if the
18	PDR Use operates in compliance with the Municipal Code and state and federal law, and with the
19	terms of its permitsdue to any changed condition in Adjacent Property after the Industrial Use has been
20	in operation for more than two years if it was not a nuisance at the time it was established.
21	SEC. 35.5. EXEMPTIONS AND NONAPPLICATION.
22	(a) The provisions of Section 35.4 shall not apply whenever a nuisance results from
23	the negligent, improper, or illegal operation of any <i>Industrial PDR</i> Use.
24	

1	(b) This Chapter $35$ is not intended to superesede or limit any other provisions of the
2	Municipal Code with regard to the regulation and control of <i>Industrial PDR</i> Uses, including, but
3	not limited to, Article 11 of the Health and Safety Code.
4	* * * *
5	SEC. 35.6. NOTICE REQUIREMENTS FOR TRANSFER OF REAL PROPERTY FOR
6	RESIDENTIAL USE.
7	(a) <b>Notice Requirement.</b> The $\underline{t}\underline{T}$ ransferor of $\underline{Adjacent}$ -Property for Residential Use $\underline{or}$
8	<u>Hotel Use</u> must provide notice to the <u>#Transferee</u> as follows.
9	(1) <u>Timing of Disclosure.</u> For all transfers of Adjacent Property having any
10	Residential Use <u>or Hotel Use</u> , the <u>tTransferor</u> shall provide the disclosure described in
11	$S_S$ ubsection 35.6(a)(2) on a written document. This notice shall be provided for a lease prior to
12	the tenant(s) signing $athe$ lease, or for a purchase agreement for the transfer of the $Adjacent$
13	Property at the time required by California Civil Code Section 1102.3.
14	(2) Disclosure Contents of Disclosure Notice. The disclosure shall include a
15	citation to this Section 35.6, a copy of this Chapter 35 as is in effect when the disclosure notice is
16	provided, and a written statement containing substantially the following language in at least 12-
17	point font:
18	"DISCLOSURE OF ADJACENTNEIGHBORING INDUSTRIALPDR USES
19	You are purchasing or leasing property in an area that permits Production, Distribution, and
20	Repair (PDR) Uuses, as defined in Planning Code Section 102that may be adjacent to an existing
21	industrial use. Industrial PDR Uuses may subject you to inconveniences or discomfort arising
22	from Industrial their operations, which may include, but are not limited to: noise, odors, dust,
23	chemicals, smoke, operation of machinery, and loading and unloading operations, which may
24	occur throughout the day and night. One or more of these types of inconveniences may occur

even if the  $\frac{industrial}{PDR} \frac{Uuse}{Uuse}$  is operating in conformance with existing laws and regulations

1	and locally accepted customs and standards for operations of such use. If you live near
2	industrial uses, you You should be prepared to accept such inconveniences or discomfort as
3	normal and a necessary aspect of living in a neighborhood with mixed industrial PDR and
4	residential <u>Uuses</u> . <u>A PDR Uuse shall not be considered a public or private nuisance if it operates in</u>
5	compliance with the Municipal Code and state and federal law, and with the terms of its
6	permitsTransferor shall maintain a copy of this disclosure in the transferor's records for not less than
7	two years, and a copy shall be provided to the City or the transferee upon request."
8	(b) Affidavit of Disclosure.
9	(1) Contents of Affidavit. The $tT$ ransferor shall make and sign, upon penalty of
10	perjury, an affidavit containing the following information, with appropriate terms to be inserted in
11	place of the bracketed language, as specified: stating that the transferor provided the disclosure
12	required by this Section and shall attach a copy of the notice actually provided; provided, however,
13	that the attachment need not also include a copy of the then-current text of this Chapter. This affidavit,
14	with the attached notice provided, shall be maintained in the transferor's records for not less than two
15	years, and a copy shall be provided to the City or the transferee upon request.
16	(A) the identities of the Transferor and any entity on whose behalf the
17	<u>Transferor is acting;</u>
18	(B) the identity of the Transferee;
19	(C) the address, including unit number, of the portion of the Project being
20	transferred;
21	(D) whether the Transfer is a sale or lease; and
22	(E) the following language:
23	"I have provided to the [purchaser or lessee] the disclosure required by San Francisco
24	Administrative Code Chapter 35. Attached is a true and correct copy of the notice provided to the
25	[purchaser or lessee].

1	I declare under penalty of perjury under the laws of the State of California that the foregoing is
2	true and correct. Executed on [date] in [city and state]."
3	(2) Affidavit Transmitted to the Planning Department. The Transferor shall transmit
4	to the Planning Department, by any means acceptable to the Planning Department, the affidavit and a
5	copy of the disclosure notice provided to each Transferee; provided however, that the attachment need
6	not also include a copy of the then-current text of this Chapter 35. This transmittal must occur within
7	90 days of the transfer. Upon request of the Transferee, the Transferor shall also provide a copy of this
8	affidavit, with an attached copy of the disclosure notice referenced in the affidavit, to the Transferee.
9	(3) Affidavits Available to the Public. Pursuant to state and local law, upon request,
10	the Planning Department shall provide a copy of the affidavit and attached notice to any member of the
11	<u>public.</u>
12	(4) Covenants, Conditions, and Restrictions for Condominium Projects. If the
13	Property will be subdivided into condominiums, the requirements of this Section 35.6(b) shall be
14	included as terms of the Covenants, Conditions, and Restrictions ("CC&Rs") that will be filed with the
15	State and that govern owners of the property. Upon request, a copy of the CC&Rs shall be provided to
16	the Planning Department.
17	* * * *
18	(e) This Chapter shall not create any private right of action against the City. The City shall
19	have no duty or liability based on any failure to achieve the disclosure required by this Chapter or
20	based on the City's failure to prosecute. Enforcement. The Planning Department shall enforce this
21	Section 35.6 through the application of Planning Code Sections 176 and 176.1.
22	SEC. 35.7. PLANNING DEPARTMENT AND COMMISSION REVIEW OF
23	RESIDENTIAL PROJECTS.
24	The Planning Department and Commission shall consider, among other
25	considerations factors, the compatibility of uses when approving Residential Uses and Hotel Uses

<u>in PDR Use Zoning Districts</u> adjacent to or near existing Industrial Uses and to shall take all
reasonably available means through the City's design review and approval processes to
ensure that the design of such new residential <u>and hotel</u> development projects is sensitive to
both the existing $\underline{and\ future\ Industrial\ PDR}$ Uses $\underline{in\ these\ Districts}$ and the future residents $\underline{and}$
overnight visitors of the new development. Such eonsiderations factors may include, among
others:

- (a) The proposed project's consistency with the Industrial Area Design Guidelines;
- (b) The proposed project's overall design, acoustical treatment, and ventilation to achieve interior noise levels and ventilation compatible with residential standards; and
- (c) The location of non-habitable spaces or spaces such as closets, bathrooms, kitchens, and/or landscaping so that such spaces may provide a buffer between the proposed habitable residential areas and any common property line with *Industrial PDR* Uses.

### SEC. 35.8. SEVERABILITY.

In the event that a court or agency of competent jurisdiction holds that a Federal or State law, rule, or regulation invalidates any clause, sentence, paragraph, or section of this Chapter <u>35</u> or the application thereof to any person or circumstances, it is the intent of the Board of Supervisors that the court or agency sever such clause, sentence, paragraph, or section <u>or application thereof</u> so that the remainder of this <u>ordinance</u> <u>Chapter</u> shall remain in effect.

### SEC. 35.9. NO PRIVATE RIGHT OF ACTION AGAINST CITY.

This Chapter 35 shall not create any private right of action against the City. The City shall have no duty or liability based on any failure to achieve the disclosure required by this Chapter or based on the City's failure to enforce or prosecute pursuant to this Chapter.

1	Section 4. The Planning Code is hereby amended by adding Sections 128.1, 132.4,
2	175.1, 249.78, 263.32, 263.33, 263.34, 413.7, 432, 433, and 848; revising Sections 102, 124,
3	134, 135, 135.3, 138, 140, 145.1, 145.4, 151.1, 152, 152.1, 153, 155, 163, 169.3, 181, 182,
4	201, 206.4, 207.5, 208, 211.2, 249.36, 249.40, 249.45, 260, 261.1, 270, 270.2, 303.1, 304,
5	307, 329, 401, 411A.3, 413.10, 415.3, 415.5, 415.7, 417.5, 419, 419.6, 423.1, 423.2, 423.3,
6	423.5, 426, 427, 429.2, 603, 608.1, 802.1, 802.4, 803.3, 803.4, 803.5, 803.9, 809, 813, 825,
7	840, 841, 842, 843, 844, 845, 846, 847, 890.37, 890.116, and 890.124; and deleting Sections
8	263.11, 425, 802.5, 803.8, 815, 816, 817, and 818, to read as follows:
9	SEC. 102. DEFINITIONS.
10 -	* * * *
11	Floor Area, Gross. In Districts other than C-3, CMUO, and the Van Ness Special Use
12	<u>District</u> , the sum of the gross areas of the several floors of a building or buildings, measured
13	from the exterior faces of exterior walls or from the centerlines of walls separating two
14	buildings. Where columns are outside and separated from an exterior wall (curtain wall) that
15	encloses the building space or are otherwise so arranged that the curtain wall is clearly
16	separate from the structural members, the exterior face of the curtain wall shall be the line of
17	measurement, and the area of the columns themselves at each floor shall also be counted.
18	In C-3 and CMUO Districts and the Van Ness Special Use District, the sum of the gross
19	areas of the several floors of a building or buildings, measured along the glass line at windows
20	at a height of four feet above the finished floor and along a projected straight line parallel to
21	the overall building wall plane connecting the ends of individual windows, provided, however,
22	that such line shall not be inward of the interior face of the wall.

(a) Except as specifically excluded in this definition, "Gross Floor Area" shall include,

but not be limited to, the following:

23

24

1	(7) In districts other than C-3 <u>and CMUO</u> Districts, floor space in accessory
2	buildings; and
3	(8) In C-3 and CMUO Districts, any floor area dedicated to accessory or non-
4	accessory parking, except for bicycle parking, required off-street loading, and
5	accessory parking as specified in subsection (b)(7); and
6	* * *
7	(b) "Gross Floor Area" shall not include the following:
8	* * *
9	(4) Mechanical equipment, appurtenances, and areas necessary to the
10	operation or maintenance of the building itself (A) if located at an intermediate story of the
11	building and forming a complete floor level; or (B) in C-3 and CMUO Districts, if located on a
12	number of intermediate stories occupying less than a full floor level, provided that the
13	mechanical equipment, appurtenances, and areas are permanently separated from occupied
14	floor areas and in aggregate area do not exceed the area of an average floor as determined
15	by the Zoning Administrator;
16	* * *
17	(7) In C-3 and CMUO Districts, floor space dedicated to parking which does not
18	exceed the amount principally permitted as accessory, and is located underground.
19	* * *
20	(13) Ground floor area in the C-3-O, C-3-O(SD), C-3-S, C-3-S(SU), and C-3-G,
21	and CMUO Districts devoted to building or pedestrian circulation and building service;
22	* * * *
23	(16) Floor area in C-3, South of Market Mixed Use Districts, and Eastern
24	Neighborhoods Mixed Use Districts devoted to child care facilities, provided that:
25	

1	(A) Allowable indoor space is no less than 3,000 square leet and no
2	more than 6,000 square feet, and:
3	(B) The facilities are made available rent free, and:
4	(C) Adequate outdoor space is provided adjacent, or easily accessible, to
5	the facility. Spaces such as atriums, rooftops, or public parks may be used if they meet
6	licensing requirements for child care facilities, and
7	(D) The space is used for child care for the life of the building as long as
8	there is a demonstrated need. No change in use shall occur without a finding by the Planning
9	Commission that there is a lack of need for child care and that the space will be used for a
10	facility described in $S_{\underline{s}}$ ubsection $\underline{(b)}$ (17) below dealing with cultural, educational, recreational,
11	religious, or social service facilities;
12	(17) Floor area in C-3, South of Market Mixed Use Districts, and Eastern
13	Neighborhoods Mixed Use Districts permanently devoted to cultural, educational, recreational,
14	religious, or social service facilities available to the general public at no cost or at a fee
15	covering actual operating expenses, provided that such facilities are:
16	(A) Owned and operated by a nonprofit corporation or institution; or
17	(B) Are made available rent free for occupancy only by nonprofit
18	corporations or institutions for such functions. Building area subject to this $\underline{s}$ ubsection shall
19	be counted as Occupied Floor Area, except as provided in &subsections(a) through (f) in the
20	definition for Floor Area, Occupied, for the purpose of calculating the freight loading
21	requirements for the project;
22	* * * *
23	SEC. 124. BASIC FLOOR AREA RATIO.
24	(a) Except as provided in <u>Ssubsections</u> (b), (c), (d), (e), and (l) of this Section <u>124</u> , the
25	hasic Floor Area Ratio limits specified in the Zoning Control Table for the district in which the

lot is located, or in Table 124 below, shall apply to each building or development in the districts indicated.

3

1

TABLE 124		
BASIC FLOOR AREA RATIO LIMITS		
District	Basic Floor Area Ratio Limit	
* * * *		
RSD, SPD, NC-1, NCT-1, NC-S		
Haight		
Inner Clement		
Inner Sunset		
North Beach	1.8 to 1	
Outer Clement		
Sacramento		
24th Street-Noe Valley		
West Portal		
* * * *		
SLR, SLI	2.5 to 1	
SSO and in a 40 or 50 foot height district	3.0 to 1	
SSO and in a 65 or 80 foot height district	4.0 to 1	

1	<u>Code; or (2) a structure designated as an individual landmark or as contributory to a historic district</u>		
2	designated pursuant to Article 10 of this Code. The boundaries of the Preservation Lot shall be the		
3	boundaries of the Assessor's Lot on which the building is located at the time the ordinance making the		
4	designation is adopted, unless boundaries are otherwise specified in that ordinance.		
5	"Transfer Lot." A lot within the Central SoMa Special Use District from which		
6	Transferable Development Rights may be transferred.		
7	"Transferable Development Rights (TDR)." Units of allowable Gross Floor Area that		
8	may be transferred, pursuant to the provisions of this Section and Article 11 of this Code, from a		
9	Transfer Lot to increase the allowable Gross Floor Area of a development on a Development Lot.		
10	"Unit of TDR." One unit of TDR is one square foot of Gross Floor Area.		
11	(c) Applicability. TDR may be transferred from a Development Lot to a Transfer Lot, subject to		
12	the requirements set forth in this Section 128.1.		
13	(1) The maximum TDR available for transfer from a Transfer Lot consists of the		
14	difference between the allowable Gross Floor Area on the Transfer Lot and the actual Gross Floor		
15	Area of the development located on the Transfer Lot. For purposes of this Section, the allowable Gross		
16	Floor Area of the Transfer Lot is as follows:		
17	(A) 3.0 Floor Area Ratio for projects in height districts of 40 to 49 feet;		
18	(B) 4.0 Floor Area Ratio for projects in height districts of 50 to 59 feet;		
19	(C) 5.0 Floor Area Ratio for projects in height districts of 60 to 69 feet;		
20	(D) 6.0 Floor Area Ratio for projects in height districts of 70 to 85 feet; and		
21	(E) 7.5 Floor Area Ratio for projects in height districts over 85 feet.		
22	(2) TDR may not be transferred for use on any lot on which there is a Significant or		
23	Contributory building designated pursuant to Article 11 or any building designated pursuant to Article		
24	10; provided that this restriction shall not apply if the Historic Preservation Commission finds that the		
25	additional space resulting from the transfer of TDR is essential to make economically feasible the		

1	reinforcement of a Significant or Contributory building designated pursuant to Article 11 to meet the		
2	standards for seismic loads and forces of the Building Code, in which case TDR may be transferred fo		
3	that purpose, provided that the project sponsor has satisfied all other requirements of this Section and		
4	Article 11, including but not limited to the requirements of Sections 1111 through 1111.6.		
5	(3) Notwithstanding any other provision of this Section 128.1, development on a		
6	Development Lot is limited by the provisions of this Code, other than those on floor area ratio,		
7	governing the approval of projects, including but not limited to the requirements relating to height,		
8	bulk, setback, sunlight access, and separation between towers, and any limitations imposed pursuant to		
9	Section 329 review applicable to the Development Lot.		
10	(d) Controls. The transfer of TDR shall be allowed only under the following circumstances:		
11	(1) The Transfer Lot is a Preservation Lot or consists of a building all of the housing		
12	units of which are Affordable Housing Units as defined in Section 401.		
13	(2) The purchaser of the TDR is a Development Lot as defined in Section 128 and		
14	<u>128.1.</u>		
15	(e) Additional Requirements. Projects transferring TDR pursuant to this Section 128.1 are		
16	subject to the requirements of Planning Code Section 128(e) through (l).		
17	SEC. 132.4. SETBACKS, STREETWALL ARTICULATION, AND TOWER SEPARATION		
18	IN THE CENTRAL SOMA SPECIAL USE DISTRICT.		
19	(a) Purpose. The controls in this Section 132.4 are intended to ensure that new buildings in the		
20	Central SoMa Special Use District contribute to the activation, safety, and dynamism of the		
21	neighborhood, help create a strong urban room, and facilitate a substantial amount of light and air to		
22	the neighborhood's major streets.		
23	(b) Definitions. The definitions of Section 102 shall apply, as well as the following additional		
24	definitions.		
25	"Mid-Rise Building." A building above 85 feet and up to 160 feet in Height.		

1	"Mid-Rise Portion." The portion of a Mid-Rise Building above 85 feet in Height.		
2	"Separation." The distance, measured horizontally, between the outside surfaces of the		
3	exterior walls of the subject buildings.		
4	"Tower." Any building taller than 160 feet in Height.		
5	"Tower Portion." The portion of a Tower above 85 feet in Height.		
6	(c) Applicability. The controls in this Section 132.4 apply within the Central SoMa Special Use		
7	District, established in Section 249.78.		
8	(d) Controls.		
9	(1) Streetwall.		
10	(A) Requirements. Buildings shall be built up to the street- or alley-facing		
11	property line up to 65 feet in Height, subject to the controls of Section 261.1 as applicable, except as		
12	provided in subsection (B) below.		
13	(B) Permitted Streetwall Setbacks. Notwithstanding the requirements of		
14	subsection (A), any building may be recessed from the property line as follows:		
15	(i) To the extent necessary to accommodate any setback required by this		
16	<u>Code;</u>		
17	(ii) For portions of residential buildings with walk-up dwelling units that		
18	have setbacks in accordance with the Ground Floor Residential Guidelines;		
19	(iii) For publicly-accessible open space built pursuant to the		
20	requirements of Section 138; or		
21	(iv) For building façade architectural articulation and modulation up to		
22	a maximum depth of 5 feet.		
23	(2) Setbacks.		
24	(A) For Mid-Rise Buildings in the CS Bulk District, as defined in Section 270(h),		
25	the following requirements apply:		

1	(i) Along all street- and alley-facing property lines, a 15-foot setback is		
2	required for the Mid-Rise Portion for at least 60 percent of the frontage length. This setback may be		
3	reduced for obstructions permitted by Section 136;		
4	(ii) Along all interior property lines, a 15-foot setback is required for the		
5	Mid-Rise Portion for the entire frontage. This setback may be reduced for obstructions permitted		
6	according to Section 136.		
7	(B) For Towers in the CS Bulk District, along all property lines, a 15-foot		
8	setback is required for the Tower Portion for the entire frontage. This setback may be reduced for		
9	obstructions permitted according to Section 136.		
10	(C) Along 4th Street between Bryant Street and Townsend Street, building		
11	facades on new development shall be set back from the street-facing property line by a minimum depth		
12	of five feet to a minimum height of 25 feet above sidewalk grade. This setback shall be designed as an		
13	extension of the sidewalk, free of columns or other obstructions, except as allowed according to Section		
14	136, and shall generally be available to the public at all times for pedestrian circulation.		
15	(3) Building Separation.		
16	(A) The Tower Portion of a project shall have a horizontal separation of at least		
17	115 feet from the Tower Portion of any other Tower.		
18	(B) Through the procedures of Section 329, the Planning Commission may		
19	reduce the separation required under subsection (A) if it finds that a Tower project meets all of the		
20	following criteria:		
21	(i) The Tower Portion of the project has, at a minimum, a horizontal		
22	separation of at least 85 feet from the Tower Portion of any other Tower;		
23	(ii) The maximum floor area of any floor of the Tower Portion of the		
24	project is no more than 10,000 gross square feet;		

1	(111) The maximum height of the uppermost building element or mass,	
2	occupied or unoccupied, of the Tower has a difference of at least 50 feet in Height from the maximum	
3	height of the uppermost element of any other Tower within 115 feet of horizontal distance; and	
4	(iv) The Tower Portion of the project is designed so as to maximize	
5	apparent distance and architectural differentiation from any other nearby Tower.	
6	(C) The Tower Portion of a project shall have a horizontal separation of at least	
7	30 feet from any Mid-Rise Portion on the same development lot, except that a bridge between the	
8	Tower Portion and the Mid-Rise Portion may be permissible up to a height of 130 feet if the bridge is	
9	no more than one story in height, is set back a minimum of 15 feet from any property line, and is	
10	visually subordinate to the buildings it connects.	
11	(D) Any development containing both a Tower Portion and Mid-Rise Portion	
12	shall be designed to emphasize a visual distinction between the Tower and Mid-Rise Portions as	
13	separate structures. * * * *	
14	SEC. 134. REAR YARDS, R, NC, C, SPD, M, MUG, WMUG, MUO, MUR, UMU, RED,	
15	<u>AND</u> RED-MX <del>, RSD, SLR, SLI AND SSO</del> DISTRICTS.	
16	The rear yard requirements established by this Section 134 shall apply to every	
17	building in the districts listed below. To the extent that these provisions are inconsistent with	
18	any Special Use District or Residential Character District, the provisions of the Special Use	
19	District or Residential Character District shall apply. These requirements are intended to	
20	assure the protection and continuation of established midblock, landscaped open spaces, and	
21	maintenance of a scale of development appropriate to each district, consistent with the	
22	location of adjacent buildings.	
23	(a) Basic Requirements. The basic rear yard requirements shall be as follows for the	
24	districts indicated:	

7	(1) RH-1(D), RH-1, RH-1(S), RW-3, RW-4, RC-3, RC-4, NC Districts other		
2	than the Pacific Avenue NC District, C, M, MUG, WMUG, MUO, MUR, UMU, RED, RED-		
3	MX, <u>and SPD, RSD, SLR, SLI and SSO</u> Districts. The minimum rear yard depth shall be equal		
4	to 25% of the total depth of the lot on which the building is situated, but in no case less than		
5	15 feet. For buildings containing only SRO Units in the South of Market Mixed Use and Eastern		
6	Neighborhoods Mixed Use Districts, the minimum rear yard depth shall be equal to 25% of the		
7	total depth of the lot on which the building is situated, but the required rear yard of SRO		
8	buildings not exceeding a height of 65 feet shall be reduced in specific situations as described		
9	in $S_{\underline{S}}$ ubsection (c) below.		
10	* * *		
11	(C) RC-3, RC-4, NC-3, NCT-3, Broadway, Fillmore Street NCT, Hayes-		
12	Gough NCT, Japantown, SoMa NCT, Mission Street NCT, Polk Street, Pacific Avenue, C		
13	M, SPD, RSD, SLR, SLI, SSO, MUR, MUG, MUO, and UMU Districts. Rear yards shall be		
14	provided at the lowest story containing a Dwelling Unit, and at each succeeding level or story		
15	of the building. In the Hayes-Gough NCT, lots fronting the east side of Octavia Boulevard		
16	between Linden and Market Streets (Central Freeway Parcels L, M, N, R, S, T, U, and V) are		
17	not required to provide rear yards at any level of the building, provided that the project fully		
18	meets the usable open space requirement for Dwelling Units per pursuant to Section 135 of		
19	this Code, the exposure requirements of Section 140, and gives adequate architectural		
20	consideration to the light and air needs of adjacent buildings given the constraints of the		
21	project site.		
22	* * * *		
23	(c) Reduction of Requirements in RH-2, RH-3, RTO, RTO-M, RM-1, and RM-2		

Districts. The rear yard requirement stated in Paragraph subsection (a)(2) above and as stated

in Paragraph subsection (a)(1) above for SRO buildings located in either the South of Market

24

Mixed Use or the Eastern Neighborhoods Mixed Use Districts not exceeding a height of 65 feet, shall be reduced in specific situations as described in this Ssubsection (c), based upon conditions on adjacent lots. Except for those SRO buildings referenced above in this paragraph whose rear yard can be reduced in the circumstances described in Ssubsection (c) to a 15-foot minimum, under no circumstances, shall the minimum rear yard be thus reduced to less than a depth equal to 25 percent of the total depth of the lot on which the building is situated, or to less than 15 feet, whichever is greater.

# SEC. 135. USABLE OPEN SPACE FOR DWELLING UNITS AND GROUP HOUSING, R, NC, MIXED USE, C, AND M DISTRICTS.

Except as provided in Sections 134.1, 172, and 188 of this Code, usable open space shall be provided for each dwelling and each group housing structure in R, NC, C, Mixed Use, and M Districts according to the standards set forth in this Section <u>135</u> unless otherwise specified in specific district controls elsewhere in this Code.

(d) **Amount Required.** Usable open space shall be provided for each building in the amounts specified herein and in Tables 135A and B for the district in which the building is located; provided, however, that in the Downtown Residential (DTR) Districts, open space shall be provided in the amounts specified in Section 825 of this Code.

In Neighborhood Commercial Districts, the amount of usable open space to be provided shall be the amount required in the nearest Residential District, but the minimum amount of open space required shall be in no case greater than the amount set forth in Table 135A for the district in which the building is located. The distance to each Residential District shall be measured from the midpoint of the front lot line or from a point directly across the street therefrom, whichever requires less open space.

1	* * * *		
2	(5) Eastern Neighborhoods Mixed Use Districts.		
3	(A) Minimum amount.		
4	(i) Dwelling units, excluding SRO dwelling units. The minimum		
5	amount of usable open space	to be provided for use by each	dwelling unit shall be as
6	specified in Table 135B.		
7	<u>(ii)</u>	<i><u>For gG</u>roup housing <del>structure</del></i>	<del>s and,</del> <u>including</u> SRO <u>dwelling</u>
8	<b>units</b> ភ្. <i>ŧ<u>T</u></i> he minimum amount	of usable open space provided	for use by each bedroom shall
9	be one-third the amount required for a dwelling unit as specified in Table 135B.		
10	(B) Compliance.		
11	(i) Privately-owned public open space. Usable open space		
12	requirements in these areas may be fulfilled by providing privately-owned public open space		
13	as specified in Table 135B.		
14	(ii) Towers in the CMUO District. Residential developments taller tha		
15	160 feet shall provide on-site at least 36 square feet per unit or bedroom of the open space requirement		
16	of Table 135B. Any additional open space required pursuant to Table 135B may be satisfied through		
17	payment of the fee established in Section 427.		
18	(iii) Payment in case of Variance or exception. Projects granted a		
19	usable open space Variance pursuant to Section 305 or an exception through Section 329 shall pay the		
20	fee established in Section 427 for each square foot of useable open space not provided.		
21	* * * *		
22	TABLE 135 A		
23	MINIMUM USABLE OPEN SPACE FOR DWELLING UNITS AND GROUP HOUSING		
24	OUTSIDE THE EAS	TERN NEIGHBORHOODS MIX	KED USE DISTRICT
25	District	Square Feet <i>Of of</i> Usable	Ratio of Common Usable

1 2 3		Open Space Required <i>For for</i> Each Dwelling Unit If All  Private	Open Space That May Be Substituted for Private
4	* * *		
5	C-3, <i>C-M, SLR, SLI, SSO,</i> M-1,	36	1.33
6	M-2		
7	* * * *		

10 (h) **Pu** 

- (h) Publicly-Accessible Usable Open Space Standards. In DTR Districts and the Eastern Neighborhoods Mixed Use Districts, some or all of the usable open space requirements may be fulfilled by providing privately-owned public open space. Any space credited as publicly-accessible usable open space, where permitted or required by this Code, shall meet the following standards:
- (1) **Types of Open Space**. Open space shall be of one or more of the following types:
- (A) An unenclosed park or garden at street grade or following the natural topography, including improvements to hillsides or other unimproved public areas;
- (B) An unenclosed plaza at street grade, with seating areas and landscaping and no more than 10 percent of the total floor area devoted to facilities for food or beverage service, exclusive of seating areas as regulated in Section 138(d)(5);
- (C) An unenclosed pedestrian pathway which complies with the standards of Section 270.2 and which is consistent with applicable design guidelines.
- (D) Streetscape improvements with landscaping and pedestrian amenities that result in additional pedestrian space beyond the pre-existing sidewalk width

1	and conform to the Better Streets Plan and any other applicable neighborhood streetscape
2	plans perpursuant to Section 138.1 or other related policies such as those associated with
3	sidewalk widenings or building setbacks, other than those intended by design for the use of
4	individual ground floor residential units; and
5	(2) Standards of Open Space. Open space shall meet the standards
6	described in Section 138(d)(1) through (11) of this Code.
7	(3) Maintenance. Maintenance requirements for open space in these areas are
8	subject to Section 138(h) of this Code.
9	(4) Informational Plaque. Signage requirements for open space in these areas
10	are subject to Section 138(i) of this Code.
11	(5) Open Space Provider. Requirements regarding how to provide and
12	maintain open space are subject to Section 138(f) of this Code.
13	(6) Approval of Open Space Type and Features. Approval of open space in
14	these areas is subject to requirements of Section 138(d) of this Code.
15	* * * *
16	SEC. 135.3. USABLE OPEN SPACE FOR USES OTHER THAN DWELLING UNITS,
17	GROUP HOUSING AND LIVE/WORK UNITS WITHIN THE ${\it SOUTH OF MARKET},$ EASTERN
18	NEIGHBORHOODS MIXED USE, AND DTR DISTRICTS.
19	(a) Amount of Open Space Required. All newly constructed structures, all structures
20	to which gross floor area Gross Floor Area equal to 20% percent or more of existing gross floor
21	area Gross Floor Area is added, and all structures in the SSO and Eastern Neighborhoods Mixed
22	Use Districts within which floor area is converted to office use other than office use accessory
23	to a non-office use shall provide and maintain usable open space for that part of the new,
24	additional or converted square footage which is not subject to Sections 135.1 and 135.2 as

follows:

# MINIMUM USABLE OPEN SPACE REQUIREMENTS FOR USES OTHER THAN DWELLING UNITS, GROUP HOUSING AND LIVE/WORK UNITS IN THE SOUTH OF MARKET, EASTERN NEIGHBORHOODS MIXED USE, AND DTR DISTRICTS

4	Use	Square Feet of Useable Open Space
5		Required
6	* * * *	
7	Manufacturing and light industrial, storage	1 sq. ft. per 120 gross sq. ft. of occupied floor
8	without distribution facilities, and like uses in the	area of new or added square footage
9	South of Market Mixed Use Districts	
10	* * * *	
11	Office uses, as defined in 890.70, in the South of	1 sq. ft. per 90 sq. ft. of occupied floor area of
12	Market Mixed Use Districts	new, converted or added square footage
13	* * * *	

14

1

2

3

.

\* \* \* \*

15 16

17

18

(2) Eastern Neighborhoods Mixed Use Districts. In the Eastern Neighborhoods Mixed Use Districts, the open space requirements of this Section <u>135.3</u> may be fulfilled by providing privately-owned public open space. Such open space is subject to the following:

19

20

(A) The amount of open space required pursuant to Table 135.3 may be reduced by 33% percent if it is publicly accessible usable open space.

21

22

(B) Publicly accessible usable open space is required to meet all requirements specified in Section 135(h) of this Code.

2324

25

(C) Up to 50%-percent of the publicly accessible open space may be provided off-site, subject to Section 329 of this Code for projects to which that Section applies and Section 307(h) for other projects. Any such space shall meet the publicly accessible open

1	space standards set forth <u>in Section 135(h)</u> and be provided within 800 feet of the project. The
2	publicly accessible off-site usable open space shall be constructed, completed, and ready for
3	use no later than the project itself, and shall receive its Certificate of Final Completion from
4	the Department of Building Inspection prior to the issuance of any Certificate of Final
5	Completion or Temporary Certificate of Occupancy for the project itself. <u>This subsection (C)</u>
6	shall not apply to projects in the CMUO District, and instead such projects shall comply with Section
7	<u>138.</u>
8	* * * *
9	SEC. 138. PRIVATELY-OWNED PUBLIC OPEN SPACE (POPOS) REQUIREMENTS
10	IN C-3 DISTRICTS.
11	(a) Requirement Applicability. The following projects shall provide open space in the amount
12	and in accordance with the standards set forth in this Section:
13	(1) In C-3 Districts, any project proposing new construction of An applicant for a
14	permit to construct a new a Non-Residential building or an addition of Gross Floor Area equal to
15	20 percent or more of an existing Non-Residential building (hereinafter "building"). Institutional
16	uses in C-3 Districts are exempt from the requirements of this Section 138.in C-3 Districts shall provide
17	open space in the amount and in accordance with the standards set forth in this Section. All
18	determinations concerning the adequacy of the amount of open space to be provided and its compliance
19	with the requirements of this Section shall be made in accordance with the provisions of Section 309.
20	(2) In the CMUO District, any project proposing new construction or an addition of
21	50,000 gross square feet or more of Non-Residential use. Institutional and PDR uses in the CMUO
22	District are exempt from the requirements of this Section 138.
23	(b) Amount Required. Except in the C-3-O(SD) District, o Open space shall be provided
24	in the amounts specified in Table 138-below for all uses except (i) Residential Uses, which shall be
25	governed by Section 135 of this Code and (ii) Institutional Uses.

*Table 138* 

Minimum Amount of Open Space Required		
Use District	Ratio of Square Feet of Open Space to Gross Floor Area With Open	
	Space Requirement	
C-3-O	1:50	
C-3-R	1:100	
C-3-G	1:50	
C-3-S	1:50	
C-3-O (SD)	1:50	
<u>CMUO</u>	1:50; however, every square foot of the following amenities shall count as 1.33	
	square feet towards meeting the requirements of this Section: (1) playgrounds; (2)	
	community gardens; (3) sport courts; and (4) dog runs.	

(c) Location. The open space required by this Section may be on the same site as

shall be developed and open for use prior to issuance of a first certificate of occupancy, as

defined in Section 401 of this Code, of the building project whose open space requirement is

the *buildingproject* for which the permit is sought, or within 900 feet of it on either private property or, with the approval of all relevant public agencies, public property, provided that all open space *required by this Section for a project within the C-3 District shall must* be located entirely within the C-3 District. *Projects within the CMUO District may provide the open space required by this Section within one-half mile of the project if the required open space is on publicly-owned land underneath or adjacent to the I-80 freeway*. Open space is within 900 feet of the building *for which the permit is sought* within the meaning of this Section if any portion of the *buildingproject* is located within 900 feet of any portion of the open space. Off-site open space

2 for enforcement under this Code, including but not limited to the provisions of Sections 176 3 and 176.1. (d) Types and Standards of Open Space. 4 5 (1) C-3 Districts. In C-3 Districts, Eexcept as otherwise provided in Ssubsection 6 (ef), the project-applicant may satisfy the requirements of this Section by providing one or more 7 of the following types of open space: A plaza, an urban park, an urban garden, a view terrace, 8 a sun terrace, a greenhouse, a small sitting area (a "snippet"), an atrium, an indoor park, or a public sitting area in a galleria, in an arcade, in a public street or alley, or in a pedestrian mall 9 10 or walkway, as more particularly defined in the table entitled "Guidelines for Open Space" in 11 the Open Space Section of the Downtown Plan, or any amendments thereto, provided that the 12 open space meets the following minimum standards. The open space shall: (+A) Be of adequate size; 13 14 (2B) Be situated in such locations and provide such ingress and egress 15 as will make the area easily accessible to the general public; (3C) Be well-designed, and where appropriate, be landscaped; 16 17 (4D) Be protected from uncomfortable wind; 18 (5E) Incorporate various features, including ample seating and, if 19 appropriate, access to food service, which will enhance public use of the area; 20 (6F) Have adequate access to sunlight if sunlight access is appropriate 21 to the type of area; 22 (7G) Be well-lighted if the area is of the type requiring artificial 23 illumination; 24 (8H)Be open to the public at times when it is reasonable to expect 25 substantial public use;

being met off-site. Failure to comply with the requirements of this subsection shall be grounds

1	(9 <u>I</u> ) Be designed to enhance user safety and security;
2	$(\mathcal{H}\underline{\mathcal{J}})$ If the open space is on private property, provide toilet facilities oper
3	to the public; and
4	$(\mathcal{H}\underline{K})$ Have at least 75 percent of the total open space approved be open
5	to the public during all daylight hours.
6	(2) CMUO District. In the CMUO District, a project shall satisfy the requirements
7	listed below, as well as the approval process described in subsection (f):
8	(A) Projects shall meet the minimum standards of subsection (e)(1).
9	(B) Projects may provide open spaces outdoors or indoors, or may pay the in-
10	lieu fee as set forth in Section 427 and subject to Commission review pursuant to (f) below, except that
11	development on sites of 40,000 square feet or more and located south of Bryant Street shall provide the
12	required open space outdoors and may not pay an in-lieu fee.
13	(C) All open space provided shall be at street grade up to an amount that equals
14	15 percent of the lot area. Any additional required open space may be provided above street grade.
15	(D) All open space shall be publicly accessible, at a minimum, from 7AM to
16	6PM every day.
17	(E) All outdoor open space provided at street grade, except space provided
18	underneath the I-80 freeway, shall meet the following requirements:
19	(i) The open space shall be open to the sky, except for obstructions
20	permitted by Section 136;
21	(ii) Any buildings on the subject property that directly abut the open
22	space shall meet the active space requirements of Section 145.1; and
23	(iii) The open space shall be maximally landscaped with plantings on
24	horizontal and vertical surfaces, subject to the appropriate design for circulation routes and any
25	recreational or public amenities provided.

1	(F) All indoor open spaces provided at street grade shall:
2	(i) Have a minimum area of 2,500 square feet;
3	(ii) Have a minimum floor-to-ceiling height of 20 feet;
4	(iii) Provide openings directly to a sidewalk or other publicly-accessible
5	outdoor space and, weather permitting, be accessible without the need to open doors;
6	(iv) Be situated, designed, and programmed distinctly from building
7	lobbies or other private entrances to the building;
8	(G) All spaces shall include at least one publicly-accessible potable water
9	source convenient for drinking and filling of water bottles.
10	(H) Any food service area provided in the required open space shall occupy no
11	more than 20% of the open space;
12	(I) Any restaurant seating shall not take up more than 20% of the seating and
13	tables provided in the required open space; and
14	(J) All spaces shall facilitate three-stream waste sorting and collection.
15	(e) Approval of Open Space Type and Features.
16	(1) In C-3 Districts, Tthe type, size, location, physical access, seating and table
17	requirements, landscaping, availability of commercial services, sunlight and wind conditions
18	and hours of public access shall be reviewed and approved in accordance with the provisions
19	of Section 309, and shall generally conform to the "Guidelines for Open Space" in the Open
20	Space Section of the Downtown Plan, or any amendments thereto.
21	The Commission may, by resolution, declare certain types of open space ineligible $\underline{to}$
22	meet the requirements of this Section 138, either throughout C-3 Districts, or in certain defined
23	areas, if it determines that a disproportionate number of certain types of open space, or-that
24	an insufficient number of parks and plazas, is being provided in order to meet the public need
25	

1	for open space and recreational uses. Such resolution may exempt from its application
2	projects whose permit applications are on file with the Planning Department.
3	Over time, no more than 20 percent of POPOS in the space provided under this Section
4	138C-3 Districts shall be indoor space and at least 80 percent shall be outdoor space. Once an
5	indoor space has been approved, another such feature may not be approved until the total
6	square footage of outdoor open space features approved under this subsectionSection exceeds
7	80 percent of the total square footage of all open spaces approved under this
8	subsectionSection.
9	(2) In the CMUO District, all determinations concerning the adequacy of the location,
10	amount, amenities, design, and implementation of open space required by this Section shall be made in
11	accordance with the provisions of Section 329 and subsection (e), above. As part of this determination,
12	the Planning Commission shall consider the ability of the open space to meet the open space, greening,
13	and community needs of the neighborhood, as follows:
14	(A) Location. The provision of outdoor space, including off-site, should be
15	given preference over the provision of indoor space and/or the payment of the in-lieu fee. The
16	Commission may approve the provision of indoor space and/or the payment of the in-lieu fee only
17	where the provision of outdoor space would:
18	(i) Be subject to substantially negative or unpleasant environmental
19	conditions, such as noise, wind, or lack of access to direct sunlight; and/or
20	(ii) Where provision of the open space outdoors would substantially
21	degrade the street wall or otherwise undermine the pedestrian experience.
22	(B) Amenities. The type of amenities provided shall take into consideration and
23	complement the amenities currently and foreseeably provided in nearby publicly-accessible open
24	spaces and recreational facilities, both publicly and privately owned, with a preference given to
25	provision of amenities and types of spaces lacking or over-utilized in the area.

1 \* \* \* \*

# SEC. 140. ALL DWELLING UNITS IN ALL USE DISTRICTS TO FACE ON AN OPEN AREA.

- (a) Requirements for Dwelling Units. With the exception of Dwelling Units in SRO buildings in the South of Market Mixed Use Districts, in each Dwelling Unit in any use district, the required windows (as defined by Section 504 of the San Francisco Housing Code) of at least one room that meets the 120-square-foot minimum superficial floor area requirement of Section 503 of the Housing Code shall face directly onto an open area of one of the following types:
- (1) A public street, public alley at least 20 feet in width, side yard at least 25 feet in width, or rear yard meeting the requirements of this Code; provided, that if such windows are on an outer court whose width is less than 25 feet, the depth of such court shall be no greater than its width; or
- (2) An open area (whether an inner court or a space between separate buildings on the same lot) which is unobstructed (except for fire escapes not projecting more than necessary for safety and in no case more than four feet six inches, chimneys, and those obstructions permitted in Sections 136(c)(14), (15), (16), (19), (20) and (29) of this Code) and is no less than 25 feet in every horizontal dimension for the floor at which the Dwelling Unit in question is located and the floor immediately above it, with an increase of five feet in every horizontal dimension at each subsequent floor, except for SRO buildings in the Eastern Neighborhoods Mixed Use Districts, which are not required to increase five feet in every horizontal dimension until the fifth floor of the building.

SEC. 145.1. STREET FRONTAGES IN NEIGHBORHOOD COMMERCIAL, RESIDENTIAL-COMMERCIAL, COMMERCIAL, AND MIXED USE DISTRICTS.

1	(a) <b>Purpose.</b> The purpose of this Section is to preserve, enhance, and promote
2	attractive, clearly defined street frontages that are pedestrian-oriented and fine-grained, and
3	whichthat are appropriate and compatible with the buildings and uses in Neighborhood
4	Commercial Districts, Commercial Districts, Residential-Commercial Districts, and Mixed Use
5	Districts.
6	* * * *
7	(c) Controls. The following requirements shall generally apply, except for those
8	controls listed in subsections (1) Above Grade Parking Setback and (4) Ground Floor Ceiling
9	Height, which only apply to a "development lot" as defined above.
10	In NC-S Districts, the applicable frontage shall be the primary facade(s) which that
11	contains customer entrances to commercial spaces.
12	* * * *
13	(4) Ground Floor Ceiling Height. Unless otherwise established elsewhere in
14	this Code:
15	(A) All ground floor uses in UMU Districts shall have a minimum floor-to-
16	floor height of 17 feet, as measured from grade. Ground floor Residential Uses shall also be
17	designed to meet the City's Ground Floor Residential Design Guidelines.
18	(B) Ground floor Non-Residential Uses in all C-3, NCT, DTR, Chinatown
19	Mixed Use, RSD, SLR, SLI, SPD, SSO, RED-MX, WMUG, MUG, MUR, WMUO, and MUO
20	Districts shall have a minimum floor-to-floor height of 14 feet, as measured from grade.
21	* * * *
22	SEC. 145.4. REQUIRED GROUND FLOOR COMMERCIAL USES.
23	(a) Purpose. To support active, pedestrian-oriented commercial uses on important
24	commercial streets.

1	(b) Applicability. The requirements of this Section apply to the following street
2	frontages.
3	* * *
4	(7) Fourth Street, between <u>Folsom</u> Bryant and Townsend <u>Streets</u> in the <u>SLI and</u>
5	CMUO Districts;
6	* * *
7	(28) Any street frontage that is in the Polk Street Neighborhood Commercial
8	District; and,
9	(29) Pacific Avenue, between Van Ness Avenue and Jones Street, on lots
10	where the last known ground floor use was a commercial or retail use-:
11	(30) Folsom Street, between 4th and 6th Streets in the CMUO and MUG Districts;
12	(31) Second Street, on the west side, between Dow Place and Townsend Street in the
13	CMUO District;
14	(32) Third Street, between Folsom Street and Townsend Street in the CMUO and C-3-0
15	<u>Districts;</u>
16	(33) Brannan Street, between Third Street and Fourth Street, in the CMUO District;
17	<u>and</u>
18	(34) Townsend Street, on the north side, between Second Street and Fourth Street.
19	* * *
20	SEC. 151.1. SCHEDULE OF PERMITTED OFF-STREET PARKING SPACES IN
21	SPECIFIED DISTRICTS.
22	* * * *
23	Table 151.1
24	OFF-STREET PARKING PERMITTED AS ACCESSORY
25	Use or Activity Number of Off-Street Car Parking Spaces

1		or Space Devoted to Off-Street Car
2		Parking Permitted
3	RESIDENTIAL USES	
4	* * * *	
5	Dwelling Units and SRO Units in SLI, SALI,	P up to one car for each four Dwelling or
6	SSO, MUG outside of the Central SoMa SUD,	SRO Units; C up to 0.75 cars for each
7	WMUG, MUR, MUO, WMUO, SPD Districts,	Dwelling Unit, subject to the criteria and
8	except as specified below	conditions and procedures of Section
9		151.1(e) or (f), NP above 0.75 cars for each
10		Dwelling or SRO Unit.
11	Dwelling Units in <i>SLI,</i> SALI, <i>SSO,</i> MUG	P up to one car for each four Dwelling Units;
12	outside of the Central SoMa SUD, WMUG,	C up to one car for each Dwelling Unit,
13	MUR, MUO, WMUO, and SPD Districts with	subject to the criteria and conditions and
14	at least two bedrooms and at least 1,000	procedures of Section 151.1(e) or (f); NP
15	square feet of Occupied Floor Area	above one car for each Dwelling Unit.
16	* * * *	
17	Dwelling Units in MUG District within the	P up to one car for each two Dwelling Units; NP
18	Central SoMa SUD and the CMUO Districts	above 0.50 cars for each Dwelling Unit.
19	* * * *	
20	NON-RESIDENTIAL USES IN DISTRICTS OF	THER THAN C-3
21	* * * *	
22	Entertainment, Arts, and Recreation Uses (	Category
23	Arts Activities, except theaters and	P up to one for each 2,000 square feet of
24	auditoriums	Occupied Floor Area. In South of Market
25		Mixed Use Districts, participation in

1		transportation programs may be required per
2		Section 151.1(j).
3	* * * *	
4	Sales and Services Category	
5	* * * *	
6	All retail in the Eastern Neighborhoods	P up to one for each 1,500 square feet of
7	Mixed Use Districts where any portion of the	Gross Floor Area.
8	parcel is within the CMUO District or is less	
9	than 1/4 mile from Market, Mission, 3rd	
10	Streets and 4th Street north of Berry Street,	
11	except grocery stores of over 20,000 gross	
12	square feet.	·
13	* * * *	
14	Office uses in DTR, SSO, SPD, MUG,	P up to 7% of the Occupied Floor Area of
15	WMUG, MUR, WMUO, and MUO Districts	such uses and subject to the pricing
16		conditions of Section 155(g); NP above.
17	Office uses in the CMUO District	P up to one car per 3,500 square feet of
18		Occupied Floor Area.
19	* * * *	

22

23

24

25

(f) Small Residential Projects in MUG, WMUG, MUR, MUO, CMUO, WMUO, RED, RED-MX and SPD Districts. Any project that is not subject to the requirements of Section 329 and that requests residential accessory parking in excess of what is principally permitted in Table 151.1 shall be reviewed by the Zoning Administrator subject to Section 307(i). The Zoning Administrator may grant parking in excess of what is principally permitted in Table

1	151.1, not to exceed the maximum amount stated in Table 151.1, only if the Zoning
2	Administrator determines that:
3	* * * *
4	SEC. 152. SCHEDULE OF REQUIRED OFF-STREET FREIGHT LOADING SPACES
5	IN DISTRICTS OTHER THAN C-3, $\underline{AND}$ EASTERN NEIGHBORHOODS MIXED USE
6	DISTRICTS, OR SOUTH OF MARKET MIXED USE DISTRICTS.
7	In districts other than C-3, and Eastern Neighborhoods Mixed Use Districts, and the
8	South of Market Mixed Use Districts, off-street freight loading spaces shall be provided in the
9	minimum quantities specified in the following table, except as otherwise provided in Section
10	152.2 and Section 161 of this Code. The measurement of Occupied Floor Area shall be as
11	defined in this Code, except that nonaccessory parking spaces and driveways and
12	maneuvering areas incidental thereto shall not be counted.
13	Table 152
14	OFF-STREET FREIGHT LOADING SPACES REQUIRED (OUTSIDE C-3, <u>AND</u> EASTERN
15	NEIGHBORHOODS MIXED USE DISTRICTS, AND SOUTH OF MARKET MIXED USE
16	<i>DISTRICTS</i> )
17	* * * *
18	SEC. 152.1. REQUIRED OFF-STREET FREIGHT LOADING AND SERVICE
19	VEHICLE SPACES IN C-3, $\underline{AND}$ EASTERN NEIGHBORHOODS MIXED USE DISTRICTS,
20	AND SOUTH OF MARKET MIXED USE DISTRICTS.
21	In C-3, and Eastern Neighborhoods Mixed Use Districts, and South of Market Mixed Use
22	Districts, off-street freight loading spaces shall be provided in the minimum quantities specified
23	in the following Table 152.1, except as otherwise provided in Sections 153(a)(6), 161, and as
24	stated below in this Section 152.1. Notwithstanding the requirements of this Section, including
25	Table 152.1, no building in the C-3-O(SD) district shall be required to provide more than six

off-street freight loading or service vehicle spaces in total. The measurement of Occupied Floor Area shall be as defined in this Code, except that non-accessory parking spaces and driveways and maneuvering areas incidental thereto shall not be counted.

For projects in the Eastern Neighborhoods Mixed Use Districts that are subject to Section 329, the Planning Commission may waive these requirements *perpursuant to* the procedures of Section 329 if it finds that the design of the project, particularly ground floor frontages, would be improved and that such loading could be sufficiently accommodated on adjacent Streets and Alleys. For projects in the Eastern Neighborhoods Mixed Use Districts that are not subject to Section 329, the Zoning Administrator may administratively waive these requirements pursuant to Section 307(h) and the criteria identified above which apply to projects subject to Section 329.

Table 152.1

OFF-STREET FREIGHT LOADING SPACES REQUIRED (IN C-3, <u>AND</u> EASTERN NEIGHBORHOODS MIXED USE DISTRICTS, <u>AND SOUTH OF MARKET MIXED USE</u>

*DISTRICTS*)

Use or Activity	Gross Floor Area of	Number of Off-Street
	Structure or Use (sq. ft.)	Freight Loading Spaces
		Required
* * * *		
Wholesaling, manufacturing,	0 – 10,000	0
and all other uses primarily	10,001 – 50,000	1
engaged in handling goods,	Over 50,000	0.21 spaces per 10,000 sq.
and Live/Work Units within		ft. of Occupied Floor Area (to
existing buildings, within		closest whole number
Eastern Neighborhoods		perpursuant to Section 153)

1	Mixed Use Districts, and	
2	South of Market Mixed Use	
3	<del>Districts</del>	
4	* * * *	

\* \* \* \*

## SEC. 153. RULES FOR CALCULATION OF REQUIRED SPACES.

(a) In the calculation of off-street parking, freight loading spaces, and bicycle parking spaces required under Sections 151, 152, 152.1, 155.2, 155.3 and 155.4 of this Code, the following rules shall apply:

(6) In C-3, MUG, MUR, MUO, <u>CMUO</u>, <u>and</u> UMU, <u>and South of Market Districts</u>, substitution of two service vehicle spaces for each required off-street freight loading space may be made, provided that a minimum of 50 percent of the required number of spaces are provided for freight loading. Where the 50 percent allowable substitution results in a fraction, the fraction shall be disregarded.

# SEC. 155. GENERAL STANDARDS AS TO LOCATION AND ARRANGEMENT OF OFF-STREET PARKING, FREIGHT LOADING, AND SERVICE VEHICLE FACILITIES.

Required off-street parking and freight loading facilities shall meet the following standards as to location and arrangement. In addition, facilities which are not required but are actually provided shall meet the following standards unless such standards are stated to be applicable solely to required facilities. In application of the standards of this Code for off-street parking and loading, reference may be made to provisions of other portions of the Municipal Code concerning off-street parking and loading facilities, and to standards of the Better Streets Plan and the Bureau of Engineering of the Department of Public Works. Final authority

for the application of such standards under this Code, and for adoption of regulations and interpretations in furtherance of the stated provisions of this Code shall, however, rest with the Planning Department.

(d) Enclosure of Off-Street Loading and Service Vehicle Spaces Required. All off-

4 \* \* \* \*

1

2

3

5

6

7

8

9

10

11

12

13

14

15

16

17

18

19

20

21

22

street freight loading and service vehicle spaces in the C-3, DTR, MUO, CMUO, WMUO, MUG, WMUG, and MUR, and South of Market Mixed Use Districts shall be completely enclosed, and access from a public Street or Alley shall be provided by means of a private service driveway, which that is totally contained within the structure. Such a private service driveway shall include adequate space to maneuver trucks and service vehicles into and out of all provided spaces, and shall be designed so as to facilitate access to the subject property while minimizing interference with street and sidewalk circulation. Any such private service driveway shall be of adequate width to accommodate drive-in movement from the adjacent curb or inside traffic lane but shall in no case exceed 30 feet. Notwithstanding the foregoing, if an adjacent Street or Alley is determined by the Zoning Administrator to be primarily used for building service, up to four off-street freight or loading spaces may be allowed to be individually accessible directly from such a Street or Alley, pursuant to the provisions of Section 309 in a C-3 District, the provisions of Section 307(g) in a South of Market Mixed Use District, the provisions of Section 309.1 in a DTR District, the provisions of Section 329 for projects subject to Section 329 in a MUO, <u>CMUO</u>, WMUO, MUG, WMUG, or MUR District, or by administrative decision of the Zoning Administrator for projects that are not subject to Section 329 in a MUO, CMUO, WMUO, MUG, WMUG, or MUR District.

23

24

25

(g) **Parking Pricing Requirements.** In order to discourage long-term commuter parking, any off-street parking spaces provided for a structure or use other than Residential or

1	Hotel in a C-3, DTR, <i>SSO</i> , SPD, MUG, WMUG, MUR, <i>CMUO</i> , WMUO, or MUO District,
2	whether classified as an accessory or Conditional Use, whichthat are otherwise available for
3	use for long-term parking by downtown workers shall maintain a rate or fee structure for their
4	use such that the rate charge for four hours of parking duration is no more than four times the
5	rate charge for the first hour, and the rate charge for eight or more hours of parking duration is
6	no less than 10 times the rate charge for the first hour. Additionally, no discounted parking
7	rate shall be permitted for weekly, monthly or similar time-specific periods.
8	* * * *
9	(r) Protected Pedestrian-, Cycling-, and Transit-Oriented Street Frontages. In
10	order to preserve the pedestrian character of certain downtown and neighborhood commercial
11	districts and to minimize delays to transit service, garage entries, driveways or other vehicular
12	access to off-street parking or loading (except for the creation of new publicly-accessible
13	Streets and Alleys) shall be regulated on development lots as follows on the following Street
14	frontages:
15	(1) Folsom Street, from Essex Street to the Embarcadero, not permitted except
16	as set forth in Section 827.
17	(2) Not permitted:
18	* * * *
19	(N) 3rd Street, in the UMU districts for 100 feet north and south of
20	Mariposa and 100 feet north and south of 20th Streets, and 4th Street between Bryant and
21	Townsend in the SLI and MUO District,
22	* * * *
23	(Y) 2nd Street from Market to Folsom Townsend Streets,
24	* * *
25	(CC) Buchanan Street from Post Street to Sutter Street-

1	(DD) Grant Avenue between Columbus Avenue and Filbert Street,
2	(EE) Green Street between Grant Avenue and Columbus/Stockton,
3	(FF) All Alleys within the North Beach NCD and the Telegraph Hill-North
4	Beach Residential SUD,
5	(GG) Howard Street from 5th Street to 13th Street,
6	(HH) Folsom Street from 2nd Street to 13th Street,
7	(II) Brannan Street from 2nd Street to 6th Street,
8	(JJ) Townsend Street from 2nd Street to 6th Street, except as set forth in Section
9	249.78(e)(3),
10	(KK) 3rd Street from Folsom Street to Townsend Street,
11	(LL) 4th Street from Folsom Street to Townsend Street, and
12	(MM) 6th Street from Folsom Street to Brannan Street.
13	(3) Not permitted except with a Conditional Use authorization, except that in th
14	C-3-O(SD) and the CMUO Districts, the Planning Commission may grant such permission as
15	an exception pursuant to Sections 309 $\underline{or\ 329}$ in lieu of a Conditional Use authorization where
16	the amount of parking proposed does not exceed the amounts permitted as accessory
17	according to Section 151.1.
18	* * * *
19	(I) 1st, Fremont and Beale Streets from Market to Folsom Street, and
20	(J) The eastern (water) side of The Embarcadero between Townsend
21	and Taylor Streets-
22	(K) Harrison Street from 2nd Street to 6th Street,
23	(L) Bryant Street from 2nd Street to 6th Street, and
24	(M) 5th Street from Howard Street to Townsend Street.
25	* * * *

1	(u) Driveway and Loading Operations Plan (DLOP) in the Central Soma Special Use
2	<u>District.</u>
3	(1) Purpose. The purpose of a Driveway Loading and Operations Plan (DLOP) is to
4	reduce potential conflicts between driveway operations, including loading activities, and pedestrians,
5	bicycles, and vehicles, and to maximize reliance of on-site loading spaces to accommodate new loading
6	<u>demand.</u>
7	(2) Applicability. Development projects of more than 100,000 net new gross square
8	feet in the Central SoMa Special Use District.
9	(3) Requirement. Applicable projects shall prepare a DLOP for review and approval
10	by the Planning Department and the SFMTA. The DLOP shall be written in accordance with any
11	guidelines issued by the Planning Department.
12	* * *
13	SEC. 163. TRANSPORTATION MANAGEMENT PROGRAMS AND
14	TRANSPORTATION BROKERAGE SERVICES IN COMMERCIAL AND MIXED USE
15	DISTRICTS.
16	(a) <b>Purpose.</b> This Section 163 is intended to <u>assure ensure</u> that adequate services are
17	undertaken to minimize the transportation impacts of added office employment and residential
18	development in the downtown and South of Market area, in a manner consistent with the
19	objectives and policies of the General Plan, by facilitating the effective use of transit,
20	encouraging ridesharing, and employing other practical means to reduce commute travel by
21	single-occupant vehicles.
22	(b) Applicability. The requirements of this Section apply to any project meeting one
23	of the following conditions:
24	* * *

1	(4) In the case of the $SSO$ , WMUO, $CMUO$ , or MUO District, where the
2	occupied square feet of new, converted or added floor area for office use equals at least
3	25,000 square feet.
4	* * *
5	SEC. 169. TRANSPORTATION DEMAND MANAGEMENT PROGRAM.
6	Sections 169 through 169.6 (hereafter referred to collectively as "Section 169") set forth
7	the requirements of the Transportation Demand Management Program (TDM Program).
8	* * *
9	SEC. 169.3. APPLICABILITY.
10	* * *
11	(e) <u>Operative Date.</u>
12	(1) Except as described in subsection (4) below, Development Projects with a
13	Development Application filed or an Environmental Application deemed complete on or before
14	September 4, 2016 shall be subject to 50% of the applicable target, as defined in the Planning
15	Commission's Standards.
16	(2) Except as described in subsection (4) below, Development Projects with no
17	Development Application filed or an Environmental Application deemed complete on or before
18	September 4, 2016, but that file a Development Application on or after September 5, 2016,
19	and before January 1, 2018, shall be subject to 75% of such target.
20	(3) Development Projects with a Development Application on or after January 1,
21	2018 shall be subject to 100% of such target.
22	(4) Development Projects within the Central SoMa Special Use District that have a
23	Central SoMa Development Tier of A, B, or C, as defined in Section 423.2, regardless of the date filed
24	of any Development Application or Environmental Application, shall be subject to 100% of such target.
25	* * * *

1	SEC. 175.1. EFFECTIVE DATE OF THE CENTRAL SOMA ZONING CONTROLS.
2	(a) Intent. It is the intent of this Section 175.1 to provide for an orderly transition from prior
3	zoning and planning requirements to the requirements under the Central SoMa Controls, without
4	impairing the validity of prior actions by the City or frustrating completion of actions authorized prior
5	to the effective date of those Controls.
6	(b) <b>Definitions.</b> The following definitions shall apply to this Section 175.1:
7	(1) "Central SoMa Controls" shall mean all Ordinances adopted in furtherance of the
8	Central SoMa Area Plan, including but not limited to Ordinance Nos. , and associated
9	amendments to the Planning Code, Zoning Map, and Administrative Code.
10	(2) "Development Application" is defined in Planning Code Section 401.
11	(3) "Project Approval" shall mean any required approval or determination on a
12	Development Application that the Planning Commission, Planning Department, or Zoning
13	Administrator issues.
14	(4) "Code Conforming Project" shall mean a development project for which all
15	required Development Applications could have received Project Approval under the Planning Code
16	immediately prior to the effective date of the Central SoMa Controls.
17	(c) Applicability. A Code Conforming Project within the Central SoMa Special Use District
18	may elect to be exempt from the Central SoMa Controls and instead be subject to those controls in
19	place immediately prior to the effective date of the Central SoMa Controls, if at least one Development
20	Application for such project was filed before February 15, 2018 and the project receives its first
21	Project Approval by December 31, 2019.
22	SEC. 181. NONCONFORMING USES: ENLARGEMENTS, ALTERATIONS AND
23	RECONSTRUCTION.
24	The following provisions shall apply to nonconforming uses with respect to
25	enlargements, alterations and reconstruction:

1 \* \* \* \*

\* \* \* \*

entertainment use within the *RSD*, MUG, or MUR, or SLR Districts may be enlarged, intensified, extended, or expanded, including the expansion to an adjacent lot or lots, provided that: (1) the enlargement, intensification, extension, or expansion is approved as a conditional use pursuant to Sections 303 and 316 of this Code; (2) the use as a whole meets the parking and signage requirements, floor area ratio limit, height and bulk limit, and all other requirements of this Code *whichthat* would apply if the use were a permitted one; and (3) the provisions of Section 803.5(b) of this Code are satisfied.

#### SEC. 182. NONCONFORMING USES: CHANGES OF USE.

The following provisions shall apply to nonconforming uses with respect to changes of use:

- (a) A nonconforming use shall not be changed or modified so as to increase the degree of nonconformity under the use limitations of this Code, with respect to the type of use or its intensity except as provided in Section 181 for Nighttime Entertainment uses within the *RSD*, MUG, <u>or</u> MUR, <u>or SLR</u> Districts. The degree of nonconformity shall be deemed to be increased if the new or modified use is less widely permitted by the use districts of the City than the nonconforming use existing immediately prior thereto. For purposes of this Section, intensification of a Formula Retail use as defined in Section 178(c) is determined to be a change or modification that increases the degree of nonconformity of the use.
- (b) Except as limited in this <u>Soubsection</u>, a nonconforming use may be reduced in size, extent or intensity, or changed to a use that is more widely permitted by the use districts of the City than the existing use, subject to the other applicable provisions of this Code. Except as otherwise provided herein, the new use shall still be classified as a nonconforming use.

18	restored nonconforming use shall be considered to have existed continuously since its original
17 18	
16	enlargement, extension, or change of use, from circumstances that last lawfully existed prior to the change from office use, shall be subject to the provisions of this Article, and the
15	Upon restoration of a previous nonconforming use as permitted above, any modification,
14	categories 816.64 through 816.67 shall be allowed to return to its former nonconforming Office use.
13	816.42 through 816.47 or a wholesale, storage, or light manufacturing use falling within zoning
12	business service use falling within the definition of an Arts Activity in Section 102 or zoning categories
11	District, any area occupied by a nonconforming Office use that is changed to an arts, home and/or
10	be returned to its former nonconforming status, except that within any South of Market Mixed Use
9	to conformity with the use limitations of this Code, the use of the property may not thereafter
8	permitted in the district in which the property is located, or brought closer in any other manner
7	(f) Once a nonconforming use has been changed to a principal or $e\underline{C}$ onditional $\underline{u}\underline{U}$ se
6	* * * *
5	conditional, except as provided in Subsection (f) below.
4	Motel, inn, hostel, or Movie Theater use in any district where such use is otherwise not permitted or
3	changed to an Office, Retail, Bar, Restaurant, Nighttime Entertainment, Adult Entertainment, Hotel,
2	(3) A nonconforming use in any South of Market Mixed Use District may not be

(Also see Sec. 802.5)	
RSD	Residential Service District (Defined in Sec. 815)
SLR	Service/Light Industrial/Residential District (Defined in Sec. 816)
SLI	Service/Light Industrial District (Defined in Sec. 817)
SSO	Service/Secondary Office District (Defined in Sec. 818)

6 \* \* \* \*

	Eastern Neighborhoods Mixed Use Districts	
(Also see Sec. 802.4)		
<u>CMUO</u>	Central SoMa Mixed Use – Office District (Defined in Sec. 848)	
SPD	South Park District (Defined in Sec. 814)	
* * * *		

12 \* \* \*

In addition to the classes of use districts in the above table, the following terms shall apply:

"R District" shall mean any RH-1(D), RH-1, RH-1(S), RH-2, RH-3, RM-1, RM-2, RM-3, RM-4, RTO, RTO-M, RC-1, RC-2, RC-3 or RC-4 District;

"M District" shall mean any M-1 or M-2 District;

"PDR District" shall mean any PDR-1-B, PDR-1-D, PDR-1-G or PDR-2 District;

"RH District" shall mean any RH-1(D), RH-1, RH-1(S), RH-2, or RH-3 District;

"RM District" shall mean any RM-1, RM-2, RM-3, or RM-4 District;

"RTO District" shall mean any RTO or RTO-M District;

"C-3 District" shall mean any C-3-O, C-3-R, C-3-G, or C-3-S District. For the purposes of Section 128 and Article 11 of this Code, the term "C-3 District" shall also include the South of Market Extended Preservation District designated on Section Map SU03 of the Zoning Map;

1	"NCT District" shall mean any district listed in Section 702.1(b), including any NCT-1,
2	NCT-2, NCT-3, and any Neighborhood Commercial Transit District identified by street or area
3	name; and
4	"Mixed Use District" shall mean all Chinatown Mixed use, South of Market Mixed Use,
5	Eastern Neighborhood Mixed use, and Downtown Residential Districts.
6	* * * *
7	SEC. 206.4. THE 100 PERCENT AFFORDABLE HOUSING BONUS PROGRAM.
8	(a) Purpose and Findings. This Section 206.34 describes the 100 Percent Affordable
9	Housing Bonus Program, or "100 Percent Affordable Housing Program". In addition to the
10	purposes described in Section 206.1, the purpose of the 100 Percent Affordable Housing
11	Program is to facilitate the construction and development of projects in which all of the
12	residential units are affordable to Low and Very-Low Income Households. Projects pursuing a
13	development bonus under this 100 Percent Affordable Program would exceed the City's
14	shared Proposition K housing goals that 50% of new housing constructed or rehabilitated in
15	the City by 2020 be within the reach of working middle class San Franciscans, and at least
16	33% affordable for low and moderate income households.
17	* * * *
18	(b) Applicability. A 100 Percent Affordable Housing Bonus Project under this Section
19	206.34 shall be a Housing Project that:
20	* * * *
21	(3) is not seeking and receiving a density or development bonus under the
22	provisions of California Government Code Sections 65915 et seq., Planning Code Sections
23	207, 124(f), 304, 803.8 or any other state or local program that provides development
24	bonuses;
25	* * *

# SEC. 207.5. DENSITY OF DWELLING UNITS IN MIXED USE DISTRICTS. 1 2 (a) The dwelling unit density in the Chinatown Mixed Use District shall be at a density 3 ratio not exceeding the amount set forth in the specific district tables in Article 8. 4 (b) Except as indicated in Paragraph (c) below, the dwelling unit density in the South of 5 Market Mixed Use Districts shall be as specified in the specific district tables in Article 8. 6 (c) There shall be no density limit for single room occupancy (SRO) units in any South of 7 Market Mixed Use District. 8 (d)—There shall be no density limit for any residential use, as defined by Section 9 890.88 in any DTR district. 10 (ec) There shall be no density limits for any residential use, as defined by Section 11 890.88, in the Eastern Neighborhoods Mixed Use Districts. 12 SEC. 208. DENSITY LIMITATIONS FOR GROUP HOUSING OR HOMELESS 13 14 SHELTERS. 15 Except for Single Room Occupancy Units in the South of Market Mixed Use Districts, tThe 16 density limitations for Group Housing or Homeless Shelters, as described in Sections 102, 17 790.88(b) and (c) and 890.88(b) and (c) of this Code, shall be as follows: 18 (a) For Group Housing, the maximum number of Bedrooms on each Lot shall be as 19 specified in the Zoning Control Table for the District in which the Lot is located, except that in 20 RTO, RTO-M, RCD, UMU, MUG, WMUG, MUR, MUO, CMUO, WMUO, RED, RED-MX, SPD, 21 DTR, and all NCT Districts the density of Group Housing shall not be limited by lot area, and 22 except that for Lots in NC Districts, the group housing density shall not exceed the number of 23 Bedrooms permitted in the nearest R District provided that the maximum density not be less 24 than the amount permitted by the ratio specified for the NC District in which the lot is located.

For Homeless Shelters, the maximum number of beds on each lot shall be regulated

1	perpursuant to the requirements of the Standards of Care for City Shelters contained in
2	Administrative Code, Chapter 20, Article XIII, in addition to the applicable requirements of the
3	Building Code and Fire Code.
4	* * * *
5	SEC. 211.2. CONDITIONAL USES, P DISTRICTS.
6	The following uses shall require Conditional Use authorization from the Planning
7	Commission, as provided in Section 303 of this Code, unless otherwise permitted under
8	Section 211.1 of this Code:
9	* * * *
10	(b) For P Districts located within the right-of-way of any State or federal
11	highway:
12	(1) Parking lot or garage uses when: (A) adjacent to any Eastern
13	Neighborhoods Mixed Use Districts, or the South of Market Mixed Use District, or (B) within the
14	Market and Octavia Plan Area.
15	* * * *
16	SEC. 249.36. LIFE SCIENCE AND MEDICAL SPECIAL USE DISTRICT.
17	(a) Purpose. The Life Science and Medical Special Use District is intended to support
18	uses that benefit from proximity to the University of California, San Francisco (UCSF) campus
19	at Mission Bay. These uses include medical office and life science (biotechnology) uses.
20	(b) Geography. The boundaries of the Life Science and Medical Special Use District
21	are shown on Sectional Map No. 8SU of the Zoning Map. Generally, the area borders
22	Mariposa St. on the north, 23rd St. on the south, I-280 to the west, and 3rd St. to the east.
23	Within this area, the Dogpatch Historic District is generally excluded.
24	(c) Controls. All provisions of the Planning Code currently applicable shall continue to
25	apply, except as otherwise provided in this Section:

1	(1) Medical Services. Medical services, including medical offices and clinics,
2	as defined in Section 890.114, are a principally permitted use and are exempted from use size
3	limitations, PDR replacement requirements (Sec. 230), and vertical (floor-by-floor) zoning
4	controls (Sec. 803.9(hf)). For the purposes of this Section, a medical service use may be
5	affiliated with a hospital or medical center as defined in 890.44.
3	(2) Life Science Offices. Office uses that contain Life Science facilities, as
7	defined in Section 890.53, are a principally permitted use and are exempted from use size

- limitations, PDR replacement requirements (Sec. 230), and vertical (floor-by-floor) zoning controls (Sec. 219.1 and 803.9(hf)).
- (3) Life Science Laboratories. Laboratories that engage in life science research and development, as defined in Section 890.52, are a principally permitted use and are exempted from use size limitation, PDR replacement requirements (Sec. 230), and vertical (floor-by-floor) zoning controls (Sec. 219.1 and 803.9(hf)).

8

9

10

11

12

13

15

16

17

18

19

20

21

22

23

24

25

## SEC. 249.40. POTRERO CENTER MIXED-USE SPECIAL USE DISTRICT.

- (a) Purpose. The Potrero Center Mixed-Use Special Use District is intended to facilitate the continued operation of the shopping center located at 2300 16th Street, which is characterized by large formula retail sales and services, while providing an appropriate regulatory scheme for a potential phased mixed-use redevelopment of the shopping center in the future.
- (b) **Geography.** The boundaries of the Potrero Center Mixed-Use Special Use District shall consist of Assessor's Block 3930A, Lot 002 as designated on the Zoning Map of the City and County of San Francisco and generally bound by Bryant Street to the west, 16th Street to the south, Potrero Avenue to the east, and Assessor's Blocks 3931A, 3921A and 3922A to the north.

- (c) **Controls.** All provisions of the Planning Code shall continue to apply, except for the following:
- (1) Floor Area Ratio. The maximum floor area ratio (FAR) set forth in Section 124 shall not apply to Retail Sales and Services uses or to Gym uses. The maximum FAR for Retail Sales and Service uses and Gym uses shall not exceed 3.0:1.
- (2) Use Size Limitations for Retail Sales and Services and Gyms. The use size limitations and ratio requirements applicable to Retail Sales and Service uses and Gym uses of Sections 121.6(a), 803.9(ig), 843.45 and 843.51 shall not apply. Retail Sales and Service uses and Gym uses are principally permitted, and the replacement of one such use or tenant by another such use or tenant in an existing store or gym, regardless of its size, is permitted. Newly constructed space for Retail Sales and Service uses or Gym uses larger than 25,000 gross square feet per use or the expansion of an existing Retail Sales and Services use or Gym use by more than 25,000 new gross square feet per use shall require conditional use authorization pursuant to the provisions of Section 303.

### SEC. 249.45. VISITACION VALLEY/SCHLAGE LOCK SPECIAL USE DISTRICT.

A Special Use District entitled the "Visitacion Valley/Schlage Lock Special Use District" is hereby established for a portion of the Visitacion Valley neighborhood and the Schlage Lock site within the City and County of San Francisco, the boundaries of which are designated on Sectional Map SU10 of the Zoning Maps of the City and County of San Francisco, and which includes properties generally fronting Bayshore Boulevard between Tunnel Avenue in the north and the San Francisco/San Mateo County line in the south, and properties fronting Leland Avenue between Bayshore Boulevard and Cora Street. The following provisions shall apply within the Special Use District:

1	(e) Controls in Zone 1. Development in Zone 1 of the Special Use District shall be
2	regulated by the controls contained in this Section 249.45(e) and the Design for Development.
3	Where not explicitly superseded by definitions and controls established in this Section
4	249.45(e) or the Design for Development, the definitions and controls in this Planning Code
5	shall apply except where those controls conflict with the Development Agreement. The
6	following shall apply only in Zone 1 of the Special Use District:
7	* * *
8	(2) Use Requirements.
9	* * * *
10	(C) Prohibited Uses. The following uses shall be prohibited within this Special
11	Use District:
12	(i) Auto repair services;
13	(ii) Office, except in existing buildings or as an accessory use to other
14	permitted uses. The floor controls set forth in Section 803.9(hf) for the MUG zoning
15	designation shall not apply to office use in the Old Office Building or to the existing building
16	located on Assessor's Block and Lot No. 5100-007;
17	* * *
18	SEC. 249.78. CENTRAL SOMA SPECIAL USE DISTRICT.
19	(a) Purpose. In order to implement the goals, objectives, and policies of the Central SoMa
20	Plan (Ordinance No. , on file with the Clerk of the Board of Supervisors in File No.
21	), the Central SoMa Special Use District (SUD) is hereby established.
22	(b) Geography. The SUD is within the South of Market (SoMa) neighborhood, and its
23	boundaries generally run from 2nd Street to the east to 6th Street to the west, and from Townsend
24	Street to the south to an irregular border that generally follows Folsom, Howard, and Stevenson Streets
25	to the north, as more specifically shown on Sectional Maps 1SU and 8SU of the Zoning Map.

1	(c) Land Use Controls.
2	(1) Active Uses. The controls of Section 145.1 and 145.4 shall apply, except as
3	specified below:
4	(A) Active uses, as defined in Section 145.1, are required along any outdoor
5	publicly-accessible open space;
6	(B) An office use, as defined in Section 890.70, is not an "active use" on the
7	ground floor;
8	(C) POPOS, as defined in Section 138, is an "active use" on the ground floor;
9	(D) Production, Distribution, and Repair uses, as defined in Section 102, shall
10	be considered an "Active commercial use," as defined in Section 145.4(c).
11	(E) Notwithstanding the PDR exemption found in Section 145.1(c)(6), PDR uses
12	shall meet the transparency and fenestration requirements contained in that Section.
13	(2) Nighttime Entertainment. Nighttime Entertainment uses are principally permitted,
14	regardless of the underlying zoning district, in the area bounded by 4th Street, 6th Street, Bryant Street,
15	and Townsend Street.
16	(3) Hotels. Hotels shall not be subject to the land use ratio requirements of Section
17	<u>803.9(g).</u>
18	(4) Micro-Retail. "Micro-Retail" shall mean a Retail Use, other than a Formula Retail
19	Use, of no greater than 1,000 gross square feet.
20	(A) Applicability. Micro-Retail controls shall apply to new development
21	projects on sites of 20,000 square feet or more.
22	(B) Controls.
23	(i) Amount. Applicable development projects are required to have at
24	least one Micro-Retail unit for every 20,000 square feet of site area, rounded to the nearest unit.
25	

1	(ii) Location and Design. All Micro-Retail units shall be on the ground
2	floor, independently and directly accessed from a public right-of-way or publicly-accessible open
3	space, and designed to be accessed and operated independently from other spaces or uses on the
4	subject property.
5	(iii) Type. Formula Retail uses, as defined in Section 303.1, are not
6	permitted as Micro-Retail.
7	(5) PDR Requirements. In addition to the requirements of Section 202.8, the following
8	shall apply to any newly constructed project that contains at least 50,000 gross square feet of office:
9	(A) The project shall provide an amount of PDR space that is the greater of the
10	following:
11	(i) the square footage of PDR space required by the controls of Section
12	<u>202.8, or</u>
13	(ii) on-site dedication of space for PDR Uses equivalent to 40 percent of
14	the lot area, in which case for purposes of this section, land dedicated to a building whose housing
15	units consist entirely of Affordable Housing Units as defined in Section 401, publicly accessible open
16	space and mid-block alleys that are fully open to the sky except for obstructions permitted pursuant to
17	Section 136, and ground floor space dedicated to child care are exempted from calculation of the lot
18	<u>area.</u>
19	(B) In the alternative, the project sponsor may provide either of the following:
20	(i) Establishment off-site, through new construction, addition, or change
21	of use, of a minimum of 150 percent of gross square feet of the on-site PDR requirement. Such off-site
22	PDR shall be located within the area bounded by Market Street, the Embarcadero, King Street,
23	Division Street, and South Van Ness Avenue; or
24	(ii) Preservation of existing PDR uses off-site, at a minimum of 200
25	percent of the on-site requirement, for the life of the project that is subject to the requirements of this

1	subsection (6) or for 55 years, whichever is less. This off-site PDR shall be located on one or more lots
2	in the area bounded by Market Street, the Embarcadero, King Street, Division Street, and South Van
3	Ness Avenue. The PDR space preserved off-site shall not include any space already required to be
4	preserved pursuant to this Section or Section 202.8.
5	(C) The PDR requirements of this subsection may be reduced by 25 percent for
6	any project subject to any contract or agreement meeting the requirements of California Civil Code
7	Section 1954.28(d), including but not limited to a development agreement approved by the City under
8	California Government Code Section 65864 et seq. if, pursuant to the terms of such agreement, the
9	required replacement space is rented, leased, or sold at 50 percent below market rate for PDR space
10	for a period of not less than 55 years or the life of the project, whichever is less. Such restrictions on
11	the rent, lease, or sale price shall be recorded on the subject property as a Notice of Special
12	Restrictions.
13	(D) Any project that meets the requirements of this Section 249.78 and the PDR
14	replacement requirements of Section 202.8 shall not be subject to the Conditional Use Authorization
15	required by Section 202.8.
16	(6) Use on Large Development Sites.
17	(A) Applicability. South of Harrison Street on sites larger than 40,000 square
18	feet that entail new construction or an addition of 100,000 square feet or more.
19	(B) Requirement. At least two-thirds of the Gross Floor Area of all building
20	area below 160 feet in height shall be non-residential.
21	(d) Urban Design and Density Controls.
22	(1) Design of Buildings. New construction shall comply with the "Central SoMa Guide
23	to Urban Design" as adopted and periodically amended by the Planning Commission.
24	(2) Floor Area Ratio. There shall be no maximum Floor Area Ratio limit for lots
25	within the CMUO, MUG, and WMUO Districts in this SUD.

1	(3) Living and Solar Roofs and Renewable Energy.
2	(A) Definitions. For the purpose of this subsection, all terms shall be as defined
3	in Sections 102 and 149.
4	(B) Applicability. Any development that meets all of the following criteria:
5	(i) The development lot is 5,000 square feet or larger; and
6	(ii) The building constitutes a Large Development Project or Small
7	Development Project under the Stormwater Management Ordinance (Public Works Code Secs. 147-
8	<u>147.6); and</u>
9	(iii) The building height is 160 feet or less.
10	(C) Requirements.
11	(i) Notwithstanding the requirements of Section 149, at least fifty
12	percent of the roof area shall be covered by one or more Living Roofs.
13	(ii) Residential projects subject to this subsection (d)(3) shall comply
14	with Green Building Code Section 4.201.2, which sets forth requirements for solar photovoltaic systems
15	and/or solar thermal systems.
16	(iii) Non-residential projects shall comply with Green Building Code
17	Section 5.201.1.2, which sets forth requirements for solar photovoltaic systems and/or solar thermal
18	systems.
19	(iv) All projects shall commit, as a condition of approval, to sourcing
20	electricity from 100% greenhouse gas-free sources.
21	(v) The Living Roof shall be considered in determining compliance with
22	the Stormwater Management Ordinance.
23	(vi) The Planning Department, after consulting with the Public Utilities
24	Commission and the Department of the Environment, shall adopt rules and regulations to implement
25	

1	this subsection 249.78(d)(3) and shall coordinate with those departments to ensure compliance with the
2	Stormwater Management Ordinance.
3	(D) Waiver. If the project sponsor demonstrates to the Zoning Administrator's
4	satisfaction that it is physically infeasible to meet the Living Roof requirements as written for the
5	project in question, the Zoning Administrator may, in his or her sole discretion and pursuant to the
6	procedures set forth in Planning Code Section 307(h), reduce the requirements stated in subsection (C)
7	from fifty percent to thirty-three percent.
8	(4) Lot Coverage. For residential uses, the rear yard requirements of Section 134 of
9	this Code shall not apply. Lot coverage is limited to 80 percent at all residential levels, except that on
10	levels in which all residential units face onto a public right-of-way, 100 percent lot coverage may
11	occur. The unbuilt portion of the lot shall be open to the sky except for those obstructions permitted in
12	yards pursuant to Section 136(c) of this Code. Where there is a pattern of mid-block open space for
13	adjacent buildings, the unbuilt area of the new project shall be designed to adjoin that mid-block open
14	<u>space.</u>
15	(5) Lot Merger Restrictions.
16	(A) Applicability. Lots that meet both of the following criteria shall be subject
17	to the lot merger restrictions of this Section:
18	(i) Lots containing one or more buildings with California Historic
19	Resources Status Code 1, 2, 3, 4, 5, or 6L, as identified in a survey adopted by the Historic
20	Preservation Commission; and
21	(ii) Lots with any single street frontage under 200 feet in length.
22	(B) Control. Any lot to which this subsection is applicable shall not merge with
23	an adjacent lot in such a way that any existing street frontage of under 200 feet is increased to 200 feet
24	in length or longer.
25	(C) Exemptions.

1	(i) The street frontages of lots abutting the north side of Perry Street are
2	exempt from this control.
3	(ii) On blocks of less than 200 feet in length between streets or alleys, an
4	applicable lot may merge with an adjacent non-applicable lot if the non-applicable lot is a corner lot.
5	(6) Open Space. A project whose housing units consist entirely of Affordable Housing
6	Units, as defined in Section 401, shall provide at least 36 square feet of usable Open Space, as set forth
7	in Section 135, per unit unless the project is located directly adjacent to a publicly-owned park in
8	which case such project shall not be required to provide usable Open Space.
9	<u>(7) Wind.</u>
10	(A) Applicability. This subsection shall apply to new buildings above 85 feet in
11	Height and additions to existing buildings that result in a building above 85 feet in Height.
12	(B) Definitions.
13	"Comfort Level" means ground-level equivalent wind speeds of 11 miles
14	per hour in areas of substantial pedestrian use and seven miles per hour in public seating areas
15	between 7:00 a.m. and 6:00 p.m. when occurring for more than 15 percent of the time year round.
16	"Equivalent Wind Speed" means an hourly mean wind speed adjusted to
17	incorporate the effects of gustiness or turbulence on pedestrians.
18	"Nine-Hour Hazard Criterion" means a ground-level equivalent wind
19	speed of 26 miles per hour for more than nine hours per year per test location.
20	"One-Hour Hazard Criterion" means a ground-level equivalent wind
21	speed of 26 miles per hour for more than one hour per year per test location.
22	"Substantial Increase" means an increase in wind speeds of more than
23	six miles per hour for more than 15 percent of the time year round.
24	(C) Controls for Wind Comfort.
25	

1	(i) Projects may not result in wind speeds that exceed the Comfort Level
2	at any location.
3	(ii) Projects may not cause a Substantial Increase in wind speed at any
4	location where the existing or resulting wind speed exceeds the Comfort Level.
5	(iii) Pursuant to Section 329, the Planning Commission may grant an
6	exception to the standards of subsections (i) and (ii) above as applied to a project if it finds that the
7	project meets the following criteria:
8	(aa) It has undertaken all feasible measures to reduce wind
9	speeds through such means as building sculpting and appurtenances, permanent wind baffling
10	measures, and landscaping; and
11	(bb) Reducing wind speeds further would substantially detract
12	from the building design or unduly restrict the square footage of the project.
13	(D) Controls for Hazardous Winds.
14	(i) Projects shall not result in net new locations with an exceedance of
15	the One-Hour Hazard Criterion, except as allowed by the Planning Commission based on criteria
16	described in subsection (ii) below.
17	(ii) Pursuant to Section 329, the Planning Commission may grant an
18	exception to the standard of subsection (i) above as applied to a proposed project if it finds that the
19	proposed project meets all of the following criteria:
20	(aa) The project does not result in net new locations with an
21	exceedance of the Nine-Hour Hazard Criterion;
22	(bb) The project has undertaken all feasible measures to reduce
23	hazardous wind speeds, such as building sculpting and appurtenances, permanent wind baffling
24	measures, and landscaping; and
25	

1	(cc) Meeting the requirements of subsection (i) would detract
2	from the building design or unduly restrict the square footage of the project.
3	(iii) No exception shall be granted and no building or addition shall be
4	permitted for any project that causes net new locations with an exceedance in the Nine-Hour Hazard
5	Criterion.
6	(E) Guidelines. Procedures and methodologies for implementing this
7	subsection shall be issued by the Department.
8	(8) Ground Floor Heights. PDR space provided at the ground floor that is subject to
9	the requirements of Section 202.8 or 249.78(c)(5) shall have a minimum floor-to-floor height of 17 feet,
10	as measured from grade.
11	(e) Community Development Controls.
12	(1) Affordable Housing Funds. Affordable Housing Fees for projects within the
13	Central SoMa Special Use District shall be deposited in the Central SoMa Affordable Housing Fund
14	and shall be expended within a limited geographic area, as specified in Administrative Code Section
15	<u>10.100-46.</u>
16	(2) Land Dedication.
17	(A) Residential projects in this SUD may opt to fulfill the Inclusionary Housing
18	requirement of Section 415 through the Land Dedication alternative contained in Section 419.6.
19	(B) Non-Residential projects in this Special Use District may opt to fulfill their
20	Jobs-Housing Linkage Fee requirement of Section 413 through the Land Dedication alternative
21	contained in Section 413.7.
22	
23	(3) TDR Requirements for Large Development Sites.
24	(A) Applicability. This control applies to projects that:
) E	

1	(1) Are located in Central Soma Development Her C, as defined in
2	Section 423.2;
3	(ii) Contain new construction, or addition, of 50,000 non-residential
4	gross square feet or greater; and
5	(iii) Have a Floor Area Ratio of 3:1 or greater.
6	(B) Requirement.
7	(i) A project subject to this subsection (4) will be considered a
8	"Development Lot," pursuant to Section 128.1;
9	(ii) To exceed a Floor Area Ratio of 3:1, a Development Lot shall
10	acquire one Unit of TDR from a Transfer Lot, as defined in Sections 128 and 128.1, up to a Floor Area
11	Ratio of 4.25:1. Above 4.25:1, the acquisition of additional TDR is not required.
12	* * *
13	SEC. 260. HEIGHT LIMITS: MEASUREMENT.
14	* * *
15	(b) Exemptions. In addition to other height exceptions permitted by this Code, the
16	features listed in this subsection (b) shall be exempt from the height limits established by this
17	Code, in an amount up to but not exceeding that which is specified.
18	(1) The following features shall be exempt; provided the limitations indicated for
19	each are observed; provided further that the sum of the horizontal areas of all features listed
20	in this subsection (b)(1) shall not exceed 20 percent of the horizontal area of the roof above
21	which they are situated, or, in C-3 Districts, and in the Rincon Hill Downtown Residential
22	District, where the top of the building has been separated into a number of stepped elements
23	to reduce the bulk of the upper tower, of the total of all roof areas of the upper towers; and
24	provided further that in any R, RC-3, or RC-4 District the sum of the horizontal areas of all
25	such features located within the first 10 feet of depth of the building, as measured from the

1	front wall of the building, shall not exceed 20 percent of the horizontal area of the roof in such
2	first 10 feet of depth.
3	As an alternative, the sum of the horizontal areas of all features listed in this
4	subsection (b)(1) may be equal to but not exceed 20 percent of the horizontal area permitted
5	for buildings and structures under any bulk limitations in Section 270 of this Code applicable
6	to the subject property.
7	Any such sum of 20 percent heretofore described may be increased to 30
8	percent by unroofed screening designed either to obscure the features listed under (A) and
9	(B) below or to provide a more balanced and graceful silhouette for the top of the building or
10	structure.
11	* * *
12	(E) In any C-3 District and the CMUO District, enclosed space related to the
13	recreational use of the roof, not to exceed 16 feet in height.
14	(F) Rooftop enclosures and screening for features listed in subsections (b)(1)(A)
15	and (B) above that add additional building volume in any C-3 District except as otherwise
16	allowed in the S-2 Bulk district according to subsection (M) below, or the Eastern
17	Neighborhoods Mixed Use Districts, or South of Market Mixed Use District. The rooftop
18	enclosure or screen creating the added volume:
19	(i) shall not be subject to the percentage coverage limitations
20	otherwise applicable to this Section 260(b) but shall meet the requirements of Section 141;
21	(ii) shall not exceed 20 feet in height, measured as provided in
22	subsection (a) above;
23	(iii) may have a volume, measured in cubic feet, not to exceed

three-fourths of the horizontal area of all upper tower roof areas multiplied by the maximum

permitted height of the enclosure or screen;

24

25

1	(iv) shall not be permitted within the setbacks required by
2	Sections 132.1, 132.2, and 132.3;
3	(v) shall not be permitted within any setback required to meet the
4	sun access plane requirements of Section 146; and
5	(vi) shall not be permitted within any setback required by Section
6	261.1.
7	* * * *
8	(L) [Reserved.] In the Central SoMa Special Use District, additional building
9	volume used to enclose or screen from view the features listed in subsections $(b)(1)(A)$ and $(b)(1)(B)$
10	above. The rooftop form created by the added volume shall not be subject to the percentage coverage
11	limitations otherwise applicable to the building, but shall meet the requirements of Section 141; shall
12	not exceed 10 percent of the total height of any building taller than 200 feet; shall have a horizontal
13	area not more than 100 percent of the total area of the highest occupied floor; and shall contain no
14	space for human occupancy. The features described in subsection (b)(1)(B) shall not be limited to 16
15	feet for buildings taller than 200 feet, but shall be limited by the permissible height of any additional
16	rooftop volume allowed by this subsection (L).
17	* * * *
18	(2) The following features shall be exempt, without regard to their horizontal
19	area, provided the limitations indicated for each are observed:
20	* * * *
21	(O) Additional building height, up to a height of five feet above the otherwise
22	applicable height limit, where the uppermost floor of the building is to be occupied solely by live/work
23	units located within a South of Market District.
24	(P)—Enclosed recreational facilities up to a height of 10 feet above the
25	otherwise applicable height limit when located within a 65-U Height and Bulk District and eithe

1	an MUO <i>-or SSO</i> District, and only then when authorized by the Planning Commission as a
2	Conditional Use pursuant to Section 303 of this Code, provided that the project is designed in
3	such a way as to reduce the apparent mass of the structure above a base 50_foot building
4	height.
5	$(\underline{\mathcal{QP}})$ Historic Signs and Vintage Signs permitted pursuant to Article 6 of
6	this Code.
7	$(\mathcal{R} \underline{\mathcal{Q}})$ In the Eastern Neighborhoods Mixed Use Districts, enclosed utility
8	sheds of not more than 100 square feet, exclusively for the storage of landscaping and
9	gardening equipment for adjacent rooftop landscaping, with a maximum height of 8 feet above
10	the otherwise applicable height limit.
11	(SR) Hospitals, as defined in this Code, that are legal non-complying
12	structures with regard to height, may add additional mechanical equipment so long as the new
13	mechanical equipment 1) is not higher than the highest point of the existing rooftop enclosure,
14	excluding antennas; 2) has minimal visual impact and maximum architectural integration; 3) is
15	necessary for the function of the building; and 4) no other feasible alternatives exist. Any
16	existing rooftop equipment that is out of service or otherwise abandoned <i>mustshall</i> be removed
17	prior to installation of new rooftop equipment.
18	* * *
19	SEC. 261.1. ADDITIONAL HEIGHT LIMITS FOR NARROW STREETS AND ALLEYS
20	IN, RTO, NC, NCT, $\underline{\mathit{AND}}$ EASTERN NEIGHBORHOODS MIXED USE, $\underline{\mathit{AND}}$ SOUTH OF
21	MARKET MIXED USE DISTRICTS.
22	(a) Purpose. The intimate character of narrow streets (rights-of-way 40 feet in width
23	or narrower) and alleys is an important and unique component of the City and certain
24	neighborhoods in particular. The scale of these streets should be preserved to ensure they do

not become overshadowed or overcrowded. Heights along alleys and narrow streets are 1 2 hereby limited to provide ample sunlight and air, as follows: (b) Definitions. 3 (1) "Narrow Street" shall be defined as a public right of way less than or equal 4 5 to 40 feet in width, or any mid-block passage or alley that is less than 40 feet in width created 6 under the requirements of Section 270.2. 7 (2) "Subject Frontage" shall mean any building frontage in an RTO, NC, NCT or Eastern Neighborhood Mixed Use District that abuts a Narrow Street and that is more than 60 8 feet from an intersection with a street wider than 40 feet. 9 (3) "East-West Narrow Streets" shall mean all Narrow Streets, except those 10 11 created pursuant to Section 270.2, that are oriented at 45 degrees or less from a true eastwest orientation or are otherwise named herein: Elm, Redwood, Ash, Birch, Ivy, Linden, 12 Hickory, Lily, Rose, Laussat, Germania, Clinton Park, Brosnan, Hidalgo, and Alert Streets. 13 14 (4) "North-South Narrow Streets" shall mean all Narrow Streets, except those created pursuant to Section 270.2, that are oriented at 45 degrees or less from a true north-south orientation. 15 (c) **Applicability.** The controls in this Section shall apply in all RTO, NC, NCT, <u>and</u> 16 17 Eastern Neighborhoods Mixed Use, and South of Market Mixed Use Districts. Notwithstanding the 18 foregoing, in the CS Bulk District these controls shall only apply on certain frontages as described in 19 Section 270(h). 20 (d) Controls. 21 (1) **General Requirement.** Except as described below, all <u>sSubject fF</u>rontages 22 shall have upper stories set back at least 10 feet at the property line above a height equivalent 23 to 1.25 times the width of the abutting *nN*arrow *sS*treet. 24 (2) Southern Side of East-West Narrow Streets and, within the Central SoMa 25 Special Use District, all North-South Narrow Streets. All & Dubject & Frontages on the southerly

1	side of all East-viest Narrow Street and, within the Central Soma Special Use District, all Subject
2	Frontages on a North-South Narrow Street shall have upper stories which are set back at the
3	property line such that they avoid penetration of a sun access plane defined by an angle of 45
4	degrees extending from the most directly opposite northerly property line (as illustrated in
5	Figure 261.1A.) No part or feature of a building, including but not limited to any feature listed
6	in Sections 260(b), may penetrate the required setback plane.
7	(3) Northern Side of all Narrow Streets with the Central SoMa Special Use District.
8	Subject Frontages in a 65- or 85- foot Height district are required to meet Apparent Mass Reduction
9	requirements, as defined in Section 270(h), as follows:
10	(A) All Subject Frontages in a 65-foot Height district are required to have an
11	Apparent Mass Reduction of fifty percent, as measured utilizing a Base Height of 35 feet.
12	(B) All Subject Frontages in a 85-foot Height district are required to have an
13	Apparent Mass Reduction of seventy percent, as measured utilizing a Base Height of 35 feet.
14	( $3\underline{4}$ ) <b>Mid-block Passages.</b> Subject $f\underline{F}$ rontages abutting a mid-block passage
15	provided perpursuant to the requirements of Section 270.2 shall have upper story setbacks as
16	follows:
17	* * *
18	SEC. 263.11. SPECIAL HEIGHT EXCEPTIONS: SOUTH OF MARKET RSD 40-X/85-B
19	HEIGHT DISTRICT.
20	(a) General. In the 40-X/85-B Height and Bulk District, as designated on Sectional Map No.
21	HT01 of the Zoning Map, located within the boundaries of the South of Market RSD District, height
22	exceptions above the 40-foot base height to a maximum of 85 feet may be approved in accordance with
23	the Conditional Use procedures and criteria provided in Sections 303 of this Code, and the criteria and
24	conditions set forth below.
25	

1	(b) Reduction of Shadows on Certain Public, Publicly Accessible, or Publicly Financed or
2	Subsidized Private Open Space.
3	(1) New buildings or additions subject to this Section shall be shaped to reduce
4	substantial shadow impacts on public plazas, parks or other nearby publicly accessible or publicly
5	financed private open spaces. The criteria set forth in Section 147 of this Code shall be used to assess
6	the shadow impacts of new building development over 40 feet in height.
7	(2) To the extent that height above 40 feet on lots 14, 16, 18, 19, 20, 20A, 21, 22, 24, 25,
8	26, 28, 29, 30, 31, 34, 91 and 92 of Assessor's Block 3733 and on lots 14, 15, 17, 18, 19, 23, 24, 26, 27,
9	28, 32, 33, 36 and 95 of Assessor's Block 3752 would create adverse impact on light and air to
10	adjacent residential uses and/or sunlight access to residential open spaces, such additional height shall
11	not be permitted.
12	(e) Reduction of Ground Level Wind Currents. New buildings or additions subject to this
13	Section shall be shaped, or other wind baffling measures shall be adopted, so that the development will
14	not cause ground level wind currents to exceed, more than 10 percent of the time year-round, between
15	7:00 a.m. and 6:00 p.m., the comfort level of 11 m.p.h. equivalent wind speed in areas of substantial
16	pedestrian use and seven m.p.h. equivalent wind speed in public seating areas. When pre-existing
17	ambient wind speeds exceed the comfort level, the building or addition shall be designed to reduce the
18	ambient wind speeds to meet the requirements.
19	If it is shown that a building or addition cannot be shaped or wind baffling measures cannot be
20	adopted to meet the foregoing requirements without creating an unattractive and ungainly building
21	form and without unduly restricting the development potential of the building site in question, and/or it
22	is concluded that, because of the limited amount by which the comfort level is exceeded, the limited
23	location in which the comfort level is exceeded, the limited time during which the comfort level is
24	exceeded, or the addition is insubstantial, an exception may be granted as part of the conditional use

1	process, allowing the building or addition to add to the amount of time that the comfort level is
2	exceeded by the least practical amount.
3	No exception shall be allowed and no building or addition shall be permitted that causes
4	equivalent wind speeds to reach or exceed the hazard level of 26 miles per hour for a single hour of the
5	<del>year.</del>
6	For the purposes of this Section, the term "equivalent wind speed" shall mean an hourly mean
7	wind speed adjusted to incorporate the effects of gustiness or turbulence on pedestrians.
8	(d) Construction of Live/Work Units Above the 40-Foot Base Height Limit. Live/work units
9	may be relied upon to qualify for a height exception under this Section only if:
10	(1) Each non-residential use within each individual live/work unit is limited to an
11	activity permitted within the district or conditional within the district and specifically approved as a
12	conditional use;
13	(2) Each live/work unit is sufficiently insulated for noise attenuation between units to
14	insure that noise shall not exceed the acceptable decibel levels established for residential use as
15	specified in the San Francisco Noise Control Ordinance; and
16	(3) The project satisfies the open space, parking and freight loading provisions of this
17	Code without administrative exceptions.
18	(e) Affordability. In determining whether to allow a height exception under this Section the
19	Planning Commission shall, in addition to the criteria set forth in Section 303(c) of this Code, consider
20	the extent to which the project seeking the exception will include residential and live/work units
21	affordable to low-income and moderate-income households. The City Planning Commission may
22	impose conditions on the approval of additional height pursuant to this Subsection to assure housing
23	affordability and the enforceability and enforcement of housing affordability and use provisions, which

may include, but need not be limited to, a requirement that a minimum stated percentage of the total

number of units approved pursuant to this Section remain affordable to households whose incomes are

24

25

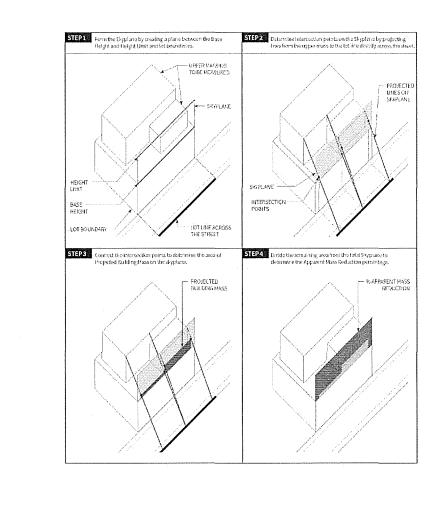
1	not greater than a stated percentage of a defined median income for a period of not less than a stated
2	number of years.
3	(1) The property owner shall submit an annual report to the City, along with a fee
4	whose amount shall be determined periodically by the City Planning Commission, to cover costs of the
5	enforcement of the affordability of designated units. The fee shall not exceed the amount of those costs.
6	The report shall state rents, annual household income, number of adults and children living in each
7	designated unit, and such other information as the City may require.
8	* * *
9	SEC. 263.32. SPECIAL HEIGHT EXCEPTIONS: PERMITTED BUILDING HEIGHTS IN
10	THE CENTRAL SOMA SPECIAL USE DISTRICT.
11	(a) Purpose. The provision of affordable housing, public open space, and recreational
12	amenities are encouraged in the Central SoMa Special Use District to achieve the policy objectives of
13	the Central SoMa Plan. To facilitate the creation of these amenities, additional height may be allowed,
14	as long as it does not result in a net increase in development potential for the primary project as set
15	forth in subsection (c), below.
16	(b) Applicability. This Section shall apply to any project that:
17	(1) Provides housing units consisting entirely of on-site or off-site Affordable Housing
18	<u>Units as defined in Section 401; or</u>
19	(2) Provides land for publicly-owned parks or publicly-owned recreational amenities,
20	which land that the City deems suitable for such use, taking into consideration size, configuration,
21	physical characteristics, physical and environmental constraints, access, location, adjacent use, and
22	other relevant planning criteria.
23	(c) Controls. An additional 25 feet of height above the otherwise applicable height limit is
24	permitted for applicable development projects subject to the following conditions:

1	(1) The development capacity of the primary project shall not be increased due to the
2	provision of the additional height as compared to the development capacity achievable without the
3	special height exception. For purposes of this section, the development capacity of the primary project
4	shall be calculated as the Gross Floor Area of development proposed on the site, less:
5	(A) Any Gross Floor Area constructed in the project providing housing units
6	consisting entirely of Affordable Housing Units, as defined in Section 401;
7	(B) Any Gross Floor Area of potential development of land dedicated to the City
8	for affordable housing pursuant to Section 249.78(e)(2), as determined by the Planning Department;
9	(C) Any Gross Floor Area of potential development of land dedicated to the City
10	for publicly-owned parks or publicly-owned recreation centers, as determined by the Planning
11	Department; and
12	(D) Any Gross Floor Area constructed as a publicly-owned recreation center.
13	(2) The additional height shall not cause any new or substantially increased significant
14	impacts that cannot be mitigated to less than significant levels related to wind and shadow that would
15	not have occurred without the additional height, as determined by the Environmental Review Officer.
16	(3) A projects utilizing a height exemption pursuant to this Section 263.32 may add 25
17	feet above the otherwise applicable Height limit for purposes of calculating its Apparent Mass
18	Reduction pursuant to Section 270(h).
19	SEC. 263.33. SPECIAL HEIGHT EXCEPTIONS: VASSAR AND HARRISON STREETS.
20	(a) Purpose. To facilitate the provision of increased affordable housing and a large hotel
21	proximate to the Moscone Convention Center.
22	(b) Applicability. Assessor's Block No. 3763, Lots 078, 079, 080, 080A, 081, 099, 100, 101,
23	<i>and 105.</i>
24	(c) Controls.
25	(1) The applicable lots shall have a base height limit of 130 feet.

1	(2) For development on Assessor's Block No. 3763, Lot 105, the Height limit shall be
2	200 feet for a project that includes a hotel of not less than 400 guest rooms.
3	(3) For development on Assessor's Block No. 3763, Lots 078, 079, 080, 080A, 081, 099
4	100, and 101, the Height limit shall be 350 feet for a project that includes affordable housing in an
5	amount that is equal to or greater than 110% of the requirement set forth in Section 415.
6	SEC. 263.34. SPECIAL HEIGHT EXCEPTIONS: FOURTH AND HARRISON STREETS
7	(a) Purpose. To facilitate the provision of affordable housing.
8	(b) Applicability. Assessor's Block No. 3762, Lots 106, 108, 109, 112, 116, and 117.
9	(c) Controls.
10	(1) Lots 108, 109, 117, and portions of Lot 116 shall have a base height limit of 85 feet
11	as shown on Height and Bulk District Map HT01 of the Zoning Map of the City and County of San
12	Francisco.
13	(2) Lots 106, 113 and portions of Lots 112 and 116 shall have a base height limit of
14	130 feet, as shown on Height and Bulk District Map HT01 of the Zoning Map of the City and County o
15	San Francisco.
16	(3) The Height limit shall be 160 feet for a project that dedicates land for the provision
17	of affordable housing, pursuant to Section 419.5(a)(2)(A) and (C) through (J).
18	SEC. 270. BULK LIMITS: MEASUREMENT.
19	(a) The limits upon the bulk of buildings and structures shall be as stated in this
20	Section and in Sections 271 and 272. The terms "height," "plan dimensions," "length" and
21	"diagonal dimensions" shall be as defined in this Code. In each height and bulk district, the
22	maximum plan dimensions shall be as specified in the following table, at all horizontal cross-
23	sections above the height indicated.
24	TABLE 270
25	BULK LIMITS

1	District Symbol	ol Height Above Which Maximum Plan Dimensions (in feet)		nsions (in feet)
2	on Zoning Map	Maximum	Length	Diagonal
. 3		Dimensions Apply (in		Dimension
4		feet)		
5	* * * *			
6	<u>CS</u>	This table not applicable. E	But see Section 270(h).	
7	* * * *			
8	(h) CS Bulk District. In the CS Bulk District, the bulk limits contained in this subsection			
9	270(h) shall apply.			
10	(1) <b>Definitions.</b> For purposes of this subsection, the definitions of Section 102 and the			
11	following definitions apply unless otherwise specified in this Section:			
12	Apparent Mass Reduction. The percentage of the Skyplane that does not include			
13	the Projected Building	g Mass from the subject lot.	For purposes of calculatir	ng Apparent Mass
14	Reduction, any portion of the Projected Building Mass that projects above the Height limit shall be			
15	added to the projectio	n within the Skyplane.		
16	Base Height. The lowest Height from which the Skyplane is measured.			
17	Lower Tower. The lower two-thirds of the Tower Portion of a Tower, rounded			tion of a Tower, rounded
18	to the nearest floor.			
19		Major Street. 2nd Street, 31	rd Street, 4th Street, 5th St	reet, 6th Street, Mission
20	Street, Howard Street	, Folsom Street, Harrison Str	reet, Bryant Street, Branno	nn Street, and Townsend
21	<u>Street.</u>			
22		Mid-Block Passage. Any po	assage created pursuant to	Section 270.2.
23		Narrow Street. A right-of-w	vay with a width of 40 feet	or less and more than 60
24	feet from an intersection with a street wider than 40 feet.			
25				

1	Projected Building Mass. The portion of the subject building	that projects into
2	the Skyplane as viewed from the most directly opposite property line. This volume in	<u>cludes all parts</u>
3	and features of a building, including but not limited to any feature listed in Section 2	?60(b).
4	Skyplane.	
5	(i) A plane along each street-facing property line of the	<u>he subject lot</u>
6	extending:	
7	(aa) Vertically from the Base Height up to the	Height limit for the
8	subject lot; and	
9	(bb) Horizontally for the length of the street-fa	acing property line.
10	(ii) The figure below illustrates how a skyplane is to b	<u>e measured:</u>
11		
12	///	
13		
14	///	
15		
16	///	•
17		
18	///	
19		
20		
21		
22		
23		
24		
25		



Tower. Any building taller than 160 feet in Height.

Tower Portion. The portion of a Tower above 85 feet in Height.

Upper Tower. The upper one-third of the Tower Portion of a Tower, rounded to

the nearest floor.

132.4.

(2) Apparent Mass Reduction. Projects in the CS Bulk District are subject to the Apparent Mass Reduction controls of Table 270(h), as well as the setback requirements of Section

		<u>Table 270(h)</u>		
Apparent Mass Reduction				
<u>Building</u>	Side of the Street	<u>Height</u>	Base Height	Apparent Mass Reduction
<u>Frontage</u>		<u>District</u>		
<u>Major Street</u>	Southeast and	<u>130 feet</u>	<u>85 feet</u>	<u>67%</u>
	<u>southwest</u>			
<u>Major Street</u>	Southeast and	<u>160 feet</u>	<u>85 feet</u>	<u>80%</u>
	<u>southwest</u>			
<u>Major Street</u>	Northeast and	<u>130 feet</u>	<u>85 feet</u>	<u>50%</u>
	<u>northwest</u>			
<u>Major Street</u>	Northeast and	<u>160 feet</u>	<u>85 feet</u>	<u>70%</u>
	<u>northwest</u>			
<u>Major Street</u>	<u>All</u>	Above 160 feet	<u>85 feet</u>	None for the Tower
				Portion, as defined in
				Section 132.4. 80% for the
				remainder of the building.
				using a Height limit of 160
				feet for purposes of this
				calculation.
Narrow Street	Southeast and	160 feet and	<u>35 feet</u>	The controls of Section
	<u>southwest</u>	<u>less</u>		261.1(d)(2) shall apply.
Narrow Street	Northeast and	135 feet and	<u>35 feet</u>	<u>85%</u>
	<u>northwest</u>	<u>160 feet</u>		
Narrow Street	<u> </u>	Above 160 feet	<u>35 feet</u>	None for the Tower
	Frontage  Major Street  Major Street  Major Street  Major Street  Major Street  Narrow Street	Building FrontageSide of the StreetMajor StreetSoutheast and southwestMajor StreetSoutheast and southwestMajor StreetNortheast and northwestMajor StreetNortheast and northwestMajor StreetAllMajor StreetAllMajor StreetSoutheast and southwestNarrow StreetSoutheast and southwestNarrow StreetNortheast and northwest	Building FrontageSide of the Street DistrictHeight DistrictMajor StreetSoutheast and southwest130 feetMajor StreetSoutheast and southwest160 feetMajor StreetNortheast and northwest160 feetMajor StreetNortheast and northwest160 feetMajor StreetAllAbove 160 feetMajor StreetSoutheast and northwest160 feet and lessNarrow StreetNortheast and southwest135 feet and lessNarrow StreetNortheast and northwest135 feet and 160 feet	Building Frontage       Side of the Street District       Height District       Base Height District         Major Street       Southeast and southwest       130 feet       85 feet         Major Street       Southeast and southwest       160 feet       85 feet         Major Street       Northeast and northwest       160 feet       85 feet         Major Street       Northeast and northwest       160 feet       85 feet         Major Street       All       Above 160 feet       85 feet         Major Street       Southeast and southwest       160 feet and less       35 feet         Narrow Street       Northeast and northwest       135 feet and 160 feet       35 feet

1					Portion, as defined in
2					Section 132.4. 85% for the
3			-	:	remainder of the building,
4				-	using a Height limit of 160
5					feet for purposes of this
6					calculation.
7	<u>Mid- Block</u>	<u>All</u>	<u>All</u>	<u>None</u>	The controls of Section
8	<u>Passage</u>				261.1(d)(3) shall apply.
9	Perry Street	<u>Northwest</u>	<u>All</u>	<u>35 feet</u>	The controls of Section
10					261.1(d)(1) shall apply.
11	Other Street	<u> All</u>	<u> </u>	Width of the	Same as the Apparent
12				<u>abutting</u>	Mass Reduction for
13				<u>street</u>	projects along Major
14					Streets in the same height
15					district and on the same
16					side of the street.
17	<u>(3) 1</u>	Bulk Controls for Bu	ildings Towers.		

## (A) Maximum Floor Area for the Tower Portion.

(i) For residential and hotel uses, the maximum Gross Floor Area of any

floor is 12,000 gross square feet.

18

19

20

21

22

24

25

(ii) For all other uses, the maximum Gross Floor Area of any floor is

17,000 gross square feet and the average Gross Floor Area for all floors in the Tower Portion shall not

23 exceed 15,000 gross square feet.

## (B) Maximum Plan Dimensions for the Tower Portion.

(i) The maximum length shall be 150 feet.

1	(ii) The maximum diagonal shall be 190 feet.
2	(iii) For buildings with a Height of 250 feet or more, the average Gross
3	Floor Area of the Upper Tower shall not exceed 85 percent of the average Gross Floor Area of the
4	Lower Tower, and the average diagonal of the Upper Tower shall not exceed 92.5 percent of the
5	average diagonal of the Lower Tower.
6	(4) Exceptions. Except as specifically described in this subsection (h) and in Section
7	329(e), no exceptions to the controls in the CS Bulk District shall be permitted. The procedures for
8	granting special exceptions to bulk limits described in Section 272 shall not apply.
9	* * * *
10	SEC. 270.2. SPECIAL BULK AND OPEN SPACE REQUIREMENT: MID-BLOCK
11	ALLEYS IN LARGE LOT DEVELOPMENT IN THE EASTERN NEIGHBORHOODS MIXED
12	USE DISTRICTS, SOUTH OF MARKET NEIGHBORHOOD COMMERCIAL TRANSIT
13	DISTRICT, FOLSOM STREET NEIGHBORHOOD COMMERCIAL TRANSIT DISTRICT,
14	REGIONAL COMMERCIAL DISTRICT, SOUTH OF MARKET MIXED USE DISTRICT, C-3
15	DISTRICT, AND DTR DISTRICT.
16	* * * *
17	(c) Applicability. This Section 270.2 applies to all new construction on parcels that
18	have one or more street or alley frontages of over 200 linear feet on a block face longer than
19	400 feet between intersections, and are in the C-3 Districts, if located south of Market Street,
20	or in the South of Market Mixed Use Districts, South of Market Neighborhood Commercial
21	Transit District, Folsom Street Neighborhood Commercial Transit District, Regional
22	Commercial District, Eastern Neighborhoods Mixed Use Districts, or DTR Districts, except for
23	parcels in the RH DTR District, which are subject to Section 827.
24	* * *
25	SEC. 303.1. FORMULA RETAIL USES.

1	* * * *
2	(b) <b>Definition.</b> A Formula Retail use is hereby defined as a type of retail sales or
3	service activity or retail sales or service establishment that has eleven or more other retail
4	sales establishments in operation, or with local land use or permit entitlements already
5	approved, located anywhere in the world. In addition to the eleven establishments either in
6	operation or with local land use or permit entitlements approved for operation, the business
7	maintains two or more of the following features: a standardized array of merchandise, a
8	standardized facade, a standardized decor and color scheme, uniform apparel, standardized
9	signage, a trademark or a servicemark.
10	* * * *
11	(e) Conditional Use Authorization Required. A Conditional Use Authorization shall
12	be required for a Formula Retail use in the following zoning districts unless explicitly
13	exempted:
14	* * * *
15	(12) The C-3-G District with frontage on Market Street, between 6th Street and
16	the intersection of Market Street, 12th Street and Franklin Street-; and
17	(13) The Central SoMa Mixed-Use Office District as defined in Section 848, except for
18	those uses not permitted pursuant to subsection (f) below.
19	(f) Formula Retail Uses Not Permitted. Formula Retail uses are not permitted in the
20	following zoning districts:
21	* * * *
22	(9) Chinatown Mixed Use Districts do not permit Formula Retail uses that are
23	also Restaurant or Limited-Restaurant uses as defined in Sections 790.90 and 790.91-; and
24	(10) Central SoMa Mixed Use-Office District does not permit Formula Retail Uses that
25	are also Bar, Restaurant, or Limited Restaurant Uses as defined in Section 102.

1 \* \* \* \*

#### SEC. 304. PLANNED UNIT DEVELOPMENTS.

In districts other than C-3, the Eastern Neighborhoods Mixed Use Districts, or the DTR Districts, or the South of Market Mixed Use Districts, the Planning Commission may authorize as conditional uses, in accordance with the provisions of Section 303, Planned Unit Developments subject to the further requirements and procedures of this Section. After review of any proposed development, the Planning Commission may authorize such development as submitted or may modify, alter, adjust or amend the plan before authorization, and in authorizing it may prescribe other conditions as provided in Section 303(d). The development as authorized shall be subject to all conditions so imposed and shall be excepted from other provisions of this Code only to the extent specified in the authorization.

### SEC. 307. OTHER POWERS AND DUTIES OF THE ZONING ADMINISTRATOR.

In addition to those specified in Sections 302 through 306 of this Code, the Zoning Administrator shall have the following powers and duties in administration and enforcement of this Code. The duties described in this Section shall be performed under the general supervision of the Director of Planning, who shall be kept informed of the actions of the Zoning Administrator.

(g) Exceptions from Certain Specific Code Standards through Administrative Review in the Chinatown Mixed Use Districts and the South of Market Mixed Use Districts.

The Zoning Administrator may allow complete or partial relief from rear yard, open space and wind and shadow standards as authorized in the applicable sections of this Code, when

modification of the standard would result in a project better fulfilling the criteria set forth in the

1	applicable section. The procedures and lee for such review shall be the same as those which
2	are applicable to Variances, as set forth in Sections 306.1 through 306.5 and 308.2.
3	(h) Exceptions from Certain Specific Code Standards through Administrative
4	Review. The Zoning Administrator may allow complete or partial relief from certain standards
5	specifically identified below, in Section 161, or elsewhere in this Code when modification of
6	the standard would result in a project fulfilling the criteria set forth below and in the applicable
7	section.
8	(1) Applicability.
9	* * * *
10	(E) Better Roofs; Living Roof Alternative. For projects subject to
11	Section 149 and 249.78(d)(3), the Zoning Administrator may waive portions of the applicable
12	requirements as provided in Section 149(e) and 249.78(d)(3)(D), respectively.
13	* * * *
14	SEC. 329. LARGE PROJECT AUTHORIZATION IN EASTERN NEIGHBORHOODS
15	MIXED USE DISTRICTS.
16	(a) Purpose. The purpose of this Section is to ensure that all large projects proposed
17	in the Eastern Neighborhoods Mixed Use Districts are reviewed by the Planning Commission,
18	in an effort to achieve the objectives and policies of the General Plan, the applicable Design
19	Guidelines, and the purposes of this Code.
20	(b) Applicability. This Section applies to all projects in the Eastern Neighborhoods
21	Mixed Use <u>Districts</u> , except projects in the Western SoMa Special Use District, that are subject
22	to Section 823(c)(1211), that meet at least one of the following criteria:
23	(1) Outside the Central SoMa Special Use District.
24	(A) The project includes the construction of a new building greater than
25	75 feet in height (excluding any exceptions permitted <i>perpursuant to</i> Section 260(b)), or

1	includes a vertical addition to an existing building with a height of 75 feet or less resulting in a
2	total building height greater than 75 feet; or
3	( $2B$ ) The project involves a net addition or new construction of more than
4	25,000 gross square feet.
5	(2) Within the Central SoMa Special Use District.
6	(A) The project includes the construction of a new building greater than 85 feet
7	in height (excluding any exceptions permitted pursuant to Section 260(b)), or includes a vertical
8	addition to an existing building with a height of 85 feet or less resulting in a total building height
9	greater than 85 feet; or
10	(B) The project involves a net addition or new construction of more than 50,000
11	gross square feet.
12	* * * *
13	(d) Exceptions. As a component of the review process under this Section 329,
14	projects may seek specific exceptions to the provisions of this Code as provided for below:
15	* * * *
16	(12) Where not specified elsewhere in this $\underline{s_s}$ ubsection (d), modification of other
17	Code requirements which that could otherwise be modified as a Planned Unit Development
18	(as set forth in Section 304), irrespective of the zoning district in which the property is located,
19	except that such modifications shall not be permitted for projects in the Central SoMa Special Use
20	<u>District</u> .
21	(e) Exceptions for Key Sites in Central SoMa.
22	(1) Purpose. The Central SoMa Plan Area contains a number of large, underutilized
23	development sites. By providing greater flexibility in the development of these sites, the City has an
24	opportunity to achieve key objectives of the Central SoMa Plan and to locate important public assets
25	that would otherwise be difficult to locate in a highly developed neighborhood like SoMa.

1	(2) Applicability. The controls discussed below apply to the following lots, as identified
2	in the Key Site Guidelines adopted by the Central SoMa Area Plan (Ordinance No, on file
3	with the Clerk of the Board of Supervisors in File No):
4	(A) The southwest corner of the intersection of 5th Street and Howard Street,
5	consisting of Block 3732, Lots 003, 004, 005, 099, 100, 145A, 146, and 149, as well as any other
6	parcels included as part of the same development application for one of these lots;
7	(B) The southeast corner of the intersection of 4th Street and Harrison Street,
8	consisting of Block 3762, Lots 106, 108, 109, 112, 116, and 117;
9	(C) The southwest corner of the intersection of 2nd Street and Harrison Street,
10	consisting of Block 3763, Lots 001, 078, 079, 080, 080A, 081, 099, 100, 101, 105, 112, and 113.
11	(D) The northeast corner of the intersection of 4th Street and Brannan Street,
12	consisting of Block 3776, Lot 025;
13	(E) The northeast corner of the intersection of 5th Street and Brannan Street,
14	consisting of Block 3777, Lots 045, 050, 051, and 052;
15	(F) The southern half of the block north of Brannan Street between 5th Street
16	and 6th Street, consisting of Block 3778, Lots 001B, 002B, 004, 005, 047, and 048;
17	(G) The southeast corner of the intersection of 5th and Brannan Streets,
18	consisting of Block 3786, Lots 036 and 037; and
19	(H) The northeast corner of the intersection of 4th and Townsend Streets,
20	consisting of Block 3787, Lots 026, 028, 050, 161, 162, 163, and 164.
21	(3) Controls. Pursuant to this Section 329(e) and the Key Site Guidelines adopted as
22	part of the Central SoMa Area Plan, the Planning Commission may grant exceptions to the provisions
23	of this Code as set forth below for projects that provide qualified amenities in excess of what is
24	required by the Code.
25	

1	(A) Qualified Amenities. Qualified additional amenities provided by these Key
2	Sites include: affordable housing beyond what is required under Section 415 et seq.; PDR at a greater
3	amount and/or lower rent (if qualifying for a permitted exception for commercial rent control under
4	applicable provisions of state law) than is otherwise required under Sections 202.8 or 249.78(c)(5);
5	public parks, recreation centers, or plazas; and improved pedestrian networks.
6	(B) Exceptions. Upon consideration of qualified amenities in excess of what is
7	required by the Code, the Planning Commission may grant one or more exceptions to the following:
8	the streetwall, setback, or tower separation controls established in Section 132.4; protected street
9	frontages in Section 155(r); the setback requirements of Section 261.1; bulk controls established in
10	Section 270(h); the lot merger restrictions established in Section 249.78(d)(5); the PDR requirements
11	established in Section 249.78(c)(5); the requirement that POPOS be open to the sky established in
12	Section 138(d)(2)(B); or the commercial orientation of large sites established in Section 249.78(c)(6).
13	(4) Determination. In granting such exceptions, the Planning Commission shall
14	determine that the provision of the proposed amenities and exceptions would meet the following
15	<u>criteria:</u>
16	(A) The amenities and exceptions would, on balance, be in conformity with and
17	support the implementation of the Goals, Objectives, and Policies of the Central SoMa Plan,
18	(B) The amenities would result in an equal or greater benefit to the City than
19	would occur without the exceptions, and
20	(C) The exceptions are necessary to facilitate the provision of important public
21	assets that would otherwise be difficult to locate in a highly developed neighborhood like SoMa.
22	(ef) Hearing and Decision.
23	* * * *
24	SEC. 401. DEFINITIONS.

In addition to the specific definitions set forth elsewhere in this Article, the following
definitions shall govern interpretation of this Article:
* * * *
"Designated affordable housing zones." For the purposes of implementing the Eastern
Neighborhoods Community Improvements Public Benefits Fund, shall mean the Mission NCT
defined in Section 754-and those Mixed Use Residential Districts defined in Section 841 that are
located within the boundaries of either the East SoMa or Western SoMa Plan Areas.
* * * *
"Eastern Neighborhoods Community Improvements Public Benefits Fund." The fund into
which all fee revenue collected by the City from the Eastern Neighborhoods Impact Fee is
deposited.
* * * *
SEC. 411A.3. APPLICATION OF TSF.
* * * *
(d) Application of the TSF to Projects in the Approval Process at the Effective
Date of Section 411A. The TSF shall apply to Development Projects that are in the approval
process at the effective date of Section 411A, except as modified below:
(1) Projects that have a Development Application approved before the effective
date of this Section shall not be subject to the TSF, but shall be subject to the TIDF at the rate
applicable perpursuant to Planning Code Sections 411.3 (e) and 409, as well as any other
applicable fees.
(2) Projects that have filed a Development Application or environmental review
application on or before July 21, 2015, and have not received approval of any such
application, shall be subject to the TSF as follows, except as described in subsection (3) below:

1	(A) Residential Uses subject to the TSF shall pay 50% of the applicable
2	residential TSF rate, as well as any other applicable fees.
3	(B) The Non-residential or PDR portion of any project shall be subject to
4	the TSF but pay the applicable TIDF rate perpursuant to Planning Code Sections 411.3(e) and
5	409, as well as any other applicable fees.
6	(3) Projects that have not filed a Development Application or environmental
7	review application before July 22, 2015, and file the first such application on or after July 22,
8	2015, and have not received approval of any such application, as well as projects within the
9	Central SoMa Special Use District that have a Central SoMa Development Tier of A, B, or C, as
0	defined in Section 423.2, regardless of the date filed of any Development Application, shall be subject
1	to the TSF as follows:
2	(A) Residential Uses subject to the TSF shall pay 100% of the applicable
3	residential TSF rate, as well as any other applicable fees.
14	(B) The Non-residential or PDR portion of any project shall pay 100% of
5	the applicable Non-residential or PDR TSF rate, as well as any other applicable fees.
16	* * * *
7	SEC. 413.7. COMPLIANCE BY LAND DEDICATION WITHIN THE CENTRAL SOMA
18	SPECIAL USE DISTRICT.
19	(a) Controls. Within the Central SoMa Special Use District, projects may satisfy all or a
20	portion of the requirements of Section 413.5, 413.6 and 413.8 via dedication of land with equivalent or
21	greater value than the fee owed pursuant to Section 413 et seq.
22	(b) Requirements.
23	(1) The value of the dedicated land shall be determined by appraisal. Prior to issuance
24	by DBI of the first site or building permit for a development project subject to Section 413.1 et seq. the
25	sponsor shall submit to the Department, with a copy to MOHCD, a self-contained appraisal report as

1	defined by the Uniform Standards of Professional Appraisal Practice prepared by an M.A.I. appraiser
2	of the fair market value of any land to be dedicated by the sponsor to the City and County of San
3	Francisco.
4	(2) Projects are subject to the requirements of Section 419.5(a)(2)(A) and (C) through
5	<u>(J).</u>
6	* * * *
7	SEC. 413.10. CITYWIDE AFFORDABLE HOUSING FUND.
8	All monies contributed pursuant to Sections 413.6 or 413.8 or assessed pursuant to
9	Section 413.9 shall be deposited in the Citywide Affordable Housing Fund ("Fund"),
10	established in Administrative Code Section 10.100-49. The receipts in the Fund collected
11	under Section 413et seq. shall be used solely to increase the supply of housing affordable to
12	qualifying households subject to the conditions of this Section. The fees collected under this
13	Section may not be used, by way of loan or otherwise, to pay any administrative, general
14	overhead, or similar expense of any entity. The Mayor's Office of Housing and Community
15	Development ("MOHCD") shall develop procedures such that, for all projects funded by the
16	Citywide Affordable Housing Fund, MOHCD requires the project sponsor or its successor in
17	interest to give preference in occupying units as provided for in Administrative Code Chapter
18	47.
19	Pursuant to Section 249.78(e)(1), all monies contributed pursuant to the Jobs-Housing Linkage
20	Program and collected within the Central SoMa Special Use District shall be paid into the Citywide
21	Affordable Housing Fund, but the funds shall be separately accounted for. Such funds shall be
22	expended within the area bounded by Market Street, the Embarcadero, King Street, Division Street,
23	and South Van Ness Avenue.
24	* * * *
25	SEC. 415.3. APPLICATION.

(b) Except as provided in subsection (3) below, aAny development project that has
submitted a complete Environmental Evaluation application prior to January 12, 2016 shall
comply with the Affordable Housing Fee requirements, the on-site affordable housing
requirements or the off-site affordable housing requirements, and all other provisions of
Section 415.1 et seq., as applicable, in effect on January 12, 2016. For development projects
that have submitted a complete Environmental Evaluation application on or after January 1,
2013, the requirements set forth in Planning Code Sections 415.5, 415.6, and 415.7 shall
apply to certain development projects consisting of 25 dwelling units or more during a limited
period of time as follows.
* * * *
(3) During the limited period of time in which the provisions of Section 415.3(b)
apply, the following provisions shall apply:
(A) For any housing development that is located in an area with a
specific affordable housing requirement set forth in an Area Plan or a Special Use District, or
in any other section of the Code such as Section 419, with the exception of the UMU Zoning
District or in the South of Market Youth and Family Zoning District, the higher of the affordable
housing requirement set forth in such Area Plan or Special Use District or in Section 415.3(b)
shall apply-:
(B) Development projects that are within the Central SoMa Special Use
District; that are designated as Central SoMa Development Tier A, B, or C, as defined in Section
423.2; and that submitted a complete Environmental Evaluation application prior to January 12, 2016
shall be subject to the affordable housing requirements set forth in Sections 415.5, 415.6, and 415.7
that apply to projects that submitted a complete Environmental Evaluation Application on or after
January 13, 2016 and before December 31, 2017; and

(C) Any affordable housing impact fee paid pursuant to an Area Plan or Special Use District shall be counted as part of the calculation of the inclusionary housing requirements contained in Planning Code Sections 415.1 et seq.

4 \* \* \* \*

\* \* \* \*

#### SEC. 415.5. AFFORDABLE HOUSING FEE.

(f) **Use of Fees.** All monies contributed pursuant to the Inclusionary Affordable Housing Program shall be deposited in the Citywide Affordable Housing Fund ("the Fund"), established in Administrative Code Section 10.100-49, except as specified below. The Mayor's Office of Housing and Community Development ("MOHCD") shall use the funds collected under this Section 415.5 in the following manner:

## (2) "Small Sites Funds."

(A) **Designation of Funds.** MOHCD shall designate and separately account for 10% of all fees that it receives under Section 415.1 *et seq.* that are deposited into the Citywide Affordable Housing Fund, established in Administrative Code Section 10.100-49, excluding fees that are geographically targeted such as those referred to in Sections 249.78(e)(1), 415.5(b)(1), and 827(b)(1), to support acquisition and rehabilitation of Small Sites ("Small Sites Funds"). MOHCD shall continue to divert 10% of all fees for this purpose until the Small Sites Funds reach a total of \$15 million, at which point, MOHCD will stop designating funds for this purpose. At such time as designated Small Sites Funds are expended and dip below \$15 million, MOHCD shall start designating funds again for this purpose, such that at no time the Small Sites Funds shall exceed \$15 million. When the total amount of fees paid to the City under Section 415.1 *et seq.* totals less than \$10 million over the preceding 12-month period, MOHCD is authorized to temporarily divert funds from the

1	Small Sites Fund for other purposes. MOHCD mustshall keep track of the diverted funds,
2	however, such that when the amount of fees paid to the City under Section 415.1 et seq.
3	meets or exceeds \$10 million over the preceding 12-month period, MOHCD shall commit all of
4	the previously diverted funds and 10% of any new funds, subject to the cap above, to the
5	Small Sites Fund.
6	* * * *
7	(4) Pursuant to Section 249.78(e)(1), all monies contributed pursuant to the
8	Inclusionary Affordable Housing Program and collected within the Central SoMa Special Use District
9	shall be paid into the Citywide Affordable Housing Fund, but the funds shall be separately accounted
10	for. Such funds shall be expended within the area bounded by Market Street, the Embarcadero, King
11	Street, Division Street, and South Van Ness Avenue.
12	* * * *
13	SEC. 415.7. OFF-SITE AFFORDABLE HOUSING ALTERNATIVE.
14	* * * *
15	(c) Location of off-site housing:
16	(1) Except as specified in subsection (ii) below, the off-site units shall be located
17	within one mile of the principal project;
18	(2) Projects within the Central SoMa SUD must be located within the area bounded by
19	Market Street, the Embarcadero, King Street, Division Street, and South Van Ness Avenue.
20	* * * *
21	SEC. 417.5. USE OF FUNDS.
22	The Eastern Neighborhoods Area Plan Alternate Affordable Housing Fee shall be paid
23	into the Citywide Affordable Housing Fund, but the funds shall be separately accounted for.
24	MOH shall expend the funds according to the following priorities: First, to increase the supply
25	of housing affordable to qualifying households in the Eastern Neighborhoods Project Areas;

1	second, to increase the supply of housing affordable to qualifying households within 1 mile of
2	the boundaries of the Eastern Neighborhoods Project Areas; third, to increase the supply of
3	housing affordable to qualifying households in the City and County of San Francisco. The
4	funds may also be used for monitoring and administrative expenses subject to the process
5	described in Section 415.5(e). <u>All monies contributed pursuant to the Eastern Neighborhoods Area</u>
6	Plan Alternate Affordable Housing Fee and collected within the Central SoMa Special Use District
7	shall be paid into the Citywide Affordable Housing Fund, but the funds shall be separately accounted
8	for. Such funds shall be expended within the area bounded by Market Street, the Embarcadero, King
9	Street, Division Street, and South Van Ness Avenue.
10	* * * *
11	SEC. 419. HOUSING REQUIREMENTS FOR RESIDENTIAL DEVELOPMENT
12	PROJECTS IN THE UMU ZONING DISTRICTS OF THE EASTERN NEIGHBORHOODS
13	AND THE LAND DEDICATION ALTERNATIVE IN THE ${\it \underline{UMUDISTRICT}}$ , MISSION NCT
14	DISTRICT, AND CENTRAL SOMA SPECIAL USE DISTRICT.
15	Sections 419.1 through 419.6, hereafter referred to as Section 419.1_et seq., set forth
16	the housing requirements for residential development projects in the UMU Zoning Districts of
17	the Eastern Neighborhoods and the Land Dedication Alternative in the $\underline{\mathit{UMU District}}$ , Mission
18	NCT District, and Central SoMa Special Use District. The effective date of these requirements
19	shall be either December 19, 2008, which is the date that the requirements originally became
20	effective, or the date a subsequent modification, if any, became effective.
21	* * * *
22	SEC. 419.6. LAND DEDICATION ALTERNATIVE IN THE MISSION NCT DISTRICT
23	AND CENTRAL SOMA SPECIAL USE DISTRICT.
24	

(a) Mission NCT District. The Land Dedication alternative is available for any project within the Mission NCT District under the same terms and conditions as provided for in Section 419.5(a)(2)(A)-(J).

(b) Central SoMa Special Use District. The Land Dedication alternative is available for projects within the Central SoMa Special Use District under the same terms and conditions as provided for in Section 419.5(a)(2), except that in lieu of the requirements of Table 419.5, projects may satisfy the requirements of Section 415.5 by dedicating land for affordable housing if the dedicated site will result in a total amount of dedicated Gross Floor Area that is equal to or greater than 45% of the potential Gross Floor Area that could be provided on the principal site, as determined by the Planning Department. Any dedicated land shall be within the area bounded by Market Street, the Embarcadero, King Street, Division Street, and South Van Ness Avenue.

# SEC. 423.1. PURPOSE AND FINDINGS SUPPORTING EASTERN NEIGHBORHOODS IMPACT FEES AND COMMUNITY IMPROVEMENTS FUND.

(a) **Purpose.** The Board takes legislative notice of the purpose of the Eastern Neighborhoods Area Plan as articulated in the Eastern Neighborhoods Area Plan of the San Francisco General Plan. San Francisco's Housing Element establishes the Eastern Neighborhoods as a target area for development of new housing to meet San Francisco's identified housing targets. The release of some of the area's formerly industrial lands, no longer needed to meet current industrial or PDR needs, offer an opportunity to achieve higher affordability, and meet a greater range of need. The Mission, Showplace Square - Potrero Hill, *Central SoMa*. East SoMa, Western SoMa and Central Waterfront Area Plans of the General Plan (Eastern Neighborhoods Plans) thereby call for creation of new zoning intended specifically to meet San Francisco's housing needs, through higher affordability requirements and through greater flexibility in the way those requirements can be met, as described in

\* \* \* \*

Section 419. To support this new housing, other land uses, including PDR businesses, retail, office and other workplace uses will also grow in the Eastern Neighborhoods.

This new development will have an extraordinary impact on the Plan Area's already deficient neighborhood infrastructure. New development will generate needs for a significant amount of public open space and recreational facilities; transit and transportation, including streetscape and public realm improvements; community facilities and services, including child care; and other amenities, as described in the Eastern Neighborhoods Community Improvements Program, on file with the Clerk of the Board in File No. 081155.

A key policy goal of the Eastern Neighborhoods Plans is to provide a significant amount of new housing affordable to low, moderate and middle income families and individuals, along with "complete neighborhoods" that provide appropriate amenities for these new residents. The Plans obligate all new development within the Eastern Neighborhoods to contribute towards these goals, by providing a contribution towards affordable housing needs and by paying an Eastern Neighborhoods Impact Fee.

#### SEC. 423.2. DEFINITIONS.

(a)—In addition to the definitions set forth in Section 401 of this Article, the following definitions shall govern interpretation of Section 423.1\_et seq.

- (a) Eastern Neighborhoods Base Height. The Height limit immediately prior to the adoption of the following:
- (1) The Eastern Neighborhoods Plan (Ordinance No. 298-08, on file with the Clerk of the Board of Supervisors in File No. 081153), regardless of subsequent changes in the Height limit, for parcels within the East SoMa Plan Area at the time of plan adoption;

1	(2) The Western SoMa Area Plan (Ordinance No. 41-13, on file with the Clerk of the
2	Board of Supervisors in File No. 130001), regardless of subsequent changes in the Height limit, for
3	parcels within the Western SoMa Area Plan at the time of plan adoption; or
4	(3) Ordinance No. 13-14 (on file with the Clerk of the Board of Supervisors in File No.
5	131161), regardless of subsequent changes in the Height limit, for parcels added to the East SoMa
6	Plan Area by Ordinance No. 13-14.
7	(b) Central SoMa Base Height.
8	(1) For all parcels except those described in subsection (2) below, the Height limit
9	established by the Central SoMa Plan (Ordinance No. , on file with the Clerk of the Board
10	of Supervisors in File No), regardless of subsequent changes in the Height limit.
11	(2) Exception for Narrow Sites. Projects on parcels in the CS Bulk District, as defined
12	in Section 270, with a Height limit greater than 85 feet and with no street or alley frontage greater than
13	100 feet shall be considered for the purposes of Section 423 et seq. to have a Height limit of 85 feet
14	regardless of the parcel's actual Height limit.
15	(c) Eastern Neighborhoods Fee Tiers.
16	(1) <b>Tier 1</b> .
17	(A) All development on sites whichthat received a height increase of eight
18	feet or less, received no height increase, or received a reduction in height, as <u>measured from</u>
19	the Eastern Neighborhoods Base Heightpart of the Eastern Neighborhoods Plan (on file with the Clerk
20	of the Board of Supervisors in File No. 081154) or the Western SoMa Community Plan (on file with the
21	Clerk of the Board of Supervisors in File No. 130001);
22	(B) The residential portion of all 100% affordable housing projects;
23	(C) The residential portion of all projects within the Urban Mixed Use
24	(UMU) district; and
25	(D) All changes of use within existing structures.

1	(2) <b>Tier 2.</b> All additions to existing structures or new construction on other sites
2	not listed in subsection (1) above whichthat received a height increase of nine to 28 feet, as
3	measured from the Eastern Neighborhoods Base Heightpart of the Eastern Neighborhoods Plan (on file
4	with the Clerk of the Board of Supervisors in File No. 081154) or the Western SoMa Community Plan
5	(on file with the Clerk of the Board of Supervisors in File No. 130001);
6	For the purposes of this Section, increase in heights in the WMUG District in
7	Assessor's Blocks 3733 and 3752 shall be measured by the base height (as defined in Section 263.11)
8	prior to the effective date of the Western SoMa Plan (Ordinance No. Ord. 42-13);
9	(3) Tier 3. All additions to existing structures or new construction on other sites
10	not listed in subsection (1) above whichthat received a height increase of 29 feet or more, as
11	measured from the Eastern Neighborhoods Base Heightpart of the Eastern Neighborhoods Plan (on file
12	with the Clerk of the Board of Supervisors in File No. 081154) or the Western SoMa Community Plan
13	(on file with the Clerk of the Board of Supervisors in File No. 130001).
14	For purposes of this Section, increase in heights in the MUR District shall be
15	measured by the base height (as defined in Section 263.11) prior to the effective date of the Eastern
16	Neighborhoods (Ordinance No. 298-08).
17	(d) Central SoMa Fee Tiers. For all applicable projects, the following Fee Tiers apply:
18	(1) <b>Tier A.</b>
19	(A) All development on sites rezoned from SALI or SLI to either CMUO or
20	WMUO with a Height limit at or below 45 feet, pursuant to the adoption of the Central SoMa Area
21	Plan (on file with the Clerk of the Board of Supervisors in File No).
22	(B) All development on all other sites that received a Height increase of 15 feet
23	to 45 feet pursuant to the adoption of the Central SoMa Area Plan (on file with the Clerk of the Board
24	of Supervisors in File No).
25	(2) Tier B.

1	(A) All development on sites rezoned from SALI or SLI to either CMUO or
2	WMUO with a Height limit of between 46 and 85 feet, pursuant to the adoption of the Central SoMa
3	Area Plan (on file with the Clerk of the Board of Supervisors in File No).
4	(B) All development on all other sites that received a Height increase of 46 feet
5	to 85 feet pursuant to the adoption of the Central SoMa Area Plan (on file with the Clerk of the Board
6	of Supervisors in File No).
7	(3) Tier C.
8	(A) For All development on sites rezoned from SALI or SLI to either CMUO or
9	WMUO with a Height limit above 85 feet, pursuant to the adoption of the Central SoMa Area Plan (on
10	file with the Clerk of the Board of Supervisors in File No).
11	(B) All development on all other sites that received a Height increase of more
12	than 85 feet pursuant to the adoption of the Central SoMa Area Plan (on file with the Clerk of the
13	Board of Supervisors in File No).
14	SEC. 423.3. APPLICATION OF EASTERN NEIGHBORHOODS INFRASTRUCTURE
15	IMPACT FEE.
16	* * * *
17	(d) Option for In-Kind Provision of Community Improvements and Fee Credits.
18	Project sponsors may propose to directly provide community improvements to the City. In
19	such a case, the City may enter into an In-Kind Improvements Agreement with the sponsor
20	and issue a fee waiver for the Eastern Neighborhoods Infrastructure Impact Fee from the
21	Planning Commission, subject to the following rules and requirements:
22	(1) Approval Criteria. The City shall not enter into an In-Kind Agreement
23	unless the proposed in-kind improvements meet an identified community need as analyzed in
24	the Eastern Neighborhoods Community Improvements Program and where they substitute for
25	improvements that could be provided by the Eastern Neighborhoods Community Improvements

Public Benefits Fund (as described in Section 423.5). The City may reject in-kind improvements if they are not consistent with the priorities identified in the Eastern Neighborhoods Area Plans (Central Waterfront, East SoMa, Western SoMa, Mission, and Showplace Square/Potrero Hill), by the Interagency Plan Implementation Committee (see Section 36 of the Administrative Code), the Eastern Neighborhoods Citizens Advisory Committee, or other prioritization processes related to Eastern Neighborhoods Citizens community improvements programming. No physical improvement or provision of space otherwise required by the Planning Code or any other City Code shall be eligible for consideration as part of this In-Kind Improvements Agreement.

(f) Waiver or Reduction of Fees. Development projects may be eligible for a waiver or reduction of impact fees, pursuant toper Section 406 of this Article. Additionally, project sponsors with a development project located within an applicable San Francisco Redevelopment Project Area may reduce their required contribution to the Eastern Neighborhoods Public Benefits Fund by half of any total sum that they would otherwise be required to pay under this Section, if the sponsor

(1) has filed its first application, including an environmental evaluation application or any other Planning Department or Building Department application before the effective date of Section 423.1et seq. and

(2) provides the Zoning Administrator with written evidence, supported in writing by the San Francisco Redevelopment Agency, that demonstrates the annual tax increment which could be generated by the proposed project would support a minimum future bonding capacity equal to \$10,000,000 or greater office projects under 50,000 square feet, other non-residential projects, and residential projects in the Central SoMa Special Use District may reduce their required contribution to the Eastern Neighborhoods Community Improvements Fund as follows: for every gross

1	square foot of PDR space required by Planning Code Section 202.8, the project may waive payment for
2	four gross square feet of the Eastern Neighborhoods Infrastructure Impact Fee.
3	* * * *
4	SEC. 423.5. THE EASTERN NEIGHBORHOODS COMMUNITY IMPROVEMENTS
5	FUND.
6	* * *
7	(b) Use of Funds. The Fund shall be administered by the Board of Supervisors.
8	(1) All monies deposited in the Fund or credited against Fund obligations shall
9	be used to design, engineer, acquire, improve, and develop public open space and
10	recreational facilities; transit, streetscape and public realm improvements; and child care
11	facilities. Funds may be used for childcare facilities that are not publicly owned or publicly-
12	accessible.
13	(A) Funds collected from all zoning districts in the Eastern
14	Neighborhoods Program Area, excluding Designated Affordable Housing Zones shall be
15	allocated to accounts by improvement type according to Table 423.5.
16	(B) Funds collected in Designated Affordable Housing Zones (Mission
17	NCT and MUR, as defined in Section 401), shall be allocated to accounts by improvement type
18	as described in Table 423.5A.
19	* * * *
20	(c) Funds shall be allocated to accounts by improvement type as described below:
21	(1) Funds collected from all zoning districts in the Eastern Neighborhoods
22	Program Area, excluding Designated Affordable Housing Zones shall be allocated to accounts
23	by improvement type according to Table 423.5. Funds collected from MUR Zoning Districts
24	outside of the boundaries of either the East SoMa or Western SoMa Area Plans shall be
25	allocated to accounts by improvement type according to Table 423.5.

1	(2) Funds collected in Designated Affordable Housing Zones, (Mission NCT and
2	MUR Use Districts within the boundaries of either the East SoMa or Western SoMa Area Plans (as
3	defined in Section 401), shall be allocated to accounts by improvement type as described in
4	Table 423.5A. For funds allocated to affordable housing, MOH shall expend the funds as
5	follows:
6	(A) All funds collected from projects in the Mission NCT shall be
7	expended on housing programs and projects within the Mission Area Plan boundaries.
8	(B) All funds collected from projects in the MUR Use Districts within the
9	boundaries of either the East SoMa or Western SoMa Area Plans shall be expended on housing
10	programs and projects within the boundaries of 5th to 10th Streets/Howard to Harrison Streets.
11	* * * *
12	SEC. 425. ALTERNATIVE MEANS OF SATISFYING THE OPEN SPACE
13	REQUIREMENT IN THE SOUTH OF MARKET MIXED USE DISTRICTS.
14	(The effective date of these provisions shall be either April 6, 1990, the date that it originally
15	became effective, or the date a subsequent modification, if any, became effective.)
16	If it is the judgment of the Zoning Administrator that an open space satisfying the requirements
17	and standards of subsections (b) and (c) of Section 135.3 of this Code cannot be created because of
18	constraints of the development site, or because the project cannot provide safe, convenient access to the
19	public, or because the square footage of open space is not sufficient to provide a usable open space, the
20	Zoning Administrator may (i) authorize, as an eligible type of open space, a pedestrian mall or
21	walkway within a public right-of-way which is improved with paving, landscaping, and street furniture
22	appropriate for creating an attractive area for sitting and walking, or (ii) waive the requirement that
23	open space be provided upon payment to the Open Space Fund of a fee of \$.80 for each square foot of
24	open space otherwise required to be provided. These amounts shall be adjusted annually effective April

1st of each calendar year by the percentage of change in the Building Cost Index used by the San

Francisco Bureau of Building Inspection. This payment shall be paid in full to the City prior to the issuance of any temporary or other certificate of occupancy for the subject property. Said fee shall be used for the purpose of acquiring, designing, improving and/or maintaining park land, park facilities, and other open space resources, which is expected to be used solely or in substantial part by persons who live, work, shop or otherwise do business in the South of Market Base District, as that District is defined in Section 820 of this Code and identified on Sectional Map 3SU of the Zoning Map of the City and County of San Francisco. Said fee, and any interest accrued by such fee, shall be used for the purpose stated herein unless it is demonstrated that it is no longer needed.

# SEC. 426. ALTERNATIVE MEANS OF SATISFYING THE <u>NON-RESIDENTIAL</u> OPEN SPACE REQUIREMENT IN THE EASTERN NEIGHBORHOODS MIXED USE DISTRICTS.

(The effective date of these provisions shall be either December 19, 2008, the date that they originally became effective, or the date a subsequent modification, if any, became effective.)

In the Eastern Neighborhoods Mixed Use Districts, except for the CMUO District, the usable open space requirement of Section 135.3 may be satisfied through payment of a fee of \$76 for each square foot of usable open space not provided pursuant to that Variance. In the CMUO District, the usable open space requirement of Section 135.3 and the POPOS requirement of Section 138 may be satisfied through payment of a fee of \$890 for each square foot of required usable open space not provided. This These fees shall be adjusted in accordance with Section 423.3 of this Article. This These fees shall be paid into the Recreation and Open Space subset of the Eastern Neighborhoods Community Improvements Public Benefits Fund, as described in Section 423 of this Article. Said fee shall be used for the purpose of acquiring, designing, and improving park land, park facilities, and other open space resources, which is expected to be used solely or in substantial

1	part by persons who live, work, shop or otherwise do business in the Eastern Neighborhoods Mixed
2	Use districts.
3	SEC. 427. PAYMENT IN CASES OF VARIANCE OR EXCEPTION FOR REQUIRED
4	<u>RESIDENTIAL</u> OPEN SPACE.
5	(a) Eastern Neighborhoods Mixed Use Districts. In the Eastern Neighborhoods
6	Mixed Use Districts, except for the CMUO District, should a Variance from usable open space
7	requirements for residential uses be granted by the Zoning Administrator, any project that obtains a
8	<u>Variance pursuant to Section 305</u> , or an exception be granted for those projects subject pursuant to
9	the Section 329 process, to provide less usable open space than otherwise required by Section 135
10	shall pay a fee of \$327 shall be required for each square foot of usable open space not provided
11	pursuant to that Variance. In the CMUO District, any project that obtains a Variance pursuant to
12	Section 305, an exception pursuant to Section 329, or chooses the in-lieu option pursuant to Section
13	135(d)(5)(B)(ii) shall pay a fee of \$890 for each square foot of required useable open space not
14	provided. This These fees shall be adjusted in accordance with Section 423.3 of this Article.
15	This These fees shall be paid into the Recreation and Open Space subset of the Eastern
16	Neighborhoods Community Improvements Public Benefits Fund, as described in Section 423 of
17	this Article. Said fee shall be used for the purpose of acquiring, designing, and improving park land,
18	park facilities, and other open space resources, which is expected to be used solely or in substantial
19	part by persons who live, work, shop or otherwise do business in the Eastern Neighborhoods Mixed
20	Use Districts.
21	* * * *
22	SEC. 432. CENTRAL SOMA COMMUNITY SERVICES FACILITIES FEE AND FUND.
23	Sections 432.1 through 432.4 set forth the requirements and procedures for the Central SoMa
24	Community Services Facilities Fee and Fund.
25	SEC. 432.1. PURPOSE AND FINDINGS.

.1	(a) <b>Purpose.</b> New development in Central SoMa will increase the resident and employee
2	populations, generating new demand for use of community service facilities, such as cultural facilities,
3	health clinics, services for people with disabilities, and job training centers. New revenues to fund
4	investments in community services are necessary to maintain the existing level of service. This fee will
5	generate revenue that will be used to ensure an expansion in community service facilities in Central
6	SoMa as new development occurs.
7	(b) Findings. In adopting the Central SoMa Plan (Ordinance No. , on file with the
8	Clerk of the Board of Supervisors in File No. ), the Board of Supervisors reviewed the
9	Central SoMa Community Facilities Nexus Study, prepared by Economic & Planning Systems and
10	dated March 2016. The Board of Supervisors reaffirms the findings and conclusions of this study as
11	they relate to the impact of new development in Central SoMa on community services facilities, and
12	hereby readopts the findings contained in the Central SoMa Community Facilities Nexus Study.
13	SEC. 432.2. APPLICATION OF FEES.
14	(a) Applicable Projects. The Central SoMa Community Services Facilities Fee is applicable to
15	any development project in the Central SoMa Special Use District that:
16	(1) Is in any Central SoMa Tier, pursuant to Section 423; and
17	(2) Includes new construction or an addition of space in excess of 800 gross square feet.
18	(b) Fee Calculation. For applicable projects, the Fee is as follows:
19	(1) For Residential uses, \$1.30 per gross square foot of net additional gross square feet,
20	net replacement of gross square feet from PDR uses, or net change of use of gross square feet from
21	PDR uses.
22	(2) For Non-residential uses,
23	(A) \$1.75 per gross square foot of net additional gross square feet, net
24	replacement of gross square feet from PDR uses, or net change of use of gross square feet from PDR
25	uses.

1	(B) \$0.45 per gross square foot of net replacement of gross square feet from
2	Residential uses or net change of use of gross square feet from Residential uses.
3	(c) Option for In-Kind Provision of Community Improvements and Fee Credits. Project
4	sponsors may propose to directly provide community improvements to the City. In such a case, the City
5	may enter into an In-Kind Improvements Agreement with the sponsor and issue a fee waiver for the
6	Central SoMa Community Services Facilities Impact Fee from the Planning Commission, subject to the
7	following rules and requirements:
8	(1) Approval Criteria. The City shall not enter into an In-Kind Agreement unless the
9	proposed in-kind improvements meet an identified community need as analyzed in the Central SoMa
10	Community Improvements Program and substitute for improvements that could be provided by the
11	Central SoMa Community Services Facilities Public Benefits Fund (as described in Section 432.4).
12	The City may reject in-kind improvements if they are not consistent with the priorities identified in the
13	Central SoMa Plan, by the Interagency Plan Implementation Committee (see Section 36 of the
14	<u>Administrative Code</u> ), the Eastern Neighborhoods Citizens Advisory Committee, or other prioritization
15	processes related to Eastern Neighborhoods Citizens community improvements programming. No
16	physical improvement or provision of space otherwise required by the Planning Code or any other City
17	Code shall be eligible for consideration as part of this In-Kind Improvements Agreement.
18	(2) Valuation, Content, Approval Process, and Administrative Costs. The valuation,
19	content, approval process, and administrative costs shall be undertaken pursuant to the requirements of
20	Sections 423.3(d)(2) through 423.3(d)(5).
21	(d) Timing of Fee Payments. The Fee is due and payable to the Development Fee Collection
22	Unit at DBI at the time of and in no event later than issuance of the first construction document, with
23	an option for the project sponsor to defer payment to prior to issuance of the first certificate of
24	occupancy upon agreeing to pay a deferral surcharge that would be paid into the appropriate fund in
05	accordance with Section 1074 13 3 of the San Francisco Building Code

1	(e) Waiver or Reduction of Fees. Development projects may be eligible for a waiver or
2	reduction of impact fees, pursuant to Section 406.
3	SEC. 432.3. IMPOSITION OF CENTRAL SOMA COMMUNITY SERVICES FACILITIES
4	<u>FEE.</u>
5	(a) <b>Determination of Requirements.</b> The Department shall determine the applicability of
6	Section 432 et seq. to any development project requiring a first construction document and, if Section
7	432 et seq. is applicable, the Department shall determine the amount of the Central SoMa Community
8	Services Facilities Fees required and shall impose these requirements as a condition of approval for
9	issuance of the first construction document for the development project. The project sponsor shall
10	supply any information necessary to assist the Department in this determination.
11	(b) Department Notice to Development Fee Collection Unit at DBI. Prior to the issuance of a
12	building or site permit for a development project subject to the requirements of Section 432 et seq., the
13	Department shall notify the Development Fee Collection Unit at DBI of its final determination of the
14	amount of the Central SoMa Community Services Facilities Fees required, including any reductions
15	calculated for an In-Kind Improvements Agreement, in addition to the other information required by
16	Section 402(b) of this Article.
17	(c) Development Fee Collection Unit Notice to Department Prior to Issuance of the First
18	Certificate of Occupancy. The Development Fee Collection Unit at DBI shall provide notice in writing
19	or electronically to the Department prior to issuing the first certificate of occupancy for any
20	development project subject to Section 432 et seq. that has elected to fulfill all or part of its Central
21	SoMa Community Services Facilities Fee requirement with an In-Kind Improvements Agreement. If the
22	Department notifies the Unit at such time that the sponsor has not satisfied any of the terms of the In-
23	Kind Improvements Agreement, the Director of DBI shall deny any and all certificates of occupancy
24	until the project complies with the requirements of Section 432 et seq., either through conformance with
25	the In-Kind Improvements Agreement or payment of the remainder of the Central SoMa Community

1	Services Facilities Fee that would otherwise have been required, plus a deferral surcharge as set forth
2	in Section 107A.13.3.1 of the San Francisco Building Code.
3	(d) Process for Revisions of Determination of Requirements. In the event that the Department
4	or the Commission takes action affecting any development project subject to Section 432 et seq. and
5	such action is subsequently modified, superseded, vacated, or reversed by the Department or the
6	Commission, Board of Appeals, the Board of Supervisors, or by court action, the procedures of Section
7	402(c) of this Article shall be followed.
8	SEC. 432.4. THE CENTRAL SOMA COMMUNITY SERVICES FACILITIES FUND.
9	(a) There is hereby established a separate fund set aside for a special purpose entitled the
10	Central SoMa Community Services Facilities Fund ("Fund"). All monies collected by the Development
11	Fee Collection Unit at DBI pursuant to Section 432.3(b) shall be deposited in a special fund
12	maintained by the Controller. The receipts in the Fund are to be used solely to fund public
13	infrastructure subject to the conditions of this Section.
14	(b) Expenditures from the Fund shall be administered by the Mayor's Office of Housing and
15	Community Development, or its successor. The Mayor's Office of Housing and Community
16	Development or its successor shall have the authority to prescribe rules and regulations governing the
17	<u>Fund.</u>
18	(1) All monies deposited in the Fund shall be used to design, engineer, and develop
19	community services facilities, including cultural/arts facilities, social welfare facilities, and community
20	health facilities, in the Central SoMa Special Use District as established in the Central SoMa Plan and
21	the Central SoMa Plan Implementation Program Document and supported by the findings of the
22	Central SoMa Community Facilities Nexus Study.
23	(2) Funds may be used for administration and accounting of fund assets, for additional
24	studies as detailed in the Central SoMa Plan Implementation Program Document, and to defend the
25	Central SoMa Community Services Facilities Impact Fee against legal challenge, including the legal

1	costs and attorney's fees incurred in the defense. Administration of this fund includes time and
2	materials associated with reporting requirements, facilitating any necessary or required public
3	meetings aside from Planning Commission hearings, and maintenance of the fund. Monies from the
4	Fund may be used by the Planning Commission to commission economic analyses for the purpose of
5	revising the fee, and/or to complete an updated nexus study to demonstrate the relationship between
6	development and the need for public facilities and services if this is deemed necessary. Monies used for
7	the purposes consistent with this subsection (2) shall not exceed five percent of the total fees collected.
8	All interest earned on this account shall be credited to the Central SoMa Community Services Facilities
9	Fund.
10	(3) The Mayor's Office of Housing and Community Development shall report annually
11	to the Board of Supervisors on the current status of the fund, the amounts approved for disbursement,
12	and the number and types of housing units or households assisted.
13	(4) All funds are justified and supported by the Central SoMa Community Facilities
14	Nexus Study, adopted as part of the Central SoMa Plan (Ordinance No, on file with the
15	Clerk of the Board of Supervisors in File No
16	monitored according to the Eastern Neighborhoods Plan Monitoring Program required by the
17	Administrative Code Section 10E.
18	SEC. 433. CENTRAL SOMA INFRASTRUCTURE IMPACT FEE AND FUND.
19	Sections 433.1 through 433.4 set forth the requirements and procedures for the Central SoMa
20	Infrastructure Impact Fee and Fund.
21	SEC. 433.1. PURPOSE AND FINDINGS.
22	(a) Purpose. New development in the Central SoMa Plan Area will increase the resident and
23	employee populations, generating new demand for use of community-serving infrastructure such as
24	transit, complete streets, and recreation and open space. New revenues to fund investments in this
25	infrastructure are necessary to maintain the existing level of service. This fee will generate revenue that

1	will be used to ensure an expansion in community-serving infrastructure in Central SoMa as new
2	development occurs.
3	(b) Findings. The Board of Supervisors reviewed the San Francisco Citywide Nexus Analysis
4	prepared by AECOM dated March 2014 ("Nexus Analysis"), the San Francisco Infrastructure Level of
5	Service Analysis prepared by AECOM dated March 2014, and the Transportation Sustainability Fee
6	Nexus Study (TSF Nexus Study), dated May, 2015, on file with the Clerk of the Board in Files Nos.
7	150149 and 150790, and, pursuant to Section 401A, adopts the findings and conclusions of those
8	studies and the general and specific findings in that Section, specifically including the Recreation and
9	Open Space Findings, Pedestrian and Streetscape Findings, Bicycle Infrastructure Findings, and
10	Transit Findings, and incorporates those by reference herein to support the imposition of the fees under
11	this Section.
12	SEC. 433.2. APPLICATION OF FEES.
13	(a) Applicable Projects. The Central SoMa Infrastructure Impact Fee is applicable to any
14	development project in the Central SoMa Special Use District that:
15	(1) Is in any Central SoMa Tier, pursuant to Section 423; and
16	(2) Includes new construction or an addition of space in excess of 800 gross square feet
17	(b) Fee Calculation. For applicable projects, the Fee is as follows:
18	(1) For Residential uses in Central SoMa Fee Tier B, \$20.00 per gross square foot of
19	net additional gross square feet, net replacement of gross square feet from PDR uses, or net change of
20	use of gross square feet from PDR uses.
21	(2) For Non-residential uses in Central SoMa Fee Tiers A and B that are seeking an
22	Office Allocation of 50,000 gross square feet or more pursuant to the requirements of Planning Code
23	Section 321, \$21.50 per gross square foot of net additional gross square feet, net replacement of gross
24	square feet from PDR uses, or net change of use of gross square feet from PDR uses.

1	(3) For Non-residential uses in Central SoMa Fee Tiers A and B that are not seeking an
2	Office Allocation of 50,000 gross square feet or more pursuant to the requirements of Planning Code
3	Section 321:
4	(A) \$41.50 per gross square foot of net additional gross square feet, net
5	replacement of gross square feet from PDR uses, or net change of use of gross square feet from PDR
6	<u>uses;</u>
7	(B) \$21.50 per gross square foot of net replacement of gross square feet from
8	Residential uses or net change of use of gross square feet from Residential uses.
9	(4) For Non-residential uses in Central SoMa Fee Tier C that are not seeking an Office
10	Allocation of 50,000 gross square feet or more pursuant to the requirements of Planning Code Section
11	321, \$20.00 per gross square foot of net additional gross square feet, net replacement of gross square
12	feet from PDR uses, or net change of use of gross square feet from PDR uses.
13	(c) Option for In-Kind Provision of Community Improvements and Fee Credits. Project
14	sponsors may propose to directly provide community improvements to the City. In such a case, the City
15	may enter into an In-Kind Improvements Agreement with the sponsor and issue a fee waiver for the
16	Central SoMa Infrastructure Impact Fee from the Planning Commission, subject to the following rules
17	and requirements:
18	(1) Approval Criteria. The City shall not enter into an In-Kind Agreement unless the
19	proposed in-kind improvements meet an identified community need as analyzed in the Central SoMa
20	Community Improvements Program and substitute for improvements that could be provided by the
21	Central SoMa Infrastructure Public Benefits Fund (as described in Section 433.4). The City may reject
22	in-kind improvements if they are not consistent with the priorities identified in the Central SoMa Plan,
23	by the Interagency Plan Implementation Committee (see Section 36 of the Administrative Code), the
24	Eastern Neighborhoods Citizens Advisory Committee, or other prioritization processes related to
25	Eastern Neighborhoods Citizens community improvements programming. No physical improvement or

1	provision of space otherwise required by the Planning Code or any other City Code shall be eligible for
2	consideration as part of this In-Kind Improvements Agreement.
3	(2) Valuation, Content, Approval Process, and Administrative Costs. The valuation,
4	content, approval process, and administrative costs shall be undertaken pursuant to the requirements of
5	Sections 423.3(d)(2) through 423.3(d)(5).
6	(d) Timing of Fee Payments. The Fee is due and payable to the Development Fee Collection
7	Unit at DBI at the time of and in no event later than issuance of the first construction document, with
8	an option for the project sponsor to defer payment to prior to issuance of the first certificate of
9	occupancy upon agreeing to pay a deferral surcharge that would be paid into the appropriate fund in
10	accordance with Section 107A.13.3 of the San Francisco Building Code.
11	(e) Waiver or Reduction of Fees. Development projects may be eligible for a waiver or
12	reduction of impact fees, pursuant to Section 406.
13	SEC. 433.3. IMPOSITION OF CENTRAL SOMA INFRASTRUCTURE IMPACT FEE.
14	(a) <b>Determination of Requirements.</b> The Department shall determine the applicability of
15	Section 433.2 et seq. to any development project requiring a first construction document and, if Section
16	433.2 et seq. is applicable, the Department shall determine the amount of the Central SoMa
17	Infrastructure Impact Fees required and shall impose these requirements as a condition of approval for
18	issuance of the first construction document for the development project. The project sponsor shall
19	supply any information necessary to assist the Department in this determination.
20	(b) Department Notice to Development Fee Collection Unit at DBI. Prior to the issuance of a
21	building or site permit for a development project subject to the requirements of Sections 433 et seq., the
22	Department shall notify the Development Fee Collection Unit at DBI of its final determination of the
23	amount of the Central SoMa Infrastructure Impact Fees required, including any reductions calculated
24	for an In-Kind Improvements Agreement, in addition to the other information required by Section
25	402(b) of this Article.

1	(c) Development Fee Collection Unit Notice to Department Prior to Issuance of the First
2	Certificate of Occupancy. The Development Fee Collection Unit at DBI shall provide notice in writing
3	or electronically to the Department prior to issuing the first certificate of occupancy for any
4	development project subject to Section 433 et seq. that has elected to fulfill all or part of its Central
5	SoMa Infrastructure Impact Fee requirement with an In-Kind Improvements Agreement. If the
6	Department notifies the Unit at such time that the sponsor has not satisfied any of the terms of the In-
7	Kind Improvements Agreement, the Director of DBI shall deny any and all certificates of occupancy
8	until the project complies with the requirements of Section 433 et seq., either through conformance with
9	the In-Kind Improvements Agreement or payment of the remainder of the Central SoMa Infrastructure
10	Impact Fees that would otherwise have been required, plus a deferral surcharge as set forth in Section
11	107A.13.3.1 of the San Francisco Building Code.
12	(d) Process for Revisions of Determination of Requirements. In the event that the Department
13	or the Commission takes action affecting any development project subject to Section 433 et seq. and
14	such action is subsequently modified, superseded, vacated, or reversed by the Department or the
15	Commission, Board of Appeals, the Board of Supervisors, or by court action, the procedures of Section
16	402(c) of this Article shall be followed.
17	SEC. 433.4. THE CENTRAL SOMA INFRASTRUCTURE IMPACT FUND.
18	(a) There is hereby established a separate fund set aside for a special purpose entitled the
19	Central SoMa Infrastructure Impact Fund ("Fund"). All monies collected by the Development Fee
20	Collection Unit at DBI pursuant to Section 433.3(b) shall be deposited in a special fund maintained by
21	the Controller. The receipts in the Fund to be used solely to fund Public Benefits subject to the
22	conditions of this Section.
23	(b) Expenditures from the Fund shall be recommended by the Interagency Plan Implementation
24	Committee for allocation and administration by the Board of Supervisors.
25	

1	(1) All monies deposited in the Fund shall be used to design, engineer, and develop
2	community public transit as established in the Central SoMa Plan and the Central SoMa Plan
3	Implementation Program Document.
4	(2) Funds may be used for administration and accounting of fund assets, for additional
5	studies as detailed in the Central SoMa Plan Implementation Program Document, and to defend the
6	Central SoMa Infrastructure Impact Fee against legal challenge, including the legal costs and
7	attorney's fees incurred in the defense. Administration of this fund includes time and materials
8	associated with reporting requirements, facilitating any necessary or required public meetings aside
9	from Planning Commission hearings, and maintenance of the fund. Monies from the Fund may be used
10	by the Planning Commission to commission economic analyses for the purpose of revising the fee,
11	and/or to complete an updated nexus study to demonstrate the relationship between development and
12	the need for public facilities and services if this is deemed necessary. Monies used for the purposes
13	consistent with this subsection (2) shall not exceed five percent of the total fees collected. All interest
14	earned on this account shall be credited to the Central SoMa Infrastructure Impact Fund.
15	(3) All funds are justified and supported by the San Francisco Citywide Nexus Analysis
16	prepared by AECOM dated March 2014 ("Nexus Analysis"), and the Transportation Sustainability Fee
17	Nexus Study (TSF Nexus Study), dated May, 2015, on file with the Clerk of the Board in Files Nos.
18	150149 and 150790. Implementation of the Fee and Fund are monitored according to the Eastern
19	Neighborhoods Plan Monitoring Program required by Section 10E of the Administrative Code.
20	SEC. 429. ARTWORKS, OPTIONS TO MEET PUBLIC ART FEE REQUIREMENT,
21	RECOGNITION OF ARCHITECT AND ARTISTS, AND REQUIREMENTS.
22	(The effective date of these requirements shall be either September 17, 1985, the date
23	that they originally became effective, or the date a subsequent modification, if any, became
24	effective.)
25	* * * *

1	SEC. 429.2. APPLICATION.
2	This section shall apply to:
3	(a) all projects that involve construction of a new building or addition of floor area in
4	excess of 25,000 square feet to an existing building in a C-3 District; and
5	(b) all non-residential projects that involve construction of a new building or addition of
6	floor area in excess of 25,000 square feet and that have submitted their first complete
7	Development Application on or after January 1, 2013 on the following parcels:
8	(1) all parcels in RH-DTR, TB-DTR, SB-DTR, SLI, SLR, SSO, C-M, UMU, WMUG,
9	WMUO and SALI Districts;
10	(2) properties that are zoned MUG, <u>CMUO, or MUR</u> and that are north
11	of Division/Duboce/13th Streets; and
12	(3) all parcels zoned C-2 except for those on Blocks 4991 (Executive Park) and
13	7295 (Stonestown Galleria Mall).
14	For the purposes of this Section, a "Development Application" shall mean any
15	application for a building permit, site permit, environmental review, Preliminary Project
16	Assessment (PPA), Conditional Use, or Variance.
17	* * * *
18	SEC. 603. EXEMPTED SIGNS.
19	Nothing in this Article 6 shall apply to any of the following signs:
20	* * * *
21	(c) Two General Advertising Signs each not exceeding 24 square feet in area on either
22	a transit shelter or associated advertising kiosk furnished by contract with the Municipal
23	Transportation Agency or predecessor agency for the Municipal Railway in RTO, RTO-M, RM-
24	2, RM-3, RM-4, RC, NC, C, M, PDR, Eastern Neighborhoods Mixed Use Districts, and South of
25	Market Mixed Use Districts, and in those P Districts where such Signs would not adversely

affect the character, harmony, or visual integrity of the district as determined by the Planning Commission; eight General Advertising Signs each not exceeding 24 square feet in area on transit shelters located on publicly owned property on a high level Municipal Railway boarding platform in an RH-1D District adjacent to a C-2 District, provided that such advertising signs solely face the C-2 District; up to three double-sided General Advertising Signs each not exceeding 24 square feet in area on or adjacent to transit shelters on publicly owned high level Municipal Railway boarding platforms along The Embarcadero south of the Ferry Building, up to six double-sided panels at 2nd and King Streets, and up to four double-sided panels at 4th and King Streets; up to two double-sided panels not exceeding 24 square feet in area on each low-level boarding platform at the following E-Line stops: Folsom Street and The Embarcadero, Brannan Street and The Embarcadero, 2nd and King Streets, and 4th and King Streets; and a total of 71 double-sided General Advertising Signs each not exceeding 24 square feet in area on or adjacent to transit shelters on 28 publicly owned high level Municipal Railway boarding platforms serving the Third Street Light Rail Line. Each advertising sign on a low-level or high-level boarding platform shall be designed and sited in such a manner as to minimize obstruction of public views from pedestrian walkways and/or public open space.

Notwithstanding the above, no Sign shall be placed on any transit shelter or associated advertising kiosk located on any sidewalk which shares a common boundary with any property under the jurisdiction of the Recreation and Park Commission, with the exception of Justin Herman Plaza; on any sidewalk on Zoo Road; on Skyline Boulevard between Sloat Boulevard and John Muir Drive; on John Muir Drive between Skyline Boulevard and Lake Merced Boulevard; or on Lake Merced Boulevard on the side of Harding Park Municipal Golf Course, or on any sidewalk on Sunset Boulevard between Lincoln Way and Lake Merced Boulevard; on any sidewalk on Legion of Honor Drive; or in the Civic Center Special Sign Districts as established in Section 608.3 of this Code.

1

2

3

4

5

6

7

8

9

10

11

12

13

14

15

16

17

18

19

20

21

22

23

24

The provisions of this subsection (c) shall be subject to the authority of the Port Commission under Sections 4.114 and B3.581 of the City Charter and under State law.

# SEC. 608.1. NEAR R DISTRICTS.

No general advertising sign, and no other sign exceeding 100 square feet in area, shall be located in an NC, C, M, PDR, <u>or</u> Eastern Neighborhoods Mixed Use District <u>or South of Market Mixed Use District</u> within 100 feet of any R District in such a manner as to be primarily viewed from residentially zoned property or from any street or alley within an R District; any sign of which the face is located parallel to a street property line and lies for its entire width opposite an NC, C, M, PDR, <u>or</u> MUR, <u>or South of Market SLR</u> District shall be deemed prima facie not to be primarily so viewed. No sign of any size within 100 feet of any R District shall project beyond the street property line or building setback line of any street or alley leading off the main commercial frontage into the R District.

#### SEC. 802.1. MIXED USE DISTRICTS.

The following districts are established for the purpose of implementing the Residence Element, the Commerce and Industry Element, the Downtown Plan, the Chinatown Plan, the Rincon Hill Plan, the South of Market Plan, the East SoMa Plan, the Mission Plan, the Showplace Square/Potrero Hill Plan, and the Central Waterfront Plan, the Western SoMa Area Plan, and the Central SoMa Plan, all of which are parts of the General Plan. Description and Purpose Statements outline the main functions of each Mixed Use District in this Article, supplementing the statements of purpose contained in Section 101 of this Code.

Description and purpose statements applicable to each district are set forth in Sections 810 through 843848 of this Code. The boundaries of the various Mixed Use Districts are shown on the Zoning Map referred to in Section 105 of this Code, subject to the provisions of that Section. The following Districts are hereby established as Mixed Use Districts.

Districts	Section Number
* * * *	
RSD - Residential/Service District	<del>§ 815</del>
SLR - Service/Light Industrial/Residential District	<del>§ 816</del>
SLI - Service/Light Industrial District	<del>§ 817</del>
SSO - Service/Secondary Office District	<del>§ 818</del>
CMUO - Central SoMa Mixed-Use Office District	<u>§ 848</u>

# SEC. 802.4. EASTERN NEIGHBORHOODS MIXED USE DISTRICTS.

Throughout the Planning Code, the term "Eastern Neighborhoods Mixed Use Districts"

Mixed Use-Office (MUO), Central SoMa Mixed-Use Office (CMUO), Western SoMa Mixed Use-

Office (WMUO), Mixed Use- Residential (MUR), South Park District (SPD), Service/Arts/Light

refers to the following districts: Residential Enclave District (RED), Residential Enclave- Mixed

District (RED-MX), Mixed Use-General (MUG), Western SoMa Mixed Use-General (WMUG),

SEC. 802.5. SOUTH OF MARKET MIXED USE DISTRICTS.

Industrial (SALI), and Urban Mixed Use (UMU).

\* \* \* \*

Throughout the Planning Code, the term "South of Market Mixed Use Districts" refers to the 1 2 following districts: Residential/Service District (RSD), Service/Light Industrial (SLI), Service/Light 3 Industrial/Residential (SLR), and Service/Secondary Office (SSO). \* \* \* \* 4 SEC. 803.3. USES PERMITTED IN EASTERN NEIGHBORHOODS MIXED USE 5 6 DISTRICTS AND SOUTH OF MARKET MIXED USE DISTRICTS. 7 (a) Use Categories. A use is the specified purpose for which a property or building is 8 used, occupied, maintained, or leased. Whether or not a use is permitted in a specific Eastern 9 Neighborhood Mixed Use District-and South of Market Mixed Use District is generally set forth, summarized or cross-referenced in Sections 813 through 818814 and 840 through 847848 of 10 11 this Code for each district class. 12 (b) Use Limitations. Uses in Eastern Neighborhood Mixed Use Districts and South of Market Mixed Use Districts are either permitted, conditional, accessory, temporary or are not 13 permitted. 14 15 (1) **Permitted Uses.** If there are two or more uses in a structure, any use not classified below under Section 803.3(b)(1)(C) of this Code as Accessory will be considered 16 17 separately as an independent permitted, Conditional, temporary or not permitted use. 18 (A) **Principal Uses.** Principal uses are permitted as of right in an 19 Eastern Neighborhood Mixed Use District-and South of Market Mixed Use District, when so 20 indicated in Sections 813 through 818814 and 840 through 847848 of this Code for the district. 21 Additional requirements and conditions may be placed on particular uses as provided 22 pursuant to Section 803.5 through 803.9 and other applicable provisions of this Code. 23 (B) Conditional Uses. Conditional uses are permitted in an Eastern 24 Neighborhood Mixed Use District and South of Market Mixed Use District, when authorized by

the Planning Commission; whether a use is conditional in a given district is generally indicated

1	in Sections 813 through $818814$ and 840 through $847848$ of this Code. Conditional Uses are
2	subject to the applicable provisions set forth in Sections 178, 179, 263.11, 303, 316, and 803.5
3	through 803.9 of this Code.
4	* * *
5	(C) Accessory Uses. Subject to the limitations set forth below and in
6	Sections 204.1 (Accessory Uses for Dwelling Units in R and NC Districts), 204.2 (Accessory
7	Uses for Uses Other Than Dwellings in R Districts), 204.4 (Dwelling Units Accessory to Other
8	Uses), and 204.5(Parking and Loading as Accessory Uses) of this Code, an accessory use is
9	a related minor use which is either necessary to the operation or enjoyment of a lawful
10	Principal Use or Conditional Use, or is appropriate, incidental and subordinate to any such
11	use, and shall be permitted as an Accessory Use in an Eastern Neighborhoods Mixed Use
12	District and South of Market Mixed Use District. In order to accommodate a Principal Use which
13	is carried out by one business in multiple locations within the same general area, such
14	Accessory Use need not be located in the same structure or lot as its Principal Use provided
15	that (1) the Accessory Use is located within 1,000 feet of the Principal Use; and (2) the
16	multiple locations existed on April 6, 1990. Accessory Uses to non-office uses (as defined in
17	Section 890.70) may occupy space which is non-contiguous or on a different Story as the
18	Principal Use so long as the Accessory Use is located in the same building as the Principal
19	Use and complies with all other restrictions applicable to such Accessory Uses. Any use
20	which does not qualify as an Accessory Use shall be classified as a Principal Use.
21	No use will be considered accessory to a Principal Use which involves or requires any
22	of the following:
23	(i) #The use of more than one-third of the total Occupied Floor
24	Area which is occupied by both the accessory use and principal use to which it is accessory,

1	combined, except in the case of accessory off-street parking or loading which shall be subject
2	to the provisions of Sections 151, 156 and 303 of this Code;
3	(ii) A hotel, motel, inn, hostel, adult entertainment, massage
4	establishment, large fast food restaurant, or movie theater use in a RED, RED-MX, SPD, RSD,
5	SLR, SLI, SSO, DTR, MUG, WMUG, MUR, MUO, CMUO, WMUO, SALI or UMU District;
6	(iii) Any take-out food use, except for a take-out food use which
7	occupies 100 square feet or less (including the area devoted to food preparation and service
8	and excluding storage and waiting areas) in a restaurant, bar, catering establishment, bakery,
9	retail grocery or specialty food store.
10	(iv) Any sign not conforming to the limitations of Section
11	607.2(f)(3).
12	(v) Medical Cannabis Dispensaries as defined in 890.133.
13	(vi) Any nighttime entertainment use, as defined in Section 102;
14	provided, however, that a Limited Live Performance Permit as set forth in Police Code Section
15	1060et seq. is allowed in any District except for an RED, RED-MX, RSD, SLR, MUR, or MUG
16	District.
17	(vii) Cannabis Retail that does not meet the limitations set forth in
18	204.3(a)(3).
19	(D) <b>Temporary Uses.</b> Temporary uses not otherwise permitted are
20	permitted in Eastern Neighborhoods Mixed Use Districts-and South of Market Mixed Use Districts
21	to the extent authorized by Sections 205 through 205.3 of this Code.
22	* * * *
23	SEC. 803.4. USES PROHIBITED IN SOUTH OF MARKET AND EASTERN
24	NEIGHBORHOODS MIXED USE DISTRICTS.

(a) Uses which are not specifically listed in this Article or Article 6 are not permitted in South
of Market Mixed Use Districts unless they qualify as a nonconforming use pursuant to Sections 180
through 186.1 of this Code or are determined by the Zoning Administrator to be permitted uses in
accordance with Section 307(a) of this Code. Uses not permitted in any South of Market District
include, but are not limited to, the following: Adult entertainment, bookstore or theater; amusement
game arcade or similar enterprise (except as permitted in the Service/Light Industrial District);
shooting gallery; general advertising signs, except in the South of Market General Advertising Special
Sign District; animal kennel, riding academy or livery stable; automobile, truck, van, recreational
vehicle/trailer or camper sales, lease or rental; auto tow of inoperable vehicles; auto wrecking
operation; drive-up facility; hotel (except as permitted as a conditional use as provided in Planning
Code Section 818, Service/Secondary Office District), motel, hostel, inn, or bed and breakfast
establishment; heavy industry subject to Section 226(e) through (w) of this Code; junkyard; landing
field for aircraft; massage establishment subject to Section 218.1 of this Code; except in the
Residential/Service Mixed Use District when provided in conjunction with full-service spa services;
mortuary; movie theater and sports stadium or arena.

(b)—No use, even though listed as a permitted use or otherwise allowed, shall be permitted in an South of Market District or Eastern Neighborhood Mixed Use District which that, by reason of its nature or manner of operation, creates conditions that are hazardous, noxious, or offensive through the emission of odor, fumes, smoke, cinders, dust, gas, vibration, glare, refuse, water-carried waste, or excessive noise.

SEC. 803.5. GOOD NEIGHBOR POLICIES GOVERNING USES IN MIXED USE DISTRICTS.

(a) **Eating and Drinking Uses in Mixed Use Districts.** Within Mixed Use Districts, the Operating Conditions of Section 202.2(a) shall apply to all Eating and Drinking Uses.

Neighborhoods Mixed Use Districts, South of Market Mixed Use Districts and Downtown Residential Districts. Within Eastern Neighborhoods Mixed Use Districts, South of Market Mixed Use Districts, South of Market Mixed Use Districts, and Downtown Residential Districts where nighttime entertainment activities, as defined by Section 102.17 of this Code, are permitted as a principal or conditional use shall not be allowed except on conditions which, in the judgment of the Zoning Administrator or City Planning Commission, as applicable, are reasonably calculated to insure that the quiet, safety and cleanliness of the premises and vicinity are maintained. Such conditions shall include, but not be limited to, the following:

(c) Good Neighbor Policies for Programs Serving Indigent Transient and Homeless Populations Within the Eastern Neighborhoods Mixed Use Districts and South of Market Mixed Use Districts. Within the Eastern Neighborhoods Mixed Use Districts and South of Market Mixed Use Districts where social services are allowed as a Conditional Use pursuant to Sections 813.21 through 843.21 (Social Services), some or all of the following conditions shall, when appropriate for specific cases, be placed upon any applicable City permits for the proposed establishment:

#### SEC. 803.8. HOUSING IN MIXED USE DISTRICTS.

(a) Low-Income Affordable Housing Within the Service/Light Industrial District. Dwelling units and SRO units may be authorized in the SLI District as a conditional use pursuant to Sections 303, 316, 817.14, and 817.16 of this Code provided that such dwellings units shall be rented, leased or sold at rates or prices affordable to a household whose income is no greater than 80 percent of the median income for households in San Francisco ("lower income household"), as determined by Title 25 of the California Code of Regulations Section 6932 and implemented by the Mayor's Office of Housing.

1	(1) "Affordable to a household" shall mean a purchase price that a lower income
2	household can afford to pay based on an annual payment for all housing costs of 33 percent of the
3	combined household annual net income, a 10-percent down payment, and available financing, or a rent
4	that a household can afford to pay, based on an annual payment for all housing costs of 30 percent of
5	the combined annual net income.
6	(2) The size of the dwelling unit shall determine the size of the household in order to
7	calculate purchase price or rent affordable to a household, as follows:
8	(A) For a one-bedroom unit, a household of two persons;
9	(B) For a two-bedroom unit, a household of three persons;
10	(C) For a three-bedroom unit, a household of four persons;
11	(D) For a four-bedroom unit, a household of five persons.
12	(3) No conditional use permit will be approved pursuant to this Subsection 803.8(b)
13	unless the applicant and City have agreed upon enforcement mechanisms for the provisions of this
14	Subsection which are acceptable to the City Attorney. Such enforcement mechanisms may include, but
15	not be limited to, a right of first refusal in favor of the City, or a promissory note and deed of trust.
16	(4) The owner(s) of dwelling units authorized pursuant to this Subsection shall submit
17	an annual enforcement report to the City, along with a fee whose amount shall be determined
18	periodically by the Planning Commission to pay for the cost of enforcement of this Subsection. The fee
19	shall not exceed the amount of such costs. The annual report shall provide information regarding rents,
20	mortgage payments, sales price and other housing costs, annual household income, size of household in
21	each dwelling unit, and any other information the City may require to fulfill the intent of this
22	Subsection.
23	(b) Housing Requirement in the Residential/Service District.
24	(1) Amount Required. Nonresidential uses subject to Sections 815.26, 815.28, 815.30,
25	815.31 through 815.47, and 815.59 through 815.65, of this Code shall be permitted in new construction

in the Residential/Service District only if the ratio between the amount of occupied floor area for residential use to the amount of occupied floor area of the above-referenced nonresidential use is three to one or greater.

# (2) Means of Satisfying the Housing Requirement.

(A)—The residential space required pursuant to this Subsection may be satisfied by payment of a one-time in-lieu fee equal to \$30 per square foot of residential space required by this Subsection and not provided on-site payable to the City's Affordable Housing Fund administered by the Mayor's Office of Housing; or

(B) The residential space requirement may be satisfied by providing the required residential space elsewhere within the South of Market Mixed Use District where housing is permitted or conditional and is approved as a conditional use.

(e) Housing Requirement in the Mixed Use—Residential (MUR) District. In new construction in the MUR District, three square feet of gross floor area for residential use is required for every one gross square foot of permitted nonresidential use, subject to Section 841 of this Code.

# SEC. 803.9. COMMERCIAL USES IN MIXED USE DISTRICTS.

(a) Preservation of Historic Buildings Within the South of Market Mixed Use Districts. Within the South of Market Mixed Use Districts, any use which is permitted as a principal or conditional use within the SSO District, excluding nighttime entertainment use, may be permitted as a conditional use in (a) a landmark building located outside a designated historic district, (b) a contributory building which is proposed for conversion to office use of an aggregate gross square footage of 25,000 or more per building and which is located outside the SSO District yet within a designated historic district, or (c) a building designated as significant or contributory pursuant to Article 11 of this Code and located within the Extended Preservation District. For all such buildings the following conditions shall apply: (1) the provisions of Sections 316 through 318 of this Code must be met; (2) in addition to the conditional use criteria set out in Sections 303(c)(6) and 316 through 316.8, it must be determined that

1	allowing the use will enhance the feasibility of preserving the landmark, significant or contributory
2	building; and (3) the landmark, significant or contributory building will be made to conform with the
3	San Francisco Building Code standards for seismic loads and forces which are in effect at the time of
4	the application for conversion of use.
5	A contributory building which is in a designated historic district outside the SSO District may
6	be converted to any use which is a principal use within the SSO District provided that: (1) such use
7	does not exceed an aggregate square footage of 25,000 per building; and (2) prior to the issuance of
8	any necessary permits the Zoning Administrator (a) determines that allowing the use will enhance the
9	feasibility of preserving the contributory building; and (b) the contributory building will be made to
10	conform with the San Francisco Building Code standards for seismic loads and forces which are in
11	effect at the time of the application for conversion of use. Housing Requirement in the Mixed Use-
12	Residential (MUR) District. In new construction in the MUR District, three square feet of Gross Floor
13	Area for Residential Use is required for every one gross square foot of permitted Non-Residential Use,
14	subject to Section 841.
15	(b) Preservation of Historic Buildings within Certain Eastern Neighborhoods
16	Mixed Use Districts. The following controls are intended to support the economic viability of
17	buildings of historic importance within Eastern Neighborhoods.
18	(1) This subsection applies only to buildings in SPD, MUG, MUO, <u>CMUO,</u> or
19	MUR Districts that are designated landmark buildings or contributory buildings within a
20	designated historic district perpursuant to Article 10 of the Planning Code, or buildings listed on
21	or determined eligible for the California Register of Historical Resources by the State Office of
22	Historic Preservation.

(A) All uses are principally permitted, provided that:

(i) The project does not contain any nighttime entertainment use.

23

24

1	(ii) Prior to the issuance of any necessary permits, the Zoning
2	Administrator, with the advice of the Historic Preservation Commission, determines that
3	allowing the use will enhance the feasibility of preserving the building.
4	(iii) Residential uses meet the affordability requirements of the
5	Residential Inclusionary Affordable Housing Program set forth in Section 415 through 415.9.
6	(B) The Historic Preservation Commission shall review the proposed
7	project for compliance with the Secretary of the Interior's Standards, (36 C.F.R. § 67.7 (2001))
8	and any applicable provisions of the Planning Code.
9	* * * *
10	(d) Automated Bank Teller Machines Within South of Market Districts. All automated bank
11	teller machines (ATMs), whether freestanding structures or walk-up facilities associated with retail
12	banking operations, shall have adequate lighting, waste collection facilities and parking resources.
13	(c) Open Air Sales. Flea markets, farmers markets, crafts fairs and all other open air
14	sales of new or used merchandise except vehicles, within South of Market Mixed Use and
15	Eastern Neighborhoods Mixed Use Districts, where permitted, shall be subject to the following
16	requirements: (1) the sale of goods and the presence of booths or other accessory
17	appurtenances shall be limited to weekend and/or holiday daytime hours; (2) sufficient
18	numbers of publicly-accessible toilets and trash receptacles shall be provided on-site and
19	adequately maintained; and (3) the site and vicinity shall be maintained free of trash and
20	debris.
21	$(f\underline{e})$ Legal and Government Office Uses in the Vicinity of the Hall of Justice.
22	Within an approximately 300-foot radius of the 800 Bryant Street entrance to the Hall of
23	Justice, and Assessor's Block 3780, Lots 1 and 2, as shown on Sectional Map 8SU of the
24	Zoning Map, the offices of attorneys, bail and services, government agencies, union halls, and
25	other criminal justice activities and services directly related to the criminal justice functions of

1	the Hall of Justice shall be permitted as a principal use. There shall be a Notice of Special
2	Restriction placed on the property limiting office activities to uses permitted by this
3	<i>§</i> subsection.
4	(g) Work Space of Design Professionals. The work space of design professionals, as defined in
5	Section 890.28 of this Code, shall be permitted as a principal use within the SLR, RSD and SLI
6	Districts provided that, as a condition of issuance of any necessary permits, the owner(s) of the
7	building shall agree to comply with the following provisions:
8	(1) The occupied floor area devoted to this use per building is limited to the third story
9	or above;
10	(2) The gross floor area devoted to this use per building does not exceed 3,000 square
11	feet per design professional establishment;
12	(3) The space within the building subject to this provision has not been in residential
13	use within a legal dwelling unit at any time within a five-year period prior to application for conversion
14	under this Subsection; and
15	(4) The owner(s) of the building comply with the following enforcement and monitoring
16	procedures;
17	(i) The owner(s) of any building with work space devoted to design professional
18	use as authorized pursuant to this Subsection shall submit an annual enforcement report to the
19	Department of City Planning with a fee in an amount to be determined periodically by the City
20	Planning Commission to pay for the cost of enforcement of this Subsection. The fee shall not exceed the
21	amount of such costs. The report shall provide information regarding occupants of such space, the
22	amount of square footage of the space used by each design professional establishment, amount of
23	vacant space, compliance with all relevant City codes, and any other information the Zoning
24	Administrator may require to fulfill the intent of this Subsection;

1	(ii) The owner(s) of any building containing work space of design professionals			
2	authorized pursuant to this Subsection shall permit inspection of the premises by an authorized City			
3	official to determine compliance with the limitations of this Subsection. The City shall provide			
4	reasonable notice to owners prior to inspecting the premises;			
5	(iii) The owner(s) of any building containing work space of design professionals			
6	authorized pursuant to this Subsection shall record a Notice of Special Restriction, approved by the			
7	City Planning Department prior to recordation, on the property setting forth the limitations required by			
8	this Subsection. The Department of City Planning shall keep a record available for public review of all			
9	space for design professionals authorized by this Subsection.			
10	(hf) Vertical Controls for Office Uses.			
11	* * * *			
12	Table 803.9( <i>l</i> <u>f</u> )			
13	* * * *			
14	(ig) Retail Controls in the MUG, MUO, <u>CMUO</u> , and UMU Districts. In the MUG,			
15	MUO, <u>CMUO</u> , and UMU District, up to 25,000 gross square feet of retail use (as defined in			
16	Section 890.104 of this Code) is permitted per lot. Above 25,000 gross square feet, three			
17	gross square feet of other uses permitted in that District are required for every one gross			
18	square foot of retail. In the UMU District, gyms, as defined in Sec. 218(d), are exempt from			
19	this requirement. In the CMUO District, Tourist Hotels, as defined in Sec. 890.46, are exempt from			
20	this requirement.			
21	SEC. 809. GUIDE TO UNDERSTANDING THE MIXED USE DISTRICT ZONING			
22	CONTROLS.			
23	Mixed Use District controls are set forth in the Zoning Control Tables in Sections 810			
24	through 818, and in Sections 825, 827 through 843 or referenced in Section 899 of this Code.			
25				

1	(a) Ti	ne first column in the Zoning Control Table, titled "No." provides a category
2	number for e	each zoning control category.
3	(b) TI	he second column in the table, titled "Zoning Control Category," lists zoning
4	control categ	pories for the district in question.
5	(c) TI	ne third column, titled "§ References," contains numbers of other sections in the
6	Planning Co	de and other City Codes, in which additional relevant provisions are contained.
7	(d) In	the fourth column, the controls applicable to the various Mixed Use Districts are
8	indicated eitl	ner directly or by reference to other Code Sections which contain the controls.
9	The fo	ollowing symbols are used in this table:
10	Р-	Permitted as a principal use.
11	C -	Permitted as a conditional use, subject to the provisions set forth in this Code.
12	-	A blank space on the tables in Sections 810 through 812 indicates that the use
13		or feature is not permitted within the Chinatown Mixed Use Districts. Unless a
14		use or feature is permitted or required in the Chinatown Mixed Use Districts as
15		set forth in the Zoning Control Tables or in those sections referenced in Section
16		899 of this Code, such use or feature is prohibited, unless determined by the
17		Zoning Administrator to be a permitted use.
18	NP -	Not Permitted. Section 803.4 lists certain uses not permitted in any South of Market
19		District. NP in the Article 8 control column of Tables 813 through 818 also indicates
20		that the use or feature is not permitted in the applicable South of Market District.
21	# -	See specific provisions listed by section and zoning category number at the end
22		of the table.
23	1st -	1st story and below, where applicable.
24	2nd -	2nd story, where applicable.
25	3rd+ -	- 3rd story and above, where applicable.

1 \* \* \* \*

# SEC. 813. RED – RESIDENTIAL ENCLAVE DISTRICT.

Residential Enclave Districts (RED) encompass many of the clusters of low-scale, medium density, predominantly residential neighborhoods located along the narrow side streets of the South of Market area. Within these predominantly residential enclaves lie a number of vacant parcels, parking lots and other properties in open storage use. These properties are undeveloped or underdeveloped and are viewed as opportunity sites for new, moderate-income, in-fill housing.

Table 813						
RED - RESIDENTIAL ENCLAVE DISTRICT ZONING CONTROL TABLE						
No.	Zoning Category	§ References	Residential Enclave Controls			
* * * *	* * *					
USES						
* * * *						
Other Uses						
* * * *						
813.66	Open Air Sales	§§ 803.9( <i>e<u>d</u></i> ), 890.38	NP			
* * * *						

# SEC. 815. RSD—RESIDENTIAL/SERVICE MIXED USE DISTRICT.

The Residential/Service Mixed Use District (RSD) runs along Harrison St. between 4th St. and 5th St. The RSD serves as a housing opportunity area within the South of Market Mixed Use Districts. The district controls are intended to facilitate the development of high-density, mid-rise housing,

including residential hotels and live/work units, while also encouraging the expansion of retail, business service and commercial and cultural arts activities. Accessory Dwelling Units are permitted within the district pursuant to subsection 207(e)(4) of this Code.

Residential hotels are subject to flexible standards for parking, rear yard/open space and density. Continuous ground floor commercial frontage with pedestrian-oriented retail activities along major thoroughfares is encouraged.

General office, hotels, nighttime entertainment, adult entertainment, massage establishment, movie theaters and heavy industrial uses are not permitted, except that massages services are authorized as a conditional use in the Residential/Service Mixed Use District when provided in conjunction with full-service spa services.

Table 815							
RSD RESIDENTIAL/SERVICE MIXED USE DISTRICT ZONING CONTROL TABLE							
No.	Zoning Category	§ References	Residential/Service  Mixed Use District Controls				
<del>815.01</del>	<del>Height</del>		Map, generally ranges from 40 to 85 feet See Sectional Zoning Map 1				
<del>815.02</del>	Bulk	§ 270	See Sectional Zoning Map 1				
<del>815.03</del>	Residential Density Limit	<del>§§ 124(b),</del> 207.5, 208	1:200 for dwellings in projects below 40 ft., above 40 ft. density to be determined as part of Conditional Use process; 1 bedroom for each 70 sq. ft. of lot area for group housing				
815.04	Non-Residential Density Limit	§§ 102, 123,	Generally, 1.8 to 1 floor area ratio				

1			<del>124, 127</del>	subject to § 803.5(j)
2		Usable Open Space for Dwelling	<del>§ 135</del>	36 sq. ft. per unit if private, 48 sq. ft. if
3	<del>815.05</del>	Units and Group Housing		<del>common</del>
4		Usable Open Space for Live/Work	<del>§ 135.2</del>	
5		Units in Newly Constructed		<del>36 sq. ft. per unit</del>
6		Buildings or Additions		
7	815.07	Usable Open Space for Other Uses	§ 135.3	Varies by use
8		Outdoor Activity Area	\$ 890.71	P.
9		Walk-Up Facility, except	\$ 890.140	
10	815.10	Automated Bank Teller Machine	g 070.170	₽
11 12	015 11		\$ 902 5/3	D
	815.11	Automated Bank Teller Machine	<del>§ 803.5(d)</del>	P
13			<del>§ 317</del>	C for Removal of one or more
14	<del>815.12</del>	Residential Conversion or Merger		Residential Units or Unauthorized
15				Units.
16			<del>§ 317</del>	C for Removal of one or more
17	815.13	Residential Demolition		Residential Units or Unauthorized
18				<del>Units.</del>
19	Residential Use			
20 21	815.14	Dwelling Units	<i>§ 102.7</i>	P
22	<del>815.15</del>	Group Housing	§ 890.88(b)	$\epsilon$
23	815.16	SRO Units	§ 890.88(c)	P
24	815.16B	Homeless Shelters	<del>§§ 102,</del>	$\epsilon$
25		L	<u> </u>	<u></u>

		1	
		890.88(d)	
I <del>nstituti</del>	ions		
8 <i>15.17</i>	Hospital, Medical Centers	<del>§ 890.44</del>	NP
8 <i>15.18</i>	Residential Care	<del>§ 890.50(e)</del>	$\epsilon$
8 <i>15.19</i>	Educational Services	§ 890.50(c)	₽
815.20	Religious Facility	§ 890.50(d)	$\epsilon$
	Assembly and Social Service,	§ 890.50(a)	
815.21	except Open Recreation and  Horticulture		$\epsilon$
815.22	Child Care	<del>§ 102</del>	₽
815.23	Medical Cannabis Dispensary	§ 890.133	P #
Vehicle	Parking		
<del>815.25</del>	Automobile Parking Lot,  Community Residential	<del>§ 890.7</del>	P
<del>815.26</del>	Automobile Parking Garage, Community Residential	<del>§ 890.8</del>	C, pursuant to § 803.8(c)
815.27	Automobile Parking Lot, Community Commercial	<del>§ 890.9</del>	₽
815.28	Automobile Parking Garage, Community Commercial	§ 890.10	C, pursuant to § 803.8(c)
815.29	Automobile Parking Lot, Public	§ 890.11	P
		\$ 890.12	C, pursuant to § 803.8(c)

· · · · · · · · · · · · · · · · · · ·	Public	I	<u> </u>
Retail Se	ales and Services		
	All Retail Sales and Services which	<del>§§ 102,</del>	
	are not Office Uses or prohibited	<del>890.104</del>	
	by § 803.4, including Bars,		
<del>815.31</del>	Limited-Restaurants, Restaurants,		<i>P, pursuant to § 803.8(c)</i>
	Cannabis Retail, and Personal		
	Services		
		<del>§§ 249.35,</del>	
8 <i>15.33</i>	Fringe Financial Service	<del>890.113</del>	P #
815.34	<del>Tobacco Paraphernalia</del>	<del>§ 890.123</del>	$\epsilon$
······	Establishments		
		<del>§ 890.60</del>	
8 <i>15.34A</i>	Massage Establishment	Art. 29 Health	<del>C</del> #
		<del>Code</del>	
4ssembl <sub>.</sub>	y, Recreation, Arts and Entertainm	<del>ent</del>	
		§§ 102.17,	NP
815.37	Nighttime Entertainment	<del>181<i>(f</i>),</del>	
		803.5(b)	
	Meeting Hall, not falling within	<del>§ 221(c)</del>	C, pursuant to § 803.8(c)
<del>815.38</del>	Category 815.21		
<del>.</del>	Recreation Building, not falling	§ 221(e)	C, pursuant to § 803.8(c)
	1	Γ ' ′	1 -

815.40	Pool Hall, Card Club, not falling	<del>§§ 221(f),</del>	P, pursuant to § 803.8(c)
<del>813.40</del> 	within Category 815.21	<del>803.4</del>	
015 41	Theater, falling within § 221(d),	<del>§§ 221(d),</del>	<i>P, pursuant to § 803.8(c)</i>
<del>815.41</del>	except Movie Theater	<del>890.64</del>	
Home a	nd Business Service		
<del>815.42</del>	Trade Shop	<del>§ 890.124</del>	<i>P, pursuant to §</i> 803.8(c)
<del>815.43</del>	Catering Services	<del>§ 890.25</del>	<i>P, pursuant to §</i> 803.8(c)
015 45	Business Goods and Equipment	<del>§ 890.23</del>	<i>P, pursuant to § 803.8(c)</i>
<del>815.45</del> 	Repair Service		
<del>815.46</del>	Arts Activities, other than Theaters	<del>§ 102.2</del>	<i>P, pursuant to § 803.8(c)</i>
815.47	Business Services	<del>§ 890.111</del>	P, pursuant to § 803.8(c)
<del>Office</del>			
	Office Uses in Landmark Buildings	<del>§ 803.9(a)</del>	$\epsilon$
815.48	or Contributory Buildings in		
	TI: ( ) D: ( )		
	Historic Districts		
915 40	Work Space of Design	<del>§§ 803.9(g),</del>	<i>P, subject to § 803.9(g)</i>
815.49		<del>§§ 803.9(g),</del> 890.28	P, subject to § 803.9(g)
	Work Space of Design		P, subject to § 803.9(g)
<del>815.50</del>	Work Space of Design Professionals	<del>890.28</del>	
<del>815.50</del>	Work Space of Design Professionals All Other Office Uses	<del>890.28</del>	
<del>815.50</del>	Work Space of Design Professionals All Other Office Uses ork Units	890.28 § 890.70	

		<del>(g), 233</del>	
	Live/Work Units where all the	§§ 102.13, 233	
815.52	work activity is otherwise		otag
	<del>permitted as a Principal Use</del>		
	Live/Work Units where the work	<del>§ 233</del>	
815.53	activity is otherwise permitted as a		$\epsilon$
	Conditional Use		
	Live/Work Units in Landmark	§ 803.9(a)	
815.54	Buildings or Contributory		$\epsilon$
	Buildings in Historic Districts		
815.55	All other Live/Work Units		<del>NP</del>
Motor V	<del>'chicle Services</del>	-	
815.57	Vehicle Storage - Open Lot	§ 890.131	NP
	Vehicle Storage - Enclosed Lot or	§ 890.132	₽
815.58	Structure	:	
	Motor Vehicle Service Station,	<del>§§ 890.18,</del>	P, pursuant to § 803.8(c)
815.59	Automotive Wash	<del>890.20</del>	
815.60	Motor Vehiele Repair	§ 890.15	P, pursuant to § 803.8(c)
815.61	Motor Vehicle Tow Service	§ 890.19	C, § 803.8(c)
815.62	Non-Auto Vehiele Sales or Rental	§ 890.69	<i>P</i> , § 803.8(c)
8 <del>15.63</del>	Public Transportation Facilities	<del>§ 890.80</del>	C, pursuant to § 803.8(c)
Industr	<del>ial</del>		

815.64	Wholesale Sales	<del>§ 890.54(b)</del>	P, pursuant to § 803.8(c)
815.65	Light Manufacturing	§ 890.54(a)	P, pursuant to § 803.8(c)
815.66	<del>Storage</del>	§ 890.54(c)	₽
	All Other Wholesaling, Storage,	§ 225	P
0.15.67	Distribution and Open Air		
815.67	Handling of Materials and		
	Equipment		
Other Us	ses		
815.68	Animal Services	<del>§ 224</del>	N <del>P</del>
015 60	Open Air Sales	§§ 803.9(e),	, and the second
<del>815.69</del> 		<del>890.38</del>	P
8 <del>15.70</del>	Ambulance Service	§ 890.2	NP
815.71	O P	<del>§§ 209.5(a),</del>	₽
013.71	Open Recreation	<del>209.5(b)</del>	
<del>815.72</del>	Public Use, except Public	<del>§ 890.80</del>	$\epsilon$
013.72	Transportation Facility		
815.74A	Industrial Agriculture	<del>§ 102</del>	NP
815.74B	Neighborhood Agriculture	<del>§ 102</del>	P
815.74C	Large-Scale Urban Agriculture	<del>§ 102</del>	E
815.75	Mortuary Establishment	<del>§ 227(c)</del>	NP
015.76		§ 607.2(b) &	MD
8 <i>15.76</i>	<del>General Advertising Sign</del>	<del>(e)</del>	NP

Q	15.99	Wireless Telecommunications	<del>§ 102</del>	C; P if the facility is a Micro WTS
		Services Facility		<del>Facility</del>

		SPECIFIC PROVISIONS FOR RSD DISTRICTS
Article  Code  Section	Other Code Section	Zoning Controls
<del>§ 815</del> <del>§ 815.03</del>	<del>§ 207(c)(4)</del>	ACCESSORY DWELLING UNITS  Boundaries: Within the boundaries of the Residential/Service Mixed Use  District.  Controls: An "Accessory Dwelling Unit," as defined in Section 102 and meeting the requirements of Section 207(e)(4) is permitted to be constructed within an existing building in areas that allow residential use or within an existing and authorized auxiliary structure on the same lot.
<del>§ 815.23</del> § 890.133		Only those medical cannabis dispensaries that can demonstrate to the Planning Department they were in operation as of April 1, 2005 and have remained in continuous operation or that were not in continuous operation since April 1, 2005, but can demonstrate to the Planning Department that the reason for their lack of continuous operation was not closure due to an actual violation of federal, state or local law, may apply for a medical cannabis dispensary permit in an RSD District.
	§ 249.35 § 890.113	Fringe Financial Services are P subject to the restrictions set forth in Section 249.35, including, but not limited to, the proximity restrictions set forth in Subsection 249.35(c)(3).

1 2 3 4 5 6 7 8 9 10 11	§ 815.34A	<del>§ 890.60</del> Art. 29 Health Code	MASSAGE ESTABLISHMENT  Controls. Massage shall generally be subject to Conditional Use authorization. Only those businesses that can demonstrate to the satisfaction of the Planning Commission that massage services are provided in conjunction with full-service spa services are authorized to provide massage services.  Certain exceptions to the Conditional Use authorization for massage are described in Section 303(n). When considering an application for a conditional use permit pursuant to this subsection, the Planning Commission shall consider, in addition to the criteria listed in Section 303(e), the criteria described in Section 303(n) and 890.60(b).
---	-----------	---	--

# SEC. 816. SLR SERVICE/LIGHT INDUSTRIAL/RESIDENTIAL MIXED USE DISTRICT.

The Service/Light Industrial/Residential (SLR) Mixed Use District is designed to maintain and facilitate the growth and expansion of small-scale light industrial, home and business service, wholesale distribution, arts production and performance/exhibition activities, live/work use, general commercial and neighborhood-serving retail and personal service activities while protecting existing housing and encouraging the development of housing and live/work space at a scale and density compatible with the existing neighborhood.

Housing and live/work units are encouraged over ground floor commercial/service/light industrial activity. New residential or mixed use developments are encouraged to provide as much mixed income rental housing as possible. Existing group housing and dwelling units would be protected from demolition or conversion to nonresidential use by requiring conditional use review.

Accessory Dwelling Units are permitted within the district pursuant to subsection 207(c)(4) of this Code.

General office, hotels, nighttime entertainment, movie theaters, adult entertainment and heavy industrial uses are not permitted.

# Table 816 SLR - SERVICE/LIGHT INDUSTRIAL/RESIDENTIAL MIXED USED DISTRICT ZONING-CONTROL TABLE

		WING CONTROL I	TIVLE
No.	Zoning Category	§ References	Service/Light Industrial/ Residential Mixed Use District Controls
<del>816.01</del>	Height Limit Designation	See Zoning Map	As shown on Sectional Maps 1 and 7 of the Zoning Map; generally ranges from 40 to 65 feet
<del>816.02</del>	Bulk Limit Designation	See Zoning Map, §	As shown on Sectional Maps 1 and 7 of the Zoning Map
<del>816.03</del>	Residential Density Limit	<del>§§ 124, 207.5, 208</del>	1:200 for dwelling units #; 1 bedroom for each 70 sq. ft. of lot area for group housing
816.04	Non-Residential Density Limit	§§ 102, 123, 124, 127	Generally, 2.5 to 1 floor area ratio
<del>816.05</del>	Usable Open Space for  Dwelling Units and Group  Housing	<del>§ 135</del>	60 sq. ft. per unit if private, 80 sq. ft. if
816.06	Usable Open Space for Live/Work Units in Newly	<del>§ 135.2</del>	<del>36 sq. ft. per unit</del>

			<del></del>	<u> </u>
1		Constructed Buildings or		
2		Additions		
3		Usable Open Space for Other	<del>§ 135.3</del>	<del>Varies by use</del>
4	816.07	<del>Uses</del>		
5	816.09	Outdoor Activity Area	<del>890.71</del>	₽
6		Walk-up Facility, including	§§ 803.9(d),	P
			<del>890.140</del>	
8		<i>Machine</i>		
9 10		Residential Conversion or	<del>§ 317</del>	C for Removal of one or more Residential
11	816.12	<del>Merger</del>		Units or Unauthorized Units
12	816.13	Residential Demolition	<del>§ 317</del>	C for Removal of one or more Residential
13	<del>010.13</del>	Residential Demotition		Units or Unauthorized Units
14	Residenti	al Use		
5	<del>816.14</del>	Dwelling Units	<del>§ 102.7</del>	₽
	8 <del>16.15</del>	Group Housing	§ 890.88(b)	$\epsilon$
	816.16	SRO Units	§ 890.88(c)	₽
9	816.16B	Homeless Shelters	<del>§§ 102, 890.88(d)</del>	$\epsilon$
20	<i>Institutio</i>	<del>HS</del>		
21	<del>816.17</del>	Hospital, Medical Centers	<del>§ 890.44</del>	N <del>P</del>
	816.18	Residential Care	§ 890.50(e)	$\epsilon$
	816.19	Educational Services	§ 890.50(e)	₽
24 25	816.20	Religious Facility	§ 890.50(d)	₽
20 I			1	

1		Assembly and Social Service,	§ 890.50(a)	
2	816.21	except Open Recreation and		$\epsilon$
3		<i>Horticulture</i>		
4	8 <del>16.22</del>	<del>Child Care</del>	<del>§ 102</del>	p
5		Medical Cannabis	§ 890.133	
6	8 <del>16.23</del>	<del>Dispensary</del>		<i>P</i> #
7 8	Vehicle 1	<del>Parking</del>		
۵	<del>816.25</del>	Automobile Parking Lot, Community Residential	§ 890.7	P.
11 12	<del>816.26</del>	Automobile Parking Garage, Community Residential	§ 890.8	p
13 14	816.27	Automobile Parking Lot, Community Commercial	<del>§ 890.9</del>	p
15 16	816.28	Automobile Parking Garage, Community Commercial	<del>§ 890.10</del>	p
	816.29	Automobile Parking Lot, Public	<del>§ 890.11</del>	P.
19 20 21	816.30	Automobile Parking Garage, Public	<del>§ 890.12</del>	$\epsilon$
22	Retail Se	iles and Services		
23		All Retail Sales and Services	§§ 102, 890.104	
24	<del>816.31</del>	which are not Office Uses or		₽
25		prohibited by § 803.4,		

1			
	including Bars, Limited		
	Restaurants, Restaurants,		
	Cannabis Retail, and		·
	Personal Services		
8 <del>16.33</del>	Fringe Financial Service	§§ 249.35, 890.113	<i>P</i> #
816.34	Tobacco Paraphernalia Establishments	<del>§ 890.123</del>	C
<u> Assembl</u>	y, Recreation, Arts and Enterto	<del>ainment</del>	
816.36	Arts Activity, other than Theater	<del>§ 102.2</del>	₽
<del>816.37</del>	Nighttime Entertainment	<del>§§ 102.17, 181(f),</del> 803.5(b)	<del>NP</del>
<del>816.38</del>	Meeting Hall, not falling within Category 816.21	§ 221(c)	€ .
<del>816.39</del>	Recreation Building, not falling within Category 816.21	<del>§ 221(e)</del>	$\epsilon$
<del>816.40</del>	Pool Hall, Card Club, not falling within Category 816.21	<del>§§ 221(f), 803.4</del>	p
816.41	Theater, falling within §  221(d), except Movie Theater		₽

016.42	m I al	5 900 124	n
<del>816.42</del>	Trade Shop	<del>§ 890.124</del>	<i>P</i>
<del>816.43</del>	Catering Service	§ 890.25	<u>p</u>
	Business Goods and	§ 890.23	
816.45	Equipment Repair Service		<i>P</i>
816.47	Business Service	<del>§ 890.111</del>	₽
Office			
	Office Uses in Landmark	<del>§ 803.9(a)</del>	$\epsilon$
<del>816.48</del>	Buildings or Contributory		
	Buildings in Historic Districts		
	Work Space of Design	<del>§§ 803.9(g),</del>	P, subject to § 803.9(g)
<del>816.49</del>	Professionals	<del>890.28</del>	
816.50	All Other Office Uses	<del>§ 890.70</del>	NP.
Live/Wo	ork Units		
	Live/Work Units where the	<del>§§ 102.2, 102.13,</del>	
8 <del>16.51</del>	work activity is an Arts	209.9(f) and (g),	P
	Activity	233	
	Live/Work Units where all the	§§ 102.13, 233	
816.52	work activity is otherwise		p
	permitted as a Principal Use		
	Live/Work Units where the	<del>§ 233</del>	
816.53	work activity is otherwise		C
<del>010.33</del>	permitted as a Conditional		$\epsilon$
	I	I	

	Live/Work Units in Landmark	§ <del>803.9(a)</del>	
816.54	Buildings or Contributory	1	€ '
· · · · · · · · · · · · · · · · · · ·	Buildings in Historic Districts	5	
816.55	All Other Live/Work Units		NP
Motor V	ehicle Services		
8 <del>16.57</del>	Vehicle Storage - Open Lot	<del>§ 890.131</del>	NP
016.70	Vehicle Storage - Enclosed	<del>§ 890.132</del>	2
816.58	Lot or Structure		<i>P</i>
016.50	Motor Vehicle Service	§§ 890.18, 890.20	
816.59	Station, Automotive Wash		P.
8 <i>16.60</i>	Motor Vehiele Repair	<del>§ 890.15</del>	<del>p</del>
<del>816.61</del>	Automobile Tow Service	<del>§ 890.19</del>	$\epsilon$
016.60	Non-Auto Vehicle Sales or	§ 890.69	
8 <del>16.62</del>	Rental		P
017.73	Public Transportation	§ 890.80	n.
8 <del>16.63</del> 	Facilities		P
<del>Industri</del>	a <del>l</del>		
<del>816.64</del>	Wholesale Sales	§ 890.54(b)	p
816.65	Light Manufacturing	§ 890.54(a)	₽
<del>816.66</del>	Storage	§ 890.54(c)	p
01//7	All Other Wholesaling,	<del>§ 225</del>	ln.
<del>816.67</del>	Storage, Distribution and		p = p

	Open Air Handling of		
	Materials and Equipment		
Other Us	es	<u> </u>	
<del>816.68</del>	Animal Services	<del>§ 224</del>	NP
<del>816.69</del>	Open Air Sales	<del>§§ 803.9(c),</del> 890.38	.p.
<del>816.70</del>	Ambulance Service	<del>§ 890.2</del>	NP
816.71	Open Recreation	<del>§§ 209.5(a),</del> <del>209.5(b)</del>	₽
<del>816.72</del>	Public Use, except Public Transportation Facility	<del>§ 890.80</del>	$\epsilon$
816.74A	Industrial Agriculture	<del>§ 102</del>	<b>N</b> P
816.74B	Neighborhood Agriculture	<i>§ 102</i>	p.
816.74C	Large-Scale Urban Agriculture	<del>§ 102</del>	$\epsilon$
816.75	Mortuary Establishment	<del>§ 227(c)</del>	NP
<del>816.76</del>	General Advertising Sign	<del>§ 607.2(b) &amp; (e)</del>	P in South of Market General Advertising Special Sign District, Otherwise NP
<del>816.99</del>	Wireless Telecommunications Services Facility	§ 102	C; P if the facility is a Micro WTS Facility

SPECIFIC PROVISIONS FOR SLR DISTRICTS

Article Code Other Code Zoning Controls

23

24

1	Section	Section	
2			ACCESSORY DWELLING UNITS
3			<b>Boundaries:</b> Within the boundaries of the SLR Mixed Use District.
4	§ 816		Controls: An "Accessory Dwelling Unit," as defined in Section 102 and
5	§ 816.03	§ 207 (c)(4)	meeting the requirements of Section 207(c)(4) is permitted to be
6			constructed within an existing building in areas that allow residential use
7		,	or within an existing and authorized auxiliary structure on the same lot.
8			Only those medical cannabis dispensaries that can demonstrate to the
9			Planning Department they were in operation as of April 1, 2005 and have
10			remained in continuous operation or that were not in continuous
11	§ 816.23		operation since April 1, 2005, but can demonstrate to the Planning
12	<del>§ 890.133</del>		Department that the reason for their lack of continuous operation was not
13			closure due to an actual violation of federal, state or local law, may apply
14			for a medical cannabis dispensary permit in an SLR District.
15			Fringe Financial Services are P subject to the restrictions set forth in
16	<i>§ 816.33</i>	<del>§ 249.35</del>	Section 249.35, including, but not limited to, the proximity restrictions set
17		<del>§ 890.113</del>	forth in Subsection 249.35(c)(3).
18	<u> </u>	<u> </u>	

SEC. 817. SLI - SERVICE/LIGHT INDUSTRIAL DISTRICT.

22

23

24

25

19

The Service/Light Industrial (SLI) District is designed to protect and facilitate the expansion of existing general commercial, manufacturing, home and business service, live/work use, arts uses, light industrial activities and small design professional office firms. Existing group housing and dwelling units are protected from demolition or conversion to nonresidential use and development of group

housing and low-income affordable dwelling units are permitted as a conditional use. General office, 

hotels, movie theaters, nighttime entertainment and adult entertainment uses are not permitted.

Accessory Dwelling Units are permitted within the district pursuant to subsection 207(c)(4) of this 

Code.

	<i>Table 817</i>					
	SLI SERVICE/LIGHT INDUSTRIAL DISTRICT ZONING CONTROL TABLE					
No.	Zanina Catasami	0 D - C	Service/Light Industrial			
<del>/\0.</del>	Zoning Category	§ References	<del>District Controls</del>			
			As shown on Sectional			
			Maps 1 and 7 of the Zoning			
8 <del>17.01</del>	<i>Height</i>		Map; generally ranges from			
			30 to 65 feet; See Zoning			
-			Sectional Maps 1 and 7			
0.17.00	<del>Bulk</del>	<del>§ 270</del>	See Zoning Sectional Maps			
8 <del>17.02</del>			<del>1 and 7</del>			
		<del>§ 208</del>	1:200 for dwelling units #;			
0.17.03	Residential Density Limit		1-bedroom for each 70 sq.			
<del>817.03</del>			ft. of lot area for group			
			housing			
817.04		<del>§§ 102, 123,</del>	Generally, 2.5 to 1 floor			
	Non-Residential Density Limit	<del>124, 127</del>	<del>area ratio</del>			
	Usable Open Space for Dwelling Units and	§ 135				
<del>817.05</del>	Group Housing		<del>36 sq. ft. per unit</del>			

1	8 <del>17.06</del>	Usable Open Space for Live/Work Units in	<del>§ 135.2</del>	<del>36 sq. ft. per unit</del>
2		Newly Constructed Buildings or Additions		
3	8 <del>17.07</del>	Usable Open Space for Other Uses	<del>§ 135.3</del>	Varies by use
4	8 <del>17.09</del>	Outdoor Activity Area	<del>§ 890.71</del>	P
5		Walk-Up Facility, including Automated Bank	<del>§§ 803.9(d),</del>	
6 7	<del>817.10</del>	Teller Machine	<del>890.140</del>	<del>P</del>
8			<del>§ 317</del>	C for Removal of one or
9	8 <del>17.12</del>	Residential Conversion or Merger		more Residential Units or
10				Unauthorized Units.
11			<del>§ 317</del>	C for Removal of one or
12	8 <del>17.13</del>	Residential Demolition		more Residential Units or
13				Unauthorized Units.
14	Resident	tial Use		
15	0.157.1.4		<del>§§ 102.7,</del>	C, if low-income pursuant
16	<del>817.14</del>	Dwelling Units	<del>803.8(b)</del>	to § 803.8(b); otherwise NP
17	8 <del>17.15</del>	Group Housing	§ 890.88(b)	$\epsilon$
18	0.167.16	gno V. I.	<del>§§ 803.8(b),</del>	C, if low-income pursuant
19	817.16	SRO-Units	890.88(e)	to § 803.8(b); otherwise NP
20 21	0.17.167		<del>§§ 102,</del>	C
22	81/.10B	Homeless Shelters	890.88(d)	
23	Institutio	<del>9ns</del>		
24	<del>817.17</del>	Hospital, Medical Centers	§ 890.44	NP.
25	817.18	Residential Care	§ 890.50(e)	$\epsilon$

1	8 <del>17.19</del>	Educational Services	<del>§ 890.50(c)</del>	P				
2	8 <del>17.20</del>	Religious Facility	§ 890.50(d)	<del>P</del>				
3		Assembly and Social Service, except Open	§ 890.50(a)					
4	<del>817.21</del>	Recreation and Horticulture		<del>€</del>				
5	817.22	Child Care	<i>§ 102</i>	₽				
5 7	<del>817.23</del>	Medical Cannabis Dispensary	§ 890.133	<i>P</i> #				
}	Vehicle	Parking						
9		Automobile Parking Lot, Community	<del>§ 890.7</del>					
	<del>817.25</del>	Residential		<u>P</u>				
		Automobile Parking Garage, Community	§ 890.8					
	817.26	<del>Residential</del>		<del>P</del>				
	0.17.27	Automobile Parking Lot, Community	§ 890.9	7				
	817.27	Commercial		₽				
	817.28	Automobile Parking Garage, Community	<del>§ 890.10</del>					
	817.28	Commercial		₽				
	8 <del>17.29</del>	Automobile Parking Lot, Public	<i>§ 890.11</i>	P				
	8 <del>17.30</del>	Automobile Parking Garage, Public	<del>§ 890.12</del>	$\epsilon$				
	Retail S	Retail Sales and Services						
		All Retail Sales and Services which are not	§§ 102, 890.104					
	017 21	Office Uses or prohibited by § 803.4, including		n.				
	817.31	Bars, Limited-Restaurants, Cannabis Retail,		₽				
		Restaurants, and Personal Services	;					
5								

			T	
1			§ 890.110	P if gross floor area is up
2				to 4,000 sq. ft. C if gross
3				floor area is equal to or
4				exceeds 4,000 sq. ft. and
5				only then if the location is:
6				(a) within a height
7				district of 65 ft. or greater,
8				(b) on the ground story
9				or below, and
10				(c) was not used within
11				the 12 months prior to the
12	8 <del>17.32</del>	Financial Services		filing of any planning or
13				building application as
14				(1) a residential use as
15				defined in § 817.14 through
16				<del>§ 817.16,</del>
17				(2) a neighborhood-
18 .				serving retail use as defined
19				<del>in § 817.31, or</del>
20				(3) an industrial use as
21				defined in §§ 817.64,
22				<del>817.65;</del>
23				otherwise NP
24	817.33	Fringe Financial Service	<del>§§ 249.35,</del>	D #
25	<del>017.33</del>	r i inge r irianciai service	890.113	<del>P #</del>

<del>817.34</del>	Tobacco Paraphernalia Establishments	<del>§ 890.123</del>	$\epsilon$
Assemb	ly, Recreation, Arts and Entertainment		
817.37	Nighttime Entertainment	<del>§§ 102.17,</del> 8 <del>03.5(b)</del>	NP
817.38	Meeting Hall	<del>§ 221(c)</del>	$\epsilon$
8 <del>17.39</del>	Recreation Building	<del>§ 221(e)</del>	$\epsilon$
<del>817.40</del>	Pool Hall, Card Club, not falling within Category 817.21	<del>§§ 221(f),</del> 803.4	p
8 <del>17.41</del>	Theater, falling within § 221(d), except Movie Theater	<del>§§ 221(d),</del> 890.64	<del>P</del>
8 <del>17.42</del>	Amusement Game Areade	<del>§ 890.4</del>	₽
Home a	nd Business Service		
8 <del>17.42</del>	Trade Shop	<del>§ 890.124</del>	P
<del>817.43</del>	Catering Service	<del>§ 890.25</del>	P
8 <del>17.45</del>	Business Goods and Equipment Repair Service	§ 890.23	P
<del>817.46</del>	Arts Activities, other than Theaters	§ 102.2	₽
817.47	Business Services	<del>§ 890.111</del>	₽
Office			
817.48	Office Uses in Landmark Buildings or  Contributory Buildings in Historic Districts	<del>§ 803.9(a)</del>	$\epsilon$
<u>817.49</u>	Work Space of Design Professionals	§§ 803.9(g),	P, subject to § 803.9(g)

	<del></del>		1	I						
1	817.50	Office Uses Related to the Hall of Justice	§§ 803.9(f), 822	P in Special Use District,						
2	817.51	All Other Office Uses	<del>§ 890.70</del>	<del>pursuant to § 803.9(f)</del>						
3	Live/Wo	Live/Work Units								
4			§§ 102.2,							
5	817.51	Live/Work Units where the work activity is an	102.13, 209.9 <del>(f)</del>	<del>P</del>						
6		Arts Activity	and (g), 233							
<i>7</i> 8		Live/Work Units where all the work activity is	§§ 102.13, 233							
9	8 <del>17.52</del>	otherwise permitted as a Principal Use		<del>P</del>						
10		Live/Work Units where the work activity is	<del>§ 233</del>							
11	8 <del>17.53</del>	otherwise permitted as a Conditional Use		$\frac{C}{C}$						
12		Live/Work Units in Landmark Buildings or	§ 803.9(a)							
13	817.54	Contributory Buildings in Historic Districts		$\frac{C}{C}$						
14	817.55	All Other Live/Work Units		NP						
15	Automo	tive Services								
16	817.57	Vehicle Storage - Open Lot	§ 890.131	P						
17 18	<del>817.58</del>	Vehicle Storage - Enclosed Lot or Structure	§ 890.132	P						
19	-	Motor Vehicle Service Station, Automotive	<del>§§ 890.18,</del>							
20	817.59	   <del>Wash</del>	<del>890.20</del>	<del>P</del>						
21	817.60	Motor Vehicle Repair	§ 890.15	₽						
22	817.61	Motor Vehicle Tow Service	§ 890.19	$\epsilon$						
23	8 <del>17.62</del>	Non-Auto Vehicle Sale or Rental	§ 890.69	<u>P</u>						
24	817.63	Public Transportation Facilities	\$ 890.80	<u>P</u>						
25	017:03	a unic Transportation Facilities	β 370.00	μ						

8 <del>17.64</del>	<i>Wholesale Sales</i>	§ 890.54(b)	P
8 <del>17.65</del>	Light Manufacturing	§ 890.54(a)	₽
8 <del>17.66</del>	Storage	§ 890.54(c)	P
	All Other Wholesaling, Storage, Distribution	<del>§ 225</del>	
	and Open Air Handling of Materials and Equipment		<u>P</u>
Other Us			
8 <del>17.68</del>	Animal Services	<del>§ 224</del>	p
<del>817.69</del>	Open Air Sales	§§ 803.9(e), 890.38	<u>P</u>
817.70	Ambulance Service	§ 890.2	₽
817.71	Open Recreation	<del>§§ 209.5(a),</del> <del>209.5(b)</del>	P
8 <del>17.72</del>	Public Use, except Public Transportation Facility	§ 890.80	<u>P</u>
817.74A	Industrial Agriculture	§ 102	₽
817.74B	Neighborhood Agriculture	<del>§ 102</del>	<u>P</u>
817.74C	Large-Scale Urban Agriculture	<del>§ 102</del>	$\epsilon$
817.75	Mortuary Establishment	§ 227(e)	NP
8 <del>17.76</del>	General Advertising Sign	<del>§ 607.2</del>	<del>NP</del>
817.77	Internet Services Exchange	§ 209.6(c)	$\epsilon$

817.99	Wireless Telecommunications Services Facility	C; P if the facility is a
		Micro WTS Facility

3
4
5
6
7
8
9
10
11
12
13
14
15
16
17
18
19
20
21
22
23
24

1

SPECIFIC PROVISIONS FOR SLI DISTRICTS			
Article Code Section	Other Code Section	Zoning Controls	
<del>§ 817</del> <del>§ 817.03</del>	§ 207 (c)(4)		
<del>§ 817.23</del> <del>§ 890.133</del>		Only those medical cannabis dispensaries that can demonstrate to the Planning Department they were in operation as of April 1, 2005 and have remained in continuous operation or that were not in continuous operation since April 1, 2005, but can demonstrate to the Planning Department that the reason for their lack of continuous operation was not closure due to an actual violation of federal, state or local law, may apply for a medical cannabis dispensary permit in an SLI District.	
<del>§ 817.33</del>	<del>§249.35</del> <del>§ 817.32</del> § <del>890.113</del>	Fringe Financial Services are P subject to the controls set forth in Section 817.32 for Financial Services and the restrictions set forth in Section 249.35, including, but not limited to, the proximity restrictions set forth in Subsection 249.35(c)(3).	

#### SEC. 818. SSO - SERVICE/SECONDARY OFFICE DISTRICT.

The Service/Secondary Office District (SSO) is designed to accommodate small-scale light industrial, home and business services, arts activities, live/work units, and small-scale, professional office space and large floor plate "back office" space for sales and clerical work forces. Nighttime entertainment is permitted as a conditional use. Dwelling units and group housing are permitted as conditional uses. Demolition or conversion of existing group housing or dwelling units requires conditional use authorization. Accessory Dwelling Units are permitted within the district pursuant to subsection 207(c)(4) of this Code.

Office, general commercial, most retail, service and light industrial uses are principal permitted uses. Large hotel, movie theater, adult entertainment and heavy industrial uses are not permitted.

Small hotels of 75 rooms or less are permitted in this District only as a conditional use. Any such conditional use authorization requires a conditional use finding that disallows project proposals that displace existing Production, Distribution and Repair (PDR) uses.

Table 818

S.	SSO - SERVICE/SECONDARY OFFICE DISTRICT ZONING CONTROL TABLE						
<del>No.</del>	Zoning Category	§ References	Service/Secondary Office District  Controls				
		See Zoning Map	As shown on Sectional Maps 1 and 7				
18.01	Height Limit Designation		of the Zoning Map; generally ranging				

			Controls Controls
		See Zoning Map	As shown on Sectional Maps 1 and 7
818.0	Height Limit Designation		of the Zoning Map; generally ranging
			from 40 to 130 feet
010.0		See Zoning Map, §	As shown on Sectional Maps 1 and 7
818.0	12 Bulk Limit Designation	<del>270</del>	of the Zoning Map
		<del>§ 124(b), 207.5, 208</del>	1:200 for dwellings #;
818.0	<del>Residential Density</del>		   <del>L-bedroom for each 70 sq. ft. of lot</del>

			area for group housing
		§§ 102, 123, 124,	3.0 to 1 floor area ratio in 40 or 50
		<del>127</del>	foot height districts;
<del>818.04</del>	Non-Residential Density Limit		4.0 to 1 in 65 or 80 foot height
			districts, and
			4.5 to 1 in 130 foot height districts
	Usable Open Space for	<del>§§ 135</del>	
818.05	Dwelling Units and Group		<del>36 sq. ft. per unit</del>
	Housing		
	Usable Open Space for	<del>§ 135.2</del>	
010.06	Live/Work Units in Newly		
<del>818.06</del>	Constructed Buildings or		<del>36 sq. ft. per unit</del>
	Additions		
818.07	1		Varies by use
818.09		<del>§ 890.71</del>	<u>p</u>
		\$\$ 803.9(d), 890.140	
818.10			<u>P</u>
	Machine		
		<del>§ 317</del>	C for Removal of one or more
818.12			Residential Units or Unauthorized
	<del>Merger</del>		<del>Units.</del>
<del>818.13</del>	Residential Demolition	<del>§ 317</del>	C for Removal of one or more
	818.05 818.06 818.09 818.10	Usable Open Space for  B18.05 Dwelling Units and Group  Housing  Usable Open Space for  Live/Work Units in Newly  Constructed Buildings or  Additions  Usable Open Space for Other  Uses  818.07 Uses  818.09 Outdoor Activity Area  Walk-up Facility, including  Automated Bank Teller  Machine  Residential Conversion or  Merger	818.04 Non-Residential Density Limit  Usable Open Space for \$\frac{\\$\\$}{\\$}\$ 135  818.05 Dwelling Units and Group  Housing  Usable Open Space for \$\frac{\\$}{\\$}\$ 135.2  Live/Work Units in Newly  Constructed Buildings or  Additions  Usable Open Space for Other \$\frac{\\$}{\\$}\$ 135.3  Usable Open Space for Other  Walk up Facility, including \$\frac{\\$}{\\$}\$ 803.9(d), 890.140  818.10 Automated Bank Teller  Machine  Residential Conversion or  Merger

			Residential Units or Unauthorize
			Units.
Residen	tial-Use		
<del>818.14</del>	Dwelling Units	<del>§ 102.7</del>	$\epsilon$
818.15	Group Housing	<del>§ 890.88(b)</del>	$\epsilon$
<del>818.16</del>	SRO Units	<del>§ 890.88(c)</del>	P
818.16B	Homeless Shelters	<del>§§ 102, 890.88(d)</del>	$\epsilon$
<del>Instituti</del>	<del>ons</del>		
<del>818.17</del>	Hospital, Medical Centers	§ 890.44	₽
<del>818.18</del>	Residential Care	<del>§ 890.50(c)</del>	$\epsilon$
8 <del>18.19</del>	Educational Services	§ 890.50(c)	P
<del>818.20</del>	Religious Facility	<del>§ 890.50(d)</del>	P
	Assembly and Social Service,	§ 890.50(a)	
<del>818.21</del>	except Open Recreation and		$\epsilon$
	<i>Horticulture</i>		
<del>818.22</del>	Child Care	<del>§ 102</del>	₽
818.23	Medical Cannabis Dispensary	<del>§ 890.133</del>	<del>P #</del>
Vehicle :	Parking		
010 25	Automobile Parking Lot,	<del>§ 890.7</del>	n
818.25	Community Residential		P
<del>818.26</del>	Automobile Parking Garage,	<del>§ 890.8</del>	P
<del>018.∠0</del>	Community Residential		

1		Automobile Parking Lot,	<del>§ 890.9</del>		
2	818.27	Community Commercial		<u>P</u>	
3		Automobile Parking Garage,	§ 890.10		
4	818.28	Community Commercial		<u>P</u>	
5		Automobile Parking Lot,	§ 890.11		
6	818.29	Public		<u>p</u>	
7	-	Automobile Parking Garage,	<i>§ 890.12</i>		
	8 <del>18.30</del>	Public	Ρ	€	
9		tles and Services			
10	<del>Keiun 3</del> u	lies unu services			
11		All Retail Sales and Services	§§ 102, 890.104		
12		which are not Office Uses or			
13		<del>prohibited by § 803.4,</del>			
14	818.31	including Bars, Limited-		<u>P</u>	
15		Restaurants, Restaurants,			
16		Cannabis Retail, and Personal			
17		Services			
18	818.33	Fringe Financial Service	§§ 249.35, 890.113	<i>P</i> #	
19		<del>Tobacco Paraphernalia</del>	<del>§ 890.123</del>		
20	<del>818.34</del>	Establishments		<del>C</del>	
21	Assembly, Recreation, Arts and Entertainment				
22		<u> </u>			
23	818.37	Nighttime Entertainment	<del>§§ 102.17, 803.5(b)</del>	$\epsilon$	
24	818.38	Meeting Hall, not falling	<del>§ 221(c)</del>	<u>p</u>	
25	010.50	within Category 818.21			

0.10.20	Recreation Building, not	<del>§ 221(e)</del>	
<del>818.39</del>	falling within Category 818.21		<i>P</i>
0.10.40	Pool Hall, Card Club, not	<del>§§ 221(f), 803.4</del>	_
<del>818.40</del>	falling within Category 818.21		₽
	Theater, falling within §	<del>§§ 221(d), 890.64</del>	
818.41	221(d), except Movie Theater		<i>p</i>
Home a	nd Business Service		
<del>818.42</del>	Trade Shop	§ 890.124	p.
818.43	Catering Service	§ 890.25	₽
	Business Goods and	<del>§ 890.23</del>	
818.45	Equipment Repair Service		<u>P</u>
	Arts Activities, other than	<del>§ 102.2</del>	
<del>818.46</del>	Theaters		p
818.47	Business Services	<del>§ 890.111</del>	₽
Office			
0.1.0 .40	All Office Uses including Work	0.000.00	
818.48	Space of Design Professionals	<del>§ 890.70</del>	<i>P</i>
Live/W	ork Units		
	Live/Work Units where the	§§ 102.2. 102.13,	
<del>818.54</del>	work activity is an Arts Activity	, <del>209.9(f), (g), 233</del>	<i>P</i>
818.55	Live/Work Units where all the	§§ 102.13, 233	n
	work activity is otherwise		$\frac{P}{I}$

	<del>bile Services</del>	T	
<del>818.57</del>	Vehicle Storage - Open Lot	§ 890.131	Ŋ₽
818.58 	Vehicle Storage - Enclosed Lot or Structure	§ 890.132	₽
<del>818.59</del>	Motor Vehicle Service Station, Automotive Wash	<del>§§ 890.18, 890.20</del>	P
818.60	Motor Vehicle Repair	§ 890.15	P
<del>818.61</del>	Motor Vehicle Tow Service	<del>§ 890.19</del>	$\epsilon$
<del>818.62</del>	Non-Auto Vehicle Sale or Rental	<del>§ 890.69</del>	P
<del>818.63</del>	Public Transportation Facilities	<del>§ 890.80</del>	<u>P</u>
<del>Industrial</del>			
818.64	Wholesale Sales	§ 890.54(b)	₽
818.65	Light Manufacturing	<del>§ 890.54(a)</del>	P
<del>818.66</del>	<del>Storage</del>	§ 890.54(c)	₽
<del>818.67</del>	All Other Wholesaling,  Storage Distribution and Open  Air Handling of Materials and  Equipment	<del>§ 225</del>	₽.

			1
<del>818.68</del>	Animal Services	<del>§ 224</del>	P
818.69	Open Air Sales	<del>§§ 803.9(e), 890.38</del>	<del>p</del>
<del>818.70</del>	Ambulance Service	<del>§ 890.2</del>	<del>P</del>
818.71	Open Recreation	<del>§§ 209.5(a),</del> <del>209.5(b)</del>	P.
818.72	Public Use, except Public Transportation Facility	<del>§ 890.80</del>	P.
818.74A	Industrial Agriculture	<del>§ 102</del>	<u>p</u>
818.74B	Neighborhood Agriculture	<del>§ 102</del>	<del>P</del>
818.74C	Large-Scale-Urban Agriculture	<del>§ 102</del>	$\epsilon$
818.75	Mortuary Establishment	<del>§ 227(c)</del>	<u>NP</u>
<del>818.76</del>	General Advertising Sign	<del>§ 607.2(b) &amp; (e)</del>	NP
818.77	Internet Services Exchange	<del>§ 209.6(e)</del>	$\epsilon$
818.78	Hotel, Tourist if 75 rooms or less	<del>§ 890.46</del>	C
818.99	Wireless Telecommunications Services Facility	<del>§ 102</del>	C; P if the facility is a Micro WTS Facility

SPECIFIC PROVISIONS FOR SSO DISTRICTS					
Article Code					
Section	<del>Section</del>	Zoning Controls			

1			ACCESSORY DWELLING UNITS
2			Boundaries: Within the boundaries of the SLI Mixed Use District.
3	<del>§ 818</del>	C 2077 ) / ()	Controls: An "Accessory Dwelling Unit," as defined in Section 102 and
4	§ 818.03	<del>§ 207(c)(4)</del>	meeting the requirements of Section 207(c)(4) is permitted to be
5		:	constructed within an existing building in areas that allow residential use
6			or within an existing and authorized auxiliary structure on the same lot.
7			Only those medical cannabis dispensaries that can demonstrate to the
8			   Planning Department they were in operation as of April 1, 2005 and have
9			remained in continuous operation or that were not in continuous
10	<del>§ 818.23</del>		operation since April 1, 2005, but can demonstrate to the Planning
11	<del>§ 890.133</del>	·	Department that the reason for their lack of continuous operation was not
12			elosure due to an actual violation of federal, state or local law, may apply
13			for a medical cannabis dispensary permit in an SSO District.
14			Fringe Financial Services are P subject to the restrictions set forth in
15	<i>\$ 818.33</i>	<del>§ 249.35</del>	Section 249.35, including, but not limited to, the proximity restrictions set
16	ř	<del>§ 890.113</del>	forth in Subsection 249.35 (c)(3).

\* \* \* \*

17

18

19

20

21

22

23

24

25

### SEC. 825. DTR - DOWNTOWN RESIDENTIAL DISTRICTS.

(a) **Description.** Downtown Residential (DTR) Districts are transit-oriented, high-density mixed-use residential neighborhoods in and around downtown. These areas are generally transitioning from a variety of commercial and industrial to residential uses. The intent of this district is to enable a mix of new day and nighttime activities, with an emphasis on encouraging new housing within walking distance or a short transit-ride of downtown,

supported by a mix of retail, and neighborhood services to meet the needs of residents and the larger downtown community.

High-density residential uses, including residential towers in select locations, are allowed and encouraged within the limits set by height and bulk controls. Given the district's proximity to downtown, a range of commercial uses is permitted on the lower stories, with active pedestrian-oriented retail, service, and entertainment uses on the ground floor. Along special streets, pedestrian-oriented uses are required on the first floor. Ground floor entries to individual dwelling units are encouraged on streets that will become primarily residential.

There is generally no pattern of mid-block open space or of rear yards. While lot coverage is limited for all levels with residential uses, traditional rear yard open spaces are not required except in the limited instances where there is an existing pattern of them. Specific height and bulk controls establish appropriate heights for both towers and mid-rise development, and ensure adequate spacing between towers and preserve light and air to streets and open spaces. Setbacks are required where necessary to buffer ground floor residential uses or to ensure sunlight access to streets and open spaces. To support the intensification of land uses in these districts, detailed traffic, streetscape and open space improvements will take place over time.

Downtown Residential Districts include all of the individual DTR districts governed this Code except the Transbay Downtown Residential District (TB-DTR), as set forth in Section 828, is governed by the Transbay Redevelopment Plan and its Development Controls and Design Guidelines.

22 \* \* \* \*

(c) **Use.** A use is the specified purpose for which a property or building is used, occupied, maintained, or leased. Uses in Downtown Residential Districts are either permitted, conditional, accessory, temporary or are not permitted. If there are two or more uses in a

structure, any use not classified in Section 825(c)(1)(C) below as accessory will be considered separately as an independent permitted, conditional, temporary or not permitted use.

## (1) Permitted Uses.

(A) **Principal Uses.** All uses are permitted as principal uses as of right in a Downtown Residential district unless otherwise indicated as a Conditional Use or Not Permitted in this Section 825 of this Code or any other Section governing an individual DTR District. Additional requirements and conditions may be placed on particular uses as provided pursuant to Section 803.5 and other applicable provisions of this Code.

(B) **Conditional Uses.** Conditional uses are permitted in a Downtown Residential District, when authorized by the Planning Commission; whether a use is conditional in a given district is indicated in the Section of this Code governing the individual DTR District. Conditional uses are subject to the applicable provisions set forth in Sections 178, 179, 263.11, 303, 316, and 803.5 of this Code.

14 \* \* \* \*

#### SEC. 840. MUG – MIXED USE-GENERAL DISTRICT.

The Mixed Use-General (MUG) District is largely comprised of the low-scale, production, distribution, and repair uses mixed with housing and small-scale retail. The MUG is designed to maintain and facilitate the growth and expansion of small-scale light industrial, wholesale distribution, arts production and performance/exhibition activities, general commercial and neighborhood-serving retail and personal service activities while protecting existing housing and encouraging the development of housing at a scale and density compatible with the existing neighborhood.

Housing is encouraged over ground floor commercial and production, distribution, and repair uses. New residential or mixed use developments are encouraged to provide as much mixed-income family housing as possible. Existing group housing and dwelling units would be

protected from demolition or conversion to nonresidential use by requiring conditional use review. Accessory Dwelling Units are permitted within the district pursuant to subsection 207(c)(4) of this Code.

Hotels, nighttime entertainment, movie theaters, adult entertainment and heavy industrial uses are not permitted. Office is restricted to the upper floors of multiple story buildings.

	Table 840					
	MUG – MIXED USE – GENERAL DISTRICT ZONING CONTROL TABLE					
No.	Zoning Category	§ References	Mixed Use – General District			
			Controls			
Building	Building and Siting Standards					
* * * *						
840.09	Residential to non-	§ 803.8(e)9(a)	None			
	residential ratio					
* * * *						
Retail Sa	Retail Sales and Services					
840.45	All Retail Sales and	§§ 121.6,	P up to 25,000 gross sq.ft. per lot			
	Services whichthat are	803.9( <i>ig</i> ),	above 25,000 gross sq. ft.			
	not listed below	890.104,	permitted only if the ratio of other			
		890.116	permitted uses to retail is at least			
			3:1.			
* * * *						
Office						
* * * *						
840.65A	Services, Professional;	§§ 890.108,	Subject to vertical control of Sec.			

1

2

3

4

5

1		Services Financial;	890.110,	803.9( <i>l</i> <sub>f</sub> ). P on the ground floor	
2		Services Medical	890.114	when primarily open to the	
3				general public on a client-oriented	
4				basis.	
5	840.66	All Other Office Uses	§§ 803.9( <i>hf</i> ),	Subject to vertical control of Sec.	
6			890.70, 890.118	803.9( <i>hf</i> )	
7	* * *				
8	Other Uses				
9	* * * *				
10	840.96	Open Air Sales	§§ 803.9( <i>e<u>d</u></i> ),	Р	
11			890.38		
12	* * * *				
13	804.98	Walk-up Facility,	§ <del>§ 803.9(b),</del>	Р	
14		including Automated	890.140		
15		Bank Teller Machine			
16	* * * *				

18

### SEC. 841. MUR – MIXED USE-RESIDENTIAL DISTRICT.

19 20

The Mixed Use-Residential District (MUR) serves as a buffer between the higher-density, predominantly commercial area of Yerba Buena Center to the east and the lower-scale, mixed use service/industrial and housing area west of Sixth Street.

2122

23

24

25

The MUR serves as a major housing opportunity area within the eastern portion of the South of Market. The district controls are <u>is</u> intended to facilitate the development of high-density, midrise housing, including family-sized housing and residential hotels. The district is also designed to encourage the expansion of retail, business service and commercial and cultural

\* \* \* \*

arts activities. Accessory Dwelling Units are permitted within the district pursuant to subsection 207(c)(4) of this Code.

Continuous ground floor commercial frontage with pedestrian-oriented retail activities along major thoroughfares is encouraged. Hotels, nighttime entertainment, adult entertainment and heavy industrial uses are not permitted. Office is limited by residential-to-non residential ratio in new construction.

•		7	
	ı		

1

2

3

4

5

8	Table 841					
9	MUR - MIXED USE-RESIDENTIAL DISTRICT ZONING CONTROL TABLE					
10	No.	Zoning Category	§ References	Mixed Use-Residential District		
11				Controls		
12	Building and Siting Standards					
13	841.01	Height Limit	See Zoning	As shown on Sectional Maps <u>8</u> 1 and 7 of		
14			Мар, §§ 260-	the Zoning Map Height sculpting		
15			261.1, 263.20	required on narrow streets, § 261.1		
16				Non-habitable vertical projections		
17				permitted, § 263.20		
18	841.02	Bulk Limit	See Zoning	As shown on Sectional Map <sub>5</sub> <u>8</u> 1 and 7 of		
19			Map. §§ 270,	the Zoning Map Horizontal mass		
20			270.1, 270.2	reduction required, § 270.1 Mid-block		
21				alleys required, § 270.2		
22	* * * *					
23	841.09	Residential to non-	§ 803.8(d)9(a)	3 sq.ft. of residential for every 1 sq.ft. of		
24		residential ratio		other permitted use.		
25	* * * *					

* * * *			·			
341.96	Open Air Sales	§ 803.9( <i>e<u>d</u></i> ),	Р			
		890.38				
* * * *						
341.98	Walk-up Facility,	§ <del>§</del> 890.140,	Р			
	including	<del>803.9(b),</del>				
	Automated Bank					
	Teller Machine					

SEC. 842. MUO – MIXED USE-OFFICE DISTRICT.

The Mixed Use-Office (MUO) runs predominantly along the 2nd Street corridor in the South of Market area. The MUO is designed to encourage office uses and housing, as well as small-scale light industrial and arts activities. Nighttime entertainment and small tourist hotels are permitted as a conditional use. Large tourist hotels are permitted as a conditional use in certain height districts. Dwelling units and group housing are permitted, while demolition or conversion of existing dwelling units or group housing requires conditional use authorization. Family-sized housing is encouraged. Accessory Dwelling Units are permitted within the district pursuant to subsection 207(c)(4) of this Code.

Office, general commercial, most retail, production, distribution, and repair uses are also principal permitted uses. Adult entertainment and heavy industrial uses are not permitted.

Table 842

MUO- MIXED USE-OFFICE DISTRICT ZONING CONTROL TABLE

1	No.	Zoning Category	§ References	Mixed Use Office District
2	***************************************			Controls
3	Building	and Siting Standards		
4	* * * *			
5	842.06	Parking and Loading	§ 155(r)	None. 4th Street between Bryant
6		Access: Prohibition		and Townsend Streets
7	* * * *			
8	842.09	Residential to non-	§ 803.8(e)9(a)	None
9		residential ratio		
10	* * * *			
11	Retail Sa	ales and Services		
12	842.45	All Retail Sales and	§§ 890.104,	Р
13		Services whichthat are not	890.116, 803.9( <i>ig</i> ),	
14		listed below	121.6	
15	* * * *			
16	Other Us	ses		
17	* * * *			
18	842.96	Open Air Sales	§§ 803.9(e <u>d</u> ),	P
19			890.38	
20	* * * *		-	•
21	842.98	Walk-up Facility, including	§ <del>§</del> -890.140,	Р
22		Automated Bank Teller	803.9(b)	
23		Machine		
24	* * * *		<u> </u>	1
25				

1 \* \* \* \*

#### SEC. 843. UMU – URBAN MIXED USE DISTRICT.

The Urban Mixed Use (UMU) District is intended to promote a vibrant mix of uses while maintaining the characteristics of this formerly industrially-zoned area. It is also intended to serve as a buffer between residential districts and PDR districts in the Eastern Neighborhoods. Within the UMU, allowed uses include production, distribution, and repair uses such as light manufacturing, home and business services, arts activities, warehouse, and wholesaling. Additional permitted uses include retail, educational facilities, and nighttime entertainment. Housing is also permitted, but is subject to higher affordability requirements. Family-sized dwelling units are encouraged. Within the UMU, office uses are restricted to the upper floors of multiple story buildings. In considering any new land use not contemplated in this District, the Zoning Administrator shall take into account the intent of this District as expressed in this Section and in the General Plan. Accessory Dwelling Units are permitted within the district pursuant to subsection 207(c)(4) of this Code.

Table 843					
UMU – URBAN MIXED USE DISTRICT ZONING CONTROL TABLE					
No. Zoning Category § Urban Mixed Use District Control					
References					
Building	and Siting Standards				
* * * *					
843.09	Residential to non-	§	None		
	residential ratio 803.8(e)9(a)				
* * *					
Retail Sa	Retail Sales and Services				

1	843.45	All Retail Sales and	§§ 890.104,	P up to 25,000 gross sq.ft. per lot; above			
2		Services which that are	890.116,	25,000 gross sq.ft. per lot permitted only			
3		not listed below	803.9( <i>ig</i> ),	if the ratio of other permitted uses to			
4			121.6	retail is at least 3:1. P up to 3,999 gross			
5				sq.ft. per use; C over 4,000 gross sq.ft.			
6				per use.			
7	* * * *		<b>.</b>				
8	843.51	Gyms	§§ 218(d),	P up to 3,999 gross sq. ft. per use; C			
9			803.9( <i>ig</i> )	over 4,000 gross sq. ft. per use. Not			
10				subject to 3:1 ratio, per Sec. 803.9(†g)			
11	* * * *						
12	Office						
13	* * * *						
14	843.65A	Services, Professional;	§§ 890.108,	Subject to vertical control of Sec.			
15		Services Financial;	890.110,	803.9(hf). P on the ground floor when			
16		Services Medical	890.114	primarily open to the general public on a			
17				client-oriented basis.			
18	843.66	All <i>Oo</i> ther Office Uses	§§	Subject to vertical control of Sec.			
19			803.9( <i>hf</i> ),	803.9( <i>hf</i> )			
20			890.70,				
21			890.118				
22	* * * *						
23	Other Us	es					
24	* * * *						
25	843.96	Open Air Sales	§§	Р			
				<del></del>			

		803.9( <i>e<u>d</u></i> ),	
		890.38	
* * * *			
843.98	Walk-up Facility,	§ <del>§</del> 890.140,	Р
	including Automated	<del>803.9(b),</del>	
	Bank Teller Machine		

8 \* \* \*

#### SEC. 844. WMUG – WSOMA MIXED USE-GENERAL DISTRICT.

The WSoMa Mixed Use-General (WMUG) District is largely comprised of the low-scale, production, distribution, and repair uses mixed with housing and small-scale retail. The WMUG is designed to maintain and facilitate the growth and expansion of small-scale light industrial, wholesale distribution, arts production and performance/exhibition activities, general commercial and neighborhood-serving retail and personal service activities while protecting existing housing and encouraging the development of housing at a scale and density compatible with the existing neighborhood.

Table 844						
WMUG – WSOMA MIXED USE-GENERAL DISTRICT ZONING CONTROL TABLE						
No.	Zoning Category	§ References	WSoMa Mixed Use-General District			
			Controls			
* * * *						
Other Us	ses					
844.96	Open Air Sales	§§ 803.9( <i>e<u>d</u></i> ),	P up to 10,000 gsf per lot.			
		890.38	NP above.			

844.98	Walk-up Facility,	§ <del>§ 803.9(b),</del>	P
	including Automated	890.140	
	Bank Teller Machine		

#### SEC. 845. WMUO – WSOMA MIXED USE-OFFICE DISTRICT.

The WSoMa Mixed Use-Office (WMUO) runs predominantly along the Townsend Street corridor between 4th Street and 7th Street and on 11th Street, from Harrison Street to the north side of Folsom Street. The WMUO is designed to encourage office uses along with small-scale light industrial and arts activities. Nighttime entertainment is permitted, although limited by buffers around RED and RED-MX districts.

	Table 845						
WI	WMUO – WSOMA MIXED USE-OFFICE DISTRICT ZONING CONTROL TABLE						
No. Zoning Category § References WSOMA Mixed Us							
			District Controls				
BUILDING AND SITING STANDARDS							
* * * *							
845.09	845.09 Residential to non- § 803.8(e)9(a) None						
	residential ratio						
* * * *							
Retail S	ales and Services						
845.45	All Retail Sales and	§§ 121.6,	P up 10 10,000 gsf per lot;				
	Services <i>whichthat</i> are not	803.9( <i>ig</i> ),	C up to 25,000 gsf;				

1		listed below	890.104	NP above			
2	* * *						
3	Other Uses						
4	* * * *						
5	845.96	Open Air Sales	§§ 803.9(e <u>d</u> ),	Р			
6			890.38				
7	* * * *						
8	845.98	Walk-up Facility, including	§ <del>§ 803.9(b),</del>	Р			
9		Automated Bank Teller	890.140				
10		Machine					
11	* * * *						

SEC. 846. SALI - SERVICE/ARTS/LIGHT INDUSTRIAL DISTRICT.

The Service/Arts/Light Industrial (SALI) District is largely comprised of low-scale buildings with production, distribution, and repair uses. The district is designed to protect and facilitate the expansion of existing general commercial, manufacturing, home and business service, and light industrial activities, with an emphasis on preserving and expanding arts activities. Nighttime Entertainment is permitted although limited by buffers around RED and RED-MX districts. Residential Uses, Offices, Hotels, and Adult Entertainment uses are not permitted. Accessory Dwelling Units are permitted within the district pursuant to subsection 207(c)(4) of this Code.

Table 846

SALI – SERVICE/ARTS/LIGHT INDUSTRIAL DISTRICT ZONING CONTROL TABLE

No. Zoning Category § References SALI District Controls

1	BUILDING AND SITING STANDARDS					
2	* * * *		-			
3	846.09	Residential to non-	§ 803.8(e)9(a)	None		
4		residential ratio				
5	* * * *					
6	Office					
7	* * * *					
8	846.65b	Office Uses Related to the	§§ 803.9( <u>fe</u> ),	P in Special Use District, pursuant		
9		Hall of Justice	822	to § 803.9( <u>fe</u> )		
10	* * * *		20.0			
11	Other Us	ses				
12	* * * *					
13	846.96	Open Air Sales	§§ 803.9(e <u>d</u> ),	P up to 10,000 gsf per lot;		
14			890.38	C up to 25,000 gsf;		
15				NP above		
16	* * * *					
17	846.98	Walk-up Facility, including	§ <del>§ 803.9(b),</del>	P		
18		Automated Bank Teller	890.140			
19		Machine				
20	* * * *					
21	*	* * *	and the season of the season o	,		

#### SEC. 847. RED-MX - RESIDENTIAL ENCLAVE-MIXED DISTRICT.

Residential Enclave-Mixed Districts (RED-MX) encompass some of the clusters of low-scale, medium density, predominantly residential neighborhoods located along the narrow side streets of the Western SoMa area. Many parcels in these residential enclaves are

22

23

24

underdeveloped and represent opportunities for new residential and low-intensity commercial 1 2 uses. \* \* \* \* 3 Table 847 4 5 RED-MX - RESIDENTIAL ENCLAVE-MIXED DISTRICT ZONING CONTROL TABLE 6 No. **Zoning Category** § References **Residential Enclave-Mixed** 7 Controls \* \* \* \* 8 9 Other Uses 10 847.66 Open Air Sales §§ 803.9(*ed*), P up to 1,250 gsf per lot; 11 890.38 C above: 12 NP above 1 FAR 13 14 \* \* \* \* 15 SEC. 848. CMUO – CENTRAL SOMA MIXED USE-OFFICE DISTRICT. 16 The Central SoMa Mixed Use-Office (CMUO) extends predominantly between 2nd Street and 17 6th Street in the South of Market area. The CMUO is designed to encourage a mix of residential and 18 non-residential uses, including office, retail, light industrial, arts activities, nighttime entertainment, 19 and tourist hotels. 20 Table 848. CMUO – CENTRAL SOMA MIXED USE-OFFICE DISTRICT ZONING CONTROL 21 **TABLE** 22 23 Central SoMa Mixed Use-Office District Controls 24 Zoning Category § References **Controls** 

**BUILDING STANDARDS** 

1	Massing and Setbacks		
2	Height and Bulk Limits.	§§ 102, 105,	Varies. See Height and Bulk Map Sheets
3		<u>106, 250—</u>	HT01 and HT07. Height sculpting
4		<u>252, 260,</u>	required and additional bulk limits
5		<u>261.1,</u>	pursuant to §270; Non-habitable vertical
6		<u>263.20,</u>	projections permitted pursuant to
7		<u>263.30, 270,</u>	§263.20; additional height permissible
8		270.1, 270.2,	pursuant to §263.30; horizontal mass
9		<u>271. See</u>	reduction required pursuant to §270.1;
10		also Height	and Mid-block alleys required pursuant
11		and Bulk	<u>to §270.2.</u>
12		<u>District</u>	
13		<u>Maps</u>	
14	5 Foot Height Bonus for Ground Floor	§ 263.20	<u>NP</u>
15	<u>Commercial</u>		
16	<u>Setbacks</u>	<u>§§ 132.4,</u>	Generally required. Along 4th Street
17		<u>134, 136,</u>	south of Bryant Street, required by a
18		<u>144, 145.1</u>	minimum depth of five feet, from sidewalk
19			grade up to a minimum height of 25 feet.
20	Street Frontage and Public Realm		
21	Streetscape and Pedestrian	§ 138.1	<u>Required</u>
22	<u>Improvements</u>		
23	Street Frontage Requirements	§ 145.1	<u>Required</u>
24		• • • • • • • • • • • • • • • • • • • •	

1	Street Frontage, Ground Floor	<u>§ 145.4</u>	2nd Street, on the west side, between
2	<u>Commercial</u>		Dow Place and Townsend Street; 3rd
3			Street, between Folsom Street and
4			Townsend Street; 4th Street, between
5			Folsom and Townsend Streets; Folsom
6	,		Street, between 4th and 6th Streets;
7	•		Brannan Street, between 3rd Street and
8			4th Street; Townsend Street, on the north
9			side, between 2nd Street and 4th Street.
10	<u>Vehicular Access Restrictions</u>	§ 155(r)	3rd Street between Folsom and
11			Townsend Streets; 4th Street between
12			Folsom and Townsend Streets; Folsom
13			Street from 4th Street to 5th Street;
14			Brannan Street from 2nd Street to 6th
15			Street; and Townsend Street from 2nd
16			Street to 6th Street.
17	Driveway Loading and Operations Plan	§ 155(u)	Required for projects of 100,000 sq. ft. or
18			more.
19	<u>Miscellaneous</u>		
20	Lot Size (Per Development)	§ 102, 303	<u>N/A</u> .
21	<u>Planned Unit Development</u>	<u>§ 304</u>	<u>NP</u>
22	Large Project Authorization	<u>§ 329</u>	Required for new construction greater
23			than 85 feet in height; additions to an
24			existing building with a height of 85 feet
25			or less resulting in a total building height

1			greater than 85 feet; or the net addition
2			or new construction of more than 50,000
3			gross square feet.
4	Awning and Canopy	<u>§ 136.1</u>	<u>P</u>
5	<u>Marquee</u>	§ 136.1	<u>NP</u>
6	<u>Signs</u>	§§ 262, 602-	As permitted by § 607.2.
7		<u>604,</u>	
8		<u>607, 607.2,</u>	
9		<u>608, 609</u>	
10	General Advertising Signs	<u>§§ 262,</u>	<u>NP</u>
11		<u>602.7 604,</u>	
12		608, 609,	
13		<u>610, 611</u>	
14	Design Guidelines	General	Subject to the Urban Design Guidelines
15		Plan	and Central SoMa Guide to Urban
16	·	Commerce	Design.
17		and Industry	
18		Element;	
19		Central	
20		SoMa Plan.	
21		DOMA I TAIL	

Zoning Category	§ References	<u>Controls</u>		
RESIDENTIAL STANDARDS & USES				
Development Standards				

		_	
1	Usable Open Space [Per Dwelling Unit	§§ 135, 136,	80 sq. ft. per unit; 54 sq. ft. per unit if
2	and Group Housing]	<u>427</u>	publicly accessible; buildings taller than
3			160 feet may also pay in-lieu fee.
4	Off-Street Parking	<u>§§ 151, 161,</u>	Car parking not required. Limits set forth
5		<u>166</u>	in §151.1. Bicycle Parking required
6			pursuant to §155.2. If car parking is
7			provided, car share spaces are required
8			when a project has 50 units or more
9			pursuant to §166.
10	Dwelling Unit Mix	<u>§ 207.6</u>	At least 40% of all dwelling units shall
11			contain two or more bedrooms, 30% of
12			all dwelling units shall contain three or
13			more bedrooms, or 35% of all dwelling
14			units shall contain two or more bedrooms
15			with at least 10% containing three or
16			more bedrooms.
17	<u>Use Characteristics</u>	T	
18	Single Room Occupancy	<u>§ 102</u>	<u>P</u>
19	Student Housing	<u>§ 102</u>	<u>P</u>
20	<u>Residential Uses</u>		
21	<u>Residential Uses</u>	<u>§ 102</u>	<u>P</u>
22			

Mayor Farrell; Supervisor Kim BOARD OF SUPERVISORS

23

24

1	Dwelling Units, Senior Housing, and	<u>§ 207</u>	No residential density limit by lot area.
2	Group Housing		Density restricted by physical envelope
3			controls of height, bulk, setbacks, open
4			space, exposure and other applicable
5			controls of this and other Codes, as well
6			as by applicable design guidelines,
7			applicable elements and area plans of the
8		,	General Plan, and design review by the
9			Planning Department.
10	Accessory Dwelling Units	<u>§§ 102,</u>	P within the existing building envelope. 1
11		207(c)(4)	ADU allowed in buildings with 4 or
12			fewer Dwelling units. No limit in
13			buildings with 5 or more Dwelling Units.
14			ADUs may not eliminate or reduce
15			ground-story retail or commercial
16			spaces.
17	<u>Homeless Shelters</u>	§§ 102, 208	Density limits regulated by the
18			Administrative Code, Chapter 20, Article
19		:	XIII.
20	Loss of Dwelling Units		,
21	Residential Conversion, Demolition, or	<u>§ 317</u>	<u>C</u>
22	<u>Merger</u>		·
23			-
24	Zoning Category	§ References	<u>Controls</u>

NON-RESIDENTIAL STANDAR	DS & USES	
<u>Development Standards</u>		
Floor Area Ratio	§§ 102, 123,	No FAR Limit.
	<u>124</u>	
<u>Use Size</u>	<u>§ 102</u>	Restrictions on some Retail Sales a
		Service Uses.(1)
Off-Street Parking,	§§ 145.1,	Car parking not required. Limits se
	<u>150, 151.1,</u>	in § 151.1. Bicycle parking require
	<u>153-156,</u>	pursuant to § 155.2. Car share space
	<u>166, 204.5</u>	required when a project has 25 or i
		parking spaces pursuant to § 166.
Off-Street Freight Loading	§§ 150.	<u>Pursuant to § 152.1.</u>
	<u> 152.1, 153 -</u>	
	<u>155, 161,</u>	
	204.5	
<u>Useable Open Space</u>	§§ 135.3,	Required; amount varies based on
	<u>426</u>	may pay in-lieu fee.
Commercial Use Characteristics		T
Drive-up Facility	<u>§ 102</u>	<u>NP</u>
<u>Formula Retail</u>	§§ 102, 303,	NP for Restaurants, Limited Restau
	<u>303.1</u>	and Bars. C for all other Formula
		<u>Uses.</u>
Hours of Operation	<u>§ 102</u>	No Restrictions
<u>Maritime Use</u>	<u>§ 102</u>	<u>NP</u>

	I		
Open Air Sales	<u>§ 102</u>	<u>P</u>	
Outdoor Activity Area	<u>§ 102</u>	<u>P</u>	
Walk-up Facility	<u>§ 102</u>	<u>P</u>	
Agricultural Use Category			
Agricultural Uses*	<u>§§ 102,</u>	<u>P</u>	
	202.2(c)		
Agriculture, Large Scale Urban	<u>§§ 102.</u>	<u>C</u>	
	202.2(c)		
Automotive Use Category			
Automotive Uses*	<u>§ 102</u>	<u>P</u>	
Parking Garage, Private	<u>§ 102</u>	<u>C</u>	
Parking Garage, Public	<u>§ 102</u>	<u>C</u>	
Parking Lot, Private	§§ 102, 142,	NP	
	<u>156</u>		
Parking Lot, Public	§§ 102, 142,	<u>NP</u>	
	<u>156</u>		
Service, Motor Vehicle Tow	<u>§ 102</u>	<u>C</u>	
Services, Ambulance	<u>§ 102</u>	<u>C</u>	
<u>Vehicle Storage Garage</u>	<u>§ 102</u>	<u>C</u>	
<u>Vehicle Storage Lot</u>	§ 102	<u>NP</u>	
Entertainment and Recreation Use Category			
Entertainment and Recreation Uses*	<u>§ 102</u>	<u>P</u>	
Entertainment, Nighttime	<u>§ 102</u>	<u>P(4)</u>	
Entertainment, Outdoor	<u>§ 102</u>	<u>NP</u>	

Open Recreation Area	<u>§ 102</u>	<u>NP</u>
Sports Stadium	<u>§ 102</u>	<u>NP</u>
Industrial Use Category		
Industrial Uses*	§§ 102.	<u>NP</u>
	202.2(d)	
Food Fiber and Beverage Processing 1	<u>§§ 102,</u>	<u>P</u>
	202.2(d)	
Manufacturing, Light	§§ 102.	<u>P</u>
	202.2(d)	
Institutional Use Category		
<u>Institutional Uses*</u>	<u>§ 102</u>	<u>P</u>
<u>Hospital</u>	<u>§ 102</u>	<u>C</u>
Medical Cannabis Dispensary	<u>§§ 102.</u>	<u>P</u>
	<u>202.2(e)</u>	
Sales and Service Use Category		
Retail Sales and Service Uses*	<u>§ 102</u>	<u>P(1)</u>
Adult Business	<u>§ 102</u>	<u>NP</u>
<u>Animal Hospital</u>	<u>§ 102</u>	<u>P</u>
<u>Bar</u>	<u>§§ 102,</u>	P(1)(3)
	202.2(a)	
<u>Hotel</u>	<u>§ 102</u>	<u>C(2)</u>
<u>Kennel</u>	<u>§ 102</u>	<u>P</u>
Massage Establishment	<u>§ 102</u>	<u>NP</u>
<u>Mortuary</u>	§ 102	<u>NP</u>

1	<u>Motel</u>	<u>§§ 102,</u>	<u>NP</u>
2		202.2(a)	
3	<u>Restaurant</u>	<u>§§ 102,</u>	<u>P(1)(3)</u>
4		<u>202.2(a)</u>	·
5	Restaurant, Limited	<u>§§ 102,</u>	<u>P(1)(3)</u>
6		202.2(a)	
7	Storage, Self	<u>§ 102</u>	<u>NP</u>
8	<u>Trade Shop</u>	<u>§ 102</u>	<u>P</u>
9	Non-Retail Sales and Service	<u>§ 102</u>	<u>P</u>
10	Utility and Infrastructure Use Category		
11	<u>Utility and Infrastructure*</u>	<u>§ 102</u>	<u>P</u>
12	Internet Service Exchange	<u>§ 102</u>	<u>C</u>
13	Power Plant	<u>§ 102</u>	<u>NP</u>
14	<u>Public Utilities Yard</u>	<u>§ 102</u>	<u>NP</u>
15	Wireless Telecommunications Services	<u>§ 102</u>	<u>C(5)</u>
16	<u>Facility</u>		
47	·		

\* Not Listed Below

18 (1) P up to 25,000 gross sq. ft. per lot; above 25,000 gross sq. ft. per lot permitted only if the ratio of
19 other permitted uses to retail is at least 3:1.

- 20 (2) Not subject to ratio requirements of (1) above, pursuant to § 803.9(g).
- 21 (3) Formula Retail NP.
- 22 (4) P in the area bounded by bounded by 4th Street, 6th Street, Bryant Street, and Townsend Street:
- 23 <u>C elsewhere.</u>
- 24 (5) C if a Macro WTS Facility; P if a Micro WTS Facility.

25

\* \* \* \*

#### SEC. 890.37. ENTERTAINMENT, OTHER.

In the Chinatown Mixed Use Districts, a retail use, other than adult entertainment, as defined in Section 890.36 of this Code, which provides live entertainment, including dramatic and musical performances, and/or provides amplified taped music for dancing on the premises, including but not limited to Places of Entertainment and Limited Live Performance Locales, as defined in Section 1060 of the Police Code. Other entertainment also includes a bowling alley, billiard parlor, shooting gallery, skating rink and other commercial recreational activity, but it excludes amusement game arcades, as defined in Section 890.4 of this Code and regulated in Section 1036 of the Police Code. *For South of Market Districts, see Section* 102.17.

#### SEC. 890.116. SERVICE, PERSONAL.

A retail use which provides grooming services to the individual, including salons, cosmetic services, tattoo parlors, and health spas, excluding *massage establishments subject to Section 218.1 of this Code located within South of Market Districts, or* instructional services not certified by the State Educational Agency, such as art, dance, exercise, martial arts, and music classes, *except that in the South of Market Districts, arts activities falling within Section 102.2 shall not be considered personal services.* 

#### SEC. 890.124. TRADE SHOP.

A retail service use which provides custom-crafted goods and/or services for sale directly to the consumer, reserving some storefront space for display and retail service; if conducted within an enclosed building having no openings other than fixed windows or exits required by law located within 50 feet of any R District. A trade shop includes, but is not limited to:

1 \* \* \* \*

(g) Within the South of Market Districts, arts activities falling within Section 102.2 shall not be considered trade shops.

(h)—Within South of Market and Eastern Neighborhoods Mixed Use Districts, this use shall include the offices of building, plumbing, electrical, painting, masonry, roofing, furnace or pest control contractors and storage of incidental equipment and supplies used by them, if located entirely within an enclosed building having no openings other than fixed windows or exits required by law within 50 feet of an R District. No processing of building materials, such as mixing of concrete or heating of asphalt shall be conducted on the premises. Parking, loading and unloading of all vehicles used by the contractor shall be located entirely within the building containing the use.

(<u>ih</u>) Within the Chinatown Mixed Use Districts, it does not include any shop which uses a single machine of more than five horsepower capacity, or a shop in which the mechanical equipment, together with related floor space used primarily by the operators of such equipment, occupies in the aggregate more than 1/3 of the total <u>Ggross Ffloor Aarea</u> of the use. A trade shop is distinct from light manufacturing, as defined in Section 890.54(a) of this Code.

Section 5. Effective Date. This ordinance shall become effective 30 days after enactment. Enactment occurs when the Mayor signs the ordinance, the Mayor returns the ordinance unsigned or does not sign the ordinance within ten days of receiving it, or the Board of Supervisors overrides the Mayor's veto of the ordinance.

Section 6. Scope of Ordinance. In enacting this ordinance, the Board of Supervisors intends to amend only those words, phrases, paragraphs, subsections, sections, articles,

1	numbers, punctuation marks, charts, diagrams, or any other constituent parts of the Municipa		
2	Code that are explicitly shown in this ordinance as additions, deletions, Board amendment		
3	additions, and Board amendment deletions in accordance with the "Note" that appears under		
4	the official title of the ordinance.		
5			
6			
7	APPROVED AS TO FORM:		
8	DENNIS J. HERRERA, City Attorney		
9	By:		
10	VICTORIA WONG Deputy City Attorney		
11	n:\legana\as2018\1200444\01265074.docx		
12			
13			
14			
15			
16			
17			
18			
19			
20			
21			
22			
23			
24			
25			

# EXHIBIT III.6 PLANNING CODE AND ADMINISTRATIVE CODE - ISSUES FOR CONSIDERATION

#### Planning Code and Administrative Code – **Issues for Consideration**

**HEARING DATE: MAY 10, 2018** 

1650 Mission St. Suite 400 San Francisco, CA 94103-2479

Reception: 415.558.6378

Fax:

415.558.6409

Project Name:

Central SoMa Plan Planning Code and Administrative Code

Amendments

Planning

Date:

May 3, 2018

Information: 415.558.6377

Record Number:

2011.1356EMTZU

Staff Contact:

Steve Wertheim, Principal Planner, Citywide Planning

(415) 558-6612; steve.wertheim@sfgov.org

This document includes a list of issues for Planning Commission consideration related to the Central SoMa Planning Code and Administrative Code Ordinance. These issues were brought to the attention of the legislative sponsors and/or Planning Department staff since introduction of the Ordinance on February 27th but were not included in the substitute legislation introduced on April 10th.

Section	Request
128.1(c)	Correct drafting error in order the terms "Development Lot" and "Transfer Lot"
132.4(b)	Exclude guardrails and parapets from measurement of tower separation
132.4(d)(1)(B)(iv)	Increase allowed ground floor architectural modulation from 5 feet to 10 feet
132.4(d)(3)(B)	Ensure that it is clear that Key Development Sites can receive full exceptions from tower separation requirements
132.4(d)(3)(D)	Provide a quantitative standard and/or move into design guidelines the requirement that separate portions of the same site built above 85 feet in height must have "visual distinction"
135(d)(5)(B)(ii)	Reduce the open space requirements for tower projects to 36 square feet per unit and clarify that providing POPOS counts towards this requirement
135	Clarify that satisfaction of POPOS under 138 satisfies the open space requirements of 135
135.3	Clarify that satisfaction of POPOS under 138 satisfies the open space requirements of 135.3
135.3	Remove requirement for PDR and institutional uses to provide open space
136.1(d)(1)	Allow projects in CMUO to have exceptions for decorative features over streets and alleys akin to C-3
138(a)(2)	Eliminate the requirement for retail uses and community services to provide POPOS
Table 138	Remove incentive for POPOS to provide neighborhood amenities
138(d)(2)	Remove language and/or be more specific regarding language that says POPOS must be "maximally" green
138(d)(2)	Remove Planning Commission discretion over location of POPOS

# Case Number 2011.1356T Approval of Planning Code and Administrative Code Amendments related to the Central SoMa Plan

Section	Request
138(d)(2)	Increase clarity that projects that get an exception to the open space standards
	wouldn't be required to pay the in-lieu fee so long as the required amount of open
	space is met
138(d)(2)	Correct reference to approval process to subsection (f), not (e), and reference to
	subsection (e) to subsection (d)(2)
145(b)(31)	Add that POPOS can be considered an active use
145(c)(4)	Require 14' floor-to-floor height for all non-residential uses, and not 17' for PDR uses
145(c)(4)	Require higher ground floor ceiling heights only in first 60 feet of depth from rights-of-way, and not at all to alleys.
151.1	Require office parking lots to provide hourly public parking
Table 151.1	Set office parking limits in terms of Gross Floor Area instead of Occupied Floor
Table 131.1	Area
155(±)(2)(II)	Correct reference to point to 329(e)(3)(B)
155(r)(2)(JJ)	
169.3(e)(4)	Do not eliminate grandfathering clause for compliance with Transportation
249.78	Demand Management requirements
249.70	Do not allow large office (>50k sqft) in area currently zoned SALI except for Key Sites listed in Section 329
240.79(a)(1)	
249.78(c)(1)	List hotel as an "active use" per 145.1
249.78(c)(1)	Allow "active uses" to be at a depth of less than 25 feet – particularly for microretail
240 78(a)(1)(D)	
249.78(c)(1)(D)	Do not require a high level of transparency and fenestration for PDR uses  Allow micro-retail to have formula retail uses with a Conditional Use permit
249.78(c)(4)	Clarify PDR requirements, including what constitutes the lot and whether the
249.78(c)(5)	trigger is the size of the entire development or just the office component
240 78(a)(5)(B)	Expand the uses allowed to fulfill the PDR requirements of large office projects to
249.78(c)(5)(B)	also include neighborhood retail, nonprofit community services, city-owned
	public facilities, and Legacy Businesses
249.78(c)(5)(D)	Maintain the CU requirement for all projects requiring replacement PDR per
247.70(0)(0)(0)	Section 202.8 (Prop X)
249.78(d)	Allow 10% of units to not meet exposure requirements as of right, rather than
247.70(u)	requiring an exception through 329(d).
249.78(d)(3)	Require buildings to provide living walls
249.78(e)(3)	Eliminate from purposes of calculating required TDR areas such as POPOS and
247.70(0)	space dedicated to the City for public open space and recreational amenities and
	affordable housing
263	Clarify that some projects can receive Special Height Exceptions through the
203	procedures of Section 329 and/or by meeting quantitative standards listed instead
	of requiring a Condition Use per Section 303
263.32(a)(1)	Clarify that sites that donate land for affordable housing are eligible for this
200.02(4)(1)	Special Height Exception
263.32(c)(1)	Set maximum development capacity at each site to the amount listed in the Key
200.02(0)(1)	Development Sites Guidelines rather than the formula provided
263.32(c)(3)	Clarify that sites that utilize this Special Height Exception to exceed 160 feet are

#### Issues for Consideration Hearing Date: May 10, 2018

### Case Number 2011.1356T Approval of Planning Code and Administrative Code Amendments related to the Central SoMa Plan

270(h)(1)   Don't include in calculations of skyplane architectural features liste Table 270(h)   For mid-block passages, correct the reference from 261.1(d)(3) to (d)   Table 270(h)   For Perry Street, make the Base Height "none"   270(h)(4)   Allow exceptions for setbacks for mid-block passages on Block 377.   303.1(f)(10)   Make formula retail restaurants and bars allowable with a Condition instead of not permitted   Give Prop M priority to projects that commit to (a) rent their new P 50% of market and (b) give priority for it to displaced PDR business neighborhood retail, community services, public facilities, and Leg 1nclude the potential for exceptions for wind that are cross-reference 249.78(d)(7)   Clarify that Key Sites may utilize the exceptions granted in these su 329(d)(12) or   Allow all sites in Central SoMa to avail themselves of the allowance Unit Development (329(d)(12) and/or allow Key Development Sites additional flexibility in 329(e)(3)(B) regarding the ability to have:  Per 135, waiver from residential open space requirements Per 138, waiver from POPOS Per 138, allow lower ceiling heights for indoor POPOS Per 145.1, exceptions for active use requirements, ground fit transparency, and fenestration Per 152.1, 154, and 155, exceptions for freight loading Per 249.78(d)(4), exceptions for micro retail requirement and Per 249.78(d)(4), exceptions for micro retail requirement and Per 249.78(d)(4), exceptions from lot merger restrictions Per 249.78(d)(7), exceptions from wind standards Per 249.78(d)(7), exceptions from wind standards Per 249.78(d)(7), exceptions from sidential lot coverage Per 249.78(d)(7), exceptions from incro retail requirement and Per 249.78(d)(7), exceptions from incro retail requirement and Per 249.78(d)(7), exceptions from incro retail requirement and Per 249.78(d)(7), exceptions from lot merger restrictions Per 249.78(d)(7), exceptions from incro retail requirement and Per 249.78(d)(7), exceptions from incro retail requirement and Per 249.78(d)(7), exceptions from rooftop	Section	Request
Table 270(h) For mid-block passages, correct the reference from 261.1(d)(3) to (d) Table 270(h) For Perry Street, make the Base Height "none" 270(h)(4) Allow exceptions for setbacks for mid-block passages on Block 377. 303.1(f)(10) Make formula retail restaurants and bars allowable with a Condition instead of not permitted 321 Give Prop M priority to projects that commit to (a) rent their new P 50% of market and (b) give priority for it to displaced PDR business neighborhood retail, community services, public facilities, and Leg. 329(d) Include the potential for exceptions for wind that are cross-reference 249.78(d)(7) 329(d)(1)-(11) Clarify that Key Sites may utilize the exceptions granted in these st. 329(d)(12) or 329(d)(12) and/or allow Key Development Sites additional flexibility in 329(e)(3)(B) regarding the ability to have:  Per 135, waiver from POPOS Per 138, waiver from POPOS Per 138, up to 35% of their POPOS provided under cantilev buildings as long as there is still proper light, air, and puble Per 138, allow lower ceiling heights for indoor POPOS Per 145.1, exceptions for active use requirements, ground fit transparency, and fenestration Per 151.1, additional parking for wholesale and distribution Per 151.1, additional parking for wholesale and distribution Per 249.78(d)(4), exceptions for micro retail requirement and Per 249.78(d)(4), exceptions for micro retail requirement and Per 249.78(d)(5), exceptions from wind standards Per 249.78(d)(7), exceptions from wind standards Per 249.78(d)(7), exceptions from wind standards Per 249.78(d)(7), exceptions from rooftop screening allow rooftop amenities  329(e)(2) Include parcels 3786035 (646 4th) and 3786322 (505 Brannan) as Key Include as qualified amenities: donation of land for affordable house construction or contribution to twards construction or a public safety financial contribution to the rehabilitation a certified historic struct in the proper struction or contribution to the rehabilitation a certified historic struct in Limiting the exception i		still subject to controls in Section 270 for mid-rise projects and not towers
Table 270(h)  For Perry Street, make the Base Height "none"  270(h)(4)  Allow exceptions for setbacks for mid-block passages on Block 377. 303.1(f)(10)  Make formula retail restaurants and bars allowable with a Condition instead of not permitted  Give Prop M priority to projects that commit to (a) rent their new P 50% of market and (b) give priority for it to displaced PDR busines neighborhood retail, community services, public facilities, and Leg. Include the potential for exceptions for wind that are cross-reference 249.78(d)(7)  329(d)(1)-(11)  Clarify that Key Sites may utilize the exceptions granted in these st. Allow all sites in Central SoMa to avail themselves of the allowance Unit Development (329(d)(12) and/or allow Key Development Sites additional flexibility in 329(e)(3)(B) regarding the ability to have:  Per 135, waiver from residential open space requirements  Per 136, allow lower ceiling heights for indoor POPOS  Per 138, allow lower ceiling heights for indoor POPOS  Per 145.1, exceptions for active use requirements, ground fit transparency, and fenestration  Per 151.1, additional parking for wholesale and distribution Per 152.1, 154, and 155, exceptions for freight loading  Per 249.78(d)(4), exceptions for micro retail requirement and Per 249.78(d)(4), exceptions from lot merger restrictions  Per 249.78(d)(7), exceptions from lot merger restrictions  Per 249.78(d)(7), exceptions from wind standards  Per 249.78(d)(7), exceptions from wind standards  Per 249.78(d)(7), exceptions from wind standards  Per 249.78(d)(7), exceptions from of land for affordable house construction or contribution towards construction of a public safety financial contribution towards construction of a public safety financial contribution to the rehabilitation a certified historic struct  Limit get exception in to the requirement that POPOS notdoors and open to the sky (per Section 138) to the site list 329(e)(2)(D)  Limiting the exception to allowing a curb cut on a protected Section 155(r) to site listed in 329(e)(2)(H)	270(h)(1)	Don't include in calculations of skyplane architectural features listed in 260(b)
270(h)(4)  Allow exceptions for setbacks for mid-block passages on Block 377/303.1(f)(10)  Make formula retail restaurants and bars allowable with a Condition instead of not permitted  Give Prop M priority to projects that commit to (a) rent their new P 50% of market and (b) give priority for it to displaced PDR business neighborhood retail, community services, public facilities, and Leg. 329(d)  Include the potential for exceptions for wind that are cross-reference 249.78(d)(7)  329(d)(1)-(11)  Clarify that Key Sites may utilize the exceptions granted in these st. 329(d)(12) or 329(e)(3)(B)  Allow all sites in Central SoMa to avail themselves of the allowance Unit Development (329(d)(12) and/or allow Key Development Sites additional flexibility in 329(e)(3)(B) regarding the ability to have:  Per 135, waiver from POPOS  Per 138, up to 35% of their POPOS provided under cantilev buildings as long as there is still proper light, air, and puble Per 138, allow lower ceiling heights for indoor POPOS  Per 145.1, exceptions for active use requirements, ground fit transparency, and fenestration  Per 151.1, additional parking for wholesale and distribution Per 152.1, 154, and 155, exceptions for freight loading  Per 249.78(c)(4), exceptions for micro retail requirement and Per 249.78(d)(5), exceptions from wind standards  Per 249.78(d)(6), exceptions from lot merger restrictions  Per 249.78(d)(7), exceptions from lot merger restrictions  Per 249.78(d)(7), exceptions from wind standards  Per 249.78(d)(7), exceptions from lot merger restrictions  Per 249.78(d)(7), exceptions from lot merger restrictions  Per 249.78(d)(7), exceptions from lot merger restrictions or	Table 270(h)	For mid-block passages, correct the reference from 261.1(d)(3) to (d)(4)
303.1(f)(10)  Make formula retail restaurants and bars allowable with a Condition instead of not permitted  Give Prop M priority to projects that commit to (a) rent their new P 50% of market and (b) give priority for it to displaced PDR business neighborhood retail, community services, public facilities, and Leg. Include the potential for exceptions for wind that are cross-reference 249.78(d)(7)  329(d)(1)-(11)  Clarify that Key Sites may utilize the exceptions granted in these stages and community and themselves of the allowance (249.78(d)(12) or allow all sites in Central SoMa to avail themselves of the allowance (249.78(d)(12) and/or allow Key Development Sites additional flexibility in 329(e)(3)(B) regarding the ability to have:  Per 135, waiver from residential open space requirements  Per 138, up to 35% of their POPOS provided under cantileve buildings as long as there is still proper light, air, and publication of the properties of the propertie	Table 270(h)	For Perry Street, make the Base Height "none"
instead of not permitted  Give Prop M priority to projects that commit to (a) rent their new P 50% of market and (b) give priority for it to displaced PDR business neighborhood retail, community services, public facilities, and Leg.  329(d)  Include the potential for exceptions for wind that are cross-reference 249.78(d)(7)  329(d)(1)-(11)  Clarify that Key Sites may utilize the exceptions granted in these su 329(d)(12) or Allow all sites in Central SoMa to avail themselves of the allowance 329(e)(3)(B)  Unit Development (329(d)(12) and/or allow Key Development Sites additional flexibility in 329(e)(3)(B) regarding the ability to have:  Per 135, waiver from residential open space requirements  Per 138, up to 35% of their POPOS provided under cantilev buildings as long as there is still proper light, air, and publ  Per 138, allow lower ceiling heights for indoor POPOS  Per 145.1, exceptions for active use requirements, ground fi transparency, and fenestration  Per 151.1, additional parking for wholesale and distribution  Per 152.1, 154, and 155, exceptions for freight loading  Per 249.78(c)(4), exceptions for micro retail requirement and Per 249.78(d)(4), exceptions for micro retail requirement and Per 249.78(d)(5), exceptions from wind standards  Per 249.78(d)(7), exceptions from lot merger restrictions  Per 249.78(d)(7), exceptions from wind standards  Per 249.78(d)(7), exceptions from wind standards  Per 249.78(d)(7), exceptions from of land for affordable house construction or contribution towards construction of a public safety financial contribution to the rehabilitation a certified historic struct construction or contribution towards construction or affordable house construction or contribution to the rehabilitation a certified historic struct sage) (2)(D)  Limiting the exception in to the requirement that POPOS noutdoors and open to the sky (per Section 138) to the site li 329(e)(2)(D)  Limiting the exception to allowing a curb cut on a protected Section 155(r) to site listed in 329(e)(2)(H)	270(h)(4)	Allow exceptions for setbacks for mid-block passages on Block 3776 Lot 455
Give Prop M priority to projects that commit to (a) rent their new P 50% of market and (b) give priority for it to displaced PDR business neighborhood retail, community services, public facilities, and Leg. Include the potential for exceptions for wind that are cross-reference 249.78(d)(7)  329(d)(1)-(11)  Clarify that Key Sites may utilize the exceptions granted in these st. 329(d)(12) or 329(e)(3)(B)  Allow all sites in Central SoMa to avail themselves of the allowance Unit Development (329(d)(12) and/or allow Key Development Sites additional flexibility in 329(e)(3)(B) regarding the ability to have:  Per 135, waiver from residential open space requirements  Per 138, up to 35% of their POPOS provided under cantiles buildings as long as there is still proper light, air, and publications are presented to transparency, and fenestration  Per 138, allow lower ceiling heights for indoor POPOS  Per 145.1, exceptions for active use requirements, ground fit transparency, and fenestration  Per 151.1, additional parking for wholesale and distribution Per 249.78(d)(4), exceptions for micro retail requirement and Per 249.78(d)(5), exceptions for micro retail requirement and Per 249.78(d)(5), exceptions from lot merger restrictions  Per 249.78(d)(7), exceptions from lot merger restrictions  Per 249.78(d)(7), exceptions from wind standards  Per 249.78(d)(7), exceptions from wind standards  Per 249.78(d)(7), exceptions from rooftop screening allow rooftop amenities  329(e)(2)  Include parcels 3786035 (646 4th) and 3786322 (505 Brannan) as Key Include as qualified amenities: donation of land for affordable hous construction or contribution to the rehabilitation a certified historic struct  Limit certain exceptions to specific Key Development Sites, includitions of the rehabilitation acertified historic struct  Limit certain exceptions to specific Key Development Sites, includition outdoors and open to the sky (per Section 138) to the site is 329(e)(2)(D)  Limiting the exception to allowing a curb cut on a protected Section 15	303.1(f)(10)	Make formula retail restaurants and bars allowable with a Conditional Use permit instead of not permitted
249.78(d)(7)  329(d)(1)-(11)  Clarify that Key Sites may utilize the exceptions granted in these states additional flexibility in 329(e)(3)(B)  Unit Development (329(d)(12) and/or allow Key Development Sites additional flexibility in 329(e)(3)(B) regarding the ability to have:  Per 135, waiver from residential open space requirements  Per 138, waiver from POPOS  Per 138, up to 35% of their POPOS provided under cantileve buildings as long as there is still proper light, air, and publication and the state of the still proper light, air, and publication and ferestration  Per 145.1, exceptions for active use requirements, ground fit transparency, and fenestration  Per 151.1, additional parking for wholesale and distribution Per 152.1, 154, and 155, exceptions for freight loading  Per 249.78(c)(4), exceptions for micro retail requirement and Per 249.78(d)(4), exceptions from lot merger restrictions  Per 249.78(d)(7), exceptions from lot merger restrictions  Per 249.78(d)(7), exceptions from wind standards  Per 249.78(d)(7), exceptions from rooftop screening allow rooftop amenities  329(e)(2)  Include parcels 3786035 (646 4th) and 3786322 (505 Brannan) as Key Include as qualified amenities: donation of land for affordable hous construction or contribution towards construction of a public safety financial contribution to the rehabilitation a certified historic struct Limiting the exception in to the requirement that POPOS noutdoors and open to the sky (per Section 138) to the site in 329(e)(2)(D)  Limiting the exception to allowing a curb cut on a protected Section 155(r) to site listed in 329(e)(2)(H)	321	Give Prop M priority to projects that commit to (a) rent their new PDR space at 50% of market and (b) give priority for it to displaced PDR businesses and/or arts, neighborhood retail, community services, public facilities, and Legacy Businesses
329(e)(3)(B)  Allow all sites in Central SoMa to avail themselves of the allowance 329(e)(3)(B)  Unit Development (329(d)(12) and/or allow Key Development Sites additional flexibility in 329(e)(3)(B) regarding the ability to have:  • Per 135, waiver from residential open space requirements  • Per 138, up to 35% of their POPOS  • Per 138, up to 35% of their POPOS provided under cantileve buildings as long as there is still proper light, air, and publication in the proper light, air, and p	329(d)	Include the potential for exceptions for wind that are cross-referenced in 249.78(d)(7)
Unit Development (329(d)(12) and/or allow Key Development Sites additional flexibility in 329(e)(3)(B) regarding the ability to have:  Per 135, waiver from residential open space requirements. Per 138, waiver from POPOS Per 138, up to 35% of their POPOS provided under cantileve buildings as long as there is still proper light, air, and puble Per 138, allow lower ceiling heights for indoor POPOS Per 145.1, exceptions for active use requirements, ground fit transparency, and fenestration Per 151.1, additional parking for wholesale and distribution Per 152.1, 154, and 155, exceptions for freight loading Per 249.78(c)(4), exceptions for micro retail requirement and Per 249.78(d)(5), exceptions from lot merger restrictions Per 249.78(d)(7), exceptions from lot merger restrictions Per 249.78(d)(7), exceptions from wind standards Per 249.78(d)(7), exceptions from rooftop screening allow rooftop amenities  329(e)(2) Include parcels 3786035 (646 4th) and 3786322 (505 Brannan) as Key (100 and 100 and	329(d)(1)-(11)	Clarify that Key Sites may utilize the exceptions granted in these subsections
329(e)(3)(A)  Include as qualified amenities: donation of land for affordable house construction or contribution towards construction of a public safety financial contribution to the rehabilitation a certified historic struct  329(e)(3)(B)  Limit certain exceptions to specific Key Development Sites, including the exception in to the requirement that POPOS in outdoors and open to the sky (per Section 138) to the site lift 329(e)(2)(D)  Limiting the exception to allowing a curb cut on a protected Section 155(r) to site listed in 329(e)(2)(H)		<ul> <li>Per 135, waiver from residential open space requirements</li> <li>Per 138, waiver from POPOS</li> <li>Per 138, up to 35% of their POPOS provided under cantilevered parts of buildings as long as there is still proper light, air, and public access</li> <li>Per 138, allow lower ceiling heights for indoor POPOS</li> <li>Per 145.1, exceptions for active use requirements, ground floor height, transparency, and fenestration</li> <li>Per 151.1, additional parking for wholesale and distribution uses,</li> <li>Per 152.1, 154, and 155, exceptions for freight loading</li> <li>Per 249.78(c)(4), exceptions for micro retail requirement and accessibility</li> <li>Per 249.78(d)(5), exceptions from lot merger restrictions</li> <li>Per 249.78(d)(7), exceptions from wind standards</li> <li>Per 260(b)(1)(E) and (L), exceptions from rooftop screening controls to</li> </ul>
construction or contribution towards construction of a public safety financial contribution to the rehabilitation a certified historic struct  329(e)(3)(B)  Limit certain exceptions to specific Key Development Sites, includir  Limiting the exception in to the requirement that POPOS in outdoors and open to the sky (per Section 138) to the site limiting the exception to allowing a curb cut on a protected Section 155(r) to site listed in 329(e)(2)(H)	329(e)(2)	Include parcels 3786035 (646 4th) and 3786322 (505 Brannan) as Key Sites
<ul> <li>Limiting the exception in to the requirement that POPOS n outdoors and open to the sky (per Section 138) to the site liase 329(e)(2)(D)</li> <li>Limiting the exception to allowing a curb cut on a protected Section 155(r) to site listed in 329(e)(2)(H)</li> </ul>		Include as qualified amenities: donation of land for affordable housing, construction or contribution towards construction of a public safety building, and financial contribution to the rehabilitation a certified historic structure.
	329(e)(3)(B)	Limit certain exceptions to specific Key Development Sites, including:  • Limiting the exception in to the requirement that POPOS need to be outdoors and open to the sky (per Section 138) to the site listed in 329(e)(2)(D)
Section 249.78(c)(6) to the site listed in 329(e)(2)(D)		<ul> <li>Limiting the exception for commercial-orientation of large sites (per</li> </ul>

SAN FRANCISCO
PLANNING DEPARTMENT

#### Issues for Consideration Hearing Date: May 10, 2018

# Case Number 2011.1356T Approval of Planning Code and Administrative Code Amendments related to the Central SoMa Plan

Section	Request		
	listed in 329(e)(2)(G)		
406	Include language facilitating waiver of fees for the new Central SoMa Park in this legislation		
411A	Include exemption from the \$5/gsf increase in the Transportation Sustainability Fee (TSF) proposed in separate, un-related legislation		
411A(d)(3)	Do not eliminate grandfathering clause for payment of the Transit Impact Development Fee (TIDF) instead of the Transportation Sustainability Fee (TSF)		
415.6	For sites with height limits greater than 200 feet, increase the on-site inclusionary housing requirement to 24% for rental units and 26% for ownership units.		
418.7(a)	Add that funding for the SoMa Stabilization Fee can also come from the Central SoMa Community Facilities District		
423.3(f)	Remove the EN Fee waiver for residential and small non-residential projects required to provide PDR space		
432.2(b)	Set the Community Services Facilities fee to the maximum legal amount allowed		
433(b)(3)	Reduce the amount of the Central SoMa fee for projects not seeking an office allocation of 50,000 square feet or more		
848	Add a reference to the rear yard lot coverage requirements of 249.78(c)(4)		
TBD	Include a requirement that all residential development more than 25 units and all commercial development over 50,000 sq ft should provide a Community Good Jobs Employment Plan for public review and comment prior to consideration of project approval.		
Admin Code 10E.2(d)	Divide the Eastern Neighborhoods Citizens Advisory Committee into two bodies – one covering the three SoMa Plan Areas (East SoMa, Central SoMa, and Western SoMa) and one covering the other three Plan Areas (Central Waterfront,		
	Showplace Square/Potrero Hill, and the Mission).		

# Planning Commission Resolution No. 20186

**HEARING DATE MAY 10, 2018** 

1650 Mission St. Suite 400 San Francisco, CA 94103-2479

Reception: 415.558.6378

415.558.6409

Planning Information: 415.558.6377

Project Name: Record No.: Central SoMa Plan – Zoning Map Amendments 2011.1356EMTZU [Board File. No 180185]

Staff Contact:

Steve Wertheim, Principal Planner, Citywide Planning

(415) 558-6612; steve.wertheim@sfgov.org

RESOLUTION APPROVING AMENDMENTS TO THE SAN FRANCISCO ZONING MAP OF THE PLANNING CODE TO GIVE EFFECT TO THE CENTRAL SOUTH OF MARKET AREA PLAN, AND MAKING FINDINGS OF PUBLIC NECESSITY, CONVENIENCE, AND WELFARE, FINDINGS OF CONSISTENCY WITH THE GENERAL PLAN AND PLANNING CODE SECTION 101.1, AND FINDINGS UNDER THE CALIFORNIA ENVIRONMENTAL QUALITY ACT.

WHEREAS, on February 27, 2018, Mayor Mark Farrell and Supervisor Jane Kim introduced an ordinance for Zoning Map Amendments pursuant to the Central South of Market Plan ("Central SoMa Plan").

WHEREAS, pursuant to Planning Code Section 302(b), on February 27, 2018, the San Francisco Board of Supervisors initiated the aforementioned Zoning Map Amendments.

WHEREAS, on April 10, 2018, Mayor Mark Farrell and Supervisor Jane Kim introduced a substitute ordinance for Zoning Map Amendments pursuant to the Central South of Market Plan ("Central SoMa Plan").

WHEREAS, pursuant to Planning Code Section 302(b), on April 10, 2018, the San Francisco Board of Supervisors initiated the aforementioned Zoning Map Amendments.

WHEREAS, this Resolution adopting and recommending that the Board of Supervisors approve the Zoning Map Amendments is a companion to other legislative approvals relating to the Central SoMa Plan, including recommendations that the Board of Supervisors approve General Plan Amendments, Planning Code and Administrative Code Amendments, and an Implementation Program.

WHEREAS, The Zoning Map Amendments, together with proposed General Plan Amendments, Planning Code and Administrative Code Amendments, and the Implementation Program document, provide a comprehensive set of policies and implementation programming to realize the vision of the Plan. The Planning Commission incorporates by reference the general findings

and overview concerning the Central SoMa Plan as set forth in Planning Commission Resolution No. 20184 governing General Plan Amendments.

WHEREAS, as a means to implement the goals of the General Plan that are specific to the Central SoMa Plan, the Department is proposing Zoning Map Amendments that would generally reclassify areas currently zoned M-1, MUO, RED, SLI, SSO, WSMUG, and one parcel zoned P to the new Central SoMa Mixed Use Office zoning district (CMUO); most of the areas zoned SALI to CMUO, and areas zoned MUR to CMUO and MUG. Areas currently zoned C-3-O, NCT-SoMa, SPD, and the remainder of the P and SALI zoned areas would remain unchanged. These amendments would also add a new Central SoMa Special Use District to the Plan Area and remove the Western SoMa Special Use District from a subset of the Plan Area, and amend certain height limits and bulk districts. These changes correspond to conforming amendments to Sectional Maps ZN01, ZN08, HT01, HT08, SU01, and SU08 of the Zoning Maps of the City and County of San Francisco. A draft ordinance, substantially in the form attached hereto as Exhibit IV.3, approved as to form by the City Attorney's office, reflects these Zoning Map Amendments. A memorandum summarizing revisions made to the Zoning Map Amendments since consideration by the Planning Commission on March 1, 2018 is attached hereto as Exhibit IV.4.

WHEREAS, on May 10, 2018, after a duly noticed public hearing, the Commission reviewed and considered the Final Environmental Impact Report for the Central SoMa Plan ("Final EIR") and found the Final EIR to be adequate, accurate, and objective, thus reflecting the independent analysis and judgment of the Department and the Commission, and that the summary of comments and responses contained no significant revisions to the Draft EIR, and by Motion No. 20182 certified the Final EIR for the Central SoMa Plan as accurate, complete, and in compliance with CEQA, the CEQA Guidelines, and Chapter 31 of the San Francisco Administrative Code.

WHEREAS, on May 10, 2018, by Resolution No. 20183, the Commission approved CEQA Findings, including a statement of overriding considerations, and adoption of a Mitigation Monitoring and Reporting Program ("MMRP"), under Case No. 2011. 1356E, for approval of the Central SoMa Plan.

WHEREAS, on May 10, 2018, the Commission conducted a duly noticed public hearing at a regularly scheduled meeting on the Zoning Map Amendments.

WHEREAS, Planning Department staff recommends adoption of this Resolution adopting and recommending that the Board of Supervisors approve the Zoning Map Amendments.

NOW, THEREFORE, BE IT RESOLVED, that the Commission finds from the facts presented that the public necessity, convenience, and general welfare require the proposed Zoning Map Amendments for the following reasons:

1. The Zoning Map Amendments will help implement the Central SoMa Plan, which will accommodate development capacity for up to 33,000 jobs and 8,300 housing units by removing much of the Plan Area's industrially-protective zoning and increasing height limits on many of the Plan Area's parcels.

- 2. The Zoning Map Amendments will help implement the Central SoMa Plan, which will maintain the diversity of residents by requiring that more than 33% of new housing units are affordable to low- and moderate-income households, and by requiring that these new units be built in SoMa.
- 3. The Zoning Map Amendments will help implement the Central SoMa Plan, which will facilitate an economically diversified and lively jobs center by requiring most large sites to be jobs-oriented, by requiring production, distribution, and repair uses in many projects, and by allowing retail, hotels, and entertainment uses in much of the Plan Area.
- 4. The Zoning Map Amendments will help implement the Central SoMa Plan, which will provide safe and convenient transportation by funding capital projects that will improve conditions for people walking, bicycling, and taking transit.
- 5. The Zoning Map Amendments will help implement the Central SoMa Plan, which will offer parks and recreational opportunities by funding the improvement of parks and recreation centers in the area and requiring large, non-residential projects to provide publicly-accessible open space.
- 6. The Zoning Map Amendments will help implement the Central SoMa Plan, which will create an environmentally sustainable and resilient neighborhood by requiring green roofs and use of non-greenhouse gas emitting energy sources. A proposal to include a Mello-Roos Community Facilities District ("CFD") in the Central SoMa Plan is also under consideration. This CFD would provide funding for environmental sustainability and resilience strategies to improve air quality, provide biodiversity, and help manage stormwater. The CFD would also help to create an environmentally sustainable and resilient neighborhood.
- 7. The Zoning Map Amendments will help implement the Central SoMa Plan, which will preserve and celebrate the neighborhood's cultural heritage by helping to fund the rehabilitation and maintenance of historic buildings. The CFD under consideration for addition to the Central SoMa Plan would provide funding to help preserve the Old Mint and for cultural and social programming for the neighborhood's existing residents and organizations. The CFD would also help to preserve and celebrate the neighborhood's cultural heritage.
- 8. The Zoning Map Amendments will help implement the Central SoMa Plan, which will ensure that new buildings enhance the character of the neighborhood and the City by implementing design controls that would generally help protect the neighborhood's midrise character and street fabric, create a strong street wall, and facilitate innovative yet contextual architecture.

AND BE IT FURTHER RESOLVED, that the Commission adopts and incorporates by reference as though fully set forth herein the CEQA Findings set forth in Commission Resolution No. 20183.

AND BE IT FURTHER RESOLVED, that the Commission adopts and incorporates by reference as though fully set forth herein the Mitigation Monitoring and Reporting Program, the requirements of which are made conditions of this approval.

AND BE IT FURTHER RESOLVED, that the Commission finds that the Zoning Map Amendments are in general conformity with the General Plan as set forth in Planning Commission Resolution No. 20184.

AND BE IT FURTHER RESOLVED, that the Commission finds that the Zoning Map Amendments are in general conformity with Planning Code Section 101.1 as set forth in Planning Commission Resolution No. 20184.

AND BE IT FURTHER RESOLVED, that the Commission approves the Zoning Map Amendments as reflected in an ordinance approved as to form by the City Attorney attached hereto as Exhibit IV.3, and incorporated herein by reference, and recommends their approval by the Board of Supervisors.

I hereby certify that the foregoing Resolution was adopted by the Commission at its meeting on May 10, 2018.

Jonas P. Ionin

Commission Secretary

AYES:

Hillis, Melgar, Fong, Johnson, Koppel, Moore, Richards

NOES:

None

ABSENT:

None

ADOPTED:

May 10, 2018

# EXHIBIT IV.3 ZONING MAP AMENDMENTS DRAFT ORDINANCE

1	[Zoning Map – Central SoMa Plan]				
2					
3	Ordinance amending the Zoning Map of the Planning Code to create the Central South				
4	of Market (SoMa) Special Use District and make other amendments to the Height and				
5	Bulk District Maps and Zoning Use District Maps consistent with the Central SoMa Are				
6	Plan, encompassing an area generally bounded on its western portion by 6th Street, or				
7	its eastern portion by 2nd Street, on its northern portion by the border of the				
8	Downtown Plan Area, and on its southern portion by Townsend Street; and affirming				
9	the Planning Department's determination under the California Environmental Quality				
10	Act; and making findings of consistency with the General Plan and the eight priority				
11	policies of Planning Code Section 101.1.				
12	NOTE: Unchanged Code text and uncodified text are in plain Arial font.				
13	Additions to Codes are in single-underline italics Times New Roman font.  Deletions to Codes are in strikethrough italics Times New Roman font.  Board amendment additions are in double-underlined Arial font.				
14	Board amendment additions are in <u>adupte-underlined Arial font.</u> Board amendment deletions are in strikethrough Arial font.  Asterisks (* * * *) indicate the omission of unchanged Code				
15	subsections or parts of tables.				
16					
17	Be it ordained by the People of the City and County of San Francisco:				
18	Section 1. Environmental and Planning Code Findings.				
19	(a) On, 2018 after a duly noticed public hearing, the Planning				
20	Commission certified the Final Environmental Impact Report (EIR) for the proposed Central				
21	SoMa Area Plan (the Project) by Motion No, finding the Final EIR reflects				
22	the independent judgment and analysis of the City and County of San Francisco, is adequate				
23	accurate and objective, contains no significant revisions to the Draft EIR, and the content of				
24	the report and the procedures through which the Final EIR was prepared, publicized, and				
25	reviewed comply with the provisions of the California Environmental Quality Act (CEQA)				

1	(Public Resources Code Section 21000 et seq.), the CEQA Guidelines (14 Cal. Code Regs.		
2	Section 15000 et seq.) and Chapter 31 of the San Francisco Administrative Code. Copies of		
3	the Planning Commission Motion and Final EIR are on file with the Clerk of the Board in File		
4	No and are incorporated herein by reference.		
5	(b) The Project evaluated in the Final EIR includes the proposed amendments to the		
6	Planning Code and Zoning Map as well as amendments to the General Plan, adopting the		
7	Central SoMa Area Plan and other related amendments. The proposed Planning Code and		
8	Zoning Map amendments set forth in this ordinance are within the scope of the Project		
9	evaluated in the Final EIR.		
10	(c) At the same hearing during which the Planning Commission certified the Final EIR		
11	the Planning Commission adopted findings under CEQA regarding the Project's		
12	environmental impacts, the disposition of mitigation measures, and project alternatives, as		
13	well as a statement of overriding considerations (CEQA Findings) and adopted a mitigation		
14	monitoring reporting program (MMRP), by Resolution		
15	(d) At the same hearing, the Planning Commission, in Resolution No,		
16	recommended the proposed Planning Code and Zoning Map amendments for approval and		
17	adopted findings that the actions contemplated in this ordinance are consistent, on balance,		
18	with the City's General Plan and eight priority policies of Planning Code Section 101.1. The		
19	Board adopts these findings as its own. A copy of said Resolution is on file with the Clerk of		
20	the Board of Supervisors in File No, and is incorporated herein by reference.		
21	(e) Pursuant to Planning Code Section 302, the Board of Supervisors finds that this		
22	Zoning Map Amendment will serve the public necessity, convenience, and welfare for the		
23	reasons set forth in Planning Commission Resolution No, and the Board		
24	incorporates such reasons herein by reference.		

- . .

- (f) The Board of Supervisors has reviewed and considered the Final EIR and the environmental documents on file referred to herein. The Board of Supervisors has reviewed and considered the CEQA Findings, and hereby adopts them as its own and incorporates them by reference as though such findings were fully set forth in this Ordinance.
- (g) The Board of Supervisors adopts the MMRP as a condition of this approval, and endorses those mitigation measures that are under the jurisdiction of other City Departments, and recommends for adoption those mitigation measures that are enforceable by agencies other than City agencies, all as set forth in the CEQA Findings and MMRP.
- (h) The Board of Supervisors finds that no substantial changes have occurred in the proposed Project that would require revisions in the Final EIR due to the involvement of new significant environmental effects or a substantial increase in the severity of previously identified significant effects, no substantial changes have occurred with respect to the circumstances under which the proposed Project is to be undertaken that would require major revisions to the Final EIR due to the involvement of new environmental effects or a substantial increase in the severity of effects identified in the Final EIR, and no new information of substantial importance to the proposed Project has become available which indicates that (1) the Project will have significant effects not discussed in the Final EIR, (2) significant environmental effects will be substantially more severe, (3) mitigation measure or alternatives found not feasible that would reduce one or more significant effects have become feasible or (4) mitigation measures or alternatives that are considerably different from those in the Final EIR would substantially reduce one or more significant effects on the environment.
- Section 2. The Planning Code is hereby amended by revising Zoning Use District Maps ZN01 and ZN08, Height and Bulk District Maps HT01 and HT08, and Special Use District Maps SU01 and SU08, as follows:

(a) The San Francisco Planning Code is hereby amended by amending Zoning Use District Map ZN01of the Zoning Map of the City and County of San Francisco, as follows:

2	District Map ZN01of the Zoning Map of the City and County of San Francisco, as follows:					
3						
4	Description of Property		Use Districts to	<u>Use Districts</u>		
5	Assessor's	<u>Lot</u>	be Superseded	Hereby Approved		
6	<u>Block</u>					
7	3725	007, 014-015, 017-021, 029, 031, 033,	MUR	MUG		
8		035, 102-103				
9	3732	003-005, 008-009, 018, 023-026, 028-	MUR	MUG		
10	,	030, 035, 040, 044-045, 048, 062, 064,				
11		066-068, 080, 087-090, 090A, 091,				
12		094-097, 099-103, 106-108, 110-112,				
13		114, 117, 119, 125-127, 129-130, 137-				
14		140, 143, 145A, 146-147, 149-200,				
15		202-239, 261-265, 271-555, 561-759,				
16		763-764				
17	3733	014, 017-020, 020A, 021, 024-026, 028-	WMUG	СМОО		
18		031, 034, 091-092, 145-158				
19		093, 105	M-1	СМОО		
20	3750	003, 008, 073,	MUO	СМОО		
21		515-598				
22		009, 013, 050, 054, 078, 081-082, 086	MUR	СМОО		
23	3751	028-029, 033-034, 053-054, 150, 157-	мио	СМИО		
24		158, 161-162, 165, 411-415, 420-522	,			
25		105, 112, 155, 167-170, 173, 175-409	MUR	СМИО		

·		T****	
3752	001-003, 008-010, 051-054, 070, 076,	MUR	СМИО
	078-081, 083, 107, 109-126, 130-153,		
	156-392, 394-473, 501-502, 521-589		
	011, 011A, 014-015, 017-018, 026-028,	WMUG	CMUO
	032-033, 036, 095, 590-617		
3753	001, 003-005, 006A, 007-010, 022, 024-	MUR	MUG
	029, 033-034, 037, 041-042, 048-049,		
	056-063, 070-072, 075-079, 081-085,		
	089-090, 093-101, 106, 113-122, 129-		
	132, 138-139, 141-142, 145-148, 150,		
	152-165, 169-204, 207-239, 241-304,		
	311-312, 315-318, 328-344		
3762	001, 003, 007-008, 011-012, 014, 016-	SLI	CMUO
	019, 021, 023-026, 032, 036-037, 040-		
	041, 043, 046, 048-049, 053-055, 058,		
	106, 108-109, 112-113, 116-119, 121-		
	124, 126-146		
3763	001, 105	SSO	CMUO
	006-009, 011-015, 015A, 015B, 015C,	MUO	CMUO
	032-034, 037, 078-080, 080A, 081,		
	093-096, 113, 116, 119-124		
	016-025	SLI	СМИО
	099-101	M-1	CMUO
3775	001-002, 004-005, 008, 012, 015, 087,	MUO	СМИО
	089, 091-096, 099-101, 104-105, 164-		
	3762 3763	078-081, 083, 107, 109-126, 130-153, 156-392, 394-473, 501-502, 521-589 011, 011A, 014-015, 017-018, 026-028, 032-033, 036, 095, 590-617  3753 001, 003-005, 006A, 007-010, 022, 024-029, 033-034, 037, 041-042, 048-049, 056-063, 070-072, 075-079, 081-085, 089-090, 093-101, 106, 113-122, 129-132, 138-139, 141-142, 145-148, 150, 152-165, 169-204, 207-239, 241-304, 311-312, 315-318, 328-344  3762 001, 003, 007-008, 011-012, 014, 016-019, 021, 023-026, 032, 036-037, 040-041, 043, 046, 048-049, 053-055, 058, 106, 108-109, 112-113, 116-119, 121-124, 126-146  3763 001, 105 006-009, 011-015, 015A, 015B, 015C, 032-034, 037, 078-080, 080A, 081, 093-096, 113, 116, 119-124 016-025 099-101  3775 001-002, 004-005, 008, 012, 015, 087,	078-081, 083, 107, 109-126, 130-153, 156-392, 394-473, 501-502, 521-589  011, 011A, 014-015, 017-018, 026-028, 032-033, 036, 095, 590-617  3753  001, 003-005, 006A, 007-010, 022, 024-056-063, 070-072, 075-079, 081-085, 089-090, 093-101, 106, 113-122, 129-132, 138-139, 141-142, 145-148, 150, 152-165, 169-204, 207-239, 241-304, 311-312, 315-318, 328-344  3762  001, 003, 007-008, 011-012, 014, 016-019, 021, 023-026, 032, 036-037, 040-041, 043, 046, 048-049, 053-055, 058, 106, 108-109, 112-113, 116-119, 121-124, 126-146  3763  001, 105  006-009, 011-015, 015A, 015B, 015C, 032-034, 037, 078-080, 080A, 081, 093-096, 113, 116, 119-124  016-025  099-101  M-1  3775  001-002, 004-005, 008, 012, 015, 087, MUO

	p	The state of the s		
1		171, 181-216		
2		016-018, 020-022, 025, 072-073, 075,	SLI	СМИО
3		078-081, 083-086, 122-136, 140-		
4		163		
5	3776	004-005, 007-008, 011, 015, 019-021,	SLI	СМИО
6		024-025, 032, 034, 038-044, 049, 062,		
7		077, 080, 093-094, 098-101, 105-106,		
8		113-115, 117-118, 120-148, 151, 153-		
9		475		
10	3777	001-003, 017, 019-020, 030-	SLI	СМИО
11		034	F	
12		005, 007, 009, 013, 023-027, 056-070,	RED	СМИО
13		073-174		
14		011, 028-029, 035-037, 042, 044-045,	SALI	СМИО
15		050-051, 054-055		
16		047-049	SALI	WMUO
17		052	Р	СМИО
18	3786	027-028, 036-037	WMUO	СМИО
19		035, 038, 321-322	MUO	СМИО
20	3787	001-008, 012-019, 021-024, 026, 028,	SLI	СМИО
21	033, 036-037, 040, 040A, 044, 048-50,			
22		052-139, 144-149, 151-159, 161-164,		
23		166-218, 241-246		
24		031	MUO	СМИО
25	3788	002, 006, 008-009, 009A, 037-039,	MUO	СМИО

042-044, 049-073		
010, 012-015, 020-024, 024A, 041, 045,	SLI	СМИО
074-085, 088-107, 110-113, 131-226		

(b) The San Francisco Planning Code is hereby amended by amending Zoning Use District Map ZN08 of the Zoning Map of the City and County of San Francisco, as follows:

•				
8	Description	of Property	Use Districts to	Use Districts
9	Assessor's	<u>Lot</u>	be Superseded	Hereby Approved
10	<u>Block</u>			
11	3778	001, 001C, 001D, 001E, 001F, 016-	SALI	WMUO
12		019, 022-023, 025-026, 032, 046A,		
13		046B, 046C, 046D, 046E, 046F, 046G,		
14	046H, 051-087			
15		001B, 002B, 004-005, 047-048	SALI	СМИО
16	3785	002, 002A, 003-004, 004A, 004B, 005,	WMUO	СМИО
17		022-024, 030-131		
18		009, 016-018, 132, 137-313	SALI	СМИО
19	3786	014, 14B, 15-016, 018, 19A, 043-102,	WMUO	СМИО
20		161-262		
21		020, 104-160, 263-307	MUO	СМИО

(c) The San Francisco Planning Code is hereby amended by amending Height and Bulk District Map HT01 of the Zoning Map of the City and County of San Francisco, as follows:

1	this table double checked and done					
2	Description of Property		Height and	Height and	<u>Additional</u>	
3	A = = = = = = = = = = = = = = = = = = =	1 -4	Bulk Districts	Bulk Districts	Information for	
4	Assessor's	<u>Lot</u>	to be	<u>Hereby</u>	<u>Split Lots</u>	
5	<u>Block</u>		<u>Superseded</u>	<u>Approved</u>		
6	3732	003	85-X	180-CS/300-	300 feet to a	
7				cs	depth of 75 feet	
8					from 5th Street	
9		004	45-X/85-X	45-X/180-	300 feet to a	
10				CS/300-CS	depth of 75 feet	
11					from 5th Street,	
12					45 to a depth of	
13					50 feet from	
14					Tehama Street	
15		005, 149	85-X	300-CS		
16		099	45-X	45-X/180-CS	45 feet to a depth	
17					of 50 feet from	
18					Tehama Street	
19		100	45-X/85-X	45-X/180-CS	45 feet to a depth	
20					of 50 feet from	
21					Tehama Street	
22		145A, 146	85-X	180-CS		
23	3733	014, 148-158	55-X	180-CS		
24		017-020, 020A, 021,	55-X	85-X		
25		024-026, 031, 034,				

1		091-092, 145-147			
2		028-030	55-X	130-CS	
3		093, 105	130-L	180-CS	
4	3750	003	130-E	200-CS	
5		008, 073, 086	85-X	200-CS	
6		009	85-X	130-G	
7		013	85-X	130-CS	
8		090-509	85-X/130-G	130-G	
9		515-598	130-E	200-CS	
10	3751	029, 150	85-X	45-X/85-X	85 feet to a depth
11					of 80 feet from
12					Harrison Street
13		053-054	85-X	45-X	
14		168	85-X	45-X/85-X	45 feet to a depth
15	*				of 150 feet from
16					Lapu Lapu Street
17		169	85-X	45-X/85-X	45 feet to a depth
18					of 150 feet from
19				,	Lapu Lapu Street,
20					45 to a depth of
21					45 feet from Rizal
22					Street
23		173	130-G	os	
<ul><li>24</li><li>25</li></ul>	3752	011, 011A	55-X	85-X	

1		012, 014-015, 017-018,	55-X	45-X	
2		026-028, 032-033, 036			
3		095	55-X	45-X/85-X	85 feet to a depth
4					of 85 feet from
5					Harrison Street
6		590-617	55-X	85-X	
7	3762	001, 032, 121	85-X	130-CS	
8		003	55-X/85-X	130-CS	
9		011-012, 014, 016-019,	45-X	85-X	
10		021, 023-024, 040-041,			
11		043, 046, 048-049,			
12		053-055, 124, 126,			
13		139-146			
14		025	45-X	130-CS	
15		026, 036-037, 118	55-X	130-CS	
16		058, 119, 122-123	55-X	85-X	
17		106	55-X	130-X-160-CS	
18		108-109, 117	55-X	85-X-160-CS	
19		112	55-X/85-X	130-X-160-	160 feet to a
20				CS/160-CS	depth of 250 feet
21					from 4th Street
22		113	45-X	130-X-160-CS	
23		116	45-X	85-X-160-	130-160 feet to a
24				CS/130-X-160-	depth of 350 feet
25					

1				CS	from 4th Street
2	3763	001	40-X	350-CS	
3		008-009, 017-018, 025,	65-X	85-X	
4		037			
5		011-115, 115A, 115B,	45-X	85-X	
6		115C, 016, 032-034,			
7		119-124			
8	and the state of t	078-079	45-X	130-CS-350-	
9				cs	
10		080, 080A, 081	65-X	130-CS-350-	
11				CS	
12		093-096	65-X	130-CS	
13		099-101	40-X	130-CS-350-	
14				CS	
15		105	40-X	130-CS-200-	
16				CS	·
17		112	45-X	45-X/200-	200 feet from a
18				CS/350-CS	depth of 145 feet
19					from Harrison
20					Street to a depth
21					of 175 feet from
22					Harrison Street;
23					350 to a depth of
24					145 feet from
25					Harrison Street

			T		
1		113	85-X	200-CS/350-	350 feet to a
2				cs	depth of 145 feet
3					from Harrison
4	- In the second				Street
5		116	65-X/85-X	130-CS	
6					
7	3776	008, 011, 015, 019-	65-X	85-X	
8	MANAGEMENT TO THE PARTY OF THE	021, 024, 077, 080,			
9		113-114			
10		025	85-X	200-CS	
11		032, 117	85-X	130-CS	
12		034, 038-044, 049, 118	65-X	130-CS	
13					
14				•	
15		151	55-X/65-X	85-X	
16		455	55-X/65-X	65-X/85-X	85 feet to a depth
17					of 205 feet from
18					Brannan Street
19	3777	005, 007, 009, 013,	40-X	45-X	
20		023-027, 056-070			
21		011	40/55-X	45-X/65-X	65 feet to a depth
22					of 85 feet from
23					Bryant Street
24					

1	017	65-X	45-X/65-X	65 feet to a depth
2				of 80 feet from
3				4th Street
4	028-029	40/55-X	45-X	
5	035-036, 054-055	40/55-X	65-X	
6	037	40/55-X	45-X/65-X	65 feet to a depth
7				of 80 feet from
8				Brannan Street
9	042, 044	40/55-X	45-X/85-X	85 feet to a depth
10				of 80 feet from
11				Brannan Street
12	045	40/55-X	160-CS	
13	047-049	40/55-X	130-CS	
14	050	40/55-X	45-X/130-	130 feet to the
15			CS/160-CS	depth of a linear
16				extension of the
17				northwest edge of
18	•			the Welsh Street
19				right-of-way, 45
20			1	feet in the area
21				between the
22				linear extension
23			;	of the northwest
24				edge of the Welsh
25				Street right-of-

1		T			T
1					way and the
2					linear extension
3					of the southeast
4					edge of the Welsh
5					Street right-of-
6					way
7		051	40/55-X	45-X/130-CS	130 feet to the
8					depth of a linear
9					extension of the
10 .					northwest edge of
11					the Welsh Street
12	4				right-of-way
13		052	40-X	45-X/130-	130 feet to the
14				CS/160-CS	depth of a linear
15				1	extension of the
16					northwest edge of
17					the Welsh Street
18					right-of-way, 160
19					feet to a depth of
20					345 feet from 5th
21					Street
22		073-174	40-X	45-X/65-X	65 feet to a depth
23					of 80 feet from
24					Brannan Street
25	3786	027-028, 036, 039	65-X	130-CS	

1
2
3
4
5
6
7
8
9

	035, 038, 321-322	85-X	250-CS	
	037	65-X	130-CS/200-	200 feet to a
			cs	depth of 310 feet
				from 5th Street
3787	026, 028, 050	85-X	400-CS	
	144-149	55-X	65-X	
	161-164	55-X	400-CS	

(d) The San Francisco Planning Code is hereby amended by amending Height and Bulk District Map HT08 of the Zoning Map of the City and County of San Francisco, as follows:

Description	of Property	Height and	Height and	Additional
Assessor's	Lot	Bulk Districts	Bulk Districts	Information for
Block		to be	Hereby	Split Lots
Number		Superseded	Approved	
3778	001, 001C, 001D,	40/55-X	85-X	
	001E, 001F			
	001B, 002B, 004-005	40/55-X	270-CS	
	016	40/55-X	65-X	
	017-019, 022-023,	40/55-X	55-X	
	025-026, 032, 046A,			

1		046B, 046C, 046D,			
2		046E, 046F, 046G,			
3		046H, 051-087			
4		047-048	40/55-X	160-CS	
5	3785	002	65-X	160-CS	
6		003	85-X	160-CS	
7		002A, 004	65-X/85-X	85-X	
8		009, 016	40/55-X	65-X/85-X	85 feet to a depth
9					of 137.5 feet from
10					Brannan Street
11		017, 185-232	40/55-X	85-X	
12		018, 135, 137-184,	40/55-X	65-X	
13		233-313			
14		132	40/55-X	160-CS	
15	3786	014	65-X/85-X	300-CS	
16		015-016, 043-082, 104-	85-X	130-CS	
17		160, 263-307			
18		018, 19A, 020, 083-	65-X	130-CS	
19		102, 161-262			
20		014B	65-X/85-X	130-CS	

23

21

(e) The San Francisco Planning Code is hereby amended by amending Special Use District Map SU01 of the Zoning Map of the City and County of San Francisco, as follows:

Description	ог <u>ггорепу</u>	Special Use	Special Use
Assessor's	Lot	District Hereby	District Hereby
Block		<u>Superseded</u>	Approved
3704	025-026, 049-053	N/A	Central SoMa
3725	007, 014-015, 017-021, 025-026, 029,	N/A	Special Use
	031, 033, 035, 060-064, 079, 081, 102-		District
	103		
3732	003-005, 008-009, 018, 023-026, 028-	N/A	
	033, 035, 040, 044-045, 048, 062, 064,		
	066-068, 074, 076, 078, 080, 087-090,		
	090A, 091, 094-097, 099-103, 106-108,		
	110-112, 114, 117, 119, 122-127, 129-		
	130, 137-140, 143, 145A, 146-147, 149-		
	200, 202-239, 261-265, 271-555, 561-		
	759, 763-764		
3733	014, 017-020, 020A, 021, 024-026, 028-	Western SoMa	
	031, 034, 091-092, 145-158	Special Use	
		District	
	093, 105	N/A	
3750	003, 008-009, 013, 050, 054, 073, 078,	N/A	·
	081-082, 086, 089-509, 515-598		_
3751	028-029, 033-034, 053-054, 105, 112,	N/A	
	150, 155, 157-158, 161-162, 165, 167-		
	170, 173, 175-409, 411-415, 420-522		

	r		
1	3752	001-003, 008-010, 051-054, 070, 076,	N/A
2		078-081, 083, 107, 109-126, 130-153,	
3		156-392, 394-473, 501-502, 521-589	
4	3752	011, 011A, 012, 014-015, 017-018, 026-	Western SoMa
5		028, 032-033, 036, 095, 590-617	Special Use
6			District
7	3753	001, 003-005, 006A, 007-010, 021-022,	N/A
8		024-029, 033-034, 037, 041-042, 048-	
9		049, 056-063, 070-072, 075-079, 081-	
10		085, 089-090, 093-101, 106, 113-122,	
11	The state of the s	129-132, 138-139, 141-142, 145-148,	
12		150, 152-165, 169-204, 207-239, 241-	
13		304, 311-318, 328-344, 367-375	
14	3760	001-002, 011-014, 016-017, 019-022,	Western SoMa
15		024-026, 026A, 027-028, 035, 055, 059,	Special Use
16		071, 081, 100, 105-108, 111-112, 114,	District
17		116-117, 119-129, 131, 134-141	
18	3761	002, 005C, 006-007, 062-064	Western SoMa
19			Special Use
20			District
21	3762	001, 003-004, 007-008, 011-012, 014,	N/A
22		016-019, 021, 023-026, 032, 036-037,	
23		040-041, 043, 046, 048-049, 053-055,	
24		058, 106, 108-109, 112-113, 116-119,	
25		121-124, 126-146	

1	3763	001, 006-009, 011-015, 015A, 015B,	N/A
2		015C, 016-025, 032-034, 037, 078-080,	
3		080A, 081, 093-096, 099-101, 105, 112-	
4		113, 116, 119-124	
5	3775	001-002, 004-005, 008, 012, 015-018,	N/A
6		020-022, 025, 028-030, 032-033, 036,	
7		038-040, 042, 046, 048-049, 053-055,	
8		057-070, 072-073, 075, 078-081, 083-	
9		087, 089, 091-096, 099-217, 219-224	
10	3776	004-005, 007-008, 011, 015, 019-021,	N/A
11		024-025, 032, 034, 038-044, 049, 062,	
12		077, 080, 093-094, 098-101, 105-106,	
13		113-115, 117-118, 120-148, 151, 153-	
14		475	
15	3777	001-003, 017, 019-020, 030-034	N/A
16	3777	005, 007, 009, 011, 013, 023-029, 035-	Western SoMa
17		037, 042, 044-045, 047-052, 054-070,	Special Use
18		073-174	District
19	3786	027-028, 036-037, 039	Western SoMa
20			Special Use
21			District
22	3786	035, 038, 321-322	N/A
23	3787	001-005, 007-008, 012-019, 021-024,	N/A
24		026, 028, 031, 033, 036-037, 040,	
25		040A, 044, 048-050, 052-139, 144-149,	

1		151-159, 161-164, 166-218, 241-246		
2	3788	002, 006, 008-009, 009A, 010, 012-015,	N/A	
3		020-024, 024A, 037-039, 041-045, 049-		
4		085, 088-107, 110-113, 131-226		
5				
6				

(f) The San Francisco Planning Code is hereby amended by amending Special Use District Map SU08 of the Zoning Map of the City and County of San Francisco, as follows:

Description	of Property	Special Use	Special Use
Assessor's Block	Lot	District Hereby Superseded	District Hereby Approved
3778	001, 001B, 001C, 001D, 001E, 001F, 002B, 004-005, 016-019, 022-023, 025-026, 032, 046A, 046B, 046C, 046D, 046E, 046F, 046G, 046H, 047-048, 051-087	Western SoMa Special Use District	Central SoMa Special Use District
3785	002, 002A, 003-004, 004A, 004B, 005, 009, 016-018, 022-024, 030-132, 135, 137-313	Western SoMa Special Use District	
3786	014, 014B, 015-016, 018, 019A, 043- 102, 161-262,	Western SoMa Special Use District	

1	3786	020, 104-160, 263-307		N/A	
2				1	
3	Secti	on 3. Effective Date. This ord	inance shall	become effective 3	30 days after
4	enactment.	Enactment occurs when the M	layor signs t	the ordinance, the I	Mayor returns the
5		nsigned or does not sign the o			
6		ors overrides the Mayor's veto			- '
7	·	,			
8	APPROVE	O AS TO FORM:			
9		HERRERA, City Attorney			
10	Ву:				
11	ATT(	ORNEY'S NAME uty City Attorney			
12	•	200444\01241112.docx			
13	11.11anulas2017112	200444.01241112.000X			
14					
15					
16					
17		,			
18					
19					
20					
21					
22					
23					
24					
25					

# **EXHIBIT IV.5 –**ZONING MAP – ISSUES FOR CONSIDERATION

#### Zoning Map – Issues for Consideration

**HEARING DATE: MAY 10, 2018** 

Project Name:

Central SoMa Plan - Zoning Map Amendments

Date:

May 3, 2018

included in the substitute legislation introduced on April 10th.

Record Number:

2011.1356EMTZU

Staff Contact:

Steve Wertheim, Principal Planner, Citywide Planning

(415) 558-6612; steve.wertheim@sfgov.org

and/or Planning Department staff since introduction of the Ordinance on February 27th but were not

1650 Mission St. Suite 400 San Francisco, CA 94103-2479

Reception:

415.558.6378

Fax:

415.558.6409

Planning Information: 415.558.6377

This document includes a list of issues for Planning Commission consideration related to the Central SoMa Zoning Map Ordinance. These issues were brought to the attention of the legislative sponsors

Parcel	Request
Area north of	Change area proposed to be CMUO to MUG or MUR
Harrison Street	

### Planning Commission Resolution No. 20187

**HEARING DATE MAY 10, 2018** 

1650 Mission St. Suite 400 San Francisco, CA 94103-2479

Reception: 415.558.6378

Fax:

415.558.6409

Planning Information: 415.558.6377

Project Name:

Central SoMa Plan - Implementation Program

Record No.:

2011.1356EMTZU

Staff Contact:

Steve Wertheim, Principal Planner, Citywide Planning

(415) 558-6612; steve.wertheim@sfgov.org

RESOLUTION ADOPTING AND RECOMMENDING THAT THE BOARD OF SUPERVISORS APPROVE THE IMPLEMENTATION PROGRAM TO GIVE EFFECT TO THE CENTRAL SOUTH OF MARKET AREA PLAN AND MAKING VARIOUS FINDINGS, INCLUDING FINDINGS OF CONSISTENCY WITH THE GENERAL PLAN AND PLANNING CODE SECTION 101.1, AND FINDINGS UNDER THE CALIFORNIA ENVIRONMENTAL QUALITY ACT.

WHEREAS, this Resolution adopting and recommending that the Board of Supervisors approve the Implementation Program is a companion to other legislative approvals relating to the Central SoMa Plan, including recommendations that the Board of Supervisors approve General Plan Amendments, Planning Code and Administrative Code, and Zoning Map Amendments.

WHEREAS, the Implementation Program, together with proposed General Plan Amendments, Planning Code and Administrative Code Amendments, and Zoning Map Amendments, provide a comprehensive set of policies and implementation programming to realize the vision of the Plan. The Planning Commission incorporates by reference the general findings and overview concerning the Central SoMa Plan as set forth in Planning Commission Resolution No. 20184 governing General Plan Amendments.

WHEREAS, the Implementation Program contains several components, each intended to facilitate the Plan's implementation, including:

- (1) an "Implementation Matrix" document conveying how each of the Plan's policies would be implemented, including implementation measures, mechanisms, timelines, and lead agencies;
- (2) a "Public Benefits Program" document containing the Plan's proposed public benefits package, including a description of the range of infrastructure and services that will serve new growth anticipated under the Plan, a summary of how those benefits will be funded, and a description of how this program will be administered and monitored. The revenue allocations shown in the Public Benefits Program are for projection purposes only and represent proportional allocation to the various public improvements based on the revenues projected at

the time of Plan adoption. Actual revenues will vary from these projections based on many factors, including the amount and timing of new development, which cannot be predicted. The Board of Supervisors, with input from the Interagency Plan Implementation Committee and Eastern Neighborhoods Citizens Advisory Committee (or its successor), shall monitor and allocate revenues according to these proportional allocations based on actual revenues over time and the readiness of the various public improvements for expenditure. No improvement project listed in the Public Benefits Program is guaranteed to receive the absolute amounts shown in the Public Benefits Program. Allocations for all projects will be increased or decreased proportionally based on actual revenues received or revised projections over time;

- (3) a "Guide to Urban Design" document containing design guidance that is specific to Central SoMa and complements and supplements the requirements of the Planning Code and citywide Urban Design Guidelines;
- (4) a "Key Development Sites Guidelines" document that includes greater direction than available in the Planning Code for the development of the Plan Area's large, underutilized development opportunity sites, in an effort to maximize public benefits and design quality; and a "Key Streets Guidelines" document that includes greater policy direction for each of the major streets in the Plan Area.

WHEREAS, the proposed Implementation Program is attached hereto as Exhibit V.3. A memorandum summarizing revisions made to the proposed Implementation Program since consideration by the Planning Commission on March 1, 2018 is attached hereto as Exhibit V.4.

WHEREAS, on May 10, 2018, after a duly noticed public hearing, the Commission reviewed and considered the Final Environmental Impact Report for the Central SoMa Plan ("Final EIR") and found the Final EIR to be adequate, accurate, and objective, thus reflecting the independent analysis and judgment of the Department and the Commission, and that the summary of comments and responses contained no significant revisions to the Draft EIR, and by Motion No. 20182 certified the Final EIR for the Central SoMa Plan as accurate, complete, and in compliance with CEQA, the CEQA Guidelines, and Chapter 31 of the San Francisco Administrative Code.

WHEREAS, on May 10, 2018, by Resolution No. 20183, the Commission approved CEQA Findings, including a statement of overriding considerations, and adoption of a Mitigation Monitoring and Reporting Program ("MMRP"), under Case No. 2011. 1356E, for approval of the Central SoMa Plan.

WHEREAS, on May 10, 2018, the Commission conducted a duly noticed public hearing at a regularly scheduled meeting on the Implementation Program.

WHEREAS, Planning Department staff recommends adoption of this Resolution adopting and recommending that the Board of Supervisors approve the Implementation Program.

NOW, THEREFORE, BE IT RESOLVED, that the Commission adopts and incorporates by reference as though fully set forth herein the CEQA Findings set forth in Commission Resolution No. 20183.

AND BE IT FURTHER RESOLVED, that the Commission adopts and incorporates by reference as though fully set forth herein the Mitigation Monitoring and Reporting Program, the requirements of which are made conditions of this approval.

AND BE IT FURTHER RESOLVED, that the Commission finds from the facts presented that the public necessity, convenience, and general welfare require the proposed Implementation Program as set forth in Planning Commission Resolution No. 20188.

**AND BE IT FURTHER RESOLVED,** that the Commission finds that the proposed Implementation Program is in general conformity with the General Plan as set forth in Planning Commission Resolution No. 20184.

AND BE IT FURTHER RESOLVED, that the Commission finds that the proposed Implementation Program is in general conformity with Planning Code Section 101.1 as set forth in Planning Commission Resolution No. 20184.

AND BE IT FURTHER RESOLVED, that the Planning Commission finds that the proposed Implementation Program, hereto attached as Exhibit V.3, is necessary to implement the Central SoMa Plan and that the implementation strategies expressed in the document are appropriate based on the Goals, Objectives, and Policies of the Plan.

AND BE IT FURTHER RESOLVED, that the Commission recommends that the Board of Supervisors consider the attached Implementation Program as part of its action on legislation related to the Central SoMa Plan.

I hereby certify that the foregoing Resolution was adopted by the Commission at its meeting on May 10, 2018.

Jonas P. Ionin

Commission Secretary

AYES:

Hillis, Melgar, Fong, Johnson, Koppel, Moore, Richards

NOES:

None

ABSENT:

None

ADOPTED:

May 10, 2018

## **EXHIBIT V.3 –**IMPLEMENTATION PROGRAM

## **EXHIBIT V.3A -**DRAFT IMPLEMENTATION MATRIX

#### **CENTRAL SOMA PLAN IMPLEMENTATION MATRIX**

#### GOAL #1 - ACCOMMODATE A SUBSTANTIAL AMOUNT OF JOBS AND HOUSING

#	<b>OBJECTIVE</b>	#	POLICY	#	IMPLEMENTATION MEASURE	IMPLEMENTATION MECHANISM	TIMELINE	LEAD AGENCY
1.1	Ensure there is sufficient land area where space for jobs and housing can be built	1.1.1	Retain zoning that supports capacity for new jobs and housing	1.1.1.1	Maintain existing MUG, SoMA NCT, and South Park zoning. Convert MUO zoning to CMUO zoning.	Ongoing implementation of existing Zoning Map	Complete	Planning
		1.1.2	Limit zoning that restricts capacity for development	1.1.2.1	Change SLI, SALI, WSMUO, and RED zoning to CMUO zoning.	Zoning Map amendment	Upon Plan adoption	Planning
1.2	Ensure that developable land has, collectively, sufficient capacity for jobs and housing	1.2.1	Set height limits on parcels as appropriate to fulfill this Objective	1.2.1.1	Increase height limits from existing to proposed.	Zoning Map amendment	Upon Plan adoption	Planning
		1.2.2	Allow physical controls for height, bulk, setbacks, and open space to determine density	1.2.2.1	Remove Floor Area Ratio (FAR) limits on non-residential buildings.	Planning Code amendment	Upon Plan adoption	Planning

#### GOAL #2 - MAINTAIN THE DIVERSITY OF RESIDENTS

#	OBJECTIVE	#	POLICY	<b>#</b>	IMPLEMENTATION MEASURE	IMPLEMENTATION MECHANISM	TIMELINE	LEAD AGENCY
2.1	Maintain the existing stock of housing	2.1.1	Continue implementing controls that maintain the existing supply of housing	2.1.1.1	Continue implementing unit merger and demolition controls.	Ongoing implementation of the Planning Code	Ongoing	Planning
				2.1.1.2	Continue enforcing restrictions on conversion of units to hotels rooms, including Short Term Rentals.	Ongoing implementation of the Planning and Administrative Codes	Ongoing	Office of Short Term Rentals
				2.1.1.3	Continue implementation strategies to ensure livability of units – particularly Single Room Occupancy housing (SROs).	Ongoing implementation of the Administrative Code	Ongoing	Department of Public Health
2.2	Maintain the affordability of the existing stock of housing	2.2.1	Continue implementing controls and strategies that help maintain the existing supply of affordable housing	2.2.1.1	Continue enforcing rent control and eviction protection regulations.	Ongoing implementation of the Administrative Code	Ongoing	Rent Board and Mayor's Office of Housing and Community Development (MOHCD)
				2.2.1.2	Continue implementing funding strategies such as the Rental Assistance Demonstration program and rehabilitation loans for affordable buildings.	Ongoing implementation of MOHCD programs	Ongoing	MOHCD

#	OBJECTIVE	#	POLICY	#	IMPLEMENTATION MEASURE	IMPLEMENTATION MECHANISM	TIMELINE	LEAD AGENCY
		2.2.2	Support the conversion of existing housing into permanently affordable housing	2.2.2.1	Continue implementing the City's Small Sites program.	Ongoing implementation of MOHCD programs	Ongoing	MOHCD
				2.2.2.2	Continue to enable new development to satisfy their affordable housing requirements supporting the conversion of existing housing into permanently affordable housing.	Ongoing implementation of the Planning Code	Ongoing	MOHCD
3	Ensure that at least 33 percent of new housing is affordable to very low, low, and moderate-income households	2.3.1	Set affordability requirements for new residential development at rates necessary to fulfill this Objective	2.3.1.1	Set the percentage of affordable housing by Central SoMa Public Benefits Tiers in accordance with the City's requirements for below- market rate units, specified in Planning Code Section 415.	Ongoing implementation of the Planning Code	Ongoing	Planning
		2.3.2	Require contribution to affordable housing from commercial uses	2.3.2.1	Continue requiring contribution from commercial developments through the Jobs-Housing Linkage Fee.	Ongoing implementation of the Planning Code	Ongoing	Planning
		2,3.3	Ensure that affordable housing revenue generated in Central SoMa stays in the neighborhood	2.3.3.1	Require affordable housing revenue generated by the Central SoMa Plan to be expended within the boundaries of SoMa (Market Street, the Embarcadero, King Street, Division Street, and South Van Ness Avenue).	Planning Code amendment	Upon Plan adoption	Planning
Marie America America				2.3.3.2	Allow the application of the "land dedication" option for both residential and non-residential development.	Planning Code amendment	Upon Plan adoption	Planning
					For residential development, the land dedication requirement would be equivalent to 45% of the potential Gross Floor Area that could be provided on the principal site.			
					For non-residential development, the land dedication would be based on an appraisal of land value.			
					For all sites, the requirements and rules for land dedication projects stipulated in Planning Code Section 419.5(2) would apply.			
		2.3.4	Allow affordable housing sites to sell any unused development rights	2.3.4.1	Add affordable housing sites to list of sites eligible for the Transfer of Development Rights program (as discussed in Implementation Measure 7.5.2.1).	Planning Code amendment	Upon Plan adoption	Planning
4	Support housing for other households that cannot afford market rate housing	2.4.1	Continue implementing strategies that support the development of "gap" housing	2.4,1.1	Apply ongoing strategies for creating middle-income housing, such as funding created through 2015's Proposition A, down payment assistance loan programs, and the middle-income housing requirements imposed by June 2016's Proposition C and subsequent Board actions.	Ongoing application of funds and requirements	Ongoing	MOHCD, Planning
5	Support housing for a diversity of household sizes	2.5.1	Continue requiring a diversity of family sized units	2.5.1.1	Require that new development provide at least 40% two-bedroom, 30% three-bedroom units, or 35% two or more bedrooms with at least 10% containing three or more bedrooms.	Planning Code amendment	Upon Plan adoption	Planning
		2.5.2	Continue to incentivize rental units	2.5.2.1	Continue implementing the requirements of Section 415 that include lower requirements for rental projects than for-sale projects.	Ongoing implementation of the Planning Code	Ongoing	Planning

#	OBJECTIVE	#	POLICY	#	IMPLEMENTATION MEASURE	IMPLEMENTATION MECHANISM	TIMELINE	LEAD AGENCY
2.6	Support the schools, child care, and community services that serve local residents	2.6.1	Help fund public schools	2.6.1.1	Continue implementing the Schools Impact Fee.	Ongoing implementation of existing Planning Code requirements	Ongoing	San Francisco Unified School District
				2.6.1.2	Fund provision of supplemental services at Bessie Carmichael School	Ongoing funding from CFD	As funding accrues	SFUSD
		2,6.2	Help facilitate the creation of child care facilities	2.6.2.1	Continue implementing the Child Care Impact Fee and Eastern Neighborhoods Impact Fee.	Ongoing implementation of existing Planning Code requirements	Ongoing	Planning
1		2.6.3	Help facilitate the creation of new community services	2.6.3.1	Create a new Community Services Impact Fee (for specific requirements, see the "Requirements for New Development" document). New development will be given the option to provide community facilities directly via an In-Kind Agreement with the City instead of paying the fees.	Planning Code amendment	Upon Plan adoption	Planning

#### GOAL #3 - FACILITATE AN ECONOMICALLY DIVERSIFIED AND LIVELY JOBS CENTER

#	GEJECTIVE	#	POLICY	#	IMPLEMENTATION MEASURE	IMPLEMENTATION MECHANISM	TIMELINE	LEAD AGENCY
3.1	Ensure the Plan Area accommodates significant space for job growth	3.1.1	Require non-residential development on large parcels	3.1.1.1	On parcels larger than 30,000 square feet south of Harrison Street require that two-thirds of new development below 160 feet in height be non-residential.	Planning Code amendment	Upon Plan adoption	Planning
1		3.1.2	Limit restrictions on non-residential development	3.1.2.1	Change MUR zoning to be CMUO zoning east of 5 <sup>th</sup> Street, change MUR to MUG Zoning west of 5 <sup>th</sup> Street, change WSMUG zoning to CMUO zoning, and change RED to CMUO zoning south of Harrison Street	Zoning Map amendment	Upon Plan adoption	Planning
		3.1.3	Support living wage jobs across all sectors	3.1.3.1	Continue implementing City job training programs as well as hiring strategies such as Local Hire and First Source,	Ongoing implementation of City programs	Ongoing	Office of Economic and Workforce Development (OEWD)
				3.1.3.2	Seek new strategies to facilitate living wage jobs, such as implementation of a 2017's California Assembly Bill 73 via a Housing Sustainability District in Central SoMa.	Planning Code amendment	Ongoing	Planning, OEWD
3.2	Support the growth of office space	3.2.1	Facilitate the growth of office	3.2.1.1	See Implementation Measure 3.1.1.1.	Planning Code amendment	Upon Plan adoption	Planning

a i	OBJECTIVE	#	POLICY	#	IMPLEMENTATION MEASURE	IMPLEMENTATION MECHANISM	TIMELINE	LEAD AGENCY
3.3	Ensure the removal of protective zoning does not result in a loss of PDR in the Plan Area	3.3.1	Maintain zoning that restricts non-PDR development in certain locations	3.3.1.1	Maintain SALI zoning between 4 <sup>th</sup> and 6 <sup>th</sup> Streets and Harrison and Bryant Streets.	Ongoing implementation of existing Zoning Map	Upon Plan adoption	Planning
		3.3.2	Limit conversion of PDR space in formerly industrial districts	3.3.2.1	Maintain existing PDR replacement requirements contained in Planning Code Section 202.8.	Ongoing implementation of the Planning Code	Upon Plan adoption	Planning
		3.3.3	Require PDR space as part of large commercial development	3.3.3.1	In new office developments of greater than 50,000 square feet, require new PDR, via one of the following options:  • Build PDR on-site to whichever amount is greater: the amount required by Code Section 202.8 or 40% of the lot area. Exempt from land area for purposes of calculating the FAR any land dedicated to affordable housing or publicly accessible open space fully open to the sky.	Planning Code amendment	Upon Plan adoption	Planning
					Build net new PDR off-site at 1.5 times the on-site requirement. This PDR can be built anywhere in SoMa (Market, Embarcadero, South Van Ness, 13 <sup>th</sup> St, Division St, China Basin).  Preserve existing PDR space at 2.0 times the on-site requirement. This PDR can be preserved anywhere in SoMa not zoned SALI after Plan adoption (Market Street, the Embarcadero, Division Street, and South Van Ness Avenue).			
				3.3.3.2	Explore the potential for development to meet their PDR requirement through an in-lieu fee to the City to be used for the construction of new PDR and preservation/retention of existing PDR space.	Planning Code amendment	Ongoing	OEWD
		3.3.4	Provide incentives to fund, build, and/or protect PDR	3.3.4.1	Require ground floor ceiling heights of 17 feet for PDR uses.	Planning Code amendment	Upon Plan adoption	Planning
				3.3.4.2	Continue technical support and strategic programs and agreements that support the growth of PDR businesses and the development of new PDR space.	Ongoing implementation of City programs	Ongoing	OEWD
				3.3.4.3	Continue implementing the 1% Art Program, including the option for development to participate in the Public Art Trust.	Ongoing implementation of City programs	Ongoing	Arts Commission
3.4	Facilitate a vibrant retail environment that serves the needs of the community	3.4.1	Allow retail throughout the Plan Area	3.4.1.1	Continue allowing retail in all zoning districts.	Ongoing implementation of the existing Planning Code	Ongoing	Planning
		3.4.2	Require ground-floor retail along important streets	3.4.2.1	Maintain retail requirements along 4th Street between Townsend and Bryant.	Ongoing implementation of the existing Planning Code	Ongoing	Planning

#	OBJECTIVE	#	Policy	#	IMPLEMENTATION MEASURE	IMPLEMENTATION MECHANISM	TIMELINE	LEAD AGENCY
,				3.4.2.2	Require retail on following streets:	Planning Code amendment	Upon Plan adoption	Planning
				1000	• 2nd Street on the west side between Dow Place and Townsend Street;			
					• 3 <sup>rd</sup> Street between Folsom Street and Townsend Street;			
					• 4th Street between Bryant St and Folsom St;			
					• Folsom Street between 4th and 6th;			
					Brannan Street between 4 <sup>th</sup> Street and 5 <sup>th</sup> Street;			
					• Townsend Street on the north side between 2nd Street and 4th Street.			
The second state of the se		3.4.3	Support local, affordable, community-serving retail	3.4.3.1	Ban formula restaurants and bars. Require other formula retail uses to attain a Conditional Use Permit throughout the Plan Area.	Planning Code amendment	Upon Plan adoption	Planning
				3.4.3.2	For development on lots greater than 20,000 square feet, require micro retail units (1,000 sqft or less) of one for every 20,000 square feet of lot area (rounding to the nearest unit).	Planning Code amendment	Upon Plan adoption	Planning
				3.4.3.3	Continue banning stand-alone big box retail.	Ongoing implementation of the existing Planning Code	Ongoing	Planning
3.5	Support development of hotels	3.5.1	Allow hotels throughout the growth-oriented parts of the Plan Area	3.5.1.1	Continue permitting small hotels in the WSMUO District. Permit hotels in the MUG and CMUO with a Conditional Use.	Planning Code amendment	Upon Plan adoption	Planning
				3.5.1.2	Support the development of one or-more large (>500 room) hotels in the vicinity of the Moscone Convention Center.	City engagement with private developers during entitlement process	Ongoing	OEWD
3.6	Recognize the importance of nightlife uses in creating a complete neighborhood	3.6.1	Allow nightlife where appropriate	3.6.1.1	Continue allowing restaurants and bars throughout the Plan Area, as controlled by district.	Ongoing implementation of the existing Planning Code	Ongoing	Planning
				3.6.1.2	Continue permitting nighttime entertainment uses as-of-right in those areas being converted from SALI to CMUO and WSMUO.	Planning Code amendment	Upon Plan adoption	Planning

#### GOAL #4 - PROVIDE SAFE AND CONVENIENT TRANSPORTATION THAT PRIORITIZES WALKING, BICYCLING, AND TRANSIT

Ħ	OBJECTIVE	#	POLICY	#	IMPLEMENTATION MEASURES	IMPLEMENTATION MECHANISM	TIMELINE	LEAD AGENCY
4.1	Provide people walking a safe, convenient, attractive environment on all the streets in the Plan Area	4.1.1	Ensure streets throughout the Plan Area are designed in accordance with the City's Vision Zero policy.	4.1.1.1	Undertake a comprehensive complete streets plan for all of the major streets in the Plan Area (i.e., 3rd, 4th, 5th, 6th, Howard, Folsom, Harrison, Bryant, Brannan, and Townsend Streets). This strategy should incorporate pedestrian, bicycle, and transit improvements designed in accordance with the City's Vision Zero policy. Designs should incorporate on- and off-street loading needs and emergency vehicle access. Dedicate funding towards the planning and construction of recommended improvements through the Transportation Sustainability Fee (TSF), Eastern Neighborhoods Impact (EN) Fee, and/or a Mello-Roos Community Facilities District (CFD).	Designed by the City with community input, adopted by legislation from San Francisco Municipal Transportation Agency (SFMTA) and San Francisco Department of Public Works (DPW), and implemented by a combination of the City and new development (through meeting the Better Streets Plan and/or In-Kind Agreements with the City)	Ongoing, as funding accrues, as prioritized through City and community processes	San Francisco Municipal Transportation Agency (SFMTA), San Francisco Department of Public Works (DPW), Planning
		4.1.2	Ensure sidewalks on major streets meet Better Streets Plan standards	4.1.2.1	See Implementation Measure 4.1.1.1.			
		Principal and Associated as a second and a s		4.1.2.2	Require a five-foot setback on all development on 4th Street south of Bryant Street. This setback must occur at the ground floor, and have minimum height of 25 feet.	Planning Code amendment	Upon Plan adoption	Planning
		4.1.3	Prohibit new curb cuts on key major streets and limit them elsewhere	4.1.3.1	Ban curb cuts within the Plan Area on all of Folsom, Brannan, Townsend, 2nd, 3rd, 4th, and 6th Streets, and any blocks of Howard Street that are one-way; require a Conditional Use permit for curb cuts for all other major streets in the Plan Area.	Planning Code amendment	Upon Plan adoption	Planning
		4.1.4	Provide signalized crosswalks across major streets	4.1.4.1	See Implementation Measure 4.1.1.1.	<u>i</u>		
		4.1.5	Ensure there are crosswalks at all signalized intersections	4.1.5.1	See Implementation Measure 4.1.1.1.			
		4.1,6	Ensure there are safe intersections at freeway ramps	4.1.6.1	Work with Caltrans to redesign or improve intersections at freeway ramps.	Intergovernmental coordination	Within 5 years of Plan adoption	SFMTA, San Francisco County Transportation Authority (SFCTA)
		4.1.7	Provide corner sidewalk extensions to enhance pedestrian safety at crosswalks, in keeping with the Better Streets Plan	4.1.7.1	Implement strategies identified through the City's Walk First and Vision Zero programs, as well as additional strategies identified in the complete streets plan discussed in Implementation Measure 4.1.1.1.	Walk First and Vision Zero programs; also Implementation Measure 4.1.1.1.	Ongoing	SFMTA

#	OBJECTIVE	#	POLICY	#	IMPLEMENTATION MEASURES	IMPLEMENTATION MECHANISM	TIMELINE	LEAD AGENCY
		4.1.8	Ensure safe and convenient conditions on narrow streets and alleys for people walking	4.1.8.1	Undertake a follow-up Narrow Streets and Alleys Strategy, and implement recommendations adopted by that Strategy, as well as additional strategies identified in the complete streets plan discussed in Implementation Measure 4.1.1.1.	Community planning effort; also Implementation Measure 4.1.1.1.	Start process within two years of Plan Adoption	Planning, DPW
		4.1.9	Ensure there are street trees and street furnishings on sidewalks wherever possible, in keeping with the Better Streets Plan	4.1.9.1	Ongoing implementation of street tree requirements in the Planning Code, as well as additional strategies identified in the complete streets plan discussed in Implementation Measure 4.1.1.1.	See Implementation Measure	4.1.1.1.	
		4.1.10	Expand the pedestrian network wherever possible through creation of new narrow streets, alleys, and mid-block connections	4.1,10,1	Continue implementing the existing requirements for development on large lots.	Application of existing Planning Code requirements, with further guidance in the Central SoMa Key Site Guidelines	Ongoing	Planning
				4.1.10.2	Prioritize the creation of new connections wherever possible through acquisitions and/or easements on private lots (as part of Implementation Measure 4.1,7.1).	Community planning effort	Start process within 12 months of Plan Adoption	Planning
AN PARTY LINE AND AN ADDRESS OF THE PARTY LINE AND ADDRESS OF THE		4.1.11	Use public art, lighting, and other amenities to improve the pedestrian experience beneath elevated freeways	4.1.11.1	See Implementation Measure 4.1.1.1			
				4.1.11.2	Continue working with Caltrans to facilitate these improvements on their property.	Intergovernmental coordination	Ongoing	Office of Economic and Workforce Development (OEWD), Planning
100				4.1.11.3	Encourage projects to dedicate their 1% for art requirements to the Arts Trust, and the City to dedicate this funding for art in this area.	City engagement with private developers during entitlement process	Ongoing	Planning , Arts Commission
4.2	Make cycling a safe and convenient transportation option throughout the Plan Area for all ages and abilities	4.2.1	Ensure that the bicycle network is in accordance with the City's Vision Zero policy and Bicycle Strategy.	4.2.1.1	Implement the recommendations of the City's Bicycle Plan designed in accordance with the City's Vision Zero policy.	Implementation of the Bicycle Plan and Vision Zero programs	Ongoing	SFMTA

#	<b>OBJECTIVE</b>	#	POLICY	#	IMPLEMENTATION MEASURES	IMPLEMENTATION MECHANISM	TIMELINE	LEAD AGENCY
		4.2.2	Minimize gaps in the existing bicycle network by providing bicycle routes through the Plan Area, designed for safety in accordance with the City's Vision Zero policy and Bicycle Strategy.	4.2.2.1	See Implementation Measure 4.1.1.1.	Implementation of the Bicycle Plan and Vision Zero programs	Ongoing, as funding accrues, as prioritized through City and community processes	SFMTA
		4.2.3	Provide additional bicycle infrastructure, such as bicycle parking, to support ridership	4.2.3.1	Continue implementing bicycle parking regulations in buildings.	Application of existing Planning Code requirements	Ongoing	Planning
				4.2.3.2	Support the implementation and expansion of Bay Area Bike Share.	Application of existing SFMTA process	Ongoing	SFMTA
				4.2.3.3	Support the creation of bicycle parking facilities on streets and sidewalks, as appropriate.	Application of existing SFMTA process	Ongoing	SFMTA, Planning
4.3	Ensure that transit serving the Plan Area is adequate, reliable and pleasant	4,3,1	Provide a robust network of lanes that are exclusively for transit	4.3.1.1	Implement transit lanes identified by the Muni Forward Program, as well as additional strategies identified in the complete streets plan discussed in Implementation Measure 4.1.1.1.	Implementation of the Muni Froward Program; also Implementation Measure 4.1.1.1.	Ongoing	SFMTA, DPW
		4.3.2	Support funding maintaining a state of good repair of the existing fleet and infrastructure	4.3.2.1	Dedicate funding towards maintaining a state of good repair of the existing fleet and infrastructure through the Transportation Sustainability Fee (TSF), Eastern Neighborhoods Impact (EN) Fee, a new Central SoMa (CS) Fee, and/or a Mello-Roos Community Facilities District (CFD).	The Transportation Sustainability Fee (TSF) and Eastern Neighborhoods Impact Fee (EN Fee) are existing. The Central SoMa (CS) Fee and Mello-Roos Community Facilities District (CFD) would need to be created upon adoption of the Central SoMa Plan	Ongoing	Planning, SFMTA
	2	4.3.3	Support funding to implement Muni Forward	4.3.3.1	Dedicate funding towards implementing the Muni Forward program through the TSF, EN Fee, CS Fee, and/or a CFD.	The TSF and EN Fee are existing. The CS Fee and CFD would need to be created upon adoption of the Central SoMa Plan	Ongoing	Planning, SFMTA
		4.3.4	Support funding to meet future needs for both local and regional transit service to the Plan Area	4.3.4.1	Dedicate funding towards the improvement and expansion of transit through the TSF, EN Fee, CS Fee and/or a CFD.	The TSF and EN Fee are existing. The CS Fee and CFD would need to be created upon adoption of the Central SoMa Plan	Ongoing	Planning, SFCTA, SFMTA
		4.3.5	Study adjustment of transit service program to serve the demand from the increase in jobs and housing in the neighborhood	4.3.5.1	Study the need to revise transit service after a substantial amount of the expected development has occurred.	SFMTA study with community input	After 10 years of Plan adoption	SFMTA

#	OBJECTIVE	1	POLICY	<b>E</b>	IMPLEMENTATION MEASURES	IMPLEMENTATION MECHANISM	TIMELINE	LEAD AGENCY
4.4	Encourage mode shift away from private automobile usage	4.4.1	Limit the amount of parking in new development	4.4.1.1	Within the CMUO District, reduce the amount of parking allowed as follows:  For residential development, set the as-of-right amount at 0.5 spaces per unit, with no potential more.  For all non-residential development, set the maximum amount allowed as follows:  Office: one space for every 3,500 square feet,  Retail: one space for every 1,500 square feet, and  All other uses as currently listed in Planning Code Section 151.1.	Planning Code amendment	Upon Plan adoption	Planning
		4.4.2	Utilize Transportation Demand Management strategies to encourage use of alternatives to the private automobile	4.4.2.1	Implement Transportation Demand Management (TDM) measures required by the Planning Code, removing grandfathering provision for projects that could not be built but for the Central SoMa Plan.	Application of existing Planning Code requirements	Ongoing	Planning
4.5	Accommodate regional, through, and delivery traffic where necessary, but mitigate the impacts of such traffic on local livability and circulation	4.5.1	Maintain the ability of certain streets to accommodate through-traffic while ensuring they meet minimum needs for safety and comfort of all road users	4.5.1.1	Design and construct Bryant and Harrison Streets to accommodate more through traffic than other east-west streets in the Plan Area.	Communily planning efforts	Ongoing, as funding accrues, as prioritized through City and community processes	SFMTA
		4.5.2	Design buildings to accommodate delivery of people and goods with a minimum of conflict	4.5.2.1	Require sponsors of development projects that provide more than 100,000 square feet to prepare a Driveway and Loading Operations Plan (DLOP), and submit the plan for review and approval by the Planning Department and the SFMTA. The DLOP shall focus on reducing potential conflicts between driveway operations, including loading activities, and pedestrians, bicycles and vehicles, and to maximize reliance of on-site loading spaces to accommodate new loading demand. The DLOP shall include consider, at a minimum, loading dock management, large truck access, garage/loading dock attendants, and refuse collection. The DLOP shall also look at designs to separate loading from sensitive land uses as well as building design strategies to better support off-peak and unattended deliveries.	Planning Code amendment	Upon Plan adoption	Planning, SFMTA

#### **GOAL #5 - OFFER AN ABUNDANCE OF PARKS AND RECREATIONAL OPPORTUNITIES**

#	OBJECTIVE	#	POLICY	#	IMPLEMENTATION MEASURE	IMPLEMENTATION MECHANISM	TIMELINE	LEAD AGENCY
5.1	Maximize the benefit provided by existing parks and recreational facilities	5.1.1	Support funding for the rehabilitation of Gene Friend Recreation Center	5.1.1.1	Help fund the rehabilitation and/or rebuild of Gene Friend Recreation Center.	Funding from the Eastern Neighborhoods Impact Fee (EN Fee) and/or a Mello-Roos Community Facilities District (CFD) to supplement other funding processes	As funding accrues, as prioritized through City and community processes	Recreation and Parks Department (RPD)
		5.1.2	Support funding for the activation of Victoria Manalo Draves Park	5.1.2.1	Help fund activation of and/ or capital upgrades to Victoria Manalo Draves Park.	Funding from CFD and/ or EN Fee to support ongoing RPD efforts	As funding accrues, as prioritized through City and community processes	RPD
		5.1.3	Explore funding for rehabilitation of Yerba Buena Gardens	5.1.3.1	Identify appropriate ways to fund the rehabilitation of Yerba Buena Gardens, potentially including funding from the Central SoMa Community Facilities District.	Collaborative process facilitated by the City involving stakeholders in the Yerba Buena area	Ongoing	Department of Real Estate
	AND PRODUCTION OF THE PROPERTY	5.1.4	Explore additional strategies to fund existing parks	5.1.4.1	Ongoingly seek out grants, partnerships, etc.	Ongoing dedicated staff time	Ongoing	RPD
5.2	Create new public parks	5.2.1	Create a new public park in the highest growth portion of the Plan Area	5.2.1.1	Help fund, design, construct, and maintain a new public park on the block bounded by 4th Street, 5th Street, Bryant Street, and Brannan Street.	Funded by EN Fee and CFD, designed through community planning efforts, constructed by City and/or adjacent development	As funding accrues, as prioritized through City and community processes	Planning, RPD
		5.2.2	Create a new linear park along Bluxome Street between 4th Street and 5th Street	5.2.2.1	Help fund, design, construct, and maintain a new public park on Bluxome Street between 4th Street and 5th Street.	Funded from EN Fee, CFD, or off-site POPOS. Designed through community planning efforts. Implemented by the City.	As funding accrues, as prioritized through City and community processes	Planning
		5.2.3	Pursue the creation of a large new park within or near Central SoMa to serve the burgeoning greater SoMa area	5.2,3,1	Dedicate funding towards the creation of a large new park within or near Central SoMa, including site identification and design, and potentially site acquisition and construction pending costs and funding.	Funding from EN Fee or CFD. Designed through community planning efforts. Implemented by the City.	Ongoing, as funding accrues, as prioritized through City and community processes	Planning

#	OBJECTIVE	#	POLICY	#	IMPLEMENTATION MEASURE	IMPLEMENTATION MECHANISM	TIMELINE	LEAD AGENCY
5.3	Create new public recreational opportunities	5.3.1	Increase the amount of public recreation center space, including the creation of a new public recreation center	5.3.1.1	Work with developers of large new projects to explore the potential to locate a new recreational center in their development.	Public/private engagement	Ongoing until completed	Planning
				5.3.1.2	As appropriate, help fund, design, construct, and maintain a public recreation center.	Funding from EN Fee or CFD	Ongoing	RPD
		5.3.2	Develop public recreational facilities under the I-80 freeway	5.3.2.1	Work with Caltrans to lease land at affordable rates for the purpose of building recreational facilities under the freeway.	Intergovernmental process	Upon Plan completion	Planning
				5.3.2.2	As appropriate, help fund, design, construct, and maintain public recreation facilities under the I-80 freeway.	Funding from EN Fee, CFD, or offsite POPOS. Designed through community planning efforts. Implemented by the City.	Ongoing	Planning
5.4	Utilize the street right-of-way for additional green spaces, gathering and recreational opportunities	5.4.1	Where appropriate, promote pedestrian-only or shared-street design concepts for narrow streets, alleys, and mid-block connections	5.4.1.1	Support pedestrian-only or shared streets in new developments required to provide mid-block connections.	Design and review of development projects	Ongoing, as development proposals occur	Planning
		5.4.2	Improve 2nd and Folsom Streets as Green Connections per the City's Green Connections Plan	5.4.2.1	See Implementation Measure 4.1.1.1.			
5.5	Augment the public open space and recreation network with privately-owned public open spaces (POPOS)	5.5.1	Require new non-residential development and encourage residential development to provide POPOS that address the needs of the community	5.5.1.1	Require new non-residential development (exclusive of PDR and Institutional Uses) of 50,000 square feet or more to provide POPOS at a rate of one square foot for every 50 square feet of gross floor area. Require these POPOS to meet certain design standards, in consultation with staff of the Recreation and Parks Department, and incentivize them to provide community space as follows:  • On large sites south of Bryant Street, POPOS must be at grade and open to the sky,	Planning Code amendment	Upon Plan adoption	Planning
					On other sites, POPOS requirements may be met outdoors, indoors, or through an in-lieu fee, with preference for outdoor space, and all on-site space provided at-grade up to the first 15% of lot area			
				ļ	POPOS must be on-site or within 900 feet of the development,			
					POPOS must be open evening and weekends,			
					POPOS must be lined by active uses, and			
		Management of the Control of the Con		And and the state of the state	Every square foot of the following amenities shall reduce required open space by 33%: a playground, community garden, sport court, and/or dog run.			

#	OBJECTIVE	#	POLICY	#	IMPLEMENTATION MEASURE	IMPLEMENTATION MECHANISM	TIMELINE	LEAD AGENCY
				5.5.1.2	Continue enabling residential and non-residential development to have a reduced open space requirement where such open space is publicly accessible	Ongoing implementation of the existing Planning Code	Ongoing	Planning
				5.5.1.3	Review and approve design and operations strategy of proposed POPOS.	Design and review of development projects	Ongoing, as development proposals occur	Planning, RPD
5.6	Ensure the neighborhood's parks and recreation offerings function as a network and complement the facilities of the broader SoMa area	5.6.1	Design the parks and recreational opportunities in a systematic manner to serve the community's needs	5.6.1.1	Develop and implement a parks and recreation strategy for the Plan Area and/or larger South of Market area. This strategy should identify the neighborhood needs in the context of both existing and planned facilities and population. It should also identify locations to meet these needs as new parks and recreational facilities are built and/or rehabilitated.	Community planning effort	Within two years of Plan adoption	Planning, RPD

#### GOAL #6 - CREATE AN ENVIRONMENTALLY SUSTAINABLE AND RESILIENT NEIGHBORHOOD

#	OBJECTIVE	#	POLICY	#	IMPLEMENTATION MEASURE	IMPLEMENTATION MECHANISM	TIMELINE	LEAD AGENCY
6.1	Develop a comprehensive strategy for creating an environmentally sustainable and resilient neighborhood	6.1.1	Create an implementing entity within the City	6.1.1.1	Support the formation of an inter-agency "Central SoMa Sustainability Team" (CSST) to implement Central SoMa's comprehensive environmental and resilience strategy. The team will include the Planning Department, San Francisco Department of the Environment (SFE) and the San Francisco Public Utilities Commission (SFPUC), and other City departments. This team would provide a forum for connecting with residents and community groups, businesses and workers, visitors, developers of new buildings, owners and managers of existing buildings, utilities, potential funders, and other key stakeholders.	Work program of the Central SoMa Sustainability Team	Ongoing	Planning
		6.1.2	Provide guidance to private and public entities	6.1.2.1	Produce a Sustainable Neighborhoods Guide to support the Central SoMa Plan, containing the vision, goals, policies, and implementation measures, as well as best-practice examples and technical resources.	Planning Department's Sustainable City team work program	By Plan adoption	Planning
		6.1.3	Ensure that environmental sustainability and resiliency is considered holistically in public investment decisions	6.1.3.1	The CSST will participate in the City's capital planning processes, including the Interagency Plan Implementation Team (IPIC) and the Streets Design Advisory Team (SDAT). In these roles, the CSST will seek efficiencies and cross-culting strategies that could fulfill multiple goals at once.	Work program of the Central SoMa Sustainability Team	Ongoing	Planning
		6.1.4	Ensure that property owners, developers, and tenants have the opportunity to maximize environmental sustainability and resilience	6.1.4.1	The CSST will participate in the City's design and development review processes, including the Preliminary Project Assessment (PPA) process and the Urban Design Advisory Team (UDAT). The CSST will offer solutions, help reduce barriers, and foster innovation to enable high-performing development.	Work program of the Central SoMa Sustainability Team	Ongoing	Planning

#	OBJECTIVE	#	POLICY	#	IMPLEMENTATION MEASURE	IMPLEMENTATION MECHANISM	TIMELINE	LEAD AGENCY
				6.1.4.2	The CSST will undertake all relevant outreach and engagement to property owners to inform them about opportunities and encourage them to increase the environmental sustainability and resilience of their buildings and their occupants.	Work program of the Central SoMa Sustainability Team	Ongoing	San Francisco Department of the Environment (SFE)
		6.1.5	Continue to evolve the requirements and recommendations with changing needs and technologies	6.1.5.1	Monitor environmental conditions and trends, and evolving technologies and other strategies to fulfill the vision and goals of the Central SoMa Plan.	Work program of the Central SoMa Sustainability Team	Ongoing	Planning
6.2	Minimize greenhouse gas emissions	6.2.1	Maximize energy efficiency in the built environment	6,2.1.1	For new and existing buildings, continue implementing the energy efficiency requirements of San Francisco's Green Building Code and the California Building Code Standards ("Title 24").	Ongoing implementation of the San Francisco Green Building Code and California Title 24	Ongoing	Department of Building Inspection (DBI), SFE
				6.2.1.2	Provide information to new development proposals on how to increase energy efficiency beyond current requirements.	Inclusion in the Sustainable Neighborhoods Guide	At PPA and subsequent project review	Planning, SFE
				6.2.1.3	Provide information to existing building owners about energy retrofit programs.	Inclusion in the Sustainable Neighborhoods Guide	At annual benchmarking and 5-year audit requirements	SFE
				6.2.1.4	Explore requiring energy use intensity (EUI) estimates for new development.	Work program of the Central SoMa Sustainability Team	Within two years of Plan adoption	SFE
				6.2.1.5	Support SFPUC's ongoing LED upgrades of its streetlights throughout the District.	Ongoing SFPUC work program	Upon Plan adoption	San Francisco Public Utilities Commission (SFPUC)
				6.2.1.6	Support the replacement and/or conversion of streetlights to LED as part of the Central SoMa complete streets upgrades (See Implementation Measure 4.1.1.1).	See Implementation Measure 4.1.1.	Ongoing, as funding accrues, as prioritized through City and community processes	San Francisco Municipal Transportation Agency (SFMTA), San Francisco Department of Public Works (DPW), Planning
				6.2.1.7	Explore upgrades to street lighting not planned for conversion through either SFPUC's current LED program or the Central SoMa Plan complete streets upgrades.	Work program of the Central SoMa Sustainability Team	Within two years of Plan adoption	DPW, MTA
		6.2.2	Maximize onsite renewable energy generation	6.2.2.1	Implement existing requirements on new development and major alterations for installation and operation of rooftop solar energy generation and/or solar thermal hot water systems.	Ongoing implementation of the existing Environment Code and Green Building Code	Required for development applications received after December 31, 2016	DBI
				6.2.2.2	Expand current solar requirements to all new development up to 160 feet tall, regardless of number of occupied floors.	Planning Code amendment	Upon Plan adoption	Planning

# OBJECTIVE	#.	POLICY	#	IMPLEMENTATION MEASURE	IMPLEMENTATION MECHANISM	TIMELINE	LEAD AGENCY
			6.2.2.3	Explore strategies to increase onsite renewable energy generation and/or solar thermal hot water systems beyond current minimums; including, increased roof-top productivity, building facades, and other innovations.	Work program of the Central SoMa Sustainability Team and inclusion in the Sustainable Neighborhoods Guide	Within two years of Plan adoption	SFE
			6.2.2.4	Provide information to existing building owners about funding opportunities for solar energy generation systems, as well as opportunities to combine living roofs with solar systems to increase performance and co-benefits.	Inclusion in the Sustainable Neighborhoods Guide	At annual benchmarking and 5-year audit requirements	SFE
	:		6.2.2.5	Design and implement solar projects on key public sites, in coordination with a better roof program.	Work program of the Central SoMa Sustainability Team	Within two years of Plan adoption	SFPUC
	6.2.3	Satisfy 100 percent of electricity demand using greenhouse gas-free power supplies	6.2.3.1	After maximizing efficiency measures and/or on-site renewable energy generation, require all remaining electricity demand in new development (and major renovations) to come from 100% greenhouse gas-free electricity sources.	Planning Code amendment	Upon Plan adoption	Planning
			6.2.3.2	Provide existing buildings with information on green power purchase options.	Inclusion in the Sustainable Neighborhoods Guide	At annual benchmarking and 5-year audit requirements	SFE
	6.2.4	Explore strategies to reduce fossil fuel use in buildings	6.2.4.1	Explore fossil-free energy building standards and requirements for Central SoMa that either eliminate or greatly reduce fossil free use (e.g., natural gas). As feasible, develop zero-carbon (net zero) building guidelines and program.	Work program of the Central SoMa Sustainability Team	Within two years of Plan adoption	SFE
			6.2.4.2	Conduct a district energy infrastructure feasibility study focusing on major development sites.	Work program of the Central SoMa Sustainability Team	Within two years of Plan adoption	Planning, SFE
			6.2.4.3	Continue interagency and private sector initiative to identify appropriate locations and funding for district energy systems, as informed district energy feasibility study.	Work program of the Central SoMa Sustainability Team	Ongoing	Planning, SFE
	6.2.5	Minimize transportation-based greenhouse gas emissions	6.2,5,1	Support the reduction of vehicle miles travelled through dense development patterns, robust transit service, and walkable and bikeable neighborhoods (see Implementation Measures in Goal 1 and Goal 4).	See Implementation Measures in Goal 1 and Goal 4	Ongoing	Planning, SFMTA
			6.2.5.2	Meet citywide requirements for electrical distribution and service capacity standards that support electrical vehicle (EV) charging in off-street parking spaces, in new development and major renovations.	Ongoing implementation of the Green Building Code	Ongoing	SFE
			6.2.5.3	Explore requirement for installing EV plug-in stations at off-street loading docks in new and existing development that eliminates delivery trucks idling emissions.	Work program of the Central SoMa Sustainability Team	Within two years of Plan adoption	SFE
			6.2.5.4	Explore a program to plan and install EV charging stations in publicly accessible parking spaces (on-street and off-street) throughout Central SoMa.	Work program of the Central SoMa Sustainability Team	Within two years of Plan adoption	SFE

#	OBJECTIVE	#	POLICY	#	IMPLEMENTATION MEASURE	IMPLEMENTATION MECHANISM	TIMELINE.	LEAD AGENCY
				6.2.5.5	Explore the potential of vacuum systems for refuse materials management on multi-building/district-scale development sites, in part to significantly reduce refuse hauling noise and emissions impacts by minimizing material pick-up locations and frequency.	Work program of the Central SoMa Sustainability Team	Within three years of Plan adoption	SFE
6.3	Minimize water waste	6.3.1	Efficiently use potable water	6.3.1.1	Continue implementing existing City requirements for water efficiency and conservation in new development.	Green Building Code	Ongoing	SFPUC
		The second secon	,	6.3.1.2	Continue to explore opportunities to increase water use efficiency and conservation in new and existing development and open spaces.	Inclusion in the Sustainable Neighborhoods Guide	Within two years of Plan adoption	SFPUC
		6.3.2	Increase non-potable water use in buildings	6.3,2.1	Implement the Non-Potable Ordinance:	Ongoing implementation of the Health Code	Ongoing	SFPUC
					Require non-potable treatment systems in new developments     250k square feet or larger, leveraging all available non-potable     water sources (rainwater, graywater: showers and laundry, and     foundation drainage) for maximum reuse for irrigation and toilet     flushing, and			
					Continue implementing existing City requirement that all new development 40,000 square feet and larger conduct a Water Balance Study considering non-potable water capture and use.			
				6.3.2.2	Explore opportunities for maximizing non-potable water use in building cooling systems.	Inclusion in the Sustainable Neighborhoods Guide	Within two years of Plan adoption	SFPUC
				6.3.2.3	Encourage and facilitate the development of district, multi-project scale non-potable water systems:	Inclusion in the Sustainable Neighborhoods Guide	Ongoing	SFPUC
					Continue to increase awareness and reduce barriers to district- scale systems,			
					Continue to provide technical guidance to interested project sponsors, and			
					<ul> <li>Consider augmenting the currently required Water Balance Study to consider potential synergies between properties; i.e., projects 250,000 square feet and greater consider expanding systems to support neighboring projects, and projects of less than 250,000 square consider if adjacent projects are developing non-potable systems to which they might connect.</li> </ul>			
		6.3.3	Increase non-potable water use in parks, open spaces, sidewalks, and streets	6.3.3.1	Fund the planning, design, and construction of non-potable water collection, treatment, and storage systems as part of Central SoMa's major public park and open space projects that eliminate their use of potable water for irrigation, while supporting neighborhood flood resilience.	Planned as part of the Central SoMa sea level rise and flood management strategy (see Implementation Measures 6.6.1.1)	Within 10 years of Plan adoption	SFPUC
				6.3.3.2	Fund the planning, design, and construction of sufficient non-potable water filling stations to satisfy all street cleaning needs in the District.	Work program of the Central SoMa Sustainability Team	Within two years of Plan adoption	Planning

#	OBJECTIVE	#	POLICY	#	IMPLEMENTATION MEASURE	IMPLEMENTATION MECHANISM	TIMELINE	LEAD AGENCY
6.4	Support biodiversity, access to nature, and a healthy ecosystem	6.4.1	Maximize greening of parks, streets, and other publicly- accessible spaces	6.4.1.1	Continue implementing the Urban Forest Master Plan, Green Connections, and other efforts to maximize street trees, sidewalk gardens, and green public spaces.	Ongoing implementation of the Public Works Codes and the Urban Forest Master Plan	Ongoing	DPW
				6.4.1.2	As part of a comprehensive freeway corridor transformation strategy, increase greening and provide habitat areas in and around the freeway.	Work program of the Central SoMa Sustainability Team	Concept Plan within one year of Plan Adoption, implementation phased over 10 years	Planning
				6.4.1.3	Recommend all privately-owned public open spaces (POPOS) to contain greening to the greatest degree possible.	Planning Code amendment	Upon Plan adoption	Planning
		6.4.2	Maximize greening of rooflops and walls	6.4.2.1	Require new development (sites 5,000 square feet and larger, with building heights 160 feet and less) to construct at least 50% of roof area as a living roof, to be designed in a manner that meets applicable non-potable water and stormwater management requirements.	Planning Code Amendment and inclusion in the Sustainable Neighborhoods Guide	Upon Plan adoption	Planning, SFPUC
				6.4.2.2	Fund the planning, design, and construction of at least one "Better Roofs" demonstration project on a highly visible public building, focused on greening and urban agriculture.	Work program of the Central SoMa Sustainability Team	0–5 years from Plan adoption	Planning
	:			6.4.2.3	Encourage "living" walls indoors and outdoors, as part of comprehensive greening strategies and projects that also coordinate with applicable stormwater and non-potable water requirements.	Inclusion in the Sustainable Neighborhoods Guide	Upon Plan adoption	Planning
		6.4.3	Ensure that greening supports habitat and biodiversity	6.4.3.1	For all greening on streets and public open spaces, encourage the use of climate appropriate, habitat supportive, pollution filtering, and non-invasive plants, as well as integrated pest management that meets City standards.	SDAT and DPW review of streets, sidewalks, and open space plans	Ongoing	DPW
				6.4.3.2	For all greening on private roofs and privately-owned public open spaces, require the use of climate appropriate, habitat supportive, pollution filtering, non-invasive plants (as identified in the SF Plant Finder, Bay Friendly Guidelines, or similar tool), and meet the City's Integrated Pest Management Ordinance.	SFPUC review as part of living roof and/or stormwater management approvals	Ongoing	SFPUC
				6.4.3.3	Continue implementing Bird Safe Buildings Standards in new development.	Ongoing implementation of the Planning Code	Ongoing	Planning
				6.4.3.4	Encourage the inclusion of interpretive elements and other public information dissemination on biodiversity, habitat, and nature in POPOS and other publicly accessible open spaces.	Inclusion in the Sustainable Neighborhoods Guide	Upon Plan adoption	SFE
6.5	Improve air quality	6.5.1	Support a reduction in vehicle miles travelled	6.5.1.1	See Implementation Measures in Goal 4.	See Implementation Measures in Goal 4	See Implementation Measures in Goal 4	See Implementation Measures in Goal 4

#	OBJECTIVE	#	POLICY	#	IMPLEMENTATION MEASURE	IMPLEMENTATION MECHANISM	TIMELINE	LEAD AGENCY
		6,5.2	Utilize greening to reduce pollution and heat	6.5.2.1	See Implementation Measures associated with Policies 6.4.1 through 6.4.3.	See Implementation Measures associated with Policies 6.4.1 through 6.4.3	See Implementation Measures associated with Policies 6.4.1 through 6.4.3	See Implementation Measures associated with Policies 6.4.1 through 6.4.3
		6.5.3	Improve the air quality around the freeway	6.5.3.1	As part of a comprehensive freeway corridor transformation strategy, develop and implement air quality improvement measures along the freeway corridor, such as of greening, use of air filtration materials technologies, and other innovations.	Work program of the Central SoMa Sustainability Team	Strategy within one year of Plan adoption, ongoing implementation as funding permits	Planning
		6.5.4	Utilize healthier building materials and technologies that improve indoor and outdoor air quality	6.5.4.1	All new development must meet the highest current City standards for Low Emitting Materials in building interiors.	Ongoing implementation of the Green Building Code	Ongoing	SFE
	Address and the second			6.5.4.2	Require enhanced filtration systems for areas of poor air quality, in accordance with Article 38 of the Health Code.	Ongoing implementation of the Health Code	Ongoing	Planning
				6.5.4.3	Provide examples, resources, and standards, such as the use of pollution filtering building skins and other exterior materials that promote healthier outdoor air.	Inclusion in the Sustainable Neighborhoods Guide	Upon Plan adoption	Planning
				6.5.4.4	Promote the best available control technologies for diesel generators and fire pumps.	Inclusion in the Sustainable Neighborhoods Guide	Upon Plan adoption	SFE
6.6	Maximize flood resilience	6.6.1	Develop a comprehensive sea level rise and flood management strategy for Central SoMa and adjacent at-risk areas	6.6.1.1	Develop a Central SoMa sea level rise and flood management strategy, including:  District-wide hydrology study (extreme storm and 100-year flood flows, considering sea level rise impacts),	Work program of the Central SoMa Sustainability Team	Within one year of Plan adoption	Planning
					Comprehensive plan of optimally sized, located, and prioritized flood management infrastructure, including potential green infrastructure systems in streets and sidewalks, street grade adjustments, floodways, detention basins, and stormwater systems, and     Targeted policies and programs to reduce flood risk.			
And the state of t		6.6.2	Reduce building vulnerability to sea level rise and extreme storms	6.6.2.1	All new development and substantial modifications to existing development should meet the flood resistant building standards of the City's Floodplain Management Ordinance and Building Code, especially as flood hazard maps are updated to reflect precipitation-driven flooding and sea level rise.	Floodplain Management Ordinance and Building Code	Ongoing	City Administrator's Office
				6.6.2.2	Develop and implement flood resistant design guidelines for representative building typologies in Central SoMa that help protect structures while ensuring vibrant/livable sidewalks and streets.	Work program of the Central SoMa Sustainability Team, in collaboration with Sea Level Rise Action Plan implementation	Within one year of Plan adoption	Planning

#	OBJECTIVE	#	POLICY	#	IMPLEMENTATION MEASURE	IMPLEMENTATION MECHANISM	TIMELINE	LEAD AGENCY
		6.6.3	Maximize stormwater and flood management using streets, sidewalks, and open spaces	6.6.3.1	Integrate stormwater and flood management tools into all "complete streets" improvements through both functional landscape elements and street design, according to the Central SoMa sea level rise and flood management atrategy and associated design guidelines.	Integrated into complete streets design and construction (see Implementation Measure 4.1.1.1)	Ongoing (see Implementation Measure 4.1.1.1)	Planning (see Implementation Measure 4.1.1.1)
				6.6.3.2	Integrate stormwater and flood management tools into existing and new open spaces, according to the Central SoMa sea level rise and flood management strategy and associated design guidelines.	Integrated in park design processes (see Implementation Measures 5,2,1,1 through 5,2,4,1)	Ongoing (see Implementation Measures 5.2.1.1 through 5.2.4.1)	Recreation and Parks Department (RPD)
6.7	Maximize earthquake resilience	6.7.1	Ensure the ability of new and existing buildings to withstand a major seismic event	6.7.1.1	Continue implementing Building Code requirements for seismic safety.	Ongoing implementation of the Building Code	Ongoing	DBI
				6,7,1,2	Provide project sponsors with information on latest citywide resilience efforts, such as Resilient SF, the Solar Storage initiative, etc.	Engagement through the PPA and entitlement process	Ongoing	Planning
		6.7.2	Secure sufficient power and water supplies to withstand a 72-hour emergency	6.7.2.1	Consider developing a Central SoMa program for securing emergency on-site power and water capacity, in new private developments, existing buildings, public sites, neighborhood emergency center, etc.	Work program of the Central SoMa Sustainability Team	Within one year of Plan adoption	DBI
6.8	Help achieve zero solid waste	6.8.1	Maximize recycling and composting of solid waste from all buildings	6.8.1.1	Ensure adequate refuse sorting and storage facilities and operations in all buildings to support achieving a target of zero waste, including:  • Enforce current requirements to provide adequate and equally convenient collection, sorting, and storage space for recyclables, compostables, and trash streams, in order to allow the recovery of 100% of a facility's refuse materials, and  • Enforce requirements that all multi-family residential and	Ongoing implementation of the Building Code and Environment Code	Ongoing	DBI, SFE
	,				commercial buildings have on-site staff to facilitate source separation and tenant education.			:
				6.8.1.2	Develop refuse collection and storage design guidelines for Central SoMa's common residential and commercial building typologies.	Inclusion in the Sustainable Neighborhoods Guide	Upon Plan adoption	SFE
		6.8.2	Maximize recycling and reuse of construction and demolition materials	6.8.2.1	Encourage all new development to pursue onsite source separation that facilitates higher recycling rates for construction and demolition debris.	Inclusion in the Sustainable Neighborhoods Guide	Upon Plan adoption	SFE
		6.8.3	Reduce litter in streetscapes and parks	6.8.3.1	Require 3-stream sorting and/or collection systems in privately managed open spaces (POPOS).	Planning Code amendment	Upon Plan adoption	SFE
				6.8.3.2	Explore development of a Central SoMa Litter Waste Abatement Strategy, including public education, facilities, and signage.	Work program of the Central SoMa Sustainability Team	Within three years of Plan adoption	Planning
				6.8.3.3	Help fund neighborhood cleaning efforts.	Ongoing funding from CFD	As funding accrues	DPW

# GOAL #7 - PRESERVE AND CELEBRATE THE NEIGHBORHOOD'S CULTURAL HERITAGE

#	OBJECTIVE	#	POLICY	#	IMPLEMENTATION MEASURE	IMPLEMENTATION MECHANISM	TIMELINE	LEAD AGENGY
7.1	Ensure that the history of the neighborhood is adequately documented	7.1.1	Complete and adopt the historic context statement	7.1.1.1	Not applicable – already adopted.	Motion #0277 of the Historic Preservation Commission	Completed March 2016	Planning
		7.1.2	Complete and adopt the historic resources survey	7.1.2.1	Not applicable – already adopted.	Motion #0277 of the Historic Preservation Commission	Completed March 2016	Planning
7.2	Support the preservation, recognition, and wellbeing of the neighborhood's cultural heritage resources	7.2.1	Facilitate the creation and implementation of a SoMa Pilipinas Cultural Heritage Strategy	7.2.1.1	Staff community process of developing the SoMa Pilipinas Cultural Heritage Strategy.	Ongoing community process culminating in presentations to the Planning Commission, Historic Preservation Commission, and Board of Supervisors	Expected Fall of 2016	Planning
				7.2.1.2	Provide annual funding for social and cultural programming to the broader SoMa community, including the Filipino community.	Funding from CFD	Upon accrual of funds from the CFD	MOHCD
A Company of the Comp		7.2.2	Facilitate the creation and implementation of other social or cultural heritage strategies, such as for the LGBTQ community	7.2.2.1	Support efforts to implement the recommendations of the LGBTQ Historic Context Statement.	Ongoing community and City conversation	Ongoing	Planning
				7.2.2.2	As appropriate, undertake community process of developing a cultural heritage strategy for groups important to the living history of Central SoMa.	Ongoing community and City conversation	Ongoing	Planning
				7.2.2.3	Provide annual funding for social and cultural programming to the broader SoMa community, including the LGBTQ community.	Funding from CFD	Upon accrual of funds from the CFD	MOHCD
7.3	Ensure the neighborhood's tangible and intangible industrial and arts legacy is not lost	7.3.1	Implement strategies that maintain PDR jobs in the neighborhood	7.3.1.1	See implementation measures related to Objective 3.3.	Planning Code amendment	Upon Plan Adoption	Planning
		7.3.2	Support the preservation of buildings and features that reflect the industrial and arts legacy of the neighborhood	7.3.2.1	See implementation measures related to Objectives 7.4, 7.5, and 7.6.	Planning Code amendment	Upon Plan adoption	Planning

#	<u> </u>	Ħ	POLICY	ŧ	IMPLEMENTATION MEASURE	IMPLEMENTATION MECHANISM	TIMELINE	LEAD AGENCY
7.4	Prevent demolition of or insensitive alterations to cultural heritage resources in the built environment	7.4.1	Protect Landmark-worthy cultural heritage properties through designation to Article 10 of the Planning Code	7.4.1.1	Maintain and safeguard properties already designated to Articles 10 and 11 of the Planning Code within the Plan Area.	Ongoing implementation of existing Planning Code requirements	Ongoing	Planning
				7.4.1.2	Designate properties and districts to Article 10 of the Planning Code	Planning Code amendment	Upon Plan adoption and ongoing until complete, with the sequence of additions based on prioritization of the Historic Preservation Commission	Planning
		7.4.2	Protect "Significant" and "Contributory" cultural heritage properties through designation to Article 11 of the Planning Code	7.4:2.1	Expand Article 11 of the Planning Code to include Central SoMa.	Planning Code amendment	Upon Plan adoption	Planning
				7,4.2,2	Reclassify properties and districts to Article 11 of the Planning Code.	Planning Code amendment	Upon Plan adoption	Planning
7.5	Support mechanisms for the rehabilitation and maintenance of cultural heritage properties	7.5.1	Support funding for the rehabilitation of the Old Mint	7.5.1.1	Dedicate funding through a Community Facilities District to support the restoration of the Old Mint.	Requirement of the Community Facilities District	Ongoing, as funding accrues	Planning
		7,5.2	Enable "Significant" and "Contributing" buildings underbuilt per applicable zoning to sell Transferable Development Rights	7.5.2.1	Revise the Transfer of Development Rights (TDR) program to extend to Central SoMa.	Planning Code amendment	Upon Plan adoption	Planning
		7.5.3	Require large new development projects to purchase Transferable Development Rights	7.5.3.1	Require projects to buy TDR (for specific requirements, see the "Requirements for New Development" document). TDR must be purchased from buildings within Central SoMa or public buildings.	Planning Code amendment	Upon Plan adoption	Planning

#	OBJECTIVE	#	POLICY	#	IMPLEMENTATION MEASURE	IMPLEMENTATION MECHANISM	TIMELINE	LEAD AGENCY
		7.5.4	Support additions over wholesale demolition to preserve cultural heritage properties	7.5.4.1	For historic buildings not included in Article 10 or 11, require buildings to explore additions as an alternative to demolition. Only support demolition upon demonstrative proof of the infeasibility of additions. Projects informed through the City's Urban Design Guidelines and the Historic Design Guidelines documents.	Planning Code amendment	Upon Plan adoption	Planning
		7.5.5	Encourage the use of existing strategies and incentives that facilitate the preservation and rehabilitation of designated cultural heritage properties	7.5.5.1	Continue implementing existing programs where appropriate. Such programs include the Mills Act, Federal Rehabilitation Tax Incentives, façade easements, Planning Code exemptions and the use of the California Historic Building Code.	Ongoing promotion and technical support provided by Planning Department's Preservation Planning team.	Ongoing	Planning, Department of Building Inspection (DBI)
7.6	Support retention of fine-grained developed pattern and character- enhancing buildings	7.6.1	Restrict the consolidation of small- and medium-sized lots with character-enhancing buildings	7.6.1.1	Ban the consolidation of lots containing buildings with historic or neighborhood-character buildings (California Historic Resources Status Codes 1, 2, 3, 4, 5, and 6L) where the frontage that could be merged is under 200 feet in length (excepting the frontage along the north side of Perry Street and on small blocks where there is a non-character building on the corner).	Planning Code amendment	Upon Plan adoption	Planning
		7.6.2	Incentivize retention of character-enhancing buildings	7.6.2.1	See Implementation Measure 7.6.1.1			

# GOAL #8 - ENSURE THAT NEW BUILDINGS ENHANCE THE CHARACTER OF THE NEIGHBORHOOD AND THE CITY

#	OBJECTIVE	#	POLICY	#	IMPLEMENTATION MEASURE	IMPLEMENTATION MECHANISM	TIMELINE	LEAD AGENCY
8.1	Ensure that the ground floors of buildings contribute to the activation, safety, and dynamism of the neighborhood	8.1.1	Require that ground floors actively engage the street	8.1.1.1	Continue implementing the existing requirements that buildings be lined with active uses. Revise the definition of "active" to remove offices and to allow PDR on the ground floor if it meets the transparency and fenestration requirements of non-PDR-uses. Expand the definition of frontages to POPOS and mid-block connections.	Planning Code amendment	Upon Plan adoption	Planning
				8.1.1.2	Comply with the City's Urban Design Guidelines (pending adoption) with regards to design of ground floors.	Design review of individual projects	Ongoing	Planning
				8.1.1.3	Require ground floor ceiling heights of 17 feet for non-residential uses.	Planning Code amendment	Upon Plan adoption	Planning

#	OBJECTIVE	( <del>44</del> )	POLICY	#	IMPLEMENTATION MEASURE	IMPLEMENTATION MECHANISM	TIMELINE	LEAD AGENCY
	***************************************	8.1.2	Design building frontages and public open spaces with furnishings and amenities to engage a mixed-use neighborhood	8.1.2.1	Review and support building designs where fixtures, furnishings, art, utilities, and programming at the ground floor or adjacent open space invite and support more active and consistent use of public areas including alleys, open spaces, and sidewalks.	Design review of individual projects	Ongoing	Planning
		8.1.3	Ensure buildings are built up to the sidewalk edge	8.1.3.1	Require that new buildings to be built along the street-facing property line up to the top of the podium, which can be between 65 and 85 feet, with an exception for residential buildings with walk-up units (which should have setbacks in accordance with the Ground Floor Residential Guidelines).	Planning Code amendment	Upon Plan adoption	Planning
		8.1.4	Minimize parking and loading entrances	8.1.4.1	Implement the curb cut controls from Policy 4.1.2.	Planning Code amendment	Upon Plan adoption	Planning
8.2	Ensure that the overall development pattern is complementary to the skyline	8.2.1	Set height limits, bulk controls, and architectural guidelines mindful of important views	8.2.1.1	Set height limits and bulk controls to be complementary to the overall city skyline pattern.	Zoning Map amendment	Upon Plan adoption	Planning
				8.2.1.2	Utilize design and architecture techniques to Central SoMa's tallest buildings to demarcate the 4 <sup>th</sup> and Townsend intersection and to be able to distinguish the area on the skyline.	Design review of individual projects	Ongoing	Planning
8.3	Reinforce the character of Central SoMa as a mid-rise district with tangible "urban rooms"	8.3.1	Set height limits to enable mid-rise development	8.3.1.1	Set height limits along the major streets to facilitate podiums of 65 to 85 feet.	Zoning Map amendment	Upon Plan adoption	Planning
		8.3.2	Require new buildings to reinforce the "urban room"	8.3.2.1	See Implementation Measure 8.1.3.1.	Planning Code amendment	Upon Plan adoption	Planning

# OBJECTIVE	#	POLICY	#	IMPLEMENTATION MEASURE	IMPLEMENTATION MECHANISM	TIMELINE	LEAD AGENCY
	8.3.3	Require buildings whose height exceeds the width of the major streets to step back at the upper stories	8.3.3.1	For buildings 160 feet or less in height, apply "skyplane" to the portion of the building between 85-160 feet, as follows (and as visually conveyed in the "Guide to Site Design" document):	Planning Code amendment	Upon Plan adoption	Planning
	And the same of th			• At 85 feet in height, require a 15 foot setback for at least 60% of each frontage,			
				On the north side of the street:			
				<ul> <li>Height district of 130 feet: Require apparent mass reduction of 50%,</li> </ul>			
				<ul> <li>Height district of 160 feet: Require apparent mass reduction of 70%.</li> </ul>			
				On the south side of the street:			
			and the second s	<ul> <li>Height district of 130 feet: Require apparent mass reduction of 67%,</li> </ul>			:
				<ul> <li>Height district of 160 feet: Require apparent mass reduction of 80%</li> </ul>			
			8.3.3.2	Require setbacks of 15-feet above a height of 85 feet on all sides of the building not facing a public right-of-way.	Planning Code amendment	Upon Plan adoption	Planning
			8.3.3.3	Do not allow any bridges between buildings to be above 130 feet in height.	Planning Code amendment	Upon Plan adoption	Planning
			8.3.3.4	Require the following additional controls to apply when there is a proposed tower (i.e., building over 160 feet) (as visually conveyed in the "Guide to Site Design" document):	Planning Code amendment	Upon Plan adoption	Planning
				When there is an existing tower, the second tower should be at least 115 feet. The distance between towers may be reduced to a minimum of 85 feet if			
				<ul> <li>The difference in the height of the two towers is at least 50 feet,</li> </ul>			
				<ul> <li>The bulk of the second tower is reduced relative to the reduction in tower separation, such that at 85 feet, the maximum tower bulk shall be 10,000 square feet.</li> </ul>			
				<ul> <li>Any tower seeking reduced tower separation will be required to be designed contextually to the other tower, and to maximize apparent distance and architectural differentiation,</li> </ul>			
				• When a tower is adjacent to a building that is between 85 to 160 feet, at least 30 feet separation is required, and			:
				<ul> <li>On lots large enough to contain a building with a tower portion (taller than 160') and a portion between 85 to 160 feet along a street frontage, in addition to these masses needing to be separated by at least 30 feet, these portions should be designed to look like different buildings from the frontage(s).</li> </ul>			

# OBJECTIVE	#	POLICY	#	IMPLEMENTATION MEASURE	IMPLEMENTATION MECHANISM	TIMELINE	LEAD AGENCY
	8.3.4	Limit the distribution and bulk of new towers and focus them at important nodes	8.3.4.1	Limit new buildings greater than 160 feet (i.e., towers) to important nodes, including along the new Central Subway, $5^{th}$ and Howard, $2^{nd}$ and Harrison, and $5^{th}$ and Howard, and $5^{th}$ and Brannan.	Zoning Map amendment	Upon Plan adoption	Planning
			8.3.4.2	Require the following bulk controls for buildings taller than 160 feet (as visually conveyed in the "Guide to Site Design" document):	Planning Code amendment	Upon Plan adoption	Planning
				• Tower bulk controls apply starting at a podium height 85 feet,			
				Above 85 feet, a 15-foot setback will be required along all property lines,			
				<ul> <li>No residential or hotel use allowed to have a floor exceed 12,000 gross square feet,</li> </ul>			T. A. T.
				• The average floor for commercial uses cannot exceed 15,000 gross square feet and no single floor may exceed 17,000 gross square feet,			
	- Land Cappagagara			<ul> <li>For towers 250 feet or more, the upper 1/3 of the tower portion must feature minimum bulk reductions of 15 % of the floorplate and the maximum diagonal of 7.5%. The upper tower bulk reduction shall not be required for any tower for which the overall tower is reduced from the maximum bulk allowance by an equal or greater volume (above a height of 85 feet),</li> </ul>			
				• The maximum horizontal ("plan") dimension of 150 feet, and			
				• The maximum diagonal dimension of 190 feet.			
	8.3.5	Limit heights in areas with a high concentration of historic buildings and areas of unique character	8.3.5.1	Keep height limits as is at South Park, the South End Historic District and the South End Historic District Extension.	Zoning Map amendment	Upon Plan adoption	Planning
			8.3.5.2	Create lower heights on 4 <sup>th</sup> and near Bessie Carmichael Annex.	Zoning Map amendment	Upon Plan adoption	Planning
	8.3.6	Minimize the impact of shadows on public spaces to the extent feasible, balanced with other core objectives	8.3.6.1	Set height limits districts to minimize shadow impacts on South Park, Yerba Buena Gardens, and Bessie Carmichael School's 6th-8th grade campus.	Zoning Map amendment	Upon Plan adoption	Planning
			8.3.6.2	Sculpt new development to the degree possible to minimize shadows on public spaces without unduly impacting development capacity.	Design review of individual projects	Ongoing	Planning
	8.3.7	Utilize new buildings to diminish the dominant presence of the freeway in the neighborhood	8.3.7.1	Raise height limits above the existing 30 feet limits between $2^{\rm nd}$ and $4^{\rm th}$ Streets.	Zoning Map amendment	Upon Plan adoption	Planning

#	OBJECTIVE	#	POLICY	#	IMPLEMENTATION MEASURE	IMPLEMENTATION MECHANISM	TIMELINE	LEAD AGENCY
8.4	Ensure that narrow streets and alleys maintain their intimateness and sense of openness to the sky	8.4.1	Require new buildings facing alleys and narrow streets to step back at the upper stories	8.4.1.1	Maintain existing sun-angle requirements on the south side of eastwest narrow streets (35-feet wide or less).	Ongoing implementation of existing Planning Code requirements	Ongoing	Planning
				8.4.1.2	Extend the sun-angle requirement on the south side of east-west narrow streets (35 feet wide or less) to the south side of north-south narrow streets.	Planning Code amendment	Upon Plan adoption	Planning
				8.4.1.3	Apply skyplane to north side narrow streets (35 feet wide or less) at heights above 35 feet as follows (and as visually conveyed in the "Guide to Site Design" document):	Planning Code amendment	Upon Plan adoption	Planning
					<ul> <li>Height districts of 55 feet and under: require upper stories set back at least 10 feet at the property line above a height equivalent to 1.25 times the width of the abutting alley,</li> </ul>			
					Height district of 65 feet: Require apparent mass reduction of 50%,			
					<ul> <li>Height district of 85 feet: Require apparent mass reduction of 70%,</li> <li>Height district of 130 feet: Require apparent mass reduction of 85%,</li> </ul>			
					For towers, the skyplane controls do not apply, and			
					<ul> <li>For buildings along Perry Street, require upper stories set back at least 10 feet at the property line above a height equivalent to 1.25 times the width of the street.</li> </ul>			:
				8.4.1.4	On streets between 36 and 80 feet in width, apply the skyplane requirements of major streets as described in Implementation Measure 8.3.3.1, but begin the apparent mass reduction requirements at a height equivalent to the width of the street.	Planning Code amendment	Upon Plan adoption	Planning
8.5	Ensure that large development sites are carefully designed to maximize public benefit	8.5.1	Provide greater direction and flexibility for large development sites in return for improved design and additional public benefits	8.5.1.1	Develop "Key Development Site Guidelines" that lay out more detailed design guidance and convey specific exceptions allowed and specific public benefits received in return (see "Draft Key Development Site Guidelines" document).	Planning Code amendment	Upon Plan adoption	Planning
				8.5.1.2	An additional 25 feet of height may be permitted on sites where such flexibility in height would facilitate the provision of affordable housing and/or public parks and recreational facilities beyond what would otherwise be required by the Plan, as long as that additional height did not increase the overall amount of development otherwise enabled by the Plan or cause new significant impacts related to wind and shadow.	Planning Code amendment	Upon Plan adoption	Planning
		8.5.2	Limit the length of new buildings	8.5.2.1	Continue implementing the existing requirements for horizontal mass reductions.	Ongoing implementation of existing Planning Code requirements	Ongoing	Planning

#	OBJECTIVE	#	POLICY	#	IMPLEMENTATION MEASURE	IMPLEMENTATION MECHANISM	TIMELINE	LEAD AGENCY
8.6	Promote high quality architecture that enhances the neighborhood	8.6.1	Conform to the City's Urban Design Guidelines	8.6.1.1	Comply with the City's Urban Design Guidelines (pending adoption).	Design review of individual projects	Ongoing	Planning
		8.6.2	Promote innovative and contextually-appropriate design	8.6.2.1	Utilize application of "skyplane" as a device to create interestingly shaped buildings (as detailed in the "Guide to Site Design" document).	Design review of individual projects	Ongoing	Planning
				8.6.2.2	Harmonize new building designs with existing neighborhood materials but in a contemporary or reinterpreted way (as detailed in the "Guide to Site Design" document).	Design review of individual projects	Ongoing	Planning
				8.6.2.3	Recognize and enhance existing local material and geometry variations to support neighborhood-specific architecture (as detailed in the "Guide to Site Design" document).	Design review of individual projects	Ongoing	Planning
				8.6.2.4	Employ innovative architectural ideas for larger projects that provide a clear organizing principle for design (as detailed in the "Guide to Site Design" document).	Design review of individual projects	Ongoing	Planning
				8.6.2.5	Allow rooftop screening mechanisms to be proportional to building height	Planning Code amendment	Upon Plan adoption	Planning
		8.6.3	Design the upper floors to be deferential to the "urban room"	8.6.3.1	Require buildings to comply with skyplane controls discussed under Policy 8.3.3 and 8.4.1.	Planning Code amendment	Upon Plan adoption	Planning
				8.6.3.2	Utilize material systems that visually diminish upper facades.	Design review of individual projects	Ongoing	Planning
A 2		8.6.4	Design buildings to be mindful of wind	8.6.4.1	For buildings over 85 feet, set the following wind requirements:     Do not allow an increase in the number of hours during which wind exceeds the "comfort criterion" defined for Central SoMa.     Do not allow an increase in the total exceedances of the "hazard"	Planning Code amendment	Upon Plan adoption	Planning
		and a substitution of the		- Non-lastin room	criterion" defined for Central SoMa.  Apply the same exceptions included in Section 148.			
A Laboratoria de la compositoria della compositoria		8.6.5	Ensure large projects integrate with existing urban fabric and provide a varied character	8.6.5.1	Modulate larger projects vertically or horizontally, whichever is more appropriate, to reflect surrounding lots and massing patterns.	Design review of individual projects	Ongoing	Planning

#	OBJECTIVE	#	POLICY	#	IMPLEMENTATION MEASURE	IMPLEMENTATION MECHANISM	TIMELINE	LEAD AGENCY
				8.6.5.2	For projects with more than one building, recognize and respond to the existing pattern of long blocks, open spaces, and large and small streets.	Design review of individual projects	Ongoing	Planning
The second secon				8.6.5.4	Encourage projects on site that are larger than two acres to have multiple architects.	Design review of individual projects	Ongoing	Planning
8.7	Establish clear rules for development	8.7.1	Wherever possible, delineate via the Planning Code what is allowed and not allowed in new development	8.7.1.1	Utilize the Community Plan Exemption process for complying projects.	Ongoing implementation of CEQA	Ongoing	Planning
				8.7.1.2	Minimize potential exceptions and exemptions within the Planning Code.	Planning Code amendment	Upon Plan adoption	Planning
		The state of the s		8.7.1.3	Increase the threshold for seeking "Large Project Authorization" commensurate with the neighborhood's expected development.	Planning Code amendment	Upon Plan adoption	Planning
				8.7.1.4	Limit the capacity for complaints against uses operating in a lawful manner.	Administrative Code amendment	Upon Plan adoption	Planning

# EXHIBIT V.3B DRAFT PUBLIC BENEFITS PROGRAM

# CENTRAL SOMA PUBLIC BENEFITS PROGRAM

# I. INTRODUCTION

The vision of the Central SoMa Plan is to create a social, economic, and environmentally sustainable neighborhood by 2040, with space for approximately 30,000 new jobs and 8,300 new housing units. With its centralized location near downtown, excellent transit access, and numerous undeveloped or underdeveloped sites, the neighborhood is well-positioned to become a new hub for employment and housing the core of the city and Bay Area Region.

As it grows and evolves over the next 25 years, Central SoMa will require significant investments in infrastructure. As such, the City places requirements on new development to help ameliorate and mitigate its impacts. These requirements and controls will result in approximately \$2 billion in public benefits to serve the neighborhood – compared to the \$500 million in revenues that would occur absent the plan.

The purpose of this Public Benefits Program Document is to summarize the Plan's public infrastructure program, sources of funding, relative allocation of revenues from the various sources among the infrastructure projects, and implementation processes and mechanisms. It includes the following sections:

- 1. **Process:** This section briefly outlines the process of developing the implementation program and strategy for the Central SoMa Plan, including describing the supporting needs assessments, community outreach and interagency process, and technical analyses.
- 2. **Public Benefits Package:** This section outlines a range of infrastructure and services that will serve new growth anticipated under the Plan, including a description of the implementing agencies/organizations and anticipated timeline for delivery.
- 3. **Funding Strategy:** This section describes the requirements on new development to finance the improvements proposed in the Public Benefits Package.
- 4. **Administration & Monitoring:** This section describes the interagency processes for ensuring coordination during the plan implementation period, as well as procedures for ongoing monitoring to ensure that the Plan's objectives are being met.

Several of the funding and implementation processes are legally established and more thoroughly described in other City codes and ordinances, including the Planning Code and Administrative Code. Also note that these proposals are designed to be consistent with the requirements of California Mitigation Fee Act and all proposed development impact fees have been evaluated against relevant maximum justified nexus amounts, where applicable. <sup>1</sup>

<sup>1</sup> As recuired by California Mitigation Fee Act (CA Government code § 66000 et seq.), cities may enact development impact fee requirements provided they are roughly proportional in nature and extent to the impact of the new development.

### **II. PROCESS**

The Planning Department worked iteratively with other agencies and stakeholders to develop the public benefits, financing, and administration strategies described in this Implementation Plan. Concepts for infrastructure and public benefits were first developed for the Draft Central Corridor Plan in 2013, and further refined through additional outreach leading up to the Draft Central SoMa Plan in 2016. The Department held a series of public meetings and conducted an online survey in order to solicit public feedback on needs and funding priorities for public benefits. Details from these outreach events is chronicled at the project website (http://centralsoma.sfplanning.org).

This document describes a fiscally constrained list of projects that has been prioritized based on City and community feedback. It may not reflect the entire scope of possible infrastructure and service needs in the Plan Area, nor the longer term needs beyond the life of the Plan (anticipated as 25 years). It reflects public input on key neighborhood priorities and needs, informed by feedback from implementing agencies on project feasibility and cost. All public benefits identified will require further scoping and analysis on project design, financial feasibility, and implementation. Project scoping and planning has already begun for a number of the City agency projects identified here, with the goal of having projects ready for construction by the time that funding generated by the Plan becomes available.

Additional technical analysis was conducted to support these proposed public benefits. A financial feasibility analysis by Seifel Consulting, Inc. was conducted in order to quantify the value created by the Plan and establish a financially feasible level of development requirements. Other nexus studies conducted for the City's development impact fees provided further information on the amount of new infrastructure and services needed to serve new development. This document was also informed by methods and processes used for prior area planning processes (including Eastern Neighborhoods, Market & Octavia, and Transit Center District Plan).

The City may choose to revisit this list of projects in the future, as the neighborhood evolves and/or new needs are identified. Any such process would involve substantial public input and would require a revision to this Implementation Document. As described further in Section IV (Administration & Monitoring), oversight for implementation of this plan will be shared among various public agencies and elected officials, with input from the public through Community Advisory Committees (CACs) and other events or hearings. These regulatory bodies will be responsible for overseeing ongoing capital planning efforts, including: financial reporting and monitoring; deliberation regarding the sequencing and prioritization of expenditures; and if necessary, modifications to the Implementation Document, which would require ultimate approval by the Board of Supervisors.

Public benefits are goods and services expected to be generated by new development that typically: 1) support

# III. PUBLIC BENEFITS PACKAGE

the broader community's wellbeing; 2) are not provided voluntarily by the private sector (or at least not in sufficient quantity or quality to meet demand); and, 3) require some sort of subsidy or opportunity cost (e.g. public or private funding) to create, operate, and maintain. Common types of public benefits include affordable housing, parks, and transit service. In order to fund public benefits, government agencies utilize "value capture" strategies – such as development requirements, taxes, fees, or other exactions. These strategies are often implemented concurrent to investments in public infrastructure (such as new transit service) or increases in development potential for property owners. The public benefits generated through these strategies are typically delivered through one or more of the following three mechanisms:

- **Direct provision of benefit by a specific development project (e.g.** on-site affordable housing units or the provision of Privately Owned Public Open Spaces (POPOS). These public benefits are typically provided at the same time as the new development or shortly thereafter.
- **One-time impact fees** paid when a project is ready for construction, such as citywide (e.g. Child Care Fee) and area plan fees (e.g. Eastern Neighborhoods Community Infrastructure Fee).
- Ongoing taxation such as a Mello-Roos Community Facilities District (CFD).

This section describes the public benefits and the key funding sources expected to be generated by the Plan. There are nine categories of public benefits that would be funded by the Central SoMa Plan in support of its Goals, Objectives, and Policies. Table 1 summarizes how the revenues generated by Plan would be allocated among these public benefits, accompanied by a detailed discussion of each category of public benefit provided in order of allocated funding.<sup>2</sup>

Notably, in addition to this \$2 billion increase in funding for public benefits expected to be generated directly by new development, taxes from new development in the Plan Area are expected to generate up to \$1 billion additional revenues for the City's General Fund within the same time period, through increased property taxes, sales taxes, and other means. These taxes could be directed toward the neighborhood, other citywide needs, or a combination of the two at the discretion of the City's budgeting process. Additionally, the City could choose to fund public benefits in the neighborhood through other mechanisms, such as bonds or general taxes. Any of these funding sources could be directed to the Plan Area to accelerate delivery of public benefits, which would make the timing of implementation less dependent on the phasing of new development. However, pursuit of these mechanisms are dependent on processes and decision-making external to the adoption of this plan. Such additional funding sources would enable the City to address other neighborhood infrastructure needs, as identified at that time. For additional analysis of the overall economic impact of the Central SoMa Plan, see the Economic Impact Statement prepared by the Office of Economic Analysis.<sup>3</sup>

Table 1

<sup>2</sup> All dollar amounts expressed here are in 2017 dollars. Actual average revenues collected each year will be higher, due to scheduled tax rate escalation as well as indexing of City fees (which are escalated annually to reflect construction costs).

<sup>3</sup> The Economic Impact Statement is not expected until after Initiation of this Plan, at which point a link will be added to the report.

# CENTRAL SOMA PUBLIC BENEFITS PACKAGE: SUMMARY (IN 2017 DOLLARS)

BENEFIT	TOTAL REVENUES AL	CATEGORY (%)
Affordable Housing	\$940,000,000	44%
38% of new/rehabilitated housing is Below-Market Rate (BMR) (35% low/moderate income and 3% middle income)	\$940,000,000	44%
Transit	\$500,000,000	23%
Local transit improvements to enhance convenience and safety	\$340,000,000	16%
Regional transit capacity enhancement and expansion	\$160,000,000	7%
Parks & Recreation	\$185,000,000	9%
Gene Friend Recreation Center Reconstruction/Expansion	\$25,000,000	1%
Victoria Manalo Draves Park Programming	\$5,000,000	0%
New 1-acre park in Southwest portion of Plan Area	\$35,000,000	2%
New public recreation center*	\$10,000,000	0%
Park and greenery maintenance and activation	\$15,000,000	1%
New large (2+ acre) SoMa park (initial site identification)*	\$5,000,000	0%
New Bluxome linear park*	\$5,000,000	0%
New under-freeway public recreation area	\$5,000,000	0%
Privately-Owned Public Open Spaces (POPOS)	\$80,000,000	4%
(Alternative project: 7th & Mission Park)	(\$20,000,000)	(196)
Production, Distribution, & Repair	\$180,000,000	8%
Preservation and creation of PDR space to ensure no net loss due to the Plan	\$180,000,000	8%
Complete Streets	\$110,000,000	5%
Redesign of all major streets in the Plan Area to be safe and comfortable for	\$110,000,000	5%
people walking, biking, and on transit.		
Cultural Preservation & Community Services	\$109,000,000	5%
Restoration of the US Mint Building	\$20,000,000	1%
Preservation and maintenance of historic buildings	\$20,000,000	1%
New community facilities (e.g. health care clinics and job training centers)	\$20,000,000	1%
Social and cultural programming	\$25,000,000	1%
Capital for cultural amenities	\$15,000,000	1%
Neighborhood cleaning	\$9,000,000	0%
Environmental Sustainability & Resilience	\$70,000,000	3%
Enhanced stormwater management in complete street projects	\$32,000,000	1%
Freeway corridor air quality and greening improvements	\$22,000,000	1%
Living Roofs enhanced requirements	\$6,000,000	0%
Other energy and water efficiency projects	\$10,000,000	0%
Schools & Childcare	\$64,000,000	3%
New childcare centers	\$26,000,000	1%
New schools serving K-12 population	\$32,000,000	1%
Bessie Carmichael supplemental services	\$6,000,000	0%
TOTAL	\$2,160,000,000	100%

<sup>•</sup> If funds for these Parks & Recreation projects are provided by other sources (such as contributions from new development) or if revenues exceed the projected amounts, funding could be allocated to the "Alternative" project listed here.

NOTE: Over the course of Plan build out (roughly 25 years), funds will be allocated among the public benefit categories in the amounts listed (or proportionally according to the category at ocation percentages listed, should the final amount of revenues differ from what is shown here). However, the sequence of fund disbursement will be determined based on a variety of factors, including project readiness, community priorities, and other funding opportunities. Within individual public benefit categories, the list of specific projects is subject to energe and is not regally briding.

Table 2
CENTRAL SOMA PUBLIC BENEFITS PACKAGE: DETAILED FUNDING SOURCES & USES (IN 2017 DOLLARS)

PUBLIC BENEFIT	DIRECT PROVISION BY NEW DEVELOPMENT	CENTRAL SOMA COMMUNITY FACILITIES DISTRICT (CFD)	EASTERN NEIGHORHOODS INFRASTRUCTURE FEE (\$423)	TRANSPORTATION SUSTAINABILITY FEE (\$411A)	JOBS HOUSING LINKAGE FEE (\$413)	AFFORDABLE HOUSING FEE (\$415)	CENTRAL SOMA INFRASTRUCTURE EFE (\$428.2)	SCHOOL IMPACT FEE (CA ED. CODE \$17620)	CHILD CARE FEE (\$414 AND 414(A))	CENTRAL SOMA COMMUNITY FACILITIES FEE (\$428.1)	TOTAL (BY CATEGORY)	% SHARE
AFFORDABLE HOUSING	\$550,000,000	torners and the second second			\$210,000,000	\$180,000,000	A DOLLAR DE PROPERTO PERSONNA SELE				\$940,000,000	44%
TRANSIT		\$160,000,000	\$90,000,000	\$210,000,000			\$40,000,000		Edis () Charlestophic		\$500,000,000	23%
PARKS & RECREATION	\$80,000,000	\$45,000,000	\$60,000,000								\$185,000,000	9%
PRODUCTION, DISTRIBUTION, & REPAIR (PDR)	\$180,000,000										\$180,000,000	8%
COMPLETE STREETS	· · · · · · · · · · · · · · · · · · ·	\$10,000,000	\$90,000,000	\$10,000,000	A CONTRACTOR OF THE PROPERTY O	- 1917 - 1918 - 1918 - 1918 - 1918 - 1918 - 1918 - 1918 - 1918 - 1918 - 1918 - 1918 - 1918 - 1918 - 1918 - 191		pectry (ggrpcing) to see a text of 5 cover of vivial waveless call prior \$100	a and a high seed the first state of few and we record		\$110,000,000	5%
CULTURAL PRESERVATION & COMMUNITY SERVICES	\$20,000,000	\$69,000,000								\$20,000,000	\$109,000,000	5%
ENVIRONMENTAL SUSTAINABILITY	\$6,000,000	\$64,000,000									\$70,000,000	3%
SCHOOLS & CHILDCARE		\$6,000,000						\$26,000,000	\$32,000,000		\$64,000,000	3%
TOTAL (BY SOURCE)	\$836,000,000	\$354,000,000	\$240,000,000	\$220,000,000	\$210,000,000	\$180,000,000	\$40,000,000	\$26,000,000	\$32,000,000	\$20,000,000	\$2,160,000,000	100%

### AFFORDABLE HOUSING

Central SoMa Plan Objective 2.3, states that the City should "Ensure that at least 33% of new housing is affordable to very low, low, and moderate-income households". The Central SoMa Plan will generate approximately 2,670 affordable units. The Plan will require that these below market rate units are developed within SoMa (i.e., the area bounded by Market Street, the Embarcadero, King Street, Division Street, and South Van Ness Avenue).

Table 3
TOTAL ESTIMATED COSTS - AFFORDABLE HOUSING

BENEFIT	TOTAL REVENUES	FUNDING SOURCES	DESCRIPTION	LEAD AGENCIES
1,970 BMR units	\$730,000,000	Inclusionary Housing Program (Planning Code Section (Sec.) 415)	Applicable to new residential projects. Individual developments may choose how to satisfy the program requirements, but revenues are generally expected to be split 50-50 between: 1) onsite Inclusionary Housing Program units provided directly by development projects; and, 2) off-site Inclusionary Housing units or units provided by MOHCD, funded by payment of the Affordable Housing Fee	MOHCD
700 BMR units	\$210,000,000	Jobs-Housing Linkage Fee (Sec. 413)	Fee is paid by new nonresidential developments, and units are provided by MOHCD.	MOHCD
TOTAL	\$940,000,000	0		

# **Delivery and Timing**

All of the funding sources for below-market rate (BMR) units in the Plan Area are provided through either direct provision or impact fees paid by new developments. As such, the delivery of BMR units is highly dependent on the volume of new development. Onsite and offsite BMR units provided through the Inclusionary Housing Program are expected to be provided at the same time as market rate units of the affiliated project.

BMR units funded through impact fees at the time of development are directed to the Mayor's Office of Housing and Community Development (MOHCD), which uses the money to identify and purchase sites and construct new affordable housing units, often in conjunction with nonprofit housing developers. MOHCD may need to assemble the impact fees from several market-rate projects to obtain sufficient funds for each new affordable housing project. Thus, the development of these units may lag behind the market rate units, unless additional affordable housing funds are directed to the Plan Area in the interim.

In addition, MOHCD is increasingly exploring affordable housing preservation strategies, in which they convert existing housing units (such as rent-controlled apartments) into permanently affordable BMR units. The City's Small Sites Program is one such tool, funding acquisition and rehabilitation of 5-to-25-unit rental buildings. Central SoMa could rely on both production and preservation strategies in order to achieve the Plan's affordable housing targets.

# **TRANSIT**

Central SoMa Plan Objective 4.3 states that the City should "Ensure that transit serving the Plan Area is adequate, reliable, and pleasant." This is because new and enhanced public transportation infrastructure is fundamental to accommodating the influx of new jobs and housing units proposed for Central SoMa. Although the completion of the Central Subway system will provide a vital connection between the Plan Area and the rest of the city, additional improvements will be required over time to ensure that people can travel to and from the area safely and conveniently.

Funding from the Plan will be directed to both local and regional transportation systems, reflecting the important role that the Plan Area will serve as a hub in the Bay Area for jobs, housing, and culture. The Plan is expected to generate \$500 million in investments to both near- and long-term transit service and capacity enhancements, serving both local and regional transit. Local transportation funding needs include, but are not limited to: transit enhancement and expansion, preventive maintenance (e.g. state of good repair efforts), streetscape improvements (such as transit priority lanes and boarding islands), and service adjustments.

Regional transit funding would be directed towards "core capacity" enhancement and expansion projects meant to facilitate movement to the Plan Area from the East Bay and Peninsula/South Bay. Studies are ongoing at the regional level to further define the scope and specifics of such projects, including the Core Capacity Study, Plan Bay Area, and related efforts. Efforts may include BART station and fleet upgrades, Bay Bridge corridor efficiency improvements, Caltrain corridor improvements (such as the Downtown Extension, or DTX, project), and longer-term projects (such as advancement of a second Transbay transit crossing).

Table 4
TOTAL ESTIMATED COSTS - TRANSIT<sup>5</sup>

BENEFIT	TOTAL REVENUES	FUNDING SOURCES	DESCRIPTION	LEAD AGENCIES
Local transportation enhancements	\$340,000,000	Transportation Sustainability Fee (TSF) (Sec. 411A); Eastern Neighborhoods Infrastructure Impact Fee (Sec. 423); Central SoMa Infrastructure Impact Fee (CSF) (Sec. 433); Central SoMa Mello-Roos Community Facilities District (CFD)	Funds will go to SFMTA to support transit service expansion/enhancement as well as preventive maintenance projects.	SFMTA
Regional transit capacity enhancement and expansion	\$160,000,000	TSF (Sec. 411A); CSF (Sec. 433), Central SoMa Mello-Roos Community Facilities District (CFD)	These funds will be split roughly equally between (1) near term enhancements on the Transbay corridor, (2) longer-term "core capacity" projects (such as a second Transbay rail crossing), and (3) enhancements on the Caltrain/High Speed Rail corridor.	TBD, but could include BART, Caltrain, MTC, and California High Speed Rail Authority, among others.
TOTAL	\$500,000,000			

<sup>5</sup> Central SoMa Planning Code sections pending Plan adoption

Funds for local transit improvements will be directed to and administered by the San Francisco Municipal Transportation Agency (SFMTA). The funds derived from impact fees (the TSF, Eastern Neighborhoods Infrastructure Impact Fee, and the Central SoMa Fee) will accrue as development projects receive their building permits, and are thus tied directly to the rate of new development. The remaining funds derived from the CFD would accumulate over the lifespan of the Plan and beyond, as new development comes online and begins paying the tax. However, the City also has the option of bonding against this revenue stream, thus accruing these funds substantially earlier. This may be desirable, in order to ensure that transportation investments are in place to attract and meet the needs of new development.

In addition, the portion of revenues from Eastern Neighborhoods Infrastructure Impact Fees is programmed through the Interagency Plan Implementation Committee (IPIC) and the Eastern Neighborhoods Community Advisory Committee (ENCAC), described further in Section IV. The ENCAC, comprised of community stakeholders, provides annual recommendations for how to allocate fee revenues to high priority public projects. These proposals are subsequently evaluated, modified, and approved by the IPIC and the City Capital Planning Committee, and included in the City's annual Capital Budget and 10-year Capital Plan (adopted biennially).

The funds for regional transit improvements will come primarily from the CFD following a similar timeline as described above. These funds would be collected by the Assessor-Recorder's office and directed to regional transportation agencies, through a process that will be governed by an interagency Memorandum of Understanding (MOU).

# **PARKS & RECREATION**

Central SoMa Plan Goal #5 states that the Plan area should "offer an abundance of parks and recreational opportunities." Central SoMa and the broader SoMa neighborhood currently suffer from a shortage of public parks and recreational opportunities, largely due to the area's industrial history. The Plan envisions a range of new parks, recreational facilities, and public open spaces, in addition to funding for renovation and programming of existing facilities (thereby fulfilling Plan Objectives 5.1-5.6). These new and upgraded facilities may include playgrounds, sport facilities, recreational programs, and passive open spaces, catering to diverse open space needs.

Table 5

# TOTAL ESTIMATED COSTS - PARKS & RECREATION<sup>6</sup>

BENEFIT	TOTAL REVENUES	FUNDING SOURCES	DESCRIPTION	LEAD AGENCIES
Gene Friend Recreation Center Reconstruction/ Expansion	\$25,000,000	Eastern Neighborhoods Infrastructure Impact Fee (Sec. 423)	Enhancement/expansion of existing facility to accommodate growth in demand.	Rec & Park
Victoria Manalo Draves Park Programming	\$5,000,000	Central SoMa Mello- Roos Community Facilities District (CFD)	Funding for activation and programming.	Rec & Park
New 1-acre park in Southwest portion of Plan Area	\$35,000,000	Eastern Neighborhoods Infrastructure Impact Fee (Sec. 423)	Development of a potential park on the existing SFPUC-owned lot in the area between 4th, 5th, Bryant, and Brannan Streets. This may potentially be provided by an In-Kind Agreement with surrounding development.	Rec & Park
New public recreation center*	\$10,000,000	Eastern Neighborhoods Infrastructure Impact Fee (Sec. 423)	This may potentially be funded through direct provision on a development project.	Rec & Park
Park and greenery maintenance and activation	\$15,000,000	Central SoMa Mello- Roos Community Facilities District (CFD)	Maintenance and programming of public parks and open spaces. Priority for this funding is to ensure that the new 1-acre park is properly maintained.	Rec & Park; Department of Real Estate
New large (2+ acre) SoMa park (initial site identification)*	\$5,000,000	Eastern Neighborhoods Infrastructure Impact Fee (Sec. 423)	Funding for initial site identification and coordination for a large signature park in the larger SoMa area.	Rec & Park
New Bluxome linear park*	\$5,000,000	Central SoMa Mello- Roos Community Facilities District (CFD)	A park built on the existing Bluxome Street right of way. This may potentially be developed as a privately-owned public open space (POPOS) by nearby developments.	Planning
New under- freeway public recreation area	\$5,000,000	Eastern Neighborhoods Infrastructure Impact Fee (Sec. 423)	This may potentially be developed as a POPOS by nearby developments.	Rec & Park
Privately-Owned Public Open Spaces (POPOS)	\$80,000,000	Direct provision by new development (Sec. 138)	Up to four acres of net new publicly- accessible open space spread across the Plan area, provided directly on new development projects.	Planning
(Alternative project: 7th & Mission Pork)	(\$20,000,000)	Central SoMa Mello-Roos Community Facilities District (CFD)	Funding to acquire and develop a new park site at 1133 Mission Street.	Rec & Park
TOTAL	\$185,000,000			

# **Delivery and Timing**

Revenues from impact fees will accrue concurrently with the pace of new development, while the CFD revenues accrue annually as additional projects come online and begin paying the tax (or earlier should the City choose

Public benefits program  $oldsymbol{9}$ 

<sup>\*</sup> Note: If funds for these Parks & Recreation projects are provided by other sources (such as contributions from new development) or if revenues exceed the projected amounts, funding could be allocated to the "Alternative" project listed here.

<sup>6</sup> Central SoMa Planning Code sections pending Plan adoption. This list of projects is ordered by priority, based on community feedback and discussions with the Recreation and Parks Department. It is not legally binding and is subject to change in response to future open space opportunities and priorities in the Plan Area. The cost of parks and recreational benefits is highly subject to design decisions and identification of complementary funding sources. If the benefits listed all cost the City the maximum foreseeable, then the sum of these benefits will exceed the amount allocated.

to bond against this revenue stream). The prioritization of projects is conveyed in Table 5, with the highest priority for funding at the top of the table. However, this order may be amended, through input from the Eastern Neighborhoods Community Advisory Committee and Interagency Plan Implementation Committee, policymakers, and other public feedback, based on timing considerations (such as shovel readiness) and financial considerations (such as leveraging other funds).

POPOS would be delivered at the same time as their associated development projects, and would undergo an urban design review process involving the Planning Department and Recreation and Parks Department to ensure that they meet minimum requirements for size, usability, and quality. Collectively, the POPOS requirement is expected in result in up to four acres of new publicly accessible open space, all of which will be provided at ground level.

# PRODUCTION, DISTRIBUTION, AND REPAIR (PDR)

Central SoMa Plan Objective 3.3 states that the City should "Ensure that the removal of protective zoning does not result in a loss of PDR in the Plan Area." This is because the production, distribution, and repair (PDR) sector is critical to San Francisco. Companies in the PDR sector serve the needs of local residents and businesses, and tend to provide high-paying jobs and career advancement opportunities for people without a four-year college degree. PDR jobs also enhance the city's economic diversity and therefore our ability to weather times of economic stress.

The SoMa neighborhood has a legacy as a home for PDR jobs. The Plan would ensure that the removal of protective zoning does not result in a net loss of PDR jobs in the Plan Area, by providing requirements to fund, build, and/or protect PDR spaces. The total amount of PDR space that will be preserved or created is approximately 900,000 square feet.

Table 6
TOTAL ESTIMATED COSTS - PRODUCTION, DISTRIBUTION, AND REPAIR<sup>7</sup>

BENEFIT	TOTAL REVENUES	FUNDING SOURCES	DESCRIPTION	LEAD AGENCIES
900,000 sq ft of PDR space	\$180,000,000	Direct provision by new development (Sec. 202.8 and Sec. 249.78)	PDR space directly provided by new development	Planning
TOTAL	\$180,000,000			

# **Delivery and Timing**

The direct provision of PDR space will come from land use controls and conditions for allowing residential and non-residential development, in the form of requirements to maintain and/or replace existing spaces and to include new space in developments. As a direct provision, no transfer of funds or payment of fees will occur. The PDR space will be provided at the same time the associated space becomes ready for occupancy.

<sup>7</sup> Central SoMa Planning Code sections pending Plan adoption

<sup>8</sup> The Plan endorses the pursuit and analysis of an in-lieu fee for PDR, but the fee itself is not proposed as part of the Plan.

### **COMPLETE STREETS**

Central SoMa Plan Objective 4.1. states that the City should "Provide a safe, convenient, and attractive walking environment on all the streets in the Plan Area." The current network of streets in the Plan Area provides a poor experience for all users – whether walking, driving, riding transit, or cycling. Streets are clogged with rush hour traffic, many sidewalks are not up to City standards, crosswalks are few and far between, and bicycle infrastructure is incomplete and discontinuous – all of which contribute to high rates of traffic crashes and injuries.

The Plan calls for complete streets improvements to make walking and biking more safe and convenient, in order to complement the transit improvements and encourage people to drive less. Funding generated by new development will be used to transform the vast majority of all major streets in the Plan Area into high quality streets for walking, biking, and transit.

Table 7
TOTAL ESTIMATED COSTS - COMPLETE STREETS\*

BENEFIT	TOTAL REVENUES	FUNDING SOURCES	DESCRIPTION	LEAD AGENCIES
Redesign of all major streets in the Plan Area	\$110,000,000	Transportation Sustainability Fee (TSF) (Sec. 411A); Eastern Neighborhoods Infrastructure Impact Fee (Sec. 423); Central SoMa Infrastructure Impact Fee (CSF) (Sec. 433); Central SoMa Mello-Roos CFD	Redesign of approximately four miles of major streets (including portions of 3rd, 4th, 5th, 6th, Howard, Folsom, Harrison, Bryant, Brannan, and Townsend Streets) at an estimated cost of \$4,400-\$5,400 per linear foot.	SFMTA
TOTAL	\$110,000,000			

# **Delivery and Timing**

All funding dedicated to complete streets would be directed to the SFMTA and San Francisco Department of Public Works (SFDPW) for planning, design, and construction. These funds are projected to be sufficient to redesign the vast majority of the major streets in the Plan Area. Although the Central SoMa Plan includes conceptual designs for the major streets, each street will need to undergo a more detailed design process, incorporating additional public feedback and environmental review as necessary, and including opportunities for incorporating environmental sustainability and green landscaping elements. Although improving main streets is the highest priority, improvements may also be implemented on alleyways in the Plan Area as funding allows. Within the main streets, prioritization will be set by SFMTA.

As noted in the Transit section above, revenues from the Eastern Neighborhoods Infrastructure Impact Fees receive additional oversight through the Eastern Neighborhoods Community Advisory Committee and the IPIC. The improvements funded by fees and the CFD could occur as money is accrued. The fees will accrue concurrently with the pace of development, while the CFD accrues annually as additional projects come online and begin paying the tax. As previously noted, the City has the option to accelerate projects by bonding against this revenue

<sup>9</sup> Central SoMa Planning Code sections pending Plan adoption

stream or utilizing other funds (including general fund revenues).

Alternatively, some improvements may be provided directly by development in order to meet minimum Better Streets Plan requirements or to satisfy an In-Kind Agreement, particularly on the new and renovated mid-block alleys that will not be included in SFMTA streetscape planning efforts. These improvements would be completed at the same time as the affiliated development project.

# **CULTURAL PRESERVATION & COMMUNITY SERVICES**

Central SoMa Plan Objective 2.6 states that the City should "Support the schools, child care, and community services that serve the local residents." "Community services" includes space for nonprofit and government organizations that provide services to the community, such as health clinics and job training facilities. As commercial rents continue to increase citywide, it becomes increasingly difficult for many of these uses to start, grow, and stay in San Francisco. Central SoMa is already a popular location for many of these services, due to its central and transit-accessible location, and large number of commercial properties. The Plan will provide space for these types of facilities, as part of its central goals of increasing jobs and facilitating economic and cultural diversity. The City has recently developed a Community Facilities Nexus Study in order to quantify the demand for these services generated by new development, in order to establish a legal nexus for levying a Central SoMa Community Facilities Fee, a new development impact fee. 10 Community services also includes neighborhood cleaning services to help promote the cleanliness, and thus walkability, of the neighborhood's streets.

Central SoMa Plan Objective 7.5 states that the City should "Support mechanisms for the rehabilitation and maintenance of cultural heritage properties." To fulfill this Objective, revenues generated by the Plan will be used as seed funding for the restoration and seismic upgrade of the celebrated U.S. Mint building and grounds at 5th and Mission Streets, one of the City's most significant historic properties. The building has long been envisioned as a major opportunity site to provide a cultural asset that celebrates the civic history of the City. Revenues from the Plan will also be used to provide capital for cultural amenities. This funding could be utilized for capital improvements at Yerba Buena Gardens and/or to help build or purchase a building for the neighborhood's important cultural communities, the Filipino community and the LGBTQ community. Finally, revenues from the Plan will also be used to help preserve and maintain important historic buildings within the Plan Area. This revenue will come from the sale of Transfer of Development Rights (TDR), a voluntary program available to these historic buildings whereby they sell their unused development rights to new development in the area. To facilitate the process, large new non-residential developments will be required to purchase TDR from historic buildings in the Plan Area.

Central SoMa Plan Objective 7.2 states that the City should "Support the preservation, recognition, and wellbeing of the neighborhood's cultural heritage resources." To fulfill this Objective, revenues generated from the Plan would be used annually to support social and cultural programming in the neighborhood. This funding currently comes from the SoMa Stabilization Fund, which is expected to run out of resources in the near future. The Plan therefore enables the continuation of this valuable funding source for the foreseeable future.

 $<sup>10.</sup> Available at: http://sfcontroller.org/sites/default/files/Documents/Budget/131124\_Central%20SoMa%20Nonprofil%20Nexus_FiNAL\_2016\_03\_24.pdf available at: http://sfcontroller.org/sites/default/files/Documents/Budget/131124\_Central%20Nonprofil%20Nonprofil%20Nonprofiles/Box at a second available at: http://sfcontroller.org/sites/default/files/Documents/Budget/131124\_Central%20Nonprofiles/Box at a second available at: http://sfcontroller.org/sites/Box at a second available at a second av$ 

Table 8
TOTAL ESTIMATED COSTS - CULTURAL PRESERVATION & COMMUNITY SERVICES"

BENEFIT	TOTAL REVENUES	FUNDING SOURCES	DESCRIPTION	LEAD AGENCIES
Restoration of the US Mint Building	\$20,000,000	Central SoMa Mello- Roos Community Facilities District (CFD)	Restoration and seismic upgrade of the US Mint Building.	OEWD
Preservation and maintenance of historic buildings	\$20,000,000	Transfer of Development Rights (TDR) (Sec. 128.1)	The sale of Transferable Development Rights from historic buildings to new development. Revenues from these sales are required to be spent on the preservation and maintenance of the associated historic resource.	Planning
60,000 sq ft of new space for community services	\$20,000,000	Central SoMa Community Facilities Fee (Sec. 428.1)	Impact fees to develop new facilities for nonprofit community services (such as health care or job training) needed to serve new growth.	MOHCD
Social and cultural programming	\$25,000,000	Central SoMa Mello- Roos Community Facilities District (CFD)	Annual funding for social and cultural programming for such activities as arts, job training, and tenant protections.	MOHCD
Capital for cultural amenities	\$15,000,000	Central SoMa Mello- Roos Community Facilities District (CFD)	Capital improvements and/or funding to help build or purchase a building for the neighborhood's important cultural communities.	MOHCD
Neighborhood cleaning	\$9,000,000	Central SoMa Mello- Roos Community Facilities District (CFD)	Ongoing funding for cleaning of neighborhood streets.	SFDPW
TOTAL	\$109,000,000			

Revenues from the Central SoMa Community Facilities Fee will be directed to the Mayor's Office of Housing and Community Development (MOHCD) to fund the development of new community facility space. As an impact fee, funding would accrue concurrently with development over the duration of the Plan. Facilities could potentially be developed through some combination of standalone locations (such as a centralized non-profit "hub" space) or potentially co-located within affordable housing projects. In the latter case, because the development of these affordable units would occur after the market rate development providing the necessary funding, the development of community facilities is likely to occur after these new developments as well. New developments will also be given the option to provide community facilities directly via an In-Kind Agreement with the City (instead of paying the Community Facilities Fee), which would result in faster delivery of the benefit.

Revenues from the CFD used to support the restoration of the US Mint Building will accrue annually as projects come online and begin paying the tax. As previously noted, the City has the option to accelerate projects by bonding against this revenue stream or utilizing other funds (including general fund revenues). Funding from the Plan will be part of a larger funding and programming effort for restoration, rehabilitation, and ongoing operations of the US Mint Building. This scope of work and budget is currently being developed, and it is anticipated that additional funds will need to be generated.

PUBLIC BENEFITS PROGRAM 13

<sup>11</sup> Central SoMa Planning Code sections pending Plan adoption

Sale of TDRs for the preservation and maintenance of other significant historic buildings in the Plan Area could occur upon adoption of the Central SoMa Plan.

# **ENVIRONMENTAL SUSTAINABILITY & RESILIENCE**

Central SoMa Plan Goal #6 is to "Create an Environmentally Sustainable and Resilient Neighborhood" where urban development gives more to the environment than it takes (thereby fulfilling Plan Objectives 6.1–6.8). The Plan proposes innovative building- and neighborhood-scale interventions to improve environmental performance, providing a model for the rest of the city and beyond. New development will be required to incorporate living roofs, generate renewable energy onsite, and use only 100% greenhouse gas-free (GHG-free) electricity for the balance. Funds will also be directed to adding habitat-supportive landscaping and green infrastructure to streets and open spaces, to beautify them while also improving air quality, micro climate comfort, stormwater management, and ecological function. District-scale utility systems (e.g., shared energy and/or water systems linked between both new and existing buildings) are encouraged in order to enhance resource and cost efficiencies.

Table 9
TOTAL ESTIMATED COSTS - ENVIRONMENTAL SUSTAINABILITY & RESILIENCE<sup>12</sup>

BENEFIT	TOTAL REVENUES	FUNDING SOURCES	DESCRIPTION	LEAD AGENCIES
Enhanced stormwater management in complete street projects	\$32,000,000	Central SoMa Mello- Roos Community Facilities District (CFD)	Stormwater infrastructure (grey infrastructure, landscaping, etc.) on all major streets.	Planning, SFPUC
Freeway corridor air quality and greening	\$22,000,000	Central SoMa Mello- Roos Community Facilities District (CFD)	Greening improvements along/under the freeway corridor to improve air quality and enhance pedestrian comfort.	Planning
Living Roofs enhanced requirements	\$6,000,000	Direct provision by new development (Sec. 249.77)	Living Roofs requirement of 50% of usable roof area on projects 160' or shorter, surpassing City policy.	Planning
Better Roofs demonstration projects	\$2,000,000	Central SoMa Mello- Roos Community Facilities District (CFD)	Demonstration projects to highlight best practices, including a Living Roof project (\$1mn) and a solar project (\$500k).	Planning
Water recycling and stormwater management in public spaces	\$5,000,000	Central SoMa Mello- Roos Community Facilities District (CFD)	Infrastructure for 100% recycled (non-potable) water for street cleaning and public park irrigation; green stormwater management in parks.	Planning, SFPUC
100% energy- efficient street lights	\$1,000,000	Central SoMa Mello- Roos Community Facilities District (CFD)	Energy efficient upgrades to street lights throughout the Plan area.	Planning, SFPUC
Sustainability studies & guideline documents	\$2,000,000	Central SoMa Mello- Roos Community Facilities District (CFD)	Funding for a District Energy & Water Utility Systems Study (\$500k), a Central SoMa Sea Level Rise & Flood Management Strategy (\$400k), a Fossil Fuel Free Buildings Study & Guidelines Document (\$300k), and Flood Resilient Design Guidelines (\$300k)	Planning
TOTAL	\$70,000,000			

The majority of funding for environmental sustainability improvements will be provided by the CFD, and will occur upon accrual of revenues, or earlier if the City chooses to bond against the CFD revenue stream. The sustainability studies and guideline documents discussed above are proposed to be delivered within two years after adoption of the Central SoMa Plan, and may lead to additional new requirements or public benefits.

The Living Roofs are provided directly onsite by new development and will occur with their respective projects. Additional benefits will be directly provided through new development via existing requirements (such as current energy and water efficiency requirements) and are not quantified here.

### SCHOOLS AND CHILD CARE

Central SoMa Plan Objective 2.6 states that the City should "Support the schools, child care, and community services that serve the local residents." In terms of schools and child care, the Plan Area is expected to see a large increase in the number of children as it continues to transition from a primarily industrial neighborhood to a mixed-use hub for jobs and housing. The Plan will generate funding to meet the demand for schools and childcare for youth ages 0-18 through existing City impact fees.

Additionally, the Plan will help fund supplemental services at Bessie Carmichael, the neighborhood's only public school. At Bessie Carmichael, which serves children in K-8 grade, 100% of the students receive free and reduced lunch and 20% of the student population is self-identified homeless students. The supplemental services would be intended to address the challenges of addressing the needs of this student population through such strategies as additional mental health services and a summer program to fund year-round support to the children.

Table 10
TOTAL ESTIMATED COSTS - SCHOOLS & CHILDCARE<sup>13</sup>

BENEFIT	TOTAL REVENUES	FUNDING SOURCES	DESCRIPTION	LEAD AGENCIES
Schools	\$32,000,000	School Impact Fee (State Education Code Sec. 17620)	Impact fees to meet demand for school facilities to serve growth generated within the Plan Area.	SFUSD
Childcare	\$26,000,000	Child Care Fee (Sec. 414 and Sec. 414A); Eastern Neighborhoods Impact Fee (Sec. 423)	Impact fees to meet demand for child care facilities to serve growth, located within the Plan area.	HSA Office of Early Care & Education
Bessie Carmichael Supplemental Services	\$6,000,000	Central SoMa Mello- Roos Community Facilities District (CFD)	Annual funding to provide supplementary services to the school, such as additional mental health services and the ability to provide year-round programming	SFUSD
TOTAL	\$64,000,000			

<sup>13</sup> Central SoMa Planning Code sections pending Plan adoption

The School Impact Fee will accrue at the time projects receive building permits. It is directed to the San Francisco Unified School District for use at their discretion throughout the city. New school facilities are expected to serve a broader area than just Central SoMa and will cost significantly more than the funds generated by the fees in the Plan Area. Additional fees, including those collected by the School Impact Fee in previous years, will be required to accrue enough to build new facilities.

Funds from the Child Care Fee and Eastern Neighborhoods Infrastructure Impact Fee will accrue at the time projects receive building permits. They will go to the Child Care Facilities Fund, which is administered jointly by the City's Human Services Agency Office of Early Care and Education and the Low-Income Investment Fund (LIIF). The Child Care Fee money can be spent throughout the City, while the Eastern Neighborhoods fee must be spent within the Eastern Neighborhoods Plan Areas. Child care facilities are less costly than school facilities and might come online sooner. New developments have the option to satisfy up to their entire Eastern Neighborhoods Impact Fee requirement by directly providing publicly-accessible child care onsite through an In-Kind Agreement (IKA), which could result in faster delivery of services.

The funding for Bessie Carmichael School will be provided by the CFD, and will occur upon accrual of revenues. As an ongoing allocation, it need not be bonded against, and will be disbursed annually to the School District, with community oversight.

# IV. FUNDING STRATEGY

The previous section describes the funding necessary for infrastructure and other investments to accommodate the significant number of jobs and housing units envisioned in the Central SoMa Plan, as well as to address social, economic, and environmental needs and achieve the Plan's policy goals. To provide this funding, the City proposes requirements on new developments to help ameliorate and mitigate its impacts, in addition to the existing fees and development requirements in place. As stated previously, these requirements are designed to be consistent with the requirements of California Mitigation Fee Act and all proposed development impact fees have been evaluated against applicable maximum justified nexus amounts.

To help determine the requirements on new development, the City conducted a financial feasibility analysis (*Financial Analysis of San Francisco's Central SoMa Plan*<sup>1</sup>). This analysis utilized a Residual Land Value (RLV) model to evaluate the financial feasibility of prototypical development types (both before and after potential Plan adoption), estimate the amount of value created by the Plan, and test the financial impact of applying proposed development requirements and charges that would offset some amount of the new value created (a "land value capture" approach).

The resulting funding strategy includes different levels of requirements, based on the amount of development potential conferred on each property through adoption of the Plan (expressed as an increase in developable height and/or modifications to permit a greater number of land uses). All parcels in the Plan Area are assigned into one of several Central SoMa Public Benefit Tiers (Table 12), based on the amount of additional development potential created.<sup>2</sup>

Table 11
CENTRAL SOMA DEVELOPMENT TIERS<sup>3</sup>

INCREASED DEVELOPMENT CAPACITY	TIER
15-45 feet	Tier A
50-85 feet	Tier B
90 feet or more	Tier C

Tables 13 and 14 below summarize what a specific new development project would be obligated to pay in impact fees and taxes, based on the Development Tier of the underlying parcel and proposed land uses. Figures 15 and 16 map where these public benefit tiers occur in the Plan Area.

PUBLIC BENEFITS PROGRAM 17

<sup>1</sup> Developed by Seifel Consulting Inc. Available for download at: http://default.sfplanning.org/Cityw/de/Central\_Corridor/Central\_SoMa\_Financial\_Analysis\_Jan2017\_FINAL.pdf

<sup>2</sup> For areas currently zoned SLF or SALI and being rezoned to CMUO or WMUO, "additional development potential" is equal to the height limit proposed by the Central SoMa Plan. Elsewhere, "additional development capacity" is the change in height limit proposed by the Central SoMa Plan.

<sup>3</sup> The Financial Analysis from December 2016 had four public benefit tiers; the prior Tier C (90-165 feet) and Tier D (165+ feet) are now collapsed into a single tier,

Table 12
CENTRAL SOMA REQUIREMENTS FOR NEW DEVELOPMENT: NON-RESIDENTIAL (2017 RATES)<sup>4</sup>

REQUIREMENT	TIER A & B	TIER C	
EXISTING REQUIREMENTS			
<b>Jobs-Housing Linkage Fee</b> (\$/GSF; office rate shown; Sec. 413)	\$25.49		
<b>Eastern Neighborhoods Infrastructure Impact Fee</b> (\$/GSF; Sec. 423)	\$18.73		
<b>Transportation Sustainability Fee</b> (\$/GSF; office rate shown; Sec.	800-99,999 GSF: \$18.94		
411A)	>99,999 GSF: \$19.99		
Childcare Fee (\$/GSF; office and hotel rate; Sec 414 & 414A)	\$1.65		
<b>School Impact Fee</b> (\$/GSF; office rate shown; CA Ed. Code Sec. 17620)	\$0.54		
Public Art Fee (\$)	1% of construction cost (or direct provision on-site)		
Production, Distribution, and Repair (PDR) [# of Floor Area Ratios (FAR	R); Sec 202.8 & 249.78*]		
For projects seeking an Office Allocation of 50,000s square feet or more	0.4 FAR or replacement requirements per 2016's Proposition X (Planning Code Section 202.8), whichever is higher		
For projects not seeking an Office Allocation, or providing <50,000 square feet of Office	Replacement requirements per 2016's Proposition X (Planning Code Section 202.8)		
NEW REQUIREMENTS UNDER THE PLAN			
Central SoMa Community Infrastructure Fee (\$/GSF; Sec. 433*)			
For projects seeking an Office Allocation of 50,000 square feet or more	\$21.50	\$0	
All other projects	\$41.50	\$20	
<b>Mello-Roos Special Tax Community Facilities District</b> (CFD; \$/GSF/yr)	\$0	\$2.75 (4% escalation annually for 25 years, 2% thereafter)	
<b>Community Facilities Fee</b> (\$/GSF; Sec 428.1*)	\$1.75		
Transferable Development Rights (# of Floor Area Ratios; Sec 128.1)	\$0	1.25 FAR	
Privately-Owned Public Open Space (POPOS; Sec 138)	1 square foot for every 50 GSF of development		

<sup>\*</sup>Planning Code section pending Plan adoption.

<sup>4</sup> These tables show the amount of requirements on new development at the time of Plan Adoption. Impact fees shall be updated on an annual basis as fees are indexed or otherwise changed. The Fee Register and related information can be found online at http://impactfees.sfplanning.org. The Financial Analysis from December 2016 had four public benefit tiers; the prior Tier C (90-165 feet) and Tier D (165+ feet) are now collapsed into a single tier.

Table 13
CENTRAL SOMA REQUIREMENTS FOR NEW DEVELOPMENT: RESIDENTIAL (2017 RATES)<sup>5</sup>

REQUIREMENT	TIER A	TIERB	TIER C
EXISTING REQUIREMENTS			
Inclusionary Housing (Sec. 415)		OCID SI OPPRINCIPIO A CARACTERISTICA CONTRACTOR ACCORDINATION CONTRACTOR ACTION OF SIGNATURE IN A CARACTERISTIC	
On-Site Option	18% for rental and 20% for condo, escalating annually, per the requirements of Planning Code Section 415		
Affordable Housing Fee and Off-Site Options	30% for rental and 33% for condo		
<b>Eastern Neighborhoods Infrastructure Impact Fee</b> (\$/GSF; Sec. 423)	\$21.41		
<b>Transportation Sustainability Fee</b> (\$/GSF; Sec. 411A)	21-99 Units: \$8.13		
T11/)	100+ Units: \$9.18		
Childcare Fee (\$/GSF: Sec 414 & 414A)	1-9 Units: \$0.96		
Cinducate Fee (3/03F, 3ec 414 & 414A)	10+ Units: \$1.92		
School Impact Fee (\$/GSF; CA Ed. Code Sec. 17620)	\$3.48		
<b>Production, Distribution, and Repair (PDR)</b> [# of Floor Area Ratios (FAR); Sec 202.8 & 249.78]	Replacement requirements per 2016's Proposition X (Planning Code Section 202.8)		
NEW REQUIREMENTS UNDER THE PLAN			
<b>Central SoMa Community Infrastructure Fee</b> (\$/ GSF; Sec. 433*)	\$0	\$10	\$0
Mello-Roos Special Tax Community Facilities Distri	ct (CFD; \$/GSF/yr)		
Condo	\$0	\$3.30 (2% escalation)	\$5.50 (2% escalation)
Rental	\$0	\$0	\$0
Community Facilities Fee (\$/GSF; Sec 428.1*)	\$1.30		
<b>Production, Distribution, and Repair (PDR;</b> Sec 202.8 & 249.78)	For every gross square foot of PDR required per Proposition X (Planning Code Section 202.8), the project gets a waiver of four gross square feet (GSF) from the Eastern Neighborhoods Impact Fee		

 $<sup>{}^{\</sup>star}\mathsf{Planning}\,\mathsf{Code}\,\mathsf{section}\,\mathsf{pending}\,\mathsf{Plan}\,\mathsf{adoption}.$ 

<sup>5</sup> These tables show the amount of requirements on new development at the time of Plan Adoption, Impact fees shall be updated on an annual basis as lees are indexed or otherwise changed. The Fee Register and related information can be found online at http://impactfees.sfplanning.org. The Financial Analysis from December 2016 had four public benefit tiers; the prior Tier C (90-165 feet) and Tier D (165- feet) are now collapsed into a single tier.

Figure 14

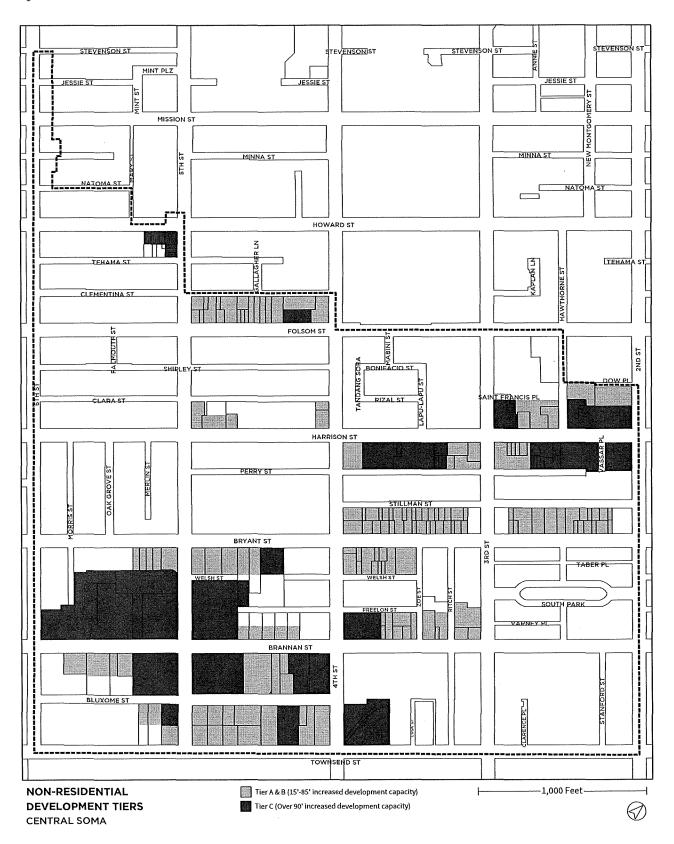
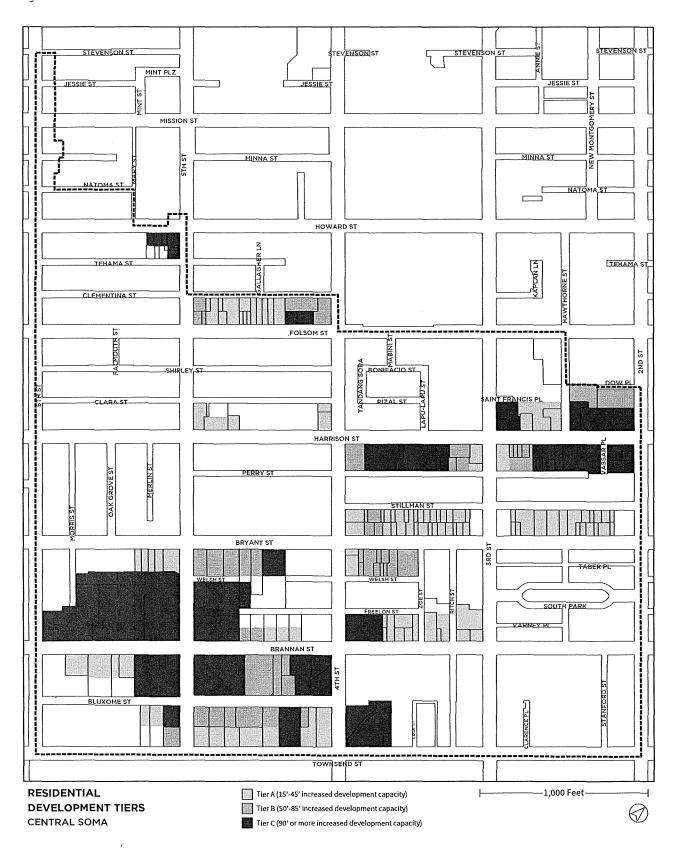


Figure 15



#### V. ADMINISTRATION & MONITORING

The successful implementation of the Central SoMa Plan will require collaboration among a diverse array of agencies, community members, and private actors. This section describes the interagency governance bodies and processes that will be chiefly responsible for overseeing implementation of the Central SoMa Plan and its public benefits. In addition, a number of the aforementioned funding sources each have their own processes for implementation, administration, and monitoring.

#### PLAN IMPLEMENTATION GOVERNANCE ENTITIES

#### San Francisco Controller's Office

The Controller serves as the chief accounting officer and auditor for the City and County of San Francisco, and is responsible for governance and conduct of key aspects of the City's financial operations. The office plays a key role in implementing area plans by managing the City's bonds and debt portfolio, and processing and monitoring the City's budget. The department produces regular reports and audits on the City's financial and economic condition and the operations and performance of City government.

The Controller's Office, working in concert with the Mayor's Office, IPIC, and other entities mentioned below, will also be responsible for overseeing a funding prioritization process in Central SoMa to help ensure that funds are allocated to public benefits in a logical and equitable manner.

The City is required to regularly report on impact fees revenues and expenditures. San Francisco Planning Code Article 4, Section 409 requires the San Francisco Controller's Office to issue a biennial Citywide Development Impact Fee Report<sup>1</sup> including:

- All development fees collected during the prior two fiscal years, organized by development fee account;
- All cumulative monies collected and expended over the life of each fee;
- The number of projects that elected to satisfy development impact requirements through in-kind improvements;
- Any annual construction cost inflation adjustments to fees made using the Annual Infrastructure Construction
  Cost Inflation Estimate published by the Office of the City Administrator's Office of Resilience and Capital
  Planning; and
- Other information required pursuant to the California Mitigation Fee Act Government Code Section 66001, including: fee rate and description; the beginning and ending balance of the fee account; the amount of fees collected and interest earned; an identification of each public improvement on which fees were expended and

22

<sup>1</sup> The FY2012-2013 and 2013-2014 report is available at: http://stcontroller.org/sites/default/files/FileCenter/Documents/6093-FY12-13%20%26%2013-14%20Development%20Impact%20Fee%20Report. Revised pdf

the percentage of the cost of the improvement funded with fees; an approximate construction start date; and a description of any transfers or loans made from the account.

Within the Controller's office, the Office of Public Finance (OPF) is responsible for issuing and managing the City's general fund debt obligations. The OPF will be responsible for administering the Central SoMa CFD, including developing revenue projections and overseeing the bond issuance process. Its mission is to provide and manage low-cost debt financing of large-scale, long-term capital projects and improvements that produce social and economic benefit to the City and its citizens while balancing market and credit risk with appropriate benefits, mitigations and controls.

#### **Capital Planning Committee**

The Capital Planning Committee (CPC) makes recommendations to the Mayor and Board of Supervisors on all of the City's capital expenditures. The CPC annually reviews and approves the 10-year Capital Plan, Capital Budget, and issuances of long-term debt. The CPC is chaired by the City Administrator and includes the President of the Board of Supervisors, the Mayor's Finance Director, the Controller, the City Planning Director, the Director of Public Works, the Airport Director, the Executive Director of the Municipal Transportation Agency, the General Manager of the Public Utilities System, the General Manager of the Recreation and Parks Department, and the Executive Director of the Port of San Francisco.

The IPIC fee revenue budgets and associated agency project work programs / budgets are incorporated as part of the 10-year Capital Plan. Updated every odd-numbered year, the Plan is a fiscally constrained expenditure plan that lays out infrastructure investments over the next decade. The Capital Plan recommends projects based on the availability of funding from various sources and the relative priority of each project. Enterprise departments (such as the San Francisco International Airport and Public Utilities Commission) can meet most needs from usage fees and rate payers. However, other fundamental programs that serve the general public (such as streets and fire stations) rely primarily on funding from the City's General Fund and debt financing programs.

#### Interagency Plan Implementation Committee (IPIC)

The Interagency Plan Implementation Committee (IPIC) is comprised of City staff members from various City Departments who are collectively charged with implementing capital improvements in connection with the City's Area Plans: Eastern Neighborhoods (comprised of separate Area Plans for Central SoMa, Central Waterfront, East Soma, Mission, Showplace Square / Potrero, and Western Soma), Market Octavia, Rincon Hill, Transit Center District, Balboa Park and Visitacion Valley (including the Executive Park Subarea Plan and the Schlage Lock Master Development). Developments within these area plan boundaries are required to pay impact fees specific to the respective Plan geographies, which are allocated through the IPIC and Capital Planning processes towards priority projects and other infrastructure needed to serve new growth.

The IPIC is required to develop a capital plan for each Plan Area and an Annual Progress Report indicating the status of implementation of each of the Area Plans. This report includes a summary of the individual development projects (public and private) that have been approved during the report period, progress updates regarding

public benefits program 23

implementation of the various community improvements in accordance with the Plan's projected phasing, and proposed departmental work programs and budgets for the coming fiscal year that describe the steps to be taken by each responsible department, office, or agency to implement community improvements in each plan area. The IPIC Annual Progress Report is heard each year before the Capital Planning Committee, the Planning Commission, and the Land Use and Economic Development Committee of the Board of Supervisors prior to finalization of the report. In addition, the IPIC Annual Progress Report, impact fee allocations, and related agency work programs and budgets are inputs to the City's 10-year Capital Plan, developed by the Capital Planning Committee.

Upon adoption of the Central SoMa Plan, the scope of IPIC's duties and areas of investment will expand. IPIC will be responsible for overseeing allocation of revenues from the Central SoMa Mello-Roos Community Facilities District (CFD). It is anticipated that the City may issue one or more bonds secured by these CFD Special Tax revenues, in order to facilitate timely implementation of public benefits. Annually, the IPIC shall develop a five-year plan for proposed expenditures of Special Tax revenues (these plans will be coordinated with projected Bond Proceeds), as forecasted by the Office of Public Finance.

As needed, the sub-committees will be formed to deliberate on specific issues of relevance to a subset of IPIC agencies, and/or on funding areas that involve non-City public agencies (such as the regional transportation funds). In the latter case, Joint Communities Facilities Agreements (JCFAs) will be formed for projects involving allocation of CFD funds to non-City public agencies.

The IPIC will also oversee administration of capital funding for environmental sustainability projects.

The Board of Supervisors has final authority over CFD revenue expenditures, based on recommendations by the Director of the Office of Public Finance, the Capital Planning Committee, and the IPIC.

#### **Eastern Neighborhoods Community Advisory Committee**

The Eastern Neighborhoods Citizens Advisory Committee (EN CAC) is the central community advisory body charged with providing input to City agencies and decision makers with regard to all activities related to implementation of the Eastern Neighborhoods Area Plans. The group was established as part of the Eastern Neighborhoods Area Plans (EN) and accompanying Code Amendments, and is comprised of 19 members representing the diversity of the plan areas, including renters, homeowners, low-income residents, local merchants, and community-based organizations.<sup>2</sup>

The EN CAC is established for the purposes of providing input on the prioritization of Public Benefits, updating the Public Benefits program, relaying information to community members regarding the status of development proposals in the Eastern Neighborhoods, and providing input to plan area monitoring efforts as appropriate (described further in the Plan Monitoring & Reporting section below). The EN CAC serves an advisory role, as appropriate, to the Planning Department, the IPIC, the Planning Commission, and the Board of Supervisors.

 $24\,$  central soma plan

 $<sup>2\</sup>quad \text{More information is available at: } \underline{\text{http://sf-planning.org/eastern-neighborhoods-citizens-advisory-committee}}$ 

The EN CAC also advises on the allocation of development fees to public benefits in each of the EN Plan Areas. These recommendations are advisory, as an input to the IPIC and Capital Planning Committee processes described above. The EN CAC will play a similar advisory role to recommend how Central SoMa Mello-Roos CFD revenues will be allocated, with the exception of funds for regional transit.

#### PLAN MONITORING & REPORTING

City agencies will be required to monitor and report on the implementation of the Central SoMa Plan, similar to the process in other established plan areas. The Planning Department, in coordination with the EN CAC, will be required to develop a Central SoMa Monitoring Report concurrently with the Eastern Neighborhoods Monitoring Report (scheduled to be updated in 2021, and at five-year intervals thereafter). This community and data-driven report will provide information on the residential and commercial development in the plan area, revenues from impact fees and other sources, and public/private investments in community benefits and infrastructure, and will include the following components:

- Central SoMa Implementation Matrix
- Development Activity
- Public Benefit
- Fees and Revenues
- Agency Responsibilities
- Budget Implications

Consistent with the procedure in other Plan Areas, this report shall be discussed at a hearing of the Planning Commission, and then forwarded to (and possibly heard at) the Board of Supervisors.

public benefits program  $25\,$ 

#### VI. DESCRIPTION OF CENTRAL SOMA FUNDING SOURCES

This section provides further information on the purpose, administration, and uses of various funding sources at time of Plan Adoption. For the most updated information on these funding sources, consult the Planning Code and associated legislation.

#### AFFORDABLE HOUSING

#### Inclusionary Housing Program (Sec. 415)

The Inclusionary Housing Program (Planning Code §415) requires new market-rate residential development projects to provide funding for affordable housing, either through direct on-site provision or via payment of the Affordable Housing Fee. Revenues from this Fee are directed to the Mayor's Office of Housing and Community Development (MOHCD), which utilizes the Fee to develop 100 percent affordable housing development and/or preservation of existing affordable units. Revenues from the Affordable Housing Fee may typically be used anywhere within the city. However, as discussed in Section III above, fees generated by projects within Central SoMa will be required to be expended within SoMa (i.e., the area bounded by Market Street, the Embarcadero, King Street, Division Street, and South Van Ness Avenue).

#### Jobs-Housing Linkage Fee (Sec. 413)

The Jobs-Housing Linkage Fee (§413) is a citywide impact fee levied on new non-residential developments of 25,000 GSF or greater. Analogous to the Affordable Housing fee, revenues from this Fee are directed to MOHCD, which utilizes the Fee to develop 100 percent affordable housing development and/or preservation of existing affordable units. Revenues from the Jobs-Housing Linkage Fee may typically be used anywhere within the city. However, as discussed in Section III above, Fees generated by projects within Central SoMa will be required to be expended within SoMa (i.e., the area bounded by Market Street, the Embarcadero, King Street, Division Street, and South Van Ness Avenue).

#### TRANSPORTATION

#### Transportation Sustainability Fee (Sec. 411A)

The Transportation Sustainability Fee (TSF; §411A) is a citywide impact fee assessed on both Residential and Nonresidential development, with funds directed to the Controller's Office and the San Francisco Municipal Transportation Agency (SFMTA) for programing and administration. Funds are allocated to projects specified in the Expenditure Program shown in Table 16 below: state of good repair projects (capital maintenance), system capacity expansion, complete streets projects, and regional transit improvements. Some uses are exempt from

26

paying the fee, including smaller market-rate residential projects (20 units or fewer), 100% affordable housing projects, and most nonprofit owned and operated uses.

Table 16
TSF EXPENDITURE PROGRAM

IMPROVEMENT TYPE	% ALLOCATION
Transit Capital Maintenance	61%
Transit Service Expansion & Reliability Improvements - San Francisco	32%
Transit Service Expansion & Reliability Improvements - Regional Transit Providers	2%
Complete Streets (Bicycle and Pedestrian) Improvements	3%
Program Administration	2%

Although TSF funds may be spent on transportation system improvements citywide, the Planning Code specifies that revenues will prioritize new/existing area plans and areas anticipated to receive significant new growth.

#### Central SoMa Infrastructure Impact Fee (Sec. 433)

In order to achieve the Plan's objective of ensuring that the area is well-served by transit, a new Central SoMa Fee (Sec. 433) is proposed on new residential and nonresidential development that would be used to fund local transit improvements within Central SoMa. The fee will be collected by the Planning Department and programmed through the IPIC and Capital Planning process, similar to other area plan impact fees.

#### PRODUCTION, DISTRIBUTION, & REPAIR (PDR)

#### Preservation of Production, Distribution & Repair Uses (Proposition X; Sec. 202.8)

Preserving Production, Distribution & Repair (PDR) space is a critical strategy to ensure ongoing economic diversity in the Plan Area. Preservation of existing space will naturally occur on sites where industrial protective zoning remains, such as along the freeway west of 4th Street (an area that is adjacent to other PDR uses and ill-suited for new development due to its lot configuration). In addition, preservation of PDR uses in much of the rest of the Plan Area will be necessitated based on the requirements of San Francisco's Proposition X, passed by the voters in November of 2016. This Proposition, codified in Section 202.8 of the Planning Code, requires retention or replacement of PDR space ranging from 50% of existing space (in areas zoned MUG or MUR before adoption of the Central SoMa Plan) to 75% (in areas zoned SLI or MUO before adoption of the Central SoMa Plan) to 100% (in areas zoned SALI before adoption of the Central SoMa Plan).

#### Creation of Production, Distribution & Repair Uses (Sec. 249.78)

In addition to the PDR preservation requirements of Proposition X (as discussed above), the Plan will require large office development to provide new PDR space of an area equivalent to 0.4 FAR (40 percent of their lot area). This amount of PDR may exceed what is already required.

The Planning Department will be responsible for overseeing compliance with these requirements, as part of the development review process. The process will verify Planning Code requirements are met to ensure that spaces are suitable for PDR use (including elements such as ceiling heights and parking/loading requirements).

#### PARKS & RECREATION

#### Privately-Owned Public Open Spaces (POPOS) Requirement (Sec 138)

Currently, the Plan Area has a great deficit of open spaces and recreation facilities, and significant investment will be needed to meet demand from new growth. In addition to providing new and rehabilitated public parks and recreation facilities, the Central SoMa Plan will also require larger nonresidential developments to provide Privately-Owned Public Open Spaces (POPOS), similar to the requirement in the Downtown Area Plan. Much of this space will be located outdoors at street level, open seven days a week. Some developments will have the option of providing space indoors and/or paying an in-lieu fee. All new office projects will be required to provide one square foot of POPOS for every 50 occupied square feet of office use. Unlike the policy in the Downtown C-3 districts, Central SoMa requires that this space be provided at ground level (for up to 15% of the parcel area), and provides an incentive for "active" recreation uses (including playgrounds, athletic courts, community gardens or dog runs).

The Planning Department is the agency primarily responsible for reviewing and approving POPOS proposals as part of the associated development application.

#### **SCHOOLS & CHILDCARE**

#### School Impact Fee (CA Education Code Sec. 17620)

The School Impact Fee (enabled by CA State Education Code §17620) is a citywide impact fee on new/expanded Residential and Non-Residential developments, with funds directed to the San Francisco Unified School District (SFUSD) for new capital facilities serving the public school population. Funds are not required to be spent in the Plan Area; revenues are programmed at SFUSD's discretion based on current and future projections of growth in the school-aged population in each neighborhood.

#### Child Care Fee (Sec. 414 & 414A)

The Child Care Fee (Planning Code §414 & 414A) is a citywide impact fee collected on Office and Hotel projects

greater than 25,000 GSF and on Residential and residential care developments adding more than 800 square feet of net new space. Funds are directed to the Human Services Agency Office of Early Care & Education and the Low-Income Investment Fund (LIIF; a non-profit child care developer contracting with the City) to develop new capital facilities for child care services. Funds may be spent citywide and are not required to be spent within the Plan area.

#### **CULTURAL PRESERVATION**

#### Transferable Development Rights (TDR; Sec. 128.1)

In order to support the preservation of historic resources in the Plan Area, Central SoMa includes a Transferable Development Rights (TDR) requirement, similar to the requirement in the Downtown Area Plan. Non-residential development projects in Public Benefits Tiers C and D will be required to purchase the equivalent of 1.25 Floor Area Ratio (FAR) worth of TDR credits from historic buildings in exchange for the right to build to higher densities. In essence, the program allows historic properties to sell "excess" development capacity (e.g. since the historic resource precludes building to similar densities as surrounding parcels), providing funds for building restoration and maintenance. Although the Planning Department administers and enforces the TDR program, the transactions themselves are implemented privately and purchase terms (i.e. prices) are not regulated by the City.

#### **CULTURAL PRESERVATION & NEIGHBORHOOD STABILIZATION**

#### Community Facilities Fee (Sec. 428.1)

The Community Facilities Fee is a new impact fee that would be applicable to all new development in the Plan Area. Fees will be collected by the Planning Department and directed to MOHCD to support the development of new space for nonprofit community facilities, such as health clinics and job training sites. The City, potentially in partnership with nonprofit developers, will use the funds to develop new space for community facilities. This may take several forms, such as a centralized hub for nonprofit space and/or a network of individual sites. In addition, the City is exploring the potential to provide such spaces collocated with new affordable housing developments, developed by MOHCD and its partners.

#### AREA-PLAN & MULTI-CATEGORY FUNDING SOURCES

#### Eastern Neighborhoods Infrastructure Impact Fee (Sec. 423)

The Eastern Neighborhoods Infrastructure Impact Fee (Planning Code §423) is an area plan impact fee that was

PUBLIC BENEFITS PROGRAM 29

adopted concurrently with the Eastern Neighborhoods Area Plan in 2008. The Central SoMa Plan Area is an Eastern Neighborhoods Plan, being constituted of areas that were formerly parts of the East SoMa and Western SoMa Plan Areas. Projects in Central SoMa will continue to pay the Eastern Neighborhoods Infrastructure Impact Fee, which is administered by the Planning Department and the Interagency Plan Implementation Committee (IPIC) in consultation with the Eastern Neighborhoods Community Advisory Committee (ENCAC). Funds are used to pay for infrastructure within the following Plan Areas: East SoMa, Showplace/Potrero Hill, Mission, Central Waterfront, Western SoMa, and Central SoMa. Funds are allocated into public benefit categories shown in table 17 below.

Table 17
EASTERN NEIGHBORHOODS INFRASTRUCTURE IMPACT FEE EXPENDITURE PROGRAM

IMPROVEMENT TYPE	(RESIDENTIAL	% ALLOCATION (NON-RESIDENTIAL DEVELOPMENT)
Complete Streets: Pedestrian and Streetscape Improvements, Bicycle Facilities	31%	34%
Transit	10%	53%
Recreation and Open Space	47.5%	6%
Childcare	6.5%	2%
Program Administration	5%	5%

#### Central SoMa Mello-Roos Community Facilities District (CFD)

A Mello-Roos Community Facilities District (CFD) is an ongoing tax to pay for necessary infrastructure and services. The Central SoMa Plan proposes to establish a Mello-Roos CFD that would be paid by new developments receiving a significant upzoning through the Plan (Non-Residential Tier C and Residential Tiers B & C). This CFD will be established through a legal formation process roughly concurrent with the adoption of the Central SoMa Plan.

CFDs are beneficial for infrastructure planning because they offer a reliable and predictable revenue stream, as the taxes are paid annually over the life of the subject development project for a set term defined by the CFD (as opposed to a one-time payment for impact fees). In addition, the CFD could be established to fund both capital infrastructure and ongoing operations & maintenance, the latter of which is a critical funding need that cannot legally be funded by impact fees. Finally, a CFD provides the City with the option to bond against the future revenue stream, thus providing funding to build needed infrastructure much sooner, ideally before or at the same time as the anticipated new development.

#### OTHER SOURCES OF FUNDING

The fees and requirements discussed above are largely designed to mitigate the infrastructure needs created by new development. However, there are already substantial needs in the neighborhood. The responsibility for responding to some needs will need to be shared with a broader set of stakeholders than just new developments (sea level rise mitigation, for instance). As such, additional revenue sources will be needed to create a fully sustainable neighborhood. These additional revenue mechanisms will require interdepartmental efforts that

 $30\,$ 

continue after the Plan's adoption, and may require future authorization by the Mayor and Board of Supervisors. A few potential sources of additional funding are described below

#### **General Fund**

The City's discretionary property tax proceeds are deposited into the General Fund, and are available for the appropriation to any public purpose, including operations, programs, maintenance, and capital projects. Theoretically, these revenues could be directed to the Plan Area to accelerate the delivery of public benefits, or to fund other public benefits not identified here.

#### **Grants & Bonds**

Many local, state, and federal agencies offer potential grants to fund needed capital projects. In particular, regional and state funds earmarked to facilitate higher density development near major transit infrastructure (such as the One Bay Area Grants run by the Metropolitan Transportation Commission) are a good fit for the goals of the Plan and could potentially be paired with matching local funds.

Other local bond measures may provide additional opportunities to fund projects identified here or in the future. For instance, San Francisco voters have adopted multiple bond measures in recent years to fund new or renovated parks and open spaces.

# Direct provision through Development Agreements and other negotiated conditions of approval

The Plan's Key Development Sites and other sites with significant development potential represent another potential mechanism to provide needed infrastructure. Project sponsors may elect to provide some of these community benefits directly, through mechanisms such as a Development Agreement or other negotiated condition of approval. These benefits may be provided in-lieu of some other requirement, or they may be voluntarily provided above and beyond the development requirements. It is impossible to predict how many projects would opt to do this; however, a number of the initial project proposals for the Key Development Sites do include some amount of voluntary community benefits.

public benefits program 31

# EXHIBIT V.3C DRAFT GUIDE TO URBAN DESIGN


# GUIDE TO URBAN DESIGN

#### **PURPOSE**

- To convey design guidance that is specific to Central SoMa in a way that complements and supplements the requirements of the Planning Code and pending citywide Urban Design Guidelines; and
- To visually demonstrate Central SoMa Plan bulk controls.

#### **CONTENTS**

- 1. Additional Architectural Guidance This section contains additional guidance for implementing the architectural vision for the Plan Area beyond what was written under Objective 8.6 of the Plan;
- 2. Visualizing Bulk Controls This section contains a graphical representation of the implementation of the skyplane, mid-rise, and tower controls contained in Implementation Measures 8.3.3.1, 8.3.3.2, 8.3.3.4, 8.3.4.1, and 8.3.4.2.



855 Folsom. Photo by Natoma Architects 178 Townsend. Photo by Blake Marvin, HKS, Inc.

Folsom and Dore, Photo by Brian Rose Historic building, Photo by SF Planning South Park Cafe, Photo by Julia Spiess and Frank Schott

#### PART 1: ADDITIONAL ARCHITECTURAL GUIDANCE

This section contains additional guidance for implementing the architectural vision for the Plan Area conveyed by Plan Objective 8.6: "Promote high quality architecture that enhances the neighborhood." Specifically, it includes guidance around the following Implementation Measures:

- **8.1.2.1** Provide fixtures, furnishings, and art at interior and exterior ground floor openings to invite and support use of adjacent public areas
- **8.6.2.1** Utilize application of "skyplane" as a device to create interestingly shaped buildings
- **8.6.2.2** Harmonize new building designs with existing neighborhood materials but in a contemporary or reinterpreted way
- **8.6.2.3** Recognize and enhance existing local form and geometry variations to support neighborhood-specific architecture
- **8.6.2.4** Employ innovative architectural ideas for larger projects that provide a clear organizing principle for design
- 8.6.3.2 Utilize material systems that visually diminish upper facades
- **8.6.5.1** Modulate larger projects vertically or horizontally, whichever is more appropriate, to reflect surrounding lots and massing patterns
- **8.6.5.2** For projects with more than one building, recognize and respond to the existing pattern of long blocks, open spaces, and large and small streets
- **8.6.5.3** Vary the roofs of buildings for projects with long facades.

# Developing Site Concepts and Massing

Unlike downtown, the South of Market long blocks, low-rise buildings, and wide streets provide a more open experience of sun and sky. Central SoMa alleys contrast this "bigness" with more human-scaled environments.

Below are suggested, not prescribed, means that meet the intention of the implementation measure.

#### **Support Lots of Sky**

Employ the flexibility of skyplane to creatively shape upper mass away from large streets and alleys. When employing skyplane, consider the building base to the be the prominent and durable architecture and the upper building portion above the urban room as a more recessive, sculptural or even etherial component. Consider volumetrically sculpting the tops of buildings to reflect the human scale, for example: contemporary versions of the mansard roof, indentions for smaller-scale balconies, clock towers, or light boxes that express interior use.

#### **Enhance Horizontality**

While vertical articulations are common in most of San Francisco, designers working in the southern portion of Central SoMa should consider how horizontal geometry reads more strongly. The long blocks of Central SoMa offer opportunities for large floorplate


buildings but long undifferentiated facades, however, are not ideal for a positive street experience. Consider developing a modulated horizontality to express the existing environment, but with other articulations and fine-grained texture to create a visually compelling urban room.

#### **Precinct-Specific Form**


Central SoMa has several distinct building clusters that require more nuanced site design considerations, for example: 5th and Brannan, South Park, 5th and Howard, smaller residential enclaves, and parcels close to the freeway. Note and respond to urban form types and scales within these areas including nearby proposed projects.

#### Enhance a Scale-shift

Recognize the scale changes from the large street environments to the small scale alleys by relating facade textures and modulation to equivalent heights



Bryant Street elevation. Photo by Google Maps



Brannan Street, Photo by SF Planning

Taber Alley. Photo by SF Planning

and proportions. Consider how building or landscape corners turn between these two environments and how the pedestrian experience can transition. Examine building openings that lead to alleys or open spaces for opportunities as gateways. Include neighborhood landmark features such as clock towers, special geometry, refined materials, coloration or other demarcating devices.

#### **Engage Wide Streets**

The existing wide streets of Central SoMa will remain and be reinforced as the streetwall heights are designed to match their widths. Alternating big and small gaps are a familiar pattern in the pedestrian experience of Central SoMa. Designers should consider the cadence, proportions, and widths of alleys and wide streets in developing mid-block passages, entries to POPOS and courtyard spaces.


## Selecting Contextual Materials

Central SoMa has rich and varied histories that have left material patterns and scales. Contemporary architecture and construction techniques should express their time, but thoughtfully within the lineage of the neighborhood.

Below are suggested, not prescribed, means that meet the intention of the implementation measure.

#### **Express Industrial Legacy**

Consider re-introducing familiar elements from historic building elements, for example: sawtooth light portals, longer spans for open floorplates, corrugation for texture and articulation, roll up doors to support active street frontages, and small wall openings to highlight the human scale. These elements should not be considered an industrial aesthetic but rather a reinterpretation of their benefits for contemporary programs and uses.



Neighborhood buildings. Photo by SF Planning

#### **Support Historic Character**

Adaptively re-use existing fabric in innovative ways. This includes developing very contemporary language or "hyphenations" with older low-rise buildings.

#### Provide masonry buildings

Designers should consider using materials that offer textures or geometries at the scale of brick. While brick is not endemic to all of Central SoMa, its scale of texture, however, is a familiar pattern demonstrated in earlier eras, such as corrugated metal, plate steel, industrial sash windows, larger window spans, frame buildings, and load-bearing masonry buildings with large spans. Consider contemporary materials that employ similar logics for scale, texture and access but avoid mimicry or appropriation.

#### Offer Gritty Architecture

Repeatedly noted by residents as both a benefit and detriment, the "grit" of Central SoMa can be positively interpreted as environments that are "eclectic," "surprising," or "hardy." Provide durable materials at the ground floor that are more rugged and resilient. Consider using facade systems that allow for small-scale flexible or modular insertions that would be easy to repair or swap for a change in technology, artistic exploration, or other future adaptation. Offer pedestrian scale indentions at the ground floor that could host seating or outdoor work areas. Support production activities being visible from or extending into the alley network.

# Programming Architecture to Support Public Space

Central SoMa's history of industrial and art production have fostered it as a place of innovation and experimentation. Consider how furnishings and programming will help Central SoMa support this character and evolve over time.


Below are suggested, not prescribed, means that meet the intention of the implementation measure.

#### Support the Alley Experience


Alleys in Central SoMa foster both quiet residential neighborhoods and industrial overflow. Rather than being just utilitarian, they can sponsor art, outdoor workspace or places to hang out. The Department recommends thoughtfully inventing alley way uses that can support full and safe pedestrian use while still facilitating loading and the other rougher functional uses needed by PDR uses at the ground level.

#### Offer Mid-Block Surprises

To animate alleys and public open space, offer and program small spaces that are flexible for different activities, for example, fold out galleries, flexible kiosks, micro-retail, art or lighting installations, playful street furnishings, or places for outdoor workshops or maker activities. Create stewardship programs that



Loading dock near Little Skillet. Photo credit: Kendra Aronson.



Taber Alley, Photo by Street Arts SF

support or host curated events or activities. Where panels, solid surfaces, or other less pedestrian-friendly elements are required for utilitarian purposes, consider those as opportunities for art, special materials, or display.

#### **Provide Maker Spaces**

As a place of production, Central SoMa favored interior uses that were rough, eclectic, and supported invention and less pristine or tightly honed activities. Consider PDR as an active ground floor use where making or distributing material goods can be a recognized human endeavour through the use of transparency, openings, lighting, and doorways. Consider inventing ways for this use to invite pedestrian views or engagement through affiliated retail or more organized cultural events.

#### **PART 2: VISUALIZING BULK CONTROLS**

This section contains a graphical representation of the implementation of the skyplane and tower controls contained in Implementation Measures 8.3.3.1, 8.3.3.2, 8.3.3.4, 8.3.4.1, and 8.3.4.2. It includes images for three kinds of buildings:

Buildings taller than 160 feet subject to tower controls

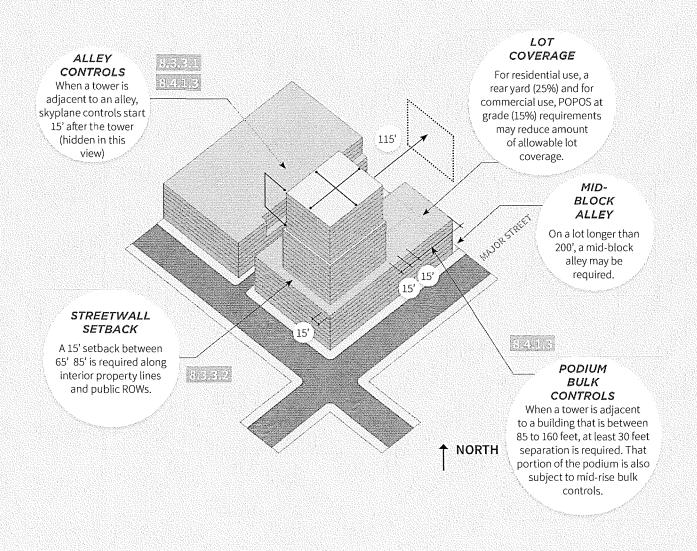
Buildings above 85 feet but not taller than 160 feet subject to skyplane controls

**Buildings 85 feet and less** subject to skyplane controls when fronting on narrow streets and alleys

# Bulk Controls for Buildings Taller than 160'

Central SoMa will allow a handful of buildings taller than 160 feet, to punctuate important intersections (such as at the Caltrain station). To support height at these locations while still supporting light, air, and sun access to the streets, the Plan includes:

Below is a majority but not complete depiction of Implementation Measures (referenced by number that may affect the building envelope.



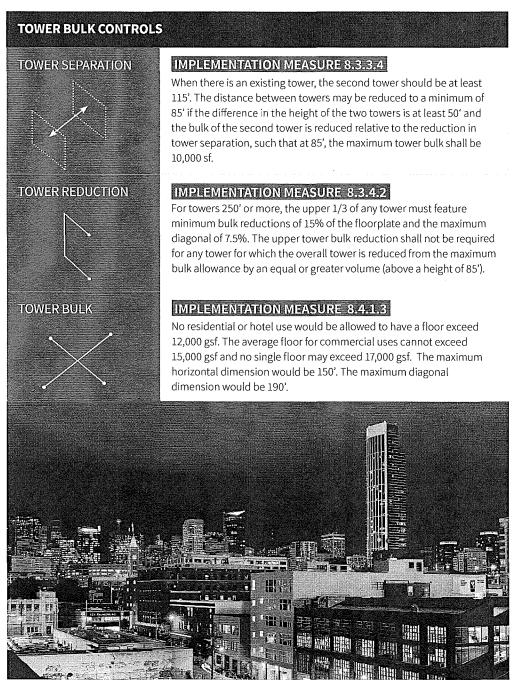
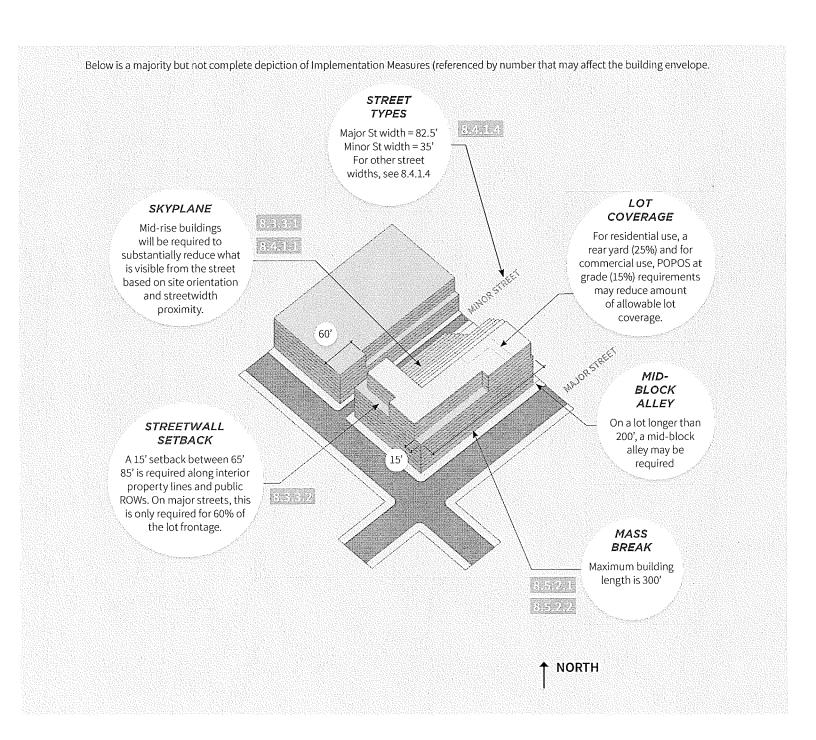


Photo by Daniel Austin Hoherd, Flickr (CC BY-NC 2.0).

## Bulk Controls for 130' or 160' Tall Buildings

Central SoMa is primarily designed to be a mid-rise district, with buildings of 85 feet to 160 feet. To support this density while still supporting light, air, and sun access to the streets, the Plan includes:

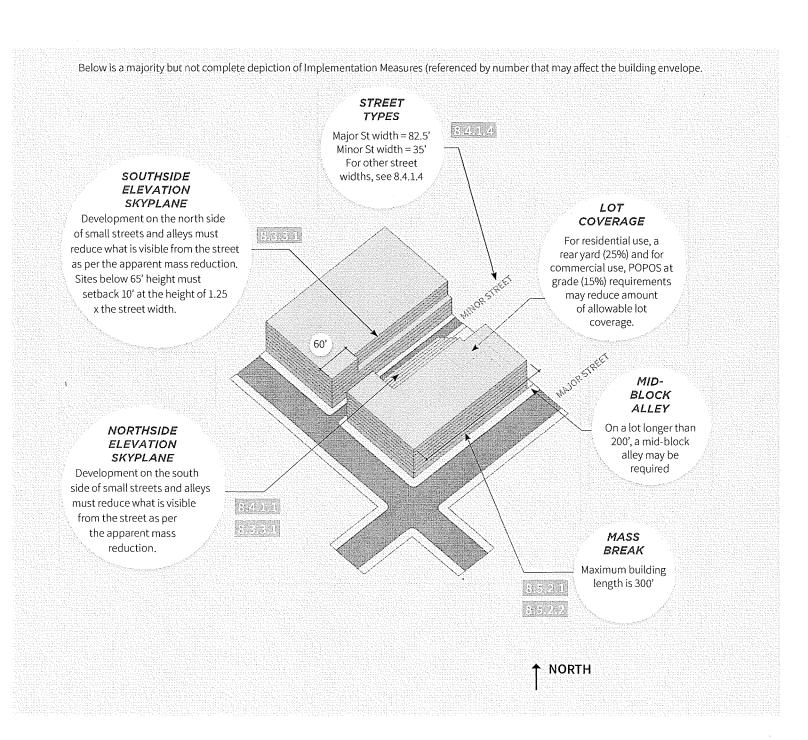


GUIDE TO URBAN DESIGN 11

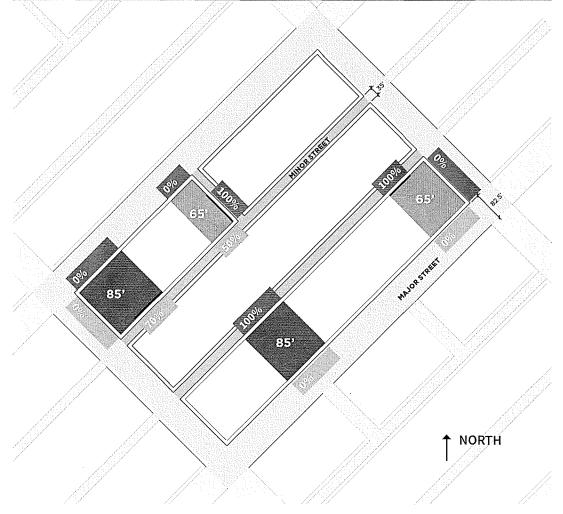
SKYPLAN	IE APPARENT MASS RE	DUCTION %		
Haghai	Building Face is on:	South elevatio	n%: North elevatio	n %: At height:
160'	35' wide street 82.5' wide street	70% 70%	100% 80%	above 35' above 85'
130'	35' wide street 82.5' wide street	85% 50%	100% 67%	above 35' above 85'
	Eres .	130'		130
				\\\\\\\\\\\\\\\\\\\\\\\\\\\\\\\\\\\\\\
	160'		// / / / / / / / / / / / / / / / / / /	or the state of th
		7.18 <sup>10</sup>	50'	
				↑ NORTH

# Bulk Controls for Buildings 85' or Shorter

Small streets and alleys in Central SoMa offer special neighborhood character. To maintain this character by supporting light, air, and sun access to these streets, the Plan includes:



SKYPLANE APPARENT MASS REDUCTION %					
#leigin	Building Face is on:	South elevation %:	North Elevation %:	Atheight	
85'	35' wide street	70%	100% -	above 35'	
65'	35' wide street	50%	100%	above 35'	
<65'	35' wide street	10' at 1.25x St width	100%	above 35'	



# EXHIBIT V.3D DRAFT KEY DEVELOPMENT SITE GUIDELINES

#### **KEY DEVELOPMENT SITE GUIDELINES**

#### **PURPOSE**

The Central SoMa Plan Area contains a number of "key development sites" - large, underutilized development opportunities with lot areas ranging from 25,000 square feet to well over 100,000 square feet (see Figure 1). By providing greater direction to the development of these sites, the City has an opportunity to maximize public benefits and to ensure that their development directly delivers critical public benefits, such as:

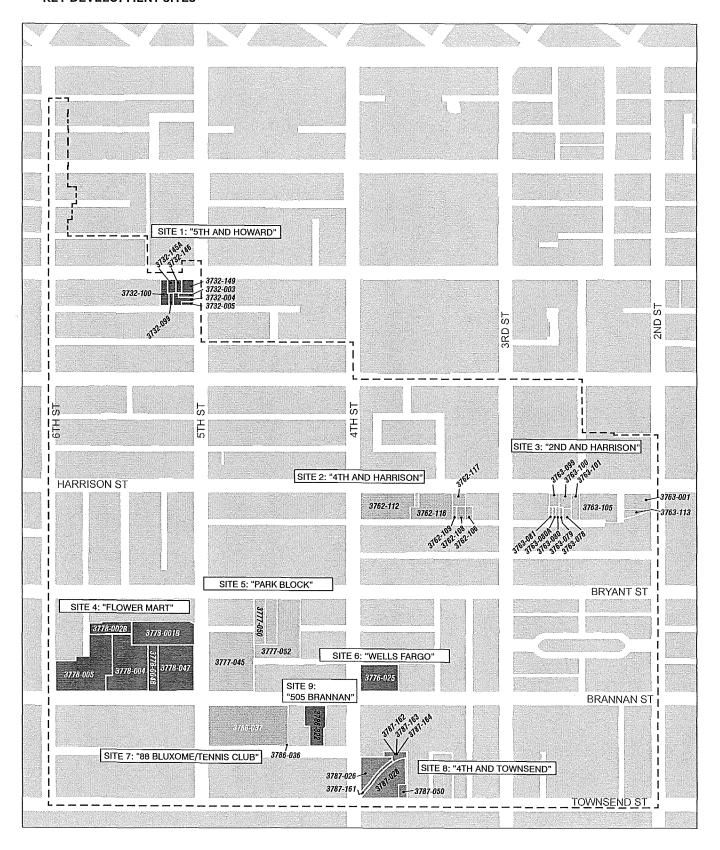
- Affordable housing, per Plan Policy 2.3.1: "Set affordability requirements for new residential development at rates necessary to fulfill this objective;"
- Protections and incentives for production, distribution, and repair space, per Plan Policy 3.3.4:
   "Provide incentives to fund, build, and/or protect PDR;"
- A large hotel serving the Convention Center, per Plan Policy 3.5.1: "Allow hotels throughout the growth-oriented parts of the Plan Area;"
- Pedestrian access, per Plan Policy 4.1.9: "Expand the pedestrian network wherever possible through creation of new narrow streets, alleys, and mid-block connections;"
- New public parks, per Plan Policy 5.2.1: "Create a new public park in the highest growth portion of the Plan Area" and Plan Policy 5.2.2: "Create a new linear park along Bluxome Street between 4th and 5th Streets;"
- A new public recreation center, per Plan Policy
   5.3.1: "Increase the amount of public recreation center space, including the creation of a new public recreation center;"
- Child care, per Plan Policy 2.6.2: "Help facilitate the creation of childcare facilities"; and

 Public plazas, per Plan Policy 5.5.1: "Require new non-residential development and encourage residential development to provide POPOS that address the needs of the community."

Finding space on which to locate these kinds of public assets is tremendously difficult in a highly developed neighborhood like SoMa. But on these key development sites, the City can partner with the developer to address the unique design challenges that could constrain the creation of these amenities in exchange for their provision.

The draft Key Development Site Guidelines contained in this document are intended to help fulfill the opportunities for public benefits and address these design challenges. In doing so, these Guidelines are intended to help implement Objective 8.5 and Policy 8.5.1 of the Central SoMa Plan. Objective 8.5 states, "Ensure that large development sites are carefully designed to maximize public benefit," whereas Policy 8.5.1 states, "Provide greater direction and flexibility for large development sites in return for improved design and additional public benefits." The intent is for these guidelines to be further refined and codified with the adoption of the Central SoMa Plan, with additional refinement to occur as these projects seek entitlement from the City.

Figure 1
KEY DEVELOPMENT SITES



#### SITE 1: "5TH AND HOWARD"

#### **Existing Conditions**

The 31,000 square foot site currently contains a large surface parking lot covering most of its area. It also includes two small two-story commercial buildings, one fronting Howard Street with parking in the rear and one extending from Howard Street to Tehama Street.

#### **Development Potential**

Based on the proposed height, bulk and zoning parameters, there is potential for approximately four to five hundred thousand square feet of total development at this site across all uses, including any office, residential, retail, hotel, and PDR on the site. This site is currently under the ownership of a non-profit housing development organization, and the expected development on the site would consist of a residential project with a very high percentage of affordable housing.

#### Potential Public Benefits

This site has the potential to provide a substantial amount of affordable housing, approximately 400 housing units, at least 2/3 of which would be affordable to very low, low, and moderate income San Franciscans. This would greatly exceed the percentage of below market rate housing otherwise required for the site (as contained in Part C of the Central SoMa Implementation Strategy, "Requirements for New Development").

#### **Potential Flexibility**

#### Height

The site could contain two buildings – one of 300 feet and one of 180 feet. To maximize affordable housing units, the Plan could allow the 180-foot building to utilize the height to be treated as a mid-rise building rather than a tower (per Implementation Measure 8.5.1.2), in which case it would be allowed to have floor plates larger than 12,000 square feet and be within 30 feet of the adjacent tower.

#### Massing

Where buildings are taller than 160 feet, the Plan requires a 15-foot setback along all property lines at a height of 85 feet (per Implementation Measure 8.3.4.2). To maximize affordable housing units, the Plan could allow a partial reduction this setback requirement. However, at that height, design techniques including articulation (and not simply materiality and surface treatments) must be used to distinguish the streetwall podium from the tower. The Plan could also modify the apparent mass reduction requirement (per Implementation Measure 8.3.3.1) along Howard Street for the 180-foot building.

#### **Design Guidelines**

#### Parking and Loading Access

To minimize conflicts on Howard and 5th Streets, any parking and loading for provided on this site shall be accessed off of Tehama Street.

#### SITE 2: "4TH AND HARRISON"

#### **Existing Conditions**

The 102,000 square foot site currently contains four single-story buildings, including automobile parking for commuters and other non-residential uses.

#### **Development Potential**

Based on the proposed height, bulk and zoning parameters, including requirements for mid-block alleys, there is potential for approximately one million square feet of total development at this site across all uses, including any office, residential, retail, hotel, and PDR on the site.

#### Potential Public Benefits

Because of its large size, the site has the potential to provide space for one or more of the following as described further below: 1) an affordable housing site, 2) affordable space for production, distribution, and repair, 3) a public recreation center.

#### Affordable Housing Site

This site contains the potential for dedicating a portion of the site for a 100% affordable housing development while still including a large footprint for a substantial commercial development. Should this site yield an affordable housing site, the preferred location would be interior to the block facing Harrison Street, with a size of between 15,000 – 30,000 square feet (which is the Mayor's Office of Housing and Community Development's preferred size for affordable housing developments).

#### Production, Distribution, and Repair

Any proposed office building on this site would be required to provide PDR space (per Implementation Measure 3.3.3.1). While the City cannot require that this

space be subsidized as part of the Plan, the project sponsor could provide affordable rents to through a development agreement or other mechanism.

#### **Public Recreation Center**

Because of its large size and development potential, this site contains the potential to include the new public recreation center being sought by the City. Such a recreation center could be stand-alone, or for purposes of site efficiency, incorporated into the affordable housing site or a proposed office development. Any proposed recreation center should coordinate the amenities and offerings with those available at the Gene Friend Recreation Center located at 6th and Folsom Streets.

#### **Potential Flexibility**

#### Height

If providing on-site affordable housing and/or a recreation center, the Plan could allow up to 25 feet of additional height on the buildings on the site (per Implementation Measure 8.5.1.2).

#### Massing

The Plan's "skyplane" requirements mandate mass reduction from 50-80% along street-facing property lines (per Implementation Measure 8.3.3.1). If required to provide on-site affordable housing and/ or a recreation center without diminishing overall project development potential, the Plan could allow a reduction of the "skyplane" requirements along some combination of Harrison Street and 4th Street. This reduction would be designed to shift the building mass in a manner that emphasizes the corner of 4th and Harrison.

#### **Design Guidelines**

#### Mid-Block Connections

Per Planning Code Section 270.2, the site will be required to provide a mid-block connection between Harrison and Perry Streets. The mid-block connection should be located in the middle-third of the block.

#### Pedestrian Experience under I-80

Current pedestrian conditions along 4th Street under I-80 along could be improved in a number of ways to create a safer, more engaging environment. The project could provide or contribute to public art, lighting and other improvements in coordination with the City.

#### Parking and Loading Access

Any parking and loading provided shall be accessed off of Perry Street and/or the new mid-block alley.

#### Privately-owned public open space (POPOS)

New development is required to provide POPOS, on-site or within 900 feet of the project. A good location for this project's POPOS is off-site under the I-80 freeway, on the west side of 4th Street, where it could serve to activate the street (in keeping with Implementation Measures 4.1.10.1 and 5.3.2.1). If provided on-site, the project's POPOS should be an inviting indoor space along 4th Street as well as the mid-block alley between Harrison Street and Perry Street.

#### SITE 3: "2ND AND HARRISON"

#### **Existing Conditions**

The site currently contains five buildings. There is a four story, 65,000 square foot commercial building on Harrison Street between 2nd Street and Vassar Place. To the west of Vassar Place, covering the full lot from Harrison Street to Perry Street, is a four story, 150,000 square foot historically significant commercial building. West of that building are three two-story commercial buildings fronting Harrison Street with parking lots fronting Perry Street.

#### **Development Potential**

Based on the proposed height, bulk and zoning parameters, there is potential for approximately 1.2 million square feet of total development at this site across all uses, including any office, residential, retail, hotel, and PDR on the site.

#### Potential Public Benefits

As a large site, the site has the potential to deliver one or more of the following as described further below: 1) increased affordable housing, 2) affordable space for production, distribution, and repair, 3) a large hotel, 4) child care, and 5) pedestrian experience under I-80.

#### Affordable Housing Site

The collection of parcels west of the site's historic building has been proposed for a residential tower. With additional development potential, the site could potentially exceed the affordability levels required by the Plan.

#### Production, Distribution, and Repair

Any proposed office building on this site would be required to provide PDR space (per Implementation Measure 3.3.3.1). While the City cannot require that this

space be subsidized as part of the Plan, the project sponsor could provide affordable rents to through a development agreement or other mechanism.

#### Large Hotel

The City is seeking large hotels (500 rooms or more) in the proximity of the Moscone Convention Center (as discussed in Implementation Measure 3.5.1.1). This site could accommodate such a hotel.

#### Childcare

Neighborhood support services, particularly childcare, are critical to support the vision of Central SoMa and maintain a diversity of residents in the Plan area, consistent with Draft Plan Objective 2.6. The proposed site would have the potential to provide an on-site child-care facility, to support the expanding population.

#### Pedestrian Experience under I-80

Perry Street runs between this site and the AC Transit bus storage facility, and is largely underneath the I-80 freeway. In addition, Perry Street dead-ends before reaching 2nd Street. The result is that existing conditions are unattractive and unsafe, as well as lacking connectivity. This project may have the opportunity to incorporate public realm and street improvements that connect Perry Street to both 2nd Street and Vassar Street and thereby improve the connectivity. Additionally, the project could provide or contribute to public art, lighting and other improvements along the bus facility and otherwise under I-80.

#### **Potential Flexibility**

#### Height

The Plan contains two potential height limits for this key development site – a lower height and a higher height that could only be achieved through provision of the affordable housing and large hotel described above. This would include up to 350 feet east of Vassar Place, 200 feet on the Lot 105 and 350 feet on the collection of parcels to its west.

#### Massing

The Plan's tower controls establish a maximum floorplate of 12,000 square feet for hotels (per Implementation Measure 8.3.4.2) and a minimum distance of 115 feet between any two towers (per Implementation Measure 8.3.3.4). Achieving the City's desired minimum number of hotel rooms on-site could require the hotel tower to exceed the Plan's proposed maximum floor size and dimensions, as well as its minimum tower separation. However, such a tower would be required to be set back to the maximum degree possible from Harrison Street.

#### Privately-owned public open space (POPOS)

The Plan's POPOS requirements state that the development's POPOS should be open to they sky (per Implementation Measure 5.5.1.1). However, the location of the site adjacent to the freeway is not highly conducive to an outdoor POPOS. Simultaneously, a use that activates 2nd Street for pedestrians is very important along that busy street. As such, the Plan could allow an exception to the requirement that the POPOS be open to the sky, and instead provide an enclosed POPOS, as long as it is at sidewalk grade and has a clear ceiling height of at least 25 feet and meets other standards for design and performance.

#### Lot Consolidation

To maintain historic neighborhood character, the Plan bans consolidation of lots containing buildings with historic or neighborhood-character buildings (per Implementation Measure 7.6.1.1). As shown in Plan Figure 7.2, several parcels fronting Harrison and 2nd Streets would not be allowed to consolidate with other parcels under this provision. However, on this large site, this requirement may impact the ability to achieve both public benefits and superior design and potential for public benefits. Therefore, the Plan could allow the project to consolidate these lots.

#### **Design Guidelines**

#### Mid-Block Connections

The development site has the potential to add a portion of Lot 112. If this occurs, the development should connect Vassar Place all the way from Harrison Street to Perry Street. However, a second mid-block connection in addition to Vassar Place is unlikely to provide an important pedestrian route, given the availability of Vassar Street and the lack of a mid-block connection south of Perry Street, and could diminish from the street wall along Harrison Street. Therefore, the project may not be required to develop a second mid-block connection. Parking and Loading Access Parking and loading should be provided off of Perry Street or Vassar Place, but not 2nd Street or Harrison Street.

#### **CONTENTS**

The following information is contained for each key development site:

- The existing conditions on the site (as of January 2018);
- Its development potential, based on proposed zoning and height limit;
- The "Potential Public Benefits," which, as the name implies, describes the public benefits that could be provided on the site that are not otherwise required by the Plan, tailored to the unique potential of the site;
- The "Potential Flexibility," which describes the potential exceptions from the Plan's Implementation Measures that may be necessary to achieve the increased public benefits, tailored to the unique circumstances of each site and of provision of the potential public benefits; and
- The "Design Guidelines," which describe site-specific strategies to best implement the Plan's policies where such explicit direction is not already given by the Plan.

#### SITE 4: "FLOWER MART"

#### **Existing Conditions**

The site currently contains a large wholesale flower market consisting of single-story warehouses, smaller shops, parking, and ancillary facilities. Additionally, there is a surface parking lot at the corner of 5th and Brannan that has been used to store utility vehicles. Located at the north end of the site is a shared easement that serves as a service drive for the wholesale flower market and its northern neighbors.

#### **Development Potential**

Based on the proposed height, bulk and zoning parameters, including requirements for mid-block alleys, there is potential for at least 2.4 million square feet of total development at this site across all uses, including any office, residential, retail, hotel, and PDR on the site.

#### Potential Public Benefits

As a large collection of parcels, the site has the potential to deliver one or more of the following as described further below: 1) a replacement Flower Mart at subsidized rents, 2) an affordable housing site.

#### Wholesale Flower Market

Any proposed office building on this site would be required to provide PDR space (per Implementation Measure 3.3.3.1). It is important that such space be provided for the current wholesale flower market tenants as well as future operators, and that the facility is provided at affordable rents to ensure their longevity and financial success. The City and the project sponsor are considering a development agreement to ensure that this occurs.

#### Affordable Housing Site

Current plans for the site do not contemplate the inclusion of housing, due to potential conflicts with the operations of the wholesale flower market. However, if such conflicts were mitigatable, and housing were contemplated on the site, such housing could also provide space for on-site affordability. The large size of the site could enable the potential for a 100% affordable housing development of 15,000 – 30,000 square feet, potentially at the corner of 6th and Brannan, while still including a substantial commercial development.

#### **Potential Flexibility**

#### Massing

The site design is driven by the wholesale flower market's need for a continuous ground floor operation of almost three acres. Given this consideration, the City could allow the following exceptions to the streetwall (per Implementation Measure 8.1.3.1), skyplane (per Implementation Measure 8.3.3.1), tower separation (per Implementation Measure 8.3.3.4), tower bulk (per Implementation Measure 8.3.4.2), setback requirements (per Implementation Measure 8.3.4.2), and building length (per Implementation Measure 8.5.2.2):

- The potential for the building at the corner of 5th and Brannan to have its 15-foot setback would occur up to a height of 105 feet rather than 85 feet;
- The "mid-rise" portion of the building above the wholesale flower market to go to 200 feet rather than 160 feet, provided this increase is only located internally to the block along the mid-block connection created by the project;

- A reduced setback at 85 feet along 5th Street and Morris Street for a small percentage of the building;
- A reduced setback for the tower proposed at the corner of 6th and Brannan Streets:
- A waiver of the the bulk reduction in the top 1/3 of the tower;
- An ability to exceed the maximum building length of 300 feet if the project still contains an architectural mass break (respecting the intent of Planning Code Section 270.1) and is largely permeable and open to the elements at the ground floor; and
- A waiver of the narrow streets setback and skyplane requirements at the new midblock east-west paseo and expanded service lane.

#### PDR Space

To ensure no net loss of PDR due to the Plan, the Plan proposes 100 percent replacement of PDR space in areas being rezoned from SALI to PDR (per Implementation Measure 3.3.3.1). However, by increasing the efficiency of the current wholesale flower market, it is possible to have the same amount of businesses and workers on a smaller footprint. As such, the Plan could allow an exception to the 100 percent replacement requirement.

#### Lot Consolidation

To maintain historic neighborhood character, the Plan bans consolidation of lots containing buildings with historic or neighborhood-character buildings (per Implementation Measure 7.6.1.1). As shown in Plan Figure 7.2, the site parcels fronting both 5th and 6th Streets that would not be allowed to consolidate with other parcels. On this large site, this requirement runs counter to the ability to achieve superior design and

potential for public benefits. Therefore, the Plan could allow the project to consolidate these lots.

#### **Design Guidelines**

#### Mid-Block Connections

Per Planning Code Section 270.2, the site will be required to provide multiple mid-block connections. These should be utilized to create an alley network on this block – one of the few in SoMa without one. This should include an east-west connection through the entire block, potentially as an extension of Freelon Street. This should also include a north-south connection from Brannan Street to the east-west connection.

#### Pedestrian Experience under I-80

Current pedestrian conditions along 5th Street under I-80 along could be improved in a number of ways to create a safer, more engaging environment. The project could provide or contribute to public art, lighting or other improvements in coordination with the City.

#### Parking and Loading Access

Parking and loading should be provided off of an existing or new alley or service drive. Given the size and industrial nature of this site, it may require multiple parking access points.

### Privately-owned public open space (POPOS)

Due to the site's size, there are multiple ways to meet the intent of the POPOS requirement. This could include pedestrianizing a large portion of the required mid-block connections. This could also include a large centralized public space on the site. Any such space should be oriented to maximize sunshine.

#### **Ground Floor Activation**

Presuming the replacement wholesale flower market is at the ground floor, it will be important to ensure that the facility is designed to support activation at this level during the afternoon and evening hours when the wholesale flower market typically has no to low activity. The portion of the building fronting POPOS should be lined with active commercial and/or community uses that serve the local population into the evenings and weekends.

KEY DEVELOPMENT SITE GUIDELINES 11

#### SITE 5: "PARK BLOCK"

#### **Existing Conditions**

The site includes a nearly 100,000 square foot parcel (Lot 045) fronting Brannan and 5th Streets that includes a two-story building of approximately 40,000 square feet that formerly was a San Francisco Chronicle printing plant (now partially used for animal care), as well as a large parking lot. The site includes three parcels fronting Brannan Street, including a 60,000 square foot "L" shaped parcel (Lot 052) currently owned by the San Francisco Public Utilities Commission (SFPUC) and used primarily for open air storage of light poles. The other two lots are each about 19,000 square feet and contain low-rise industrial structures; one (Lot 051) contains a one-story auto body shop and the other (Lot 050) is used for additional storage by the SFPUC.

#### **Development Potential**

Based on the proposed height, bulk and zoning parameters, including requirements for mid-block alleys, there is potential for approximately one million one hundred thousand square feet of total development at this site across all uses, including any office, residential, retail, hotel, and PDR on the site.

#### Potential Public Benefits

As a large collection of parcels, the site has the potential to deliver one or more of the following as described further below: 1) a public park, 2) an affordable housing site, 3) affordable space for production, distribution, and repair.

#### **Public Park**

The Central SoMa Plan has identified this site as the preferred location for a new public park (as discussed in Implementation Measure 5.2.2.1). The potential

park on this site could be up to an acre in size (~43,000 square feet), with a minimum desirable size of approximately three-quarters of an acre (~32,000 square feet). If located on the interior to this typical large SoMa block, it would be protected from noise and traffic by its location and could be accessed by up to six public streets based on implementation of the design recommendations discussed below. Given the limited opportunities to identify a site for a park of this size, the creation of this park is a very high priority of the Plan.

#### Affordable Housing Site

This site contains the potential for development on a portion of the site (between 12,000 – 18,000 square feet) of a 100% affordable housing development while still including a large footprint for a substantial commercial development. Should this site yield an affordable housing site, the preferred location would include a significant frontage facing the proposed park, which would directly benefit the residents and help provide "eyes" on the park around the clock throughout the week, in addition to that provided by the new adjacent commercial buildings, as well as ensuring a diversity of uses fronting the park.

#### Production, Distribution, and Repair

Any proposed office building on this site would be required to provide PDR space (per Implementation Measure 3.3.3.1). While the City cannot require that this space be subsidized as part of the Plan, the project sponsor could provide affordable rents to through a development agreement or other mechanism.

#### **Potential Flexibility**

#### Height

If providing a public park and/or on-site affordable housing, the Plan could allow up to 25 feet of additional height on the buildings on the site (per Implementation Measure 8.5.1.2).

#### Massing

The Plan's "skyplane" requirements mandate mass reduction from 50-80% along street-facing property lines (per Implementation Measure 8.3.3.1). Recognizing that the proposed park substantially reduces the site's development potential, the Plan could allow the "skyplane" requirements to be reduced on this site, as viewed from Brannan, 5th, Bryant, and Welsh Streets. This reduction would shift the building mass in a manner that increases sun access to the park by moving it towards the corner of 5th and Brannan, towards Welsh Street, and towards Bryant. The buildings would still need to establish a strong streetwall of 65 feet to 85 feet along the major streets, step back substantially above that height, and use architectural techniques to render the upper portion deferential to the lower portion.

#### **Design Guidelines**

#### Mid-Block Connections

The new mid-block connections required on this site should connect and extend the existing dead end alleys directly to the public open space, and increase the pedestrian permeability through the interior of this block, as follows:

1. Connect the two ends of Welsh Street: This alley would provide east-west pedestrian access through the block and remove two dead-end conditions.

Welsh Street will be connected through the newly created park.

- 2. Connect Freelon Street to 5th Street. This alley would provide east-west pedestrian access through the block and remove a dead-end condition.
- 3. Connect Freelon Street to Brannan Street: This connection should provide direct access to the proposed park (discussed above) from Brannan Street. The intersection of this mid-block connection with Brannan Street should be located as far to the east as possible, in order to effectively reduce the block length, provide most direct alignment to the park, and most closely align with both a proposed mid-block pedestrian crossing on Brannan Street and with a required mid-block connection on block 3786 ("88 Bluxome/Tennis Club" site).
- 4. Connect Bryant Street to Welsh Street: This connection should provide direct access to the proposed park from Bryant Street.

#### Pedestrian Experience under I-80

Current pedestrian conditions along 5th Street under I-80 along could be improved in a number of ways to create a safer, more engaging environment. The project could contribute to this improvement in coordination with the City.

#### Parking and Loading Access

Any parking and loading provided shall be designed to minimize conflicts with the use of and access to the public park.

#### Privately-owned public open space (POPOS)

As required by the Plan, the site will provide a significant amount of POPOS. This space should be located adjacent to the proposed public park to expand its size, and/or designed to enhance access to the park (via making the new mid-block connections pedestrian-only).

#### **Ground Floor Activation**

Activation of the park is critical. As required by the Plan, the park shall be lined with active uses, particularly retail, community uses (e.g., childcare), and PDR. To maximize activation, the ground floor uses should be diversified, in terms of users and time of use. Residential uses should be located facing to the park to provide additional eyes on it round the clock.

#### Light and Wind in the Public Park

The park and the development must be designed cooperatively to ensure that the project remains feasible and that the park does not reduce the site's development potential. That being said, the massing and design of the buildings should afford the park a substantial amount of sunshine and a minimum amount of wind to ensure its use and enjoyment.

#### SITE 6: "WELLS FARGO"

#### **Existing Conditions**

The site includes a 6,000 square foot single-story building containing a Wells Fargo bank branch and a chain coffee shop, as well as a large parking lot.

#### **Development Potential**

Based on the proposed height, bulk and zoning parameters, there is potential for approximately three- to four-hundred thousand square feet of total development at this site across all uses, including any office, residential, retail, hotel, and PDR on the site.

#### Potential Public Benefits

As a single, relatively modest sized parcel the site has the potential to deliver one or more of the following as described further below: 1) affordable space for production, distribution, and repair, 2) a public recreation center.

#### Production, Distribution, and Repair

Any proposed office building on this site would be required to provide PDR space (per Implementation Measure 3.3.3.1). While the City cannot require that this space be subsidized as part of the Plan, the project sponsor could provide affordable rents to through a development agreement or other mechanism.

#### **Public Recreation Center**

This site contains the potential to include the new public recreation center being sought by the City. Any proposed recreation center should coordinate the amenities and offerings with those available at the Gene Friend Recreation Center located at 6th and Folsom Streets.

#### **Potential Flexibility**

#### Massing

Since the site is proposed to be zoned at 200 feet, it could choose to develop as a tower, subject to the rules discussed in Implementation Measure 8.3.3.4, and the exceptions discussed here would not be necessary. However, if the site chooses to develop subject to the controls of a mid-rise building, with a maximum height of 160 feet, it could provide significantly more light and air onto Freelon Alley than the tower scenario. To support this outcome, the Plan could allow 1) an alteration of the skyplane requirements so that there is still significantly more light and air on Freelon Street than under the tower scenario, though less than otherwise required by Implementation Measure 8.4.1.1, and 2) a minor reduction in apparent mass reduction on Brannan Street. Such a gesture could help emphasize the importance of the corner of 4th and Brannan Streets.

#### Privately-owned public open space (POPOS)

To maximize development potential on the site, and in return for the public benefits described above, the City could allow the POPOS not open to the sky, as long as it has a clearance of at least 25 feet and meets other standards for design and performance included in Implementation Measure 5.5.1.1.

#### **Design Guidelines**

#### Mid-Block Connections

Per Planning Code Section 270.2, the site may be required to provide a new mid-block connection connecting 225-foot long lot frontages on Brannan and Freelon. However, given the existing permeability of the block (via such alleys as Freelon, Welsh, Zoe, and Ritch), such an alley is not necessary. If provided,

KEY DEVELOPMENT SITE GUIDELINES 15

it should serve as a POPOS and be activated by uses within the development.

#### Pedestrian Experience under I-80

Current pedestrian conditions along 4th Street under I-80 along could be improved in a number of ways to create a safer, more engaging environment. The project could provide or contribute to improvements in coordination with the City.

#### Parking and Loading Access

Any parking and loading provided shall be accessed off of Freelon Street, rather than 4th Street or Brannan Street.

#### Privately-owned public open space (POPOS)

Part of the POPOS requirement on this site can be met through the required five foot setback along 4th Street, which is necessary to provide adequate sidewalk widths (see Implementation Measure 4.1.1.2). As per the remaining POPOS requirement, notwithstanding the potential exception discussed above, a good location for this project's POPOS is off-site under the I-80 freeway, where it could serve to activate the street (in keeping with Implementation Measures 4.1.10.1 and 5.3.2.1). If such a POPOS is infeasible, the site should consider a pedestrianized mid-block connection on the eastern end of the property (as discussed above) or through a setback along Freelon Street. The POPOS should not be provided as a "carve out" along 4th or Brannan Streets that diminishes from the streetwall provided by the building (per Implementation Measure 8.1.3.1).

#### SITE 7: "88 BLUXOME/TENNIS CLUB"

#### **Existing Conditions**

The site is currently utilized as a private recreational facility, most prominently featuring the city's only indoor tennis courts.

#### **Development Potential**

Based on the proposed height, bulk and zoning parameters, including requirements for mid-block alleys, there is potential for approximately one million square feet of total development at this site across all uses, including any office, residential, recreational, retail, hotel, and PDR on the site.

#### Potential Public Benefits

This large site has the potential to deliver one or more of the following as described further below: 1) an affordable housing site, 2) public recreation center, 3) Bluxome Linear Park.

#### Affordable Housing Site

This site contains the potential for dedicating a portion of the site (between 15,000 – 30,000 square feet) for a 100% affordable housing development while still including a large footprint for a substantial commercial development. Should this site yield an affordable housing site, the preferred location would be interior to the block.

#### **Public Recreation Center**

This site contains the potential to include the new public recreation center being sought by the City. For purposes of site efficiency, such a recreation center could be incorporated into the affordable housing site or a proposed office development. Any proposed recreation center should coordinate the amenities and offerings with those available at the Gene Friend Recreation Center located at 6th and Folsom Streets.

#### Bluxome Linear Park

The site contains the potential to create the new linear park along Bluxome Street between 4th and 5th Streets. While part of this requirement could meet the Plan's POPOS requirements (per Implementation Measure 5.5.1.1), construction of the entire park would likely exceed the amount of required POPOS.

#### **Potential Flexibility**

#### Height

If providing an on-site affordable housing and/or a public recreation center, the Plan could allow up to 25 feet of additional height on the buildings on the site (per Implementation Measure 8.5.1.2).

#### Massing

The Plan's "skyplane" requirements mandate mass reduction from 50-80% along street-facing property lines (per Implementation Measure 8.3.3.1). In return for the public benefits discussed above, the City could allow a reduction of the "skyplane" requirements along some combination of Bluxome, Brannan, and 5th Streets. This reduction would be designed to shift the building mass in a manner that emphasizes the corner of 5th and Brannan Streets. For the potential tower on the western portion of the site, the design should explore ways to increase floorplates and dimensions in a fashion that is minimally visible from the street, given the depth of the development lot. For the potential mid-rise building in the eastern portion of the site, it may be necessary to add mass on the upper floors to account for development capacity lost in providing the additional public benefits. These potential exceptions should be mindful of potential shadow impacts on the proposed park on the north side of Brannan Street (see "Park Block" site).

KEY DEVELOPMENT SITE GUIDELINES 17

#### Production, Distribution, and Repair

The Plan requires that any proposed office building on the site would be required to provide PDR space (per Implementation Measure 3.3.3.1). The City could allow this PDR requirement to be waived in return for providing more than one of the public benefits discussed above.

#### Design Guidelines

#### Mid-Block Connections

Per Planning Code Section 270.2, the site will be required to provide a mid-block connection between Brannan and Bluxome Streets. The mid-block connection between Brannan and Bluxome Streets should be located in the middle-third of the block. While a new mid-block connection could be required east from 5th Street, it is unlikely that such a connection would benefit the circulation pattern in the area, and is therefore not a priority.

#### Parking and Loading Access

Any parking and loading provided shall be accessed off of Bluxome Street, rather than 5th Street or Brannan Street. To minimize disruption of the proposed linear park along Bluxome, this loading should occur as far east on the site as possible.

#### Light and Wind in the Public Park

The development on the site should consider its effects on shadows and wind on the proposed Bluxome Street linear park, balancing this issue against other massing considerations on the site.

#### SITE 8: "4TH AND TOWNSEND"

#### **Existing Conditions**

The site currently has several uses. On the triangular lot fronting 4th Street is a single-story building hosting two retail uses – a restaurant and a coffee shop. On the triangular lot fronting Townsend Street is a single story furniture store. In the northeast corner of the site are two residential condominiums and a commercial condominium. These are connected via a driveway to a curb cut at the intersection of 4th and Townsend.

#### **Development Potential**

Based on the proposed height, bulk and zoning parameters, including requirements for mid-block alleys, there is potential for approximately one million square feet of total development at this site across all uses, including any office, residential, retail, hotel, and PDR on the site.

#### **Potential Public Benefits**

As a large collection of parcels, the site has the potential to deliver one or more of the following as described further below: 1) an architectural identifier for the Plan Area, 2) pedestrian access to transit.

#### Architecture

The corner of 4th and Townsend is the intersection of two rail lines – Caltrain and the Central Subway. The Plan seeks to emphasize the importance of this location by establishing the Plan Area's highest height limits. Additionally, the Plan seeks to use distinctive architecture to demarcate the importance of this site and serve as an identifier of Central SoMa on the skyline.

#### Pedestrian Access to Transit

The ongoing upgrades to Caltrain and the completion

of the Central Subway are both going to bring a lot of new people to the intersection of 4th and Townsend Streets. To facilitate the movement of these pedestrians across this busy intersection, this development sites should consider ways to facilitate pedestrian movement through this block, including a new connection to Lusk Street. It should also consider incorporation of underground pedestrian access to the Caltrain station.

#### **Potential Flexibility**

#### Land Use

The Plan requires parcels larger than 40,000 square feet south of Harrison Street to be primarily non-residential (per Implementation Measure 3.1.1.1). The Plan could allow this site to be a primarily residential development, with potential for ground floor retail. This exception would be tied to the provision of non-residential development beyond otherwise required at an affiliated site (i.e., the Park Block site, currently proposed for development by the same sponsor).

#### Massing

The site has the potential for two towers designed in an architecturally superior way. Given this consideration, the City could allow exceptions to tower separation (per Implementation Measure 8.3.3.4), tower bulk (per Implementation Measure 8.3.4.2), and setback requirements (per Implementation Measure 8.3.4.2), as follows:

 A reduced tower separation between the two buildings, so that there is a perceived separation of approximately 50 feet on the lower half of the tower and 70 feet on upper third of the building;

- Allow the expression of the desired 50 foot height difference be within the massing of each tower, rather than between towers;
- An increase in the bulk such that the towers may have an individual floorplate of more than 12,000 square feet until the upper third of the towers, and the top 1/8 of the towers must have floorplates of no more than 8,000 square feet each;
- A waiver from the streetwall requirement to allow the setbacks below the podium to be gradual and to exceed five feet;
- An increase in the plan dimension and diagonals of the towers up to 270 feet;
- A reduced setback at 85 feet along Townsend Street, though this setback could be no less than 10 feet

#### Design Guidelines

#### Parking and Loading Access

To minimize impacts to transit vehicles traversing the intersection of 4th and Townsend Streets, all vehicle access to the site must be from Townsend Street at the eastern edge of the site. New curb cuts are not permitted along 4th Street.

#### Public Plaza

The City requires residential projects to provide open space, and provides an incentive to make such open space publicly accessible. This site would be a good location for one or more such public open spaces, which could include a substantial, accessible, and inviting public plaza.

#### SITE 9: "505 BRANNAN"

#### **Existing Conditions**

The 25,000 square foot site currently contains a recently completed 130,000 square foot, six-story office building.

#### **Development Potential**

Based on the proposed height, bulk and zoning parameters, there is potential to add up to 165,000 square feet of additional office development on top of the existing office building.

#### Potential Public Benefits

#### Bluxome Linear Park

The site contains the potential to create the new linear park along Bluxome Street between 4th and 5th Streets.

#### Potential Flexibility

#### Massing

The Plan requires tower separation of at least 115 feet (Implementation Measure 8.3.3.4) and for towers to be set back from all property lines by 15 feet (Implementation Measure 8.3.4.1). This addition to this building is expected to be entitled after entitlement of an adjacent tower at 646 4th Street. To facilitate the construction of the addition at 505 Brannan, the tower separation controls could be reduced, though the separation should be the maximum feasible. Strategies should be used to minimized the perceived separation, such as off-setting the buildings to the maximum degree possible. The building could also be allowed to have a reduced setback at its western boundaries, particularly around Block 3786 Lot 039 that has an irregular configuration with the 505 Brannan lot.

KEY DEVELOPMENT SITE GUIDELINES

## EXHIBIT V.3E DRAFT KEY STREETS GUIDANCE

#### **CENTRAL SOMA KEY STREETS GUIDANCE**

#### **PURPOSE**

This Key Streets Guidance document will further the implementation of the Central SoMa Plan by providing street-specific guidance for the neighborhood's major east-west and north-south streets: 2nd, 3rd, 4th, 5th, 6th, Howard, Folsom, Harrison, Bryant, Brannan, and Townsend. This additional guidance will benefit City agencies, the community, and major development project sponsors as the design of these "key streets" is considered and implemented over the 25-year Plan horizon.

Although the Central SoMa Plan area only includes four to five blocks of each key street, the visions and benefits described in this guidance could inform planning for the entire length of each roadway corridor. For ease of use, this document is organized by street, which is how most of these improvements will be implemented. As with much of the Plan, an underlying goal is to thoughtfully leverage each future investment to maximize quality of life for everyone living, working, and playing in Central SoMa. In the neighborhood, streets and sidewalks occupy over 70% acres - nearly one-third of the land area. As such, our investments in these streets should emphasize creating healthy, vibrant, and green places for people to walk, gather, recreate, and experience nature.



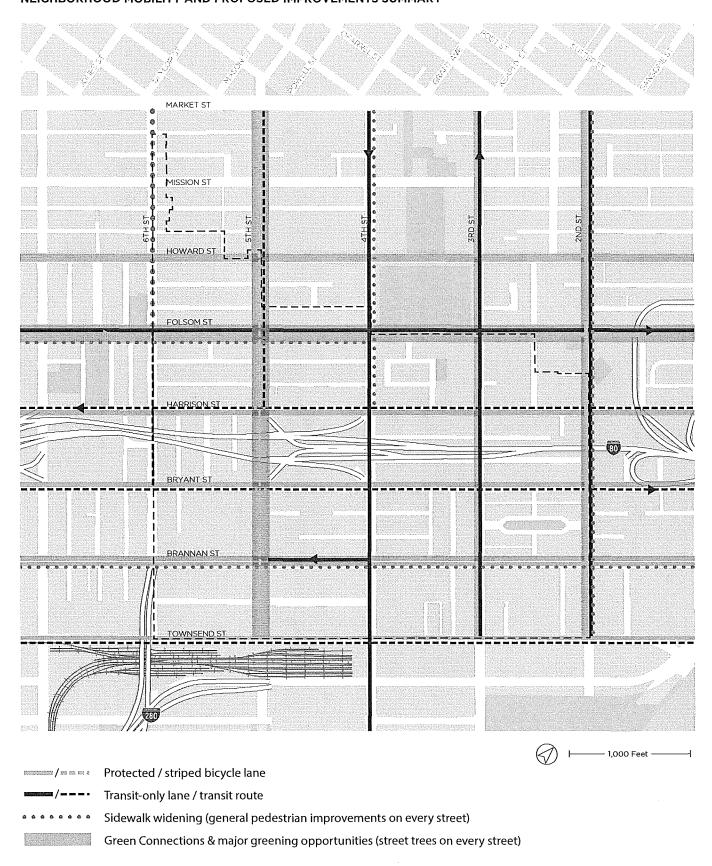
SEMTA, SEDPW, SE Planning, SEPUC, and SE Environment (as needed)

#### RELEVANT PLAN GOALS, OBJECTIVES, AND POLICIES

Goal 4 of the Central SoMa Plan (contained in Chapter 4) is to "Provide Safe and Convenient Transportation that Prioritizes Walking, Bicycling, and Transit." Chapter 4's comprehensive suite of Objectives and Policies seeks to improve mobility and reduce traffic congestion through street and sidewalk improvements that support and prioritize sustainable transportation modes (walking, biking, and transit). In addition, Goal 6, "Create and Environmentally Sustainable and Resilient Neighborhood," recognizes complete streets and sidewalks as critical opportunities to amplify environmental sustainability and resilience (air quality, stormwater management, urban flooding, greening/ biodiversity, and energy use). Together, the Objectives and Policies of this chapter also support the City's larger climate mitigation (greenhouse-gas reduction) goals.



Figure 1
NEIGHBORHOOD MOBILITY AND PROPOSED IMPROVEMENTS SUMMARY




#### UNIVERSAL ELEMENTS AND DESCRIPTIONS

Pedestrian comfort, greening. resiliency. and resource efficiency are concepts are applicable to all of Central SoMa's streets. This section describes these concepts in more detail.

- e Pedestrian comfort includes amenities along sidewalks and medians that contribute to safe, convenient, and attractive walking environments. Such improvements help fulfill the City's pedestrian safety policies (especially Vision Zero) and sustainability policies (such as having 80% of all trips be by sustainable means by 2030). Elements include wider sidewalks to accommodate increased populations, signalized crosswalks and bulb outs to improve crossings, street trees and landscaping for experience of nature and more, furnishings and other public amenities for respite and gathering, and improved lighting and public art.
- Greening refers to a mix of street trees for shade and beauty, landscaped medians and sidewalks for pollinator habitat, green infrastructure incorporated as urban design and place making elements, and living walls on adjacent building facades. These elements may be incorporated throughout streets, sidewalks, medians and bike lane buffers, and adjacent open spaces. Local air quality, mental health, biodiversity, stormwater management, micro-climate comfort, and environmental justice issues are all enhanced through a robust integration of nature into the built environment. In Central SoMa, special attention is needed on the identified Green Connections (2nd Street and Folsom Street) and around/under the elevated freeway. The Plan directs all landscaping throughout the neighborhood to use climate appropriate and habitat supportive plants, which prioritize native or non-native/non-invasive species (see www. sfplantfinder.org for an easy-to-use tool for plant selections that support this biodiversity vision).

 Resilience and resource-efficiency tools include those that reduce greenhouse gas emissions and energy use include well-designed and appointed streets that encourage walking/biking/transit (sustainable mobility), publicly accessible electric vehicle charging, and LED streetlights. Well-designed green infrastructure helps reduce urban flooding impacts by detaining and slowing precipitation that falls on streets and sidewalks. This is especially helpful in already built urban centers like Central SoMa where raising site elevations on a project-byproject basis is challenging. Advanced stormwater management also provides downstream benefits to the City's wastewater system by reducing water volumes in the combined sewer system. Finally, stormwater is a non-potable water source that if captured, detained, and treated properly may be used for local park irrigation and street cleaning.



3



Figure 2
PROPOSED AMENITY SUMMARY

This table summarizes the information contained in the following pages.

							P 9 全		\$			+ / ₹	
STREET													
2nd	χ	x	Х			X	Х			X	Х	Х	
3rd		Χ	Х	Х			Х	X			Х		
4th		Х	Х	Х			Х	200 T			Х		
5th		Χ			X		Х	Χ	Χ		Χ		
6th	X	X			X		Х				Х		
Howard		Х				X	Х	_ X	Х		Х	X	
Folsom	X	Х	Х	Х		X	Х	X		X	Х	Х	
Harrison	X	Χ					Х		Х		Х		Х
Bryant									Х		Х	-	X :
Brannan	X	X		Х		X	Х	X	X			Х	
Townsend		Х	Х			X	Х					Х	
Townsend  Sugar Anna S	MAC HERE IN	REVENE TRANS	AS AN		ES AN ES SPECT	X S NO STANDING COMMENTS OF ST	M RICE NAMED	Strict of	E COME	ON SERVI	SO (SO)	STATION OF THE PARTY OF THE PAR	5

#### **HOWARD STREET**

#### Vision

Howard Street is the westbound companion to eastbound Folsom Streets to its south. It is envisioned as a one-way roadway with two travel lanes and a two-way protected bicycle lane. Identified in the SFMTA's Fiscal Year 2017-2021 Capital Improvements Program from 3rd to 11th streets, Howard Street is a key piece of the neighborhood's pedestrian and bicycle network, as well as a major conduit for people biking from downtown through SoMa to areas further south and west.

- Pleasant and safe pedestrian realm with sufficient sidewalks, shorter and more frequent crossings, greening, furnishings/gathering spaces, and art.
- Safe cycling with a two-way protected bike lane on the south side of the street, in between the existing sidewalk and new median strip.
- A new median in envisioned to protect the bicycle lane users and for a mix of loading, greening, and other public amenities.
- Landscape areas should be included in medians, bulb-outs, and sidewalks as feasible. As complementary to local stormwater management, landscape areas should also be considered for functional green infrastructure, such as rain gardens and bioswales. Especially on the blocks between 4th and 6th streets, these systems may also provide downstream system benefits and help minimize urban flooding on 5th Street.

Per SEMTA's SOMa Improvement Strategy, near-term projects include those where construction is expected by 2022. Long-term projects are expected to start after 2022.

#### **FOLSOM STREET**

#### Vision

Functionally, Folsom Street is the eastbound companion to westbound Howard Street. In the City's General Plan, Eastern Neighborhoods Plan, and Central SoMa Plan, it is envisioned as a civic boulevard linking multiple existing and emerging neighborhoods in the SoMa area and beyond. Folsom Street is also identified in San Francisco's Green Connection Plan as SoMa's main traverse. Thus, designs should foster linkages between inland open spaces and the Bay, and provide verdant habitat for native plants and wildlife. Identified in the SFMTA's Fiscal Year 2017-2021 Capital Improvements Program from the Embarcadero to 11th Street, Folsom Street is a key piece of the neighborhood's transit and bicycle network, as well as a major conduit for people that bike downtown from adjacent neighborhoods to the south and west. As part of a robust planning process, Folsom Street is intended to maintain one-way travel on two to three lanes and include the amenities outlined.

- Dedicated transit-only lane to increase bus speeds and reliability, along with new and enhanced boarding areas and bus shelters with real-time schedules to enhance user experience.
- Safe cycling with a one-way protected bike lane situated in between the existing sidewalk and protective new median strip, which will accommodate a mix of passenger and commercial loading, greening (street trees and green infrastructure), and other public amenities.
- Pleasant pedestrian realm comprised of enhanced existing sidewalks, wider sidewalks on the north side of the street between 4th and 8th Streets, shorter and more frequent crossings, landscaping, sidewalk furnishings, and art. In addition to buffering cyclists from vehicle traffic, the new median will also expand the usable space for public respite and stormwater management to reduce urban flooding, especially on the bike lane.
- Landscape areas should be included in medians, bulb-outs, and sidewalks as feasible. As complimentary to local stormwater management, landscape areas should also be considered for functional green infrastructure, such as rain gardens and bioswales. Especially on the blocks between 4th and 6th Streets, these systems may also provide downstream system benefits and help minimize urban flooding on 5th Street.


#### **HARRISON & BRYANT**

#### Vision

Harrison and Bryant streets are a couplet recognized as major regional freeway access corridors for vehicles entering or exiting the San Francisco Bay Bridge. Both roadways are also identified as important local transit corridors. Therefore, neither are seen as appropriate roadways for people that bike. As pedestrian safety and comfort is a priority throughout SoMa, sidewalk and street crossing improvements are important, especially in around freeway on and off ramps. SFMTA's SoMa improvement strategy does not include Bryant or most of Harrison in its list of capital projects priorities. Therefore, it is understood that four of the existing five general traffic lanes on each street could be retained, with the fifth lane converted to transitonly during daytime/peak hours. Off-peak, both curb lanes would be used for on-street parking. Similarly, on-street parking would be limited to off-peak hours, but curbside loading pockets would be provided where needed.

In general, the Central SoMa Plan prioritizes healthy air quality improvements for all local residents and workers. Since a bulk of today's impacts center around emissions from vehicles traversing the neighborhood on the elevated I-80 freeway impacts, as well as queuing and idling at on and off ramps, parallel and adjacent Harrison and Bryant streets (and the areas beneath the freeway) provide key opportunities to add protective and filtering layers of urban greening, such as significant tree canopies, living walls, and the neighborhoods larger green infrastructure investments.

- Pedestrian safety and comfort improvements will be made along with major development projects, recognizing that the current sidewalks (typically 8' wide) are insufficient and below the City's Better Streets standards. Additionally, the 5th Street project will include pedestrian improvements to the 5th/ Harrison and 5th/Bryant freeway ramps.
- Significant greening and tree planting is to be implemented along the freeway corridor to help mitigate current air quality impacts, which depends on the streetscapes of Harrison and Bryant streets to support these aims.



#### **BRANNAN STREET**

#### Vision

Brannan Street is the east-west spine of the southern half of the Plan area where substantial employment and residential growth is expected. Currently it is a two-way street with narrow sidewalks and no provisions for safe bicycle travel. The street is envisioned to retain two-way operations but re-balance Brannan Street to function as a neighborhood hub. For the stretch of Brannan between the Embarcadero and 8th Street, the SFMTA Fiscal Year 2017-2021 Capital Improvements Program identifies sidewalk improvements and protected bicycle lane in both directions, and reduced vehicle lanes. As with 5th Street, required streetscape improvements associated with major development projects will be coordinated to contribute maximum benefits to an enhanced roadway condition for people that walk, bike, and take transit.

#### **Key Features & Co-Benefits**

- Protected bike lanes in both directions.
- Sidewalk improvements, such as enhanced crossings, street trees, and landscaping; note, sidewalk widening may occur along blocks with major new developments.
- Opportunities for green infrastructure rain gardens and bioswales, especially on the blocks between 4th and 6th streets, to help manage local stormwater and minimize local urban flooding on downstream 5th street, as well as contribute to the streets overall greening goals.

#### **TOWNSEND STREET**

#### Vision

Townsend Street is important due to the density of residents, bicycle use, and proximity to Caltrain. Currently conditions vary greatly - east of 4th Street, Townsend functions like other SoMa streets. West of 4th Street it lacks some of the basic amenities, such as sidewalks. Townsend Street between 8th and 4th is also part of the Vision Zero High Injury Network. Envisioned improvements support better walking, biking, and transit service. Long-term, these efforts will be tied into improvements related to changes to the Caltrain station and yard, which are tied to the proposed High Speed Rail project.

- New and/or improved transit boarding areas.
- Protected bike lanes in both directions.

#### **2ND STREET**

#### Vision

Incorporating community input, the SFMTA SoMa Improvement Strategy describes 2nd Street as a primary bike, transit, and pedestrian thoroughfare, as well as a 'green connector' for the neighborhood. Second Street is a major, near-term capital project delivered by SFMTA and SFDPW, which includes a repaved street curb-to-curb with protected bicycle lanes, wider sidewalks and additional signalized crosswalks, and transit amenities. Landscape features are included, although not designed to function as green infrastructure. Construction is underway and is estimated to conclude in Fall 2019.

#### **Key Features & Co-Benefits**

- Protected one-way bicycle lane facilities in both directions to enhance safety and provide a major piece of the City's bike network.
- Transit boarding islands in both directions to improve service speeds and user experience.
- Landscaped bulb-outs to improve pedestrian (ADA) safety at crossings and connect people to nature.
- Road diet to accommodate the above removes one vehicle travel lane in each direction.

#### **3RD AND 4TH STREETS**

#### Vision

Third and Fourth Streets connect the City's downtown commercial center, Moscone convention center, major cultural institutions, Caltrain station (4th and King), and Mission Bay (hospital, university, office, and residential clusters with interconnected parks system). Currently they are auto-centric one-way couplets with multiple traffic lanes, narrow sidewalks, and no facilities for safe bicycle travel. A priority transit lane was added to northbound Third Street and the Central Subway is under construction. The portion of 4th Street south of the freeway will soon include a centerrunning, above-ground light rail, while the northern balance will be tunnelized below ground; in SoMa, new transit stations are planned at Folsom and between Bryant/Brannan.

SFMTA identifies both streets for longer-term capital projects such as pedestrian improvements, transit

lanes and facilities, and curb management. On 3rd Street, these projects span the entire length through SoMa, while on 4th Street, they focus on the portion north of Harrison to coordinate with the Central Subway. The Central SoMa Plan prioritizes the rebalancing of both streets to better support these sustainable transportation upgrades, as well as their important civic role to support higher-density pedestrian activity.

- Major transit improvements, including the City's new underground subway.
- Pedestrian improvements, such as enhanced crossings, street trees, and other amenities to support the anticipated activity levels along these major civic linkages.
- Calmed vehicle traffic, more appropriate to a denser urban environment.

#### **5TH STREET**

#### Vision

The City's Bicycle Plan identifies 5th Street as an important north-south bicycle corridor and suggests improvements. The SFMTA Fiscal Year 2017-2021 Capital Improvements Program has identified 5th Street as a smaller near-term capital project from Market to Townsend streets, focusing on more minor yet potentially impactful upgrades. For example, envisioned improvements include restriping the street to add conventional (non-protected/buffered) bike lanes in both directions, and adding sidewalk bulb outs at intersections to facilitate safer pedestrian crossings. The portion between Market and Harrison streets also serves as a local transit corridor. Timing of any improvements may be impacted by the Central Subway construction schedule on 4th Street, during which transit has been being diverted to 5th Street.

Per the Central SoMa Plan, any north-south street traversing under the freeway should enhance pedestrian and bike comfort under the elevated infrastructure using sufficient and aesthetically pleasing lighting (including illuminated art installations), widened and beautified sidewalks, and safe bicycle lanes. 5th Street, especially south of the freeway, will also host some of the plan area's largest development projects, and associated mobility needs of an expanded daytime employee population. This quadrant will also include the new Central SoMa public park and Bluxome Alley linear park, both of which have critical linkages to and from 5th Street.

Finally, 5th Street and its surrounds comprise some of the lower-lying topography of the neighborhood; in fact, portions of 5th Street around and under the freeway sit on top of the historic Hayes Marsh

and thus serve as key points in its watershed. The complete length of 5th Street is an important linkage in the neighborhood's stormwater and urban flood management network—by integrating green infrastructure into new landscape areas along its length, the corridor can also provide important neighborhood greening benefits.

- Pedestrian safety and comfort improvements, such as bulb outs as key crossings, street trees, and furnishings. Sidewalk widening may be possible adjacent to major development projects, recognizing that the current sidewalks do not meet the City's Better Streets standards.
- Tree planting and landscaped bulb outs are envisioned to add habitat-supportive greening along the length of 5th Street.



#### **5TH STREET, CONTINUED**

- Localized air quality improvements, not only through transportation demand management strategies, but also through 5th Street's opportunity to help mitigate air quality impacts through functional greening.
- Urban flood management (and associated co-benefits) through integration of cost efficient and most effective green infrastructure investments; typically, on 5th Street this would take the form of bioswales and rain gardens, which slow, filter, and help redirect peak flows.



#### **6TH STREET**

#### Vision

The 6th Street corridor is a Vision Zero priority due to its high concentrations of pedestrian collisions, injuries, and fatalities. The SFMTA Fiscal Year 2017-2021 Capital Improvements Program includes 6th Street as a near-term capital project; planning and environmental review is underway and construction is estimated to begin in Winter 2019. The proposed project includes safety improvements for all modes. From Market to Folsom, vehicle travel lanes are to be removed to accommodate wider sidewalks and conventional bike lanes in both directions. South of Folsom, 6th Street is identified as a regional freeway access and transit corridor, but will also include pedestrian safety improvements such as bulb-outs, new signals and crosswalks, and enhanced lighting.

- Road diet reducing four lanes to two; one lane in each direction from Market Street to Folsom Street.
- Wider sidewalks, corner bulb-outs, new traffic signals, and new crosswalks at targeted intersections to encourage slow, calm, and predictable movement.
- Streetscape improvements such as distinct paving, street furniture, and pedestrian-scale lighting.

# EXHIBIT V.4 PROPOSED CHANGES TO THE IMPLEMENTATION PROGRAM SINCE INTRODUCTION

#### Proposed Changes to the Implementation Program since February 15, 2018

**HEARING DATE: MAY 10, 2018** 

Project Name:

Central SoMa Plan Implementation Program

Date:

May 10, 2018

Record Number:

2011.1356EMTZU

Staff Contact:

Steve Wertheim, Principal Planner, Citywide Planning

(415) 558-6612; steve.wertheim@sfgov.org

1650 Mission St. Suite 400 San Francisco, CA 94103-2479

Reception: 415.558.6378

Fax:

415.558.6409

Planning Information: 415.558.6377

This document includes a summary of proposed changes to the Implementation Program that occurred between the version that was in the February 15, 2018 Planning Commission packet and the version included in the May 3, 2018 Planning Commission packet.

Document	Change	Rationale			
Implementation	Deleted Implementation Measure	Reflects changes to the zoning proposal on			
Matrix	(IM) 1.1.2.2 that described which	Block 3777 Lots 047-049 and Block 3778 Lots			
	parcels were to be rezoned WMUO.	001, 001C, 001D, 001E, 001F, 016-019, 022-023,			
		025-026, 032, 046A, 046B, 046C, 046D, 046E,			
		046F, 046G, 046H, 051-087 anticipated to be			
		made as part of an expected April 10 <sup>th</sup>			
		substitute draft Planning Code and			
		Administrative Code Draft Ordinance.			
Implementation	Added IM 2.6.1.2 to state the Plan	As discussed below, this IM represents the			
Matrix	should help fund supplemental	allocation of the previously un-allocated			
	services at Bessie Carmichael School.	funding.			
Implementation	Amended IM 3.1.1.1 to increase the	Reflects changes to Sections 249.78(c)(6)(A)			
Matrix	size of sites required to be	anticipated to be made as part of an expected			
	commercially-oriented from 30,000	April 10 <sup>th</sup> substitute draft Planning Code and			
	square feet to 40,000 square feet.	Administrative Code Draft Ordinance			
Implementation	Added measures to implement new	Addition of this Policy is discussed in			
Matrix	Policy 3.1.3, including IM 3.1.3.1 to	"Proposed Changes to the Central SoMa Plan			
	continue existing programs and	Amendments Draft Ordinance since			
	strategies (e.g., First Source and	Initiation." Addition of these implementation			
	Local Hire) and IM 3.1.3.2 to seek	measures reflects support for known strategies			
	new strategies (via implementation	that support living wage jobs and advocates for			
	of AB73).	the City to continue to seek new strategies.			
Implementation	Revised IM 3.3.4.1 such that only	Reflects changes to Sections 145.1(c)(4)(A),			
Matrix	PDR uses will have a required	249.78(d)(8) anticipated to be made as part of			
	ground floor height of 17'.	an expected April 10th substitute draft Planning			
		Code and Administrative Code Draft			
		Ordinance.			

#### Case Number 2011.1356U Approval of the Implementation Program related to the Central SoMa Plan

Document	Change	Rationale
Implementation	Revised IMs 5.2.1.1, 5.2.2.1, 5.3.1.2,	As discussed below, these IMs represent the
Matrix	and 5.3.3.2 to convey that the Plan	allocation of the previously un-allocated
	may help maintain these new parks	funding.
	and recreational amenities.	
Implementation	Added IM 6.8.3.3 to state the Plan	As discussed below, this IM represents the
Matrix	should help fund neighborhood	allocation of the previously un-allocated
	cleaning services.	funding.
Implementation	Revised IM 7.2.1.2 and added IM	As discussed below, these IMs represent the
Matrix	7.2.2.3 to reflect allocation of funding	allocation of the previously un-allocated
	for social and cultural programming	funding.
	that can be utilized by the Filipino	
	and LGBTQ communities,	
	respectively.	
Implementation	Deleted IM 8.5.2.2 that limited	Upon further consideration, this strategy is
Matrix	building length to 300 feet	better fulfilled through the existing
		requirements for mid-block alleys contained in
		Section 270.2
Implementation	Deleted IM 8.6.5.3 that asked	Design strategies such as these are now
Matrix	buildings vary their roofs if they	contained in the City's Urban Design
	have long facades	Guidelines
Implementation	Amended IM 8.6.5.4 so that large	Upon further consideration other design
Matrix	sites with multiple buildings are	review processes can ensure large sites have
	"encouraged" but not "required to	the varied, non-campus feel that is being
	have multiple architects	sought
Public Benefits	In Table 1 and throughout the	These benefits were identified by decision-
Program	document, included funding	makers and stakeholders as priorities for
	strategy for \$70M previously	allocation of the previously un-allocated
	identified as "To Be Determined."	funding, particularly as they address needs
	This includes:	otherwise not addressed by the Plan.
	• \$25 million for social and	
	cultural programming	
	• \$15 million for park and	·
	greenery maintenance and	
	activation	
	• \$15 million for capital for	·
	cultural amenities	
	\$9 million for neighborhood  alconing	
	<ul><li>cleaning</li><li>\$6 million for Bessie Carmichael</li></ul>	
Public Benefits	Supportive services  Morrod "Cultural Preservation" and	With the addition of the benefits described
Program	Merged "Cultural Preservation" and "Community Services" categories	above the distinction between these two
TIOSTAIN	into "Cultural Preservation and	categories became blurry and not useful.
	Community Services."	categories became bluffy and not useful.
	Community bervices.	<u> </u>

#### Changes to the Plan since February 15, 2018 Hearing Date: May 10, 2018

#### Case Number 2011.1356U Approval of the Implementation Program related to the Central SoMa Plan

Document	Change	Rationale
Public Benefits	Add a potential park at 1133 Mission	1133 Mission is a site 1.5 blocks west of the
Program	Street as a candidate for recreation	Plan Area that was identified as a potential
	and open space funding should	park site by the D6 Open Space Task Force, and
	other identified projects not need	whose development as a park would benefit
	their full funding amount.	the residents of the northwestern part of the
		Plan Area.
Public Benefits	Reduced the Plan's amount of	As discussed below, the Plan's public benefits
Program	contribution to Complete Streets by	package is expected to be reduced by \$20M.
	\$20M, from \$130M to \$110M.	The Central SoMa Plan had proposed to fully
		fund complete streets improvements. Given the
		availability of other capital funds within the
		City for complete streets, the proposal is to
		reduce the amount in this category from the
		Plan by \$20M. The Plan would still fund the
		vast majority of complete streets improvements
		and the expectation is that all proposed
		complete streets improvements would occur
		within the Plan Area.
Public Benefits	Removed participation in the	Since development of the Plan's public benefits
Program	proposed Mello-Roos Community	program in 2015-2016, the cost of construction
•	Facilities District (CFD) for rental	has gone up considerably. While the revenues
	housing.	associated with building office and for-sale
		housing have gone up in a largely
		commensurate way, revenues associated with
		rental housing have remained largely flat. As
		such, rental housing including the CFD is
		unlikely to be economically feasible. Given the
		social benefits of rental housing and the desire
		to maximize housing development in the Plan
		Area, the Plan's sponsors advocated removal of
		the proposed participation of rental housing in
		a Mello-Roos Community Facilities District.
		This change facilities increased feasibility for
Vov	Panlaged toyror congretion standard	rental housing projects.
Key	Replaced tower separation standard	These guidelines should not contain specific
Development Site Guidelines	with guidance for Key Site #8 (4th and Townsend)	requirements, but should serve as guidance.
Key	Added an additional Key Site at 505	This site has the potential to provide the
Development	Brannan Street.	Bluxome Linear Park and the proposed project
Site Guidelines	Diaman Succi.	would require exceptions for tower separation
one Guidennes		
		and upper story setbacks.

SAN FRANCISCO PLANNING DEPARTMENT



### **Executive Summary Approval of the Central SoMa Plan**

**HEARING DATE: MAY 10, 2018** 

Project Name:

Central SoMa Plan: Approval of Amendments to the General

Plan, Planning Code, Administrative Code, and Zoning Maps,

and Adoption of the Implementation Program

Date:

May 3, 2018

Record Number:

2011.1356<u>EMTZU</u>

Initiated By:

Mayor Farrell and Supervisor Kim on February 27, 2018 (Planning

Code and Administrative Code Amendments, Zoning Map

Amendments)

Planning Commission on March 1, 2018 (General Plan

amendments)

Staff Contact:

Steve Wertheim, Principal Planner, Citywide Planning

(415) 558-6612; steve.wertheim@sfgov.org

Recommendation:

Approval with Modifications

#### SUMMARY

The San Francisco Planning Department is seeking to adopt and implement the Central SoMa Plan ("the Plan"). The Plan is the result of a multi-year public and cooperative interagency planning process that began in 2011. Central SoMa is a 230-acre area that sits adjacent to downtown, has excellent transit access, and contains numerous underdeveloped sites. As such, the neighborhood is well positioned to accommodate needed employment, housing, and visitor facilities in the core of the city and Bay Area region. It is also a neighborhood with an incredible history and a rich, ongoing, cultural heritage. As it grows and evolves over the next 25 years, Central SoMa has the opportunity to become a complete, sustainable, and vital neighborhood without losing what makes it special and unique today. The Central SoMa Plan contains the goals, objectives, and policies to guide this growth and evolution such that the results serve the best interests of San Francisco – in the present and the future. This includes a public benefits package of over \$2 billion to serve the needs of the neighborhood.

Adoption of the Plan will consist of numerous actions. These include approval of amendments to the General Plan, Planning Code, Administrative Code, and Zoning Map, as well as adoption of an Implementation Program. Together with actions related to certification of the Final Environmental Impact Report and adoption of CEQA Findings, these actions will constitute the Commission's approval of the Central SoMa Plan and its implementing mechanisms.

1650 Mission St. Suite 400 San Francisco, CA 94103-2479

Reception: 415.558.6378

Fax:

415.558.6409

Planning Information: 415.558.6377 Executive Summary Hearing Date: May 10, 2018 Case Number 2011.1356EMTZU Approval of the Central SoMa Plan

#### RECOMMENDATION

The Department recommends that the Commission *approve with modifications* the proposed Ordinances and Implementation Program and adopt the attached Draft Resolutions to that effect.

#### PLAN BACKGROUND

The desire for a Central SoMa Plan began during the Eastern Neighborhoods planning process. In 2008 the City adopted the Eastern Neighborhoods Plan, including new land use controls and proposed community improvements for the eastern part of the South of Market neighborhood (SoMa), as well as the Central Waterfront, Mission, and Showplace Square/Potrero Hill neighborhoods. At that time, the City determined that the development potential of the industrially zoned part of East SoMa, coupled with the improved transit provided by the Central Subway, necessitated a subsequent, focused planning process that took into account the city's growth needs and City and regional environmental goals. The Central SoMa Plan is that subsequent process.

Similarly, the Western SoMa Area Plan, adopted in 2013, explicitly recognized the need to increase development capacity near transit in Objective 1.5, which states that the City should "Support continued evaluation of land uses near major transit infrastructure in recognition of citywide and regional sustainable growth needs." The explanatory text in Objective 1.5 concludes that "The City must continue evaluating how it can best meet citywide and regional objectives to direct growth to transit-oriented locations and whether current controls are meeting identified needs." The Objective's implementing Policy 1.5.1 states that the City should "Continue to explore and re-examine land use controls east of 6th Street, including as part of any future evaluation along the 4th Street corridor." The Central SoMa Plan is intended to fulfill the Western SoMa Plan's Objective 1.5 and Policy 1.5.1.

The process of creating the Central SoMa Plan began in 2011. Since that time, the Planning Department released a draft Plan and commenced the California Environmental Quality Act (CEQA) process in April 2013, released an Initial Study in February of 2014, released a revised Draft Plan and Implementation Strategy in August of 2016, and released the Draft Environmental Impact Report in December of 2016.

Throughout the process, the Central SoMa Plan has been developed based on robust public input, including ten public open houses; twelve public hearings at the Planning Commission; two public hearings at the Board of Supervisor's Land Use & Transportation Committee; additional hearings at the Historic Preservation Commission, Arts Commission, and Youth Commission; a "technical advisory committee" consisting of multiple City and regional agencies; a "storefront charrette" (where the Planning Department set up shop in a retail space in the neighborhood); two walking tours, led by community members; two community surveys; an online discussion board; meetings with over 30 of the neighborhoods groups and other community stakeholders; and thousands of individual meetings, phone calls, and emails with stakeholders.

#### Executive Summary Hearing Date: May 10, 2018

#### Case Number 2011.1356EMTZU Approval of the Central SoMa Plan

The Central SoMa Plan Area runs from 2nd Street to 6th Street, Market Street to Townsend Street, exclusive of those areas that are part of the Downtown Plan that comprise much of the area north of Folsom Street (see "Plan Area", below). The vision of the Central SoMa Plan is to create a sustainable neighborhood by 2040, where the needs of the present are met without compromising the ability of future generations to meet their own needs. The Central SoMa Plan seeks to achieve sustainability in each of its aspects – social, economic, and environmental. The Plan's philosophy is to keep what is already successful about the neighborhood, and improve what is not. Utilizing the Plan's philosophy to achieve the Plan's vision will require implementing the following three strategies:

- Accommodate growth;
- Provide public benefits; and
- Respect and enhance neighborhood character.

Implementing the Plan's strategies will require addressing all the facets of a sustainable neighborhood. Doing so can be accomplished by meeting all of the Plan's eight Goals:

- 1. Accommodate a Substantial Amount of Jobs and Housing
- 2. Maintain the Diversity of Residents
- 3. Facilitate an Economically Diversified and Lively Jobs Center
- 4. Provide Safe and Convenient Transportation that Prioritizes Walking, Bicycling, and Transit
- 5. Offer an Abundance of Parks and Recreational Opportunities
- 6. Create an Environmentally Sustainable and Resilient Neighborhood
- 7. Preserve and Celebrate the Neighborhood's Cultural Heritage
- 8. Ensure that New Buildings Enhance the Character of the Neighborhood and the City

The implementation of the Plan would fulfill its vision, philosophy, and goals by:

- Accommodating development capacity for up to 33,000 jobs and 8,300 housing units by removing much of the area's industrially-protective zoning and increasing height limits on many of the area's parcels;
- Maintaining the diversity of residents by requiring that over 33% of new housing units
  are affordable to low- and moderate-income households and requiring that these new
  units are built in SoMa;
- Facilitating an economically diversified and lively jobs center by requiring most large sites to be jobs-oriented, by requiring production, distribution, and repair uses in many projects, and by allowing retail, hotels, and entertainment uses in much of the Plan Area;
- Providing safe and convenient transportation by funding capital projects that would improve conditions for people walking, bicycling, and taking transit;

Executive Summary Case Number 2011.1356EMTZU
Hearing Date: May 10, 2018 Approval of the Central SoMa Plan

- Offering an abundance of parks and recreational opportunities by funding the rehabilitation and construction of parks and recreation centers in the area and requiring large non-residential projects to provide publicly-accessible open space;
- Creating an environmentally sustainable and resilient neighborhood by requiring green roofs and use of non-greenhouse gas energy sources, while funding projects to improve air quality, provide biodiversity, and help manage stormwater;
- Preserving and celebrating the neighborhood's cultural heritage by helping fund the rehabilitation and maintenance of historic buildings and funding social programs for the neighborhood's existing residents and organizations; and
- Ensuring that new buildings enhance the character of the neighborhood and
  the city by implementing design controls that would generally help protect the
  neighborhood's mid-rise character and street fabric, create a strong street wall, and
  facilitate innovative yet contextual architecture.

#### **PLAN ELEMENTS**

This section discusses the information contained in the packet, including the key documents whose adoption or approval will constitute adoption of the Central SoMa Plan, as well as supplemental information to help convey the proposed changes. The packet is organized around items that require Commission action, as follows:

- Parts I CEQA Findings
- Part II General Plan Amendments Ordinance
- Part III Planning Code and Administrative Code Amendments Ordinance
- Part IV Zoning Map Amendments Ordinance
- Part V Implementation Program

Full case reports detailing these are included in this package.

In addition to these elements, the Plan includes amendments to Articles 10 and 11 of the Planning Code designating new landmarks and buildings of significance in Central SoMa. These amendments were initiated and adopted by the Historic Preservation Commission on March 21 and April 18, respectively. Additionally, the Plan includes a proposed AB73 Housing Sustainability District, which is also scheduled to come to the Planning Commission on May 10<sup>th</sup> for your consideration.

The content of each section is briefly described below:

#### (I) CEQA Findings

Per the California Environmental Quality Act (CEQA), prior to considering approval of the proposed Central SoMa Plan and related approval actions, the San Francisco Planning Commission must make and adopts the findings of fact and statement of overriding considerations and adopt recommendations regarding mitigation measures and alternatives

SAN FRANCISCO
PLANNING DEPARTMENT
4

#### Executive Summary Hearing Date: May 10, 2018

#### Case Number 2011.1356EMTZU Approval of the Central SoMa Plan

based on substantial evidence in the whole record. Exhibit I contains all of the information related to the proposed CEQA Findings, including (1) the case report, (2) the draft Resolution to make findings and a Statement of Overriding Considerations, (2A) the draft CEQA Findings, and (2B) the draft Mitigation Monitoring and Reporting Program.

#### (II) General Plan Amendments

The primary General Plan Amendment proposed is the creation of a Central SoMa Area Plan. This new Area Plan contains Goals, Objectives, and Policies for this area, as well as related contextual information. The General Plan Amendments also include amendments to the East SoMa Area Plan and Western SoMa Area Plan, reflecting that the creation of the Central SoMa Plan will require amendments to the boundaries of these other Plan Areas. Finally, the General Plan Amendments include various map updates and text amendments to update several Elements of the General Plan to reflect the specifics of the Central SoMa Plan. Exhibit II contains all of the information related to the proposed General Plan Amendments, including (1) the case report, (2) the draft Resolution to approve the Ordinance, (3) the draft Ordinance, (4) the draft Central SoMa Plan, (5) the draft updated Map of the Eastern Neighborhoods Plan, and (6) Changes to the Central SoMa Plan portion of the General Plan Amendments Draft Ordinance since Introduction.

#### (III) Planning Code and Administrative Code Amendments

The primary regulatory changes proposed in the Plan are reflected in proposed amendments to the Planning Code and Administrative Code, include changes to controls related to land use, density, urban form, open space, parking and loading, review procedures, and impact fees. Exhibit III contains all of the information related to the proposed Planning Code and Administrative Code Amendments, including (1) the case report, (2) the draft Resolution to approve the Ordinance, (3) the draft Ordinance, (4) a summary of Planning Code and Administrative Code Amendments (5) Changes to the Planning Code and Administrative Code Amendments Draft Ordinance since Introduction, and (6) a memo with issues for Planning Commission consideration regarding the Planning Code and Administrative Code.

#### (IV) Zoning Map Amendments

The Zoning Map amendments reclassify properties as necessary throughout the Plan area to enable application of the Plan's policies via the Planning Code controls. The amendments include changes to zoning districts, special use districts, height limits, and bulk districts. Exhibit IV contains all of the information related to the proposed Zoning Map Amendments, including (1) the case report, (2) the draft Resolution to approve the Ordinance, (3) the draft Ordinance, (4) Expected Changes to the Zoning Map Amendments Draft Ordinance since Introduction, and (5) a memo with issues for Planning Commission consideration regarding the Zoning Map.

#### (V) Implementation Program

The Implementation Program contains several pieces, each intended to facilitate the Plan's implementation:

#### Case Number 2011.1356EMTZU Approval of the Central SoMa Plan

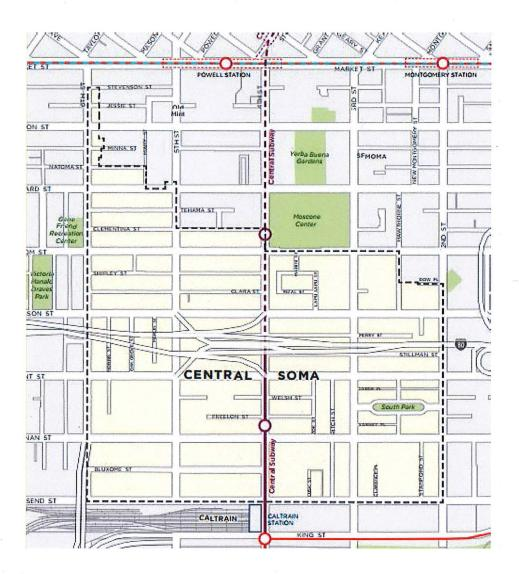
- An "Implementation Matrix" document conveying how each of the Plan's policies would be implemented, including implementation measures, mechanisms, timelines, and lead agencies.
- A "Public Benefits Program" document containing the Plan's proposed public benefits package, including a description of the range of infrastructure and services that will serve new growth anticipated under the Plan, a summary of how those benefits will be funded, and a description of how this program will be administered and monitored. The revenue allocations shown in the Public Benefits Program are for projection purposes only and represent proportional allocation to the various public improvements based on the revenues projected at the time of Plan adoption. Actual revenues will vary from these projections based on many factors, including the amount and timing of new development which cannot be predicted. The Board of Supervisors, with input from the Interagency Plan Implementation Committee and Eastern Neighborhoods Citizens Advisory Committee (or its successor), shall monitor and allocate revenues according to these proportional allocations based on actual revenues over time and the readiness of the various public improvements for expenditure. No improvement project listed in the Public Benefits Program is guaranteed to receive the absolute amounts shown in the Public Benefits Program. Allocations for all projects will be increased or decreased proportionally based on actual revenues received or revised projections over time
- A "Guide to Urban Design" document containing design guidance that is specific to Central SoMa in a way that complements and supplements the requirements of the Planning Code and citywide Urban Design Guidelines.
- A "Key Development Sites Guidelines" document that includes greater direction than
  available in the Planning Code for the development of the Plan Area's large,
  underutilized development opportunity sites, in an effort to maximize public benefits
  and design quality.
- A "Key Streets Guidelines" document that includes greater policy direction for each of the major streets in the Plan Area.

Exhibit V contains all of the information related to the proposed Implementation Program, including (1) the case report, (2) the draft Resolution to approve, (3A) the draft Implementation Matrix, (3B) the draft Public Benefits Program, (3C) the draft Guide to Urban Design, (3D) the draft Key Development Site Guidelines, (3E) the draft Key Streets Guidance, (4) Changes to the Implementation Program since Introduction, and (5) a memo with issues for Planning Commission consideration regarding the Implementation Program.

#### **PLAN AREA**

The Central SoMa Plan Area runs from 2<sup>nd</sup> Street to 6<sup>th</sup> Street, Market Street to Townsend Street, exclusive of those areas that are part of the Downtown Plan or in the C-3 zoning districts. It is an "Eastern Neighborhoods Plan" comprised entirely of areas formerly part of the East SoMa Plan Area and Western SoMa Plan Area, whose boundaries will be adjusted accordingly. The Central SoMa Plan Area boundaries were created to include areas within easy walking distance (i.e., two blocks) of the Central Subway's 4<sup>th</sup> Street alignment.

SAN FRANCISCO
PLANNING DEPARTMENT



#### **ENVIRONMENTAL REVIEW**

The Department published the Draft Environmental Impact Report in December 2016 and the Response to Comments in March 2018. The Planning Commission will consider certification of the Final Environmental Impact Report on the Central SoMa Plan and adoption of CEQA findings on May 10, 2018. Subsequently the Planning Commission will consider approval of the Ordinances affiliated with the General Plan Amendments, Planning Code and Administrative Code Amendments, and Zoning Map Amendments, as well as the Implementation Program.

## **EXHIBIT I.1 –**CEQA FINDINGS CASE REPORT

## Adoption of CEQA Findings Case Report

**HEARING DATE: MAY 10, 2018** 

1650 Mission St. Suite 400 San Francisco, CA 94103-2479

Reception: 415.558.6378

Fax:

415.558.6409

Planning Information: 415.558.6377

Project Name:

Central SoMa Plan Adoption of CEQA Findings

Date:

May 3, 2018

Record Number:

2011.1356EMTZU

Staff Contact:

Steve Wertheim, Principal Planner, Citywide Planning

(415) 558-6612; steve.wertheim@sfgov.org

Recommendation: Adoption

#### **BACKGROUND**

For background on the Central SoMa Plan, see the accompanying Executive Summary case report.

#### **CEQA FINDINGS**

Before agencies of the City can take approval actions that will implement the Central SoMa Plan, they must consider the EIR and adopt certain findings required by CEQA. The CEQA Findings set forth the basis for approving the Central SoMa Plan and its implementing actions (the "Project") and the economic, social and other policy considerations, which support the rejection of alternatives in the EIR, which were not incorporated into the Project. The Findings provide for adoption by the Planning Commission all of the mitigation measures in the EIR. Finally, the Findings identify the significant adverse environmental impacts of the project that have not been mitigated to a level of insignificance by adoption of mitigation measures, and contain a Statement of Overriding Considerations, setting forth the specific reasons in support of the approval of the implementing actions and the rejection of alternatives not incorporated into the project.

In reviewing the Central SoMa Plan and preparing the amendments to the General Plan, Planning Code and Administrative Code, and Zoning Maps as well as the Implementation Program document, staff has considered the EIR mitigation measures. Staff has also concluded that approval of these amendments and actions now under consideration will not create new environmental effects or substantially increase the severity of previously identified significant effects and no new information has come to light that would require a review of the EIR. Therefore, Staff recommends that the Planning Commission adopt the proposed CEQA Findings.

To see the CEQA Findings, see Exhibit I.2A

Case Report

Hearing Date: May 10, 2018

Case Number 2011.1356E
Adoption of CEQA Findings
related to the Central SoMa Plan

#### RECOMMENDATION

The Department recommends that the Commission *adopt* the proposed CEQA Findings, pursuant to the California Environmental Quality Act, including a Statement of Overriding Considerations, by adopting the attached Draft Resolution to that effect.

#### BASIS FOR RECOMMENDATION

The Department recommends Commission approval of the CEQA Findings because it will allow for the Central SoMa Plan effort to move forward. The Plan is the result of a multi-year public and cooperative interagency planning process that began in 2011. Central SoMa is a 230-acre area that sits adjacent to downtown, has excellent transit access, and contains numerous underdeveloped sites. As such, the neighborhood is well positioned to accommodate needed employment, housing, and visitor facilities in the core of the city and Bay Area region. It is also a neighborhood with an incredible history and a rich, ongoing, cultural heritage. As it grows and evolves over the next 25 years, Central SoMa has the opportunity to become a complete, sustainable, and vital neighborhood without losing what makes it special and unique today. The Central SoMa Plan contains the goals, objectives, and policies to guide this growth and evolution such that the results serve the best interests of San Francisco – in the present and the future. This includes a public benefits package of over \$2 billion to serve the needs of the neighborhood.

#### REQUIRED COMMISSION ACTION

The proposed CEQA Findings are before the Commission so that it may adopt it, reject it, or adopt it with modifications.

#### **ENVIRONMENTAL REVIEW**

The Department published the Draft Environmental Impact Report in December 2016 and the Response to Comments in March 2018. The Planning Commission will consider certification of the Final Environmental Impact Report on the Central SoMa Plan prior to consideration of this item at a hearing on May 10, 2018.

#### RELATED ACTIONS

These CEQA Findings are in conjunction with the other actions related to the adoption of the Central SoMa Plan, including the proposed approval of amendments to the General Plan, Planning Code, Administrative Code, and Zoning Maps and approval of the Plan's Implementation Program. These proposed actions are discussed in separate Staff Reports.

#### **ATTACHMENTS**

Exhibit I.2 - CEQA Findings Draft Resolution

A - CEQA Findings

B – Mitigation Monitoring and Reporting Program

# **EXHIBIT II.1 -** GENERAL PLAN AMENDMENTS CASE REPORT

# Approval of General Plan Amendments Case Report

**HEARING DATE: MAY 10, 2018** 

Project Name: Cent

Central SoMa Plan General Plan Amendments

Date:

May 3, 2018

Record Number:

2011.1356E<u>M</u>TZU

Initiated By: Staff Contact:

Planning Commission on March 1, 2018 Steve Wertheim, Principal Planner, Citywide Planning

(415) 558-6612; steve.wertheim@sfgov.org

Recommendation:

Approval

1650 Mission St. Suite 400 San Francisco, CA 94103-2479

Reception: 415.558.6378

Fax:

415.558.6409

Planning Information: 415.558.6377

#### **BACKGROUND**

For background on the Central SoMa Plan, see the accompanying Executive Summary case report.

#### **GENERAL PLAN AMENDMENT**

The proposed Ordinance would amend the General Plan by adding the Central South of Market (SoMa) Area Plan, generally bounded on its western portion by 6th Street, on its eastern portion by 2nd Street, on its northern portion by the border of the Downtown Plan Area, and on its southern portion by Townsend Street (see "Plan Area," below). This area is currently divided between the East SoMa Plan and Western SoMa Plan, and subject to their Objectives and Policies. The proposed Ordinance would also make conforming amendments to the Commerce and Industry Element, Housing Element, Urban Design Element, the Land Use Index, and the East SoMa and West SoMa Area Plans.

The Central SoMa Plan would contain Goals, Objectives, and Policies for this area, as well as related contextual information. The Plan's eight Goals are as follows.

- 1. Accommodate a Substantial Amount of Jobs and Housing
- 2. Maintain the Diversity of Residents
- 3. Facilitate an Economically Diversified and Lively Jobs Center
- 4. Provide Safe and Convenient Transportation that Prioritizes Walking, Bicycling, and Transit
- 5. Offer an Abundance of Parks and Recreational Opportunities
- 6. Create an Environmentally Sustainable and Resilient Neighborhood
- 7. Preserve and Celebrate the Neighborhood's Cultural Heritage
- 8. Ensure that New Buildings Enhance the Character of the Neighborhood and the City

For a complete list of the Plan's Goals, Objectives, and Policies, see Exhibit II.4.

Case Report

Hearing Date: May 10, 2018

Case Number 2011.1356M
Approval of General Plan Amendments
related to the Central SoMa Plan

#### RECOMMENDATION

The Department recommends that the Commission *approve* the proposed Ordinance and adopt the attached Draft Resolution to that effect.

#### BASIS FOR RECOMMENDATION

The Department recommends Commission approval of the proposed Ordinance because it will allow for the Central SoMa Plan effort to move forward. The Plan is the result of a multi-year public and cooperative interagency planning process that began in 2011. Central SoMa is a 230-acre area that sits adjacent to downtown, has excellent transit access, and contains numerous underdeveloped sites. As such, the neighborhood is well positioned to accommodate needed employment, housing, and visitor facilities in the core of the city and Bay Area region. It is also a neighborhood with an incredible history and a rich, ongoing, cultural heritage. As it grows and evolves over the next 25 years, Central SoMa has the opportunity to become a complete, sustainable, and vital neighborhood without losing what makes it special and unique today. The Central SoMa Plan contains the goals, objectives, and policies to guide this growth and evolution such that the results serve the best interests of San Francisco – in the present and the future. This includes a public benefits package of over \$2 billion to serve the needs of the neighborhood.

#### REQUIRED COMMISSION ACTION

The proposed Ordinance is before the Commission so that it may approve it, reject it, or approve it with modifications.

#### **ENVIRONMENTAL REVIEW**

The Department published the Draft Environmental Impact Report in December 2016 and the Response to Comments in March 2018. The Planning Commission will consider certification of the Final Environmental Impact Report on the Central SoMa Plan and adoption of CEQA findings prior to consideration of this item at a hearing on May 10, 2018.

#### RELATED ACTIONS

In conjunction with the new Area Plan and other General Plan amendments, the Department is proposing approval of amendments to the Planning Code, Administrative Code, and Zoning Maps and approval of the Plan's Implementation Program. These proposed actions are discussed in separate Staff Reports.

#### **ATTACHMENTS**

Exhibit II.2 – General Plan Amendments Draft Resolution

Exhibit II.3 - General Plan Amendments Draft Ordinance

Exhibit II.4 - Central SoMa Plan

Exhibit II.5 - Map of Eastern Neighborhoods Plan Areas

Exhibit II.6 - Changes to the General Plan Amendments Draft Ordinance since Initiation

# EXHIBIT III.1 - PLANNING CODE AND ADMINISTRATIVE CODE AMENDMENTS CASE REPORT

#### **Approval of Planning Code and Administrative Code Amendments Case Report**

**HEARING DATE: MAY 10, 2018** 

1650 Mission St. Suite 400 San Francisco, CA 94103-2479

Reception: 415.558.6378

Fax:

415.558.6409

**Planning** 

Central SoMa Plan Planning Code and Administrative

Information: Code 415.558.6377

Amendments

Date:

Project Name:

May 3, 2018

Record Number:

2011.1356EMTZU

*Initiated By:* Staff Contact: Mayor Farrell and Supervisor Kim on February 27, 2018 Steve Wertheim, Principal Planner, Citywide Planning

(415) 558-6612; steve.wertheim@sfgov.org

Recommendation:

Approval with Modifications

#### **BACKGROUND**

For background on the Central SoMa Plan, see the accompanying Executive Summary case report.

#### PLANNING CODE AND ADMINISTRATIVE CODE AMENDMENTS

The proposed Ordinance would amend the Planning Code and Administrative Code to give effect to the Central South of Market (SoMa) Area Plan, generally bounded on its western portion by 6th Street, on its eastern portion by 2nd Street, on its northern portion by the border of the Downtown Plan Area, and on its southern portion by Townsend Street.

The following is a summary of the major Code changes proposed by the Central SoMa Plan, organized by topic. For a detailed section-by-section explanation of the proposed amendments, see Exhibit III.4 "Summary of Revisions - Planning Code and Administrative Code."

#### Zoning and Land Use

The Plan proposes to accommodate growth and facilitate the provision of public benefits by rezoning much of the area to the newly created CMUO (Central SoMa Mixed Use-Office) (Section 848) (see the Case Report to the Zoning Map Amendments (Exhibit IV.1)). The CMUO largely would replace zoning districts that only allow production/distribution/repair uses (SLI and WS-SALI), only allow commercial uses (WS-MUO), or are largely limited to housing (MUR, WS-MUG, and RED). In general, the CMUO zoning is very flexible, allowing residential, office, retail, hotel, and production/distribution/repair (PDR) uses.

In addition, the whole Plan Area would be part of a new Central SoMa Special Use District (Section 249.78). The creation of this SUD facilitates the implementation of many of the Plan's core objectives and

### Case Number 2011.1356T Approval of Planning Code and Administrative Code Amendments related to the Central SoMa Plan

policies, as discussed here and elsewhere in this document. To facilitate the creation of jobs on the small handful of the largest sites, the SUD would require sites over 40,000 square feet to be predominantly non-residential. PDR replacement would be required per existing Section 202.8, though the SUD would require additional PDR uses in large office projects. The SUD would enable nighttime entertainment uses to continue to be permitted west of 4th Street and south of Harrison Street, and be conditionally permissible in much of the rest of the area. To facilitate active and engaging ground floors, per Section 145, many of the major streets would be required to have ground floor commercial uses, while per the SUD large projects would be required to provide "micro-retail" units of 1,000 square feet or less, but offices would not be allowed on the ground floor, and formula retail uses would be limited. Finally, Section 128.1 extends the right to sell Transferable Development Rights (TDRs) to the neighborhood's important historic buildings and 100% affordable housing sites, and the SUD requires purchase of these TDRs in large non-residential projects.

#### Physical Character

The Plan proposes to help respect and enhance the neighborhood's physical character through a number of zoning strategies. Per Sections 132.4, 261.1, and 270, projects would have to: help create the "urban room" by being built up to the sidewalk edge and have a height roughly equivalent to the width of the street; ensure light and air on the street while facilitating architectural creativity by requiring setbacks and performance based measures ("skyplane") for buildings where height limits exceed the urban room; and minimize the impact of the limited number of tower sites by requiring them to be substantially separated and have floor plates smaller than those permitted in the core of the downtown. Because of the comprehensiveness of bulk controls proposed in the Plan, per Section 124, FAR limits would not apply in most zoning districts. To maintain areas of fine-grained building pattern of historic and/or character enhancing buildings, the SUD (Section 249.78) would prohibit lot mergers for such buildings. Per the SUD (Section 249.78), the Code would include restrictions on wind conditions in this area for the first time.

#### Open Space, Greening, and Environmental Sustainability:

The Plan proposes a number of ways to ensure the direct provision of the public benefits of open space, greening, and environmental sustainability. Per Section 138, Privately-Owned Public Open Spaces (POPOS) would be required for non-residential uses. Generally these will need to be at the ground floor, open to the sky, and be publicly accessible seven days a week. The Planning Commission would be able to permit alternative means of satisfying this requirement, including providing the POPOS indoor or offsite, or paying a fee. Per the SUD (Section 249.78), buildings would be required to provide living roofs on at least 50% of their roof area, more buildings would be required to provide solar photovoltaic and/or thermal systems than currently required, and buildings would be required to use electricity that is 100% greenhouse gas-free.

#### Parking and Loading

The Plan's Code amendments include a number of provisions that would improve conditions and reduce conflicts between private vehicles and people walking, biking, and taking transit and support the City's Transit First Policy and Vision Zero Policy. In addition to the street improvements discussed in the Public Benefits Program (Exhibit IV.2), per Section 151.1 residential parking would be capped at an absolute maximum of 0.5 spaces per unit, and office parking would be capped at an absolute maximum of one

### Case Number 2011.1356T Approval of Planning Code and Administrative Code Amendments related to the Central SoMa Plan

space per 3,500 square feet. Per Section 155, curb cuts would be banned on many major streets and require conditional use on the other major streets. Also per Section 155, projects would need to prepare a Driveway and Loading Operations Plan for City approval to reduce potential driveway operational conflicts, including loading activities, and to maximize reliance of on-site loading spaces to accommodate new loading demand.

#### **Exactions**

In order to pay for the proposed public benefits, the Plan includes a number of new fees and taxes. Section 423 classifies parcels into Central SoMa fee tiers, based on the additional development capacity created by the Plan. Section 432 creates a new Central SoMa Community Facilities Fee and Fund to help pay for new community facilities such as health care clinics and job training centers. Section 433 creates a new Central SoMa Infrastructure Impact Fee and Fund to help pay for enhanced local transit service. Sections 413, 415, 417, and 419 include mechanisms to facilitate affordable housing in SoMa, including requirements that funding generated by development projects in Central SoMa be expended in SoMa. Section 426 and 427 include revised in-lieu fees for open space, reflecting the appropriate cost for providing such space in a dense area such as SoMa, including land acquisition and construction costs. Additionally, it is expected that the ultimate Ordinance would include language regarding participation in the Plan's proposed Mello-Roos Community Facilities District for large projects that opt to utilize upzoning allowances (including greater height, bulk, density, and use provisions) provided by the Plan rather than building under zoning applicable prior to adoption of the Plan.

#### **Process**

The Central SoMa Plan includes a number of important changes to process. Section 329 raises the threshold for projects in Central SoMa to come before the Planning Commission to over 85 feet in height and/or 50,000 square feet. Section 329 also includes additional flexibility for the Planning Commission in their review of the area's largest development projects. Sections 169, 411A, and 415 state that requirements for the Transportation Demand Management (TDM), Transportation Impact Development Fee (TIDF), and Inclusionary Housing Program would not be reduced for projects that receive an increase in development capacity due to the Plan, whereas Section 175.1 states that projects that could be built without the Plan and have already submitted an application could proceed under existing controls.

#### RECOMMENDATION

The Department recommends that the Commission *approve with modifications* the proposed Ordinance and adopt the attached Draft Resolution to that effect.

The Departments proposed modifications are as follows:

- 128.1(c): Reverse the terms "Development Lot" and "Transfer Lot".
- 132.4(d)(1)(B)(iv): Increase allowed streetwall architectural modulation from five feet to eight feet.
- 135.3; Clarify that satisfaction of POPOS under 138 satisfies the open space requirements of 135.3.
- 138(a)(2): Eliminate the requirement for retail uses to provide POPOS.
- 138(d)(2), (2)(A), (2)(B), and (e)(2): Update references to point to appropriate subsections.
- 138(d)(2)(E)(i): Allow up to 10% of outdoor POPOS to be under a cantilevered portion of the building if the building is at least 20 feet above grade.

Case Report

Hearing Date: May 10, 2018

Approval of Planning Code and Administrative Code

Amendments related to the Central SoMa Plan

- 138(d)(2)(F)(ii): Allow up to 25% of indoor POPOS to have ceiling height of less than 20 feet.
- 140(a): In the Central SoMa SUD, allow units above 85′ in height to meet exposure requirements if they are 15′ back from the property line; allow 10% of units at or below 85′ to have an exposure of 15′x15′ instead of 25′x25′; and do not require the increase in setback at every horizontal dimension that increases of 5′ at each subsequent floor.
- 154 and 155: Allow approval of the "Driveway and Loading Operations Plans" (DLOP) per Section 155(u) to meet the freight loading requirements of Sections 152.1, 154. And 155.
- 155(r)(2)(JJ): Update reference to point to 329(e)(3)(B).
- 249.78(c)(1) and 329(d): Allow "active uses" to only be to a depth of 10 feet from the street (as opposed to the current standard of 25 feet) for 1) micro-retail uses on minor streets, 2) along minor streets as there is a doorway every 25 feet, and 3) at corners for lots less than 50 feet in width
- 249.78(c)(1)(D): Add that hotels are allowed as an active commercial use per 145.4(c).
- 249.78(c)(5)(B): Expand the uses allowed to fulfill the PDR requirements of large office projects to also include nonprofit community services, city-owned public facilities, and Legacy Businesses.
- 263.32, 263.33, 263.34: Clarify that projects that comply with these sections do not need a Conditional Use approval.
- 263.32(b)(1): Clarify that sites that donate land for affordable housing are eligible for this Special Height Exception
- 263.32(c)(3): Clarify that sites that utilize this Special Height Exception to exceed 160 feet are still subject to controls in Section 270 for mid-rise projects and not towers.
- Table 270(h): For Perry Street, make the Base Height "none".
- 329(d): Add a subsection referencing the ability to grant exceptions for wind per the controls contained in Section 249.78(d)(7).
- 329(d): Add a subsection referencing the ability to grant tower separation exceptions per the controls contained in Section 132.4(d)(3)(B).
- 329(d): Add a subsection enabling exceptions for the freight loading requirements of Sections 154 and 155.
- 329(d): Add a subsection allowing for exceptions for exposure requirements under Section 140.
- 329(e)(2): Add Block 3786 Lot 322 as a Key Site .
- 329(e)(3): Clarify that Key Sites may utilize the exceptions granted in 329(d).
- 329(e)(3)(A): Include donation of land for affordable housing and construction of affordable units as qualified amenity.
- 329(e)(3)(B): Limit certain exceptions to specific Key Development Sites, as discussed in the Key Development Sites Guidelines.
- 406: Include a waiver that allows land dedication of space for and construction of a public park on Block 3777 to count against various fees, including the TSF and Central SoMa Fee (such a waiver already exists for the Eastern Neighborhoods Infrastructure Impact Fees).
- 411A: Provide a \$5/gsf exception from the Transportation Sustainability Fee (TSF) for projects within the Central SoMa SUD (pending the adoption of a \$5/gsf increase by proposed legislation contained in Board File No. 180117).
- 418.7(a): Update SoMa Stabilization Fund to allow funding to accrue from the Central SoMa Community Facilities District.
- 434: Add a Section that describes the purpose, applicability, and requirements of the Central SoMa Mello-Roos Community Facilities District (CFD). This CFD should be applicable to projects that (1) includes new construction or net additions of more than 40,000 gross square feet, (2) the project site includes residential development in Central SoMa Development Tiers B and C and non-residential development in Central SoMa Development Tier C, and (3) the project proposed project is greater, in terms of square footage, than what would have been allowed without the Central SoMa Plan.

### Case Number 2011.1356T Approval of Planning Code and Administrative Code Amendments related to the Central SoMa Plan

 Admin Code 10E.2: Amend the Eastern Neighborhoods CAC to create two CACs – one for the three SoMa Plan Areas (East SoMa, Central SoMa, and Western SoMa) and one for the other three Plan Areas (Mission, Showplace Square/Potrero Hill, and Central Waterfront).

#### BASIS FOR RECOMMENDATION

The Department recommends Commission approval of the proposed Ordinance because it will allow for the Central SoMa Plan effort to move forward. The Plan is the result of a multi-year public and cooperative interagency planning process that began in 2011. Central SoMa is a 230-acre area that sits adjacent to downtown, has excellent transit access, and contains numerous underdeveloped sites. As such, the neighborhood is well positioned to accommodate needed employment, housing, and visitor facilities in the core of the city and Bay Area region. It is also a neighborhood with an incredible history and a rich, ongoing, cultural heritage. As it grows and evolves over the next 25 years, Central SoMa has the opportunity to become a complete, sustainable, and vital neighborhood without losing what makes it special and unique today. The Central SoMa Plan contains the goals, objectives, and policies to guide this growth and evolution such that the results serve the best interests of San Francisco – in the present and the future. This includes a public benefits package of over \$2 billion to serve the needs of the neighborhood.

The basis for the recommended modifications is as follows:

#	Section	Change	Rationale
1	128.1(c)	Reverse the terms "Development Lot"	Corrects drafting error in sequence of
		and "Transfer Lot"	terms.
2	132.4(d)(1)(B)(iv)	Increase allowed streetwall	Preserves the sense of a substantial
		architectural modulation from five	edifice while allowing for inset
		feet to eight feet	balconies.
3	135.3	Clarify that satisfaction of POPOS	Corrects drafting error to properly
		under 138 satisfies the open space	cross-reference 135.3 and 138.
		requirements of 135.3	
4	138(a)(2)	Eliminate the requirement for retail	Corrects drafting error to include retail
		uses to provide POPOS	uses. Retail uses (like institutionally
	1		uses) would still need to provide open
			space per Section 135.3.
5	138(d)(2), (2)(A),	Update references to point to	Corrects drafting error in references
	(2)(B), and (e)(2)	appropriate subsections	within Section 138.
6	138(d)(2)(E)(i)	Allow up to 10% of outdoor POPOS	Facilitates architectural creativity in
		to be under a cantilevered portion of	projects while maintaining the goal of
		the building if the building is at least	having outdoor POPOS feel outdoors
		20 feet above grade	
7	138(d)(2)(F)(ii)	Allow up to 25% of indoor POPOS to	This change would facilitate the
·		have ceiling height of less than 20 feet	creation of mezzanines within the
			POPOS
8	140(a)	In the Central SoMa SUD, allow units	These changes would make a rule of
		above 85' in height to meet exposure	commonly granted exceptions.
		requirements if they are 15' back from	
1		the property line; allow 10% of units	
		at or below 85' to have an exposure of	

# Case Number 2011.1356T Approval of Planning Code and Administrative Code Amendments related to the Central SoMa Plan

#	Section	Change	Rationale
		15'x15' instead of 25'x25'; and do not require the increase in setback at every horizontal dimension that increases of 5' at each subsequent floor	
9	154 and 155	Allow approval of the "Driveway and Loading Operations Plans" (DLOP) per Section 155(u) to meet the freight loading requirements of Sections 152.1, 154. And 155	Currently exceptions for freight loading controls are routinely granted. The DLOP is meant to ensure that freight loading strategies are vetted and approved by MTA and Planning. This change thus eliminates redundant process.
10	155(r)(2)(JJ)	Update reference to point to 329(e)(3)(B)	Corrects drafting error in references
11	249.78(c)(1) and 329(d)	Allow "active uses" to only be to a depth of 10 feet from the street (as opposed to the current standard of 25 feet) for 1) micro-retail uses on minor streets, 2) along minor streets as there is a doorway every 25 feet, and 3) at corners for lots less than 50 feet in width	Active use requirements are to ensure proper street activation. However, some flexibility may be beneficial in the case of micro-retail uses (i.e., uses less than 1,000 square feet), along narrow streets and alleys, and on small corner lots where the requirements of one frontage impinge on the perpendicular frontage.
12	249.78(c)(1)(D)	Add that hotels are allowed as an active commercial use per 145.4(c).	Hotels generally have very active ground floors, including lobbies, bars, and restaurants.
13	249.78(c)(5)(B)	Expand the uses allowed to fulfill the PDR requirements of large office projects to also include nonprofit community services, city-owned public facilities, and Legacy Businesses	Like PDR, these uses are beneficial to the community and can only pay limited rent
14	263.32, 263.33, 263.34	Clarify that projects that comply with these sections do not need a Conditional Use approval.	The intent of 263.32-34 is that projects that meet certain definitive standards can receive a height increase, as occurs in other subsections of 263. This change would remove any uncertainty around the intent.
15	263.32(b)(1)	Clarify that sites that donate land for affordable housing are eligible for this Special Height Exception	Corrects oversight such that dedicated affordable housing sites can receive the height bonus just as sites that build units or that dedicate land for open space.
16	263.32(c)(3)	Clarify that sites that utilize this Special Height Exception to exceed 160 feet are still subject to controls in Section 270 for mid-rise projects and not towers	The purpose of this height bonus is to incentive projects to provide sites for affordable housing and open space – provide benefits that are otherwise difficult to site in a dense neighborhood. This change is in

SAN FRANCISCO
PLANNING DEPARTMENT

6

#### Case Number 2011.1356T Approval of Planning Code and Administrative Code Amendments related to the Central SoMa Plan

#	Section	Change	Rationale
			keeping with the intent of this section in that it maintains the benefit for projects in 160' height districts.
17	Table 270(h)	For Perry Street, make the Base Height "none"	This is the correct change to effectuate the goal of treating Perry St. like current northern sides of alleys, as discussed in the Central SoMa Plan's Implementation Matrix.
18	329(d)	Add a subsection referencing the ability to grant exceptions for wind per the controls contained in Section 249.78(d)(7)	Corrects drafting error to properly cross-reference 249.78(d)(7) and 329(d).
19	329(d)	Add a subsection referencing the ability to grant tower separation exceptions per the controls contained in Section 132.4(d)(3)(B)	Corrects drafting error to properly cross-reference 132.4(d)(3)(B) and 329(d).
20	329(d)	Add a subsection enabling exceptions for the freight loading requirements of Sections 154 and 155.	These are commonly granted exceptions that are important to maintain but would otherwise be removed based on proposed changes to 329(d)(12).
21	329(d)	Add a subsection allowing for exceptions for exposure requirements under Section 140	This is a commonly granted exception that is important to maintain but would otherwise be removed based on proposed changes to 329(d)(12).
22	329(e)(2)	Add Block 3786 Lot 322 as a Key Site	As discussed in the Key Development Sites guidelines, this site has the potential to build additional public amenities (e.g., the Bluxome Linear Park) but would require additional exceptions to do so.
23	329(e)(3)	Clarify that Key Sites may utilize the exceptions granted in 329(d)	Extra language needed to make sure intent of this section is clear.
24	329(e)(3)(A)	Include donation of land for affordable housing and construction of affordable units as qualified amenity	Corrects oversight based on benefits proposed by Key Sites.
25	329(e)(3)(B)	Limit certain exceptions to specific Key Development Sites, as discussed in the Key Development Sites Guidelines.	Certain exceptions were developed recognizing the specific needs and opportunities of certain Key Development Sites. However, these exceptions should not be broadly applicable to all the Key Sites.
26	406	Include a waiver that allows land dedication of space for and construction of a public park on Block 3777 to count against various fees, including the TSF and Central SoMa	Such a waiver would facilitate the timely and cost-effective construction of the proposed one-acre park on the block between 4 <sup>th</sup> , 5 <sup>th</sup> , Bryant, and Brannan Streets. The transit fees waived for this

#### Case Number 2011.1356T Approval of Planning Code and Administrative Code Amendments related to the Central SoMa Plan

#	Section	Change	Rationale
		Fee (such a waiver already exists for the Eastern Neighborhoods	project would be refunded through other mechanisms, such as the Central
		1	SoMa CFD.
27	411A	Infrastructure Impact Fees).  Provide a \$5/gsf exception from the	The Central SoMa Plan's public benefits
	HIIA	Transportation Sustainability Fee (TSF) for projects within the Central SoMa SUD (pending the adoption of a \$5/gsf increase by proposed legislation contained in Board File No.	package is structured to maximize feasible contribution, and the addition of \$5/gsf fee may render some projects infeasible.
		180117).	
28	418.7(a)	Update SoMa Stabilization Fund to allow funding to accrue from the Central SoMa Community Facilities District	Change necessary to legalize the funding structure proposed by the Plan.
29	434	Add a Section that describes the purpose, applicability, and requirements of the Central SoMa Mello-Roos Community Facilities District (CFD). This CFD should be applicable to projects that (1) includes new construction or net additions of more than 40,000 gross square feet, (2) the project site includes residential development in Central SoMa Development Tiers B and C and non-residential development in Central SoMa Development Tier C, and (3) the project proposed project is greater, in terms of square footage, than what would have been allowed without the Central SoMa Plan.	This language was always proposed for inclusion but was not ready for discussion until this time.
30	Admin Code 10E.2	Amend the Eastern Neighborhoods CAC to create two CACs – one for the three SoMa Plan Areas (East SoMa, Central SoMa, and Western SoMa) and one for the other three Plan Areas (Mission, Showplace Square/Potrero Hill, and Central Waterfront).	The Eastern Neighborhoods CAC has proven to be an unwieldy size for administering its oversight responsibilities.

#### **REQUIRED COMMISSION ACTION**

The proposed Ordinance is before the Commission so that it may approve it, reject it, or approve it with modifications.

Case Number 2011.1356T
Approval of Planning Code and Administrative Code
Amendments related to the Central SoMa Plan

#### **ENVIRONMENTAL REVIEW**

The Department published the Draft Environmental Impact Report in December 2016 and the Response to Comments in March 2018. The Planning Commission will consider certification of the Final Environmental Impact Report on the Central SoMa Plan and adoption of CEQA findings prior to consideration of this item at a hearing on May 10, 2018.

#### **RELATED ACTIONS**

In conjunction with these Planning Code and Administrative Code amendments, the Department is proposing approval of amendments to the General Plan and to the Zoning Map and approval of the Plan's Implementation Program. These proposed actions are covered in separate Staff Reports.

#### **ATTACHMENTS**

Exhibit III.2 – Planning Code and Administrative Code Amendments Draft Resolution

Exhibit III.3 - Planning Code and Administrative Code Draft Ordinance

Exhibit III.4 – Summary of Planning Code and Administrative Code Amendments

Exhibit III.5 – Changes to the Planning Code and Administrative Code Amendments Draft Ordinance since Introduction

Exhibit III.6 - Planning Code and Administrative Code - Issues for Consideration

# **EXHIBIT IV.1 –** ZONING MAP AMENDMENTS CASE REPORT



# Approval of Zoning Map Amendments

**Case Report** 

**HEARING DATE: MAY 10, 2018** 

1650 Mission St. Suite 400 San Francisco, CA 94103-2479

Reception: 415.558.6378

Fax: 415.558.6409

Planning Information: 415.558.6377

Project Name:

Central SoMa Plan Zoning Map Amendments

Date:

May 3, 2018

Record Number:

2011.1356EMTZU

Initiated By: Staff Contact:

Mayor Farrell and Supervisor Kim on February 27, 2018 Steve Wertheim, Principal Planner, Citywide Planning

(415) 558-6612; steve.wertheim@sfgov.org

Recommendation:

Approval

#### **BACKGROUND**

For background on the Central SoMa Plan, see the accompanying Executive Summary case report.

#### **ZONING MAP AMENDMENTS**

The proposed Ordinance would amend the Zoning Map of the Planning Code to create the Central South of Market (SoMa) Special Use District and make other amendments to the Height and Bulk District Maps and Zoning Use District Maps consistent with the Central SoMa Area Plan, encompassing an area generally bounded on its western portion by 6th Street, on its eastern portion by 2nd Street, on its northern portion by the border of the Downtown Plan Area, and on its southern portion by Townsend Street. The following is a summary of the proposed changes:

#### Zoning

The Central SoMa Plan would amend much of the zoning in the Plan Area. As shown in Figure 1A, the area currently contains 13 zoning districts, including large areas where the zoning promotes predominantly industrial use, other areas where the zoning promotes predominantly residential use, and other areas where the zoning supports other mixes of uses. As shown in Figure 1B, the Plan proposes to reduce this to seven districts, as follows:

• Most of the Plan Area would be rezoned CMUO (Central SoMa Mixed Use-Office), including much of the production/distribution/repair-only zoning (SLI and WS-SALI) and commercial-only zoning (WS-MUO) south of Harrison Street, the housing-oriented zoning east of 5th Street (MUR, WS-MUG, and RED), and other similar districts in the area (MUO, M-1, SSO). As discussed in the Case Report for the proposed Planning Code and Administrative Code

Case Number 2011.1356Z
Approval of Zoning Map Amendments
related to the Central SoMa Plan

amendments (Exhibit III.1), the CMUO zoning district would allow for a range of uses, including residential, office, retail, hotel, and production/distribution/repair.

- West of 5th Street and north of Harrison Street the zoning would generally change from MUR and WS-MUG to MUG, which is similarly residentially oriented.
- West of 4<sup>th</sup> Street and between Harrison and Bryant Streets the zoning would generally remain WS-SALI (except for publicly-owned parcels associated with the I-80 freeway right-of-way). This zoning only permits PDR uses.

#### Height and Bulk Districts

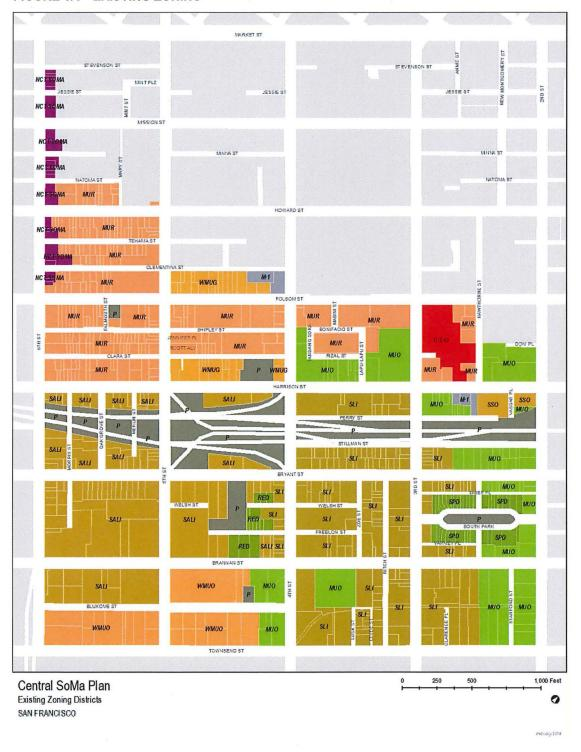
The Central SoMa Plan would amend height and bulk limits in much of the Plan Area. As shown in Figure 2A, existing height limits in Central SoMa are generally 85 feet and below, with a handful of parcels bordering the Downtown Plan Area that have a height limit of 130 feet. The predominant proposed changes are focused in the areas in the vicinity of the Caltrain Station, along the Central Subway alignment (i.e., 4th Street), and generally adjacent to Downtown and Rincon Hill. In those areas, base height limits of 130 to 160 feet are proposed, though as discussed in the Case Report for the proposed Planning Code and Administrative Code amendments (Exhibit II-1), the Plan includes a new "CS" bulk district whose bulk controls are intended to minimize the effect of such height as seen from the street. Finally, a limited number of parcels are proposed to allow taller, more slender towers ranging in height from 200 feet to 400 feet.

#### Special Use District

Currently, the Western SoMa Special Use District covers all parcels zoned RED, WS MUG, WS SALI, and some parcels zoned P. Under the proposed Plan, the Western SoMa Special Use District would no longer apply in this area. The new Central SoMa Special Use District would cover the whole Plan Area.

Case Number 2011.1356Z
Approval of Zoning Map Amendments
related to the Central SoMa Plan

#### FIGURE 1A - EXISTING ZONING



Case Report

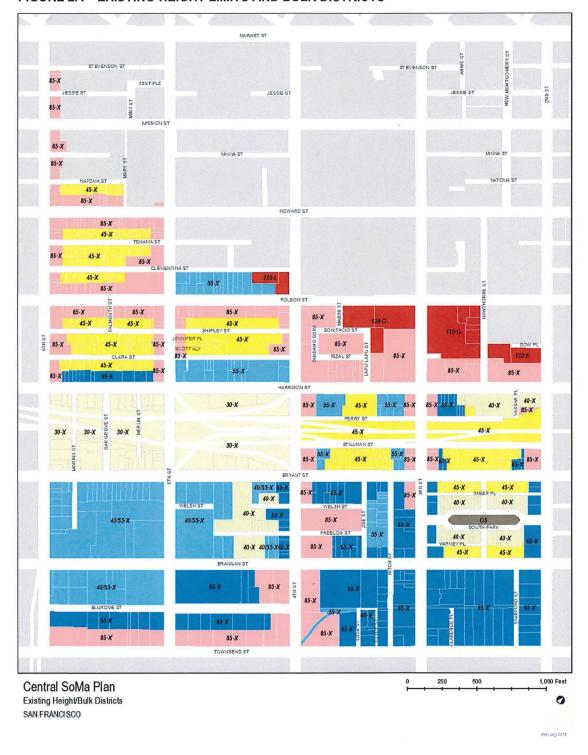
Hearing Date: May 10, 2018

Case Number 2011.1356Z
Approval of Zoning Map Amendments
related to the Central SoMa Plan

#### FIGURE 1B - PROPOSED ZONING

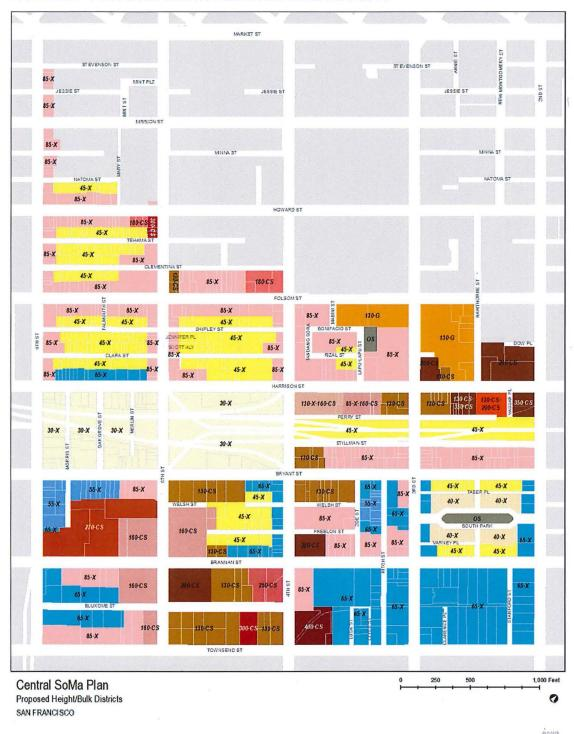


#### FIGURE 2A - EXISTING HEIGHT LIMITS AND BULK DISTRICTS



Case Number 2011.1356Z
Approval of Zoning Map Amendments
related to the Central SoMa Plan

#### FIGURE 2B - PROPOSED HEIGHT LIMITS AND BULK DISTRICTS



Case Number 2011.1356Z
Approval of Zoning Map Amendments
related to the Central SoMa Plan

#### RECOMMENDATION

The Department recommends that the Commission *approve* the proposed Ordinance and adopt the attached Draft Resolution to that effect.

#### BASIS FOR RECOMMENDATION

The Department recommends Commission approval of the proposed Ordinance because it will allow for the Central SoMa Plan effort to move forward. The Plan is the result of a multi-year public and cooperative interagency planning process that began in 2011. Central SoMa is a 230-acre area that sits adjacent to downtown, has excellent transit access, and contains numerous underdeveloped sites. As such, the neighborhood is well positioned to accommodate needed employment, housing, and visitor facilities in the core of the city and Bay Area region. It is also a neighborhood with an incredible history and a rich, ongoing, cultural heritage. As it grows and evolves over the next 25 years, Central SoMa has the opportunity to become a complete, sustainable, and vital neighborhood without losing what makes it special and unique today. The Central SoMa Plan contains the goals, objectives, and policies to guide this growth and evolution such that the results serve the best interests of San Francisco – in the present and the future. This includes a public benefits package of over \$2 billion to serve the needs of the neighborhood.

#### REQUIRED COMMISSION ACTION

The proposed Ordinance is before the Commission so that it may approve it, reject it, or approve it with modifications.

#### **ENVIRONMENTAL REVIEW**

The Department published the Draft Environmental Impact Report in December 2016 and the Response to Comments in March 2018. The Planning Commission will consider certification of the Final Environmental Impact Report on the Central SoMa Plan and adoption of CEQA findings prior to consideration of this item at a hearing on May 10, 2018.

#### RELATED ACTIONS

In conjunction with these Zoning Map amendments, the Department is proposing approval of amendments to the General Plan, Planning Code, and Administrative Code and approval of the Plan's Implementation Program. These proposed actions are covered in separate Staff Reports.

#### **ATTACHMENTS**

Exhibit IV.2 - Zoning Map Amendments Initiation Draft Resolution

Exhibit IV.3 - Zoning Map Draft Ordinance

Exhibit IV.4 – Changes to the Zoning Map Amendments Draft Ordinance since Introduction

Exhibit IV.5 – Zoning Map – Issues for Consideration

# EXHIBIT V.1 IMPLEMENTATION PROGRAM CASE REPORT

#### **Approval of Implementation Program** Case Report

**HEARING DATE: MAY 10, 2018** 

1650 Mission St. Suite 400 San Francisco, CA 94103-2479

Reception: 415.558.6378

Fax:

415.558.6409

**Planning** 

415.558.6377

Project Name:

Central SoMa Plan Implementation Program

Date:

May 3, 2018

Record Number:

2011.1356EMTZU

Staff Contact:

Steve Wertheim, Principal Planner, Citywide Planning

(415) 558-6612; steve.wertheim@sfgov.org

Recommendation:

Approval

#### BACKGROUND

For background on the Central SoMa Plan, see the accompanying Executive Summary case report.

#### IMPLEMENTATION PROGRAM

In addition to General Plan, Planning Code and Administrative Code, and Zoning Map amendments related to the Plan, the Planning Commission and Board of Supervisors will consider and adopt an Implementation Program for the Plan. This Implementation Program would facilitate the implementation of the Central South of Market (SoMa) Area Plan, generally bounded on its western portion by 6th Street, on its eastern portion by 2nd Street, on its northern portion by the border of the Downtown Plan Area, and on its southern portion by Townsend Street.

The Implementation Program is comprised of five documents. The following is a summary of the each.

#### **Implementation Matrix**

The "Implementation Matrix" is a document that comprehensively conveys how each of the Plan's Policies would be implemented. Each Policy includes one or more Implementation Measures of discrete action(s) that will be undertaken. Each Implementation Measure contains detailed information on how the measure will be undertaken, when, and by whom. Overall, the Plan includes over 220 Implementation Measures. Collectively, this document is meant to facilitate accountability and transparency for present and future decision makers, stakeholders and City agencies.

#### Public Benefits Program

The "Public Benefits Program" is a document that comprehensively conveys the Plan's expenditure strategy for public benefits and the funding strategy to generate those public benefits, as well as

#### Case Number 2011.1356U Approval of the Implementation Program related to the Central SoMa Plan

providing explanation of how the public benefits package was developed and how it will be administered and monitored.

The Central SoMa Plan is anticipated to raise nearly \$2.2 billion in public benefits over a 25-year period. This is over 400% more than the \$500 million in public benefits that would be expected to occur if the Plan were not adopted. All of these public benefits would be provided by new development, and would be directed back to the neighborhood. Additionally, it is anticipated that the General Fund would see \$1 billion in new revenues over this 25-year period from increased taxes in the neighborhood.

The Plan would deliver a wide range of public benefits. These are detailed thoroughly in Table 1.

Table 1 - Central SoMa Public Benefits Package

BENEFIT	VALUE (\$2017)
Affordable Housing	\$940,000,000
38% of new/rehabilitated housing is Below-Market Rate (BMR) (35% low/ moderate income and 3% middle income)	\$940,000,000
Transit	\$500,000,000
Local transit improvements to enhance convenience and safety	\$340,000,000
Regional transit capacity enhancement and expansion	\$160,000,000
Parks & Recreation	\$185,000,000
Gene Friend Recreation Center Reconstruction/Expansion	\$25,000,000
Victoria Manalo Draves Park Programming	\$5,000,000
New 1-acre park in Southwest portion of Plan Area	\$35,000,000
New public recreation center	\$10,000,000
Park and greenery maintenance and activation	\$15,000,000
New large (2+ acre) SoMa park (initial site identification)	\$5,000,000
New Bluxome linear park	\$5,000,000
New under-freeway public recreation area	\$5,000,000
Privately-Owned Public Open Spaces (POPOS)	\$80,000,000
Production, Distribution, & Repair	\$180,000,000
Preservation and creation of PDR space to ensure no net loss of PDR due to the Plan	\$180,000,000
Complete Streets	\$110,000,000
Redesign of all major streets in the Plan Area to be safe and comfortable for people walking, biking, and on transit.	\$110,000,000
Cultural Preservation & Community Services	\$109,000,000
Restoration of the US Mint Building	\$20,000,000
Preservation and maintenance of historic buildings	\$20,000,000
New community facilities (e.g., health care clinics and job training centers)	\$20,000,000
Social and cultural programming	\$25,000,000
Capital for cultural amenities	\$15,000,000
Neighborhood cleaning	\$9,000,000

# Case Number 2011.1356U Approval of the Implementation Program related to the Central SoMa Plan

Environmental Sustainability & Resilience	\$70,000,000
Enhanced stormwater management in complete street projects	\$32,000,000
Freeway corridor air quality and greening improvements	\$22,000,000
Living Roofs enhanced requirements	\$6,000,000
Other energy and water efficiency projects	\$10,000,000
Schools & Childcare	\$64,000,000
New childcare centers	\$26,000,000
New schools serving K-12 population	\$32,000,000
Bessie Carmichael Supplemental Services	\$6,000,000
TOTAL	\$2,160,000,000

The \$2.2 billion would be generated through a combination of three mechanisms:

- Direct provision of benefit by specific development projects (e.g. on-site affordable housing units
  or the provision of Privately-Owned Public Open Spaces (POPOS)). These public benefits are
  typically provided at the same time as the new development or shortly thereafter.
- One-time impact fees paid when a project is ready for construction, such as citywide (e.g. Jobs-Housing Linkage Fee) and Area Plan fees (e.g. Eastern Neighborhoods Infrastructure Impact Fee).
- Ongoing taxation such as a Mello-Roos Community Facilities District (CFD).<sup>1</sup>

These mechanisms would be applied differently, based on 1) the type of development being built, and 2) the increase in the amount of development capacity that occurs through the Central SoMa Plan. This can be summarized as follows:

- All non-residential projects will need to abide by existing requirements, such as the Jobs-Housing Linkage Fee, Eastern Neighborhoods Infrastructure Impact Fee, Transportation Sustainability Fee, Childcare Fee, School Impact Fee, Public Art Fee, and replacement requirements for Production, Distribution, and Repair uses. Non-residential projects receiving an increase in development capacity via the Plan would also be subject to additional fees for transit and community facilities, be required to purchase Transferable Development Rights from historic buildings, and may participate in a Mello-Roos Community Facilities District depending on the size of the project and whether the project is opting to utilize greater zoning allowances provided by the Plan (i.e., rather than building under pre-existing zoning).
- All residential projects will need to abide by existing requirements, such as the provision of inclusionary housing, the Eastern Neighborhoods Infrastructure Impact Fee, Transportation Sustainability Fee, Childcare Fee, School Impact Fee, and replacement requirements for Production, Distribution, and Repair uses. Non-residential projects receiving a substantial increase in development capacity via the Plan would also be subject to additional fees for community facilities and may participate in a Mello-Roos Community Facilities District

<sup>&</sup>lt;sup>1</sup> A Mello-Roos Community Facilities District which is not currently part of the Central SoMa legislation but is being proposed to come before the Planning Commission for consideration on May 10th, 2018

## Case Number 2011.1356U Approval of the Implementation Program related to the Central SoMa Plan

depending on the size of the project and whether the project is opting to utilize greater zoning allowances provided by the Plan (i.e., rather than building under pre-existing zoning).

Administration and monitoring of the Plan will be undertaken by a range of bodies and organizations in the manner than currently applies to the Eastern Neighborhoods. This includes oversight by the City's Controllers Office and Capital Planning Committee, with guidance from the City's Interagency Plan Implementation Committee and the Eastern Neighborhoods Citizens Advisory Committee, with ultimate funding oversight from the Board of Supervisors. The revenue allocations shown in the Public Benefits Program are for projection purposes only and represent proportional allocation to the various public improvements based on the revenues projected at the time of Plan adoption. Actual revenues will vary from these projections based on many factors, including the amount and timing of new development which cannot be predicted. The Board of Supervisors, with input from the Interagency Plan Implementation Committee and Eastern Neighborhoods Citizens Advisory Committee (or its successor), shall monitor and allocate revenues according to these proportional allocations based on actual revenues over time and the readiness of the various public improvements for expenditure. No improvement project listed in the Public Benefits Program is guaranteed to receive the absolute amounts shown in the Public Benefits Program. Allocations for all projects will be increased or decreased proportionally based on actual revenues received or revised projections over time

#### Guide to Urban Design

A "Guide to Urban Design" document containing design guidance that is specific to Central SoMa in a way that complements and supplements the requirements of the Planning Code and citywide Urban Design Guidelines. It is meant to help the architectural and development community better understand the intent of Plan Objective 8.6, "Promote high quality architecture that enhances the neighborhood." The Guide suggests strategies that are appropriate in this unique neighborhood, such as utilizing the long blocks to "enhance horizontality" and utilizing the wide streets and historic alleys to "support lots of sky." It suggests selecting contextual materials such that express the industrial legacy, historic character, and even the gritty character of the neighborhood. It asks that the architecture support public spaces, such as the alley experience. Finally, the Guide provides a series of diagrams to help visualize the Planning Code's numeric requirements.

#### Key Development Sites Guidelines

The Central SoMa Plan Area contains eight "key development sites" - large, underutilized development opportunities with lot areas ranging from 30,000 square feet to well over 100,000 square feet. The Key Development Sites Guidelines are meant to complement the Planning Code and inform the subsequent entitlement process for these sites. To do so, each site includes detailed context as well as an exploration of potential opportunities, challenges, and design guidelines.

By providing greater direction to the development of these sites, the City has an opportunity to maximize public benefits and to ensure that their development directly delivers critical public benefits, such as affordable housing, additional park and recreational amenities, and expansion of the alley network. Finding space on which to locate these kinds of public assets is tremendously difficult in a highly developed neighborhood like SoMa. But on these key development sites, the City can partner with the

### Case Number 2011.1356U Approval of the Implementation Program related to the Central SoMa Plan

developer to address the unique design challenges that could constrain the creation of these amenities in exchange for their provision.

#### **Key Streets Guidance**

The "Key Streets Guidance" document helps implementation of the Central SoMa Plan by providing street-specific guidance for the neighborhood's major streets: 2nd, 3rd, 4th, 5th, 6th, Howard, Folsom, Harrison, Bryant, Brannan, and Townsend Streets. This additional guidance will benefit City agencies, the community, and major development project sponsors as new designs for these "key streets" are considered and implemented over the 25-year Plan horizon.

Although the Central SoMa Plan area only includes four to five blocks of each key street, the visions and benefits described in this guidance could inform planning for the entire length of each roadway corridor. For ease of use, this document is organized by street, which is how most of these improvements will be implemented. As with much of the Plan, an underlying goal is to thoughtfully leverage each future investment to maximize quality of life for everyone living, working, and playing in Central SoMa. In the neighborhood, streets and sidewalks occupy in aggregate over 70 acres - nearly one-third of the Plan's land area. As such, our investments in these streets should emphasize creating healthy, vibrant, and green places for people to walk, gather, recreate, and experience nature.

#### RECOMMENDATION

The Department recommends that the Commission approve the proposed Implementation Program and adopt the attached Draft Resolution to that effect.

#### BASIS FOR RECOMMENDATION

The Department recommends that the Commission approve the proposed Implementation Program because it will allow for the Central SoMa Plan effort to move forward. The Plan is the result of a multi-year public and cooperative interagency planning process that began in 2011. Central SoMa is a 230-acre area that sits adjacent to downtown, has excellent transit access, and contains numerous underdeveloped sites. As such, the neighborhood is well positioned to accommodate needed employment, housing, and visitor facilities in the core of the city and Bay Area region. It is also a neighborhood with an incredible history and a rich, ongoing, cultural heritage. As it grows and evolves over the next 25 years, Central SoMa has the opportunity to become a complete, sustainable, and vital neighborhood without losing what makes it special and unique today. The Central SoMa Plan contains the goals, objectives, and policies to guide this growth and evolution such that the results serve the best interests of San Francisco – in the present and the future. This includes a public benefits package of over \$2 billion to serve the needs of the neighborhood.

#### **REQUIRED COMMISSION ACTION**

The proposed Implementation Program is before the Commission so that it may approve it, reject it, or approve it with modifications.

Case Number 2011.1356U Approval of the Implementation Program related to the Central SoMa Plan

#### **ENVIRONMENTAL REVIEW**

The Department published the Draft Environmental Impact Report in December 2016 and the Response to Comments in March 2018. The Planning Commission will consider certification of the Final Environmental Impact Report on the Central SoMa Plan and adoption of CEQA findings prior to consideration of this item at a hearing on May 10, 2018.

#### **RELATED ACTIONS**

In conjunction with this Implementation Program, the Department is proposing approval of amendments to the General Plan, Planning Code and Administrative Code, and Zoning Map. These proposed actions are covered in separate Staff Reports.

#### **ATTACHMENTS**

Exhibit V.2 - Implementation Program Draft Resolution

Exhibit V.3 - Implementation Program

Part A - Draft Implementation Matrix

Part B - Draft Public Benefits Program

Part C - Draft Guide to Urban Design

Part D - Draft Key Development Site Guidelines

Part E - Draft Key Streets Guidance

Exhibit V.4 - Proposed Changes to the Implementation Program since Introduction