Central Waterfront Area Plan

Add a Section 9 to the Central Waterfront Area Plan titled "Public Realm Implementation":

PUBLIC REALM IMPLEMENTATION.

The Planning Department, in partnership with San Francisco Public Works, the San Francisco Municipal Transportation Agency, the Port of San Francisco, and the Recreation and Parks Department, led a robust public process from September 2015 to November 2017 engaging numerous community stakeholders to develop the Central Waterfront – Dogpatch Public Realm Plan. The Public Realm Plan developed specific recommendations for implementing Built Form, Transportation, Streets, and Open Space Objectives and Policies of the Central Waterfront Area Plan. The 2018 Central Waterfront – Dogpatch Public Realm Plan serves as the guiding framework for the investment of complete streets, parks and open spaces within the Central Waterfront – Dogpatch Public Realm Plan Area. This Public Realm Plan, which may be amended from time to time at the discretion of the Planning Commission, is incorporated herein by reference.

Objective 9.1 DESIGN AND IMPLEMENT COMPLETE STREETS AND OPEN SPACE IMPROVEMENTS CONSISTENT WITH THE CENTRAL WATERFRONT – DOGPATCH PUBLIC REALM PLAN.

Policy 9.1.1 Encourage new development in the Central Waterfront – Dogpatch Public Realm plan area to implement complete streets improvements recommended in the 2018 Central Waterfront – Dogpatch Public Realm Plan, pending necessary review and approvals of the pertinent City agencies.

Policy 9.1.2 The City shall seek to implement the 2018 Central Waterfront – Dogpatch Public Realm Plan to the maximum extent feasible, both through its oversight and permitting of privately sponsored street improvements, as well as City-sponsored improvements.









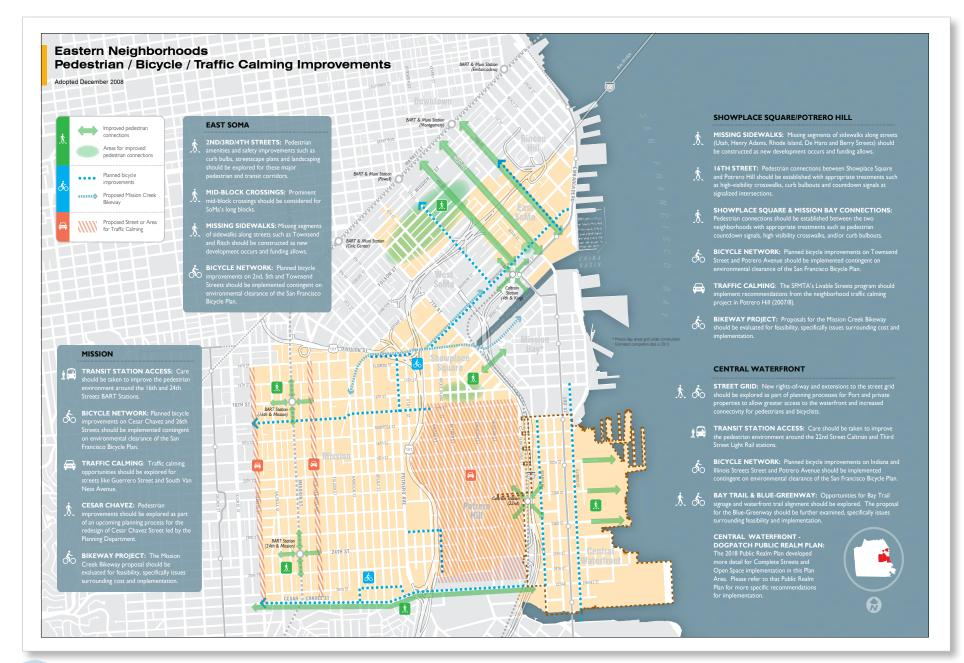






Central Waterfront Area Plan

MAP 4. Pedestrian / Bicycle /Traffic Calming Improvements



















Central Waterfront Area Plan

MAP 5. Streets and Open Space Concept



amendments



















Recreation & Open Space Element MAP 1. Existing Open Space

- add the public realm plan boundary
- add footnote:

The map is to be used for reference purposes
only. For parcel specific details, please refer
to adopted area plans. The 2018 Central
Waterfront – Dogpatch Public Realm Plan
conducted an updated inventory of parks and
open spaces within a quarter mile of the Central
Waterfront Plan Area.





Existing Open Space

SFRPO Land in San Francisco City Limits: 3,433 nove

Zinte-Corned Land: 255 server Carolestick, Mount Suite

Federal-Owned Land

Ocean Beach, Fort Fundon, Part Mason, Lands End, Subo Heights, China Beach: 842 earen Presido: 1000 earen

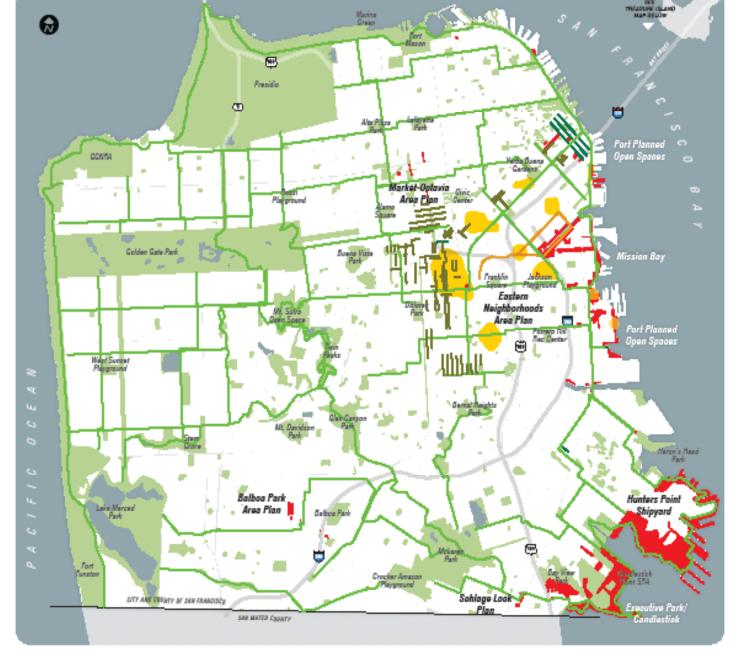
Other: 500 mares

Campuses, pilot program schoolyards, SFPLIC lands, SFRA parts, SF Port parts, linear open spaces such as bouleants and partways, and privately owned, publicly accessible open spaces in the Downtown.


Recreation & Open Space Element MAP 3. Existing and Proposed Open Space

- add the public realm plan boundary
- add footnote:

The map is to be used for reference purposes
only. For parcel specific details, please refer to
adopted area plans. The 2018 Central Waterfront
— Dogpatch Public Realm Plan conducted an
updated inventory of parks and open spaces
within a quarter mile of the Central Waterfront
Plan Area.



Existing and Proposed Open Space





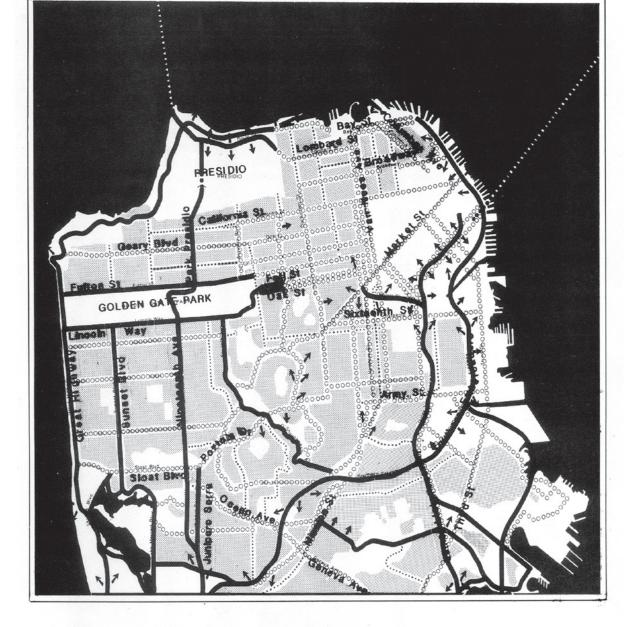


CITY PLANNING COMMISSION
INITIATION HEARING | 28 JUNE 2018

Urban Design Element MAP 2: Plan for Street Landscaping and Lighting

- add the public realm plan boundary
- add footnote:

CENTRAL WATERFRONT -DOGPATCH
PUBLIC REALM PLAN: The 2018 Public Realm
Plan developed concept designs for Complete
Streets and Open Spaces in this Public Realm
Plan Area. Please refer to that Public Realm
Plan for more specific recommendations for
implementation.



PLAN FOR STREET LANDSCAPING AND LIGHTING

Map 2



MAP APPROVED BY THE BOARD OF SUPERVISORS

The notation below in italics represents a recent amendment to the General Plan that has been approved by the Board of Supervisors after this map was originally adopted. The change will be added to the map during the next map update

- Delete the shaded areas within the Mission Bay area and add a boundary around the Mission Bay area with a line that leads to a reference that states "See Mission Bay North and Mission Bay South Redevelopment Plans."
- Add a boundary area around the Hunters Point Shipyard area with a line that leads to a reference that states "See Hunters Point Redevelopment Plan and Hunters Point Shipyard Area Plan."
- Add a boundary area around Candlestick Point with a line that leads to a reference that states "See Candlestick Point SubArea Plan and Bayview Hunters Point Redevelopment Plan."



Transportation Element:

Map 11: Citywide Pedestrian Network

- add the public realm plan boundary
- add footnote:

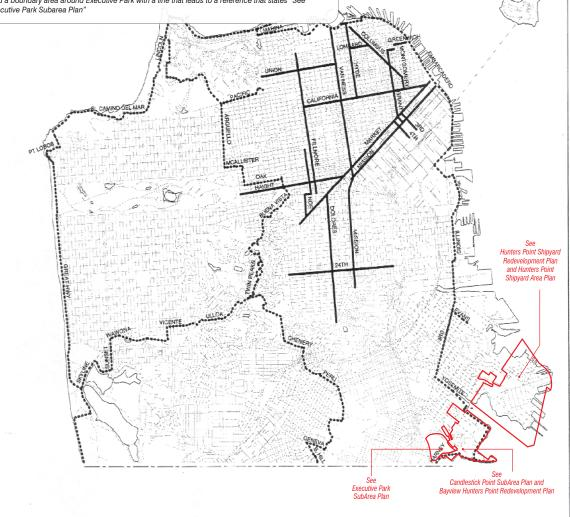
CENTRAL WATERFRONT -DOGPATCH PUBLIC REALM PLAN: The 2018 Public Realm Plan developed concept designs for Complete Streets and Open Spaces in this Public Realm Plan Area. Please refer to that Public Realm Plan for more specific recommendations for implementation.



MAP APPROVED BY THE BOARD OF SUPERVISORS

The notation below in italics represents a recent amendment to the General Plan that has been approved by the Board of Supervisors after this map was originally adopted. The change will be added to the map

- → Add a boundary area around the Hunters Point Shipyard area with a line that leads to a reference that states "See Hunters Point Redevelopment Plan and Hunters Point Shipyard Area Plan
- → Designate Folsom St between Embarcadero and Essex St and Second St in its entirety as part of the
- Shipyard, then to Third Street and north if this is only depicting Third Street MUNI Metro light rail
- → Add a boundary area around Candlestick Point with a line that leads to a reference that states "See Candlestick Point SubArea Plan and Bavview Hunters Point Redevelopment Plan'
- Add a boundary area around Executive Park with a line that leads to a reference that states "Se Executive Park Subarea Plan



CITYWIDE PEDESTRIAN NETWORK

Citywide Pedestrian Network Street Bay, Ridge and Coast Trail

Map 11

Transportation Element:

Map 12: Neighborhood Pedestrian Streets

- add the public realm plan boundary
- add footnote:

CENTRAL WATERFRONT -DOGPATCH
PUBLIC REALM PLAN: The 2018 Public Realm
Plan developed concept designs for Complete
Streets and Open Spaces in this Public Realm
Plan Area. Please refer to that Public Realm
Plan for more specific recommendations for
implementation.

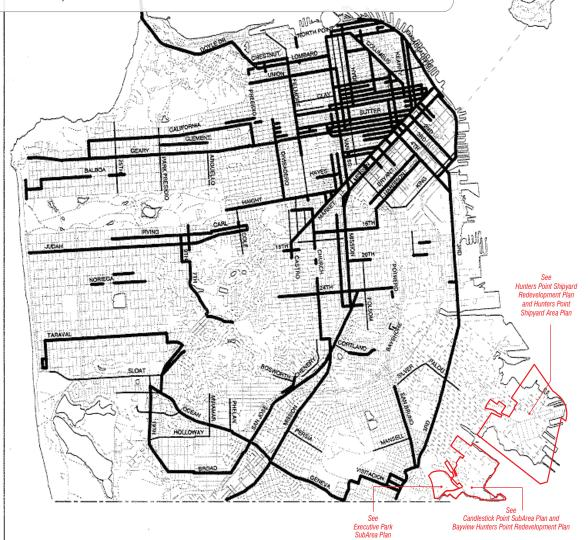


MAP APPROVED BY THE BOARD OF SUPERVISORS

The notation below in italics represents a recent amendment to the General Plan that has been approved by the Board of Supervisors after this map was originally adopted. The change will be added to the map during the next map update.

- → Amend the area for Mission Bay to reflect the street grid and pedestrian network of the Mission Bay North and Mission Bay South Redevelopment Plans and Design for Development documents. Add the boundary of the Mission Bay area with a line to text that states "See Mission Bay North and Mission Bay South Redevelopment Plans"
- → Add a boundary area around the Hunters Point Shipyard area with a line that leads to a reference that states "See Hunters Point Redevelopment Plan and Hunters Point Shipyard Area Plan"
- → Designate Folsom Street Between Embarcadero and Essex Street as a "Neighborhood Commercial Street"
- → Designate Beale, Main, and Spear Streets as "Neighborhood Network Connection Streets" between Market and Folsom
- Add a boundary area around Candlestick Point with a line that leads to a reference that states "See Candlestick Point SubArea Plan and Bayview Hunters Point Redevelopment Plan"

→ Add a boundary area around Executive Park with a line that leads to a reference that states "See Executive Park Subarea Plar



NEIGHBORHOOD PEDESTRIAN STREETS

Map 12

Neighborhood Commercial Street

Neighborhood Network Connection Street

Transportation Element:

Map 13: Recommended Near-Term & Long-Term Improvements

- add the public realm plan boundary
- add footnote:

CENTRAL WATERFRONT -DOGPATCH
PUBLIC REALM PLAN: The 2018 Public Realm
Plan developed concept designs for Complete
Streets and Open Spaces in this Public Realm
Plan Area. Please refer to that Public Realm
Plan for more specific recommendations for
implementation.

Recommended Near-Term and Long-Term Improvements to the Bicycle Route Network



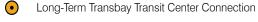
Near-Term Bicycle Improvement Projects

Long-Term Bicycle Improvement Projects

Minor Improvements to Bicycle Route Network

Existing Bicycle Route Network

SAN FRANCISCO PLANNING DEPARTMENT





Data Source:
San Francisco Municipal Transportation Agency (SEMTA)

Transportation Element | San Francisco General Plan