File No	<u>180854</u> Co Bo	ommittee Item No oard Item No	<u>1</u> 3	
	COMMITTEE/BOAR	•		
	Land Use and Transportation pervisors Meeting Motion Resolution Ordinance Legislative Digest Budget and Legislative Ana Youth Commission Report Introduction Form Department/Agency Cover MOU Grant Information Form Grant Budget Subcontract Budget Contract/Agreement Form 126 – Ethics Commis Award Letter Application Public Correspondence	Date alyst Report Letter and/or Repor	tubor 30, Jung	
other	(Use back side if additional	· · ·		•
	PW Order No. 188335 0824 PLN Reso No. 199978 Vacation Area SUR Map No Official Sidewalk Map Q-20- Port Reso No. 17-52 Record of Survey 9584 Draf Hearing Notice 101518 Record of Survey 091718 PINELYING WAY PEAR 1015	. 2018-003 082418 1030 082418 t		

Completed by:	Erica Major	Date	October 12, 2018	
Completed by:	Erica Major	Date	consor 17,748	

NOTE:

SUBSTITUTED 9/25/2018 ORDINANCE NO.

[Summary Street Vacation, New Sidewalks, and Property Transfer - Michigan Street]

Ordinance ordering the summary street vacation of portions of Michigan Street generally along Assessor's Parcel Block No. 4110, Lot No. 001, and Block No. 4111, Lot No. 004; establishing new official sidewalks on Michigan Street by amending Ordinance No. 1061, entitled "Regulating the Width of Sidewalks;" accepting a Public Works Order concerning the street vacation and establishment of new sidewalks; authorizing real property transfers and waiving the provisions of Administrative Code, Chapter 23; authorizing official acts in connection with this Ordinance, as defined herein; affirming the Planning Department's determination under the California Environmental Quality Act; adopting findings that the actions contemplated in this Ordinance are consistent with the General Plan, and the eight priority policies of Planning Code, Section 101.1.

Unchanged Code text and uncodified text are in plain Arial font.
Additions to Codes are in <u>single-underline italics Times New Roman font</u>.
Deletions to Codes are in <u>strikethrough italics Times New Roman font</u>.
Board amendment additions are in <u>double-underlined Arial font</u>.
Board amendment deletions are in strikethrough Arial font.
Asterisks (* * * *) indicate the omission of unchanged Code subsections or parts of tables.

Be it ordained by the People of the City and County of San Francisco:

Section 1. Environmental and Land Use Findings.

(a) On August 24, 2017, the Planning Commission, by Motion No. 19976, certified the Final Environmental Impact Report (Final EIR) for the 28-Acre Pier 70 Mixed-Use project (Project) as being accurate, complete, and in compliance with the California Environmental Quality Act (California Public Resources Code Sections 21000 et seq.), the CEQA Guidelines, and Chapter 31 of the Administrative Code. At the same hearing, the Planning Commission,

by Resolution No. 19977, adopted findings with respect to the approval of the Project (CEQA Findings). These CEQA Findings include the rejection of alternatives, a statement of overriding considerations, and a mitigation monitoring and reporting program among other administrative record documents. At the same hearing, the Planning Commission, by Resolution No. 19978, found that the Project, including the actions contemplated in this ordinance, are consistent, on balance, with the City's General Plan and eight priority policies of Planning Code Section 101.1. The Board of Supervisors in Ordinance No. 227-17 adopted these environmental findings as its own. Copies of said motion, resolutions, and ordinance are on file with the Clerk of the Board of Supervisors in File No. 170930, and are incorporated herein by reference.

(b) The Board of Supervisors finds:

(1) The actions proposed for approval under this ordinance present no substantial changes to the Project that will require major revisions in the Final EIR due to the involvement of new significant environmental effects or a substantial increase in the severity of previously identified significant effects.

(2) The actions proposed for approval under this ordinance present no substantial changes with respect to the circumstances under which the Project was approved that will require major revisions to the Final EIR due to the involvement of new significant environmental effects or a substantial increase in the severity of previously identified significant effects.

(3) No new information of substantial importance, which was not known and could not have been known in the exercise of reasonable diligence at the time the Final EIR was certified, has become available which indicates that: (A) the Project will have significant effects not discussed in the Final EIR, (B) significant environmental effects will be substantially more severe than shown in the Final EIR, (C) mitigation measures or alternatives

found not to be feasible would in fact be feasible, and would substantially reduce one or more significant effects of the Project, or (D) mitigation measures or alternatives which are considerably different from those in the Final EIR would substantially reduce one or more significant effects on the environment.

As a consequence of the above findings, the Board of Supervisors relies on the CEQA findings adopted in Ordinance No. 227-17 for purposes of the actions in this ordinance. The Board of Supervisors further finds that the actions in this ordinance are consistent, on balance, with the City's General Plan and eight priority policies of Planning Code Section 101.1.

Section 2. General Findings.

(a) The Project would include between 1,100 and 2,150 residential units, a maximum of between 1 million and 2 million gross square feet of commercial-office use, and up to 500,000 gross square feet of retail-light industrial-arts use. The Project would also include construction of transportation and circulation improvements, new and upgraded utilities and infrastructure, geotechnical and shoreline improvements, between 3,215 to 3,345 off-street parking spaces in proposed buildings and district parking structures, and nine acres of publicly-owned open space.

(b) On October 20, 2017, the Port Commission, by Resolution No. 17-52, approved the vacation of portions of Michigan Street under Port jurisdiction and the potential sale of Parcel K North, and urged the County Surveyor and Director of Property to take all steps necessary to effectuate the purpose and intent of the resolution. A copy of said Resolution is on file with the Clerk of the Board of Supervisors in File No. 180854, and is incorporated herein by reference.

Supervisor Cohen BOARD OF SUPERVISORS

(c) On November 9, 2017, the Board of Supervisors, in Resolution No. 401-17, approved a Disposition and Development Agreement (DDA) between the Port and FC Pier 70, LLC for the development of a portion of the Project. Under the DDA, the Port is required to offer Parcel K North for sale at or above its fair market value established by a proprietary appraisal and specify that the successful bidder must close escrow on the sale by February 15, 2019, with resulting proceeds used to pay for entitlement costs associated with the Project. A copy of said resolution is on file with the Clerk of the Board of Supervisors in File No. 170986.

(d) Vacating portions of Michigan Street is necessary to effectuate the Project approvals.

(e) The areas to be vacated by this ordinance are portions of Michigan Street currently under the jurisdiction of the City, acting by and through the Department of Public Works (Public Works) and by and through the Port Commission, and are as depicted in SUR Map No. 2018-003 (collectively, Vacation Areas). SUR Map No. 2018-003 reflects the conditions of Michigan Street and the adjacent Assessor's Parcel Numbers as of August 24, 2018. A copy of SUR Map No. 2018-003 is on file with the Clerk of the Board of Supervisors in File No. 180854 and is incorporated herein by reference.

(f) On September 17, 2018, a Record of Survey was recorded that reflects the Trust Exchange necessary for the Project. The Record of Survey reflects both the Assessor's Parcel Numbers as of August 24, 2018, and the new Assessor's Parcel Numbers assigned to the Trust Termination Lands. The Record of Survey is on file with the Clerk of the Board of Supervisors in File No. 180854 and is incorporated herein by reference.

(g) Following the vacation of the approximately 12-foot-wide portion of Michigan Street adjacent to Assessor's Parcel No. 4110-001, the Port, Public Works, and the County Surveyor intend to merge and create new parcels, including Parcel K North.

1

2

3

4

5

6

7

8

9

10

11

12

13

14

15

16

17

18

19

20

21

22

23

24

(h) Following the vacation of the approximately 20.6-foot-wide strip portion of Michigan Street adjacent to Assessor's Parcel 4111-004, south of the Pueblo line, Public Works intends to transfer this portion of the vacated area to the Port. The Port currently holds a minor sidewalk encroachment permit from Public Works (conditional use permit 14MSE-0343) for this space.

(i) California Streets and Highways Code Sections 8300 et seq. and Public Works Code Section 787(a) set forth the procedures that the City follows to vacate public streets and public service easements. California Streets and Highways Code Sections 8314, 8334, and 8334.5, respectively, allow a summary vacation if the subject area is not needed for purposes of a non-motorized transit facility, constitutes excess right-of-way, and when there are no inplace functioning utilities.

(j) On November 28, 2017, Public Works sent notice of the proposed street vacation to the Department of Technology, Municipal Transportation Agency, Fire Department, and Public Utilities Commission, as well as AT&T, Sprint, and Pacific Gas and Electric.

(k) In connection with the summary vacation provided in this ordinance, Public Works prepared drawing Q-20-1030 concerning sidewalk widths and Public Works Order No. 188335 dated August 24, 2018: In Public Works Order No. 188335, the Director of Public Works and City Engineer determined: (1) the Vacation Area as shown on SUR Map No. 2018-003 is excess right-of-way and unnecessary for the City's present or prospective street or highway purposes; (2) there are no physical public or private functioning utilities in the Vacation Area; (3) the Vacation Area is not needed for purposes of a non-motorized transit facility; (4) no City agency or utility opposed vacating the Vacation Area; (5) the width of the Michigan Street right-of-way shall be adjusted in the official public right-of-way width maps in accordance with SUR Map No. 2018-003; and (6) the proposed sidewalks would be

Page 5

constructed in accordance with all City codes, regulations, and standards. A copy of Public Works Order No. 188335 and Public Works drawing Q-20-1030 are on file with the Clerk of the Board of Supervisors in File No. 180854 and are incorporated herein by reference

(I) The public interest, convenience, and necessity does not require that the City reserve from the vacation of the Vacation Area any easements.

(m) The Board adopts as its own, the findings and recommendations of the Public Works Director as set forth in Public Works Order No. 188335 concerning the summary vacation of the Vacation Area and other actions in furtherance thereof, and the Board hereby incorporates herein such recommendations and findings by reference.

(n) The street vacation actions are conducted under the general vacation
 procedures of the California Streets and Highways Code Sections 8300 et seq. and Public
 Works Code Section 787(a).

(o) Vacating the Vacation Areas will require the establishment of new sidewalk areas along Michigan Street. These sidewalks are shown in Public Works drawing Q-20-1030.

(p) The Department of Real Estate has consented to the real property transactions described in this ordinance.

Section 3. Street Vacation.

(a) For the reasons stated in Section 2, vacating the Vacation Areas as depicted in SUR Map No. 2018-003 will serve the public interest, convenience, and necessity.

(b) Pursuant to California Streets and Highways Code, Sections 8300 et seq. and Public Works Code Section 787(a), the Board hereby summarily vacates the Vacation Area as described in this ordinance, as shown on SUR Map No. 2018-003, and authorizes and directs the Clerk of the Board of Supervisors and the Director of Real Estate to record or cause to be recorded a certified copy of this ordinance as provided in California Streets and Highways Code Section 8325(a). On recordation of this ordinance, the vacation shall be effective without any further action by the Board. From and after the date this ordinance is recorded, the Vacation Area no longer constitutes a public right-of-way.

Section 4. Sidewalk Establishment.

In accordance with Public Works Order 188335, Board of Supervisors Ordinance No. 1061, entitled "Regulating the Width of Sidewalks," a copy of which is in the Clerk of the Board of Supervisors' Book of General Ordinances, in effect May 11, 1910, is hereby amended by adding thereto a new section to read as follows:

Section 1620. The official sidewalk width on the westerly portion of Michigan Street from 20th Street extending southward to the 21st Street right-of-way shall be as shown on Public Works drawing Q-20-1030, a copy of which is on file with the Clerk of the Board of Supervisors in File No. 180854.

Section 5. Real Property Transfers.

(a) The Board of Supervisors authorizes the Director of Public Works and the Director of Real Estate, each on behalf of the City, and the Port to transfer between them any parcels necessary to create Parcel K North. In addition, the Director of Public Works and the Director of Real Estate, each on behalf of the City, are authorized to transfer to the Port the City's interest in the approximately 20.6-foot-wide strip portion of Michigan Street adjacent to Assessor's Parcel 4111-004, south of the Pueblo line vacated as part of this ordinance, and the portion of Michigan Street south of the Pueblo line that remains a right-of-way.

(b) Any such transfers of property shall not be subject to Chapter 23 of the Administrative Code.

Supervisor Cohen BOARD OF SUPERVISORS Section 6. Official Acts in Connection with the Legislation.

The Mayor, Clerk of the Board, Director of Real Estate, County Surveyor, and Director of Public Works are hereby authorized and directed to take any and all actions which they or the City Attorney may deem necessary or advisable in order to effectuate the purpose and intent of this ordinance (including, without limitation, revising official public right-of-way and sidewalk maps; the filing of this ordinance in the Official Records of the City and County of San Francisco; and execution and delivery of any evidence of the same).

Section 7. Effective Date. This ordinance shall become effective 30 days after enactment. Enactment occurs when the Mayor signs the ordinance, the Mayor returns the ordinance unsigned or does not sign the ordinance within ten days of receiving it, or the Board of Supervisors overrides the Mayor's veto of the ordinance.

APPROVED AS TO FORM: DENNIS J. HERRERA, City Attorney

By: YANG Deputy City Attorney

n:\legana\as2018\1800030\01306418.docx

1

2

3

4

5

6

7

8

9

10

11

12

13

14

15

16

17

18

19

20

21

22

23

24

FILE NO. 180854

REVISED LEGISLATIVE DIGEST

(Substituted, 9/25/2018)

[Summary Street Vacation, New Sidewalks, and Property Transfer - Michigan Street]

Ordinance ordering the summary street vacation of portions of Michigan Street generally along Assessor's Parcel Block No. 4110, Lot No. 001 and Block No. 4111, Lot No. 004; establishing new official sidewalks on Michigan Street by amending Ordinance No. 1061, entitled "Regulating the Width of Sidewalks;" accepting a Public Works Order concerning the street vacation and establishment of new sidewalks; authorizing real property transfers and waiving the provisions of Administrative Code, Chapter 23; authorizing official acts in connection with this Ordinance, as defined herein; affirming the Planning Department's determination under the California Environmental Quality Act; adopting findings that the actions contemplated in this Ordinance are consistent with the General Plan, and the eight priority policies of Planning Code, Section 101.1

Existing Law

Pursuant to the California Streets and Highways Code sections 8300 et seq. and the San Francisco Public Works Code, the City may summarily vacate a right-of-way, if the subject area is not needed for purposes of a non-motorized transit facility, constitutes excess right-of-way, and does not contain in-place functioning utilities.

Ordinance No. 1061, entitled "Regulating the Width of Sidewalks" is an uncodified ordinance that tracks changes to and the establishment of new sidewalks in San Francisco.

Administrative Code Chapter 23 sets forth procedures for interdepartmental transfers of property.

Amendments to Current Law

The ordinance would amend Ordinance No. 1061, entitled "Regulating the Width of Sidewalks" by adding a new section 1620 to that ordinance.

Background Information

The Pier 70 Mixed-Use project is a large multi-phase development project. The legislation would vacate the 12' wide portion of Michigan Street adjacent to Assessor's Parcel No. 4110-001. This is necessary to create Parcel K North, which must be sold at or above its fair market value. The proceeds from this sale would be used to pay for the entitlement costs of the 28-Acre Mixed-Use Pier 70 project. It would also vacate a 20.6' wide strip portion of

FILE NO. 180854

Michigan Street adjacent to Assessor's Parcel 4111-004. Once the project is complete, Michigan Street will be a Port street.

The ordinance would also establish new sidewalks along Michigan Street.

The ordinance would permit expedited interdepartmental transfers of property by waiving the provisions of Administrative Code Chapter 23.

City and County of San Francisco

San Francisco Public Works

Office of the City and County Surveyor 1155 Market Street, 3rd Floor San Francisco, Ca 94103

(415) 554-5827 🕮 www.SFPublicWorks.org



London N. Breed, Mayor Mohammed Nuru, Director

Bruce R. Storrs, City and County Surveyor

Public Works Order No: 188335

Determination to recommend vacating a portion of Michigan Street generally along Assessor's Parcel Nos. 4110-001 and 4111-004, pursuant to California Streets and Highways Code Sections 8300 *et seq.* and Section 787 of the San Francisco Public Works Code; and establishing new official sidewalks on Michigan Street by amending Ordinance No. 1061, entitled "Regulating the Width of Sidewalks."

WHEREAS, Most public streets and sidewalks are owned by the City and County of San Francisco as a public right-of-way; and

WHEREAS, Michigan Street, generally bounded by Assessor's Block 4110, Assessor's Block 4111 and 20th Street, the area to be vacated ("the Vacation Area"), is specifically shown on SUR Map 2018-003, dated August 24, 2018; and

WHEREAS, On August 24, 2017, the Planning Commission, by Motion No. 19976, determined that the actions contemplated in this ordinance comply with the California Environmental Quality Act (California Public Resources Code Sections 21000 et seq.); and

WHEREAS, On August 24, 2017, the Planning Commission, by Resolution No. 19978, found that the Pier 70 project, including the proposed street vacation and sidewalk establishment, is consistent, on balance, with the City's General Plan and eight priority policies of Planning Code Section 101.1; and

WHEREAS, On October 20, 2017, the Port Commission, by Resolution No. 17-52, approved the vacation of portions of Michigan Street under Port jurisdiction and the potential sale of Parcel K North, and urged the County Surveyor and Director of Property to take all steps necessary to effectuate the purpose and intent of the resolution; and

WHEREAS, The proposed vacation is necessary to effectuate the Pier 70 project; and

WHEREAS, Pursuant to the California Streets and Highway Code, Public Works, Bureau of Street Use and Mapping (the "Department") has initiated the process to vacate the Vacation Area; and

WHEREAS, The Department sent notice of the proposed street vacation, draft SUR drawing, a copy of the petition letter, and a PW referral letter to the Department of Technology, San Francisco Municipal Transportation Agency, AT&T, Sprint, San Francisco Fire Department, San Francisco Water Department, Pacific Gas and Electric ("PG&E"), Bureau of Light, Heat and



San Francisco Public Works Making San Francisco a beautiful, livable, vibrant, and sustainable city. Power, Bureau of Engineering, Department of Parking and Traffic, Utility Engineering Bureau, and the Public Utility Commission ("PUC"); and

WHEREAS, The applicant attempted to obtain the consent of all property owners adjacent to the Vacation Area; and

WHEREAS, No utility company or agency objected to vacating the Vacation Area; and

WHEREAS, The vacation is being carried out pursuant to the California Streets and Highways Code sections 8300 *et seq*, and section 787 of the San Francisco Public Works Code; and

WHEREAS the Vacation Area is unnecessary for the City's present or prospective public street purposes; and

WHEREAS, The Vacation Area is excess right-of-way, not needed for purposes of a nonmotorized transit facility; and

WHEREAS, There are no physical public or private functioning utilities in the Vacation Area; and

WHEREAS, The proposed sidewalk changes on Michigan Street are specifically shown on Public Works map Q-20-1030, dated August 24, 2018; and

NOW THEREFORE BE IT ORDERED THAT,

The Director approves all of the following documents either attached hereto or referenced herein:

- Ordinance to vacate the Vacation Area and establishing new sidewalk on Michigan Street, as shown on Department of Public Works drawings SUR 2018-003 and Q-20-1030.
- 2. Vacation Area SUR Map No. 2018-003
- 3. Official Sidewalk Map Q-20-1030

The Director recommends that the Board of Supervisors move forward with the legislation to vacate said Vacation Area and to establish a new official sidewalk along said portion of Michigan Street.

The Director further recommends the Board of Supervisors authorize the Mayor, Clerk of the Board, Director of Property, County Surveyor, and Director of Public Works to take any and all actions which they or the City Attorney may deem necessary or advisable in order to effectuate the purpose and intent of this Ordinance.

Attachments:

2.

1. SUR 2018-003, dated August 24, 2018.

Q-20-1030 dated August 24, 2018



San Francisco Public Works Making San Francisco a beautiful, livable, vibrant, and sustainable city. 8/24/2018

X Bruce R. Storrs

Storrs, Bruce City and County Surveyor

Signed by: Storrs, Bruce

8/24/2018 Å

Nuru, Mohammed Director Signed by: Dawson, Julia



San Francisco Public Works Making San Francisco a beautiful, livable, vibrant, and sustainable city.



SAN FRANCISCO PLANNING DEPARTMENT

Planning Commission Resolution No. 19978

1650 Mission St. Sulte 400 San Francisco, CA 94103-2479

Reception: 415.558.6378

415.558.6409

415.558.6377

Fax:

Planning Information:

HEARING DATE: AUGUST 24, 2017

Case No.: 2014-001272GPA Pier 70 Mixed-Use Project Project Name: Existing Zoning: M-2 (Heavy Industrial) Zoning District P (Public) Zoning District 40-X and 65-X Height and Bulk Districts Block/Lot: 4052/001, 4110/001 and 008A, 4111/004, 4120/002, Proposed Zoning: Pier 70 Mixed-Use Zoning District 65-X and 90-X Height and Bulk Districts Port of San Francisco and Forest City Development California Inc. Project Sponsor: Staff Contact: Richard Sucre - (415) 575-9108 richard.sucre@sfgov.org

RESOLUTION RECOMMENDING THAT THE BOARD OF SUPERVISORS APPROVE AMENDMENTS TO MAP NO. 04 AND MAP NO. 05 OF THE URBAN DESIGN ELEMENT OF GENERAL PLAN AND THE LAND USE INDEX OF THE GENERAL PLAN TO PROVIDE REFERENCE TO THE PIER 70 MIXED-USE PROJECT SPECIAL USE DISTRICT, AND MAKING FINDINGS OF CONSISTENCY WITH THE GENERAL PLAN AND PLANNING CODE SECTION 101.1, AND FINDINGS UNDER THE CALIFORNIA ENVIRONMENTAL QUALITY ACT.

WHEREAS, Section 4.105 of the Charter of the City and County of San Francisco provides to the Planning Commission the opportunity to periodically recommend General Plan Amendments to the Board of Supervisors; and

WHEREAS, pursuant to Planning Code Section 340(C), the Planning Commission ("Commission") initiated a General Plan Amendment for the Pier 70 Mixed-Use Project ("Project"), per Planning Commission Resolution No. 19949 on June 22, 2017.

WHEREAS, these General Plan Amendments would enable the Project. The Project includes new market-rate and affordable residential uses, commercial use, retail-arts-light industrial uses, parking, shoreline improvements, infrastructure development and street improvements, and public open space. Depending on the uses proposed, the Project would include between 1,645 to 3,025 residential units, a maximum of 1,102,250 to 2,262,350 gross square feet (gsf) of commercial-office use, and a maximum of 494,100 to 518,700 gsf of retail-light industrial-arts use. The Project also includes construction of transportation and circulation improvements, new and upgraded utilities and infrastructure, geotechnical and shoreline improvements, between 3,215 to 3,345 off-street parking spaces in proposed buildings and district parking structures, and nine acres of publicly-owned open space.

WHEREAS, the Project would construct new buildings that would range in height from 50 to 90 feet, as is consistent with Proposition F which was passed by the voters of San Francisco in November 2014.

www.sfplanning.org

Case No. 2014-001272GPA

Pier 70 Mixed-Use Project General Plan Amendment

WHEREAS, these General Plan Amendments would amend Map No. 04 "Urban Design Guidelines for Heights of Buildings" and Map No. 5 "Urban Design Guidelines for Bulk of Buildings" in the Urban Design Element to reference the Pier 70 Mixed-Use Project Special Use District, as well as update and amend the Land Use Index of the General Plan accordingly.

WHEREAS, this Resolution approving these General Plan Amendments is a companion to other legislative approvals relating to the Pier 70 Mixed-Use Project, including recommendation of approval of Planning Code Text Amendments and Zoning Map Amendments, approval of the Pier 70 SUD Design for Development and recommendation for approval of the Development Agreement.

WHEREAS, on August 24, 2017, the Planning Commission reviewed and considered the Final EIR for the Pier 70 Mixed Project (FEIR) and found the FEIR to be adequate, accurate and objective, thus reflecting the independent analysis and judgment of the Department and the Commission, and that the summary of comments and responses contained no significant revisions to the Draft EIR, and approved the FEIR for the Project in compliance with CEQA, the CEQA Guidelines and Chapter 31.

WHEREAS, on August 24, 2017, by Motion No. 19976, the Commission certified the Final Environmental Impact Report for the Pier 70 Mixed-Use Project as accurate, complete and in compliance with the California Environmental Quality Act ("CEQA").

WHEREAS, on August 24, 2017, the Commission by Motion No. 19977 approved California Environmental Quality Act (CEQA) Findings, including adoption of a Mitigation Monitoring and Reporting Program (MMRP), under Case No. 2014-001272ENV, for approval of the Project, which findings are incorporated by reference as though fully set forth herein.

WHEREAS, the CEQA Findings included adoption of a Mitigation Monitoring and Reporting Program (MMRP) as Attachment B, which MMRP is hereby incorporated by reference as though fully set forth herein and which requirements are made conditions of this approval.

WHEREAS, on July 20, 2017, the Commission conducted a duly noticed public hearing at a regularly scheduled meeting on General Plan Amendment Application Case No. 2014-001272GPA. At the public hearing on July 20, 2017, the Commission continued the adoption of the General Plan Amendment Application to the public hearing on August 24, 2017.

WHEREAS, a draft ordinance, substantially in the form attached hereto as Exhibit A, approved as to form, would amend Map No. 04 "Urban Design Guidelines for Heights of Buildings" and Map No. 05 "Urban Design Guidelines for Bulk of Buildings" in the Urban Design Element, and the Land Use Index of the General Plan.

NOW THEREFORE BE IT RESOLVED, that the Planning Commission hereby finds that the General Plan Amendments promote the public welfare, convenience and necessity for the following reasons:

- 1. The General Plan Amendments would help implement the Pier 70 Mixed-Use Project development, thereby evolving currently under-utilized industrial land for needed housing, commercial space, and parks and open space.
- 2. The General Plan Amendments would help implement the Pier 70 Mixed-Use Project, which in turn will provide employment opportunities for local residents during construction and post-occupancy, as well as community facilities and parks for new and existing residents.

Case No. 2014-001272GPA Pier 70 Mixed-Use Project General Plan Amendment

- 3. The General Plan Amendments would help implement the Pier 70 Mixed-Use Project by enabling the creation of a mixed-use and sustainable neighborhood, with fully rebuilt infrastructure. The new neighborhood would improve the site's multi-modal connectivity to and integration with the surrounding City fabric, and connect existing neighborhoods to the City's central waterfront.
- 4. The General Plan Amendments would enable the construction of a new vibrant, safe, and connected neighborhood, including new parks and open spaces. The General Plan Amendments would help ensure a vibrant neighborhood with active streets and open spaces, high quality and well-designed buildings, and thoughtful relationships between buildings and the public realm, including the waterfront.
- 5. The General Plan Amendments would enable construction of new housing, including new on-site affordable housing, and new arts, retail and manufacturing uses. These new uses would create a new mixed-use neighborhood that would strengthen and complement nearby neighborhoods.
- 6. The General Plan Amendments would facilitate the preservation and rehabilitation of portions of the Union Iron Works Historic District—an important historic resource listed in the National Register of Historic Places.

AND BE IT FURTHER RESOLVED, that the Planning Commission finds these General Plan Amendments are in general conformity with the General Plan, and the Project and its approvals associated therein, all as more particularly described in Exhibit A to the Development Agreement on file with the Planning Department in Case No. 2014-001272DVA, are each on balance, consistent with the following Objectives and Policies of the General Plan, as it is proposed to be amended as described herein, and as follows:

HOUSING ELEMENT

OBJECTIVE 1

IDENTIFY AND MAKE AVAILABLE FOR DEVELOPMENT ADEQUATE SITES TO MEET THE CITY'S HOUSING NEEDS, ESPECIALLY PERMANENTLY AFFORDABLE HOUSING.

POLICY 1.1

Plan for the full range of housing needs in the City and County of San Francisco, especially affordable housing.

POLICY 1.8

Promote mixed use development, and include housing, particularly permanently affordable housing, in new commercial, institutional or other single use development projects.

POLICY 1.10

Support new housing projects, especially affordable housing, where households can easily rely on public transportation, walking and bicycling for the majority of daily trips.

The Project is a mixed-use development with between 1,645 and 3,025 dwelling units at full project build-out, which provides a wide range of housing options. As detailed in the Development Agreement, the Project exceeds the inclusionary affordable housing requirements

Case No. 2014-001272GPA

Pier 70 Mixed-Use Project General Plan Amendment

of the Planning Code, through a partnership between the developer and the City to reach a 30% affordable level.

OBJECTIVE 11

SUPPORT AND RESPECT THE DIVERSE AND DISTINCT CHARACTER OF SAN FRANCISCO'S NEIGHBORHOODS.

POLICY 11.1

Promote the construction and rehabilitation of well-designed housing that emphasizes beauty, flexibility, and innovative design, and respects existing neighborhood character.

POLICY_11.2

Ensure implementation of accepted design standards in project approvals.

POLICY 11.7

Respect San Francisco's historic fabric, by preserving landmark buildings and ensuring consistency with historic districts.

The Project, as described in the Development Agreement and controlled in the Design for Development (D4D), includes a program of substantial community benefits designed to revitalize a former industrial shipyard and complement the surrounding neighborhood. Through the standards and guidelines in the D4D, the Project would respect the character of existing historic resources, while providing for a distinctly new and unique design. The Project retains three historic resources (Buildings 2, 12 and 21) and preserves the character of the Union Iron Works Historic District by providing for compatible new construction.

OBJECTIVE 12

BALANCE HOUSING GROWTH WITH ADEQUATE INFRASTRUCTURE THAT SERVES THE CITY'S GROWING POPULATION.

POLICY 12.1

Encourage new housing that relies on transit use and environmentally sustainable patterns of movement.

POLICY 12.2

Consider the proximity of quality of life elements, such as open space, child care, and neighborhood services, when developing new housing units.

The Project appropriately balances housing with new and improved infrastructure and related public benefits.

The project site is located adjacent to a transit corridor, and is within proximity to major regional and local public transit. The Project includes incentives for the use of transit, walking and bicycling through its TDM program. In addition, the Project's streetscape design would enhance vehicular, bicycle and pedestrian access and connectivity through the site. The Project will establish a new bus line through the project site, and will provide an open-to-the-public shuttle.

Case No. 2014-001272GPA Pier 70 Mixed-Use Project General Plan Amendment

Therefore, new residential and commercial buildings constructed as part of the Project would rely on transit use and environmentally sustainable patterns of movement.

The Project will provide over nine acres of new open space for a variety of activities, including an Irish Hill playground, a market square, a central commons, a minimum ½ acre active recreation on the rooftop of buildings, and waterfront parks along 1,380 feet of shoreline.

The Project includes substantial contributions related to quality of life elements such as open space, affordable housing, transportation improvements, childcare, schools, arts and cultural facilities and activities, workforce development, youth development, and historic preservation.

COMMERCE AND INDUSTRY ELEMENT

OBJECTIVE 1

MANAGE ECONOMIC GROWTH AND CHANGE TO ENSURE ENHANCEMENT OF THE TOTAL CITY LIVING AND WORKING ENVIRONMENT.

POLICY 1.1

Encourage development which provides substantial net benefits and minimizes undesirable consequences. Discourage development which has substantial undesirable consequences that cannot be nitigated.

The Project is intended to provide a distinct mixed-use development with residential, office, retail, cultural, and open space uses. The Project would leverage the Project site's location on the Central Waterfront and close proximity to major regional and local public transit by building a dense mixed-use development that allows people to work and live close to transit. The Project's buildings would be developed in a manner that reflects the Project's unique location in a former industrial shipyard. The Project would incorporate varying heights, massing and scale, maintaining a strong streetwall along streets, and focused attention around public open spaces. The Project would create a balanced commercial center with a continuum of floorplate sizes for a range of users, substantial new on-site open space, and sufficient density to support and activate the new active ground floor uses and open space in the Project.

The Project would help meet the job creation goals established in the City's Economic Development Strategy by generating new employment opportunities and stimulating job creation across all sectors. The Project would also construct high-quality housing with sufficient density to contribute to 24-hour activity on the Project site, while offering a mix of unit types, sizes, and levels of affordability to accommodate a range of potential residents. The Project would facilitate a vibrant, interactive ground plane for Project and neighborhood residents, commercial users, and the public, with public spaces that could accommodate a variety of events and programs, and adjacent ground floor building spaces that include elements such as transparent building frontages and large, direct access points to maximize circulation between, and cross-activation of, interior and exterior spaces.

OBJECTIVE 2

MAINTAIN AND ENHANCE A SOUND AND DIVERSE ECONOMIC BASE AND FISCAL STRUCTURE FOR THE CITY.

POLICY 2.1

Seek to retain existing commercial and industrial activity and to attract new such activity to the city.

See above (Commerce and Industry Element Objective 1 and Policy 1.1) which explain the Project's contribution to the City's overall economic vitality.

OBJECTIVE 3

PROVIDE EXPANDED EMPLOYMENT OPPORTUNITIES FOR CITY RESIDENTS, PARTICULARLY THE UNEMPLOYED AND ECONOMICALLY DISADVANTAGED.

POLICY 3.2

Promote measures designed to increase the number of San Francisco jobs held by San Francisco residents.

The Project would help meet the job creation goals established in the City's Economic Development Strategy by generating new employment opportunities and stimulating job creation across all sectors. The Project will provide expanded employment opportunities for City residents at all employment levels, both during and after construction. The Development Agreement, as part of the extensive community benefit programs, includes focused workforce first source hiring – both construction and end-user – as well as a local business enterprise component.

TRANSPORTATION ELEMENT

OBJECTIVE 2

USE THE TRANSPORTATION SYSTEM AS A MEANS FOR GUIDING DEVELOPMENT AND IMPROVING THE ENVIRONMENT.

POLICY 2.1

Use rapid transit and other transportation improvements in the city and region as the catalyst for desirable development, and coordinate new facilities with public and private development.

POLICY 2.5

Provide incentives for the use of transit, carpools, vanpools, walking and bicycling and reduce the need for new or expanded automobile and automobile parking facilities.

The Project is located within a former industrial shipyard, and will provide new local, regional, and statewide transportation services. The Project is located in close proximity to the Caltrain Station on 22nd Street, and the Muni T-Line along 3rd Street. The Project includes a detailed TDM program, including various performance measures, physical improvements and monitoring and enforcement measures designed to create incentives for transit and other alternative to the single occupancy vehicle for both residential and commercial buildings. In addition, the Project's design, including its streetscape elements, is intended to promote and enhance walking and bicycling.

OBJECTIVE 23

Case No. 2014-001272GPA

Pier 70 Mixed-Use Project General Plan Amendment

IMPROVE THE CITY'S PEDESTRIAN CIRCULATION SYSTEM TO PROVIDE FOR EFFICIENT, PLEASANT, AND SAFE MOVEMENT.

POLICY 23.1

Provide sufficient pedestrian movement space with a minimum of pedestrian congestion in accordance with a pedestrian street classification system.

POLICY 23.2

Widen sidewalks where intensive commercial, recreational, or institutional activity is present, sidewalks are congested, where sidewalks are less than adequately wide to provide appropriate pedestrian amenities, or where residential densities are high.

POLICY 23.6

Ensure convenient and safe pedestrian crossings by minimizing the distance pedestrians must walk to cross a street.

The Project will re-establish a street network on the project site, and will provide pedestrian improvements and streetscape enhancement measures as described in the D4D and reflected in the mitigation measures and Transportation Plan in the Development Agreement. The Project would establish 21st Street (between the existing 20th and 22nd Streets) and Maryland Street, which would function as a main north-south thoroughfare through the project site. Each of the new streets would have sidewalks and streetscape improvements as is consistent with the Better Streets Plan.

URBAN DESIGN ELEMENT

OBJECTIVE 1

EMPHASIS OF THE CHARACTERISTIC PATTERN WHICH GIVES TO THE CITY AND ITS . NEIGHBORHOODS AN IMAGE, A SENSE OF PURPOSE, AND A MEANS OF ORIENTATION.

POLICY 1.1

Recognize and protect major views in the city, with particular attention to those of open space and water.

As explained in the D4D, the Project uses a mix of scales and interior and exterior spaces, with this basic massing further articulated through carving and shaping the buildings to create views and variety on the project site, as well as pedestrian-friendly, engaging spaces on the ground. The Project maintains and opens view corridors to the waterfront.

POLICY 1.2

Recognize, protect and reinforce the existing street pattern, especially as it is related to topography.

POLICY 1.3

Recognize that buildings, when seen together, produce a total effect that characterizes the city and its districts.

Case No. 2014-001272GPA

Pier 70 Mixed-Use Project General Plan Amendment

The Project would re-establish the City's street pattern on the project site, and would construct new buildings, which would range in height from 50 and 90 feet. These new buildings would be viewed in conjunction with the three existing historic resources (Buildings 2, 12 and 21) on the project site, and the larger Union Iron Works Historic District. The Project would include new construction, which is sensitive to the existing historic context, and would be compatible, yet differentiated, from the historic district's character-defining features. The Project is envisioned as an extension of the Central Waterfront and Dogpatch neighborhoods.

OBJECTIVE 2

CONSERVATION OF RESOURCES WHICH PROVIDE A SENSE OF NATURE, CONTINUITY WITH THE PAST, AND FREEDOM FROM OVERCROWDING.

POLICY 2.4

Preserve notable landmarks and areas of historic, architectural or aesthetic value, and promote the preservation of other buildings and features that provide continuity with past development.

POLICY 2.5

Use care in remodeling of older buildings, in order to enhance rather than weaken the original character of such buildings.

The Project would revitalize a portion of a former industrial shipyard, and would preserve and rehabilitate important historic resources, including Buildings 2, 12 and 21, which contribute to the Union Iron Works Historic District, which is listed in the National Register of Historic Places. New construction would be designed to be compatible, yet differentiated, with the existing historic context.

RECREATION AND OPEN SPACE ELEMENT

OBJECTIVE 1

ENSURE A WELL-MAINTAINED, HIGHLY UTILIZED, AND INTEGRATED OPEN SPACE SYSTEM.

POLICY 1.1

Encourage the dynamic and flexible use of existing open spaces and promote a variety of recreation and open space uses, where appropriate.

POLICY 1.7

Support public art as an essential component of open space design.

The Project would build a network of waterfront parks, playgrounds and recreational facilities on the 28-Acre Site that, with development of the Illinois Street Parcels, will more than triple the amount of parks in the neighborhood. The Project will provide over nine acres of new open space for a variety of activities, including an Irish Hill playground, a market square, a central commons, a minimum ½ acre active recreation on the rooftop of buildings, and waterfront parks along 1,380 feet of shoreline. In addition, the Project would provide new private open space for each of the new dwelling units.

Case No. 2014-001272GPA Pier 70 Mixed-Use Project General Plan Amendment

POLICY 1.12

Preserve historic and culturally significant landscapes, sites, structures, buildings and objects.

See Discussion in Urban Element Objective 2, Policy 2.4 and 2.5.

OBTECTIVE 3

IMPROVE ACCESS AND CONNECTIVITY TO OPEN SPACE.

POLICY 3.1

Creatively develop existing publicly-owned right-of-ways and streets into open space.

The Project provides nine acres of new public open space and opens up new connections to the shoreline in the Central Waterfront neighborhood. The Project would encourage non-automobile transportation to and from open spaces, and would ensure physical accessibility these open spaces to the extent feasible.

CENTRAL WATERFRONT AREA PLAN

Objectives and Policies

Land Use

OBJECTIVE 1.1

ENCOURAGE THE TRANSITION OF PORTIONS OF THE CENTRAL WATERFRONT TO A MORE MIXED-USE CHARACTER, WHILE PROTECTING THE NEIGHBORHOOD'S CORE OF PDR USES AS WELL AS THE HISTORIC DOGPATCH NEIGHBORHOOD.

POLICY 1.1.2

Revise land use controls in formerly industrial areas outside the core Central Waterfront industrial area, to create new mixed use areas, allowing mixed-income housing as a principal use, as well as limited amounts of retail, office, and research and development, while protecting against the wholesale displacement of PDR uses.

POLICY 1.1.7

Ensure that future development of the Port's Pier 70 Mixed Use Opportunity Site supports the Port's revenue-raising goals while remaining complementary to the maritime and industrial nature of the area.

POLICY 1.1.10

While continuing to protect traditional PDR functions that need large, inexpensive spaces to operate, also recognize that the nature of PDR businesses is evolving gradually so that their production and distribution activities are becoming more integrated physically with their research, design and administrative functions.

OBJECTIVE 1.2

Case No. 2014-001272GPA Pier 70 Mixed-Use Project General Plan Amendment

IN AREAS OF THE CENTRAL WATERFRONT WHERE HOUSING AND MIXED-USE IS ENCOURAGED, MAXIMIZE DEVELOPMENT POTENTIAL IN KEEPING WITH NEIGHBORHOOD CHARACTER.

POLICY 1.2.1

Ensure that infill housing development is compatible with its surroundings.

POLICY 1.2.2

For new construction, and as part of major expansion of existing buildings in neighborhood commercial districts, require housing development over commercial. In other mixed-use districts encourage housing over commercial or PDR where appropriate.

POLICY 1.2.3

In general, where residential development is permitted, control residential density through building height and bulk guidelines and bedroom mix requirements.

POLICY 1.2.4

Identify portions of Central Waterfront where it would be appropriate to increase maximum heights for residential development.

OBJECTIVE 1.4

SUPPORT A ROLE FOR "KNOWLEDGE SECTOR" BUSINESSES IN APPROPRIATE PORTIONS OF THE CENTRAL WATERFRONT.

POLICY 1.4.1

Continue to permit manufacturing uses that support the Knowledge Sector in the Mixed Use and PDR districts of the Central Waterfront.

POLICY 1.4.3

Allow other Knowledge Sector office uses in portions of the Central Waterfront where it is appropriate.

OBJECTIVE 1.7

RETAIN THE CENTRAL WATERFRONT'S ROLE AS AN IMPORTANT LOCATION FOR PRODUCTION, DISTRIBUTION, AND REPAIR (PDR) ACTIVITIES

POLICY 1.7.3

Require development of flexible buildings with generous floor-to-ceiling heights, large floor plates, and other features that will allow the structure to support various businesses.

Housing.

OBJECTIVE 2.1

ENSURE THAT A SIGNIFICANT PERCENTAGE OF NEW HOUSING CREATED IN THE CENTRAL WATERFRONT IS AFFORDABLE TO PEOPLE WITH A WIDE RANGE OF INCOMES.

Case No. 2014-001272GPA Pier 70 Mixed-Use Project General Plan Amendment

POLICY 2.1.1

Require developers in some formally industrial areas to contribute towards the City's very low, low, moderate and middle income needs as identified in the Housing Element of the General Plan.

OBJECTIVE 2.3

REQUIRE THAT A SIGNIFICANT NUMBER OF UNITS IN NEW DEVELOPMENTS HAVE TWO OR MORE BEDROOMS EXCEPT SENIOR HOUSING AND SRO DEVELOPMENTS UNLESS ALL BELOW MARKET RATE UNITS ARE TWO OR MORE BEDROOM UNITS.

POLICY 2.3.1

Target the provision of affordable units for families.

POLICY 2.3.2

Prioritize the development of affordable family housing, both rental and ownership, particularly along transit corridors and adjacent to community amenities.

POLICY 2.3.3

Require that a significant number of units in new developments have two or more bedrooms, except Senior Housing and SRO developments.

POLICY 2.3.4

Encourage the creation of family supportive services, such as child care facilities, parks and recreation, or other facilities, in affordable housing or mixed-use developments.

Built Form

OBJECTIVE 3.1

PROMOTE AN URBAN FORM THAT REINFORCES THE CENTRAL WATERFRONT'S DISTINCTIVE PLACE IN THE CITY'S LARGER FORM AND STRENGTHENS ITS PHYSICAL FABRIC AND CHARACTER.

POLICY 3.1.1

Adopt heights that are appropriate for the Central Waterfront's location in the city, the prevailing street and block pattern, and the anticipated land uses, while producing buildings compatible with the neighborhood's character.

POLICY 3.1.2

Development should step down in height as it approaches the Bay to reinforce the city's natural topography and to encourage and active and public waterfront.

POLICY 3.1.6

New buildings should epitomize the best in contemporary architecture, but should do so with full awareness of, and respect for, the height, mass, articulation and materials of the best of the older buildings that surrounds them.

POLICY 3.1.9

Case No. 2014-001272GPA

Pier 70 Mixed-Use Project General Plan Amendment

Preserve notable landmarks and areas of historic, architectural or aesthetic value, and promote the preservation of other buildings and features that provide continuity with past development.

OBJECTIVE 3.2

PROMOTE AN URBAN FORM AND ARCHITECTURAL CHARACTER THAT SUPPORTS WALKING AND SUSTAINS A DIVERSE, ACTIVE AND SAFE PUBLIC REALM.

POLICY 3.2.1

Require high quality design of street-facing building exteriors.

POLICY 3.2.2

Make ground floor retail and PDR uses as tall, roomy and permeable as possible.

POLICY 3.2.5

Building form should celebrate corner locations.

OBJECTIVE 3.3

PROMOTE THE ENVIRONMENTAL SUSTAINABILITY, ECOLOGICAL FUNCTIONING AND THE OVERALL QUALITY OF THE NATURAL ENVIRONMENT IN THE PLAN AREA

POLICY 3.3.1

Require new development to adhere to a new performance-based ecological evaluation tool to improve the amount and quality of green landscaping.

POLICY 3.3.3

Enhance the connection between building form and ecological sustainability by promoting use of renewable energy, energy-efficient building envelopes, passive heating and cooling, and sustainable materials.

Transportation

OBJECTIVE 4.1

IMPROVE PUBLIC TRANSIT TO BETTER SERVE EXISTING AND NEW DEVELOPMENT IN CENTRAL WATERFRONT

POLICY 4.1.4

Reduce existing curb cuts where possible and restrict new curb cuts to prevent vehicular conflicts with transit on important transit and neighborhood commercial streets.

POLICY 4.1.6

Improve public transit in the Central Waterfront including cross-town routes and connections the 22nd Street Caltrain Station and Third Street Light Rail.

Case No. 2014-001272GPA Pier 70 Mixed-Use Project General Plan Amendment

OBJECTIVE 4.3

ESTABLISH PARKING POLICIES THAT IMPROVE THE QUALITY OF NEIGHBORHOODS AND REDUCE CONGESTION AND PRIVATE VEHICLE TRIPS BY ENCOURAGING TRAVEL BY NON-AUTO MODES

POLICY 4.3.1

For new residential development, provide flexibility by eliminating minimum off-street parking requirements and establishing reasonable parking caps.

POLICY 4.3.2

For new non-residential development, provide flexibility by eliminating minimum off-street parking requirements and establishing caps generally equal to the previous minimum requirements. For office uses limit parking relative to transit accessibility.

OBJECTIVE 4.4

SUPPORT THE CIRCULATION NEEDS OF EXISTING AND NEW PDR AND MARITIME USES IN THE CENTRAL WATERFRONT

POLICY 4.4.3

In areas with a significant number of PDR establishments and particularly along Illinois Street, design streets to serve the needs and access requirements of trucks while maintaining a safe pedestrian and bicycle environment.

OBJECTIVE 4.5

CONSIDER THE STREET NETWORK IN CENTRAL WATERFRONT AS A CITY RESOURCE ESSENTIAL TO MULTI-MODAL MOVEMENT AND PUBLIC OPEN SPACE

POLICY 4.5.2

As part of a development project's open space requirement, require publicly-accessible alleys that break up the scale of large developments and allow additional access to buildings in the project.

POLICY 4.5.4

Extend and rebuild the street grid, especially in the direction of the Bay.

OBJECTIVE 4.7

IMPROVE AND EXPAND INFRASTRUCTURE FOR BICYCLING AS AN IMPORTANT MODE OF TRANSPORTATION

Case No. 2014-001272GPA Pier 70 Mixed-Use Project General Plan Amendment

POLICY 4.7.1

Provide a continuous network of safe, convenient and attractive bicycle facilities connecting Central Waterfront to the citywide bicycle network and conforming to the San Francisco Bicycle Plan.

POLICY 4.7.2

Provide secure, accessible and abundant bicycle parking, particularly at transit stations, within shopping areas and at concentrations of employment.

POLICY 4.7.3

Support the establishment of the Blue-Greenway by including safe, quality pedestrian and bicycle connections from Central Waterfront.

Streets & Open Space ·

OBJECTIVE 5.1

PROVIDE PUBLIC PARKS AND OPEN SPACES THAT MEET THE NEEDS OF RESIDENTS, WORKERS AND VISITORS

POLICY 5.1.1

Identify opportunities to create new public open spaces and provide at least one new public open space serving the Central Waterfront.

POLICY 5.1.2

Require new residential and commercial development to provide, or contribute to the creation of public open space.

OBJECTIVE 5.4

THE OPEN SPACE SYSTEM SHOULD BOTH BEAUTIFY THE NEIGHBORHOOD AND STRENGTHEN THE ENVIRONMENT

POLICY 5.4.1

Increase the environmental sustainability of Central Waterfronts system of public and private open spaces by improving the ecological functioning of all open space.

POLICY 5.4.3

Encourage public art in existing and proposed open spaces.

Historic Preservation

OBJECTIVE 8.2

PROTECT, PRESERVE, AND REUSE HISTORIC RESOURCES WITHIN THE CENTRAL WATERFRONT AREA PLAN

Case No. 2014-001272GPA Pier 70 Mixed-Use Project General Plan Amendment

POLICY 8.2.2

Apply the Secretary of the Interior's Standards for the Treatment of Historic Properties in conjunction with the Central Waterfront area plan and objectives for all projects involving historic or cultural resources.

OBJECTIVE 8.3

ENSURE THAT HISTORIC PRESERVATION CONCERNS CONTINUE TO BE AN INTEGRAL PART OF THE ONGOING PLANNING PROCESSES FOR THE CENTRAL WATERFRONT AREA PLAN

POLICY 8.3.1

Pursue and encourage opportunities, consistent with the objectives of historic preservation, to increase the supply of affordable housing within the Central Waterfront plan area.

The Central Waterfront Area Plan anticipated a new mixed-use development at Pier 70. The Project is consistent with the objectives and policies of the Central Waterfront Plan, since the Project adaptively reuses a portion of a former industrial shipyard and provides a new mixed-use development with substantial community benefits, including nine-acres of public open space, new streets and streetscape improvements, on-site affordable housing, rehabilitation of three historic buildings, and new arts, retail and light manufacturing uses. New construction will be appropriately designed to fit within the context of the Union Iron Works Historic District. In addition, the Project includes substantial transit and infrastructure improvements, including new on-site TDM program, facilities for a new public line through the project site, and a new open-to-the public shuttle service.

AND BE IT FURTHER RESOLVED, that the Planning Commission finds these General Plan Amendments are in general conformity with the Planning Code Section 101.1, and the Project and its approvals associated therein, all as more particularly described in Exhibit B to the Development Agreement on file with the Planning Department in Case No. 2014-001272DVA, are each on balance, consistent with the following Objectives and Policies of the General Plan, as it is proposed to be amended as described herein, and as follows:

1) That existing neighbor-serving retail uses will be preserved and enhanced, and future opportunities for resident employment in and ownership of such businesses enhanced;

No neighborhood-serving retail uses are present on the Project site. Once constructed, the Project will contain major new retail, arts and light industrial uses that will provide opportunities for employment and ownership of retail businesses in the community. These new uses will serve nearby residents and the surrounding community. In addition, building tenants will patronize existing retail uses in the community (along 3rd Street and in nearby Dogpatch), thus enhancing the local retail economy. The Development Agreement includes commitments related to local hiring.

 That existing housing and neighborhood character be conserved and protected in order to preserve the cultural and economic diversity of our neighborhoods;

Case No. 2014-001272GPA Pier 70 Mixed-Use Project General Plan Amendment

No existing housing will be removed for the construction of the Project, which will provide at full buildout between 1,645 and 3,025 new residential units. The Project is designed to revitalize a former industrial site and provide a varied land use program that is consistent with the surrounding Central Waterfront and Dogpatch neighborhoods, and the historic context of the Union Iron Works Historic District, which is listed in the National Register of Historic Places. The Project provides a new neighborhood complete with residential, office, retail, arts, and light manufacturing uses, along with new transit and street infrastructure, and public open space. The Project design is consistent with the historic context, and provides a desirable, pedestrian-friendly experience with interactive and engaged ground floors. Thus, the Project would preserve and contribute to housing within the surrounding neighborhood and the larger City, and would otherwise preserve and be consistent with the neighborhood's industrial context.

3) That the City's supply of affordable housing be preserved and enhanced;

The construction of the Project will not remove any residential uses, since none exist on the project site. The Project will enhance the City's supply of affordable housing through its affordable housing commitments in the Development Agreement, which will result in total of 30% on-site affordable housing units.

4) That commuter traffic not impede Muni transit service or overburden our streets or neighborhood parking;

The Project would not impede transit service or overburden streets and neighborhood parking. The Project includes a robust transportation program with an on-site Transportation Demand Management (TDM) program, facilities to support a new bus line through the project site, an open-to-the-public shuttle service, and funding for new neighborhood-supporting transportation infrastructure.

The Project is also well served by public transit. The Project is located within close proximity to the MUNI T-Line Station along 3rd Street and the bus routes, which pick-up/drop-off at 20th and 3rd, and 23rd and 3rd Streets. In addition, the Project is located within walking distance to the 22nd Street Caltrain Station. Future residents would be afforded close proximity to bus or rail transit.

Lastly, the Project contains new space for vehicle parking to serve new parking demand. This will ensure that sufficient parking capacity is available so that the Project would not overburden neighborhood parking, while still implementing a rigorous TDM Plan to be consistent with the City's "transit first" policy for promoting transit over personal vehicle trips.

5) That a diverse economic base be maintained by protecting our industrial and service sectors from displacement due to commercial office development, and that future opportunities for resident employment and ownership in these sectors be enhanced;

Although the Project would displace portions of an industrial use historically associated with the Bethlehem Steel and/or Union Iron Works, the Project provides a strong and diverse economic base by the varied land use program, which includes new commercial office, retail, arts, and light industrial uses. The Project balances between residential, non-residential and PDR (Production, Distribution and Repair) uses. Across the larger site at Pier 70 (outside of the project site), the Port of San Francisco has maintained the industrial shipyard operations (currently under lease by BAE). On the 28-Acre site, the Project includes light manufacturing and arts uses, in order to diversify the mix of goods and services within the

Case No. 2014-001272GPA Pier 70 Mixed-Use Project General Plan Amendment

project site. The Project also includes a large workforce development program and protections for existing tenants/artists within the Noonan Building. All of these new uses will provide future opportunities for service-sector employment.

6) That the City achieve the greatest possible preparedness to protect against injury and loss of life in an earthquake;

The Project will comply with all current structural and seismic requirements under the San Francisco Building Code and the Port of San Francisco.

7) That landmarks and historic buildings be preserved;

The Project would preserve and rehabilitate a portion of the Union Iron Works Historic District and three of its contributing resources: Buildings 2, 12 and 21. In addition, the Project includes standards and guidelines for new construction adjacent to and within the Union Iron Works Historic District, which is listed in the National Register of Historic Places. These standards and guidelines ensure compatibility of new construction with the character-defining features of the Union Iron Works Historic District, as guided by the Secretary of the Interior's Standards for the Treatment of Historic Properties. In addition, the Project preserves and provides access to an important cultural relic, Irish Hill, which has been identified as an important resource to the surrounding community.

8) That our parks and open space and their access to sunlight and vistas be protected from development.

The Project will improve access to the shoreline within the Central Waterfront neighborhood, and will provide 9-acres of new public open space. The Project will not affect any of the City's existing parks or open space or their access to sunlight and vistas. A shadow study was completed and concluded that the Project will not cast shadows on any property under the jurisdiction of, or designated for acquisition by, the Recreation and Park Commission.

AND BE IT FURTHER RESOLVED, that pursuant to Planning Code Section 340, the Commission recommends to the Board of Supervisors APPROVAL of the aforementioned General Plan Amendments. This approval is contingent on, and will be of no further force and effect until the date that the San Francisco Board of Supervisor has approved by resolution approving the Zoning Map Amendment, Planning Code Text Amendment, and Development Agreement.

I herely certify that the Planning Commission ADOPTED the foregoing Resolution on August 24, 2017.

Jonny P. Ionin Commission Secretary

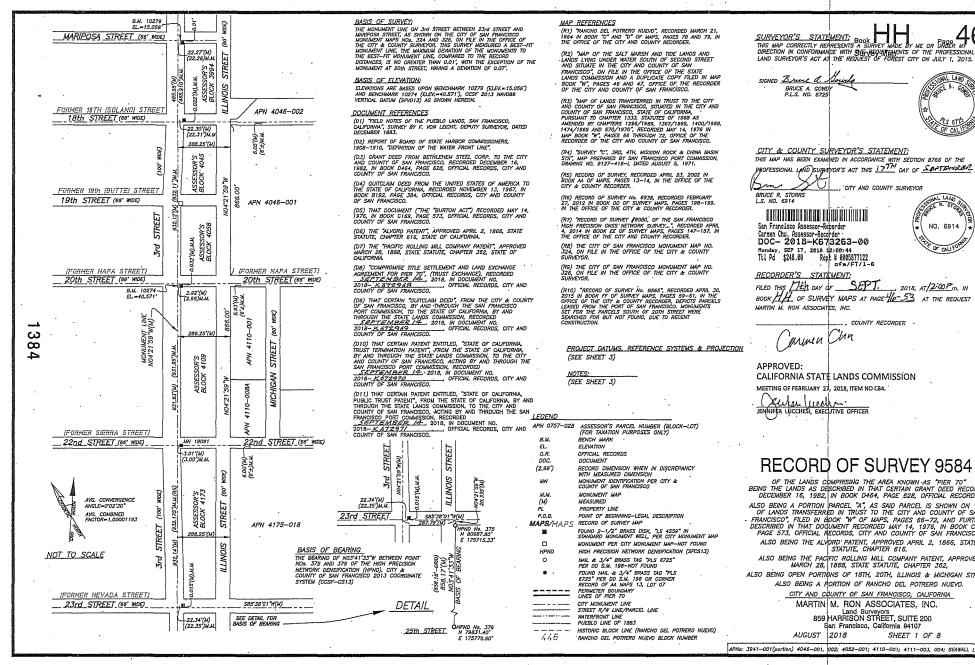
AYES: Hillis, Johnson, Koppel, Melgar, Moore and Richards

NAYES: None

ABSENT: Fong

ADOPTED: August 24, 2017

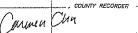
SAN FRANCISCO PLANNING DEPARTMENT



CITY & COUNTY SURVEYOR'S STATEMENT; тнія мар ная веён ехамічер ін ассогоансе мітн бестіон 8766 ог тне ррогебзіонаl цаю биласта аст тнія 17⁷⁷¹ рау ог **Делтенация** 2018. CITY AND COUNTY SURVEYOR SSONAL LAND NO. 6914 San Francisco Assessor-Recorder Carmen Chu, Assessor-Recorder DOC- 2018-K673263-00 THE OF CALLE Monday, SEP 17, 2018 12:00:44 TLI Pd \$248.00 Rept # 0005877122 ofa/FT/1-6 RECORDER'S STATEMENT:

-6

FILED THIS MEL DAY OF SEPT. , 2018, AT / 2:00 Pm. IN BOOK HH OF SURVEY MAPS AT PAGE 410-53 AT THE REQUEST MARTIN M. RON ASSOCIATES, INC.



CALIFORNIA STATE LANDS COMMISSION MEETING OF FEBRUARY 27, 2018, ITEM NO C84.

JENNIFER LUCCHESI, EXECUTIVE OFFICER

RECORD OF SURVEY 9584 OF THE LANDS COMPRISING THE AREA KNOWN AS "PIER 70" BEING THE LANDS AS DESCRIBED IN THAT CERTAIN GRANT DEED RECORDED DECEMBER 16, 1982, IN BOOK D464, PAGE 628, OFFICIAL RECORDS. ALSO BEING A PORTION PARCEL "A", AS SAID PARCEL IS SHOWN ON "MAP OF LANDS TRANSFERRED IN TRUST TO THE CITY AND COUNTY OF SAN FRANCISCO", FILED IN BOOK "W" OF MAPS, PAGES 66-72, AND FURTHER DESCRIBED IN THAT DOCUMENT RECORDED MAY 14, 1976, IN BOOK C169,

PAGE 573, OFFICIAL RECORDS, CITY AND COUNTY OF SAN FRANCISCO, ALSO BEING THE ALVORD PATENT, APPROVED APRIL 2, 1866, STATE STATUTE, CHAPTER 616.

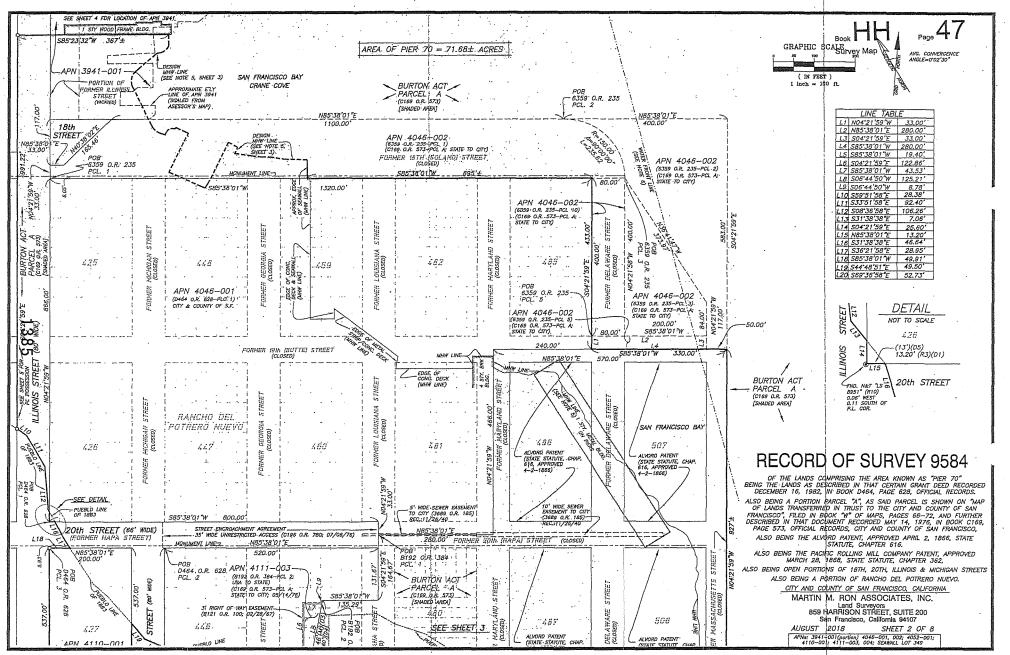
ALSO BEING THE PACIFIC ROLLING MILL COMPANY PATENT, APPROVED MARCH 28, 1868, STATE STATUTE, CHAPTER 362, ALSO BÈING OPEN PORTIÒNS OF 18TH, 20TH, ILLINOIS & MICHIGAN STREETS

ALSO BEING A PORTION OF RANCHO DEL POTRERO NUEVO. CITY AND COUNTY OF SAN FRANCISCO, CALIFORNIA

> MARTIN M. RON ASSOCIATES, INC. Land Surveyors 859 HARRISON STREET, SUITE 200 San Francisco, California 94107

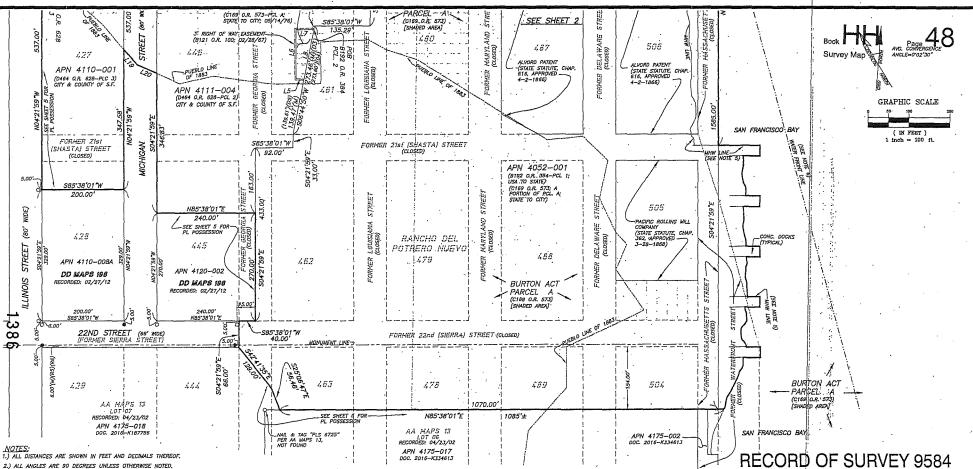
2018 SHEET 1 OF 8

APNs: 3941-001(portion) 4046-001, 202; 4052-001; 4110-001; 4111-003, 004; SEAWALL LOT 349



.

f.



3.) DISTANCES SHOWN HEREON ARE GROUND DISTANCES. TO CONVERT TO GRID DISTANCES (SFCS13), MULTIPLE GROUND DISTANCES BY

4.) THIS RECORD OF SURVEY IS BEING FILED IN ACCORDANCE WITH THE PROFESSIONAL LAND SURVEYOR'S ACT, SECTION 8762(b)1, 4 & 5.

5.) THE MEAN HIGH WATER (MINY) LINE SHOWN HEREON WAS DETERMINED TO BE AT AN ELEVATION OF 5.8 FEET (MAVDBB DATUN) AS INDICATED IN A TIDAL DATUN STUDY PROVIDED BY SAN FRANCISCO BAY CONSERVATION AND DEVELOPMENT COMMISSION (BCDC), ENTITLED, "SAN FRANCISCO BAY TIDAL DATUN SAND ETHEME TIDES STUDY', DATED FERILIARY 2016, PREPARED BY AECOM. THE MINY ELEVATION UNE SHOWN HEREON WAS OBTINIED BY INTERPOLATION OF I FOOT CONTUNES BASED ON SURVEYS PROVIDED BY THE PORT OF SAN FRANCISCO AND AN AERAL TOPOGRAPHIC SURVEY PREPARED BY BIKE FORNIERS. THE STANDARD VERTICAL ACCURACY OF CONTOURS FRANCED AND AN AERAL OPODUPRIC SUMULATION FROM A CONTOURS STATUS AND A CONTOUR A CONTOUR A CONTOUR A CONTOUR A CONTOUR A CONTOUR STATUS IS ONE PAIL. THE CONTOUR INTERNAL, THUS, CONTOURS STATUS HER ACCURATE TO 20,5 FEET VERTICALLY. A PORTION OF THE AREA KNOWN AS "CRANE COVE PARK". MHW", REPRESENTS THE FUTURE LOCATION OF THE 5.8 FOOT CONTOUR, FOLLOWING THE GRADING OF THE AREA KNOWN AS "CRANE COVE PARK".

6. THE LOCATION OF THE "WATER FRONT LINE", PER BOARD OF STATE HARBOR COMMISSIONERS, AS SHOWN HEREON, WAS DETERMINED WITH A FIELD SURVEY IN COMJUNCTION WITH THE DATA SHOWN ON THAT MAP ENTITLED, "SURVEY "C", JRD, 4TH, MISSION ROCK & CHIMA BASIN STS." MAP, PREPARED BY THE SAN FRANCISCO FOR COMMISSION, BATED JUDGITS 5, 1971.

7. THE LINE OF THE PUEBLO LANDS OF SAN FRANCISCO (PUEBLO LINE OF 1883) WAS PLOTTED FROM THE ORIGINAL FIELD NOTES OF THE PUEBLO LANDS SURVEY, BY F. VON LEICHT, DEPUTY SURVEYOR, DATED DECEMBER 1883.

8. STREETS SHOWN AS CLOSED HEREON ARE PER CITY DEDICATION MAP 325, CLOSED PER THE FOLLOWING: BOARD ORDER 1759, 2/27/1884, RESOLUTION 10788 THRU 10793, 3/30/1914, RESOLUTION 15353, 12/16/1918, RESOLUTION 335, 7/11/1932 AND RESOLUTION 1376, 10/15/1940.

9. THE BOARD OF TOELNOS COMMISSIONERS (BTLC) LOTS AND BLOCKS PER STATE STATUE, CHAPTER 543, APPROVED MARCH 30, 1868, COMPRISE THOSE PORTIONS OF THE BANCHIO DEL POTRETO NUEVO BLOCKS BAY-SIDE OF THE PUEBLO LINE OF 1883, WITH THE EXCEPTION OF THOSE PORTIONS LINNG WITHIN THE ALVORD AND ALVORD AND LINNG WITHIN THE ALVORD AND ALVORD AND ALVORD STATUS IS COMPARED TO THE TAMP OF SALT MARSH AND TIDE LANDS AND LINNG WITHIN THE ALVORD AND ALVORD STRUET AND STULIE IN THE CITY AND COUNTY OF SAN FRANCISCO.

10. THE BEARINGS OF THE LEGAL DESCRIPTIONS REFERENCED HEREON HAVE BEEN ROTATED TO MATCH THE BASIS OF BEARINGS AS DEFINED ON THIS MAP. 11. THE PURPOSE OF THIS SURVEY IS TO DELIMENTE THE PUBLIC TRUST PROPERTY AND TRUST TERMINATION PROPERTY, AS DESCRIBED IN THOSE PATENTS RECORDED SEPTEMBER 14, 2018, IN DOC. NO. 2018-K672971 AND DOC. NO. 2018-K672970, RESPECTIVELY, OFFICIAL RECORDS, CITY AND COUNTY OF SAN FRANCISCO.

PROJECT DATUMS. REFERENCE SYSTEMS & PROJECTION GEOMETRIC DATUM: NORTH AMERICAN DATUM OF 1983: NAD83 (2011) 2010.00 EPOCH

REFERENCE NETWORK: "CCSF-2013 HPN" (HIGH PRECISION NETWORK PER RECORD OF SURVEY (8080)

PROJECTION: THE PLANE COORDINATES ARE BASED ON A LOCAL GRID PROJECTION: THE PLANE COUNTINATES ARE BUSED ON A LODAL GRAD CORDINATE STSTEM KNOWN AS THE CIT'E COUNTY OF SAN FRANCISCO 2013 COORDINATE STSTEM (CCSF-CSI3). SEE RECORD OF SURVEY ABOB RECORDED IN BOOK EC OF SURVEY MAPS, PAGE 147-157, SF.C.R. AND THE CCSF DPH WEB SITE FOR PROJECTION PARAMETERS.

HORIZONTAL CONTROL: THE HORIZONTAL DATUM WAS RECOVERED BASED ON HPND POINTS 375 AND 376 SHOWN HEREON.

VERTICAL DATUM: "CCSF 2013 NAVD88 VERTICAL DATUM" (CCSF-VD13)

REFERENCE NETWORK: COSE 2013 HIGH PRECISION LEVELING NETWORK VERTICAL CONTROL: THE VERTICAL DATUM WAS RECOVERED BASED ON BENCHMARKS 10279 AND 10274, SHOWN HEREON AND DESCRIBED ON THE COSF OPW WEB SITE

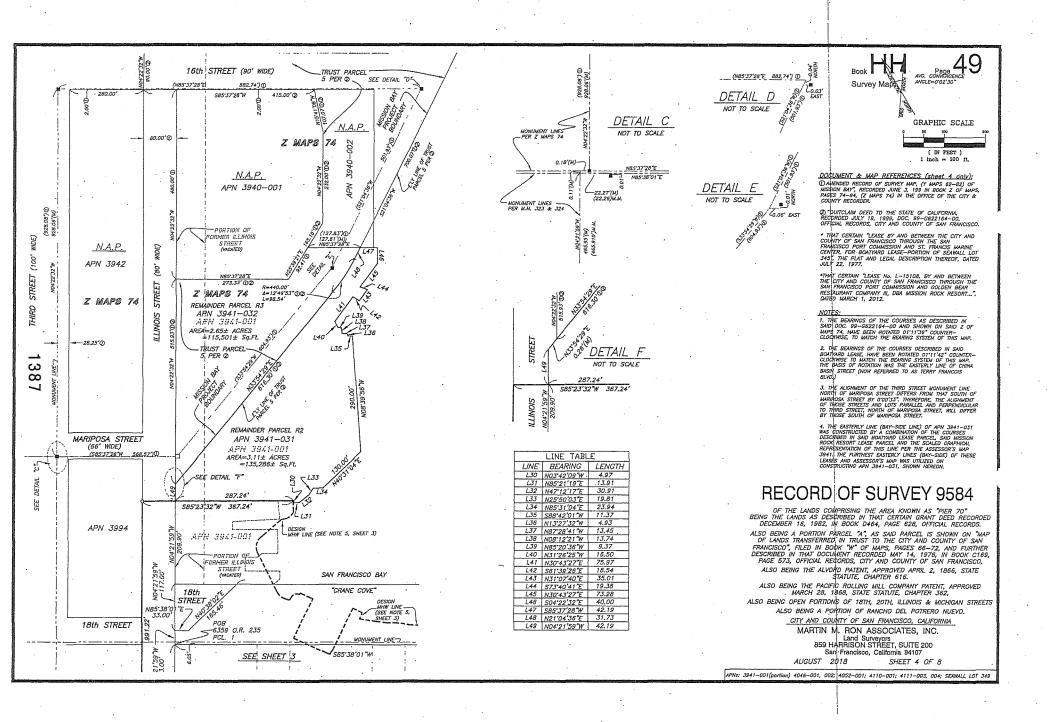
RECORD OF SURVEY 9584

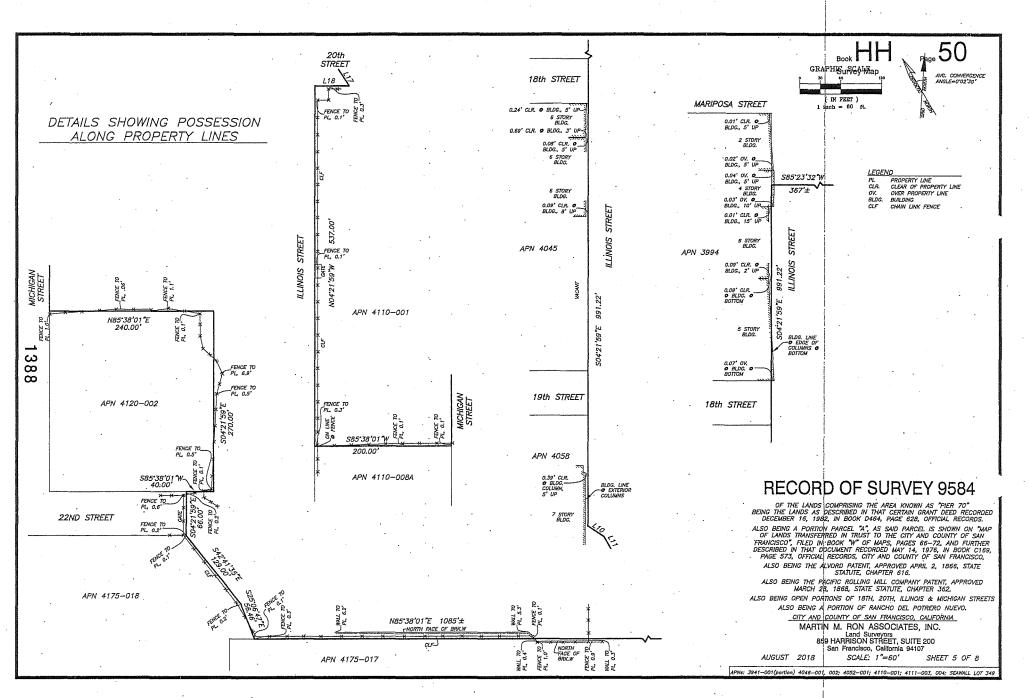
ALSO BEING A PORTION PARCEL "A" AS SAID PARCEL IS SHOWN ON "MAP OF LANDS TRANSFERRED IN TRUST OT THE CITY AND COUNTY OF SAN FRANCISCO", FILED IN BOOK "W" OF MAPS, PAGES 85–72, AND FURTHER DESCRIBED IN THAT DOCUMENT RECORDED MAY 14, 1976, IN BOOK C168, PAGE 573, OFFICIAL RECORDS, CITY AND COUNTY OF SAN FRANCISCO, ALSO BEING THE ALVORD PATENT, APPROVED APRIL 2. 1866. STATE STATUTE, CHAPTER 616.

ALSO BEING THE PAGIFIC ROLLING MILL COMPANY PATENT, APPROVED MARCH 28, 1868, STATE STATUTE, CHAPTER 362, ALSO BEING OPEN PORTIONS OF 18TH, 20TH, ILLINOIS & MICHIGAN STREETS ALSO BEING A PORTION OF RANCHO DEL POTRERO NUEVO.

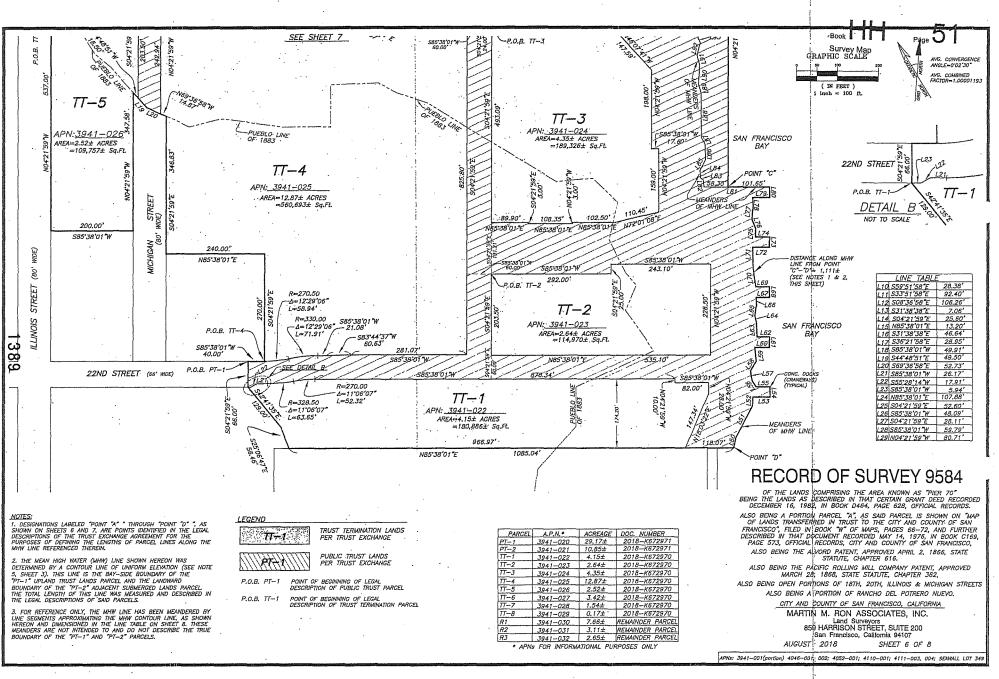
CITY AND COUNTY OF SAN FRANCISCO, CALIFORNIA MARTIN M. RON ASSOCIATES, INC. Land Surveyors 859 HARRISON STREET, SUITE 200 San Francisco, California 94107

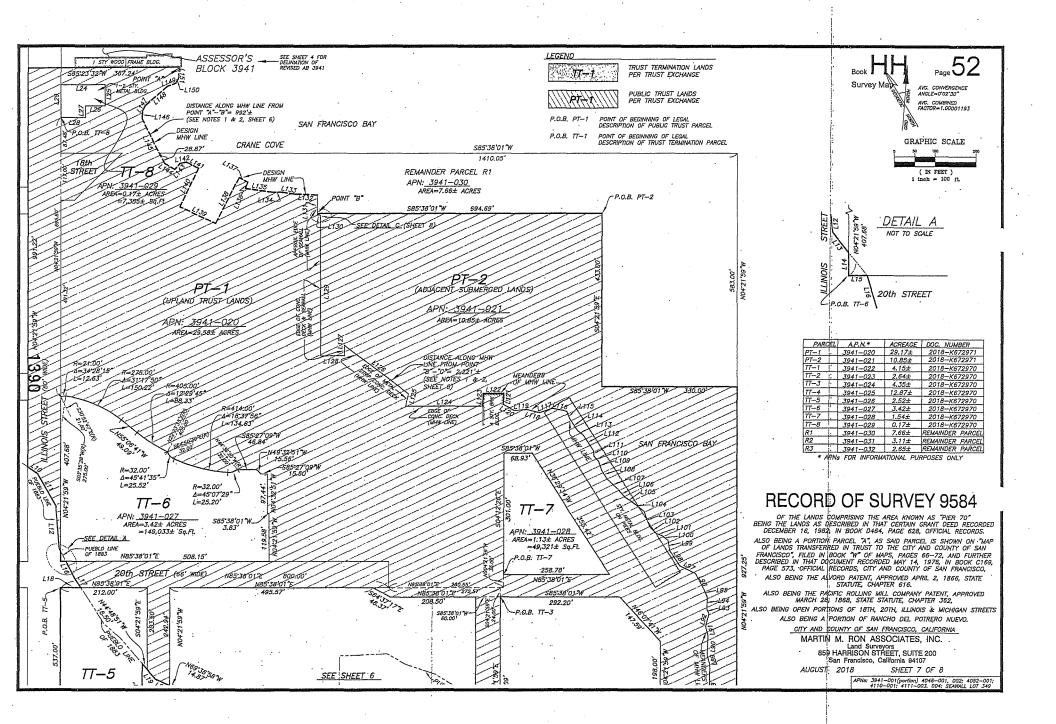
AUGUST . 2018 SHEET 3 OF 8 APNs: 3941-001(portion) 4046-001, 002; 4052-001; 4110-001; 4111-003, 004; SEAWALL LOT 349





.





MEANDER LINE OF MHW

	LINE TAL	BLE
LINE	BEARING	LENGTH
L50	N07'39'00"E	29.0
L51	N23"03'51"E	86.0
L52 .	N03"29'23"W	23.0
153	N86'01'33"E	42.0
L54	N04"27'02"W	25.0
1.55		34.0
L55	S86"16'58"W S34"58'12"E	18.0
L57	N14'35'14"W	26.0
L58	N14 35 14 W N26'08'54"E	28.0
L50	N10"00"26"W	34.5
L60	N85'41'42"E	35.5
L61	N04"23"21"W	26.5
L62	585'39'14"W	30.5
L63	N05"28"25"W	37.0
L64	N16*40'00"W	16.0
L65	N03"15'20"E	26.0
L65		21.0
L67	S05'31'56"E N85'26'28"E	32.5
L68		25.0
L60	N04*46'13"W	33.0
L09 L70	586*23'38'W	48.0
	N12'59'35'W	52.0
L71 L72	N05'02'58'W	40.5
	N85'31'10"E	
L73 L74	N03*54'53'W	-26.0 35.0
	S86'51'25'W	
L75	N01'27'43'W	21.0
L76	N25'07'10"W	25.0
L77	N00"02"46"W	34.0
L78	NO7'16'21'W	21.5
L79	N85'38'31'E	41.5
1.80	N04*26*26*W	
L81	S85'39'00'W	160.0
. L82	N10'21'13'W	18.0
L83 L84	N53'51'35'W	9.0
L84 L85	N11'39'27"W	30.0
	N22"32'03"E	
186	N04'58'43"W	39.0
L87	N33'21'57"W	20.0
<u> </u>	NO4"36'43"W	113.0
L89	N19*59'17"W	22.0
L90	NO1 59'21 W	49.0
L91	N18'28'30"W	24.0
L92	N08'58'20"E	33.0
L93	N29'55'09"W	12.0.
L94	NO1*47'27"W	30.0
1.95	N25"39"42"W	23.0
L96	N31'36'38"W	44.0
L97	N67'27'16"W	43.0
L98	N38'09'05"W	45.0

L99 N13'34'16"W

26.0

[LINE TAE	JLF
LINE	BEARING	LENGTH
L100	N54'34'08'W	18.0
·L101	N72"30'05"W	16.0
L102	N47'44'59'W	24.0
L103	N23'21'39'W	40.0
L104	N56'24'11 W	42.0
L105	N61'01'58'W	17.0
L106	N46'27'50"W	24.0
L107	N50"43'11"W	37.0
L108	N35'48'23'W	25.0
L109	N22'56'48'W	24.0
L110	N46'04'01"W	17.0
L111	N11'28'39'W	14.0
L112	N37'01'21'W	46.0
L113	N55'00'54"W	18.0
L114	N36'56'18"W	35.0
L115	N26'16'57"W	20.0
L116	N82*50'56"W	36.0
L117	S66"33'19"W	33.0
L118	N79'36'28"W	32.0
L119	S81 19'12 W	31.0
L120	N65'57'30"W	30.0
L121	NO4"17'16"W	27.5
L122	\$85*35'19"W	50.3
L123	S04*17'16"E	31.3
L124		188.0
L125	S85 38'36 W S06 19'28 W	31.5
L125		196.5
	N56'42'18'W	26.0
L127 L128	505'02'41"E	58.5
L120 L129	S85'14'09 W	353.0
	NO4'30'47"W	
L130 L131	S85'38'01 W	7.3 49.5
· L132	S04'21'59"E	
	N87'30'37"E	54.0
L133	NB5'07'46 W	34.0
L134 L135	\$85'30'43"W	<u>22.0</u> 67.0
	N86'03'57"W	
L136	N18*39'58"E	16.5
L137	N65*43'32"W	24.5
L138	S22*29'33'W	127.5
L139	N69'14'06"W	96.0
L140	N20'51'00"E	106.0
L141	N66 35 24 W	33,5
L142	573*48'42"W	16.0
L143	S33'35'28"W	20.0
L144	N62'49'01'W	29.0
· L145	N30'43'54'W	124.0
L146	NO1*16'31 W	.18.0
L147	N23'26'05"E	15.0
L148	N44"07'25"E	72.0
	N66'21'38"E	21.0
L149		
L150 L151	N25'43'07"E N03'42'09"W	15.0 27.0

PT-1 PT-1 PT-1 PT-2 PT-2 PT-2 PT-2 PT-2 PT-2 PT-2 PT-2 PT-2 PT-2

(SEE SHEET 7)

5

RECORD OF SURVEY 9584

 $_{\text{Page}}53$

AVG. CONVERGENCE ANGLE=0°02'30* AVG. COMBINED FACTOR=1,00001193

Book

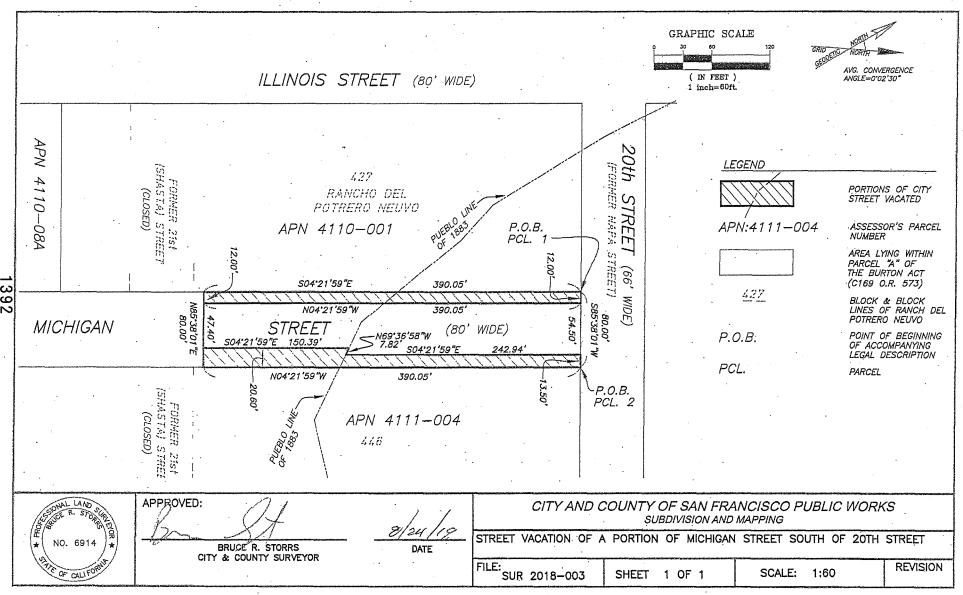
Survey Map

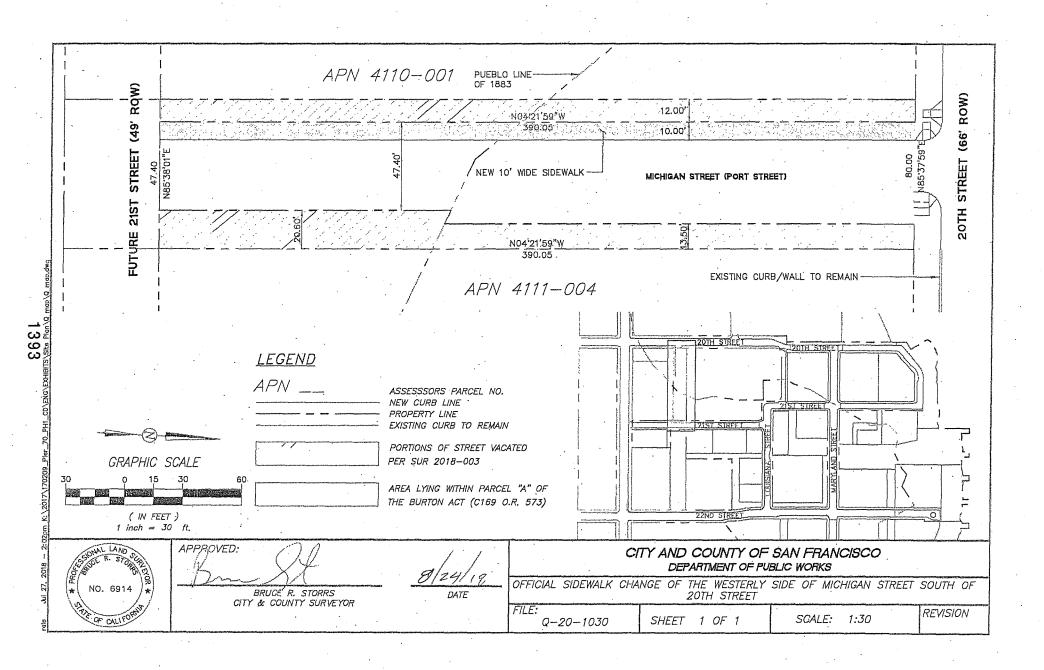
OF THE LANDS COMPRISING THE AREA KNOWN AS "PIER 70" BEING THE LANDS AS DESCRIBED IN THAT CERTAIN GRANT DEED RECORDED DECEMBER 16, 1982, IN BOOK D464, PAGE 628, OFFICIAL RECORDS. ALSO BEING A PORTION: PARCEL ", AS SAD PARCEL IS SHOWN ON TMAP OF LANDS TRANSFERRED IN TRUST TO THE CITY AND COUNTY OF SAN FRANCISCO", FILED IN BOOK "W" OF MAPS, PAGES 66-72, AND FURTHER DESCRIBED IN THAT DOCUMENT RECORDED LANT 14, 1976, IN BOOK C169, PAGE 573, OFFICIAL RECORDS, CITY AND COUNTY OF SAN FRANCISCO, ALSO BEING THE ALWORD PATENT, APPROVED APRIL 2, 1866, STATE , STATUTE, CHAPTER 616.

ALSO BEING THE PÁCIFIC ROLLING MILL COMPANY PATENT, APPROVED MARCH 24, 1868, STATE STATUE, CHAPTER 352, ALSO BEING OPEN PORTIONS OF 18TH, 20TH, ILLINOIS & MICHIGAN STREETS ALSO BEING A PORTION OF RANCHO DEL POTRERO NUEVO.

CITY AND COUNTY OF SAM FRANCISCO, CALIFORNIA MARTIN M. RON ASSOCIATES, INC. Land Surveyors 855 HARRISON STREET, SUITE 200 San Francisco, California 94107 AUGUST: 2018 SHEET 8 OF 8

APNs: 3941-001(portion) 4046-001; 002; 4052-001; 4110-001; 4111-003, 004; SEAWALL LOT 349





PORT COMMISSION CITY AND COUNTY OF SAN FRANCISCO

RESOLUTION NO. <u>17-52</u>

WHEREAS,

The Port owns approximately 72 acres along San Francisco's Central Waterfront, roughly bounded by Mariposa Street, Illinois Street, 22nd Street, and the San Francisco Bay known as Pier 70; and

WHEREAS,

Beginning in 2006, the Port initiated an intensive planning process that has culminated in a project that would restore and redevelop an approximately 35-acre site located at Pier 70 bounded generally by Illinois Street on the west, 20th Street to the north, San Francisco Bay on the east and 22nd Street on the south in San Francisco's Central Waterfront Plan Area (the "Project Site"); and

WHEREAS,

The Project Site includes a 28-acre portion (the "28-Acre Site") for which, in April 2011, by Resolution No. 11-21, the Port Commission awarded to Forest City Development California, Inc. ("Forest City"), through a competitive process, the opportunity to negotiate the development thereon of a mixed-use development and historic preservation project (the "28-Acre Project") as further described in the staff report (the "Staff Report") accompanying this Resolution; and

WHEREAS,

WHEREAS,

The Project Site also includes the following two adjacent parcels along Illinois Street: (1) the "Illinois & 20th Street Parcel" owned by the Port, also known as "Parcel K", bounded by Illinois Street on the west, 20th Street to the north, Michigan Street to the east, and (2) private property to the south owned by PG&E known as the "Hoedown Yard"; and In May 2013, by Resolution No. 13-20, the Port Commission endorsed the Term Sheet for the 28-Acre Project. Subsequently, in June 2013, by Resolution No. 201-13, the Board of Supervisors found the 28-Acre Project fiscally feasible under Administrative Code, Chapter 29 and endorsed the Term Sheet; and

WHEREAS,

Over the past 6 years, Port staff, FC Pier 70, LLC ("Developer"), an affiliate of Forest City, the Planning Department and the Mayor's Office of Economic and Workforce Development, have conducted numerous community outreach meetings and negotiated the terms of the Disposition and Development Agreement ("DDA") and associated transaction documents (collectively, the "Transaction Documents") that provide the overall road map for development of the 28-Acre Site; and

WHEREAS,

The Transaction Documents also contemplate development by the Port and/or City of the Illinois & 20th Street Parcel; and

WHEREAS,

Concurrently with this resolution, the Port Commission has taken or intends to take a number of other actions in furtherance of the proposed mixed-use development on the Project Site (the "Pier 70 Mixed-Use Project"), which includes the 28-Acre Project, including: (1) approving a trust exchange agreement ("Exchange Agreement") between the Port and the California State Lands Commission; (2) approving the DDA; (3) consenting to amendments to the Planning Code that create the Pier 70 Special Use District ("Pier 70 SUD") over the Project Site; (4) approving the Design for Development ("D4D"), which provides more detailed land use controls for the Pier 70 SUD; and (5) conforming amendments to the Waterfront Land Use Plan, all as more particularly described in the Staff Report; and

WHEREAS,

If approved by the Board of Supervisors and the California State Lands Commission under Chapter 477 of the Statutes of 2011 ("AB 418"), the Exchange Agreement will implement the exchange authorized under AB 418 to resolve Public Trust title uncertainties and reconfigure the Public Trust at the 28-Acre Site and the Illinois & 20th Street Parcel in a manner that furthers the purposes of the Public Trust and provides a more useful configuration of Public Trust lands; and

WHEREAS,

In cooperation with San Francisco Public Works and the County Surveyor, and as further described in the Staff Report, the Port intends to vacate an approximately 12' portion of Michigan Street adjacent to the Illinois & 20th Street Parcel, merge this land with the Illinois & 20th Street Parcel and then subdivide the resulting merged parcel into four new parcels: the Plaza Parcel, Parcel K North, the 21st Street right-ofway extension parcel, and Parcel K South. Parcel K South will be developed as an affordable housing site; and

WHEREAS,

Under the DDA, the Port is required to offer Parcel K North (as shown on Exhibit A) for sale at or above its fair market value established by a proprietary appraisal and specify that the successful bidder must close escrow on the sale within 12 months after the date of the Board of Supervisors' approval of the sale, with resulting proceeds used to pay for entitlement costs associated with the 28-Acre Project; and

WHEREAS,

Development of Parcel K North will be subject to the Pier 70 SUD and the D4D. Under the Pier 70 SUD, Parcel K North is programmed for a development that would include approximately 239 to 300 market rate residential units, approximately 6,600 square feet of ground floor retail/art/light industrial space, and on-site parking for approximately 186 vehicles; and

WHEREAS,

On August 24, 2017, the Planning Commission (1) reviewed and considered the Final Environmental Impact Report for the Pier 70

Mixed Use Project ("FEIR") (Case No. 2014-001272ENV); (2) found the FEIR to be adequate, accurate and objective, thus reflecting the independent analysis and judgment of the Planning Department and the Planning Commission; and (3) by Motion No. 19976, certified the FEIR as accurate, complete and in compliance with the California Environmental Quality Act ("CEQA"), the CEQA Guidelines, and Chapter 31 of the San Francisco Administrative Code; and

WHEREAS,

At the same hearing, the Planning Commission approved the Pier 70 Mixed-Use Project and in so doing, adopted approval findings under CEQA by Motion No. 19977, including a Statement of Overriding Considerations (the "Pier 70 CEQA Findings"), and adopted a Mitigation Monitoring and Reporting Program ("MMRP"). A copy of the Planning Commission Motions, the Pier 70 CEQA Findings, and the MMRP are on file with the Port Commission Secretary and may be found in the records of the Planning Department at 1650 Mission Street, San Francisco, CA, and are incorporated in this resolution by reference as if fully set forth herein; and

WHEREAS,

The Port Commission has reviewed the FEIR, the MMRP and the CEQA Findings, and finds that the approvals before the Port Commission are within the scope of the FEIR and that no substantial changes in the Pier 70 Mixed-Use Project or the circumstances surrounding the Pier 70 Mixed-Use Project have occurred and no new information that could not have been known previously showing new significant impacts or an increase in severity in impacts has been discovered since the FEIR was certified; and

WHEREAS,

The Port's offering documents for Parcel K North will require the buyer or vertical developer to enter a Vertical Disposition and Development Agreement ("Parcel K North VDDA") governing future development of the site, in substantially the form on file with the Port Commission Secretary; and

WHEREAS,

Consistent with the requirements of the DDA and the Pier 70 SUD, and as further described in the Staff Report, the Parcel K North VDDA will require the vertical developer of the site to, among other things:

- 1. Close escrow no more than 3 months after being selected as the highest qualified bidder, but in no event later than 12 months after the Board of Supervisors approves the sale;
- 2. Commence construction within 24 months after close of escrow;

3. Construct the project consistent with the requirements of the MMRP;

- Construct the 20th/Illinois St. Plaza, as defined in the D4D, as a public benefit of the Pier 70 Mixed-Use Project, subject to reimbursement from public financing sources;
- 5. Construct improvements to the adjacent Michigan Street segment according to public works contracting requirements, subject to reimbursement from public financing sources;
- 6. Provide a limited amount of space in the ground floor parking area at no charge to the San Francisco Public Utilities Commission to install and maintain electrical equipment;
- 7. Provide Developer with the first right to receive surplus soil from the site as more particularly described in the DDA;
- 8. Enter into a deed restriction that incorporates the Illinois Street Parcel Additional Measures attached to the DDA, in order to minimize potential conflicts between American Industrial Center activities and future residential uses at the site;
- Enter into a deed restriction requiring the second and each subsequent condominium purchaser to pay the Port a transfer fee equal to 1.5% of the purchase price to be deposited in the Harbor Fund for Public Trust purposes;
- If not previously formed, vote in favor of a community facilities agreement and covenant to pay special taxes commencing at the earlier of (1) issuance of a building permit, or (2) two years after close of escrow;
- 11. Comply with applicable land use restrictions, impact fees, and exactions imposed by the Zoning Amendments, including a requirement to pay in-lieu affordable housing fees equal to 28% of the costs of on-site market-rate condominium units;
- 12. Pay all other applicable impact fees, including school facilities, utilities, and transportation fees;
- 13. Implement the Transportation Demand Management Program, in compliance with FEIR Mitigation Measure M-AQ; and
- 14. Comply with the City's First Source Hiring Program under Chapter 83 of the City's Administrative Code.

	WHEREAS,	Port staff proposes to sell Parcel K North to the highest qualified bidder through a broker-assisted competitive solicitation; and
	WHEREAS,	In anticipation of the proposed sale, Port staff is working with the Department of Real Estate ("DRE") to determine Parcel K North's fair market value through an appraisal of the site, which will set the minimum sale price ("Minimum Bid Price"), and DRE has selected an experienced and qualified brokerage firm with experience in selling comparable land parcels in San Francisco; and
	WHEREAS,	Based on the foregoing, Port staff is requesting that the Port Commission authorize Port staff to sell Parcel K North on the terms described in the Staff Report and this Resolution, subject to approval by the Board of Supervisors; now, therefore be it
• .	RESOLVED,	That the Port Commission adopts the Pier 70 CEQA Findings as its own and adopts the MMRP and imposes its requirements as a condition to this approval action; and be it further
	RESOLVED,	That the Port Commission approves the sale of Parcel K North to the highest qualified bidder in a competitive solicitation for a sales price equal to or greater than the Minimum Bid Price as more particularly described in the Staff Report and this Resolution, subject to (1) Board of Supervisors' approval of the sale and (2) closing of the trust exchange contemplated under the Exchange Agreement; and be it further
•	RESOLVED	That the Port Commission approves the form of the Parcel K VDDA, substantially in the form on file with the Port Commission Secretary and incorporating the conditions to sale set forth in this Resolution; and be it further
	RESOLVED,	That the Port Commission authorizes the Executive Director of the Port, or her designee, to enter into any amendments or modifications to the Form of Parcel K North VDDA that the Executive Director determines, in consultation with the City Attorney, are in the best interests of the Port, do not materially decrease the benefits to or materially increase the obligations or liabilities of the Port, and are in compliance with all applicable laws; and, be it further
•	RESOLVED,	That the Port Commission authorizes the Executive Director or her designee to execute the Parcel K North VDDA with the highest qualified bidder for a sales price equal to or greater than the Minimum Bid Price; and be it further

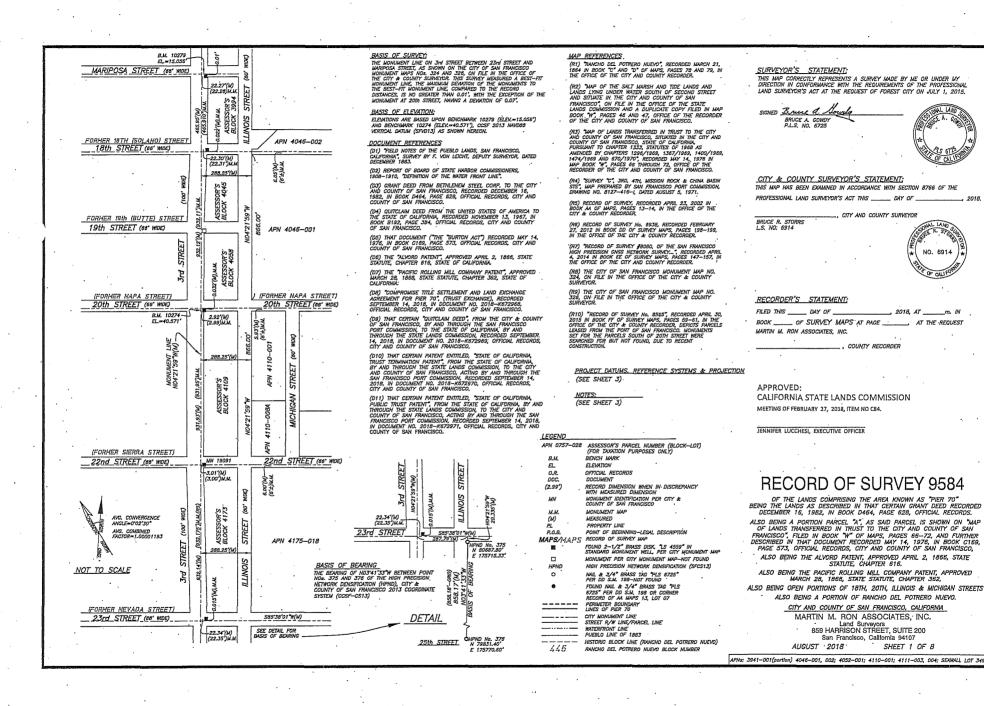
RESOLVED,

That the Port Commission authorizes and urges all officers, employees, and agents of the Port and the City, including the Director of Property and the County Surveyor, to take all steps that they deem necessary or appropriate, to the extent permitted by applicable law, in order to sell and develop Parcel K North subject to Parcel K North VDDA in accordance with this Resolution, including execution of subsequent documents, or to otherwise effectuate the purpose and intent of this resolution and the Port's performance under the Parcel K North VDDA.

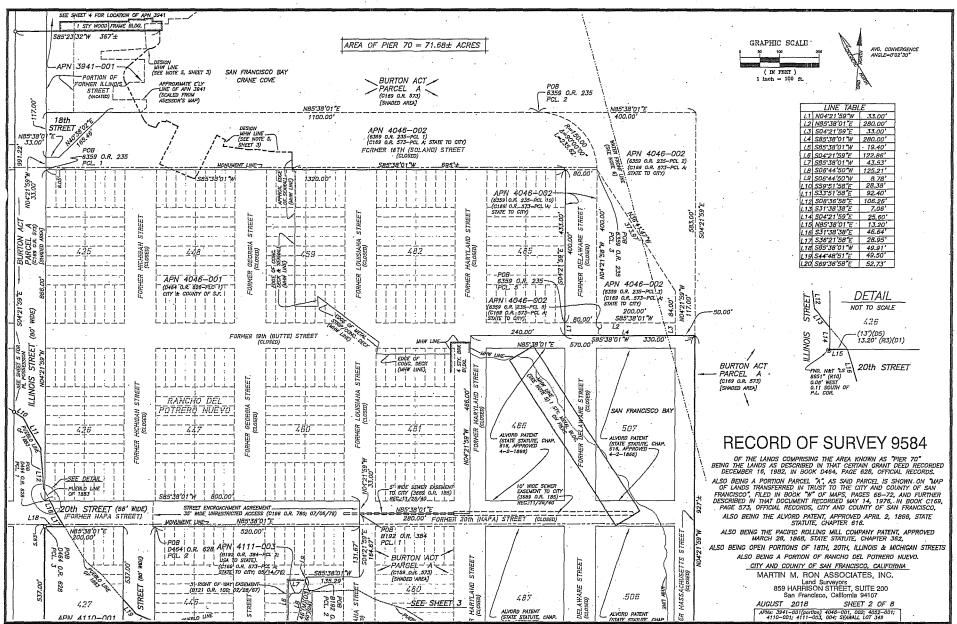
I hereby certify that the foregoing resolution was adopted by the San Francisco Port Commission at its meeting of September 26, 2017.

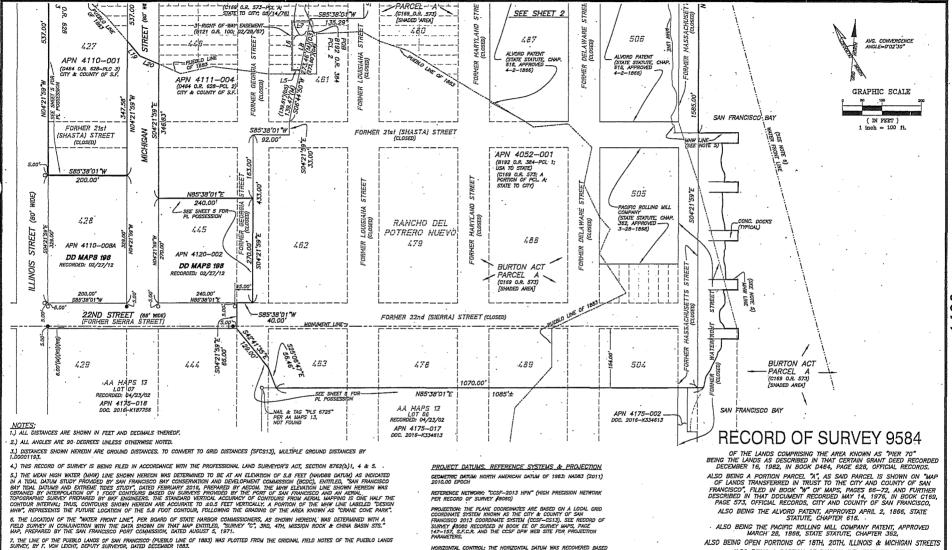
Amy Quesada

Secretary



 \frown 4





8. STREETS SHOWN AS CLOSED HEREON ARE PER CITY DEDICATION WAP 325, CLOSED PER THE FOLLOWING; BOARD ORDER 1759, 2/27/1884, RESOLUTION 10788 THRU 10793, 3/30/1914, RESOLUTION 15353, 12/18/1918, RESOLUTION 335, 7/11/1932 AND RESOLUTION 1376, 10/15/1940.

9. THE BOARD OF TIDELMIDS COMMISSIONERS (BTLC) LOTS AND BLOCKS PER STATE STATUTE, CHAPTER 543, APPROVED MARCH 30, 1868, COMPRISE THOSE PORTIONS OF THE MANOP ALL PORTERO NUEVO BLOCKS BM-SIDE OF THE PUEDLO LINE OF 1863, WITH THE EXCEPTION OF THOSE PORTIONS LING WITHIN THE ALVIRE AND PLACING ROLLING MILL COMPANY PATIENTS AS GENERALLY DEPICTED ON THE TWO OF SULT MARCH MOI TDE LINGS AND UNDO LYING UNDER WATER SOUTH OF SECOND STREET AND SITUATE IN THE CITY AND COUNTY OF SAN FRANCISCO".

10. THE BEARINGS OF THE LEGAL DESCRIPTIONS REFERENCED HEREON HAVE BEEN ROTATED TO MATCH THE BASIS OF BEARINGS AS DEFINED ON THIS MAP. 11. THE PURPOSE OF THIS SURVEY IS TO DELINGUE THE PUBLIC TRUST PROPERTY AND TRUST TERMINATION PROPERTY, AS DESCRIBED IN THOSE PATENTS RECORDED SEPTEMBER 14, 2018, IN DOC, NO. 2018-K872971 AND DOC, NO. 2018-K672970, RESPECTIVELY, OFFICIAL RECORDS, CITY AND COUNTY OF SWN FRANCISCO.

HORIZONTAL CONTROL: THE HORIZONTAL DATUM WAS RECOVERED BASED ON HEND POINTS 375 AND 376 SHOWN HEREON.

VERTICAL DATUM: "COSE 2013 NAVD88 VERTICAL DATUM" (COSE-V013)

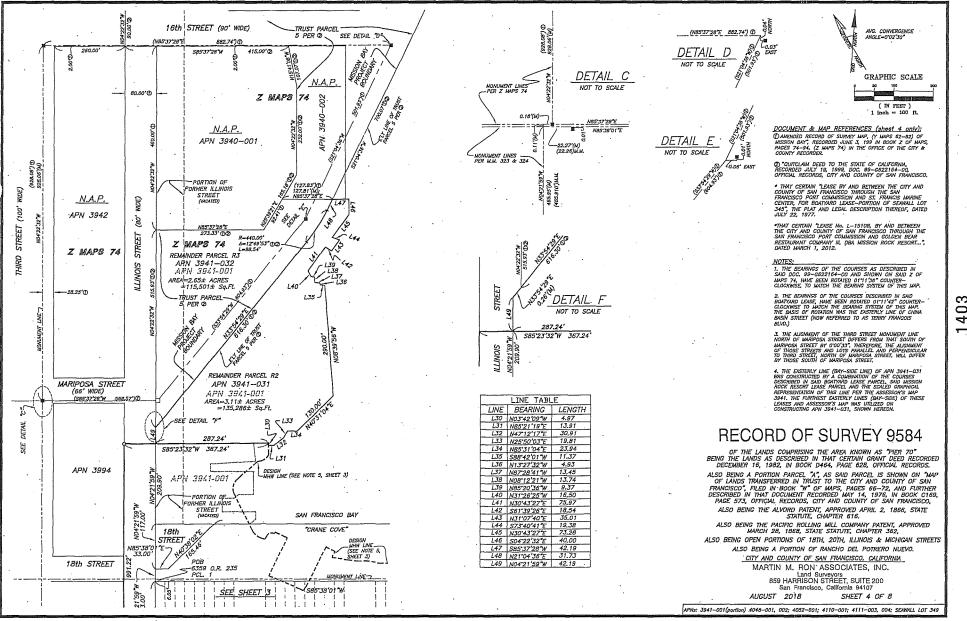
REFERENCE NETWORK: CCSF 2013 HIGH PRECISION LEVELING NETWORK

VERTICAL CONTROL: THE VERTICAL DATUM WAS RECOVERED BASED ON BENCHMARKS 10279 AND 10274, SHOWN HEREON AND DESCRIBED ON BENCHWARKS 10275 THE COSF DPW WEB SITE.

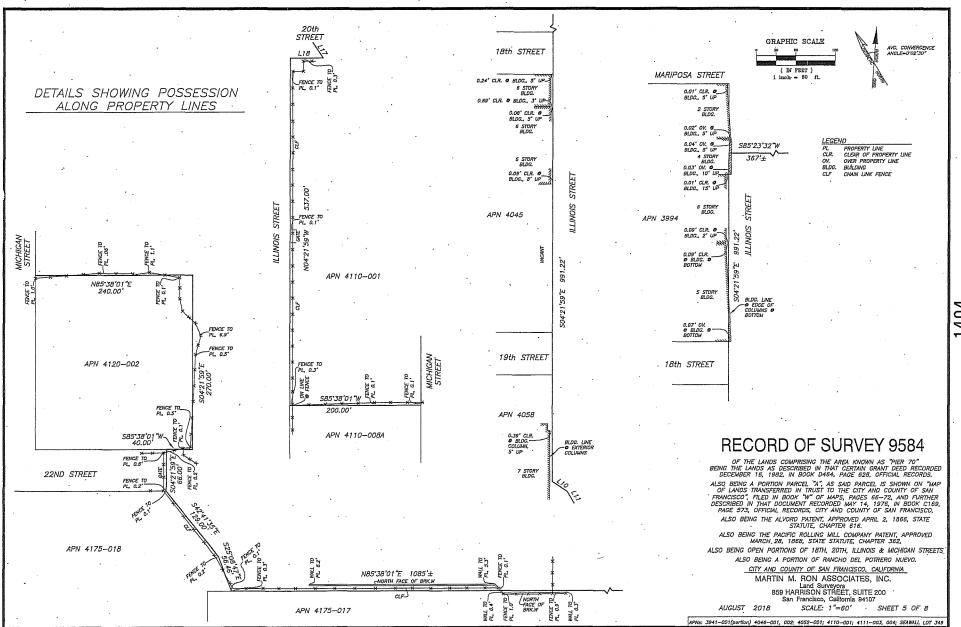
ALSO BEING A PORTION OF RANCHO DEL POTRERO NUEVO.

CITY AND COUNTY OF SAN FRANCISCO, CALIFORNIA MARTIN M. RON ASSOCIATES, INC. Land Surveyors 859 HARRISON STREET, SUITE 200 San Francisco, California 94107 AUGUST 2018 SHEET 3 OF 8

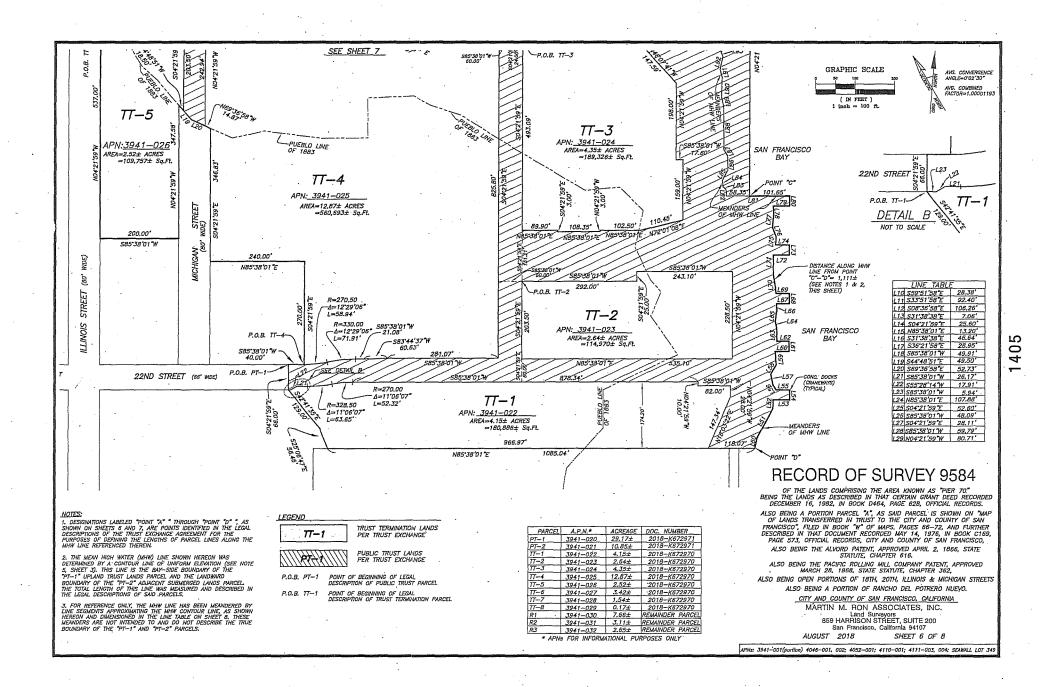
APNs: 3941-001(portion) 4046-001, 002; 4052-001; 4110-001; 4111-003, 004; SEAWALL LOT 349

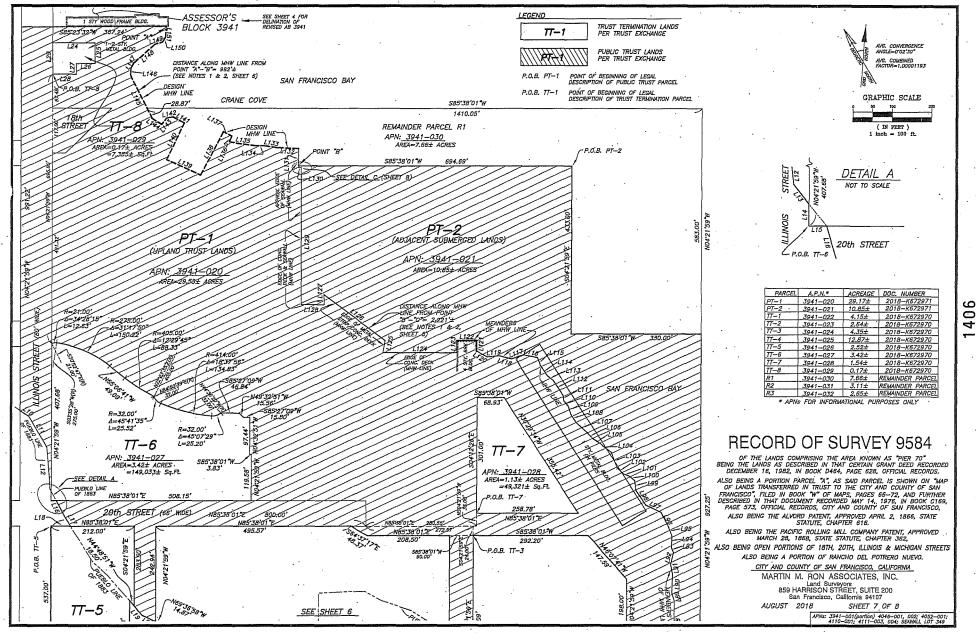


က



ò





	LINE TAB	LE
LINE	BEARING	LENGTH
L50	N07'39'00'E	29.0
L51	N23'03'51"E	86.0
· 152	N03'29'23'W	23.0
. L53	N86'01'33'E	42.0
L54	N04*27'02"W	26.0
1,55	586'16'58'W	34.0
156	S34'58'12"E	18.0
L57	N14'35'14 W	26.0
L58	N26'08'54"E	28.0
L59	N10'00'26'W	34.5
L60	N85'41'42'E	35.5
161	N04'23'21"W	26.5
L62	S85'39'14'W	30.5
L63	N05'28'25 W	37.0
1.64	N16'40'00 W	16.0
L65	N03'15'20'E	26.0
L66	505*31'56"E	21.0
L67	N85'26'28 E	32.5
L68	N04"46'13"W	26.0
L69	586'23'38'W	33.0
170	N12'59'35'W	48.0
171	N05'02'58'W	52.0
L72	N85'31'10'E	40.5
L73	N03'54'53 W	26.0
L74	S86'51'25'W	35.0
L75	N01'27'43'W	21.0
L76	N25'07'10 W	25.0
L77	N00'02'46"W	34.0
L78	NOT 16'21 W	21.5
L79	N85'38'31"E	41.5
180	N04'26'26 W	26.0
L81	585'39'00'W	160.0
1:82	N10'21'13 W	18.0
183	N53"51'35"W	9.0
184	N11'39'27'W	17.0
185	N22'32'03'E	30.0
186	N04'58'43'W	39.0
L87	N33'21'57'W	20.0
L88	N04"36'43"W	113.0
189	N19'59'17'W	22.0
190	N01'59'21"W	49.0
L91	N18'28'30 W	24.0
192	N08'58'20"E	33.0
193	N29*55'09"W	12.0
194	N01'47'27"W	30.0
L95	N25'39'42 W	23.0
L95	N31'36'38 W	44.0
197	N67 27'16 W	43.0
L98	N38'09'05"W	45.0
L99	I M GUY US W [

	LINE TABL	F
LINE	BEARING	LENGTH
L100		18.0
L100	N54"34'08"W	. 16.0
L102	N47'44'59"W	24.0
L103	N23'21'39'W	40.0
L104		· 42.0
L105	N61"01'58"W	17.0
L106	N46'27'50 W	24.0
L107	N50'43'11'W	37.0
L108	N35*48'23"W	25.0
L109	N22'56'48'W	24.0
L110	N46'04'01 W	17.0
L111	N11-28'39 W	14.0
L112	N37'01'21 W	46.0
L113	N56'00'54 W	18.0
L114	N36*56'18'W	35.0
L115	N25'16'57 W	20.0
L116	N82*50'56"W	36.0
L117	S66*33'19"W .	33.0
L118	N79*36'28"W	32.0
L119	S81-19'12"W	31.0
L120	N65'57'30'W	30.0
L121	N04-17'16 W	27.5
L122	S85*35'19"W	50.3
L123	504*17'16"E	31.3
L124	S85'38'36 W	188.0
L125	506*19'28"W	31.5
L126	N55*42'18"W	196.5
L127	S05'02'41"E	26.0
L128	S85*14'09"W	58.5
L129	N04'30'47 W	353.0
L130	585'38'01 W	7.3
L131	504'21'59'E	49.5
L132	N87'30'37"E	54.0
L133	N85"07'46"W	34.0
L134	585'30'43"W	22.0
L135	N86'03'57 W	67.0
L136	N18'39'58"E	16.5
L137	N65 43 32 W	, 24.5
L138	S22'29'33"W	127.5
L139	N69"14'06"W	96.0
L140	N20'51'00"E	106.0
L141	N66'35'24"W	33.5
L142	573 48'42 W	16.0
L143	S33'35'28'W	20.0
L144	N62'49'01 W	29.0
L145	N30'43'54"W	124.0
L146	N01-16'31 W	18.0
L147	N23'26'05"E	15.0
L148	N44'07'25'E	72.0
L149	N66'21'38"E	21.0
L150	N25'43'07"E	15.0

MEANDER LINE OF MHW

RECORD OF SURVEY 9584

L129

DETAIL C

NOT TO SCALE (SEE SHEET 7)

L130

PT-1

AVG. CONVERCENCE ANGLE≓0'02'30* AVG. COMBINED FACTOR=1.00001193

OF THE LANDS COMPRISING THE AREA KNOWN AS "PIER 70" BEING THE LANDS AS DESCRIBED IN THAT CERTAIN GRANT DEED RECORDED DECEMBER 16, 1982, IN BOOK D464, PAGE 628, OFFICIAL RECORDS.

ALSO BEING A PORTION PARCEL "A", AS SAID PARCEL IS SHOWN ON "AND OF LANDS TRANSFERRED IN TRUST TO THE CITY AND COUNTY OF SAN FRANCISCO", FILED IN BOOK "W" OF MAPS, PARCES 66-72, AND FURTHER DESCRIBED IN THAT DOCUMENT RECORDED MAY 14, 1976, IN BOOK CITS, PAGE 373, OFFICIAL RECORDS, CITY AND COUNTY OF SAN FRANCISCO, ALSO BEING THE ALVORD PATENT, APPROVED APRIL 2, 1866, STATE

ALSO BEING THE ALVORD PATENT, APPROVED APRIL 2, 1866, STATE STATUTE, CHAPTEN 616. ALSO BEING THE PACIFIC ROLLING MILL COMPANY PATENT, APPROVED MARCH 28, 1868, STATE STATUTE, CHAPTER 362. ALSO BEING OPEN PORTIONS OF 18TH, 20TH, ILLINOIS & MICHIGAN STREETS ALSO BEING A PORTION OF FANCHO DEL POTRERO NUEVO.

CITY AND COUNTY OF SAN FRANCISCO, CALIFORNIA MARTIN M. RON ASSOCIATES, INC. Land Surveyore 859 HARRISON STREET, SUITE 200 San Francisco, California 94107 AUGUST 2018 SHEET & OF 8

APNs: 3941-001(portion) 4046-001, 002; 4052-001; 4110-001; 4111-003, 004; SEAWALL LOT 349

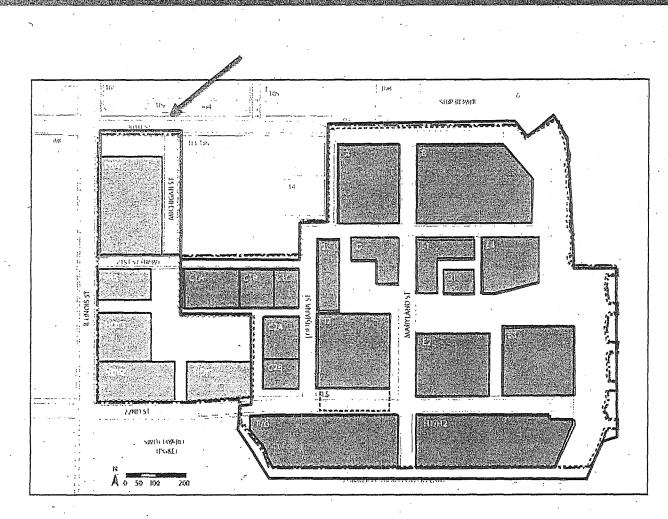
Michigan Street Vacation Ordinance



Land Use and Transportation Committee

October 15, 2018

Land Use Plan Consistency



Parcel K North and Michigan Street

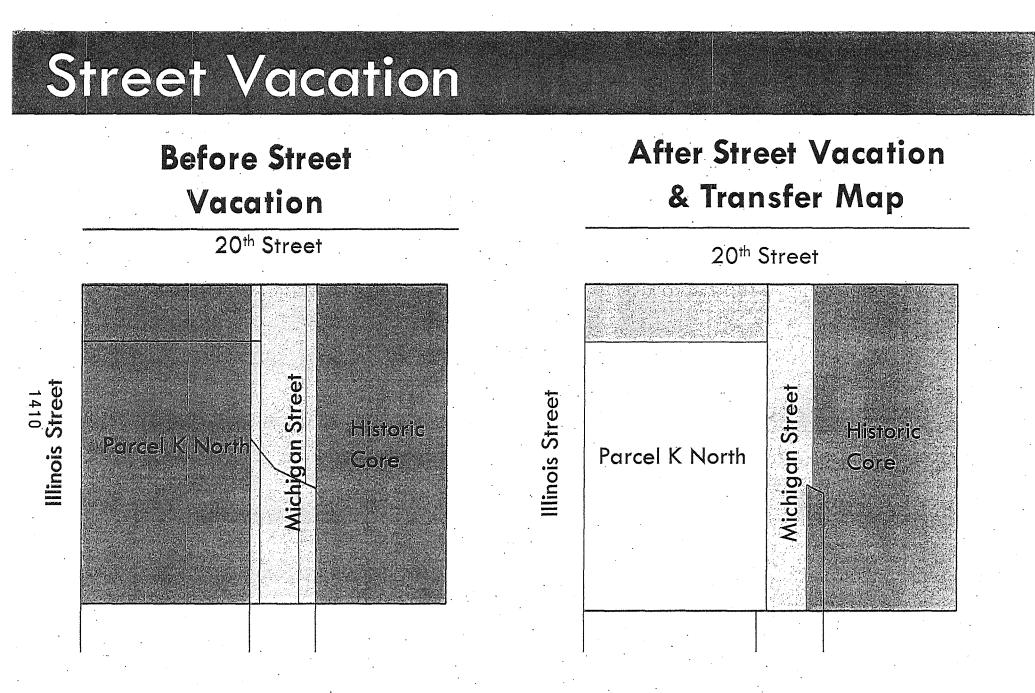
28-Acre Site (Forest City)

Parcel K North is a Portion of the Port's Illinois Parcels

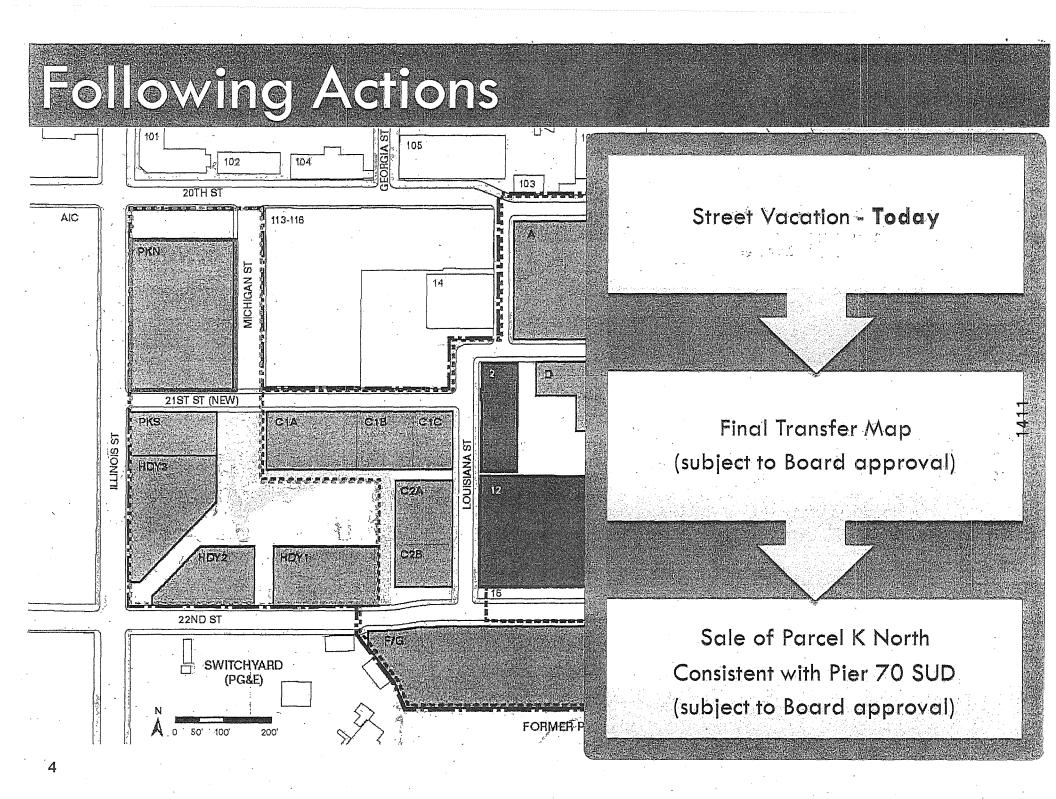
12' of excess rightof-way on Michigan Street

Vacation ordinance
 removes street
 designation

• Allows for a larger development parcel and a new sidewalk



Transfer Map expected in January 2019



Next Steps

Oct 15

Presentation -Land Use and Transportation Committee

July 20

Board of Supervisors Consideration -Street Vacation

February Transaction closes for PKN

December Michigan Street Vacation effective

DISCIPANNE

January Board of Supervisors Consideration -PKNTransaction



BOARD of SUPERVISORS

City Hall 1 Dr. Carlton B. Goodlett Place, Room 244 San Francisco 94102-4689 Tel. No. 554-5184 Fax No. 554-5163 TDD/TTY No. 554-5227

NOTICE OF PUBLIC HEARING BOARD OF SUPERVISORS OF THE CITY AND COUNTY OF SAN FRANCISCO

LAND USE AND TRANSPORTATION COMMITTEE

NOTICE IS HEREBY GIVEN THAT the Land Use and Transportation Committee will hold a public hearing to consider the following proposal and said public hearing will be held as follows, at which time all interested parties may attend and be heard:

Date: Monday, October 15, 2018

Time: 1:30 p.m.

Location: Legislative Chamber, Room 250, located at City Hall 1 Dr. Carlton B. Goodlett Place, San Francisco, CA

Subject: File No. 180854. Ordinance ordering the summary street vacation of portions of Michigan Street generally along Assessor's Parcel Block No. 4110, Lot No. 001 and Block No. 4111, Lot No. 004; establishing new official sidewalks on Michigan Street by amending Ordinance No. 1061, entitled "Regulating the Width of Sidewalks;" accepting a Public Works Order concerning the street vacation and establishment of new sidewalks; authorizing real property transfers and waiving the provisions of Administrative Code, Chapter 23; authorizing official acts in connection with this Ordinance, as defined herein; affirming the Planning Department's determination under the California Environmental Quality Act; adopting findings that the actions contemplated in this Ordinance are consistent with the General Plan, and the eight priority policies of Planning Code, Section 101.1

In accordance with Administrative Code, Section 67.7-1, persons who are unable to attend the hearing on this matter may submit written comments to the City prior to the time the hearing begins. These comments will be made part of the official public record in this matter, and shall be brought to the attention of the members of the Committee. Written comments should be addressed to Angela Calvillo, Clerk of the Board, City Hall, 1 Dr. Carlton B. Goodlett Place, Room 244, San Francisco, CA 94102. Information relating to this matter is available in the Office of the Clerk of the Board. Agenda information relating to this matter will be available for public review on Friday, October 12, 2018.

2 Caliera

Angela Calvillo, Clerk of the Board

DATED/POSTED: September 28, 2018 PUBLISHED: September 30 and October 7, 2018 BOARD of SUPERVISORS



City Hall 1 Dr. Carlton B. Goodlett Place, Room 244 San Francisco 94102-4689 Tel. No. 554-5184 Fax No. 554-5163 TDD/TTY No. 544-5227

PROOF OF POSTING

Legislative File No.

(180854) Summary Street Vacation, New Sidewalks, and Property Transfer - Michigan Street

Description of Items:

Ordinance ordering the summary street vacation of portions of Michigan Street generally along Assessor's Parcel Block No. 4110, Lot No. 001, and Block No. 4111, Lot No. 004; quitclaiming the City's interest in certain portions of Michigan Street to the Port; establishing new official sidewalks on Michigan Street by amending Ordinance No. 1061, entitled "Regulating the Width of Sidewalks;" accepting a Public Works Order concerning the street vacation and establishment of new sidewalks; waiving the provisions of Administrative Code, Chapter 23, for interdepartmental transfer of property; authorizing official acts in connection with this Ordinance, as defined herein; affirming the Planning Department's determination under the California Environmental Quality Act; and adopting findings that the actions contemplated in this Ordinance are consistent with the General Plan, and the eight priority policies of Planning Code, Section 101.1.

I, <u>Dragomir Rajic</u>, an employee of the City and County of San Francisco, posted the above described document(s) in at least three (3) public places along the street(s) to be affected at least ten (10) days in advance of the hearing (pursuant to CA Streets and Highways Code, Section 970.5):

Date:	09/27/2018				
Time:	1PM to 3PM	·····		e	
Location:	Michigan St. south of 20 th St	,	· .		
Signature: <u>MAGON</u>	nite Jaile				
F	J				
instructions: Upon co	mpletion, original must be f	lied in the above	reterenced t	lie.	

Infroduction Form BOLKOUS STRESSOU Derived State Provide Stress Scher Provide Stress Derived State Provide Stress The formation of the stress Derived Stress Stress Stress Stress Derived Stress Stress Stress Stress Derived Stress Stress Stress Stress Stress Stress Der Stress Str	Print Form	 		ECELVED
Bx & Member af the Room of Msyster The stamp (hereby submit the following item for introduction (select only one): av 1. For reference to Committee. (An Ordinance, Resolution, Motion or Charter Amendment). 2. Request for next printed agenda Without Reference to Committee. (An Ordinance, Resolution, Motion or Charter Amendment). 3. Request for hearing on a subject matter at Committee. (An Ordinance) 4. Request for letter beginning: "Supervisor inquiries" 5. City Attomey Request. (An Ordinance) 6. Call File No. from Committee. 7. Budget Analyst request (attached written motion). (BS854 9. Reactivate File No. [Substitute Legislation File No. [180854 9. Reactivate File No. [Substitute Legislation File No. [180854 [Small Business Commission [Youth Commission [Planning Commission [Subict: [Summary Street Vacation, New Sidewalks, and Property Transfer - Michigan Street] [Subject: [Summary Street Vacation, New Sidewalks, and Property Transfer - Michigan Street] [The text is listed: Ordinance ordering the summary street vacation of portions of Michigan Street generally along Assessor's Parcel Book No. 4110, Lot No. 001 and Block No. 4111, Lot No. 004; establishing new official aidewalks; on Michigan Street generally along Assessor's Pa	Intr	oduction Form		れた にもほどん ちょういいどう
hereby submit the following item for introduction (select only one): 31 I hereby submit the following item for introduction (select only one): 31 I hereby submit the following item for introduction (select only one): 31 I hereby submit the following item for introduction (select only one): 31 I hereby submit the following item for introduction (select only one): 31 I hereby submit the following item for introduction (select only one): 31 I hereby submit the following: 1 I hor prize submitted for Mayoral Appearance before the BOS on 1 Please check the appropriate boxes. The proposed legislation should be forwarded to the following: 1 I planning Commission I building Inspection Commission I planning Commission Building Inspection Commission I planning Commission Building Inspection Commission Subject: 1 1 Subpect: 1 1 <th>By a Member</th> <th>of the Board of Supervisors or Mayor</th> <th></th> <th></th>	By a Member	of the Board of Supervisors or Mayor		
Inclusion should the total ways them for an advanced of spectral only one). I. For reference to Committee. A. Request for next printed agenda Without Reference to Committee. B. Request for hearing on a subject matter at Committee. I. Request for letter beginning :"Supervisor Inquiries" S. City Attorney Request. I. Call File No. Inquiries" S. Substitute Legislation File No. 10. Topic submitted for Mayoral Appearance before the BOS on Please check the appropriate boxes. The proposed legislation should be forwarded to the following: Small Business Commission Planning Commission Planning Commission Subject: Summary Street Vacation, New Sidewalks, and Property Transfer - Michigan Street Subject: Summary Street Vacation of portions of Michigan Street generally along Assessor's Parcel Block No. 4110, Lot No. 001 and Block No. 4111, Lot No. 004; establishing new official sidewalks on Michigan Ordinance ordering the summary street vacation of portions of Michigan Street generally along Assessor's Parcel Block No. 4110, Lot No. 001 and Block No. 4111, Lot No. 004; establishing new official sidewalks on Michigan Ordinance ordering the summary street vacation of portions of Michigan Street generally along Assessor's Parcel Bl		·	Time s	stamp - 348
2. Request for next printed agenda Without Reference to Committee. 3. Request for hearing on a subject matter at Committee. 4. Request for letter beginning :"Supervisor	I hereby submit the following item for introduction	(select only one):		
3. Request for hearing on a subject matter at Committee. 4. Request for letter beginning : "Supervisor	1. For reference to Committee. (An Ordinance	, Resolution, Motion or Char	ter Amendment).	
4. Request for letter beginning :"Supervisor inquiries" 5. City Attorney Request. ifrom Committee. 7. Budget Analyst request (attached written motion). if som Committee. 7. Budget Analyst request (attached written motion). if som Committee. 9. Reactivate File No.	2. Request for next printed agenda Without Re	ference to Committee.		
S. City Attorney Request. G. Call File No. To Budget Analyst request (attached written motion). S. Substitute Legislation File No. 18. Substitute Legislation File No. 10. Topic submitted for Mayoral Appearance before the BOS on Please check the appropriate boxes. The proposed legislation should be forwarded to the following: □Small Business Commission □Planning Commission □Planning Commission □Planning Commission □Building Inspection Commission Sponsor(s): Cohen Subject: [Summary Street Vacation, New Sidewalks, and Property Transfer - Michigan Street] The text is listed: Ordinance ordering the summary street vacation of portions of Michigan Street generally along Assessor's Parcel Block No, 4110, Lot No. 001 and Block No, 4111, Lot No. 004; establishing new official sidewalks on Michigan Street provisions of Administrative Code, Chapter 23; authorizing official as in connection with this Ordinance, as defined herein; affirming the Planning Department's determination under the California Environmental Quality Act; adopting findings that the actions contemplated in this Ordinance are consistent with the General Plan, and the eight priority policies of Planning Code, Section 101.1.	3. Request for hearing on a subject matter at Co	ommittee.		
G. Call File No. from Committee. 7. Budget Analyst request (attached written motion). \$ Substitute Legislation File No. [180854] 9. Reactivate File No.	4. Request for letter beginning :"Supervisor]inquiries"
7. Budget Analyst request (attached written motion). 7. Budget Analyst request (attached written motion). 8. Substitute Legislation File No. 180854 9. Reactivate File No. 10. Topic submitted for Mayoral Appearance before the BOS on Please check the appropriate boxes. The proposed legislation should be forwarded to the following: Small Business Commission Youth Commission Planning Commission Building Inspection Commission Note: For the Imperative Agenda (a resolution not on the printed agenda), use the Imperative Form. Sponsor(s): Cohen Subject: [Summary Street Vacation, New Sidewalks, and Property Transfer - Michigan Street] The text is listed: Ordinance ordering the summary street vacation of portions of Michigan Street generally along Assessor's Parcel Block No. 4110, Lot No. 001 and Block No. 4111, Lot No. 004; establishing new official sidewalks on Michigan Street by amending Ordinance No. 1061, entitled "Regulating the Width of Sidewalks;" accepting a Public Works Ordinance, as defined herein; affirming the Planning Department's determination under the California Environmental Quality Act; adopting findings that the actions contemplated in this Ordinance are consistent with the General Plan, and the eight priority policies of Planning Code, Section 101.1.	5. City Attorney Request.	.)		-
8. Substitute Legislation File No. 180854 9. Reactivate File No. 10. Topic submitted for Mayoral Appearance before the BOS on Please check the appropriate boxes. The proposed legislation should be forwarded to the following: Small Business Commission Planning Commission Planning Commission Building Inspection Commission Note: For the Imperative Agenda (a resolution not on the printed agenda), use the Imperative Form. Sponsor(s): Cohen Subject: [Summary Street Vacation, New Sidewalks, and Property Transfer - Michigan Street] The text is listed: Ordinance ordering the summary street vacation of portions of Michigan Street generally along Assessor's Parcel Block No. 4110, Lot No. 001 and Block No. 4111, Lot No. 004; establishing new official sidewalks; on Michigan Street by amending Ordinance No. 1061; entitled "Regulating the Width of Sidewalks; and property transfers and waiving the provisions of Administrative Code, Chapter 23; authorizing real property transfers and	6. Call File No.	from Committee.		•
9. Reactivate File No. 9. Reactivate File No. 10. Topic submitted for Mayoral Appearance before the BOS on Please check the appropriate boxes. The proposed legislation should be forwarded to the following: Small Business Commission Planning Commission Building Inspection Commission Note: For the Imperative Agenda (a resolution not on the printed agenda), use the Imperative Form. Sponsor(s): Cohen Subject: [Summary Street Vacation, New Sidewalks, and Property Transfer - Michigan Street] The text is listed: Ordinance ordering the summary street vacation of portions of Michigan Street generally along Assessor's Parcel Block No. 4110, Lot No. 001 and Block No. 4111, Lot No. 004; establishing new official sidewalks; on Michigan Street generally along Assessor's Parcel Block No. 4110, Lot No. 0061, entitled "Regulating the Width of Sidewalks;" accepting a Public Works Order concerning the street vacation and establishment of new sidewalks; authorizing real property transfers and waiving the provisions of Administrative Code, Chapter 23, authorizing official acts in connection with this Ordinance, as defined herein; affirming the Planning Department's determination under the California Environmental Quality Act; adopting findings that the actions contemplated in this Ordinance are consistent with the General Plan, and the eight priority policies of Planning Code, Section 101.1.	7. Budget Analyst request (attached written mo	otion).		
10. Topic submitted for Mayoral Appearance before the BOS on Please check the appropriate boxes. The proposed legislation should be forwarded to the following: Small Business Commission Youth Commission Planning Commission Building Inspection Commission Note: For the Imperative Agenda (a resolution not on the printed agenda), use the Imperative Form. Sponsor(s): Cohen Subject: [Summary Street Vacation, New Sidewalks, and Property Transfer - Michigan Street] The text is listed: Ordinance ordering the summary street vacation of portions of Michigan Street generally along Assessor's Parcel Block No. 4110, Lot No. 001 and Block No. 4111, Lot No. 004; establishing new official sidewalks; on Michigan Street by amending Ordinance No. 1061, entitled "Regulating the Width of Sidewalks;" accepting a Public Works Order concerning the street vacation and establishment of new sidewalks; authorizing real property transfers and waiving the provisions of Administrative Code, Chapter 23; authorizing official acts in connection with this Ordinance, as defined herein; affirming the Planning Department's determination under the California Environmental Quality Act; adopting findings that the actions contemplated in this Ordinance are consistent with the General Plan, and the eight priority policies of Planning Code, Section 101.1. Signature of Sponsoring Supervisor: Image: Planning Department's determination under the California Environmental Plan, and the eight priority policies of Planni	✓ 8. Substitute Legislation File No. 180854	· .		
Please check the appropriate boxes. The proposed legislation should be forwarded to the following: Small Business Commission Youth Commission Planning Commission Building Inspection Commission Note: For the Imperative Agenda (a resolution not on the printed agenda), use the Imperative Form. Sponsor(s): Cohen Subject: [Summary Street Vacation, New Sidewalks, and Property Transfer - Michigan Street] The text is listed: Ordinance ordering the summary street vacation of portions of Michigan Street generally along Assessor's Parcel Block No. 4110, Lot No. 001 and Block No. 4111, Lot No. 004; establishing new official sidewalks on Michigan Street by amending Ordinance No. 1061, entitled "Regulating the Width of Sidewalks;" accepting a Public Works Ordinance, as defined herein; affirming the Planning Department's determination under the California Environmental Quality Act, adopting findings that the actions contemplated in this Ordinance are consistent with the General Plan, and the eight priority policies of Planning Code, Section 101.1.	9. Reactivate File No.		:	•
Small Business Commission Youth Commission Ethics Commission Planning Commission Building Inspection Commission Note: For the Imperative Agenda (a resolution not on the printed agenda), use the Imperative Form. Sponsor(s): Cohen Subject: [Summary Street Vacation, New Sidewalks, and Property Transfer - Michigan Street] The text is listed: Ordinance ordering the summary street vacation of portions of Michigan Street generally along Assessor's Parcel Block No. 4110, Lot No. 001 and Block No. 4111, Lot No. 004; establishing new official sidewalks on Michigan Street by amending Ordinance No. 1061, entitled "Regulating the Width of Sidewalks;" accepting a Public Works Order concerning the street vacation and establishment of new sidewalks; authorizing real property transfers and waiving the provisions of Administrative Code, Chapter 23; authorizing official acts in connection with this Ordinance, as defined herein; affirming the Planning Department's determination under the California Environmental Quality Act; adopting findings that the actions contemplated in this Ordinance are consistent with the General Plan, and the eight priority policies of Planning Code, Section 101.1. Signature of Sponsoring Supervisor: Image: Plan information in the plan.	10. Topic submitted for Mayoral Appearance b	before the BOS on		· · · ·
Note: For the Imperative Agenda (a resolution not on the printed agenda), use the Imperative Form. Sponsor(s): Cohen Subject: [Summary Street Vacation, New Sidewalks, and Property Transfer - Michigan Street] The text is listed: Ordinance ordering the summary street vacation of portions of Michigan Street generally along Assessor's Parcel Block No. 4110, Lot No. 001 and Block No. 4111, Lot No. 004; establishing new official sidewalks on Michigan Street by amending Ordinance No. 1061, entitled "Regulating the Width of Sidewalks;" accepting a Public Works Order concerning the street vacation and establishment of new sidewalks; authorizing real property transfers and waiving the provisions of Administrative Code, Chapter 23; authorizing official acts in connection with this Ordinance, as defined herein; affirming the Planning Department's determination under the California Environmental Quality Act; adopting findings that the actions contemplated in this Ordinance are consistent with the General Plan, and the eight priority policies of Planning Code, Section 101.1. Signature of Sponsoring Supervisor:	Small Business Commission	Youth Commission	Ethics Commis	
Sponsor(s): Cohen Subject: [Summary Street Vacation, New Sidewalks, and Property Transfer - Michigan Street] The text is listed: Ordinance ordering the summary street vacation of portions of Michigan Street generally along Assessor's Parcel Block No. 4110, Lot No. 001 and Block No. 4111, Lot No. 004; establishing new official sidewalks on Michigan Street by amending Ordinance No. 1061; entitled "Regulating the Width of Sidewalks;" accepting a Public Works Order concerning the street vacation and establishment of new sidewalks; authorizing real property transfers and waiving the provisions of Administrative Code, Chapter 23; authorizing official acts in connection with this Ordinance, as defined herein; affirming the Planning Department's determination under the California Environmental Quality Act; adopting findings that the actions contemplated in this Ordinance are consistent with the General Plan, and the eight priority policies of Planning Code, Section 101.1. Signature of Sponsoring Supervisor:				Tours
Cohen Subject: [Summary Street Vacation, New Sidewalks, and Property Transfer - Michigan Street] The text is listed: Ordinance ordering the summary street vacation of portions of Michigan Street generally along Assessor's Parcel Block No. 4110, Lot No. 001 and Block No. 4111, Lot No. 004; establishing new official sidewalks on Michigan Street by amending Ordinance No. 1061, entitled "Regulating the Width of Sidewalks;" accepting a Public Works Order concerning the street vacation and establishment of new sidewalks; authorizing real property transfers and waiving the provisions of Administrative Code, Chapter 23; authorizing official acts in connection with this Ordinance, as defined herein; affirming the Planning Department's determination under the California Environmental Quality Act; adopting findings that the actions contemplated in this Ordinance are consistent with the General Plan, and the eight priority policies of Planning Code, Section 101.1.	· · ·	for on the printed agenda),	use the imperative i	urm.
Subject: [Summary Street Vacation, New Sidewalks, and Property Transfer - Michigan Street] The text is listed: Ordinance ordering the summary street vacation of portions of Michigan Street generally along Assessor's Parcel Block No. 4110, Lot No. 001 and Block No. 4111, Lot No. 004; establishing new official sidewalks on Michigan Street by amending Ordinance No. 1061, entitled "Regulating the Width of Sidewalks;" accepting a Public Works Order concerning the street vacation and establishment of new sidewalks; authorizing real property transfers and waiving the provisions of Administrative Code, Chapter 23; authorizing official acts in connection with this Ordinance, as defined herein; affirming the Planning Department's determination under the California Environmental Quality Act; adopting findings that the actions contemplated in this Ordinance are consistent with the General Plan, and the eight priority policies of Planning Code, Section 101.1.			· · ·	
[Summary Street Vacation, New Sidewalks, and Property Transfer - Michigan Street] The text is listed: Ordinance ordering the summary street vacation of portions of Michigan Street generally along Assessor's Parcel Block No. 4110, Lot No. 001 and Block No. 4111, Lot No. 004; establishing new official sidewalks on Michigan Street by amending Ordinance No. 1061, entitled "Regulating the Width of Sidewalks;" accepting a Public Works Order concerning the street vacation and establishment of new sidewalks; authorizing real property transfers and waiving the provisions of Administrative Code, Chapter 23; authorizing official acts in connection with this Ordinance, as defined herein; affirming the Planning Department's determination under the California Environmental Quality Act; adopting findings that the actions contemplated in this Ordinance are consistent with the General Plan, and the eight priority policies of Planning Code, Section 101.1. Signature of Sponsoring Supervisor:				
Ordinance ordering the summary street vacation of portions of Michigan Street generally along Assessor's Parcel Block No. 4110, Lot No. 001 and Block No. 4111, Lot No. 004; establishing new official sidewalks on Michigan Street by amending Ordinance No. 1061, entitled "Regulating the Width of Sidewalks;" accepting a Public Works Order concerning the street vacation and establishment of new sidewalks; authorizing real property transfers and waiving the provisions of Administrative Code, Chapter 23; authorizing official acts in connection with this Ordinance, as defined herein; affirming the Planning Department's determination under the California Environmental Quality Act; adopting findings that the actions contemplated in this Ordinance are consistent with the General Plan, and the eight priority policies of Planning Code, Section 101.1.		roperty Transfer - Michigan S	Street]	
Ordinance ordering the summary street vacation of portions of Michigan Street generally along Assessor's Parcel Block No. 4110, Lot No. 001 and Block No. 4111, Lot No. 004; establishing new official sidewalks on Michigan Street by amending Ordinance No. 1061, entitled "Regulating the Width of Sidewalks;" accepting a Public Works Order concerning the street vacation and establishment of new sidewalks; authorizing real property transfers and waiving the provisions of Administrative Code, Chapter 23; authorizing official acts in connection with this Ordinance, as defined herein; affirming the Planning Department's determination under the California Environmental Quality Act; adopting findings that the actions contemplated in this Ordinance are consistent with the General Plan, and the eight priority policies of Planning Code, Section 101.1.	The text is listed:			
	Ordinance ordering the summary street vacation of Block No. 4110, Lot No. 001 and Block No. 4111, Street by amending Ordinance No. 1061, entitled ' Order concerning the street vacation and establish waiving the provisions of Administrative Code, Cl Ordinance, as defined herein; affirming the Planni Quality Act; adopting findings that the actions com	, Lot No. 004; establishing ne "Regulating the Width of Side ment of new sidewalks; author hapter 23; authorizing official ng Department's determination templated in this Ordinance a	w official sidewalks ewalks;" accepting a prizing real property l acts in connection v on under the Californ	on Michigan Public Works transfers and vith this ia Environmental
For Clerk's Use Only	Signature of Spor	nsoring Supervisor:	IN/A	h
	For Clerk's Use Only	V.		ann ga a ga ann an an ann an ann an ann an

Print Form	1 and the second s
Introduction Form	PECELY EXVISORS
By a Member of the Board of Supervisors or Mayor	2018 SEP 11 : PM 4: 42
by a method of the board of supervisors of mayor	Time stamp 34
I hereby submit the following item for introduction (select only one):	or meeting date
1. For reference to Committee. (An Ordinance, Resolution, Motion or Charter Amendme	nt)
 2. Request for next printed agenda Without Reference to Committee. 	
3. Request for hearing on a subject matter at Committee.	· · · ·
4. Request for letter beginning :"Supervisor	inquiries"
5. City Attorney Request.	mquinos
6. Call File No. from Committee.	•
7. Budget Analyst request (attached written motion).	
 ✓ 8. Substitute Legislation File No. 180854 	
9. Reactivate File No.	
10. Topic submitted for Mayoral Appearance before the BOS on	
Please check the appropriate boxes. The proposed legislation should be forwarded to the fol	llowing:
Small Business Commission Vouth Commission	Commission
Planning Commission Building Inspection Commis	sion
Note: For the Imperative Agenda (a resolution not on the printed agenda), use the Imper	rative Form.
Sponsor(s):	
Cohen	
Subject:	· · · · · · · · · · · · · · · · · · ·
[Summary Street Vacation, New Sidewalks, and Property Transfer - Michigan Street]	
The text is listed:	<u>, and a second second</u>
Ordinance ordering the summary street vacation of portions of Michigan Street generally alon	Ų į
Block No. 4110, Lot No. 001 and Block No. 4111, Lot No. 004; quitclaiming the City's inter Michigan Street to the Port; establishing new official sidewalks on Michigan Street by amend	÷ 1
1061, entitled "Regulating the Width of Sidewalks;" accepting a Public Works Order concern	ning the street vacation
and establishment of new sidewalks; waiving the provisions of Administrative Code, Chapter	1
interdepartmental transfer of property; authorizing official acts in connection with this Ordina affirming the Planning Department's determination under the California Environmental Qual	
findings that the actions contemplated in this Ordinance are consistent with the General Plan,	
policies of Planning Code, Section 101.1	
Signature of Sponsoring Supervisor: Malia	ohen
For Clerk's Use Only	

Print Form	
Introduction Form	RECEIVED BOARD OF SUPERVISORS SAN FRANCISCO
By a Member of the Board of Supervisors or Mayor	2018 SEP - 4 PM 3: 37
I hereby submit the following item for introduction (select only one):	BY Time stamp
1. For reference to Committee. (An Ordinance, Resolution, Motion or Cha	rter Amendment).
2. Request for next printed agenda Without Reference to Committee.	
3. Request for hearing on a subject matter at Committee.	
4. Request for letter beginning :"Supervisor	inquiries"
5. City Attorney Request.	
6. Call File No. from Committee.	
7. Budget Analyst request (attached written motion).	
8. Substitute Legislation File No.	
9. Reactivate File No.	
10. Topic submitted for Mayoral Appearance before the BOS on	
Please check the appropriate boxes. The proposed legislation should be forwa	arded to the following:
Small Business Commission	Ethics Commission
Planning Commission Building Inspective	ection Commission
Note: For the Imperative Agenda (a resolution not on the printed agenda),	use the Imperative Form.
Sponsor(s):	
Cohen	
Subject:	· · · · · · · · · · · · · · · · · · ·
Michigan Street - Summary Street Vacation, New Sidewalks, and Property Tra	ansfer
The text is listed:	<u>a an mar a an a</u>
Ordinance ordering the summary street vacation of portions of Michigan Street Nos. 4110-001 and 4111-004; quitclaiming the City's interest in certain portion establishing new official sidewalks on Michigan Street by amending Ordinance Width of Sidewalks;" accepting a Department of Public Works Order concerni establishment of new sidewalks; waiving the provisions of Administrative Coc transfer of property; authorizing official acts in connection with this ordinance determination under the California Environmental Quality Act; adopting finding this ordinance are consistent with the General Plan and eight Priority Policies of making findings of public necessity, convenience, and welfare pursuant to Plan	ns of Michigan Street to the Port; e No. 1061, entitled "Regulating the ing the street vacation and le Chapter 23 for interdepartmental ; affirming the Planning Department's ngs that the actions contemplated in of Planning Code, Section 101.1; and
Signature of Sponsoring Supervisor:	Malie I
For Clerk's Use Only	· · · ·