### SoMa West Community Benefit District Management District Plan

For
A Property-Based
Community Benefit District
In the City and County of San Francisco

October 2018

Prepared By Urban Place Consulting Group, Inc.

### **Table of Contents**

# For the SoMa West Community Benefit District (District) San Francisco, California

#### **CONTENTS**

Section Number	Page Number
1. Management District Plan Summary	3
2. SoMa West Community Benefit District Boundaries	7-11
3. District Improvement and Activity Plan	12-14
4. Assessment Budget	15
5. Assessment Methodology	17-25
6. Governance	26
7. Implementation Timetable	26
8. Assessment Roll	27-53

#### Attachment

A. Engineer's Report

## Section 1 Management District Plan Summary

The name of the property-based Community Benefit District is the SoMa West Community Benefit District ("District"). The District is being established pursuant to the California Constitution and the Property and Business Improvement District Law of 1994, as amended and augmented by Article 15 of the San Francisco Business and Tax Regulations Code.

Developed by the SoMa West Steering Committee, the SoMa West Community Benefit District Management District Plan describes how the proposed SoMa West Community Benefit District will improve and convey special benefits to assessed parcels located within the District area. The District will provide activities, including Clean, Safe, and Beautiful, Marketing and Advocacy, and Administration. Each of the programs is designed to meet the goals of the District; to improve the safety of each individual assessed parcel within the District, to increase building occupancy and lease rates, to encourage new business development, and attract ancillary businesses and services for assessed parcels within the District.

Location	The SoMa West Community Benefit District consists of approximately 100 whole or partial blocks and approximately 2,700 parcels in the area south of Market Street. In general, the District is bounded by 5 <sup>th</sup> Street and 6 <sup>th</sup> Street on the east, Minna Street and Folsom Street on the north, South Van Ness Avenue and the U.S. Highway 101 Freeway on the west, and Townsend Street on the south. The District abuts two existing Community Benefit Districts; the Central Market Community Benefit District and Yerba Buena Community Benefit District.
Boundary	See Section 2, page 6 and map, pages 7-10.
Improvements, Activities, Services	<ul> <li>The SoMa West CBD will finance activities and improvements that will improve the District's environment for property owners, residents, workers, and visitors, which may include:</li> <li>Clean, Safe, and Beautiful</li> <li>A SoMa West CBD Safe Team to implement programs that may consist of, but are not limited to, the following:         <ul> <li>Bicycle patrol</li> <li>Vehicle patrol</li> <li>Foot patrol</li> <li>Security camera program</li> <li>Pedestrian &amp; bicycle safety</li> </ul> </li> <li>Clean and Beautiful Program to implement programs</li> </ul>

3

that may consist of, but are not limited to, the following:

- Sidewalk & gutter sweeping
- Sidewalk pressure washing
- Graffiti & handbill removal
- Trash removal
- Landscape programs
- Public space activation
- Public art programs

#### Marketing & Advocacy

Programs may consist of, but are not limited to, the following:

- Destination Marketing
- Branding
- Events
- Media Relations
- Advocacy
- Community Grants
- Website
- District Stakeholder Communications

#### Administration

Administrative staff oversees the District's services which are delivered seven days a week.

#### Contingency/Reserve/City Fees

An operating reserve is budgeted as a contingency for any payment of delinquencies, uncollectible assessments, Community Benefit District establishment and/or renewal efforts, and/or unforeseen budget adjustments.

#### **Budget**

EXPENDITURES	TOTAL BUDGET	% of Budget
Clean, Safe and Beautiful	\$3,129,103.00	78.90%
Marketing and Advocacy	\$300,000.00	7.56%
Administration	\$359,000.00	9.05%

	Contingency, Reserve, City Fees	\$177,812.0	00 4.48%			
	Total Expenditures	\$3,965,915.0	00 100.00%			
	REVENUES					
	Assessment Revenues	\$3,809,459.8	96.06%			
	Other Revenues (1)	\$156,455.	15 3.94%			
	Total Revenues	\$3,965,915.0	100.00%			
Method of Financing	Levy of assessments upon rebenefit from improvements a		specially			
Assessments	among the parcels based on property assessment variable building square footage, will Estimated annual maximum year of the district follow:	Annual assessments are based on program costs allocated among the parcels based on assessable footage. Two property assessment variables, parcel square footage and building square footage, will be used in the calculation. Estimated annual maximum assessment rates for the first year of the district follow:				
	Parcel Square Foot Assess  Building Square Foot Asses		\$0.19006 \$0.13015			
CPI Increase	Annual assessment increase the consumer price index (C may also increase based on The determination of annual rates will be subject to the ag Community Benefit District C	es may apply due PI). Total asses development in adjustments in a	sment revenue the District. assessment bMa West			
City Services	The City and County of San Francisco has established and documented the base level of pre-existing City services.  The District will not replace any pre-existing general City services.					
Collection	District assessments appear San Francisco City and Coul					
District Governance	The City may contract with a Association to provide the dathe services as provided for Plan.	non-profit Ownersy-day operation	ers' is and carry out			

District Formation	District formation requires submission of favorable petitions signed by property owners representing more than 30% of total assessments to be paid. Petitions are submitted to the San Francisco Board of Supervisors. If the 30% threshold is met, the City will conduct further hearings and mail ballots to all District property owners and the majority of ballots returned, as weighted by assessments to be paid, must be in favor of the District in order for the Board of Supervisors to consider approval.
Duration	The District will have a 15-year life beginning January 1, 2020 and ending December 31, 2034.

### Section 2 SoMa West Community Benefit District Boundaries

The SoMa West Community Benefit District consists of approximately 100 whole or partial blocks and approximately 2,700 parcels in the area south of Market Street. In general, the District is bounded by 5<sup>th</sup> Street and 6<sup>th</sup> Street on the east, Minna Street and Folsom Street on the north, South Van Ness Avenue and the 101 Freeway on the west, and Townsend Street on the south. The District abuts two existing Community Benefit Districts; the Central Market Community Benefit District and Yerba Buena Community Benefit District.

The District includes all parcels within the boundaries of:

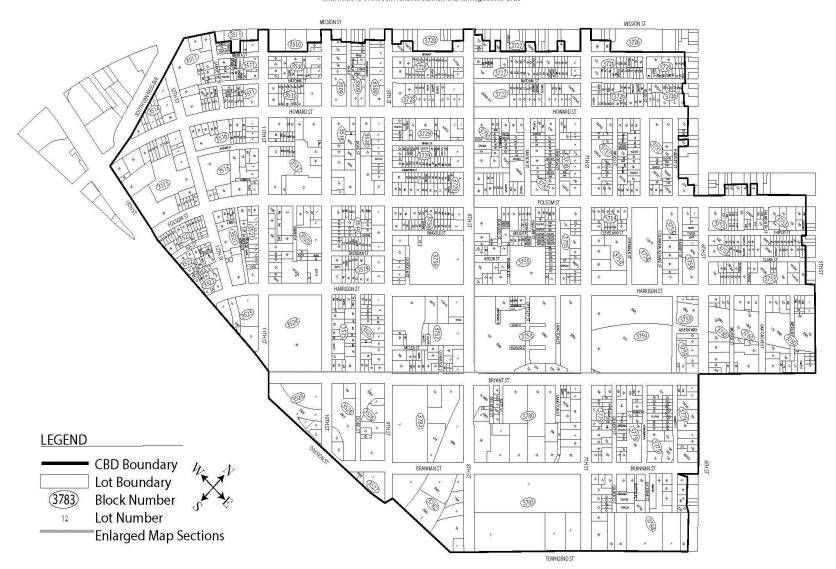
- South Van Ness Avenue from Mission Street to U.S. Highway 101 Freeway (east side only)
- U.S. Highway 101 Freeway from Van Ness Street to 9<sup>th</sup> Street (north side only)
- Townsend Street from 9<sup>th</sup> Street to 6<sup>th</sup> Street (north side only)
- 6<sup>th</sup> Street from Brannan Street to Interstate 80 Freeway (west side only)
- Interstate 80 Freeway from 6<sup>th</sup> Street to 5<sup>th</sup> Street (north side only)
- 5<sup>th</sup> Street from 80 Freeway to Harrison Street (west side only)
- APN's 3753-056, 3753-057, 3753-101, 3753-146, 3753-302, 3753-303, 3753-304 between Harrison Street and Folsom Street
- APN's along Folsom Street including: 3732-024, 3732-026, 3732-028, 3732-151, 3732-152
- APN's 3731-012, 3731-113, 3731-116, 3731-117, 3726-012, 3726-055, 3726-57A, 3726-098
   between Howard Street and Minna Street
- APN's along Minna Street, Grace Street and Washburn Street between 6<sup>th</sup> Street and Lafayette Street including: 3726-101, 3726-103, 3727-089, 3727-095, 3727-108, 3727-113, 3727-114, 3727-135, 3728-002, 3728-105 to 3728-116, 3728-171 to 3728-191, 3509-002, 3509-020, 3509-041, 3510-003, 3510-059, 3511-003, 3511-073, 3511-128 to 3511-130, 3511-119 to 3511-121, 3511-078, 3511-135 to 3511-137
- Mission Street from Lafayette Street to South Van Ness Avenue (south side only)

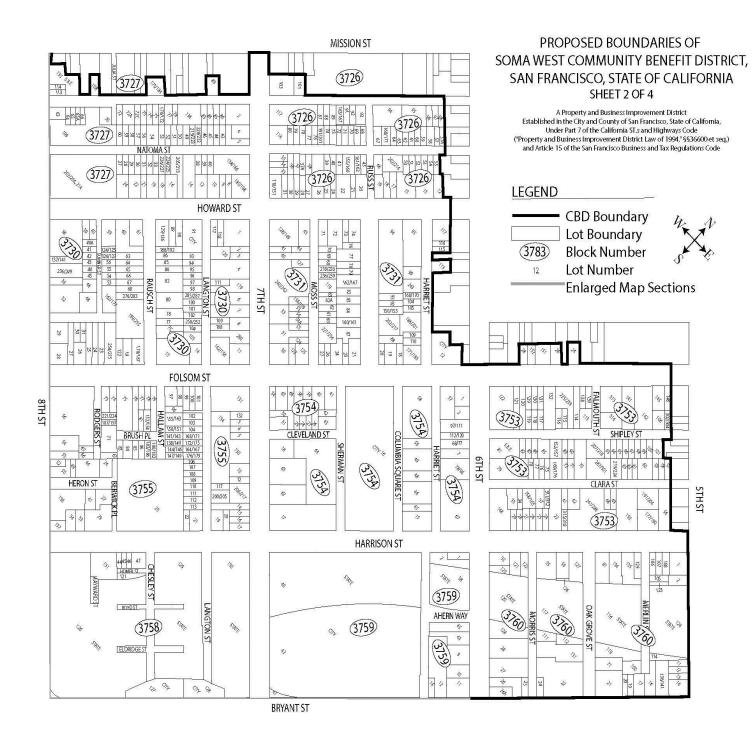
The District boundary is illustrated by the map on pages 8-11.

#### $\infty$

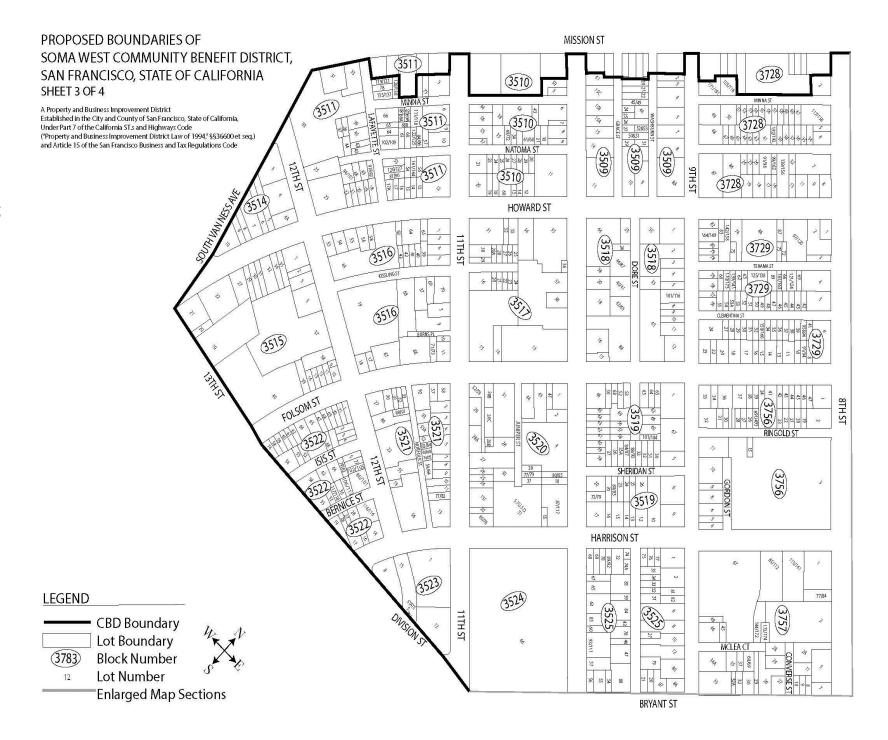
#### PROPOSED BOUNDARIES OF SOMA WEST COMMUNITY BENEFIT DISTRICT, SAN FRANCISCO, STATE OF CALIFORNIA SHEET 1 OF 4

A Property and Business Improvement District
Established in the City and County of San Francisco, State of California,
Under Part 7 of the California ST.s and Highways Code
("Property and Business Improvement District Law of 1994," §§36600 et seq.)
and Article 15 of the San Francisco Business and Tax Regulations Code

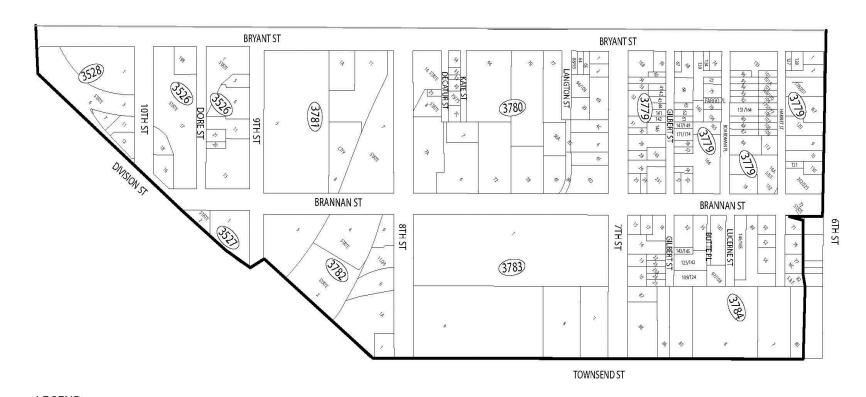


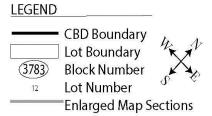






A Property and Business Improvement District
Established in the City and County of San Francisco, State of California,
Under Part 7 of the California STs and Highways Code
("Property and Business Improvement District Law of 1994," §§36600 et seq.)
and Article 15 of the San Francisco Business and Tax Regulations Code





\_

### Section 3 District Improvement and Activity Plan

#### **Process to Establish the Improvement and Activity Plan**

In the summer of 2017, the SoMa West Community Benefit District Steering Committee initiated a series of property owner meetings and a survey campaign to determine property owner interest in forming a Community Benefit District that would levy assessments to fund enhanced improvements and activities. The primary needs as determined by the parcel owners were: safety/security, cleaning, beautification, marketing, advocacy, and administration. All of the services provided, such as the security work provided by the Safe Team and the cleaning work provided by the Clean Team, are services that are over and above the City's baseline of services and are not provided by the City.

Due to their unique nature of focusing on the particular needs of each assessed parcel within the District, these special services provide particular and distinct benefits to each of the assessed parcels within the District. Each of the services provided by the District are designed to meet the needs of the retail, education, religious, parking, publicly-owned, office, residential, and live-work parcels that make up the District and provide special benefit to each of the assessed parcels. The services are provided only to the assessed parcels and are not provided to parcels outside the District.

The total improvement and activity plan budget for the District in 2020 is projected at \$3,965,915. Of the total budget, \$3,809,459.85 is attributable to providing special benefits and is therefore funded by property assessments. General benefit from the District budget is calculated to be \$156,455.15 and is not funded by assessment revenue from District parcels. The costs of providing each of the budget components was developed from actual experience obtained in providing these same services in other Community Benefit Districts. Actual service hours and frequency may vary in order to match varying District needs over the fifteen-year life of the District. A detailed operation deployment for 2020 is available from the property owner's association. The budget is made up of the following components:

#### Clean, Safe and Beautiful

#### Safe Team Program

The Safety Program will provide security services for the individual parcels located within the District in the form of patrolling bicycle personnel, walking patrols and/or vehicle patrols. Additionally, a security camera program will be explored. The purpose of the Safe Team Program is to prevent, deter and report illegal activities taking place on the streets, sidewalks, storefronts, parking lots and public alleys. The presence of the Safe Team Program is intended to deter such illegal activities as vandalism, graffiti, narcotic use or sales, public urination, trespassing, drinking in public, prostitution, illegal panhandling, unpermitted vending, and illegal dumping. The Program will supplement, not replace, other ongoing police, security and patrol efforts within the District. The Safe Team Program will only provide its services within the District boundaries. The special benefit to parcels from these services is increased commercial activity which directly relates to increased building occupancy and customer usage. A District that is perceived as unsafe deters pedestrian and commercial activity.

#### Clean and Beautiful Program

In order to consistently deal with cleaning issues, a Clean and Beautiful Program will provide a multidimensional approach consisting of the following elements. The clean team will only provide service to properties within District boundaries. The special benefit to parcels from these services is increased commercial activity which directly relates to increases in lease rates and customer usage. Services may include, but are not limited to, the following:

- Sidewalk Cleaning: Uniformed, radio equipped personnel sweep litter, debris and refuse from sidewalks and gutters of the District. District personnel may pressure wash the sidewalks. Paper signs and handbills that are taped or glued on property, utility boxes, poles and telephones are removed. Clean sidewalks support an increase in commerce and provides a special benefit to each individually assessed parcel in the district.
- Sidewalk Pressure Washing: District personnel may pressure wash the sidewalks. Clean sidewalks support an increase in commerce and provides a special benefit to each individually assessed parcel in the district.
- **Trash Collection**: Collector truck personnel collect trash from sidewalk trash receptacles as needed. They are also dispatched to collect stolen shopping carts and large bulky items illegally dumped in the District.
- **Graffiti Removal**: Painters remove graffiti by painting, using solvent and pressure washing. The District maintains a zero-tolerance graffiti policy. An effort is made to remove all tags within 24 hours on weekdays.
- Landscape Maintenance: Weeding of District tree wells and sidewalk cracks.
- Public Space Activation: A program to activate public spaces in the District may be developed.
- Art in Public Places Program: A program of temporary and permanent art, including performing art, may be developed.

The Clean Team will only operate within District boundaries. The special benefit to assessed parcels from these services is increased commercial activity, which directly relates to increased building occupancy and customer usage. Dirty and unclean sidewalks deter pedestrians and commercial activity.

#### **Marketing and Advocacy**

In order to communicate the changes that are taking place in the SoMa West Community Benefit District and to enhance the positive perception of SoMa West parcels, a professionally developed marketing and communication program will be created. This is a special benefit because it works to improve the positive perception of the District. Decisions on where to shop, eat, work, and live are largely based on a perception of the place. The special benefit to District assessed parcels from these services is increased commercial activity which directly relates to increases in lease rates and enhanced commerce.

The programs below are being considered, but are not limited to, the following:

- Destination Marketing
- Branding
- Events
- Media Relations
- Advocacy
- Community Grants
- Website
- District Stakeholder Communications

#### Administration

The improvements and activities are managed by a professional staff that requires centralized administrative support. Administration staff oversees the District's services which are delivered seven days a week. Administration staff actively works on behalf of the District parcels to ensure that City and County services and policies support the District. Included in this item are office expenses, professional services, organizational expenses such as insurance, the cost to conduct a yearly financial review. District funds from Administration may be used for renewing the District and/or repaying costs of establishing the District.

A well-managed District provides necessary Community Benefit District program oversight and guidance that produces higher quality and more efficient programs. Administration staff implement the programs and services of the District. The special benefit to assessed parcels from these services is increased commercial activity, which directly relates to increased building occupancy and enhanced commerce.

#### Contingency/Reserve/City Fees

An operating reserve is budgeted as a contingency for any payment of delinquencies, uncollectible assessments, Community Benefit District renewal efforts, and/or unforeseen budget adjustments. District funds from Contingency/Reserve/City Fees may be used for establishing and/or renewing the District.

### Section 4 SoMa West CBD Assessment Budget

#### **Fifteen-Year Operating Budget**

A projected fifteen-year operating budget for the SoMa West Community Benefit District is provided below. The projections are based upon the following assumptions:

Annual assessment increases may increase due to changes to the consumer price index (CPI). Assessments may also increase based on development in the District. The determination of annual adjustments in assessment rates will be subject to the approval of the SoMa West Community Benefit District Owners' Association. The projections below illustrate a 3% CPI annual increase as an example for all budget items for the purpose of this Management District Plan. Assessment rates may increase more than 3% if the CPI annual increase is more than 3%.

The cost of providing programs and services also may vary depending on the market cost for those programs and services. Expenditures may require adjustment up or down to continue the intended level of programs and services. The Owners' Association shall have the right to reallocate up to 10% by line item of the budget allocation within the budgeted categories. Any change will be subject to approval by the Owners' Association board of directors and submitted to the City and County of San Francisco within the CBD's annual planning report, pursuant to Section 36650 of the California Streets and Highways Code. The overall budget shall remain consistent with this Management District Plan. Each assessed parcel's assessment is no greater than its proportionate share of the special benefits received.

Budget Category	2020	2021	2022	2023	2024	2025	2026	2027
Clean, Safe, & Beautiful	\$3,129,103.00	\$3,222,976.09	\$3,319,665.37	\$3,419,255.33	\$3,521,832.99	\$3,627,487.98	\$3,736,312.62	\$3,848,402.00
Marketing & Advocacy	\$300,000.00	\$309,000.00	\$318,270.00	\$327,818.10	\$337,652.64	\$347,782.22	\$358,215.69	\$368,962.16
Administration	\$359,000.00	\$369,770.00	\$380,863.10	\$392,288.99	\$404,057.66	\$416,179.39	\$428,664.77	\$441,524.72
Contingency/Reserve/City Fees	\$177,812.00	\$183,146.36	\$188,640.75	\$194,299.97	\$200,128.97	\$206,132.84	\$212,316.83	\$218,686.33
Total Budget	\$3,965,915.00	\$4,084,892.45	\$4,207,439.22	\$4,333,662.40	\$4,463,672.27	\$4,597,582.44	\$4,735,509.91	\$4,877,575.21
Less General Benefit	\$156,455.15	\$161,148.80	\$165,983.27	\$170,962.77	\$176,091.65	\$181,374.40	\$186,815.63	\$192,420.10
Assessable Budget	\$3,809,459.85	\$3,923,743.65	\$4,041,455.95	\$4,162,699.63	\$4,287,580.62	\$4,416,208.04	\$4,548,694.28	\$4,685,155.11
	2028	2029	2030	2031	2032	2033	2034	
Clean, Safe, & Beautiful	\$3,963,854.06	\$4,082,769.68	\$4,205,252.77	\$4,331,410.36	\$4,461,352.67	\$4,595,193.25	\$4,733,049.05	
Marketing & Advocacy	\$380,031.02	\$391,431.96	\$403,174.91	\$415,270.16	\$427,728.27	\$440,560.11	\$453,776.92	
Administration	\$454,770.46	\$468,413.57	\$482,465.98	\$496,939.96	\$511,848.16	\$527,203.60	\$543,019.71	
Contingency/Reserve/City Fees	\$225,246.92	\$232,004.33	\$238,964.46	\$246,133.39	\$253,517.39	\$261,122.92	\$268,956.60	
Total Budget	\$5,023,902.47	\$5,174,619.54	\$5,329,858.13	\$5,489,753.87	\$5,654,446.49	\$5,824,079.88	\$5,998,802.28	
Less General Benefit	\$198,192.70	\$204,138.48	\$210,262.64	\$216,570.52	\$223,067.63	\$229,759.66	\$236,652.45	
Assessable Budget	\$4.825.709.76	\$4.970.481.06	\$5.119.595.49	\$5.273.183.35	\$5.431.378.85	\$5.594.320.22	\$5.762.149.83	

<sup>\*</sup> Other non-assessment funding to cover the cost associated with general benefit.

#### **Future Development**

The above table is based on the district's current development status and does not account for possible increases to assessments due to changes to the parcel characteristics that are used to allocate special benefits (e.g., building square footage). The amount of each parcel's assessment will depend on the existing assessment rates as well as the specific characteristics of the parcel, as explained in further detail below in Section 5. Each parcel will be assessed on a prorated basis from the date it receives a temporary and/or permanent certificate of occupancy. Thus, changes to a parcel may result in corresponding revisions to the assessments. Over time the total assessments levied in the district likely will increase as parcels are developed.

### Section 5 Assessment Methodology

#### General

This Management District Plan provides for the levy of assessments to fund services and activities that specially benefit real property in the SoMa West CBD. These assessments are not taxes for the general benefit of the City, but are assessments on the parcels in the District that are receiving special benefits.

#### **Assessment Factors**

Each parcel's special benefit is calculated by examining two factors: parcel square footage and building square footage. Parcel square footage is relevant to the highest and best use of a property and will reflect street-level services and the long term value implications of the services provided. Building square footage is relevant to the current use of a property and is utilized to measure additional demand for services that is not captured by lot size, and to reflect short and medium term special benefits. The district will provide services in a manner that results in special benefits to parcels both over the long term and over the short/medium term. Thus, fifty percent (50%) of the District budget is allocated to parcel square footage and fifty percent (50%) to building square footage.

**Parcel square footage** is defined as the total amount of area within the borders of the parcel. The borders of a parcel are defined on the San Francisco City and County Assessor parcel maps.

**Building square footage** is defined as the total building square footage as determined by the outside measurements of a building.

#### **Special Benefit Analysis**

All special benefits derived from the assessments outlined in this report are for property-related activities that are specifically intended for and directly benefitting each individual assessed parcel in the SoMa West CBD. The special benefit must affect the individual assessable parcel in a way that is particular and distinct from its effect on other parcels and that real property in general and the public at large do not share. No parcel's assessment shall be greater than the special benefits received.

Streets and Highways Code Section 36601(e) states that "Property and business improvement districts formed throughout this state have conferred special benefits upon properties and businesses within their districts and have made those properties and businesses more useful by providing the following benefits: (1) Crime reduction. A study by the Rand Corporation has confirmed a 12-percent reduction in the incidence of robbery and an 8-percent reduction in the total incidence of violent crimes within the 30 districts studied. (2) Job creation. (3) Business attraction. (4) Business retention. (5) Economic growth. (6) New investments."

The SoMa West CBD's goal is to fund activities and improvements to provide a cleaner, safer and more attractive and economically vibrant environment as outlined in Section B. The goal of improving the economic vitality is to improve the safety, cleanliness, appearance, and economic development of each individual specially benefitted parcel in an effort to increase commerce, to increase building occupancy and lease rates and to attract more customers, employees, tenants and investors.

Each parcel will specially benefit from:

- Cleaner sidewalks, streets and common areas
- Real and perceived public safety improvements
- Greater pedestrian traffic
- Enhanced rental incomes
- Improved business climate
- New business and investment
- Well-managed CBD programs and services

Specifically, each parcel specially benefits from the SoMa West CBD activities as defined below.

#### Clean, Safe, and Beautiful

The enhanced safety activities make the area safer which attracts more businesses, customers, and residents, and ultimately private investment. When business location decisions are made, "lower levels of public safety lead to increased uncertainty in decision making and can be perceived as a signal of a socio-institutional environment unfavorable for investment." Uncertainty affects the investment environment in general. But in particular, it increases the fear of physical damage to investment assets (or to people) or their returns...Almost universally, places with lower crime rates are perceived as more desirable." Once economic investment occurs within the district, pedestrian traffic and commercial

<sup>&</sup>lt;sup>1</sup> "Accelerating economic growth and vitality through smarter public safety management" IBM Global Business Services Executive Report, September 2012, pg. 2

activity will increase. The special benefit to assessed parcels from these services is the likelihood of increased lease rates and tenant occupancy due to the increase of commercial activity and an increase in customers that follow from having a safer environment.

The cleaning activities specially benefit each assessed parcel within the SoMa West CBD by providing a clean and aesthetically appealing environment. This is achieved through sidewalk sweeping and power washing, removing litter and graffiti, and trash removal. These activities create the environment needed to achieve the CBD's goals. Sidewalks that are dirty and unclean, particularly from homeless activities, deter pedestrians and commercial activity.

In addition, the beautification activities specially benefit each assessed parcel by providing maintained landscaped corridors and art in public places. These activities create the environment needed to achieve the CBD's goals.

#### Marketing and Advocacy

These activities are tied to and will specially benefit each individual parcel by encouraging business development and investment that generates customer traffic, which directly relates to increases in commercial activity, filling of vacant storefronts and offices and ultimately, increased lease rates for retail and office space. This is a special benefit to the District because it works to improve the positive perception of the District. Decisions on where to shop, eat or attend events are largely based on a perception of the place. If these activities were not communicated it would be a deterrent to pedestrian traffic, business and commerce.

#### Administration

The SoMa West CBD requires a professional staff to properly manage programs, communicate with stakeholders and provide leadership. Each parcel will specially benefit from the SoMa West CBD Administration staff that will ensure that the SoMa West CBD services are provided and deployed as specifically laid out in this Engineer's Report and will provide leadership to represent the community with one clear voice.

#### Contingency/Reserve/City Fees

The SoMa West CBD services and activities include a contingency, reserve fund, and city fee collection fund that will allow the administration staff to allocate assessment revenues to activities that may have cost overruns or to cover unforeseen expenses. These are necessary to carry out the CBD activities that specially benefit each assessed parcel.

#### Special Benefit Conclusion

Based on the special benefits each assessed parcel receives from the SoMa West CBD activities, we conclude that each of the proposed activities provides special benefits to the real property within the district and that each parcel's assessment is in direct relationship to and no greater than the special benefits received.

The special benefit to parcels from the proposed SoMa West CBD activities and improvements described in this report are equal to the total amount of the proposed assessment. Each individual assessed parcel's assessment does not exceed the reasonable cost of the proportionate special benefit it receives from the SoMa West CBD activities.

#### **General Benefit Analysis**

As required by the State Constitution Article XIIID Section 4(a), the general benefits of an assessment district must be quantified and separated out so that the cost of the activities that are attributed to general benefit are deducted from the cost assessed against each specially benefitted parcel. General benefits are benefits from the SoMa West CBD activities and improvements that are not special in nature, are not "particular and distinct" and are not over and above the benefits that other parcels receive. This analysis will evaluate and determine the level of general benefits that (1) parcels inside of the SoMa West CBD, (2) parcels outside of the SoMa West CBD, and (3) the public at large may receive.

#### General Benefit to Parcels Inside the SoMa West CBD

The SoMa West CBD provides funds for activities and improvements that are designed and created to provide special benefits to each individually assessed parcel within the District. Each individual assessed parcel will specially benefit from the cleaner and safer public rights-of-way and increased economic activity, thus 100% of the benefits conferred on these parcels are distinct and special in nature and that 0% of the SoMa West CBD activities provide a general benefit to parcels in the District boundary.

#### General Benefit to Parcels Outside of the SoMa West CBD

All the SoMa West CBD activities and improvements are provided solely to each of the individual assessed parcels in the SoMa West CBD boundary. Each of the CBD activities is provided to the public right-of-ways (streets, sidewalks) adjacent to all specially benefitted parcels or tenants in the SoMa West CBD. None of the surrounding parcels will directly receive any of the SoMa West CBD activities. Any benefits these parcels may receive are incidental to providing special benefits to the assessed parcels, and thus any cost associated to the incidental benefits are not reduced from the cost of providing special benefit.

#### General Benefit to the Public At Large

In addition to general benefit analysis to the parcels outside of the SoMa West CBD boundary, there may be general benefits to the public at large, i.e., those people that are either in the SoMa West CBD boundary and not specially benefitted from the activities, or people outside of the SoMa West CBD boundary that may benefit from the SoMa West CBD activities. In the case of the SoMa West CBD, the public at large are those people that are within the SoMa West CBD boundary that do not pay an assessment and do not specially benefit from the SoMa West CBD activities.

To calculate the general benefit the public at large may receive we determine the percentage of each SoMa West CBD activity budget that may benefit the general public. In this case, the Marketing and Advocacy activities are tailored to benefit and promote each assessed parcel and are not intended to benefit the general public. Administration and Contingency/Reserve activities are to provide daily management of the SoMa West CBD solely for the benefit of the assessed parcels, and are not intended to benefit the general public. If there are any public benefits, they are incidental and collateral to providing special benefits to the assessed parcels.

By contrast, the Clean, Safe and Beautiful activities may benefit the general public to some degree, as the general public may appreciate the enhanced level of maintenance and security as it passes through the SoMa West CBD. To quantify this, we first determine a general benefit factor for the Clean, Safe

and Beautiful activities. The general benefit factor is a unit of measure that compares the special benefit that the assessed parcels receive compared to the general benefit that the general public receives. To determine the general benefit factor, we used previous districts that conducted intercept surveys in San Francisco (Union Square and West Portal) and Los Angeles (Historic Downtown, Leimert Park, Arts District, Downtown Industrial, Fashion District, and Sherman Oaks). The intent of the surveys was to determine what percentage of the general public was just passing through the district without any intent to engage in commercial activity. The surveys concluded that on average 1.4% of the respondents were within the district boundary with no intent to engage in any business activity. Here, since the SoMa West CBD is designed to promote a business and residential climate that encourages development. investment, and commerce, it follows that the benefits received by these pedestrians do not translate to a special benefit to the assessed parcels. In other words, based on the results of these surveys it is reasonable to conclude that 1.4% of Clean, Safe and Beautiful activities provide general benefits. However, to be conservative and to account for any variance in district type, size and services provided, we applied a 5% general public benefit factor to account for these variances. The general benefit factor is then multiplied by the District activity's budget to determine the overall general benefit for the Clean, Safe and Beautiful activities. The following table illustrates this calculation.

	Α	В	С
ACTIVITY	Budget Amount	Relative Benefit Factor	General Benefit Allocation (A x B)
Clean, Safe and Beautiful	\$3,129,103	5.00%	\$156,455

This analysis indicates that \$156,455 of the Clean, Safe and Beautiful activities may be attributed to general benefit to the public at large, and must be raised from sources other than special assessments.

#### Total General Benefits

Using the sum of the three measures of general benefit described above, we find in year one that \$156,455 (5.0% of the Clean, Safe and Beautiful budget, which is equal to 3.94% of the total SoMa West CBD budget) may be general in nature and will be funded from sources other than special assessments.

#### **Calculation of Assessments**

The proportionate special benefit derived by each identified parcel shall be determined in relationship to the special benefits provided by the services across the entire District. The proposed services are narrowly defined to confer a particular and distinct benefit to the parcels within the District. To pay for these special benefits, these parcels will be assessed at a rate that covers each parcel's proportionate share of the special benefits received. Only special benefits are assessable and these benefits must be separated from any general benefits. The Engineer's Report has calculated that 3.94% of the benefits provided by the District are general in nature, and cannot be paid for with assessments. Assessments will cover the remaining 96.06% of the CBD budget. (See page 13 of the Engineer's Report for discussion of general and special benefits.)

#### **Assessable Footage**

Parcel Square Footage	10,021,484
Building Square Footage	14,634,456

#### **Benefit Zones**

Article XIIID of the California Constitution requires that special assessments be levied according to the special benefit each individual parcel receives from the improvements. In order to match assessments to special benefits, the levels of appropriate service delivery were determined by analyzing the current conditions of the district and quantifying the amount of clean and safe services that are needed to be delivered to parcels, and projecting future needs over the term of the District, in order to produce a common level of safety and cleanliness for each parcel throughout the District. It was determined that all parcels within the District will be assessed using the same assessment method and rate structure.

#### **Assessments**

Based on the special benefit factors and assessment methodology discussed in the Engineer's Report on page 18, parcel square footage, building square footage and the proposed budget, the following illustrates the first year's maximum annual assessment:

Parcel Square Foot Assessment Rate	\$0.19006
Building Square Foot Assessment Rate	\$0.13015

#### **Assessment Rate Calculation**

The assessment rate is determined by the following calculation:

Total Assessment Budget = \$3,809,459.85 Assessment budget allocated to parcel square footage @ 50% = \$1,904,729.93 Assessment budget allocated to building square footage @ 50% = \$1,904,729.93

Parcel Square Footage Assessment Rate-Assessment budget \$1,904,729.93 / 10,021,484 parcel sq ft = \$0.19006

Building Square Footage Assessment Rate-Assessment budget \$1,904,729.93 / 14,634,456 building sq ft = \$0.13015

#### **Sample Parcel Assessment**

To calculate the assessment for a parcel with 5,000 square feet of parcel footage and 5,000 square feet of building, multiply the parcel square footage (5,000) by the assessment rate (\$0.19006) = \$950.30 +multiply the building square footage (5,000) by the assessment rate (\$0.13015) = \$650.75 =Initial annual parcel assessment \$1,601.05.

#### **Maximum Annual Assessment Adjustments**

The cost of providing programs and services may vary depending on the market cost for those programs and services. Expenditures may require adjustment up or down to continue the intended level of programs and services. Assessments may be subject to annual increases not to exceed the Consumer Price Index (CPI) for any given year. Assessments may also increase based on development in the District. The determination of annual adjustments in assessment rates will be subject to the approval of the SoMa West Community Benefit District Owners' Association. Any change will be approved by the Owners' Association Board of Directors and submitted to the City within its annual planning report, pursuant to Section 36650 of the California Streets and Highways Code.

As an example, the projections below illustrate a maximum 3% CPI annual increase for all assessment rates. Assessment rates may increase more than 3% if the CPI increases above 3%.

#### **Maximum Assessment Table**

Г								
	2020	2021	2022	2023	2024	2025	2026	2027
Parcel Square								
Footage	\$0.19006	\$0.19576	\$0.20163	\$0.20768	\$0.21391	\$0.22033	\$0.22694	\$0.23375
Building								
Square Footage	\$0.13015	\$0.13405	\$0.13808	\$0.14222	\$0.14648	\$0.15088	\$0.15541	\$0.16007
	2028	2029	2030	2031	2032	2033	2034	
Parcel Square								
Footage	\$0.24076	\$0.24799	\$0.25542	\$0.26309	\$0.27098	\$0.27911	\$0.28748	
Building								
Square Footage	\$0.16487	\$0.16982	\$0.17491	\$0.18016	\$0.18556	\$0.19113	\$0.19686	

#### **Budget Adjustments**

Any annual budget surplus will be rolled into the following year's District budget. The budget will be set accordingly, within the constraints of the Management District Plan to adjust for surpluses that are carried forward. District funds may be used for renewal of the District. Funds from an expired District shall be rolled over into the new District if one is established, or returned to the property owners if one is not established, in accordance with Streets and Highways Code section 36671. District rollover funds may be spent on renewal.

If an error is discovered on a parcel's assessed square footages or building square footages, the District may investigate and correct the assessed footages after confirming the correction with the San Francisco City and County Assessor Data. The correction will be made in accordance with the assessment methodology and may result in an increase or decrease to the parcel's assessment.

#### **Future Development**

The above table is based on the District's current development status and does not account for possible increases to assessments due to changes in parcel characteristics that are used to allocate special benefits (e.g., building square footage). The amount of each parcel's assessment will depend on the existing assessment rates as well as the specific characteristics of the parcel, as explained in further detail above in Section 4. Each parcel will be assessed on a prorated basis from the date it receives a temporary and/or permanent certificate of occupancy. Thus, changes to a parcel may result in corresponding revisions to the assessments. Over time the total assessments levied in the district likely will increase as parcels are developed.

Parcels that experience a change in building square footage need to notify the District of changes.

#### **Assessment Roll Corrections**

A property owner who believes that the assessment roll contains an error (for example, if it overstates the amount of assessable square footage) may submit a written request for review to the Owners' Association prior to April 1 of each year. Corrections shall be limited to the current assessment year and will not be considered for prior years.

#### **Time and Manner for Collecting Assessments**

As provided by State Law, the District assessment will appear as a separate line item on the annual San Francisco County property tax bills, or by a special manual bill prepared by the District and either paid in one lump sum or in two equal installments. Laws for enforcement and collection of property taxes also apply to the SoMa West CBD assessment.

#### **Disestablishment**

Each year that the SoMa West Community Benefit District is in existence, there will be a 30-day period during which property owners will have the opportunity to request disestablishment of the CBD. This 30-day period begins each year on the anniversary of the date the CBD was established. Within that 30-day period, if a written petition is submitted by the owners of real property who pay 50% or more of the assessments levied, the Board of Supervisors shall convene a hearing on whether to disestablish the district by:

A majority of the Board of Supervisors (six members) may initiate disestablishment at any time based on misappropriation of funds, malfeasance, or violation of law in connection with management of the district.

A supermajority (eight members) of the Board of Supervisors may initiate disestablishment proceedings for any reason. All outstanding bonds, financing leases, or similar obligations of the City payable from or secured by the CBD assessment must be paid prior to disestablishment of the CBD.

#### **Bond Issuance**

The District will not issue Bonds.

#### Public Property Assessments

Proposition 218 provides that no parcel can be assessed for more than its fair share of special benefits, including public property. All publicly-owned parcels, including parcels owned by the State of California and City and County of San Francisco, will pay their proportional share of costs based on the special benefits conferred to those individual parcels. These parcels specially benefit from District programs that provide an enhanced sense of safety and cleanliness which makes employees and visitors feel safe and increased use which translates into fulfilling their public service mission. Publicly-owned parcels also benefit from District programs which increase exposure and awareness of District amenities which in turn work to provide greater pedestrian traffic and increased use. The publicly-owned parcels and their assessments within the District boundary are listed below.

Parcel #	Site address	Property Owner	Total Asmt	%
3509 008A	1314 HOWARD	SFCC	\$9,087.92	0.24%
	V1440			
3520 051	HARRISON	S F UNIFIED SCHOOL DISTRICT	\$14,227.27	0.37%
3523 005		CALIF STATE STATE LANDS COMM	\$13.11	0.00%
3526 001	1111 BRYANT	CALIF STATE - STATE LANDS	\$4,988.06	0.13%
3526 017	384 DORE	CALIF STATE - STATE LANDS	\$14,216.84	0.37%
3527 002	0	CALIF STATE - STATE LANDS	\$1,012.47	0.03%
3528 003		CALIF STATE STATE LANDS COMM	\$10,928.53	0.29%
3727 135	0	PAC GAS & ELECTRIC CO TAX DEPARTMENT	\$1,900.08	0.05%

3730 091	1129 HOWARD	RECREATION AND PARK DEPARTMENT	\$1,781.67	0.05%
3731 012	1004 FOLSOM	RECREATION AND PARK DEPARTMENT	\$2,494.60	0.07%
3731 240	255 7th St.	REDEVELOPMENT AGENCY OF CCS1 SO VAN NESS AVE	\$1,513.36	0.04%
3753 313	935 FOLSOM	SFCC	\$3,888.90	0.10%
3754 016	0	RECREATION AND PARK DEPARTMENT	\$20,906.54	0.55%
3754 062	375 07TH	SAN FRANCISCO UNIFIED SCHOOL	\$5,071.95	0.13%
3754 063	349 07TH	S F UNIFIED SCHOOL DISTRICT	\$4,792.69	0.13%
3754 064	45 CLEVELAND	SAN FRANCISCO UNIFIED SCHOOL	\$10,441.78	0.27%
3755 010	0	CITY PROPERTY	\$759.88	0.02%
3758 126	0	CALIF STATE - STATE LANDS	\$79,724.04	2.09%
3758 127	0	CITY PROPERTY	\$3,159.64	0.08%
3758 128	0	CITY PROPERTY	\$2,685.04	0.07%
3758 129	0	CALIF STATE - STATE LANDS	\$16,972.77	0.45%
3758 130	450 7TH ST	CALIF STATE - STATE LANDS	\$16,877.54	0.44%
3759 038	0	STATE PROPERTY DEPT OF GENERAL SERVICES	\$5,321.81	0.14%
3759 040	1009 HARRISON	CALIF STATE - STATE LANDS	\$24,589.24	0.65%
3759 041	0	CALIF STATE - STATE LANDS	\$370.63	0.01%
3759 042	425 07TH	CITY PROPERTY	\$112,403.94	2.95%
3759 043	450 06TH	SFCC	\$1,667.13	0.04%
3760 116	0	CALIF STATE - STATE LANDS	\$8,703.06	0.23%
3760 117	0	CALIF STATE - STATE LANDS	\$7,469.54	0.20%
3760 120	0	CALIF STATE - STATE LANDS	\$5,473.86	0.14%
3760 124	0	CALIF STATE - STATE LANDS	\$7,830.66	0.21%
3779 031	555 7TH	SFCC	\$1,192.81	0.03%
3779 032	555 7TH	SFCC	\$6,040.78	0.16%
3779 042	555 07TH	SFCC	\$356.37	0.01%
3779 043	555 07TH	SFCC	\$356.37	0.01%
3779 044	555 07TH	SFCC	\$356.37	0.01%
3779 141	555 07TH	SFCC	\$356.37	0.01%
3780 014	501 08TH	STATE PROPERTY	\$3,819.16	0.10%
3781 007	522 08TH	CALIF STATE - STATE LANDS	\$8,464.53	0.22%
3781 008	934 BRANNAN	CITY PROPERTY	\$7,462.41	0.20%
3782 002	0	CALIF STATE - STATE LANDS	\$10,453.56	0.27%
3782 004	0	CALIF STATE - STATE LANDS	\$7,507.55	0.20%
			\$447,640.83	11.75%

### Section 6 Governance

The City and County of San Francisco may contract with a non-profit organization to provide the day-to-day operations of the SoMa West Community Benefit District. The non-profit organization will act as the Owners' Association and governing board for the SoMa West Community Benefit District. The role of the Owners' Association is consistent with similar Community Benefit Districts and management organizations throughout California. The Owners' Association determines budgets, assessment adjustments and monitors service delivery.

The SoMa West Community Benefit District Owners' Association Board of Directors will represent a cross section of property owners found throughout the district. The goal and spirit of the board's composition is to have a majority of property owners, but also include representatives from businesses, and governments that pay Community Benefit District assessments. At least 50% of the Board members will be property owners that pay an assessment and, per City requirements, at least 20% of the members be non-property-owning business owners within the District boundary. A nominating committee develops an annual slate of board nominations, and nominations are voted on at an annual meeting of SoMa West Community Benefit District property owners.

### Section 7 Implementation Timetable

The SoMa West Community Benefit District is expected to be established and begin implementation of the Management District Plan on January 1, 2020. The SoMa West Community Benefit District will have a fifteen-year life through December 31, 2034.

In order for the SoMa West Community Benefit District to meet the service begin date of January 1, 2020, the formation need to adhere to the following schedule:

Formation Schedule	<u>Dates</u>
Petitions distributed to property owners	February 2018
Campaign to obtain signed petitions	February – October 2018
Board of Supervisors adopts Resolution	October 2018
Assessment ballots mailed to property owners	October - November 2018
Board of Supervisors holds public hearing and tabulates ballots	December 2018

# Section 8 Assessment Roll

Parcel #	Site address	Property Owner	Total Asmt	%
3509 008A	1314 HOWARD	SFCC	\$9,087.92	0.24%
	V1440			
3520 051	HARRISON	S F UNIFIED SCHOOL DISTRICT	\$14,227.27	0.37%
3523 005		CALIF STATE STATE LANDS COMM	\$13.11	0.00%
3526 001	1111 BRYANT	CALIF STATE - STATE LANDS	\$4,988.06	0.13%
3526 017	384 DORE	CALIF STATE - STATE LANDS	\$14,216.84	0.37%
3527 002	0	CALIF STATE - STATE LANDS	\$1,012.47	0.03%
3528 003		CALIF STATE STATE LANDS COMM	\$10,928.53	0.29%
3727 135	0	PAC GAS & ELECTRIC CO TAX DEPARTMENT	\$1,900.08	0.05%
3730 091	1129 HOWARD	RECREATION AND PARK DEPARTMENT	\$1,781.67	0.05%
3731 012	1004 FOLSOM	RECREATION AND PARK DEPARTMENT	\$2,494.60	0.07%
3731 240	255 7th St.	REDEVELOPMENT AGENCY OF CCS1 SO VAN NESS AVE	\$1,513.36	0.04%
3753 313	935 FOLSOM	SFCC	\$3,888.90	0.10%
3754 016	0	RECREATION AND PARK DEPARTMENT	\$20,906.54	0.55%
3754 062	375 07TH	SAN FRANCISCO UNIFIED SCHOOL	\$5,071.95	0.13%
3754 063	349 07TH	S F UNIFIED SCHOOL DISTRICT	\$4,792.69	0.13%
3754 064	45 CLEVELAND	SAN FRANCISCO UNIFIED SCHOOL	\$10,441.78	0.27%
3755 010	0	CITY PROPERTY	\$759.88	0.02%
3758 126	0	CALIF STATE - STATE LANDS	\$79,724.04	2.09%
3758 127	0	CITY PROPERTY	\$3,159.64	0.08%
3758 128	0	CITY PROPERTY	\$2,685.04	0.07%
3758 129	0	CALIF STATE - STATE LANDS	\$16,972.77	0.45%
3758 130	450 7TH ST	CALIF STATE - STATE LANDS	\$16,877.54	0.44%
3759 038	0	STATE PROPERTY DEPT OF GENERAL SERVICES	\$5,321.81	0.14%
3759 040	1009 HARRISON	CALIF STATE - STATE LANDS	\$24,589.24	0.65%
3759 041	0	CALIF STATE - STATE LANDS	\$370.63	0.01%
3759 042	425 07TH	CITY PROPERTY	\$112,403.94	2.95%
3759 043	450 06TH	SFCC	\$1,667.13	0.04%
3760 116	0	CALIF STATE - STATE LANDS	\$8,703.06	0.23%
3760 117	0	CALIF STATE - STATE LANDS	\$7,469.54	0.20%
3760 120	0	CALIF STATE - STATE LANDS	\$5,473.86	0.14%
3760 124	0	CALIF STATE - STATE LANDS	\$7,830.66	0.21%
3779 031	555 7TH	SFCC	\$1,192.81	0.03%
3779 032	555 7TH	SFCC	\$6,040.78	0.16%
3779 042	555 07TH	SFCC	\$356.37	0.01%
3779 043	555 07TH	SFCC	\$356.37	0.01%
3779 044	555 07TH	SFCC	\$356.37	0.01%
3779 141	555 07TH	SFCC	\$356.37	0.01%
3780 014	501 08TH	STATE PROPERTY	\$3,819.16	0.10%
3781 007	522 08TH	CALIF STATE - STATE LANDS	\$8,464.53	0.22%

27

			\$447,640.83	11.75%
3782 004	0	CALIF STATE - STATE LANDS	\$7,507.55	0.20%
3782 002	0	CALIF STATE - STATE LANDS	\$10,453.56	0.27%
3781 008	934 BRANNAN	CITY PROPERTY	\$7,462.41	0.20%

Parcel #	Site address	Total Asmt	%	Parcel #	Site address	Total Asmt	%
3509 002	116 09TH	\$1,110.75	0.03%	3730 046	54 SUMNER	\$1,170.72	0.03%
3509 003	122 09TH	\$856.99	0.02%	3730 048	78 SUMNER	\$1,094.77	0.03%
3509 004	130 09TH	\$5,112.40	0.13%	3730 053	55 SUMNER	\$528.63	0.01%
3509 005	140 09TH	\$3,446.46	0.09%	3730 054	49 SUMNER	\$473.43	0.01%
3509 007	150 09TH	\$3,990.79	0.10%	3730 055	15 SUMNER	\$597.07	0.02%
3509 008	170 09TH	\$5,038.21	0.13%	3730 056	9 SUMNER	\$600.98	0.02%
3509 009	1330 HOWARD	\$3,176.26	0.08%	3730 059	1173 HOWARD	\$3,365.31	0.09%
3509 010	1350 HOWARD	\$4,357.66	0.11%	3730 060	1159 HOWARD	\$3,614.59	0.09%
3509 011	1380 HOWARD	\$15,972.90	0.42%	3730 061	14 RAUSCH	\$2,661.35	0.07%
3509 014	165 10TH	\$2,858.53	0.08%	3730 063	24 RAUSCH	\$1,093.79	0.03%
3509 015	151 10TH	\$2,296.87	0.06%	3730 064	30 RAUSCH	\$1,175.14	0.03%
3509							
015A	145 10TH	\$2,038.19	0.05%	3730 065	32 RAUSCH	\$1,175.14	0.03%
3509	405 40511	40 504 06	0.000/	2722.055	26 24116911	4740.00	0.000/
015B 3509	135 10TH	\$3,504.86	0.09%	3730 066	36 RAUSCH	\$718.30	0.02%
015C	123 10TH	\$3,012.57	0.08%	3730 067	40 RAUSCH	\$1,184.90	0.03%
3509 020	10 WASHBURN	\$1,034.87	0.03%	3730 068	46 RAUSCH	\$751.38	0.02%
3509 021	9 GRACE	\$1,187.58	0.03%	3730 075	0 V	\$798.27	0.02%
3509 022	14 WASHBURN	\$800.37	0.02%	3730 073	69 SUMNER	\$532.18	0.01%
3509 023	30 WASHBURN	\$1,178.73	0.03%	3730 078	0 V	\$798.27	0.02%
3509 024	23 GRACE	\$269.89	0.01%	3730 070	0 V	\$1,330.45	0.03%
3509 025	15 GRACE	\$269.89	0.01%	3730 082	45 RAUSCH	\$2,295.26	0.06%
3509 026	17 GRACE	\$538.07	0.01%	3730 082	33 RAUSCH	\$1,117.87	0.03%
3509 027	49 GRACE	\$408.99	0.01%	3730 085	29 RAUSCH	\$1,158.87	0.03%
3509 031	60 WASHBURN	\$583.04	0.02%	3730 086	23 RAUSCH	\$1,156.16	0.03%
3303 032	00 117 0110 01111	φ303.0 .	0.0270	3730	25 10 100011	ψ1,130.10	0.0070
3509 041	113 10TH	\$2,608.85	0.07%	087Z		\$0.00	0.00%
3509 044	42 WASHBURN	\$1,267.41	0.03%	3730 089	1141 HOWARD	\$895.33	0.02%
3509 050	54 WASHBURN	\$665.96	0.02%	3730 090	1137 HOWARD	\$1,261.04	0.03%
3509 051	55 GRACE	\$654.63	0.02%	3730 093	20 LANGTON	\$643.75	0.02%
3509 052	50 WASHBURN	\$359.73	0.01%	3730 094	24 LANGTON	\$785.88	0.02%
3509 053	52 WASHBURN	\$410.62	0.01%	3730 095	30 LANGTON	\$600.03	0.02%
3509 071	61 GRACE	\$220.96	0.01%	3730 096	34 VLANGTON	\$437.99	0.01%
3509 072	61 GRACE	\$220.96	0.01%	3730 097	40 LANGTON	\$668.36	0.02%
3509 073	61 GRACE	\$220.96	0.01%	3730 098	44 LANGTON	\$715.22	0.02%
3509 074	61 GRACE	\$220.96	0.01%	3730 100	52 LANGTON	\$876.48	0.02%
3510 003	128 10TH	\$1,652.62	0.04%	3730 101	58 LANGTON	\$903.02	0.02%
3510 006	134 10TH	\$3,627.30	0.10%	3730 102	64 LANGTON	\$757.24	0.02%
3510 007	134 10TH	\$703.93	0.02%	3730 104	74 LANGTON	\$844.45	0.02%
3510 008	154 10TH	\$1,880.10	0.05%	3730 105	80 LANGTON	\$1,488.77	0.04%
3510 009	160 10TH	\$705.51	0.02%	3730 108	73 LANGTON	\$885.13	0.02%
3510 010	916 NATOMA	\$1,305.61	0.03%	3730 109	71 LANGTON	\$663.60	0.02%
3510 011	170 10TH	\$10,445.36	0.27%	3730 111	41 LANGTON	\$715.93	0.02%
3510 012	1434 HOWARD	\$2,611.79	0.07%	3730 117	1 LANGTON	\$1,215.24	0.03%
3510 014	1450 HOWARD	\$872.85	0.02%	3730 118	1117 HOWARD	\$863.83	0.02%
3510 015	1452 HOWARD	\$862.31	0.02%	3730 119	240 07TH	\$2,813.03	0.07%
3510 018	1470 HOWARD	\$719.92	0.02%	3730 120	7 LANGTON	\$1,540.80	0.04%
3510 019	1480 HOWARD	\$902.45	0.02%	3730 122	1162 FOLSOM	\$1,042.38	0.03%

3510 020       1488 HOWARD       \$2,453.75       0.06%       3730 124       1 SUMNER         3510 021       169 11TH       \$3,650.05       0.10%       3730 125       3 SUMNER         3510 023       969 NATOMA       \$698.02       0.02%       3730 126       5 SUMNER         3510 024       967 NATOMA       \$453.34       0.01%       3730 127       7 SUMNER         3510 025       965 NATOMA       \$700.89       0.02%       3730 129       1 RAUSCH         3510 026       959 NATOMA       \$778.99       0.02%       3730 130       1000 RAUSCH         3510 028       P000 NATOMA       \$599.77       0.02%       3730 132       1000 RAUSCH         3510 028       P000 NATOMA       \$599.77       0.02%       3730 132       1 RAUSCH	\$271.97 \$271.97 \$204.78 \$204.78 \$269.42 \$295.58 \$298.45 \$298.32	0.01% 0.01% 0.01% 0.01% 0.01% 0.01%
3510 024     967 NATOMA     \$453.34     0.01%     3730 127     7 SUMNER       3510 025     965 NATOMA     \$700.89     0.02%     3730 129     1 RAUSCH       3510 026     959 NATOMA     \$778.99     0.02%     3730 130     1000 RAUSCH       3510 027     955 NATOMA     \$844.07     0.02%     3730 131     1 RAUSCH       3510 028     P000 NATOMA     \$599.77     0.02%     3730 132     1000 RAUSCH	\$204.78 \$269.42 \$295.58 \$298.45	0.01% 0.01%
3510 025     965 NATOMA     \$700.89     0.02%     3730 129     1 RAUSCH       3510 026     959 NATOMA     \$778.99     0.02%     3730 130     1000 RAUSCH       3510 027     955 NATOMA     \$844.07     0.02%     3730 131     1 RAUSCH       3510 028     P000 NATOMA     \$599.77     0.02%     3730 132     1000 RAUSCH	\$269.42 \$295.58 \$298.45	0.01%
3510 026     959 NATOMA     \$778.99     0.02%     3730 130     1000 RAUSCH       3510 027     955 NATOMA     \$844.07     0.02%     3730 131     1 RAUSCH       3510 028     P000 NATOMA     \$599.77     0.02%     3730 132     1000 RAUSCH	\$295.58 \$298.45	
3510 026     959 NATOMA     \$778.99     0.02%     3730 130     1000 RAUSCH       3510 027     955 NATOMA     \$844.07     0.02%     3730 131     1 RAUSCH       3510 028     P000 NATOMA     \$599.77     0.02%     3730 132     1000 RAUSCH	\$295.58 \$298.45	
3510 027     955 NATOMA     \$844.07     0.02%     3730 131     1 RAUSCH       3510 028     P000 NATOMA     \$599.77     0.02%     3730 132     1000 RAUSCH		
	\$208.22	0.01%
2540.020 0.NATOMA 6500.77 0.020 2.720.422 4.0AUGGU	7230.3Z	0.01%
3510 029   0 NATOMA   \$599.77   0.02%   3730 133   1 RAUSCH	\$243.52	0.01%
3510 030 935 NATOMA \$681.76 0.02% 3730 134 1000 RAUSCH	\$369.77	0.01%
3510 031 926 NATOMA \$845.59 0.02% 3730 135 1 RAUSCH	\$376.15	0.01%
3510 034 956 NATOMA \$667.18 0.02% 3730 136 1 RAUSCH	\$449.56	0.01%
3510 035 964 NATOMA \$1,397.24 0.04% 3730 137 2290 8TH	\$321.92	0.01%
3510 037	\$351.72	0.01%
3510 039 973 MINNA \$1,500.64 0.04% 3730 139 229 08TH	\$320.62	0.01%
3510 043   911 MINNA   \$945.33   0.02%   3730 140   2290 08TH	\$349.51	0.01%
3510 044	\$181.35	0.00%
3510 055	\$290.34	0.01%
3510 056	\$295.16	0.01%
3510 058 915 MINNA \$2,207.98 0.06% 3730 144 81 LANGTON	\$280.71	0.01%
3510 059    120 10TH	\$248.30	0.01%
3510 060	\$300.37	0.01%
3510 061 940 NATOMA \$182.27 0.00% 3730 147 81 LANGTON	\$254.94	0.01%
3510 062 940 NATOMA \$182.27 0.00% 3730 148 81 LANGTON	\$236.07	0.01%
3510 063 940 NATOMA \$180.19 0.00% 3730 149 81 LANGTON	\$225.66	0.01%
3510 064 940 NATOMA \$177.72 0.00% 3730 150 81 LANGTON	\$232.69	0.01%
3510 065   940 NATOMA   \$182.14   0.00%   3730 151   81 LANGTON	\$336.03	0.01%
3510 066 940 NATOMA \$182.14 0.00% 3730 152 81 LANGTON	\$371.56	0.01%
3510 067 940 NATOMA \$177.72 0.00% 3730 153 81 LANGTON	\$358.02	0.01%
3510 068 940 NATOMA \$177.58 0.00% 3730 154 81 LANGTON	\$318.07	0.01%
3510 069   960 NATOMA   \$199.72   0.01%   3730 155   81 LANGTON	\$310.00	0.01%
3510 070 950 NATOMA \$206.75 0.01% 3730 156 81 LANGTON	\$315.59	0.01%
3510 071   960 NATOMA   \$167.71   0.00%   3730 162   73 SUMNER	\$280.99	0.01%
3510 072 960 NATOMA \$206.75 0.01% 3730 163 73 SUMNER	\$216.17	0.01%
3511 003   120 11TH   \$2,513.82   0.07%   3730 164   73 SUMNER	\$214.09	0.01%
3511 006	\$219.55	0.01%
3511 009	\$205.63	0.01%
3511 010	\$280.72	0.01%
3511 012	\$230.75	0.01%
3511 013	\$218.77	0.01%
3511 014	\$260.16	0.01%
3511 015	\$213.57	0.01%
3511 017 1544 HOWARD \$905.46 0.02% 3730 172 73 SUMNER	\$245.32	0.01%
3511	\$216.43	0.01%
3511 018	\$218.90	0.01%
3511 019	\$235.17	0.01%
3511 020	\$258.47	0.01%
3511 021   1566 HOWARD   \$785.00   0.02%   3730 177   73 SUMNER	\$248.97	0.01%
3511 022	\$311.87	0.01%
3511 023   1596 HOWARD   \$8,694.44   0.23%   3730 179   1150 FOLSOM	\$240.54	0.01%
3511 025	\$240.41	0.01%
3511 031	\$240.02	0.01%
3511 033	\$323.97	0.01%
3511 037   1065 VMINNA   \$344.40   0.01%   3730 183   1150 FOLSOM	\$346.49	0.01%
3511 038   1063 VMINNA   \$351.81   0.01%   3730 184   1150 FOLSOM	\$321.76	0.01%

3511 039     1053 MINNA     \$821.27     0.02%     3730 185     1150 FOLSOM       3511 040     48 LAFAYETTE     \$1,697.37     0.04%     3730 186     1150 FOLSOM       3511 042     64 LAFAYETTE     \$585.05     0.02%     3730 187     1150 FOLSOM       3511 043     66 LAFAYETTE     \$551.08     0.01%     3730 188     19 Rausch A       3511 044     1084 NATOMA     \$1,079.34     0.03%     3730 189     19 Rausch B       3511 048     1077 NATOMA     \$1,046.67     0.03%     3730 190     19 Rausch C       3511 049     1071 NATOMA     \$830.16     0.02%     3730 191     19 Rausch D       3511 053     81 LAFAYETTE     \$1,070.80     0.03%     3730 192     19 Rausch E	\$321.89 \$320.59 \$339.07 \$252.21 \$252.21 \$252.21 \$252.21	0.01% 0.01% 0.01% 0.01% 0.01%
3511 042       64 LAFAYETTE       \$585.05       0.02%       3730 187       1150 FOLSOM         3511 043       66 LAFAYETTE       \$551.08       0.01%       3730 188       19 Rausch A         3511 044       1084 NATOMA       \$1,079.34       0.03%       3730 189       19 Rausch B         3511 048       1077 NATOMA       \$1,046.67       0.03%       3730 190       19 Rausch C         3511 049       1071 NATOMA       \$830.16       0.02%       3730 191       19 Rausch D         3511 053       81 LAFAYETTE       \$1,070.80       0.03%       3730 192       19 Rausch E	\$339.07 \$252.21 \$252.21 \$252.21	0.01% 0.01%
3511 043     66 LAFAYETTE     \$551.08     0.01%     3730 188     19 Rausch A       3511 044     1084 NATOMA     \$1,079.34     0.03%     3730 189     19 Rausch B       3511 048     1077 NATOMA     \$1,046.67     0.03%     3730 190     19 Rausch C       3511 049     1071 NATOMA     \$830.16     0.02%     3730 191     19 Rausch D       3511 053     81 LAFAYETTE     \$1,070.80     0.03%     3730 192     19 Rausch E	\$252.21 \$252.21 \$252.21	0.01%
3511 044     1084 NATOMA     \$1,079.34     0.03%     3730 189     19 Rausch B       3511 048     1077 NATOMA     \$1,046.67     0.03%     3730 190     19 Rausch C       3511 049     1071 NATOMA     \$830.16     0.02%     3730 191     19 Rausch D       3511 053     81 LAFAYETTE     \$1,070.80     0.03%     3730 192     19 Rausch E	\$252.21 \$252.21	
3511 048     1077 NATOMA     \$1,046.67     0.03%     3730 190     19 Rausch C       3511 049     1071 NATOMA     \$830.16     0.02%     3730 191     19 Rausch D       3511 053     81 LAFAYETTE     \$1,070.80     0.03%     3730 192     19 Rausch E	\$252.21	0.0170
3511 049     1071 NATOMA     \$830.16     0.02%     3730 191     19 Rausch D       3511 053     81 LAFAYETTE     \$1,070.80     0.03%     3730 192     19 Rausch E		0.01%
3511 053 81 LAFAYETTE \$1,070.80 0.03% 3730 192 19 Rausch E		0.01%
	\$252.21	0.01%
3511 054   1035 NATOMA   \$558.44   0.01%   3730 199   60 RAUSCH	\$267.53	0.01%
3511 054   1035 NATOMA   \$703.95   0.02%   3730 200   60 RAUSCH	\$472.39	0.01%
		0.01%
3511 057   1016 NATOMA   \$978.84   0.03%   3730 201   60 RAUSCH	\$316.46 \$423.58	0.01%
3511 061 1040 NATOMA \$611.61 0.02% 3730 203 60 RAUSCH	\$270.13	0.01%
	\$273.12	0.01%
3511 065 47 LAFAYETTE \$816.18 0.02% 3730 205 60 RAUSCH	\$300.46	0.01%
3511 066 35 LAFAYETTE \$1,895.41 0.05% 3730 206 60 RAUSCH	\$273.51	0.01%
3511 068   1041 MINNA   \$193.09   0.01%   3730 207   60 RAUSCH   3511	\$288.22	0.01%
068A 1037 MINNA \$204.68 0.01% 3730 208 60 RAUSCH	\$256.20	0.01%
3511	ψ <u>2</u> 50.20	0.0270
068B 1039 MINNA \$301.05   0.01%   3730 209   60 RAUSCH	\$301.63	0.01%
3511 069 1033 MINNA \$192.33 0.01% 3730 210 60 RAUSCH	\$291.61	0.01%
3511		
069A         1035 MINNA         \$204.68         0.01%         3730 211         60 RAUSCH	\$283.15	0.01%
3511 073   1016 MINNA   \$916.82   0.02%   3730 212   60 RAUSCH	\$244.49	0.01%
3511 078	\$307.61	0.01%
3511 084   1022 NATOMA   \$394.98   0.01%   3730 214   60 RAUSCH	\$264.14	0.01%
3511 085   1022 NATOMA   \$274.19   0.01%   3730 215   60 RAUSCH	\$201.67	0.01%
3511 086   1022 NATOMA   \$467.99   0.01%   3730 216   60 RAUSCH	\$234.60	0.01%
3511 087 83 LAFAYETTE \$195.46 0.01% 3730 217 60 RAUSCH	\$251.13	0.01%
3511 088 83 LAFAYETTE \$195.46 0.01% 3730 218 60 RAUSCH	\$242.02	0.01%
3511 089 83 LAFAYETTE \$222.93 0.01% 3730 219 60 RAUSCH	\$263.23	0.01%
3511 090 83 LAFAYETTE \$195.46 0.01% 3730 220 60 RAUSCH	\$289.52	0.01%
3511 091 1065 NATOMA \$433.69 0.01% 3730 221 60 RAUSCH	\$217.55	0.01%
3511 092   1067 NATOMA	\$240.85	0.01%
3511 093 99 SO VAN NESS \$24,593.71 0.65% 3730 223 60 RAUSCH	\$278.07	0.01%
3511 094   1095 NATOMA   \$219.25   0.01%   3730 224   60 RAUSCH	\$233.95	0.01%
3511 095   1095 NATOMA   \$235.65   0.01%   3730 225   60 RAUSCH	\$308.14	0.01%
3511 096   1095 NATOMA   \$236.17   0.01%   3730 226   60 RAUSCH	\$160.93	0.00%
3511 097   1096 NATOMA   \$227.97   0.01%   3730 227   60 RAUSCH	\$180.45	0.00%
3511 098   1095 NATOMA   \$218.08   0.01%   3730 228   60 RAUSCH	\$184.75	0.00%
3511 099 1095 NATOMA \$235.13 0.01% 3730 229 60 RAUSCH	\$243.32	0.01%
3511 100   1095 NATOMA   \$231.74   0.01%   3730 230   60 RAUSCH	\$242.67	0.01%
3511 101 1095 NATOMA \$226.93 0.01% 3730 231 60 RAUSCH	\$259.07	0.01%
3511 102 0 \$212.69 0.01% 3730 232 60 RAUSCH	\$241.76	0.01%
3511 103 0 \$227.01 0.01% 3730 233 60 RAUSCH	\$209.35	0.01%
3511 104 0 \$230.78 0.01% 3730 234 60 RAUSCH	\$205.31	0.01%
3511 105 0 \$218.03 0.01% 3730 235 60 RAUSCH	\$222.75	0.01%
3511 106 63 LAFAYETTE \$204.36 0.01% 3730 236 239 8TH ST,#1	\$221.90	0.01%
3511 107 0 \$209.05 0.01% 3730 237 239 8TH ST,#2	\$221.38	0.01%
3511 108 0 \$209.05 0.01% 3730 238 239 8TH ST,#3	\$216.17	0.01%
3511 109 0 \$208.01 0.01% 3730 239 239 8TH ST,#4	\$241.55	0.01%
3511 111 1025 MINNA \$259.03 0.01% 3730 240 239 8TH	\$204.85	0.01%
3511 112	\$220.60	0.01%
3511 113	\$240.38	0.01%
3511 114 1025 MINNA \$202.54 0.01% 3730 243 239 8TH ST,#8	\$331.88	0.01%
3511 115   1025 MINNA   \$216.47   0.01%   3730 244   239 8TH ST,#9	\$322.64	0.01%

3511 116	1025 MINNA	\$219.72	0.01%	3730 245	239 8TH ST,#10	\$309.49	0.01%
3511 117	1025 MINNA	\$208.92	0.01%	3730 246	239 8TH ST,#11	\$341.90	0.01%
3511 118	1025 MINNA	\$212.82	0.01%	3730 247	239 8TH ST,#12	\$282.94	0.01%
3511 119	9 LAFAYETTE	\$288.47	0.01%	3730 248	239 8TH ST,#13	\$316.52	0.01%
3511 120	9 LAFAYETTE	\$318.41	0.01%	3730 249	239 8TH ST,#14	\$330.06	0.01%
3511 121	9 LAFAYETTE	\$292.77	0.01%	3730 250	72 LANGTON	\$263.44	0.01%
3511 122	1028 NATOMA	\$254.08	0.01%	3730 251	72 LANGTON	\$312.77	0.01%
3511 123	1028 NATOMA	\$262.15	0.01%	3730 252	72 LANGTON	\$283.88	0.01%
3511 124	1028 NATOMA	\$262.15	0.01%	3730 254	1168 FOLSOM	\$151.10	0.00%
3511 125	1028 NATOMA	\$243.28	0.01%	3730 255	1168 FOLSOM	\$204.34	0.01%
3511 126	75 LAFAYETTE	\$400.43	0.01%	3730 256	1168 FOLSOM	\$193.79	0.01%
3511 127	75 LAFAYETTE	\$397.83	0.01%	3730 257	1168 FOLSOM	\$144.86	0.00%
3511 128	1042 MINNA	\$325.69	0.01%	3730 258	1168 FOLSOM	\$184.16	0.00%
3511 129	1042 MINNA	\$276.89	0.01%	3730 259	1168 FOLSOM	\$193.79	0.01%
3511 130	1042 MINNA	\$308.64	0.01%	3730 260	1168 FOLSOM	\$194.45	0.01%
3511 135	21 LAFAYETTE	\$666.99	0.02%	3730 261	1168 FOLSOM	\$197.96	0.01%
3511 136	21 LAFAYETTE	\$694.19	0.02%	3730 262	1168 FOLSOM	\$144.86	0.00%
3511 137	21 LAFAYETTE	\$665.16	0.02%	3730 263	1168 FOLSOM	\$191.19	0.01%
3511 161	1029 NATOMA	\$222.63	0.01%	3730 264	1168 FOLSOM	\$193.01	0.01%
3511 162	1029 NATOMA	\$212.74	0.01%	3730 265	1168 FOLSOM	\$193.53	0.01%
3511 163	1029 NATOMA	\$212.74	0.01%	3730 266	1168 FOLSOM	\$197.96	0.01%
3511 164	1029 NATOMA	\$212.74	0.01%	3730 267	1168 FOLSOM	\$144.86	0.00%
3511 184		\$332.35	0.01%	3730 268	1168 FOLSOM	\$191.19	0.01%
3511 185		\$319.60	0.01%	3730 269	1168 FOLSOM	\$193.01	0.01%
3511 186		\$290.44	0.01%	3730 270	1168 FOLSOM	\$193.53	0.01%
3514 003	101 SOUTH VAN NESS	\$3,249.72	0.09%	3730 271	1168 FOLSOM	\$200.04	0.01%
3514 004	180 12TH	\$3,544.32	0.09%	3730 272	1168 FOLSOM	\$144.86	0.00%
3514		70/0	0.007.1	0.00 = 1		7255	
004A	194 12TH	\$1,849.58	0.05%	3730 273	1168 FOLSOM	\$200.56	0.01%
3514 005	1618 HOWARD	\$2,957.35	0.08%	3730 274	1168 FOLSOM	\$202.51	0.01%
3514 006	123 SOUTH VAN NESS	\$2,309.07	0.06%	3730 275	1168 FOLSOM	\$203.04	0.01%
3514 007	131 SOUTH VAN NESS	\$2,400.83	0.06%	3730 276	52 RAUSCH UNIT 101	\$163.62	0.00%
3514 008	139 SOUTH VAN NESS	\$1,506.38	0.04%	3730 277	52 RAUSCH ST UNIT 102	\$167.53	0.00%
3514 009	145 SOUTH VAN NESS	\$959.82	0.03%	3730 278	52 RAUSCH ST UNIT 103	\$179.24	0.00%
3514 010	165 SOUTH VAN NESS	\$1,669.06	0.04%	3730 279	52 RAUSCH ST UNIT 104	\$233.12	0.01%
3515 001	1601 HOWARD	\$3,586.22	0.09%	3730 280	52 RAUSCH ST UNIT 201	\$192.13	0.01%
3515 002	212 12TH	\$995.78	0.03%	3730 281	52 RAUSCH ST UNIT 202	\$247.31	0.01%
3515 003	224 12TH	\$2,083.20	0.05%	3730 282	52 RAUSCH ST UNIT 301	\$199.02	0.01%
3515 005	240 12TH	\$3,185.81	0.08%	3730 283	52 RAUSCH ST UNIT 302	\$200.85	0.01%
3515 009	286 12TH	\$828.67	0.02%	3730 285	48 LANGTON	\$266.51	0.01%
3515 010	288 12TH	\$1,284.81	0.03%	3730 286	48 LANGTON	\$289.67	0.01%
3515 011	1608 FOLSOM	\$960.17	0.03%	3730 287	48 LANGTON	\$288.63	0.01%
3515 012	0 V	\$415.77	0.01%	3730 290	282-284 7th St	\$1,862.80	0.05%
3515 013	1622 FOLSOM	\$985.32	0.03%	3731 018	1034 FOLSOM	\$559.09	0.01%
3515 014	1626 FOLSOM	\$806.88	0.02%	3731 019	1040 FOLSOM	\$2,118.68	0.06%
3515 019	170 13TH	\$9,001.02	0.24%	3731 020	1048 FOLSOM	\$900.29	0.02%
3515 020	172 V13TH	\$502.53	0.01%	3731 021	1052 FOLSOM	\$2,250.06	0.06%
3515 021	1699 HOWARD	\$3,906.02	0.10%	3731 023	1060 FOLSOM	\$822.46	0.02%
3515 022	1675 HOWARD	\$7,146.49	0.19%	3731 024	1062 FOLSOM	\$2,424.36	0.06%
3515 027	1675 HOWARD	\$1,764.62	0.05%	3731 026	1070 FOLSOM	\$777.10	0.02%
3515 029	1641 VHOWARD	\$689.55	0.02%	3731 027	1074 FOLSOM	\$880.48	0.02%
2545.000	1630 1/11011/1105	¢c=2.00	0.0227	2724 626	1000 FOLCOM	64.044.45	0.050/
3515 030	1639 VHOWARD	\$653.06	0.02%	3731 030	1090 FOLSOM	\$1,841.15	0.05%
3515 031	1637 VHOWARD	\$653.06	0.02%	3731 031	273 7TH	\$2,457.62	0.06%
3515 032	1627 VHOWARD	\$1,306.31	0.03%	3731 033	259 07TH	\$3,342.67	0.09%

3515 034	1625 VHOWARD	\$653.06	0.02%	3731 040	225 07TH	\$1,304.63	0.03%
3515 035	1621 VHOWARD	\$1,297.61	0.03%	3731 041	219 07TH	\$1,208.00	0.03%
3515 037	252 12TH	\$13,294.26	0.35%	3731 043	1077 HOWARD	\$2,783.62	0.07%
3515 038	260 12TH	\$1,671.13	0.04%	3731 044	10 MOSS	\$737.72	0.02%
3515 039	1640 FOLSOM	\$1,188.15	0.03%	3731 053	62 MOSS	\$920.16	0.02%
3515 040	1690 FOLSOM	\$16,189.55	0.42%	3731 054	66 MOSS	\$948.68	0.02%
3516 001	1501 HOWARD	\$2,147.07	0.06%	3731 054A	70 MOSS	\$955.30	0.03%
3516 003	216 11TH	\$1,131.63	0.03%	3731 055	76 MOSS	\$803.00	0.02%
3516 004	224 11TH	\$1,130.94	0.03%	3731 060	69 MOSS	\$621.17	0.02%
3516 005	230 11TH	\$1,833.95	0.05%	3731 060	65 MOSS	\$621.17	0.02%
3516 007	270 11TH	\$1,433.65	0.04%	3731 061	61 MOSS	\$670.10	0.02%
3310 007	270 11111	71,433.03	0.0470	3731 002	0110000	\$070.10	0.0270
3516 009	276 11TH	\$2,764.11	0.07%	062A	53 MOSS	\$1,030.52	0.03%
3516 010	278 11TH	\$399.73	0.01%	3731 063	51 MOSS	\$611.13	0.02%
3516 011	298 11TH	\$897.77	0.02%	3731 068	29 MOSS	\$843.55	0.02%
3516 017	1580 FOLSOM	\$779.45	0.02%	3731 069	23 MOSS	\$674.87	0.02%
3516 018	1582 FOLSOM	\$1,972.05	0.05%	3731 070	19 MOSS	\$714.29	0.02%
3516 019	255 12TH	\$42,589.46	1.12%	3731 071	1069 HOWARD	\$2,509.15	0.07%
3516 037	123 KISSLING	\$2,000.67	0.05%	3731 072	1061 HOWARD	\$2,248.35	0.06%
3516 039	118 KISSLING	\$436.20	0.01%	3731 073	1055 HOWARD	\$951.07	0.02%
3516 040	124 KISSLING	\$370.31	0.01%	3731 074	1049 HOWARD	\$1,913.51	0.05%
3516 041	130 KISSLING	\$364.13	0.01%	3731 076	112 RUSS	\$797.53	0.02%
3516 042	134 KISSLING	\$364.01	0.01%	3731 077	124 RUSS	\$1,707.16	0.04%
3516 043	138 KISSLING	\$510.83	0.01%	3731 078	130 RUSS	\$911.18	0.02%
3516 044	160 KISSLING	\$11,777.26	0.31%	3731 079	132 RUSS	\$827.88	0.02%
3516 053	1597 HOWARD	\$1,477.72	0.04%	3731 082	146 RUSS	\$1,466.95	0.04%
3516 054	1585 HOWARD	\$1,481.92	0.04%	3731 083	152 RUSS	\$1,429.21	0.04%
3516 055	1583 HOWARD	\$1,514.84	0.04%	3731 084	160 RUSS	\$2,120.95	0.06%
3516 056	1581 HOWARD	\$856.81	0.02%	3731 087	190 RUSS	\$1,147.95	0.03%
3516 058	1559 HOWARD	\$854.03	0.02%	3731 088	181 RUSS	\$1,312.05	0.03%
3516 063	1541 HOWARD	\$781.01	0.02%	3731 092	155 RUSS	\$1,178.64	0.03%
3516 064	1531 HOWARD	\$1,496.76	0.04%	3731 093	151 RUSS	\$1,012.05	0.03%
3516 065	1521 HOWARD	\$792.76	0.02%	3731 094	1035 HOWARD	\$13,415.05	0.35%
3516 066	1526 FOLSOM	\$3,959.53	0.10%	3731 095	1025 HOWARD	\$4,898.38	0.13%
3516 067	1560 FOLSOM	\$1,836.21	0.05%	3731 099	34 HARRIET	\$1,655.57	0.04%
3516 068	135 KISSLING	\$3,438.36	0.09%	3731 104	58 HARRIET	\$1,061.12	0.03%
3516 069	107 KISSLING	\$1,194.04	0.03%	3731 105	62 HARRIET	\$835.94	0.02%
3516 070	238 11TH	\$2,949.76	0.08%	3731 109	80 HARRIET	\$622.01	0.02%
3516 071	1516 FOLSOM	\$397.22	0.01%	3731 110	84 HARRIET	\$1,017.43	0.03%
3516 072	1516 FOLSOM	\$463.08	0.01%	3731 113	31 HARRIET	\$1,864.60	0.05%
3516 073	1516 FOLSOM	\$507.85	0.01%	3731 115	19 HARRIET	\$823.24	0.02%
3517 013	1400 FOLSOM	\$16,703.02	0.44%	3731 116	15 HARRIET	\$636.13	0.02%
3517 014	1468 FOLSOM	\$2,220.78	0.06%	3731 117	1011 HOWARD	\$3,482.00	0.09%
3517 015	1480 FOLSOM	\$12,992.85	0.34%	3731 119	49 MOSS	\$1,350.63	0.04%
3517 016	245 11TH	\$3,758.91	0.10%	3731 122	1086 FOLSOM	\$1,095.98	0.03%
3517 020	75 KISSLING	\$583.04	0.02%	3731 124	90 MOSS	\$640.44	0.02%
3517 021	69 KISSLING	\$583.61	0.02%	3731 125	1080 FOLSOM	\$2,511.36	0.07%
3517 022	63 KISSLING	\$592.20	0.02%	3731 127	14 MOSS	\$785.57	0.02%
3517 023	57 KISSLING	\$685.34	0.02%	3731 128	1097 HOWARD	\$238.48	0.01%
3517 024	51 KISSLING	\$439.35	0.01%	3731 129	1097 HOWARD	\$238.48	0.01%
3517 025	52 KISSLING	\$620.78	0.02%	3731 130	1097 HOWARD	\$233.40	0.01%
3517 026	58 KISSLING	\$562.73	0.01%	3731 131	1097 HOWARD	\$330.63	0.01%

3517 027	62 KISSLING	\$434.32	0.01%	3731 132	1097 HOWARD	\$283.38	0.01%
3517 028	72 KISSLING	\$561.04	0.01%	3731 133	1097 HOWARD	\$238.48	0.01%
3517	72 1110021110	ψ302.0.	0.0170	0701100	10371101171115	Ψ250.10	0.01/0
028A	74 KISSLING	\$591.63	0.02%	3731 134	1097 HOWARD	\$238.48	0.01%
3517 029	80 KISSLING	\$2,104.38	0.06%	3731 135	1097 HOWARD	\$238.48	0.01%
3517 030	221 11TH	\$2,304.00	0.06%	3731 136	1097 HOWARD	\$328.68	0.01%
3517 031	201 11TH	\$6,529.64	0.17%	3731 137	1097 HOWARD	\$242.64	0.01%
3517 032	1421 HOWARD	\$594.43	0.02%	3731 138	1097 HOWARD	\$282.08	0.01%
3517 033	1419 HOWARD	\$1,566.57	0.04%	3731 139	1097 HOWARD	\$284.29	0.01%
3517 034	1415 HOWARD	\$2,782.80	0.07%	3731 140	1097 HOWARD	\$284.29	0.01%
3517 035	1401 HOWARD	\$7,959.21	0.21%	3731 141	1097 HOWARD	\$283.38	0.01%
3517 036	240 10TH	\$362.49	0.01%	3731 142	1097 HOWARD	\$238.48	0.01%
3517 037	260 10TH	\$13,536.91	0.36%	3731 143	1097 HOWARD	\$238.48	0.01%
3517 038	250 10TH	\$1,691.20	0.04%	3731 144	1097 HOWARD	\$238.48	0.01%
3518 001	1301 HOWARD	\$3,297.68	0.09%	3731 145	1097 HOWARD	\$328.68	0.01%
3518 002	220 09TH	\$5,927.42	0.16%	3731 146	1097 HOWARD	\$262.17	0.01%
3518 003	228 9TH	\$1,371.58	0.04%	3731 147	1097 HOWARD	\$282.08	0.01%
3518 004	234 09TH	\$1,926.48	0.05%	3731 148	1097 HOWARD	\$284.29	0.01%
3518 005	244 9TH	\$1,125.12	0.03%	3731 149	1097 HOWARD	\$284.29	0.01%
3518 008	258 09TH	\$994.83	0.03%	3731 150	159 RUSS	\$333.35	0.01%
3518 009	264 09TH	\$800.55	0.02%	3731 151	161 RUSS	\$333.35	0.01%
3518 010	264 V	\$800.55	0.02%	3731 152	163 RUSS	\$255.39	0.01%
3518 011	272 09TH	\$2,660.15	0.07%	3731 153	165 RUSS	\$255.39	0.01%
3518 012	288 09TH	\$4,117.24	0.11%	3731 156	56 MOSS	\$267.85	0.01%
3518 015	1398 FOLSOM	\$978.90	0.03%	3731 157	56 MOSS	\$306.64	0.01%
3518 016	291 10TH	\$5,021.74	0.13%	3731 158	56 MOSS	\$267.85	0.01%
3518 018	255 10TH	\$4,502.37	0.12%	3731 159	56 MOSS	\$267.85	0.01%
3518 020	241 10TH	\$6,806.48	0.18%	3731 160	172 RUSS	\$647.73	0.02%
3518 022	1375 HOWARD	\$5,415.08	0.14%	3731 161	170 RUSS	\$614.41	0.02%
3518 023	1345 HOWARD	\$1,323.46	0.03%	3731 162	142 RUSS	\$333.69	0.01%
3518 024	18 DORE	\$680.46	0.02%	3731 163	142 RUSS	\$328.61	0.01%
3518 033	45 DORE	\$1,360.36	0.04%	3731 164	142 RUSS	\$432.74	0.01%
3518 035	1325 HOWARD	\$2,625.79	0.07%	3731 165	142 RUSS	\$460.46	0.01%
3518 038	0 V10TH ST	\$760.26	0.02%	3731 166	142 RUSS	\$443.80	0.01%
3518 039	V000 10TH	\$1,615.55	0.04%	3731 167	142 RUSS	\$443.15	0.01%
3518 040	44 DORE	\$1,764.82	0.05%	3731 167	54 HARRIET	\$298.73	0.01%
3518 040	42 DORE	\$1,736.05	0.05%	3731 168	54 HARRIET	\$254.73	0.01%
3518 041	52 DORE	\$1,730.03	0.03%	3731 103	54 HARRIET	\$218.68	0.01%
3518 043	54 DORE	\$1,214.95	0.03%	3731 170	1026 FOLSOM	\$121.10	0.00%
3518 045	1346 FOLSOM	\$15,130.53	0.40%	3731 171	1026 FOLSOM	\$168.61	0.00%
3518 046	30 DORE	\$101.59	0.00%	3731 172	1026 FOLSOM	\$190.73	0.01%
3518 047	30 DORE	\$99.64	0.00%	3731 173		\$190.73	0.01%
3518 047	30 DORE	\$99.64	0.00%	3731 174	1026 FOLSOM 1026 FOLSOM	\$190.73	0.01%
3518 048	30 DORE	\$92.61	0.00%	3731 175	1026 FOLSOM	\$240.19	0.01%
3518 049	30 DORE	\$99.64	0.00%	3731 176	1026 FOLSOM	\$248.78	0.01%
3518 050	30 DORE	\$92.61	0.00%	3731 177	1026 FOLSOM	\$223.27	0.01%
	30 DORE				1026 FOLSOM		0.00%
3518 052 3518 053		\$99.64 \$139.99	0.00%	3731 179		\$190.73 \$190.73	0.01%
	30 DORE		0.00%	3731 180	1026 FOLSOM		
3518 054	30 DORE	\$84.41	0.00%	3731 181	1026 FOLSOM	\$186.44	0.00%
3518 055	30 DORE	\$158.73	0.00%	3731 182	1026 FOLSOM	\$286.53	0.01%
3518 056	30 DORE	\$192.57	0.01%	3731 183	1026 FOLSOM	\$299.67	0.01%
3518 057	30 DORE	\$155.21	0.00%	3731 186	68 HARRIET	\$167.49	0.00%
3518 058	30 DORE	\$153.65	0.00%	3731 187	68 HARRIET	\$172.57	0.00%
3518 059	30 DORE	\$155.21	0.00%	3731 188	68 HARRIET	\$187.27	0.00%
3518 060	30 DORE	\$153.65	0.00%	3731 189	68 HARRIET	\$188.05	0.00%
3518 061	30 DORE	\$155.21	0.00%	3731 190	68 HARRIET	\$187.27	0.00%

3518 062	30 DORE	\$153.65	0.00%	3731 191	68 HARRIET	\$188.05	0.00%
3518 063	30 DORE	\$155.21	0.00%	3731 191	68 HARRIET	\$193.52	0.01%
3518 064	30 DORE	\$176.04	0.00%	3731 193	68 HARRIET	\$174.13	0.00%
3518 065	30 DORE	\$170.04	0.00%	3731 194	68 HARRIET	\$219.42	0.01%
3518 066	30 DORE	\$103.02	0.00%	3731 195	68 HARRIET	\$216.56	0.01%
3518 067	30 DORE	\$103.02	0.00%	3731 193	68 HARRIET	\$257.04	0.01%
	30 DORE	\$110.83	0.00%			i.	0.01%
3518 068				3731 197	68 HARRIET	\$236.47	
3518 069	30 DORE	\$95.34	0.00%	3731 198	68 HARRIET	\$257.04	0.01%
3518 070	30 DORE	\$108.36	0.00%	3731 199	68 HARRIET	\$262.50	0.01%
3518 071	30 DORE	\$95.34	0.00%	3731 200	68 HARRIET	\$244.67	0.01%
3518 072	30 DORE	\$103.54	0.00%	3731 201	68 HARRIET	\$218.64	0.01%
3518 073	30 DORE	\$95.34	0.00%	3731 202	175 RUSS	\$166.97	0.00%
3518 074	30 DORE	\$102.37	0.00%	3731 203	175 RUSS	\$177.91	0.00%
3518 075	30 DORE	\$106.93	0.00%	3731 204	175 RUSS	\$188.32	0.00%
3518 076	30 DORE	\$103.02	0.00%	3731 205	175 RUSS	\$186.10	0.00%
3518 077	30 DORE	\$105.23	0.00%	3731 206	175 RUSS	\$185.06	0.00%
3518 078	30 DORE	\$110.83	0.00%	3731 207	175 RUSS	\$186.10	0.00%
3518 079	30 DORE	\$104.58	0.00%	3731 208	175 RUSS	\$186.76	0.00%
3518 080	30 DORE	\$90.27	0.00%	3731 209	175 RUSS	\$166.84	0.00%
3518 081	30 DORE	\$104.58	0.00%	3731 210	175 RUSS	\$235.95	0.01%
3518 082	30 DORE	\$92.61	0.00%	3731 211	175 RUSS	\$250.53	0.01%
3518 083	30 DORE	\$104.58	0.00%	3731 212	175 RUSS	\$257.95	0.01%
3518 084	30 DORE	\$95.34	0.00%	3731 213	175 RUSS	\$260.29	0.01%
3518 085	30 DORE	\$104.58	0.00%	3731 214	175 RUSS	\$257.95	0.01%
3518 086	30 DORE	\$101.85	0.00%	3731 215	175 RUSS	\$260.29	0.01%
3518 087	30 DORE	\$105.23	0.00%	3731 216	175 RUSS	\$260.55	0.01%
3518 088	275 10TH	\$15,424.06	0.40%	3731 217	175 RUSS	\$208.36	0.01%
3518 101		\$414.58	0.01%	3731 218	33 MOSS	\$375.34	0.01%
3518 102		\$141.91	0.00%	3731 219	33 MOSS	\$362.07	0.01%
3518 103		\$152.46	0.00%	3731 220	33 MOSS	\$362.46	0.01%
3518 104		\$152.33	0.00%	3731 221	75 MOSS	\$176.58	0.00%
3518 105		\$164.82	0.00%	3731 222	75 MOSS	\$146.00	0.00%
3518 106		\$141.91	0.00%	3731 223	75 MOSS	\$150.42	0.00%
3518 107		\$158.83	0.00%	3731 224	75 MOSS	\$187.26	0.00%
3518 108		\$152.46	0.00%	3731 225	75 MOSS	\$181.14	0.00%
3518 109		\$167.81	0.00%	3731 226	75 MOSS	\$149.25	0.00%
3518 110		\$141.91	0.00%	3731 227	75 MOSS	\$147.69	0.00%
3518 111		\$158.83	0.00%	3731 228	75 MOSS	\$150.42	0.00%
3518 112		\$152.46	0.00%	3731 229	75 MOSS	\$196.11	0.01%
3518 113		\$167.81	0.00%	3731 230	75 MOSS	\$185.43	0.00%
3518 114		\$131.24	0.00%	3731 231	75 MOSS	\$179.84	0.00%
3518 115		\$154.54	0.00%	3731 232	75 MOSS	\$196.24	0.01%
3518 116		\$163.52	0.00%	3731 233	75 MOSS	\$196.11	0.01%
3519 001	1301 FOLSOM	\$7,515.82	0.20%	3731 234	75 MOSS	\$185.43	0.00%
3519 005	350 09TH	\$3,938.69	0.10%	3731 236	37 MOSS	\$178.90	0.00%
3519 006	364 09TH	\$4,237.48	0.11%	3731 237	37 AMOSS	\$178.90	0.00%
3519 009	390 09TH	\$3,837.17	0.10%	3731 238	39 MOSS	\$178.90	0.00%
3519 010	1308 HARRISON	\$3,135.95	0.08%	3731 239	39 AMOSS	\$178.90	0.00%
3519 012	1310 HARRISON	\$949.56	0.02%	3731 241	255 7th St.	\$1,513.36	0.04%
3519 013	1350 HARRISON	\$743.28	0.02%	3731 242	255 7th St.	\$11,304.05	0.30%
3519 014	1356 HARRISON	\$1,069.44	0.03%	3731 243	38 HARRIET	\$2,245.30	0.06%
3519 015	1362 HARRISON	\$2,060.80	0.05%	3732 024	956 Folsom St	\$1,978.12	0.05%
3519 016	P000	\$451.21	0.01%	3732 024	970 Folsom St	\$1,410.63	0.04%
3519 017	1394 HARRISON	\$1,718.62	0.01%	3732 020	980 Folsom St	\$819.76	0.02%
3519 017	365 10TH	\$1,537.05	0.03%	3732 028	974 Folsom St	\$4,260.90	0.02%
3519 020	63 SHERIDAN	\$797.68	0.04%	3732 151	976 Folsom St	\$824.24	0.11%
3313 023	03 SHEKIDAN	80.151ډ	0.0270	3/32 132	370 TOISOITI 31	9024.24	0.0270

3519 024	59 SHERIDAN	\$819.90	0.02%	3753 022	964 HARRISON	\$2,694.40	0.07%
3519 025	55 SHERIDAN	\$983.63	0.03%	3753 024	970 HARRISON	\$570.74	0.01%
3519 026	45 SHERIDAN	\$1,433.84	0.04%	3753 025	972 HARRISON	\$877.54	0.02%
3519 030	30 SHERIDAN	\$1,351.12	0.04%	3753 026	976 HARRISON	\$802.31	0.02%
3519 031	34 SHERIDAN	\$817.73	0.02%	3753 027	980 HARRISON	\$837.86	0.02%
3519 032	38 SHERIDAN	\$904.50	0.02%	3753 027	984 HARRISON	\$903.36	0.02%
3519 033	44 SHERIDAN	\$608.27	0.02%	3753 029	986 HARRISON	\$695.92	0.02%
3519 033	44 SHERIDAN	3000.27	0.0270	3733 023	300 HARRISON	Ç033.3 <u>2</u>	0.0270
035A	62 SHERIDAN	\$1,031.18	0.03%	3753 033	285 CLARA	\$789.64	0.02%
3519 036	70 SHERIDAN	\$620.63	0.02%	3753 034	283 CLARA	\$314.56	0.01%
3519 037	78 SHERIDAN	\$696.42	0.02%	3753 037	275 CLARA	\$810.15	0.02%
3519 038	353 10TH	\$1,801.49	0.05%	3753 041	261 CLARA	\$780.48	0.02%
3519 039	347 10TH	\$626.38	0.02%	3753 042	255 CLARA	\$1,411.03	0.04%
3519 040	341 10TH	\$767.34	0.02%	3753 048	241 CLARA	\$544.12	0.01%
3519 041	335 10TH	\$1,129.41	0.03%	3753 049	237 CLARA	\$640.44	0.02%
3519 042	331 10TH	\$771.39	0.02%	3753 056	910 HARRISON	\$2,887.13	0.08%
3519 043	327 10TH	\$730.26	0.02%	3753 050	210 CLARA	\$900.74	0.02%
3519 044	321 10TH	\$1,123.68	0.02%	3753 057	212 CLARA	\$812.24	0.02%
3519 044						\$601.39	
	315 10TH	\$1,070.75	0.03%	3753 059 3753 060	214 CLARA		0.02%
3519 046	1379 FOLSOM	\$2,761.54	0.07%		218 CLARA	\$1,599.81	0.04%
3519 050	1365 FOLSOM	\$1,062.67	0.03%	3753 061	222 CLARA	\$792.20	0.02%
3519 052	1353 FOLSOM	\$1,006.45	0.03%	3753 062	224 VCLARA	\$303.72	0.01%
3519 053	1347 FOLSOM	\$1,244.13	0.03%	3753 063	228 CLARA	\$484.06	0.01%
3519 056	136 DORE	\$740.23	0.02%	3753 070	254 CLARA	\$2,579.12	0.07%
3519 057	142 DORE	\$955.24	0.03%	3753 071	254 VCLARA	\$379.94	0.01%
3519 058	144 DORE	\$679.81	0.02%	3753 072	258 CLARA	\$640.12	0.02%
3519 059	149 DORE	\$1,294.01	0.03%	3753 075	268 CLARA	\$693.53	0.02%
3519 060	139 DORE	\$1,399.10	0.04%	3753 076	272 CLARA	\$693.53	0.02%
3519 062	123 DORE	\$1,006.27	0.03%	3753 077	274 CLARA	\$843.21	0.02%
3519 063	1335 FOLSOM	\$1,373.46	0.04%	3753 078	278 CLARA	\$532.40	0.01%
3519 064	1335 FOLSOM	\$4,616.13	0.12%	3753 079	363 06TH	\$4,046.21	0.11%
3519 065	1331 FOLSOM	\$749.07	0.02%	3753 081	345 06TH	\$2,168.80	0.06%
3519 066	135 DORE	\$1,682.32	0.04%	3753 082	285 SHIPLEY	\$697.63	0.02%
3519 067	342 A09TH	\$4,835.71	0.13%	3753 083	279 SHIPLEY	\$731.21	0.02%
3519 068	1359 FOLSOM	\$610.81	0.02%	3753 084	277 SHIPLEY	\$692.17	0.02%
3519 069	130 DORE	\$1,807.13	0.05%	3753 085	275 SHIPLEY	\$875.43	0.02%
3519 070	83 SHERIDAN	\$735.47	0.02%	3753 089	0 V	\$355.99	0.01%
3519 072	385 10TH	\$148.39	0.00%	3753 090	273 SHIPLEY	\$355.99	0.01%
3519 073	385 10TH	\$147.09	0.00%	3753 093	241 SHIPLEY	\$551.60	0.01%
3519 074	385 10TH	\$154.38	0.00%	3753 094	239 SHIPLEY	\$887.79	0.02%
3519 075	385 10TH	\$150.21	0.00%	3753 095	237 SHIPLEY	\$600.03	0.02%
3519 076	385 10TH	\$148.39	0.00%	3753 096	233 VSHIPLEY	\$356.37	0.01%
3519 077	385 10TH	\$160.63	0.00%	3753 097	229 SHIPLEY	\$543.79	0.01%
3519 078	385 10TH	\$154.38	0.00%	3753 098	227 SHIPLEY	\$600.41	0.02%
3519 079	385 10TH	\$150.21	0.00%	3753 099	225 SHIPLEY	\$371.99	0.01%
3519 080	75 SHERIDAN	\$275.63	0.01%	3753 100	219 SHIPLEY	\$356.37	0.01%
3519 081	75 SHERIDAN	\$286.69	0.01%	3753 101	215 SHIPLEY	\$593.57	0.02%
3519 082	75 SHERIDAN	\$246.99	0.01%	3753 106	923 FOLSOM	\$12,582.77	0.33%
3519 083	75 SHERIDAN	\$241.13	0.01%	3753 113	33 FALMOUTH	\$1,495.49	0.04%
3519 084	56 SHERIDAN	\$315.58	0.01%	3753 114	953 FOLSOM	\$1,036.84	0.03%
3519 085	56 SHERIDAN	\$314.67	0.01%	3753 115	258 SHIPLEY	\$625.65	0.02%
3519 086	56 SHERIDAN	\$291.24	0.01%	3753 116	260 VSHIPLEY	\$384.88	0.01%
3519 087	56 SHERIDAN	\$288.90	0.01%	3753 117	274 SHIPLEY	\$551.60	0.01%
3519 088	52 SHERIDAN	\$178.37	0.00%	3753 118	276 SHIPLEY	\$760.24	0.02%
3519 089	52 SHERIDAN	\$163.92	0.00%	3753 119	278 SHIPLEY	\$681.76	0.02%
3519 090	52 SHERIDAN	\$160.41	0.00%	3753 120	985 FOLSOM	\$1,319.30	0.03%
	ı				1		

3519 091	52 SHERIDAN	\$174.20	0.00%	3753 121	989 FOLSOM	\$2,224.75	0.06%
3519 092	52 SHERIDAN	\$160.41	0.00%	3753 122	301 06TH	\$3,115.06	0.08%
3519 093	52 SHERIDAN	\$174.20	0.00%	3753 129	981 FOLSOM	\$720.49	0.02%
3520 001	1401 FOLSOM	\$1,140.01	0.03%	3753 130	977 FOLSOM	\$1,022.26	0.03%
3520 002	320 10TH	\$1,912.73	0.05%	3753 131	973 FOLSOM	\$811.92	0.02%
3520 004	340 10TH	\$10,706.82	0.28%	3753 132	969 FOLSOM	\$2,640.85	0.07%
3520 010	364 10TH	\$1,024.96	0.03%	3753 138	951 FOLSOM	\$767.56	0.02%
3520 015	1420 HARRISON	\$843.55	0.02%	3753 139	947 FOLSOM	\$871.14	0.02%
3520 020	381 11TH	\$1,123.68	0.03%	3753 141	931 FOLSOM	\$1,568.03	0.04%
3520 024	369 11TH	\$1,646.55	0.04%	3753 142	218 VSHIPLEY	\$2,352.05	0.06%
3520 025	369 11TH	\$1,645.60	0.04%	3753 145	915 FOLSOM	\$3,041.87	0.08%
3520 026	365 11TH	\$799.60	0.02%	3753 146	300 VFOLSOM	\$427.08	0.01%
3520 027	355 11TH	\$3,559.61	0.09%	3753 148	377 06TH	\$2,617.29	0.07%
3520 028	333 11TH	\$1,162.25	0.03%	3753 150	928 HARRISON	\$4,632.74	0.12%
3520							
028A	0 V	\$1,634.72	0.04%	3753 152	271 SHIPLEY	\$223.29	0.01%
3520	40.7/11/10/05	6244.22	0.040/	2752.452	272 CHIDLEY	¢226.00	0.040/
028B	40 VJUNIPER	\$244.23	0.01%	3753 153	273 SHIPLEY	\$226.80	0.01%
3520 029 3520	319 11TH	\$2,477.50	0.07%	3753 154	271 SHIPLEY	\$213.79	0.01%
030B	1475 FOLSOM	\$1,635.07	0.04%	3753 155	273 SHIPLEY	\$213.79	0.01%
3520	117313133	ψ1,055.07	0.0 170	0700 100	275 51111 221	Ψ213.73	0.0170
030C	1475 FOLSOM	\$2,844.46	0.07%	3753 156	273 SHIPLEY	\$226.80	0.01%
3520 031	1455 FOLSOM	\$5,171.36	0.14%	3753 157	273 SHIPLEY	\$223.29	0.01%
3520 037	47 JUNIPER	\$540.03	0.01%	3753 158	281 CLARA	\$271.88	0.01%
3520 039	41 JUNIPER	\$712.67	0.02%	3753 159	281 CLARA	\$276.96	0.01%
3520 043	1425 FOLSOM	\$2,902.38	0.08%	3753 160	281 CLARA	\$248.20	0.01%
3520 044	1435 FOLSOM	\$3,160.26	0.08%	3753 161	281 CLARA	\$248.20	0.01%
3520 047	1415 FOLSOM	\$728.96	0.02%	3753 162	281 CLARA	\$232.32	0.01%
3520 050	50 JUNIPER	\$1,449.92	0.04%	3753 163	2810 CLARA	\$232.32	0.01%
3520 052	1489 FOLSOM	\$565.56	0.01%	3753 164	2810 CLARA	\$231.93	0.01%
3520 053	1489 FOLSOM	\$273.36	0.01%	3753 165	2810 CLARA	\$231.93	0.01%
3520 054	1489 FOLSOM	\$263.47	0.01%	3753 169	260 CLARA	\$228.99	0.01%
3520 055	1489 FOLSOM	\$241.47	0.01%	3753 170	260 CLARA	\$219.36	0.01%
3520 056	1489 FOLSOM	\$275.57	0.01%	3753 171	260 CLARA	\$208.43	0.01%
3520 057	1489 FOLSOM	\$264.90	0.01%	3753 172	260 CLARA	\$216.24	0.01%
3520 058	1489 FOLSOM	\$482.78	0.01%	3753 173	260 CLARA	\$228.99	0.01%
3520 059	1489 FOLSOM	\$529.24	0.01%	3753 174	260 CLARA	\$219.36	0.01%
3520 060	1488 HARRISON	\$199.85	0.01%	3753 175	260 CLARA	\$239.66	0.01%
3520 061	1488 HARRISON	\$168.74	0.00%	3753 176	260 CLARA	\$246.69	0.01%
3520 062	1488 HARRISON	\$199.33	0.01%	3753 177	920 HARRISON	\$292.58	0.01%
3520 063	1488 HARRISON	\$199.33	0.01%	3753 178	920 HARRISON	\$238.17	0.01%
3520 064	1488 HARRISON	\$180.85	0.00%	3753 179	920 HARRISON	\$306.89	0.01%
3520 065	1488 HARRISON	\$199.85	0.01%	3753 180	920 HARRISON	\$206.55	0.01%
3520 066	1488 HARRISON	\$168.74	0.00%	3753 181	920 HARRISON	\$304.94	0.01%
3520 067	1488 HARRISON	\$199.33	0.01%	3753 182	920 HARRISON	\$239.73	0.01%
3520 068	1488 HARRISON	\$199.33	0.01%	3753 183	920 HARRISON	\$240.13	0.01%
3520 069	1488 HARRISON	\$182.54	0.00%	3753 184	920 HARRISON	\$242.99	0.01%
3520 070	1488 HARRISON	\$220.28	0.01%	3753 185	920 HARRISON	\$238.17	0.01%
3520 071	1488 HARRISON	\$194.51	0.01%	3753 186	920 HARRISON	\$242.99	0.01%
3520 072	1488 HARRISON	\$225.10	0.01%	3753 187	920 HARRISON	\$206.55	0.01%
3520 073	1488 HARRISON	\$226.92	0.01%	3753 188	920 HARRISON	\$243.12	0.01%
3520 074	1488 HARRISON	\$207.66	0.01%	3753 189	920 HARRISON	\$239.73	0.01%
3520 075	1488 HARRISON	\$122.28	0.00%	3753 190	920 HARRISON	\$243.12	0.01%
3520 076	1498 HARRISON	\$104.71	0.00%	3753 191	221 CLARA, #1	\$291.36	0.01%
3520 077	45 JUNIPER	\$319.34	0.01%	3753 192	221 CLARA, #2	\$236.95	0.01%
3520 078	45 JUNIPER	\$320.51	0.01%	3753 193	221 CLARA, #3	\$305.67	0.01%

3520 079	45 JUNIPER	\$327.67	0.01%	3753 194	221 CLARA, #4	\$205.32	0.01%
3520 080	360 10TH	\$258.90	0.01%	3753 195	221 CLARA, #5	\$303.72	0.01%
3520 081	360 10TH	\$258.64	0.01%	3753 196	221 CLARA, #6	\$238.51	0.01%
3520 082	360 10TH	\$263.20	0.01%	3753 197	221 CLARA, #7	\$238.90	0.01%
3520 083	360 10TH	\$226.37	0.01%	3753 198	221 CLARA, #8	\$241.77	0.01%
3520 084	360 10TH	\$239.90	0.01%	3753 199	221 CLARA, #9	\$236.95	0.01%
3520 085	360 10TH	\$219.60	0.01%	3753 200	221 CLARA, #10	\$241.77	0.01%
3520 083	3800 10TH	\$660.89	0.01%	3753 200	221 CLARA, #10	\$205.32	0.01%
3520 087	380 10TH	\$277.32	0.02%	3753 201	221 CLARA, #11	\$241.90	0.01%
3520 088	380 10TH	\$218.49	0.01%	3753 202	221 CLARA, #13	\$241.90	0.01%
3520 083	380 10TH	\$271.86	0.01%	3753 203	221 CLARA, #13	\$238.51	0.01%
3520 090	380 10TH	\$271.80	0.01%	3753 204	249 SHIPLEY	\$257.10	0.01%
3520 091	380 10TH	\$264.57	0.01%	3753 207	249 SHIPLEY	\$204.65	0.01%
3520 092	380 10TH	\$204.37	0.01%	3753 208	249 SHIPLEY	\$204.65	0.01%
3520 093	380 10TH	\$232.61	0.01%	3753 209		\$204.63	
		-			249 SHIPLEY		0.01%
3520 095	380 10TH	\$206.39	0.01%	3753 211	249 SHIPLEY	\$241.35	0.01%
3520 096	380 10TH	\$192.20	0.01%	3753 212	249 SHIPLEY	\$241.35	0.01%
3520 097	380 10TH	\$293.98	0.01%	3753 213	249 SHIPLEY	\$204.78	0.01%
3520 098	380 10TH	\$199.75	0.01%	3753 214	249 SHIPLEY	\$204.65	0.01%
3520 099	380 10TH	\$199.75	0.01%	3753 215	249 SHIPLEY	\$204.65	0.01%
3520 100	380 10TH	\$298.80	0.01%	3753 216	249 SHIPLEY	\$204.78	0.01%
3520 101	380 10TH	\$205.09	0.01%	3753 217	249 SHIPLEY	\$241.35	0.01%
3520 102	380 10TH	\$201.31	0.01%	3753 218	249 SHIPLEY	\$241.35	0.01%
3520 103	380 10TH	\$260.79	0.01%	3753 219	236 CLARA	\$316.13	0.01%
3520 104	380 10TH	\$216.15	0.01%	3753 220	236 CLARA	\$319.51	0.01%
3520 105	380 10TH	\$271.86	0.01%	3753 221	236 CLARA	\$237.78	0.01%
3520 106	380 10TH	\$296.59	0.01%	3753 222	236 CLARA	\$232.70	0.01%
3520 107	380 10TH	\$264.57	0.01%	3753 223	236 CLARA	\$331.75	0.01%
3520 108	380 10TH	\$301.53	0.01%	3753 224	236 CLARA	\$334.87	0.01%
3520 109	380 10TH	\$261.57	0.01%	3753 225	965 FOLSOM	\$294.30	0.01%
3520 110	380 10TH	\$277.19	0.01%	3753 226	965 FOLSOM	\$342.32	0.01%
3520 111	380 10TH	\$243.09	0.01%	3753 227	965 FOLSOM	\$306.92	0.01%
3520 112	380 10TH	\$293.98	0.01%	3753 228	965 FOLSOM	\$253.30	0.01%
3520 113	380 10TH	\$275.63	0.01%	3753 229	965 FOLSOM	\$295.47	0.01%
3520 114	380 10TH	\$266.91	0.01%	3753 230	965 FOLSOM	\$232.99	0.01%
3520 115	380 10TH	\$298.80	0.01%	3753 231	965 FOLSOM	\$226.10	0.01%
3520 116	380 10TH	\$266.78	0.01%	3753 232	965 FOLSOM	\$231.69	0.01%
3520 117	380 10TH	\$256.89	0.01%	3753 233	965 FOLSOM	\$327.23	0.01%
3520 131	371 SITUS TO BE ASSIGNED	\$1,425.29	0.04%	3753 234	965 FOLSOM	\$242.50	0.01%
3521 002	314 11TH	\$1,265.26	0.03%	3753 235	965 FOLSOM	\$261.63	0.01%
3521 003	316 11TH	\$1,473.15	0.04%	3753 236	965 FOLSOM	\$233.51	0.01%
3521 004	320 11TH	\$1,069.91	0.03%	3753 237	965 FOLSOM	\$236.51	0.01%
3521 005	340 11TH	\$1,954.37	0.05%	3753 238	965 FOLSOM	\$230.13	0.01%
3521 007	350 V11TH	\$382.03	0.01%	3753 239	965 FOLSOM	\$235.21	0.01%
3521 008	354 11TH	\$747.07	0.02%	3753 241	950 HARRISON	\$312.58	0.01%
3521 009	360 11TH	\$633.07	0.02%	3753 242	950 HARRISON	\$334.32	0.01%
3521 010	364 11TH	\$1,143.72	0.03%	3753 243	950 HARRISON	\$301.65	0.01%
3521 011	368 11TH	\$768.52	0.02%	3753 244	950 HARRISON	\$281.48	0.01%
3521 013	398 11TH	\$4,664.36	0.12%	3753 245	950 HARRISON	\$287.59	0.01%
3521 019	365 12TH	\$543.10	0.01%	3753 246	950 HARRISON	\$287.59	0.01%
3521 022	333 12TH	\$7,205.53	0.19%	3753 247	950 HARRISON	\$239.83	0.01%
3521 027	1585 FOLSOM	\$2,498.46	0.07%	3753 248	950 HARRISON	\$234.49	0.01%
3521 030	1585 FOLSOM	\$1,856.16	0.05%	3753 249	950 HARRISON	\$312.45	0.01%
3521 031	1553 FOLSOM	\$785.67	0.02%	3753 250	950 HARRISON	\$272.10	0.01%
3521 032	1545 FOLSOM	\$591.36	0.02%	3753 251	950 HARRISON	\$224.47	0.01%
3521 033	1539 FOLSOM	\$828.11	0.02%	3753 252	950 HARRISON	\$322.73	0.01%

3521 052	43 NORFOLK	\$433.06	0.01%	3753 253	950 HARRISON	\$273.80	0.01%
3521						_	
053A	33 NORFOLK	\$927.87	0.02%	3753 254	950 HARRISON	\$277.57	0.01%
3521 055	351 12TH	\$1,301.37	0.03%	3753 255	950 HARRISON	\$217.44	0.01%
3521 056	1532 HARRISON	\$4,388.97	0.12%	3753 256	950 HARRISON	\$223.30	0.01%
3521 057	1515 FOLSOM	\$892.82	0.02%	3753 257	950 HARRISON	\$207.42	0.01%
3521 058	1501 FOLSOM	\$1,558.59	0.04%	3753 258	950 HARRISON	\$218.22	0.01%
3521 059	65 NORFOLK	\$175.67	0.00%	3753 259	950 HARRISON	\$207.42	0.01%
3521 060	65 NORFOLK	\$228.64	0.01%	3753 260	950 HARRISON	\$218.22	0.01%
3521 061	65 NORFOLK	\$169.94	0.00%	3753 261	950 HARRISON	\$207.42	0.01%
3521 062	65 NORFOLK	\$182.43	0.00%	3753 262	950 HARRISON	\$224.34	0.01%
3521 063	65 NORFOLK	\$295.15	0.01%	3753 263	950 HARRISON	\$208.72	0.01%
3521 064	65 NORFOLK	\$233.58	0.01%	3753 264	950 HARRISON	\$257.53	0.01%
3521 065	55 NORFOLK	\$188.42	0.00%	3753 265	950 HARRISON	\$244.64	0.01%
3521 066	55 NORFOLK	\$205.73	0.01%	3753 266	950 HARRISON	\$233.71	0.01%
3521 067	55 NORFOLK	\$186.08	0.00%	3753 267	950 HARRISON	\$233.97	0.01%
3521 068	55 NORFOLK	\$205.73	0.01%	3753 268	950 HARRISON	\$234.49	0.01%
3521 074	55 NORFOLK	\$178.79	0.00%	3753 269	950 HARRISON	\$234.49	0.01%
3521 075	55 NORFOLK	\$205.73	0.01%	3753 270	950 HARRISON	\$239.83	0.01%
3521 077	374 11TH	\$267.95	0.01%	3753 271	950 HARRISON	\$234.49	0.01%
3521 078	374 11TH	\$212.51	0.01%	3753 272	950 HARRISON	\$234.49	0.01%
3521 079	374 11TH	\$216.41	0.01%	3753 273	950 HARRISON	\$231.11	0.01%
3521 080	0	\$321.45	0.01%	3753 274	950 HARRISON	\$230.59	0.01%
3521 081	374 11TH	\$317.93	0.01%	3753 275	950 HARRISON	\$236.31	0.01%
3521 082	374 11TH	\$315.33	0.01%	3753 276	950 HARRISON	\$234.23	0.01%
3521 083	49 NORFOLK	\$308.72	0.01%	3753 277	950 HARRISON	\$235.92	0.01%
3521 084	51 NORFOLK	\$308.85	0.01%	3753 278	950 HARRISON	\$229.67	0.01%
3521 086	3050 12TH	\$2,354.71	0.06%	3753 279	950 HARRISON	\$235.01	0.01%
3521 088	16 NORFOLK	\$186.64	0.00%	3753 280	950 HARRISON	\$220.30	0.01%
3521 089	1800 NORFOLK	\$193.54	0.01%	3753 281	950 HARRISON	\$230.19	0.01%
3521 090	2000 NORFOLK	\$186.64	0.00%	3753 282	950 HARRISON	\$220.30	0.01%
3521 091	2200 NORFOLK	\$193.54	0.01%	3753 283	950 HARRISON	\$230.19	0.01%
3521 092	1527 FOLSOM	\$3,107.70	0.08%	3753 284	950 HARRISON	\$220.30	0.01%
3521 093	1525 FOLSOM	\$1,202.92	0.03%	3753 285	950 HARRISON	\$239.05	0.01%
3522 001	1601 FOLSOM	\$447.79	0.01%	3753 286	950 HARRISON	\$220.30	0.01%
3522 002	314 12TH	\$773.82	0.02%	3753 287	250 CLARA	\$279.16	0.01%
3522 003	320 12TH	\$995.19	0.03%	3753 288	250 CLARA	\$227.36	0.01%
3522 004	2 ISIS	\$1,102.40	0.03%	3753 289	250 CLARA	\$271.74	0.01%
3522 005	332 12TH	\$619.15	0.02%	3753 290	250 CLARA	\$266.53	0.01%
3522 014	396 12TH	\$1,369.86	0.04%	3753 291	250 CLARA	\$257.29	0.01%
3522 016	1610 HARRISON	\$401.42	0.01%	3753 292	250 CLARA	\$254.43	0.01%
3522 017	1610 HARRISON	\$1,431.68	0.04%	3753 293	250 CLARA	\$222.41	0.01%
3522 019	28 13TH	\$990.43	0.03%	3753 294	250 CLARA	\$278.12	0.01%
3522 026	27 BERNICE	\$464.32	0.01%	3753 295	250 CLARA	\$227.36	0.01%
3522 027	P000	\$314.64	0.01%	3753 296	250 CLARA	\$257.16	0.01%
3522 028	21 BERNICE	\$961.61	0.03%	3753 297	250 CLARA	\$226.97	0.01%
3522 030	22 BERNICE	\$458.82	0.01%	3753 298	250 CLARA	\$226.97	0.01%
3522 032	30 BERNICE	\$620.19	0.02%	3753 299	250 CLARA	\$218.64	0.01%
3522 033	50 13TH	\$1,602.27	0.04%	3753 300	250 CLARA	\$226.97	0.01%
3522 038	60 13TH	\$1,770.06	0.05%	3753 301	250 CLARA	\$213.82	0.01%
3522 042	39 ISIS	\$1,110.36	0.03%	3753 302	210 SHIPLEY	\$286.95	0.01%
3522 044	27 ISIS	\$1,398.78	0.04%	3753 303	210 SHIPLEY	\$291.50	0.01%
3522 048	26 ISIS	\$793.34	0.02%	3753 304	210 SHIPLEY	\$291.50	0.01%
3522 052	52 ISIS	\$480.28	0.01%	3753 311		\$307.30	0.01%
3522 053	56 ISIS	\$632.21	0.02%	3753 312		\$325.39	0.01%
3522 054	70 13TH	\$1,530.29	0.04%	3753 315		\$291.69	0.01%

3522 058	1689 FOLSOM	\$874.48	0.02%	3753 316		\$295.08	0.01%
3522 059	1681 FOLSOM	\$818.56	0.02%	3753 317		\$295.08	0.01%
3522 060	1675 VFOLSOM	\$353.52	0.01%	3753 317		\$295.08	0.01%
3522 061	1669 VFOLSOM	\$353.52	0.01%	3753 328		\$162.51	0.00%
3522 062	1665 FOLSOM	\$603.42	0.02%	3753 329		\$151.19	0.00%
3522 064	1655 FOLSOM	\$3,551.20	0.09%	3753 323		\$121.91	0.00%
3522 065	1645 FOLSOM	\$1,667.43	0.03%	3753 330		\$180.22	0.00%
3522 067	1631 FOLSOM	\$745.54	0.04%	3753 331		\$131.67	0.00%
3522 067	1625 FOLSOM	\$966.67	0.02%	3753 332		\$167.46	0.00%
3522 069	1621 FOLSOM	\$661.72	0.02%	3753 334		\$129.59	0.00%
3522 070	1615 FOLSOM	\$728.32	0.02%	3753 331		\$121.91	0.00%
3522 071	1609 FOLSOM	\$397.59	0.01%	3753 336		\$180.48	0.00%
3522 074	0 V	\$571.14	0.01%	3753 337		\$131.54	0.00%
3522 077	338 12TH	\$767.25	0.01%	3753 337		\$168.24	0.00%
3522 077	21 ISIS	\$206.98	0.01%	3753 330		\$129.85	0.00%
3522 080	21 ISIS	\$210.50	0.01%	3753 340		\$121.78	0.00%
3522 080	21 ISIS	\$208.15	0.01%	3753 340		\$181.00	0.00%
3522 081	21 ISIS	\$210.50	0.01%	3753 341		\$131.28	0.00%
3522 082	358 12TH	\$255.81	0.01%	3753 342		\$169.15	0.00%
3522 080	358 12TH	\$181.88	0.00%	3753 343		\$129.85	0.00%
3522 087	358 12TH	\$155.98	0.00%	3754 001	1001 FOLSOM	\$1,440.79	0.04%
3522 088	358 12TH	\$155.98	0.00%	3754 001	316 06TH	\$959.90	0.04%
3522 089	358 12TH	\$150.70	0.00%	3754 002	344 06TH	\$3,198.06	0.03%
3522 090	3588 12TH	\$157.93	0.00%	3754 007	1020 HARRISON	\$2,881.65	0.08%
3522 091	358 12TH	\$137.93	0.00%	3754 013	385 07TH	\$10,435.21	0.08%
3522 092	358 12TH	\$174.83	0.00%	3754 017	335 07TH	\$2,400.36	0.06%
3522 093	358 12TH	\$102.88	0.00%	3754 018	22 CLEVELAND	\$663.92	0.00%
3522 094	358 12TH	\$174.83	0.00%	3754 020	28 CLEVELAND	\$843.55	0.02%
3522 093	358 12TH	\$170.34	0.00%	3754 027	32 CLEVELAND	\$506.05	0.01%
3522 090	358 12TH	\$157.67	0.00%	3754 028	40 CLEVELAND	\$600.03	0.01%
3522 097	35 12TH	\$131.08	0.00%	3754 029	321 07TH	\$1,688.14	0.02%
3522 098	35 12TH	\$149.80	0.00%	3754 030	333 07TH	\$1,701.15	0.04%
3522 100	358 12TH	\$133.02	0.00%	3754 031	1099 FOLSOM	\$834.46	0.02%
3522 100	358 12TH	\$157.28	0.00%	3754 034	1089 FOLSOM	\$823.61	0.02%
3522 101	356 12TH	\$137.28	0.00%	3754 038	1075 FOLSOM	\$1,504.69	0.02%
3522 102	356 12TH	\$213.19	0.01%	3754 039	1067 FOLSOM	\$2,143.81	0.04%
3522 103	356 12TH	\$213.45	0.01%	3754 040	1061 FOLSOM	\$2,026.22	0.05%
3522 104	356 12TH	\$214.36	0.01%	3754 041	12 SHERMAN	\$418.85	0.03%
3522 103 3522 106	20 BERNICE	\$162.67		3754 042	16 SHERMAN	\$1,688.90	0.01%
3522 100	20 BERNICE	\$152.67	0.00%	3754 045	85 COLUMBIA SQUARE	\$1,088.90	0.04%
3522 107	20 BERNICE	\$163.32	0.00%	3754 045	75 COLUMBIA SQUARE	\$3,362.71	0.03%
3522 108	20 BERNICE	\$169.57	0.00%	3754 040	59 COLUMBIA SQUARE	\$2,187.01	0.05%
3522 103	20 BERNICE	\$155.38	0.00%	3754 048	43 COLUMBIA SQUARE	\$3,353.76	0.09%
3522 110	20 BERNICE	\$133.38	0.00%	3754 049	1015 FOLSOM	\$3,560.66	0.09%
3522 111	20 BERNICE	\$149.39	0.00%	3754 057	1035 FOLSOM	\$14,670.85	0.39%
3522 112	20 BERNICE	\$137.81	0.00%	3754 059	39 COLUMBIA SQUARE	\$1,509.81	0.39%
3522 113	1 BERNICE	\$752.80	0.00%	3754 059	1091 FOLSOM	\$1,522.79	0.04%
3522 114	5 BERNICE	\$1,036.53	0.02%	3754 066	1091 FOLSOM	\$1,322.79	0.04%
3522 113	3 BERNICE	\$1,030.33	0.03%	3754 060	1000 HARRISON	\$719.92	0.02%
3522 117	24 BERNICE	\$482.61	0.03%	3754 067	340 06TH	\$174.68	0.02%
3522 117	26 BERNICE	\$467.78	0.01%	3754 068	340 06TH	\$174.08	0.00%
3522 118	24 ISIS	\$587.83	0.01%	3754 009	340 06TH	\$265.66	0.00%
3522 119	22 ISIS	\$568.56	0.02%	3754 070	340 06TH	\$263.89	0.01%
3523 001	1501-1511 Harrison	\$9,434.62	0.01%	3754 071	340 06TH	\$285.19	0.01%
3523 001	1617-1651 HARRISON ST	\$2,170.98	0.25%	3754 072	340 06TH	\$304.06	0.01%
3523 012	428-436 11TH ST	\$3,435.04	0.09%	3754 074	340 06TH	\$309.13	0.01%

3523 013	1591-1599 HARRISON ST	\$3,825.26	0.10%	3754 075	340 06TH	\$286.10	0.01%
3524 066	450 10TH	\$59,923.91	1.57%	3754 076	340 06TH	\$368.74	0.01%
3525 001	1301 HARRISON	\$3,377.79	0.09%	3754 077	340 06TH	\$281.93	0.01%
3525 002	414 09TH	\$4,230.30	0.11%	3754 078	155 HARRIET	\$203.23	0.01%
3525 006	440 09TH	\$3,905.29	0.10%	3754 079	155 HARRIET	\$294.73	0.01%
3525 008	450 09TH	\$3,991.99	0.10%	3754 080	155 HARRIET	\$211.95	0.01%
3525 010	460 09TH	\$3,430.74	0.09%	3754 081	155 HARRIET	\$217.68	0.01%
3525 012	468 09TH	\$2,701.37	0.07%	3754 082	155 HARRIET	\$223.66	0.01%
3525 020	1112 BRYANT	\$999.00	0.03%	3754 083	155 HARRIET	\$223.66	0.01%
3525 021	291 DORE	\$1,097.67	0.03%	3754 084	155 HARRIET	\$223.66	0.01%
3525 027	251 DORE	\$439.41	0.01%	3754 085	1550 HARRIET	\$218.07	0.01%
3525 031	233 DORE	\$1,054.48	0.03%	3754 086	0	\$217.03	0.01%
3525 032	229 DORE	\$587.43	0.02%	3754 087	155 HARRIET	\$217.03	0.01%
3525 033	225 DORE	\$661.59	0.02%	3754 088	155 HARRIET	\$211.04	0.01%
3525 034	219 DORE	\$776.93	0.02%	3754 089	155 HARRIET	\$217.42	0.01%
3525 035	215 DORE	\$652.56	0.02%	3754 090	155 HARRIET	\$214.81	0.01%
3525 039	234 DORE	\$675.41	0.02%	3754 091	155 HARRIET	\$214.81	0.01%
3525 043	250 DORE	\$836.62	0.02%	3754 092	155 HARRIET	\$214.81	0.01%
3525 046	0 V	\$899.79	0.02%	3754 093	155 HARRIET	\$209.48	0.01%
3525 047	266 DORE	\$1,958.79	0.05%	3754 094	155 HARRIET	\$217.03	0.01%
3525 054	1168 BRYANT	\$619.55	0.02%	3754 095	155 HARRIET	\$217.03	0.01%
3525 055	1174 BRYANT	\$1,359.97	0.04%	3754 096	155 HARRIET	\$213.38	0.01%
3525 056	1190 BRYANT	\$822.68	0.02%	3754 097	322 06TH	\$228.75	0.01%
3525 057	479 10TH	\$1,265.55	0.03%	3754 098	322 06TH	\$201.55	0.01%
3525 060	455 10TH	\$986.23	0.03%	3754 099	322 06TH	\$173.96	0.00%
3525 063	447 10TH	\$2,540.92	0.07%	3754 100	322 06TH	\$281.33	0.01%
3525 065	425 10TH	\$1,730.49	0.05%	3754 101	322 06TH	\$336.26	0.01%
3525 067	413 10TH	\$1,060.85	0.03%	3754 102	322 6TH	\$316.08	0.01%
3525 068	405 V10TH	\$617.52	0.02%	3754 103	322 6TH	\$230.05	0.01%
3525 069	1385 HARRISON	\$800.55	0.02%	3754 104	322 6TH	\$230.05	0.01%
3525 070	1377 HARRISON	\$857.81	0.02%	3754 105	322 6TH	\$212.35	0.01%
3525 072	1357 HARRISON	\$1,720.72	0.05%	3754 106	322 6TH	\$230.05	0.01%
3525 074	1351 HARRISON	\$643.38	0.02%	3754 107	322 06TH	\$230.05	0.01%
3525							
074A	204 DORE	\$1,002.16	0.03%	3754 108	322 6TH	\$212.35	0.01%
3525 075	1331 HARRISON	\$672.46	0.02%	3754 109	322 06TH	\$198.04	0.01%
3525 076	1309 HARRISON	\$916.70	0.02%	3754 110	322 6TH	\$229.92	0.01%
3525 077	1307 HARRISON	\$443.52	0.01%	3754 111	322 6TH	\$216.91	0.01%
3525 078	256 DORE	\$1,171.30	0.03%	3754 112	334 06TH	\$124.98	0.00%
3525 079	0 V	\$775.46	0.02%	3754 113	334 06TH	\$212.31	0.01%
3525 080	480 09TH	\$2,401.64	0.06%	3754 114	334 06TH	\$191.62	0.01%
3525 081	430 09TH	\$1,082.03	0.03%	3754 115	334 06TH	\$196.43	0.01%
3525 082	434 9TH	\$1,075.52	0.03%	3754 116	334 06TH	\$217.00	0.01%
3525 083	222 DORE	\$2,249.38	0.06%	3754 117	334 06TH	\$195.91	0.01%
3525 084	250 DORE	\$2,107.67	0.06%	3754 118	334 06TH	\$200.86	0.01%
3525 085	449 10TH	\$2,139.46	0.06%	3754 119	334 06TH	\$195.91	0.01%
3525 086	1104 BRYANT	\$1,404.51	0.04%	3754 120	334 06TH	\$200.86	0.01%
3525 087	1108 BRYANT	\$1,353.72	0.04%	3755 003	310 07TH	\$2,332.44	0.06%
3525 088	1156 BRYANT	\$2,697.97	0.07%	3755 004	310 07TH	\$1,200.10	0.03%
3525 089	1375 HARRISON	\$298.40	0.01%	3755 005	314 07TH	\$640.44	0.02%
3525 090	1375 HARRISON	\$271.20	0.01%	3755 012	362 07TH	\$685.80	0.02%
3525 091	1375 HARRISON	\$251.68	0.01%	3755 014	380 07TH	\$1,036.84	0.03%
3525 092	1375 HARRISON	\$269.77	0.01%	3755 015	384 07TH	\$679.70	0.02%
3525 093	465 10TH	\$359.59	0.01%	3755 016	390 07TH	\$955.24	0.03%
3525 094	465 10TH	\$426.75	0.01%	3755 017	398 07TH	\$1,037.44	0.03%
3525 095	465 10TH	\$211.61	0.01%	3755 018	1110 HARRISON	\$760.64	0.02%

3525 096	465 10TH	\$328.36	0.01%	3755 019	1118 HARRISON	\$1,280.23	0.03%
3525 097	465 10TH	\$213.30	0.01%	3755 021	1124 HARRISON	\$1,408.64	0.04%
3525 098	465 10TH	\$273.04	0.01%	3755 022	1126 HARRISON	\$717.04	0.02%
3525 099	465 10TH	\$277.34	0.01%	3755 023	1144 HARRISON	\$24,135.17	0.63%
3525 100	465 10TH	\$249.48	0.01%	3755 024	10 HERON	\$1,104.43	0.03%
3525 100	465 10TH	\$305.45	0.01%	3755 027	7 HERON	\$1,967.40	0.05%
3525 101	465 10TH	\$210.57	0.01%	3755 027	1170 HARRISON	\$3,111.35	0.08%
3525 102	465 10TH	\$209.66	0.01%	3755 033	1184 HARRISON	\$1,023.74	0.03%
3525 103	465 10TH	\$335.52	0.01%	3755 034	1188 HARRISON	\$1,023.74	0.03%
3525 104	0	\$286.58	0.01%	3755 041	19 HERON	\$1,441.19	0.03%
3525 106	465 10TH	\$263.02	0.01%	3755 044	20 HERON	\$4,716.53	0.12%
3525 100	465 10TH	\$203.02	0.01%	3755 044	32 HERON	\$511.42	0.12%
3525 107	465 10TH	\$249.09	0.01%	3755 050	361 08TH		0.01%
						\$1,252.37	
3525 109	465 10TH	\$186.36	0.00%	3755 052	355 08TH	\$877.66	0.02%
3525 110	465 10TH	\$278.25	0.01%	3755 053	351 08TH	\$1,152.41	0.03%
3525 111	465 10TH	\$213.17	0.01%	3755 054	349 08TH	\$1,367.71	0.04%
3526 005	520 V09TH	\$908.13	0.02%	3755 056	333 8TH	\$21,049.29	0.55%
3526 006	540 09TH	\$9,122.72	0.24%	3755 065	54 RODGERS	\$296.31	0.01%
3526 011	560 09TH	\$3,957.80	0.10%	3755 066	60 RODGERS	\$296.31	0.01%
3526 013	1000 BRANNAN	\$20,551.54	0.54%	3755 067	61 RODGERS	\$296.31	0.01%
3526 016	290 DIVISION	\$6,793.90	0.18%	3755 071	31 RODGERS	\$619.50	0.02%
3526 018	575 10TH	\$1,897.22	0.05%	3755 073	1175 FOLSOM	\$1,886.71	0.05%
3526 019B	1155 BRYANT	\$3,083.96	0.08%	3755 074	1171 FOLSOM	\$777.14	0.02%
3526 020	359 DORE	\$537.58	0.03%	3755 075		\$3,434.34	0.02%
					1161 FOLSOM		
3526 021	359 DORE	\$1,072.72	0.03%	3755 076	1157 FOLSOM	\$1,320.90	0.03%
3527 001	1001 BRANNAN	\$8,879.56	0.23%	3755 077	1155 FOLSOM	\$720.49	0.02%
3528 001	530 10TH ST	\$22,218.47	0.58%	3755 078	1149 FOLSOM	\$898.80	0.02%
3528 007	340 Division St	\$1,091.54	0.03%	3755 079	10 HALLAM	\$2,333.50	0.06%
3528 011	550 10th St	\$2,076.86	0.05%	3755 081	V0016 BRUSH	\$285.10	0.01%
3528 012	590 10th St	\$2,067.74	0.05%	3755 083	23 VBRUSH	\$356.37	0.01%
3726 012	1014 HOWARD	\$1,476.82	0.04%	3755 084	21 BRUSH	\$960.66	0.03%
3726 013	1028 VHOWARD	\$7,920.21	0.21%	3755 085	15 BRUSH	\$575.03	0.02%
3726 015	1032 VHOWARD	\$1,386.71	0.04%	3755 086	V0017 BRUSH	\$575.03	0.02%
3726 017	1038 HOWARD	\$1,054.48	0.03%	3755 087	11 VBRUSH	\$878.94	0.02%
3726 018	1040 HOWARD	\$1,382.63	0.04%	3755 088	50 HALLAM	\$841.06	0.02%
3726 019	1044 HOWARD	\$1,140.35	0.03%	3755 096	5 VHALLAM	\$356.37	0.01%
3726 020	1050 HOWARD	\$1,588.97	0.04%	3755 097	1137 FOLSOM	\$2,326.65	0.06%
3726 021	1054 HOWARD	\$341.93	0.01%	3755 098	1131 FOLSOM	\$938.43	0.02%
3726 022	1058 HOWARD	\$3,095.22	0.08%	3755 099	1129 FOLSOM	\$1,011.99	0.03%
3726 024	1066 HOWARD	\$896.20	0.02%	3755 100	1125 FOLSOM	\$719.53	0.02%
3726 025	1068 HOWARD	\$1,241.11	0.03%	3755 101	1123 FOLSOM	\$1,214.20	0.03%
3726 026	575 NATOMA	\$2,653.27	0.07%	3755 102	108 LANGTON	\$775.61	0.02%
3726 027	1078 HOWARD	\$1,461.80	0.04%	3755 102	110 LANGTON	\$580.05	0.02%
3726 027	1082 HOWARD	\$761.66	0.04%	3755 103	120 LANGTON	\$677.92	0.02%
3726 029	1084 HOWARD	\$1,150.00	0.02%	3755 104	148 LANGTON	\$590.06	0.02%
3726 030	1088 HOWARD	\$719.92	0.03%	3755 107	152 LANGTON	\$893.59	0.02%
3726 030	0 V	\$427.08	0.02%	3755 107	158 LANGTON	\$702.39	0.02%
3726 033	185 V07TH	\$5,245.86	0.01%	3755 108	162 LANGTON	\$767.99	0.02%
3726 034	V0173 07TH	\$5,245.86	0.14%	3755 110	168 LANGTON	\$683.91	0.02%
3726 034	599 VNATOMA	\$5,245.86	0.14%	3755 110	172 LANGTON	\$1,010.72	0.02%
3726 036	581 VNATOMA	\$5,245.48	0.14%	3755 111	176 LANGTON	\$1,010.72	0.03%
3726 036		\$5,245.48		3755 112			
3726 037	V0585 NATOMA	\$5,245.48	0.14%	3/33 113	182 LANGTON	\$757.39	0.02%
037A	587 NATOMA	\$5,269.43	0.14%	3755 117	171 LANGTON	\$787.44	0.02%
3726 038	581 NATOMA	\$874.65	0.02%	3755 130	340 07TH	\$7,850.88	0.21%
		, , ,	/ -		1	,.,	,,,

3726 039	569 NATOMA	\$889.62	0.02%	3755 131	300 07TH	\$3,537.68	0.09%
3726 040	565 NATOMA	\$633.60	0.02%	3755 132	308 07TH	\$456.16	0.01%
3726 041	563 NATOMA	\$466.88	0.01%	3755 134	123 LANGTON	\$1,877.51	0.05%
3726 045	547 NATOMA	\$1,032.52	0.03%	3755 136	385 08TH	\$4,937.98	0.13%
3726 046	543 NATOMA	\$1,459.93	0.04%	3755 137	397 08TH	\$798.73	0.02%
3726 050	531 NATOMA	\$759.42	0.02%	3755 138	47 HALLAM	\$196.60	0.01%
3726 051	527 NATOMA	\$714.29	0.02%	3755 139	49 HALLAM	\$211.57	0.01%
3726 052	C0525 NATOMA	\$809.66	0.02%	3755 140	51 HALLAM	\$216.38	0.01%
3726 053	521 NATOMA	\$707.79	0.02%	3755 141	41 HALLAM	\$217.97	0.01%
3726 054	519 NATOMA	\$750.36	0.02%	3755 142	43 HALLAM	\$213.15	0.01%
3726 055	515 NATOMA	\$831.70	0.02%	3755 143	45 HALLAM	\$198.18	0.01%
3726 057	516 NATOMA	\$777.80	0.02%	3755 144	61 HALLAM	\$216.26	0.01%
3726						·	
057A	506 NATOMA	\$504.34	0.01%	3755 145	63 HALLAM	\$211.44	0.01%
3726 058	520 NATOMA	\$1,214.24	0.03%	3755 146	65 HALLAM	\$196.47	0.01%
3726 059	522 NATOMA	\$895.21	0.02%	3755 147	67 HALLAM	\$196.54	0.01%
3726 060	526 NATOMA	\$932.57	0.02%	3755 148	69 HALLAM	\$211.50	0.01%
3726 061	528 NATOMA	\$693.47	0.02%	3755 149	71 HALLAM	\$216.32	0.01%
3726 062	532 NATOMA	\$840.15	0.02%	3755 150	33 HALLAM	\$361.26	0.01%
3726 063	534 NATOMA	\$725.63	0.02%	3755 151	35 HALLAM	\$312.32	0.01%
3726 064	538 NATOMA	\$639.08	0.02%	3755 152	8 BRUSH	\$267.82	0.01%
3726 067	25 RUSS	\$1,059.94	0.03%	3755 153	10 BRUSH	\$298.40	0.01%
3726 068	22 RUSS	\$844.07	0.02%	3755 154	12 BRUSH	\$248.68	0.01%
3726 069	552 NATOMA	\$883.23	0.02%	3755 155	7 HALLAM	\$216.87	0.01%
3726 070	556 NATOMA	\$885.19	0.02%	3755 156	7 HALLAM	\$146.97	0.00%
3726 071	560 NATOMA	\$611.47	0.02%	3755 157	7 HALLAM	\$196.56	0.01%
3726 072	562 NATOMA	\$356.37	0.01%	3755 158	7 HALLAM	\$189.14	0.00%
3726 073	566 NATOMA	\$911.22	0.02%	3755 159	7 HALLAM	\$155.56	0.00%
3726 074	568 NATOMA	\$825.33	0.02%	3755 160	7 HALLAM	\$195.39	0.01%
3726 074	576 NATOMA	\$780.02	0.02%	3755 161	7 HALLAM	\$183.81	0.00%
3726 077	578 NATOMA	\$355.99	0.01%	3755 162	7 HALLAM	\$137.99	0.00%
3726 078	582 NATOMA	\$355.99	0.01%	3755 163	7 HALLAM	\$189.27	0.00%
3726 079	588 NATOMA	\$355.99	0.01%	3755 164	138 LANGTON	\$224.71	0.01%
3726 080	592 NATOMA	\$355.99	0.01%	3755 165	138 ALANGTON	\$224.71	0.01%
3726 087	573 MINNA	\$379.94	0.01%	3755 166	140 LANGTON	\$224.71	0.01%
3726 088	569 MINNA	\$1,061.82	0.01%	3755 167	140 ALANGTON	\$224.71	0.01%
3726 089		\$1,001.82	0.03%	3755 168	130 LANGTON	\$224.71	0.01%
3726 089	567 MINNA 559 MINNA	\$751.40	0.03%	3755 169	130 ALANGTON	\$224.71	0.01%
3726 092	555 MINNA	\$731.40	0.02%	3755 170	132 LANGTON	\$224.71	0.01%
		-					
3726 093 3726 094	551 MINNA 539 MINNA	\$1,142.90	0.03%	3755 171 3755 172	132 ALANGTON 134 LANGTON	\$224.71 \$224.71	0.01%
		\$5,812.53	0.15%	3755 172		\$224.71 \$224.71	
3726 095 3726 096	529 MINNA	\$3,602.98 \$794.02	0.09%	3755 173	134 ALANGTON	\$224.71	0.01%
	517 MINNA		0.02%	3755 174 3755 175	136 LANGTON	\$224.71 \$224.71	0.01%
3726 097	515 MINNA	\$739.16	0.02%	3755 175	136 ALANGTON	\$224.71	0.01%
3726 098	511 MINNA	\$971.49	0.03%	3755 176	142 LANGTON	\$224.71	0.01%
3726 101	514-580 MINNA ST	\$640.71	0.02%	3755 177	142 ALANGTON	\$224.71	0.01%
3726 103	119 7TH ST	\$8,173.81	0.21%	3755 178	144 LANGTON	\$224.71	0.01%
3726 114	121 07TH	\$4,868.45	0.13%	3755 179	144 ALANGTON	\$224.71	0.01%
3726 117	121 07TH	\$10,026.72	0.26%	3755 187	59 RODGERS	\$304.49	0.01%
3726 118	195 07TH	\$92.97	0.00%	3755 188	59 RODGERS	\$211.95	0.01%
3726 119	195 7TH	\$72.53	0.00%	3755 189	59 RODGERS	\$226.79	0.01%
3726 120	0 07TH	\$160.12	0.00%	3755 190	59 RODGERS	\$297.59	0.01%
3726 121	195 07TH	\$172.10	0.00%	3755 191	59 RODGERS	\$263.75	0.01%
3726 122	195 07TH	\$69.41	0.00%	3755 192	57 ARODGERS	\$218.85	0.01%
3726 123	195 07TH	\$66.80	0.00%	3755 193	57 BRODGERS	\$215.21	0.01%
3726 124	195 07TH	\$67.98	0.00%	3755 194	57 CRODGERS	\$197.51	0.01%

\$275.126   195 07TH	3726 125	195 07TH	\$68.37	0.00%	3755 195	59 ARODGERS	\$265.71	0.01%
1726   127   195 07TH	-		-					
\$275.122   195.07TH							·	
\$726.129   195 O7TH			·				·	
\$276.130   195.07TH	-							
\$726.131   195.07TH			·				·	
3726 132   195 07TH	-							
3726 133	-							
3726 134   195 07TH							i i	
3726 1336			·					
3726 136   195 07TH	-							
3726 147   195 07TH			·					
3726 138   195 07TH								
3726 139   195 07TH							·	
3726 140							·	
3726 141   195 07TH			·				·	
3726 142   195 07TH							·	
3726 143	-						i i	
3726 144   195 07TH   \$68,37   0.00%   3755 216   370 TTH ST#11   \$365.01   0.01%   3726 145   195 07TH   \$68,37   0.00%   3755 217   370 07TH   \$391.04   0.01%   3726 146   195 07TH   \$62,38   0.00%   3755 221   23 RODGERS   \$146.14   0.00%   3756 147   195 07TH   \$63.03   0.00%   3755 222   25 RODGERS   \$145.75   0.00%   3756 148   195 07TH   \$63.04   0.00%   3755 222   27 RODGERS   \$145.75   0.00%   3726 149   195 07TH   \$65.63   0.00%   3755 224   29 RODGERS   \$145.75   0.00%   3726 150   195 07TH   \$65.11   0.00%   3756 001   1201 FOLSOM   \$4,725.50   0.12%   3726 151   195 07TH   \$69.54   0.00%   3756 002   330 8TH   \$4,351.62   0.11%   3726 155   555 NATOMA   \$179.40   0.00%   3756 003   350 8TH   \$92,469.39   2.43%   3726 156   555 NATOMA   \$179.40   0.00%   3756 004   397 09TH   \$895.33   0.02%   3726 156   555 NATOMA   \$272.72   0.01%   3756 005   393 09TH   \$1,079.94   0.03%   3726 156   555 NATOMA   \$220.66   0.01%   3756 005   395 09TH   \$1,644.82   0.04%   3726 160   555 NATOMA   \$220.66   0.01%   3756 009   367 09TH   \$1,644.82   0.04%   3726 160   555 NATOMA   \$220.66   0.01%   3756 009   367 09TH   \$1,448.41   0.04%   3726 161   551 NATOMA   \$427.17   0.01%   3756 001   351 09TH   \$1,448.41   0.04%   3726 161   551 NATOMA   \$427.17   0.01%   3756 010   367 09TH   \$1,448.41   0.04%   3726 166   553 MINNA   \$220.66   0.01%   3756 010   367 09TH   \$1,448.41   0.04%   3726 166   563 MINNA   \$220.66   0.01%   3756 010   367 09TH   \$1,448.41   0.04%   3726 166   563 MINNA   \$220.66   0.01%   3756 010   367 09TH   \$1,448.41   0.04%   3726 169   551 NATOMA   \$427.17   0.01%   3756 010   367 09TH   \$1,448.41   0.04%   3726 169   551 NATOMA   \$422.00   0.03%   3756 010   367 09TH   \$1,448.41   0.04%   3726 169   551 NATOMA   \$422.00   0.03%   3756 010   360 00TH   \$1,448.41   0.04%   3726 169   551 NATOMA   \$422.00   0.03%   3756 010   360 00TH   \$1,448.41   0.04%   3726 169   551 NATOMA   \$422.00   0.03%   3756 010   360 00TH   \$1,448.41   0.04%   3726 169   551 NATOMA   \$422.00   0.03%   3756 010   3								
3726 145   195 07TH	3726 143	195 07TH	\$66.80	0.00%	3755 215	370 7TH ST #10	\$332.99	0.01%
3726 146   195 07TH	3726 144	195 07TH	\$67.98	0.00%	3755 216	370 7TH ST #11	\$365.01	0.01%
3726 147   195 07TH   \$63.03   0.00%   3755 222   25 RODGERS   \$145.75   0.00%   3726 148   195 07TH   \$63.94   0.00%   3755 223   27 RODGERS   \$146.14   0.00%   3726 149   195 07TH   \$65.63   0.00%   3755 224   29 RODGERS   \$145.75   0.00%   3726 150   195 07TH   \$65.11   0.00%   3756 001   1201 FOLSOM   \$4,725.50   0.12%   3726 151   195 07TH   \$69.54   0.00%   3756 002   330 8TH   \$4,351.62   0.11%   3726 155   555 NATOMA \$T   \$234.58   0.01%   3756 003   350 8TH   \$92,469.39   2.43%   3726 155   555 NATOMA   \$179.40   0.00%   3756 003   350 8TH   \$92,469.39   2.43%   3726 155   555 NATOMA   \$179.40   0.00%   3756 003   390 9TH   \$10,79.94   0.03%   3726 158   555 NATOMA   \$220.66   0.01%   3756 003   393 09TH   \$1,079.94   0.03%   3726 158   555 NATOMA   \$220.66   0.01%   3756 008   375 09TH   \$1,644.82   0.04%   3726 150   555 NATOMA   \$220.66   0.01%   3756 008   375 09TH   \$1,644.82   0.04%   3726 160   555 NATOMA   \$220.66   0.01%   3756 008   375 09TH   \$1,644.82   0.04%   3726 161   551 NATOMA   \$220.66   0.01%   3756 003   375 09TH   \$1,448.41   0.04%   3726 162   551 NATOMA   \$427.17   0.01%   3756 010   351 09TH   \$5,805.26   0.15%   3726 162   551 NATOMA   \$401.79   0.01%   3756 010   351 09TH   \$5,805.26   0.15%   3726 162   551 NATOMA   \$401.79   0.01%   3756 010   351 09TH   \$5,805.26   0.15%   3726 162   551 NATOMA   \$401.79   0.01%   3756 015   56 RINGOLD   \$355.99   0.01%   3726 165   563 MINNA   \$220.88   0.01%   3756 012   20 RINGOLD   \$632.30   0.02%   3726 165   563 MINNA   \$222.40   0.01%   3756 020   24 RINGOLD   \$632.30   0.02%   3726 168   542 NATOMA   \$434.40   0.01%   3756 021   28 RINGOLD   \$632.30   0.02%   3726 169   542 NATOMA   \$435.40   0.01%   3756 021   28 RINGOLD   \$632.30   0.02%   3726 169   542 NATOMA   \$433.40   0.01%   3756 021   28 RINGOLD   \$632.30   0.02%   3726 169   542 NATOMA   \$433.40   0.01%   3756 021   28 RINGOLD   \$562.74   0.02%   3726 169   542 NATOMA   \$435.40   0.01%   3756 021   28 RINGOLD   \$562.74   0.02%   3726 199   574 NATOMA   \$435.60   0.00%	3726 145	195 07TH	\$68.37	0.00%	3755 217	370 07TH	\$391.04	0.01%
3726 148   195 07TH	3726 146	195 07TH	\$62.38	0.00%	3755 221	23 RODGERS	\$146.14	0.00%
3726 149	3726 147	195 07TH	\$63.03	0.00%	3755 222	25 RODGERS	\$145.75	0.00%
3726 150	3726 148	195 07TH	\$63.94	0.00%	3755 223	27 RODGERS	\$146.14	0.00%
3726 151   195 07TH   \$69.54   0.00%   3756 002   330 8TH   \$4,351.62   0.11%   3726 155   555 NATOMA \$T   \$234.58   0.01%   3756 003   350 8TH   \$92,469.39   2.43%   3726 155   555 NATOMA   \$179.40   0.00%   3756 004   397 09TH   \$895.33   0.02%   3726 157   555 NATOMA   \$222.72   0.01%   3756 005   393 09TH   \$1,079.94   0.03%   3726 158   555 NATOMA   \$220.66   0.01%   3756 005   393 09TH   \$1,601.09   0.04%   3726 159   555 NATOMA   \$179.40   0.00%   3756 008   385 09TH   \$1,601.09   0.04%   3726 160   555 NATOMA   \$120.66   0.01%   3756 008   375 09TH   \$1,601.09   0.04%   3726 161   551 NATOMA   \$220.66   0.01%   3756 009   367 09TH   \$1,448.41   0.04%   3726 162   551 NATOMA   \$427.17   0.01%   3756 010   351 09TH   \$5,805.26   0.15%   3726 162   551 NATOMA   \$401.79   0.01%   3756 011   345 09TH   \$4,824.20   0.13%   3726 163   563 MINNA   \$260.54   0.01%   3756 015   55 RINGOLD   \$355.99   0.01%   3726 164   563 MINNA   \$202.88   0.01%   3756 019   20 RINGOLD   \$844.45   0.02%   3726 165   563 MINNA   \$196.24   0.01%   3756 021   28 RINGOLD   \$652.74   0.02%   3726 166   563 MINNA   \$222.40   0.01%   3756 021   28 RINGOLD   \$652.74   0.02%   3726 167   563 MINNA   \$222.95   0.01%   3756 021   28 RINGOLD   \$652.74   0.02%   3726 167   563 MINNA   \$222.90   0.01%   3756 021   28 RINGOLD   \$652.70   0.01%   3726 169   542 NATOMA   \$435.40   0.01%   3756 022   0 V   \$355.37   0.01%   3726 169   542 NATOMA   \$435.40   0.01%   3756 020   70 RINGOLD   \$559.97   0.02%   3726 169   542 NATOMA   \$435.40   0.01%   3756 020   70 RINGOLD   \$559.97   0.02%   3726 169   574 NATOMA   \$435.40   0.01%   3756 020   70 RINGOLD   \$559.97   0.02%   3726 169   574 NATOMA   \$435.40   0.01%   3756 020   70 RINGOLD   \$559.97   0.02%   3726 190   574 NATOMA   \$843.40   0.01%   3756 030   78 RINGOLD   \$599.77   0.02%   3726 191   574 NATOMA   \$85.37   0.00%   3756 030   3756 030   3750 030   3750 030   3750 030   3750 030   3750 030   3750 030   3750 030   3750 030   3750 030   3750 030   3750 030   3750 030   3750 030   3750 0	3726 149	195 07TH	\$65.63	0.00%	3755 224	29 RODGERS	\$145.75	0.00%
3726 155   555 NATOMA ST   \$234.58   0.01%   3756 003   350 8TH   \$92,469.39   2.43%   3726 156   555 NATOMA   \$179.40   0.00%   3756 004   397 09TH   \$895.33   0.02%   3726 157   555 NATOMA   \$222.66   0.01%   3756 005   393 09TH   \$1,079.94   0.03%   3726 158   555 NATOMA   \$222.66   0.01%   3756 006   385 09TH   \$1,644.82   0.04%   3726 159   555 NATOMA   \$179.40   0.00%   3756 008   375 09TH   \$1,640.09   0.04%   3726 160   555 NATOMA   \$220.66   0.01%   3756 009   367 09TH   \$1,448.41   0.04%   3726 161   551 NATOMA   \$427.17   0.01%   3756 010   351 09TH   \$5,805.26   0.15%   3726 162   551 NATOMA   \$427.17   0.01%   3756 010   351 09TH   \$5,805.26   0.15%   3726 163   563 MINNA   \$220.64   0.01%   3756 011   345 09TH   \$4,824.20   0.13%   3726 164   563 MINNA   \$220.88   0.01%   3756 015   65 RINGOLD   \$3355.99   0.01%   3726 165   563 MINNA   \$202.88   0.01%   3756 010   20 RINGOLD   \$844.45   0.02%   3726 165   563 MINNA   \$196.24   0.01%   3756 020   24 RINGOLD   \$652.74   0.02%   3726 166   563 MINNA   \$222.40   0.01%   3756 020   24 RINGOLD   \$652.74   0.02%   3726 166   563 MINNA   \$222.40   0.01%   3756 020   0.0 V   \$3356.37   0.01%   3726 169   542 NATOMA   \$422.70   0.01%   3756 021   38 RINGOLD   \$5632.30   0.02%   3726 169   542 NATOMA   \$422.70   0.01%   3756 022   38 RINGOLD   \$718.20   0.02%   3726 169   542 NATOMA   \$422.70   0.01%   3756 020   38 RINGOLD   \$3359.99   0.01%   3726 169   542 NATOMA   \$435.46   0.01%   3756 020   87 RINGOLD   \$355.99   0.01%   3726 170   542 NATOMA   \$435.46   0.01%   3756 020   87 RINGOLD   \$355.99   0.01%   3726 169   574 NATOMA   \$435.46   0.01%   3756 021   88 RINGOLD   \$595.77   0.02%   3726 191   574 NATOMA   \$435.40   0.01%   3756 021   88 RINGOLD   \$595.77   0.02%   3726 191   574 NATOMA   \$88.33   0.00%   3756 031   82 RINGOLD   \$599.77   0.02%   3726 199   574 NATOMA   \$85.37   0.00%   3756 030   325 09TH   \$3,265.08   0.09%   3726 199   574 NATOMA   \$85.37   0.00%   3756 030   325 09TH   \$3,265.08   0.09%   3726 199   574 NATOMA   \$85.37   0.00	3726 150	195 07TH	\$65.11	0.00%	3756 001	1201 FOLSOM	\$4,725.50	0.12%
3726 156   555 NATOMA   \$179.40   0.00%   3756 004   397 09TH   \$895.33   0.02%   3726 157   555 NATOMA   \$272.72   0.01%   3756 005   393 09TH   \$1,079.94   0.03%   3726 158   555 NATOMA   \$220.66   0.01%   3756 006   385 09TH   \$1,644.82   0.04%   3726 159   555 NATOMA   \$179.40   0.00%   3756 008   385 09TH   \$1,644.82   0.04%   3726 160   555 NATOMA   \$179.40   0.00%   3756 008   375 09TH   \$1,644.82   0.04%   3726 160   555 NATOMA   \$220.66   0.01%   3756 009   367 09TH   \$1,448.41   0.04%   3726 161   551 NATOMA   \$427.17   0.01%   3756 010   351 09TH   \$5,805.26   0.15%   3726 162   551 NATOMA   \$401.79   0.01%   3756 010   351 09TH   \$4,824.20   0.13%   3726 163   563 MINNA   \$260.54   0.01%   3756 015   65 RINGOLD   \$3355.99   0.01%   3726 164   563 MINNA   \$202.88   0.01%   3756 020   24 RINGOLD   \$5652.74   0.02%   3726 165   563 MINNA   \$222.40   0.01%   3756 020   24 RINGOLD   \$652.74   0.02%   3726 166   563 MINNA   \$222.40   0.01%   3756 021   28 RINGOLD   \$653.30   0.02%   3726 168   542 NATOMA   \$422.70   0.01%   3756 021   28 RINGOLD   \$718.20   0.02%   3726 169   542 NATOMA   \$422.70   0.01%   3756 020   20 RINGOLD   \$355.99   0.01%   3726 169   542 NATOMA   \$422.70   0.01%   3756 020   24 RINGOLD   \$718.20   0.02%   3726 169   542 NATOMA   \$435.46   0.01%   3756 020   42 RINGOLD   \$355.99   0.01%   3726 171   542 NATOMA   \$435.46   0.01%   3756 020   42 RINGOLD   \$355.99   0.01%   3726 191   574 NATOMA   \$435.46   0.01%   3756 027   64 RINGOLD   \$554.24   0.01%   3726 191   574 NATOMA   \$435.40   0.01%   3756 027   64 RINGOLD   \$550.41   0.02%   3726 193   574 NATOMA   \$81.33   0.00%   3756 030   78 RINGOLD   \$500.41   0.02%   3726 193   574 NATOMA   \$81.33   0.00%   3756 030   78 RINGOLD   \$500.41   0.02%   3726 195   574 NATOMA   \$85.37   0.00%   3756 030   1255 FOLSOM   \$1,885.92   0.05%   3726 195   574 NATOMA   \$85.37   0.00%   3756 030   1255 FOLSOM   \$1,885.92   0.05%   3726 199   574 NATOMA   \$85.37   0.00%   3756 030   1255 FOLSOM   \$1,885.92   0.05%   3726 199   574 NATOMA   \$85.	3726 151	195 07TH	\$69.54	0.00%	3756 002	330 8TH	\$4,351.62	0.11%
3726 157   555 NATOMA   \$272.72   0.01%   3756 005   393 09TH   \$1,079.94   0.03%   3726 158   555 NATOMA   \$220.66   0.01%   3756 006   385 09TH   \$1,644.82   0.04%   3726 159   555 NATOMA   \$179.40   0.00%   3756 008   375 09TH   \$1,601.09   0.04%   3726 160   555 NATOMA   \$220.66   0.01%   3756 009   367 09TH   \$1,448.41   0.04%   3726 161   551 NATOMA   \$427.17   0.01%   3756 010   351 09TH   \$5,805.26   0.15%   3726 162   551 NATOMA   \$401.79   0.01%   3756 010   351 09TH   \$5,805.26   0.15%   3726 163   563 MINNA   \$260.54   0.01%   3756 011   345 09TH   \$4,824.20   0.13%   3726 163   563 MINNA   \$260.54   0.01%   3756 015   65 RINGOLD   \$355.99   0.01%   3726 164   563 MINNA   \$202.88   0.01%   3756 019   20 RINGOLD   \$844.45   0.02%   3726 165   563 MINNA   \$196.24   0.01%   3756 020   24 RINGOLD   \$652.74   0.02%   3726 165   563 MINNA   \$222.40   0.01%   3756 021   28 RINGOLD   \$652.30   0.02%   3726 166   563 MINNA   \$222.40   0.01%   3756 021   28 RINGOLD   \$632.30   0.02%   3726 168   542 NATOMA   \$422.70   0.01%   3756 021   28 RINGOLD   \$718.20   0.02%   3726 169   542 NATOMA   \$422.70   0.01%   3756 021   28 RINGOLD   \$355.99   0.01%   3726 170   542 NATOMA   \$435.46   0.01%   3756 024   1251 FOLSOM   \$1,817.79   0.05%   3726 170   542 NATOMA   \$433.40   0.01%   3756 024   1251 FOLSOM   \$1,817.79   0.05%   3726 171   542 NATOMA   \$433.40   0.01%   3756 027   64 RINGOLD   \$556.24   0.01%   3726 191   574 NATOMA   \$433.40   0.01%   3756 027   64 RINGOLD   \$556.24   0.01%   3726 191   574 NATOMA   \$433.40   0.01%   3756 028   70 RINGOLD   \$550.24   0.02%   3726 191   574 NATOMA   \$433.40   0.01%   3756 028   70 RINGOLD   \$550.24   0.02%   3726 195   574 NATOMA   \$85.37   0.00%   3756 031   28 RINGOLD   \$550.24   0.02%   3726 195   574 NATOMA   \$80.55   0.00%   3756 031   28 RINGOLD   \$550.24   0.03%   3726 195   574 NATOMA   \$80.55   0.00%   3756 031   28 RINGOLD   \$52,852.21   0.07%   3726 199   574 NATOMA   \$80.55   0.00%   3756 031   225 FOLSOM   \$1,885.92   0.05%   3726 199   574 NATOMA   \$80	3726 155	555 NATOMA ST	\$234.58	0.01%	3756 003	350 8TH	\$92,469.39	2.43%
3726 158   555 NATOMA   \$220.66   0.01%   3756 006   385 09TH   \$1,644.82   0.04%   3726 159   555 NATOMA   \$179.40   0.00%   3756 008   375 09TH   \$1,601.09   0.04%   3726 160   555 NATOMA   \$220.66   0.01%   3756 009   367 09TH   \$1,448.41   0.04%   3726 161   551 NATOMA   \$427.17   0.01%   3756 010   351 09TH   \$5,805.26   0.15%   3726 162   551 NATOMA   \$401.79   0.01%   3756 011   345 09TH   \$4,824.20   0.13%   3726 163   563 MINNA   \$260.54   0.01%   3756 015   658 RINGOLD   \$3355.99   0.01%   3726 164   563 MINNA   \$202.88   0.01%   3756 015   658 RINGOLD   \$3355.99   0.01%   3726 165   563 MINNA   \$196.24   0.01%   3756 020   24 RINGOLD   \$652.74   0.02%   3726 166   563 MINNA   \$222.40   0.01%   3756 021   28 RINGOLD   \$632.30   0.02%   3726 167   563 MINNA   \$222.40   0.01%   3756 022   0 V   \$336.37   0.01%   3726 168   542 NATOMA   \$422.70   0.01%   3756 023   38 RINGOLD   \$718.20   0.02%   3726 169   542 NATOMA   \$422.70   0.01%   3756 023   38 RINGOLD   \$355.99   0.01%   3726 170   542 NATOMA   \$435.46   0.01%   3756 024   1251 FOLSOM   \$1,817.79   0.05%   3726 191   574 NATOMA   \$443.40   0.01%   3756 024   1251 FOLSOM   \$564.24   0.01%   3726 192   574 NATOMA   \$443.40   0.01%   3756 027   64 RINGOLD   \$564.24   0.01%   3726 192   574 NATOMA   \$435.46   0.01%   3756 027   64 RINGOLD   \$564.24   0.01%   3726 192   574 NATOMA   \$433.40   0.01%   3756 023   38 RINGOLD   \$564.24   0.01%   3726 192   574 NATOMA   \$51.83   0.00%   3756 031   82 RINGOLD   \$569.77   0.02%   3726 193   574 NATOMA   \$81.33   0.00%   3756 031   82 RINGOLD   \$560.41   0.02%   3726 194   574 NATOMA   \$80.55   0.00%   3756 031   82 RINGOLD   \$509.77   0.02%   3726 195   574 NATOMA   \$80.55   0.00%   3756 031   82 RINGOLD   \$600.41   0.02%   3726 195   574 NATOMA   \$80.55   0.00%   3756 031   82 RINGOLD   \$600.41   0.02%   3726 195   574 NATOMA   \$80.55   0.00%   3756 031   82 RINGOLD   \$600.41   0.02%   3726 195   574 NATOMA   \$80.55   0.00%   3756 031   82 RINGOLD   \$600.41   0.02%   3726 195   574 NATOMA   \$80.55   0.00%	3726 156	555 NATOMA	\$179.40	0.00%	3756 004	397 09TH	\$895.33	0.02%
3726 159         \$55 NATOMA         \$179.40         0.00%         3756 008         375 09TH         \$1,601.09         0.04%           3726 160         \$55 NATOMA         \$220.66         0.01%         3756 009         367 09TH         \$1,448.41         0.04%           3726 161         \$51 NATOMA         \$427.17         0.01%         3756 010         351 09TH         \$5,805.26         0.15%           3726 162         \$51 NATOMA         \$401.79         0.01%         3756 011         345 09TH         \$4,824.20         0.13%           3726 163         \$63 MINNA         \$260.54         0.01%         3756 015         65 RINGOLD         \$355.99         0.01%           3726 164         \$63 MINNA         \$202.88         0.01%         3756 019         20 RINGOLD         \$44.45         0.02%           3726 165         \$63 MINNA         \$196.24         0.01%         3756 020         24 RINGOLD         \$652.74         0.02%           3726 166         \$63 MINNA         \$222.40         0.01%         3756 021         28 RINGOLD         \$632.30         0.02%           3726 167         \$63 MINNA         \$222.40         0.01%         3756 022         0 V         \$356.37         0.01%           3726 169         \$42	3726 157	555 NATOMA	\$272.72	0.01%	3756 005	393 09TH	\$1,079.94	0.03%
3726 160         \$555 NATOMA         \$220.66         0.01%         3756 009         367 09TH         \$1,448.41         0.04%           3726 161         \$51 NATOMA         \$427.17         0.01%         3756 010         351 09TH         \$5,805.26         0.15%           3726 162         \$51 NATOMA         \$401.79         0.01%         3756 011         345 09TH         \$4,824.20         0.13%           3726 163         \$63 MINNA         \$260.54         0.01%         3756 015         65 RINGOLD         \$3355.99         0.01%           3726 164         \$63 MINNA         \$202.88         0.01%         3756 019         20 RINGOLD         \$844.45         0.02%           3726 165         \$63 MINNA         \$196.24         0.01%         3756 020         24 RINGOLD         \$652.74         0.02%           3726 167         \$63 MINNA         \$222.40         0.01%         3756 021         28 RINGOLD         \$632.30         0.02%           3726 168         \$42 NATOMA         \$222.99         0.01%         3756 022         0.V         \$356.37         0.01%           3726 169         \$42 NATOMA         \$422.70         0.01%         3756 023         38 RINGOLD         \$718.20         0.02%           3726 190 <td< td=""><td>3726 158</td><td>555 NATOMA</td><td>\$220.66</td><td>0.01%</td><td>3756 006</td><td>385 09TH</td><td>\$1,644.82</td><td>0.04%</td></td<>	3726 158	555 NATOMA	\$220.66	0.01%	3756 006	385 09TH	\$1,644.82	0.04%
3726 161         551 NATOMA         \$427.17         0.01%         3756 010         351 09TH         \$5,805.26         0.15%           3726 162         551 NATOMA         \$401.79         0.01%         3756 011         345 09TH         \$4,824.20         0.13%           3726 163         563 MINNA         \$260.54         0.01%         3756 015         65 RINGOLD         \$355.99         0.01%           3726 164         563 MINNA         \$202.88         0.01%         3756 019         20 RINGOLD         \$844.45         0.02%           3726 165         563 MINNA         \$196.24         0.01%         3756 020         24 RINGOLD         \$652.74         0.02%           3726 166         563 MINNA         \$196.24         0.01%         3756 020         24 RINGOLD         \$632.30         0.02%           3726 166         563 MINNA         \$222.40         0.01%         3756 022         0 V         \$355.37         0.02%           3726 167         563 MINNA         \$222.95         0.01%         3756 022         0 V         \$356.33         0.02%           3726 169         \$42 NATOMA         \$422.70         0.01%         3756 022         0 V         \$355.90         0.02%           3726 170         \$42 NATOMA	3726 159	555 NATOMA	\$179.40	0.00%	3756 008	375 09TH	\$1,601.09	0.04%
3726 162         551 NATOMA         \$401.79         0.01%         3756 011         345 09TH         \$4,824.20         0.13%           3726 163         563 MINNA         \$260.54         0.01%         3756 015         65 RINGOLD         \$355.99         0.01%           3726 164         563 MINNA         \$202.88         0.01%         3756 019         20 RINGOLD         \$844.45         0.02%           3726 165         563 MINNA         \$196.24         0.01%         3756 020         24 RINGOLD         \$652.74         0.02%           3726 166         563 MINNA         \$222.40         0.01%         3756 021         28 RINGOLD         \$632.30         0.02%           3726 167         563 MINNA         \$222.99         0.01%         3756 022         0 V         \$356.37         0.01%           3726 168         542 NATOMA         \$422.70         0.01%         3756 023         38 RINGOLD         \$718.20         0.02%           3726 170         542 NATOMA         \$435.46         0.01%         3756 024         1251 FOLSOM         \$1,817.79         0.05%           3726 171         542 NATOMA         \$435.46         0.01%         3756 026         60 RINGOLD         \$355.99         0.01%           3726 191 <td< td=""><td>3726 160</td><td>555 NATOMA</td><td>\$220.66</td><td>0.01%</td><td>3756 009</td><td>367 09TH</td><td>\$1,448.41</td><td>0.04%</td></td<>	3726 160	555 NATOMA	\$220.66	0.01%	3756 009	367 09TH	\$1,448.41	0.04%
3726 163         563 MINNA         \$260.54         0.01%         3756 015         65 RINGOLD         \$355.99         0.01%           3726 164         563 MINNA         \$202.88         0.01%         3756 019         20 RINGOLD         \$844.45         0.02%           3726 165         563 MINNA         \$196.24         0.01%         3756 020         24 RINGOLD         \$652.74         0.02%           3726 166         563 MINNA         \$222.40         0.01%         3756 021         28 RINGOLD         \$632.30         0.02%           3726 167         563 MINNA         \$229.95         0.01%         3756 022         0 V         \$356.37         0.01%           3726 168         542 NATOMA         \$422.70         0.01%         3756 023         38 RINGOLD         \$718.20         0.02%           3726 169         542 NATOMA         \$422.70         0.01%         3756 024         1251 FOLSOM         \$1,817.79         0.05%           3726 170         542 NATOMA         \$435.46         0.01%         3756 026         60 RINGOLD         \$355.99         0.01%           3726 191         574 NATOMA         \$413.40         0.01%         3756 027         64 RINGOLD         \$564.24         0.01%           3726 192 <td< td=""><td>3726 161</td><td>551 NATOMA</td><td>\$427.17</td><td>0.01%</td><td>3756 010</td><td>351 09TH</td><td>\$5,805.26</td><td>0.15%</td></td<>	3726 161	551 NATOMA	\$427.17	0.01%	3756 010	351 09TH	\$5,805.26	0.15%
3726 164         563 MINNA         \$202.88         0.01%         3756 019         20 RINGOLD         \$844.45         0.02%           3726 165         563 MINNA         \$196.24         0.01%         3756 020         24 RINGOLD         \$652.74         0.02%           3726 166         563 MINNA         \$222.40         0.01%         3756 021         28 RINGOLD         \$632.30         0.02%           3726 167         563 MINNA         \$222.95         0.01%         3756 022         0 V         \$356.37         0.01%           3726 168         542 NATOMA         \$422.70         0.01%         3756 023         38 RINGOLD         \$718.20         0.02%           3726 169         542 NATOMA         \$422.70         0.01%         3756 024         1251 FOLSOM         \$1,817.79         0.05%           3726 170         542 NATOMA         \$435.46         0.01%         3756 026         60 RINGOLD         \$355.99         0.01%           3726 191         574 NATOMA         \$443.40         0.01%         3756 027         64 RINGOLD         \$564.24         0.01%           3726 192         574 NATOMA         \$1.83         0.00%         3756 028         70 RINGOLD         \$720.80         0.02%           3726 193	3726 162	551 NATOMA	\$401.79	0.01%	3756 011	345 09TH	\$4,824.20	0.13%
3726 165         563 MINNA         \$196.24         0.01%         3756 020         24 RINGOLD         \$652.74         0.02%           3726 166         563 MINNA         \$222.40         0.01%         3756 021         28 RINGOLD         \$632.30         0.02%           3726 167         563 MINNA         \$229.95         0.01%         3756 022         0 V         \$356.37         0.01%           3726 168         542 NATOMA         \$422.70         0.01%         3756 023         38 RINGOLD         \$718.20         0.02%           3726 169         542 NATOMA         \$222.00         0.01%         3756 024         1251 FOLSOM         \$1,817.79         0.05%           3726 170         542 NATOMA         \$435.46         0.01%         3756 026         60 RINGOLD         \$355.99         0.01%           3726 171         542 NATOMA         \$443.40         0.01%         3756 027         64 RINGOLD         \$564.24         0.01%           3726 191         574 NATOMA         \$71.83         0.00%         3756 028         70 RINGOLD         \$599.77         0.02%           3726 192         574 NATOMA         \$81.33         0.00%         3756 030         78 RINGOLD         \$720.80         0.02%           3726 193 <td< td=""><td>3726 163</td><td>563 MINNA</td><td>\$260.54</td><td>0.01%</td><td>3756 015</td><td>65 RINGOLD</td><td>\$355.99</td><td>0.01%</td></td<>	3726 163	563 MINNA	\$260.54	0.01%	3756 015	65 RINGOLD	\$355.99	0.01%
3726 166         563 MINNA         \$222.40         0.01%         3756 021         28 RINGOLD         \$632.30         0.02%           3726 167         563 MINNA         \$229.95         0.01%         3756 022         0 V         \$356.37         0.01%           3726 168         542 NATOMA         \$422.70         0.01%         3756 023         38 RINGOLD         \$718.20         0.02%           3726 169         542 NATOMA         \$222.00         0.01%         3756 024         1251 FOLSOM         \$1,817.79         0.05%           3726 170         542 NATOMA         \$435.46         0.01%         3756 026         60 RINGOLD         \$355.99         0.01%           3726 171         542 NATOMA         \$443.40         0.01%         3756 027         64 RINGOLD         \$554.24         0.01%           3726 191         574 NATOMA         \$71.83         0.00%         3756 028         70 RINGOLD         \$599.77         0.02%           3726 192         574 NATOMA         \$81.33         0.00%         3756 030         78 RINGOLD         \$720.80         0.02%           3726 193         574 NATOMA         \$80.55         0.00%         3756 031         82 RINGOLD         \$600.41         0.02%           3726 195 <td< td=""><td>3726 164</td><td>563 MINNA</td><td>\$202.88</td><td>0.01%</td><td>3756 019</td><td>20 RINGOLD</td><td>\$844.45</td><td>0.02%</td></td<>	3726 164	563 MINNA	\$202.88	0.01%	3756 019	20 RINGOLD	\$844.45	0.02%
3726 167         563 MINNA         \$229.95         0.01%         3756 022         0 V         \$356.37         0.01%           3726 168         542 NATOMA         \$422.70         0.01%         3756 023         38 RINGOLD         \$718.20         0.02%           3726 169         542 NATOMA         \$222.00         0.01%         3756 024         1251 FOLSOM         \$1,817.79         0.05%           3726 170         542 NATOMA         \$435.46         0.01%         3756 026         60 RINGOLD         \$355.99         0.01%           3726 171         542 NATOMA         \$443.40         0.01%         3756 027         64 RINGOLD         \$564.24         0.01%           3726 191         574 NATOMA         \$71.83         0.00%         3756 028         70 RINGOLD         \$599.77         0.02%           3726 192         574 NATOMA         \$81.33         0.00%         3756 030         78 RINGOLD         \$720.80         0.02%           3726 193         574 NATOMA         \$75.22         0.00%         3756 031         82 RINGOLD         \$600.41         0.02%           3726 194         574 NATOMA         \$80.55         0.00%         3756 032         325 09TH         \$3,265.08         0.09%           3726 195 <td< td=""><td>3726 165</td><td>563 MINNA</td><td>\$196.24</td><td>0.01%</td><td>3756 020</td><td>24 RINGOLD</td><td>\$652.74</td><td>0.02%</td></td<>	3726 165	563 MINNA	\$196.24	0.01%	3756 020	24 RINGOLD	\$652.74	0.02%
3726 167         563 MINNA         \$229.95         0.01%         3756 022         0 V         \$356.37         0.01%           3726 168         542 NATOMA         \$422.70         0.01%         3756 023         38 RINGOLD         \$718.20         0.02%           3726 169         542 NATOMA         \$222.00         0.01%         3756 024         1251 FOLSOM         \$1,817.79         0.05%           3726 170         542 NATOMA         \$435.46         0.01%         3756 026         60 RINGOLD         \$355.99         0.01%           3726 171         542 NATOMA         \$443.40         0.01%         3756 027         64 RINGOLD         \$564.24         0.01%           3726 191         574 NATOMA         \$71.83         0.00%         3756 028         70 RINGOLD         \$599.77         0.02%           3726 192         574 NATOMA         \$81.33         0.00%         3756 030         78 RINGOLD         \$720.80         0.02%           3726 193         574 NATOMA         \$75.22         0.00%         3756 031         82 RINGOLD         \$600.41         0.02%           3726 194         574 NATOMA         \$80.55         0.00%         3756 032         325 09TH         \$3,265.08         0.09%           3726 195 <td< td=""><td>3726 166</td><td>563 MINNA</td><td>\$222.40</td><td>0.01%</td><td>3756 021</td><td>28 RINGOLD</td><td>\$632.30</td><td>0.02%</td></td<>	3726 166	563 MINNA	\$222.40	0.01%	3756 021	28 RINGOLD	\$632.30	0.02%
3726 168         542 NATOMA         \$422.70         0.01%         3756 023         38 RINGOLD         \$718.20         0.02%           3726 169         542 NATOMA         \$222.00         0.01%         3756 024         1251 FOLSOM         \$1,817.79         0.05%           3726 170         542 NATOMA         \$435.46         0.01%         3756 026         60 RINGOLD         \$355.99         0.01%           3726 171         542 NATOMA         \$443.40         0.01%         3756 027         64 RINGOLD         \$564.24         0.01%           3726 191         574 NATOMA         \$71.83         0.00%         3756 028         70 RINGOLD         \$599.77         0.02%           3726 192         574 NATOMA         \$81.33         0.00%         3756 030         78 RINGOLD         \$720.80         0.02%           3726 193         574 NATOMA         \$75.22         0.00%         3756 031         82 RINGOLD         \$600.41         0.02%           3726 194         574 NATOMA         \$80.55         0.00%         3756 032         325 09TH         \$3,265.08         0.09%           3726 195         574 NATOMA         \$75.22         0.00%         3756 034         1285 FOLSOM         \$1,214.20         0.03%           3726 199								0.01%
3726 169         542 NATOMA         \$222.00         0.01%         3756 024         1251 FOLSOM         \$1,817.79         0.05%           3726 170         542 NATOMA         \$435.46         0.01%         3756 026         60 RINGOLD         \$355.99         0.01%           3726 171         542 NATOMA         \$443.40         0.01%         3756 027         64 RINGOLD         \$564.24         0.01%           3726 191         574 NATOMA         \$71.83         0.00%         3756 028         70 RINGOLD         \$599.77         0.02%           3726 192         574 NATOMA         \$81.33         0.00%         3756 030         78 RINGOLD         \$720.80         0.02%           3726 193         574 NATOMA         \$75.22         0.00%         3756 031         82 RINGOLD         \$600.41         0.02%           3726 194         574 NATOMA         \$80.55         0.00%         3756 032         325 09TH         \$3,265.08         0.09%           3726 195         574 NATOMA         \$85.37         0.00%         3756 033         1295 FOLSOM         \$1,214.20         0.03%           3726 196         574 NATOMA         \$80.55         0.00%         3756 036         1275 FOLSOM         \$2,852.21         0.07%           3726 199	3726 168	542 NATOMA	\$422.70			38 RINGOLD	\$718.20	0.02%
3726 170         542 NATOMA         \$435.46         0.01%         3756 026         60 RINGOLD         \$355.99         0.01%           3726 171         542 NATOMA         \$443.40         0.01%         3756 027         64 RINGOLD         \$564.24         0.01%           3726 191         574 NATOMA         \$71.83         0.00%         3756 028         70 RINGOLD         \$599.77         0.02%           3726 192         574 NATOMA         \$81.33         0.00%         3756 030         78 RINGOLD         \$720.80         0.02%           3726 193         574 NATOMA         \$75.22         0.00%         3756 031         82 RINGOLD         \$600.41         0.02%           3726 194         574 NATOMA         \$80.55         0.00%         3756 032         325 09TH         \$3,265.08         0.09%           3726 195         574 NATOMA         \$85.37         0.00%         3756 033         1295 FOLSOM         \$1,214.20         0.03%           3726 196         574 NATOMA         \$80.55         0.00%         3756 036         1275 FOLSOM         \$2,852.21         0.07%           3726 199         574 NATOMA         \$85.37         0.00%         3756 037         1265 FOLSOM         \$2,852.21         0.07%           3726 199	3726 169	542 NATOMA	\$222.00	0.01%		1251 FOLSOM		0.05%
3726 191         574 NATOMA         \$71.83         0.00%         3756 028         70 RINGOLD         \$599.77         0.02%           3726 192         574 NATOMA         \$81.33         0.00%         3756 030         78 RINGOLD         \$720.80         0.02%           3726 193         574 NATOMA         \$75.22         0.00%         3756 031         82 RINGOLD         \$600.41         0.02%           3726 194         574 NATOMA         \$80.55         0.00%         3756 032         325 09TH         \$3,265.08         0.09%           3726 195         574 NATOMA         \$85.37         0.00%         3756 033         1295 FOLSOM         \$1,885.92         0.05%           3726 196         574 NATOMA         \$75.22         0.00%         3756 034         1285 FOLSOM         \$1,214.20         0.03%           3726 197         574 NATOMA         \$80.55         0.00%         3756 036         1275 FOLSOM         \$2,852.21         0.07%           3726 198         574 NATOMA         \$85.37         0.00%         3756 037         1265 FOLSOM         \$2,852.21         0.07%           3726 199         574 NATOMA         \$75.22         0.00%         3756 038         1259 FOLSOM         \$915.72         0.02%           3726 200 <td>3726 170</td> <td>542 NATOMA</td> <td>\$435.46</td> <td>0.01%</td> <td>3756 026</td> <td>60 RINGOLD</td> <td>\$355.99</td> <td>0.01%</td>	3726 170	542 NATOMA	\$435.46	0.01%	3756 026	60 RINGOLD	\$355.99	0.01%
3726 191         574 NATOMA         \$71.83         0.00%         3756 028         70 RINGOLD         \$599.77         0.02%           3726 192         574 NATOMA         \$81.33         0.00%         3756 030         78 RINGOLD         \$720.80         0.02%           3726 193         574 NATOMA         \$75.22         0.00%         3756 031         82 RINGOLD         \$600.41         0.02%           3726 194         574 NATOMA         \$80.55         0.00%         3756 032         325 09TH         \$3,265.08         0.09%           3726 195         574 NATOMA         \$85.37         0.00%         3756 033         1295 FOLSOM         \$1,885.92         0.05%           3726 196         574 NATOMA         \$75.22         0.00%         3756 034         1285 FOLSOM         \$1,214.20         0.03%           3726 197         574 NATOMA         \$80.55         0.00%         3756 036         1275 FOLSOM         \$2,852.21         0.07%           3726 198         574 NATOMA         \$85.37         0.00%         3756 037         1265 FOLSOM         \$2,852.21         0.07%           3726 199         574 NATOMA         \$75.22         0.00%         3756 038         1259 FOLSOM         \$915.72         0.02%           3726 200 <td>-</td> <td></td> <td></td> <td></td> <td>3756 027</td> <td></td> <td>\$564.24</td> <td>0.01%</td>	-				3756 027		\$564.24	0.01%
3726 192         574 NATOMA         \$81.33         0.00%         3756 030         78 RINGOLD         \$720.80         0.02%           3726 193         574 NATOMA         \$75.22         0.00%         3756 031         82 RINGOLD         \$600.41         0.02%           3726 194         574 NATOMA         \$80.55         0.00%         3756 032         325 09TH         \$3,265.08         0.09%           3726 195         574 NATOMA         \$85.37         0.00%         3756 033         1295 FOLSOM         \$1,885.92         0.05%           3726 196         574 NATOMA         \$75.22         0.00%         3756 034         1285 FOLSOM         \$1,214.20         0.03%           3726 197         574 NATOMA         \$80.55         0.00%         3756 036         1275 FOLSOM         \$2,852.21         0.07%           3726 198         574 NATOMA         \$85.37         0.00%         3756 037         1265 FOLSOM         \$2,852.21         0.07%           3726 199         574 NATOMA         \$75.22         0.00%         3756 038         1259 FOLSOM         \$915.72         0.02%           3726 200         574 NATOMA         \$80.55         0.00%         3756 038         1259 FOLSOM         \$720.49         0.02%							i i	0.02%
3726 193         574 NATOMA         \$75.22         0.00%         3756 031         82 RINGOLD         \$600.41         0.02%           3726 194         574 NATOMA         \$80.55         0.00%         3756 032         325 09TH         \$3,265.08         0.09%           3726 195         574 NATOMA         \$85.37         0.00%         3756 033         1295 FOLSOM         \$1,885.92         0.05%           3726 196         574 NATOMA         \$75.22         0.00%         3756 034         1285 FOLSOM         \$1,214.20         0.03%           3726 197         574 NATOMA         \$80.55         0.00%         3756 036         1275 FOLSOM         \$2,852.21         0.07%           3726 198         574 NATOMA         \$85.37         0.00%         3756 037         1265 FOLSOM         \$2,852.21         0.07%           3726 199         574 NATOMA         \$75.22         0.00%         3756 038         1259 FOLSOM         \$915.72         0.02%           3726 200         574 NATOMA         \$80.55         0.00%         3756 039         1257 FOLSOM         \$720.49         0.02%								0.02%
3726 194         574 NATOMA         \$80.55         0.00%         3756 032         325 09TH         \$3,265.08         0.09%           3726 195         574 NATOMA         \$85.37         0.00%         3756 033         1295 FOLSOM         \$1,885.92         0.05%           3726 196         574 NATOMA         \$75.22         0.00%         3756 034         1285 FOLSOM         \$1,214.20         0.03%           3726 197         574 NATOMA         \$80.55         0.00%         3756 036         1275 FOLSOM         \$2,852.21         0.07%           3726 198         574 NATOMA         \$85.37         0.00%         3756 037         1265 FOLSOM         \$2,852.21         0.07%           3726 199         574 NATOMA         \$75.22         0.00%         3756 038         1259 FOLSOM         \$915.72         0.02%           3726 200         574 NATOMA         \$80.55         0.00%         3756 039         1257 FOLSOM         \$720.49         0.02%								0.02%
3726 195         574 NATOMA         \$85.37         0.00%         3756 033         1295 FOLSOM         \$1,885.92         0.05%           3726 196         574 NATOMA         \$75.22         0.00%         3756 034         1285 FOLSOM         \$1,214.20         0.03%           3726 197         574 NATOMA         \$80.55         0.00%         3756 036         1275 FOLSOM         \$2,852.21         0.07%           3726 198         574 NATOMA         \$85.37         0.00%         3756 037         1265 FOLSOM         \$2,852.21         0.07%           3726 199         574 NATOMA         \$75.22         0.00%         3756 038         1259 FOLSOM         \$915.72         0.02%           3726 200         574 NATOMA         \$80.55         0.00%         3756 039         1257 FOLSOM         \$720.49         0.02%								0.09%
3726 196         574 NATOMA         \$75.22         0.00%         3756 034         1285 FOLSOM         \$1,214.20         0.03%           3726 197         574 NATOMA         \$80.55         0.00%         3756 036         1275 FOLSOM         \$2,852.21         0.07%           3726 198         574 NATOMA         \$85.37         0.00%         3756 037         1265 FOLSOM         \$2,852.21         0.07%           3726 199         574 NATOMA         \$75.22         0.00%         3756 038         1259 FOLSOM         \$915.72         0.02%           3726 200         574 NATOMA         \$80.55         0.00%         3756 039         1257 FOLSOM         \$720.49         0.02%	-							0.05%
3726 197         574 NATOMA         \$80.55         0.00%         3756 036         1275 FOLSOM         \$2,852.21         0.07%           3726 198         574 NATOMA         \$85.37         0.00%         3756 037         1265 FOLSOM         \$2,852.21         0.07%           3726 199         574 NATOMA         \$75.22         0.00%         3756 038         1259 FOLSOM         \$915.72         0.02%           3726 200         574 NATOMA         \$80.55         0.00%         3756 039         1257 FOLSOM         \$720.49         0.02%							,,	
3726 198     574 NATOMA     \$85.37     0.00%     3756 037     1265 FOLSOM     \$2,852.21     0.07%       3726 199     574 NATOMA     \$75.22     0.00%     3756 038     1259 FOLSOM     \$915.72     0.02%       3726 200     574 NATOMA     \$80.55     0.00%     3756 039     1257 FOLSOM     \$720.49     0.02%	3726 196	574 NATOMA	\$75.22	0.00%	3756 034	1285 FOLSOM	\$1,214.20	0.03%
3726 199       574 NATOMA       \$75.22       0.00%       3756 038       1259 FOLSOM       \$915.72       0.02%         3726 200       574 NATOMA       \$80.55       0.00%       3756 039       1257 FOLSOM       \$720.49       0.02%	3726 197	574 NATOMA	\$80.55	0.00%	3756 036	1275 FOLSOM	\$2,852.21	0.07%
3726 200 574 NATOMA \$80.55 0.00% 3756 039 1257 FOLSOM \$720.49 0.02%	3726 198	574 NATOMA	\$85.37	0.00%	3756 037	1265 FOLSOM	\$2,852.21	0.07%
	3726 199	574 NATOMA	\$75.22	0.00%	3756 038	1259 FOLSOM	\$915.72	0.02%
	3726 200	574 NATOMA	\$80.55	0.00%	3756 039	1257 FOLSOM	\$720.49	0.02%
3726 201   574 NATOMA   \$85.37   0.00%   3756 041   1245 FOLSOM   \$2,771.01   0.07%	3726 201	574 NATOMA	\$85.37	0.00%	3756 041	1245 FOLSOM	\$2,771.01	0.07%

\$272.023   \$37 NATOMA	3726 202	537 NATOMA	\$198.36	0.01%	3756 042	1237 FOLSOM	\$720.49	0.02%
3726 205   \$37 NATOMA   \$197.97   \$0.01%   3756 645   \$121 FOLSOM   \$1,013.34   \$0.02%   \$3726 205   \$37 NATOMA   \$152.41   \$0.00%   3756 645   \$121 FOLSOM   \$7.049   \$0.02%   \$3726 207   \$37 NATOMA   \$152.41   \$0.00%   3756 647   \$121 FOLSOM   \$5,011.99   \$0.03%   \$3726 209   \$37 NATOMA   \$50.418   \$0.01%   3756 6491   \$25 Ringwold \$1   \$5.011.99   \$0.03%   \$3726 209   \$37 NATOMA   \$50.448   \$0.01%   3756 6491   \$5.05 Ringwold \$1   \$5.05 R	3726 203						·	
1972   206   537 NATOMA	3726 204	537 NATOMA	\$146.43	0.00%	3756 044	1227 FOLSOM	\$1,068.78	0.03%
3726 207   \$37 NATOMA	3726 205	537 NATOMA	\$197.97	0.01%	3756 045	1221 FOLSOM	\$1,013.34	0.03%
3726 207   \$37 NATOMA	3726 206	537 NATOMA	\$182.48	0.00%	3756 046	1219 FOLSOM	\$720.49	0.02%
3726.205   537 NATOMA   \$204.48   \$0.01%   3756.493   \$56 Ringwold St   \$261.96   \$0.01%   3726.211   \$37 NATOMA   \$137.66   \$0.00%   3757 002   \$37.6493   \$56 Ringwold St   \$216.28   \$0.01%   3726.212   \$37 NATOMA   \$138.47   \$0.00%   3757 002   \$13,054.70   \$0.93%   3726.212   \$37 NATOMA   \$188.47   \$0.00%   3757 002   \$3.348.62   \$0.09%   3757 002   \$3.3471.59   \$0.95%   3756.213   \$37 NATOMA   \$188.47   \$0.00%   3757 002   \$3.3471.59   \$0.95%   3757 103   \$3.3471.59   \$0.95%   3757 103   \$3.3471.59   \$0.95%   3757 003   \$0.95%   3757 003   \$0.9	3726 207	537 NATOMA	\$152.41	0.00%	3756 047	1213 FOLSOM		0.03%
3726 211   537 NATOMA	3726 208	537 NATOMA	\$207.73	0.01%	3756 491	56 Ringwold St	\$352.94	0.01%
3725   11   537 NATOMA	3726 209	537 NATOMA	\$204.48	0.01%	3756 492	56 Ringwold St	\$261.96	0.01%
3726 212   537 NATOMA	3726 210	537 NATOMA	\$197.06	0.01%	3756 493	56 Ringwold St	\$216.28	0.01%
3776 213   537 NATOMA   \$200.18   0.01%   0.02%   3.377   3.371   3.371   3.371   3.371   3.371   3.371   3.371   3.371   3.372   3.	3726 211	537 NATOMA	\$147.86	0.00%	3757 001		\$3,388.62	0.09%
3726 213   \$37 NATOMA	3726 212	537 NATOMA	\$188.47	0.00%	3757 002		\$13,054.70	0.34%
3726 214   537 NATOMA	3726 213	537 NATOMA	\$200.18	0.01%			\$3 471 59	0.09%
3727 002	3720223	557101101101	Ψ200.10	0.0170			ψο, 17 2103	0.0370
3727 004	3726 214	537 NATOMA	\$194.97	0.01%	002B		\$1,280.49	0.03%
3727 005	3727 002	140 07TH	\$4,904.52	0.13%	3757 005	470 08TH	\$3,776.32	0.10%
3727 008	3727 004	150 07TH	\$1,688.90	0.04%	3757 007	P000	\$807.20	0.02%
3727 009	3727 005	160 07TH	\$1,310.69	0.03%	3757 008	1010 BRYANT	\$642.71	0.02%
3727 010   1118 HOWARD   \$1,961.41   0.05%   3757 011   73 CONVERSE   \$1,200.06   0.03%   3727 012   1122 HOWARD   \$2,611.79   0.07%   3757 024   72 CONVERSE   \$1,280.87   0.03%   3727 014   1126 HOWARD   \$4,026.99   0.11%   3757 026   1040 BRYANT   \$3,063.54   0.08%   3727 016   1136 HOWARD   \$2,026.68   0.05%   3757 027   1030 BRYANT   \$1,320.90   0.03%   3727 018   1142 HOWARD   \$1,011.99   0.03%   3757 029   0000   \$533.13   0.01%   3727 019   1144 HOWARD   \$1,168.22   0.05%   3757 030   1060 BRYANT   \$1,334.32   0.04%   3727 021   1150 HOWARD   \$71,922   0.02%   3757 032   1066 BRYANT   \$1,334.32   0.04%   3727 021   1150 HOWARD   \$71,929   0.02%   3757 032   1066 BRYANT   \$1,337.98   0.04%   3727 022   1158 HOWARD   \$2,026.49   0.05%   032A   1072 BRYANT   \$810.67   0.02%   3727 024   1160 HOWARD   \$1,705.01   0.04%   3757 033   1090 BRYANT   \$4,153.80   0.11%   3727 027   663 NATOMA   \$927.37   0.02%   3757 035   87 MCLEA   \$1,194.56   0.03%   3727 029   657 NATOMA   \$8650.52   0.02%   3757 035   87 MCLEA   \$1,194.56   0.03%   3727 030   655 NATOMA   \$5635.50   0.02%   3757 046   455 09TH   \$2,285.07   0.08%   3727 030   659 NATOMA   \$6375.01   0.02%   3757 046   455 09TH   \$2,871.12   0.08%   3727 030   649 NATOMA   \$696.19   0.02%   3757 049   449 09TH   \$1,095.34   0.03%   3727 038   639 NATOMA   \$696.19   0.02%   3757 046   425 09TH   \$1,095.34   0.03%   3727 036   639 NATOMA   \$696.19   0.02%   3757 046   425 09TH   \$1,095.34   0.03%   3727 036   639 NATOMA   \$696.19   0.02%   3757 047   428 BTH   \$2,287.12   0.08%   3727 036   630 NATOMA   \$696.19   0.02%   3757 047   428 BTH   \$259.87   0.01%   3727 040   617 NATOMA   \$589.35   0.02%   3757 080   428 BTH   \$259.87   0.01%   3727 046   620 NATOMA   \$589.35   0.02%   3757 080   428 BTH   \$259.87   0.01%   3727 046   620 NATOMA   \$589.35   0.02%   3757 080   428 BTH   \$259.87   0.01%   3727 046   620 NATOMA   \$580.40   0.02%   3757 080   428 BTH   \$259.87   0.01%   3727 046   620 NATOMA   \$580.40   0.02%   3757 080   428 BTH   \$259.87   0.01%   372	3727 008	1108 HOWARD	\$1,013.34	0.03%	3757 009	1012 BRYANT	\$681.76	0.02%
3727 012   1122 HOWARD   \$2,611.79   0.07%   3757 024   72 CONVERSE   \$1,280.87   0.03%   3727 014   1126 HOWARD   \$4,026.99   0.11%   3757 026   1040 BRYANT   \$3,063.54   0.08%   3727 016   1136 HOWARD   \$2,026.68   0.05%   3757 027   1030 BRYANT   \$1,320.90   0.03%   3757 018   1142 HOWARD   \$1,011.99   0.03%   3757 029   VOOO   \$533.13   0.01%   3727 019   1144 HOWARD   \$1,888.22   0.05%   3757 030   1060 BRYANT   \$1,534.32   0.04%   3727 021   1150 HOWARD   \$5,1888.22   0.05%   3757 031   1060 BRYANT   \$1,534.32   0.04%   3727 021   1150 HOWARD   \$2,026.49   0.05%   0.32%   3757 032   1066 BRYANT   \$1,337.98   0.04%   3727 022   1158 HOWARD   \$2,026.49   0.05%   0.32%   3757 031   1067 BRYANT   \$810.67   0.02%   3727 024   1160 HOWARD   \$1,705.01   0.04%   3757 033   1097 BRYANT   \$810.67   0.02%   3727 024   663 NATOMA   \$927.37   0.02%   0.34%   471 09TH   \$2,885.07   0.08%   3727 028   661 NATOMA   \$876.61   0.02%   3757 035   87 MCLEA   \$1,194.56   0.03%   3727 029   657 NATOMA   \$650.52   0.02%   3757 035   87 MCLEA   \$1,94.56   0.03%   3727 030   655 NATOMA   \$731.21   0.02%   3757 035   87 MCLEA   \$1,94.56   0.03%   3727 030   655 NATOMA   \$637.50   0.02%   3757 045   44 MCLEA   \$883.89   0.02%   3727 033   645 NATOMA   \$6437.50   0.02%   3757 049   449 09TH   \$1,095.34   0.03%   3727 036   649 NATOMA   \$649.00   0.02%   3757 049   449 09TH   \$1,095.34   0.03%   3727 036   649 NATOMA   \$649.00   0.02%   3757 049   449 09TH   \$1,095.34   0.03%   3727 039   641 NATOMA   \$649.00   0.02%   3757 049   449 09TH   \$1,095.34   0.03%   3727 030   641 NATOMA   \$649.00   0.02%   3757 049   449 09TH   \$1,095.34   0.03%   3727 030   641 NATOMA   \$649.00   0.02%   3757 049   449 09TH   \$1,095.34   0.03%   3727 030   643 NATOMA   \$649.00   0.03%   3757 089   28 BTH   \$260.39   0.01%   3727 040   617 NATOMA   \$522.55   0.01%   3757 089   28 BTH   \$260.39   0.01%   3727 040   617 NATOMA   \$522.55   0.01%   3757 089   248 BTH   \$260.39   0.01%   3727 040   612 NATOMA   \$589.99   0.02%   3757 081   428 BTH   \$260.39	3727 009	1112 HOWARD	\$541.53	0.01%	3757 010	1014 BRYANT	\$658.33	0.02%
3727 014   1126 HOWARD   \$4,026.99   0.11%   3757 026   1040 BRYANT   \$3,063.54   0.08%   3727 016   1136 HOWARD   \$2,026.68   0.05%   3757 027   1030 BRYANT   \$1,320.90   0.03%   3727 018   1142 HOWARD   \$1,011.99   0.03%   3757 029   V000   \$533.13   0.01%   3727 019   1144 HOWARD   \$1,868.22   0.05%   3757 030   1060 BRYANT   \$1,534.32   0.04%   3727 021   1150 HOWARD   \$719.92   0.02%   3757 032   1066 BRYANT   \$1,337.98   0.04%   3727 022   1158 HOWARD   \$2,026.49   0.05%   032A   1072 BRYANT   \$1,337.98   0.04%   3727 024   1160 HOWARD   \$1,705.01   0.04%   3757 033   1090 BRYANT   \$4,153.80   0.11%   3757   3	3727 010	1118 HOWARD	\$1,961.41	0.05%	3757 011	73 CONVERSE	\$1,200.06	0.03%
3727 016   1136 HOWARD   \$2,026.68   0.05%   3757 027   1030 BRYANT   \$1,320.90   0.03%   3727 018   1142 HOWARD   \$1,011.99   0.03%   3757 029   V000   \$533.13   0.01%   3727 019   1144 HOWARD   \$1,868.22   0.05%   3757 030   1060 BRYANT   \$1,534.32   0.04%   3727 021   1150 HOWARD   \$71,992   0.02%   3757 032   1066 BRYANT   \$1,337.98   0.04%   3727 022   1158 HOWARD   \$2,026.49   0.05%   0.02%   3757 032   1066 BRYANT   \$1,337.98   0.04%   3757 032   1066 BRYANT   \$1,337.98   0.04%   3757 032   1066 BRYANT   \$810.67   0.02%   3727 024   1160 HOWARD   \$1,705.01   0.04%   3757 033   1090 BRYANT   \$4,153.80   0.11%   3727 027   663 NATOMA   \$927.37   0.02%   0.044   471 09TH   \$2,285.07   0.08%   3727 028   661 NATOMA   \$876.61   0.02%   3757 035   87 MCLEA   \$1,194.56   0.03%   3727 030   655 NATOMA   \$655.52   0.02%   3757 037   55 MCLEA   \$355.99   0.01%   3727 030   655 NATOMA   \$637.50   0.02%   3757 045   44 MCLEA   \$883.89   0.02%   3727 032   649 NATOMA   \$869.57   0.02%   3757 049   449 09TH   \$1,095.34   0.03%   3727 033   649 NATOMA   \$869.97   0.02%   3757 049   449 09TH   \$1,095.34   0.03%   3727 036   645 NATOMA   \$869.97   0.02%   3757 049   449 09TH   \$1,095.34   0.03%   3727 036   645 NATOMA   \$869.97   0.02%   3757 049   449 09TH   \$1,095.34   0.03%   3727 036   645 NATOMA   \$869.97   0.02%   3757 049   429 09TH   \$1,095.34   0.03%   3727 036   645 NATOMA   \$669.91   0.02%   3757 069   25 MCLEA   \$556.80   0.01%   3727 030   661 NATOMA   \$596.91   0.02%   3757 077   428 8TH   \$260.39   0.01%   3727 040   617 NATOMA   \$596.91   0.02%   3757 077   428 8TH   \$260.39   0.01%   3727 040   617 NATOMA   \$596.92   0.03%   3757 077   428 8TH   \$259.87   0.01%   3727 046   618 NATOMA   \$586.91   0.02%   3757 080   428 8TH   \$259.87   0.01%   3727 046   618 NATOMA   \$586.91   0.02%   3757 081   428 8TH   \$259.87   0.01%   3727 046   618 NATOMA   \$586.91   0.02%   3757 081   428 8TH   \$259.87   0.01%   3727 046   620 NATOMA   \$586.91   0.02%   3757 081   428 8TH   \$277.18   0.01%   3727 050   632 NATOMA	3727 012	1122 HOWARD	\$2,611.79	0.07%	3757 024	72 CONVERSE	\$1,280.87	0.03%
3727 018   1142 HOWARD   \$1,011.99   0.03%   3757 029   V000   \$533.13   0.01%   3727 019   1144 HOWARD   \$1,868.22   0.05%   3757 030   1060 BRYANT   \$1,534.32   0.04%   3727 021   1150 HOWARD   \$719.92   0.02%   3757 032   1066 BRYANT   \$1,337.98   0.04%   3757 022   1158 HOWARD   \$2,026.49   0.05%   032A   1072 BRYANT   \$810.67   0.02%   3727 024   1160 HOWARD   \$1,705.01   0.04%   3757 033   1090 BRYANT   \$4,153.80   0.11%   3757   3	3727 014	1126 HOWARD	\$4,026.99	0.11%	3757 026	1040 BRYANT	\$3,063.54	0.08%
3727 019   1144 HOWARD   \$1,868.22   0.05%   3757 030   1060 BRYANT   \$1,534.32   0.04%   3727 021   1150 HOWARD   \$719.92   0.02%   3757 032   1066 BRYANT   \$1,337.98   0.04%   3727 022   1158 HOWARD   \$2,026.49   0.05%   032A   1072 BRYANT   \$810.67   0.02%   3727 024   1160 HOWARD   \$1,705.01   0.04%   3757 033   1090 BRYANT   \$4,153.80   0.11%   3727 027   663 NATOMA   \$927.37   0.02%   0.034A   471 09TH   \$2,885.07   0.08%   3727 028   661 NATOMA   \$876.61   0.02%   3757 035   87 MCLEA   \$1,194.56   0.03%   3727 029   6657 NATOMA   \$650.52   0.02%   3757 035   87 MCLEA   \$355.99   0.01%   3727 031   651 NATOMA   \$6637.50   0.02%   3757 046   455 09TH   \$2,871.12   0.08%   3727 032   649 NATOMA   \$6637.50   0.02%   3757 046   455 09TH   \$2,871.12   0.08%   3727 032   649 NATOMA   \$641.94   0.02%   3757 068   255 MCLEA   \$535.99   0.01%   3727 033   645 NATOMA   \$641.94   0.02%   3757 046   455 09TH   \$2,871.12   0.08%   3727 035   639 NATOMA   \$649.94   0.02%   3757 046   455 09TH   \$1,095.34   0.03%   3727 035   639 NATOMA   \$641.94   0.02%   3757 067   1275 HARRISON   \$23,507.38   0.02%   3727 036   623 NATOMA   \$696.19   0.02%   3757 069   25 MCLEA   \$556.80   0.01%   3727 039   621 NATOMA   \$569.61   0.02%   3757 069   25 MCLEA   \$556.80   0.01%   3727 039   621 NATOMA   \$589.35   0.02%   3757 079   428 8TH   \$260.39   0.01%   3727 046   617 NATOMA   \$589.35   0.02%   3757 079   428 8TH   \$250.87   0.01%   3727 046   618 NATOMA   \$588.45   0.02%   3757 081   428 8TH   \$250.87   0.01%   3727 046   618 NATOMA   \$588.45   0.02%   3757 081   428 8TH   \$250.87   0.01%   3727 046   618 NATOMA   \$588.45   0.02%   3757 081   428 8TH   \$250.87   0.01%   3727 046   618 NATOMA   \$588.45   0.02%   3757 081   428 8TH   \$250.87   0.01%   3727 046   630 NATOMA   \$588.45   0.02%   3757 081   428 8TH   \$250.87   0.01%   3727 046   640 NATOMA   \$588.610   0.02%   3757 081   428 8TH   \$250.87   0.01%   3727 056   630 NATOMA   \$588.610   0.02%   3757 081   428 8TH   \$250.87   0.01%   3727 056   630 NATOMA   \$580.20   0.0	3727 016	1136 HOWARD	\$2,026.68	0.05%	3757 027	1030 BRYANT	\$1,320.90	0.03%
3727 021   1150 HOWARD   \$719.92   0.02%   3757 032   1066 BRYANT   \$1,337.98   0.04%   3757 032   1158 HOWARD   \$2,026.49   0.05%   0.32A   1072 BRYANT   \$810.67   0.02%   3757 032   1158 HOWARD   \$1,705.01   0.04%   3757 033   1090 BRYANT   \$4,153.80   0.11%   3757 027   663 NATOMA   \$927.37   0.02%   3757 035   3757	3727 018	1142 HOWARD	\$1,011.99	0.03%	3757 029	V000	\$533.13	0.01%
3727 022	3727 019	1144 HOWARD	\$1,868.22	0.05%	3757 030	1060 BRYANT	\$1,534.32	0.04%
3727 022         1158 HOWARD         \$2,026.49         0.05%         032A         1072 BRYANT         \$810.67         0.02%           3727 024         1160 HOWARD         \$1,705.01         0.04%         3757 033         1090 BRYANT         \$4,153.80         0.11%           3727 027         663 NATOMA         \$927.37         0.02%         034A         471 09TH         \$2,885.07         0.08%           3727 028         661 NATOMA         \$876.61         0.02%         3757 035         87 MCLEA         \$1,194.56         0.03%           3727 029         657 NATOMA         \$650.52         0.02%         3757 045         44 MCLEA         \$385.99         0.01%           3727 030         655 NATOMA         \$637.50         0.02%         3757 045         44 MCLEA         \$883.89         0.02%           3727 031         651 NATOMA         \$637.50         0.02%         3757 045         44 MCLEA         \$883.89         0.02%           3727 032         649 NATOMA         \$869.97         0.02%         3757 067         1275 HARRISON         \$23,507.38         0.62%           3727 033         645 NATOMA         \$942.06         0.02%         3757 069         1276 HARRISON         \$23,507.38         0.62%           3727 035	3727 021	1150 HOWARD	\$719.92	0.02%	3757 032	1066 BRYANT	\$1,337.98	0.04%
3727 024   1160 HOWARD   \$1,705.01   0.04%   3757 033   1090 BRYANT   \$4,153.80   0.11%   3757   0.02%   0.0	3727 022	1158 HOWARD	\$2,026.49	0.05%		1072 BRYANT	\$810.67	0.02%
3727 027         663 NATOMA         \$927.37         0.02%         034A         471 09TH         \$2,885.07         0.08%           3727 028         661 NATOMA         \$876.61         0.02%         3757 035         87 MCLEA         \$1,194.56         0.03%           3727 029         657 NATOMA         \$650.52         0.02%         3757 037         55 MCLEA         \$355.99         0.01%           3727 030         655 NATOMA         \$731.21         0.02%         3757 045         44 MCLEA         \$883.89         0.02%           3727 031         651 NATOMA         \$637.50         0.02%         3757 046         455 09TH         \$2,871.12         0.08%           3727 032         649 NATOMA         \$869.97         0.02%         3757 049         449 09TH         \$1,095.34         0.03%           3727 033         645 NATOMA         \$942.06         0.02%         3757 067         1275 HARRISON         \$23,507.38         0.62%           3727 035         639 NATOMA         \$619.94         0.02%         3757 069         25 MCLEA         \$556.80         0.01%           3727 038         621 NATOMA         \$529.55         0.01%         3757 079         428 8TH         \$260.39         0.01%           3727 040         <	3727 024	1160 HOWARD	\$1,705.01	0.04%	3757 033	1090 BRYANT		0.11%
3727 028         661 NATOMA         \$876.61         0.02%         3757 035         87 MCLEA         \$1,194.56         0.03%           3727 029         657 NATOMA         \$650.52         0.02%         3757 037         55 MCLEA         \$355.99         0.01%           3727 030         655 NATOMA         \$731.21         0.02%         3757 045         44 MCLEA         \$883.89         0.02%           3727 031         651 NATOMA         \$637.50         0.02%         3757 046         455 09TH         \$2,871.12         0.08%           3727 032         649 NATOMA         \$869.97         0.02%         3757 067         1275 HARRISON         \$23,507.38         0.62%           3727 033         645 NATOMA         \$942.06         0.02%         3757 067         1275 HARRISON         \$23,507.38         0.62%           3727 035         639 NATOMA         \$661.94         0.02%         3757 068         25 MCLEA         \$556.80         0.01%           3727 039         621 NATOMA         \$696.19         0.02%         3757 079         428 8TH         \$260.39         0.01%           3727 040         617 NATOMA         \$730.83         0.02%         3757 078         428 8TH         \$259.87         0.01%           3727 043	3727 027	663 NATOMA	\$927.37	0.02%		471 09TH	\$2.885.07	0.08%
3727 029         657 NATOMA         \$650.52         0.02%         3757 037         55 MCLEA         \$355.99         0.01%           3727 030         655 NATOMA         \$731.21         0.02%         3757 045         44 MCLEA         \$883.89         0.02%           3727 031         651 NATOMA         \$637.50         0.02%         3757 046         455 09TH         \$2,871.12         0.08%           3727 032         649 NATOMA         \$869.97         0.02%         3757 049         449 09TH         \$1,095.34         0.03%           3727 033         645 NATOMA         \$942.06         0.02%         3757 068         25 MCLEA         \$23,507.38         0.62%           3727 035         639 NATOMA         \$696.19         0.02%         3757 068         25 MCLEA         \$556.80         0.01%           3727 038         623 NATOMA         \$696.19         0.02%         3757 069         25 MCLEA         \$556.80         0.01%           3727 039         621 NATOMA         \$509.19         0.02%         3757 077         428 8TH         \$260.39         0.01%           3727 040         617 NATOMA         \$589.35         0.02%         3757 080         428 8TH         \$276.40         0.01%           3727 045         618			-					
3727 030         655 NATOMA         \$731.21         0.02%         3757 045         44 MCLEA         \$883.89         0.02%           3727 031         651 NATOMA         \$637.50         0.02%         3757 046         455 09TH         \$2,871.12         0.08%           3727 032         649 NATOMA         \$869.97         0.02%         3757 049         449 09TH         \$1,095.34         0.03%           3727 033         645 NATOMA         \$942.06         0.02%         3757 067         1275 HARRISON         \$23,507.38         0.62%           3727 035         639 NATOMA         \$619.94         0.02%         3757 068         25 MCLEA         \$556.80         0.01%           3727 038         623 NATOMA         \$696.19         0.02%         3757 076         25 MCLEA         \$556.80         0.01%           3727 039         621 NATOMA         \$522.55         0.01%         3757 077         428 8TH         \$260.39         0.01%           3727 040         617 NATOMA         \$538.35         0.02%         3757 079         428 8TH         \$276.40         0.01%           3727 044         614 NATOMA         \$1,057.25         0.03%         3757 080         428 8TH         \$277.18         0.01%           3727 045         <								
3727 031         651 NATOMA         \$637.50         0.02%         3757 046         455 09TH         \$2,871.12         0.08%           3727 032         649 NATOMA         \$869.97         0.02%         3757 049         449 09TH         \$1,095.34         0.03%           3727 033         645 NATOMA         \$942.06         0.02%         3757 067         1275 HARRISON         \$23,507.38         0.62%           3727 035         639 NATOMA         \$619.94         0.02%         3757 068         25 MCLEA         \$556.80         0.01%           3727 038         623 NATOMA         \$696.19         0.02%         3757 069         25 MCLEA         \$556.80         0.01%           3727 040         617 NATOMA         \$522.55         0.01%         3757 077         428 8TH         \$260.39         0.01%           3727 040         617 NATOMA         \$730.83         0.02%         3757 079         428 8TH         \$276.40         0.01%           3727 043         612 NATOMA         \$1,057.25         0.03%         3757 080         428 8TH         \$276.40         0.01%           3727 045         618 NATOMA         \$1,057.25         0.03%         3757 081         428 8TH         \$260.39         0.01%           3727 045			-					
3727 032         649 NATOMA         \$869.97         0.02%         3757 049         449 09TH         \$1,095.34         0.03%           3727 033         645 NATOMA         \$942.06         0.02%         3757 067         1275 HARRISON         \$23,507.38         0.62%           3727 035         639 NATOMA         \$619.94         0.02%         3757 068         25 MCLEA         \$556.80         0.01%           3727 038         623 NATOMA         \$696.19         0.02%         3757 069         25 MCLEA         \$556.80         0.01%           3727 039         621 NATOMA         \$522.55         0.01%         3757 077         428 8TH         \$260.39         0.01%           3727 040         617 NATOMA         \$730.83         0.02%         3757 078         428 8TH         \$259.87         0.01%           3727 043         612 NATOMA         \$589.35         0.02%         3757 079         428 8TH         \$276.40         0.01%           3727 044         614 NATOMA         \$1,057.25         0.03%         3757 080         428 8TH         \$277.18         0.01%           3727 045         618 NATOMA         \$828.45         0.02%         3757 081         428 8TH         \$259.87         0.01%           3727 049         6								
3727 033         645 NATOMA         \$942.06         0.02%         3757 067         1275 HARRISON         \$23,507.38         0.62%           3727 035         639 NATOMA         \$619.94         0.02%         3757 068         25 MCLEA         \$556.80         0.01%           3727 038         623 NATOMA         \$696.19         0.02%         3757 069         25 MCLEA         \$556.80         0.01%           3727 039         621 NATOMA         \$552.55         0.01%         3757 077         428 8TH         \$260.39         0.01%           3727 040         617 NATOMA         \$730.83         0.02%         3757 078         428 8TH         \$259.87         0.01%           3727 043         612 NATOMA         \$589.35         0.02%         3757 079         428 8TH         \$276.40         0.01%           3727 044         614 NATOMA         \$1,057.25         0.03%         3757 080         428 8TH         \$277.18         0.01%           3727 045         618 NATOMA         \$828.45         0.02%         3757 081         428 8TH         \$260.39         0.01%           3727 049         630 NATOMA         \$768.89         0.02%         3757 082         428 8TH         \$276.40         0.01%           3727 050         632			-					
3727 035         639 NATOMA         \$619.94         0.02%         3757 068         25 MCLEA         \$556.80         0.01%           3727 038         623 NATOMA         \$696.19         0.02%         3757 069         25 MCLEA         \$556.80         0.01%           3727 039         621 NATOMA         \$522.55         0.01%         3757 077         428 8TH         \$260.39         0.01%           3727 040         617 NATOMA         \$730.83         0.02%         3757 078         428 8TH         \$259.87         0.01%           3727 043         612 NATOMA         \$589.35         0.02%         3757 079         428 8TH         \$276.40         0.01%           3727 044         614 NATOMA         \$1,057.25         0.03%         3757 080         428 8TH         \$277.18         0.01%           3727 045         618 NATOMA         \$828.45         0.02%         3757 081         428 8TH         \$260.39         0.01%           3727 046         620 NATOMA         \$768.89         0.02%         3757 082         428 8TH         \$259.87         0.01%           3727 050         632 NATOMA         \$534.04         0.01%         3757 083         428 8TH         \$276.40         0.01%           3727 051         636 NATOMA <td></td> <td></td> <td>-</td> <td></td> <td></td> <td></td> <td></td> <td></td>			-					
3727 038         623 NATOMA         \$696.19         0.02%         3757 069         25 MCLEA         \$556.80         0.01%           3727 039         621 NATOMA         \$522.55         0.01%         3757 077         428 8TH         \$260.39         0.01%           3727 040         617 NATOMA         \$730.83         0.02%         3757 078         428 8TH         \$259.87         0.01%           3727 043         612 NATOMA         \$589.35         0.02%         3757 079         428 8TH         \$276.40         0.01%           3727 044         614 NATOMA         \$1,057.25         0.03%         3757 080         428 8TH         \$277.18         0.01%           3727 045         618 NATOMA         \$828.45         0.02%         3757 081         428 8TH         \$260.39         0.01%           3727 046         620 NATOMA         \$768.89         0.02%         3757 082         428 8TH         \$259.87         0.01%           3727 049         630 NATOMA         \$534.04         0.01%         3757 083         428 8TH         \$276.40         0.01%           3727 050         632 NATOMA         \$872.43         0.02%         3757 084         428 8TH         \$277.18         0.01%           3727 051         636 NATOMA <td></td> <td></td> <td></td> <td></td> <td></td> <td></td> <td></td> <td></td>								
3727 039         621 NATOMA         \$522.55         0.01%         3757 077         428 8TH         \$260.39         0.01%           3727 040         617 NATOMA         \$730.83         0.02%         3757 078         428 8TH         \$259.87         0.01%           3727 043         612 NATOMA         \$589.35         0.02%         3757 079         428 8TH         \$276.40         0.01%           3727 044         614 NATOMA         \$1,057.25         0.03%         3757 080         428 8TH         \$260.39         0.01%           3727 045         618 NATOMA         \$828.45         0.02%         3757 081         428 8TH         \$260.39         0.01%           3727 049         630 NATOMA         \$768.89         0.02%         3757 082         428 8TH         \$259.87         0.01%           3727 050         632 NATOMA         \$534.04         0.01%         3757 083         428 8TH         \$276.40         0.01%           3727 051         636 NATOMA         \$872.43         0.02%         3757 084         428 8TH         \$277.18         0.01%           3727 051         636 NATOMA         \$886.10         0.02%         3757 085         1247 HARRISON         \$309.13         0.01%           3727 052         640 NATOM							·	
3727 040         617 NATOMA         \$730.83         0.02%         3757 078         428 8TH         \$259.87         0.01%           3727 043         612 NATOMA         \$589.35         0.02%         3757 079         428 8TH         \$276.40         0.01%           3727 044         614 NATOMA         \$1,057.25         0.03%         3757 080         428 8TH         \$277.18         0.01%           3727 045         618 NATOMA         \$828.45         0.02%         3757 081         428 8TH         \$260.39         0.01%           3727 046         620 NATOMA         \$768.89         0.02%         3757 082         428 8TH         \$259.87         0.01%           3727 050         630 NATOMA         \$534.04         0.01%         3757 083         428 8TH         \$276.40         0.01%           3727 050         632 NATOMA         \$872.43         0.02%         3757 084         428 8TH         \$277.18         0.01%           3727 051         636 NATOMA         \$886.10         0.02%         3757 085         1247 HARRISON         \$309.13         0.01%           3727 052         640 NATOMA         \$1,029.92         0.03%         3757 086         1247 HARRISON         \$271.38         0.01%           3727 053         6								
3727 043         612 NATOMA         \$589.35         0.02%         3757 079         428 8TH         \$276.40         0.01%           3727 044         614 NATOMA         \$1,057.25         0.03%         3757 080         428 8TH         \$277.18         0.01%           3727 045         618 NATOMA         \$828.45         0.02%         3757 081         428 8TH         \$260.39         0.01%           3727 046         620 NATOMA         \$768.89         0.02%         3757 082         428 8TH         \$259.87         0.01%           3727 049         630 NATOMA         \$534.04         0.01%         3757 083         428 8TH         \$276.40         0.01%           3727 050         632 NATOMA         \$872.43         0.02%         3757 084         428 8TH         \$277.18         0.01%           3727 051         636 NATOMA         \$886.10         0.02%         3757 085         1247 HARRISON         \$309.13         0.01%           3727 052         640 NATOMA         \$1,029.92         0.03%         3757 086         1247 HARRISON         \$271.38         0.01%           3727 053         642 NATOMA         \$1,532.71         0.04%         3757 087         1247 HARRISON         \$328.26         0.01%           3727 054								
3727 044         614 NATOMA         \$1,057.25         0.03%         3757 080         428 8TH         \$277.18         0.01%           3727 045         618 NATOMA         \$828.45         0.02%         3757 081         428 8TH         \$260.39         0.01%           3727 046         620 NATOMA         \$768.89         0.02%         3757 082         428 8TH         \$259.87         0.01%           3727 049         630 NATOMA         \$534.04         0.01%         3757 083         428 8TH         \$276.40         0.01%           3727 050         632 NATOMA         \$872.43         0.02%         3757 084         428 8TH         \$277.18         0.01%           3727 051         636 NATOMA         \$886.10         0.02%         3757 085         1247 HARRISON         \$309.13         0.01%           3727 052         640 NATOMA         \$1,029.92         0.03%         3757 086         1247 HARRISON         \$271.38         0.01%           3727 053         642 NATOMA         \$920.72         0.02%         3757 087         1247 HARRISON         \$325.00         0.01%           3727 054         644 NATOMA         \$1,532.71         0.04%         3757 088         1247 HARRISON         \$328.26         0.01%           3727 056			-					
3727 045         618 NATOMA         \$828.45         0.02%         3757 081         428 8TH         \$260.39         0.01%           3727 046         620 NATOMA         \$768.89         0.02%         3757 082         428 8TH         \$259.87         0.01%           3727 049         630 NATOMA         \$534.04         0.01%         3757 083         428 8TH         \$276.40         0.01%           3727 050         632 NATOMA         \$872.43         0.02%         3757 084         428 8TH         \$277.18         0.01%           3727 051         636 NATOMA         \$886.10         0.02%         3757 085         1247 HARRISON         \$309.13         0.01%           3727 052         640 NATOMA         \$1,029.92         0.03%         3757 086         1247 HARRISON         \$271.38         0.01%           3727 053         642 NATOMA         \$920.72         0.02%         3757 087         1247 HARRISON         \$325.00         0.01%           3727 054         644 NATOMA         \$1,532.71         0.04%         3757 088         1247 HARRISON         \$311.47         0.01%           3727 056         650 NATOMA         \$759.85         0.02%         3757 089         1247 HARRISON         \$265.52         0.01%           3727 058<								
3727 046         620 NATOMA         \$768.89         0.02%         3757 082         428 8TH         \$259.87         0.01%           3727 049         630 NATOMA         \$534.04         0.01%         3757 083         428 8TH         \$276.40         0.01%           3727 050         632 NATOMA         \$872.43         0.02%         3757 084         428 8TH         \$277.18         0.01%           3727 051         636 NATOMA         \$886.10         0.02%         3757 085         1247 HARRISON         \$309.13         0.01%           3727 052         640 NATOMA         \$1,029.92         0.03%         3757 086         1247 HARRISON         \$271.38         0.01%           3727 053         642 NATOMA         \$920.72         0.02%         3757 087         1247 HARRISON         \$325.00         0.01%           3727 054         644 NATOMA         \$1,532.71         0.04%         3757 088         1247 HARRISON         \$328.26         0.01%           3727 056         650 NATOMA         \$759.85         0.02%         3757 089         1247 HARRISON         \$311.47         0.01%           3727 057         654 NATOMA         \$844.07         0.02%         3757 091         1247 HARRISON         \$265.52         0.01%           372								
3727 049         630 NATOMA         \$534.04         0.01%         3757 083         428 8TH         \$276.40         0.01%           3727 050         632 NATOMA         \$872.43         0.02%         3757 084         428 8TH         \$277.18         0.01%           3727 051         636 NATOMA         \$886.10         0.02%         3757 085         1247 HARRISON         \$309.13         0.01%           3727 052         640 NATOMA         \$1,029.92         0.03%         3757 086         1247 HARRISON         \$271.38         0.01%           3727 053         642 NATOMA         \$920.72         0.02%         3757 087         1247 HARRISON         \$325.00         0.01%           3727 054         644 NATOMA         \$1,532.71         0.04%         3757 088         1247 HARRISON         \$328.26         0.01%           3727 056         650 NATOMA         \$759.85         0.02%         3757 089         1247 HARRISON         \$311.47         0.01%           3727 057         654 NATOMA         \$844.07         0.02%         3757 090         1247 HARRISON         \$265.52         0.01%           3727 060         664 NATOMA         \$836.99         0.02%         3757 092         1247 HARRISON         \$265.52         0.01%								
3727 050         632 NATOMA         \$872.43         0.02%         3757 084         428 8TH         \$277.18         0.01%           3727 051         636 NATOMA         \$886.10         0.02%         3757 085         1247 HARRISON         \$309.13         0.01%           3727 052         640 NATOMA         \$1,029.92         0.03%         3757 086         1247 HARRISON         \$271.38         0.01%           3727 053         642 NATOMA         \$920.72         0.02%         3757 087         1247 HARRISON         \$325.00         0.01%           3727 054         644 NATOMA         \$1,532.71         0.04%         3757 088         1247 HARRISON         \$328.26         0.01%           3727 056         650 NATOMA         \$759.85         0.02%         3757 089         1247 HARRISON         \$311.47         0.01%           3727 057         654 NATOMA         \$844.07         0.02%         3757 090         1247 HARRISON         \$265.52         0.01%           3727 058         656 NATOMA         \$649.22         0.02%         3757 091         1247 HARRISON         \$265.52         0.01%           3727 060         664 NATOMA         \$836.99         0.02%         3757 092         1247 HARRISON         \$265.52         0.01%			-					
3727 051         636 NATOMA         \$886.10         0.02%         3757 085         1247 HARRISON         \$309.13         0.01%           3727 052         640 NATOMA         \$1,029.92         0.03%         3757 086         1247 HARRISON         \$271.38         0.01%           3727 053         642 NATOMA         \$920.72         0.02%         3757 087         1247 HARRISON         \$325.00         0.01%           3727 054         644 NATOMA         \$1,532.71         0.04%         3757 088         1247 HARRISON         \$328.26         0.01%           3727 056         650 NATOMA         \$759.85         0.02%         3757 089         1247 HARRISON         \$311.47         0.01%           3727 057         654 NATOMA         \$844.07         0.02%         3757 090         1247 HARRISON         \$265.52         0.01%           3727 058         656 NATOMA         \$649.22         0.02%         3757 091         1247 HARRISON         \$265.52         0.01%           3727 060         664 NATOMA         \$836.99         0.02%         3757 092         1247 HARRISON         \$265.52         0.01%			·					
3727 052         640 NATOMA         \$1,029.92         0.03%         3757 086         1247 HARRISON         \$271.38         0.01%           3727 053         642 NATOMA         \$920.72         0.02%         3757 087         1247 HARRISON         \$325.00         0.01%           3727 054         644 NATOMA         \$1,532.71         0.04%         3757 088         1247 HARRISON         \$328.26         0.01%           3727 056         650 NATOMA         \$759.85         0.02%         3757 089         1247 HARRISON         \$311.47         0.01%           3727 057         654 NATOMA         \$844.07         0.02%         3757 090         1247 HARRISON         \$265.52         0.01%           3727 058         656 NATOMA         \$649.22         0.02%         3757 091         1247 HARRISON         \$265.52         0.01%           3727 060         664 NATOMA         \$836.99         0.02%         3757 092         1247 HARRISON         \$265.52         0.01%			-					
3727 053         642 NATOMA         \$920.72         0.02%         3757 087         1247 HARRISON         \$325.00         0.01%           3727 054         644 NATOMA         \$1,532.71         0.04%         3757 088         1247 HARRISON         \$328.26         0.01%           3727 056         650 NATOMA         \$759.85         0.02%         3757 089         1247 HARRISON         \$311.47         0.01%           3727 057         654 NATOMA         \$844.07         0.02%         3757 090         1247 HARRISON         \$265.52         0.01%           3727 058         656 NATOMA         \$649.22         0.02%         3757 091         1247 HARRISON         \$265.52         0.01%           3727 060         664 NATOMA         \$836.99         0.02%         3757 092         1247 HARRISON         \$265.52         0.01%								
3727 054         644 NATOMA         \$1,532.71         0.04%         3757 088         1247 HARRISON         \$328.26         0.01%           3727 056         650 NATOMA         \$759.85         0.02%         3757 089         1247 HARRISON         \$311.47         0.01%           3727 057         654 NATOMA         \$844.07         0.02%         3757 090         1247 HARRISON         \$265.52         0.01%           3727 058         656 NATOMA         \$649.22         0.02%         3757 091         1247 HARRISON         \$265.52         0.01%           3727 060         664 NATOMA         \$836.99         0.02%         3757 092         1247 HARRISON         \$265.52         0.01%								
3727 056         650 NATOMA         \$759.85         0.02%         3757 089         1247 HARRISON         \$311.47         0.01%           3727 057         654 NATOMA         \$844.07         0.02%         3757 090         1247 HARRISON         \$265.52         0.01%           3727 058         656 NATOMA         \$649.22         0.02%         3757 091         1247 HARRISON         \$265.52         0.01%           3727 060         664 NATOMA         \$836.99         0.02%         3757 092         1247 HARRISON         \$265.52         0.01%			-					
3727 057         654 NATOMA         \$844.07         0.02%         3757 090         1247 HARRISON         \$265.52         0.01%           3727 058         656 NATOMA         \$649.22         0.02%         3757 091         1247 HARRISON         \$265.52         0.01%           3727 060         664 NATOMA         \$836.99         0.02%         3757 092         1247 HARRISON         \$265.52         0.01%								
3727 058         656 NATOMA         \$649.22         0.02%         3757 091         1247 HARRISON         \$265.52         0.01%           3727 060         664 NATOMA         \$836.99         0.02%         3757 092         1247 HARRISON         \$265.52         0.01%								
3727 060 664 NATOMA \$836.99 0.02% 3757 092 1247 HARRISON \$265.52 0.01%			-					
	3727 063	143 08TH	\$1,346.61	0.04%	3757 093	1247 HARRISON	\$265.52	0.01%

3727 064	689 MINNA	\$453.09	0.01%	3757 094	1247 HARRISON	\$303.92	0.01%
3727 065	687 MINNA	\$441.90	0.01%	3757 095	1247 HARRISON	\$268.78	0.01%
3727		,				·	
065A	683 MINNA	\$538.22	0.01%	3757 096	1247 HARRISON	\$271.64	0.01%
3727 066	679 MINNA	\$543.44	0.01%	3757 097	1247 HARRISON	\$271.64	0.01%
3727 070	665 MINNA	\$1,413.03	0.04%	3757 098	1247 HARRISON	\$253.94	0.01%
3727 072	661 MINNA	\$900.29	0.02%	3757 099	1247 HARRISON	\$306.65	0.01%
3727		4				4	
072A	655 VMINNA	\$760.26	0.02%	3757 100	1247 HARRISON	\$268.26	0.01%
3727 072C	653 MINNA	\$1,063.44	0.03%	3757 101	1247 HARRISON	\$260.58	0.01%
3727 073	651 MINNA	\$774.76	0.02%	3757 101	1247 HARRISON	\$271.25	0.01%
3727 073	647 MINNA	\$738.05	0.02%	3757 102	1247 HARRISON	\$253.16	0.01%
3727 074	643 MINNA	\$1,037.41	0.02%	3757 103	1247 HARRISON	\$265.26	0.01%
3727 073	637 MINNA	\$1,020.77	0.03%	3757 105	1247 HARRISON	\$265.26	0.01%
3727 077	635 MINNA	\$731.93	0.02%	3757 106	1247 HARRISON	\$265.26	0.01%
3727 083	621 MINNA	\$738.05	0.02%	3757 100	1247 HARRISON	\$265.26	0.01%
3727 084	617 MINNA	\$791.15	0.02%	3757 108	1247 HARRISON	\$300.67	0.01%
3727 085	615 MINNA	\$790.96	0.02%	3757 109	1247 HARRISON	\$267.48	0.01%
3727 086	611 MINNA	\$997.06	0.02%	3757 103	1247 HARRISON	\$267.48	0.01%
3727 089	616 MINNA	\$1,299.74	0.03%	3757 111	1247 HARRISON	\$267.48	0.01%
3727 095	633 VMINNA	\$356.37	0.01%	3757 112	1247 HARRISON	\$249.78	0.01%
3727 108	672 MINNA	\$1,621.06	0.04%	3757 113	1221 HARRISON	\$309.08	0.01%
3727 113	135 08TH	\$1,016.27	0.03%	3757 114	1221 HARRISON	\$263.53	0.01%
3727 114	131 08TH	\$737.21	0.02%	3757 115	1221 HARRISON	\$282.92	0.01%
3727 136	627 VMINNA	\$1,482.50	0.04%	3757 116	1221 HARRISON	\$269.64	0.01%
3727 138	180 07TH	\$188.66	0.00%	3757 117	1221 HARRISON	\$281.88	0.01%
3727 139	180 07TH	\$154.56	0.00%	3757 118	1221 HARRISON	\$329.51	0.01%
3727 140	180 07TH	\$247.36	0.01%	3757 119	1221 HARRISON	\$299.58	0.01%
3727 141	180 07TH	\$174.99	0.00%	3757 120	1221 HARRISON	\$295.02	0.01%
3727 142	180 07TH	\$180.59	0.00%	3757 121	1221 HARRISON	\$299.58	0.01%
3727 143	180 07TH	\$148.44	0.00%	3757 122	1221 HARRISON	\$295.02	0.01%
3727 144	180 07TH	\$159.37	0.00%	3757 123	1221 HARRISON	\$330.43	0.01%
3727 145	180 07TH	\$141.02	0.00%	3757 124	1221 HARRISON	\$283.70	0.01%
3727 146	180 07TH	\$200.37	0.01%	3757 125	1221 HARRISON	\$283.57	0.01%
3727 147	180 07TH	\$135.42	0.00%	3757 126	1221 HARRISON	\$282.40	0.01%
3727 148	180 07TH	\$139.07	0.00%	3757 127	1221 HARRISON	\$266.52	0.01%
3727 149	180 07TH	\$193.73	0.01%	3757 128	1221 HARRISON	\$263.53	0.01%
3727 150	180 07TH	\$174.99	0.00%	3757 129	1221 HARRISON	\$282.92	0.01%
3727 151	180 07TH	\$180.59	0.00%	3757 130	1221 HARRISON	\$269.64	0.01%
3727 152	180 07TH	\$148.44	0.00%	3757 131	1221 HARRISON	\$281.88	0.01%
3727 153	180 07TH	\$159.37	0.00%	3757 132	1221 HARRISON	\$329.51	0.01%
3727 154	180 07TH	\$141.02	0.00%	3757 133	1221 HARRISON	\$299.58	0.01%
3727 155	180 07TH	\$200.37	0.01%	3757 134	1221 HARRISON	\$295.02	0.01%
3727 156	180 7TH	\$135.42	0.00%	3757 135	1221 HARRISON	\$299.58	0.01%
3727 157	180 07TH	\$139.07	0.00%	3757 136	1221 HARRISON	\$295.02	0.01%
3727 158	180 07TH	\$193.73	0.01%	3757 137	1221 HARRISON	\$330.43	0.01%
3727 159	180 07TH	\$190.48	0.01%	3757 138	1221 HARRISON	\$283.70	0.01%
3727 160	180 07TH	\$154.04	0.00%	3757 139	1221 HARRISON	\$283.57	0.01%
3727 161	180 07TH	\$168.74	0.00%	3757 140	1221 HARRISON	\$282.40	0.01%
3727 162	180 07TH	\$143.62	0.00%	3757 141	1221 HARRISON	\$266.52	0.01%
3727 163	180 07TH	\$221.98	0.01%	3757 142	8 MCLEA	\$2,834.95	0.07%
3727 164	180 07TH	\$134.90	0.00%	3757 143	2 MCLEA	\$1,314.00	0.03%
3727 165	180 07TH	\$138.16	0.00%	3758 044	1167 HARRISON	\$524.83	0.01%
3727 166	180 07TH	\$191.13	0.01%	3758 045	1163 HARRISON	\$455.28	0.01%
3727 170	6390 MINNA	\$365.28	0.01%	3758 046	1161 HARRISON	\$459.18	0.01%
3727 171	6390 MINNA	\$294.35	0.01%	3758 047	1155 HARRISON	\$1,620.44	0.04%

1727   173   638 MINNA	3727 172	639 MINNA	\$372.70	0.01%	3758 121	0 VHOMER	\$325.20	0.01%
1927   174   SIS MINNA								
3727   187   538 MINNA   \$231.83   0.01%   3759 002   1001   HARRISON   \$1,283.87   0.03%   3727   176   538 MINNA   \$193.52   0.01%   3759 010   480 00TH   \$1,284.59   0.05%   3727   178   538 MINNA   \$193.52   0.01%   3759 010   480 00TH   \$1,284.59   0.05%   3727   178   538 MINNA   \$193.52   0.01%   3759 011   80 BRYANT   \$3,422.27   0.05%   3727   178   538 MINNA   \$294.26   0.01%   3759 012   81 BRYANT   \$2,018.41   0.05%   3727   180   538 MINNA   \$294.26   0.01%   3759 012   81 BRYANT   \$336.37   0.01%   3727   181   538 MINNA   \$294.26   0.01%   3759 014   820 BRYANT   \$336.37   0.01%   3727   181   538 MINNA   \$294.26   0.01%   3759 014   820 BRYANT   \$336.37   0.01%   3727   181   538 MINNA   \$294.26   0.01%   3759 014   400 05TH   \$1,631.64   0.04%   3727   183   538 MINNA   \$276.56   0.01%   3760 001   470 05TH   \$1,330.45   0.03%   3727   185   538 MINNA   \$276.56   0.01%   3760 011   470 05TH   \$332.01   0.01%   3727   185   190 7TH   \$212.65   0.01%   3760 011   470 05TH   \$392.01   0.01%   3727   185   190 7TH   \$340.07   0.01%   3760 011   470 05TH   \$380.50   0.02%   3727   189   190 7TH   \$238.38   0.01%   3760 011   470 05TH   \$380.87   0.05%   3727   189   190 7TH   \$213.83   0.01%   3760 011   470 05TH   \$380.50   0.05%   3727   189   190 7TH   \$213.83   0.01%   3760 011   470 05TH   \$380.87   0.05%   3727   189   190 7TH   \$213.83   0.01%   3760 011   470 05TH   \$1.00 05TH   3727   190   170 TH   \$213.83   0.01%   3760 011   470 05TH   \$1.00 05TH   3727   190   171   \$228.30   0.01%   3760 012   470 05TH   \$1.00 05TH   3727   190 07TH   \$213.83   0.01%   3760 012   728 BRYANT   \$1.80 05TH   3727   190 07TH   \$213.83   0.01%   3760 012   728 BRYANT   \$1.80 05TH   \$1.00 05TH   \$1.0			-					
\$272.175   \$38 MINNA								
3727 177   638 MINNA								
1727   178   G38 MINNA								
3727   196   538 MINNA								
1972   180   638 MINNA								
3727 182   638 MINNA								
3727 183   638 MINNA	3727 181	638 MINNA	\$294.26	0.01%	3759 045	444 06TH	\$1,645.14	0.04%
3727 184   638 MINNA	3727 182	638 MINNA	\$294.26	0.01%	3760 001	400 05TH	\$1,330.45	0.03%
3727 185	3727 183	638 MINNA	\$276.56	0.01%	3760 002	0 V	\$605.83	0.02%
3727 186	3727 184	638 MINNA	\$276.56	0.01%	3760 011	474 05TH	\$392.01	0.01%
3727 186	3727 185	190 7TH	\$212.65	0.01%	3760 012	480 05TH	\$1,052.06	0.03%
3727 188 190 7TH \$213.83 0.01% 3760 016 718 BRYANT \$1,807.88 0.05% 3727 189 190 7TH \$213.83 0.01% 3760 017 726 BRYANT \$5,311.47 0.03% 3727 190 190 7TH \$298.30 0.01% 3760 019 732 BRYANT \$667.431 0.02% 3727 191 190 7TH \$213.83 0.01% 3760 020 734 BRYANT \$686.28 0.02% 3727 191 190 7TH \$213.83 0.01% 3760 021 750 BRYANT \$668.28 0.02% 3727 192 190 7TH \$212.78 0.01% 3760 021 750 BRYANT \$668.28 0.02% 3727 193 190 7TH \$212.78 0.01% 3760 022 758 BRYANT \$666.28 0.02% 3727 194 190 7TH \$212.78 0.01% 3760 022 758 BRYANT \$6.655.38 0.17% 3727 194 190 7TH \$247.14 0.01% 3760 024 772 BRYANT \$1,200.84 0.03% 3727 195 190 7TH \$221.83 0.01% 3760 025 780 BRYANT \$1,200.84 0.03% 3727 195 190 7TH \$221.83 0.01% 3760 026 489 06TH \$2,503.51 0.02% 3727 196 190 7TH \$213.83 0.01% 3760 026 489 06TH \$2,503.51 0.07% 3760 021 166 HOWARD \$2,895.06 0.08% 3760 025 978 BRYANT \$1,200 0.05% 3727 202 1166 HOWARD \$2,895.06 0.08% 3760 025 993 HARRISON \$1,980.44 0.05% 3727 202 1166 HOWARD \$2,895.06 0.08% 3760 025 993 HARRISON \$1,980.44 0.05% 3727 204 1166 AHOWARD \$2,895.06 0.08% 3760 025 993 HARRISON \$1,980.46 0.05% 3727 204 1166 AHOWARD \$2,895.06 0.08% 3760 025 993 HARRISON \$1,980.46 0.05% 3727 204 1166 AHOWARD \$2,895.06 0.08% 3760 025 993 HARRISON \$1,980.46 0.05% 3727 204 1166 AHOWARD \$2,895.06 0.08% 3760 025 993 HARRISON \$1,975.44 0.05% 3727 206 637 NATOMA \$262.85 0.01% 3760 021 750 GAR GROVE \$1,717.73 0.05% 3727 206 637 NATOMA \$268.87 0.01% 3760 101 750 GAR GROVE \$1,717.73 0.05% 3727 206 637 NATOMA \$268.87 0.01% 3760 101 91 HARRISON \$2,115.04 0.05% 3727 206 637 NATOMA \$268.87 0.01% 3760 101 91 HARRISON \$2,115.04 0.05% 3727 206 637 NATOMA \$268.87 0.01% 3760 101 91 HARRISON \$2,115.04 0.05% 3727 206 637 NATOMA \$268.87 0.01% 3760 101 91 HARRISON \$2,115.04 0.05% 3727 206 637 NATOMA \$360.00 0.01% 3760 101 91 HARRISON \$5,137.37 0.05% 3727 216 660 NATOMA \$360.00 0.01% 3760 101 91 HARRISON \$5,145.25 0.03% 3727 216 660 NATOMA \$360.00 0.01% 3760 101 91 HARRISON \$5,145.25 0.03% 3727 216 660 NATOMA \$360.00 0.01% 3760 101 90 VOAK GROVE \$657.81 0.02% 3727 217 660 NATOM	3727 186	190 7TH	\$340.07	0.01%	3760 013	484 05TH	\$898.31	0.02%
3727 189	3727 187	190 7TH	\$251.83	0.01%	3760 014	704 BRYANT	\$1,642.80	0.04%
3727 189			4-					
3727 190								
3727 191   190 7TH   \$213.83   0.01%   3760 020   734 BRYANT   \$686.28   0.02%   3727 192   190 7TH   \$242.72   0.01%   3760 021   750 BRYANT   \$3,768.47   0.10%   3727 193   190 7TH   \$247.14   0.01%   3760 022   758 BRYANT   \$3,768.47   0.10%   3727 194   190 7TH   \$247.14   0.01%   3760 022   772 BRYANT   \$1,200.84   0.03%   3727 195   190 7TH   \$2251.83   0.01%   3760 025   780 BRYANT   \$1,200.84   0.03%   3727 195   190 7TH   \$2251.83   0.01%   3760 025   780 BRYANT   \$665.11   0.02%   3727 196   190 7TH   \$229.18   0.01%   3760 025   780 BRYANT   \$665.11   0.02%   3727 197   190 7TH   \$213.83   0.01%   3760 026   489 06TH   \$2,503.51   0.07%   3727 197   190 7TH   \$213.83   0.01%   3760 027   475 06TH   \$1,216.19   0.03%   3727 198   190 7TH   \$213.83   0.01%   3760 027   475 06TH   \$4,134.71   0.11%   3727 199   577 SITUS TO BE ASSIGNED   \$15,637.93   0.41%   3760 027   475 06TH   \$3,787.31   0.10%   3727 202   1166 HOWARD   \$2,895.06   0.08%   3760 035   993 HARRISON   \$1,980.46   0.05%   3727 203   1166 HOWARD   \$2,895.06   0.08%   3760 035   993 HARRISON   \$1,836.63   0.05%   3727 204   1166 AHOWARD   \$2,2895.06   0.08%   3760 055   971 HARRISON   \$1,836.63   0.05%   3727 206   637 NATOMA   \$292.19   0.01%   3760 107   75 OAK GROVE   \$1,717.73   0.05%   3727 207   637 NATOMA   \$292.19   0.01%   3760 100   88 MERLIN   \$719.50   0.02%   3727 207   637 NATOMA   \$258.87   0.01%   3760 100   88 MERLIN   \$719.50   0.02%   3727 207   637 NATOMA   \$265.77   0.01%   3760 100   89 MERLIN   \$719.50   0.02%   3727 207   637 NATOMA   \$265.77   0.01%   3760 100   89 MERLIN   \$719.50   0.02%   3727 210   637 NATOMA   \$265.77   0.01%   3760 100   921 HARRISON   \$5,235.20   0.03%   3727 210   637 NATOMA   \$265.77   0.01%   3760 100   921 HARRISON   \$5,235.20   0.03%   3727 210   637 NATOMA   \$365.09   0.01%   3760 100   921 HARRISON   \$5,235.20   0.03%   3727 210   637 NATOMA   \$365.09   0.01%   3760 101   90 VOAK GROVE   \$657.81   0.02%   3727 210   660 NATOMA   \$365.09   0.01%   3760 101   90 VOAK GROVE   \$657.81								
3727 192								
3727 193								
3727 194   190 7TH								
3727 195								
3727 196								
3727 197								
3727 197   190 7TH   \$213.83   0.01%   026A   489 06TH   \$1,216.19   0.03%   3727 198   190 7TH   \$213.83   0.01%   3760 027   475 06TH   \$4,134.71   0.11%   3727 199   677 SITUS TO BE ASSIGNED   \$15,637.93   0.41%   3760 028   465 06TH   \$3,787.31   0.10%   3727 202   1166 HOWARD   \$2,895.06   0.08%   3760 028   465 06TH   \$3,787.31   0.10%   3727 203   1166 HOWARD   \$2,895.06   0.08%   3760 028   93 HARRISON   \$1,980.46   0.05%   3727 203   1166 HOWARD   \$2,895.06   0.08%   3760 055   971 HARRISON   \$1,836.63   0.05%   3727 204   1166 AHOWARD   \$5,237.83   0.14%   3760 059   963 HARRISON   \$1,975.44   0.05%   3727 205   637 NATOMA   \$292.19   0.01%   3760 071   75 OAK GROVE   \$1,717.73   0.05%   3727 206   637 NATOMA   \$258.87   0.01%   3760 081   943 HARRISON   \$2,115.04   0.06%   3727 208   637 NATOMA   \$258.87   0.01%   3760 100   88 MERLIN   \$1,235.32   0.03%   3727 208   637 NATOMA   \$258.87   0.01%   3760 100   81 MERLIN   \$719.50   0.02%   3727 209   637 NATOMA   \$363.91   0.01%   3760 100   21 HARRISON   \$698.57   0.02%   3727 210   637 NATOMA   \$363.91   0.01%   3760 100   921 HARRISON   \$698.57   0.02%   3727 210   637 NATOMA   \$258.87   0.01%   3760 100   911 HARRISON   \$700.41   0.02%   3727 211   637 NATOMA   \$362.09   0.01%   3760 101   50 MORRIS   \$574.57   0.02%   3727 212   637 NATOMA   \$362.09   0.01%   3760 112   50 WOAK GROVE   \$557.81   0.02%   3727 215   660 NATOMA   \$183.06   0.00%   3760 112   50 WOAK GROVE   \$557.81   0.02%   3727 215   660 NATOMA   \$183.06   0.00%   3760 112   50 WOAK GROVE   \$5267.827   0.07%   3727 216   660 NATOMA   \$183.06   0.00%   3760 122   975 HARRISON   \$524.77   0.01%   3727 219   626 NATOMA   \$148.93   0.00%   3760 122   975 HARRISON   \$524.77   0.01%   3727 216   660 NATOMA   \$148.93   0.00%   3760 122   975 HARRISON   \$524.77   0.01%   3727 226   628 NATOMA   \$148.93   0.00%   3760 125   409 V06TH   \$474.40   0.01%   3727 226   628 NATOMA   \$148.93   0.00%   3760 125   409 V06TH   \$474.40   0.01%   3727 226   628 NATOMA   \$148.93   0.00%   3760 125   4	3727 196	190 7TH	\$229.18	0.01%		489 06TH	\$2,503.51	0.07%
3727 198   190 7TH	3727 197	190 7TH	\$213.83	0.01%		489 06TH	\$1 216 19	0.03%
3727 199         677 SITUS TO BE ASSIGNED         \$15,637.93         0.41%         3760 028         465 06TH         \$3,787.31         0.10%           3727 202         1166 HOWARD         \$2,895.06         0.08%         3760 035         993 HARRISON         \$1,980.46         0.05%           3727 203         1166 HOWARD         \$2,895.06         0.08%         3760 055         971 HARRISON         \$1,836.63         0.05%           3727 204         1166 AHOWARD         \$5,237.83         0.14%         3760 059         963 HARRISON         \$1,975.44         0.05%           3727 205         637 NATOMA         \$292.19         0.01%         3760 071         75 OAK GROVE         \$1,717.73         0.05%           3727 206         637 NATOMA         \$367.16         0.01%         3760 100         88 MERLIN         \$1,235.32         0.03%           3727 207         637 NATOMA         \$265.77         0.01%         3760 105         21 MERLIN         \$1,235.32         0.03%           3727 209         637 NATOMA         \$265.77         0.01%         3760 105         21 MERLIN         \$719.50         0.02%           3727 210         637 NATOMA         \$363.91         0.01%         3760 105         91 HARRISON         \$698.57         0.02%			-					
3727 202   1166 HOWARD   \$2,895.06   0.08%   3760 035   993 HARRISON   \$1,980.46   0.05%   3727 203   1166 HOWARD   \$2,895.06   0.08%   3760 055   971 HARRISON   \$1,836.63   0.05%   3727 204   1166 AHOWARD   \$5,237.83   0.14%   3760 059   963 HARRISON   \$1,975.44   0.05%   3727 205   637 NATOMA   \$292.19   0.01%   3760 071   75 OAK GROVE   \$1,717.73   0.05%   3727 206   637 NATOMA   \$367.16   0.01%   3760 081   943 HARRISON   \$2,115.04   0.06%   3727 207   637 NATOMA   \$258.87   0.01%   3760 100   88 MERLIN   \$1,235.32   0.03%   3727 208   637 NATOMA   \$265.77   0.01%   3760 100   88 MERLIN   \$719.50   0.02%   3727 209   637 NATOMA   \$265.77   0.01%   3760 105   21 MERLIN   \$719.50   0.02%   3727 210   637 NATOMA   \$363.91   0.01%   3760 105   21 MERLIN   \$719.50   0.02%   3727 210   637 NATOMA   \$258.87   0.01%   3760 106   921 HARRISON   \$698.57   0.02%   3727 210   637 NATOMA   \$394.50   0.01%   3760 107   911 HARRISON   \$700.41   0.02%   3727 212   637 NATOMA   \$362.09   0.01%   3760 108   907 HARRISON   \$1,182.23   0.03%   3727 212   637 NATOMA   \$362.09   0.01%   3760 111   50 MORRIS   \$574.57   0.02%   3727 215   660 NATOMA   \$318.06   0.00%   3760 112   60 VOAK GROVE   \$657.81   0.02%   3727 215   660 NATOMA   \$183.06   0.00%   3760 112   60 VOAK GROVE   \$565.81   0.02%   3727 216   660 NATOMA   \$183.06   0.00%   3760 112   991 HARRISON   \$1,073.17   0.03%   3727 218   660 NATOMA   \$125.91   0.00%   3760 122   975 HARRISON   \$1,073.17   0.03%   3727 218   660 NATOMA   \$148.93   0.00%   3760 122   975 HARRISON   \$1,073.17   0.03%   3727 219   626 NATOMA   \$148.93   0.00%   3760 122   975 HARRISON   \$1,073.17   0.03%   3727 220   628 NATOMA   \$148.93   0.00%   3760 122   975 HARRISON   \$1,073.17   0.03%   3727 220   628 NATOMA   \$148.93   0.00%   3760 122   975 HARRISON   \$1,073.17   0.00%   3727 220   628 NATOMA   \$148.93   0.00%   3760 122   975 HARRISON   \$1,678.87   0.00%   3727 222   626 NATOMA   \$148.93   0.00%   3760 122   975 HARRISON   \$1,678.87   0.00%   3727 222   626 NATOMA   \$148.93   0.00%								
3727 203   1166 HOWARD   \$2,895.06   0.08%   3760 055   971 HARRISON   \$1,836.63   0.05%   3727 204   1166 AHOWARD   \$5,237.83   0.14%   3760 059   963 HARRISON   \$1,975.44   0.05%   3727 205   637 NATOMA   \$292.19   0.01%   3760 071   75 OAK GROVE   \$1,717.73   0.05%   3727 206   637 NATOMA   \$367.16   0.01%   3760 081   943 HARRISON   \$2,115.04   0.06%   3727 207   637 NATOMA   \$258.87   0.01%   3760 100   88 MERLIN   \$1,235.32   0.03%   3727 208   637 NATOMA   \$258.87   0.01%   3760 105   21 MERLIN   \$719.50   0.02%   3727 209   637 NATOMA   \$258.87   0.01%   3760 105   21 MERLIN   \$719.50   0.02%   3727 210   637 NATOMA   \$258.87   0.01%   3760 106   921 HARRISON   \$698.57   0.02%   3727 210   637 NATOMA   \$258.87   0.01%   3760 107   911 HARRISON   \$700.41   0.02%   3727 212   637 NATOMA   \$362.09   0.01%   3760 108   907 HARRISON   \$1,182.23   0.03%   3727 213   637 NATOMA   \$362.09   0.01%   3760 111   50 MORRIS   \$574.57   0.02%   3727 215   660 NATOMA   \$183.06   0.00%   3760 112   60 VOAK GROVE   \$657.81   0.02%   3727 216   660 NATOMA   \$183.06   0.00%   3760 114   0 V   \$516.60   0.01%   3727 216   660 NATOMA   \$159.51   0.00%   3760 129   91 HARRISON   \$1,073.17   0.03%   3727 219   660 NATOMA   \$227.84   0.01%   3760 122   975 HARRISON   \$1,073.17   0.03%   3727 218   660 NATOMA   \$227.84   0.01%   3760 122   975 HARRISON   \$524.77   0.01%   3727 216   660 NATOMA   \$148.93   0.00%   3760 122   975 HARRISON   \$524.77   0.01%   3727 220   628 NATOMA   \$148.93   0.00%   3760 123   0 V   \$756.03   0.00%   3727 220   628 NATOMA   \$148.93   0.00%   3760 125   409 V06TH   \$474.40   0.01%   3727 226   628 NATOMA   \$164.54   0.00%   3760 125   409 V06TH   \$474.40   0.01%   3727 226   628 NATOMA   \$164.54   0.00%   3760 127   953 HARRISON   \$1,678.87   0.00%   3727 222   628 NATOMA   \$164.54   0.00%   3760 129   925 HARRISON   \$1,678.87   0.00%   3727 222   626 CNATOMA   \$195.13   0.01%   3760 129   925 HARRISON   \$1,678.87   0.00%   3727 226   643 NATOMA   \$286.21   0.01%   3760 129   925 HARRISON   \$1,6			1					
3727 204   1166 AHOWARD   \$5,237.83   0.14%   3760 059   963 HARRISON   \$1,975.44   0.05%   3727 205   637 NATOMA   \$292.19   0.01%   3760 071   75 OAK GROVE   \$1,717.73   0.05%   3727 206   637 NATOMA   \$367.16   0.01%   3760 081   943 HARRISON   \$2,115.04   0.06%   3727 207   637 NATOMA   \$258.87   0.01%   3760 100   88 MERLIN   \$1,235.32   0.03%   3727 208   637 NATOMA   \$265.77   0.01%   3760 105   21 MERLIN   \$719.50   0.02%   3727 209   637 NATOMA   \$363.91   0.01%   3760 106   921 HARRISON   \$698.57   0.02%   3727 210   637 NATOMA   \$258.87   0.01%   3760 106   921 HARRISON   \$700.41   0.02%   3727 210   637 NATOMA   \$258.87   0.01%   3760 107   911 HARRISON   \$700.41   0.02%   3727 211   637 NATOMA   \$363.91   0.01%   3760 108   907 HARRISON   \$1,182.23   0.03%   3727 212   637 NATOMA   \$362.09   0.01%   3760 111   50 MORRIS   \$574.57   0.02%   3727 215   660 NATOMA   \$362.09   0.01%   3760 114   0 V   \$516.60   0.01%   3727 216   660 NATOMA   \$183.06   0.00%   3760 114   0 V   \$516.60   0.01%   3727 216   660 NATOMA   \$183.06   0.00%   3760 119   65 OAK GROVE   \$2,678.27   0.07%   3727 217   660 NATOMA   \$227.84   0.01%   3760 122   975 HARRISON   \$1,073.17   0.03%   3727 218   660 NATOMA   \$233.69   0.01%   3760 122   975 HARRISON   \$524.77   0.01%   3727 216   626 NATOMA   \$233.69   0.01%   3760 123   0 V   \$175.05   0.00%   3727 221   626 NATOMA   \$233.69   0.01%   3760 123   0 V   \$175.05   0.00%   3727 221   626 NATOMA   \$148.93   0.00%   3760 125   409 V06TH   \$474.40   0.01%   3727 221   626 NATOMA   \$148.93   0.00%   3760 125   409 V06TH   \$474.40   0.01%   3727 226   628 NATOMA   \$164.54   0.00%   3760 125   409 V06TH   \$474.40   0.01%   3727 226   628 NATOMA   \$164.54   0.00%   3760 125   409 V06TH   \$474.40   0.01%   3727 226   628 NATOMA   \$195.13   0.01%   3760 125   409 V06TH   \$474.40   0.01%   3727 226   628 NATOMA   \$164.54   0.00%   3760 125   409 V06TH   \$474.40   0.01%   3727 226   643 NATOMA   \$286.21   0.01%   3760 129   925 HARRISON   \$1,664.19   0.07%   3727 226   643 NATOMA								
3727 205         637 NATOMA         \$292.19         0.01%         3760 071         75 OAK GROVE         \$1,717.73         0.05%           3727 206         637 NATOMA         \$367.16         0.01%         3760 081         943 HARRISON         \$2,115.04         0.06%           3727 207         637 NATOMA         \$258.87         0.01%         3760 100         88 MERLIN         \$1,235.32         0.03%           3727 208         637 NATOMA         \$265.77         0.01%         3760 105         21 MERLIN         \$719.50         0.02%           3727 209         637 NATOMA         \$363.91         0.01%         3760 106         921 HARRISON         \$698.57         0.02%           3727 210         637 NATOMA         \$258.87         0.01%         3760 107         911 HARRISON         \$700.41         0.02%           3727 212         637 NATOMA         \$394.50         0.01%         3760 108         907 HARRISON         \$1,182.23         0.03%           3727 212         637 NATOMA         \$362.09         0.01%         3760 112         50 WOAK GROVE         \$657.81         0.02%           3727 213         637 NATOMA         \$362.09         0.01%         3760 112         60 VOAK GROVE         \$657.81         0.02%								
3727 206         637 NATOMA         \$367.16         0.01%         3760 081         943 HARRISON         \$2,115.04         0.06%           3727 207         637 NATOMA         \$258.87         0.01%         3760 100         88 MERLIN         \$1,235.32         0.03%           3727 208         637 NATOMA         \$265.77         0.01%         3760 105         21 MERLIN         \$719.50         0.02%           3727 209         637 NATOMA         \$363.91         0.01%         3760 106         921 HARRISON         \$698.57         0.02%           3727 210         637 NATOMA         \$258.87         0.01%         3760 107         911 HARRISON         \$700.41         0.02%           3727 211         637 NATOMA         \$394.50         0.01%         3760 108         907 HARRISON         \$1,182.23         0.03%           3727 213         637 NATOMA         \$362.09         0.01%         3760 111         50 MORRIS         \$574.57         0.02%           3727 215         660 NATOMA         \$183.06         0.00%         3760 112         60 VOAK GROVE         \$657.81         0.02%           3727 216         660 NATOMA         \$1183.06         0.00%         3760 119         65 OAK GROVE         \$2,678.27         0.07%           <								
3727 207         637 NATOMA         \$258.87         0.01%         3760 100         88 MERLIN         \$1,235.32         0.03%           3727 208         637 NATOMA         \$265.77         0.01%         3760 105         21 MERLIN         \$719.50         0.02%           3727 209         637 NATOMA         \$363.91         0.01%         3760 106         921 HARRISON         \$698.57         0.02%           3727 210         637 NATOMA         \$258.87         0.01%         3760 107         911 HARRISON         \$700.41         0.02%           3727 211         637 NATOMA         \$394.50         0.01%         3760 108         907 HARRISON         \$1,182.23         0.03%           3727 212         637 NATOMA         \$362.09         0.01%         3760 111         50 MORRIS         \$574.57         0.02%           3727 213         637 NATOMA         \$362.09         0.01%         3760 112         60 VOAK GROVE         \$657.81         0.02%           3727 215         660 NATOMA         \$183.06         0.00%         3760 114         0 V         \$516.60         0.01%           3727 216         660 NATOMA         \$159.51         0.00%         3760 121         991 HARRISON         \$1,073.17         0.03%           3727 218<							' '	
3727 208         637 NATOMA         \$265.77         0.01%         3760 105         21 MERLIN         \$719.50         0.02%           3727 209         637 NATOMA         \$363.91         0.01%         3760 106         921 HARRISON         \$698.57         0.02%           3727 210         637 NATOMA         \$258.87         0.01%         3760 107         911 HARRISON         \$700.41         0.02%           3727 211         637 NATOMA         \$394.50         0.01%         3760 108         907 HARRISON         \$1,182.23         0.03%           3727 212         637 NATOMA         \$362.09         0.01%         3760 111         50 MORRIS         \$574.57         0.02%           3727 213         637 NATOMA         \$362.09         0.01%         3760 112         60 VOAK GROVE         \$657.81         0.02%           3727 215         660 NATOMA         \$183.06         0.00%         3760 114         0 V         \$516.60         0.01%           3727 216         660 NATOMA         \$159.51         0.00%         3760 119         65 OAK GROVE         \$2,678.27         0.07%           3727 217         660 NATOMA         \$227.84         0.01%         3760 122         975 HARRISON         \$1,073.17         0.03%           3727 2							. ,	
3727 209         637 NATOMA         \$363.91         0.01%         3760 106         921 HARRISON         \$698.57         0.02%           3727 210         637 NATOMA         \$258.87         0.01%         3760 107         911 HARRISON         \$700.41         0.02%           3727 211         637 NATOMA         \$394.50         0.01%         3760 108         907 HARRISON         \$1,182.23         0.03%           3727 212         637 NATOMA         \$362.09         0.01%         3760 111         50 MORRIS         \$574.57         0.02%           3727 213         637 NATOMA         \$362.09         0.01%         3760 112         60 VOAK GROVE         \$657.81         0.02%           3727 215         660 NATOMA         \$183.06         0.00%         3760 114         0 V         \$516.60         0.01%           3727 216         660 NATOMA         \$159.51         0.00%         3760 119         65 OAK GROVE         \$2,678.27         0.07%           3727 217         660 NATOMA         \$227.84         0.01%         3760 121         991 HARRISON         \$1,073.17         0.03%           3727 218         660 NATOMA         \$233.69         0.01%         3760 122         975 HARRISON         \$524.77         0.01%           372	-						. ,	
3727 210         637 NATOMA         \$258.87         0.01%         3760 107         911 HARRISON         \$700.41         0.02%           3727 211         637 NATOMA         \$394.50         0.01%         3760 108         907 HARRISON         \$1,182.23         0.03%           3727 212         637 NATOMA         \$362.09         0.01%         3760 111         50 MORRIS         \$574.57         0.02%           3727 213         637 NATOMA         \$362.09         0.01%         3760 112         60 VOAK GROVE         \$657.81         0.02%           3727 215         660 NATOMA         \$183.06         0.00%         3760 114         0 V         \$516.60         0.01%           3727 216         660 NATOMA         \$159.51         0.00%         3760 119         65 OAK GROVE         \$2,678.27         0.07%           3727 217         660 NATOMA         \$159.51         0.00%         3760 121         991 HARRISON         \$1,073.17         0.03%           3727 218         660 NATOMA         \$233.69         0.01%         3760 122         975 HARRISON         \$524.77         0.01%           3727 219         626 NATOMA         \$148.93         0.00%         3760 123         0 V         \$175.05         0.00%           3727 221 <td></td> <td></td> <td></td> <td></td> <td></td> <td></td> <td></td> <td></td>								
3727 211         637 NATOMA         \$394.50         0.01%         3760 108         907 HARRISON         \$1,182.23         0.03%           3727 212         637 NATOMA         \$362.09         0.01%         3760 111         50 MORRIS         \$574.57         0.02%           3727 213         637 NATOMA         \$362.09         0.01%         3760 112         60 VOAK GROVE         \$657.81         0.02%           3727 215         660 NATOMA         \$183.06         0.00%         3760 114         0 V         \$516.60         0.01%           3727 216         660 NATOMA         \$159.51         0.00%         3760 119         65 OAK GROVE         \$2,678.27         0.07%           3727 217         660 NATOMA         \$227.84         0.01%         3760 121         991 HARRISON         \$1,073.17         0.03%           3727 218         660 NATOMA         \$233.69         0.01%         3760 122         975 HARRISON         \$524.77         0.01%           3727 219         626 NATOMA         \$148.93         0.00%         3760 123         0 V         \$175.05         0.00%           3727 220         628 NATOMA         \$148.93         0.00%         3760 125         409 V06TH         \$474.40         0.01%           3727 221							·	
3727 212         637 NATOMA         \$362.09         0.01%         3760 111         50 MORRIS         \$574.57         0.02%           3727 213         637 NATOMA         \$362.09         0.01%         3760 112         60 VOAK GROVE         \$657.81         0.02%           3727 215         660 NATOMA         \$183.06         0.00%         3760 114         0 V         \$516.60         0.01%           3727 216         660 NATOMA         \$159.51         0.00%         3760 119         65 OAK GROVE         \$2,678.27         0.07%           3727 217         660 NATOMA         \$227.84         0.01%         3760 121         991 HARRISON         \$1,073.17         0.03%           3727 218         660 NATOMA         \$233.69         0.01%         3760 122         975 HARRISON         \$524.77         0.01%           3727 219         626 NATOMA         \$148.93         0.00%         3760 123         0 V         \$175.05         0.00%           3727 220         628 NATOMA         \$148.93         0.00%         3760 125         409 V06TH         \$474.40         0.01%           3727 221         626 ANATOMA         \$164.54         0.00%         3760 126         0 V         \$76.03         0.00%           3727 222			1					
3727 213         637 NATOMA         \$362.09         0.01%         3760 112         60 VOAK GROVE         \$657.81         0.02%           3727 215         660 NATOMA         \$183.06         0.00%         3760 114         0 V         \$516.60         0.01%           3727 216         660 NATOMA         \$159.51         0.00%         3760 119         65 OAK GROVE         \$2,678.27         0.07%           3727 217         660 NATOMA         \$227.84         0.01%         3760 121         991 HARRISON         \$1,073.17         0.03%           3727 218         660 NATOMA         \$233.69         0.01%         3760 122         975 HARRISON         \$524.77         0.01%           3727 219         626 NATOMA         \$148.93         0.00%         3760 123         0 V         \$175.05         0.00%           3727 220         628 NATOMA         \$148.93         0.00%         3760 125         409 V06TH         \$474.40         0.01%           3727 221         626 ANATOMA         \$164.54         0.00%         3760 126         0 V         \$76.03         0.00%           3727 222         628 ANATOMA         \$164.54         0.00%         3760 127         953 HARRISON         \$1,678.87         0.04%           3727 223								
3727 215         660 NATOMA         \$183.06         0.00%         3760 114         0 V         \$516.60         0.01%           3727 216         660 NATOMA         \$159.51         0.00%         3760 119         65 OAK GROVE         \$2,678.27         0.07%           3727 217         660 NATOMA         \$227.84         0.01%         3760 121         991 HARRISON         \$1,073.17         0.03%           3727 218         660 NATOMA         \$233.69         0.01%         3760 122         975 HARRISON         \$524.77         0.01%           3727 219         626 NATOMA         \$148.93         0.00%         3760 123         0 V         \$175.05         0.00%           3727 220         628 NATOMA         \$148.93         0.00%         3760 125         409 V06TH         \$474.40         0.01%           3727 221         626 ANATOMA         \$164.54         0.00%         3760 126         0 V         \$76.03         0.00%           3727 222         628 ANATOMA         \$164.54         0.00%         3760 127         953 HARRISON         \$1,678.87         0.04%           3727 223         626 CNATOMA         \$195.13         0.01%         3760 128         451 06TH         \$2,664.19         0.07%           3727 226								
3727 216         660 NATOMA         \$159.51         0.00%         3760 119         65 OAK GROVE         \$2,678.27         0.07%           3727 217         660 NATOMA         \$227.84         0.01%         3760 121         991 HARRISON         \$1,073.17         0.03%           3727 218         660 NATOMA         \$233.69         0.01%         3760 122         975 HARRISON         \$524.77         0.01%           3727 219         626 NATOMA         \$148.93         0.00%         3760 123         0 V         \$175.05         0.00%           3727 220         628 NATOMA         \$148.93         0.00%         3760 125         409 V06TH         \$474.40         0.01%           3727 221         626 ANATOMA         \$164.54         0.00%         3760 126         0 V         \$76.03         0.00%           3727 222         628 ANATOMA         \$164.54         0.00%         3760 127         953 HARRISON         \$1,678.87         0.04%           3727 223         626 CNATOMA         \$195.13         0.01%         3760 128         451 06TH         \$2,664.19         0.07%           3727 226         643 NATOMA         \$286.21         0.01%         3760 129         925 HARRISON         \$1,124.65         0.03%           3727 227 <td></td> <td></td> <td></td> <td></td> <td></td> <td></td> <td></td> <td></td>								
3727 217         660 NATOMA         \$227.84         0.01%         3760 121         991 HARRISON         \$1,073.17         0.03%           3727 218         660 NATOMA         \$233.69         0.01%         3760 122         975 HARRISON         \$524.77         0.01%           3727 219         626 NATOMA         \$148.93         0.00%         3760 123         0 V         \$175.05         0.00%           3727 220         628 NATOMA         \$148.93         0.00%         3760 125         409 V06TH         \$474.40         0.01%           3727 221         626 ANATOMA         \$164.54         0.00%         3760 126         0 V         \$76.03         0.00%           3727 222         628 ANATOMA         \$164.54         0.00%         3760 127         953 HARRISON         \$1,678.87         0.04%           3727 223         626 CNATOMA         \$195.13         0.01%         3760 128         451 06TH         \$2,664.19         0.07%           3727 226         643 NATOMA         \$286.21         0.01%         3760 129         925 HARRISON         \$1,124.65         0.03%           3727 227         643 ANATOMA         \$293.63         0.01%         3760 131         70 OAK GROVE         \$3,604.04         0.09%								
3727 218         660 NATOMA         \$233.69         0.01%         3760 122         975 HARRISON         \$524.77         0.01%           3727 219         626 NATOMA         \$148.93         0.00%         3760 123         0 V         \$175.05         0.00%           3727 220         628 NATOMA         \$148.93         0.00%         3760 125         409 V06TH         \$474.40         0.01%           3727 221         626 ANATOMA         \$164.54         0.00%         3760 126         0 V         \$76.03         0.00%           3727 222         628 ANATOMA         \$164.54         0.00%         3760 127         953 HARRISON         \$1,678.87         0.04%           3727 223         626 CNATOMA         \$195.13         0.01%         3760 128         451 06TH         \$2,664.19         0.07%           3727 226         643 NATOMA         \$286.21         0.01%         3760 129         925 HARRISON         \$1,124.65         0.03%           3727 227         643 ANATOMA         \$293.63         0.01%         3760 131         70 OAK GROVE         \$3,604.04         0.09%								
3727 219         626 NATOMA         \$148.93         0.00%         3760 123         0 V         \$175.05         0.00%           3727 220         628 NATOMA         \$148.93         0.00%         3760 125         409 V06TH         \$474.40         0.01%           3727 221         626 ANATOMA         \$164.54         0.00%         3760 126         0 V         \$76.03         0.00%           3727 222         628 ANATOMA         \$164.54         0.00%         3760 127         953 HARRISON         \$1,678.87         0.04%           3727 223         626 CNATOMA         \$195.13         0.01%         3760 128         451 06TH         \$2,664.19         0.07%           3727 226         643 NATOMA         \$286.21         0.01%         3760 129         925 HARRISON         \$1,124.65         0.03%           3727 227         643 ANATOMA         \$293.63         0.01%         3760 131         70 OAK GROVE         \$3,604.04         0.09%								
3727 220         628 NATOMA         \$148.93         0.00%         3760 125         409 V06TH         \$474.40         0.01%           3727 221         626 ANATOMA         \$164.54         0.00%         3760 126         0 V         \$76.03         0.00%           3727 222         628 ANATOMA         \$164.54         0.00%         3760 127         953 HARRISON         \$1,678.87         0.04%           3727 223         626 CNATOMA         \$195.13         0.01%         3760 128         451 06TH         \$2,664.19         0.07%           3727 226         643 NATOMA         \$286.21         0.01%         3760 129         925 HARRISON         \$1,124.65         0.03%           3727 227         643 ANATOMA         \$293.63         0.01%         3760 131         70 OAK GROVE         \$3,604.04         0.09%			1					
3727 221         626 ANATOMA         \$164.54         0.00%         3760 126         0 V         \$76.03         0.00%           3727 222         628 ANATOMA         \$164.54         0.00%         3760 127         953 HARRISON         \$1,678.87         0.04%           3727 223         626 CNATOMA         \$195.13         0.01%         3760 128         451 06TH         \$2,664.19         0.07%           3727 226         643 NATOMA         \$286.21         0.01%         3760 129         925 HARRISON         \$1,124.65         0.03%           3727 227         643 ANATOMA         \$293.63         0.01%         3760 131         70 OAK GROVE         \$3,604.04         0.09%			· ·					
3727 222         628 ANATOMA         \$164.54         0.00%         3760 127         953 HARRISON         \$1,678.87         0.04%           3727 223         626 CNATOMA         \$195.13         0.01%         3760 128         451 06TH         \$2,664.19         0.07%           3727 226         643 NATOMA         \$286.21         0.01%         3760 129         925 HARRISON         \$1,124.65         0.03%           3727 227         643 ANATOMA         \$293.63         0.01%         3760 131         70 OAK GROVE         \$3,604.04         0.09%							·	
3727 223         626 CNATOMA         \$195.13         0.01%         3760 128         451 06TH         \$2,664.19         0.07%           3727 226         643 NATOMA         \$286.21         0.01%         3760 129         925 HARRISON         \$1,124.65         0.03%           3727 227         643 ANATOMA         \$293.63         0.01%         3760 131         70 OAK GROVE         \$3,604.04         0.09%								
3727 226         643 NATOMA         \$286.21         0.01%         3760 129         925 HARRISON         \$1,124.65         0.03%           3727 227         643 ANATOMA         \$293.63         0.01%         3760 131         70 OAK GROVE         \$3,604.04         0.09%								
3727 227 643 ANATOMA \$293.63 0.01% 3760 131 70 OAK GROVE \$3,604.04 0.09%			1					
	3727 228	624-624 NATOMA STA	\$177.74	0.00%	3760 134	937 HARRISON	\$1,924.98	0.05%

3727 229	624-624 NATOMA STb	\$178.00	0.00%	3760 135	933 HARRISON	\$2,114.44	0.06%
3727 230	624-624 NATOMA STC	\$178.00	0.00%	3760 136	712 BRYANT	\$537.73	0.01%
3727 231	624-624 NATOMA STd	\$178.00	0.00%	3760 137	712 BRYANT	\$477.34	0.01%
3727 232	624-624 NATOMA Ste	\$178.00	0.00%	3760 137	712 BRYANT	\$537.73	0.01%
3727 232	120 08TH	\$4,247.32	0.11%	3760 130	712 BRYANT	\$518.34	0.01%
3728 005	150 08TH	\$883.25	0.02%	3760 140	712 BRYANT	\$518.34	0.01%
3728 003	156 08TH	\$2,052.02	0.05%	3760 140	712 BRYANT	\$518.34	0.01%
3728 000	705 NATOMA	\$7,148.58	0.03%	3779 001	500 06TH	\$807.77	0.01%
3728 007	190 08TH	\$1,539.90	0.13%	3779 001	504 V06TH		0.02%
3728 008		\$2,026.22	0.04%	3779 002	564 06TH	\$1,163.96	0.03%
	1208 HOWARD					\$4,143.23	
3728 011	1220 HOWARD	\$1,571.14	0.04%	3779 010 3779	582 06TH	\$3,062.08	0.08%
3728 013	1230 HOWARD	\$843.36	0.02%	016A	740 VBRANNAN	\$32.12	0.00%
3728 016	1242 HOWARD	\$1,088.18	0.03%	3779 018	732 BRANNAN	\$3,968.78	0.10%
3728 017	1246 HOWARD	\$778.49	0.02%	3779 020	766 BRANNAN	\$1,801.11	0.05%
3728 018	1252 HOWARD	\$1,896.52	0.05%	3779 021	778 BRANNAN	\$766.92	0.02%
3728 019	1298 HOWARD	\$959.22	0.03%	3779 024	790 BRANNAN	\$623.98	0.02%
3728 024	P000	\$355.99	0.01%	3779 025	796 BRANNAN	\$1,258.70	0.03%
3728 025	P000	\$355.99	0.01%	3779 026	575 07TH	\$1,921.31	0.05%
3728 025	757 NATOMA	\$762.19	0.01%	3779 028	575 7TH	\$570.19	0.01%
3728 020	727 NATOMA	\$731.35	0.02%	3779 029	60 GILBERT	\$1,710.58	0.01%
3728 032	712 NATOMA	\$933.87	0.02%	3779 030	567 07TH	\$1,129.82	0.04%
3728 034		\$1,088.49	0.02%		523 07TH	\$630.36	0.03%
3728 036	718 NATOMA 722 NATOMA	\$600.41	0.03%	3779 033 3779 034			0.02%
		\$600.41			521 07TH	\$1,411.03	
3728 037	726 NATOMA		0.02%	3779 039	885 BRYANT	\$1,981.64	0.05%
3728 038	732 NATOMA	\$762.45	0.02%	3779 040	887 BRYANT	\$659.56	0.02%
3728 039	736-738 NATOMA	\$892.22	0.02%	3779 041	525 07TH	\$533.51	0.01%
3728 041	746 NATOMA	\$1,180.54	0.03%	3779 054	75 VGILBERT	\$379.94	0.01%
3728 042	754 NATOMA	\$649.22	0.02%	3779 057	69 VGILBERT	\$380.13	0.01%
3728 043	758 NATOMA	\$600.41	0.02%	3779 058	65 VGILBERT	\$380.13	0.01%
3728 044	764 NATOMA	\$912.78	0.02%	3779 061	47 GILBERT	\$640.12	0.02%
3728 045	770 NATOMA	\$803.85	0.02%	3779 062	45 GILBERT	\$640.12	0.02%
3728 046	774 NATOMA	\$497.46	0.01%	3779 063	43 GILBERT	\$900.29	0.02%
3728 047	778 NATOMA	\$619.93	0.02%	3779 064	35 GILBERT	\$2,496.74	0.07%
3728 048	149 09TH	\$5,034.52	0.13%	3779 067	877 BRYANT	\$1,353.27	0.04%
3728 049	145 09TH	\$4,179.79	0.11%	3779 068	35 GILBERT	\$2,610.81	0.07%
3728 050	775 MINNA	\$1,487.37	0.04%	3779 072	855 BRYANT	\$1,807.12	0.05%
3728 051	773 MINNA	\$632.09	0.02%	3779 074	20 BOARDMAN	\$780.18	0.02%
3728 052	765 MINNA	\$763.89	0.02%	3779 075	26 BOARDMAN	\$1,372.95	0.04%
3728 053	761 MINNA	\$1,129.16	0.03%	3779 078	9 FARGO	\$412.21	0.01%
3728 054	757 MINNA	\$771.70	0.02%	3779 084	71 BOARDMAN	\$1,859.40	0.05%
3728 055	753 MINNA	\$750.10	0.02%	3779 087	55 BOARDMAN	\$1,339.24	0.04%
3728 056	A0747 MINNA	\$640.02	0.02%	3779 088	51 BOARDMAN	\$834.42	0.02%
3728 058	737 MINNA	\$579.26	0.02%	3779 089	45 BOARDMAN	\$884.53	0.02%
3728 059	733 MINNA	\$579.65	0.02%	3779 092	31 BOARDMAN	\$1,037.15	0.03%
3728 060	729 MINNA	\$556.18	0.01%	3779 093	27 BOARDMAN	\$805.95	0.02%
3728 061	723 MINNA	\$695.62	0.02%	3779 094	23 BOARDMAN	\$1,137.02	0.03%
3728 086	1266 HOWARD	\$3,002.06	0.08%	3779 095	17 BOARDMAN	\$1,218.49	0.03%
3728 087	165 09TH	\$3,786.84	0.10%	3779 096	15 BOARDMAN	\$1,144.01	0.03%
3728 091	747 NATOMA	\$156.79	0.00%	3779 101	312 HARRIET	\$900.74	0.02%
2720 002	747 NATONA	¢100.00	0.000/	3779	210 HADDIET	6730.05	0.030/
3728 092	747 NATOMA	\$166.68	0.00%	101A	318 HARRIET	\$738.05	0.02%
3728 093	747 NATOMA	\$159.65	0.00%	3779 102	324 HARRIET	\$705.51	0.02%
3728 094	747 NATOMA	\$183.99	0.00%	3779 104	334 HARRIET	\$486.67	0.01%
3728 095	747 NATOMA	\$156.79	0.00%	3779 106	340 HARRIET	\$900.74	0.02%
3728 096	747 NATOMA	\$166.68	0.00%	3779 107	344 HARRIET	\$949.74	0.02%
3728 097	747 NATOMA	\$159.65	0.00%	3779 108	350 HARRIET	\$755.43	0.02%

3728 098	747 NATOMA	\$157.05	0.00%	3779 109	356 VHARRIET	\$380.13	0.01%
3728 099	7410 NATOMA	\$244.67	0.01%	3779 112	356 HARRIET	\$954.50	0.03%
3728 100	7410 NATOMA	\$208.87	0.01%	3779 120	351 HARRIET	\$3,894.27	0.10%
3728 101	7410 NATOMA	\$208.87	0.01%	3779 127	819 VBRYANT	\$342.12	0.01%
3728 102	741 NATOMA	\$185.45	0.00%	3779 128	V0811 BRYANT	\$1,069.11	0.03%
3728 105	786 MINNA	\$195.32	0.01%	3779 130	586 06TH	\$1,536.07	0.04%
3728 106	786 MINNA	\$238.14	0.01%	3779 131	P000	\$355.99	0.01%
3728 100	786 MINNA	\$238.14	0.01%	3779 131	722 BRANNAN		0.01%
3728 107		\$248.04	0.01%	3779 133		\$6,701.60 \$3,035.03	0.18%
3728 108	786 MINNA 786 MINNA		0.01%		833 BRYANT 859 BRYANT		
	786 MINNA	\$240.49 \$177.49		3779 134		\$758.93	0.02%
3728 110	786 MINNA		0.00%	3779 136	40 BOARDMAN	\$1,324.40	0.03%
3728 111		\$240.88	0.01%	3779 139	869 BRYANT	\$3,013.36	0.08%
3728 112	786 MINNA	\$252.33	0.01%	3779 140	19 FARGO	\$1,759.60	0.05%
3728 113	786 MINNA	\$240.49	0.01%	3779 142	46 GILBERT	\$600.41	0.02%
3728 114	786 MINNA	\$240.49	0.01%	3779 143	569 7TH	\$1,475.06	0.04%
3728 115	786 MINNA	\$247.91	0.01%	3779 146	52 GILBERT	\$1,296.87	0.03%
3728 116	786 MINNA	\$240.88	0.01%	3779 147	49 GILBERT	\$258.94	0.01%
3728 117	701 MINNA	\$236.78	0.01%	3779 148	51 GILBERT	\$240.33	0.01%
3728 118	701 MINNA	\$209.18	0.01%	3779 149	53 GILBERT	\$220.03	0.01%
3728 119	701 MINNA	\$236.26	0.01%	3779 151	39 BOARDMAN	\$246.10	0.01%
3728 120	701 MINNA	\$236.26	0.01%	3779 152	39 BOARDMAN	\$240.37	0.01%
3728 121	701 MINNA	\$194.74	0.01%	3779 153	39 BOARDMAN	\$229.05	0.01%
3728 122	701 MINNA	\$236.26	0.01%	3779 154	39 BOARDMAN	\$228.92	0.01%
3728 123	701 MINNA	\$194.74	0.01%	3779 155	39 BOARDMAN	\$207.58	0.01%
3728 124	701 MINNA	\$238.21	0.01%	3779 156	39 BOARDMAN	\$244.67	0.01%
3728 125	701 MINNA	\$238.60	0.01%	3779 157	39 BOARDMAN	\$242.98	0.01%
3728 126	701 MINNA	\$209.18	0.01%	3779 158	39 BOARDMAN	\$201.98	0.01%
3728 127	701 MINNA	\$233.91	0.01%	3779 159	39 BOARDMAN	\$203.15	0.01%
3728 128	701 MINNA	\$315.52	0.01%	3779 160	39 BOARDMAN	\$194.04	0.01%
3728 129	701 MINNA	\$222.46	0.01%	3779 161	39 BOARDMAN	\$211.87	0.01%
3728 130	701 MINNA	\$315.00	0.01%	3779 162	39 BOARDMAN	\$212.13	0.01%
3728 131	701 MINNA	\$315.00	0.01%	3779 163	39 BOARDMAN	\$220.72	0.01%
3728 132	701 MINNA	\$195.52	0.01%	3779 164	39 BOARDMAN	\$220.72	0.01%
3728 133	701 MINNA	\$315.00	0.01%	3779 165	0 BOARDMAN	\$1,071.96	0.03%
3728 134	701 MINNA	\$195.52	0.01%	3779 166	0 BRANNAN	\$8,932.81	0.23%
		_			331 SITUS TO BE		
3728 135	701 MINNA	\$315.00	0.01%	3779 167	ASSIGNED	\$5,114.63	0.13%
2720 126	701 MININA	¢21E 00	0.019/	2770 160	887 SITUS TO BE	\$2,060,12	0.000/
3728 136	701 MINNA	\$315.00	0.01%	3779 168	ASSIGNED	\$2,960.12	0.08%
3728 137	701 MINNA	\$222.46	0.01%	3779 169	328 HARRIET	\$361.54	0.01%
3728 138	701 MINNA	\$307.97	0.01%	3779 170	330 HARRIET	\$288.79	0.01%
3728 139	1234 HOWARD	\$257.33	0.01%	3779 171	55 GILBERT	\$270.50	0.01%
3728 140	1234 HOWARD	\$251.60	0.01%	3779 172	57 GILBERT	\$296.14	0.01%
3728 141	1234 HOWARD	\$204.10	0.01%	3779 173	59 GILBERT	\$313.06	0.01%
3728 142	1234 HOWARD	\$204.36	0.01%	3779 174	61 GILBERT	\$217.39	0.01%
3728 143	1234 HOWARD	\$143.97	0.00%	3779 175	336 HARRIET	\$340.02	0.01%
3728 144	1234 HOWARD	\$143.97	0.00%	3779 176	336 HARRIET	\$402.75	0.01%
3728 145	1234 HOWARD	\$257.33	0.01%	3779 177	336 HARRIET	\$337.54	0.01%
3728 146	1234 HOWARD	\$256.03	0.01%	3779 178	0	\$290.26	0.01%
3728 147	1234 HOWARD	\$204.10	0.01%	3779 179	317 HARRIET	\$273.60	0.01%
3728 148	1234 HOWARD	\$204.36	0.01%	3779 180	317 HARRIET	\$273.60	0.01%
3728 149	1234 HOWARD	\$257.33	0.01%	3779 181	317 HARRIET	\$290.26	0.01%
3728 150	1234 HOWARD	\$256.03	0.01%	3779 182	317 HARRIET	\$234.43	0.01%
3728 151	1234 HOWARD	\$204.10	0.01%	3779 183	520 6TH	\$234.43	0.01%
3728 152	1234 HOWARD	\$204.36	0.01%	3779 184	317 HARRIET	\$234.17	0.01%
3728 153	1234 HOWARD	\$260.45	0.01%	3779 185	317 HARRIET	\$234.17	0.01%
3728 154	1234 HOWARD	\$259.15	0.01%	3779 186	317 HARRIET	\$227.01	0.01%

3728 155	1234 HOWARD	\$204.10	0.01%	3779 187	317 HARRIET	\$220.89	0.01%
3728 155	1234 HOWARD	\$204.10	0.01%	3779 187	317 HARRIET		0.01%
3728 130	121 09TH	\$162.22	0.01%	3779 189	317 HARRIET	\$220.89 \$249.13	0.01%
3728 171	121 09TH	\$102.22	0.00%	3779 189	0	\$298.98	0.01%
3728 172	121 09TH	\$133.31	0.00%	3779 191	0	\$299.50	0.01%
3728 173	121 09TH	\$134.89	0.00%	3779 191	0	\$299.50	0.01%
3728 174	121 09TH	\$121.22	0.00%	3779 193	317 HARRIET		0.01%
		\$117.00	0.00%		0	\$298.98 \$335.17	0.01%
3728 176 3728 177	121 09TH 121 09TH	\$110.75	0.00%	3779 194 3779 195	0	\$335.17	0.01%
3728 177	121 09TH	\$140.75	0.00%	3779 193	0	\$335.30	0.01%
3728 178	121 09TH	\$130.43	0.00%	3779 190	0	\$290.65	0.01%
3728 179	121 09TH	\$121.09	0.00%	3779 197	0	\$293.65	0.01%
3728 180	121 09TH	\$117.00	0.00%	3779 198	0	\$294.30	0.01%
3728 181	121 09TH	\$133.34	0.00%	3779 200	0	\$294.30	0.01%
					0		
3728 183	121 09TH	\$136.84	0.00%	3779 201		\$295.08	0.01%
3728 184	121 09TH	\$121.35	0.00%	3779 202	590 06TH	\$345.64	0.01%
3728 185	121 09TH	\$117.19	0.00%	3779 203	590 06TH	\$310.76	0.01%
3728 186	121 09TH	\$135.54	0.00%	3779 204	590 06TH	\$304.26	0.01%
3728 187	121 09TH	\$140.49	0.00%	3779 205	590 06TH 590 06TH	\$307.77	0.01%
3728 188	121 09TH	\$139.97	0.00%	3779 206		\$307.25	0.01%
3728 189 3728 190	121 09TH	\$121.22	0.00%	3779 207	590 6TH	\$307.38	0.01%
	121 09TH	\$117.19	0.00%	3779 208	590 6TH	\$328.85	0.01%
3728 191	121 09TH	\$135.41	0.00%	3779 209	590 6TH	\$401.61	0.01%
3728 192	740 NATOMA	\$361.83	0.01%	3779 210	590 06TH	\$250.50	0.01%
3728 193	742 NATOMA	\$329.42	0.01%	3779 211	590 06TH	\$261.83	0.01%
3728 194	743 Minna	\$285.12	0.01%	3779 212	590 6TH	\$259.87	0.01%
3728 195	743 Minna	\$285.12	0.01%	3779 213	590 6TH	\$364.26	0.01%
3728 196	743 Minna	\$285.12	0.01%	3779 214	590 06TH	\$279.01	0.01%
3729 001	1201 HOWARD	\$1,989.80	0.05%	3779 215	590 6TH	\$275.10	0.01%
3729 002	1209 HOWARD	\$3,485.27	0.09%	3779 216	590 6TH	\$277.05	0.01%
3729 003	222 08TH	\$1,107.97	0.03%	3779 217	590 6TH	\$273.54	0.01%
3729 004	230 08TH	\$4,395.63	0.12%	3779 218	590 6TH	\$278.62	0.01%
3729 005	260 08TH	\$2,792.10	0.07%	3779 219	590 06TH	\$271.72	0.01%
3729 006	1200 FOLSOM	\$5,573.36	0.15%	3779 220	590 6TH	\$286.81	0.01%
3729 008	1216 FOLSOM	\$980.23	0.03%	3779 221	590 6TH	\$352.15	0.01%
3729 010	1226 FOLSOM	\$719.92	0.02%	3779 222	590 6TH	\$269.63	0.01%
3729 011	1228 FOLSOM	\$1,963.49	0.05%	3779 223	590 6TH	\$278.88	0.01%
3729 013	1234 FOLSOM	\$1,208.00	0.03%	3779 224	590 6TH	\$285.90	0.01%
3729 014	1246 FOLSOM	\$1,859.37	0.05%	3779 225	590 6TH	\$280.44	0.01%
3729 015	1250 FOLSOM	\$1,176.03	0.03%	3779 231	98 SITUS TO BE ASSIGNED	\$1,563.28	0.04%
3729 016	1256 FOLSOM	\$845.44	0.02%	3780 001	502 07TH	\$1,263.57	0.03%
3729 017	1264 FOLSOM	\$1,440.79	0.04%	3780 002	510 07TH	\$1,658.32	0.04%
3729 018	1268 FOLSOM	\$1,571.14	0.04%	3780 004 3780	560 07TH	\$4,711.40	0.12%
3729 020	1278 FOLSOM	\$1,613.96	0.04%	004C	550 07TH	\$2,691.33	0.07%
3.23 020		Ţ-,010.00	0.01/0	3780	223 0	ψ <u></u> 2,031.33	3.0770
3729 022	1286 FOLSOM	\$719.92	0.02%	004D	808 BRANNAN	\$8,871.16	0.23%
	_			3780			
3729 023	279 09TH	\$2,189.11	0.06%	004E	828 BRANNAN	\$4,112.57	0.11%
2720.024	274 00711	64.254.65	0.440/	3780	572 O7TH	62.000.00	0.0001
3729 024	271 09TH	\$4,351.62	0.11%	004F	572 07TH	\$3,082.36	0.08%
3729 027	775 CLEMENTINA	\$636.20	0.02%	3780 006	866 BRANNAN	\$20,642.16	0.54%
3729 028	771 CLEMENTINA	\$600.41	0.02%	3780 007	870 BRANNAN	\$3,432.74	0.09%
3729 029	767 CLEMENTINA	\$601.06	0.02%	3780 007A	545 08TH	\$26,017.06	0.68%
3.23 323		Ç001.00	0.02/0	3780	2.000	Ç_0,017.00	3.50/0
3729 030	765 CLEMENTINA	\$652.47	0.02%	007C	41 DECATUR	\$1,118.80	0.03%
3729 031	759 CLEMENTINA	\$708.44	0.02%	3780 008	541 08TH	\$3,316.37	0.09%
3729 031	759 CLEMENTINA	\$708.44	0.02%	3780 008	541 08TH	\$3,316.37	0.09%

3729 032	747 CLEMENTINA	\$599.77	0.02%	3780 023	12 DECATUR	\$619.21	0.02%
3729 034	743 CLEMENTINA	\$843.55	0.02%	3780 030	9 DECATUR	\$761.55	0.02%
3729 035	737 CLEMENTINA	\$770.52	0.02%	3780 032	5 DECATUR	\$348.79	0.01%
3729 036	735 CLEMENTINA	\$598.99	0.02%	3780 033	17 DECATUR	\$977.14	0.03%
3729 037	725 CLEMENTINA	\$844.07	0.02%	3780 034	979 BRYANT	\$1,008.69	0.03%
3729 038	723 CLEMENTINA	\$900.55	0.02%	3780 044	955 BRYANT	\$14,018.10	0.37%
				3780			
3729 039	721 CLEMENTINA	\$844.45	0.02%	056A	360 LANGTON	\$5,171.77	0.14%
3729 041	713 CLEMENTINA	\$886.10	0.02%	3780 064	917 BRYANT	\$892.45	0.02%
3729 042	716 CLEMENTINA	\$679.15	0.02%	3780 065	915 BRYANT	\$902.00	0.02%
3729 043	720 CLEMENTINA	\$909.52	0.02%	3780 069	548 07TH	\$3,613.21	0.09%
3729 044	728 CLEMENTINA	\$601.06	0.02%	3780 072	850 BRANNAN	\$24,273.72	0.64%
3729 045	730 CLEMENTINA	\$665.49	0.02%	3780 073	44 KATE	\$598.01	0.02%
3729 046	736 CLEMENTINA	\$1,088.49	0.03%	3780 074	44 KATE	\$627.03	0.02%
3729 047	740 CLEMENTINA	\$600.41	0.02%	3780 075	44 KATE	\$599.18	0.02%
3729 048	744 CLEMENTINA	\$968.35	0.03%	3780 077	925 BRYANT	\$5,633.58	0.15%
3729 049	748 CLEMENTINA	\$1,087.46	0.03%	3780 078	840 BRANNAN	\$10,869.45	0.29%
3729 050	754 CLEMENTINA	\$642.33	0.02%	3780 079	945 BRYANT	\$14,877.93	0.39%
3729 051	758 CLEMENTINA	\$1,088.49	0.03%	3780 083	0 LANGTON	\$1,002.36	0.03%
3729 052	762 CLEMENTINA	\$599.77	0.02%	3780 084	0 LANGTON	\$600.98	0.02%
3729 053	766 CLEMENTINA	\$720.42	0.02%	3780 085	0 LANGTON	\$475.16	0.01%
3729							
053A	770 CLEMENTINA	\$728.23	0.02%	3780 088	3010 LANGTON	\$192.10	0.01%
3729 054	776 CLEMENTINA	\$843.55	0.02%	3780 089	3010 LANGTON	\$231.01	0.01%
3729 055	782 CLEMENTINA	\$555.51	0.01%	3780 090	301 LANGTON	\$231.01	0.01%
3729 056	255 09TH	\$2,174.65	0.06%	3780 091	301 LANGTON	\$231.01	0.01%
3729 057	249 09TH	\$1,087.33	0.03%	3780 092	3010 LANGTON	\$231.01	0.01%
3729 058	235 9TH	\$1,801.49	0.05%	3780 093	3010 LANGTON	\$231.01	0.01%
3729 059	231 09TH	\$1,078.64	0.03%	3780 094	321 LANGTON	\$260.41	0.01%
3729 060	235 9TH	\$364.92	0.01%	3780 095	321 LANGTON	\$210.95	0.01%
3729 062	769 TEHAMA	\$741.89	0.02%	3780 096	321 LANGTON	\$210.95	0.01%
3729 063	763 TEHAMA	\$737.31	0.02%	3780 097	321 LANGTON	\$249.08	0.01%
3729 066	735 TEHAMA	\$622.46	0.02%	3780 098	321 LANGTON	\$297.50	0.01%
3729 069	721 TEHAMA	\$537.97	0.01%	3780 099	321 LANGTON	\$210.95	0.01%
3729 072	718 TEHAMA	\$636.51	0.02%	3780 100	321 LANGTON	\$189.34	0.00%
3729 073	720 TEHAMA	\$660.98	0.02%	3780 101	321 LANGTON	\$297.50	0.01%
3729 074	1269 HOWARD	\$2,111.80	0.06%	3780 102	321 LANGTON	\$211.86	0.01%
3729 075	774 TEHAMA	\$882.73	0.02%	3780 103	321 LANGTON	\$210.95	0.01%
3729 078	227 09TH	\$1,421.17	0.04%	3780 104	321 LANGTON	\$210.95	0.01%
3729 079	223 9TH	\$998.82	0.03%	3780 105	321 LANGTON	\$211.86	0.01%
3729 080	219 09TH	\$861.51	0.02%	3780 106	321 LANGTON	\$260.41	0.01%
3729 081	209 09TH	\$3,103.03	0.08%	3780 107	321 LANGTON	\$191.43	0.01%
3729 082	201 09TH	\$1,987.30	0.05%	3780 108	321 LANGTON	\$191.43	0.01%
3729 083	1283 HOWARD	\$986.98	0.03%	3780 109	321 LANGTON	\$207.18	0.01%
3729 086	1241 HOWARD	\$9,013.10	0.24%	3781 001A	1045 BRYANT	\$7,487.73	0.20%
3729 087	1239 HOWARD	\$933.22	0.02%	3781 003	555 09TH	\$54,934.61	1.44%
3729 089	741 TEHAMA	\$1,376.23	0.04%	3781 003	1011 BRYANT	\$16,942.41	0.44%
3729 091	1220 FOLSOM	\$572.72	0.04%	3782 001	678 08TH	\$2,434.44	0.06%
3,23 031	1120 1 0100 IVI	Ψ312.12	0.02/0	3782 001	3.0 00111	72,734.44	3.00/0
3729 092	1220 FOLSOM	\$568.29	0.01%	001A	680 08TH	\$13,993.71	0.37%
3729 093	1220 FOLSOM	\$560.74	0.01%	3782 003	999 BRANNAN	\$26,860.79	0.71%
3729 094	1220 FOLSOM	\$547.21	0.01%	3782 006	680 08TH	\$6,803.12	0.18%
3729 095	719 CLEMENTINA	\$672.13	0.02%	3782 009	901 BRANNAN	\$2,419.98	0.06%
3729 096	719 CLEMENTINA	\$620.98	0.02%	3782 012	670 08TH	\$265.37	0.01%
3729 097	1235 AHOWARD	\$382.00	0.01%	3782 013	670 08TH	\$265.37	0.01%
3729 098	1235 BHOWARD	\$376.28	0.01%	3782 014	670 08TH	\$390.05	0.01%

3729 099	1235 CHOWARD	\$379.01	0.01%	3782 015	670 08TH	\$335.39	0.01%
3729 100	1235 DHOWARD	\$374.84	0.01%	3782 016	670 08TH	\$333.96	0.01%
3729 101	714 TEHAMA	\$501.35	0.01%	3782 017	670 08TH	\$334.35	0.01%
3729 102	716 TEHAMA	\$506.30	0.01%	3782 018	670 08TH	\$333.70	0.01%
3729 103	1233	\$276.45	0.01%	3782 019	670 08TH	\$362.33	0.01%
3729 104	1233	\$242.22	0.01%	3782 020	670 08TH	\$350.49	0.01%
3729 105	1233	\$245.60	0.01%	3782 021	670 08TH	\$266.28	0.01%
3729 106	1233 SITUS TO BE ASSIGNED	\$247.03	0.01%	3782 022	670 08TH	\$266.28	0.01%
3729 107	1233	\$264.21	0.01%	3782 023	670 08TH	\$266.28	0.01%
3729 108	1233 HOWARD	\$271.76	0.01%	3782 024	670 08TH	\$233.48	0.01%
3729 109	773 TEHAMA	\$296.62	0.01%	3783 001	801 BRANNAN	\$92,969.82	2.44%
3729 110	1233 SITUS TO BE ASSIGNED	\$279.18	0.01%	3783 007	650 7TH	\$16,926.27	0.44%
3729 111	1233 SITUS TO BE ASSIGNED	\$317.84	0.01%	3783 008	600 TOWNSEND	\$36,329.13	0.95%
3729 112	1233 SITUS TO BE ASSIGNED	\$271.89	0.01%	3783 009	699 08TH	\$122,098.00	3.21%
3729 113	1233 HOWARD	\$241.57	0.01%	3784 007	520 TOWNSEND	\$11,462.37	0.30%
3729 114	1233 SITUS TO BE ASSIGNED	\$244.69	0.01%	3784 008	550 TOWNSEND	\$14,373.45	0.38%
3729 115	1233 SITUS TO BE ASSIGNED	\$245.99	0.01%	3784 010	643 07TH	\$1,832.17	0.05%
3729 116	1233 SITUS TO BE ASSIGNED	\$265.38	0.01%	3784 013	617 07TH	\$1,801.49	0.05%
3729 117	1233 SITUS TO BE ASSIGNED	\$259.92	0.01%	3784 014	615 07TH	\$3,202.18	0.08%
3729 118	1233 HOWARD	\$252.89	0.01%	3784 015	603 07TH	\$776.41	0.02%
3729 119	1233 SITUS TO BE ASSIGNED	\$278.40	0.01%	3784 017	787 BRANNAN	\$2,691.70	0.07%
3729 120	1233	\$317.71	0.01%	3784 018	785 BRANNAN	\$5,023.41	0.13%
3729 121	725 TEHAMA	\$327.42	0.01%	3784 022	118 GILBERT	\$379.94	0.01%
3729 122	725 TEHAMA	\$336.01	0.01%	3784 023	124 GILBERT	\$640.44	0.02%
				3784			
3729 123	725 TEHAMA	\$363.47	0.01%	023A	134 GILBERT	\$705.32	0.02%
3729 124	725 TEHAMA	\$363.21	0.01%	3784 024	156 GILBERT	\$567.20	0.01%
3729 125	761 TEHAMA	\$271.05	0.01%	3784 025	160 GILBERT	\$655.64	0.02%
3729 126	761 TEHAMA	\$265.71	0.01%	3784 032	769 BRANNAN	\$5,820.28	0.15%
3729 127	761 TEHAMA	\$269.62	0.01%	3784 035	763 BRANNAN	\$2,817.45	0.07%
3729 128	761 TEHAMA	\$270.92	0.01%	3784 050	715 BRANNAN	\$1,088.49	0.03%
3729 129	761 TEHAMA	\$182.55	0.00%	3784 052	410 HARRIET	\$1,200.06	0.03%
3729 130	761 TEHAMA	\$202.07	0.01%	3784 054	424 HARRIET	\$2,400.88	0.06%
3729 131	761 TEHAMA	\$197.77	0.01%	3784 071	713 VBRANNAN	\$933.79	0.02%
3729 132	761 TEHAMA	\$231.87	0.01%	3784 076	0 V	\$1,035.66	0.03%
3729 133	761 TEHAMA	\$233.57	0.01%	3784 077	435 HARRIET	\$1,691.56	0.04%
3729 134	761 TEHAMA	\$236.69	0.01%	3784 080	V000 TOWNSEND	\$4,226.43	0.11%
3729 135	761 TEHAMA	\$232.00	0.01%	3784 082	445 HARRIET	\$1,282.32	0.03%
3729 136	761 TEHAMA	\$182.55	0.00%	3784 085	570 TOWNSEND	\$7,034.86	0.18%
3729 137	761 TEHAMA	\$202.07	0.01%	3784 086	590 TOWNSEND	\$4,420.38	0.12%
3729 138	761 TEHAMA	\$197.77	0.01%	3784 087	683 V07TH	\$1,630.56	0.04%
3729 139	773 TEHAMA	\$229.15	0.01%	3784 088	685 07TH	\$13,005.98	0.34%
3729 140	773 TEHAMA	\$318.18	0.01%	3784 089	721 BRANNAN	\$8,444.48	0.22%
3729 141	773 TEHAMA	\$301.52	0.01%	3784 097	5000 LUCERNE	\$243.28	0.01%
3729 142	1277 HOWARD	\$148.71	0.00%	3784 098	5000 LUCERNE	\$269.18	0.01%
3729 143	1277 HOWARD	\$127.11	0.00%	3784 099	5000 LUCERNE	\$313.43	0.01%
3729 144	1277 HOWARD	\$229.28	0.01%	3784 100	50 LUCERNE	\$304.45	0.01%
3729 145	1277 HOWARD	\$219.39	0.01%	3784 101	50 LUCERNE	\$250.83	0.01%
3729 146	1277 HOWARD	\$216.52	0.01%	3784 102	50 LUCERNE	\$293.65	0.01%
3729 147	776 TEHAMA	\$120.21	0.00%	3784 103	50 LUCERNE	\$241.20	0.01%
3729 148	776 TEHAMA	\$142.08	0.00%	3784 104	5000 LUCERNE	\$269.18	0.01%
3729 149	776 TEHAMA	\$206.89	0.01%	3784 105	5000 LUCERNE	\$248.75	0.01%
3729 150	776 TEHAMA	\$120.21	0.00%	3784 106	5000 LUCERNE	\$253.30	0.01%
3729 151	776 TEHAMA	\$142.08	0.00%	3784 107	50 LUCERNE	\$248.75	0.01%
3729 152	776 TEHAMA	\$204.16	0.01%	3784 108	50 LUCERNE	\$248.75	0.01%
3729 153	7760 TEHAMA	\$120.21	0.00%	3784 109	1610 GILBERT	\$292.19	0.01%

3729 154	776 TEHAMA	\$142.08	0.00%	3784 110	161 GILBERT	\$249.89	0.01%
3729 155	776 TEHAMA	\$204.16	0.01%	3784 111	1610 GILBERT	\$217.10	0.01%
3729 156	776 TEHAMA	\$120.21	0.00%	3784 112	1610 GILBERT	\$306.51	0.01%
3729 157	776 TEHAMA	\$142.08	0.00%	3784 113	161 GILBERT	\$263.43	0.01%
3729 158	1277 HOWARD	\$204.16	0.01%	3784 114	161 GILBERT	\$218.01	0.01%
3729 159	745 CLEMENTINA	\$595.06	0.01%	3784 115	1610 GILBERT	\$218.01	0.01%
3729 160		\$455.66	0.02%	3784 113		\$240.78	0.01%
	745 CLEMENTINA	-			1610 GILBERT		
3729 161	737 TEHAMA	\$213.38	0.01%	3784 117	1610 GILBERT	\$239.87	0.01%
3729 162	737 TEHAMA	\$216.11	0.01%	3784 118	1610 GILBERT	\$217.10	0.01%
3729 163	737 TEHAMA	\$271.04	0.01%	3784 119	161 GILBERT	\$217.10	0.01%
3729 170	777 TEHAMA	\$95.92	0.00%	3784 120	1610 GILBERT	\$239.87	0.01%
3729 171	777 ATEHAMA	\$185.08	0.00%	3784 121	1610 GILBERT	\$224.91	0.01%
3729 172	779 TEHAMA	\$185.08	0.00%	3784 122	1610 GILBERT	\$203.69	0.01%
3729 173	781 TEHAMA	\$185.08	0.00%	3784 123	1610 GILBERT	\$203.69	0.01%
3730 001	1101 HOWARD	\$6,583.04	0.17%	3784 124	1610 GILBERT	\$224.91	0.01%
3730		¢0.00	0.000/	2704425	4350 CU DEDT	¢265.20	0.040/
001Z		\$0.00	0.00%	3784 125	1250 GILBERT	\$265.28	0.01%
3730 002	222 7TH	\$989.58	0.03%	3784 126	1250 GILBERT	\$289.62	0.01%
3730 002Z		\$0.00	0.00%	3784 127	1250 GILBERT	\$329.58	0.01%
	224 07TH	·					
3730 003		\$924.50	0.02%	3784 128	125 GILBERT	\$235.87	0.01%
3730 004	230 07TH	\$4,204.14	0.11%	3784 129	125 GILBERT	\$235.87	0.01%
3730 006	240 07TH	\$2,170.83	0.06%	3784 130	125 GILBERT	\$295.61	0.01%
3730 007	65 LANGTON	\$2,509.65	0.07%	3784 131	125 GILBERT	\$289.23	0.01%
3730 007Z		\$0.00	0.00%	3784 132	125 GILBERT	\$301.59	0.01%
3730 008	268 07TH	\$1,360.36	0.00%	3784 132	1250 GILBERT	\$336.73	
3730 008	208 07 I H	\$1,300.30	0.04%	3/84 133	1250 GILBERT	\$330.73	0.01%
008Z		\$0.00	0.00%	3784 134	1250 GILBERT	\$224.54	0.01%
3730		φσ.σσ	0.0070	3701131	1250 0.1252	Ψ22.13.	0.0170
009Z		\$0.00	0.00%	3784 135	125 GILBERT	\$246.93	0.01%
3730							
010Z		\$0.00	0.00%	3784 136	125 GILBERT	\$279.08	0.01%
3730 011	290 07TH	\$3,062.53	0.08%	3784 137	1250 GILBERT	\$235.87	0.01%
3730 014	1122 FOLSOM	\$1,801.49	0.05%	3784 138	125 GILBERT	\$236.39	0.01%
3730 015	1140 FOLSOM	\$7,876.97	0.21%	3784 139	125 GILBERT	\$201.63	0.01%
3730							
017Z		\$0.00	0.00%	3784 140	1250 GILBERT	\$237.43	0.01%
3730 019	1158 FOLSOM	\$1,529.91	0.04%	3784 141	1250 GILBERT	\$233.00	0.01%
3730 023	1174 FOLSOM	\$1,309.51	0.03%	3784 142	1250 GILBERT	\$260.46	0.01%
3730						4	
023Z		\$0.00	0.00%	3784 143	111 GILBERT	\$313.36	0.01%
3730 024	1178 FOLSOM	\$1,309.51	0.03%	3784 144	111 GILBERT	\$335.74	0.01%
3730 024Z		\$0.00	0.00%	3784 145	111 GILBERT	\$377.39	0.01%
	1190 FOLSOM			3784 146			
3730 025	1180 FOLSOM	\$1,632.03	0.04%		5 LUCERNE	\$356.84	0.01%
3730 026	1182 FOLSOM	\$1,783.36	0.05%	3784 147	5 LUCERNE	\$362.83	0.01%
3730 027	1188 FOLSOM	\$1,749.05	0.05%	3784 148	5 LUCERNE	\$309.60	0.01%
3730 028	1192 FOLSOM	\$2,167.30	0.06%	3784 149	5 LUCERNE	\$307.90	0.01%
3730 029	275 08TH	\$3,483.16	0.09%	3784 150	15 LUCERNE	\$355.15	0.01%
3730 030	P000	\$355.99	0.01%	3784 151	15 LUCERNE	\$272.63	0.01%
3730 031	675 CLEMENTINA	\$687.62	0.02%	3784 152	15 LUCERNE	\$307.90	0.01%
3730 032	660 CLEMENTINA	\$5,954.25	0.16%	3784 153	15 LUCERNE	\$305.56	0.01%
3730 034	243 08TH	\$1,733.88	0.05%	3784 154	25 LUCERNE	\$352.81	0.01%
3730 038	201 08TH	\$6,122.56	0.16%	3784 155	25 LUCERNE	\$358.14	0.01%
3730 039	1183 HOWARD	\$1,011.99	0.03%	3784 156	25 LUCERNE	\$304.65	0.01%
3730 040	1177 HOWARD	\$945.59	0.02%	3784 157	25 LUCERNE	\$306.99	0.01%
3730							
040A	2 SUMNER	\$606.05	0.02%	3784 158	35 LUCERNE	\$355.15	0.01%

İ	I	l .	Ī	Ī	1	1 .	i i
3730 041	6 SUMNER	\$595.77	0.02%	3784 159	35 LUCERNE	\$355.80	0.01%
3730 042	10 SUMNER	\$541.65	0.01%	3784 160	35 LUCERNE	\$306.99	0.01%
3730 043	12 SUMNER	\$397.94	0.01%	3784 161	35 LUCERNE	\$304.65	0.01%
3730 044	42 SUMNER	\$574.95	0.02%	3784 162	45 LUCERNE	\$352.81	0.01%
3730							
044Z		\$0.00	0.00%	3784 163	4500 LUCERNE	\$358.27	0.01%
3730 045	46 SUMNER	\$574.95	0.02%	3784 164	45 LUCERNE	\$304.65	0.01%
				3784 165	45 LUCERNE	\$307.25	0.01%
				3784 181	30 LUCERNE	\$4,017.98	0.11%
					Total Privately-Owned	\$3,361,819.02	88.25%
					Total Publicly-Owned	\$447,640.83	11.75%
					Total All Parcels	\$3,809,459.85	100.00%