File I	No	180886
--------	----	--------

Committee Iter	n No.	6		
Board Item No		: .	2	

# COMMITTEE/BOARD OF SUPERVISORS

AGENDA PACKET CO	ONTENTS LIST
Committee: <u>Bulget and France</u> Board of Supervisors Meeting	Date: Novembe/1, 2018  Date: November 27 2018
Cmte Board    Motion	etter and/or Report
OTHER	
XMapsXXGeneral Plan Letter - May 31XXCEQA Det - September 27, 2XXCAT MemoXXReferrals	
Prepared by: John Carroll Prepared by: Linda Wina	Date: October 26, 2018  Date: November 7, 2018

# AMENDED IN COMMITTEE 11/1/18 ORDINANCE NO.

[Boundary Modification and Conditional Allocation of Real Property - Margaret S. Hayward

Playground - Department of Emergency Management]

FILE NO. 180886

11 12

10

13 14

> 15 16

Section 101.1.

.17

18

19

20

21

2223

2425

Ordinance amending Ordinance No. 171-00, which set aside certain real property in Margaret S. Hayward Playground for the Department of Emergency Management ("DEM") for the Combined Emergency Communications Center ("CECC") at 1011 Turk Street, to provide DEM additional real property directly adjacent to the existing CECC and to restore to the Recreation and Park Department certain subsurface real property to the east of the CECC that was previously allocated to DEM; setting aside for DEM an additional portion of Hayward Playground west of the CECC that is currently occupied by two tennis courts for a proposed new DEM building, subject to <u>DEM's payment of funds which RPD must use for the benefit of the Western Additionvarious terms and cenditions</u>, as <u>set forthdefined</u> herein; affirming the Planning Department's determination under the California Environmental Quality Act; and making findings of

consistency with the General Plan, and the eight priority policies of Planning Code,

NOTE: Unchanged Code text and uncodified text are in plain Arial font.

Additions to Codes are in single-underline italics Times New Roman font.

Deletions to Codes are in strikethrough italics Times New Roman font.

Board amendment additions are in double-underlined Arial font.

Board amendment deletions are in strikethrough Arial font.

Asterisks (\* \* \* \*) indicate the omission of unchanged Code subsections or parts of tables.

Be it ordained by the People of the City and County of San Francisco:

Section 1. Environmental and Land Use Findings.

(a) On <u>September 27, 2018</u>, the Planning Department determined that the actions contemplated in this ordinance comply with the California Environmental Quality Act

("CEQA") (California Public Resources Code Sections 21000 et seq.). Said determination is on file with the Clerk of the Board of Supervisors in File No. <u>180886</u>—and is incorporated herein by reference. The Board affirms this determination.

(b) On May 31, 2018————, the Planning Department determined that the actions contemplated in this ordinance are consistent, on balance, with the City's General Plan and eight priority policies of Planning Code Section 101.1. The Board adopts this determination as its own. A copy of said determination is on file with the Clerk of the Board of Supervisors in File No. 180886———————, and is incorporated herein by reference.

Section 2. General Findings and Purpose.

- (a) The Margaret S. Hayward Playground (the "Hayward Playground"), formerly known as Jefferson Square, is located in Assessor's Block 759, Lot 1, and is bounded by Gough Street on the east, Laguna Street on the west, Turk Street on the north, and Golden Gate Avenue on the south.
- (b) The Board of Supervisors, pursuant to Section 6a of Article XIV of the 1898 and 1929 Charters of the City and County of San Francisco, Sections 11.101 and 11.102 of the 1932 Charter, and Sections 18.101 and 18.104 of the 1996 Charter, has the authority to select and set aside by ordinance real property in the Hayward Playground, for the construction of buildings and related improvements to serve as a central communications center to allow for effective responses to City-wide emergencies.
- (c) By Ordinance No. 2732 (adopted May 7, 1914), Ordinance No. 2749 (adopted May 14, 1914), Ordinance No. 7-88 (adopted January 7, 1988), Ordinance No. 157-91 (adopted April 25, 1991), the Board of Supervisors set aside certain real property in the Hayward Playground for the construction and operation of a central fire alarm station to improve the City's capacity to respond to emergencies. By Ordinance No. 171-00 (adopted July 7, 2000),

the Board of Supervisors set aside additional real property in the Hayward Playground for the Department of Emergency Management ("DEM") to construct and operate a Combined Emergency Communications Center ("CECC") located at 1011 Turk Street. Ordinance No. 171-00 also states that an approximately 14,647 square-foot area to the east of the CECC would eventually transfer to the Recreation and Park Commission (the "Recreation Facilities Site"), but that DEM would retain the right to use an approximately 11,740 square-foot subsurface area below the Recreation Facilities Site (the "Additional Area for CECC").

- (d) In accordance with the recommendations of DEM and Recreation and Park
  Commission Resolution No. 1707-007, the Board of Supervisors finds that it is necessary to
  modify the allocation of property in the Hayward Playground under Ordinance No. 171-100 so
  that DEM can establish a security perimeter approximately 16 feet south and approximately
  29 feet, six inches east of the existing CECC (the "CECC Expansion"), and to terminate
  DEM's right to use any portions of the Hayward Playground (including without limitation the
  subsurface Additional Area for CECC) that lie outside the CECC Expansion area. The Board
  finds that the CECC Expansion is a use for which it may set aside real property in the
  Hayward Playground under the Charter, as it is necessary to help protect the CECC, a part of
  the City's critical infrastructure, against possible terrorism risks. The modification will also
  restore to the Recreation and Park Commission those portions of the subsurface Additional
  Area for CECC that DEM no longer needs.
- (e) In accordance with the recommendations of DEM and the Recreation and Park Commission, the Board of Supervisors also finds that it will be necessary to allocate to DEM certain real property in the Hayward Playground that is directly adjacent to and west of the CECC and is currently occupied by two tennis courts, so that DEM can construct a new building adjacent to the CECC (the "New Building"). Allowing DEM to expand into an adjacent New Building will facilitate DEM's ability to protect and serve the City and its residents during

emergencies, and is therefore a use for which the Board of Supervisors may set aside real property in the Hayward Playground under the Charter. DEM and the Recreation and Park Commission have recommended that this allocation of real property be subject to the City making a finding by resolution, to be adopted no later than June 30, 2028, that all of the following "Conditions of Transfer" were satisfied no later than December 31, 2027:

- (1) DEM has secured sufficient funding to pay for the planning, design, and construction of the proposed New Building;
- (2) <u>DEM has secured sufficient funding to compensate</u> the Recreation and Park Department ("RPD") for the land in the Hayward Playground that will be used for the New Building, in the amount of \$4 million, which amount shall compound by 5% per year following the year of the effective date of this ordinance has agreed to accept from DEM either of the following as a "Replacement" for the two tennis courts:

(A) a site approved by RPD in consultation with the Director of Property, which shall serve the Western Addition neighborhood and which shall be either acquired as park property or secured by agreement for RPD's exclusive use for at least 50 years, plus sufficient funding to pay any reasonable costs RPD may incur to plan, design, and/or construct two tennis courts on the site; or

- (B) an in-lieu contribution of \$3 million, which amount shall compound by 5% per year following the year of the effective date of this ordinance, and which RPD may use only for the purpose of either acquiring and/or developing two tennis courts to serve the Western Addition neighborhood, or expanding equal access to recreational activities in the Western Addition neighborhood; and
- (3) the Recreation and Park Commission has approved <u>a plan for the use of</u>
  <a href="mailto:these-funds">these funds</a>, the proposed Replacement following any required environmental review under
  CEQA, which review shall be paid for by DEM out of the funds; and provided, further, that the

funds shall be used for the acquisition of additional park property in the Western Addition, or for the planning, design, and/or completion of capital improvements to existing park property in the Western Addition, unless the Recreation and Park Commission finds that the funds are not needed for such purposes, in which case RPD may, with the Commission's approval, use any unneeded funds for other purposes that will expand equal access to recreational activities in the Western Addition. For purposes of this ordinance, the term "Western Addition" shall mean the Western Addition Community-Based Transportation Plan Study Area, as depicted on the map of said area which is on file with the Board in File No. 180886 and which is incorporated by reference as though set forth fully herein.

Section 3. Allocation of Real Property for CECC Expansion.

(a) The Board of Supervisors hereby modifies the allocation of real property in the Hayward Playground under Ordinance No. 171-00, by extending the property allocated to DEM for the CECC by approximately 16 feet to the south and approximately 29 feet, six inches to the east, and by restoring all portions of the Hayward Playground that lie outside these boundaries (including without limitation those portions of the subsurface Additional Area for CECC) to the Recreation and Park Commission, resulting in a new allocation of real property in the Hayward Playground to DEM for the CECC as follows:

All that real property containing approximately 27,98390 square feet, beginning at a point on the southerly line of Turk Street, 120 feet east from the intersection with the easterly line of Laguna Street; thence along said southerly line of Turk Street east 216 feet six five-inches; thence at a right angle south 129 feet three inches; thence at a right angle west 216 six five-inches; thence at a right angle north south 129 feet three inches, to the point of beginning; all as depicted in the map dated

October 22, 2018 which is on file with the Board in File No. 180886, which map and which is incorporated by reference as though set forth fully herein.

(b) The property set aside hereby for the CECC Expansion shall be under the jurisdiction of DEM. All other property previously allocated to DEM under Ordinance No. 171-00, including those portions of the subsurface Additional Area for CECC located to the east of the CECC Expansion area as set forth in this ordinance, shall be under the jurisdiction of the Recreation and Park Commission.

Section 4. Conditional Allocation of Real Property for the New Building.

(a) The Board of Supervisors conditionally selects and sets aside for the proposed New Building additional real property in the Hayward Playground that is directly adjacent to the existing CECC, as follows:

All that real property containing approximately 15,510 square feet, beginning at a point formed by the intersection of the southerly line of Turk Street with the easterly line of Laguna Street; thence along said southerly line of Turk Street east 120 feet; thence at a right angle south 129 feet three inches; thence at a right angle west 120 feet; thence at a right angle north 129 feet three inches, to the point of beginning; all as depicted in the map <u>dated October 22, 2018 which is on file with the Board in File No. 180886</u>, which map <u>and which is incorporated by reference as though set forth fully herein.</u>

(b) DEM and RPD shall report to the Board of Supervisors regarding whether all of the Conditions of Transfer described in Section 2(e) of this ordinance were satisfied by December 31, 2027. If the Conditions of Transfer were met, the report shall be made promptly thereafter. If the City adopts a resolution by June 30, 2028, finding that DEM and RPD satisfied the Conditions of Transfer by December 31, 2027, the allocation of real property for

the proposed New Building shall become effective as of the effective date of such resolution without the need for further action by the Board.

- (c) Notwithstanding the foregoing subsection (b) or any other provision of this ordinance, the Board of Supervisors shall not approve any such resolution finding that the Conditions of Transfer have been satisfied until there has been all necessary compliance with CEQA. If the allocation of real property for the proposed New Building is found to cause significant adverse impacts that cannot be mitigated, this Board, RPD, DEM, and any other City department, board, or commission with discretionary approval authority over the New Building retains absolute discretion to: (1) modify the proposed project to mitigate significant adverse environmental impacts; (2) select feasible alternatives that avoid significant adverse impacts of the proposed project; (3) reject the proposed project as proposed if the economic and social benefits of the project do not outweigh otherwise unavoidable significant adverse impacts of the project; or (4) approve the proposed project upon a finding that the economic, social, or other benefits of the project outweigh unavoidable significant adverse impacts of the project.
- (d) If the allocation of real property for the proposed New Building is approved as set forth in subsection (b), the property conditionally set aside for the New Building shall be under the jurisdiction of DEM. Any Replacement property acquired for RPD in satisfaction of the Conditions of Transfer shall be under the jurisdiction of the Recreation and Park Commission. If DEM provides RPD with a financial contribution in lieu of real property, RPD shall use said the funds received from DEM under this ordinance only as set forth above in Section 2(e)(3) only for the purpose of either acquiring and/or developing two tennis courts to serve the Western Addition neighborhood, or expanding equal access to recreational activities in the Western Addition neighborhood.

19.

Section 5. Policy Regarding Preservation of Hayward Playground.

It is the policy of the Board of Supervisors that no property substantially beyond the footprints described above be set aside within the Hayward Playground for emergency center uses and urges the City Administrator not to consider additional land within the Hayward Playground for such uses, except for any boundary adjustments or other reservations of subsurface or below-grade space that may be necessary for the design, construction, or operation of the CECC and/or proposed New Building, and that do not significantly interfere with the recreational purposes of the surrounding lands.

Section 6. Effective Date and Operative Dates.

- (a) This ordinance shall become effective 30 days after enactment. Enactment occurs when the Mayor signs the ordinance, the Mayor returns the ordinance unsigned or does not sign the ordinance within ten days of receiving it, or the Board of Supervisors overrides the Mayor's veto of the ordinance.
- (b) Section 3 of this ordinance, conveying the CECC Expansion area to DEM and restoring certain subsurface areas directly east of the CECC Expansion area to the Recreation and Park Commission, shall become operative upon the date this ordinance becomes effective.

// //

//

//

//

//

(c) Section 4 of this ordinance, conveying the area for the proposed New Building to DEM, shall become operative if and when the City adopts a resolution by June 30, 2028, finding that the Conditions of Transfer as stated in Section 2(e) of this ordinance have been satisfied by December 31, 2027. If the City does not adopt the resolution by June 30, 2028, Section 4 shall expire by operation of law.

APPROVED AS TO FORM: DENNIS J. HERRERA, City Attorney

Ву:

MANU PRADHAN
Deputy City Attorney

n:\legana\as2018\1800178\01311691.docx

FILE NO. 180886

# LEGISLATIVE DIGEST

[Margaret S. Hayward Playground - Conditional Allocation of Real Property to Department of Emergency Management]

Ordinance amending Ordinance No. 171-00, which set aside certain real property in Margaret S. Hayward Playground for the Department of Emergency Management ("DEM") for the Combined Emergency Communications Center ("CECC") at 1011 Turk Street, to provide DEM additional real property directly adjacent to the existing CECC and to restore to the Recreation and Park Department certain subsurface real property to the east of the CECC that was previously allocated to DEM; setting aside for DEM an additional portion of Hayward Playground west of the CECC that is currently occupied by two tennis courts for a proposed new DEM building, subject to DEM's payment of funds which RPD must use for the benefit of the Western Addition, as set forth herein; affirming the Planning Department's determination under the California Environmental Quality Act; and making findings of consistency with the General Plan, and the eight priority policies of Planning Code, Section 101.1.

# **Existing Law**

The Charter allows the Board of Supervisors to select and set aside, by ordinance, real property in the Margaret S. Hayward Playground for the construction of buildings and related improvements for a central communications center to help respond to City-wide emergencies. Most recently, Ordinance No. 171-00 set aside certain property in the Hayward Playground for the Department of Emergency Management ("DEM") to operate a Combined Emergency Communications Center (the "CECC") at 1011 Turk Street. This set-aside included the transfer of an area directly east of the CECC (the "Recreation Facilities Site") to the Recreation and Park Commission, subject to the right of DEM to use a portion of the subsurface space under the Recreation Facilities Site (the "Additional Area for CECC").

# Amendments to Current Law

The ordinance would modify the current allocation of real property in the Hayward Playground by extending the boundary of the DEM property approximately 16 feet to the south and approximately 29 feet to the east (the "CECC Expansion"), and by restoring those portions of the subsurface Additional Area for CECC that lie outside the CECC Expansion area to the Recreation and Park Department ("RPD"). DEM will have surface and subsurface rights over the entire CECC Expansion area, and RPD will have surface and subsurface rights over the rest of the Hayward Playground. This modification will allow DEM to establish a security perimeter around the CECC, and will improve RPD's ability to use the Recreation Facilities Site for recreational purposes.

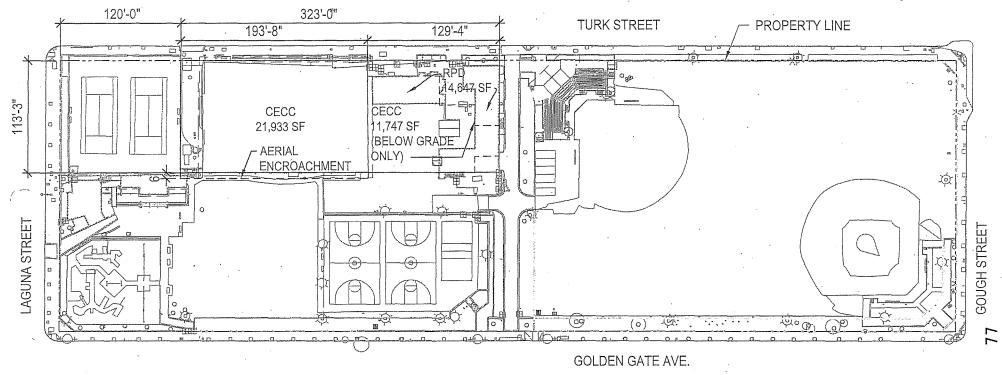
In addition, the ordinance would conditionally set aside additional real property adjacent to and west of the CECC so that DEM can construct a new building there (the "New Building").

# AMENDED IN COMMITTEE 11/1/18

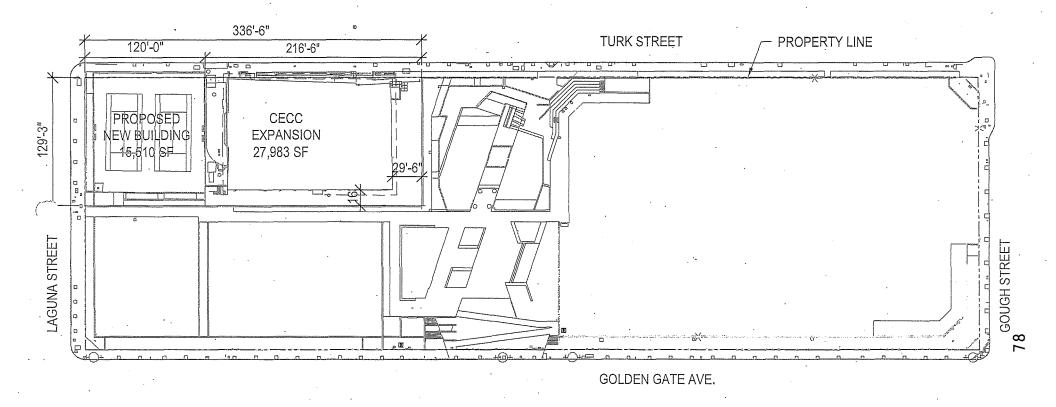
FILE NO. 180886

This portion of the Hayward Playground currently features two tennis courts that are managed by RPD. The transfer of this property to DEM would occur only if the City were to adopt a resolution by June 30, 2028 finding that DEM has secured sufficient funding to pay for the proposed New Building, and to compensate RPD for the tennis courts in the amount of \$4 million (compounding annually at 5%). Subject to any necessary environmental review, RPD would be required to use these funds to acquire park property in the area of the Western Addition known as the Western Addition Community-Based Transportation Study Area; or to plan, design, and/or construct capital improvements to existing park property in that area of the Western Addition. Alternatively, if the Recreation and Park Commission finds that the funds are not needed for these purposes, RPD could, with Commission approval and subject to any necessary environmental review, use the funds for other purposes that will expand equal access to recreational activities in that area of the Western Addition. If these conditions of transfer are not met, the property transfer for the New Building will not occur.

n:\legana\as2017\1800178\01315229.docx



Existing Ordinance No.171-00 Adopted July 7,2000 Recreated for clarity, October 22, 2018



Proposed September 10,2018 Amended, October 22,2018

# CITY AND COUNTY OF SAN FRANCISCO BOARD OF SUPERVISORS

# **BUDGET AND LEGISLATIVE ANALYST**

1390 Market Street, Suite 1150, San Francisco, CA 94102 (415) 552-9292 FAX (415) 252-0461

October 26, 2018

TO:

Budget and Finance Committee

FROM:

Budget and Legislative Analyst

SUBJECT:

November 1, 2018 Budget and Finance Committee Meeting

# TABLE OF CONTENTS

Item	File	Page
<b>1</b>	18-0888	Agreement Amendment - JobAps, Inc Software License and Support - Not to Exceed \$3,174,445
	18-0973	Hearing - Release of Reserved Funds - Airport Commission - Capital Improvement Plan Projects - \$2,732,455,418 5
4	18-1007	Ground Lease - 1950 Mission Housing Associates, LP - 1950 Mission Street - \$15,000 Annual Base Rent
5	18-0971	Contract Amendment - Health Advocates, LLC - Uncompensated Reimbursement Recovery Services - Not to Exceed \$18,014,546
6	18-0886	Boundary Modification and Conditional Allocation of Real Property - Margaret S. Hayward Playground - Department of Emergency Management
7 & 8	18-1036	Contract Agreement - Grant Street Group, Inc Office of the Treasurer &Tax Collector and Office of the Controller's Property Tax System Replacement Project - Not to Exceed \$37,492,252
	18-1037	Contract Agreements - Sapient Corporation and Carahsoft Technology Corporation - Office of the Assessor-Recorder's Property Assessment System Replacement Project - Not to Exceed \$21,414,700 and \$14,432,762 Respectively

# TABLE OF CONTENTS (continued)

ltem	File		Page
		·	
	•		
11	18-0646	Environment Code - Refuse Separation Compliance	 34

Item 6

Department:

File 18-0886

Emergency Management Recreation and Park

Continued from October 25, 2018

# **EXECUTIVE SUMMARY**

# **Legislative Objectives**

The proposed legislation (1) amends Ordinance Number 171-00 to transfer Margaret S. Hayward playground property, directly adjacent to the existing Combined Emergency Communications Center at 1011 Turk Street, from the Recreation and Park Department of Emergency Management; (2) restores to the Recreation and Park Department select subsurface real property to the east of the Combined Emergency Communications Center that was previously allocated to Emergency Management; (3) affirms the Planning Department's determination under the California Environmental Quality Act (CEQA); and (4) finds that the amendment is consistent with the General Plan and the eight priority policies of Planning Code, Section 101.1.

# **Key Points**

- The City's 911 Call Center and Department of Emergency Management offices are located at 1011 Turk Street, which occupies part of the six-acre Margaret S. Hayward Park. Two projects are proposed on the Hayward park site: (1) renovation of Hayward playground and other recreational facilities, beginning in 2018; and (2) future construction of new Emergency Management facilities as a Combined Emergency Communication Center.
- The proposed ordinance transfers 9,813 square feet of park space currently used for tennis courts to Emergency Management to construct the new Combined Emergency Communications Center. Construction of the new Combined Emergency Communications Center is part of the City's Ten-Year Capital Plan, but requires future voter approval of Earthquake Safety and Emergency Response General Obligation Bonds in 2020.

# Fiscal Impact

• No appraisal has been conducted to calculate the value of the 9,813 square feet to be transferred from Recreation and Park to Emergency Management. Under the proposed ordinance, Emergency Management would be required to compensate Recreation and Park by either providing (1) a site in the Western Addition to be used by Recreation and Park as tennis courts for 50 years, including sufficient funds to develop the tennis courts, or (2) \$3 million (compounded by 5 percent per year) for Recreation and Park to acquire a site in the Western Addition neighborhood for use as tennis courts.

#### Recommendation

Because the Board of Supervisors has not yet approved submitting a proposition to voters to authorize the issuance of general obligation bonds to fund development of the new Combined Emergency Call Center, the Budget and Legislative Analyst considers approval of the proposed ordinance to be a policy matter for the Board of Supervisors.

# **MANDATE STATEMENT**

Administrative Code Section 23.3 requires Board of Supervisors approval for the sale or conveyance of City-owned property.

# **BACKGROUND**

Margaret S. Hayward Playground is an approximately six-acre park bordered by Golden Gate Avenue, Gough Street, Turk Street, and Laguna Street. The park currently includes a children's playground, two recreation clubhouse buildings leased to the YMCA, a temporary building previously occupied by the Western Addition Computer Technology Center, two sport courts, a multi-use field, two tennis courts, the James P Lang's two softball diamonds, and a field house/bleacher structure. The City's 911 Call Center and Emergency Operations Center (also called the "Combined Emergency Communications Center") operated by the Department of Emergency Management (Emergency Management) at 1011 Turk Street are located within the six-acre park.

The City Charter restricts transfer of Recreation and Park property for other uses without voter approval. However, real property in the Hayward Playground has been set aside by ordinance for the construction and operation of a central fire alarm station since 1914. In July 2000 the Board of supervisors set aside additional real property in the Hayward Playground for Emergency Management to construct and operate a Combined Emergency Communications Center (CECC), which currently acts as the agency's headquarters (Ordinance 171-00). The 2000 ordinance also states that an approximately 14,650 square foot area would eventually transfer to the Recreation and Park Department but that Emergency Management would retain the right to use approximately 11,740 square feet of subsurface space below it.

# **DETAILS OF PROPOSED LEGISLATION**

The proposed legislation (1) amends Ordinance Number 171-00 to transfer Margaret S. Hayward playground property, directly adjacent to the existing Combined Emergency Communications Center at 1011 Turk Street, from the Recreation and Park Department to the Department of Emergency Management; (2) restores to the Recreation and Park Department select subsurface real property to the east of the Combined Emergency Communications Center that was previously allocated to Emergency Management; (3) affirms the Planning Department's determination under the California Environmental Quality Act (CEQA); and (4) finds that the amendment is consistent with the General Plan and the eight priority policies of Planning Code, Section 101.1.

The proposed legislation addresses a property transfer in support of two proposed projects:

# Department of Emergency Management Headquarters Expansion

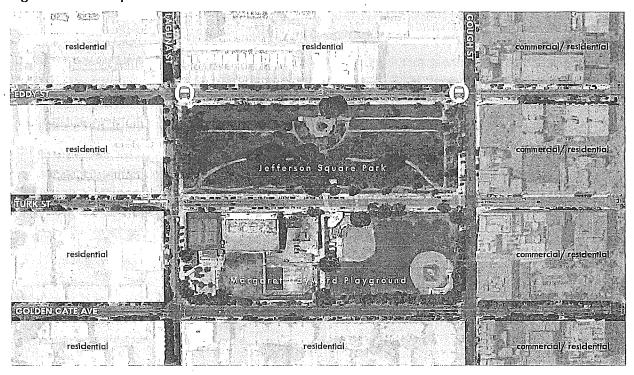
Preliminary planning is underway for a proposed addition to Emergency Management headquarters. Emergency Management considers the current space to be inadequate for the City's monitoring systems, increasing dispatcher staffing levels, and the need for a modified parking solution. The proposed project would construct a two-floor below-grade parking

structure and 12,000 square feet of office space at an estimated cost of \$29 million. The planned source of funds for the expansion is the 2020 Earthquake Safety and Emergency Response General Obligation Bond, subject to future voter approval. This project was included as an enhancement project in the Public Safety service area of the City's Ten Year Capital Plan.

# Recreation and Park Department Playground Renovation

The Margaret Hayward Playground is slated for renovation scheduled to begin in the fall of 2018. The playground is a named bond project in the 2012 Clean and Safe Neighborhood Parks Bond. The Margaret Hayward Playground Renovation was designed in coordination with Emergency Management's plans for their site. The project received Categorical Exemption from CEQA in August of 2017. In February of 2018 the Commission approved proposed design improvements to the Hayward Playground. The contract to renovate the Hayward Playground was competitively bid in June of 2018 and the recommendation for award of construction contract was made to the Commission on September 20, 2018. The contract assumes the property in question is transferred.

Figure 1. Site Map



The proposed modification to the property will:

a) restore to the Recreation and Park Department portions of the subsurface area that Emergency Management no longer needs while allowing the Combined Emergency Communications Center to maintain a security perimeter, and

b) transfer property currently occupied by two tennis courts adjacent to and west of the Combined Emergency Communications Center from the Recreation and Park Department to Emergency Management.

In July of 2017 the Recreation and Park Commission recommended that the Board of Supervisors adopt an ordinance setting aside real property in Hayward Playground for an expansion of the Department of Emergency Management's Combined Emergency Communications Center. The proposed ordinance accounts for two phases of modifications:

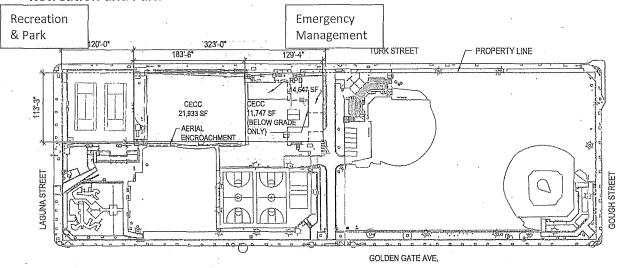
**Phase I** modifies the lot line for the renovation of Margaret S. Hayward Playground and accommodates Emergency Management's need for a security buffer not originally required when their building was constructed. With phase I, all necessary lot line modifications for both the playground renovation and the planned Emergency Management expansion are in place.

Phase II anticipates the conditional allocation of the site occupied by the tennis courts to Emergency Management in order to accommodate Emergency Management's proposed expansion. As noted above, the Emergency Management expansion project is considered an "enhancement project" in the City's Ten Year Capital Plan, but is dependent on financing to be secured through the Earthquake Safety and Emergency Response General Obligation Bond, which must be placed on the ballot and approved by voters.

The proposed transfer of real property is subject to the City making a finding by resolution adopted no later than June 30, 2028 that the following conditions of transfer were satisfied by December 31, 2027:

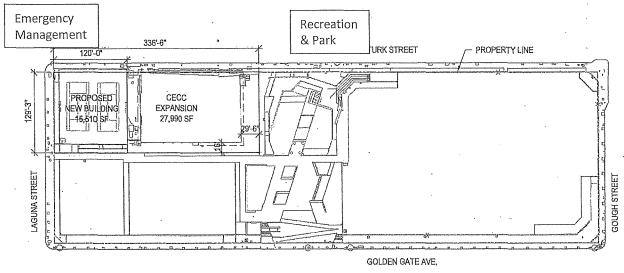
- 1. Emergency Management has secured sufficient funding to pay for the planning, design, and construction of the proposed new building; and
- 2. Emergency Management will provide the Recreation and Park Department with either of the following as replacement for the two tennis courts: a) a department-approved site serving the Western Addition or b) in-lieu contribution of \$3 million.

Figure 2. Current Allocation of Hayward Park Property to Emergency Management and Recreation and Park



Existing Ordinance No.171-00 Adopted July 7,2000

Figure 3. Proposed Transfer of Hayward Park Property between Emergency Management and Recreation and Park



Proposed September 10,2018

Figure 4. Proposed Property Transfer in Square Feet

	Total change to Emergency Management (sq. ft.)	Total change to Recreation and Park (sq. ft.)
Difference from existing (phase 1)	. (5,697)	5,697
Conditional transfer (phase 2)	15,510	(15,510)
Net total	9,813	(9,813)

# **FISCAL IMPACT**

Under the proposed transfer of property, the Recreation and Park Department would give up 9,813 square feet and Emergency Management would gain 9,813 square feet. According to Ms. Sarah Madland, Director of Policy and Public Affairs for the Recreation and Park Department, no appraisal has been conducted so the value of the 9,813 to be transferred from Recreation and Park to Emergency Management has not been calculated.

Under the proposed ordinance, Emergency Management would be required to compensate Recreation and Park for transferring the property currently used by two Recreation and Park Department tennis courts by either providing (1) a site in the Western Addition to be used by Recreation and Park as tennis courts for 50 years, including sufficient funds to develop the tennis courts, or (2) \$3 million (compounded by 5 percent per year) for Recreation and Park to acquire a site in the Western Addition neighborhood for use as tennis courts.

# **POLICY CONSIDERATION**

The proposed ordinance states that:

"It is the policy of the Board of Supervisors that no property substantially beyond the footprints described above be set aside within the Hayward Playground for emergency center uses and urges the City Administrator not to consider additional land within the Hayward Playground for such uses, except for boundary adjustments or other reservations of subsurface or below-grade space that may be necessary for the design, construction, or operation of the Combined Emergency Call Center and/or proposed new building, and that do not significantly interfere with the recreational purposes of the surrounding lands."

As noted above, the proposed ordinance would transfer 9,813 square feet of Recreation and Park Department property to Emergency Management for construction of a new Combined Emergency Communications Center. Construction of the new Combined Emergency Communications Center is in the City's Ten Year Capital Plan to be funded by the issuance of Earthquake Safety and Emergency Response General Obligation Bonds in 2020, subject to future Board of Supervisors and voter approval. Because the Board of Supervisors has not yet approved submitting a proposition to voters to authorize the issuance of general obligation bonds to fund development of the new Combined Emergency Call Center, the Budget and Legislative Analyst considers approval of the proposed ordinance to be a policy matter for the Board of Supervisors.

# RECOMMENDATION

Approval of the proposed resolution is a policy matter for the Board of Supervisors.

Item 4	Department:	,
File 18-0886	Emergency Management	
	Recreation and Park	

# **EXECUTIVE SUMMARY**

# Legislative Objectives

The proposed legislation (1) amends Ordinance Number 171-00 to transfer Margaret S. Hayward playground property, directly adjacent to the existing Combined Emergency Communications Center at 1011 Turk Street, from the Recreation and Park Department of Emergency Management; (2) restores to the Recreation and Park Department select subsurface real property to the east of the Combined Emergency Communications Center that was previously allocated to Emergency Management; (3) affirms the Planning Department's determination under the California Environmental Quality Act (CEQA); and (4) finds that the amendment is consistent with the General Plan and the eight priority policies of Planning Code, Section 101.1.

# **Key Points**

- The City's 911 Call Center and Department of Emergency Management offices are located at 1011 Turk Street, which occupies part of the six-acre Margaret S. Hayward Park. Two projects are proposed on the Hayward park site: (1) renovation of Hayward playground and other recreational facilities, beginning in 2018; and (2) future construction of new Emergency Management facilities as a Combined Emergency Communication Center.
- The proposed ordinance transfers 9,813 square feet of park space currently used for tennis courts to Emergency Management to construct the new Combined Emergency Communications Center. Construction of the new Combined Emergency Communications Center is part of the City's Ten-Year Capital Plan, but requires future voter approval of Earthquake Safety and Emergency Response General Obligation Bonds in 2020.

# Fiscal Impact

No appraisal has been conducted to calculate the value of the 9,813 square feet to be transferred from Recreation and Park to Emergency Management. Under the proposed ordinance, Emergency Management would be required to compensate Recreation and Park by either providing (1) a site in the Western Addition to be used by Recreation and Park as tennis courts for 50 years, including sufficient funds to develop the tennis courts, or (2) \$3 million (compounded by 5 percent per year) for Recreation and Park to acquire a site in the Western Addition neighborhood for use as tennis courts.

#### Recommendation

Because the Board of Supervisors has not yet approved submitting a proposition to voters to authorize the issuance of general obligation bonds to fund development of the new Combined Emergency Call Center, the Budget and Legislative Analyst considers approval of the proposed ordinance to be a policy matter for the Board of Supervisors.

# MANDATE STATEMENT

Administrative Code Section 23.3 requires Board of Supervisors approval for the sale or conveyance of City-owned property.

# **BACKGROUND**

Margaret S. Hayward Playground is an approximately six-acre park bordered by Golden Gate Avenue, Gough Street, Turk Street, and Laguna Street. The park currently includes a children's playground, two recreation clubhouse buildings leased to the YMCA, a temporary building previously occupied by the Western Addition Computer Technology Center, two sport courts, a multi-use field, two tennis courts, the James P Lang's two softball diamonds, and a field house/bleacher structure. The City's 911 Call Center and Emergency Operations Center (also called the "Combined Emergency Communications Center") operated by the Department of Emergency Management (Emergency Management) at 1011 Turk Street are located within the six-acre park.

The City Charter restricts transfer of Recreation and Park property for other uses without voter approval. However, real property in the Hayward Playground has been set aside by ordinance for the construction and operation of a central fire alarm station since 1914. In July 2000 the Board of supervisors set aside additional real property in the Hayward Playground for Emergency Management to construct and operate a Combined Emergency Communications Center (CECC), which currently acts as the agency's headquarters (Ordinance 171-00). The 2000 ordinance also states that an approximately 14,650 square foot area would eventually transfer to the Recreation and Park Department but that Emergency Management would retain the right to use approximately 11,740 square feet of subsurface space below it.

# **DETAILS OF PROPOSED LEGISLATION**

The proposed legislation (1) amends Ordinance Number 171-00 to transfer Margaret S. Hayward playground property, directly adjacent to the existing Combined Emergency Communications Center at 1011 Turk Street, from the Recreation and Park Department to the Department of Emergency Management; (2) restores to the Recreation and Park Department select subsurface real property to the east of the Combined Emergency Communications Center that was previously allocated to Emergency Management; (3) affirms the Planning Department's determination under the California Environmental Quality Act (CEQA); and (4) finds that the amendment is consistent with the General Plan and the eight priority policies of Planning Code, Section 101.1.

The proposed legislation addresses a property transfer in support of two proposed projects:

# Department of Emergency Management Headquarters Expansion

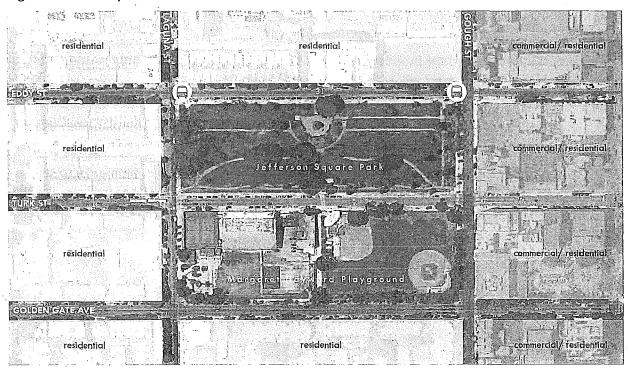
Preliminary planning is underway for a proposed addition to Emergency Management headquarters. Emergency Management considers the current space to be inadequate for the City's monitoring systems, increasing dispatcher staffing levels, and the need for a modified parking solution. The proposed project would construct a two-floor below-grade parking

structure and 12,000 square feet of office space at an estimated cost of \$29 million. The planned source of funds for the expansion is the 2020 Earthquake Safety and Emergency Response General Obligation Bond, subject to future voter approval. This project was included as an enhancement project in the Public Safety service area of the City's Ten Year Capital Plan.

# Recreation and Park Department Playground Renovation

The Margaret Hayward Playground is slated for renovation scheduled to begin in the fall of 2018. The playground is a named bond project in the 2012 Clean and Safe Neighborhood Parks Bond. The Margaret Hayward Playground Renovation was designed in coordination with Emergency Management's plans for their site. The project received Categorical Exemption from CEQA in August of 2017. In February of 2018 the Commission approved proposed design improvements to the Hayward Playground. The contract to renovate the Hayward Playground was competitively bid in June of 2018 and the recommendation for award of construction contract was made to the Commission on September 20, 2018. The contract assumes the property in question is transferred.

Figure 1. Site Map



The proposed modification to the property will:

 a) restore to the Recreation and Park Department portions of the subsurface area that Emergency Management no longer needs while allowing the Combined Emergency Communications Center to maintain a security perimeter, and b) transfer property currently occupied by two tennis courts adjacent to and west of the Combined Emergency Communications Center from the Recreation and Park Department to Emergency Management.

In July of 2017 the Recreation and Park Commission recommended that the Board of Supervisors adopt an ordinance setting aside real property in Hayward Playground for an expansion of the Department of Emergency Management's Combined Emergency Communications Center. The proposed ordinance accounts for two phases of modifications:

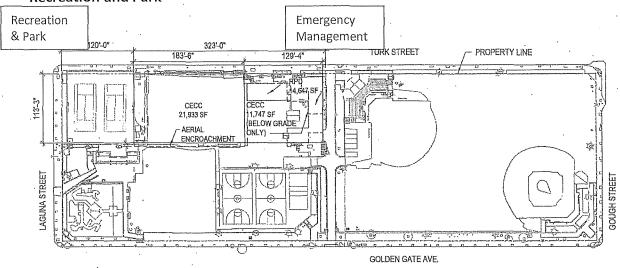
**Phase I** modifies the lot line for the renovation of Margaret S. Hayward Playground and accommodates Emergency Management's need for a security buffer not originally required when their building was constructed. With phase I, all necessary lot line modifications for both the playground renovation and the planned Emergency Management expansion are in place.

Phase II anticipates the conditional allocation of the site occupied by the tennis courts to Emergency Management in order to accommodate Emergency Management's proposed expansion. As noted above, the Emergency Management expansion project is considered an "enhancement project" in the City's Ten Year Capital Plan, but is dependent on financing to be secured through the Earthquake Safety and Emergency Response General Obligation Bond, which must be placed on the ballot and approved by voters.

The proposed transfer of real property is subject to the City making a finding by resolution adopted no later than June 30, 2028 that the following conditions of transfer were satisfied by December 31, 2027:

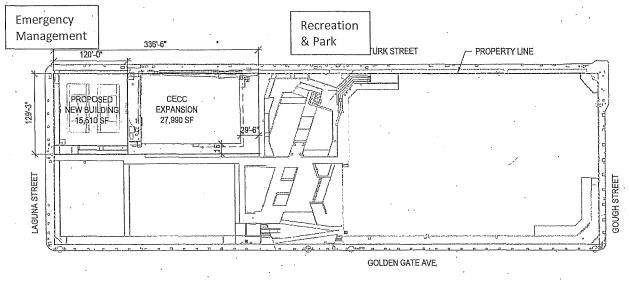
- 1. Emergency Management has secured sufficient funding to pay for the planning, design, and construction of the proposed new building; and
- 2. Emergency Management will provide the Recreation and Park Department with either of the following as replacement for the two tennis courts: a) a department-approved site serving the Western Addition or b) in-lieu contribution of \$3 million.

Figure 2. Current Allocation of Hayward Park Property to Emergency Management and Recreation and Park



Existing Ordinance No.171-00 Adopted July 7,2000

Figure 3. Proposed Transfer of Hayward Park Property between Emergency Management and Recreation and Park



Proposed September 10,2018

Figure 4. Proposed Property Transfer in Square Feet

	Total change to Emergency Management (sq. ft.)	Total change to Recreation and Park (sq. ft.)
Difference from existing (phase 1)	(5,697)	5,697
Conditional transfer (phase 2)	15,510	(15,510)
Net total	9,813	(9,813)

# FISCAL IMPACT

Under the proposed transfer of property, the Recreation and Park Department would give up 9,813 square feet and Emergency Management would gain 9,813 square feet. According to Ms. Sarah Madland, Director of Policy and Public Affairs for the Recreation and Park Department, no appraisal has been conducted so the value of the 9,813 to be transferred from Recreation and Park to Emergency Management has not been calculated.

Under the proposed ordinance, Emergency Management would be required to compensate Recreation and Park for transferring the property currently used by two Recreation and Park Department tennis courts by either providing (1) a site in the Western Addition to be used by Recreation and Park as tennis courts for 50 years, including sufficient funds to develop the tennis courts, or (2) \$3 million (compounded by 5 percent per year) for Recreation and Park to acquire a site in the Western Addition neighborhood for use as tennis courts.

# **POLICY CONSIDERATION**

The proposed ordinance states that:

"It is the policy of the Board of Supervisors that no property substantially beyond the footprints described above be set aside within the Hayward Playground for emergency center uses and urges the City Administrator not to consider additional land within the Hayward Playground for such uses, except for boundary adjustments or other reservations of subsurface or below-grade space that may be necessary for the design, construction, or operation of the Combined Emergency Call Center and/or proposed new building, and that do not significantly interfere with the recreational purposes of the surrounding lands."

As noted above, the proposed ordinance would transfer 9,813 square feet of Recreation and Park Department property to Emergency Management for construction of a new Combined Emergency Communications Center. Construction of the new Combined Emergency Communications Center is in the City's Ten Year Capital Plan to be funded by the issuance of Earthquake Safety and Emergency Response General Obligation Bonds in 2020, subject to future Board of Supervisors and voter approval. Because the Board of Supervisors has not yet approved submitting a proposition to voters to authorize the issuance of general obligation bonds to fund development of the new Combined Emergency Call Center, the Budget and Legislative Analyst considers approval of the proposed ordinance to be a policy matter for the Board of Supervisors.

# RECOMMENDATION

Approval of the proposed resolution is a policy matter for the Board of Supervisors.

#### BOARD of SUPERVISORS



City Hall Dr. Carlton B. Goodlett Place, Room 244 San Francisco 94102-4689 Tel. No. 554-5184 Fax No. 554-5163 TDD/TTY No. 554-5227

September 26, 2018

File No. 180886

Lisa Gibson **Environmental Review Officer** Planning Department 1650 Mission Street, Ste. 400 San Francisco, CA 94103

Dear Ms. Gibson:

On September 18, 2018, Recreation and Parks Department submitted the proposed legislation:

File No. 180886

Ordinance amending Ordinance No. 171-00, which set aside certain real property in Margaret S. Hayward Playground for the Department of **Emergency Management ("DEM") for the Combined Emergency** Communications Center ("CECC") at 1011 Turk Street, to provide DEM additional real property directly adjacent to the existing CECC and to restore to the Recreation and Park Department certain subsurface real property to the east of the CECC that was previously allocated to DEM; setting aside for DEM an additional portion of Hayward Playground west of the CECC that is currently occupied by two tennis courts for a proposed new DEM building, subject to various terms and conditions, as defined herein; affirming the Planning Department's determination under the California Environmental Quality Act; and making findings of consistency with the General Plan, and the eight priority policies of Planning Code. Section 101.1.

This legislation is being transmitted to you for environmental review.

Angela Calvillo, Clerk of the Board

By: Erica Major, Assistant Clerk Land Use and Transportation Committee

Attachment

Joy Navarrete, Environmental Planning Laura Lynch, Environmental Planning

Not defined as a project under CEQA Guidelines Sections 15378 and 15060(c)(2) because it does not result in a physical change in the environment.

Joy Navarrete



# SAN FRANCISCO

# General Plan Referral

1650 Mission St. Suite 400 San Francisco, CA 94103-2479

Reception:

Date:

May 31, 2018

Case No.

Case No. 2015-006744GPR

415.558.6378

Demolition and Renovation of Margaret Hayward Playground's Fax:

**Structures And Amenities** 

415.558.6409

Planning

Information: 415.558.6377

Block/Lot No.:

0759/001

Project Sponsor:

J. Marien Coss

SF Recreation and Park Department

501 Stanyan Street

San Francisco, CA 94102

Applicant:

Same as Above

Staff Contact:

Seung Yen Hong – (415) 575-9026

seungyen.hong@sfgov.org

Recommendation:

Finding the project, on balance, is in conformity with

the General Plan

Recommended

Ву:

, John Rahaim, Director of Planning

# PROJECT DESCRIPTION

The SF Recreation and Park Department proposes demolishing and renovating Margaret Hayward Playground's structures and amenities, located at 950 Golden Gate Avenue. The Project involves renovating the park's recreation buildings, storage and restrooms; improving park access; and replacing its sports courts, playfields, children's play area, and related amenities. In addition, the project proposes changing the dimensions of the Department of Emergency Management (DEM) property to increase the park land up to approx. 7,733 sq. ft. by expanding the DEM property to the south but reducing it to the east.

The existing park is approximately 265,000 square feet and offers recreation, including indoor recreation space, storage, and related amenities; sports courts; playfields including bleachers with storage and office space; children's play area, several RPD leased properties and a city operations facility owned and operated by the Department of Emergency Management.

The proposed design seeks to activate the park by locating the playground and new building in the center of the park. The proposed renovation will remove the existing maintenance road to

# MARGARET HAYWARD PLAYGROUND'S STRUCTURES AND AMENITIES

ensure pedestrian safety and increase recreational space. The project will also create new midblock entrances along both Turk Street and Golden Gate Avenue to provide an inviting entry to the park's new amenities. The existing plant buffer on the sidewalk immediately in front of the park entrance along Turk Street will be removed to provide more space for path of travel. By consolidating existing buildings into one smaller structure, the project would create more open space.

The submittal is for a General Plan Referral to recommend whether the Project is in conformity with the General Plan, pursuant to Section 4.105 of the Charter, and Section 2A.52 and 2A.53 of the Administrative Code:

# **ENVIRONMENTAL REVIEW**

The project was determined to be categorically exempt under CEQA Guidelines Sections 15301, 15303, and 15304 on August 1, 2017 (Planning Case No. 2015-006744ENV).

# GENERAL PLAN COMPLIANCE AND BASIS FOR RECOMMENDATION

The Project is the demolition and renovation of Margaret Hayward Playground's structures and amenities, including renovating the park's recreation buildings, storage and restrooms; improving park access; and replacing its sports courts, playfields, children's play area, and related amenities. The project also includes changing of the Department of Emergency Management's boundaries. The Project is consistent with the Eight Priority Policies of Planning Code Section 101.1 as described in the body of this letter and is, on balance, in-conformity with the following Objectives and Policies of the General Plan:

#### RECREATION AND OPEN SPACE ELEMENT

# OBJECTIVE 1: ENSURE A WELL-MAINTAINED, HIGHLY UTILIZED, AND INTEGRATED OPEN SPACE SYSTEM

#### POLICY 1.2

Prioritize renovation in highly-utilized open spaces and recreational facilities and in high needs areas

Many of the City's open space and recreational facilities support a high intensity of uses. These spaces clearly provide a welcome respite for residents and visitors, but they are often so heavily utilized that more frequent maintenance is necessary to keep up with their heavy usage. The City should perform user studies and collect usage data to assess which of the existing recreation and open spaces are the most highly used so that those spaces may be targeted for renovation and improvement. Renovation of resources also should be prioritized in "high needs areas," defined as areas with high population densities, high concentrations of seniors and

# L CASE NO. 2015-006744GPR DEMOLITION AND RENOVATION OF MARGARET HAYWARD PLAYGROUND'S STRUCTURES AND AMENITIES

youth, and lower income populations, that are located outside of existing park service areas (see Map 7: High Needs Areas: Priority Acquisition & Renovation Areas of the Recreation and Open Space Element, adopted in 2014).

The Project would renovate Margaret Hayward Playground that is located in an area of the City that is identified as a "high needs area". By renovating and replacing highly-utilized recreational facilities and providing better park access, the Project would offer more opportunities for existing users and accommodate more park users.

# URBAN DESIGN ELEMENT

#### POLICY 1.10

Indicate the purposes of streets by adopting and implementing the Better Streets Plan, which identifies a hierarchy of street types and appropriate streetscape elements for each street type.

#### POLICY 4.8

Provide convenient access to a variety of recreation opportunities.

The renovation of Margaret Hayward Playground would relocate its playground and community room to the center of the park to make them more visible from the public streets. In addition, the Project would improve park access by creating more inviting park entries and edge designs. For instance, the project would install a new gate and fence at Turk and Golden Gate entries, and widen the sidewalk at the Turk entry.

#### TRANSPORTATION ELEMENT

#### POLICY 23.2

Widen sidewalks where intensive commercial, recreational, or institutional activity is present, sidewalks are congested, where sidewalks are less than adequately wide to provide appropriate pedestrian amenities, or where residential densities are high.

All sidewalks should meet or exceed the minimum sidewalk width for the relevant street type as described in the Better Streets Plan. Sidewalks below this width should be widened as opportunities arise to do so, balanced with the needs of other travel modes for the street as described in other sections of this element.

The project would widen the sidewalk at the Turk entry by removing a short stretch of the Turk Street plant buffer at the base of the new perimeter fence immediately in front of the park entrance.

# OBJECTIVE 24

# IMPROVE THE AMBIENCE OF THE PEDESTRIAN ENVIRONMENT.

POLICY 24.2

Maintain and expand the planting of street trees and the infrastructure to support them.

# POLICY 24.3

Install pedestrian-serving street furniture where appropriate.

The project will install lighting and enhance landscaping around the park edges to improve the ambience of the pedestrian environment. For instance, the project aims to improve the pedestrian experience at the Gough/Golden Gate corner with appropriate scaled planting and retaining wall detailing.

#### POLICY 28.5

Provide bicycle parking at major recreational facilities and at all large sports, cultural, or other heavily attended events.

While the locations of bike parking have not yet been determined, the Project will provide bicycle parking both on the sidewalk near park entrances and near the new building within the park, as required by code.

# PROPOSITION M FINDINGS - PLANNING CODE SECTION 101.1

Planning Code Section 101.1 establishes Eight Priority Policies and requires review of discretionary approvals and permits for consistency with said policies. The Project is found to be consistent with the Eight Priority Policies as set forth in Planning Code Section 101.1 for the following reasons:

### Eight Priority Policies Findings

- 1. That existing neighborhood-serving retail uses be preserved and enhanced and future opportunities for resident employment in and ownership of such businesses enhanced.
  - The Project is within the existing park open space, and there are no existing retail uses in these blocks. The Project would have no adverse effect on neighborhood serving retail uses or opportunities for employment in or ownership of such businesses.
- 2. That existing housing and neighborhood character be conserved and protected in order to preserve the cultural and economic diversity of our neighborhood.
  - The Project would have no adverse effect on the City's housing stock or on neighborhood character. The existing housing and neighborhood character will be not be negatively affected
- 3. That the City's supply of affordable housing be preserved and enhanced.

The Project would have no adverse effect on the City's supply of affordable housing.

4. That commuter traffic not impede MUNI transit service or overburden our streets or neighborhood parking.

The Project would not result in commuter traffic impeding MUNI's transit service, overburdening the streets or altering current neighborhood parking.

5. That a diverse economic base be maintained by protecting our industrial and service sectors from displacement due to commercial office development, and that future opportunities for residential employment and ownership in these sectors be enhanced.

The Project would not affect the existing economic base in this area.

6. That the City achieve the greatest possible preparedness to protect against injury and loss of life in an earthquake.

The Project would not adversely affect achieving the greatest possible preparedness against injury and loss of life in an earthquake. The entire park site is a designated emergency assembly location. Renovation of the park and building will improve the City's preparedness for an earthquake.

7. That landmarks and historic buildings be preserved.

There are no historic buildings or landmarks at the Project site.

8. That our parks and open space and their access to sunlight and vistas be protected from development.

The existing buildings would be removed and consolidated into one smaller structure to create more open space, which will reduce shade on the park. Therefore, the Project would have no adverse effect on parks and open space or their access to sunlight and vista.

**RECOMMENDATION:** 

Finding the Project, on balance, in-conformity with the General Plan

#### **Attachments**

1: 11/27/2017 Civic Design Review Presentation

2: Proposed Boundary of the Department of Emergency Management Property

# GENERAL PLAN REFERRAL

# CASE NO. 2015-006744GPR DEMOLITION AND RENOVATION OF MARGARET HAYWARD PLAYGROUND'S STRUCTURES AND AMENITIES

3: Correspondence – 4/20/2018 Meeting Recap

cc: Paul De Freitas and Gabriel Meil, San Francisco Public Works

\\citypln-InfoVol\InfoDrive\Citywide\General Plan\General Plan Referrals\2015\2015-006744GPR - 950 Golden Gate Avenue\2015-006744GPR - 950 Golden Gate Avenue.docx

# SAN FRANCISCO RECREATION + PARK DEPARTMENT MARGARET HAYWARD PLAYGROUND

CIVIC DESIGN REVIEW
Monday, November 27, 2017




# Supervisor London Breed District 5

# Project Managers Marien Coss Recreation and Park Department

# Design Team

Lizzy Hirsch, Landscape Architect
Paul De Freitas, Architect
Gabriel Meil, Design Associate
Lauren McClure, Design Associate
Eoanna Harrison, Design Associate
Mayton Xu, Intern
San Francisco Public Works





### COMMUNITY OUTREACH

- Monthly and bi-monthly meetings with key neighborhood stakeholders
- 4 public meetings to develop conceptual design direction
   (January 2016 April 2017)

### **CIVIC DESIGN REVIEWS**

Informational
 July 1

July 19, 2016

• Informal

August 15, 2016

• Informal

January 23, 2017

• Phase 1

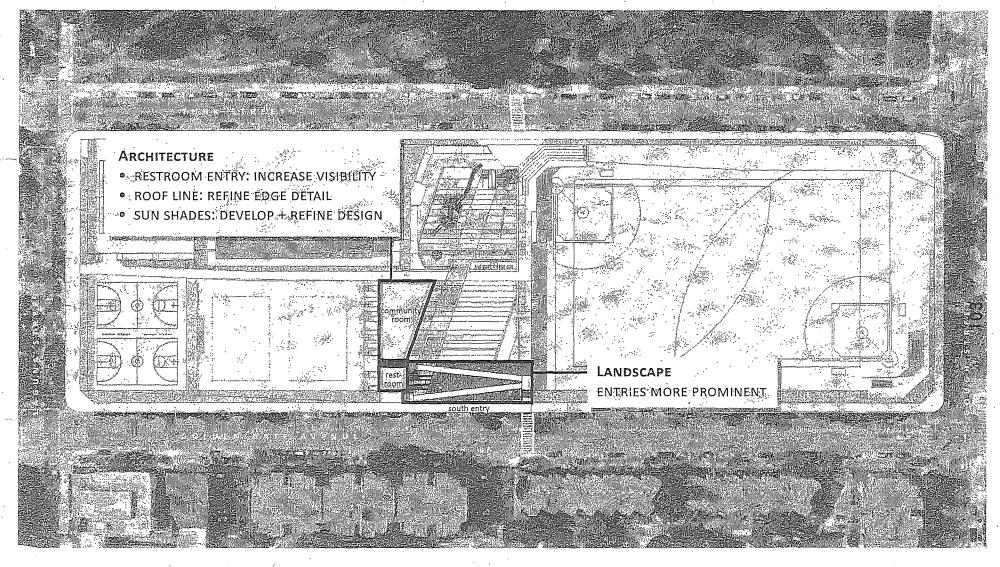
July 17, 2017



## PART I

# CDR Feedback from Phase I



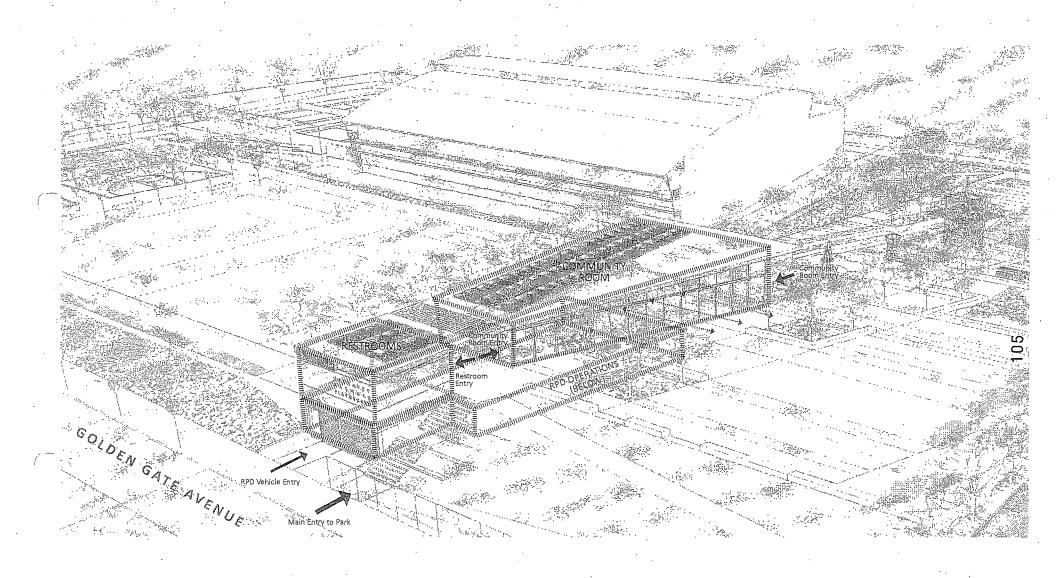




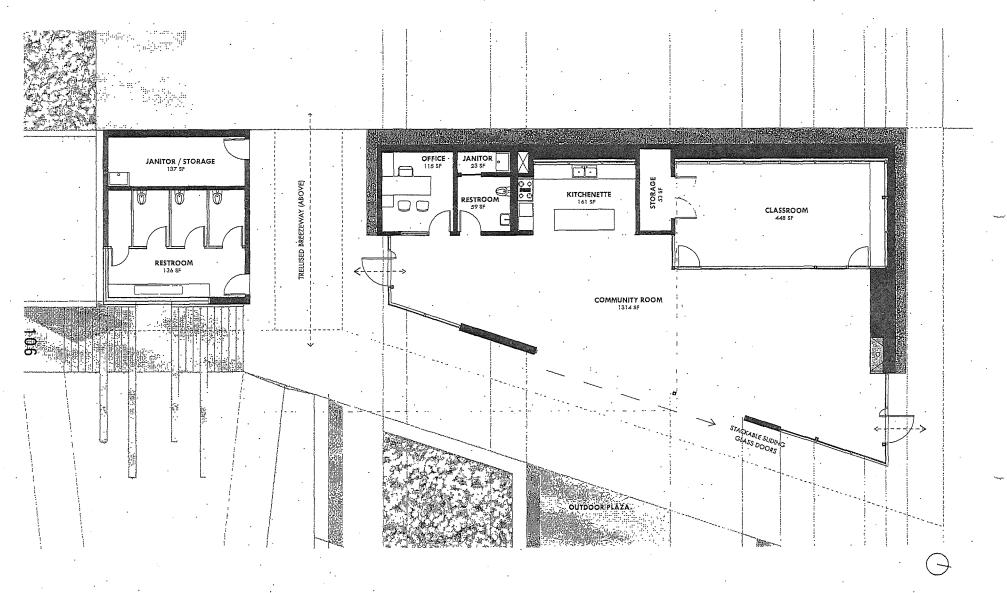
# PART II

# Design Update



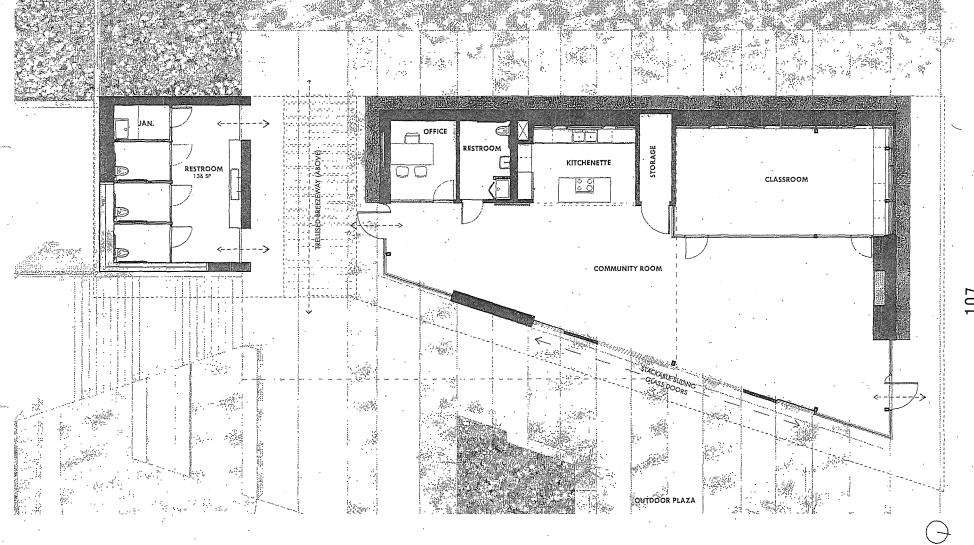




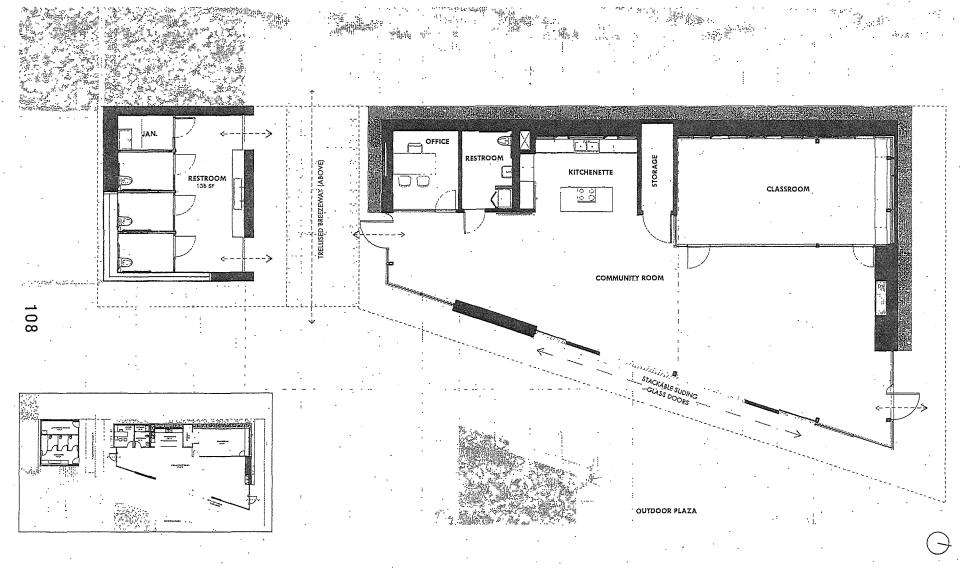




Ground Floor Plan: Phase 1








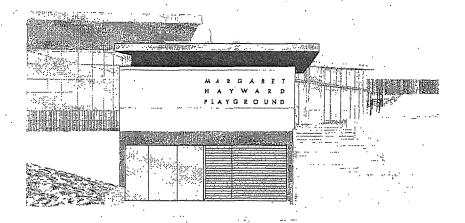


Ground Floor Plan: Phase 2


Margaret Hayward Playground | Civic Design Review | 11.27.2017







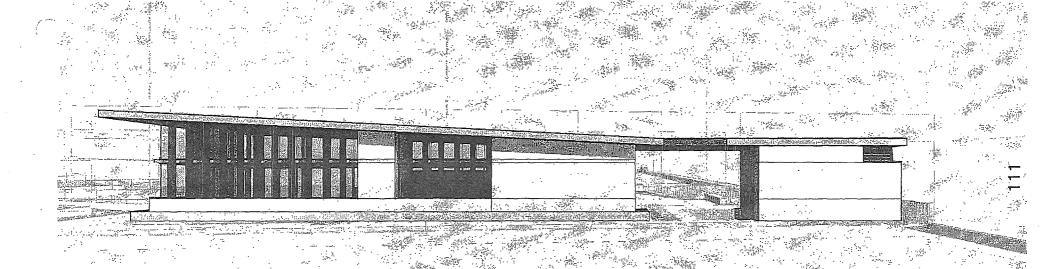
SOUTH ELEVATION (FROM GOLDEN GATE AVENUE)




NORTH ELEVATION (FROM PLAYGROUND) -



South & North Elevation








RESTROOM ELEVATION (FROM ENTRY

12





ENTRY ELEVATION (FROM RESTROOM)



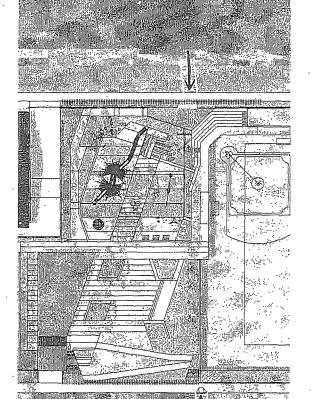
INTERNET PANELS

INTERNET PANELS





CDR PHASE 1




CDR PHASE 2



Entrance Fencing: Phase 1 vs. Phase 2


Margaret Hayward Playground | Civic Design Review | 11.27.2017








Golden Gate Ave Entrance Fencing: Phase 1










Golden Gate Ave Entrance Fencing: Phase 2


Margaret Hayward Playground | Civic Design Review | 11.27.2017






























Central View: From Plaza

### PART III


## Material Palette


















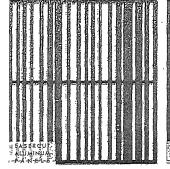


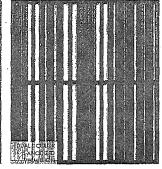













PUBLIC WORKS Building Design & Construction


Community Room Material Palette




WORKS

Building Design & Construction












Playground Palette
Margaret Hayward Playground | Civic Design Review | 11.27.2017



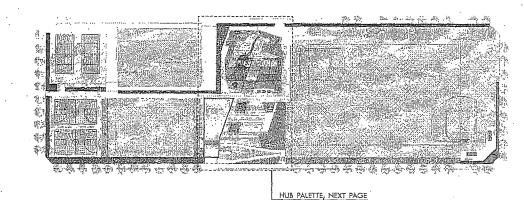








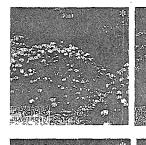

























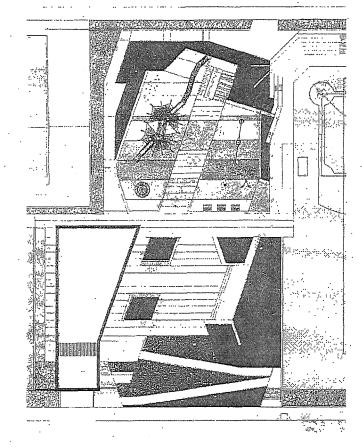


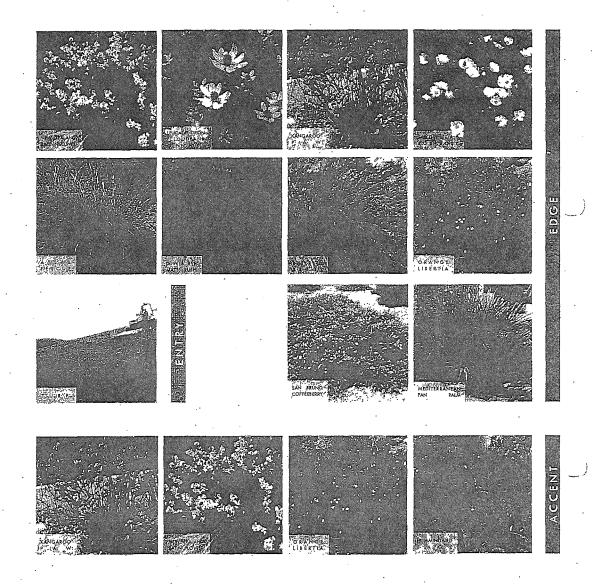




Planting Palette: Perimeter

Margaret Hayward Playground | Civic Design Review | 11.27.2017

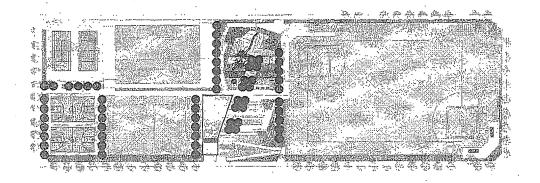








Planting Palette: Hub

Margaret Hayward Playground | Civic Design Review | 11.27.2017









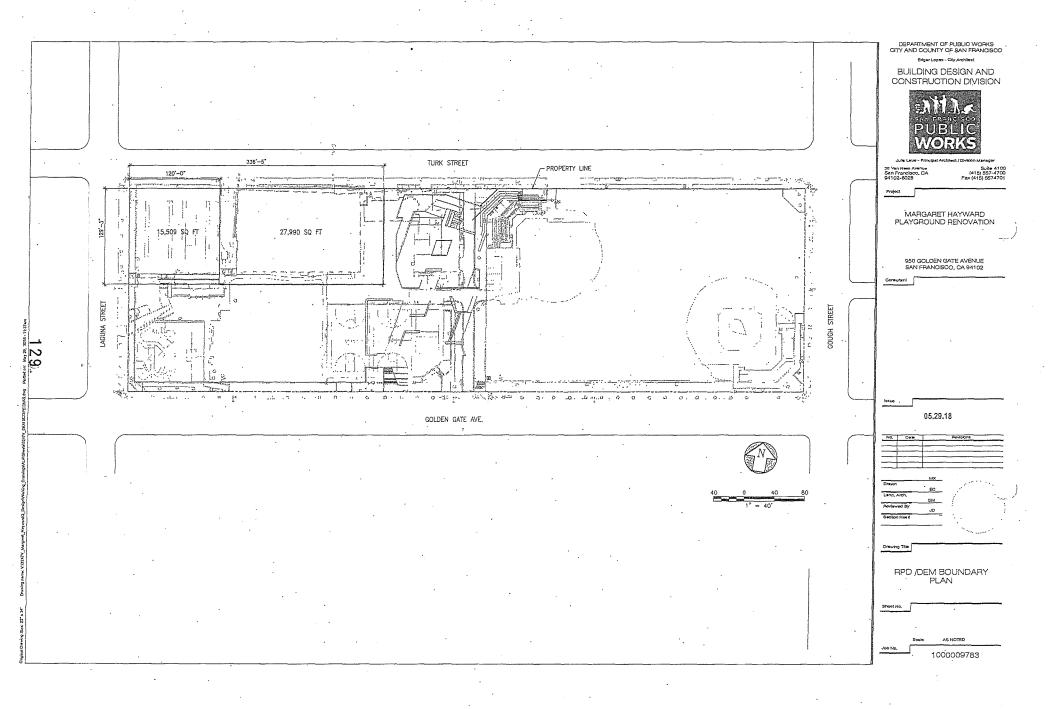
Planting Palette: Trees

Planting Palette: Trees

Margaret Hayward Playground | Civic Design Review | 11.27.2017

# THANK YOU!





From:

Coss, Marien (REC)

To:

Hong, Seung Yen (CPC); Salvadori, Ilaria (CPC)

Cc:

De Freitas, Paul (DPW); Meil, Gabriel (DPW); Hrushowy, Neil (CPC)

Subject:

RE: Margaret Hayward Park - 4/20 GPR Meeting Recap

Date:

Friday, April 20, 2018 6:51:42 PM

Hi Seung Yen,

It was great meeting you, Neil and reconnect with Ilaria. Thank you for clarifying the intradepartmental relationships within the Planning Department. Below is a recap of our meeting and responds to the concerns. The graphic images presented were from GPR Application and CDR reviews that are posted on SFAC website:

#### A corner entry at the Gough and Golden Gate Ave intersection

The existing entry on has been a harbor of crime and negative activity, predominantly due to the extensive ramps needed to accommodate the change in grades. The neighbors vehemently requested removal of the ramp to address the unsafe conditions of this corner, which over time has been over taken by drug users and encampments. Through four public community meetings and dozen additional meetings with key stakeholders, the current design emerged as the favorite.

- Concentrate the park formal entrances at the heart/center of the park, where all activities meet, near the community room, plaza, and playground.
- Relocate the story of Margaret Hayward, Commissioner, near the entrance, where it can be seen/read. This
  existing corner is not visible from either Gough or Golden Gate, both one way roads
- Improve the pedestrian sidewalk at Gough/Golden Gate experience with appropriate scaled planting and retaining wall detailing.
- To reintroduce the grand staircase at Gough/Golden Gate, recommended by GPR staff, would require an
  accessible ramp for code compliance. Creating a dual corner entry and thus recreating a similar ramp for the
  continuing the negative activity.

#### A wider sidewalk along Turk

• The Turk Street plant buffer at the base of the perimeter fence will remain, except for the area immediately in front of the park entrance 'special' fence. RPD operations & SFPW design team will redesign this entry to widen the sidewalk, beautify the entrance, and transition to the plant buffer on either side of the wider sidewalk.

#### A midblock passageway

The proposed renovation will remove the existing maintenance road to ensure pedestrian safety, accessible equity and increase recreational space. The core design of the park renovation is to develop the "hub" as an activated midblock passage and recreational space that unifies the entire park. The proposed design complies with GPR staff recommendation to provide direct pedestrian access from Jefferson Square Park to Golden Gate Avenue through an accessible path or a combination of accessible path and steps. Bicycle riding is not allowed within the park.

- Contact SFMTA to relocate the existing crosswalk so that it aligns with the main entrance stair on Golden Gate Avenue. This is strictly an SFMTA decision
- Propose that SFMTA consider a bulb out near the Golden Gate midblock entrances in future work. The design and implementation of a proposed bulb-out is not part of the park renovation scope.

#### Bicycle Parking

Bicycle parking will be included in this project, both on the sidewalk near park entrances and near the new building within the park, as required by code.

Thanks again and have a great weekend! Marien

#### J. Marien Coss

Project Manager, Capital Improvement Division

San Francisco Recreation and Park Department
Office: (415) 581-2557 | marien.coss@sfgov.org

From: Hong, Seung Yen (CPC)

Sent: Wednesday, April 18, 2018 10:44 AM
To: Coss, Marien (REC) < marien.coss@sfgov.org>

Subject: Margaret Hayward Park

Hi Marien,

I've attached a draft summary of our concerns below. You have told me some of the design rationales on the phone, but it would be great to discuss further in person this Friday. Some of my colleagues might join the Friday meeting. Would you please come to our building for the Friday meeting?

Look forward to meeting you!

Thanks, Seung Yen

The proposed design is deemed not to be in conformity with the following Objectives and Policies of the General Plan:

#### **URBAN DESIGN ELEMENT POLICY 1.10**

Indicate the purposes of streets by adopting and implementing the Better Streets Plan, which identifies a hierarchy of street types and appropriate streetscape elements for each street type

#### **URBAN DESIGN ELEMENT POLICY 4.8**

Provide convenient access to a variety of recreation opportunities.

#### **URBAN DESIGN ELEMENT POLICY 4.13**

Improve pedestrian areas by providing human scale and interest.

#### **URBAN DESIGN GUIDELINES S1**

Recognize and respond to urban patterns.

#### TRANSPORTATION ELEMENT POLICY 23.2

Widen sidewalks where intensive commercial, recreational, or institutional activity is present, sidewalks are congested, where sidewalks are less than adequately wide to provide appropriate pedestrian amenities, or where residential densities are high.

#### TRANSPORTATION ELEMENT POLICY 28.5

Provide bicycle parking at major recreational facilities and at all large sports; cultural, or other heavily attended events.

#### **MARKET AND OCTAVIA AREA PLAN POLICY 4.2.3**

Re-introduce a public right-of-way along the former line of Octavia Street, between Fulton Street and Golden Gate Avenue for use by pedestrians and bicycles.

#### BETTER STREETS PLAN: Park Edge Streets (Min. 12 feet in width)

Streets that border major parks or the waterfront have one set of conditions on one side of the street and a distinctly different set of conditions on the other. Park edge streets often have fewer spatial constraints on the park edge side but unique demands of high pedestrian volumes or special activities associated with them. These streets should have a generous park edge with landscaping, lighting, furnishings, and multi-use trails.

#### AREAS OF CONCERN:

#### A corner entry at the Gough and Golden Gate Ave intersection

- The new design proposes removing existing entry points at the Gough and Golden Gate Ave intersection. This change makes the park less accessible and forces the park users that come from the east, including the Tenderloin neighborhood, walk much farther along a narrow sidewalk and a blank retaining wall to get to the baseball field.
- Providing a corner entry gate with a grand staircase and a ramp can allow park users to directly enter into
  the baseball field from the Gough and Golden Gate Ave intersection. The grand staircase can create a more
  inviting pedestrian environment than a landscaped retaining wall, while also serving as a prominent park
  gateway signage.

#### A wider sidewalk along Turk

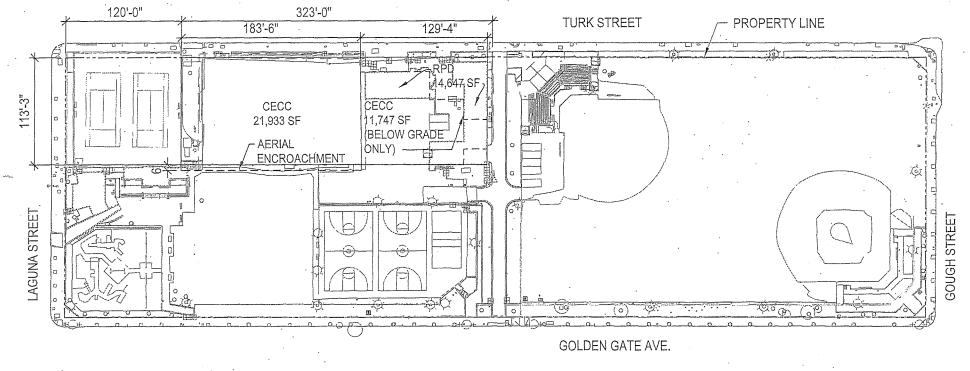
- To conform to the Better Streets Plan, the 10' sidewalks along Turk Street and Golden Gate Avenue should be widened to 12 feet.
- While the Golden Gate Avenue sidewalk is poised with more challenging conditions, there's an opportunity to widen the Turk sidewalk without changing traffic circulation, parking, or grading.
- Converting a landscaped strip along the fence into a paved sidewalk area can provide a wider pedestrian space along Turk.

#### A midblock passageway

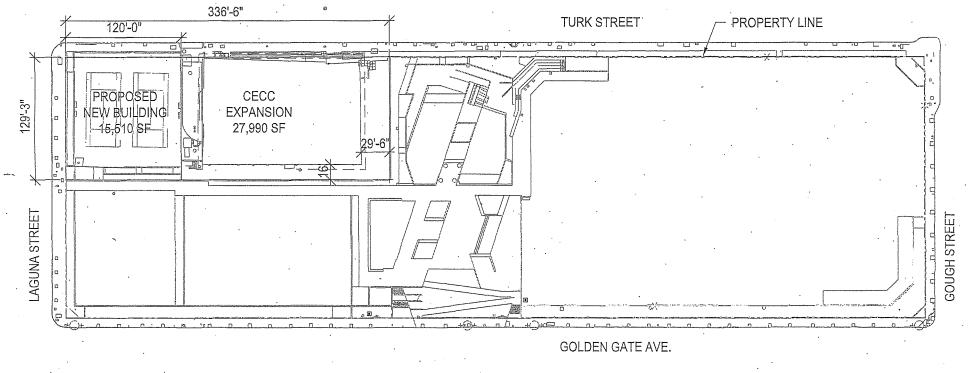
- The new design removes an existing maintenance driveway that runs across the park, which is a huge improvement for pedestrian safety. However, this design removes the existing direct connections to/from the two mid-block crosswalks spanning Golden Gate and Turk Streets.
- Keeping the existing mid-block connection is also critical in reinforcing and enhancing the existing urban patterns. The Market and Octavia Area Plan calls for a strong bike/ped connection that is on axis with Octavia, as well as a green connection between the new Octavia Boulevard, Jefferson Park and Hayward Playground. Responding to these policies, the current mid-block connection for pedestrians is encouraged to remain.
- Staff recommends converting some of the proposed landscaped area to provide a midblock passageway that
  is on axis with Octavia for direct pedestrian access to Jefferson Square Park from the south.

Seung-Yen Hong, LEED Green Associate, Urban Designer/Planner City Design Group, Citywide Planning Division

San Francisco Planning Department
1650 Mission Street, Suite 400 San Francisco, CA 94103
Direct: 415.575.9026 | www.sfplanning.org



Existing Ordinance No.171-00 Adopted July 7,2000



Proposed September 10,2018

### RECREATION AND PARK COMMISSION City and County of San Francisco Resolution No. 1707-007

### MARGARET HAYWARD PLAYGROUND

RESOLVED, That this Commission does recommend that the Board of Supervisors adopt an ordinance setting aside real property, including the tennis courts and additional real property, in Margaret Hayward Playground for the Department of Emergency Management (DEM), subject to various conditions including DEM's agreement to provide the Department with replacement tennis courts.

Adopted by the following vote:

		,		
Ayes	3			4
Noes			•	0
Absent				3

I hereby certify that the foregoing resolution was adopted at the Recreation and Park Commission meeting held on July 20, 2017.

Margaret A. McArthur, Commission Liaison

#### **BOARD of SUPERVISORS**



City Hall
Dr. Carlton B. Goodlett Place, Room 244
San Francisco 94102-4689
Tel. No. 554-5184
Fax No. 554-5163
TDD/TTY No. 554-5227

September 26, 2018

File No. 180886

Lisa Gibson Environmental Review Officer Planning Department 1650 Mission Street, Ste. 400 San Francisco, CA 94103

Dear Ms. Gibson:

On September 18, 2018, Recreation and Parks Department submitted the proposed legislation:

File No. 180886

Ordinance amending Ordinance No. 171-00, which set aside certain real property in Margaret S. Hayward Playground for the Department of Emergency Management ("DEM") for the Combined Emergency Communications Center ("CECC") at 1011 Turk Street, to provide DEM additional real property directly adjacent to the existing CECC and to restore to the Recreation and Park Department certain subsurface real property to the east of the CECC that was previously allocated to DEM; setting aside for DEM an additional portion of Hayward Playground west of the CECC that is currently occupied by two tennis courts for a proposed new DEM building, subject to various terms and conditions, as defined herein; affirming the Planning Department's determination under the California Environmental Quality Act; and making findings of consistency with the General Plan, and the eight priority policies of Planning Code, Section 101.1.

This legislation is being transmitted to you for environmental review.

Angela Calvillo, Clerk of the Board

By: Erica Major, Assistant Clerk
Land Use and Transportation Committee

Attachment

c: Joy Navarrete, Environmental Planning Laura Lynch, Environmental Planning

#### BOARD of SUPERVISORS



City Hall
1 Dr. Carlton B. Goodlett Place, Room 244
San Francisco 94102-4689
Tel. No. 554-5184
Fax No. 554-5163
TDD/TTY No. 554-5227

September 26, 2018

Planning Commission Attn: Jonas Ionin 1650 Mission Street, Ste. 400 San Francisco, CA 94103

Dear Commissioners:

On September 18, 2018, Recreation and Parks Department introduced the following legislation:

File No. 180886

Ordinance amending Ordinance No. 171-00, which set aside certain real property in Margaret S. Hayward Playground for the Department of Emergency Management ("DEM") for the Combined Emergency Communications Center ("CECC") at 1011 Turk Street, to provide DEM additional real property directly adjacent to the existing CECC and to restore to the Recreation and Park Department certain subsurface real property to the east of the CECC that was previously allocated to DEM; setting aside for DEM an additional portion of Hayward Playground west of the CECC that is currently occupied by two tennis courts for a proposed new DEM building, subject to various terms and conditions, as defined herein; affirming the Planning Department's determination under the California Environmental Quality Act; and making findings of consistency with the General Plan, and the eight priority policies of Planning Code, Section 101.1.

The proposed ordinance is being transmitted pursuant to Planning Code, Section 302(b), for public hearing and recommendation. The ordinance is pending before the Land Use and Transportation Committee and will be scheduled for hearing upon receipt of your response.

Angela Calvillo, Clerk of the Board

By: Erica Major, Assistant Clerk

Land Use and Transportation Committee

c: John Rahaim, Director of Planning
Aaron Starr, Acting Manager of Legislative Affairs
Scott Sanchez, Zoning Administrator
Lisa Gibson, Environmental Review Officer
AnMarie Rodgers, Director of Citywide Planning
Laura Lynch, Environmental Planning
Joy Navarrete, Environmental Planning

#### **BOARD of SUPERVISORS**



City Hall
1 Dr. Carlton B. Goodlett Place, Room 244
San Francisco 94102-4689
Tel. No. 554-5184
Fax No. 554-5163
TDD/TTY No. 554-5227

# MEMORANDUM

TO:

Mary Ellen Carroll, Executive Director, Department of Emergency Management

Phil Ginsburg, General Manager, Recreation and Parks Department

Margaret McArthur, Commission Liaison, Recreation and Parks Commission

FROM:

Erica Major, Assistant Clerk

Land Use and Transportation Committee

DATE:

September 26, 2018

SUBJECT:

LEGISLATION INTRODUCED

The Board of Supervisors' Land Use and Transportation Committee has received the following proposed legislation, introduced by Recreation and Parks Department, on September 18, 2018:

## File No. 180886

Ordinance amending Ordinance No. 171-00, which set aside certain real property in Margaret S. Hayward Playground for the Department of Emergency Management ("DEM") for the Combined Emergency Communications Center ("CECC") at 1011 Turk Street, to provide DEM additional real property directly adjacent to the existing CECC and to restore to the Recreation and Park Department certain subsurface real property to the east of the CECC that was previously allocated to DEM; setting aside for DEM an additional portion of Hayward Playground west of the CECC that is currently occupied by two tennis courts for a proposed new DEM building, subject to various terms and conditions, as defined herein; affirming the Planning Department's determination under the California Environmental Quality Act; and making findings of consistency with the General Plan, and the eight priority policies of Planning Code, Section 101.1.

If you have comments or reports to be included with the file, please forward them to me at the Board of Supervisors, City Hall, Room 244, 1 Dr. Carlton B. Goodlett Place, San Francisco, CA 94102 or by email at: erica.major@sfgov.org.

c: Sarah Madland, Recreation and Parks Department

### President, District 10 BOARD of SUPERVISORS



BOS-11, Aides, COB, Deps, Ly Clerk, Bof Clerk, Dep City City Hall

1 Dr. Carlton B. Goodlett Place, Room 244 San Francisco, CA 94102-4689

> Tel. No. 554-7670 Fax No. 554-7674 TDD/TTY No. 544-5227

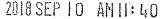
## Malia Cohen

PRESIDENTIAL ACTION	
Date: 10/10/2018	
To: Angela Calvillo, Clerk of the Boa	rd of Supervisors
Madam Clerk, Pursuant to Board Rules, I am hereby:	ب 7.2 ج 7.2
Waiving 30-Day Rule (Board Rule No. 3.23)	
File No.	
Title.	(Primary Sponsor)
☐ Transferring (Board Rule No 3.3)	. ω
File No. 180886	Department (Primary Sponsor)
Title. Ordinance amending Ordinance No. 171-00, which set aside certain real property in Margaret S. Hayward Playground for the Department of	
From: Land Use & Transportation	Committee
To: Budget & Finance	Committee
☐ Assigning Temporary Committee Appoin	ntment (Board Rule No. 3.1)
Supervisor	
Replacing Supervisor	
For: (Date)	(Committee) Meeting
	Malia Cohen, President

139

Board of Supervisors

# RECEIVED BOARD OF SUPERVISORS SAN FRANCISCO





London N. Breed, Mayor Philip A. Ginsburg, General Manager

To:

Angela Calvillo, Clerk of Board of Supervisors

From:

Sarah Madland, SF Recreation and Parks - Policy and Public Affairs

Subject:

Ordinance - Margaret S. Hayward Playground, Conditional Allocation of Real

Property to Department of Emergency Management.

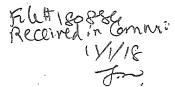
Date:


September 10, 2018

Attached please find the original and 4 copies of the ordinance San Francisco Recreation and Park Department intends to introduce concerning the allocation of real property at Margaret Hayward Playground.


[Margaret S. Hayward Playground - Conditional Allocation of Real Property to Department of Emergency Management]


Ordinance amending Ordinance No. 171-00, which set aside certain real property in Margaret S. Hayward Playground for the Department of Emergency Management ("DEM") for the Combined Emergency Communications Center ("CECC") at 1011 Turk Street, to provide DEM additional real property directly adjacent to the existing CECC and to restore to the Recreation and Park Department certain subsurface real property to the east of the CECC that was previously allocated to DEM; setting aside for DEM an additional portion of Hayward Playground west of the CECC that is currently occupied by two tennis courts for a proposed new DEM building, subject to various terms and conditions; affirming the Planning Department's determination under the California Environmental Quality Act; and making findings of consistency with the General Plan and the eight priority policies of Planning Code Section 101.1.






Margaret Hayward -Property Boundaries Overview 12/06/2017 Existing Aerial Site Plan






Margaret Hayward - Current Property Boundaries

Per Ordinance # 000636, 07/07/2000 DEM Building Boundary (1011 Turk Street) DEM East Boundary, 11,740 SF below street level only & RPD has air rights at street level and above (shaded in yellow)




Margaret Hayward - Proposed Property Boundaries - Phase 1

Square-off' DEM Boundaries to extend from facility footprint which will decrease DEM east boundary and increase DEM south boundary



Margaret Hayward - Proposed Property Boundaries - Phase 2
Increase DEM west boundary contingent on providing a RPD approved new neighborhood location for displaced tennis courts prior to expansion of DEM facilities



Margaret Hayward -Current and Proposed Property Boundaries

Superimposed over existing aerial photo

Current boundaries (yellow)

Proposed Boundary - Phase 1 (black)

ERRERERERER Proposed Boundary - Phase 2 (blue)

