File No.	180282	Committee Iter	n No.	1	
	•	Board Item No.		3	1

COMMITTEE/BOARD OF SUPERVISORS

	AGENDA PACKET CONTENTS LIST							
Committee: Land Use and Transportation Committee Date November 26, 2018								
Board of Sup Cmte Board	pervisors Meeting	D	ate _	DECOMBOR 4 DUS				
	Motion Resolution Ordinance Legislative Digest Budget and Legislative Analyst Youth Commission Report Introduction Form Department/Agency Cover Lette MOU Grant Information Form Grant Budget Subcontract Budget Contract/Agreement Form 126 – Ethics Commission Award Letter Application Public Correspondence	er and/o	r Re	port				
OTHER (Use back side if additional space is needed)								
	PW Order No. 170,937 031198 PLN Ltr 113006 RED Ltr 120215 PW Order No. 187308 030918 Drawing No. A-17-154 Drawing No. A-17-175 Drawing No. Q-20-554 PW Ltr 031418							
Completed		Date		ember (9, 2018				

[Dedication for Public Use - Brewster Street Extension Project]

Ordinance dedicating the Brewster Street extension consisting of improvements on portions of Brewster Street and Martin Avenue in the Bernal Heights neighborhood to public use, declaring this area as shown on official Public Works drawings as open public right-of-way, and designating it for street and roadway purposes; establishing official sidewalk widths, public right-of-way widths, and street grades in connection with the Brewster Street extension; accepting the Brewster Street extension for City maintenance and liability; accepting a Public Works Order recommending dedication and acceptance of Brewster Street extension; authorizing official acts in connection with this Ordinance; affirming the Planning Department's determination under the California Environmental Quality Act; and making findings of consistency with the General Plan, and the eight priority policies of Planning Code, Section 101.1.

NOTE: Unchanged Code text and uncodified text are in plain Arial font.

Additions to Codes are in single-underline italics Times New Roman font.

Deletions to Codes are in strikethrough italics Times New Roman font.

Board amendment additions are in double-underlined Arial font.

Board amendment deletions are in strikethrough Arial font.

Asterisks (* * * *) indicate the omission of unchanged Code subsections or parts of tables.

Be it ordained by the People of the City and County of San Francisco: Section 1. Background and Findings.

(a) In March 1998, Public Works ("PW") completed a project in the Bernal Heights neighborhood that realigned and extended Brewster Street and constructed a new roadway, named Martin Avenue ("the Brewster Street Extension Project"). The Brewster Street Extension Project was built entirely over City property (portions of Assessor's Block 5535, Lots 11-16; Block 5556, Lots 29-30; Block 5557, Lots 16-17; and Block 5635, Lot 23). In PW

Order No. 170,937, approved on March 11, 1998, the City Engineer and the PW Director certified that the Brewster Street Extension Project was completed in accordance with the plans and specifications therefor. A copy of PW Order No. 170,937 is on file with the Clerk of the Board of Supervisors in File No. 180282 and is incorporated herein by reference.

(b) The Planning Department in a letter dated November 30, 2006 (the "Planning Department").

- (b) The Planning Department, in a letter dated November 30, 2006 (the "Planning Department Letter," Planning Department Case No. 2006.1411R), determined that the Brewster Street Extension Project is, on balance, in conformance with the General Plan and the eight priority policies of Planning Code Section 101.1. The Planning Department also found that the Brewster Street Extension Project did not trigger the need for subsequent environmental review pursuant to the California Environmental Quality Act ("CEQA") (California Public Resources Code Sections 21000 et seq.). A copy of the Planning Department Letter is on file with the Clerk of the Board of Supervisors in File No. 180282 and is incorporated herein by reference.
- (c) The Real Estate Division, in a letter dated December 2, 2015, recommended that the City dedicate the portions of City property affected by the Brewster Street Extension Project as public right-of-way. A copy of the Real Estate Division's letter is on file with the Clerk of the Board of Supervisors in File No. 180282 and is incorporated herein by reference.
- (d) In PW Order No. 187308, dated March 9, 2018, including Drawing Nos. A-17-154 for Brewster Street and A-17-175 for Martin Avenue, dated March 8, 2018, and Drawing No. Q-20-554, dated July 19, 2016, the City Engineer and PW Director confirmed that all work on the Brewster Street Extension Project has been constructed in accordance with the plans and specifications therefor and all City codes, regulations, standards, and such improvements are ready for use as public right-of-way. In that PW Order, the PW Director recommended that the Board of Supervisors dedicate the area within the Brewster Street Extension Project to

public use, declare it as open public right-of-way, designate it for street and roadway purposes, and accept it for City maintenance and liability purposes.

- (e) In PW Order No. 187308, the PW Director additionally recommended the establishment of public right-of-way widths, sidewalk widths, and street grades within the Brewster Street Extension Project in accordance with Drawing Nos. A-17-154 and A-17-175, and Drawing No. Q-20-554. Copies of the PW Order and abovementioned Drawings are on file with the Clerk of the Board of Supervisors in File No. 180282 and are incorporated herein by reference.
 - Section 2. Adoptions and Approvals.
- (a) The Board of Supervisors adopts as its own the General Plan and Planning Code Section 101.1 consistency findings in the Planning Department Letter in connection with the Brewster Street Extension Project, and affirms the Planning Department's determination that there is no need for subsequent environmental review.
- (b) The Board of Supervisors has reviewed and approves PW Order No. 187308, including the City Engineer's and PW Director's determinations and recommendations to dedicate the area within the Brewster Street Extension Project to public use (the "Dedication Area"), declare it as open public right-of-way, designate it for street and roadway purposes, and accept it for City maintenance and liability purposes.
- Section 3. Dedication of New Facilities and Assumption of Maintenance and Liability Responsibilities.
- (a) Pursuant to California Streets and Highways Code Section 1806 and San Francisco Administrative Code Section 1.51, and PW Order No. 187308, the Board of Supervisors dedicates the area within the Brewster Street Extension Project to public use (the "Dedication Area"), declares it as open public right-of-way, and designates it for street and roadway purposes.

- (b) The Board of Supervisors accepts the improvements in the Dedication Area for City maintenance and liability purposes, subject to subsection (c) of this Section 3.
- (c) The Dedication Area that the Board of Supervisors has accepted pursuant to subsection (b) is subject to the following: (1) the portions of street being declared as open public right-of-way are from back of sidewalk to back of sidewalk, unless specified otherwise or as shown on the improvement plans; (2) acceptance for City maintenance and liability purposes is from back of curb to back of curb, unless specified otherwise; and (3) sidewalk maintenance is the responsibility of adjacent property owners in accordance with the Public Works Code.

Section 4. Establishment of Public Right-of-Way Widths, Sidewalk Widths, and Street Grades.

- (a) In accordance with the PW Order No. 187308, the Board of Supervisors hereby establishes the official public right-of-way widths for the portions of Brewster Street and Martin Avenue within the Dedication Area as shown on PW Drawing Nos. A-17-154 and A-17-175.
- (b) In accordance with PW Order No. 187308, Board of Supervisors Ordinance No. 1061, entitled "Regulating the Width of Sidewalks," a copy of which is in the Clerk of the Board of Supervisors Book of General Ordinances, in effect May 11, 1910, is hereby amended by adding thereto a new section to read as follows:

Section 1617. The width of sidewalks on Brewster Street and Martin Avenue, between Rutledge Street and Esmeralda Avenue, shall be modified as shown on the Public Works Drawing No. Q-20-554.

(c) The sidewalk widths established by the Board of Supervisors pursuant to subsection (b) of this Section 4 for the portions of Brewster Street and Martin Avenue within the Dedication Area do not obviate, amend, alter, or in any other way affect the maintenance obligations of the adjacent property owners as set forth in the Public Works Code.

- (d) Notwithstanding California Streets and Highways Code Sections 8000 et seq., the Board of Supervisors, in accordance with San Francisco Administrative Code Sections 1.51, shall follow its own procedures for the establishment of street grades. The Board of Supervisors hereby establishes the street grades for the portions of Brewster Street and Martin Avenue within the Dedication Area as set forth in PW Drawing Nos. A-17-154 and A-17-175.
- (e) The Board of Supervisors hereby directs Public Works to revise the Official Public Right-of-Way Widths, Sidewalk Widths, and Street Grades in accordance with this ordinance. Section 5. Authorization for Implementation.

The Mayor, Clerk of the Board of Supervisors, Director of Real Estate, and PW Director are hereby authorized and directed to take any and all actions which they or the City Attorney

may deem necessary or advisable in order to effectuate the purpose and intent of this

ordinance, including, but not limited to, the filing of the ordinance, Drawing Nos. A-17-154 and A-17-175, and Drawing No. Q-20-554, in the Official Records of the City and County of San

Francisco.

Section 6. Effective Date. This ordinance shall become effective 30 days after enactment. Enactment occurs when the Mayor signs the ordinance, the Mayor returns the ordinance unsigned or does not sign the ordinance within ten days of receiving it, or the Board of Supervisors overrides the Mayor's veto of the ordinance.

20

24

25

APPROVED AS TO FORM:

DENNIS J. HERRERA, City Attorney

By:

ANDREW SHEN Deputy City Attorney

n:\legana\as2018\1800348\01255330.docx

LEGISLATIVE DIGEST

[Dedication for Public Use - Brewster Street Extension Project]

Ordinance dedicating the Brewster Street extension consisting of improvements on portions of Brewster Street and Martin Avenue in the Bernal Heights neighborhood to public use, declaring this area as shown on official Public Works drawings as open public right-of-way, and designating it for street and roadway purposes; establishing official sidewalk widths, public right-of-way widths, and street grades in connection with the Brewster Street extension; accepting the Brewster Street extension for City maintenance and liability; accepting a Public Works Order recommending dedication and acceptance of Brewster Street extension; authorizing official acts in connection with this Ordinance; affirming the Planning Department's determination under the California Environmental Quality Act; and making findings of consistency with the General Plan, and the eight priority policies of Planning Code, Section 101.1.

Existing Law

1. Acceptance of City streets

Under California Streets and Highway Code Section 1806, the Board of Supervisors may accept new streets into the City's street system.

2. Official sidewalks

Board of Supervisors Ordinance No. 1061 establishes the official sidewalks in San Francisco. Ordinance No. 1061 is uncodified, but is available in the Clerk of the Board of Supervisors' Book of General Ordinances, on file with the Clerk's Office.

Amendments to Current Law

1. Acceptance of City streets

Exercising the authority granted by California Streets and Highway Code Section 1806, the proposed ordinance would accept an extension of an existing street, Brewster Street, and a new street, Martin Avenue, in the Bernal Heights neighborhood, into the City's street system. As the new roadway was constructed over City property, the proposed ordinance would also dedicate the affected City property to public use, declare it as open public right-of-way, and designate it for street and roadway purposes.

2. Official sidewalks

In connection with the construction of the new streets, Public Works also made sidewalk improvements in the adjacent areas. This legislation would amend Ordinance No. 1061 to reflect these sidewalk improvements along Brewster Street and Martin Avenue.

The legislation would also adopt findings under the California Environmental Quality Act and findings that the legislative actions are consistent with the City's General Plan and eight priority policies of Planning Code Section 101.1.

n:\legana\as2018\1800348\01255358.docx

CITY AND COUNTY OF SAN FRANCISCO DEPARTMENT OF PUBLIC WORKS

ORDER NO.

170,937

CERTIFICATE OF COMPLETION

OWNER: CITY AND COUNTY OF SAN FRANCISCO

CONTRACT TITLE:

Bernal Heights St. Improvements Brewster/Joy Area

CONTRACTOR:

REFERENCE:

A. Ruiz Construction Co.

Spec. No.: 7181E

1615 Courtland Avenue San Francisco, CA 94110

Document No.:

ENEN96000329

Index Code:

DPWEASIF0868

GENERAL STATEMENT OF WORK DONE AND LOCATION:

The work done consisted of demolishing and removing existing pavement, concrete, and subgrade materials; performing earthwork; cold planing existing asphalt concrete wearing surfaces; resurfacing with asphalt concrete wearing surface; constructing asphalt wearing surface on concrete base, concrete sidewalk and concrete curb; constructing concrete paving, concrete driveways, steel post and wood post guardrails; water and sewer replacement; constructing street lighting; constructing concrete caissons and concrete staircase with benches on landings; furnish and install an irrigation system; furnishing and planting trees shrubs, and ground covers; constructing concrete and wood retaining walls; and doing all related and incidental work.

The above work was completed on March 9, 1998 in accordance with the plans and specifications thereof, and to the satisfaction of the Director of Public Works, and the same is hereby accepted as of the date of this order.

RECOMMENDED:

Harlan L. Kelly, Jr.
Deputy Director for Engineering
and City Engineer

VERIFICATION AND APPROVAL

NG IS TRUE AND CORRECT
Primeau, AIA f Public Works
f Pub

\pproved Copies To:
\rder File (2)

Controller

Contractor (signed)

Recorder (signed)

General Construction Services, B.C.M. - 1680 Mission St.

(signed) DPW Contract Administration MIS, B.O.E. - 30 Van Ness Ave.

APPROVED:

March 11, 1998



PLANNING DEPARTMENT

City and County of San Francisco • 1660 Mission Street, Suite 500 • San Francisco, California • 94103-2414

MAIN NUMBER (415) 558-6378 DIRECTOR'S OFFICE PHONE: 558-6411

PHONE: 558-6350 5TH FLOOR

ZONING ADMINISTRATOR

PLANNING INFORMATION PHONE: 558-6377

INFO: 558-6422 INTERNET WEB SITE WWW.SFGOV.ORG/PLANNING

COMMISSION CALENDAR

4TH FLOOR FAX: 558-6426

FAX: 558-6409

MAJOR ENVIRONMENTAL FAX: 558-5991

November 30, 2006

Larry Ritter City and County of San Francisco Real Estate Division 25 Van Ness Avenue, Suite 400 San Francisco, CA 94102

RE:

Case No: 2006.1411R

Change of use—City Property Accepting Existing

Extension of Brewster Street (1996)

Dear Mr. Ritter:

The Department received a request from Mr. Bruce Storrs, dated November 13th, 2006 for a General Plan Referral to accept a change of use for City Property and accept Brewster Street as a City right-of-way. This request for a General Plan Referral is pursuant to Section 4.105 of the Charter and Sections 2A.53 of the Administrative Code. The Department has determined that accepting this existing right-of-way is on balance in-conformity with the General Plan. A case report is included as Attachment 1.

The Brewster Street extension project involves construction of a new roadway in Bernal Hill pursuant to the Department of Public Works Bureau of Engineering plan entitled "Bernal Heights Street Improvements Brewster/Joy Area". This Plan was approved on March 4th, 1996. Work to create the Street extension along Assessor's Block(s)/Lot(s): AB 5535/11, AB 5557/67-17, AB 5556/29-30, and AB 5635/23-24 was completed in the mid-1990's. This General Plan referral merely formalizes the acceptance of this street right-of-way for street and roadway purposes.

The Department has determined that the project is Categorically Exempt from Environmental Review and has no potential for causing a significant effect on the environment, pursuant to the State CEQA Guidelines Section 15061. The project has been reviewed for consistency with the Eight Priority Policies of the Planning Code Section 101.1 and the findings are included as Attachment 2.

Sincerely,

an Macils

Dean Macris Director of Planning

Attachment 1. Staff Report:

Attachment 2. Planning Code Section 101.1 Priority Policies

CC: AnMarie Rodgers, Planning Department

Bruce Storrs, DPW; Robert Hanley, DPW; Barbara Moy, DPW; and Robert Beck, DPW

Attachment 1: CASE REPORT

RE: Case No: 2006.1411R

Change of use—City Property Accepting Existing

Extension of Brewster Street (1996)

Staff Reviewer: AnMarie Rodgers

GENERAL PLAN POLICY FINDINGS

Note: General Plan Elements are in **UPPER CASE BOLD** font. Objectives are in **bold font**, General Plan excerpts are in Regular font and staff comments are in *Italic* font.

TRANSPORTATION ELEMENT

OBJECTIVE 1

MEET THE NEEDS OF ALL RESIDENTS AND VISITORS FOR SAFE, CONVENIENT AND INEXPENSIVE TRAVEL WITHIN SAN FRANCISCO AND BETWEEN THE CITY AND OTHER PARTS OF THE REGION WHILE MAINTAINING THE HIGH QUALITY LIVING ENVIRONMENT OF THE BAY AREA.

The city's first responsibility in the planning and operation of its transportation system is to provide the mobility necessary to its residents in pursuing a wide range of opportunities for work, education, recreation and contact with others.

URBAN DESIGN ELEMENT

POLICY 2.8

Maintain a strong presumption against the giving up of street areas for private ownership or use, or for construction of public buildings.

Street areas have a variety of public values in addition to the carrying of traffic. They are important, among other things, in the perception of the city pattern, in regulating the scale and organization of building development, in creating views, in affording neighborhood open space and landscaping, and in providing light and air and access to properties.

Like other public resources, streets are irreplaceable, and they should not be easily given up. Short-term gains in stimulating development, receipt of purchase money and additions to tax revenues will generally compare unfavorably with the long-term loss of public values. The same is true of most possible conversions of street space to other public uses, especially where construction of buildings might be proposed. A strong presumption should be maintained, therefore, against the giving up of street areas, a presumption that can be overcome only by extremely positive and far-reaching justification.

Summary: The Planning Department finds this proposed project is on balance in-conformity with the General Plan because it would formalize acceptance of this property as an official City Street and thereby give it a high level of protection.

CC: AnMarie Rodgers, Planning Department Bruce Storrs, DPW; Robert Hanley, DPW; Barbara Moy, DPW; and Robert Beck, DPW

Attachment 2: PLANNING CODE SECTION 101.1 FINDINGS

The project is consistent with the Eight Priority Policies of the Planning Code Section 101.1 in that:

- 1. The project would have no adverse effect on neighborhood serving retail uses or opportunities for employment in or ownership of such businesses. Retail does not exist at present. New roadway will provide access to fronting properties.
- 2. The project would have no adverse effect on the City's housing stock or on neighborhood character and has increased accessibility to adjacent properties.
- 3. The project would have no adverse effect on the City's supply of affordable housing.
- 4. The project would not result in commuter traffic impeding Muni transit service or overburdening the streets or neighborhood parking. At present there are no MUNI routes along the project corridor.
- 5. The project would not adversely affect the future employment scope in industrial or service sectors.
- 6. The project would not adversely affect achieving the greatest possible preparedness against injury and loss of life in an earthquake, and would improve community safety.
- 7. The project would have no adverse effect on landmarks or historic buildings.
- 8. The project would have no adverse effect on parks and open space or their access to sunlight and vistas.



Edwin M. Lee, Mayor Naomi M. Kelly, City Administrator



John Updike Director of Real Estate

December 2, 2015

Mohammad Nuru
Director
San Francisco Public Works
City Hall, Room 348
1 Dr. Carlton B. Goodlett Place
San Francisco, CA 94102

RE: Portions of Assessor's Block 5535, Lots 011-16; Block 5557, Lots 016-17; Block 5556, Lots 028-30; Block 5635, Lots 23-24

Dear Mr. Nuru:

The Brewster Street extension project involved the realignment and construction of a portion of new roadway in Bernal Heights. Construction of the street extension was completed in 1998. As set forth in the Director of Planning's November 30, 2006 letter and its attachments, the Planning Department determined that the dedication will be consistent with CEQA and the Project is Categorically Exempt from Environmental Review and has no potential for causing a significant effect on the environment. The Planning Department also found that the dedication is consistent with the Eight Priority Policies of the Planning Code Section 101.1 and is on balance and in conformity with the General Plan.

In light of the above and the current use of the street extension, I recommend the City accept the right-of-way dedications of portions of Assessor's Block 5535, Lots 011-16; Block 5557, Lots 016-17; Block 5556, Lots 028-30; and Block 5635, Lots 23-24.

Respectfully,

John Updike

Director of Real Estate

City and County of San Francisco

San Francisco Public Works

Office of the City and County Surveyor
1155 Market Street, 3rd Floor
San Francisco, Ca 94103
(415) 554-5827
www.SFPublicWorks.org



Mark Farrell, Mayor Mohammed Nuru, Director

Bruce R. Storrs, City and County Surveyor

Public Works Order No: 187308

Determination to recommend the formal dedication and acceptance of the realigned portion of Brewster Street, and Martin Avenue, being portions of City owned property located at: a) Assessor's Block 5535 Lots 11, 12, 13, 14, 15, and 16; and, b) Assessor's Block 5556 Lots 29, and 30; and, c) Assessor's Block Number 5557 Lots 16, and 17; and, d) Assessor's Block 5635 Lot 23.

WHEREAS, The Brewster Street extension project involved the realignment of Brewster Street, and the construction of a portion of new roadway in Bernal Heights to be dedicated as public right-of-way and named Martin Avenue (the Dedication Areas); and,

WHEREAS, In DPW Order 170,937, dated March 11, 1998, a Certificate of Completion was issued, stating that, (a) all work has been inspected and were certified as complete on March 9th, 1998 and that the road has been constructed in accordance with the Plans and Specifications and all City codes, regulations, standards, and that such improvements are ready for their intended use, (b) is recommended for formal acceptance of street grades, and sidewalk widths; and,

WHEREAS, The Planning Department, in a letter dated November 30, 2006 determined that the realignment of Brewster Street, and the street opening of Martin Avenue, are in conformance with the General Plan consistency findings of Case No. 2006.1411R, the eight priority policies of Planning Code Section 101.1, and the contemplated actions do not trigger the need for subsequent environmental review pursuant the California Environmental Quality Act (CEQA) (California Public Resources Code Sections 21000 et seq.); and

WHEREAS, The Real Estate Division, in a letter dated December 2, 2015, recommended that the City accept the right-of-way offers of dedication of portions of City owned property; and

WHEREAS, The Department sent notice of the proposed street dedication, draft drawings, and a PW referral letter to the Department of Technology, San Francisco Municipal Transportation Agency, AT&T, Sprint, San Francisco Fire Department, San Francisco Water Department, Pacific Gas and Electric ("PG&E"), Bureau of Light, Heat and Power, Bureau of Engineering, Department of Parking and Traffic, Utility Engineering Bureau, and the Public Utility Commission ("PUC"). No utility company or agency objected to the proposed dedication; and

WHEREAS, the official grades and alignment of Brewster Street is more particularly shown on PW drawing A-17-154, dated March 8, 2018, and titled "MAP SHOWING THE OPENING OF BREWSTER STREET"; and,



San Francisco Public Works
Making San Francisco a beautiful, livable, vibrant, and sustainable city.

WHEREAS, the official grades and alignment of Martin Avenue is more particularly shown on PW drawing A-17-175, dated March 8, 2018, and titled "MAP SHOWING THE OPENING OF MARTIN AVENUE"; and

WHEREAS, PW drawing No. Q-20-554, dated July 19, 2016 titled "OFFICIAL SIDEWALK WIDTHS ON BREWSTER ST. AND MARTIN AVE. BETWEEN RUTLEDGE ST. AND ESMERALDA AVE", provides details of the new sidewalk alignment; and

NOW THEREFORE BE IT ORDERED THAT,

The Director approves all of the following documents either attached hereto or referenced herein:

- 1. Ordinance to dedicate the Dedication Area:
- 2. Drawing A-17-154, "MAP SHOWING THE OPENING OF BREWSTER STREET"
- 3. Drawing A-17-175, "MAP SHOWING THE OPENING OF MARTIN AVENUE"
- 4. Drawing Q-20-554, "OFFICIAL SIDEWALK WIDTHS ON BREWSTER ST. AND MARTIN AVE. BETWEEN RUTLEDGE ST. AND ESMERALDA AVE"

The Director recommends that the Board of Supervisors move forward with the legislation to dedicate and accept said Dedication Area and to approve all of the maps listed above.

The Director recommends the Board of Supervisors approve all actions set forth herein and heretofore taken by the Officers of the City with respect to this vacation. The Director further recommends the Board of Supervisors authorize the Mayor, Clerk of the Board, Director of Property, County Surveyor, and Director of Public Works to take any and all actions which they or the City Attorney may deem necessary or advisable in order to effectuate the purpose and intent of this Ordinance.

Attachments:

- 1. Ordinance to dedicate the Dedication Area;
- 2. Drawing A-17-154, "MAP SHOWING THE OPENING OF BREWSTER STREET"
- 3. Drawing A-17-175, "MAP SHOWING THE OPENING OF MARTIN AVENUE"
- 4. Drawing Q-20-554, "OFFICIAL SIDEWALK WIDTHS ON BREWSTER ST. AND MARTIN AVE. BETWEEN RUTLEDGE ST. AND ESMERALDA AVE"

3/9/2018

3/9/2018

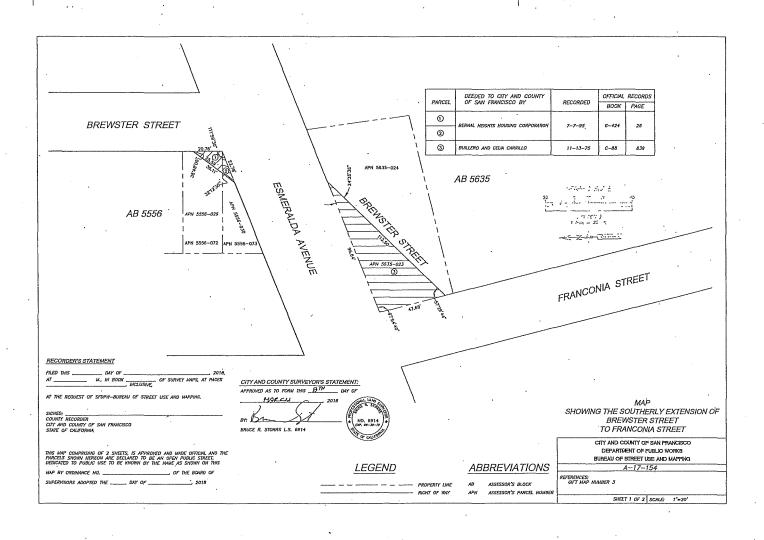
X Bruce R. Storrs

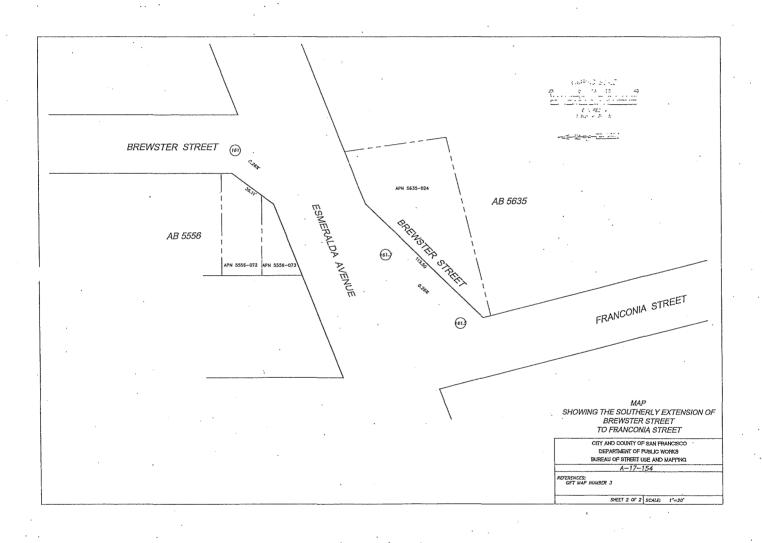
Storrs, Bruce
City and County Surveyor
Signed by: Storrs, Bruce

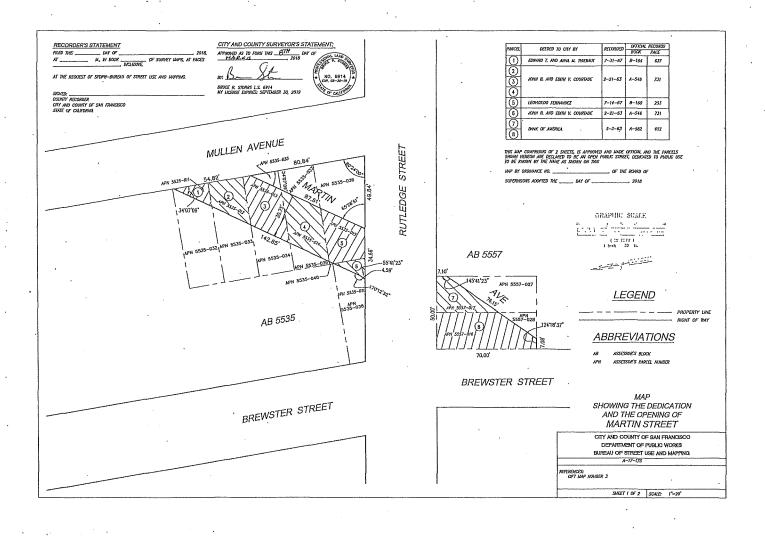
X Edgar Lopez

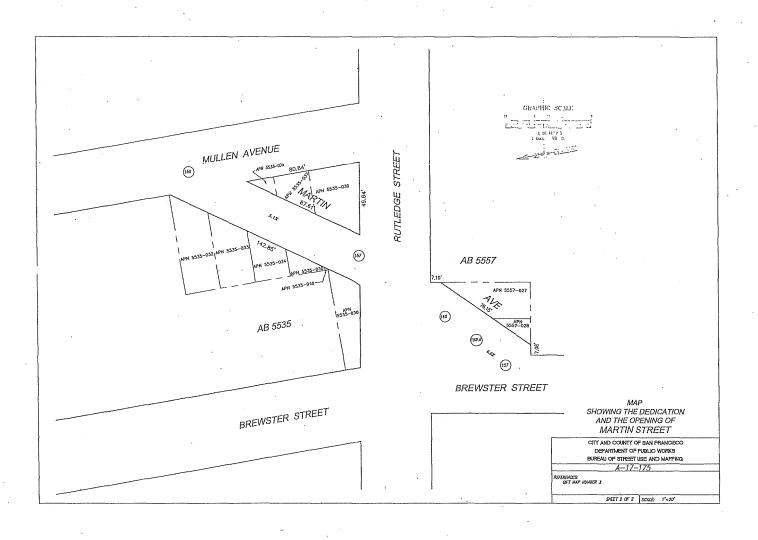
Nuru, Mohammed Director Signed by: Lopez, Edgar

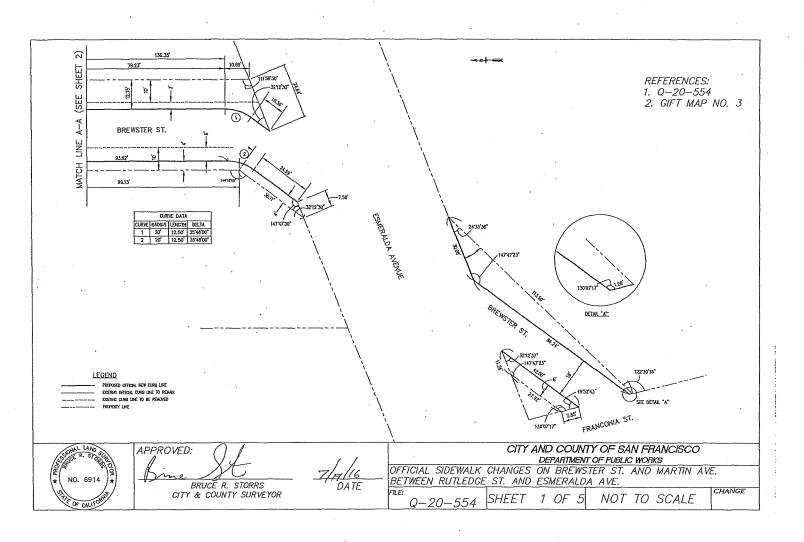


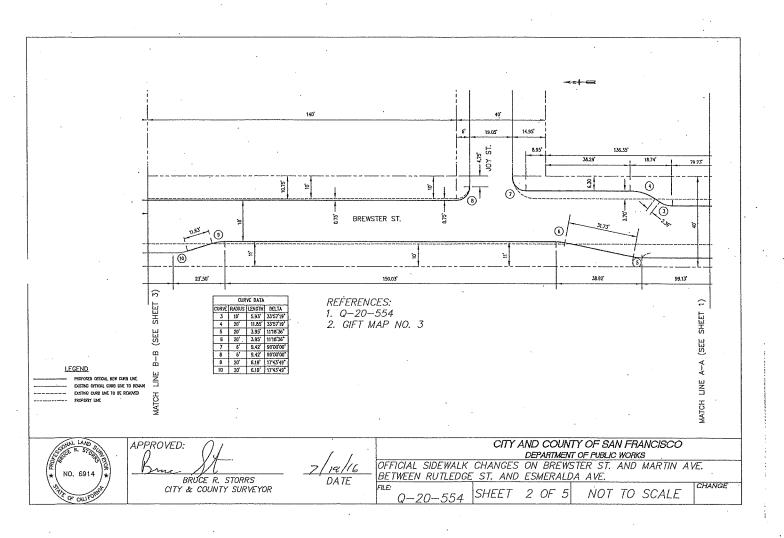


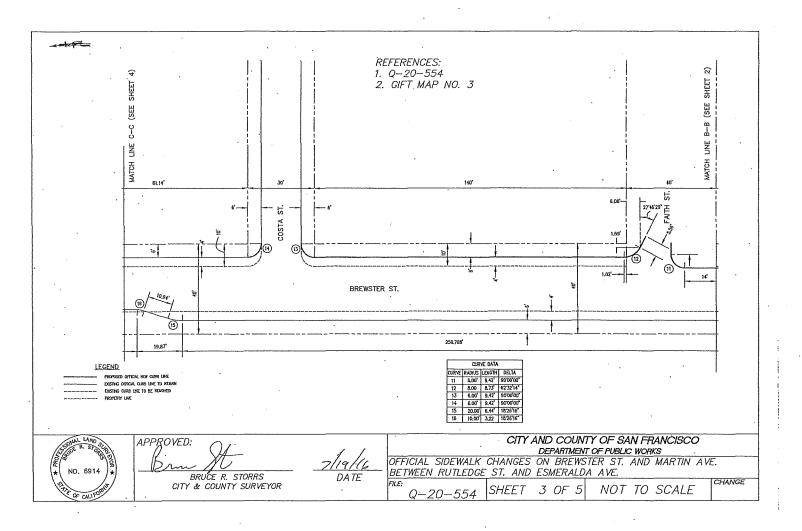


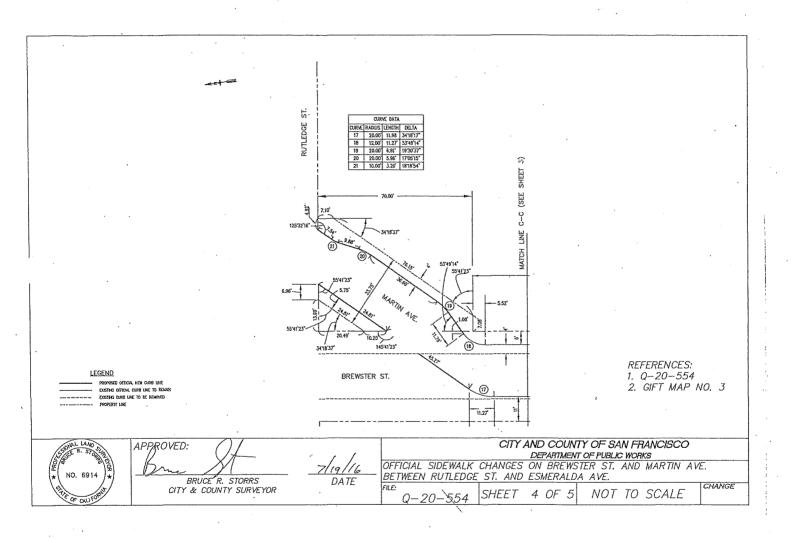


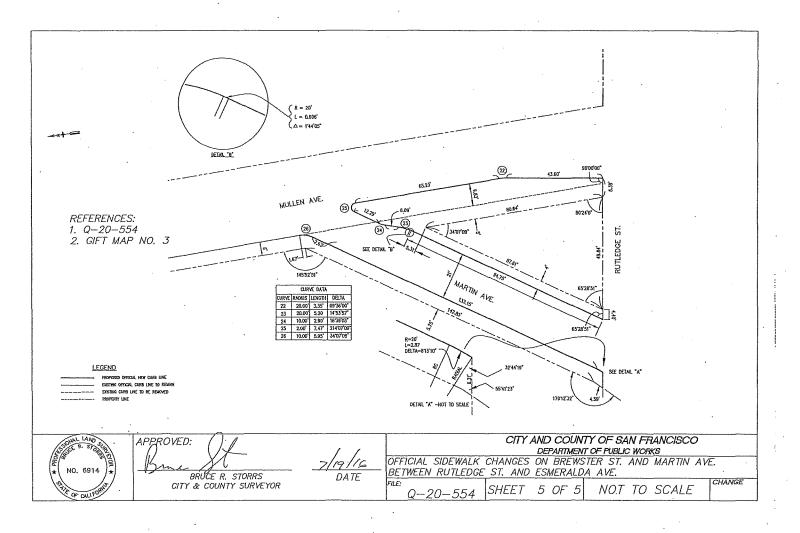














London Breed Acting Mayor

Mohammed Nuru

Jerry Sanguinetti Bureau of Street Use & Mapping Manager

Bruce R. Storrs P.L.S. City and County Surveyor

Bureau of Street Use & Mapping 1155 Market St., 3rd floor San Francisco, CA 94103 tel (415) 554-5827

sfpublicworks.org facebook.com/sfpublicworks twitter.com/sfpublicworks March 14, 2018

Ms. Angela Calvillo 1 Dr. Carlton B. Goodlett Place City Hall, Room 244 San Francisco, Ca. 94102-4689 2010 MAR 14 AM II: 57

Ms. Calvillo,

On behalf of Public Works I would like to submit the attached legislation dedicating the Brewster Street extension consisting of improvements on portions of Brewster Street and Martin Avenue in the Bernal Heights neighborhood to public use, declaring this area as shown on official Public Works drawings as open public right-of-way, and designating it for street and roadway purposes; establishing official sidewalk widths, public right-of-way widths, and street grades in connection with the Brewster Street extension; accepting the Brewster Street extension for City maintenance and liability; accepting a Public Works Order recommending dedication and acceptance of Brewster Street extension; authorizing official acts in connection with this ordinance; affirming the Planning Department's determination under the California Environmental Quality Act; and making findings of consistency with the General Plan and the eight priority policies of Planning Code, Section 101.1.

The following items are attached:

- 1. Ordinance signed by the city attorney's office (original plus 2 copies)
- 2. Legislative Digest (3 copies)
- 3. Public Works Map A-17-154
- 4. Public Works Map A-17-175
- 5. Q-map Q-20-554
- 6. General plan approval 2006.1411R
- 7. Certificate of Completion PW Order 170,937
- 8. PW Order 187,308
- 9. Real Estate Department letter dated 12/02/2015

Electronic versions of the attached documents have been submitted via email.

Thank you for your time.

Javier Rivera, P.E.

Associate Engineer and Project Manager Assistant

Office of the City & County Surveyor