File No.: <u>190467</u>	Committee Item No.:	_1	•
	Board Item No.:	9	

	COMMITTEE/BOARD (OF SUPERVISORS
	AGENDA PACKET C	ONTENTS LIST
	Land Use and Transportation Copervisors Meeting	omm. Date: May 13, 2019 Date: MAY 31, 2019
Cmte Board	Motion Resolution Ordinance Legislative Digest Budget and Legislative Analyst Youth Commission Report Introduction Form Department/Agency Cover Lett MOU Grant Information Form Grant Budget Subcontract Budget Contract/Agreement Form 126 – Ethics Commission Award Letter Application Public Correspondence	er and/or Report
OTHER NO STATE OF THE STATE OF	Management District Plan - Ma Engineer's Report - March 15, DRAFT Affidavit of Identification DRAFT Balloting Documents OEWD Memo - April 30, 2019 Yes and No Petitions Urban Place Memo - April 26,	arch 2019 2019 on 2019
Completed Completed		Date: May 9, 2019 Date: 5 6 704

5

9

12

14

25

[Resolution of Intention - Renewal and Expansion - Civic Center Community Benefit District]

Resolution declaring the intention of the Board of Supervisors to renew and expand a property-based business improvement district known as the "Civic Center Community Benefit District" and levy a multi-year assessment on all parcels in the District; approving the management district plan, engineer's report, and proposed boundaries map for the District; ordering and setting a time and place for a public hearing of the Board of Supervisors, sitting as a Committee of the Whole, on July 16, 2019, at 3:00 p.m.: approving the form of the Notice of Public Hearing and Assessment Ballot Proceeding, and Assessment Ballot; directing environmental findings; and directing the Clerk of the Board of Supervisors to give notice of the public hearing and balloting, as required by law.

WHEREAS, The Property and Business Improvement District Law of 1994 (California Streets and Highways Code, Sections 36600 et seg., "1994 Act"), authorizes cities to establish property and business improvement districts within business districts to promote the economic revitalization and physical maintenance of such business districts; and

WHEREAS, Section 36603 of the 1994 Act recognizes the authority of Charter cities to adopt ordinances providing for different methods of levying assessments for similar or additional purposes from those set forth in the 1994 Act; and

WHEREAS, Article 15 of the San Francisco Business and Tax Regulations Code ("Article 15") augments certain procedural and substantive requirements relating to the formation of property and business improvement districts and the assessments on real property or businesses within such districts; and

WHEREAS, The 1994 Act and Article 15 authorize the City to levy and collect assessments on real property within such districts for the purpose of providing improvements and promoting activities and property-related services that specially benefit parcels of real property located within such districts; and

WHEREAS, Article XIIID of the California Constitution and Section 53753 of the California Government Code impose certain procedural and substantive requirements relating to assessments on real property; and

WHEREAS, The 1994 Act and Article 15 impose additional procedural and substantive requirements relating to assessments on real property within a proposed property and business improvement district, also known as a community benefit district ("CBD"); and

WHEREAS, The Board of Supervisors finds that the property-related services, activities and improvements to be funded with assessments on real property within the proposed district will confer special benefits on the assessed properties over and above the general benefit to the public at large from such services, activities and improvements; and

WHEREAS, The property owners who will pay 30% or more of the total amount of assessments on properties within the proposed district signed and submitted to the Clerk of the Board of Supervisors a petition ("Petition") requesting that the Board of Supervisors renew and expand the property-based community benefit district known as the "Civic Center Community Benefit District," and levy assessments on properties located in the proposed district to fund property-related services, activities, and improvements within the district; and

WHEREAS, A Management District Plan entitled "Civic Center Community Benefit District Management Plan" ("Management District Plan") containing information about the proposed district and assessments required by Section 36622 of the 1994 Act, including but not limited to a map showing all parcels located in the district, a description of the boundaries of the district, the name of the district, the amount of the proposed assessment for each

parcel, the total annual amount chargeable to the entire district, the duration of the payments, the property-related services, activities and improvements to be funded by the assessments for each year and the maximum cost thereof, the method and basis upon which the assessments are calculated in sufficient detail to allow each property owner to calculate the amount of the assessment to be levied against his or her property, a statement that no bonds will be issued, the time and manner of collecting the assessments, and a list of the properties to be assessed (including assessor parcel numbers), is on file with the Clerk of the Board of Supervisors in File No. 190467, which is hereby declared to be a part of this Resolution as if set forth fully herein; and

WHEREAS, A detailed engineer's report supporting the assessments within the proposed district, prepared by John G. Egan, California Registered Professional Engineer No. 14853, entitled "Civic Center Community Benefit District Engineer's Report" ("Engineer's Report") is on file with the Clerk of the Board of Supervisors in File No. 190467, which is hereby declared to be a part of this Resolution as if set forth fully herein; and

WHEREAS, A Proposed Boundaries Map, submitted pursuant to California Streets and Highways Code, Section 3110, is on file with the Clerk of the Board of Supervisors in File No. 190467, which is hereby declared to be a part of this Resolution as if set forth fully herein; now, therefore, be it

RESOLVED, That the Board of Supervisors declares as follows:

Section 1. Pursuant to Section 36621(a) of the 1994 Act and Article 15, the Board of Supervisors declares its intention to renew and expand the property and business improvement district known as the "Civic Center Community Benefit" ("District") for a period of fifteen and one half (15 1/2) years, and to levy and collect assessments against all parcels of real property in the District for fifteen of those years, commencing with fiscal year ("FY") 2019-2020, subject to approval by a majority of the property owners in the District who cast

assessment ballots, which ballots shall be weighted according to the proportional financial obligations of the affected properties. No bonds will be issued. District operations are expected to commence on or about January 1, 2020, following collection of the assessments for FY2019-2020 and disbursement of the assessment proceeds to the nonprofit owners' association that will administer the property-related services, activities and improvements in the District pursuant to Section 36651 of the 1994 Act and a written agreement with the City.

Section 2. Nonpayment of assessments will have the same lien priority and delinquent payment penalties and be subject to the same enforcement procedures and remedies as the ad valorem property tax. All delinquent payment of assessments will be subject to interest and penalties. The City Treasurer and Tax Collector will enforce imposition of interest and penalties and collection of assessments pursuant to the 1994 Act, Article 15 and the San Francisco Business and Tax Regulation Code Article 6, as each may be amended from time to time.

Section 3. The Board of Supervisors hereby approves the Management District Plan and Engineer's Report, including the estimates of the costs of the property-related services, activities and improvements set forth in the plan, and the assessment of said costs on the properties that will specially benefit from such services, activities and improvements. The Clerk of the Board shall make the Management District Plan, Engineer's Report and other documents related to the District and included in the record before the Board of Supervisors available to the public for review during normal business hours, Monday through Friday 8:00 a.m. through 5:00 p.m., excluding legal holidays.

Section 4. The Board of Supervisors hereby approves the Proposed Boundaries Map showing the boundaries of the District. The proposed District contains approximately 773 identified parcels located on approximately 43 whole or partial blocks.

Specifically, the exterior District boundaries are:

- Golden Gate Avenue and Turk Street to the North
- Market Street to the South
- 7th Street to the East.
- Gough Street to the West

Reference should be made to the detailed maps and the lists of parcels identified by Assessor Parcel Number that are contained in the Management District Plan, in order to determine which specific parcels are included in the Civic Center Community Benefit District.

Section 5. A public hearing on the renewal and expansion of the District, and the levy and collection of assessments starting with FY2019-2020 and continuing through FY2033-2034, shall be conducted before the Board of Supervisors sitting as a Committee of the Whole on July 16, 2019 at 3:00 p.m., or as soon thereafter as the matter may be heard in the Board's Legislative Chamber, Second Floor, City Hall, 1 Dr. Carlton B. Goodlett Place, San Francisco, California, 94102. At this public hearing, the Board of Supervisors will hear public testimony regarding the proposed formation of the District, assessments, and boundaries of the District, including testimony from all interested persons for or against renewal and expansion of the District, the extent of the District, the levy of the assessments, the furnishing of specific types of property-related services, improvements and activities, and other matters related to the District. The Board of Supervisors may waive any irregularity in the form or content of any written protest, and at the public hearing may correct minor defects in the proceedings. All protests submitted by affected property owners and received prior to the conclusion of the public testimony portion of the public hearing shall be tabulated to determine whether a majority protest exists.

Section 6. The Board of Supervisors hereby approves the form of the Notice of Public Hearing and Assessment Ballot Proceeding, and Assessment Ballot, which are on file with the

Clerk of the Board of Supervisors in File No. 190467; which are hereby declared to be a part of this Resolution as if set forth fully herein.

Section 7. The proposed property-related services, improvements and activities for the District include a Clean and Safe program, a Marketing program, and Administration.

Clean, Safe, Activation: Clean, Safe, Activation includes, but is not limited to sidewalk cleaning, sidewalk pressure washing, trash collection, graffiti removal, landscape maintenance, a safe team, a security camera program, oversight of the Civic Center Plaza café kiosk, daily setup tables, chares, and games in Civic Center Commons, and programs and events such as markets, public art installations, musical performances, block parties, recreational activities, and the annual Holiday Tree Lighting.

Marketing/Communication: Marketing includes, but is not limited to, destination marketing, branding, events, media relations, website, district stakeholder outreach, and social media.

Administration/Contingency/City Fees: Administration/Contingency/City Fees includes, but is not limited to, a professional staff to properly manage programs, communicate with stakeholders, to provide leadership, and represent the community with one clear voice. Also included are office expenses, professional services, organizational expenses such as insurance, the cost to conduct a yearly financial review, and other services related to organizational activities.

Section 8. Within the area encompassed by the proposed District, the City currently provides services at the same level provided to other similar areas of the City. It is the intent of the Board of Supervisors to continue to provide the area encompassed by the District with the same level of services provided to other similar areas of the City; formation of the District will not affect the City's policy to continue to provide the same level of service to the areas

encompassed by the District as it provides to other similar areas of the City during the term of the District.

Section 9. The annual total assessments proposed to be levied and collected for the first year of the District (FY2019-2020) is estimated to be \$3,240,387.14. The amount of the total annual assessments to be levied and collected for years two through fifteen (FYs 2020-2021 through 2033-2034) may be increased from one year to the next by 5%. Assessments may also increase based on development in the District. The determination of annual adjustments in assessment rates will be subject to the approval of the Civic Center Community Benefit District Owners' Association.

Section 10. Environmental Findings. Following the approval of this Resolution, the Planning Department shall determine whether the actions contemplated in this Resolution are in compliance with the California Environmental Quality Act (California Public Resources Code, Sections 21000 et seq.), and respond in writing to the Clerk of the Board of Supervisors prior to the Board's public hearing on the renewal and expansion of the District on July 16, 2019 at 3:00 p.m.

Section 11. The Clerk of the Board is directed to give notice of the public hearing as provided in California Streets and Highways Code, Section 36623, California Government Code, Section 53753, California Constitution Article XIIID, Section 4, San Francisco Charter, Section 16.112, and San Francisco Administrative Code, Section 67.7-1.


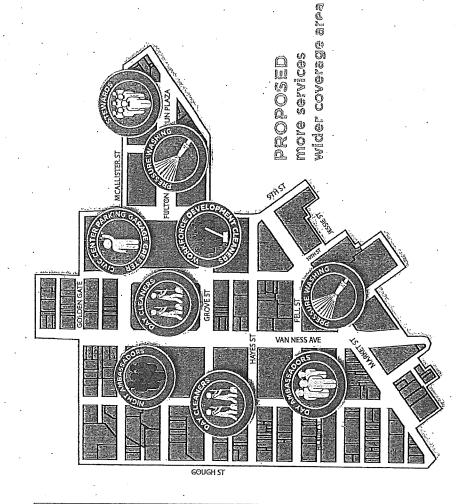


Photo: SF Travel + Mooncricket Films LLC

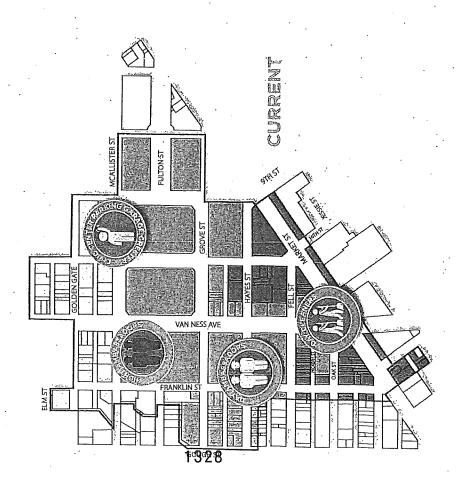
1 Civic Center

Community Benefit District


May ni adment



Renewal Service Comparison









CIVIC Center Community Benefit District







ACTIVATION







Budget to be assessed

2020 BUDGET

Budget Item	2020) Budget	Total	Percent
	Zone 1	Zone 2	Combined	Budget
Clean, Safety & Activation	\$ 1,270,128.00	\$ 1,313,640.00	\$ 2,583,768.00	76%
Marketing & Communication Obligations	\$ 125,000.00	\$ 125,000.00	\$ 250,000.00	7%
Administration & Contingency	\$ 260,000.00	\$ 310,000.00	\$ 570,000.00	17%
Total Budget	\$ 1,655,128.00	\$ 1,748,640.00	\$ 3,403,768.00	100%
General Benefit	4.8%	6	\$ 163,380.86	



\$ 3,240,387.14

MORE CLEANING HOURS









Community Benefit District

MOIDEDAND EVENING AND EXESSANDIO







CIVIC CENTER Community Benefit District


同<u>周</u> 1333


GARAGE GREETER CONTINUATION















MORE FREE PROGRAMMING








WEDNESDAY


DECEMBER 5, 2018 | SPM-7PM


COME FOR AN EVENING FEATURING MUSICAL PERFORMANCES.


SLIDAY FOOD AND BEVERAGES A TOY GIVEAWAY, ICE SKATING

THANKITES DAD WAT CIVIC CENTER PLAZA AND MIGH MORE





























1 Civic Center

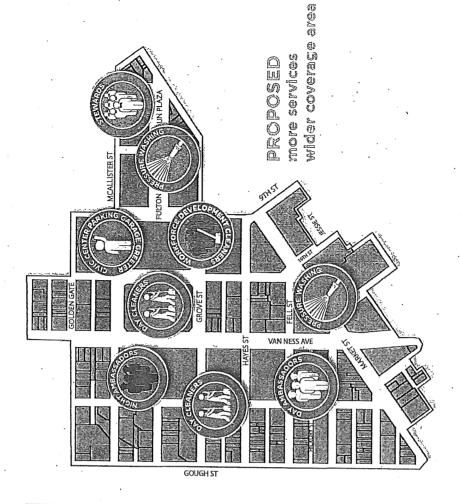
Community Benefit District

DISPATCH

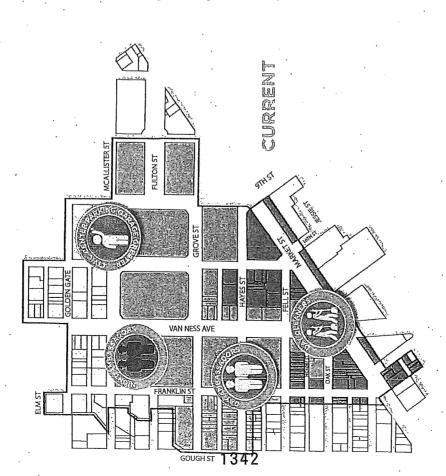
Phone (415) 781-4700

Text or Email dispatch@sfciviccenter.org







Renewal Service Comparison




HELEN DILLER PLAYGROUND & BI-RITE CAFE KIOSK




Helen Diller Playground



Bi-Rite Café Kiosk



Kids playing in the park on a summer afternoon




Evening in Civic Center


CIVIC CENTER COMMONS: Stewardship + Daily Activation




Downtown Streets Team Cleaning Crews



Daily Tables and Chairs




Hunters Point Family (Urban Alchemy) Stewardship




Games (Corn Hole, Jenga, Chess, etc.)


PUBLIC ART



Sui Sui Ping An



Knitting the Commons



Here Now:
Holocaust Remembrance
Exhibition "Lest We forget"
Installed at Civic Center Plaza
April 17 through May 19


FREE EVENTS



Civic Center Commons Block Parties (3rd Thursday)




Civic Center Commons Block Parties (1st Sundays)




Holiday Tree Lighting

Civic Center Commons 2019 Priority Projects




Street Soccer on Fulton Street



Expanded Markets in UN Plaza



UN Plaza Fountain Activation



New Exploratorium Installation at SFPL (Larkin side of building)

Civic Center Community Benefit District Management District Plan

For
A Property-Based
Community Benefit District
In the City and County of San Francisco

March 2019

Prepared By Urban Place Consulting Group, Inc.

Prepared pursuant to the State of California Property and Business Improvement District Law of 1994 as amended and augmented by Article 15 of the San Francisco Business and Tax Regulations Code and Article XIIID of the California Constitution to create a property-based business improvement district

Table of Contents

For the Civic Center Community Benefit District (District) San Francisco, California

CONTENTS

Section Number	Page Number
1. Management District Plan Summary	3 - 6
Civic Center Community Benefit District Boundaries	7 - 8
3. District Improvement and Activity Plan	9 - 11
4. Assessment Budget	12 - 16
5. Assessment Methodology	16 - 30
6. Governance	31
7. Implementation Timetable	31
8. Assessment Roll	32
Attachment	
A. Engineer's Report	

Section 1 Management District Plan Summary

The name of the property-based Community Benefit District is the Civic Center Community Benefit District ("Civic Center CBD"). The Civic Center CBD is being renewed and expanded pursuant to the California Constitution and the Property and Business Improvement District Law of 1994, as amended and augmented by Article 15 of the San Francisco Business and Tax Regulations Code.

Developed by the Civic Center Renewal Steering Committee, the Civic Center CBD Management District Plan describes how the renewed and expanded Civic Center CBD will improve and convey special benefits to assessed parcels located within the Civic Center CBD The Civic Center CBD will provide activities consisting Clean/Safe/Activation/Beautification, Marketing/Communication, and Administration. Each of these programs is designed to meet the goals of the Civic Center CBD; to improve the safety of each individual assessed parcel within the Civic Center CBD, to increase building occupancy and lease rates, to encourage new business development, and attract ancillary businesses and services for assessed parcels within the Civic Center CBD.

Location	The District will be located in the Civic Center area of the City. The Civic Center CBD consists of approximately 43 whole or partial blocks and approximately 773 parcels. The District will generally be bounded by Golden Gate Avenue and Turk Street to the North, Market Street to the South, 7th Street to the East, and Gough Street to the West. A boundary map is provided in Section 2 of this report, which shows the specific boundaries and parcel frontages to be included in the District.
Boundary	See Section 2, page 7 and map, page 8.
Improvements, Activities,	The Civic Center CBD will finance activities and
Services	improvements that will be provided directly to the assessed
	parcels, to improve the District's environment in the following
	ways:
	Clean, Safe, Activation
	Clean Program to implement programs that may consist of,
,	but are not limited to, the following:
	- Sidewalk & gutter sweeping
	 Sidewalk pressure washing Graffiti & handbill removal
	- Trash Cans
	- Trash removal
	A Civic Center CBD Safe Program to implement programs
	that may consist of, but are not limited to, the following:
	- Stewards & Ambassadors
	- Garage Greeter Program

- Security Camera Program
- Public Space Activation
- Improved District Amenities

An Activation Program to increase the use and feeling of safety in the District that may consist of, but not limited to the following:

- Market Vending Programs
- Art Programs
- Performance Programs
- Games
- Food Vending Program

Marketing/Communication

Programs may consist of, but are not limited to, the following:

- Destination Marketing
- Branding
- Events
- Media Relations
- Website
- Social Media
- District Stakeholder Outreach

Administration/Contingency

Administrative staff oversees the Civic Center CBD's services, which are delivered seven days a week.

An operating reserve is budgeted as a contingency for any payment of delinquencies, uncollectible assessments, Community Benefit District establishment and/or renewal efforts, and/or unforeseen budget adjustments.

	В	u	a	g	е	t	
--	---	---	---	---	---	---	--

EXPENDITURES	TOTAL BUDGET	% of Budget
Clean/Safe/Activation	\$2,583,768.00	75.91%
Marketing/Communication	\$250,000.00	7.34%
Administration/Contingency	\$570,000.00	16.75%
Total Expenditures	\$3,403,768.00	100.00%

	REVENUES		
	Assessment Revenues	\$3,240,387.14	95.20%
	Other Revenues (1)	\$163,380.86	4.80%
	Total Revenues	\$3,403,768.00	100.00%
	·		
Method of Financing	Levy of assessments upon real property that specially benefit from improvements and activities.		
Assessments	The costs are funded through annual assessments that are allocated among the parcels based on the special benefit to each parcel. Three property assessment variables, lot square footage, building square footage, and linear front footage, will be used in the calculation. Additionally, three land use considerations are also factored in as assessment variables, commercial/office/cultural, residential, and educational/religious. Estimated annual maximum assessment rates for the first year of the district follow:		

Zone 1

Land Use Type (1)	Rate per Front ft		Rate per Lot sq ft
Commercial, Office, Cultural	\$15.24399	\$0.05217	\$0.21773
Residential	\$15.24399	\$0.05217	\$0.21773
Educational, Philanthropic, Religious, Charitable	\$10.16266	\$0.03478	\$0.14515

Zone 2

Land Use Type (1)			Rate per Lot sq ft
Commercial, Office, Cultural	\$36.12826	\$0.12364	\$0.51601
Residential	\$36.12826	\$0.12364	\$0.51601
Educational, Philanthropic, Religious, Charitable	\$24.08550	\$0.08243	\$0.34401

Benefit Zones	In addition to parcel characteristics and land use types, location also plays a role in determining special benefit. Two distinct areas within the proposed boundary of the District have been identified that will experience the Improvements to differing degrees and therefore will receive different levels of special benefit.
Assessment Increases	Assessment rates may increase by up to 5% per year. The determination of annual adjustments in assessment rates will be subject to the approval of the Civic Center CBD Owners' Association. In addition, individual parcel assessments may be updated as those parcels change (e.g., increased square footage due to development).
City Services	The City and County of San Francisco has established and documented the base level of pre-existing City services. The Civic Center CBD will not replace any pre-existing general City services.
Collection	District assessments appear as a separate line item on the San Francisco City and County property tax bills.
District Governance	The City may contract with the existing Civic Center CBD Owners' Association or another non-profit Owners' Association to provide the day-to-day operations and carry out the services as provided for in this Management District Plan.
District Formation	District formation requires submission of favorable petitions signed by property owners representing at least 30% of total assessments to be paid. Petitions are submitted to the San Francisco Board of Supervisors. If the 30% threshold is met, the City will conduct further hearings and mail ballots to all District property owners and 50% of ballots returned, as weighted by assessments to be paid, must be in favor of the District in order for the Board of Supervisors to consider approval.
Duration	The Civic Center CBD will have a 15-year life beginning January 1, 2020 and ending December 31, 2034.

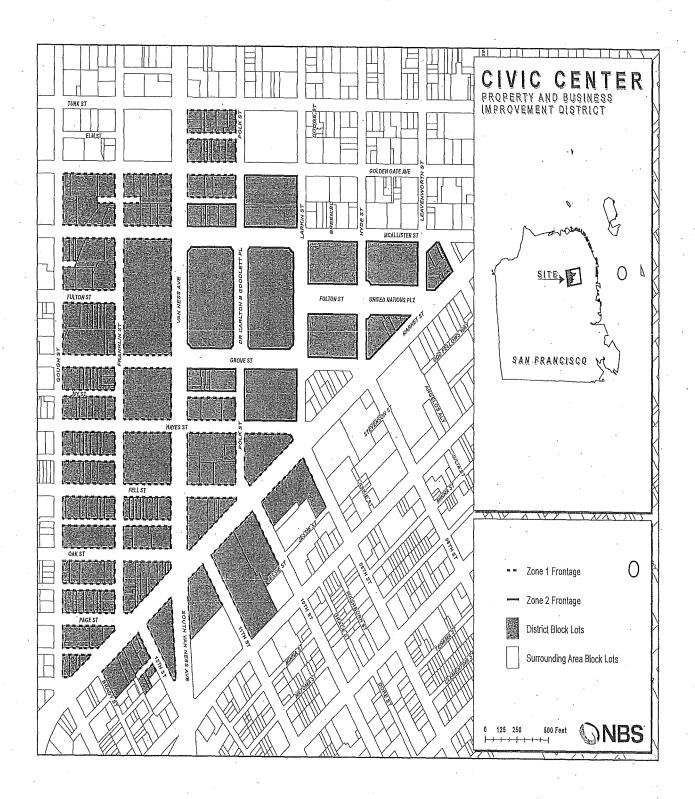
Section 2 Civic Center CBD Boundaries

The District will be located in the Civic Center area of the City. The Civic Center CBD consists of approximately 43 whole or partial blocks and approximately 773 parcels. The District will generally be bounded by:

- Golden Gate Avenue and Turk Street to the North,
- Market Street to the South,
- 7th Street to the East, and
- Gough Street to the West.

A boundary map is provided on page 8 of this report, which shows the specific boundaries and parcel frontages to be included in the District.

The Civic Center CBD boundaries are illustrated by the map on page 8



Section 3 Improvements

Process to Establish the Improvement and Activity Plan

In the summer and fall of 2018, the Renewal Steering Committee initiated a series of meetings to discuss renewing the Community Benefit District so that the City could levy further assessments to fund enhanced improvements and activities. The primary needs as determined by the parcel owners were: cleaning, safety, activation/beautification, marketing/communication, and administration. All of the services to be provided, such as the cleaning work provided by the Clean Team, are services that are over and above the City's baseline of services and are not provided by the City.

Due to their unique nature of focusing on the particular needs of each assessed parcel within the Civic Center CBD, these special services provide particular and distinct benefits to each of the assessed parcels within the Civic Center CBD. Each of the services provided by the Civic Center CBD are designed to meet the needs of the retail, residential, education, parking, non-profit, publicly-owned, office, and mixed-use parcels that make up the Civic Center CBD and provide special benefit to each of the assessed parcels. The services are provided only to the assessed parcels and are not provided to parcels outside the Civic Center CBD.

The total improvement and activity plan budget for the Civic Center CBD in 2020 is projected at \$3,403,768. Of the total budget, \$3,240,387.14 is attributable to providing special benefits and is therefore funded by property assessments. General benefit from the Civic Center CBD budget is calculated to be \$163,380.86 and is not funded by assessment revenue from Civic Center CBD parcels. The costs of providing each of the budget components were developed from actual experience obtained in providing these services to Civic Center CBD properties for the past 7 years. Actual service hours and frequency may vary in order to match varying District needs over the fifteen-year life of the Civic Center CBD. A detailed operation deployment for 2020 is available from the property owner's association. The budget is made up of the following components:

Clean, Safe Activation

Clean Program

In order to consistently deal with cleaning issues, a Clean Program will provide a multidimensional approach consisting of the following elements. These services are a form of special benefit because they will be provided directly to the assessed parcels. By receiving these special benefits, the parcels are expected to enjoy increased commercial activity, which directly relates to increases in lease rates and customer usage. The services may include, but are not limited to, the following:

• Sidewalk Cleaning: Uniformed, radio-equipped personnel sweep litter, debris and refuse from sidewalks and gutters of the Civic Center CBD. Paper signs and handbills that are taped or glued on property, utility boxes, poles and telephones are removed. Clean sidewalks support an increase in commerce and provides a special benefit to each individually assessed parcel in the Civic Center CBD.

- Sidewalk Pressure Washing: Civic Center CBD personnel may pressure wash the sidewalks. Clean sidewalks support an increase in commerce and provide a special benefit to each individually assessed parcel in the Civic Center CBD.
- Trash Collection: Collector truck personnel collect trash from sidewalks as needed. They are also dispatched to collect large bulky items illegally dumped in the Civic Center CBD. The District may also facilitate the installation of additional trash receptacles to enhance trash collection and cleanliness.
- **Graffiti Removal**: Painters remove graffiti by painting, using solvent and pressure washing. The Civic Center CBD maintains a zero-tolerance graffiti policy. An effort is made to remove all tags within 24 hours on weekdays.
- Landscape Maintenance: Weeding of District tree wells and sidewalk cracks. In addition, Civic Center CBD personnel may provide landscape maintenance to decorative planters.

The Clean Team will only operate within Civic Center CBD boundaries. By receiving these special benefits, the parcels are expected to enjoy increased commercial activity, which directly relates to increases in lease rates and customer usage. Dirty and unclean sidewalks deter pedestrians and commercial activity.

Safe Program

The Safe Program will provide safety services for the individual parcels located within the Civic Center CBD in the form of the Safe Team program, a security camera program, and an increased sidewalk/open space activation program. The Safe Team Program will only provide its services within the Civic Center CBD boundaries. Providing these services directly to the parcels within the Civic Center CBD boundaries is expected to result in increased commercial activity which directly relates to increased building occupancy and customer usage. A District that is perceived as unsafe deters pedestrian and commercial activity.

- Safe Team: A Safe Team made up of safety ambassadors and safety stewards may both rove through the District as well as maintain fixed post safety locations in order to provide a multifaceted approach to safety.
- Security Camera Program: A security camera program may be explored.
- Sidewalk/Open Space Activation: A program to activate sidewalks and open spaces in the Civic Center CBD may be developed.

Activation

Activation may include, but is not limited to, oversight of the Civic Center Plaza café kiosk, the daily setup of tables, chairs, and games in Civic Center Commons. Additional Activation may include programs and events such as markets, public art installations, musical performances, block parties, recreational activities, and the annual Holiday Tree Lighting. All activation programs are designed to increase use of the District in order to

increase both the perception and reality of safety due to that increased use.

Marketing/Communication

In order to communicate the changes that are taking place in the Civic Center CBD and to enhance the positive perception of the assessed parcels, a professionally developed marketing and communication program will be created. The program will help parcel owners in their efforts to attract tenants and support local commerce and investment and work to improve the positive perception of the Civic Center CBD. Decisions on where to shop, eat, work, and live are largely based on a perception of the place. These special benefits will result in increased commercial activity which directly relates to increases in lease rates and enhanced commerce.

The programs being considered include, but are not limited to, the following:

- Destination Marketing
- Branding
- Events
- Media Relations
- Website
- District Stakeholder Outreach
- Social Media

Administration/Contingency/City Fees

The improvements and activities are managed by a professional staff that requires centralized administrative support. Administration staff oversees the Civic Center CBD's services, which are delivered seven days a week. Administration staff actively works on behalf of the Civic Center CBD parcels to ensure that City and County services and policies support the Civic Center CBD. Included in this item are office expenses, professional services, organizational expenses such as insurance, and the cost to conduct a yearly financial review. Civic Center CBD funds from Administration may be used for renewing the Civic Center CBD.

A well-managed Civic Center CBD provides necessary Civic Center CBD program oversight and guidance that produces higher quality and more efficient programs. Administration staff implement the programs and services of the Civic Center CBD. The special benefit to assessed parcels from these services is increased commercial activity, which directly relates to increased building occupancy and enhanced commerce.

An operating reserve is budgeted as a contingency for any payment of delinquencies, uncollectible assessments, Civic Center CBD renewal efforts, and/or unforeseen budget adjustments. District funds from Contingency/Reserve/City Fees may be used for renewing the District.

Section 4 Civic Center CBD Assessment Budget

Fifteen-Year Operating Budget

A projected fifteen-year operating budget for the Civic Center CBD is provided below. The projections are based upon the following assumptions:

Annual assessments may increase each year in an amount from zero (0) to 5%. In any case assessment annual increases may not exceed 5%. Annual adjustments in assessment rates will be subject to the approval of the Civic Center CBD Owners' Association. In addition, individual parcel assessments may also increase based on development in the Civic Center CBD. The projections below illustrate a 5% annual increase as an example for all budget items for the purpose of this Management District Plan, assuming the district's current development status.

The cost of providing programs and services also may vary depending on the market cost for those programs and services. Expenditures may require adjustment up or down to continue the intended level of programs and services. The Owners' Association shall have the right to reallocate up to 10% by line item of the budget allocation within the budgeted categories. Any change beyond 10% will be subject to approval by the Owners' Association board of directors and submitted to the City and County of San Francisco within the CBD's annual planning report, pursuant to Section 36650 of the California Streets and Highways Code. The overall budget shall remain consistent with this Management District Plan. Each assessed parcel's assessment shall be no greater than its proportionate share of the special benefits received.

	2020	2021	2022	2023	2024
Clean, Safe, Activation	\$2,583,768.00	\$2,712,956.40	\$2,848,604.22	\$2,991,034.43	\$3,140,586.15
Market/Communications	\$250,000.00	\$262,500.00	\$275,625.00	\$289,406.25	\$303,876.56
Admin/Contingency	\$570,000.00	\$598,500.00	\$628,425.00	\$659,846.25	\$692,838.56
Total Budget	\$3,403,768.00	\$3,573,956.40	\$3,752,654.22	\$3,940,286.93	\$4,137,301.28
Less General Benefit*	\$163,380.86	\$171,549.90	\$180,127.40	\$189,133.77	\$198,590.46
Assessable Budget	\$3,240,387.14	\$3,402,406.50	\$3,572,526.82	\$3,751,153.16	\$3,938,710.82
	2025	2026	2027	2028	2029
Clean, Safe, Activation	\$3,297,615.46	\$3,462,496.23	\$3,635,621.04	\$3,817,402.10	\$4,008,272.20
Market/Communications	\$319,070.39	\$335,023.91	\$351,775.11	\$369,363.86	\$387,832.05
Admin/Contingency	\$727,480.49	\$763,854.52	\$802,047.24	\$842,149.60	\$884,257.08
Total Budget	\$4,344,166.34	\$4,561,374.66	\$4,789,443.39	\$5,028,915.56	\$5,280,361.34
Less General Benefit*	\$208,519.98	\$218,945.98	\$229,893.28	\$241,387.94	\$253,457.34
Assessable Budget	\$4,135,646.36	\$4,342,428.68	\$4,559,550.11	\$4,787,527.62	\$5,026,904.00
	2030	2031	2032	2033	2034
Clean, Safe, Activation	\$4,208,685.81	\$4,419,120.10	\$4,640,076.11	\$4,872,079.91	\$5,115,683.91

Market/Communications	\$407,223.66	\$427,584.84	\$448,964.08	\$471,412.29	\$494,982.90
Admin/Contingency	\$928,469.94	\$974,893.43	\$1,023,638.11	\$1,074,820.01	\$1,128,561.01
Total Budget	\$5,544,379.41	\$5,821,598.38	\$6,112,678.30	\$6,418,312.21	\$6,739,227.82
Less General Benefit*	\$266,130.20	\$279,436.72	\$293,408.55	\$308,078.98	\$323,482.93
Assessable Budget	\$5,278,249.20	\$5,542,161.66	\$5,819,269.74	\$6,110,233.23	\$6,415,744.89

^{*} Other non-assessment funding to cover the cost associated with general benefit.

Budget Adjustments

Any annual budget surplus will be rolled into the following year's Civic Center CBD budget. The budget will be set accordingly, within the constraints of the Management Civic Center CBD Plan to adjust for surpluses that are carried forward. Civic Center CBD funds may also be used for renewal of the Civic Center CBD. Funds from an expired Civic Center CBD shall be rolled over into the new Civic Center CBD if one is established, or returned to the property owners if one is not established, in accordance with Streets and Highways Code section 36671.

If an error is discovered on a parcel's assessed square footages or building square footages, the Civic Center CBD may investigate and correct the assessed footages after confirming the correction with the San Francisco City and County Assessor Data. The correction will be made in accordance with the assessment methodology and may result in an increase or decrease to the parcel's assessment. (See section 5, **Appeals**, for detail on correction process)

Future Development

The above table is based on the Civic Center CBD's current development status and does not account for possible increases to assessments due to changes in parcel characteristics that are used to allocate special benefits (e.g., building square footage). The amount of each parcel's assessment will depend on the existing assessment rates as well as the specific characteristics of the parcel, as explained in further detail in Section 4 of the Engineer's Report. Each parcel will be assessed on a prorated basis from the date it receives a temporary and/or permanent certificate of occupancy. Thus, changes to a parcel may result in corresponding revisions to the assessments. Over time the total assessments levied in the Civic Center CBD likely will increase as parcels are developed. Parcels may also see assessments change as a result of changes to land use type. Parcels that experience a change in building square footage need to notify the Civic Center CBD of changes.

Assessment Roll Corrections

See Section 5 Appeals

Time and Manner for Collecting Assessments

The assessments will be collected annually on the County Treasurer & Tax Collector's ("Treasurer") secured property tax roll. The assessments will be subject to the Treasurer's assigned due dates and late penalties. However, the City may choose to collect the assessments in an alternate manner (including directly billing the property owner) as may be deemed appropriate or necessary by the City.

Disestablishment

Each year that the Civic Center CBD is in existence, there will be a 30-day period during which property owners will have the opportunity to request disestablishment of the CBD. This 30-day period begins each year on the anniversary of the date the CBD was established. Within that 30-day period, if a written petition is submitted by the owners of real property who pay 50% or more of the assessments levied, the Board of Supervisors shall convene a hearing on whether to disestablish the Civic Center CBD by:

A majority of the Board of Supervisors (six members) may initiate disestablishment at any time based on misappropriation of funds, malfeasance, or violation of law in connection with management of the Civic Center CBD.

A supermajority (eight members) of the Board of Supervisors may initiate disestablishment proceedings for any reason. All outstanding bonds, financing leases, or similar obligations of the City payable from or secured by the CBD assessment must be paid prior to disestablishment of the CBD.

Bond Issuance

The Civic Center CBD will not issue Bonds.

Public Property Assessments

Proposition 218 provides that no parcel can be assessed for more than its fair share of special benefits, including public property. All publicly-owned parcels, including parcels owned by the State of California and City and County of San Francisco, will pay their proportional share of costs based on the special benefits conferred to those individual parcels. These parcels specially benefit from Civic Center CBD programs that provide an enhanced sense of safety and cleanliness, which makes employees and visitors, feel safe and increased use which translates into fulfilling their public service mission. Publicly-owned parcels also benefit from Civic Center CBD programs which increase exposure and awareness of Civic Center CBD amenities which in turn work to provide greater pedestrian traffic and increased use. The publicly-owned parcels and their assessments within the Civic Center CBD boundary are listed below.

		Assessment	owner	
APN	Assessment	Percentage	type	owner
0351 -035	137,707.13	4.25%	Federal	UNITED STATES OF AMERICA
0351 -039	5,683.21	0.18%	City	CITY PROPERTY
0351 -041	1,397.71	0.04%	City .	CITY PROPERTY
0351 -043	2,975.02	0.09%	BART ·	SF BAY AREA RAPID TRAN DIST
0351-046	20,881.98	0.64%	City	CITY PROPERTY
0351 -049	11,111.15	0.34%	City	CITY PROPERTY
0353 -001	114,452.82	3.53%	City	.CITY PROPERTY
0354 -001	138,067.81	4.26%	City	SFCC-CITY PROPERTY
0763 -010	1,870.67	0.06%	SFUSD .	SAN FRANCISCO UNIFIED SCHOOL D
0763 -011	1,564.58	0.05%	SFUSD	SAN FRANCISCO UNIFIED SCHOOL D
0763 -013	1,150.19	0.04%	SFUSD	SAN FRANCISCO UNIFIED SCHOOL D
0763 -014	3,946.64	0.12%	SFUSD	SÁN FRANCISCO UNIFIED SCHOOL D

·				
0763 -015	3,642.05	0.11%	SFUSD	SAN FRANCISCO UNIFIED SCHOOL D
0765 -002	196,277.46	6.06%	State	DEPT OF GENERAL SVCS
0765 -003	114,430.32	3.53%	State	CALIF STATE - STATE LANDS COMM
0766 -001	26,555.50	0.82%	City	SFCC
0766 -002	51,343.28	1.58%	City	SFCC
0766 -003	11,262.17	0.35%	City	SFCC
0766 -004	5,629.79	0.17%	City	CITY & COUNTY OF SAN FRANCISCO
0766 -005	5,629.79	0.17%	City	CITY PROPERTY
0767 -001	3,021.13	0.09%	State	DEPT OF GENERAL SVCS
0767 -002	2,749.94	0.08%	State	DEPT OF GENERAL SVCS
0767 -003	2,749.94	0.08%	State	DEPT OF GENERAL SVCS
0767 -004	3,477.24	0.11%	State	DEPT OF GENERAL SVCS
0767 -005	5,150.27	0.16%	State	SF STATE BUILDING AUTHORITY
0767 -006	3,408.42	0.11%	State	SF STATE BUILDING AUTHORITY
0767 -007	5,112.63	0.16%	State	SF STATE BUILDING AUTHORITY
0767 -009	8,392.58	0.26%	State	SF STATE BUILDING AUTHORITY
0767 -010	3,860.76	0.12%	State	SF STATE BUILDING AUTHORITY
0767 -011	2,912.65	0.09%	State	SF STATE BUILDING AUTHORITY
0767 -012	1,425.34	0.04%	State	SF STATE BUILDING AUTHORITY
0767 -013	4,434.45	0.14%	State	SF STATE BUILDING AUTHORITY
0767 -014	4,436.80	0.14%	State	DEPT OF GENERAL SVCS
0768 -015	12,502.85	0.39%	SFUSD	S F UNIFIED SCHOOL DISTRICT
0785 -028	7,997.81	0.25%	SFUSD	S F UNIFIED SCHL DST FN CORP
0785 -030	7,141.90	0.22%	SFUSD	SAN FRANCISCO UNIFIED SCHOOL D
0785 -033	2,201.06	0.07%	SFUSD	SAN FRANCISCO UNIFIED SCHOOL D
0785 -035	15,193.71	0.47%	SFUSD	S F UNIFIED SCHL DST FN CORP
0785 -036	2,333.48	0.07%	SFUSD	S F UNIFIED SCHL DST FN CORP
0785 -053	79.25	0.00%	SFUSD	SAN FRANCISCO UNIFIED SCHOOL D
0786A-001	110,377.87	3.41%	City ·	CITY PROPERTY
0787 -001	262,269.21	8.09%	City	CITY PROPERTY
0788 -001	250,191.02	7.72%	City	RECREATION AND PARK DEPARTMENT
0792 -022	1,242.43	0.04%	Parking Auth	SF PARKING AUTHORITY
0792 -028	11,836.90	0.37%	City	REDEVELOPMENT AGENCY-SFCC .
0792 -029	26,810.77	0.83%	Parking Auth	SF PARKING AUTHORITY
0810 -001	55,122.81	1.70%	City	CITY PROPERTY
0811 -001	44,938.58	1.39%	City	SFCC
0811 -016	5,211.21	0.16%	City	CITY PROPERTY
0811-019	6,590.18	0.20%	City	CITY PROPERTY
0811 -021	4,660.38	0.14%	City	CITY PROPERTY
0812 -001	146,892.12	4.53%	City	CITY PROPERTY
0815 -001	59,708.71	1.84%	SFUSD	S F UNIFIED SCHOOL DISTRICT
0834 -004	18,031.02	. 0.56%	City	CCSF - REAL ESTATE DIVISION
0837 -025	3,405.70	0:11%	City	CITY PROPERTY

3506 -001	59,727.06	1.84%	City	CITY & COUNTY OF SAN FRANCISCO
Total	2,021,177.45	62.37%		·

Section 5 Assessment Methodology

This Management District Plan provides for the levy of assessments to fund services and activities that specially benefit real property in the Civic Center CBD. These assessments are not taxes for the general benefit of the City, but are assessments on the parcels in the Civic Center CBD that are receiving special benefits. The following section is a summary of the detailed assessment methodology and benefit analysis that is included in the Engineer's Report which is an exhibit of this Management Plan. See the Engineer's Report for a more complete and detailed analysis.

Initial Maximum Assessment Rates

The rates below represent the maximum assessment rates for Fiscal Year 2019/20:

	Zone 1					
Land Use Type (1)	Rate per Front ft	Rate per Bldg sq ft	Rate per Lot sq ft			
Commercial, Office, Cultural	\$15.24399	\$0.05217	\$0.21773			
Residential	15.24399	0.05217	0.21773			
Educational, Philanthropic/Religious/Charitable	10.16266	0.03478	0.14515			

	Zone 2					
Land Use Type (i)	Rate per Front ft	Rate per Bldg sq ff	Rate per Lot sq ft			
Commercial, Office, Cultural	\$36.12826	\$0.12364	\$0.51601			
Residential	36.12826	0.12364	0.51601			
Educational, Philanthropic/Religious/Charitable	24.08550	0.08243	0.34401			

⁽¹⁾ Land use types are defined in Section 5.2 of engineer's report

Based on the most recent parcel characteristics, these rates are expected to generate approximately \$3,240,387 in revenue during the first year of levy (2019/20). This assessment revenue will be supplemented by non-assessment funds of \$163,381, to meet the total estimated 2019/20 budget of \$3,403,768. Non-assessment funds represent 4.8% of the total budget, which corresponds to the general benefit percentage identified in the Separation and Quantification of General Benefits section of this report.

Future changes to parcel characteristics (lot, building, frontage, and land use) may cause changes in the total assessment revenue. The assessment revenue for any given year will be the product of the District's parcel characteristics and the budget in effect for such fiscal year. Development within the District that increases the overall building square footage, for example, will lead to increased assessment revenue, even if assessment rates are not

increased.

Maximum Annual Assessment Adjustments

Annual adjustments in assessment rates will be subject to the approval of the Civic Center CBD Owners' Association and may range from zero (0) to a maximum of 5% in any given year. Any change will be approved by the Owners' Association Board of Directors and submitted to the City within its annual planning report, pursuant to Section 36650 of the California Streets and Highways Code.

As an example, the projections below illustrate the maximum 5% annual increase for all assessment rates.

Assessment Table Based On 5% Increase

Zone 1	2020	2021	2022	2023	2024
Commercial, Office, Cultural					
Front Foot Rate	15.24399	16.00619	16.80650	17.64682	18.52917
Building Sq Ft Rate	0.05217	0.05478	0.05752	0.06039	0.06341
Lot Sq Ft Rate	0.21773	0.22862	0.24005	0.25205	0.26465
Residential					
Front Foot Rate	15.24399	16.00619	·> 16.80650	17.64682	18.52917
Building Sq Ft Rate	0.05217	0.05478	0.05752	0.06039	0.06341
Lot Sq Ft Rate	0.21773	0.22862	0.24005	0.25205	0.26465
Educational, Philanthropic/Religious/Charitable					
Front Foot Rate	10.16266	10.67079	11.20433	11.76455	12.35278
Building Sq Ft Rate	0.03478	0.03652	0.03834	0.04026	0.04228
Lot Sq Ft Rate	0.14515	0.15241	0.16003	0.16803	0.17643
Zone 2					
Commercial, Office, Cultural					*
Front Foot Rate	36.12826	37.93467	39.83141	41.82298	43.91413
Building Sq Ft Rate	0.12364	0.12982	0.13631	0.14313	0.15029
.Lot Sq Ft Rate	0.51601	0.54181	0.56890	0.59735	0.62721
Residential .					
Front Foot Rate	36.12826	37.93467	39.83141	41.82298	43.91413
Building Sq Ft Rate	0.12364	0.12982	0.13631	0.14313	0.15029
Lot Sq Ft Rate	0.51601	0.54181	0.56890	0.59735	0.62721
Educational, Philanthropic/Religious/Charitable					
Front Foot Rate	24.08550	25.28978	26:55426	27.88198	29.27608
Building Sq Ft Rate	0.08243	0.08655	0.09088	0.09542	0.10019
Lot Sq Ft Rate	0.34401	0.36121	0.37927	0.39823	0.41815
Zone 1	2025	2026	2027	2028	2020
Commercial, Office, Cultural					

Front Foot Rate	19.45562	20.42840	21.44982	22.52232	23.64843
Building Sq Ft Rate	0.06658	0.06991	0.07341	0.07708	0.08093
Lot Sq Ft Rate	0.27788	0.29178	0.30637	0.32169	0.33777
Residential		20.40040	D4 44000	20 5222	
Front Foot Rate	19.45562	20.42840	21.44982	22.52232	23.64843
Building Sq Ft Rate	0.06658	0.06991	0.07341	0.07708	0.08093
Lot Sq Ft Rate Educational,	0.27788	0.29178	0.30637	0.32169	0.33777
Philanthropic/Religious/Charitable					
Front Foot Rate	12.97042	13.61894	14.29988	15.01488	15.76562
Building Sq Ft Rate	0.04439	0.04661 ·	0.04894	0.05139	0.05396
Lot Sq Ft Rate	0.18525	0.19451	0.20424	0.21445	0.22518
Zone 2					
Commercial, Office, Cultural					
Front Foot Rate	46.10983	48.41532	50.83609	53.37789	56.04679
Building Sq Ft Rate	0.15780	0.16569	0.17397	0.18267	0.19181
Lot Sq Ft Rate	0.65857	0.69150	0.72608	0.76238	. 0.80050
Residential					
Front Foot Rate	46.10983	48.41532	50.83609	53.37789	56.04679
Building Sq Ft Rate	0.15780	0.16569	0.17397	0.18267	0.19181
Lot Sq Ft Rate	0.65857	0.69150	0.72608	0.76238	0.80050
Educational, Philanthropic/Religious/Charitable					
Front Foot Rate	30.73988	32.27687	33.89072	35.58525	37.36452
Building Sq Ft Rate	0.10520	0.11046	0.11599	0.12179	0.12788
Lot Sq Ft Rate	0.43905	0.46101	0.48406	0.50826	0.53367
Zone 1	2030	2031	2032	2033	2034
Commercial, Office, Cultural	<u>: </u>				
Front Foot Rate	24.83085	26.07240	27.37602	28.74482	30.18206
Building Sq Ft Rate	0.08498	0.08923	0.09369	0.09837	0.10329
Lot Sq Ft Rate	0.35466	0.37239	0.39101	0.41056	0.43109
Residential					
Front Foot Rate	24.83085	26.07240	27.37602	28.74482	30.18206
Building Sq Ft Rate	0.08498	0.08923	0.09369	0.09837	0.10329
Lot Sq Ft Rate	0.35466	0.37239	0.39101	0.41056	0.43109
Educational, Philanthropic/Religious/Charitable					
Front Foot Rate	16.55390	17.38160	18.25068	19.16321	20.12137
Building Sq Ft Rate	0.05665	0.05949	0.06246	0.06558	0.06886
Lot Sq Ft Rate	0.23643	0.24826	0.26067	0.27370	0.28739
Zone 2					
Commercial, Office, Cultural	1			-	

			and the same of th		
Front Foot Rate	58.84913	61.79159	64.88116	68.12522	71.53141
Building Sq Ft Rate	0.20140	0.21147	0.22204	0.23314	0.244ა
Lot Sq Ft Rate	0.84053	0.88255	0.92668	0.97301	1.02166
Residential				,	٧
Front Foot Rate	58.84913	61.79159	64.88116	68.12522	71.53148
Building Sq Ft Rate	0.20140	0.21147	0.22204	0.23314	0.24480
Lot Sq Ft Rate	0.84053	0.88255	0.92668	0.97301	1.02166
Educational,					
Philanthropic/Religious/Charitable					
Front Foot Rate	39.23274	41.19438	43.25410	45.41680	47.68764
Building Sq Ft Rate	0.13427	0.14098	0.14803	0.15543	0.16321
Lot Sq Ft Rate	0.56036	0.58837	0.61779	0.64868	0.68112

Rate Development

The rates are the product of a detailed analysis presented in Sections 5 through 8 of this report.

Data for Annual Assessment Calculations

Each year, as part of the assessment calculation procedures, the CBD shall determine the land use type for each parcel based on the County Assessor's use code or other appropriate supplementary information. The parcel characteristics of lot square footage and building square footage shall similarly be based on the County Assessor's secured rolled data for the applicable year and may be supplemented with other reliable data sources. The frontage of each parcel shall be determined by reference to County Assessor's parcel maps or, if necessary, to GIS data.

Assessment amounts may change over time in accordance with changes to parcel characteristics including land use type and building square footage.

Mixed Use

Parcels in the District may have multiple land uses and could be categorized as having more than one of the identified land use types. If the CBD is made aware of a parcel with more than one land use type, the following shall apply:

If there are multiple land use types on one parcel, but those land use types all have the same assessment rate, the CBD shall select the most appropriate land use type designation and levy the applicable assessment rates.

If there are multiple land use types on one parcel, and those land use types have different assessment rates, the CBD shall attempt to separate out the land use types by actual building square footage. The CBD shall then pro-rate the total underlying lot square footage and frontage feet proportion to the building square footage assigned to each land use type. After each land use type is assigned lot square feet, building square feet, and frontage feet, the CBD shall calculate the applicable assessment rates for the respective land use types.

For example, if a parcel has both Educational and Office uses, the Educational land use represents 40% of the total building square footage, and the Office land use represents 60% of the total building square footage, the underlying lot's frontage and lot square footage shall be assigned 40% to the Educational land use and 60% to the Office land use. Those characteristics assigned to the Educational land use shall be used to calculate an assessment at the Educational rates, and those characteristics assigned to the Office land use shall be used to calculate the remaining portion of the assessment at the Office rates. If there are multiple land use types on one parcel and those land use types have different assessment rates, but data sufficient to delineate the building square footages is not available, the CBD shall choose the most appropriate land use type and the assessment shall be calculated according to those rates.

Appeals

If a property owner believes the data used to calculate their assessment is inaccurate or that the identified land use type is incorrect, the property owner may submit, in writing, a request for review to the CBD. The property owner shall provide documentation needed to support the request for review. The CBD shall review the request and provide a response to the property owner. The property owner must be current in the payment of all assessments when filing the request for review and must remain current during the review process. The property owner should continue to pay all amounts owed according to the County's due dates.

If the review results in changes to any parcel characteristics used to compute the assessment, the CBD shall recalculate the assessment. When recalculating the assessments, the assessment rates actually applied in such fiscal year shall be used. Only the assessment for the parcel or parcels subject to review shall be recalculated.

If the recalculated assessment is less than the amount submitted to the County on the secured property tax roll, the difference shall be credited back to the property owner. This credit shall be limited to the current fiscal year and the prior fiscal year, if applicable. The "fiscal year" shall follow the County's fiscal year for property taxes, from July 1 to June 30. The applicable fiscal year shall be determined by the date the request for review is submitted to the CBD.

For example, if a request for review is submitted to the CBD during Fiscal Year 2020/21, the Fiscal Year 2020/21 and 2019/20 assessments will be reviewed. The property owner credit shall be limited to any difference calculated for Fiscal Year 2020/21 (the current fiscal year) and Fiscal Year 2019/20 (the prior fiscal year).

The credit may be provided in the form of a check to the property owner, an adjustment to the current year's property tax roll (if possible), or a credit to the succeeding year's assessment thereby reducing the amount placed on the secured property tax roll for such year.

If the recalculated assessment is greater than the amount submitted to the County on the secured property tax roll, the CBD shall apply the recalculated assessment to the succeeding year's property tax roll and no adjustments shall be made to the prior or current fiscal years' assessments.

If a property owner is dissatisfied with the CBD's decision on their appeal, the property owner may appeal the matter further to the City (OEWD), who shall make a conclusive determination and whose decision shall be final.

Method of Collection

The assessments will be collected annually on the County Treasurer & Tax Collector's ("Treasurer") secured property tax roll. The assessments will be subject to the Treasurer's assigned due dates and late penalties. However, the City may choose to collect the assessments in an alternate manner (including directly billing the property owner) as may be deemed appropriate or necessary by the City.

SPECIAL BENEFITS

The Improvements will confer special benefits upon certain parcels within the proposed District. This section provides a description of those special benefits.

Improved Aesthetics

Several of the proposed services will confer aesthetic benefits. The cleaning and maintenance services are designed to improve the visual appearance immediately surrounding properties within the District. It is believed a cleaner environment is more aesthetically pleasing. Research shows that when areas where consumers conduct business are more aesthetically pleasing, they are also more desirable (Vilnai-Yavetz 2010). Therefore, the Improvements will confer aesthetic benefits.

Increased Safety

Research has shown vandalism, such as graffiti, is a key factor in determining attitudes about safety (Austin 2007). The perception of neighborhood problems has a stronger effect on the fear of crime than demographic factors (Dowler 2003). If this research holds true, the proposed District's graffiti removal services should have a positive effect on reducing fear of crime.

Research has shown that business improvement districts that provide services such as the stewards and ambassadors proposed within the District have been successful in reducing crime rates (Brooks 2005). The increased safety should be experienced by both residential and non-residential properties. Research shows there are safety benefits related to living in or near a commercial area managed by a business improvement district (Hoyt 2005). Therefore, the Improvements will confer safety benefits.

Increased Promotional Activity

The Improvements will confer promotional benefits upon certain parcels within the proposed District. Certain land use types are interested in attracting customers, tenants, patrons, or visitors, or a combination thereof. The Improvements will promote the area, thereby helping to attract these groups. These groups, whether customers, tenants, patrons, or visitors, are interested in utilizing each property for its intended design. Although these groups vary according to their intended use of the property, the commonality can be found in each land use type's advantage gained by attracting their specific group. Therefore, the Improvements will confer promotional benefits.

Improved Livability

Livability can have a wide range of meanings but as used in this analysis it represents the desirability to reside in an area based on the characteristics of urban environments that make them more attractive places to live (Throsby 2005). The proposed Improvements will positively impact the urban environment by creating a sense of place and local identity and improving feelings of security, all of which can influence livability. Therefore, the Improvements will confer livability benefits.

SPECIAL BENEFIT DISTRIBUTION

As described in the Introduction, once special benefits are identified, those special benefits must then be assigned based on the estimated proportionate special benefit derived by each parcel. This section describes the assignment of special benefit to each parcel.

Parcel Characteristics

The following parcel characteristics are used to determine each parcel's proportionate special benefit:

- Lot square footage
- Building square footage
- Linear frontage

Parcels of the same land use type will experience different degrees of special benefit in relation to differences in their lot size, building size, and linear frontage. For example, a parcel with a large building will experience greater special benefit than a parcel with a small building. Accordingly, as lot size, building size, and linear frontage increase, parcels are considered to receive proportionately greater special benefit. Therefore, these parcel characteristics are deemed appropriate factors for determining proportional special benefit.

In order to relate differing parcel characteristics to one another, a relative factor is determined for each.

Lot Factor

The average lot size in the proposed District is approximately 4,620 square feet. Each parcel's actual lot size was divided by the District's average lot size to determine a Lot Factor.

Building Factor

The average building size in the proposed District is approximately 19,280 square feet. Each parcel's actual building size was divided by the District's average building size to determine a Building Factor.

Parcel's		District's		Parcel's
Building Sq	/	Average	=	Building
Ft		Building Sq Ft		Factor

Frontage Factor

The average linear frontage in the proposed District is approximately 66 feet. Each parcel's actual linear frontage was divided by the District's average linear frontage to determine a Frontage Factor.

Parcel's District's Parcel's

Frontage Ft Average Frontage

Frontage Ft Factor

Land Use Types

In addition to lot size, building size, and linear frontage, a parcel's land use type will also affect the special benefits received. Following the calculation of each parcel characteristic factor, Land Use Benefit Points were assigned. These benefit points correspond to the special benefits described in Section 4 in the Engineer's Report.

Each parcel within the proposed District is assigned a land use type for purposes of determining the special benefits received. Below is a description of the land use type categories to be assessed within the proposed District.

Commercial land use types include parcels used for a commercial purpose including, but not limited to, retail, restaurants, parking lots, parking garages, hotels/motels, and hospitals.

Office land use types include parcels used as administrative workplaces whether privately or publicly owned including courthouses, administration offices of educational institutions, and governmental administration (including, but not limited to, the Public Utilities Commission, SFMTA, and City Hall).

Cultural land use types include parcels used for cultural or entertainment purposes such as museums, theaters, and libraries as well as artistic performance venues (including Civic Center Plaza) and auditoriums, whether publicly or privately owned.

Residential land use types include parcels used as residential dwellings including condominiums and for-rent multi-unit parcels such as duplexes, triplexes, and apartments of four or more units.

Educational land use types include parcels used for instructive purposes whether privately or publicly owned including SFUSD school sites, the Chris Hellman Center for Dance (SF Ballet school), SF Conservatory of Music, City College of SF, and the Boys & Girls Club.

Philanthropic/Religious/Charitable land use types include parcels used for humanitarian assistance, faith-based meetings, or benevolent social organization meetings, and are operated by non-profit entities not otherwise included in the definition of Cultural.

As described below, some special benefits are conferred upon all land use types, and others are conferred only upon certain land use types.

Apportioning Aesthetic Benefit

The aesthetic benefits conferred by the Improvements will be enjoyed by all assessable land use types. The benefit of visual appeal is not restricted to any particular land use. A more attractive public environment can be enjoyed by all parcels irrespective of land use type. Accordingly, each assessable land use type will be assigned one Aesthetic Benefit

Point.

Apportioning Safety Benefit

The aesthetic benefits conferred by the Improvements will be enjoyed by all assessable land use types. The benefit of visual appeal is not restricted to any particular land use. A more attractive public environment can be enjoyed by all parcels irrespective of land use type. Accordingly, each assessable land use type will be assigned one Aesthetic Benefit Point.

Apportioning Promotional Benefit

The Improvements are designed to engage customers, patrons, and visitors by attracting them to the area, encouraging them to stay longer, and creating an enjoyable experience such that they wish to return and convey a positive message about the area through referral.

Those land use types interested in attracting customers benefit from increased revenues. The proposed services will create a more aesthetically pleasing environment, which has been shown to "increase consumer's intentions to spend money" (Vilnai-Yavetz 2010). In addition, the City's Office of Economic and Workforce Development ("OEWD"), in its 2012 report "Impact Analysis of San Francisco's Property & Business Improvement Districts (CBDs/BIDs)" ("CBD Analysis") found that during the recession of 2007 to 2009, CBDs "saw less significant reductions in sales tax revenues" than other areas of the City.

Those land use types interested in attracting tenants benefit from improved economics and lower vacancy rates. The OEWD, in its CBD Analysis, found that CBDs "maintained lower commercial vacancy rates than what was experienced across San Francisco" during the recession of 2007 to 2009.

Those land use types interested in attracting patrons and visitors benefit from the District being marketed and promoted as a cultural and entertainment destination. This marketing and promotion is designed to increase awareness of the area and highlight events and performances with the ultimate goal of bringing more potential patrons and visitors to the area.

Therefore, all land use types engaged in activities that are concerned with the experience of customers, tenants, patrons, and visitors will receive this Promotional Benefit. Parcels designated as Commercial, Office, or Cultural will be assigned one Promotional Benefit Point. All other land use types receive no Promotional Benefit Points.

Apportioning Livability Benefit

The Improvements are designed to positively impact the urban environment. These impacts influence local identity and feelings of security, which affect Livability. Livability represents the desirability to reside in an area and as such is unique to parcels used as residences. Therefore, parcels designated as Residential will receive one Livability Benefit Point and all non-residential land uses will receive no Livability Benefit Points.

Land Use Benefit Point Summary

The table below summarizes the Land Use Benefit Points:

Land Use Type	Aesthetic Benefit Points		Benefit	Livability Benefit Points	Total Land Use Benefit Points
Commercial, Office, Cultural	1.00	1.00	1.00	. 0.00	3.00
Residential	1.00	1.00	0.00	1.00	3.00
Educational, Philanthropic/Religious/Charitable	1.00	. 1.00	0.00	0.00	2.00

Zones of Benefit

In addition to parcel characteristics and land use types, location also plays a role in determining special benefit. The District will provide two different levels of service across two distinct areas within the proposed boundary of the District. Therefore, it is important to distinguish the differing improvement levels between the two zones to assign an appropriate Zone Benefit Factor to the parcels within each Zone.

Service/Activity	Zone 1 Factor	Zone 2 Factor
Cleaning and Maintenance	2.00	6.81
Safety and Activation	2.00	6.30
Marketing and Communications	1.00	1.47
Administration	2.00	2.00
Factor Totals	7.00	16.59

Zama Frantama	A NOTE OF STREET	1.00	2.27
Zone Factors		1.00	2.37

Based on this analysis, a Zone Benefit Factor of 1.00 is assigned to parcels in Zone 1, and a Zone Benefit Factor of 2.37 is assigned to parcels in Zone 2. A detailed breakdown of the Zone Benefit Factor calculations is provided in Appendix A in the Engineer's Report.

Total Special Benefit Points

The calculation of Special Benefit Points for each parcel takes into account each component analyzed and described above, Parcel Characteristics, Land Use, and Zone. The formula for determining each parcel's Special Benefit Points is as follows:

The Special Benefit Points were computed for each parcel in the proposed District and summed. Based on the most current data available at the time of writing this report, the sum of Special Benefit Points for the entire District is 9,664.84. This total was used to determine the 2019/20 Assessment per Special Benefit Point shown in Section 7 in the Engineer's Report.

SEPARATION AND QUANTIFICATION OF GENERAL BENEFITS

Only special benefits are assessable and in order to assess only special benefits, the general benefits resulting from the Improvements must be separated and quantified. This section describes the process used to separate and quantify the general benefits. We rely on a "multi-perspective average approach" (MPAA), which entails analyzing the general benefits in totality by taking an average across multiple perspectives, to account for the overlap across services and to ensure that any single approach does not dominate the District's general benefit percentage.

Summary

As detailed below, it is estimated the Improvements will confer 4.8% general benefit.

Detailed Analysis

The subsections below provide the detailed analysis of two approaches to quantifying general benefits.

Peripheral Parcel Approach

One approach is to define general benefit as the benefit that accrues to properties on the periphery of the District. Parcels with frontage adjacent to or across from District parcels are referred to as peripheral parcels. The Improvements will be provided solely within the District, but for purposes of this analysis, we assume a certain level of benefit will be conferred on peripheral parcels.

Peripheral parcels may receive some ancillary benefit from the presence of the stewards and ambassadors and the adjacent, cleaner streets. It is possible the stewards and ambassadors will report suspicious or criminal activity they witness outside the District, as long as it is close enough to see from their position within the District boundary. Likewise, the marketing activities could draw consumers to the District who might also explore the broader area and patronize businesses on the periphery of the District.

To calculate the benefit accruing to peripheral parcels as a result of the Improvements, the total Benefit Points were recalculated by including peripheral parcels. The following figures represent the adjusted parcel characteristic averages resulting from the inclusion of the peripheral parcels:

Average lot square footage: 2,882.02

Average building square footage: 12,106.73

• Average linear frontage: 40.55

The methodology described in Section 6 was applied to all parcels, including the peripheral parcels. Adjustments were made to the characteristics of certain peripheral parcels by determining the proportion of frontage adjacent to the District boundary as compared to frontage not adjacent to the District boundary. If this proportion was less than one (i.e. the peripheral parcel has a portion of its frontage not adjacent to the District boundary), the parcel's building and lot square footages were modified by the frontage proportion.

This resulted in a total of 3,098 benefit points for those parcels outside the District and a total of 18,633 benefit points for all parcels. This equates to approximately 16.6% of the total benefit points assigned to peripheral parcels. This preliminary figure would be an appropriate measure of the benefit conferred to peripheral parcels if they received the full benefit of the Improvements. However, the peripheral parcels do not directly receive any cleaning or maintenance services, ambassadors and stewards do not specifically patrol the areas beyond the District boundary, and the promotional efforts are not focused on these parcels. Therefore, it is necessary to reduce the initial figure in order to reflect the reduced benefit.

Because the general benefits are conferred by multiple benefit types, it was necessary to calculate a blended reduction factor in order to estimate the reduced benefit conferred upon peripheral parcels. The table below shows the reduction factors for each benefit type:

Benefit Type	Reduction Factor
Improved Aesthetics (1)	0.82
Increased Safety (2)	0.86
Increased Promotional Activity (3)	0.50
Improved Livability (3)	0.50
Average Reduction	0.70

- (1) The Improvements are physically separated from peripheral parcels. The Improvements will be located within close physical proximity to parcels within the District. The cleaning services are largely provided along parcel frontages which, given the City's typical sidewalk width of 12 feet, should be approximately 12 feet from any parcel within the District. Distances greater than 12 feet will see diminishing benefit as distance increases. Distances between parcels in the District and peripheral parcels were computed using GIS data. This showed an average distance of 67.9 feet from the Improvements. This is a reduction of approximately 82% from the typical distance to Improvements for a parcel within the District.
- (2) The ambassador and steward services are provided only along frontages of District property. The total street length within the District is approximately 6.8 miles. The net street length fronting peripheral parcels is approximately 0.95 miles. This is a reduction of approximately 86% for the estimated time peripheral parcels may expect to receive ancillary safety benefits.
- (3) Reduction estimated to be half.

Accordingly, the initial percentage derived through the application of benefit points was reduced by a factor of 0.7. This results in a general benefit of 5% using the peripheral parcel approach.

Pedestrian Traffic Approach

Given the observed volume of pedestrian traffic within the District, it was appropriate to also estimate the overall general benefit by analyzing benefits to the general public through a pedestrian traffic analysis.

Benefits to pedestrians who live within the District, work within the District, and to tourists, consumers, and patrons visiting the District are all related to the special benefits conferred by the Improvements and are all related to properties receiving special benefits. This

general benefits analysis therefore only focuses on pedestrians passing through the District.

Because the pedestrian traffic generated by and for specially benefiting parcels represents the special benefit itself, the general benefits enjoyed by pass-through pedestrian traffic must be averaged along with the peripheral property approach, which also analyzed overall general benefits.

Both approaches attempt to analyze the overall general benefit, and as such taking two separate approaches to quantifying the same overall general benefit should prevent either approach from skewing the estimate too far one way.

The first step was to estimate pedestrian traffic generated by parcels within the District. To do this, Average Daily Trips (ADT) were computed for each parcel based on the trip generation rates from the Institute for Transportation Engineers (ITE) Trip Generation Manual (9th Edition). The ADT used in this analysis are shown below:

Land Use Type	ADT (1)	ADT per
Commercial	54.3	1,000 sq ft of building
Office	16.7	1,000 sq ft of building
Cultural	56	1,000 sq ft of building
BART	19,402.0	BART station
Residential	5.2	dwelling unit
Educational	17.4	1,000 sq ft of building
Charitable/Religious	9.9	1,000 sq ft of building

(1) ADT values are detailed in Appendix B

The ADT was computed for each parcel. However, this figure represents vehicles trips, and the goal in this analysis was to estimate pedestrian traffic. In order to estimate the equivalent pedestrian traffic, an average of 1.54 persons per vehicle (Davis 2019) was multiplied by the total ADT and resulted in a figure of approximately 682,796 for the entire district. For purposes of this analysis, this figure represents the total estimated pedestrian traffic generated by specially benefiting parcels.

The next step was to estimate the total pedestrian traffic in the district, including traffic generated by parcels as well as pedestrian traffic simply passing through the district. To do this, the average of observed pedestrian traffic at specific intersections was determined using SFCTA data for eight District-related intersections (Van Ness BRT 2013). This data showed an average of 18,834 daily pedestrian crossings per intersection. Data was not available for all intersections within the District and therefore the averages were applied throughout the District.

There are approximately 65 intersections within the District, but 18 were considered to be minor streets and therefore wholly excluded from the count. Further, there are approximately 18 additional intersections that are split, one side of the street having frontage within the District, and one side not having District frontage. These intersections were reduced by half to account for this split. Therefore, the result was a net total of 38 intersections used to estimate the total pedestrian traffic within the District. Multiplying the average daily pedestrian crossings per intersection (18,834) by the net intersections (38) yields an initial estimate of 715,703 total pedestrians.

Therefore, of the total estimated pedestrian trips (715,703), approximately 95.4% (682,796) were estimated to be related to District parcels. This leaves an estimated 32,906 pass-through pedestrian trips, which equates to approximately 4.6%. This figure represents the overall general benefits as measured by the pedestrian traffic approach.

Overall General Benefit

As noted earlier, the analyses above represent two approaches to quantifying the overall general benefit within the District. The pedestrians generated by properties within the District are directly linked to the property-related benefits described in this report. Therefore, because these two approaches seek to quantify the same District general benefit, but from two different perspectives, the figures were averaged to determine a single, overall general benefit percentage. The table below presents the overall general benefit calculation:

General Benefit Quantification Approach	General Benefit Percentage
Peripheral Parcels	5.0%
Pedestrian Traffic	4.6%
Average, Overall General Benefit	4.8%

Therefore, 4.8% of the estimated total budget must be funded from sources other than assessments.

Section 6 Governance

The City and County of San Francisco may contract with a non-profit organization to provide the day-to-day operations of the Civic Center CBD. The non-profit organization will act as the Owners' Association and governing board for the Civic Center CBD. The role of the Owners' Association is consistent with similar Community Benefit Districts and management organizations throughout California. The Owners' Association determines budgets, assessment adjustments, and monitors service delivery.

The Civic Center CBD Owners' Association Board of Directors will represent a cross section of property owners found throughout the Civic Center CBD. The goal and spirit of the board's composition is to have a majority of property owners that pay Community Benefit District assessments, but also include representatives from businesses and residents. At least 50% of the Board members will be property owners that pay an assessment and, per City requirements, at least 20% of the members be non-property-owning business owners within the Civic Center CBD boundary. A nominating committee develops an annual slate of board nominations, and nominations are voted on at an annual meeting of Civic Center CBD property owners.

Section 7 Implementation Timetable

The Civic Center CBD is expected to be established and begin implementation of the Management District Plan on January 1, 2020. The Civic Center CBD will have a fifteen-year life through December 31, 2034.

In order for the Civic Center CBD to meet the service begin date of January 1, 2020, the formation need to adhere to the following schedule:

Formation Schedule	<u>Dates</u>
Petitions distributed to property owners	March 2019
Petition Drive concludes	April 2019
Board of Supervisors accepts petition results/sets public hearing date	April 2019
Ballots mailed to property owners	April 2019
Board of Supervisors holds public hearing and tabulates ballots	June 2019

Section 8 Assessment Roll

		Assessment	owner	
APN	Assessment	Percentage	type	owner .
0351 -035	137,707.13	4.25%	Federal	UNITED STATES OF AMERICA
0351 -039	5,683.21	0.18%	City	CITY PROPERTY
0351 -041	1,397.71	0.04%	City	CITY PROPERTY
0351 -043	2,975.02	0.09%	BART	SF BAY AREA RAPID TRAN DIST
0351 -046	20,881.98	0.64%	City	CITY PROPERTY
0351 -049	11,111.15	0.34%	City	CITY PROPERTY
0353 -001	114,452.82	3.53%	City	CITY PROPERTY
0354 -001	138,067.81	4.26%	City	SFCC-CITY PROPERTY
0763 -010	1,870.67	0.06%	SFUSD	SAN FRANCISCO UNIFIED SCHOOL D
0763 -011	1,564.58	0.05%	SFUSD	SAN FRANCISCO UNIFIED SCHOOL D
0763 -013	1,150.19	0.04%	SFUSD	SAN FRANCISCO UNIFIED SCHOOL D
0763 -014	3,946.64	0,12%	SFUSD	SAN FRANCISCO UNIFIED SCHOOL D
0763 -015	3,642.05	0.11%	SFUSD	SAN FRANCISCO UNIFIED SCHOOL D
0765 -002	196,277.46	6.06%	State	DEPT OF GENERAL SVCS
0765 -003	114,430.32	3.53%	State	CALIF STATE - STATE LANDS COMM
0766 -001	26,555.50	0.82%	City	SFCC
0766 -002	51,343.28	1.58%	City	SFCC
0766 -003	11,262.17	0.35%	City	SFCC
0766 -004	5,629.79	0.17%	City	CITY & COUNTY OF SAN FRANCISCO
0766 -005	5,629.79	0.17%	City	CITY PROPERTY
0767 -001	3,021.13	0.09%	State	DEPT OF GENERAL SVCS
0767 -002	2,749.94	0.08%	State	DEPT OF GENERAL SVCS
0767 -003	2,749.94	0.08%	State	DEPT OF GENERAL SVCS
0767 -004	3,477.24	0.11%	State	DEPT OF GENERAL SVCS
0767 -005	5,150.27	0.16%	State	SF STATE BUILDING AUTHORITY
0767 -006	3,408.42	0.11%	State	SF STATE BUILDING AUTHORITY
0767 -007	5,112.63	0.16%	State	SF STATE BUILDING AUTHORITY
0767 -009	8,392.58	0.26%	State	SF STATE BUILDING AUTHORITY
0767 -010	3,860.76	0.12%	State	SF STATE BUILDING AUTHORITY
0767 -011	2,912.65	0.09%	State	SF STATE BUILDING AUTHORITY
0767 -012	1,425.34	0.04%	State	SF STATE BUILDING AUTHORITY
0767 -013	4,434.45	0.14%	State	SF STATE BUILDING AUTHORITY
0767 -014	4,436.80	0.14%	State	DEPT OF GENERAL SVCS
0768 -015	12,502.85	0.39%	SFUSD	S F UNIFIED SCHOOL DISTRICT
0785 -028	7,997.81	0.25%	SFUSD	S F UNIFIED SCHL DST FN CORP

				•
0785 -030	7,141.90	0.22%	SFUSD	SAN FRANCISCO UNIFIED SCHOOL D
07.85 -033	2,201.06	0.07%	SFUSD	SAN FRANCISCO UNIFIED SCHOOL D
0785 -035	15,193.71	0.47%	SFUSD	S F UNIFIED SCHL DST FN CORP
0785 -036	2,333.48	0.07%	SFUSD	S F UNIFIED SCHL DST FN CORP
0785 -053	79.25	0.00%	SFUSD	SAN FRANCISCO UNIFIED SCHOOL D
0786A-001	110,377.87	3.41%	City	CITY PROPERTY
0787 -001	262,269.21	8.09%	City	CITY PROPERTY
0788 -001	250,191.02	7.72%	City	RECREATION AND PARK DEPARTMENT
0792 -022	1,242.43	0.04%	Parking Auth	SF PARKING AUTHORITY
0792 -028	11,836.90	0.37%	City	REDEVELOPMENT AGENCY-SFCC
0792 -029	26,810.77	0.83%	Parking Auth	SF PARKING AUTHORITY
0810 -001	55,122.81	1.70%	City	CITY PROPERTY
0811 -001	44,938.58	1.39%	City	SFCC
0811 -016	5,211.21	. 0.16%	City	CITY. PROPERTY
0811 -019	6,590.18	0.20%	City	CITY PROPERTY
0811 -021	4,660.38	0.14%	City	CITY PROPERTY
0812 -001	146,892.12	4.53%	City	CITY PROPERTY
0815 -001	59,708.71	1.84%	SFUSD	S F UNIFIED SCHOOL DISTRICT
0834 -004	18,031.02	0.56%	City	CCSF - REAL ESTATE DIVISION
0837 -025	3,405.70	0.11%	City	CITY PROPERTY
3506 -001	59,727.06	1.84%	City	CITY & COUNTY OF SAN FRANCISCO
Total	2,021,177.45	62.37%		·

r	T				
APN	Assessment	Assessment Percentage	APN	Assessment	Assessment Percentage
0351 -022	39,399.82	1.22%	0816 -098	. 214.36	0.01%
0351-033	6,039.44	0.19%	0816 -099	214.36	0.01%
0351 -037	1,656.45	0.05%	0816 -100	570.40	0.02%
0351 -050	22,550.29	0.70%	0816 -101	1,530.11	0.05%
0351 -051	6,651.91	0.21%	0816 -102	457.94	0.01%
0351 -052	194.31	0.01%	0816 -103	331.34	0.01%
0351 -053	481.05	0.01%	0833 -002	2,573.12	0.08%
0351 -054	90.28	0.00%	0833 -003	26,788.08	0.83%
0351 -055	88.99	0.00%	0833 -014	3,675.36	0.11%
0351 -056	222.25	0.01%	0833 -015	4,151.77	0.13%
0351 -057	118.65	0.00%	0833 -018	4,395.80	. 0.14%
0351 -058	119.51	0.00%	0833 -019	3,649.89	0.11%

3.19

0351 -059	121.66	0.00%	0833 -020	1,556.26	0.05%
0351 -060	190.87	0.01%	0833 -021	2,214.48	0.07%
0351 -061	183.99	0.01%	0833 -022	140.62	0.00%
0351 -062	199.47	0.01%	0833 -023	140.62	0.00%
0351 -063	110.05	0.00%	0833 -024	73.46	0.00%
0351 -064	110.05	0.00%	0833 -025	249.71	0.01%
0351 -065	113.06	0.00%	0833 -026	255.70	0.01%
0351 -066	109.19	0.00%	0833 -027	257.90	0.01%
0351 -067	171.53	0.01%	0833 -028	257.90	0.01%
0351 -068	177.12	0.01%	0833 -029	257.90	0.01%
0351 -069	214.95	0.01%	0833 -030	262.63	0.01%
0351 -070	113.49	0.00%	0833 -031	265.79	0.01%
0351 -071	113.49	0.00%	0833 -032	246.55	0.01%
0351 -072	116.07	0.00%	0833 -033	242.77	0.01%
0351 -073	112.20	0.00%	0833 -034	247.50	0.01%
0351 -074	162.93	0.01%	0833 -035	257.90	0.01%
0351 -075	197.75	0.01%	0833 -036	243.09	0.01%
0351-076	109.62	` 0.00%	0833 -037	256.96	0.01%
0351 -077	109.62	0.00%	0833 -038	256.96	0.01%
0351 -078	112.63	0.00%	0833 -039	246.55	0.01%
0351 -079	108.33	0.00%	0833 -040	281.55	0.01%
0351 -080	171.96	0.01%	0833 -041	256.96	0.01%
0351 -081	177.12	0.01%	0833 -042	284.70	0.01%
0351 -082	214.95	0.01%	0834 -008	6,004.64	0.19%
0351 -083	113.49	0.00%	0834 -012	5,235.42	0.16%
0351 -084	113.49	0.00%	0834 -013	2,188.04	0.07%
0351 -085	116.07	0.00%	0834 -014	1,900.26	0.06%
0351 -086	112.20	0.00%	0834 -015	1,838.75	0.06%
0351 -087	181.84	0.01%	0834 -016	1,900.26	0.06%
0351 -088	197.75	0.01%	0834 -017	1,780.58	0.05%
0351 -089	110.05	0.00%	0834 -018	3,315.09	0.10%
0351 -090	110.05	0.00%	0834 -019	2,851.19	0.09%
0351 -091	113.06	0.00%	0834 -027	8,049.37	0.25%
0351 -092	109.19	0.00%	0834:-032	145.06	0.00%
0351 -093	171.96	0.01%	0834 -033	91.12	0.00%
0351 -094	174.97	0.01%	0834 -034	197.78	0.01%
0351 -095	175.40	0.01%	0834 -035	147.33	0.00%
0351 -096	113.49	0.00%	0834 -036	160.60	0.00%
0351 -097	113.49	0.00%	0834 -037	138.26	0.00%
0351 -098	113.49	0.00%	0834 -038	144.89	0.00%
0351 -099	110.91	0.00%	0834 -039	197.43	0.01%
0351 -100	182.27	0.01%	0834 -040	93.92	0.00%

0351 -101	250.20	0.01%	0834 -041	150.83	0.00%
0351 -102	109.62	0.00%	0834 -042	145.06	0.00%
0351 -103	109.62	0.00%	0834 -043	91.47	0.00%
0351 -104	112.20	0.00%	0834 -044	199.18	0.01%
0351 -105	111.34	0.00%	0834 -045	165.84	0.01%
0351 -106	175.40	0.01%	0834 -046	165.31	0.01%
0351 -107	238.59	0.01%.	0834 -047	146.29	0.00%
0351 -108	. 222.25	0.01%	0834 -048	170.55	0.01%
0351 -109	115.21	0.00%	0834 -049	197.61	0.01%
0351 -110	115.21	0.00%	0834 -050	94.79	0.00%
0351 -111	118.22	0.00%	0834 -051	151.35	0.00%
0351 -112	119.08	0.00%	0834 -052	145.59	0.00%
0351 -113	162.93	. 0.01%	0834 -053	91.30	0.00%
0763 -001	7,325.40	0.23%	0834 -054	199.53	0.01%
0763 -002	8,047.92	0.25%	0834 -055	147.86	0.00%
0763 -005	4,279.59	0.13%	0834 -056	165.14	0.01%
0763 -006	2,043.44	0.06%	0834 -057	146.29	0.00%
0763 -007	1,637.09	0.05%	0834 -058	170.90	. 0.01%
0763 -008	1,414.50	0.04%	0834 -059	199.01	0.01%
0763 -009	8,562.17	0.26%	0834 -060	94.96	0.00%
0763 -012	3,886.47	0.12%	0834 -061	152.05	0.00%
0763 -016	3,355.04	0.10%	0834 -062	145.06	0.00%
0766 -006	24,707.88	0.76%	0834 -063	91.65	0.00%
0766 -010	4,149.49	0.13%	0834 -064	198.13	0.01%
0766 -013	11,600.45	0.36%	0834 -065	. 147.68	0.00%
0767 -008	12,286.94	0.38%	0834 -066	163.74	0.01%
0768 -013	14,568.95	0.45%	0834 -067	145.24	0.00%
0768 -021	438.11	0.01%	0834 -068	170.20	0.01%
0768 -022	249.62	0.01%	0834 -069	197.43	0.01%
0768 -023	306.48	0.01%	0834 -070	94.44	0.00%
0768 -024	304.20	0.01%	0834 -071	150.83	0.00%
0768 -025	349.12	0.01%	0834 -072	145.76	0.00%
0768 -026	472.79	0.01%	0834 -073	91.30	0.00%
0768 -027	266.96	0.01%	0834 -074	199.01	0.01%
0768 -028	330.36	0.01%	0834 -075	148.73	0.00%
0768 -029	327.80	0.01%	0834 -076	165.49	0.01%
0768 -030	384.09	0.01%	0834 -077	146.11	0.00%
0768 -031	472.51	0.01%	0834 -078	168.81	0.01%
0768 -032	266.96	. 0.01%	0834 -079	197.43	0.01%
0768 -033	330.36	0.01%	0834 -080	95.14	0.00%
0768 -034	327.23	0.01%	0834 -081	152.05	0.00%
0768 -035	225.89	0.01%	0834 -083	308.46	0.01%

3.19 35

1	1	1			
0768 -036	170.36	0.01%	0834 -144	308.46	0.01%
0768 -037	220.58	0.01%	0834 -145	308.46	0.01%
0768 -038	261.51	0.01%	0834 -146	, 308.46	0.01%
0768 -039	301.55	0.01%	0834 -147	308.46	0.01%
0768 -040	301.55	0.01%	0834 -148	308.46	0.01%
0768 -041	336.73	0.01%	0834 -149	308.46	0.01%
0768 -042	227.88	0.01%	0834 -150	308.46	0.01%
0768 -043	361.51	0.01%	0834 -151	431.53	0.01%
0768 -044	291.15	0.01%	0834 -152	433.10	0.01%
0768 -045	220.58	0.01%	0834 -153	308.46	0.01%
0768 -046	220.58	0.01%	0834 -154	308.46	0.01%
0768 -047	324.34	0.01%	0835 -001	8,566.33	0.26%
0768 -048	301.55	0.01%	0835 -002	3,105.37	0.10%
0768 -049	301.55	0.01%	0835 -003	4,613.24	0.14%
0768 -050.	339.83	0.01%	0835 -004	27,424.61	0.85%
0768 -051	227.88	0.01%	0836 -001	1,761.12	0.05%
0768 -052	361.51	0.01%	0836 -002	1,053.09	0.03%
0768 -053	291.15	0.01%	0836 -003	1,128.86	0.03%
0768 -054	220.58	0.01%	0836 -004	3,925.17	0:12%
0768 -055	220.58	0.01%	0836 -005	6,814.20	0.21%
0768 -056	324.34	0.01%	0836 -006	1,292.41	0.04%
0768 -057	261.51	0.01%	0836 -007	4,828.55	0.15%
0768 -058	301.55	0.01%	0836 -008	2,953.90	0.09%
0768 -059	339.83	0.01%	0836 -009	1,823.20	0.06%
0768 -060	227.88	0.01%	0836 -010	8,241.43	0.25%
0768 -061	361.51	0.01%	0836 -013	6,055.77	0.19%
0768 -062	291.15	0.01%	0836 -031	3,133.85	0.10%
0768 -063	220.58	0.01%	0837 -001	3,912.99	0.12%
0768 -064	220.58	0.01%	0837 -002	4,538.67	0.14%
0768 -065	324.34	0.01%	0837 -005	1,894.96	0.06%
0768 -066	301.55	0.01%	0837 -006	4,973.28	0.15%
0768 -067	301.55	0.01%	0837007	1,936.63	0.06%
0768 -068	349.12	0.01%	0837 -008	3,802.23	0.12%
0768 -069	227.88	0.01%	0837 -010	977.91	0.03%
0768 -070	361.51	0.01%	0837 -011	3,510.03	0.11%
0768 -071	327.23	0.01%	0837 -012	4,074.16	. 0.13%
0768 -072	, 4,832.88	0.15%	0837 -013	2,969.24	0.09%
0768 -073	6,281.45	0.19%	0837 -014	2,815.86	0.09%
0785 -013	5,884.74	0.18%	0837 -015	5,301.10	0.16%
0785 -038	1,357.23	0.04%	0837 -067	7,480.70	0.23%
0785 -039	1,008.52	0.03%	0837 -068	500.23	0.02%
0785 -052	4,962.24	0.15%	0837 -069	278.28	0.01%

0785 -061	303.41	0.01%	0837 -070	375.31	0.01%
0785 -062	477.71	0.01%	0837 -071	322.61	0.01%
0785 -066	176.07	0.01%	0837 -072	429.97	0.01%
0785 -067	195.66	0.01%	0837 -081	190.62	0.01%
0785 -068	81.88	0.00%	0837 -082	190.62	0.01%
0785 -069	81.88	0.00%	0837 -083	190.62	0.01%
0785 -070	180.84	0.01%	0837 -084	190.62	0.01%
0785 -071	88.91	0.00%	0837 -085	190.62	0.01%
0785 -072	93.18	0.00%	0837 -095	232.25	0.01%
0785 -073	121.81	. 0.00%	0837 -096	142.77	0.00%
0785 -074	91.93	0.00%	0837 -097	223.00	0.01%
0785 -075	87.15	0.00%	0837 -098	167.04	0.01%
0785 -076	179.33	. 0.01%	0837 -099	107.79	0.00%
0785 -077	101.47	0.00%	0837 -100	91.54	0.00%
0785 -078	186.62	0.01%	0837 -101	93.60	0.00%
0785 -079	177.82	. 0.01%	0837 -102	112.53	0.00%
0785 -080	177.82	0.01%	0837 -103	182.47	0.01%
0785 -081	195.66	0.01%	0837 -104	167.04	0.01%
0785 -082	81.88	0.00%	0837 -105	· 107.79	0.00%
0785 -083	81.88	0.00%	0837 -106	. 91.54	0.00%
0785 -084	180.84	0.01%	0837 -107	98.54	0.00%
0785 -085	88.91	0.00%	0837 -108	112.53	0.00%
0785 -086	93.18	0.00%	0837 -109	193.37	0.01%
0785 -087	121.81	0.00%	0837 -110	167.04	0.01%
0785 -088	91.93	0.00%	0837 -111	107.79	0.00%
0785 -089	² 87.15	0.00%	0837 -112	91.54	0.00%
0785 -090	179.33	0.01%	0837 -113	98.54	0.00%
0785 -091	101.47	0.00%	0837 -114	112.53	0.00%
0785 -092	186.62	0.01%	0837 -115	193.37	0.01%
0785 -093	177.82	0.01%	0837116	167.04	0.01%
0785 -094	177.82	0.01%	0837 -117	103.47	0.00%
0785 -095	195.66	0.01%	0837 -118	91.54	0.00%
0785 -096	81.88	0.00%	0837 -119	98.54	0.00%
0785 -097	81.88	0.00%	0837 -120	112.53	0.00%
0785 -098	180.84	0.01%	0837 -121	193.37	0.01%
0785 -099	88.91	0.00%	0837 -122	167.04	0.01%
0785 -100	93.18	0.00%	0837 -123	103.47	0.00%
0785 -101	121.81	0.00%	0837 -124	210.86	0.01%
0785 -102	91.93	0.00%	0837 -125	98.54	0.00%
0785 -103	87.15	0.00%	0837 -126	207.36	0.01%
0785 -104	179.33	0.01%	0837 -127	103.47	0.00%
0785 -105	101.47	.0.00%	0837 -128	161.90	0.00%

0785 -106	186.62	0.01%	0837 -129	98.54	0.00%
0785 -107	177.82	0.01%	0837 -130	221.97	0.01%
0785 -108	176.07	0.01%	0837 -131	201.40	0.01%
0785 -109	140.40	0.00%	0837 -132	161.90	0.00%
0785 -110	81.88	0.00%	0854 -002	8,720.10	0.27%
0785 -111	81.88	0.00%	0854 -003	4,152.97	0.13%
0785 -112	180.84	0.01%	0854 -004	1,891.98	0.06%
0785 -113	88.91	0.00%	0854 -005	4,710.04	0.15%
0785 -114	93.18	0.00%	0854 -006	5,040.58	0.16%
0785 -115	121.81	0.00%	0854 -011	3,111.68	0.10%
0785 -116	91.93	0.00%	0854 -012	126.81	0.00%
0785 -117	87.15	0.00%	0854 -013	215.94	0.01%
0785 -118	179.33	0.01%	0854 -014	76.19	0.00%
0785 -119	101.47	0.00%	0854 -015		0.00%
0785 -120	186.62	0.01%	0854 -016	76.85	0.00%
0785 -121	177.82	0.01%	0854 -017	136.44	0.00%
0785 -122	177.82	0.01%	0854 -018	141.92	0.00%
0785 -123	81.88	0.00%	0854 -019	142.08	0.00%
0785 -124	81.88	0.00%	0854 -020	135.94	0.00%
0785 -125	180.84	0.01%	0854 -021	74.36	0.00%
0785 -126	88.91	0.00%	0854 -022	85.48	0.00%
0785 -127	93.18	0.00%	0854 -023	205.49	0.01%
0785 -128	121.81	0.00%	0854 -024	186.90	0.01%
0785 -129	91.93	0.00%	0854 -025	186.56	0.01%
0785 -130	87.15	0.00%	0854 -026	203.16	0.01%
0785 -131	179.33	0.01%	0854 -027	181.25	0.01%
0785 -132	101.47	0.00%	0854 -028	113.37	0.00%
0785 -133	186.62	0.01%	0854 -029	192.54	0.01%
0785 -134	177.82	0.01%	0854 -030	67.06	0.00%
0792 -003	2,991.44	0.09%	0854 -031	107.22	0.00%
0792 -007A	2,604.58	0.08%	0854 -032	167.31	0.01%
0792 -007D	2,947.12	0.09%	0854 -033	172.12	0.01%
0792·-007E	3,917.30	0.12%	0854 -034	79.01	0.00%
0792 -031	8,071.98	0.25%	0854 -035	124.49	0.00%
0792T-001A	2,513.67	0.08%	0854 -036	79.51	0.00%
0809 -001	3,833.01	0.12%	0854 -037	164.32	0.01%
0809 -002	2,368.54	0.07%	0854 -038	66.56	0.00%
0809 -003	2,068.03	0.06%	0854 -039	123.82	0.00%
0809 -003A	952.57	0.03%	0854 -040 :	111.87	0.00%
0809 -004	3,543.21	0.11%	0854 -041	123.82	0.00%
0809 -004A	3,627.72	0.11%	0854 -042	67.06	0.00%
0809 -005	1,611.01	0.05%	0854 -043	195.53	0.01%

0000 000	1 (00 20]	0.05%	0054 044	72.70	0.000/
0809 -006	1,688.39	~~~~~~	0854 -044	72.70	0.00%
0809 -007	4,367.63	0.13%	0854 -045	140.59	0.00%
0809 -011	3,361.56	0.10%	0854 -046	164.82	0.01%
0809 -012	1,577.27	0.05%	0854 -047	169.80	0.01%
0809 -014	12,195.30	0.38%	0854 -048	107.22	0.00%
0809 -015	1,924.54	0.06%	0854 -049	189.72	0.01%
0809 -016	2,029.56	0.06%	0854 -050	189.72	0.01%
0809 -017	2,055.64	0.06%	0854 -051	122.50	0.00%
0809 -018	942.79	0.03%	0854 -052	107.22	0.00%
0809 -019	1,914.78	0.06%	0854 -053	167.31	0.01%
0809 -020	1,693.51	0.05%	0854 -054	172.12	0.01%
0809 -021	6,410.32	0.20%	0854 -055	79.01	0.00%
0809 -022	3,310.59	0.10%	0854 -056	79,01	0.00%
0809 -029	147.74	0.00%	0854 -057	79.51	0.00%
0809 -030	123.33	0.00%	0854 -058	164.32	0.01%
0809 -031	226.58	0.01%	0854 -059	66.56	0.00%
0809 -032	223.89	0.01%	0854 -060	123.82	0.00%
0809 -033	. 209.61	0.01%	0854 -061	110.54	0.00%
0809 -034	184.99	0.01%	0854 -062	123.82	0.00%
0809 -035	223.89	0.01%	0854 -063	67.06	0.00%
0809 -036	224.72	0.01%	0854 -064	157.19	0.00%
0809 -037	226.58	0.01%	0854 -065	143.74	0.00%
0809 -038	166.37	0.01%	0854 -066	140.59	0.00%
0809 -039	163.68	0.01%	0854 -067	164.82	0.01%
0809 -040	162.44	0.01%	0854 -068	169.80	0.01%
0809 -041	130.36	0.00%	0854 -069	107.22	0.00%
0809 -042	165.54	0.01%	0854 -070	. 122.50	0.00%
0809 -043	165.54	0.01%	0854 -071	107.22	0.00%
0809 -044	166.37	0.01%	0854 -072	167.31	0.01%
0809 -061	221.64	0.01%	0854 -073	172.12	0.01%
0809 -062	221.64	0.01%	0854 -074	79.01	0.00%
0809 -063	221.64	0.01%	0854 -075	124.49	0.00%
0809 -064	221.64	0.01%	0854 -076	79.51	0.00%
0811 -010	4,923.04	0,15%	0854 -077	164.32	0.01%
0811 -012	4,641.45	0.14%	0854 -078	66.56	0:00%
0811 -018	6,919.59	0.21%	0854 -079	123.82	0.00%
0811 -020	9,023.70	0.28%	0854 -080	110.54	0.00%
0811 -020	11,042.11	0.34%	0854 -081	123.82	0.00%
0811 -022	16,154.38	0.50%	0854 -082	67.06	0.00%
0811 -031		0.39%	.0854 -083	157.19	
	12,635.23				0.00%
0813 -008	28,432.81	0.88%	0854 -084	162.66	. 0.01%
0813 -009	22,008.07	0.68%	0854 -085	140.59	0.00%


3.19 39

0813 -010	6,968.15	0.22%	0854 -086	171.63	0.01%
0814 -001	8,524.51	0.26%	0854 -087	169.80	0.01%
0814 -003	1,453.76	0.04%	0854 -088	107.22	0.00%
0814 -010	3,780.86	0.12%	0854 -089	122.50	0.00%
0814 -014	15,520.56	0.48%	0854 -090	107.22	0.00%
0814 -015	9,902.51	0.31%	0854 -091	167.31	0.01%
0814 -016	3,557.65	0.11%	0854 -092	171.96	0.01%
0814 -019	2,858.46	0.09%	0854 -093	143.58	0.00%
0814 -020	24,877.29	0.77%	0854 -094	144.07	0.00%
0814 -021	4,688.60	0.14%	0854 -095	164.32	0.01%
0814 -022	17,899.91	0.55%	0854 -096	66.56	0.00%
0816 -003	11,519.13	0.36%	0854 -097	123.82	0.00%
0816 -005	2,319.19	0.07%	0854 -098	110.54	0.00%
0816 -006	4,589.66	0.14%	0854 -099	123.82	0.00%
0816 -009	7,716.75	0.24%	0854 -100	67.06	0.00%
0816 -012	1,729.07	0.05%	0854 -101	164.32	0.01%
0816 -013	1,933.17	0.06%	0854 -102	142.91	0.00%
0816 -014	1,782.28	0.06%	0854 -103	140.59	0.00%
0816 -015	2,197.11	0.07%	0854 -104	171.63	0.01%
0816 -020	795.66	0.02%	0854 -105	169.80	0.01%
0816 -021	890.14	0.03%	0854 -106	107.22	0.00%
0816 -023	715.76	0.02%	0854 -107	122.50	0.00%
0816 -024	540.10	0.02%	0854 -108	107.22	0.00%
0816 -025	873.61	0.03%	0854 -109	167.31	0.01%
0816 -026	1,062.21	0.03%	0854 -110	171.96	0.01%
0816 -027	627.39	0.02%	0854 -111	143.58	0.00%
0816 -028	659.88	0.02%	0854 -112	146.89	0.00%
0816 -029	445.84	0.01%	0854 -113	164.32	0.01%
0816 -030	219.23	0.01%	0854 -114	66.56	0.00%
0816 -031	223.87	0.01%	0854 -115	123.82	0.00%
0816 -032	413.35	0.01%	0854 -116 -	110.54	0.00%
0816 -033	4,711.78	0.15%	0854 -117	123.82	0.00%
0816 -034	294.51	0.01%	0854 -118	. 67.06	0.00%
0816 -035	340.34	0.01%	0854 -119	164.32	0.01%
0816 -036	223.50	0.01%	0854 -120	142.91	0.00%
0816 -037	308.89	0.01%	0854 -121	140.59	0.00%
0816 -038	315.18	0.01%	0854 -122	171.63	0.01%
0816 -039	319.97	0.01%	0854 -123	169.80	0.01%
0816 -040	321.47	0.01%	0854 -124	106.39	0.00%
0816 -041	320.57	0.01%	0854 -125	122.50	0.00%
0816 -042	223.80	0.01%	0854 -126	107.22	0.00%
0816 -043	208.22	0.01%	0854 -127	167.31	0.01%

0816 -044	207.02	0.01%	0854 -128	171.96	0.01%
0816 -045	267.54	0.01%	0854 -129	143.58	0.00%
0816 -046	313.38	0.01%	0854 -130	144.07	0.00%
0816 -047	223.50	0.01%	0854 -131	253.95	0.01%
0816 -048	319.67	0.01%	0854 -132	123.82	0.00%
0816 -049	315.18	0.01%	0854 -133	110.54	0.00%
0816 -050	319.97	0.01%	0854 -134	123.82	0.00%
0816 -051	321.47	0.01%	0854 -135	248.14	0.01%
0816 -052	320.57	0.01%	0854 -136	142.91	. 0.00%
0816 -053	223.80	0.01%	0854 -137	140.59	0.00%
0816 -054	208.22	0.01%	0854 -138	171.63	0.01%
0816 -055	207.02	0.01%	0854 -139	169.80	0.01%
0816 -056	267.54	0.01%	0854 -140	106.39	0.00%
0816 -057	309.19	0.01%	0854 -141	497.87	0.02%
0816 -058	219.31	. 0.01%	0854 -142	498.16	0.02%
0816 -059	315.48	0.01%	0854 -143	252.95	0.01%
0816 -060	310.98	0.01%	0854 -144	145.12	0.00%
0816 -061	315.78	0.01%	0854 -145	230.01	0.01%
0816 -062	317.27	0.01%	0854 -146	235.17	0.01%
0816 -063	316.68	0.01%	0854 -147	152.57	0.00%
0816 -064	223.80	0.01%	0854 -148	161.46	0.00%
0816 -065	208.22	0.01%	0854 -149	252.95	0.01%
0816 -066	207.02	0.01%	0854 -150	145.12	0.00%
0816 -068	328.05	0.01%	0854 -151	230.01	0.01%
0816 -069	464.54	0.01%	0854 -152	235.17	0.01%
0816 -070	294.44	0.01%	0854 -153	152.57	0.00%
0816 -071	209.44	0.01%	0854 -154	161.46	0.00%
0816 -072	310.46	0.01%	0854 -155	252.95	0.01%
0816 -073	209.44	0.01%	0854 -156	145.12	0.00%
0816 -074	209.44	0.01%	0854 -157	. 230.01	0.01%
0816 -075	231.61	0.01%	0854 -158	235.17	0.01%
0816 -076	179.87	0.01%	0854 -159	152.57	0.00%
0816 -077	192.19	0.01%	0854 -160	161.46	0.00%
0816 -078	368.36	. 0.01%	0854 -161	252.95	0.01%
0816 -079	317.85	0.01%	0854 -162	145.12	0.00%
0816 -080	214.36	0.01%	0854 -163	230.01	0.01%
0816 -081	331.40	0.01%	0854 -164	235.17	0.01%
0816 -082	214.36	0.01%	0854 -165	152.57	0.00%
0816 -083	214.36	0.01%	0854 -166	161,46	0.00%
0816 -084	335.10	0.01%	3505 -001	7,907.15	0.24%
0816 -085	293.21	0.01%	3505 -004	3,142.01	. 0.10%
0816 -086	376.98	0.01%	3505 -007	925.41	0.03%
		J			

3.19 41

the state of the s				•	
0816 -087	317.85	0.01%	3505 -008	1,850.83	0.06%
0816 -088	214.36	0.01%	3505 -032	11,703.46	0.36%
0816 -089	331.40	0.01%	3505 -032A	4,904.44	0.15%
0816 -090	214.36	0.01%	3505 -033	4,980.08	0.15%
0816 -091	214.36	0.01%	3505 -033A	1,741.75	0.05%
0816 -092	335.10	0.01%	3506 -003A	3,007.41	0.09%
0816 -093	293.21	0.01%	3506 -004	26,939.61	0.83%
0816 -094	376.98	0.01%	3507 -040	109,161.56	3.37%
0816 -095	317.85	0.01%	3507 -041	66,383.39	2.05%
0816 -096	214.36	0.01%	3508 -001	68,445.30	2.11%
0816 -097	331.40	0.01%	Private Parcels	1,219,209.69	37.63%
			Public Parcels	2,021,177.45	62.37%
			Total All		
			Parcels	3,240,387.14	100.00%



NBS
helping communities
fund tornorrow
nbsgov.com

Corporate Headquarters 32605 Temecula Parkway, Suite 100 Temecula, CA 92592 Toll free: 800.676.7516

TABLE OF CONTENTS

1.	ENGINEE	R'S STATEMENT	1
2.	INTRODI	UCTION	2
	2.1	District History	2
	2.2	Proposed Duration	
	2.3	Location	2
	2.4	Legislative Context	2
	2.5	Court Rulings	
3.	IMPROV	'EMENTS	5
	3.1	Cleaning and Maintenance	5
į	3.2	Safety and Activation	
	3.3	Marketing and Communications	
	3.4	Administration and Contingency	6
4.	ASSESSI	MENTS	7
	4.1	Initial Maximum Assessment Rates	7
	4.2	Annual Assessment Rate Increases	7
	4.3	Rate Development	8
	4.4	Data for Annual Assessment Calculations	8
	4.5	Appeals	9
	4.6	Method of Collection	9
5,	SPECIAL	BENEFITS	. 10
	5.1	Improved Aesthetics	
	5.2	Increased Safety	. 10
	5.3	Increased Promotional Activity	. 10
	5.4	Improved Livability	. 10
6.	SPECIAL	BENEFIT DISTRIBUTION	. 11
	6.1	Parcel Characteristics	. 11
	6.2	Land Use Types	. 12
	6.3	Zones of Benefit	. 14
	6.4	Total Special Benefit Points	. 14
7.	SEPARA	TION AND QUANTIFICATION OF GENERAL BENEFITS	. 15
	7.1	Summary	. 15
	7.2	Detailed Analysis	. 15
8.	BUDGE	Т	. 19
	8.1	Balance to Be Assessed	. 19
9.	ASSESS	MENT RATE DEVELOPMENT	. 20
	9.1	Assessment per Special Benefit Point	. 20
	9.2	Component Values	
10.	BOUND	DARY MAP	. 22
11.	ASSESS	MENT ROLL	. 23
12,	REFERE	NCES	. 24
13.	APPENI	DICES	. 25

1. ENGINEER'S STATEMENT

The assessments described in this Report have been prepared pursuant to Article XIII D of the California Constitution and the Property and Business Improvement District Law of 1994 as augmented and modified by Article 15 of the San Francisco Business and Tax Regulations Code (collectively, the "Assessment Law"). In preparing these assessments:

- I have identified all parcels that will have a special benefit conferred upon them by the Improvements described in Section 2 of this Report (the "Specially Benefited Parcels").
 - a. For particulars as to the identification of these parcels, reference is made to the Assessment Diagram, a copy of which is included in Section 10 of this Report.
- 2. I have assessed the estimated costs and expenses of the Improvements upon the Specially Benefited Parcels. In making such assessment:
 - a. The proportionate special benefit derived from the Improvements by each Specially Benefited Parcel was determined in relationship to the total special benefits derived by all Specially Benefited Parcels;
 - No assessment has been imposed on any Specially Benefited Parcel which exceeds the reasonable cost of the proportional special benefit conferred on such parcel by the Improvements; and
 - c. The general benefits have been separated from the special benefits and only special benefits have been assessed.

I, the undersigned, respectfully submit this Engineer's Report and, to the best of my knowledge, information and belief, this Report, the assessments, and the Assessment Diagram herein have been prepared and computed in accordance with the Assessment Law.

lohhiG: Egan

(Assessment Engineer

R.C.E. 14853

3/20119



2. INTRODUCTION

2.1 District History

The Board of Directors for the Civic Center Community Benefit District (CBD) desires that the City levy an assessment to fund certain services and activities (the "Improvements") as described in Section 2 of this Report. The proposed assessment is subject to the substantive and procedural requirements described in Section 4, Article XIII D of the California Constitution ("Article XIII D").

The City is authorized to levy an assessment pursuant to the Property and Business Improvement District Law of 1994 as augmented and modified by Article 15 of the San Francisco Business and Tax Regulations Code (collectively, the "PBID Law").

The proposed assessment district will be known as the "Civic Center Property and Business Improvement District" ("District"). The City formed an assessment district in the Civic Center area in 2010 with a ten-year term. The City desires to renew the assessment district and expand the boundary through the proposed formation of the District. The City's Board of Supervisors will act as the legislative body for the District. The CBD is the non-profit owners' association that will represent the interests of the property owners. The CBD will make recommendations to the City regarding the budget, services to be provided, and assessment rates.

2.2 Proposed Duration

Assessments for the proposed District will be levied upon renewal of the District, to fund District Improvements over the next 15 years. The first levy of assessments for improvements will be Fiscal Year 2019/20 and the final levy will be Fiscal Year 2033/34.

2.3 Location

The District will be located in the Civic Center area of the City. The District will generally be bounded by Golden Gate Avenue and Turk Street to the North, Market Street to the South, 7th Street to the East, and Gough Street to the West. A boundary map is provided in Section 10 of this report, which shows the specific boundaries and parcel frontages to be included in the District.

2.4 Legislative Context

This Engineer's Report is intended to comply with the requirements of Article XIII D and the PBID Law. The following is a description of the legislative context within which this report is written.

In 1996, California Voters adopted Proposition 218, the "Right to Vote on Taxes Act" which added Articles XIII C and XIII D to the California Constitution. Article XIII D imposes certain substantive and procedural requirements on any agency that wishes to levy special assessments.

The substantive requirements are twofold: (1) assessments can only be imposed for a "special benefit" conferred on an assessed parcel, and (2) assessments must be no greater than the reasonable cost of the proportionate special benefit conferred on an assessed parcel.



The special benefit and proportionality requirements are described in Section 4, Subdivision (a) of Article XIII D: "An agency which proposes to levy an assessment shall identify all parcels which will have a special benefit conferred upon them and upon which an assessment will be imposed. The proportionate special benefit derived by each identified parcel shall be determined in relationship to the entirety of the capital cost of a public improvement, the maintenance and operation expenses of a public improvement, or the cost of the property related service being provided. No assessment shall be imposed on any parcel which exceeds the reasonable cost of the proportional special benefit conferred on that parcel. Only special benefits are assessable, and an agency shall separate the general benefits from the special benefits conferred on a parcel. ..."

In addition to its substantive requirements, Article XIII D imposes certain procedural requirements, which include preparing an engineer's report, providing written notice to property owners, providing assessment protest ballots to property owners, holding a public hearing, and tabulating the assessment protest ballots.

2.5 Court Rulings

Since the initial passage of Proposition 218, several court rulings have helped provide context and direction on the practical implementation procedures and requirements for levying assessments. Several of the key concepts from these rulings are summarized below.

2.5.1 GENERAL BENEFIT

Article XIII D requires an agency to separate the general benefits from the special benefits conferred because only special benefits are assessable.

The Court of Appeal in Golden Hills Neighborhood Assn., Inc. v. City of San Diego (2011) (Golden Hills) clarified this concept by stating, "Separation and quantification of general and special benefits must be accomplished by apportioning the cost of a service or improvement between the two and assessing property owners only for the portion of the cost representing special benefits."

The Court of Appeal in *Beutz v. County of Riverside* (2010) (*Beutz*) quoted from the Legislative Analyst's Office pamphlet titled "Understanding Proposition 218" which states an agency must, "*estimate the amount of special benefit landowners would receive from the project or service, as well as the amount of 'general benefit.' This step is needed because Proposition 218 allows local government to recoup from assessments only the proportionate share of cost to provide the special benefit."*

The Court in Beutz further stated, "Separating the general from the special benefits of a public improvement project and estimating the quantity of each in relation to the other is essential if an assessment is to be limited to the special benefits."

2.5.2 BENEFIT-BASED NOT COST-BASED

In Bonander v. Town of Tiburon (2009) (Tiburon), the Court of Appeal clarified the idea that assessments must be apportioned based upon benefit rather than cost. The Court stated, "Proportionate special benefit is the basis upon which a project's total assessable costs are apportioned among parcels within an assessment district."

The assessment on a particular property cannot be based on the relative cost of the improvements, but rather the special benefit conferred on such property. The Court in *Tiburon* also stated, "an assessment



represents the entirety of the cost of the improvement or property-related service, less any amount attributable to general benefits (which may not be assessed), allocated to individual properties in proportion to the relative special benefit conferred on the property."

2.5.3 PUBLIC PROPERTY

Section 4, Subdivision (a) of Article XIII D states, in part, "Parcels within a district that are owned or used by any agency, the State of California or the United States shall not be exempt from assessment unless the agency can demonstrate by clear and convincing evidence that those publicly owned parcels in fact receive no special benefit." Historically, there were differing opinions about the application of this requirement. The language in Article XIII D seemed clear that publicly owned property could not be exempted, but it was unclear whether the language required publicly owned property to be assessed.

The Court of Appeal in Manteca Unified School District v. Reclamation District No. 17 et al (2017) (Manteca) clarified this issue by stating, "section 4, subdivision (a) of article XIII D of the California Constitution unambiguously conditions any continuing benefit assessment exemption on a showing by clear and convincing evidence of no special benefit."

2.5.4 IMPRECISION

The Court in *Tiburon* acknowledged the difficulty of trying to precisely assign and measure special benefit, stating, "Any attempt to classify special benefits conferred on particular properties and to assign relative weights to those benefits will necessarily involve some degree of imprecision."

The Court in *Tiburon* went on to say that a formula assigning equal weight to different special benefits "may be a legally justifiable approach to measuring and apportioning special benefits, [but] it is not necessarily the only valid approach. Whichever approach is taken to measuring and apportioning special benefits, however, it must be both defensible and consistently applied."

3. IMPROVEMENTS

The proposed District will fund the following services and activities (the "Improvements"):

- Cleaning and Maintenance
- Safety and Activation
- Marketing and Communications

The Improvements to be funded are those currently desired by District stakeholders and believed to be of benefit to District properties. Every effort will be made to provide the services and activities according to the estimates provided. Below is a description of the anticipated Improvements for the first year of the District.

3.1 Cleaning and Maintenance

Cleaning and maintenance services including sidewalk sweeping, graffiti removal, and landscape maintenance will be provided along the frontages of property within the District from 6 a.m. to 6 p.m. seven days per week.

Zones 1 and 2 will each receive 40 hours of pressure washing per week. Workforce Development Cleaners, or similar, will also provide an enhanced level of cleaning and maintenance services in Zone 2, Monday through Friday.

3.2 Safety and Activation

Ambassadors will provide information, referrals, and support for pedestrians in Zone 1 from 7 a.m. to 7 p.m. seven days per week, and from 6 p.m. to 11 p.m. Tuesday through Saturday.

Stewards providing information, referrals, and support for pedestrians will serve Zone 2 from 7 a.m. to 7 p.m. seven days per week.

A Garage Greeter will be stationed at the Civic Center Garage in Zone 2 street-level elevators and pay stations for pedestrian/customer service from 6 p.m. to 11 p.m., five nights per week (Tuesday through Saturday).

Activation may include, but is not limited to, oversight of the Civic Center Plaza café kiosk (which the CBD owns), and the daily setup of tables, chairs and games in Civic Center Commons. Additional Activation may include programs and events such as markets, public art installations, musical performances, block parties, recreational activities, and the annual Holiday Tree Lighting.



3.3 Marketing and Communications

The District will provide the following marketing and communications services to improve the District's image and visibility, communicate with District stakeholders, and to communicate activities taking place within the District. Work may include, but is not limited to, the following:

- District Stakeholder Outreach
- Website & Social Media
- Service Presentations
- General Benefit Fundraising
- Branding
- Events
- Media Relations
- Destination Marketing

3.4 Administration and Contingency

Administration includes daily oversight and operation of the District, adherence to the Management District Plan, and compliance with audit/reporting requirements. The Improvements will be managed by a professional staff that will oversee the District's services, which will be delivered seven days per week. Administration includes efforts to actively work on behalf of the District to ensure City and County services and policies support the District. Also included in this category are administrative expenses necessary to manage the District services. District funds for Administration may be used to establish and/or renew the District. A well-managed District provides necessary oversight and guidance that produces higher quality and more efficient programs.

The assessments will also fund a contingency reserve that may be used to cover possible unforeseen future expenses and help to smooth out cash flows, which are affected by the timing of property owner payments.



4. ASSESSMENTS

4.1 Initial Maximum Assessment Rates

The rates below represent the maximum assessment rates for Fiscal Year 2019/20:

	Zone 1		
Land Use Type (1)	Rate per Front ft	Rate per Bldg sq ft	Rate per Lot sq ft
Commercial, Office, Cultural	\$15.24399	\$0.05217	\$0.21773
Residential	15.24399	0.05217	0.21773
Educational, Philanthropic/Religious/Charitable	10.16266	0.03478	0.14515

		Zone 2	
Land Use Type (1)	Rate per Front ft	Rate per Bldg sq ft	Rate per Lot sq ft
Commercial, Office, Cultural	\$36.12826	\$0.12364 ·	\$0.51601
Residential	36.12826	0.12364	0.51601
Educational, Philanthropic/Religious/Charitable	24.08550	0.08243	0.34401

⁽¹⁾ Land use types are defined in Section 5.2

Based on the most recent parcel characteristics, these rates are expected to generate approximately \$3,240,387 in revenue during the first year of levy (2019/20). This assessment revenue will be supplemented by non-assessment funds of \$163,381, to meet the total estimated 2019/20 budget of \$3,403,768. Non-assessment funds represent 4.8% of the total budget, which corresponds to the general benefit percentage identified in the Separation and Quantification of General Benefits section of this report.

Future changes to parcel characteristics (lot, building, frontage, and land use) may cause changes in the total assessment revenue. The assessment revenue for any given year will be the product of the District's parcel characteristics and the budget in effect for such fiscal year. Development within the District that increases the overall building square footage, for example, will lead to increased assessment revenue, even if assessment rates are not increased.

4.2 Annual Assessment Rate Increases

Each year the maximum assessment rates may be increased by up to 5% per year. Each year, prior to the annual levy of assessments, the CBD shall estimate the cost to fund the Improvements for the upcoming year. The assessment rates shall be levied at amounts necessary to generate sufficient revenue to meet the estimated costs to fund the Improvements. However, except for increases due to development as set forth in Section 4.1, annual assessment rate increases cannot exceed 5%.



4.3 Rate Development

The rates in Section 4.1 are the product of a detailed analysis presented in Sections 6 through 9 of this report.

4.4 Data for Annual Assessment Calculations

Each year, as part of the assessment calculation procedures, the CBD shall determine the land use type for each parcel based on the County Assessor's use code or other appropriate supplementary information. The parcel characteristics of lot square footage and building square footage shall similarly be based on the County Assessor's secured rolled data for the applicable year and may be supplemented with other reliable data sources. The frontage of each parcel shall be determined by reference to County Assessor's parcel maps or, if necessary, to GIS data.

Assessment amounts may change over time in accordance with changes to parcel characteristics including land use type and building square footage.

4.4.1 MIXED USE

Parcels in the District may have multiple land uses and could be categorized as having more than one of the identified land use types. If the CBD is made aware of a parcel with more than one land use type, the following shall apply:

If there are multiple land use types on one parcel, but those land use types all have the same assessment rate, the CBD shall select the most appropriate land use type designation and levy the applicable assessment rates.

If there are multiple land use types on one parcel, and those land use types have different assessment rates, the CBD shall attempt to separate out the land use types by actual building square footage. The CBD shall then pro-rate the total underlying lot square footage and frontage feet proportion to the building square footage assigned to each land use type. After each land use type is assigned lot square feet, building square feet, and frontage feet, the CBD shall calculate the applicable assessment rates for the respective land use types.

For example, if a parcel has both Educational and Office uses, the Educational land use represents 40% of the total building square footage, and the Office land use represents 60% of the total building square footage, the underlying lot's frontage and lot square footage shall be assigned 40% to the Educational land use and 60% to the Office land use. Those characteristics assigned to the Educational land use shall be used to calculate an assessment at the Educational rates, and those characteristics assigned to the Office land use shall be used to calculate the remaining portion of the assessment at the Office rates.

If there are multiple land use types on one parcel and those land use types have different assessment rates, but data sufficient to delineate the building square footages is not available, the CBD shall choose the most appropriate land use type and the assessment shall be calculated according to those rates.



4.5 Appeals

If a property owner believes the data used to calculate their assessment is inaccurate or that the identified land use type is incorrect, the property owner may submit, in writing, a request for review to the CBD. The property owner shall provide documentation needed to support the request for review. The CBD shall review the request and provide a response to the property owner. The property owner must be current in the payment of all assessments when filing the request for review and must remain current during the review process. The property owner should continue to pay all amounts owed according to the County's due dates.

If the review results in changes to any parcel characteristics used to compute the assessment, the CBD shall recalculate the assessment. When recalculating the assessments, the assessment rates actually applied in such fiscal year shall be used. Only the assessment for the parcel or parcels subject to review shall be recalculated.

If the recalculated assessment is less than the amount submitted to the County on the secured property tax roll, the difference shall be credited back to the property owner. This credit shall be limited to the current fiscal year and the prior fiscal year, if applicable. The "fiscal year" shall follow the County's fiscal year for property taxes, from July 1 to June 30. The applicable fiscal year shall be determined by the date the request for review is submitted to the CBD.

For example, if a request for review is submitted to the CBD during Fiscal Year 2020/21, the Fiscal Year 2020/21 and 2019/20 assessments will be reviewed. The property owner credit shall be limited to any difference calculated for Fiscal Year 2020/21 (the current fiscal year) and Fiscal Year 2019/20 (the prior fiscal year).

The credit may be provided in the form of a check to the property owner, an adjustment to the current year's property tax roll (if possible), or a credit to the succeeding year's assessment thereby reducing the amount placed on the secured property tax roll for such year.

If the recalculated assessment is greater than the amount submitted to the County on the secured property tax roll, the CBD shall apply the recalculated assessment to the succeeding year's property tax roll and no adjustments shall be made to the prior or current fiscal years' assessments.

If a property owner is dissatisfied with the CBD's decision on their appeal, the property owner may appeal the matter further to the City (OEWD), who shall make a conclusive determination and whose decision shall be final.

4.6 Method of Collection

The assessments will be collected annually on the County Treasurer & Tax Collector's ("Treasurer") secured property tax roll. The assessments will be subject to the Treasurer's assigned due dates and late penalties. However, the City may choose to collect the assessments in an alternate manner (including directly billing the property owner) as may be deemed appropriate or necessary by the City.



5. SPECIAL BENEFITS

The Improvements will confer special benefits upon certain parcels within the proposed District. This section provides a description of those special benefits.

5.1 Improved Aesthetics

Several of the proposed services will confer aesthetic benefits. The cleaning and maintenance services are designed to improve the visual appearance immediately surrounding properties within the District. It is believed a cleaner environment is more aesthetically pleasing. Research shows that when areas where consumers conduct business are more aesthetically pleasing, they are also more desirable (Vilnai-Yavetz 2010). Therefore, the Improvements will confer aesthetic benefits.

5.2 Increased Safety

Research has shown vandalism, such as graffiti, is a key factor in determining attitudes about safety (Austin 2007). The perception of neighborhood problems has a stronger effect on the fear of crime than demographic factors (Dowler 2003). If this research holds true, the proposed District's graffiti removal services should have a positive effect on reducing fear of crime.

Research has shown that business improvement districts that provide services such as the stewards and ambassadors proposed within the District have been successful in reducing crime rates (Brooks 2005). The increased safety should be experienced by both residential and non-residential properties. Research shows there are safety benefits related to living in or near a commercial area managed by a business improvement district (Hoyt 2005). Therefore, the Improvements will confer safety benefits.

5.3 Increased Promotional Activity

The Improvements will confer promotional benefits upon certain parcels within the proposed District. Certain land use types are interested in attracting customers, tenants, patrons, or visitors, or a combination thereof. The Improvements will promote the area, thereby helping to attract these groups. These groups, whether customers, tenants, patrons, or visitors, are interested in utilizing each property for its intended design. Although these groups vary according to their intended use of the property, the commonality can be found in each land use type's advantage gained by attracting their specific group. Therefore, the Improvements will confer promotional benefits.

5.4 Improved Livability

Livability can have a wide range of meanings but as used in this analysis it represents the desirability to reside in an area based on the characteristics of urban environments that make them more attractive places to live (Throsby 2005). The proposed Improvements will positively impact the urban environment by creating a sense of place and local identity and improving feelings of security, all of which can influence livability. Therefore, the Improvements will confer livability benefits.



6. SPECIAL BENEFIT DISTRIBUTION

As described in the Introduction, once special benefits are identified, those special benefits must then be assigned based on the estimated proportionate special benefit derived by each parcel. This section describes the assignment of special benefit to each parcel.

6.1 Parcel Characteristics

The following parcel characteristics are used to determine each parcel's proportionate special benefit:

- Lot square footage
- Building square footage
- Linear frontage

Parcels of the same land use type will experience different degrees of special benefit in relation to differences in their lot size, building size, and linear frontage. For example, a parcel with a large building will experience greater special benefit than a parcel with a small building. Accordingly, as lot size, building size, and linear frontage increase, parcels are considered to receive proportionately greater special benefit. Therefore, these parcel characteristics are deemed appropriate factors for determining proportional special benefit.

In order to relate differing parcel characteristics to one another, a relative factor is determined for each.

6.1.1 LOT FACTOR

The average lot size in the proposed District is approximately 4,620 square feet. Each parcel's actual lot size was divided by the District's average lot size to determine a Lot Factor.

6.1.2 BUILDING FACTOR

The average building size in the proposed District is approximately 19,280 square feet. Each parcel's actual building size was divided by the District's average building size to determine a Building Factor.

6.1.3 FRONTAGE FACTOR

The average linear frontage in the proposed District is approximately 66 feet. Each parcel's actual linear frontage was divided by the District's average linear frontage to determine a Frontage Factor.



6.2 Land Use Types

In addition to lot size, building size, and linear frontage, a parcel's land use type will also affect the special benefits received. Following the calculation of each parcel characteristic factor, Land Use Benefit Points were assigned. These benefit points correspond to the special benefits described in Section 4.

Each parcel within the proposed District is assigned a land use type for purposes of determining the special benefits received. Below is a description of the land use type categories to be assessed within the proposed District.

Commercial land use types include parcels used for a commercial purpose including, but not limited to, retail, restaurants, parking lots, parking garages, hotels/motels, and hospitals.

Office land use types include parcels used as administrative workplaces whether privately or publicly owned including courthouses, administration offices of educational institutions, and governmental administration (including, but not limited to, the Public Utilities Commission, SFMTA, and City Hall).

Cultural land use types include parcels used for cultural or entertainment purposes such as museums, theaters, and libraries as well as artistic performance venues (including Civic Center Plaza) and auditoriums, whether publicly or privately owned.

Residential land use types include parcels used as residential dwellings including condominiums and for-rent multi-unit parcels such as duplexes, triplexes, and apartments of four or more units.

Educational land use types include parcels used for instructive purposes whether privately or publicly owned including SFUSD school sites, the Chris Hellman Center for Dance (SF Ballet school), SF Conservatory of Music, City College of SF, and the Boys & Girls Club.

Philanthropic/Religious/Charitable land use types include parcels used for humanitarian assistance, faith-based meetings, or benevolent social organization meetings, and are operated by non-profit entities not otherwise included in the definition of Cultural.

As described below, some special benefits are conferred upon all land use types, and others are conferred only upon certain land use types.

6.2.1 APPORTIONING AESTHETIC BENEFITS

The aesthetic benefits conferred by the Improvements will be enjoyed by all assessable land use types. The benefit of visual appeal is not restricted to any particular land use. A more attractive public environment can be enjoyed by all parcels irrespective of land use type. Accordingly, each assessable land use type will be assigned one Aesthetic Benefit Point.

6.2.2 APPORTIONING SAFETY BENEFITS

Similarly, the safety benefits conferred by the Improvements will be enjoyed by all assessable land use types. Safety can be thought of as a universal need. Its importance can be seen in the fact that everyone desires to live and work in safe, crime-free areas (Lau Leby 2010). Therefore, because levels of safety affect all land uses, it follows that an increase in safety will benefit all land use types. Accordingly, each assessable land use type will be assigned one Safety Benefit Point.



6.2.3 APPORTIONING PROMOTIONAL BENEFITS

The Improvements are designed to engage customers, patrons, and visitors by attracting them to the area, encouraging them to stay longer, and creating an enjoyable experience such that they wish to return and convey a positive message about the area through referral.

Those land use types interested in attracting customers benefit from increased revenues. The proposed services will create a more aesthetically pleasing environment, which has been shown to "increase consumer's intentions to spend money" (Vilnai-Yavetz 2010). In addition, the City's Office of Economic and Workforce Development ("OEWD"), in its 2012 report "Impact Analysis of San Francisco's Property & Business Improvement Districts (CBDs/BIDs)" ("CBD Analysis") found that during the recession of 2007 to 2009, CBDs "saw less significant reductions in sales tax revenues" than other areas of the City.

Those land use types interested in attracting tenants benefit from improved economics and lower vacancy rates. The OEWD, in its CBD Analysis, found that CBDs "maintained lower commercial vacancy rates than what was experienced across San Francisco" during the recession of 2007 to 2009.

Those land use types interested in attracting patrons and visitors benefit from the District being marketed and promoted as a cultural and entertainment destination. This marketing and promotion is designed to increase awareness of the area and highlight events and performances with the ultimate goal of bringing more potential patrons and visitors to the area.

Therefore, all land use types engaged in activities that are concerned with the experience of customers, tenants, patrons, and visitors will receive this Promotional Benefit. Parcels designated as Commercial, Office, or Cultural will be assigned one Promotional Benefit Point. All other land use types receive no Promotional Benefit Points.

6.2.4 APPORTIONING LIVABILITY BENEFITS

The Improvements are designed to positively impact the urban environment. These impacts influence local identity and feelings of security, which affect Livability. Livability represents the desirability to reside in an area and as such is unique to parcels used as residences. Therefore, parcels designated as Residential will receive one Livability Benefit Point and all non-residential land uses will receive no Livability Benefit Points.

6.2.5 LAND USE BENEFIT POINT SUMMARY

The table below summarizes the Land Use Benefit Points:

Land Use Type	Aesthetic Benefit Points	Safety Benefit Points	Promo- tional Benefit Points	Livability Benefit Points	Total Land Use Benefit Points
Commercial, Office, Cultural	1.00	1.00	1.00	0.00	3.00
Residential	1.00	1.00	0.00	1.00	3.00
Educational, Philanthropic/Religious/Charitable	1.00	1.00	0.00	0.00	2.00



6.3 Zones of Benefit

In addition to parcel characteristics and land use types, location also plays a role in determining special benefit. The District will provide two different levels of service across two distinct areas within the proposed boundary of the District. Therefore, it is important to distinguish the differing improvement levels between the two zones to assign an appropriate Zone Benefit Factor to the parcels within each Zone.

Service/Activity	Zone 1 Factor	Zone 2 Factor
Cleaning and Maintenance	2.00	6.81
Safety and Activation	2.00	6.30
Marketing and Communications	1.00	1.47
Administration	2.00	2.00
Factor Totals	7.00	16.59

- 1	Zone Factors 1.00	1 2.37

Based on this analysis, a Zone Benefit Factor of 1.00 is assigned to parcels in Zone 1, and a Zone Benefit Factor of 2.37 is assigned to parcels in Zone 2. A detailed breakdown of the Zone Benefit Factor calculations is provided in Appendix A.

6.4 Total Special Benefit Points

The calculation of Special Benefit Points for each parcel takes into account each component analyzed and described above, Parcel Characteristics, Land Use, and Zone. The formula for determining each parcel's Special Benefit Points is as follows:

The Special Benefit Points were computed for each parcel in the proposed District and summed. Based on the most current data available at the time of writing this report, the sum of Special Benefit Points for the entire District is 9,664.84. This total was used to determine the 2019/20 Assessment per Special Benefit Point shown in Section 7.

7. SEPARATION AND QUANTIFICATION OF GENERAL BENEFITS

As described in the Introduction, only special benefits are assessable and in order to assess only special benefits, the general benefits resulting from the Improvements must be separated and quantified. This section describes the process used to separate and quantify the general benefits. We rely on a "multiperspective average approach" (MPAA), which entails analyzing the general benefits in totality by taking an average across multiple perspectives, to account for the overlap across services and to ensure that any single approach does not dominate the District's general benefit percentage.

7.1 Summary

As detailed below, it is estimated the Improvements will confer 4.8% general benefit.

7.2 Detailed Analysis

The subsections below provide the detailed analysis of two approaches to quantifying general benefits.

7.2.1 PERIPHERAL PARCEL APPROACH

One approach is to define general benefit as the benefit that accrues to properties on the periphery of the District. Parcels with frontage adjacent to or across from District parcels are referred to as peripheral parcels. The Improvements will be provided solely within the District, but for purposes of this analysis, we assume a certain level of benefit will be conferred on peripheral parcels.

Peripheral parcels may receive some ancillary benefit from the presence of the stewards and ambassadors and the adjacent, cleaner streets. It is possible the stewards and ambassadors will report suspicious or criminal activity they witness outside the District, as long as it is close enough to see from their position within the District boundary. Likewise, the marketing activities could draw consumers to the District who might also explore the broader area and patronize businesses on the periphery of the District.

To calculate the benefit accruing to peripheral parcels as a result of the Improvements, the total Benefit Points were recalculated by including peripheral parcels. The following figures represent the adjusted parcel characteristic averages resulting from the inclusion of the peripheral parcels:

- Average lot square footage: 2,882.02
- Average building square footage: 12,106.73
- Average linear frontage: 40.55

The methodology described in Section 6 was applied to all parcels, including the peripheral parcels. Adjustments were made to the characteristics of certain peripheral parcels by determining the proportion of frontage adjacent to the District boundary as compared to frontage not adjacent to the District boundary. If this proportion was less than one (i.e. the peripheral parcel has a portion of its frontage not adjacent to the District boundary), the parcel's building and lot square footages were modified by the frontage proportion.



This resulted in a total of 3,098 benefit points for those parcels outside the District and a total of 18,633 benefit points for all parcels. This equates to approximately 16.6% of the total benefit points assigned to peripheral parcels. This preliminary figure would be an appropriate measure of the benefit conferred to peripheral parcels if they received the full benefit of the Improvements. However, the peripheral parcels do not directly receive any cleaning or maintenance services, ambassadors and stewards do not specifically patrol the areas beyond the District boundary, and the promotional efforts are not focused on these parcels. Therefore, it is necessary to reduce the initial figure in order to reflect the reduced benefit.

Because the general benefits are conferred by multiple benefit types, it was necessary to calculate a blended reduction factor in order to estimate the reduced benefit conferred upon peripheral parcels. The table below shows the reduction factors for each benefit type:

Benefit Type	Reduction Factor
Improved Aesthetics (1)	0.82
Increased Safety ⁽²⁾	0.86
Increased Promotional Activity (3)	0.50
Improved Livability ⁽³⁾	0.50
Average Reduction	0.70

- (1) The Improvements are physically separated from peripheral parcels. The Improvements will be located within close physical proximity to parcels within the District. The cleaning services are largely provided along parcel frontages which, given the City's typical sidewalk width of 12 feet, should be approximately 12 feet from any parcel within the District. Distances greater than 12 feet will see diminishing benefit as distance increases. Distances between parcels in the District and peripheral parcels were computed using GIS data. This showed an average distance of 67.9 feet from the Improvements. This is a reduction of approximately 82% from the typical distance to Improvements for a parcel within the District.
- (2) The ambassador and steward services are provided only along frontages of District property. The total street length within the District is approximately 6.8 miles. The net street length fronting peripheral parcels is approximately 0.95 miles. This is a reduction of approximately 86% for the estimated time peripheral parcels may expect to receive ancillary safety benefits.
- (3) Reduction estimated to be half.

Accordingly, the initial percentage derived through the application of benefit points was reduced by a factor of 0.7. This results in a general benefit of 5% using the peripheral parcel approach.

7.2.2 PEDESTRIAN TRAFFIC APPROACH

Given the observed volume of pedestrian traffic within the District, it was appropriate to also estimate the overall general benefit by analyzing benefits to the general public through a pedestrian traffic analysis.

Benefits to pedestrians who live within the District, work within the District, and to tourists, consumers, and patrons visiting the District are all related to the special benefits conferred by the Improvements and are all related to properties receiving special benefits. This general benefits analysis therefore only focuses on pedestrians passing through the District.



Because the pedestrian traffic generated by and for specially benefiting parcels represents the special benefit itself, the general benefits enjoyed by pass-through pedestrian traffic must be averaged along with the peripheral property approach, which also analyzed overall general benefits.

Both approaches attempt to analyze the overall general benefit, and as such taking two separate approaches to quantifying the same overall general benefit should prevent either approach from skewing the estimate too far one way.

The first step was to estimate pedestrian traffic generated by parcels within the District. To do this, Average Daily Trips (ADT) were computed for each parcel based on the trip generation rates from the Institute for Transportation Engineers (ITE) Trip Generation Manual (9th Edition). The ADT used in this analysis are shown below:

Land Use Type	ADT (1)	ADT per
Commercial	54.3	1,000 sq ft of building
Office ·	16.7	1,000 sq ft of building
Cultural	56.0	1,000 sq ft of building
BART	19,402.0	BART station
Residential	5.2	dwelling unit
Educational	17.4	1,000 sq ft of building
. Charitable/Religious	9.9	1,000 sq ft of building

(1) ADT values are detailed in Appendix B

The ADT was computed for each parcel. However, this figure represents vehicles trips, and the goal in this analysis was to estimate pedestrian traffic. In order to estimate the equivalent pedestrian traffic, an average of 1.54 persons per vehicle (Davis 2019) was multiplied by the total ADT and resulted in a figure of approximately 683,006 for the entire district. For purposes of this analysis, this figure represents the total estimated pedestrian traffic generated by specially benefiting parcels.

The next step was to estimate the total pedestrian traffic in the district, including traffic generated by parcels as well as pedestrian traffic simply passing through the district. To do this, the average of observed pedestrian traffic at specific intersections was determined using SFCTA data for eight District-related intersections (Van Ness BRT 2013). This data showed an average of 18,834 daily pedestrian crossings per intersection. Data was not available for all intersections within the District and therefore the averages were applied throughout the District.

There are approximately 65 intersections within the District, but 18 were considered to be minor streets and therefore wholly excluded from the count. Further, there are approximately 18 additional intersections that are split, one side of the street having frontage within the District, and one side not having District frontage. These intersections were reduced by half to account for this split. Therefore, the result was a net total of 38 intersections used to estimate the total pedestrian traffic within the District. Multiplying the average daily pedestrian crossings per intersection (18,834) by the net intersections (38) yields an initial estimate of 715,703 total pedestrians.

Therefore, of the total estimated pedestrian trips (715,703), approximately 95.4% (683,006) were estimated to be related to District parcels. This leaves an estimated 32,697 pass-through pedestrian trips, which



equates to approximately 4.6%. This figure represents the overall general benefits as measured by the pedestrian traffic approach.

7.2.3 OVERALL GENERAL BENEFIT

As noted earlier, the analyses above represent two approaches to quantifying the overall general benefit within the District. The pedestrians generated by properties within the District are directly linked to the property-related benefits described in this report. Therefore, because these two approaches seek to quantify the same District general benefit, but from two different perspectives, the figures were averaged to determine a single, overall general benefit percentage. The table below presents the overall general benefit calculation:

General Benefit Quantification Approach	General Benefit Percentage
Peripheral Parcels	5.0%
Pedestrian Traffic	4.6%
Average, Overall General Benefit	4.8%

Therefore, 4.8% of the estimated total budget must be funded from sources other than assessments.

8. BUDGET

The following table is a summary of the estimated annual costs to fund the Improvements for Fiscal Year 2019/20:

Budget Items	FY 2019/20 Estimated Budget
Cleaning, Maintenance, Safety, & Activation	\$2,583,768.00
Marketing and Communications	250,000.00
Administration and Contingency	570,000.00
Total Estimated Costs (2019/20)	\$3,403,768.00

8.1 Balance to Be Assessed

The total amount to be assessed upon the specially benefitting parcels is the total cost of the Improvements, as detailed above, less the portion attributable to General Benefit as detailed in the Separation and Quantification of General Benefits section.

The calculation of the balance to be assessed is shown below:

Description	Amount
Total Estimated Costs (2019/20)	\$3,403,768.00
Less General Benefit Portion (4.8%)	: 163,380.86
Balance to Be Assessed	\$3,240,387.14

Each year the estimated budget may change, which will cause a corresponding change in the dollar amount of general benefit. However, the general benefit percentage will remain at 4.8% in future years.

9. ASSESSMENT RATE DEVELOPMENT

9.1 Assessment per Special Benefit Point

The Assessment per Special Benefit Point was determined by dividing the Balance to Be Assessed (from Section 7.1) by the 2019/20 Total District Special Benefit Points (from Section 5.4).

The calculation of the 2019/20 Assessment per Special Benefit Point is shown below:

Description	Amount
Balance to Be Assessed	\$3,240,387.14
Total District Special Benefit Points	9,664.84
Assessment per Special Benefit Point (2019/20)	\$335.28

The Assessment per Special Benefit Point computed above was used to determine the 2019/20 assessment rates per parcel characteristic shown in Section 3.1 as well as in Section 8.3. Future changes to a parcel's characteristics (lot, building, frontage, and land use) will cause changes in the assessment amount. The assessment amounts for any given year will be the product of each parcel's characteristics and the District budget in effect for such fiscal year.

Development within the District that increases the overall building square footage, for example, will lead to a greater total levy, even if assessment rates are not increased.

9.2 Component Values

The 2019/20 levy for each component of the assessment (lot, building, and frontage) can be broken down as follows:

Lot Factor	Х	Land Use Benefit Points	X	Zone Factor	X	Assessment per Special Benefit Point	=	Lot Levy
Building Factor	X	Land Use Benefit Points	X	Zone Factor	Х	Assessment per Special Benefit Point	=	Building Levy
Frontage Factor	X	Land Use Benefit Points	X	Zone Factor	X ·	Assessment per Special Benefit Point	· =	Frontage Levy

The determination of the 2019/20 value for each component of the assessment is the component's levy divided by the component value.



For example, the total estimated Lot Levy for Commercial parcels in Zone 1 is \$188,809.04, and the total Lot Square Footage for those same Commercial parcels in Zone 1 is 867,189.67 square feet. Therefore, the equivalent 2019/20 rate per lot square foot for Commercial parcels in Zone 1 is \$0.21773.

Lotlangef		Lot Ca Et of		Assessment Rate
Lot Levy of		Lot Sq Ft of		per Lot Sq Ft of
Commercial	1	Commercial	=	Commercial
Parcels in	1.	Parcels in		Parcels in
Zone 1		Zone 1		_
			•	Zone 1

This same process was used for each component of the assessment and each unique combination of land use and zone. The final, summarized results of these calculations are shown below as well as in Section 3.1. The rates below represent the maximum assessment rates for Fiscal Year 2019/20. These rates are subject to annual increase as described in Section 3.2.

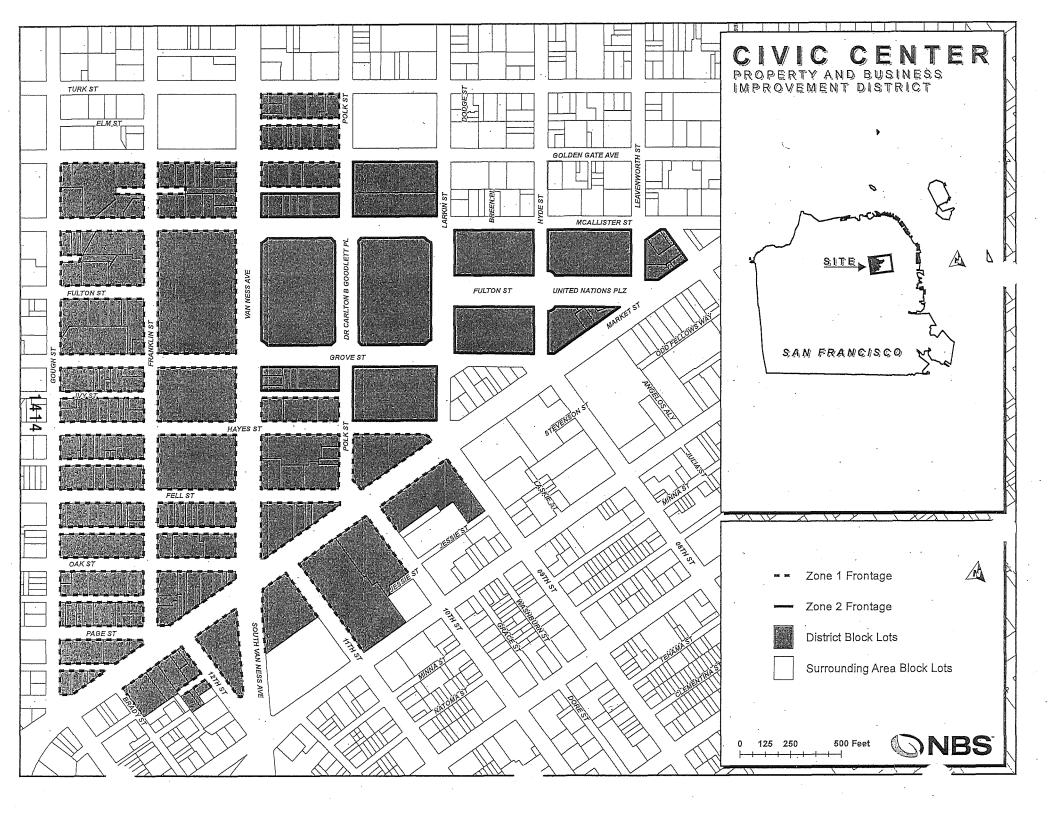
		Zone 1	
Land Use Type	Rate per Front ft	Rate per Bldg sq ft	Rate per Lot sq ft
Commercial, Office, Cultural	\$15.24399	\$0.05217	\$0.21773
Residential	15.24399	0.05217	0.21773
Educational, Philanthropic/Religious/Charitable	10.16266	0.03478	0.14515

	17.25 20.00	Zone 2	- <u> </u>
Land Use Type	Rate per Front ft	Rate per Bldg sq ft	Rate per Lot sq ft
Commercial, Office, Cultural	\$36.12826	\$0.12364	\$0.51601
Residential	36.12826	0.12364	0.51601
Educational, Philanthropic/Religious/Charitable	24.08550	0.08243	0.34401

10. BOUNDARY MAP

The following pages contain the assessment diagram for the District.





11. ASSESSMENT ROLL

The following pages contain the proposed 2019/20 assessment roll for the District.



Civic Center Property and Business Improvement District

•							·				·	
•	Front	Bldg	Lot	Land Use		Front	Bldg	Lot	Land Use	Zone	Total	Preliminary
APN	Ft	Sq Ft	Sq Ft	Type (1)	Zone	Factor	Factor	Factor	ВР	Factor	ВР	Assessment
0351 -022	605.25	6,030.00	32,534.00	COM	2	9.1729	0.3128	7.0424	. 3	2.37	117.51	\$39,399.82
0351 -033	116.59	4,800.00	2,391.00	. COM	2	1:7670	0.2490	0.5176	3	2.37	18.01	6,039.44
0351 -035	1,270.06	350,000.00	94,085.00	OFC	2	19.2486	18.1531	20.3660	3	2.37	410.73	137,707.13
0351 -037	37.63	1,005.00	335.00	COM	. 2	0.5702	0.0521	0.0725	3	2.37	4.94	1,656.45
0351 -039	115.00	0.00	2,962.08	OFC	2	1.7429	0.0000-	0.6412	3	2.37	16.95	5,683.21
0351 -041	25.00	0.00	958.32	. OFC	2	0.3789	0.0000	0.2074	3	2.37	4.17	1,397.71
0351 -043	70.72	0.00	814.00	COM	2	1.0718	0.0000	0.1762	3	2.37	8.87	2,975.02
0351 -046	238.16	73,929.00	6,080.00	OFC	. 2	3.6094	3.8344	1.3161	3	2.37	62.28	20,881.98
0351 -049	216.35	0.00	6,385.00	OFC	2	3.2790	0.0000	1.3821	. 3	2.37	33 . 14	11,111.15
0351 -050	194.55	76,500.00	11,750.00	COM	2	2.9486	3.9677	2.5435	. 3	2.37	67.26	22,550.29
Q351 -051	56.00	41,100.00	5,568.00	EDU	2	0.8487	2.1317	1.2053	. 2	2.37	19.84	6,651.91
19 351 -052	1.58	452.00	157.72	COM	2	0.0239	0.0234	0.0341	3	2.37	0.58	194.31
6 351 -053	3.91	1,119.00	_. 390 . 46	COM	2	0.0592	0.0580	0.0845	3	2 <i>.</i> 37	1.43	481.05
0351 -054	0.73	210.00	73.28	RES .	2	0.0111	0.0109	0.0159	3	2.37	0.27	90.28
0351 -055	0.72	207.00	72.23	RES	2.	0.0110	0.0107	0.0156	3	2.37	0.27	88.99
0351 -056	1.81	517.00	180.40	RES	2	0.0274	0.0268	0.0391	3	2.37	0.66	222.25
0351 -057	0.96	276.00	96.31	RES	2	0.0146	0.0143	0.0208	. 3	2.37	0.35	118.65
0351 -058	0.97	278.00	97.00	RES	2	0.0147	0.0144	0.0210	3	2.37	0.36	119.51
0351 -059	0.99	283.00	98.75	RES	2	0.0150	0.0147	0.0214	3	2.37	0.36	121.66
0351 -060	1.55	444.00	154.93	RES	2	0.0235	0.0230	0.0335	3	2.37	0.57	190.87
0351 -061	1.50	428.00	149.34	RES	2	0.0227	0.0222	0.0323	3 .	2.37	0.55	183.99
0351 -062	1.62	464.00	161.91	RES	2	0.0246	0.0241	0.0350	3	2.37	0.59	199.47
0351 -063	0.89	256.00	89.33	RES	2	0.0136	0.0133	0.0193	. 3	2.37	0.33	110.05
0351 -064	0.89	256.00	89.33	RES	2	· 0.0136	. 0.0133	0.0193	3	2.37	0.33	110.05
0351 -065	0.92	263.00	91.77	RES	2	0.0139	0.0136	0.0199	3	2.37	0.34	113.06
0351 -066	0.89	254.00	88.63	RES	2 .	0.0134	0.0132	0.0192	3	2.37	0.33	109.19
0351 -067	1.39	399.00	139.23	RES	2	0.0211	0.0207	0.0301	3	- 2.37	0.51	171.53
0351 -068	1.44	412.00	143.76	RES	2	0.0218	0.0214	0.0311	. 3	2.37	0.53	177.12
0351 -069	1.75	500.00	174.47	RES	2	0.0265	0.0259	0.0378	3	2.37	0.64	214.95

Civic Center Property and Business Improvement District Fiscal Year 2019/20 Proposed Assessment Roll

	·											
	Front	Bldg	Lot	Land Use		Front	Bldg	Lot	Land Use	Zone	Total	Preliminary
APN	Ft	Sq Ft	Sq Ft	Type (1)	Zone	Factor	Factor	Factor	ВР	Factor	ВР	Assessment
0351 -070	. 0.92	264.00	92.12	RES	2	0.0140	0.0137	0.0199	3	2.37	0.34	113.49
0351 -071	0,92	264.00	92.12	RES	2	0.0140	0.0137	0.0199	3	2.37	0.34	113.49
0351 -072	0.94	270.00	94.21	RES	2	0.0143	0.0140	0.0204	3	2.37	0.35	116.07
0351 -073	0.91	261.00	91.07	RES	2	0.0138	0.0135	0.0197	3	2.37	0.33	112.20
0351 -074	1.32	379.00	132.25	RES	2	0.0201	0.0197	0.0286	3	2.37	0.49	162.93
0351 -075	1.61	460.00	160.51	RES	2	0.0244	0.0239	0.0347	. 3	2.37	0.59	197.75
0351 -076	0.89	255.00	88.98	RES	2	0.0135	0.0132	0.0193	3	2.37	0.33	109.62
0351 -077	0.89	255.00	88.98	RES	2	0.0135	0.0132	0.0193	3	2.37	0.33	109.62
0351 -078	0.92	262.00	91.42	RES	2	0.0139	0.0136	0.0198	3	2.37	0.34	112.63
0351 -079	0.88	252.00	87.93	RES	2	0.0133	0.0131	0.0190	3	2.37	0.32	108.33
0 351 -080	1.40	400.00	139.57	RES	2	0.0212	0.0207	0.0302	3	2.37	0.51	171.96
0351 -081	1.44	412.00	143.76	RES	2	0.0218	0.0214	0.0311	· 3	2.37	0.53	177.12
0351 -082	1.75	500.00	174.47	RES	2	0.0265	0.0259	0.0378	3	2.37	0.64	214.95
0351 -083	0.92	264.00	92.12	RES	2	0.0140	0.0137	0.0199	3	2.37	0.34	113.49
0351 -084	0.92	264.00	92.12	RES	.2	0.0140	. 0.0137	0.0199	. 3	2.37	0.34	113.49
0351 -085	0.94	270.00	94.21	RES	2	0.0143	0.0140	0.0204	3	2.37	0.35	116.07
0351 -086	0.91	261.00	91.07	RES	2	0.0138	0.0135	0.0197	3	2.37	0.33	112.20
0351 -087	1.48	423.00	147.60	RES	2	0.0224	0.0219	0.0320	3	2.37	0.54	181.84
0351 -088	1.61	460.00	160.51	RES	2 .	0.0244	0.0239	0.0347	3	2.37	0.59	197.75
0351 -089	0.89	256.00	89.33	RES	2	0.0136	0.0133	0.0193	3	2.37	0.33	110.05
0351 -090	0.89	256.00	89.33	RES	· 2 ·	0.0136	0.0133	0.0193	. 3	2.37	0.33	110.05
0351 -091	0.92	263.00	91.77	RES	2	0.0139	.0.0136	0.0199	3	2.37	0.34	113.06
0351 -092	0.89.	254.00	88.63	RES	2	0.0134	0.0132	0.0192	3	2.37	0.33	109.19
0351 -093	1.40	400.00.	139.57	RES	2	0.0212	0.0207	0.0302	3	2.37	0.51	171.96
0351 -094	1.42	407.00	142.02	REŞ	2	0.0215	0.0211	0.0307	3	2.37	0.52	174.97
0351 -095	1.43	408.00	142.37	RES	2	0.0216	0.0212	0.0308	3	2.37	0.52	175.40
0351 -096	0.92	264.00	92.12	RES	2	0.0140	0.0137	0.0199	3	2.37	0.34	113.49
0351 -097	0.92	264.00	92.12	RES	2	0.0140	0.0137	0.0199	3	2.37	0.34	113.49
0351 -098	0.92	264.00	92.12	RES	2	0.0140	0.0137	0.0199	3	2.37	0.34	113.49

Civic Center Property and Business Improvement District

	Front	Bldg	Lot	Land Use		Front	Bldg	Lot	Land Use	Zone	Total	Preliminary
APN .	Ft	Sq Ft	Sq Ft	Type (1)	Zone	Factor	Factor	Factor	ВР	Factor	ВР	Assessment
0351 -099	0.90	258.00	90.03	RES	2	0.0137	0.0134	0.0195	3	2.37	. 0.33	110.91
0351 -100	1.48	424.00	147.95	RES	2	0.0224	0.0220	0.0320	. 3	2.37	0.54	182.27
0351 -101	2.03	582.00	203.08	· RES	2	0.0308	0.0302	0.0440	3	2.37	0.75	250.20
0351 -102	0.89	255.00	88.98	RES	2	0.0135	0.0132	0.0193	3	2.37	0.33	109.62
0351 -103	0.89	255.00	88.98	RES	2	0.0135	0.0132	0.0193	· 3	2.37	0.33	109.62
0351 -104	0.91	261.00	91.07	RES	2	0.0138	0.0135	0.01,97	3	2.37	0.33	112.20
0351 -105	0.90	259.00	90.37	RES	2 .	0.0137	0.0134	0.0196	3	2.37	0.33	111.34
0351 -106	1.43	408:00	142.37	RES	2	0.0216	0.0212	0.0308	. 3	2.37	0.52	175.40
0351 -107	1.94	555.00	193.66	RES	2	0.0294	0.0288	0.0419	3	2.37	0.71	238.59
0351 -108	1.81	517.00	180.40	RES	2	0.0274	0.0268	0.0391	3	2.37	0.66	222.25
<u>0</u> 351 -109	0.94	268.00	93.51	RES	2	0.0142	0.0139	0.0202	3	2.37	0.34	115.21
0 351 -110	0.94	268.00	93.51	RES	2	0.0142	0.0139	0.0202	3	2.37	0.34	115.21
66 351 - 1111	0.96	275.00	95.96	RES	2	0.0146	0.0143	0.0208	3	2.37	0.35	118.22
0351 -112	0.97	277.00	96.66	RES	2	0.0147	0.0144	0.0209	. 3	2.37	0.36	119.08
0351 -113	1.32	379.00	132.25	RES	2	0.0201	0.0197	0.0286	3.	2.37	0.49	162.93
0353 -001	1,245.75	185,000.00	90,256.00	CUL	2	18.8802	9.5952	19.5372	3	2.37	341.37	114,452.82
0354 -001	1,245.75	376,000.00	90,256.00	OFC	2	18.8802	19.5016	19.5372	3	2.37	411.80	138,067.81
0763 -001	285.00	19,582.00	8,999.00	COM	· 1	4.3194	1.0156	1.9480	3	1.00	21.85	7,325.40
0763 -002	285.00	29,688.00	9,896.00	COM	1	4.3194	1.5398	2.1421	3	1.00	24.00	8,047.92
0763 -005	120.00	16,920.00	7,200.00	СОМ	1	1.8187	0.8776	1.5585	3	1.00	12.76	4,279.59
0763 -006	65.00	3,900.00	3,900.00	COM	1	0.9851	0.2023	0.8442	3	1.00	6.09	2,043.44
0763 -007	50.00	4,250.00	3,000.00	сом	1	0.7578	0.2204	0.6494	3	1.00	4.88	1,637.09
0763 -008	50.00	0.00	2,996.00	COM	1	0.7578	0.0000	0.6485	3	1.00	4.22	1,414.50
0763 -009	338.00	10,770.00	13,080.00	сом	.1	5.1226	0.5586	2.8313	3	1.00	25.54	8,562.17
0763 -010	132.33	4,523.00	2,539.00	EDU	1	2.0056	0.2346	0.5496	2	1.00	5.58	1,870.67
0763 -011	46.67	10,136.00	5,083.00	EDU	1	0.7073	0.5257	1.1003	2	1.00	4.67	1,564.58
0763 -012	159.00	5,292.00	5,450.00	сом	· 1	2.4098	0.2745	1.1797	3	1.00	11.59	3,886.47
0763 -013	55.00	3,240.00	3,297.00	EDU	1	0.8336	0.1680	0.7137	2	1.00	3.43	1,150.19
0763 -014	180.00	15,815.00	10,798.00	EDU	1	2.7280	0.8203	2.3374	2	1.00	11.77	3,946.64

City of San Lancisco Civic Center Property and Business Improvement District

										•		
	Front	Bldg	Lot	Land Use		Front	Bldg	Lot	Land Use	Zone	Total	Preliminary
APN	Ft	Sq Ft	Sq Ft	Type (1)	Zone	Factor	Factor	Factor	ВР	Factor	ВР	Assessment
0763 -015	150.00	15,815.00	10,800.00	EDU	1 .	2.2734	0.8203	2.3378	· 2	1.00	10.86	3,642.05
0763 -016	100.00	10,050.00	6,000.00	СОМ	1	1.5156	0.5213	1.2988	. 3	1.00	10.01	3,355.04
0765 -002	652.50	1,130,000.00	63,937.00	OFC	2	9.8891	58.6086	13.8400	3	2.37	585.42	196,277.46
0765 -003	722.50	447,559.00	63,937.00	OFC	2	10.9500	23.2131	13.8400	3	2.37	341.30	114,430.32
0766 -001	483.00	277,000.00	21,780.00	OFC	1	7.3202	14.3669	4.7146	3	1.00	79.20	26,555.50
0766 -002	395.00	231,000.00	16,496.00	OFC	2	5.9865	11.9810	3.5708	3	2.37	153.14	51,343.28
0766 -003	137.50	16,500.00	8,245.00	OFC	2	2.0839	0.8558	1.7847	3	2.37	33.59	11,262.17
0766 -004	68.75	8,250.00	4,120.00	OFC	2	1.0420	0.4279	0.8918	. 3	2.37	16.79	5,629.79
0766 -005	68.75	8,250.00	4,120.00	OFC	. 2	1.0420	0.4279	0.8918	. 3	2.37	16.79	5,629.79
0766 -006	338.00	46,500.00	13,076.00	RES	2	5.1226	2.4118	2.8305	3	2.37	73.69	.24,707.88
0766-010	132.00	7,919.00	7,919.00	сом	1	2.0005	0.4107	1.7142	3	1.00	12.38	4,149.49
766 -013	393.00	39,166.00	16,380.00	COM	1	5.9562	2.0314	3.5457	3	1.00	34.60	11,600.45
9 767 -001	132.00	8,526.16	2,591.00	OFC	1	2.0005	0.4422	. 0.5609	3	1.00	9.01	3,021.13
0767 -002	48.00	17,055.61	5,183.00	OFC	1	0.7275	0.8846	1.1219	.3	1.00	8.20	2,749.94
0767 -003	48.00	17,055.61	5,183.00	OFC	1 -	0.7275	0.8846	1.1219	3.	1.00	8.20	2,749.94
0767 -004	60.00	21,655.98	6,581.00	OFC	1	0.9093	1.1232	1.4245	3	1.00	10.37	3,477.24
0767 -005	169.75	21,655.98	6,581.00	OFC	1	2.5727	1.1232	1.4245	3	1.00	15.36	5,150.27
0767 -006	55.00	21,718.50	6,600.00	OFC	1	0.8336	1.1265	1.4287	3	1.00	10.17	3,408.42
0767 -007	82.50	32,577.76	9,900.00	OFC	1	1.2503	1.6897	2.1430	. 3	1.00	15.25	5,112.63
0767 -008	395.00	51,240.00	16,500.00	RES	11	5.9865	2.6576	3.5717	3	1.00	36.65	12,286.94
0767 -009	290.00	33,564.96	10,200.00	OFC	1	4.3951	1.7409	2.2079	3	1.00	25.03	8,392.58
0767 -010	100.00	19,744.09	6,000.00	OFC	1	1.5156	1.0240	1.2988	3	1.00	11.52	3,860.76
0767 -011	47.00	18,559.45	5,640.00	OFC	1	0.7123	0.9626	1.2209	3	1.00	8.69	2,912.65
0767 -012	23.00	9,082.28	2,760.00	OFC	1	0.3486	0.4711	0.5974	. 3	1.00	4.25	1,425.34
0767 -013	71.73	28,234.05	8,580.00	OFC	1	1.0871	1.4644	1.8573	3	1.00	13.23	4,434.45
0767 -014	70.00	28,476.74	8,653.75	OFC	1	1.0609	1.4770	1.8732	3	1.00	13.23	4,436.80
0768 -013	395.00	95,000.00	16,496.00	RES	1	5.9865	4.9273	3.5708	3	1.00	43.45	14,568.95
0768 -015	325.96	60,000.00	48,939.00	EDU	1	4,9401 [.]	3.1120	10.5935	2 .	1.00	37.29	12,502.85
0768 -021	15.09	1,541.00	586.55	RES	1	0.2287	0.0799	0.1270	3	1.00	1.31	438.11

Civic Center Property and Business Improvement District

	-											
	Front	Bldg	Lot	Land Use		Front	Bldg	Lot	Land Use	Zone	Total	Preliminary
APN	Ft	Sq Ft	Sq Ft	Type (1)	Zone	Factor	Factor	Factor	. ВР	Factor	ВР	Assessment
0768 -022	8.60	878.00	334.19	RES	1	0.1303	0.0455	0.0723	3	1.00	0.74	249.62
0768 -023	10.56	1,078.00	410.32	RES	1.	0.1600	0.0559	0.0888	· 3	1.00	0.91	306.48
0768 -024	10.48	. 1,070.00	407.27	RES	1	0.1588	0.0555	0.0882	3	1.00	0.91	304.20
0768 -025	12.02	1,228.00	467.41	. RES	1	0.1822	0.0637	0.1012	3	1.00	1.04	349.12
0768 -026	16.28	1,663.0Ö	632.98	RES	1	0.2468	0.0863	0.1370	3	1.00	1.41	472.79
0768 -027	9.19	939.00	357.41	REŞ	1	0,1393	0.0487	0.0774	3	1.00	0.80	266.96
0768 -028	11.38	1,162.00	442.29	RES	1	0.1724	0.0603	0.0957	. 3	1.00	0.99	330.36
0768 -029	11.29	1,153.00	438.86	RES	1	0.1711	0.0598	0.0950	3	1.00	0.98	327.80
0768 -030	13.23	1,351.00	514.23	RES	1	0.2005	0.0701	0.1113	3.	1.00	1.15	384.09
0768 -031	16.27	1,662.00	632.60	· RES	· i	0.2466	0.0862	0.1369	3	1.00	1.41	472.51
<u>Q</u> 768 -032	9.19	939.00	357.41	RES	1	0.1393	0.0487	0.0774	3	1.00	0.80	266.96
0 768 -033	11.38	1,162.00	442.29	RES	1	0.1724	0.0603	0.0957	3	1.00	0.99	330.36
6 768 -034	11.27	1,151.00	438.10	RES	1	0.1708	0.0597	0.0948	3	1.00	0.98	327.23
0768 -035	5.90	1,021.00	379.68	RES	1	0.0894	0.0530	0.0822	3	1.00	0.67	225.89
0768 -036	4.45	770.00	286.34	RES	1	0.0675	0.0399	0.0620	3	1.00	0.51	170.36
0768 -037	5.76	997.00	370.76	RES	1	0.0873	0.0517	0.0803	3	1.00	0.66	220.58
0768 -038	6.83	1,182.00	439.55	RES-	1	0.1035	0.0613	0.0951	3	1.00	0.78	261.51
0768 -039	7.88	1,363.00	506.86	RES	1	0.1194	0.0707	0.1097	3	1,00	0.90	301.55
0768 -040	7.88	1,363.00	506.86	RES	1	0.1194	0.0707	0.1097	3	· 1.00	0.90	301.55
0768 -041	8.80	1,522.00	565.99	RES	1	0.1333	0.0789	0.1225	.3	1.00	1.00	336.73
0768 -042	5.95	1,030.00	383.03	RES	1	. 0.0902	0.0534	0.0829	3	1.00	0.68	227.88
0768 -043	9.44	1,634.00	607.64	RES	1	0.1431	0.0847	0.1315	3	1.00	1.08	361.51
0768 -044	7.61	1,316.00	489.38	· RES ·	1	0.1153	0.0683	0.1059	. 3	1.00	0.87	291.15
0768 -045	5.76	997.00	370.76	RES	1	0.0873	0.0517	0.0803	. 3	1.00	0.66	220.58
0768 -046	5.76	997.00	370.76	RES	1	0.0873	0.0517	0.0803	3	1.00	0.66	220.58
0768 -047	8.47	1,466.00	545.17	RES	1	0.1284	0.0760	0.1180	3	1.00	0.97	324.34
0768 -048	7.88	1,363.00	506.86	RES	1	0.1194	0.0707	0.1097	. 3	1.00	0.90	301.55
0768 -049	7.88	1,363.00	506.86	RES	1	0.1194	0.0707	0.1097	. 3	1.00	0.90	301.55
0768 -050	8.88	1,536.00	. 571.20	RES	1	0.1345	0.0797	0.1236	. 3	1.00	1.01	339.83

Civic Center Property and Business Improvement District

	Front	Bldg	Lot	Land Use		Front	Bldg	Lot	Land Use	Zone	Total	Preliminary
APN	Ft	Sq Ft	Sq Ft	Type (1)	Zone	Factor	Factor	Factor	BP	Factor	ВР	Assessment
0768 -051	5.95	1,030.00	383.03	RES	1	0.0902	0.0534	0.0829	3	1.00	0.68	227.88
0768 -052	9.44	1,634.00	607.64	RES	1	0.1431	0.0847	0.1315	3	1.00	1.08	361.51
0768 -053	7.61	1,316.00	489.38	RES	1	0.1153	0.0683	0.1059	3	1.00	0.87	291.15
0768 -054	5.76	997.00	370.76	RES	1	0.0873	0.0517	0.0803	3	1.00	0.66	220.58
0768 -055	5.76	997.00	370.76	RES	1	0.0873	0.0517	0.0803	3	1.00	0.66	220.58
0768 -056	8.47	1,466.00	545.17	RES	1	0.1284	0.0760	0.1180	3	1.00	0.97	324.34
0768 -057	6.83	1,182.00	439.55	RES	1	0.1035	0.0613	0.0951	3	1.00	0.78	261.51
0768 -058	7.88	1,363.00	506.86	RES	1.	0.1194	0.0707	0.1097	3	1.00	0.90	301.55
0768 -059	8.88	1,536.00	571.20	RES	1	0.1345	0.0797	0.1236	3	1.00	1.01	339.83
0768 -060	. 5.95	1,030.00	383.03	RES	1	0.0902	0.0534	0.0829	3	1.00	. 0.68	227.88
Q768 -061·	9.44	1,634.00	607.64	RES	1	0.1431	0.0847	0.1315	3	1.00	1.08	361.51
9 768 -062	7.61	1,316.00	489.38	RES	1	0.1153	0.0683	0.1059	3	1.00	0.87	291.15
0768 -063	5.76	997.00	370.76	RES .	1	0.0873	0.0517	0.0803	3	1.00	0.66	220.58
0768 -064	5.76	997.00	370.76	RES	1	0.0873	0.0517	0.0803	3	1.00	0.66	220.58
0768 -065	8.47	1,466.00	545.17	RES	1	0.1284	0.0760	0.1180	3	1.00	0.97	324.34
0768 -066	7.88	1,363.00	506.86	RES	1	0.1194	0.0707	0.1097	3	1.00	0.90	301.55
0768 -067	7.88	1,363.00	506.86	RES	1	0.1194	0.0707	0.1097	3	1.00	0.90	301.55
0768 -068	9.12	1,578.00	586.82	RES	1	0.1382	0.0818	0.1270	-3	1.00	1.04	349.12
0768 -069	5.95	1,030.00	383.03	RES	1	0.0902	0.0534	0.0829	3	1.00	0.68	227.8٤
0768 ⁻ -070	9.44	1,634.00	607.64	RES	1	0.1431	0.0847	0.1315	. 3	1.00	1.08	361.51
0768 -071	11.27	1,151.00	438.10	RES	1	0.1708	0.0597	0.0948	3	1.00	0.98	327.23
0768 -072	198.56	0.00	8,295.00	COM	· 1	3.0093	0.0000	1.7956	3	1.00	14.41	4,832.88
0768 -073	252.98	0.00	11,138.00	COM	1	3.8341	0.0000	2.4110	3	1.00	18.74	6,281.45
0785 -013	230.00	18,050.00	6,600.00	RES	1	3.4858	0.9362	1.4287	3	1.00	17.55	5,884.74
0785 -028	220.00	28,840.00	14,420.00	OFC	1	3.3342	1.4958	3.1214	3	1.00	23.85	. 7,997.81
0785 -030	151.43	0.00	22,200.00	OFC	1	2.2950	0.0000	4.8055	3	1.00	21.30	7,141.90
0785 -033	42.41	0.00	7,140.00	OFC	1	0.6428	0.0000	1.5456	. 3	1.00	6.56	2,201.06
0785 -035	313.75	96,000.00	24,814.56	OFC	1	4.7551	4.9791	5.3715	3	1.00	45.32	15,193.71
0785 -036	78.57	0.00	5,216.49	OFC	1 .	1.1908	0.0000	1.1292	3	1.00	6.96	2,333.48

Civic Center Property and Business Improvement District

	Front	Bldg	Lot	Land Use		Front	Bldg	Lot	Land Use	Zone	Total	Preliminary
APN	Ft	Sq Ft	Sq Ft	Type (1)	Zone	Factor	Factor	Factor	BP.	Factor	ВР	Assessment
0785 -038	27.50	4,208.00	3,300.00	сом	1	0.4168	0.2183	0.7143	3	1.00	4.05	1,357.23
0785 -039	17.50	5,454.00	2,100.00	COM	1	0.2652	0.2829	0.4546	3	1.00	3.01	1,008.52
0785 -052	132.00	38,000.00	15,840.00	EDU	1	2.0005	1.9709	3.4288	2	1.00	14.80	4,962.24
0785 -053	0.00	0.00	364.00	OFC	1	0.0000	0.0000	0.0788	3	1,00	0.24	79.25
0785 -061	10.21.	1,208.00	388.97	сом	1 .	0.1548	0.0627	0.0842	3	1.00	0.90	303.41
0785 -062	16.08	1,902.00	612.43	сом	1	0.2437	0.0986	0.1326	3	1.00	1.42	. 477.71
0785 -066	5.93	701.00	225.72	RES	1	0.0898	0.0364	0.0489	3	1.00	0.53	176.07
0785 -067	6.59	779.00	250.83	RES	1	0.0998	0.0404	0.0543	. 3	1.00	0.58	195.66
0785 -068	2.76	326.00	104.97	RES	1	0.0418	0.0169	0.0227	3	1.00	0.24	81.88
0785 -069	2.76	326.00	104.97	RES	1	0.0418	0.0169	0.0227	. 3	1.00	0.24	81.88
0785 -070	6.09	720.00	231.83	RES	. 1	0.0923	0.0373	0.0502	3	1.00	0.54	180.84
₹9 785 -071	2.99	354.00	113.98	RES	1	0.0454	0.0184	0.0247	3	1.00	0,27	88.91
5 785 -072	3.14	371.00	119.46	RES	1	0.0475	0.0192	0.0259	3	1.00	0.28	93.18
0785 -073	4.10	485.00	156.17	RES	. 1	0.0621	0.0252	8880.0	3	1.00	0.36	121.81
0785 -074	3.09	366.00	117.85	RES	1	0.0469	0.0190	0.0255	3	1.00	0.27	91.93
0785 -075	2,93	347.00	111.73	REŚ	1	0.0445	0.0180	0.0242	. 3	. 1.00	0.26	87.1 5
0785 -076	6.04	714.00	229.90	RES	1	0.0915	0.0370	0.0498	3	1.00	0.53	179.33
0785 -077	3.42	404.00	130.08	RES	1	0.0518	0.0210	0.0282	3	1.00	0.30	101.47
0785 -078	6.28	743.00	239.24	RES	1	0.0952	0.0385	0.0518	. 3	1.00	0.56	186.62
0785 -079	5.99	708.00	227.97	RES	1	0.0907	0.0367	0.0493	3	1.00	0.53	177.82
0785 -080	5.99	708.00	227.97	RES	1	0.0907	0.0367	0.0493	3	1.00	0.53	177.82
0785 -081	6.59	779.00	250.83	. RES	1	0.0998	0.0404	0.0543	3	1.00	0.58	195.66
0785 -082	2.76	326.00	104.97	RES	1	0.0418	0.0169	0.0227	3	1.00	0.24	81.88
0785 -083	2.76	326.00	104.97	RES	1	0.0418	0.0169	0.0227	3	1.00	0.24	81.88
0785 -084	6.09	720.00	231,83	RES	1	0.0923	0.0373	0.0502	3	1.00	0.54	180.84
0785 -085	2.99 .	354.00	113.98	RES	1	. 0.0454	0.0184	0.0247	3	1.00	0.27	88.91
0785 -086	3.14	371.00	119.46	RES	1	0.0475	0.0192	0.0259	3	1.00	0.28	93.18
0785 -087	4.10	485.00	156.17	RES	· 1	0.0621	0.0252	0.0338	3	1.00	0.36	121.81
0785 -088	3.09	366.00	117.85	RES	1	0.0469	0.0190	0.0255	3	1.00	0.27	91.93

Civic Center Property and Business Improvement District

									-			
	Front	Bldg	Lot	Land Use		Front	Bldg	Lot	Land Use	Zone	Total	Preliminary
APN	Ft	Sq Ft	- Sq Ft	Type (1)	Zone	Factor	Factor	Factor	ВР	Factor	ВР	Assessment
0785 -089	2.93	347.00	111.73	RES	1	0.0445	0.0180	0.0242	3	1.00	0.26	87.15
0785 -090	6.04	714.00	229.90	RES .	1.	0.0915	0.0370	0.0498	3	1.00	0.53	179.33
0785 -091	3.42	404.00	130.08	RES	1	0.0518	0.0210	0.0282	3	1.00	0.30	101.47
0785 -092	6.28	743.00	239.24	RES	1	0.0952	0.0385	0.0518	3	1.00	0.56	186.62
0785 -093	5.99	708.00	227.97	RES	1.	0.0907	0.0367	0.0493	. 3	1.00	0.53	177.82
0785 -094	5.99	708.00	227.97	RES	1	0.0907	0.0367	0.0493	3	1.00	0.53	177.82
0785 -095	6.59	779.00	250.83	RES	1	0.0998	0.0404	0.0543	. 3	1.00	0.58	195.66
0785 -096	2.76	326.00	104.97	RES	1.	0.0418	0.0169	0.0227	3	1.00	0.24	81.88
0785 -097	2.76	326.00	104.97	RES	1	0.0418	0.0169	0.0227	3	1.00	0.24	81.88
0785 -098	6.09	720.00	231.83	RES	1	0.0923	0.0373	0.0502	3	1.00	0.54	180.84
<u>∩</u> 785 -099	2.99	354.00	113.98	RES	1	0.0454	0.0184	0.0247	3	1.00	0.27	88.91
785 -100	3.14	371.00	119.46	RES	1	0.0475	0.0192	0.0259	3	1.00	0.28	93.18
9 785 -101	4.10	485.00	156.17	RES	1	0.0621	0.0252	0.0338	. 3	1.00	0.36	121.81
0785 -102	3.09	366.00	117.85	RES	11	0.0469	0.0190	0.0255	3	1.00	0.27	91.93
0785 -103	2.93	347.00	111.73	RES	1	0.0445	0.0180	0.0242	3	1.00	0.26	87.15
0785 -104	6.04	714.00	229.90	RES	1	0.0915	0.0370	0.0498	3	- 1.00	0.53	179.33
0785 -105	3.42	404.00	130.08	RES	1	0.0518	0.0210	0.0282	3	1.00	0.30	101.47
0785 -106	6.28	743.00	239.24	RES	1	0.0952	0.0385	0.0518	3	1.00	0.56	186.62
0785 -107	5.99	708.00	227.97	RES	1	0.0907	0.0367	0.0493	3	1.00	0.53	177.82
0785 -108	5.93	701.00	225.72	RES	1	0.0898	0.0364	0.0489	3	1.00	0.53	176.07
0785 -109	4.73	559.00	179.99	RES	1	0.0716	0.0290	0.0390	3	1.00	0.42	140.40
0785 -110	2.76	326.00	104.97	RES	1	0.0418	0.0169	0.0227	3	1.00	0.24	81.88
0785 -111	2.76	326.00	104.97	RES	1	0.0418	0.0169	0.0227	3	1.00	0.24	81.88
0785 -112	6.09	720.00	231.83	RES	1	0.0923	0.0373	0.0502	3	1.00	0.54	180.84
0785 -113	2.99	354.00	113.98	RES	1	0.0454	0.0184	0.0247	3	1.00	0.27	88.91
0785 -114	3.14	371.00	119.46	RES	1	0.0475	0.0192	0.0259	3	1.00	0.28	93.18
0785 -115	4.10	485.00	156.17	RES	1	0.0621	0.0252	0.0338	3	.1.00	0.36	121.81
0785 -116	3.09	366.00	117.85	RES	1	0.0469	0.0190	0.0255	3	1.00	0.27	91.93
0785 -117	2.93	347.00	111.73	RES	1	0.0445	0.0180	0.0242	3	1.00	0.26	87.15

Civic Center Property and Business Improvement District

		•				:					٠.	
	Front	Bldg	Lot	Land Use		Front	Bldg	Lot	Land Use	Zone	Total	Preliminary
APN	Ft	Sq Ft	Sq Ft	Type (1)	Zone	Factor	Factor	Factor	ВР	Factor	ВР	Assessment
0785 -118	6.04	714.00	229.90	RES	1	0.0915	0.0370	0.0498	3	1.00	0.53	179.33
0785 -119	3.42	404.00	130.08	RES	1	0.0518	0.0210	0.0282	3	1.00	0.30	101.47
0785 -120	6.28	743.00	239.24	RES	1	0.0952	0.0385	0.0518	3	1.00	0.56	186.62
0785 -121	5.99	708.00	227.97	RES	1	0.0907	0.0367	0.0493	3	1.00	0.53	177.82
0785 -122	5.99	708.00	227.97	RES	.1	0.0907	0.0367	0.0493	3	1.00	0.53	177.82
0785 -123	2.76	326.00	104.97	RES	1	0.0418	0.0169	0.0227	3	1.00	0.24	81.88
0785 -124	2.76	326.00	104.97	RES	1	0.0418	0.0169	0.0227	3	1.00	0.24	81.88
0785 -125	6.09	720.00	231.83	RES	_ 1	0.0923	0.0373	0.0502	3	1.00	0.54	180.84
0785 -126	2.99	354.00	113.98	RES	1	0.0454	0.0184	0.0247	3	1.00	0.27	88.91
0785 -127	3.14	371.00	119.46	RES '	1	0.0475	0.0192	0.0259	3	1.00	0.28	93.18
0785 -128	4.10	485.00	156.17	RES .	1	0.0621	0.0252	0.0338	3	1.00	0.36	121.81
785 -129	3.09	366.00	117.85	RES	1	0.0469	0.0190	0.0255	. 3	1.00	0.27	91.93
785 -130	2.93	347.00	111.73	RES	1	0.0445	0.0180	0.0242	3	1.00	0.26	87.15
0785 -131	6.04	714.00	229.90	RES	1	0.0915	0.0370	0.0498	3	1.00	0.53	179.33
0785 -132	3.42	404.00	130.08	RES	1	0.0518	0.0210	0.0282	3	1.00	0.30	101.47
0785 -133	6.28	743.00	239.24	RES	1	0.0952	0.0385	0.0518	3	1.00	0.56	186.62
0785 -134	5.99	708.00	227.97	RES	1	0.0907	0.0367	0.0493	3	1.00	0.53	177.82
0786A-001	2,007.00	533,200.00	238,682.00	CUL	1	30.4174	27.6550	51.6660	3	1.00	329.22	110,377.87
0787 -001	2,005.50	543,611.00	237,598.00	OFC	-2	30.3947	28.1949	51.4314	3	2.37	782.25	262,269.2:
0788 -001	2,062.50	355,674.00	255,231.00	CUL	2	31.2586	18.4474	55.2483	3	2.37	746.22	250,191.02
0792 -003	126.25	3,953.00	3,953.00	сом	1	1.9134	0.2050	0.8557	3	1.00	8.92	2,991.44
0792 -007A	39.00	16,152.00	5,362.00	RES	1	0.5911	0.8377	1. 1607 .	3	1.00	7.77	2,604.58
0792 -007D	40.00	21,850:00	5,500.00	RES	1	0.6062	. 1.1333	1.1906	3	1.00	8.79	2,947.12
0792 -007E	58.50	24,428.00	8,043.00	RES	1	0.8866	1.2670	1.7410	3	1.00	11.68	3,917.30
0792 -022	27.50	0.00	3,781.00	COM	1	0.4168	0.0000	0.8184	. 3	1.00	3.71	1,242.43
0792 -028	342.31	42,000.00	20,336.00	RES	1	5.1879	2.1784	4.4020	3	1.00	35.30	11,836.90
0792 -029	400.19	213,564.00	43,950.00	сом	- 1	6.0652	11.0767	9.5136	3	1.00	79.97	26,810.77
0792 -031	313.75	62,140.00	18,755.00	EDU	1	4.7551	3.2230	4.0598	2	1.00	24.08	8,071.98
0792T-001A	27.50	24,367.00	3,781.25	сом	1	0.4168	1.2638	0.8185	3	1.00	7.50	2,513.67

Civic Center Property and Business Improvement District

. 1												
	Front	Bldg	Lot	Land Use		Front	Bldg	Lot	Land Use	Zone	Total	Preliminary
APN	Ft	Sq Ft	Sq Ft	Type (1)	Zone	Factor	Factor	Factor	ВР	Factor	ВР	Assessment
0809 -001	155.00	6,876.00	-5,105.00	COM	1	2.3491	. 0.3566	1.1050	3	1.00	11.43	3,833.01
0809 -002	47.50	10,212.00	5,106.00	COM	1	0.7199	0.5297	1.1053	3	1.00	7.06	2,368.54
0809 -003	93.50	5,175.00	1,712.00	CÓM	1, .	1.4171	0.2684	0.3706	3	1.00	6.17	2,068.03
0809 -003A	39.00	2,811.00	971.00	RES	1	0.5911	0.1458	0.2102	3	1.00	2.84	952.57
0809 -004	135.00	9,690.00	4,500.00	RES	1	2.0460	0.5026	0.9741	. 3	1.00	10.57	3,543.21
0809 -004A	135.00	11,310.00	4,500.00	RES	1	2.0460	0.5866	0.9741	3	1.00	10.82	3,627.72
0809 -005	50.00	3,750.00	3,000.00	COM	1	0.7578	0.1945	0.6494	3	1.00	4.81	1,611.01
0809 -006	50.00	5,250.00	2,996.00	ÇOM	1	0.7578	0.2723	0.6485	3	1.00	5.04	1,688.39
0809 -007	100.00	29,460.00	6,000.00	RES	1	1.5156	1.5280	1.2988	. 3	1:00	13.03	4,367.63
0809 -011	100.00	10,175.00	6,000.00	сом	1	1.5156	0.5277	1.2988	3	1.00	10.03	3,361.56
Ω809 -012	50.00	3,120.00	2,996.00	COM	1	0.7578	0.1618	0.6485	3	1.00	4.70	1,577.27
\$09-014	395.00	49,500.00	16,496.00	сом	1	5.9865	2.5674	3.5708	3	1.00	36.37	12,195.30
9 809 -015	55.00	7,047.00	3,300.00	RES .	1	0.8336	0.3655	0.7143	3	1.00	5.74	1,924.54
0809 -016	55.00	9,060.00	3,300.00	RES	1	0.8336	0.4699	0.7143	3	1.00	6.05	2,029.56
0809 -017	55.00	9,560.00	3,300.00	RES	1	0.8336	0.4958	0.7143	3	1.00	6.13	2,055.64
0809 -018	27.50	3,150.00	1,650.00	COM	1	0.4168	0.1634	0.3572	3	1.00	2.81	942.79
0809 -019	55.17	6,786.00	3,306.00	RES	1	0.8361	0.3520	0.7156	3	1.00	5.71	1,914.78
0809 -020	59.83	0.00	3,589.00	СОМ	1	0.9068	0.0000	0.7769	3	1.00	5.05	1,693.51
0809 -021	214.50	20,655.00	9,475.00	COM	1	3.2509	1.0713	2.0510	3	1.00	19.12	6,410.32
0809 -022	130.50	8,111.00	4,125.00	RES	1	1.9778	0.4207	0.8929	3	1.00	9.87	3,310.59
0809 -029	5.07	714.00	152.23	COM	1	0.0769	0.0370	0.0330	· · 3	1.00	0.44	147.74
0809 -030	4.24	596.00	127.07	· COM	1	0.0642	0.0309	0.0275	3	1.00	0.37	123.33
0809 -031	7.78	1,095.00	233.46	RES	1	0.1179	0.0568	0.0505	3	1.00	0.68	226.58
0809 -032	7.69	1,082.00	230.69	RES	1	0.1165	0.0561	0.0499	3	1.00	0.67	223.89
0809 -033	7.20	1,013.00	215.98	RES	1	0.1091	0.0525	0.0468	3	1.00	0.63	209.61
0809 -034	6.35	894.00	190.60	RES	1	0.0963	0.0464	0.0413	3	1.00	0.55	184.99
0809 -035	7.69	1,082.00	230.69	RES	1	0.1165	0.0561	0.0499	3	1.00	0.67	223.89
0809 -036	7.72	1,086.00	231.54	RES	1	0.1170	0.0563	0.0501	3	1.00	0.67	224.72
0809 -037	7.78	1,095.00	233.46	RES	1	0.1179	0.0568	0.0505	3	1.00	0.68	226.58

Civic Center Property and Business Improvement District

				[.				-				
-		•										. •
	Front	Bldg	Lot	Land Use		Front	Bldg	Lot	Land Use	Zone	Total	Preliminary
APN	. Ft	Sq Ft	Sq Ft	Type (1)	Zone	Factor	Factor	Factor	ВР	Factor	ВР	Assessment
0809 -038	5.71	804.00	171.42	RES	1	0.0866	0.0417	0.0371	3	1.00	. 0.50	166.37
0809 -039	5.62	791.00	168.64	RES	1	0.0852	0.0410	0.0365	3	1.00	0.49	163.68
0809 -040	5.58	785.00	167.37	RES	1	0.0846	0.0407	0.0362	. 3	1.00	0.48	162.44
0809 -041	4.48	630.00	134.32	RES	· · 1	0.0679	0.0327	0.0291	. 3	1.00	0.39	130.36
0809 -042	5.69	800.00	170.56	RES	1	0.0862	0.0415	0.0369	. 3	1.00	. 0.49	165.54
0809 -043	5.69	800.00	170.56	RES	1	0.0862	0.0415	0.0369	3	1.00	0.49	. 165.54
0809 -044	5.71	804.00	171.42	RES	1	0.0866	0.0417	0.0371	3	1.00	0:50	166.37
0809 -061	6.88	518.00	412.50	RES	1	0.1042	0.0269	0.0893	. 3	1.00	0.66	221.64
0809 -062	6.88	518.00	412.50	RES	1	0.1042	0.0269	0.0893	. 3	1.00	0.66	221.64
0809 -063	6.88	518.00	412,50	RES	. 1	0.1042	0.0269	0.0893	3	1.00	0.66	221.64
0809 -064	6.88	518.00	412.50	RES	1	0.1042	0.0269	0.0893	3	1.00	0.66	221.64
0 810 -001	1,319.50	229,500.00	105,802.00	CUL	1	19.9979	11.9032	22.9023	3	1.00	164.41	55,122.81
6 811 -001	533.58	104,000.00	24,811.00	OFC	2	8.0868	5.3941	5.3707	3_	2,37	134.03	44,938.58
0811 -010	169.07	17,640.00	6,547,00	RES	1	2.5624	0.9149	1.4172	. 3	1.00	14.68	4,923.04
0811 -012	168.93	12,360.00	6,529:00	сом	.1	2.5602	0.6411	1.4133	_ 3,	1.00	13.84	4,641.45
0811 -016	70.21	4,163.00	4,186.00	CUL	2	1.0640	0.2159	0.9061	3	2.37	15.54	5,211.21
0811 -018	134.00	5,450.00	2,722.00	COM	2	2.0309	0.2827	0,5892	3	2.37	20.64	6 <u>,</u> 919.59
0811 -019	50.00	15,950.00	5,449.00	OFC	2	0.7578	0.8273	1.1795	3	2.37	19.66	6,590.18
0811 -020	150.00	9,450.00	4,721.00	СОМ	2	2.2734	0.4901	1.0219	3	2.37	26.91	9,023.70
0811 -021	70.21	0.00	4,116.00	CUL	2	1.0640	0.0000	0.8910	3	2.37	13.90	4,660.38
0811 -022	330.00	138,460.00	19,793.00	EDU	1	5.0014	7.1814	4.2845	2	1.00	32.93	11,042.11
0811 -031	340.00	155,218.00	13,200.00	RES	1	5.1529	8.0505	2.8573	3	1.00	48.18	16,154.38
0812 -001	1,375.00	312,870.00	113,434.00	CUL	2	20.8391	16.2273	24.5544	3	2.37	438.12	146,892.12
0813 -007	257.69	. 144,784.00	5,300.00	COM	1	3.9054	7.5094	1.1473	. 3	1.00	37.69	12,635.23 ·
0813 -008	403.33	314,600.00	26,971.00	RES	1	6.1128	16.3170	5.8382	3	1.00	84.80	28,432.81
0813 -009	380.93	216,653.00	22,500.00	сом	1	5.7732	11.2369	4.8704	3	1.00	65.64	22,008.07
0813 -010	78.43	41,791.00	16,500.00	сом	1.	1.1886	2.1675	3.5717	3	1.00	20.78	6,968.15
0814 -001	160.00	91,609.76	6,000.00	RES	· 1	2.4249	4.7514	1.2988	3	1.00	25.43	8,524.51
0814 -003	30.00	6,580.00	3,000.00	сом	1	0.4547	0.341:3	0.6494	3	1.00	4.34	1,453.76

City of San Lancisco Civic Center Property and Business Improvement District Fiscal Year 2019/20 Proposed Assessment Roll

	Front	Bldg	Lot	Land Use		Front	Bldg	Lot	Land Use	Zone	Total	Preliminary
APN	Ft	Sq Ft	Sq Ft	1	Zone	Factor	Factor	Factor	BP	Factor	BP	Assessment
0814 -010	109.00	22,288.00	13,076.00	Type (1) EDU	1	1.6520	1.1560	2.8305	2	1.00	11.28	3,780.86
0814-010 0814-014	220.00	183,158.45	11,996.00	RES	1	3.3342	9.4997	2.5967	3	1.00	46.29	15,520.56
0814 -015	136.00	62,109.00	21,078.00	RES	1	2.0612	3.2213	4.5626	3	1.00	29.54	9,902.51
0814 -015	23.00	48,278.34	3,162.00	RES	1	0.3486	2.5040	0.6845	3	1.00	10.61	3,557.65
0814 -019	60.00	15,600.00	5,190.00	RES	1	0.9093	0.8091	1.1234	3	1.00	8.53	2,858.46
0814 -020	255.00	337,664.00	15,500.00	RES	1	3,8647	17.5133	3.3552	3	1.00	74.20	24,877.29
0814 -020	25.00	64,844.44	4,247.00	RES	1.	0.3789	3.3632	0.9193	3	1.00	13.98	4,688.60
0814 -021	300.00	162,220.00	22,340.00	RES	1	4.5467	8.4137	4.8358	3	1.00	53.39	17,899.91
0815 -001	1,319.50	317,406.00	105,802.00	OFC	1	19.9979	16.4626	22.9023	3	1.00	178.09	59,708.71
0816 -003	395.00	36,522.00	16,500.00	COM	1 .	5.9865	1.8942	3.5717	3	1.00	34.36	11,519.13
0816 -005	110.00	7,000.00	6,599.00	REL	1	1.6671	0.3631	1.4284	2	1.00	6.92	2,319.19
U816 -006	110.00	28,290.00	6,600.00	RES	1	1.6671	1.4673	1.4287	3	1.00	13.69	4,589.66
816 -009	285.00	23,340.00	9,896.00	RES	1	4.3194	1.2106	2.1421	3	1.00	23.02	
0816 -012	55.00	3,300.00	3,300.00	COM	1	0.8336	0.1712				5.16	7,716.75
0816 -012	55.00			COM	. 1	0.8336	0.1712	0.7143	3	1.00		1,729.07
0816 -014	55.00	7,225.00	3,297.00	RES		0.8336	0.3747	0.7137 0.7143	3	1.00	5.77	1,933.17
0816 -014		4,320.00			$\frac{1}{1}$. 3	1.00	5.32	1,782.28
0816 -013	55.00	8,140.00	4,290.00	COM	1	0.8336	0.4222	0.9286	3	1.00	6.55	2,197.11
0816 -020	27.50 27.50	0.00	1,729.00	COM	1	0.4168	0.0000	0.3743	3	1.00	2.37	795.66
0816 -021	18.00	2,504.00	1,563.00	RES RES	$\frac{1}{1}$	0.4168	0.1299	0.3383	. 3	1.00	2.65	890.1
0816 -023		2,726.00	1,374.00		1	0.2728	0.1414	0.2974	3	1.00	2.13	715.76
	18.00	1,817.00	785.00	RES	1	0.2728	0.0942	0.1699	3	1.00	1.61	540.10
0816 -025	25.00	2,350.00	1,699.00	RES .	. 1	0.3789	0.1219	0.3678	3	1.00	2.61	873.61
0816 -026	30.00	4,500.00	1,700.00	RES	1	0.4547	0.2334	0.3680	3	1.00	3.17	1,062.21
0816 -027	17.93	2,298.00	1,075.71	COM	1	0.2717	0.1192	0.2329	3	1.00	1.87	627.39
0816 -028	18.86	2,417.00	1,131.42	COM	1	0.2858	0.1254	0.2449	3	1.00	1.97	659.88
0816 -029	12.74	1,633.00	764.42	сом	1	0.1931	0.0847	0.1655	3	1.00	1.33	445.84
0816 -030	6.26	803.00	375.89	RES	1	0.0949	0.0416	0.0814	3	1.00	0.65	219.23
0816 -031	6.40	820.00	383.85	RES	1	0.0970	0.0425	0.0831	3	1.00	0.67	223.87
0816 -032	11.81	1,514.00	708.71	RES	11	0.1790	0.0785	0.1534	3	1.00	1.23	413.35

Civic Center Property and Business Improvement District Fiscal Year 2019/20 Proposed Assessment Roll

				· ·								
	·											
	Front	Bldg	Lot	Land Use		Front	Bldg	Lot	Land Use	Zone	Total	Preliminary
APN	Ft	Sq Ft	Sq Ft	Type (1)	Zone	Factor	Factor	Factor	· BP	Factor	ВР	Assessment
0816 -033	175.24	15,727.00	5,603.03	СОМ	1	2.6559	0.8157	1.2129	3	1.00	14.05	4,711.78
0816 -034	10.95	983.00	350.21	RES	1	0.1660	0.0510	0.0758	3	1.00	0.88	294.51
0816 -035	12.66	1,136.00	404.72	RES	1	0.1918	0.0589	0.0876	3	1.00	. 1.02	340.34
0816 -036	8,31	746.00	265.78	RES	1	0.1260	0.0387	0.0575	3	1.00	0.67	223.50
0816 -037	11.49	1,031.00	367.31	RES	1	0.1741	0.0535	. 0.0795	3	1.00	0.92	308.89
0816 -038	11.72	1,052.00	374.79	RES	1	0.1777	0.0546	0.0811	3	1.00	0.94	315,18
0816 -039	11.90	1,068.00	380.49	RES	1	0.1804	0.0554	0.0824	3	1.00	0.95	319.97
0816 -040	11.96	1,073.00	382.28	RES	1	0.1812	0.0557	0.0827	. 3	1.00	0.96	321.47
0816 -041	11.92	1,070.00	381.21	RES	1	0.1807	0.0555	0.0825	3	1.00	0.96	320.57
0816 -042	8.32	747.00	266.13	RES ·	1	0.1262	0.0387	0.0576	3	1.00	0.67	223.80
Q816 -043	7.74	695.00	247.61	RES	1	0.1174	0.0360	0.0536	3	1.00	0.62	208.22
10816 -044	7.70	691.00	246.18	RES	1	0.1167	0.0358	0.0533	3	1.00	0.62	207.02
co 0816 -045	9.95	893.00	318.15	RES	1	0.1508	0.0463	0:0689	3	1.00	0.80	267.54
0816 -046	11.66	1,046.00	372.66	RES	1	0.1766	0.0543	0.0807	3	1.00	0.93	313.38
0816 -047	8.31	746.00	265.78	RES	1	0.1260	0.0387	0.0575	3	1.00	0.67	223.50
0816 -048	11.89	1,067.00	380.14	RES	1	0.1802	0.0553	0.0823	·3	1.00	0.95	319.67
0816 -049	11.72	1,052.00	374.79	RES	1	0.1777	0.0546	0.0811	3	1.00	0.94	315.18
0816 -050	11.90	1,068.00	380.49	RES	1	0.1804	0.0554	0.0824	3	1.00	0.95	319.97
0816 -051	11.96	1,073.00	382.28	RES	1	0.1812	0.0557	0.0827	3	1.00	. 0.96	321.4
0816 -052	11.92	1,070.00	381.21	RES	1	0.1807	0.0555	0.0825	3	1.00	0.96	320.57
0816 -053	8.32	747.00	266.13	RES	1	0.1262	0.0387	0.0576	3)	1.00	0.67	223.80
0816 -054	7.74	695.00	247.61	RES	1	0.1174	0.0360	0.0536	3	1.00	0.62	208.22
0816 -055	7.70	691.00	246.18	RES	1	0.1167	0.0358	0.0533	3	1.00	0.62	207.02
0816 -056	9.95	893.00	318.15	RES	1	0.1508	0.0463	0.0689	. 3	1.00	0.80	267.54
0816 -057	11.50	1,032.00	367.67	RES	1	0.1743	0.0535	0.0796	3	1.00	0.92	309.19
0816 -058	8.16	732.00	260.79	RES	1	0.1236	0.0380	0.0565	3	1.00	0.65	219.31
0816 -059	11.73	1,053.00	375.15	RES	1	0.1778	0.0546	0.0812	3	1.00	0.94	315.48
0816 -060	11.57	1,038.00	369,81	RES	1	. 0.1753	0.0538	0.0800	3	1.00	0.93	310.98
0816 -061	11.74	1,054.00	375.51	RES	1	0.1780	0.0547	0.0813	3	1.00	0.94	315.78

Civic Center Property and Business Improvement District

·	·	·										
	Front	Bldg	Lot	Land Use		Front	Bldg	Lot	Land Use	Zone	Total	Preliminary
APN	Ft	Sq Ft	Sq Ft	Type (1)	Zone	Factor	Factor	Factor	ВР	Factor	ВР	Assessment
0816 -062	11.80	1,059.00	. 377.29	RES -	. 1	0.1788	0.0549	0.0817	3	1.00	0.95	317.27
0816 -063	11.78	1,057.00	376.58	RES	1	0.1785	0.0548	0:0815	. 3	1.00	0.94	316.68
0816 -064	8.32	747.00	266.13	RES	1	0.1262	0.0387	0.0576	3	1.00	0.67	223.80
0816 -065	7.74	695.00	247.61	RES	1	0.1174	0.0360	0.0536	3	1.00	0.62	208.22
0816 -066	7.70	691.00	246.18	RES	1	0.1167	0.0358	0.0533	3	1.00	. 0.62	207.02
0816 -068	11.41	995.00	469.71	RES	1	0.1729	0.0516	0.1017	3	1.00	0.98	·328.05
0816 -069	16.15	1,409.00	665.15	RES	1	0.2448	0.0731	0.1440	3	1.00	1.39	464.54
0816 -070	9.82	1,195.00	378.40	RES	1	0.1488	0.0620	0.0819	3	1.00	0.88	294.44
0816 -071	6.99	850.00	269.16	RES	1	0.1059	0.0441	0.0583	3	1.00	0.62	209.44
0816 -072	10.36	1,260.00	398.98	RES	1	0.1569	0.0654	0.0864	3	1.00	0.93	310.46
0816 -073	6.99	850.00	269.16	RES	1	0.1059	0.0441	0.0583	. 3	1.00	0.62	. 209.44
816 -074	6.99	850.00	269.16	RES	1	0.1059	0.0441	0.0583	3	1.00	0.62	209.44
49 816 -075	7.73	940.00	297.66	RES	1	0.1171	0.0488	0.0644	3	1.00	0.69	231.61
0816 -076	6.00	730.00	231.16	RES	1	0.0909	0.0379	0.0500	3	1.00	-0.54	179.87
0816 -077	6.41	780.00	246.99.	RES	1	0.0972	0.0405	0.0535	3	1.00	0.57	192.19
0816 -078	12.29	1,495.00	473.40	RES	1	0.1862	0.0775	0.1025	3	1.00	1.10	368.36
0816 -079	10.60	1,290.00	408.48	RES	1	0.1607	0.0669	0.0884	3	1.00	0.95	317.85
0816 -080	7.15	870.00	275.49	RES	1	0.1084	0.0451	0.0596	3	1.00	0.64	214.36
0816 -081	11.05	1,345.00	425.90	RES	1	0.1675	0.0698	0.0922	3	1.00	0.99	331.40
0816 -082	7.15	870.00	275.49	. RES .	1	0.1084	0.0451	0.0596	3	1.00	0.64	214.36
0816 -083	7:15	870.00	275.49	RES	1	0.1084	0.0451	0.0596	3	1.00	0.64	214.36
0816 -084	11.18	1,360.00	430.65	RES	1	0.1694	0.0705	0.0932	3	1.00	1.00	335.10
0816 -085	9.78	1,190.00	376.82	RES	1	0.1482	0.0617	0.0816	3	1.00	0.87	293.21
0816 -086	12.57	1,530.00	484.48	RES	1	0.1906	0.0794	0.1049	. 3	1.00	1.12	376.98
0816 -087	10.60	1,290.00	408:48	RES	1	0.1607	0.0669	0.0884	3	1.00	0.95	317.85
0816 -088	7.15	870.00	275.49	RES	1	0.1084	0.0451	0.0596	3	1.00	0.64	214.36
0816 -089	11.05	1,345.00	425.90	RES	1	0.1675	0.0698	0.0922	3	1.00	0.99	331.40
0816 -090	7.15	870.00	275.49	RES	1	0.1084	0.0451	0.0596	3	1.00	0.64	214.36
0816 -091	. 7.15	870.00	275.49	RES	1	0.1084	0.0451	0.0596	3	1.00	0.64	214.36

Civic Center Property and Business Improvement District

												<i>,</i>
	Front	Bldg	Lot	Land Use		Front	Bldg	Lot	Land Use	Zone	Total	Preliminary
APN	Ft	Sq Ft	Sq Ft	Type (1)	Zone	Factor	Factor	Factor	ВР	Factor	BP	Assessment
0816 -092	11.18	1,360.00	430.65	RES	1	0.1694	0.0705	0.0932	3	1.00	1.00	335.10
0816 -093	9.78	1,190.00	376.82	RES	1	0.1482	0.0617	0.0816	3	1.00	0.87	293.21
0816 -094	12.57	1,530.00	484.48	RES	1	0.1906	0.0794	0.1049	.3	1.00	1.12	376.98
0816 -095	10.60	1,290.00	408.48	RES	1	0.1607	0.0669	0.0884	3	1.00	0.95	317.85
0816 -096	7.15	870.00	275.49	RES	1	0.1084	0.0451	0.0596	3	1.00	0.64	214.36
0816 -097	11.05	1,345.00	425.90	RES	1	0.1675	0.0698	0.0922	3	1.00	0.99	331.40
0816 -098	7.15	870.00	275:49	RES	1	0.1084	0.0451	0.0596	3	1.00	0.64	214.36
0816 -099	7.15	870.00	275.49	RES	1	0.1084	0.0451	0.0596	3	1.00	0.64	214.36
0816 -100	19.03	2,315.00	733.06 ⁻	RES	1	0.2883	0.1201	0.1587	· 3	1.00	1.70	570.40
0816 -101	51.04	6,210.00	1,966.42	сом	1	0.7735	0.3221	0.4257	3	1.00	4.56	1,530.11
0816 -102	15.92	1,389.00	655.71	, RES	1	0.2413	0.0720	0.1419	3	1.00	. 1.37	457.94
0816 -103	11.52	1,005.00	474.43	RES	1	0.1746	0.0521	0.1027	3	1.00	0.99	331.34
9 0833 -002	110.00	7,185.00	2,395.00	COM	1	1.6671	0.3727	0.5184	3	1.00	7.67	2,573.12
0833 -003	1,065.00	252,450.00	49,500.00	EDU	. 1	16.1408	13.0936	. 10.7150	- 2	. 1.00	79.90	26,788.08
0833 -014	161.50	9,517.00	3,293.00	RES	1	2.4476	0.4936	0.7128	3	1.00	10.96	3,675.36
0833 -015	220.00	0.00	13,200.00	EDU	1	3.3342	0.0000	2.8573	2	1.00	12.38	4,151.77
0833 -018	100:00	30,000.00	6,000.00	RES	1	1.5156	1.5560	1.2988	. 3	1.00	13.11	4,395.80
0833 -019	175.00	10,000.00	10,497.00	REL	1	2.6522	0.5187	2.2722	2	1.00	10.89	3,649.89
0833 -020	55.00	0.00	3,297.00	COM	1	0.8336	0.0000	0.7137	3	1.00	4.64	1,556.20
0833 -021	60.00	9,900.00	3,598.00	RES	1	0.9093	0.5135	0.7788	3	1.00	6.60	2,214.48
0833 -022	4.80	446.00	203.15	RES	1	0.0727	0.0231	0.0440	3 -	1.00	0.42	140.62
0833 -023	4.80	446.00	203.15	RES	1	0.0727	0.0231	0.0440	3	1.00	0.42	140.62
0833 -024	2.51	233.00	106.13	RES	1.	0.0380	0,0121	0.0230	3	1.00	0.22	73.46
0833 -025	8.52	792.00	360.75	·RES	1	0.1291	0.0411	0.0781	3	1.00	0.74	249.71
0833 -026	8.72	811.00	369.41	RES	1	0.1322	0.0421	0.0800	3	1.00	0.76	255.70
0833 -027	8.80	818.00	372.59	RES	1	0.1333	0.0424	. 0.0807	3	1.00	0.77	257.90
0833 -028	8.80	818.00	372.59	RES	1	0.1333	0.0424	0.0807	3	1.00	0.77	. 257.90
0833 -029	8.80	818.00	372.59	RES	1	0.1333	0.0424	0.0807	3	1.00	0.77	257.90
0833 -030	8.96	833,00	379.43	RES	1	0.1358	0.0432	0.0821	3	1.00	0.78	262.63

Civic Center Property and Business Improvement District

		······································										
		-			-						·	
	Front	Bldg	Lot	Land Use		Front	Bldg	Lot	Land Use	Zone	Total	Preliminary
APN	Ft	Sq Ft	Sq Ft	Type (1)	Zone	Factor	Factor	Factor	ВР	Factor	ВР	Assessment
0833 -031	9.07	843.00	383.98	RES	1	0.1374	0.0437	0.0831	3	1.00	0.79	265.79
0833 -032	8.41	782.00	356.20	RES	1	0.1275	0.0406	0.0771	3	1.00	0.74	246.55
0833 -033	8.28	770.00	350.73	RES	. 1	0.1255	0.0399	0.0759	3	1.00	0.72	242.77
0833 -034	8.44	785.00	357.56	RES	1	0.1280	0.0407	0.0774	3	1.00	0.74	247.50
0833 -035	8.80	818.00	372.59	RES	1	0.1333	0.0424	0.0807	3	1.00	0.77	257.90
0833 -036	8.29	771.00	351.19	RES	1	0.1257	0.0400	0.0760	3	1.00	0.73	243.09
0833 -037	8.77	815.00	371.23	RES	1	0.1328	0.0423	0.0804	3	1.00	0.77	256.96
0833 -038	8.77	815.00	371.23	RES	1	0.1328	0.0423	0.0804	3	1.00	0.77	256.96
0833 -039	8.41	782.00	356.20	RES	. 1	0.1275	0.0406	0.0771	3	1.00	0.74	246.55
0833 -040	9.60	893.00	406.76	RES	·1.	0.1456	0.0463	0.0880	. 3	1.00	0.84	281.55
<u>0</u> 833 -041	8.77	815.00	371.23	RES	1.	0.1328	0.0423	0.0804	3	1.00	0.77	256.96
333-042	9.71	903.00	411.31	RES	1	0.1472	0.0468	0.0890	3	1.00	0.85	284.70
0 834 -004	456.00	130,000.00	19,740.00	OFC	1	6.9110	6.7426	4.2730	3	1.00	53.78	18,031.02
0834 -008	267.50	0.00	8,850.00	COM	1	4.0541	0.0000	1.9157	3	1.00	17.91	6,004.64
0834 -012	220.00	23,550.00	3,000.00	. RES	1	3.3342	1.2214	0.6494	3	1.00	15.62	5,235.42
0834 -013	65.00	6,680.00	3,898.00	CÓM	1	0.9851	0.3465	0.8438	3	1.00	6.53	2,188.04
0834 -014	55.00	6,594.00	3,297.00	COM	1	0.8336	0.3420	0.7137	3	1.00	5.67	1,900.26
0834 -015	55.00	5,415.00	3,297.00	COM	1	0.8336	0.2809	0.7137	3	1.00	5.48	1,838.75
0834 -016	55.00	6,594.00	3,297.00	COM	1	0.8336	0.3420	0.7137	3	1.00	5.67	1,900.20
0834 -017	55.00	4,300.00	3,297.00	COM	1	0.8336	0.2230	0.7137	3	1.00	5.31	1,780.58
0834 -018	82.50	18,780.00	4,950.00	RES	1	1.2503	0.9740	1.0715	3	1.00	9.89	3,315.09
0834 -019	82.50	9,896.00	4,948.00	COM	1	1.2503	0.5133	1.0711	3	1.00	8.50	2,851.19
0834 -027	286.00	73,000.00	17,940.00	· EDU	1	4.3345	3.7862	3.8834	2	1.00	24.01	8,049.37
0834 -032	4.29	831.00	166.55	RES	1	0.0651	0.0431	0.0361	3	1.00	0.43	145.06
0834 -033	2.70	522.00	104.62	RES	1	0.0409	0.0271	0.0226	3	1.00	0.27	91.12
0834 -034	5.85	1,133.00	227.08	ŖES	. 1	0.0887	0.0588	0.0492	3	1.00	0.59	197.78
0834 -035	4.36	844.00	169.16	RES	1	0.0661	0.0438	0.0366	3	1.00	0.44	147.33
0834 -036	4.75	920.00	184.39	· RES	1	0.0720	0.0477	0.0399	. 3	1.00	0.48	160.60
0834 -037	4.09	792.00	158.74	RES	1	0.0620	0.0411	0.0344	3 .	1.00	0.41	138.26

Civic Center Property and Business Improvement District

	r			1					T			
												,
	Front	Bldg	Lot	Land Use		Front	Bldg	Lot	Land Use	Zone	Total	Preliminary
APN.	Ft	Sq Ft	Sq Ft	Type (1)	Zone	Factor	Factor	Factor	BP	Factor	ВР	Assessment
0834 -038	4.29	830.00	166.35	RES	1	0.0650	0.0430	0.0360	3	1.00	0.43	. 144.89
0834 -039	5.84	1,131.00	226.68	RES ⁻	1	0.0886	0.0587	0.0491	3	1.00	0.59	197.43
0834 -040	2.78	538.00	107.83	RES	1 ·	0.0421	0.0279	0.0233	3	1.00	0.28	93.92
0834 -041	4.46	864.00	173.17	RES	1	0.0677	0.0448	0.0375	. 3	1.00	0.45	150.83
0834 -042	4.29	831.00	166.55	RES	1	0.0651	0.0431	0.0361	3	1.00	0.43	145.06
0834 -043	2.71	524.00	105.02	RES	1 ·	0.0410	0.0272	0.0227	. 3	1:00	0.27	91.47
0834 -044	5.90	1,141.00	228.69	RES	1	0.0893	0.0592	0.0495	3	1.00	0.59	199.18
0834 -045	4.91	950.00	190.40	RES	1	0.0744	0.0493	0.0412	3	1.00	0.49	165.84
0834 -046	4.89	947.00	189.80	RES	1,	0.0742	0.0491	0.0411	3	1.00	0.49	165.31
0834 -047	4.33	838.00	167.96	RES .	1	0.0656	0.0435	0.0364	3	1.00	0.44	146.29
0834 -048	5.05	977.00	195.82	RES	1	0.0765	0.0507	0.0424	3	1.00	0.51	170.55
0 834 -049	5.85	1,132.00	226.88	RES	1	0.0886	0.0587	0.0491	3	1.00	0.59	197.61
0 834 -050	2.81	543.00	108.83	RES	1	0.0425	0.0282	0.0236	. 3	1.00	0.28	94.79
0834 -051	4.48	867.00	173.77	RES	1	0.0679	0.0450	0.0376	3	1.00	0.45	151.35
0834 -052	4.31	834.00	167.16	RES	1	Ó.0653	0.0433	0.0362	3	1.00	0.43	145.59
0834 -053	2.70	523.00	104.82	RES	1	0.0410	0.0271	0.0227	3	1.00	0.27	91.30
0834 -054	5.91	1,143.00	229.09	RES	1	0.0895	0.0593	0.0496	3	1.00	0.60	199.53
0834 -055	4.38	847.00	169.76	RES	1	0.0663	0.0439	0.0367	3	1.00	0.44	147.86
0834 -056	4.89	946.00	189.60	RES	1	0.0741	0.0491	0.0410	. 3	1.00	0.49	165.14
0834 -057	4.33	838.00	167.96	RES	1	0.0656	0.0435	0.0364	3	1.00	0.44	146.29
0834 -058	5.06	979,00	. 196.22	RES	1	0.0767	0.0508	0.0425	3	1.00	0.51	170.90
0834 -059	5.89	1,140.00	228.49	RES	1	0.0893	0.0591	0.0495	. 3	1.00	: 0.59	199.01
0834 -060	2.81	544.00	109.03	RES	1	0.0426	0.0282	0.0236	. 3	1.00	0.28	94.96
0834 -061	4.50	871.00	174.57	RES ·	1	0.0682	0.0452	0.0378	3	1.00	0.45	152.05
0834 -062	4.29	831.00	166.55	RES	1	0.0651	0.0431	0.0361	3	1.00	0.43	145.06
0834 -063	2.71	525.00	105.22	RES	1	0.0411	0.0272	0.0228	3	1.00	0.27	91.65
0834 -064	5.86	1,135.00	227.48	RES	1	0.0889	0.0589	0.0492	. 3	1.00	0.59	198.13
0834 -065	4.37	846.00	169.56	RES	1	0.0662	0.0439	0.0367	3	1.00	0.44	147.68
0834 -066	4.85	938.00	188.00	RES	1, -	0.0734	0.0487	0.0407	3	1.00	0.49	163.74

Civic Center Property and Business Improvement District Fiscal Year 2019/20 Proposed Assessment Roll

			·								· · · · · · · · · · · · · · · · · · ·	
	Front	Bldg	Lot	Land Use		Front	Bldg	Lot	Land Use	Zone	Total	Preliminary
APN	Ft	Sq Ft	Sq Ft	Type (1)	Zone	Factor	Factor	Factor	BP	Factor	BP	Assessment
0834 -067	4.30	832.00	166.75	RES	1	0.0651	0.0432	0.0361	3	1.00	0.43	145.24
0834 -068	5.04	975.00	195.42	RES	1	0.0031	0.0506	0.0423	3	1.00	0.51	170.20
0834 -069	5.84	1,131.00	226.68	RES	1	0.0886	0.0587	0.0491	3	1.00	0.59	197.43
0834 -070	2.80	541.00	108.43	RES	1	0.0424	0.0281	0.0235	3	1.00	0.28	94.44
0834 -071	4.46	864.00	173.17	RES	1	0.0677	0.0448	0.0375	3	1.00	0.45	150.83
0834 -072	4.31	835.00	167.36	RES	1	0.0654	0.0433	0.0373	3	1.00	0.43	145.76
0834 -073	2.70	523.00	104.82	RES .	1	0.0410	0.0271	0.0227	3	1.00	0.27	91.30
0834 -074	5.89	1,140.00	228.49	RES	1	0.0893	0.0591	0.0495	3	1.00	0.59	199.01
0834 -075	4.40	852.00	170.76	RES	1	0.0667	0.0442	0.0370	3	1.00	0.44	148.73
0834 -076	4.90	948.00	190.00	RES	1	0.0742	0.0492	0.0411	3	1.00	0.49	165.49
0834 -077	4.32	837.00	167.76	RES	1	0.0655	0.0434	0.0363	3	1.00	0.44	146.11
0834 -078	5.00	967.00	193.81	RES	1	0.0757	0.0502	0.0420	3.	1.00	0.50	168.81
4 0834 -079	5.84	1,131.00	226.68	RES	1	0.0886	0.0587	0.0491	3	1.00	0.59	197.43
0834 -080	2.82	545.00	109.23	RES	1	0.0427	0.0283	0.0236	-3	1.00	0.28	95.14
0834 -081	4.50	871.00	174.57	RES	1	0.0682	0.0452	0.0378	3	1.00	0.45	152.05
0834 -083	9.13	1,767.00	354.15	сом	1	0.1384	0.0916	0.0767	3	1.00	0.92	308.46
0834 -144	9.13	1,767.00	354.15	COM	1	0.1384	0.0916	0.0767	3	1.00	0.92	308.46
0834 -145	9.13	1,767.00	354.15	сом	1	0.1384	0.0916	0.0767	3	1,00	0.92	308.46
0834 -146	9.13	1,767.00	354.15	COM	1	0.1384	0.0916	0.0767	- 3	1.00	0.92	308.40
0834 -147	9.13	1,767.00	354.15	COM	1	0.1384	0.0916	0.0767	3	1.00	0.92	308.46
0834 -148	9.13	1,767.00	354.15	COM	1	0.1384	0.0916	0.0767	. 3	1.00	0.92	308.46
0834 -149	9.13	1,767.00	354.15	COM	1	0.1384	0.0916	0.0767	3	1.00	0.92	308.46
0834 -150	9.13	1,767.00	354.15	COM	1	0.1384	0.0916	0.0767	3.	1.00	0.92	308.46
0834 -151	12.77	2,472.00	495.45	COM	1	0.1936	0.1282	0.1072	3	1.00	1.29	431.53
0834 -152	12.82	2,481.00	497.26	COM	1	0.1943	0.1287	0.1076	3	1.00	1.29	433.10
0834 -153	9.13	1,767.00	354.15	сом	1	0.1384	0.0916	0.0767	3	1.00	0.92	308.46
0834 -154	9.13	1,767.00	354.15	сом	1	0.1384	0.0916	0.0767	3	1.00	0.92	308.46
0835 -001	315.46	35,921.00	8,651.00	СОМ	1	4.7810	1.8631	1.8726	. 3	1.00	25.55	8,566.33
0835 -002	69.21	23,260.00	3,844.00	сом	1	1.0489	1.2064	0.8321	3	1.00	9.26	3,105.37

Civic Center Property and Business Improvement District

								,				
			_							_	_	
·	Front	Bldg	Lot	Land Use		Front	Bldg	Lot	Land Use	Zone	Total	Preliminary
APN	Ft	Sq Ft	Sq Ft	Type (1)	Zone	· Factor	Factor	Factor	BP	Factor	BP	Assessment
0835 -003	122.78	16,994.00	8,520.00	СОМ	1	1.8608	0.8814	1.8443	3	1.00	13.76	4,613.24
0835 -004	635.33	180,939.00	38,123.00	COM	1	9.6289	9.3846	8.2523	. 3	1.00	81.80	27,424.61
0836 -001	90.52	2,750.00	1,092.00	COM	1	1.3719	0.1426	0.2364	3	1.00	5.25	1,761.12
0836 -002	49.12	0.00	1,398.00	сом	1	0.7444	0.0000	0.3026	3	1.00	3.14	1,053.09
0836 -003	49.12	0.00	1,746.00	COM	1	0.7444	0.0000	0.3779	3	1.00	3.37	1,128.86
0836 -004	98.23	25,365.00	5,073.00	. COM	1	1.4887	1.3156	1.0981	3	1.00	11.71	3,925.17
0836 -005	147.34	48,225.00	9,426.00	COM	1	2.2331	2.5012	2.0404	3	1.00	20.32	6,814.20
0836 -006	27.39	7,014.00	2,338.00	COM	1	0.4150	0.3638	0.5061	3.	1.00	3.85	1,292.41
0836 -007	119.96	14,822.00	10,227.00	COM	1	1.8180	0.7688	2.2138	3	1.00	14.40	4,828.55
0836 -008	71.12	0.00	8,588.00	COM	1	1.0778	0.0000	1.8590	.3	1.00	8.81	2,953.90
0836 -009	27.12	14,730.00	2,946.00	СОМ	1	0.4109	0.7640	0.6377	3	1.00	5.44	1,823.20
0836 -010	207.16	61,553.00	8,600.00	RES	1	3.1396	3.1925	1.8616	3	1.00	24.58	8,241.43
♣ 0836 -013	222.75	0.00	12,218.00	СОМ	1.	3.3759	0.0000	2.6448	3	1.00	18.06	6,055.77
0836 -031	50.00	27,361.00	4,337.00	RES	1	0.7578	1.4191	0.9388	. 3	1.00	9.35	3,133.85
0837 -001	175.00	10,098.00	3,300.00	сом	1	2.6522	0.5237	0.7143	3	1.00	11.67	3,912.99
0837 -002	170.00	9,780.00	6,600.00	RES	1	2.5765	0.5072	1.4287	3	1.00	. 13.54	4,538.67
0837 -005	55.00	6,480.00	3,300.00	СОМ	1	0.8336	0.3361	0.7143	3	1.00	5.65	1,894.96
0837 -006	109.00	36,186.00	6,540.00	COM	. 1	1.6520	1.8768	1:4157	3	1.00	14.83	4,973.28
0837 -007	56.00	6,736.00	3,360.00	RES ·	1	0.8487	0.3494	0.7273	3	1.00	5.78	1,936.6
0837 -008	110.00	13,200.00	6,599.00	СОМ	1	1.6671	0.6846	1.4284	. 3	1.00	11.34	3,802.23
0837 -010	27.50	3,840.00	1,646.00	RES .	1	0.4168	0.1992	0.3563	3	1.00	2.92	977.91
0837 -011	110.00	7,599.00	6,599.00	COM	1	1.6671	0.3941	1.4284	3	1.00	10.47	3,510.03
0837 -012	175.00	13,200.00	3,297.00	RES	1	2.6522	0.6846	0.7137	3	1.00	12.15	4,074.16
0837 -013	115.00	9,540.00	3,300.00	· RES	1	1.7429	0.4948	0.7143	3	1.00	8.86	2,969.24
0837 -014	115.00	6,600.00	3,300.00	СОМ	1	1.7429	0.3423	0.7143	3	1.00	8.40	2,815.86
0837 -015	165.00	12,100.00	9,896.00	RES .	1	2.5007	0.6276	2.1421	3	1.00	15.81	5,301.10
0837 -025	110.00	5,599.00	6,599.00	OFC	1	1.6671	0.2904	1.4284	3	1.00	10.16	3,405.70
0837 -067	385.00	6,240.00	23,086.80	EDU	1.	5.8349	0.3236	4.9975	2	1.00	22.31	7,480.70
0837 -068	14.43	1,794.00	857.25	RES	1 .	0.2187	0.0930	0.1856	3	1.00	1.49	500.23

Civic Center Property and Business Improvement District

T:				·	Γ	1			T		T	<u> </u>
					,							
	Front	Bldg	Lot	Land Use		Front	Bldg	Lot	Land Use	Zone	Total	Preliminary
APN	Ft	Sq Ft	Sq Ft	Type (1)	Zone	Factor_	Factor	Factor	ВР	Factor	ВР	Assessment
0837 -069	8.03	998.00	476.89	RES	11	0.1217	0.0518	0.1032	3	1.00	0.83	278.28
0837 -070	10.83	1,346.00	643.17	RES	1	0.1641	0.0698	0.1392	3	1.00	1.12	375.31
0837 -071	9.31	1,157.00	552.86	RES	11	0.1411	0.0600	0.1197	3	1.00	. 0.96	322.61
0837 -072	12.40	1,542.00	736.83	RES	. 1	0.1880	0.0800	0.1595	3	1.00	1.28	429.97
0837 -081	5.50	672.00	329.40	RES	1	0.0834	0.0349	0.0713	3	1.00	0.57	190.62
0837 -082	5.50	672.00	329.40	RES	1	0.0834	0.0349	0.0713	3	1.00	0.57	190.62
0837 -083	5.50	672.00	329.40	RES	1	0.0834	0.0349	0.0713	3	1.00	0.57	190.62
0837 -084	5.50	672.00	329.40	RES	1	0.0834	0.0349	0.0713	3	1.00	0.57	190.62
0837 -085	5.50	672.00	329.40	RES	1	0.0834	0.0349	0.0713	3	1.00	0.57	190.62
0837 -095	7.32	1,129.00	284.01	СОМ	1	0.1109	0.0586	0.0615	3	1.00	0.69	232.25
<u> </u>	4.50	694.00	. 174.58	сом .	. 1	0.0682	0.0360	0.0378	3	1.00	0.43	142.77
5 337 -097	7.02	1,084.00	272.69	COM	1	0.1065	0.0562	0.0590	3	. 1.00	0.67	223.00
97 837 -098	5.26	812.00	204.27	RES	1	0.0797	0.0421	0.0442	3	1.00	0.50	167.04
0837 -099	3.40	524.00	131.82	RES	1	0.0515	0.0272	0.0285	. 3	1.00	0.32	107.79
0837 -100	2.88	445.00	111.95	RES	1	0.0437	0.0231	0.0242	. 3	1.00	0.27	91.54
0837 -101	2.95	455.00	114.46	RES	1	0.0447	0.0236	0.0248	. 3	1.00	0.28	93.60
0837 -102	3.54	547.00	137.60	RES	1	0.0537	0.0284	0.0298	3	1.00	0.34	112.53
0837 -103	5.75	887.00	223.14	RES	. 1	0.0871	0.0460	0.0483	3	1.00	0.54	182.47
0837 -104	5.26	812.00	204.27	RES	1	0.0797	0.0421	0.0442	3	1.00	0.50	167.0
0837 -105	3.40	524.00	131.82	RES	1	0.0515	0.0272	0.0285	3	1.00	0.32	107.79
0837 -106	2.88	445.00	111.95	RES	1	0.0437	0.0231	0.0242	3	1.00	0.27	91.54
0837 -107	3.10	479.00	120.50	RES	1	0.0470	0.0248	0.0261	3	1.00	0.29	98.54
0837 -108	3.54	547.00	137.60	RES	1	0.0537	0.0284	0.0298	3	1.00	0.34	112.53
0837 -109	6.09	940.00	236.47	RES.	1	0.0923	0.0488	0.0512	3	1.00	0.58	193.37
0837 -110	5.26	812.00	204.27	RES	1	0.0797	0.0421	0.0442	3	1.00	0.50	167.04
0837 -111	3.40	524.00	131.82	RES	1	0.0515	0.0272	0.0285	3	1.00	0.32	107.79
0837 -112	2.88	445.00	111.95	RES	1 1	0.0437	0.0231	0.0242	3	1.00	0.27	91.54
0837 -113	3.10	479.00	120.50	RES	.1	0.0470	0.0248	0.0261	3	1.00	0.29	98.54
0837 -114	3.54	547.00	137.60	RES	1	0.0537	0.0284	0.0298	3	1.00	0.34	112.53

Civic Center Property and Business Improvement District

	Front	Bldg	Lot	Land Use		Front	Bldg	Lot .	Land Use	Zone	Total	Preliminary
APN	Ft	Sq Ft	Sq Ft	Type (1)	Zone	Factor	Factor	Factor	ВР	Factor	ВР	Assessment
0837 -115	6.09	940.00	236.47	RES	1	0.0923	0.0488	0.0512	3	1.00	0.58	193.37
0837 -116	5.26	812.00	204.27	RES	1	0.0797	0.0421	0:0442	. 3	1.00	0.50	167.04
0837 -117	3.26	503.00	126.54	RES	1	0.0494	0.0261	0.0274	3	1.00	0.31	103.47
0837 -118	2.88	445.00	111.95	RES	1	0.0437	0.0231	0.0242	3	1.00	0.27	91.54
0837 -119	3.10	479.00	120.50	RES	1	0.0470	0.0248	0.0261	3	1.00	0.29	98.54
0837 -120	3.54	547.00	137.60	RES	1	0.0537	0.0284	0.0298	3	1.00	0.34	112.53
0837 -121	6.09	940.00	236.47	RES	1	0.0923	0.0488	0.0512 [.]	3	1.00	0.58	193.37
0837 -122	5.26	812.00	-204.27	RES	1	0.0797	0.0421	0.0442	3	1.00	0.50	167.04
0837 -123	3.26	503.00	126.54	RES	1	0.0494	0.0261	0.0274	3	1.00	0.31	103.47
0837 -124	6.64	1,025.00	257.85	RES	1	0.1007	0.0532	0.0558	3	1.00	0.63	210.86
0837 -125	3.10	479.00	120.50	RES	1	0.0470	0.0248	0.0261	3	1.00	0.29	98.54
9 837 -126	6.53	1,008.00	253.58	RES	1	0.0990	0.0523	0.0549	3	1.00	0.62	207.36
6 837 -127	3.26	503.00	126.54	RES	1	0.0494	0.0261	0.0274	. 3	1.00	0.31	103.47
0837 -128	5.10	787.00	197.98	RES	1	0.0773	0.0408	0.0429	3	1.00	0.48	161.90
0837 -129	3.10	479.00	120.50	RES	1	0.0470	0.0248	0.0261	3	1.00	0.29	98.54
0837 -130	6.99	1,079.00	271.44	RES	1	0.1060	0.0560	0.0588	3	1.00	0.66	221.97
0837 -131	6.34	979.00	246.28	RES	1 .	0.0961	0.0508	0.0533	3	1.00	0.60	201.40
0837 -132	5.10	787.00	197.98	RES	1	0.0773	0.0408	0.0429	3.	1.00	0.48	161.90
0854 -002	217.18	54,445.00	11,800.00	. COM	1	3.2915	2.8238	. 2.5543	3	1.00	26.01	8,720.10
0854 -003	199.38	6,286.00	3,609.00	COM	1	3.0217	0.3260	0.7812	3	1.00	12.39	4,152.97
0854 -004	61.38	9,610.00	2,090.00	COM	1	0.9302	0.4984	0.4524	. 3	1.00	5.64	1,891.98
0854 -005	121.29	31,200.00	5,665.00	RES	1	. 1.8383	1.6182	1.2263	3	1.00	14.05	4,710.04
0854 -006	175.00	17,940.00	6,600.00	RES	1	2.6522	0.9305	1.4287	. 3	1.00	15.03	5,040.58
0854 -011	83.85	18,747.00	3,928.99	COM	1	1.2708	0.9723	0.8505	3	1.00	9.28	3,111.68
0854 -012	3.42	7,64.00	160.12	COM	1	0.0518	0.0396	0.0347	3	1.00	0.38	126.81
0854 -013	5.82	1,301.00	272.66	RES	1	0.0882	0.0675	0.0590	3	1.00	0.64	215.94
0854 -014	2.05	459.00	96.20	RES	1	0.0311	0.0238	0.0208	3	1.00	0.23	76.19
0854 -015	3.06	685.00	143.56	RES	1	0.0464	0.0355	0.0311	3	1.00	0.34	113.70
0854 -016	2.07	463.00	97.04	RES	1	0.0314	0.0240	0.0210	. 3	1.00	0.23	76.85

Civic Center Property and Business Improvement District

					<u> </u>							
									·	•		
	Front	Bldg	Lot	Land Use		Front	Bldg	Lot	Land Use	Zone	Total	Preliminary
APN	Ft	Sq Ft	Sq Ft	Type (1)	Zone	Factor	Factor	Factor	BP	Factor	BP	Assessment
0854 -017	3.68	822.00	172.27	RES .	1	0.0557	0.0426	0.0373	·3	1.00	0.41	136.44
0854 -018	3.82	855.00	179.19	RES	1	0.0580	0.0443	0.0388	3.	1.00	0.42	141.92
0854 -019	3.83	856.00	179.40	RES	1	0.0580	0.0444	0.0388	3	1.00	0.42	142.08
0854 -020	3.66	819.00	171.65	RES .	1	0.0555	0.0425	0.0372	. 3	1.00	0.41	135.94
0854 -021	2.00	448.00	93.89	RES	1 .	. 0.0304	0.0232	0.0203	3	1.00°	0.22	74.36
0854 -022	2.30	515.00	107.93	RES	11	0.0349	0.0267	0.0234	. 3	1.00	0.25	85.48
0854 -023	5.54	1,238.00	259.46	RES	1	0.0839	0.0642	0.0562	. 3	1.00	0.61	205.49
0854 -024	5.04	1,126.00	235.99	RES	1	0.0763	0.0584	. 0.0511	3	1.00	0.56	186.90
0854 -025	5.03	1,124.00	235.57	RES	1	0.0762	0.0583	0.0510	3	1.00	0.56	186.56
0854 -026	5.47	1,224.00	256.53	RES	1	0.0830	0.0635	0.0555	3	1.00	0.61	203.16
0 854 -027	4.88	1,092.00	228.86	RES	1	0.0740	0.0566	0.0495	3	1.00	0.54	181.25
\$54 -028	3.05	683.00	143.14	RES	.1	0.0463	0.0354	0.0310	3	1.00	0.34	113.37
0854 -029	5.19	1,160.00	243.11	RES	1	0.0786	0.0602	0.0526	3	1.00	0.57	192.54
0854 -030	1.81	404.00	84.67	RES	1	0.0274	0.0210	0.0183	3	1.00	0.20	. 67.06
0854 -031	2.89	646.00	135.39	RES	1	0.0438	0.0335	0.0293	3	1.00	0.32	107.22
0854 -032	4.51	1,008.00	211.26	RES	1	0.0683	0.0523	0.0457	3	1.00	0.50	167.31
0854 -033	4.64	1,037.00	217.33	RES	1	0.0703	0.0538	0.0470	3	1.00	0.51	172.12
0854 -034	2.13	476.00	99.76	RES	. 1	0.0323	0.0247	0.0216	3	1.00	0.24	79.01
0854 -035	3.35	750.00	157.18	RES	1	0.0508	0.0389	0.0340	3	1.00	0.37	124.45
0854 -036	2.14	479.00	100.39	, RES	1	0.0325	0.0248	0.0217	. 3	1.00	0.24	79.51
0854 -037	4.43	990.00	207.48	RES	1	0.0671	0.0513	0.0449	3	1.00	0.49	164.32
0854 -038	1.79	401.00	84.04	RES	1	0.0272	0.0208	0.0182	3	1.00	0.20	66.56
0854 -039	3.34	746.00	156.35	RES	1	0.0506	0.0387	0,0338	3	1.00	0.37	123.82
0854 -040	3.01	674.00	141.26	RES	· 1 .	0.0457	0.0350	0.0306	. 3	1.00	0.33	111.87
0854 -041	3.34	746.00	156.35	RES	1	0.0506	0.0387	0.0338	3	1.00	0.37	123.82
0854 -042	1.81	404.00	84.67	RES	1	0.0274	0.0210	0.0183	3	1.00	0.20	67.06
0854 -043	5.27	1,178.00	246.88	RES	1	0.0799	0.0611	0.0534	. 3	1.00	0.58	195.53
0854 -044	1.96	438.00	91.80	RES	1	0.0297	0.0227	0.0199	3	1.00	0.22	72.70
0854 -045	3.79	847.00	177.51	RES	1	0.0574	0,0439	0.0384	3	1.00	0.42	140.59

Civic Center Property and Business Improvement District

			,									
	Front	Bldg	Lot	Land Use		Front	Bldg	Lot	Land Use	Zone	Total	Preliminary
APN	Ft	Sq Ft	Sq Ft	Type (1)	Zone	Factor	Factor	Factor	ВР	Factor	ВР	Assessment
0854 -046	4.44	993.00	208.11	RES	1	0.0673	0.0515	0.0450	3	1.00	0.49	164.82
0854 -047	4.58	1,023.00	214.40	RES	1	0.0693	0.0531	0.0464	3	1.00	0.51	169.80
0854:-048	2.89	646.00	135.39	RES	1	0.0438	0.0335	0.0293	3	1.00	0.32	107.22
0854 -049	5.11	1,143.00	239.55	RES	1 .	0.0775	0.0593	0.0519	3	1.00	0.57	189.72
0854 -050	5.11	1,143.00	239.55	RES.	1	0.0775	0.0593	0.0519	3	1.00	0.57	189.72
0854 -051	3.30	738.00	154.67	RES	• 1	0.0500	0.0383	0.0335	3	1.00	0.37	122.50
0854 -052	2.89	646.00	135.39	RES	1	0.0438	0.0335	. 0.0293	3	1.00	0.32	107.22
0854 -053	4.51	1,008.00	211.26	RES	1	0.0683	0.0523	0.0457	3	1.00	0.50	167.31
0854 -054	4.64	1,037.00	217.33	RES ·	1	0.0703	0.0538	0.0470	3	1.00	0.51	172.12
0854 -055	2.13	476.00	99.76	ŖES	1 .	0.0323	0.0247	0.0216	3	1.00	0.24	79.01
Q854 -056	2.13	476.00	99.76	RES	1	0.0323	0.0247	0.0216	3	1.00	. 0.24	. 79.01
9 854 -057	2.14	479.00	100.39	RES .	1	0.0325	0.0248	0.0217	3	1.00	0.24	79.51
66 854 -058	4.43	990.00	. 207.48	RES	1	0.0671	0.0513	0.0449	3	1.00	0.49	164.32
0854 -059	1.79	401.00	84.04	RES	1	0.0272	0.0208	0.0182	3	1.00	0.20	66.56
0854 -060	3.34	746.00	156.35	RES	1	0.0506	0.0387	0.0338	3	1.00	0.37	123.82
0854 -061	2.98	666.00	139.58	RES	1	0.0451	0.0345	0.0302	3	1.00	0.33	110.54
0854 -062	3.34	746.00	156.35	RES	1	0.0506	0.0387	0.0338	3	1.00	0.37	123.82
0854 -063	1.81	404.00	84.67	RES	1	0.0274	0.0210	0.0183	3	1.00	0.20	67.06
0854 -064	4.24	947.00	198.47	. RES	1	0.0642	0.0491	0.0430	3	1.00	0.47	157.1
0854 -065	3.87	. 866.00	181.50	RES	1	0.0587	0.0449	0.0393	3	1.00	0.43	143.74
0854 -066	3.79	847.00	177.51	RES	1.	0.0574	0.0439	0.0384	3	1.00	0.42	140.59
0854 -067	4.44	. 993.00	208.11	RES	1	0.0673	0.0515	0.0450	3	1.00	0.49	.164.82
0854 -068	4.58	1,023.00	214.40	RES	1	0.0693	0.0531	0.0464	3	1.00	0.51	169.80
0854 -069	2.89	646.00	135.39	RES	1	0.0438	0.0335	0.0293	. 3	1.00	0.32	. 107.22
0854 -070	3.30	738.00	154.67	RES	1	0.0500	0.0383	0.0335	. 3	1.00	0.37	122,50
0854 -071	2.89	646.00	135.39	RES	1	0.0438	0.0335	0.0293	3	1.00	0.32	107.22
0854 -072	4.51	1,008.00	211.26	RES	1	0.0683	0.0523	0.0457	3	1.00	0.50	167.31
0854 -073	4.64	1,037.00	217.33	RES	1	0.0703	0.0538	0.0470	- 3	1.00	0.51	172.12
0854 -074	2.13	476.00	99.76	RES	1	0.0323	0.0247	0.0216	3	1.00	0.24	79.01

City of San Francisco Civic Center Property and Business Improvement District Fiscal Year 2019/20 Proposed Assessment Roll

						,						
	Front	Bldg	Lot	Land Use		Front	Bldg	Lot	Land Use	Zone	Total	Preliminary
APN	Ft	Sq Ft	Sq Ft	Type (1)	Zone	Factor	Factor	Factor	ВР	Factor	ВР	Assessment
0854 -075	3.35	750.00	157.18	RES	1	0.0508	0.0389	0.0340	3	1.00	0.37	124.49
0854 -076	2.14	479.00	100.39	RES	1	0.0325	0.0248	0.0217	3	1.00	0.24	79.51
0854 -077	4.43	990.00	207.48	·RES	1	0.0671	0.0513	0.0449	3	1.00	0.49	164.32
0854 -078	1.79	401.00	84.04	RES	. 1	0.0272	0.0208	0.0182	3	1.00	0.20	66.56
0854 -079	3.34	746.00	156.35	RES	1	0.0506	0.0387	0.0338	3	1.00	0.37	123.82
0854 -080	2.98	666.00	139.58	RES	1	0.0451	0.0345	0.0302	. 3	. 1.00	0.33	110.54
0854 -081	3.34	746.00	156.35	RES	1	0.0506	0.0387	0.0338	3	1.00	0.37	123.82
0854 -082	1.81	404.00	84.67	RES	1	0.0274	0.0210	0.0183	. 3	1.00	0.20	67.06
0854 -083	4.24	947.00	198.47	RES.	1	0.0642	0.0491	0.0430	3	1.00	0.47	157.19
0854 -084	4.38	980.00	205.39	RES	1	0.0664	0.0508	0.0445	3	1.00	0.49	162.66
O854 -085	3.79	847.00	177.51	RES	1	0.0574	0.0439	0.0384	3	1.00	0.42	140.59
2 354 -086	4.62	1,034.00	216.71	RES	1	0.0701	0.0536	0.0469	3	1.00	0.51	171.63
98 54 -087	4.58	1,023.00	214.40	RES .	1	0.0693	0.0531	0.0464	3	1.00	0.51	169.80
0854 -088	2.89	646.00	135.39	RES	1 .	0.0438	0.0335	0.0293	3	1.00	0.32	107.22
0854 -089	3.30	738.00	154.67	RES	1	0.0500	0.0383	0.0335	. 3	1.00	0.37	122.50
0854 -090	2.89	646.00	135.39	RES	1	0.0438	0.0335	0.0293	. 3	1.00	0.32	107.22
0854 -091	4.51	1,008.00	211.26	RES	. 1	0.0683	0.0523	0.0457	3	1.00	0.50	167.31
0854 -092	4.63	1,036.00	217.12	RES	1	0.0702	0.0537	0.0470	3	1.00	0.51	171.96
0854 -093	3.87	865.00	181.29	RES	1	0.0586	0.0449	0.0392	. 3	1.00	0.43	143.5
0854 -094	3.88	868.00	181.92	RES	1	0.0588	0.0450	0.0394	3	1.00	0.43	144.07
0854 -095	4.43	990.00	207.48	RES	1	0.0671	0.0513	0.0449	3	1.00	0.49	164.32
0854 -096	1.79	401.00	84.04	RES	1	0.0272	0.0208	0.0182	3	1.00	0.20	66.56
0854 -097	3.34	746.00	156.35	RES	1	0.0506	0.0387	0.0338	3	1.00	0.37	123.82
0854 -098	2.98	666.00	139.58	RES	1	0.0451	0.0345	0.0302	. 3	1.00	0.33	110.54
0854 -099	3.34	746.00	156.35	RES	1.	0.0506	0.0387	0.0338	3	1.00	0.37	123.82
0854 -100	1.81	404.00	84.67	RES	1	0.0274	0.0210	0.0183	3	1.00	0.20	67.06
0854 -101	4.43	990.00	207.48	RES	1	0.0671	0.0513	0.0449	3	1.00	0.49	164.32
0854 -102	3.85	861.00	180.45	RES	1	0.0584	0.0447	0.0391	3	1.00	0.43	142.91
0854 -103	3.79	847.00	177.51	RES	1	0.0574	0.0439	0.0384	3	1.00	0.42	140.59

Civic Center Property and Business Improvement District

	Front	Bldg	Lot	Land Use		Front	Bldg	Lot	Land Use	Zone	Total	Preliminary
APN	Ft	Sq Ft	Sq Ft	Type (1)	Zone	Factor	Factor	Factor	BP	Factor	ВР	Assessment
0854 -104	4.62	1,034.00	216.71	RES	. 1	0.0701	0.0536	0.0469	3	1.00	0.51	171.63
0854 -105	4.58	1,034.00	214.40	RES	1	0.0693	0.0530	0.0464	3	1.00	0.51	169.80
0854 -106	2.89	646.00	135.39	RES ·	1	0.0033	0.0331	0.0293	3	1.00	0.32	107.22
0854 -107	3.30	738.00	154.67	RES	1	0.0500	0.0383	0.0335	3	1.00	0.37	122.50
0854 -108	2.89	646.00	135.39	RES	1	0.0438	0.0335	0.0293	3	1.00	0.32	107.22
0854 -109	4.51	1,008.00	211.26	RES	.1	0.0683	0.0523	0.0457	. 3	1.00	0.50	167.31
0854 -110	4.63	1,036.00	217.12	RES	1	0.0702	0.0537	0.0470	3	1.00	0.51	171.96
0854 -111	3.87	865.00	181.29	RES	1	0.0586	0.0449	0.0392	3	1.00	0.43	143.58
0854 -112	3.96	885.00	185.48	RES	1	0.0600	0.0459	0.0401	3	1.00	0.44	146.89
0854 -113	4.43	990.00	207.48	RES	1	0.0671	0.0513	0.0449	3	1.00	0.49	164.32
Q854 -114	1.79	401.00	84.04	RES	1	0.0272	. 0.0208	0.0182	3	1.00	0.20	. 66.56
854 -115	3,34	746.00	156.35	RES	1	0.0506	0.0387	0.0338	3	1.00	0.37	123.82
6 854 -116	2.98	666.00	139.58	RES	1	0.0451	0.0345	0.0302	3.	1.00	0.33	110.54
0854 -117	3.34	746.00	156.35	RES	1	0.0506	0.0387	0.0338	.3	1.00	0.37	123.82
0854 -118	1.81	404.00	84.67	RES ·	1	0.0274	0.0210	0.0183	3	1.00	0.20	67.06
0854 -119	4.43	990.00	. 207.48	. RES	1	0.0671	0.0513	0.0449	3	1.00	0.49	164.32
0854 -120	3.85	861.00	180.45	RES	1	0.0584	0.0447	0.0391	3	1.00	0.43	142.91
0854 -121	3.79	847.00	177.51	RES	1	0.0574	0.0439	0.0384	3	1.00	0.42	140.59
0854 -122	4.62	1,034.00	216.71	RES	- 1	0.0701	0.0536	0.0469	3	1.00	. 0.51	171.6
0854 -123	4.58	1,023.00	214.40	RES	1	0.0693	0.0531	0.0464	3	1.00	0.51	169.80
0854 -124	2.87	641.00	134.34	RES	1	0.0435	0.0332	0.0291	3 .	1.00	0.32	106.39
0854 -125	3.30	738.00	154.67	RES	1	0.0500	. 0.0383	0.0335	3	1.00	0.37	122.50
0854 -126	2.89	646.00	135.39	RES	1	0.0438	0.0335	0.0293	3	1.00	0.32	107.22
0854 -127	4.51	1,008.00	211.26	RES	1	0.0683	0.0523	0.0457	. 3	1.00	0.50	167.31
0854 -128	4.63	1,036.00	217.12	· RES	1	0.0702	0.0537	0.0470	3	1.00	0.51	171.96
0854 -129	3.87	865.00	181.29	RES	1	0.0586	0.0449	0.0392	3	1.00	0.43	143.58
0854 -130	. 3.88	868.00	181.92	RES	1	0.0588	0.0450	0.0394	3	1.00	0.43	144.07
0854 -131	6.84	1,530.00	320.66	RES	1	0.1037	0.0794	0.0694	3	1.00	0.76	253.95
0854 -132	3.34	746.00	156.35	RES	1	0.0506	0.0387	0.0338	3	1.00	0.37	123.82

Civic Center Property and Business Improvement District

	Front	Bldg	Lot	Land Use		Front	Bldg	Lot	Land Use	Zone	Total	Preliminary
APN	Ft	Sq Ft	Sq Ft	Type (1)	Zone	Factor	Factor	Factor	BP	Factor	BP	Assessment
0854 -133	2.98	666.00	139.58	·RES	1	0.0451	0.0345	0.0302	3	1.00	0.33	110.54
0854 -134	3.34	746.00	156.35	RES	1	0.0506	0.0343	0.0338	3	1.00	0.37	123.82
0854 -135	6.69	1,495.00	313.32	RES	. 1	0.1013	0.0387	0.0678	3	1.00	0.74	248.14
0854 -136	3.85	861.00	180.45	RES	1	0.0584	0.0447	0.0391	3	1.00	0.43	142.91
0854 -137	3.79	847.00	177.51	RES	1	0.0574	0.0439	0.0331	3	1.00	. 0.42	140.59
0854 -138	4.62	1,034.00	216.71	RES	1	0.0701	0.0536	0.0469	3	1.00	0.51	171.63
0854 -139	4.58	1,023.00	214.40	RES	1	0.0693	0.0531	0.0464	3	1.00	0.51	169.80
0854 -140	2,87	641.00	134.34	RES	1	0.0435	0.0332	0.0291	3	1.00	0.32	106.39
0854 -141	20.17	1,736.00	458.41	COM	1	0.3057	0.0900	0.0992	3	1.00	1.48	497.87
0854 -142	20.18	1,737.00	458.68	сом	1	0.3059	0.0901	0.0993	3	1.00	1.49	498.16
0854 -143	10.25	882.00	232.90	RES	1	0.1553	0.0457	0.0504	3	1.00	0.75	252.95
0854 -144	5.88	506.00	133.62	RES	1	0.0891	0.0262	0.0289	3	1.00	0.43	145.12
0854 -145	9.32	802.00	211.78	RES	1	0.1412	0.0416	0.0458	3	1.00	0.69	230.01
0854 -146	9,53	820.00	216.53	RES	1	0.1444	0.0425	0.0469	3	1.00	0.70	235.17
0854 -147	6.18	532.00	140.48	RES	1	0.0937	0.0276	0.0304	3	1.00	0.46	152.57
0854 -148	6.54	. 563.00	148.67	RES	1	0.0991	0.0292	0.0322	3	1.00	0.48	161.46
0854 -149	10.25	882.00	232.90	RES	1	0.1553	0.0457	0.0504	3	1.00	0.75	. 252.95
0854 -150	5.88	506.00	133.62	RES	1	0.0891	0.0262	0.0289	3	1.00	0.43	145.12
0854 -151	9.32	802.00	. 211.78	RES	1	0.1412	0.0416	0.0458	3	1.00	0.69	230.0.
0854 -152	9.53	820.00	216.53	RES	1	0.1444	0.0425	0.0469	3	1.00	0.70	235.17
0854 -153	6.18	532.00	140.48	RES	1	0.0937	0.0276	0.0304	3	1.00	0.46	152.57
0854 -154	6.54	563.00	148.67	RES	1	0.0991	0.0292	0.0322	3	1.00	. 0.48	161.46
0854 -155	10.25	882.00	232.90	RES	1	0.1553	0.0457	0.0504	3	1.00	0.75	252.95
0854 -156	5.88	506.00	133.62	RES	1	0.0891	0.0262	0.0289	3	1.00	0.43	145.12
0854 -157	9.32	802.00	211.78	RES	1	0.1412	0.0416	0.0458	3	1.00	0.69	230.01
0854 -158	9.53	820.00	216.53	RES	1	0.1444	0.0425	0.0469	3	1.00	0.70	235.17
0854 -159	6.18	532.00	140.48	RES	1	0.0937	0.0276	0.0304	3	1.00	0.46	152.57
0854 -160	6.54	563.00	148.67	RES	1	0.0991	0.0292	0.0322	3 .	1.00	0.48	161.46
0854 -161	10.25	882.00	232.90	RES	1	0.1553	0.0457	0.0504	3	1.00	0.75	252.95

Civic Center Property and Business Improvement District

	-											
	Front	Bldg	Lot	Land Use		Front	Áldg	Lot	Land Use	Zone	Total	Preliminary
APN	Ft	Sq Ft	Sq Ft	Type (1)	Zone	Factor	Factor	Factor	ВР	Factor	ВР	Assessment
0854 -162	5.88	506.00	133.62	RES	1	0.0891	0.0262	0.0289	3	1.00	0.43	145.12
0854 -163	9.32	802.00	211.78	RES	1	0.1412	0.0416	0.0458	3	1.00	0.69	230.01
0854 -164	9.53	820.00	216.53	RES	1	0.1444	0.0425	0.0469	3	1.00	0.70	235.17
0854 -165	6.18	532.00	140.48	RES .	1	0.0937	0.0276	0.0304	3	1.00	0.46	152.57
0854 -166	6.54	563.00	148.67	REȘ	1	0.0991	0.0292	0.0322	- 3	1.00	0.48	161.46
3505 -001	266.83	40,115.00	8,023.00	COM	1	4.0440	2.0806	1.7367	3	1.00	23.58	7,907.15
3505 -004	125.92	7,600.00	3,794.00	COM	1	1.9084	0.3942	0.8213	3	1.00	9.37	3,142.01
3505 -007	25.00	0.00	2,500.00	COM	1	0.3789	0.0000	0.5412	3	1.00	2.76	925.41
3505 -008	50.00	0.00	5,000.00	COM	1	0.7578	0.0000	1.0823	3	1.00	5.52	1,850.83
3505 -032	320.38	25,268.00	25,268.00	COM	1	4.8555	1.3106	5.4696	. 3	1.00	34.91	11,703.46
3505 -032A	67.00	24,114.00	12,057.00	COM	1	1.0154	1.2507	2.6099	3	1.00	14.63	4,904.44
3 505 -033	150.00	0.00	-12,371.00	СОМ	1	2.2734	0.0000	2.6779	3	1.00	14.85	4,980.08
3 505 -033A	50.00	0.00	4,499.00	COM	1	0.7578	0.0000	0.9739	3	1.00	5.19	1,741.75
3506 -001	741.84	656,844.00	65,000.00	OFC	1	11.2430	34.0679	14.0701	3	1.00	178.14	59,727.06
3506 -003A	160.15	0.00	2,600.00	сом	1	2.4272	0.0000	0.5628	3	1.00	8.97	3,007.41
3506 -004	911.13	49,000.00	48,199.00	СОМ	1	13.8088	2.5414	10.4333	3	1.00	80.35	26,939.61
3507 -040	770.50	1,320,000.00	131,147.00	COM	1	11.6774	68.4631	28.3886	. 3	1.00	325.59	109,161.56
3507 -041	545.63	836,000.00	66,383.00	RES	1	8.2693	43.3600	14.3695	3	1.00	198.00	66,383.39
3508 -001	730.00	741,667.00	85,547.00	COM	1	11.0636	38.4673	18.5178	. 3	1.00	204.15	68,445.31
									Tot	als	9,664.84	\$3,240,387.11

⁽¹⁾ COM = Commercial, CUL = Cultural, EDU = Educational, OFC = Office, REL = Philanthropic/Religious/Charitable, RES = Residential

12. REFERENCES

- Austin, D. Mark and Claudia Sanders. "Graffiti and Perceptions of Safety: A Pilot Study Using Photographs and Survey Data." *Journal of Criminal Justice and Popular Culture*, 14, 2007.
- Beutz v. County of Riverside, 109 Cal. Rptr. 3d 851 (Cal. Ct. App. 2010)
- Bonander v. Town of Tiburon, 147 Cal. App. 4th 1116 (Cal. Ct. App. 2007)
- Brooks, Leah. "Volunteering to Be Taxed: Business Improvement Districts and the Extra-Governmental Provision of Public Safety." Journal of Public Economics, Vol. 92, No. 1, 2008.
- Davis, Stacy C. and Robert G. Boundy. "Transportation Energy Data Book: Edition 37." Prepared by the Oak Ridge National Laboratory for the Vehicle Technologies Office, Office of Energy Efficiency and Renewable Energy, U.S. Department of Energy, 2019.
- Dowler, Kenneth. "Media Consumption and Public Attitudes toward Crime and Justice: The Relationship between Fear of Crime, Punitive Attitudes, and Perceived Police Effectiveness." *Journal of Criminal Justice and Popular Culture*, 10, 109-126, 2003.
- Ellicott, Stanley and Lisa Pagan. "Impact Analysis of San Francisco's Property & Business Improvement Districts (CBDs/BIDs)." San Francisco Office of Economic and Workforce Development, Fall 2012.
- Golden Hill Neighborhood Assn. v. City of San Diego CA4/1, D062203 (Cal. Ct. App. 2013)
- Hoyt, Lorlene M. "Do Business Improvement Organizations Make a Difference? Crime In and Around Commercial Areas in Philadelphia." *Journal of Planning Education and Research*, 25, 185-199, 2005.
- Lau Leby, Jasmine and Ahmad Hariza Hashim. "Liveability Dimensions and Attributes: Their Relative Importance in the Eyes of Neighbourhood Residents." Journal of Construction in Developing Countries, Vol. 15(1), 67-91, 2010.
- Manteca Unified School District v. Reclamation District No. 17 et al, C077906 (Cal. Ct. App. 2017)
- Throsby, D. "Cultural heritage as financial asset in strategies for urban development and poverty alleviation." Paper for International Conference for Integrating Urban Knowledge & Practice, 2005.
- "Trip Generation Manual, 9th Edition." Volume 2: Data, Volume 3: Data. Washington, D.C.: Institute of Transportation Engineers, 2012.
- "Van Ness Avenue Bus Rapid Transit Project: Final Environmental Impact Statement / Environmental Impact Report." San Francisco County Transportation Authority, 2013.
- Vilnai-Yavetz, Iris and Shaked Gilboa. "The Effect of Servicescape Cleanliness on Customer Reactions." Services Marketing Quarterly, 31:2, 213-234, 2010.



13. APPENDICES

The following pages contain the appendices referenced in this report.



APPENDIX A

The following is a detailed breakdown of the Zone Factor calculations.

greater frequency in Zone 2.

Service/Activity	Zone 1 Factor	Zone 2 Factor
Sidewalk Sweeping (1)	1.00	1.2
Pressure Washing (2)	1.00	2.5
Workforce Development Cleaners (3)	0.00	2.9
Ambassadors/Stewards/Garage Greeter (4)	1.00	2.0
Project Director (5)	1.00	1.0
Communications & Marketing (6)	1.00	1.4
Programming Manager (7)	0.00	1.0
Operations Manager (7)	0.00	1.0
Activation (8)	1.00	2.2
Executive Director (9)	1.00	1.0
Factor Totals	7.00	16.
Zone Factors	1.00	2

- (1) Sidewalk sweeping is planned for 224 hours in Zone 1 and 112 hours in Zone 2 weekly. The total frontage of Zones 1 and 2 is 36,658 and 14,345 respectively. This equates to 1.28 times
- (2) Sidewalk pressure washing is planned for 40 hours per week in Zone 1 and 40 hours per week in Zone 2. However, but because the frontage of Zone 2 is much less than Zone 1, this equates to approximately 2.56 times greater frequency in Zone 2.
- (3) Workforce Development Cleaners (or similar) will service Zone 2 only. The total combined hours of cleaning per frontage foot for street sweeping and pressure washing, including Workforce Development Cleaners, is 264 hours in Zone 1 and 472 hours in Zone 2 weekly. This equates to approximately 3.4 times greater cleaning frequency in Zone 2. The frequencies of street sweeping and pressure washing are separately analyzed. Therefore, it is necessary to assign the appropriate value to Zone 2 Workforce Development Cleaners to bring the aggregate cleaning ratio to 3.4:1 in favor of Zone 2. This necessitates a factor of 2.98 for Workforce Development Cleaners in Zone 2.
- (4) Day and evening Ambassadors and Stewards are planned for 324 hours in Zone 1 and 265 hours in Zone 2 weekly (including the garage greeter for Zone 2 hours). The total frontage of Zones 1 and 2 is 36,658 and 14,345 respectively. This equates to 2.09 times greater intensity in Zone 2.
- (5) Zone 1 and Zone 2 will each have a dedicated Project Director.
- (6) Marketing and Communications efforts will be split between Zones 1 and 2. However, assuming substantially equal effort between the zones, a factor of 1.47 is assigned to Zone 2

to reflect the differences in total square footage. In other words, equal effort between the zones will result in a greater intensity for Zone 2 because of the smaller, aggregate lot and building square footage. The total lot and building square footage is 7,986,678 for Zone 1 and 5,420,039 for Zone 2.

- (7) The Programming and Operations Managers are dedicated to Zone 2.
- (8) Activation will be provided periodically throughout the year and during the holidays in Zone 1. Activation will be provided daily (along with additional holiday events) in Zone 2. The additional Activation provided in Zone 2, combined with the differences in total square footage (as noted above), will result in a greater intensity for Zone 2 estimated to be 2.21 times greater than Zone 1.
- (9) The Executive Director oversees the organization.

APPENDIX B

The following shows the details of the ADT figures used in Section 7.2.2.

Description / ITE Code	ADT per 1,000 sq ft of Building
Racquet Club 491	14.03
Health Club 492	32.93
Bowling Alley 437	33.33
Government Office Building 730	68.93
Free-Standing Discount Superstore 813	50.75
Free-Standing Discount Store 815	57.24
Hardware/Paint Store 816	51.29
Shopping Center 820	42.70
Factory Outlet Center 823	26.59
Quality Restaurant 931	89.95
High Turnover/Sit Down Rest 932	127.15
Automobile Care Center 942	17.80
New Car Sales 841	32.30
Automobile Parts Sales 843	61.91
Tire Store 848	24.87
Supermarket 850	102.24
Discount Supermarket 854	90.86
Wholesale Market 860	6.73
Discount Club 857	41.80
Home Improvement Store 862	30.74
Electronics Superstore 863	45.04
Apparel Store 876	66.40
Drugstore without Drive-Thru 880	90.06
Furniture Store 890	5.06
Drive-in Bank 912	148.15
Average Commercial	54.35

Description / ITE Code	ADT per 1,000 sq ft of Building
Movie Theater without matinee 443	78.06、
Recreational Community Center 495	33.82
Library 590	56.24
Average Cultural	56.04

Description / ITE Code	ADT per 1,000 sq ft of Building
General Office 710	11.03
Corporate Headquarters 714	7.98
Single Tenant Office Bldg 715	11.65
Medical Dental Office 720	36.13
Average Office	16.70

Description / ITE Code	ADT per 1,000 sq ft of Building
Elementary School 520	15.43
Middle/ JR. High School 522	13.78
High School 530	12.89
Junior/ Comm. College 540	27.49
Average Educational	17.40

Description / ITE Code	ADT per 1,000 sq ft of Building
Church 560	9.11
Synagogue 561 '	10.64
Average Philanthropic/Religious/Charitable	9.88

Description / ITE Code	ADT per Dwelling Unit
Apartment 220	6.65
High Rise Apartment 222	4.20
Residential Condo/Townhouse 230	5.81
High Rise Residential Condo 232	4.18
Average Residential	5.21

BART Station

The daily pedestrian traffic assigned to the Civic Center BART Station was estimated using the 2018 Monthly Ridership Reports accessed via www.bart.gov. The entrances and exits from the Civic Center Station were summed for each month, the monthly totals were divided by 30, and the results were averaged.

AFFIDAVIT of Identification (Property Owner)

I,	the undersigned, declare that I am
authorized to cast a ballot for the f	ollowing parcel identified as:
	, as either
(1) the sole owner or agent, or (2)	co-owner or agent to payment of the
assessment which will be levied for	or the proposed Property and Business
Improvement District to be known District."	as the "Civic Center Community Benefit
	under the laws of the State of California the day of, 20, in the is true and correct.
Signature Property Owner/Co-Pro	perty Owner/Authorized Agent
	\ \ \ \ \ \ \ \ \ \ \ \ \ \ \ \ \ \ \
Print Name Business Owner/Co-C	JWner/Authorized Agent



Ballot on Assessment for the renewal and expansion of the property-based business improvement district known as the "Civic Center Community Benefit District"

«Barcode»

Assessor's Parcel Number:	Address of Parc	el:	
Property Owner's Name:		· · · · · · · · · · · · · · · · · · ·	
Property Owner's Address:		•	
Proposed Assessment for this Parcel Begin	ning 2019-2020 F	iscal Year:	of Total: \$
Proposed Range or Inflation Adjustment F based on the following parcel characteristic and land use. The assessment may be updatincrease by up to 5% per year.	cs: parcel square fo	ootage, building square fo	ootage, linear street frontage,
Instructions	for Completing a	nd Delivering this Ballo	t
*To express your view on the proposed as line before the word "YES" or "NO" below			adjustment, check above the
Yes, I approve the proposed annu understand that my assessment co			
No, I do not approve the proposed inflation adjustment formula description.		it, on the parcel identified	l in this ballot, nor the
I hereby declare by penalty of perjury that parcel listed above.	I am a record own	er or authorized agent for	the record owner of the
•			•
Signature of Owner of Record, or Authori	zed Agent	77.001.000.000.000	Date
•			
Print Name of Owner or Authorized Agen	t: If Agent of Own	er, State Authorization	
*After completing your ballot, please m Director	ail to:	Director	se use the following address:
Department of Elections P.O. Box		Department of Electic City Hall	ons
San Francisco, CA 94142-2189	•	1 Dr. Carlton B. Good San Francisco, CA 94	

Ballots may also be delivered to the Director at the Public Hearing prior to the close of public testimony.

*Ballots may be sent or delivered to the Director at any time, but MUST be received in the mail not later than 12 P.M. (noontime) on the day of the public hearing or in person before the conclusion of the public testimony portion of the public hearing on the proposed assessment and assessment range. That hearing is set for 3:00 p.m. on July 16, 2019. Ballots received after that time will only be counted if the Board elects to continue public comment until a later date.



NOTICE OF PUBLIC HEARING AND ASSESSMENT BALLOT PROCEEDING

TO:

«Name»

Assessor's Parcel No. «BlockLot»

«Situs» «No»

FROM:

John Arntz, Director

Department of Elections

City and County of San Francisco

SUBJECT:

Notice of Public Hearing and Assessment Ballot Proceeding to consider renewal and expansion of the property-based special assessment district, to be known as

the "Civic Center Community Benefit District"

The purpose of this notice is to provide you with information about an assessment ballot proceeding and public hearing being conducted by the Board of Supervisors, and its effect on real property that you own. This notice is being sent to you in accordance with Resolution No. _____, passed by the Board of Supervisors (a copy of which is enclosed), California Government Code Section 53753, and California Constitution Article XIIID Section 4(c).

Please be advised of the following:

- The Board of Supervisors will hold a public hearing on the proposed assessment at 3:00 p.m. on July 16, 2019 or as soon thereafter as the matter may be heard, in the Board's Legislative Chambers, Second Floor, City Hall, 1 Dr. Carlton B. Goodlett Place, San Francisco, California, 94102. At this hearing, the Board will hear testimony regarding the proposed assessment. The reason for the assessment is to fund the property-based business improvement district (community benefit district) to be known as the "Civic Center Community Benefit District". The annual assessments would last for 15 years (July 1, 2019 June 30, 2034) the services, activities, and improvements will be implemented through December 31, 2034. The boundaries of Civic Center Community Benefit District are described in the enclosed Resolution passed by the Board of Supervisors.
- The Civic Center Community Benefit District will fund the following services, activities, and improvements:
 - 1) Clean, Safe, Activation
 - 2) Marketing/Communication
 - 3) Administration/Contingency/City Fees
- Examples of services, activities, and improvements to be funded under the budget category "Clean, Safe, Activation" include, but is not limited to: sidewalk cleaning, sidewalk pressure washing, trash collection, graffiti removal, landscape maintenance, a safe team, a security camera program, oversight of the Civic Center Plaza café kiosk,



daily setup tables, chares, and games in Civic Center Commons, and programs and events such as markets, public art installations, musical performances, block parties, recreational activities, and the annual Holiday Tree Lighting.

- Examples of services, activities, and improvements to be funded under the budget category "Marketing/Communication" include, but is not limited to: destination marketing, branding, events, media relations, website, district stakeholder outreach, and social media..
- Examples of services, activities, and improvements to be funded under the budget category "Administration/Contingency/City Fees" include, but is not limited to: a professional staff to properly manage programs, communicate with stakeholders, to provide leadership, and represent the community with one clear voice. Also included are office expenses, professional services, organizational expenses such as insurance, the cost to conduct a yearly financial review, and other services related to organizational activities..

The proposed fiscal year 2019-2020 assessment for your parcel is «Voter Proportional».

The duration of the assessment district is 15 ½ years, the authority to levy assessments on your property would be fifteen (15) years (July 1, 2019 – June 30, 2034) with services to be implemented January 1, 2019 through December 31, 2034. The Civic Center Community Benefit District assessment will appear as a separate line item on the property tax bill. The final assessment would be collected on your property tax bill for fiscal year 2033-2034. The City will directly bill any Assessor's Parcels which do not regularly receive a property tax bill from the City. The amount of the annual assessment for years 2 through 15 would be subject to annual adjustment by an amount not to exceed 5%. The amount of your assessment could also be reduced in a subsequent fiscal year if the amount collected during the prior fiscal year exceeded the costs incurred of providing authorized services in the district. In such a case, your assessment for the subsequent year would be reduced by the share of the excess funds collected that is allocable to your property.

The maximum amount chargeable to the entire assessment district would be a maximum of \$ 3,240,387.14 in the first year. The maximum amount assessed to the entire assessment district over the life of the district (assuming an annual CPI adjustment of 5% in years 2 through 15) would be a maximum of \$6,415,744.89. The maximum amount assessed to the entire assessment district for each of the fifteen fiscal years is set forth in the following table.

TOTAL MAXIMUM AMOUNT OF ASSESSMENTS ON ALL PARCELS INCLUDED IN THE PROPOSED DISTRICT FOR EACH FISCAL YEAR, ASSUMING AN ANNUAL INCREASE OF 5% IN YEARS 2 THROUGH 15 ONLY.



YEAR	FISCAL YEAR	MAXIMUM ANNUAL
		ASSESSMENT
1	FY 2019-2020	\$3,240,387.14
2	FY 2020-2021	\$3,402,406.50
3	FY 2021-2022	\$3,572,526.82
4	FY 2022-2023	\$3,751,153.16
5	FY 2023-2024	\$3,938,710.82
6	FY 2024-2025	\$4,135,646.36
7	FY 2025-2026	\$4,342,428.68
8	FY 2026-2027	\$4,559,550.11
9 .	FY 2027-2028	\$4,787,527.62
10	FY 2028-2029	\$5,026,904.00
11	FY 2029-2030	\$5,278,249.20
12	FY 2030 - 2031	\$5,542,161.66
. 13	FY 2031 - 2032	\$5,819,269.74
14	FY 2032-2033	\$6,110,233.23
. 15	FY 2033 - 2034	\$6,415,744.89

• The first year annual assessment rate for each parcel is calculated at:

Step 1) Calculate Lot Factor

Parcel Lot Square Footage (SF) / District Average Lot SF (4,620 sf) = Parcel Lot Factor

Step 2) Calculate Building Factor

Parcel Building SF / District Average Building SF (19,280 sf) = Parcel Building Factor

Step 3) Calculate Footage Factor

Parcel's Linear Frontage in Feet / District's Average Linear Frontage in Feet (66 feet) = Parcel's Frontage Factor

Step 4) Determine Land Use Benefit Points



Land Use Type	Aesthetic	Safety	Promotional	Livability	Total Land
,	<u>Benefit</u>	Benefit	Benefit	<u>Benefit</u>	Use
	<u>Points</u>	<u>Points</u>	<u>Points</u>	<u>Points</u>	<u>Benefit</u>
					Points
Commercial,	1.00	1.00	1.00	0.00	3.00
Office,		,			•
Cultural					
Residential	1.00	1.00	0.00	1.00	3.00
Educational,					
Philanthropic,	1.00	1.00	0.00	0.00	2.00
Religious,	1.00	1.00	0.00	0.00	2.00
Charitable					

Step 5) Determine Zone Factor

Service/Activity	Zone 1 Factor	Zone 2 Factor
Cleaning and Maintenance	2.00	6.81
Safety and Activation	2.00	6.30
Marketing and	1.00	1.47
Communications		
Administration	2.00	2.00
Factor Totals	7.00	16.59
Zone Factor	1.00	2.37

- Step 6) Add Lot Factor + Building Factor + Footage Factor
- Step 7) Multiply result of Step 6 by Land Use Benefit Points
- Step 8) Multiply result of Step 7 by Zone Factor to determine Special Benefit Points
- Step 9) Multiply Parcel Special Benefit Points by \$335.28 to determine assessment

In accordance with Section 67.7-1 of the San Francisco Administrative Code, persons who are unable to attend the hearing on this matter may submit written comments to the City prior to the time the hearing begins. These comments will be made a part of the official public record in this matter, and shall be brought to the attention of the Board of Supervisors. Written comments should be addressed to Angela Calvillo, Clerk of the Board, San Francisco Board of Supervisors, Room 244, City Hall, 1 Dr. Carlton B. Goodlett Place, San Francisco, California, 94102.

ASSESSMENT BALLOT PROCEDURES

Enclosed with this notice, you will find an assessment ballot. Please follow the directions on the assessment ballot to express your view on the proposed assessment. The following is a summary of the procedures governing the return and tabulation of ballots. More detailed information



concerning the ballot procedures is set forth in the enclosed "Procedures for the Completion, Return and Tabulation of Ballots," which is also available on the City's website at www.sfelections.org.

- 1. You may mail or deliver your ballot to the Director of Elections at the Post Office Box location shown on the ballot, or submit the ballot in person at the Department of Elections, located at City Hall Room 48.
- 2. Ballots may be sent or delivered to the Director of Elections at any time, but MUST be received by the Director of Elections not later than the conclusion of the public input portion of the public hearing on July 16, 2019 in the Board's Legislative Chambers, Second Floor, City Hall, 1 Dr. Carlton B. Goodlett Place, San Francisco, California, 94102, scheduled to commence at 3 p.m. or as soon thereafter as the matter may be heard. Depending on the nature and extent of public testimony, the public input portion of the hearing may not be concluded on that date, but may instead be continued to a later date. At any time prior to the conclusion of the public input portion of the hearing, you may withdraw your ballot and submit a new or changed ballot in place of the ballot previously submitted. If the public input portion of the hearing is continued to a later date, the deadline for submission of ballots will likewise be extended until the close of public input on that date.
- 3. The Director of Elections will pick up mailed ballots at 12 o'clock noon from the designated Department of Elections Post Office box on the date scheduled for the public hearing. To ensure that mailed ballots are received by the Director of Elections prior to the conclusion of the public input portion of the hearing, mailed ballots must be received by the Director of Elections by 12 o'clock noon on July 16, 2019. Mailed ballots received after 12 o'clock noon on the date scheduled for the public hearing will only be counted if the public input portion of the hearing is continued to a later date and the ballots are received by the Director of Elections prior to the conclusion of the public input portion of the hearing.
- 4. Only ballots with original signatures not photocopies of signatures will be accepted.
- 5. The Director of Elections will not accept or tabulate a ballot:
 - which is a photocopy without an original signature;
 - which is unsigned;
 - which lacks an identifiable "yes" or "no" vote; or
 - which appears to have been tampered with based upon its appearance or method of delivery.
- 6. The assessment ballot shall be treated as a disclosable public record during and after the tabulation of the assessment ballots.



- 7. At the conclusion of the public input portion of the public hearing, the Director of Elections will tabulate the ballots, including those received during the public input portion of the public hearing. If the number of ballots received at the hearing is such that it is not feasible to accurately tabulate the ballots that day, the Board of Supervisors may continue the meeting to a later date for the purpose of obtaining the final tabulation.
- 8. The Board of Supervisors will not impose the assessment if there is a majority protest. A majority protest exists if, upon the conclusion of the hearing, ballots submitted in opposition to the assessment exceed the ballots submitted in favor of the assessment. Ballots shall be weighted according to the proposed financial obligation of the affected property.

Should you have any questions, please call or write to: Mr. Cuong Quach, Department of Elections, Room 48, City Hall, 1 Dr. Carlton B. Goodlett Place, San Francisco, California, 94102. Telephone: (415) 554-4342.



City and County of San Francisco: Office of Mayor London N. Breed Economic and Workforce Development: Joaquín Torres, Director

MEMO

TO: Angela Calvillo, Clerk of the Board

FROM: Chris Corgas, Senior Program Manager

DATE: April 30, 2019

RE: Civic Center Community Benefit District – Proposed Renewal and Expansion

Enclosed please find the petitions representing 38.07% weighted support for the renewal and expansion of the Civic Center Community Benefit District (Civic Center CBD). The petitions enclosed are consistent with the requirements of the City.





MEMORANDUM

Date:

4.26.19

To:

City of San Francisco

From:

Aaron Aulenta, Urban Place Consulting Group

Regarding: Civic Center Community Benefit District Renewal

This memo is to serve as the findings from the review of petitions attributable to the proposed renewal of the Civic Center Community Benefit District ("District"). The District includes 773 parcels for a total assessment of \$3,240,387.11. Urban Place Consulting Group has reviewed 113 parcel petitions related to the proposed renewal of the District in the amount of \$1,564,593.65 representing 48.28% of the District assessment were executed in favor of the proposed renewal of the District.

Description	Number of Parcels	Assessment Amount	% of Total Assessment
Petitions in favor of District Formation	113	\$1,564,593.65	48.28%
Petitions opposed to District Formation	27	\$61,478.98	1.90%
Total Executed Petitions	140	\$1,626,072.63	50.18%

- 1. We are the owner(s) of property, or are authorized to represent the owner(s), within the proposed special assessment district to be named the "Civic Center Community Benefit District" (hereafter "Civic Center CBD" or "District"), the boundaries of which are shown on the attached map and in the Management Plan for the Civic Center CBD* (hereafter "Plan").
- 2. We are or represent the persons and/or entities that would be obligated to pay the special assessments for the services, improvements and activities as described in the Plan. If the proposed District is established by the Board of Supervisors following the ballot election and public hearing, assessments would be collected for the first 15 years (July 1, 2019 June 30, 2034). Expenditure of those collected assessments for up to 6 months after the end of the assessment collection period (December 31, 2034), at which point the District would terminate if not renewed.
- 3. We petition the Board of Supervisors to initiate special assessment district proceedings in accordance with applicable state and local laws (California Streets and Highways Code Sections 36600 et sq. "Property and Business Improvement District Law of 1994" as augmented by the City and County of San Francisco Business and Tax Regulation Code Article 15 "Business Improvement District Procedure Code").
- 4. We understand that upon receipt of this petition signed by property owners (or authorized representative of property owners) who will pay more than thirty percent (30%) of the proposed assessments, the Board of Supervisors may initiate proceedings to renew and expand the District. These proceedings will include balloting of property owners under which majority of weighted property owners who return a ballot may authorize the Board of Supervisors to renew and expand the District. This petition does not represent a final decision.

Legal Owner: CITY PROPERTY APN Parcel Address (if known) Parcel Assessment Parcel % 1122 MARKET ST \$5,683.21 0351 - 039 0.18% 0351 -041 1122 V \$1,397.71 0.04% 1130 MARKET ST \$20,881.98 0.64% 0351 -046 \$11,111.15 0351 -049 0.34% 0787 -001 1 DR CARLTON B GOODLETT PL \$262,269.21 8.09% 0811 -016 155 GROVE ST \$5,211.21 0.16% 0811 -019 240 VAN NESS AVE \$6,590.18 0.20% 0811 -021 165 GROVE ST \$4,660.38 0.14% 0812 -001 \$146,892.12 4.53% Totals: \$464,697.15 14.34% Yes, I petition the Board of Supervisors to initiate special assessment proceedings. No, I do not petition the Board of Supervisors to initiate special assessment proceedings. Signature of Owner or Authorized Representative

PLEASE RETURN BY APRIL 12, 2019 TO:

Print Name of Owner or Authorized Representative

Representative Contact Phone or Email

Civic Center Community Benefit District 901 Market Street, Suite 490 San Francisco, CA 94103

Email: info@sfciviccenter.org

- 1. We are the owner(s) of property, or are authorized to represent the owner(s), within the proposed special assessment district to be named the "Civic Center Community Benefit District" (hereafter "Civic Center CBD" or "District"), the boundaries of which are shown on the attached map and in the Management Plan for the Civic Center CBD* (hereafter "Plan").
- 2. We are or represent the persons and/or entities that would be obligated to pay the special assessments for the services, improvements and activities as described in the Plan. If the proposed District is established by the Board of Supervisors following the ballot election and public hearing, assessments would be collected for the first 15 years (July 1, 2019 June 30, 2034). Expenditure of those collected assessments for up to 6 months after the end of the assessment collection period (December 31, 2034), at which point the District would terminate if not renewed.
- 3. We petition the Board of Supervisors to initiate special assessment district proceedings in accordance with applicable state and local laws (California Streets and Highways Code Sections 36600 et sq. "Property and Business Improvement District Law of 1994" as augmented by the City and County of San Francisco Business and Tax Regulation Code Article 15 "Business Improvement District Procedure Code").
- 4. We understand that upon receipt of this petition signed by property owners (or authorized representative of property owners) who will pay more than thirty percent (30%) of the proposed assessments, the Board of Supervisors may initiate proceedings to renew and expand the District. These proceedings will include balloting of property owners under which majority of weighted property owners who return a ballot may authorize the Board of Supervisors to renew and expand the District. This petition does not represent a final decision.

APN	Parcel Address (if known)	Parcel Assessment	Parcel %	
3506 -001	1 S VAN NESS AVE	\$59,727.06	1.84%	: .
	•	·		
		Totals: \$59,727.06	1.84%	
Yes, I pet	ition the Board of Supervisors to initiate spe	cial assessment proceedings.		
No, I do	not petition the Board of Supervisors to initia	te special assessment proceedings.		
Two	In Sued	4)26/19	· .	
Signature of Own	er or Authorized Representative	Date /	٠	
1				
Lond	on Breed			
Print Name of Ow	ner or Authorized Representative	Representative Contact Phone or Fma	1	

PLEASE RETURN BY APRIL 12, 2019 TO:

Civic Center Community Benefit District 901 Market Street, Suite 490 San Francisco, CA 94103 Email: info@sfciviccenter.org

The full Civic Center CBD Management Plan and Engineer's Report can be found at http://www.sfciviccenter.org. For more information regarding formation of the Civic Center CBD, or if you believe any of the information stated in this petition is incorrect, please contact the Civic Center CBD at info@sfciviccenter.org.

CIVIC CERTER COMMITTEE DERELTE DISTRICT

- 1. We are the owner(s) of property, or are authorized to represent the owner(s), within the proposed special assessment district to be named the "Civic Center Community Benefit District" (hereafter "Civic Center CBD" or "District"), the boundaries of which are shown on the attached map and in the Management Plan for the Civic Center CBD* (hereafter "Plan").
- 2. We are or represent the persons and/or entities that would be obligated to pay the special assessments for the services, improvements and activities as described in the Plan. If the proposed District is established by the Board of Supervisors following the ballot election and public hearing, assessments would be collected for the first 15 years (July 1, 2019 June 30, 2034). Expenditure of those collected assessments for up to 6 months after the end of the assessment collection period (December 31, 2034), at which point the District would terminate if not renewed.
- 3. We petition the Board of Supervisors to initiate special assessment district proceedings in accordance with applicable state and local laws (California Streets and Highways Code Sections 36600 et sq. "Property and Business Improvement District Law of 1994" as augmented by the City and County of San Francisco Business and Tax Regulation Code Article 15 "Business Improvement District Procedure Code").
- 4. We understand that upon receipt of this petition signed by property owners (or authorized representative of property owners) who will pay more than thirty percent (30%) of the proposed assessments, the Board of Supervisors may initiate proceedings to renew and expand the District. These proceedings will include balloting of property owners under which majority of weighted property owners who return a ballot may authorize the Board of Supervisors to renew and expand the District. This petition does not represent a final decision.

APN	Parcel Address (if known)	Parcel Assessment	Parcel %
0788 -001		\$250,191.02	7.72%
		ŧ	
		Totals: \$250,191.02	7.72%
Nos Inci	tition the Board of Supervisors to initiate spe	cial assessment proceedings	
Yes, I per	tition the Board of Supervisors to initiate spe	ciai assessment proceedings.	
No Ido	not petition the Board of Supervisors to initia	ate special assessment proceedings	
L. Mo, ruo	not pendon the board of Supervisors to find	are special assessment proceedings.	
Las	la Breed	4/26/19	
Signature of Own	ner or Authorized Representative	Date	
	· ·		
Londo	on Breed		

PLEASE RETURN BY APRIL 12, 2019 TO:

Civic Center Community Benefit District 901 Market Street, Suite 490 San Francisco, CA 94103 Email: info@sfciviccenter.org

The full Civic Center CBD Management Plan and Engineer's Report can be found at http://www.sfciviccenter.org. For more information regarding formation of the Civic Center CBD, or if you believe any of the information stated in this petition is incorrect, please contact the Civic Center CBD at info@sfciviccenter.org.

- 1. We are the owner(s) of property, or are authorized to represent the owner(s), within the proposed special assessment district to be named the "Civic Center Community Benefit District" (hereafter "Civic Center CBD" or "District"), the boundaries of which are shown on the attached map and in the Management Plan for the Civic Center CBD* (hereafter "Plan").
- 2. We are or represent the persons and/or entities that would be obligated to pay the special assessments for the services, improvements and activities as described in the Plan. If the proposed District is established by the Board of Supervisors following the ballot election and public hearing, assessments would be collected for the first 15 years (July 1, 2019 June 30, 2034). Expenditure of those collected assessments for up to 6 months after the end of the assessment collection period (December 31, 2034), at which point the District would terminate if not renewed.
- 3. We petition the Board of Supervisors to initiate special assessment district proceedings in accordance with applicable state and local laws (California Streets and Highways Code Sections 36600 et sq. "Property and Business Improvement District Law of 1994" as augmented by the City and County of San Francisco Business and Tax Regulation Code Article 15 "Business Improvement District Procedure Code").
- 4. We understand that upon receipt of this petition signed by property owners (or authorized representative of property owners) who will pay more than thirty percent (30%) of the proposed assessments, the Board of Supervisors may initiate proceedings to renew and expand the District. These proceedings will include balloting of property owners under which majority of weighted property owners who return a ballot may authorize the Board of Supervisors to renew and expand the District. This petition does not represent a final decision.

Legal Owner: SFC	CC-CITY PROPERTY			
APN	Parcel Address (if known)		Parcel Assessment	Parcel %
0354 -001	100 LARKIN ST		\$138,067.81	4.26%
		Totals:	\$138,067.81	4.26%
	ition the Board of Supervisors to initia not petition the Board of Supervisors			
				•
Ind	nbreed	(1/26/19	
Signature of Own	er or Authorized Representative		Date	
Lone	lon Breed			

PLEASE RETURN BY APRIL 12, 2019 TO:

Representative Contact Phone or Email

Print Name of Owner or Authorized Representative

Civic Center Community Benefit District 901 Market Street, Suite 490 San Francisco, CA 94103 Email: info@sfciviccenter.org

The full Civic Center CBD Management Plan and Engineer's Report can be found at http://www.sfciviccenter.org. For more information regarding formation of the Civic Center CBD, or if you believe any of the information stated in this petition is incorrect, please contact the Civic Center CBD at info@sfciviccenter.org.

- 1. We are the owner(s) of property, or are authorized to represent the owner(s), within the proposed special assessment district to be named the "Civic Center Community Benefit District" (hereafter "Civic Center CBD" or "District"), the boundaries of which are shown on the attached map and in the Management Plan for the Civic Center CBD* (hereafter "Plan").
- 2. We are or represent the persons and/or entities that would be obligated to pay the special assessments for the services, improvements and activities as described in the Plan. If the proposed District is established by the Board of Supervisors following the ballot election and public hearing, assessments would be collected for the first 15 years (July 1, 2019 June 30, 2034). Expenditure of those collected assessments for up to 6 months after the end of the assessment collection period (December 31, 2034), at which point the District would terminate if not renewed.
- 3. We petition the Board of Supervisors to initiate special assessment district proceedings in accordance with applicable state and local laws (California Streets and Highways Code Sections 36600 et sq. "Property and Business Improvement District Law of 1994" as augmented by the City and County of San Francisco Business and Tax Regulation Code Article 15 "Business Improvement District Procedure Code").
- 4. We understand that upon receipt of this petition signed by property owners (or authorized representative of property owners) who will pay more than thirty percent (30%) of the proposed assessments, the Board of Supervisors may initiate proceedings to renew and expand the District. These proceedings will include balloting of property owners under which majority of weighted property owners who return a ballot may authorize the Board of Supervisors to renew and expand the District. This petition does not represent a final decision.

Legal Owner: CCS	F - REAL ESTATE DIVISION	·		
APN	Parcel Address (if known)		Parcel Assessment	Parcel %
0834 -004	11-35 VAN NESS AVE		\$18,031.02	0.56%
		•		•
•		Totals:	\$18,031.02	0.56%
No, I do I	not petition the Board of Supervisors to ini	tiate special asses	sment proceedings.	
fud	nbred		4/26/19	
Signature of Own	er or Authorized Representative	•	Date	•
London	Breed	· <u>·</u> ·		
Print Name of Ow	vner or Authorized Representative	Repres	entative Contact Phone or E	mail

PLEASE RETURN BY APRIL 12, 2019 TO:

Civic Center Community Benefit District 901 Market Street, Suite 490 San Francisco, CA 94103 Email: info@sfciviccenter.org

- 1. We are the owner(s) of property, or are authorized to represent the owner(s), within the proposed special assessment district to be named the "Civic Center Community Benefit District" (hereafter "Civic Center CBD" or "District"), the boundaries of which are shown on the attached map and in the Management Plan for the Civic Center CBD* (hereafter "Plan").
- 2. We are or represent the persons and/or entities that would be obligated to pay the special assessments for the services, improvements and activities as described in the Plan. If the proposed District is established by the Board of Supervisors following the ballot election and public hearing, assessments would be collected for the first 15 years (July 1, 2019 June 30, 2034). Expenditure of those collected assessments for up to 6 months after the end of the assessment collection period (December 31, 2034), at which point the District would terminate if not renewed.
- 3. We petition the Board of Supervisors to initiate special assessment district proceedings in accordance with applicable state and local laws (California Streets and Highways Code Sections 36600 et sq. "Property and Business Improvement District Law of 1994" as augmented by the City and County of San Francisco Business and Tax Regulation Code Article 15 "Business Improvement District Procedure Code").
- 4. We understand that upon receipt of this petition signed by property owners (or authorized representative of property owners) who will pay more than thirty percent (30%) of the proposed assessments, the Board of Supervisors may initiate proceedings to renew and expand the District. These proceedings will include balloting of property owners under which majority of weighted property owners who return a ballot may authorize the Board of Supervisors to renew and expand the District. This petition does not represent a final decision.

APN	Parcel Address (if known)		Parcel Assessment	Parcel %
0811 -001				\$44,938.58	1.39%
			Totals:	\$44,938.58	1.39%
	on the Board of Supervisors to i			•	•
Tes, i petiti	of the board of supervisors to	midic special	dosessinein	or occambs.	
No, I do no	t petition the Board of Superviso	ors to initiate s	special assess	sment proceedings.	•
	/				
forder	- Breed			4/26/19	,
Signature of Owner	or Authorized Representative			Date	
					*
Lond	on Breed				
Print Name of Owne	er or Authorized Representative	-	Repres	entative Contact Phone o	or Email

PLEASE RETURN BY APRIL 12, 2019 TO:

Civic Center Community Benefit District 901 Market Street, Suite 490 San Francisco, CA 94103 Email: info@sfciviccenter.org

- 1. We are the owner(s) of property, or are authorized to represent the owner(s), within the proposed special assessment district to be named the "Civic Center Community Benefit District" (hereafter "Civic Center CBD" or "District"), the boundaries of which are shown on the attached map and in the Management Plan for the Civic Center CBD* (hereafter "Plan").
- 2. We are or represent the persons and/or entities that would be obligated to pay the special assessments for the services, improvements and activities as described in the Plan. If the proposed District is established by the Board of Supervisors following the ballot election and public hearing, assessments would be collected for the first 15 years (July 1, 2019 June 30, 2034). Expenditure of those collected assessments for up to 6 months after the end of the assessment collection period (December 31, 2034), at which point the District would terminate if not renewed.
- 3. We petition the Board of Supervisors to initiate special assessment district proceedings in accordance with applicable state and local laws (California Streets and Highways Code Sections 36600 et sq. "Property and Business Improvement District Law of 1994" as augmented by the City and County of San Francisco Business and Tax Regulation Code Article 15 "Business Improvement District Procedure Code").
- 4. We understand that upon receipt of this petition signed by property owners (or authorized representative of property owners) who will pay more than thirty percent (30%) of the proposed assessments, the Board of Supervisors may initiate proceedings to renew and expand the District. These proceedings will include balloting of property owners under which majority of weighted property owners who return a ballot may authorize the Board of Supervisors to renew and expand the District. This petition does not represent a final decision.

Legal Owner: CITY P	ROPERTY (WM)			-
APN	Parcel Address (if known)		Parcel Assessment	Parcel %
0786A -001	301 VAN NESS AVE		\$110,377.87	3.41%
0810 -001	270-290 HAYES ST		\$55,122.81	1.70%
•		Totals:	\$165,500.68	5.11%
<u></u>	on the Board of Supervisors to initiate spe petition the Board of Supervisors to initi			
Nani	HBorhtle		(unil 11,	2019
-	of Authorized Representative		Date .	
War-Hemor	ecritle, President in Board of Trustees	nav	ncyhb@pacbell.	net.
•	r or Authorized Representative		entative Contact Phone or	

PLEASE RETURN BY APRIL 12, 2019 TO:

Civic Center Community Benefit District 901 Market Street, Suite 490 San Francisco, CA 94103 Email: info@sfciviccenter.org

- 1. We are the owner(s) of property, or are authorized to represent the owner(s), within the proposed special assessment district to be named the "Civic Center Community Benefit District" (hereafter "Civic Center CBD" or "District"), the boundaries of which are shown on the attached map and in the Management Plan for the Civic Center CBD* (hereafter "Plan")..
- 2. We are or represent the persons and/or entities that would be obligated to pay the special assessments for the services, improvements and activities as described in the Plan. If the proposed District is established by the Board of Supervisors following the ballot election and public hearing, assessments would be collected for the first 15 years (July 1, 2019 – June 30, 2034). Expenditure of those collected assessments for up to 6 months after the end of the assessment collection period (December 31, 2034), at which point the District would terminate if not renewed.
- 3. We petition the Board of Supervisors to initiate special assessment district proceedings in accordance with applicable state and local laws (California Streets and Highways Code Sections 36600 et sq. "Property and Business Improvement District Law of 1994" as augmented by the City and County of San Francisco Business and Tax Regulation Code Article 15 "Business Improvement District Procedure Code").
- 4. We understand that upon receipt of this petition signed by property owners (or authorized representative of property owners) who will pay more than thirty percent (30%) of the proposed assessments, the Board of Supervisors may initiate proceedings to renew and expand the District. These proceedings will include balloting of property owners under which majority of weighted property owners who return a ballot may authorize the Board of Supervisors to renew and expand the District. This petition does not represent a final decision.

Legal Owner: CA	LDVÝELL-BLANEY FIVILY IK			•	
APN	Parcel Address (if known)		Parcel Assessment	Parcel %	
0816 -021	261-267 LINDEN ST		\$890.14	0.03%	
		Totals:	\$890.14	0.03%	
Yes, I pe	tition the Board of Supervisors to initiate spe	cial assessment p	roceedings.		
No, I do	not petition the Board of Supervisors to initia	nte special assessr	ment proceedings.		
				,	
Signature/of Own	Market or Authorized Representative		4/4/2019 Date		
	hn Caldwell	415-	203-6245 101	nicalduellsf @	
Print Name of Ov	vner or Authorized Representative	Represe	ntative Contact Phone or Er	nail AMAIL EV	

PLEASE RETURN BY APRIL 12, 2019 TO:

Civic Center Community Benefit District 901 Market Street, Suite 490 San Francisco, CA 94103

Email: info@sfciviccenter.org

- 1. We are the owner(s) of property, or are authorized to represent the owner(s), within the proposed special assessment district to be named the "Civic Center Community Benefit District" (hereafter "Civic Center CBD" or "District"), the boundaries of which are shown on the attached map and in the Management Plan for the Civic Center CBD* (hereafter "Plan").
- 2. We are or represent the persons and/or entities that would be obligated to pay the special assessments for the services, improvements and activities as described in the Plan. If the proposed District is established by the Board of Supervisors following the ballot election and public hearing, assessments would be collected for the first 15 years (July 1, 2019 June 30, 2034). Expenditure of those collected assessments for up to 6 months after the end of the assessment collection period (December 31, 2034), at which point the District would terminate if not renewed.
- 3. We petition the Board of Supervisors to initiate special assessment district proceedings in accordance with applicable state and local laws (California Streets and Highways Code Sections 36600 et sq. "Property and Business Improvement District Law of 1994" as augmented by the City and County of San Francisco Business and Tax Regulation Code Article 15 "Business Improvement District Procedure Code").
- 4. We understand that upon receipt of this petition signed by property owners (or authorized representative of property owners) who will pay more than thirty percent (30%) of the proposed assessments, the Board of Supervisors may initiate proceedings to renew and expand the District. These proceedings will include balloting of property owners under which majority of weighted property owners who return a ballot may authorize the Board of Supervisors to renew and expand the District. This petition does not represent a final decision.

Legal Owner: PEL	KA JOHN G			
APN	Parcel Address (if known)		Parcel Assessment	Parcel %
0816 -025	282 LINDEN ST	,	\$873.61	0.03%
		Totals:	\$873.61	0.03%
	tition the Board of Supervisors to initiate spen not petition the Board of Supervisors to initi		•	
Signature of Own	er or Authorized Representative		3/27/19 Date	
Signature of Own	D 11		. I	
Print Name of Ou	Tellca	Renred	pelka (a) a m.	

PLEASE RETURN BY APRIL 12, 2019 TO:

Civic Center Community Benefit District 901 Market Street, Suite 490 San Francisco, CA 94103 Email: info@sfciviccenter.org

- 1. We are the owner(s) of property, or are authorized to represent the owner(s), within the proposed special assessment district to be named the "Civic Center Community Benefit District" (hereafter "Civic Center CBD" or "District"), the boundaries of which are shown on the attached map and in the Management Plan for the Civic Center CBD* (hereafter "Plan").
- 2. We are or represent the persons and/or entities that would be obligated to pay the special assessments for the services, improvements and activities as described in the Plan. If the proposed District is established by the Board of Supervisors following the ballot election and public hearing, assessments would be collected for the first 15 years (July 1, 2019 June 30, 2034). Expenditure of those collected assessments for up to 6 months after the end of the assessment collection period (December 31, 2034), at which point the District would terminate if not renewed.
- 3. We petition the Board of Supervisors to initiate special assessment district proceedings in accordance with applicable state and local laws (California Streets and Highways Code Sections 36600 et sq. "Property and Business Improvement District Law of 1994" as augmented by the City and County of San Francisco Business and Tax Regulation Code Article 15 "Business Improvement District Procedure Code").
- 4. We understand that upon receipt of this petition signed by property owners (or authorized representative of property owners) who will pay more than thirty percent (30%) of the proposed assessments, the Board of Supervisors may initiate proceedings to renew and expand the District. These proceedings will include balloting of property owners under which majority of weighted property owners who return a ballot may authorize the Board of Supervisors to renew and expand the District. This petition does not represent a final decision.

Legal Owner: CALDWELL-BLANEY FMLY REVOCTR

APN	Parcel Address (if known)	Parcel Assessment	Parcel %
0816 -020		\$795.66	0.02%
		Totals: \$795.66	0.02%
•		10tais. 9755.00	0.02/8
Yes, I p	etition the Board of Supervisors to initiate spe	cial assessment proceedings.	
No, I do	o not petition the Board of Supervisors to initi	ate special assessment proceedings.	•
No, I do	o not petition the Board of Supervisors to initi	ate special assessment proceedings.	
No, I do	o not petition the Board of Supervisors to initi	ate special assessment proceedings.	
No, I do	o not petition the Board of Supervisors to initi	ate special assessment proceedings.	
No, I do	o not petition the Board of Supervisors to inition	ete special assessment proceedings. $4/(1/2.014)$	
, /dn	(aldwell	4/4/2019	
, /dn	o not petition the Board of Supervisors to inition the Board of Supervisors	ate special assessment proceedings. $\frac{4/4/2.019}{Date}$	
, /dn	(aldwell	4/4/2019 Date	
, /dn	(aldwell	4/4/2019	265/johncaldwr
Signature of Ow	(aldwell	4/4/2019 Date	

PLEASE RETURN BY APRIL 12, 2019 TO:

Civic Center Community Benefit District 901 Market Street, Suite 490 San Francisco, CA 94103 Email: info@sfciviccenter.org

- 1. We are the owner(s) of property, or are authorized to represent the owner(s), within the proposed special assessment district to be named the "Civic Center Community Benefit District" (hereafter "Civic Center CBD" or "District"), the boundaries of which are shown on the attached map and in the Management Plan for the Civic Center CBD* (hereafter "Plan").
- 2. We are or represent the persons and/or entities that would be obligated to pay the special assessments for the services, improvements and activities as described in the Plan. If the proposed District is established by the Board of Supervisors following the ballot election and public hearing, assessments would be collected for the first 15 years (July 1, 2019 June 30, 2034). Expenditure of those collected assessments for up to 6 months after the end of the assessment collection period (December 31, 2034), at which point the District would terminate if not renewed.
- 3. We petition the Board of Supervisors to initiate special assessment district proceedings in accordance with applicable state and local laws (California Streets and Highways Code Sections 36600 et sq. "Property and Business Improvement District Law of 1994" as augmented by the City and County of San Francisco Business and Tax Regulation Code Article 15 "Business Improvement District Procedure Code").
- 4. We understand that upon receipt of this petition signed by property owners (or authorized representative of property owners) who will pay more than thirty percent (30%) of the proposed assessments, the Board of Supervisors may initiate proceedings to renew and expand the District. These proceedings will include balloting of property owners under which majority of weighted property owners who return a ballot may authorize the Board of Supervisors to renew and expand the District. This petition does not represent a final decision.

Legal Owner: FOG	CITY PROPERTY LLC			
APN	Parcel Address (if known)		Parcel Assessment	Parcel %
0834 -149	77 VAN NESS AVE #203		\$308.46	0.01%
			•	
		Totals	s: \$308.46	0.01%
<u> </u>				
Yes, I peti	tion the Board of Supervisors to initiate s	special assessment	t proceedings.	
An	1) 82		4-3-19	
Signature of Owne	er or Authorized Representative		Date	
(Jam	ies Stearns	4	15-359-50	64
Print Name of Ow	ner or Authorized Representative	Repre	esentative Contact Phone of	or Email

PLEASE RETURN BY APRIL 12, 2019 TO:

Civic Center Community Benefit District 901 Market Street, Suite 490 San Francisco, CA 94103 Email: info@sfciviccenter.org

- 1. We are the owner(s) of property, or are authorized to represent the owner(s), within the proposed special assessment district to be named the "Civic Center Community Benefit District" (hereafter "Civic Center CBD" or "District"), the boundaries of which are shown on the attached map and in the Management Plan for the Civic Center CBD* (hereafter "Plan").
- 2. We are or represent the persons and/or entities that would be obligated to pay the special assessments for the services, improvements and activities as described in the Plan. If the proposed District is established by the Board of Supervisors following the ballot election and public hearing, assessments would be collected for the first 15 years (July 1, 2019 June 30, 2034). Expenditure of those collected assessments for up to 6 months after the end of the assessment collection period (December 31, 2034), at which point the District would terminate if not renewed.
- 3. We petition the Board of Supervisors to initiate special assessment district proceedings in accordance with applicable state and local laws (California Streets and Highways Code Sections 36600 et sq. "Property and Business Improvement District Law of 1994" as augmented by the City and County of San Francisco Business and Tax Regulation Code Article 15 "Business Improvement District Procedure Code").
- 4. We understand that upon receipt of this petition signed by property owners (or authorized representative of property owners) who will pay more than thirty percent (30%) of the proposed assessments, the Board of Supervisors may initiate proceedings to renew and expand the District. These proceedings will include balloting of property owners under which majority of weighted property owners who return a ballot may authorize the Board of Supervisors to renew and expand the District. This petition does not represent a final decision.

Legal Owner: RA	JENDRAM NICHOLAS		
APN	Parcel Address (if known)	Parcel Assessment	Parcel %
0834 -078	77 VAN NESS AVE #807	\$168.81	0.01%
		Totals: \$168.81	0.01%
`	tition the Board of Supervisors to initiate sp not petition the Board of Supervisors to init		
-M. Ran		April 11 7/119	
	er or Authorized Representative	Date	
NICHOLA	s KAJ	NICHOLAS. PAJENDIA	
Print Name of Ow	ner or Authorized Representative	Representative Contact Phone or	· Email

PLEASE RETURN BY APRIL 12, 2019 TO:

Civic Center Community Benefit District 901 Market Street, Suite 490 San Francisco, CA 94103 Email: info@sfciviccenter.org

- 1. We are the owner(s) of property, or are authorized to represent the owner(s), within the proposed special assessment district to be named the "Civic Center Community Benefit District" (hereafter "Civic Center CBD" or "District"), the boundaries of which are shown on the attached map and in the Management Plan for the Civic Center CBD* (hereafter "Plan").
- 2. We are or represent the persons and/or entities that would be obligated to pay the special assessments for the services, improvements and activities as described in the Plan. If the proposed District is established by the Board of Supervisors following the ballot election and public hearing, assessments would be collected for the first 15 years (July 1, 2019 June 30, 2034). Expenditure of those collected assessments for up to 6 months after the end of the assessment collection period (December 31, 2034), at which point the District would terminate if not renewed.
- 3. We petition the Board of Supervisors to initiate special assessment district proceedings in accordance with applicable state and local laws (California Streets and Highways Code Sections 36600 et sq. "Property and Business Improvement District Law of 1994" as augmented by the City and County of San Francisco Business and Tax Regulation Code Article 15 "Business Improvement District Procedure Code").
- 4. We understand that upon receipt of this petition signed by property owners (or authorized representative of property owners) who will pay more than thirty percent (30%) of the proposed assessments, the Board of Supervisors may initiate proceedings to renew and expand the District. These proceedings will include balloting of property owners under which majority of weighted property owners who return a ballot may authorize the Board of Supervisors to renew and expand the District. This petition does not represent a final decision.

Legal Owner: TEC	HLER TRUST			
APN	Parcel Address (if known)		Parcel Assessment	Parcel %
0834 -059	77 VAN NESS AVE #608		\$199.01	0.01%
,		Totals:	\$199.01	0.01%
Yes, I pet	ition the Board of Supervisors to initiate spe	ecial assessment	proceedings.	
No, I do r	not petition the Board of Supervisors to initi	ate special assess	sment proceedings.	
		3		
My Sel	chla	•	4-10.14	
	er or Authorized Representative		Date	
Malind	a Reily Techler	Be	lindatechler	Q & mail. com
Print Name of Ow	ner or Authorized Representative	Repres	entative Contact Phone or Ē	mail 🏅

PLEASE RETURN BY APRIL 12, 2019 TO:

Civic Center Community Benefit District 901 Market Street, Suite 490 San Francisco, CA 94103 Email: info@sfciviccenter.org

- 1. We are the owner(s) of property, or are authorized to represent the owner(s), within the proposed special assessment district to be named the "Civic Center Community Benefit District" (hereafter "Civic Center CBD" or "District"), the boundaries of which are shown on the attached map and in the Management Plan for the Civic Center CBD* (hereafter "Plan").
- 2. We are or represent the persons and/or entities that would be obligated to pay the special assessments for the services, improvements and activities as described in the Plan. If the proposed District is established by the Board of Supervisors following the ballot election and public hearing, assessments would be collected for the first 15 years (July 1, 2019 June 30, 2034). Expenditure of those collected assessments for up to 6 months after the end of the assessment collection period (December 31, 2034), at which point the District would terminate if not renewed.
- **3.** We petition the Board of Supervisors to initiate special assessment district proceedings in accordance with applicable state and local laws (California Streets and Highways Code Sections 36600 et sq. "Property and Business Improvement District Law of 1994" as augmented by the City and County of San Francisco Business and Tax Regulation Code Article 15 "Business Improvement District Procedure Code").
- 4. We understand that upon receipt of this petition signed by property owners (or authorized representative of property owners) who will pay more than thirty percent (30%) of the proposed assessments, the Board of Supervisors may initiate proceedings to renew and expand the District. These proceedings will include balloting of property owners under which majority of weighted property owners who return a ballot may authorize the Board of Supervisors to renew and expand the District. This petition does not represent a final decision.

Legal Owner: REP	PIN NATALIE V			
APN	Parcel Address (if known)		Parcel Assessment	Parcel %
0351 -075	83 MCALLISTER ST 301		\$197.75	. 0.01%
		Totals:	\$197.75	0.01%
Yes, I pet	ition the Board of Supervisors to initiate spe	ecial assessment	proceedings.	
No, I do r	not petition the Board of Supervisors to initi	ate special assess	sment proceedings.	
	li V Repin		April 10, 2	2019
Signature of Owner	er or Authorized Representative		/ Date /	
NATAlie	V Repin	nat.	alierepinane	tscape.net
Print Name of Ow	ner or Authorized Representative	***************************************	entative Contact Phone of	or Email:

PLEASE RETURN BY APRIL 12, 2019 TO:

Civic Center Community Benefit District 901 Market Street, Suite 490 San Francisco, CA 94103 Email: info@sfciviccenter.org

- 1. We are the owner(s) of property, or are authorized to represent the owner(s), within the proposed special assessment district to be named the "Civic Center Community Benefit District" (hereafter "Civic Center CBD" or "District"), the boundaries of which are shown on the attached map and in the Management Plan for the Civic Center CBD* (hereafter "Plan").
- 2. We are or represent the persons and/or entities that would be obligated to pay the special assessments for the services, improvements and activities as described in the Plan. If the proposed District is established by the Board of Supervisors following the ballot election and public hearing, assessments would be collected for the first 15 years (July 1, 2019 June 30, 2034). Expenditure of those collected assessments for up to 6 months after the end of the assessment collection period (December 31, 2034), at which point the District would terminate if not renewed.
- 3. We petition the Board of Supervisors to initiate special assessment district proceedings in accordance with applicable state and local laws (California Streets and Highways Code Sections 36600 et sq. "Property and Business Improvement District Law of 1994" as augmented by the City and County of San Francisco Business and Tax Regulation Code Article 15 "Business Improvement District Procedure Code").
- 4. We understand that upon receipt of this petition signed by property owners (or authorized representative of property owners) who will pay more than thirty percent (30%) of the proposed assessments, the Board of Supervisors may initiate proceedings to renew and expand the District. These proceedings will include balloting of property owners under which majority of weighted property owners who return a ballot may authorize the Board of Supervisors to renew and expand the District. This petition does not represent a final decision.

Legal Owner: BA)	CTER JENNIFER			•
APN	Parcel Address (if known)	,	Parcel Assessment	Parcel %
0768 -041	720 GOUGH ST 41		\$336.73	0.01%
j		·		•
		Totals:	\$336.73	0.01%
140,700	not petition the Board of Supervisors to initi	acc special asses.		
Bosses A				
Jenn			4/8/19	
Signature of Own	er or Authorized Representative		Date	
JENNII	MER BAXTER	Jen	nifer Buxter	coslocg lobal. Net
Print Name of Ow	ner or Authorized Representative	Repres	entative Contact Phone or E	mail U

PLEASE RETURN BY APRIL 12, 2019 TO:

Civic Center Community Benefit District 901 Market Street, Suite 490 San Francisco, CA 94103 Email: info@sfciviccenter.org

- 1. We are the owner(s) of property, or are authorized to represent the owner(s), within the proposed special assessment district to be named the "Civic Center Community Benefit District" (hereafter "Civic Center CBD" or "District"), the boundaries of which are shown on the attached map and in the Management Plan for the Civic Center CBD* (hereafter "Plan").
- 2. We are or represent the persons and/or entities that would be obligated to pay the special assessments for the services, improvements and activities as described in the Plan. If the proposed District is established by the Board of Supervisors following the ballot election and public hearing, assessments would be collected for the first 15 years (July 1, 2019 June 30, 2034). Expenditure of those collected assessments for up to 6 months after the end of the assessment collection period (December 31, 2034), at which point the District would terminate if not renewed.
- 3. We petition the Board of Supervisors to initiate special assessment district proceedings in accordance with applicable state and local laws (California Streets and Highways Code Sections 36600 et sq. "Property and Business Improvement District Law of 1994" as augmented by the City and County of San Francisco Business and Tax Regulation Code Article 15 "Business Improvement District Procedure Code").
- 4. We understand that upon receipt of this petition signed by property owners (or authorized representative of property owners) who will pay more than thirty percent (30%) of the proposed assessments, the Board of Supervisors may initiate proceedings to renew and expand the District. These proceedings will include balloting of property owners under which majority of weighted property owners who return a ballot may authorize the Board of Supervisors to renew and expand the District. This petition does not represent a final decision.

APN	Parcel Address (if known)	-	Parcel Assessment	Parcel %
0816 -071	233 FRANKLIN ST #202	3	\$209.44	0.01%
-				
		Totals:	\$209.44	0.01%
- Van Van	iki a kha Danud af Camania an ka inikinta ana	-:-!		
res, i per	ition the Board of Supervisors to initiate spe	ciai assessment	proceedings.	
	· · · · · · · · · · · · · · · · · · ·			
No. I do r	not petition the Board of Supervisors to initia	ete special assess	sment proceedings.	
No, I do r	not petition the Board of Supervisors to initia	ate special assess	sment proceedings.	
No, I do r	not petition the Board of Supervisors to initi	ate special assess	sment proceedings.	
No, I do r	not petition the Board of Supervisors to initia	ate special asses:	sment proceedings.	
No, I do r	not petition the Board of Supervisors to initia	ate special assess		
	di	ate special asses:	sment proceedings. 3 - z 0 - 19 Date	
	not petition the Board of Supervisors to initial	ate special asses	3-20-19	
	di	ate special asses	3-20-19	

PLEASE RETURN BY APRIL 12, 2019 TO:

Civic Center Community Benefit District 901 Market Street, Suite 490 San Francisco, CA 94103 Email: info@sfciviccenter.org

- 1. We are the owner(s) of property, or are authorized to represent the owner(s), within the proposed special assessment district to be named the "Civic Center Community Benefit District" (hereafter "Civic Center CBD" or "District"), the boundaries of which are shown on the attached map and in the Management Plan for the Civic Center CBD* (hereafter "Plan").
- 2. We are or represent the persons and/or entities that would be obligated to pay the special assessments for the services, improvements and activities as described in the Plan. If the proposed District is established by the Board of Supervisors following the ballot election and public hearing, assessments would be collected for the first 15 years (July 1, 2019 June 30, 2034). Expenditure of those collected assessments for up to 6 months after the end of the assessment collection period (December 31, 2034), at which point the District would terminate if not renewed.
- 3. We petition the Board of Supervisors to initiate special assessment district proceedings in accordance with applicable state and local laws (California Streets and Highways Code Sections 36600 et sq. "Property and Business Improvement District Law of 1994" as augmented by the City and County of San Francisco Business and Tax Regulation Code Article 15 "Business Improvement District Procedure Code").
- 4. We understand that upon receipt of this petition signed by property owners (or authorized representative of property owners) who will pay more than thirty percent (30%) of the proposed assessments, the Board of Supervisors may initiate proceedings to renew and expand the District. These proceedings will include balloting of property owners under which majority of weighted property owners who return a ballot may authorize the Board of Supervisors to renew and expand the District. This petition does not represent a final decision.

Legal Owner: SA	LIMAN BRIAN L			
APN	Parcel Address (if known)		Parcel Assessment	Parcel %
0785 -095	388 FULTON ST 402		\$195.66	0.01%
		Totals:	\$195.66	0.01%
	tition the Board of Supervisors to initiate spenot petition the Board of Supervisors to initi			
Signature of Own	der or Authorized Representative	4,	Date	
	Swimmy vner or Authorized Representative	Repres	entative Contact Phone or En	yanos con

PLEASE RETURN BY APRIL 12, 2019 TO:

Civic Center Community Benefit District 901 Market Street, Suite 490 San Francisco, CA 94103 Email: info@sfciviccenter.org

- 1. We are the owner(s) of property, or are authorized to represent the owner(s), within the proposed special assessment district to be named the "Civic Center Community Benefit District" (hereafter "Civic Center CBD" or "District"), the boundaries of which are shown on the attached map and in the Management Plan for the Civic Center CBD* (hereafter "Plan").
- 2. We are or represent the persons and/or entities that would be obligated to pay the special assessments for the services, improvements and activities as described in the Plan. If the proposed District is established by the Board of Supervisors following the ballot election and public hearing, assessments would be collected for the first 15 years (July 1, 2019 June 30, 2034). Expenditure of those collected assessments for up to 6 months after the end of the assessment collection period (December 31, 2034), at which point the District would terminate if not renewed.
- 3. We petition the Board of Supervisors to initiate special assessment district proceedings in accordance with applicable state and local laws (California Streets and Highways Code Sections 36600 et sq. "Property and Business Improvement District Law of 1994" as augmented by the City and County of San Francisco Business and Tax Regulation Code Article 15 "Business Improvement District Procedure Code").
- 4. We understand that upon receipt of this petition signed by property owners (or authorized representative of property owners) who will pay more than thirty percent (30%) of the proposed assessments, the Board of Supervisors may initiate proceedings to renew and expand the District. These proceedings will include balloting of property owners under which majority of weighted property owners who return a ballot may authorize the Board of Supervisors to renew and expand the District. This petition does not represent a final decision.

Legal Owner: MC	BIRNEY REVOCABLE LIVING TRUS			• •
APN.	Parcel Address (if known)		Parcel Assessment	Parcel %
0816 -096	233 FRANKLIN ST #502		\$214.36	0.01%
	•	Totals:	\$214.36	0.01%
No, I do r	not petition the Board of Supervisors to initi	ate special assess	ment proceedings.	
Jah	Bung	· · · · · · · · · · · · · · · · · · ·	4/8/19	·
Signature of Own	er or Authorized Representative		Date	
		ı	11 0. 11	
John B	McBirney	<u> </u>	cjohn@mcbi	rney, com

PLEASE RETURN BY APRIL 12, 2019 TO:

Representative Contact Phone or Email

Print Name of Owner or Authorized Representative

Civic Center Community Benefit District 901 Market Street, Suite 490 San Francisco, CA 94103 Email: info@sfciviccenter.org

- 1. We are the owner(s) of property, or are authorized to represent the owner(s), within the proposed special assessment district to be named the "Civic Center Community Benefit District" (hereafter "Civic Center CBD" or "District"), the boundaries of which are shown on the attached map and in the Management Plan for the Civic Center CBD* (hereafter "Plan").
- 2. We are or represent the persons and/or entities that would be obligated to pay the special assessments for the services, improvements and activities as described in the Plan. If the proposed District is established by the Board of Supervisors following the ballot election and public hearing, assessments would be collected for the first 15 years (July 1, 2019 June 30, 2034). Expenditure of those collected assessments for up to 6 months after the end of the assessment collection period (December 31, 2034), at which point the District would terminate if not renewed.
- 3. We petition the Board of Supervisors to initiate special assessment district proceedings in accordance with applicable state and local laws (California Streets and Highways Code Sections 36600 et sq. "Property and Business Improvement District Law of 1994" as augmented by the City and County of San Francisco Business and Tax Regulation Code Article 15 "Business Improvement District Procedure Code").
- 4. We understand that upon receipt of this petition signed by property owners (or authorized representative of property owners) who will pay more than thirty percent (30%) of the proposed assessments, the Board of Supervisors may initiate proceedings to renew and expand the District. These proceedings will include balloting of property owners under which majority of weighted property owners who return a ballot may authorize the Board of Supervisors to renew and expand the District. This petition does not represent a final decision.

Legal Owner: DEI	PALMA MARIO		
APN	Parcel Address (if known)	Parcel Assessment	Parcel %
0809 -061	240 IVY ST	\$221.64	0.01%
		Totals: \$221.64	0.01%
No,1do	not petition the Board of Supervisors to initi	ate special assessment proceedings.	
0//		A 17 / 10	
Signature of Own	er or Authorized Representative	Date	
MARTO	DEPALMA	mdp@mariodepalma.ro.	м

PLEASE RETURN BY APRIL 12, 2019 TO:

Print Name of Owner or Authorized Representative

Representative Contact Phone or Email

Civic Center Community Benefit District 901 Market Street, Suite 490 San Francisco, CA 94103 Email: info@sfciviccenter.org

- 1. We are the owner(s) of property, or are authorized to represent the owner(s), within the proposed special assessment district to be named the "Civic Center Community Benefit District" (hereafter "Civic Center CBD" or "District"), the boundaries of which are shown on the attached map and in the Management Plan for the Civic Center CBD* (hereafter "Plan").
- 2. We are or represent the persons and/or entities that would be obligated to pay the special assessments for the services, improvements and activities as described in the Plan. If the proposed District is established by the Board of Supervisors following the ballot election and public hearing, assessments would be collected for the first 15 years (July 1, 2019 June 30, 2034). Expenditure of those collected assessments for up to 6 months after the end of the assessment collection period (December 31, 2034), at which point the District would terminate if not renewed.
- 3. We petition the Board of Supervisors to initiate special assessment district proceedings in accordance with applicable state and local laws (California Streets and Highways Code Sections 36600 et sq. "Property and Business Improvement District Law of 1994" as augmented by the City and County of San Francisco Business and Tax Regulation Code Article 15 "Business Improvement District Procedure Code").
- 4. We understand that upon receipt of this petition signed by property owners (or authorized representative of property owners) who will pay more than thirty percent (30%) of the proposed assessments, the Board of Supervisors may initiate proceedings to renew and expand the District. These proceedings will include balloting of property owners under which majority of weighted property owners who return a ballot may authorize the Board of Supervisors to renew and expand the District. This petition does not represent a final decision.

Legal Owner: ME	RCHANT KUNAL			
APN	Parcel Address (if known)		Parcel Assessment	Parcel %
0854 -135	55 PAGE ST 820		\$248,14	0.01%
				•
		Totals:	\$248.14	0.01%
	ition the Board of Supervisors to initiate spenor.			
Revision de la constante de la				
	2	_ 4	10/2019	
Signature of Own	er or Authorized Representative		· Date	
KUNAL	MERCHANT	KKI	401670GMA	IC, COM.
Print Name of Ow	ner or Authorized Representative	· · · · · · · · · · · · · · · · · · ·	ntative Contact Phone or E	·

PLEASE RETURN BY APRIL 12, 2019 TO:

Civic Center Community Benefit District 901 Market Street, Suite 490 San Francisco, CA 94103 Email: info@sfciviccenter.org

- 1. We are the owner(s) of property, or are authorized to represent the owner(s), within the proposed special assessment district to be named the "Civic Center Community Benefit District" (hereafter "Civic Center CBD" or "District"), the boundaries of which are shown on the attached map and in the Management Plan for the Civic Center CBD* (hereafter "Plan").
- 2. We are or represent the persons and/or entities that would be obligated to pay the special assessments for the services, improvements and activities as described in the Plan. If the proposed District is established by the Board of Supervisors following the ballot election and public hearing, assessments would be collected for the first 15 years (July 1, 2019 June 30, 2034). Expenditure of those collected assessments for up to 6 months after the end of the assessment collection period (December 31, 2034), at which point the District would terminate if not renewed.
- 3. We petition the Board of Supervisors to initiate special assessment district proceedings in accordance with applicable state and local laws (California Streets and Highways Code Sections 36600 et sq. "Property and Business Improvement District Law of 1994" as augmented by the City and County of San Francisco Business and Tax Regulation Code Article 15 "Business Improvement District Procedure Code").
- 4. We understand that upon receipt of this petition signed by property owners (or authorized representative of property owners) who will pay more than thirty percent (30%) of the proposed assessments, the Board of Supervisors may initiate proceedings to renew and expand the District. These proceedings will include balloting of property owners under which majority of weighted property owners who return a ballot may authorize the Board of Supervisors to renew and expand the District. This petition does not represent a final decision.

Legal Owner: SZ	ORC GREGORY P		
APN	Parcel Address (if known)	Parcel Assessment	Parcel %
0834 -044	77 VAN NESŞ AVE #503	\$199.18	0.01%
		Totals: \$199.18	0.01%
ومسمعا	not petition the Board of Supervisors to initiate spinot petition the Board of Supervisors to initiate.		
Signature of Owr	ner or Authorized Representative	2019-04-02 Date	
Print Name of O	P 520/C	765 - 432 - 301 Representative Contact Phone or	—J

PLEASE RETURN BY APRIL 12, 2019 TO:

Civic Center Community Benefit District 901 Market Street, Suite 490 San Francisco, CA 94103

Email: info@sfciviccenter.org

- 1. We are the owner(s) of property, or are authorized to represent the owner(s), within the proposed special assessment district to be named the "Civic Center Community Benefit District" (hereafter "Civic Center CBD" or "District"), the boundaries of which are shown on the attached map and in the Management Plan for the Civic Center CBD* (hereafter "Plan").
- 2. We are or represent the persons and/or entities that would be obligated to pay the special assessments for the services, improvements and activities as described in the Plan. If the proposed District is established by the Board of Supervisors following the ballot election and public hearing, assessments would be collected for the first 15 years (July 1, 2019 June 30, 2034). Expenditure of those collected assessments for up to 6 months after the end of the assessment collection period (December 31, 2034), at which point the District would terminate if not renewed.
- **3.** We petition the Board of Supervisors to initiate special assessment district proceedings in accordance with applicable state and local laws (California Streets and Highways Code Sections 36600 et sq. "Property and Business Improvement District Law of 1994" as augmented by the City and County of San Francisco Business and Tax Regulation Code Article 15 "Business Improvement District Procedure Code").
- 4. We understand that upon receipt of this petition signed by property owners (or authorized representative of property owners) who will pay more than thirty percent (30%) of the proposed assessments, the Board of Supervisors may initiate proceedings to renew and expand the District. These proceedings will include balloting of property owners under which majority of weighted property owners who return a ballot may authorize the Board of Supervisors to renew and expand the District. This petition does not represent a final decision.

Legal Owner: TIC	HY ANDREA L		
APN	Parcel Address (if known)	Parcel Assessment	Parcel %
0809 -040	342 HAYES ST J	\$162.44	0.01%
	•	Totals: \$162.44	0.01%
No, I do i	not petition the Board of Supervisors to initi	ate special assessment proceedings.	\ \ \ \ \ \ \ \ \ \ \ \ \ \ \ \ \ \ \
Mal	in Id	4/3/2019	
Signature of Own	er or Authorized Representative	Date	
ANDRI	A TICHY	andrea_8642	@yahoo.com

PLEASE RETURN BY APRIL 12, 2019 TO:

Representative Contact Phone or Email

Print Name of Owner or Authorized Representative

Civic Center Community Benefit District 901 Market Street, Suite 490 San Francisco, CA 94103 Email: info@sfciviccenter.org

- 1. We are the owner(s) of property, or are authorized to represent the owner(s), within the proposed special assessment district to be named the "Civic Center Community Benefit District" (hereafter "Civic Center CBD" or "District"), the boundaries of which are shown on the attached map and in the Management Plan for the Civic Center CBD* (hereafter "Plan").
- 2. We are or represent the persons and/or entities that would be obligated to pay the special assessments for the services, improvements and activities as described in the Plan. If the proposed District is established by the Board of Supervisors following the ballot election and public hearing, assessments would be collected for the first 15 years (July 1, 2019 June 30, 2034). Expenditure of those collected assessments for up to 6 months after the end of the assessment collection period (December 31, 2034), at which point the District would terminate if not renewed.
- 3. We petition the Board of Supervisors to initiate special assessment district proceedings in accordance with applicable state and local laws (California Streets and Highways Code Sections 36600 et sq. "Property and Business Improvement District Law of 1994" as augmented by the City and County of San Francisco Business and Tax Regulation Code Article 15 "Business Improvement District Procedure Code").
- 4. We understand that upon receipt of this petition signed by property owners (or authorized representative of property owners) who will pay more than thirty percent (30%) of the proposed assessments, the Board of Supervisors may initiate proceedings to renew and expand the District. These proceedings will include balloting of property owners under which majority of weighted property owners who return a ballot may authorize the Board of Supervisors to renew and expand the District. This petition does not represent a final decision.

Legal Owner: SUN	I YU YUAN	·.		
APN	Parcel Address (if known)		Parcel Assessment	Parcel %
0785 -078	388 FULTON ST 213		\$186.62	0.01%
		Totals:	\$186.62	0.01%
Vos I pot	ition the Board of Supervisors to initiate and	scial accordment	procoodings	
res, i peu	ition the Board of Supervisors to initiate spe	iciai assessment	proceedings.	
No, I do r	not petition the Board of Supervisors to initi	ate special asses	sment proceedings.	•
	11\ N	,		
	MM		4/1/201 9 YU	
Signature of Owner	er or Authorized Representative		Date	
	N c	•	415 7226096	
Drint Name of Ou	YM SMN		antativa Contact Phase or Fore	:1

PLEASE RETURN BY APRIL 12, 2019 TO:

Civic Center Community Benefit District 901 Market Street, Suite 490 San Francisco, CA 94103 Email: info@sfciviccenter.org

- 1. We are the owner(s) of property, or are authorized to represent the owner(s), within the proposed special assessment district to be named the "Civic Center Community Benefit District" (hereafter "Civic Center CBD" or "District"), the boundaries of which are shown on the attached map and in the Management Plan for the Civic Center CBD* (hereafter "Plan").
- 2. We are or represent the persons and/or entities that would be obligated to pay the special assessments for the services, improvements and activities as described in the Plan. If the proposed District is established by the Board of Supervisors following the ballot election and public hearing, assessments would be collected for the first 15 years (July 1, 2019 June 30, 2034). Expenditure of those collected assessments for up to 6 months after the end of the assessment collection period (December 31, 2034), at which point the District would terminate if not renewed.
- 3. We petition the Board of Supervisors to initiate special assessment district proceedings in accordance with applicable state and local laws (California Streets and Highways Code Sections 36600 et sq. "Property and Business Improvement District Law of 1994" as augmented by the City and County of San Francisco Business and Tax Regulation Code Article 15 "Business Improvement District Procedure Code").
- 4. We understand that upon receipt of this petition signed by property owners (or authorized representative of property owners) who will pay more than thirty percent (30%) of the proposed assessments, the Board of Supervisors may initiate proceedings to renew and expand the District. These proceedings will include balloting of property owners under which majority of weighted property owners who return a ballot may authorize the Board of Supervisors to renew and expand the District. This petition does not represent a final decision.

APN	Parcel Address (if known)	Parc	el Assessment	Parcel %
0768 -053	720 GOUGH ST 53	\$291		0.01%
*		Totals: \$291	i.15	0.01%
Yes, I pet	tition the Board of Supervisors to initiate spec	al assessment procee	edings.	
No, I do	not petition the Board of Supervisors to initiat	e special assessment	proceedings.	
			•	
		(03/21/20	13
Signature of Own	er or Authorized Representative	(93/21/20 Date	15

PLEASE RETURN BY APRIL 12, 2019 TO:

Representative Contact Phone or Email

Print Name of Owner or Authorized Representative

Civic Center Community Benefit District 901 Market Street, Suite 490 San Francisco, CA 94103 Email: info@sfciviccenter.org

- 1. We are the owner(s) of property, or are authorized to represent the owner(s), within the proposed special assessment district to be named the "Civic Center Community Benefit District" (hereafter "Civic Center CBD" or "District"), the boundaries of which are shown on the attached map and in the Management Plan for the Civic Center CBD* (hereafter "Plan").
- 2. We are or represent the persons and/or entities that would be obligated to pay the special assessments for the services, improvements and activities as described in the Plan. If the proposed District is established by the Board of Supervisors following the ballot election and public hearing, assessments would be collected for the first 15 years (July 1, 2019 June 30, 2034). Expenditure of those collected assessments for up to 6 months after the end of the assessment collection period (December 31, 2034), at which point the District would terminate if not renewed.
- 3. We petition the Board of Supervisors to initiate special assessment district proceedings in accordance with applicable state and local laws (California Streets and Highways Code Sections 36600 et sq. "Property and Business Improvement District Law of 1994" as augmented by the City and County of San Francisco Business and Tax Regulation Code Article 15 "Business Improvement District Procedure Code").
- 4. We understand that upon receipt of this petition signed by property owners (or authorized representative of property owners) who will pay more than thirty percent (30%) of the proposed assessments, the Board of Supervisors may initiate proceedings to renew and expand the District. These proceedings will include balloting of property owners under which majority of weighted property owners who return a ballot may authorize the Board of Supervisors to renew and expand the District. This petition does not represent a final decision.

APN	Parcel Address (if known)		Parcel Assessment	Parcel %
0809 -044	342 HAYES ST N		\$166.37	0.01%
		Totals:	\$166.37	0.01%
X Yes, I pet	ition the Board of Supervisors to initiate spe	cial assessment pr	oceedings.	•
No, I do r	not petition the Board of Supervisors to initia	ate special assessm	nent proceedings.	
Elisabets	l c about		arch 25, 2019	
C 7 1000				
	er or Authorized Representative		Date	
		•	Date	•
Signature of Own			Date	,

PLEASE RETURN BY APRIL 12, 2019 TO:

Civic Center Community Benefit District 901 Market Street, Suite 490 San Francisco, CA 94103 Email: info@sfciviccenter.org

- 1. We are the owner(s) of property, or are authorized to represent the owner(s), within the proposed special assessment district to be named the "Civic Center Community Benefit District" (hereafter "Civic Center CBD" or "District"), the boundaries of which are shown on the attached map and in the Management Plan for the Civic Center CBD* (hereafter "Plan").
- 2. We are or represent the persons and/or entities that would be obligated to pay the special assessments for the services, improvements and activities as described in the Plan. If the proposed District is established by the Board of Supervisors following the ballot election and public hearing, assessments would be collected for the first 15 years (July 1, 2019 June 30, 2034). Expenditure of those collected assessments for up to 6 months after the end of the assessment collection period (December 31, 2034), at which point the District would terminate if not renewed.
- 3. We petition the Board of Supervisors to initiate special assessment district proceedings in accordance with applicable state and local laws (California Streets and Highways Code Sections 36600 et sq. "Property and Business Improvement District Law of 1994" as augmented by the City and County of San Francisco Business and Tax Regulation Code Article 15 "Business Improvement District Procedure Code").
- 4. We understand that upon receipt of this petition signed by property owners (or authorized representative of property owners) who will pay more than thirty percent (30%) of the proposed assessments, the Board of Supervisors may initiate proceedings to renew and expand the District. These proceedings will include balloting of property owners under which majority of weighted property owners who return a ballot may authorize the Board of Supervisors to renew and expand the District. This petition does not represent a final decision.

Legal Owner: MIC	CHAEL R NORMANT SEP PRPTY TR		•
APN	Parcel Address (if known)	Parcel Assessment	Parcel %
0854 -026	55 PAGE ST 223	\$203.16	0.01%
		Totals: \$203.16	0.01%
Yes, I pet	ition the Board of Supervisors to initiate spe	cial assessment proceedings.	
No, i do r	not petition the Board of Supervisors to initia	ate special assessment proceedings.	
Mill	R. M.	. 3/21/19	
Signature of Own	er or Authorized Representative	Date	
Mixe	Norman	mnormant e historia	1 cam
Print Name of Ow	ner or Authorized Representative	Representative Contact Phone or F	mail

PLEASE RETURN BY APRIL 12, 2019 TO:

Civic Center Community Benefit District 901 Market Street, Suite 490 San Francisco, CA 94103 Email: info@sfciviccenter.org

- 1. We are the owner(s) of property, or are authorized to represent the owner(s), within the proposed special assessment district to be named the "Civic Center Community Benefit District" (hereafter "Civic Center CBD" or "District"), the boundaries of which are shown on the attached map and in the Management Plan for the Civic Center CBD* (hereafter "Plan").
- 2. We are or represent the persons and/or entities that would be obligated to pay the special assessments for the services, improvements and activities as described in the Plan. If the proposed District is established by the Board of Supervisors following the ballot election and public hearing, assessments would be collected for the first 15 years (July 1, 2019 June 30, 2034). Expenditure of those collected assessments for up to 6 months after the end of the assessment collection period (December 31, 2034), at which point the District would terminate if not renewed.
- 3. We petition the Board of Supervisors to initiate special assessment district proceedings in accordance with applicable state and local laws (California Streets and Highways Code Sections 36600 et sq. "Property and Business Improvement District Law of 1994" as augmented by the City and County of San Francisco Business and Tax Regulation Code Article 15 "Business Improvement District Procedure Code").
- 4. We understand that upon receipt of this petition signed by property owners (or authorized representative of property owners) who will pay more than thirty percent (30%) of the proposed assessments, the Board of Supervisors may initiate proceedings to renew and expand the District. These proceedings will include balloting of property owners under which majority of weighted property owners who return a ballot may authorize the Board of Supervisors to renew and expand the District. This petition does not represent a final decision.

Legal Owner: KA	THERINE G JOHNSON LVG TR		
APN	Parcel Address (if known)	Parcel Assessment	Parcel %
0768 -039	720 GOUGH ST 29	\$301.55	0.01%
		Totals: \$301.55	0.01%
		Totals. 3301.33	0.01%
Ather Signature of Own	eine J. Johnson der of Authorized Representative	20 Mar, 2019	?
Kathe	rine G. Johnson	415 861-1480	
Print Name of Ov	wner or Authorized Representative	Representative Contact Phone or Email	

PLEASE RETURN BY APRIL 12, 2019 TO:

Civic Center Community Benefit District 901 Market Street, Suite 490 San Francisco, CA 94103 Email: info@sfciviccenter.org

- 1. We are the owner(s) of property, or are authorized to represent the owner(s), within the proposed special assessment district to be named the "Civic Center Community Benefit District" (hereafter "Civic Center CBD" or "District"), the boundaries of which are shown on the attached map and in the Management Plan for the Civic Center CBD* (hereafter "Plan").
- 2. We are or represent the persons and/or entities that would be obligated to pay the special assessments for the services, improvements and activities as described in the Plan. If the proposed District is established by the Board of Supervisors following the ballot election and public hearing, assessments would be collected for the first 15 years (July 1, 2019 June 30, 2034). Expenditure of those collected assessments for up to 6 months after the end of the assessment collection period (December 31, 2034), at which point the District would terminate if not renewed.
- 3. We petition the Board of Supervisors to initiate special assessment district proceedings in accordance with applicable state and local laws (California Streets and Highways Code Sections 36600 et sq. "Property and Business Improvement District Law of 1994" as augmented by the City and County of San Francisco Business and Tax Regulation Code Article 15 "Business Improvement District Procedure Code").
- 4. We understand that upon receipt of this petition signed by property owners (or authorized representative of property owners) who will pay more than thirty percent (30%) of the proposed assessments, the Board of Supervisors may initiate proceedings to renew and expand the District. These proceedings will include balloting of property owners under which majority of weighted property owners who return a ballot may authorize the Board of Supervisors to renew and expand the District. This petition does not represent a final decision.

regal Owiter: 65-	91 PARTNERS LP			
APN	Parcel Address (if known)		Parcel Assessment	Parcel %
0351 -052	91 MCALLISTER ST		\$194.31	0.01%
0351 -053	87 MCALLISTER ST		\$481.05	0.01%
		Totals:	\$675.36	0.02%
				1
u i			2/20/19	· · · .
Signature of Own	er or Authorized Representative		3/20/19 Date	
Signature of Own	er or Authorized Representative		3/20/19 Date 4(5-394-40	てマ

PLEASE RETURN BY APRIL 12, 2019 TO:

Civic Center Community Benefit District 901 Market Street, Suite 490 San Francisco, CA 94103

Email: info@sfciviccenter.org

Givic Center Community Senefit District 901 Market Street, Suite 490 San Francisco, CA 94103 Email: Info@sfcMccenter.org

The full Civic Center CBD Management Plan and Engineer's Report can be found at http://www.sfciviccenter.org. For more information regarding formation of the Civic Center CBD, or if you believe any of the information stated in this petition is incorrect, please contact the Civic Center CBD at info@sfciviccenter.org.

PETITION TO THE SAN FRANCISCO BOARD OF SUPERVISORS TO BENEW AND EXPAND THE CIVIC CENTER COMMUNITY BENEFIT DISTRICT

- 1. We are the owner(s) of property, or are authorized to represent the owner(s), within the proposed special assessment district to be named the "Oxfo Center Community Benefit District" (hereafter "Civic Center COD" or "District"), the boundaries of which are shown on the attached map and in the Management Flan for the Civic Center CBD" (hereafter "Plan").
- 2. We are or represent the persons and/or entities that would be obligated to pay the special assessments for the services, improvements and activities as described in the Plan. If the proposed District is established by the Board of Supervisors following the ballot election and public hearing, assessments would be collected for the first 15 years (July 1, 2019—June 30, 2034). Expenditure of those collected assessments for up to 6 months after the end of the assessment collection period (December 31, 2034), at which point the District would terminate if not renewed.
- 3. We petition the Board of Supervisors to initiate special assessment district proceedings in accordance with applicable state and focal laws (California Streets and Highways Code Sections 36500 et sq. "Property and Business improvement District Law of 1994" as augmented by the City and County of San Francisco Business and Tax Regulation Code Article 15 "Business improvement District Procedure Code").
- 4. We understand that upon receipt of this petition algored by property owners (or authorized representative of property owners) who will pay more than therty percent. (30%) of the proposed assessments, the Board of Supervisors may hitlate proceedings to renew and expand the District. These proceedings will include balloting of property owners under which majority of weighted property owners who return a ballot may authorize the Board of Supervisors to renew and expand the District. This petition does not represent a final decision.

Legal Owner: ROI	BERT B ANDERSON REVOCAVE TR			
APN	Parcel Address (If Immen)		Proced Assessment	Parcel %
0834-058	77 VAN NESS AVE 8607	,	\$170.90	0.01%
		Totals:	\$170.50	0.01%
Yes, I pet	Tition the Board of Supervisors to initiate spe	edal assessment p	अराज्यस्थित्हर,	
No, I do r	not petition the Board of Supervisors to Inkl	late special assess	ment proceedings.	
1.1.	+ AndoBon		4-10-19	\$ -
	er or Authorized Representative	·	Date	
Robers	+ Anteron		bbike @ 40.	1.Cm
	mer or Authorized Representative		emathe Contact Phone or E	

- 1. We are the owner(s) of property, or are authorized to represent the owner(s), within the proposed special assessment district to be named the "Civic Center CBD" or "District"), the boundaries of which are shown on the attached map and in the Management Plan for the Civic Center CBD* (hereafter "Plan").
- 2. We are or represent the persons and/or entities that would be obligated to pay the special assessments for the services, improvements and activities as described in the Plan. If the proposed District is established by the Board of Supervisors following the ballot election and public hearing, assessments would be collected for the first 15 years (July 1, 2019 June 30, 2034). Expenditure of those collected assessments for up to 6 months after the end of the assessment collection period (December 31, 2034), at which point the District would terminate if not renewed.
- 3. We petition the Board of Supervisors to initiate special assessment district proceedings in accordance with applicable state and local laws (California Streets and Highways Code Sections 36600 et sq. "Property and Business Improvement District Law of 1994" as augmented by the City and County of San Francisco Business and Tax Regulation Code Article 15 "Business Improvement District Procedure Code").
- 4. We understand that upon receipt of this petition signed by property owners (or authorized representative of property owners) who will pay more than thirty percent (30%) of the proposed assessments, the Board of Supervisors may initiate proceedings to renew and expand the District. These proceedings will include balloting of property owners under which majority of weighted property owners who return a ballot may authorize the Board of Supervisors to renew and expand the District. This petition does not represent a final decision.

COLOURON COLMINE MADVET COLLADE LLC

APN	Parcel Address (if known)	Parcel Assessment	Parcel %
3508 -001	1301-1363 MARKET ST	\$68,445.30	2.11%
		Totals: \$68,445.30	2.11%
No, I do n	ot petition the Board of Supervisors to initia	ate special assessment proceedings.	
	-		
0	4/		
11 0	/// . a	1 /	
auth M	Paul W. Grafft	4/9/19	
Jauld M	Paul W. Grafft Vice President	4/9/19	
Signature of Owner	Paul W. Grafft er or Authorized Representative	4/9/19 Date	
Signature of Owne	er or Authorized Representative		
Signature of Owne		4/9/19 Date 4/5-772-7110	

PLEASE RETURN BY APRIL 12, 2019 TO:

Civic Center Community Benefit District 901 Market Street, Suite 490 San Francisco, CA 94103

Email: info@sfciviccenter.org

- 1. We are the owner(s) of property, or are authorized to represent the owner(s), within the proposed special assessment district to be named the "Civic Center Community Benefit District" (hereafter "Civic Center CBD" or "District"), the boundaries of which are shown on the attached map and in the Management Plan for the Civic Center CBD* (hereafter "Plan").
- 2. We are or represent the persons and/or entities that would be obligated to pay the special assessments for the services, improvements and activities as described in the Plan. If the proposed District is established by the Board of Supervisors following the ballot election and public hearing, assessments would be collected for the first 15 years (July 1, 2019 June 30, 2034). Expenditure of those collected assessments for up to 6 months after the end of the assessment collection period (December 31, 2034), at which point the District would terminate if not renewed.
- 3. We petition the Board of Supervisors to initiate special assessment district proceedings in accordance with applicable state and local laws (California Streets and Highways Code Sections 36600 et sq. "Property and Business Improvement District Law of 1994" as augmented by the City and County of San Francisco Business and Tax Regulation Code Article 15 "Business Improvement District Procedure Code").
- 4. We understand that upon receipt of this petition signed by property owners (or authorized representative of property owners) who will pay more than thirty percent (30%) of the proposed assessments, the Board of Supervisors may initiate proceedings to renew and expand the District. These proceedings will include balloting of property owners under which majority of weighted property owners who return a ballot may authorize the Board of Supervisors to renew and expand the District. This petition does not represent a final decision.

APN	Parcel Address (if known)	Parcel Assessment	Parcel %
3507 -041	1401 MARKET ST	\$66,383.39	2.05%
			•
		Totals: \$66,383.39	2.05%
Yes Inet	ition the Board of Supervisors to initiate spe	cial assessment proceedings	
V 163, 1 pcc	thon the board of supervisors to initiate spe	ciai assessificite proceedings.	
No, I do r	not petition the Board of Supervisors to initia	ate special assessment proceedings.	
	1-A-A	*	•
adan 7	intelling	04/09/2019	
	er or Authorized Representative	04/09/2019 Date	
	· · · · · · · · · · · · · · · · · · ·		
	er or Authorized Representative		heights.com

PLEASE RETURN BY APRIL 12, 2019 TO:

Civic Center Community Benefit District 901 Market Street, Suite 490 San Francisco, CA 94103 Email: info@sfciviccenter.org

- 1. We are the owner(s) of property, or are authorized to represent the owner(s), within the proposed special assessment district to be named the "Civic Center Community Benefit District" (hereafter "Civic Center CBD" or "District"), the boundaries of which are shown on the attached map and in the Management Plan for the Civic Center CBD* (hereafter "Plan").
- 2. We are or represent the persons and/or entities that would be obligated to pay the special assessments for the services, improvements and activities as described in the Plan. If the proposed District is established by the Board of Supervisors following the ballot election and public hearing, assessments would be collected for the first 15 years (July 1, 2019 June 30, 2034). Expenditure of those collected assessments for up to 6 months after the end of the assessment collection period (December 31, 2034), at which point the District would terminate if not renewed.
- 3. We petition the Board of Supervisors to initiate special assessment district proceedings in accordance with applicable state and local laws (California Streets and Highways Code Sections 36600 et sq. "Property and Business Improvement District Law of 1994" as augmented by the City and County of San Francisco Business and Tax Regulation Code Article 15 "Business Improvement District Procedure Code").
- 4. We understand that upon receipt of this petition signed by property owners (or authorized representative of property owners) who will pay more than thirty percent (30%) of the proposed assessments, the Board of Supervisors may initiate proceedings to renew and expand the District. These proceedings will include balloting of property owners under which majority of weighted property owners who return a ballot may authorize the Board of Supervisors to renew and expand the District. This petition does not represent a final decision.

APN	Parcel Address (if known)	Parcel Assessment	Parcel %
3506 -003A	80 S VAN NESS AVE	\$3,007.41	0.09%
3506 -004	12-50 S VAN NESS AVE	\$26,939.61	0.83%
		Totals: \$29,947.02	0.92%
No, I do no	ot petition the Board of Supervisors to initia	cial assessment proceedings. ate special assessment proceedings.	
No, I do no	ot petition the Board of Supervisors to initia		
No, I do no			
- Odur t		ate special assessment proceedings.	
- Odan t	or Authorized Representative	ote special assessment proceedings. 04/09/2019	

PLEASE RETURN BY APRIL 12, 2019 TO:

Civic Center Community Benefit District 901 Market Street, Suite 490 San Francisco, CA 94103 Email: info@sfciviccenter.org

- 1. We are the owner(s) of property, or are authorized to represent the owner(s), within the proposed special assessment district to be named the "Civic Center Community Benefit District" (hereafter "Civic Center CBD" or "District"), the boundaries of which are shown on the attached map and in the Management Plan for the Civic Center CBD* (hereafter "Plan").
- 2. We are or represent the persons and/or entities that would be obligated to pay the special assessments for the services, improvements and activities as described in the Plan. If the proposed District is established by the Board of Supervisors following the ballot election and public hearing, assessments would be collected for the first 15 years (July 1, 2019 – June 30, 2034). Expenditure of those collected assessments for up to 6 months after the end of the assessment collection period (December 31, 2034), at which point the District would terminate if not renewed.
- 3. We petition the Board of Supervisors to initiate special assessment district proceedings in accordance with applicable state and local laws (California Streets and Highways Code Sections 36600 et sq. "Property and Business Improvement District Law of 1994" as augmented by the City and County of San Francisco Business and Tax Regulation Code Article 15 "Business Improvement District Procedure Code").
- 4. We understand that upon receipt of this petition signed by property owners (or authorized representative of property owners) who will pay more than thirty percent (30%) of the proposed assessments, the Board of Supervisors may initiate proceedings to renew and expand the District. These proceedings will include balloting of property owners under which majority of weighted property owners who return a ballot may authorize the Board of Supervisors to renew and expand the District. This petition does not represent a final decision.

Legal Owner: STRADA BRADY LLC Parcel Assessment APN Parcel Address (if known) Parcel % 0.24% 3505 -001 1601-1605 MARKET ST \$7,907.15 3505 -007 \$925.41 0.03% 3505 -008 1125 STEVENSON ST \$1,850.83 0.06% \$11,703.46 3505 -032 1629-1645 MARKET ST 0.36% \$4,980.08 3505 -033 1615-1617 MARKET ST 0.15% \$1,741.75 3505 -033A 1613 MARKET ST 0.05% Totals: \$29,108.68 0.90% Yes, I petition the Board of Supervisors to initiate special assessment proceedings. No, I do not petition the Board of Supervisors to initiate special assessment proceedings.

Signature of Owner or Authorized Representative

Print Name of Owner or Authorized Representative

415-272-4387

Representative Contact Phone or Email

PLEASE RETURN BY APRIL 12, 2019 TO:

Civic Center Community Benefit District 901 Market Street, Suite 490 San Francisco, CA 94103 Email: info@sfciviccenter.org

- 1. We are the owner(s) of property, or are authorized to represent the owner(s), within the proposed special assessment district to be named the "Civic Center Community Benefit District" (hereafter "Civic Center CBD" or "District"), the boundaries of which are shown on the attached map and in the Management Plan for the Civic Center CBD* (hereafter "Plan").
- 2. We are or represent the persons and/or entities that would be obligated to pay the special assessments for the services, improvements and activities as described in the Plan. If the proposed District is established by the Board of Supervisors following the ballot election and public hearing, assessments would be collected for the first 15 years (July 1, 2019 June 30, 2034). Expenditure of those collected assessments for up to 6 months after the end of the assessment collection period (December 31, 2034), at which point the District would terminate if not renewed.
- 3. We petition the Board of Supervisors to initiate special assessment district proceedings in accordance with applicable state and local laws (California Streets and Highways Code Sections 36600 et sq. "Property and Business Improvement District Law of 1994" as augmented by the City and County of San Francisco Business and Tax Regulation Code Article 15 "Business Improvement District Procedure Code").
- 4. We understand that upon receipt of this petition signed by property owners (or authorized representative of property owners) who will pay more than thirty percent (30%) of the proposed assessments, the Board of Supervisors may initiate proceedings to renew and expand the District. These proceedings will include balloting of property owners under which majority of weighted property owners who return a ballot may authorize the Board of Supervisors to renew and expand the District. This petition does not represent a final decision.

Legal Owner: VA	N NESS HAYES ASSOCS LLC			
APN	Parcel Address (if known)		Parcel Assessment	Parcel %
0814 -014	150 VAN NESS AVE	•	\$15,520.56	0.48% .
0814 -015	155 HAYES ST		\$9,902.51	0.31%
		Totals:	\$25,423.07	0.78%
No, I do	not petition the Board of Supervisors to initia	to enocial person	6 3 11	
	Hor berriott rife poal a of paper visors to mina	re zherigi azzez:	sment proceedings.	
	not petition the board of Supervisors to finda		sment proceedings.	
	()	re special assess	sment proceedings.	
	() Supervisors to midd	te special assess	A / 1 /19	
Signature of Own	er or Authorized Representative	e special assess	A / 1 / 19 Date	
-	er or Authorized Representative		4 / 1/19 Date	
			4 / 1/19 Date	UND. COM

PLEASE RETURN BY APRIL 12, 2019 TO:

Civic Center Community Benefit District 901 Market Street, Suite 490 San Francisco, CA 94103 Email: info@sfcjviccenter.org

- 1. We are the owner(s) of property, or are authorized to represent the owner(s), within the proposed special assessment district to be named the "Civic Center Community Benefit District" (hereafter "Civic Center CBD" or "District"), the boundaries of which are shown on the attached map and in the Management Plan for the Civic Center CBD* (hereafter "Plan").
- 2. We are or represent the persons and/or entities that would be obligated to pay the special assessments for the services, improvements and activities as described in the Plan. If the proposed District is established by the Board of Supervisors following the ballot election and public hearing, assessments would be collected for the first 15 years (July 1, 2019 June 30, 2034). Expenditure of those collected assessments for up to 6 months after the end of the assessment collection period (December 31, 2034), at which point the District would terminate if not renewed.
- 3. We petition the Board of Supervisors to initiate special assessment district proceedings in accordance with applicable state and local laws (California Streets and Highways Code Sections 36600 et sq. "Property and Business Improvement District Law of 1994" as augmented by the City and County of San Francisco Business and Tax Regulation Code Article 15 "Business Improvement District Procedure Code").
- 4. We understand that upon receipt of this petition signed by property owners (or authorized representative of property owners) who will pay more than thirty percent (30%) of the proposed assessments, the Board of Supervisors may initiate proceedings to renew and expand the District. These proceedings will include balloting of property owners under which majority of weighted property owners who return a ballot may authorize the Board of Supervisors to renew and expand the District. This petition does not represent a final decision.

Legal Owner: 100	VAN NESS ASSOCIATES LLC	•		
APN	Parcel Address (if known)		Parcel Assessment	Parcel %
0814 -020	100-108 VAN NESS AVE		\$24,877.29	0.77%
•				
	•	Totals:	\$24,877.29	0.77%
			4/1/19	
7, 1			7////	
Signature of Own	er or Aùthorized Representative		Date	
Im VRAS	EL, FOR IDD VAN NESS ASSOCIATES, L	./C	TIM D. EMERILDE	U~B. CO~
Print Name of Ow	oner or Authorized Representative	Repres	entative Contact Phone or E	

PLEASE RETURN BY APRIL 12, 2019 TO:

Civic Center Community Benefit District 901 Market Street, Suite 490 San Francisco, CA 94103 Email: info@sfciviccenter.org

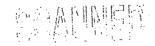


- 1. We are the owner(s) of property, or are authorized to represent the owner(s), within the proposed special assessment district to be named the "Civic Center Community Benefit District" (hereafter "Civic Center CBD" or "District"), the boundaries of which are shown on the attached map and in the Management Plan for the Civic Center CBD* (hereafter "Plan").
- 2. We are or represent the persons and/or entities that would be obligated to pay the special assessments for the services, improvements and activities as described in the Plan. If the proposed District is established by the Board of Supervisors following the ballot election and public hearing, assessments would be collected for the first 15 years (July 1, 2019 June 30, 2034). Expenditure of those collected assessments for up to 6 months after the end of the assessment collection period (December 31, 2034), at which point the District would terminate if not renewed.
- 3. We petition the Board of Supervisors to initiate special assessment district proceedings in accordance with applicable state and local laws (California Streets and Highways Code Sections 36600 et sq. "Property and Business Improvement District Law of 1994" as augmented by the City and County of San Francisco Business and Tax Regulation Code Article 15 "Business Improvement District Procedure Code").
- 4. We understand that upon receipt of this petition signed by property owners (or authorized representative of property owners) who will pay more than thirty percent (30%) of the proposed assessments, the Board of Supervisors may initiate proceedings to renew and expand the District. These proceedings will include balloting of property owners under which majority of weighted property owners who return a ballot may authorize the Board of Supervisors to renew and expand the District. This petition does not represent a final decision.

Legal Owner: CO	RINTHIAN APARTMENTS SF LP	•	
APN	Parcel Address (if known)	Parcel Assessment	Parcel %
0766 -006	512 VAN NESS AVE	\$24,707.88	0.76%
·			
		Totals: \$24,707.88	0.76%
	\	,	· · · · · · · · · · · · · · · · · · ·
	not petition the Board of Supervisors to initi	are special assessment proceedings.	
Aun	km	4-16-19	
Signature of Own	er of Authorized Representative	Date	•
Savo	aflynn	Sarapflynn	inv.com
Print Name of Ov	yner or Allthorized Representative	Representative Contact Phone	or Fmail

PLEASE RETURN BY APRIL 12, 2019 TO:

Civic Center Community Benefit District 901 Market Street, Suite 490 San Francisco, CA 94103 Email: info@sfciviccenter.org



- 1. We are the owner(s) of property, or are authorized to represent the owner(s), within the proposed special assessment district to be named the "Civic Center Community Benefit District" (hereafter "Civic Center CBD" or "District"), the boundaries of which are shown on the attached map and in the Management Plan for the Civic Center CBD* (hereafter "Plan").
- 2. We are or represent the persons and/or entities that would be obligated to pay the special assessments for the services, improvements and activities as described in the Plan. If the proposed District is established by the Board of Supervisors following the ballot election and public hearing, assessments would be collected for the first 15 years (July 1, 2019 June 30, 2034). Expenditure of those collected assessments for up to 6 months after the end of the assessment collection period (December 31, 2034), at which point the District would terminate if not renewed.
- 3. We petition the Board of Supervisors to initiate special assessment district proceedings in accordance with applicable state and local laws (California Streets and Highways Code Sections 36600 et sq. "Property and Business Improvement District Law of 1994" as augmented by the City and County of San Francisco Business and Tax Regulation Code Article 15 "Business Improvement District Procedure Code").
- 4. We understand that upon receipt of this petition signed by property owners (or authorized representative of property owners) who will pay more than thirty percent (30%) of the proposed assessments, the Board of Supervisors may initiate proceedings to renew and expand the District. These proceedings will include balloting of property owners under which majority of weighted property owners who return a ballot may authorize the Board of Supervisors to renew and expand the District. This petition does not represent a final decision.

Legal Owner: TKG	10 UN LLC			
APN	Parcel Address (if known)		Parcel Assessment	Parcel %
0351 -050	10 UNITED NATIONS PLZ	•	\$22,550.29	0.70%
· .		Totals:	\$22,550.29	0.70%
Yes, I petit	tion the Board of Supervisors to initiate spe	ecial assessment	proceedings.	
No, I do no	ot petition the Board of Supervisors to initi	ate special asses	sment proceedings.	
	7			
(11		,	4/9/2019	a
Signatuce of Owne	For Authorized Representative		Date	
RAZMIU	BOLADIAN	RA	ZMIG @ RUBILONF	MQJ. [10]
Print Name of Owr	ner or Authorized Representative	Repres	entative Contact Phone or E	mail

PLEASE RETURN BY APRIL 12, 2019 TO:

Civic Center Community Benefit District 901 Market Street, Suite 490 San Francisco, CA 94103 Email: info@sfciviccenter.org

- 1. We are the owner(s) of property, or are authorized to represent the owner(s), within the proposed special assessment district to be named the "Civic Center Community Benefit District" (hereafter "Civic Center CBD" or "District"), the boundaries of which are shown on the attached map and in the Management Plan for the Civic Center CBD* (hereafter "Plan").
- 2. We are or represent the persons and/or entities that would be obligated to pay the special assessments for the services, improvements and activities as described in the Plan. If the proposed District is established by the Board of Supervisors following the ballot election and public hearing, assessments would be collected for the first 15 years (July 1, 2019 June 30, 2034). Expenditure of those collected assessments for up to 6 months after the end of the assessment collection period (December 31, 2034), at which point the District would terminate if not renewed.
- 3. We petition the Board of Supervisors to initiate special assessment district proceedings in accordance with applicable state and local laws (California Streets and Highways Code Sections 36600 et sq. "Property and Business Improvement District Law of 1994" as augmented by the City and County of San Francisco Business and Tax Regulation Code Article 15 "Business Improvement District Procedure Code").
- 4. We understand that upon receipt of this petition signed by property owners (or authorized representative of property owners) who will pay more than thirty percent (30%) of the proposed assessments, the Board of Supervisors may initiate proceedings to renew and expand the District. These proceedings will include balloting of property owners under which majority of weighted property owners who return a ballot may authorize the Board of Supervisors to renew and expand the District. This petition does not represent a final decision.

APN	Parcel Address (if known)		Parcel Assessment	Parcel %
0814 -001	69 POLK ST		\$8,524.51	0.26%
0814 -016	131-135 HAYES ST		\$3,557.65	0.11%
0814 -021	125 HAYES ST		\$4,688.60	0.14%
		Totals:	\$16,770.76	0.52%
	ition the Board of Supervisors to initiate spenot petition the Board of Supervisors to initia	•		
		•		
		•		
		•		·
No, I do r		•		
No, I do r	not petition the Board of Supervisors to initia	•	ment proceedings. $\frac{A/I/I9}{}$	
No, I do n	not petition the Board of Supervisors to initia	ite special assess	ment proceedings. A/I/19 Date	ALDFUND, CON

PLEASE RETURN BY APRIL 12, 2019 TO:

Civic Center Community Benefit District 901 Market Street, Suite 490 San Francisco, CA 94103 Email: info@sfciviccenter.org

- 1. We are the owner(s) of property, or are authorized to represent the owner(s), within the proposed special assessment district to be named the "Civic Center Community Benefit District" (hereafter "Civic Center CBD" or "District"), the boundaries of which are shown on the attached map and in the Management Plan for the Civic Center CBD* (hereafter "Plan").
- 2. We are or represent the persons and/or entities that would be obligated to pay the special assessments for the services, improvements and activities as described in the Plan. If the proposed District is established by the Board of Supervisors following the ballot election and public hearing, assessments would be collected for the first 15 years (July 1, 2019 June 30, 2034). Expenditure of those collected assessments for up to 6 months after the end of the assessment collection period (December 31, 2034), at which point the District would terminate if not renewed.
- 3. We petition the Board of Supervisors to initiate special assessment district proceedings in accordance with applicable state and local laws (California Streets and Highways Code Sections 36600 et sq. "Property and Business Improvement District Law of 1994" as augmented by the City and County of San Francisco Business and Tax Regulation Code Article 15 "Business Improvement District Procedure Code").
- 4. We understand that upon receipt of this petition signed by property owners (or authorized representative of property owners) who will pay more than thirty percent (30%) of the proposed assessments, the Board of Supervisors may initiate proceedings to renew and expand the District. These proceedings will include balloting of property owners under which majority of weighted property owners who return a ballot may authorize the Board of Supervisors to renew and expand the District. This petition does not represent a final decision.

Legal Owner: EN	MERALD POLK LLC					
APN	Parcel Address (if known)		Parcel Assessment		Parcel·%	
0811 -031	101 POLK ST		\$16,154.38		0.50%	
		Totals:	\$16,154.38		0,50%	٠.
<u></u>	etition the Board of Supervisors to initiate spec not petition the Board of Supervisors to initia					
	The petition and a graph man to make			. •		ű
57.	10		4/1/2019			
Signature of Owr	ner or Authorized Representative		Date			-
	2986 FOR CHERRIS POLICY LL		r C EMERALDFUN			

PLEASE RETURN BY APRIL 12, 2019 TO:

Civic Center Community Benefit District 901 Market Street, Suite 490 San Francisco, CA 94103 Email: info@sfciviccenter.org



- 1. We are the owner(s) of property, or are authorized to represent the owner(s), within the proposed special assessment district to be named the "Civic Center Community Benefit District" (hereafter "Civic Center CBD" or "District"), the boundaries of which are shown on the attached map and in the Management Plan for the Civic Center CBD* (hereafter "Plan").
- 2. We are or represent the persons and/or entities that would be obligated to pay the special assessments for the services, improvements and activities as described in the Plan. If the proposed District is established by the Board of Supervisors following the ballot election and public hearing, assessments would be collected for the first 15 years (July 1, 2019 June 30, 2034). Expenditure of those collected assessments for up to 6 months after the end of the assessment collection period (December 31, 2034), at which point the District would terminate if not renewed.
- 3. We petition the Board of Supervisors to initiate special assessment district proceedings in accordance with applicable state and local laws (California Streets and Highways Code Sections 36600 et sq. "Property and Business Improvement District Law of 1994" as augmented by the City and County of San Francisco Business and Tax Regulation Code Article 15 "Business Improvement District Procedure Code").
- 4. We understand that upon receipt of this petition signed by property owners (or authorized representative of property owners) who will pay more than thirty percent (30%) of the proposed assessments, the Board of Supervisors may initiate proceedings to renew and expand the District. These proceedings will include balloting of property owners under which majority of weighted property owners who return a ballot may authorize the Board of Supervisors to renew and expand the District. This petition does not represent a final decision.

Legal Owner: SA	N FRANCISCO BARBARA APARTMEN		
APN	Parcel Address (if known)	Parcel Assessment Parcel %	
0767 -008	580 MCALLISTER ST	\$12,286.94 0.38%	
		•	
		Totals: \$12,286.94 0.38%	
	ntition the Board of Supervisors to initiate sp		
Signature of Owr	ner or Authorized Representative	4-27-/9 Date	
Sara	a Flynn	Sara Oflynnian com	

PLEASE RETURN BY APRIL 12, 2019 TO:

Civic Center Community Benefit District 901 Market Street, Suite 490 San Francisco, CA 94103 Fmail: info@sfciviccenter.org

Email: info@sfciviccenter.org

- 1. We are the owner(s) of property, or are authorized to represent the owner(s), within the proposed special assessment district to be named the "Civic Center Community Benefit District" (hereafter "Civic Center CBD" or "District"), the boundaries of which are shown on the attached map and in the Management Plan for the Civic Center CBD* (hereafter "Plan").
- 2. We are or represent the persons and/or entities that would be obligated to pay the special assessments for the services, improvements and activities as described in the Plan. If the proposed District is established by the Board of Supervisors following the ballot election and public hearing, assessments would be collected for the first 15 years (July 1, 2019 June 30, 2034). Expenditure of those collected assessments for up to 6 months after the end of the assessment collection period (December 31, 2034), at which point the District would terminate if not renewed.
- 3. We petition the Board of Supervisors to initiate special assessment district proceedings in accordance with applicable state and local laws (California Streets and Highways Code Sections 36600 et sq. "Property and Business Improvement District Law of 1994" as augmented by the City and County of San Francisco Business and Tax Regulation Code Article 15 "Business Improvement District Procedure Code").
- 4. We understand that upon receipt of this petition signed by property owners (or authorized representative of property owners) who will pay more than thirty percent (30%) of the proposed assessments, the Board of Supervisors may initiate proceedings to renew and expand the District. These proceedings will include balloting of property owners under which majority of weighted property owners who return a ballot may authorize the Board of Supervisors to renew and expand the District. This petition does not represent a final decision.

Legal Owner: 507	7 POLK STREET LLC			•
APN	Parcel Address (if known)	•	Parcel Assessment	Parcel %
0763 -002	507 POLK ST		\$8,047.92	0.25%
•				
	•	Totals:	\$8,047.92	0.25%
Yes, I per	tition the Board of Supervisors to initiate	special assessment p	proceedings.	
No, I do	not petition the Board of Supervisors to in	nitiate special assess	ment proceedings.	
\ W	A Abo Ma		4/1/19	
Signature of Own	er of Authorized Representative		Date *	
				•

PLEASE RETURN BY APRIL 12, 2019 TO:

Civic Center Community Benefit District 901 Market Street, Suite 490 San Francisco, CA 94103 Email: info@sfciviccenter.org

- 1. We are the owner(s) of property, or are authorized to represent the owner(s), within the proposed special assessment district to be named the "Civic Center Community Benefit District" (hereafter "Civic Center CBD" or "District"), the boundaries of which are shown on the attached map and in the Management Plan for the Civic Center CBD* (hereafter "Plan").
- 2. We are or represent the persons and/or entities that would be obligated to pay the special assessments for the services, improvements and activities as described in the Plan. If the proposed District is established by the Board of Supervisors following the ballot election and public hearing, assessments would be collected for the first 15 years (July 1, 2019 June 30, 2034). Expenditure of those collected assessments for up to 6 months after the end of the assessment collection period (December 31, 2034), at which point the District would terminate if not renewed.
- 3. We petition the Board of Supervisors to initiate special assessment district proceedings in accordance with applicable state and local laws (California Streets and Highways Code Sections 36600 et sq. "Property and Business Improvement District Law of 1994" as augmented by the City and County of San Francisco Business and Tax Regulation Code Article 15 "Business Improvement District Procedure Code").
- 4. We understand that upon receipt of this petition signed by property owners (or authorized representative of property owners) who will pay more than thirty percent (30%) of the proposed assessments, the Board of Supervisors may initiate proceedings to renew and expand the District. These proceedings will include balloting of property owners under which majority of weighted property owners who return a ballot may authorize the Board of Supervisors to renew and expand the District. This petition does not represent a final decision.

APN	Parcel Address (if known)		Parcel Assessment	Parcel 9
0809 -012	368-370 HAYES ST		\$1,577.27	0.05%
0809 -021	372-398 HAYES ST		\$6,410.32	0.20%
		Totals:	\$7,987.59	0.25%
P				
V /	Ine This on		4-23-19	·

PLEASE RETURN BY APRIL 12, 2019 TO:

Civic Center Community Benefit District 901 Market Street, Suite 490 San Francisco, CA 94103 Email: info@sfciviccenter.org

- 1. We are the owner(s) of property, or are authorized to represent the owner(s), within the proposed special assessment district to be named the "Civic Center Community Benefit District" (hereafter "Civic Center CBD" or "District"), the boundaries of which are shown on the attached map and in the Management Plan for the Civic Center CBD* (hereafter "Plan").
- 2. We are or represent the persons and/or entities that would be obligated to pay the special assessments for the services, improvements and activities as described in the Plan. If the proposed District is established by the Board of Supervisors following the ballot election and public hearing, assessments would be collected for the first 15 years (July 1, 2019 June 30, 2034). Expenditure of those collected assessments for up to 6 months after the end of the assessment collection period (December 31, 2034), at which point the District would terminate if not renewed.
- 3. We petition the Board of Supervisors to initiate special assessment district proceedings in accordance with applicable state and local laws (California Streets and Highways Code Sections 36600 et sq. "Property and Business Improvement District Law of 1994" as augmented by the City and County of San Francisco Business and Tax Regulation Code Article 15 "Business Improvement District Procedure Code").
- 4. We understand that upon receipt of this petition signed by property owners (or authorized representative of property owners) who will pay more than thirty percent (30%) of the proposed assessments, the Board of Supervisors may initiate proceedings to renew and expand the District. These proceedings will include balloting of property owners under which majority of weighted property owners who return a ballot may authorize the Board of Supervisors to renew and expand the District. This petition does not represent a final decision.

Legal Owner: SAI	N FRANCISCO CONSERVATORY OF		•	
APN	Parcel Address (if known)		Parcel Assessment	Parcel %
0834 -027	70 OAK ST		\$8,049.37	0.25%
•			•	
		Totals:	\$8,049.37	0.25%
				With the second
Yes, I pe	tition the Board of Supervisors to initiate sp	ecial assessment	proceedings.	
	•			
No, I do	not petition the Board of Supervisors to init	iate special asses:	sment proceedings.	i

X.M.			3/28/19	
Signature of Own	ner or Authorized Representative		Date	
Kathing	Wittenages	_4	15 503 62	223
Daint Name of O	unar or Authorized Depresentative	Danras	antativa Contact Dhane and	Fil:

PLEASE RETURN BY APRIL 12, 2019 TO:

Civic Center Community Benefit District 901 Market Street, Suite 490 San Francisco, CA 94103 Email: info@sfciviccenter.org

- 1. We are the owner(s) of property, or are authorized to represent the owner(s), within the proposed special assessment district to be named the "Civic Center Community Benefit District" (hereafter "Civic Center CBD" or "District"), the boundaries of which are shown on the attached map and in the Management Plan for the Civic Center CBD* (hereafter "Plan").
- 2. We are or represent the persons and/or entities that would be obligated to pay the special assessments for the services, improvements and activities as described in the Plan. If the proposed District is established by the Board of Supervisors following the ballot election and public hearing, assessments would be collected for the first 15 years (July 1, 2019 June 30, 2034). Expenditure of those collected assessments for up to 6 months after the end of the assessment collection period (December 31, 2034), at which point the District would terminate if not renewed.
- **3.** We petition the Board of Supervisors to initiate special assessment district proceedings in accordance with applicable state and local laws (California Streets and Highways Code Sections 36600 et sq. "Property and Business Improvement District Law of 1994" as augmented by the City and County of San Francisco Business and Tax Regulation Code Article 15 "Business Improvement District Procedure Code").
- 4. We understand that upon receipt of this petition signed by property owners (or authorized representative of property owners) who will pay more than thirty percent (30%) of the proposed assessments, the Board of Supervisors may initiate proceedings to renew and expand the District. These proceedings will include balloting of property owners under which majority of weighted property owners who return a ballot may authorize the Board of Supervisors to renew and expand the District. This petition does not represent a final decision.

APN ·	Parcel Address (if known)	Parcel Assessment	Parcel %
0792 -031	455 FRANKLIN ST	\$8,071.98	0.25%
	•		
		Totals: \$8,071.98	0.25%
No, I do i	not petition the Board of Supervisors to initiat	e special assessment proceedings.	
1	2	2/2/2019	
		3/21/2019	
•	er or Authorized Representative	Date	
•	er or Authorized Representative on Mohr, CFO SF B4,	Date	6590

PLEASE RETURN BY APRIL 12, 2019 TO:

Civic Center Community Benefit District 901 Market Street, Suite 490 San Francisco, CA 94103 Email: info@sfciviccenter.org

- 1. We are the owner(s) of property, or are authorized to represent the owner(s), within the proposed special assessment district to be named the "Civic Center Community Benefit District" (hereafter "Civic Center CBD" or "District"); the boundaries of which are shown on the attached map and in the Management Plan for the Civic Center CBD* (hereafter "Plan").
- 2. We are or represent the persons and/or entities that would be obligated to pay the special assessments for the services, improvements and activities as described in the Plan. If the proposed District is established by the Board of Supervisors following the ballot election and public hearing, assessments would be collected for the first 15 years (July 1, 2019 – June 30, 2034). Expenditure of those collected assessments for up to 6 months after the end of the assessment collection period (December 31, 2034), at which point the District would terminate if not renewed.
- 3. We petition the Board of Supervisors to initiate special assessment district proceedings in accordance with applicable state and local laws (California Streets and Highways Code Sections 36600 et sq. "Property and Business Improvement District Law of 1994" as augmented by the City and County of San Francisco Business and Tax Regulation Code Article 15 "Business Improvement District Procedure Code").
- 4. We understand that upon receipt of this petition signed by property owners (or authorized representative of property owners) who will pay more than thirty percent (30%) of the proposed assessments, the Board of Supervisors may initiate proceedings to renew and expand the District. These proceedings will include balloting of property owners under which majority of weighted property owners who return a ballot may authorize the Board of Supervisors to renew and expand the District. This petition does not represent a final decision

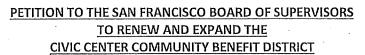
Legal Owner M&B DEVELOPMENT 1170 MARKET Parcel Address (if known) APN Parcel Assessment Parcel % 0351 -051 1170 MARKET ST \$6,651.91 0.21% Totals: \$6,651.91 0.21% Yes, I petition the Board of Supervisors to initiate special assessment proceedings. No, I do not petition the Board of Supervisors to initiate special assessment proceedings. ignature of Owner or Authorized Representative 415-986.0735 416 G. MARDIKIAN

Print Name of Owner or Authorized Representative

Representative Contact Phone or Email

PLEASE RETURN BY APRIL 12, 2019 TO:

Civic Center Community Benefit District 901 Market Street, Suite 490 San Francisco, CA 94103 Email: info@sfciviccenter.org





- 1. We are the owner(s) of property, or are authorized to represent the owner(s), within the proposed special assessment district to be named the "Civic Center Community Benefit District" (hereafter "Civic Center CBD" or "District"), the boundaries of which are shown on the attached map and in the Management Plan for the Civic Center CBD* (hereafter "Plan").
- 2. We are or represent the persons and/or entities that would be obligated to pay the special assessments for the services, improvements and activities as described in the Plan. If the proposed District is established by the Board of Supervisors following the ballot election and public hearing, assessments would be collected for the first 15 years (July 1, 2019 June 30, 2034). Expenditure of those collected assessments for up to 6 months after the end of the assessment collection period (December 31, 2034), at which point the District would terminate if not renewed.
- 3. We petition the Board of Supervisors to initiate special assessment district proceedings in accordance with applicable state and local laws (California Streets and Highways Code Sections 36600 et sq. "Property and Business Improvement District Law of 1994" as augmented by the City and County of San Francisco Business and Tax Regulation Code Article 15 "Business Improvement District Procedure Code").
- 4. We understand that upon receipt of this petition signed by property owners (or authorized representative of property owners) who will pay more than thirty percent (30%) of the proposed assessments, the Board of Supervisors may initiate proceedings to renew and expand the District. These proceedings will include balloting of property owners under which majority of weighted property owners who return a ballot may authorize the Board of Supervisors to renew and expand the District. This petition does not represent a final decision.

Legal Owner: BAF	RBARA ARNSTEIN 2016 REVOC TR			
APN	Parcel Address (if known)		Parcel Assessment	Parcel %
0785 -013	650 GOUGH ST		\$5,884.74	0.18%
		Totals:	\$5,884.74	0.18%
生	ition the Board of Supervisors to initiate s			
Signature of Own	er or Authorized Representative		4-22-19 Date	
Dara Print Name of Ou	Flynn Iner Gr Authorized Representative		CV a Of Jun M	

PLEASE RETURN BY APRIL 12, 2019 TO:

Civic Center Community Benefit District 901 Market Street, Suite 490 San Francisco, CA 94103 Email: info@sfciviccenter.org

- 1. We are the owner(s) of property, or are authorized to represent the owner(s), within the proposed special assessment district to be named the "Civic Center Community Benefit District" (hereafter "Civic Center CBD" or "District"), the boundaries of which are shown on the attached map and in the Management Plan for the Civic Center CBD* (hereafter "Plan").
- 2. We are or represent the persons and/or entities that would be obligated to pay the special assessments for the services, improvements and activities as described in the Plan. If the proposed District is established by the Board of Supervisors following the ballot election and public hearing, assessments would be collected for the first 15 years (July 1, 2019 June 30, 2034). Expenditure of those collected assessments for up to 6 months after the end of the assessment collection period (December 31, 2034), at which point the District would terminate if not renewed.
- 3. We petition the Board of Supervisors to initiate special assessment district proceedings in accordance with applicable state and local laws (California Streets and Highways Code Sections 36600 et sq. "Property and Business Improvement District Law of 1994" as augmented by the City and County of San Francisco Business and Tax Regulation Code Article 15 "Business Improvement District Procedure Code").
- 4. We understand that upon receipt of this petition signed by property owners (or authorized representative of property owners) who will pay more than thirty percent (30%) of the proposed assessments, the Board of Supervisors may initiate proceedings to renew and expand the District. These proceedings will include balloting of property owners under which majority of weighted property owners who return a ballot may authorize the Board of Supervisors to renew and expand the District. This petition does not represent a final decision.

Legal Owner: SF I	BOARD OF REALTORS		
APN	Parcel Address (if known)	Parcel Assessment	Parcel %
0809 -001	301 GROVE ST	\$3,833.01	0.12%
,			
		Totals: \$3,833.01	0.12%
No, I do	not petition the Board of Supervisors to initi	ate special assessment proceedings.	
			· · · · · · · · · · · · · · · · · · ·
Carried Marie Control		4-11-	10.
Signature of Own	er or Authorized Representative		
			•
Walter B	aczkowski	2= (415)431-8	3500
D. Cat Name of Ou	un an Authorized Bennegantative	Banyasantativa Cantast Dhana	ar Fil

PLEASE RETURN BY APRIL 12, 2019 TO:

Civic Center Community Benefit District 901 Market Street, Suite 490 San Francisco, CA 94103 Email: info@sfciviccenter.org

- 1. We are the owner(s) of property, or are authorized to represent the owner(s), within the proposed special assessment district to be named the "Civic Center Community Benefit District" (hereafter "Civic Center CBD" or "District"), the boundaries of which are shown on the attached map and in the Management Plan for the Civic Center CBD* (hereafter "Plan").
- 2. We are or represent the persons and/or entities that would be obligated to pay the special assessments for the services, improvements and activities as described in the Plan. If the proposed District is established by the Board of Supervisors following the ballot election and public hearing, assessments would be collected for the first 15 years (July 1, 2019 June 30, 2034). Expenditure of those collected assessments for up to 6 months after the end of the assessment collection period (December 31, 2034), at which point the District would terminate if not renewed.
- 3. We petition the Board of Supervisors to initiate special assessment district proceedings in accordance with applicable state and local laws (California Streets and Highways Code Sections 36600 et sq. "Property and Business Improvement District Law of 1994" as augmented by the City and County of San Francisco Business and Tax Regulation Code Article 15 "Business Improvement District Procedure Code").
- 4. We understand that upon receipt of this petition signed by property owners (or authorized representative of property owners) who will pay more than thirty percent (30%) of the proposed assessments, the Board of Supervisors may initiate proceedings to renew and expand the District. These proceedings will include balloting of property owners under which majority of weighted property owners who return a ballot may authorize the Board of Supervisors to renew and expand the District. This petition does not represent a final decision.

APN	Parcel Address (if known)		Parcel Assessment	Parcel %
0809 -005	320-322 HAYES ST	,	\$1,611.01	0.05%
0809 -006	324-328 HAYES ST		\$1,688.39	0.05%
		Totals:	\$3,299.40	0.10%
	on the Board of Supervisors to initiate spo t petition the Board of Supervisors to initi			
7				
No, I do no		iate special assess		

PLEASE RETURN BY APRIL 12, 2019 TO:

Civic Center Community Benefit District 901 Market Street, Suite 490 San Francisco, CA 94103 Email: info@sfciviccenter.org

- 1. We are the owner(s) of property, or are authorized to represent the owner(s), within the proposed special assessment district to be named the "Civic Center Community Benefit District" (hereafter "Civic Center CBD" or "District"), the boundaries of which are shown on the attached map and in the Management Plan for the Civic Center CBD* (hereafter "Plan").
- 2. We are or represent the persons and/or entities that would be obligated to pay the special assessments for the services, improvements and activities as described in the Plan. If the proposed District is established by the Board of Supervisors following the ballot election and public hearing, assessments would be collected for the first 15 years (July 1, 2019 June 30, 2034). Expenditure of those collected assessments for up to 6 months after the end of the assessment collection period (December 31, 2034), at which point the District would terminate if not renewed.
- 3. We petition the Board of Supervisors to initiate special assessment district proceedings in accordance with applicable state and local laws (California Streets and Highways Code Sections 36600 et sq. "Property and Business Improvement District Law of 1994" as augmented by the City and County of San Francisco Business and Tax Regulation Code Article 15 "Business Improvement District Procedure Code").
- 4. We understand that upon receipt of this petition signed by property owners (or authorized representative of property owners) who will pay more than thirty percent (30%) of the proposed assessments, the Board of Supervisors may initiate proceedings to renew and expand the District. These proceedings will include balloting of property owners under which majority of weighted property owners who return a ballot may authorize the Board of Supervisors to renew and expand the District. This petition does not represent a final decision.

Legal Owner: SU	RVIVORS IRUSI		
APN	Parcel Address (if known)	Parcel Assessment	Parcel %
0792 -003	300 GROVE ST	\$2,991.44	0.09%
		Totals: \$2,991.44	0.09%
	tition the Board of Supervisors to initiate sp	•	
- Lent V	h Alas	4-8-14 Date	
Signature of Own	er or Authorized Representative	Date	
Print Name of Ov	vner or Authorized Representative	Representative Contact Phone or Em	nail

PLEASE RETURN BY APRIL 12, 2019 TO:

Civic Center Community Benefit District 901 Market Street, Suite 490 San Francisco, CA 94103 Email: info@sfciviccenter.org

- 1. We are the owner(s) of property, or are authorized to represent the owner(s), within the proposed special assessment district to be named the "Civic Center CBD" or "District"), the boundaries of which are shown on the attached map and in the Management Plan for the Civic Center CBD* (hereafter "Plan").
- 2. We are or represent the persons and/or entities that would be obligated to pay the special assessments for the services, improvements and activities as described in the Plan. If the proposed District is established by the Board of Supervisors following the ballot election and public hearing, assessments would be collected for the first 15 years (July 1, 2019 June 30, 2034). Expenditure of those collected assessments for up to 6 months after the end of the assessment collection period (December 31, 2034), at which point the District would terminate if not renewed.
- 3. We petition the Board of Supervisors to initiate special assessment district proceedings in accordance with applicable state and local laws (California Streets and Highways Code Sections 36600 et sq. "Property and Business Improvement District Law of 1994" as augmented by the City and County of San Francisco Business and Tax Regulation Code Article 15 "Business Improvement District Procedure Code").
- **4.** We understand that upon receipt of this petition signed by property owners (or authorized representative of property owners) who will pay more than thirty percent (30%) of the proposed assessments, the Board of Supervisors may initiate proceedings to renew and expand the District. These proceedings will include balloting of property owners under which majority of weighted property owners who return a ballot may authorize the Board of Supervisors to renew and expand the District. This petition does not represent a final decision.

Yes, I petition the Board of Supervisors to initiate special assessment proceedings. No, I do not petition the Board of Supervisors to initiate special assessment proceedings. Additional and the Board of Supervisors to initiate special assessment proceedings. Date	\PN	Parcel Address (if known)			Parcel Assessment	Parcel %
Yes, I petition the Board of Supervisors to initiate special assessment proceedings. No, I do not petition the Board of Supervisors to initiate special assessment proceedings. January Signature of Owner or Authorized Representative Date	0837 -014	182-198 GOUGH ST	•		\$2,815.86	0.09%
Yes, I petition the Board of Supervisors to initiate special assessment proceedings. No, I do not petition the Board of Supervisors to initiate special assessment proceedings. Additional and the Board of Supervisors to initiate special assessment proceedings. Bignature of Owner or Authorized Representative Date				Totals	¢2 01E 0C	0.09%
No, I do not petition the Board of Supervisors to initiate special assessment proceedings.					• •	
Signature of Owner or Authorized Representative Date					•	
	No, I do					
	No, I do					
	No, I do					
a	No, I do					
15-730-5250 XEALAUSTUS. HURSCH SCHURCHER AN COM		not petition the Board of Supervisors to			ment proceedings.	

PLEASE RETURN BY APRIL 12, 2019 TO:

Representative Contact Phone or Email

Print Name of Owner or Authorized Representative

Civic Center Community Benefit District 901 Market Street, Suite 490 San Francisco, CA 94103 Email: info@sfciviccenter.org

- 1. We are the owner(s) of property, or are authorized to represent the owner(s), within the proposed special assessment district to be named the "Civic Center Community Benefit District" (hereafter "Civic Center CBD" or "District"), the boundaries of which are shown on the attached map and in the Management Plan for the Civic Center CBD* (hereafter "Plan").
- 2. We are or represent the persons and/or entities that would be obligated to pay the special assessments for the services, improvements and activities as described in the Plan. If the proposed District is established by the Board of Supervisors following the ballot election and public hearing, assessments would be collected for the first 15 years (July 1, 2019 June 30, 2034). Expenditure of those collected assessments for up to 6 months after the end of the assessment collection period (December 31, 2034), at which point the District would terminate if not renewed.
- 3. We petition the Board of Supervisors to initiate special assessment district proceedings in accordance with applicable state and local laws (California Streets and Highways Code Sections 36600 et sq. "Property and Business Improvement District Law of 1994" as augmented by the City and County of San Francisco Business and Tax Regulation Code Article 15 "Business Improvement District Procedure Code").
- **4.** We understand that upon receipt of this petition signed by property owners (or authorized representative of property owners) who will pay more than thirty percent (30%) of the proposed assessments, the Board of Supervisors may initiate proceedings to renew and expand the District. These proceedings will include balloting of property owners under which majority of weighted property owners who return a ballot may authorize the Board of Supervisors to renew and expand the District. This petition does not represent a final decision.

Legal Owner: ONE OAK OWNER LLC APN Parcel Address (if known) Parcel Assessment Parcel % 0836 -001 1500 MARKET ST \$1,761,12 0.05% 0836 -002 1510 MARKET ST \$1,053.09 0.03% 0836 -003 1520 MARKET ST \$1,128.86 0.03% \$3,925.17 0.12% 0836 -004 11 OAK ST 0836 -005 1540 MARKET ST \$6,814.20 0.21% Totals: \$14,662.88 0.05% Yes, I petition the Board of Supervisors to initiate special assessment proceedings. No, I do not petition the Board of Supervisors to initiate special assessment proceedings. Signature of Owner or Authorized Representative

PLEASE RETURN BY APRIL 12, 2019 TO:

Representative Contact Phone or Email

Civic Center Community Benefit District 901 Market Street, Suite 490 San Francisco, CA 94103

Email: info@sfciviccenter.org

- 1. We are the owner(s) of property, or are authorized to represent the owner(s), within the proposed special assessment district to be named the "Civic Center CBD" or "District"), the boundaries of which are shown on the attached map and in the Management Plan for the Civic Center CBD* (hereafter "Plan").
- 2. We are or represent the persons and/or entities that would be obligated to pay the special assessments for the services, improvements and activities as described in the Plan. If the proposed District is established by the Board of Supervisors following the ballot election and public hearing, assessments would be collected for the first 15 years (July 1, 2019 June 30, 2034). Expenditure of those collected assessments for up to 6 months after the end of the assessment collection period (December 31, 2034), at which point the District would terminate if not renewed.
- **3.** We petition the Board of Supervisors to initiate special assessment district proceedings in accordance with applicable state and local laws (California Streets and Highways Code Sections 36600 et sq. "Property and Business Improvement District Law of 1994" as augmented by the City and County of San Francisco Business and Tax Regulation Code Article 15 "Business Improvement District Procedure Code").
- 4. We understand that upon receipt of this petition signed by property owners (or authorized representative of property owners) who will pay more than thirty percent (30%) of the proposed assessments, the Board of Supervisors may initiate proceedings to renew and expand the District. These proceedings will include balloting of property owners under which majority of weighted property owners who return a ballot may authorize the Board of Supervisors to renew and expand the District. This petition does not represent a final decision.

\PN	Parcel Address (if known)		Parcel Assessment	Parcel %
)351 -037	35-37 FULTON ST		\$1,656.45	0.05%
		Totals:	\$1,656.45	0.05%
No, I do	not petition the Board of Supervisors to initia	ate special assess	ment proceedings.	
	1			
n. \$	noff		March 30,	2019
ignature of Own	moder of Authorized Representative		March 30,	2019
	Possoff The royal Authorized Representative Rossoff The royal Authorized Representative			2019

PLEASE RETURN BY APRIL 12, 2019 TO:

Civic Center Community Benefit District 901 Market Street, Suite 490 San Francisco, CA 94103 Email: info@sfciviccenter.org

- 1. We are the owner(s) of property, or are authorized to represent the owner(s), within the proposed special assessment district to be named the "Civic Center Community Benefit District" (hereafter "Civic Center CBD" or "District"), the boundaries of which are shown on the attached map and in the Management Plan for the Civic Center CBD* (hereafter "Plan").
- 2. We are or represent the persons and/or entities that would be obligated to pay the special assessments for the services, improvements and activities as described in the Plan. If the proposed District is established by the Board of Supervisors following the ballot election and public hearing, assessments would be collected for the first 15 years (July 1, 2019 June 30, 2034). Expenditure of those collected assessments for up to 6 months after the end of the assessment collection period (December 31, 2034), at which point the District would terminate if not renewed.
- 3. We petition the Board of Supervisors to initiate special assessment district proceedings in accordance with applicable state and local laws (California Streets and Highways Code Sections 36600 et sq. "Property and Business Improvement District Law of 1994" as augmented by the City and County of San Francisco Business and Tax Regulation Code Article 15 "Business Improvement District Procedure Code").
- 4. We understand that upon receipt of this petition signed by property owners (or authorized representative of property owners) who will pay more than thirty percent (30%) of the proposed assessments, the Board of Supervisors may initiate proceedings to renew and expand the District. These proceedings will include balloting of property owners under which majority of weighted property owners who return a ballot may authorize the Board of Supervisors to renew and expand the District. This petition does not represent a final decision.

APN	Parcel Address (if known)		Parcel Assessment	Parcel %
785 -090	388 FULTON ST 311	. ,	\$179.33	0.01%
		Totals:	\$179.33	0.01%
Yes, I pe	tition the Board of Supervisors to initiate sp	ecial assessment	proceedings.	
No, I do	not petition the Board of Supervisors to init	iate special assess	sment proceedings.	
			· -	
$\mathcal{O}V$		•		
SV	D		3-26-2019	7
Signature of Own	ner or Authorized Representative		3-26-201°	3
Signature of Owr	per or Authorized Representative			٦
Signature of Owr	per or Authorized Representative			

PLEASE RETURN BY APRIL 12, 2019 TO:

Civic Center Community Benefit District 901 Market Street, Suite 490 San Francisco, CA 94103 Email: info@sfciviccenter.org

- 1. We are the owner(s) of property, or are authorized to represent the owner(s), within the proposed special assessment district to be named the "Civic Center Community Benefit District" (hereafter "Civic Center CBD" or "District"), the boundaries of which are shown on the attached map and in the Management Plan for the Civic Center CBD* (hereafter "Plan").
- 2. We are or represent the persons and/or entities that would be obligated to pay the special assessments for the services, improvements and activities as described in the Plan. If the proposed District is established by the Board of Supervisors following the ballot election and public hearing, assessments would be collected for the first 15 years (July 1, 2019 June 30, 2034). Expenditure of those collected assessments for up to 6 months after the end of the assessment collection period (December 31, 2034), at which point the District would terminate if not renewed.
- **3.** We petition the Board of Supervisors to initiate special assessment district proceedings in accordance with applicable state and local laws (California Streets and Highways Code Sections 36600 et sq. "Property and Business Improvement District Law of 1994" as augmented by the City and County of San Francisco Business and Tax Regulation Code Article 15 "Business Improvement District Procedure Code").
- 4. We understand that upon receipt of this petition signed by property owners (or authorized representative of property owners) who will pay more than thirty percent (30%) of the proposed assessments, the Board of Supervisors may initiate proceedings to renew and expand the District. These proceedings will include balloting of property owners under which majority of weighted property owners who return a ballot may authorize the Board of Supervisors to renew and expand the District. This petition does not represent a final decision.

Legal Owner: CHA	RLES A LITZINGER TRUST	<u>`</u>		
APN	Parcel Address (if known)		Parcel Assessment	Parcel %
0809 -062	242 IVY ST		\$221.64	0.01%
		Totals:	\$221.64	0.01%
Processing 1	tion the Board of Supervisors to initiate speci ot petition the Board of Supervisors to initiat	•		
Manuel Signature of Owner	er or Authorized Representative	· · · · · · · · · · · · · · · · · · ·	03-20-	2019
Charle	es A-Litzinger	Repress	A	@ 201.COm

PLEASE RETURN BY APRIL 12, 2019 TO:

Civic Center Community Benefit District 901 Market Street, Suite 490 San Francisco, CA 94103 Email: info@sfciviccenter.org

- 1. We are the owner(s) of property, or are authorized to represent the owner(s), within the proposed special assessment district to be named the "Civic Center Community Benefit District" (hereafter "Civic Center CBD" or "District"), the boundaries of which are shown on the attached map and in the Management Plan for the Civic Center CBD* (hereafter "Plan").
- 2. We are or represent the persons and/or entities that would be obligated to pay the special assessments for the services, improvements and activities as described in the Plan. If the proposed District is established by the Board of Supervisors following the ballot election and public hearing, assessments would be collected for the first 15 years (July 1, 2019 June 30, 2034). Expenditure of those collected assessments for up to 6 months after the end of the assessment collection period (December 31, 2034), at which point the District would terminate if not renewed.
- 3. We petition the Board of Supervisors to initiate special assessment district proceedings in accordance with applicable state and local laws (California Streets and Highways Code Sections 36600 et sq. "Property and Business Improvement District Law of 1994" as augmented by the City and County of San Francisco Business and Tax Regulation Code Article 15 "Business Improvement District Procedure Code").
- 4. We understand that upon receipt of this petition signed by property owners (or authorized representative of property owners) who will pay more than thirty percent (30%) of the proposed assessments, the Board of Supervisors may initiate proceedings to renew and expand the District. These proceedings will include balloting of property owners under which majority of weighted property owners who return a ballot may authorize the Board of Supervisors to renew and expand the District. This petition does not represent a final decision.

Legal Owner: DW	ORMAN-LU 2012 TRUST			
APN	Parcel Address (if known)		Parcel Assessment	Parcel %
0768 -070	720 GOUGH ST 70		\$361.51	0.01%
		Totals:	\$361.51	0.01%
No, I do	not petition the Board of Supervisors to initia	ate special asses	ment proceedings.	
Co	unua X		3/21/19	
Signature of Own	er or Authorized Representative		Date	1
	orinna Lu	5	510-590-7245	corinna.t. 14
Print Name of Ov	vner or Authorized Representative	Repres	entative Contact Phone or E	mail

PLEASE RETURN BY APRIL 12, 2019 TO:

Civic Center Community Benefit District 901 Market Street, Suite 490 San Francisco, CA 94103 Email: info@sfciviccenter.org

- 1. We are the owner(s) of property, or are authorized to represent the owner(s), within the proposed special assessment district to be named the "Civic Center Community Benefit District" (hereafter "Civic Center CBD" or "District"), the boundaries of which are shown on the attached map and in the Management Plan for the Civic Center CBD* (hereafter "Plan").
- 2. We are or represent the persons and/or entities that would be obligated to pay the special assessments for the services, improvements and activities as described in the Plan. If the proposed District is established by the Board of Supervisors following the ballot election and public hearing, assessments would be collected for the first 15 years (July 1, 2019 June 30, 2034). Expenditure of those collected assessments for up to 6 months after the end of the assessment collection period (December 31, 2034), at which point the District would terminate if not renewed.
- 3. We petition the Board of Supervisors to initiate special assessment district proceedings in accordance with applicable state and local laws (California Streets and Highways Code Sections 36600 et sq. "Property and Business Improvement District Law of 1994" as augmented by the City and County of San Francisco Business and Tax Regulation Code Article 15 "Business Improvement District Procedure Code").
- 4. We understand that upon receipt of this petition signed by property owners (or authorized representative of property owners) who will pay more than thirty percent (30%) of the proposed assessments, the Board of Supervisors may initiate proceedings to renew and expand the District. These proceedings will include balloting of property owners under which majority of weighted property owners who return a ballot may authorize the Board of Supervisors to renew and expand the District. This petition does not represent a final decision.

Legal Owner: K	AGEL FAMILY TR OF 2001			
APN	Parcel Address (if known)		Parcel Assessment	Parcel %
0816 -093	233 FRANKLIN ST #407		\$293.21	0.01%
				•
		Totals:	\$293.21	0.01%
	petition the Board of Supervisors to initiate special on one petition the Board of Supervisors to initiate			
Signature of Oy	wher or Authorized Representative		$\frac{Z}{Z}$	/19
	Dwner or Authorized Representative	Donroe	HO john	kojel.net

PLEASE RETURN BY APRIL 12, 2019 TO:

Civic Center Community Benefit District 901 Market Street, Suite 490 San Francisco, CA 94103 Email: info@sfciviccenter.org

- 1. We are the owner(s) of property, or are authorized to represent the owner(s), within the proposed special assessment district to be named the "Civic Center Community Benefit District" (hereafter "Civic Center CBD" or "District"), the boundaries of which are shown on the attached map and in the Management Plan for the Civic Center CBD* (hereafter "Plan").
- 2. We are or represent the persons and/or entities that would be obligated to pay the special assessments for the services, improvements and activities as described in the Plan. If the proposed District is established by the Board of Supervisors following the ballot election and public hearing, assessments would be collected for the first 15 years (July 1, 2019 June 30, 2034). Expenditure of those collected assessments for up to 6 months after the end of the assessment collection period (December 31, 2034), at which point the District would terminate if not renewed.
- 3. We petition the Board of Supervisors to initiate special assessment district proceedings in accordance with applicable state and local laws (California Streets and Highways Code Sections 36600 et sq. "Property and Business Improvement District Law of 1994" as augmented by the City and County of San Francisco Business and Tax Regulation Code Article 15 "Business Improvement District Procedure Code").
- 4. We understand that upon receipt of this petition signed by property owners (or authorized representative of property owners) who will pay more than thirty percent (30%) of the proposed assessments, the Board of Supervisors may initiate proceedings to renew and expand the District. These proceedings will include balloting of property owners under which majority of weighted property owners who return a ballot may authorize the Board of Supervisors to renew and expand the District. This petition does not represent a final decision.

egal Owner: AL	BRECHT JOHN & HYUNJOO		,	
\PN	Parcel Address (if known)		Parcel Assessment	Parcel %
0834 -069	77 VAN NESS AVE #708		\$197.43	0.01%
			•	
	•	Totals:	\$197.43	0.01%
Yes, I pe	tition the Board of Supervisors to initiate sp	ecial assessment	proceedings.	
No, I do	not petition the Board of Supervisors to init	tiate special assess	sment proceedings.	
7/-/	2/-		_ / /:	
ACC			3/22/19	
Signature of Owr			-	
	ner or Authorized Representative		Pate	
4	ner or Authorized Representative			
John A	ner or Authorized Representative	jo	pate hotma	il. com

PLEASE RETURN BY APRIL 12, 2019 TO:

Civic Center Community Benefit District 901 Market Street, Suite 490 San Francisco, CA 94103 Email: info@sfciviccenter.org

- 1. We are the owner(s) of property, or are authorized to represent the owner(s), within the proposed special assessment district to be named the "Civic Center CBD" or "District"), the boundaries of which are shown on the attached map and in the Management Plan for the Civic Center CBD* (hereafter "Plan").
- 2. We are or represent the persons and/or entities that would be obligated to pay the special assessments for the services, improvements and activities as described in the Plan. If the proposed District is established by the Board of Supervisors following the ballot election and public hearing, assessments would be collected for the first 15 years (July 1, 2019 June 30, 2034). Expenditure of those collected assessments for up to 6 months after the end of the assessment collection period (December 31, 2034), at which point the District would terminate if not renewed.
- 3. We petition the Board of Supervisors to initiate special assessment district proceedings in accordance with applicable state and local laws (California Streets and Highways Code Sections 36600 et sq. "Property and Business Improvement District Law of 1994" as augmented by the City and County of San Francisco Business and Tax Regulation Code Article 15 "Business Improvement District Procedure Code").
- **4.** We understand that upon receipt of this petition signed by property owners (or authorized representative of property owners) who will pay more than thirty percent (30%) of the proposed assessments, the Board of Supervisors may initiate proceedings to renew and expand the District. These proceedings will include balloting of property owners under which majority of weighted property owners who return a ballot may authorize the Board of Supervisors to renew and expand the District. This petition does not represent a final decision.

Legal Owner: CO	OK MATTHEW & WILSON JOSEPH P			
APN	Parcel Address (if known)		Parcel Assessment	Parcel %
0837 -103	11 FRANKLIN ST 206		\$182.47	0.01%
٠.		Totals:	\$182.47	0.01%
Yes, I pet	ition the Board of Supervisors to initiate spe	ecial assessment	proceedings.	
No, I do	not petition the Board of Supervisors to initi	ate special assess	sment proceedings.	. •
Joseph	P. Wilsen		March 21,	2019
Signature of Own	er or Authorized Representative		Date	
Joseph	mer or Authorized Representative		josephpwils	or Email can

PLEASE RETURN BY APRIL 12, 2019 TO:

Civic Center Community Benefit District 901 Market Street, Suite 490 San Francisco, CA 94103 Email: info@sfciviccenter.org

- 1. We are the owner(s) of property, or are authorized to represent the owner(s), within the proposed special assessment district to be named the "Civic Center Community Benefit District" (hereafter "Civic Center CBD" or "District"), the boundaries of which are shown on the attached map and in the Management Plan for the Civic Center CBD* (hereafter "Plan").
- 2. We are or represent the persons and/or entities that would be obligated to pay the special assessments for the services, improvements and activities as described in the Plan. If the proposed District is established by the Board of Supervisors following the ballot election and public hearing, assessments would be collected for the first 15 years (July 1, 2019 – June 30, 2034). Expenditure of those collected assessments for up to 6 months after the end of the assessment collection period (December 31. 2034), at which point the District would terminate if not renewed.
- 3. We petition the Board of Supervisors to initiate special assessment district proceedings in accordance with applicable state and local laws (California Streets and Highways Code Sections 36600 et sq. "Property and Business Improvement District Law of 1994" as augmented by the City and County of San Francisco Business and Tax Regulation Code Article 15 "Business Improvement District Procedure Code").
- 4. We understand that upon receipt of this petition signed by property owners (or authorized representative of property owners) who will pay more than thirty percent (30%) of the proposed assessments, the Board of Supervisors may initiate proceedings to renew and expand the District. These proceedings will include balloting of property owners under which majority of weighted property owners who return a ballot may authorize the Board of Supervisors to renew and expand the District. This petition does not represent a final decision.

Legal Owner: MA	AZZA MARCUS W		•
APN	Parcel Address (if known)	Parcel Assessment	Parcel %
0351 -107	83 MCALLISTER ST 507	\$238.59	0.01%
		Totals: \$238.59	0.01%
No, I do	not petition the Board of Supervisors to init	ate special assessment proceedings.	
Signature of Own	ner or Authorized Representative	3/21/21 Date	019
ma	ark Marzo	markmarra	
Print Name of Ov	vner or Authorized Representative	Representative Contact Phone	or Email

PLEASE RETURN BY APRIL 12, 2019 TO:

Civic Center Community Benefit District 901 Market Street, Suite 490 San Francisco, CA 94103

Email: info@sfciviccenter.org

- 1. We are the owner(s) of property, or are authorized to represent the owner(s), within the proposed special assessment district to be named the "Civic Center Community Benefit District" (hereafter "Civic Center CBD" or "District"), the boundaries of which are shown on the attached map and in the Management Plan for the Civic Center CBD* (hereafter "Plan").
- 2. We are or represent the persons and/or entities that would be obligated to pay the special assessments for the services, improvements and activities as described in the Plan. If the proposed District is established by the Board of Supervisors following the ballot election and public hearing, assessments would be collected for the first 15 years (July 1, 2019 June 30, 2034). Expenditure of those collected assessments for up to 6 months after the end of the assessment collection period (December 31, 2034), at which point the District would terminate if not renewed.
- 3. We petition the Board of Supervisors to initiate special assessment district proceedings in accordance with applicable state and local laws (California Streets and Highways Code Sections 36600 et sq. "Property and Business Improvement District Law of 1994" as augmented by the City and County of San Francisco Business and Tax Regulation Code Article 15 "Business Improvement District Procedure Code").
- 4. We understand that upon receipt of this petition signed by property owners (or authorized representative of property owners) who will pay more than thirty percent (30%) of the proposed assessments, the Board of Supervisors may initiate proceedings to renew and expand the District. These proceedings will include balloting of property owners under which majority of weighted property owners who return a ballot may authorize the Board of Supervisors to renew and expand the District. This petition does not represent a final decision.

Legal Ówner: LA	COE RUDOLPH S & HAMMETT MARG	· '	
APN	Parcel Address (if known)	Parcel Assessment	Parcel %
0768 -032	785 GOLDEN GATE AVE 402	\$266.96	0.01%
•		Totals: \$266.96	0.01%
	not petition the Board of Supervisors to initia		
andelon	1 O Arne	7-21-200	19
Signature of Own	er or Authorized Representative	Date	
RUDO	PHS. LACOE	707 280	9434
Print Name of Ov	vner or Authorized Representative	Representative Contact Phone of	or Email

PLEASE RETURN BY APRIL 12, 2019 TO:

Civic Center Community Benefit District 901 Market Street, Suite 490 San Francisco, CA 94103 Email: info@sfciviccenter.org

- 1. We are the owner(s) of property, or are authorized to represent the owner(s), within the proposed special assessment district to be named the "Civic Center Community Benefit District" (hereafter "Civic Center CBD" or "District"), the boundaries of which are shown on the attached map and in the Management Plan for the Civic Center CBD* (hereafter "Plan").
- 2. We are or represent the persons and/or entities that would be obligated to pay the special assessments for the services, improvements and activities as described in the Plan. If the proposed District is established by the Board of Supervisors following the ballot election and public hearing, assessments would be collected for the first 15 years (July 1, 2019 June 30, 2034). Expenditure of those collected assessments for up to 6 months after the end of the assessment collection period (December 31, 2034), at which point the District would terminate if not renewed.
- 3. We petition the Board of Supervisors to initiate special assessment district proceedings in accordance with applicable state and local laws (California Streets and Highways Code Sections 36600 et sq. "Property and Business Improvement District Law of 1994" as augmented by the City and County of San Francisco Business and Tax Regulation Code Article 15 "Business Improvement District Procedure Code").
- 4. We understand that upon receipt of this petition signed by property owners (or authorized representative of property owners) who will pay more than thirty percent (30%) of the proposed assessments, the Board of Supervisors may initiate proceedings to renew and expand the District. These proceedings will include balloting of property owners under which majority of weighted property owners who return a ballot may authorize the Board of Supervisors to renew and expand the District. This petition does not represent a final decision.

Legal Owner: TZE\	YUN D YIP LVG TRUST		
APN	Parcel Address (if known)	Parcel Assessment	Parcel %
0854 -047	55 PAGE ST 327	\$169.80	0.01%
		•	
		Totals: \$169.80	0.01%
No, I do n	ot petition the Board of Supervisors to initi	ate special assessment proceedings.	·
	1 A C	4/6/19	
Signature of Owne	r or Authorized Representative	Date	
TRY	un Sit		
Drint Nama of Our	nor or Authorized Depresentative	Panracantativa Contact Phone or Fr	mail

PLEASE RETURN BY APRIL 12, 2019 TO:

Civic Center Community Benefit District 901 Market Street, Suite 490 San Francisco, CA 94103 Email: info@sfciviccenter.org

- 1. We are the owner(s) of property, or are authorized to represent the owner(s), within the proposed special assessment district to be named the "Civic Center Community Benefit District" (hereafter "Civic Center CBD" or "District"), the boundaries of which are shown on the attached map and in the Management Plan for the Civic Center CBD* (hereafter "Plan").
- 2. We are or represent the persons and/or entities that would be obligated to pay the special assessments for the services, improvements and activities as described in the Plan. If the proposed District is established by the Board of Supervisors following the ballot election and public hearing, assessments would be collected for the first 15 years (July 1, 2019 June 30, 2034). Expenditure of those collected assessments for up to 6 months after the end of the assessment collection period (December 31, 2034), at which point the District would terminate if not renewed.
- 3. We petition the Board of Supervisors to initiate special assessment district proceedings in accordance with applicable state and local laws (California Streets and Highways Code Sections 36600 et sq. "Property and Business Improvement District Law of 1994" as augmented by the City and County of San Francisco Business and Tax Regulation Code Article 15 "Business Improvement District Procedure Code").
- 4. We understand that upon receipt of this petition signed by property owners (or authorized representative of property owners) who will pay more than thirty percent (30%) of the proposed assessments, the Board of Supervisors may initiate proceedings to renew and expand the District. These proceedings will include balloting of property owners under which majority of weighted property owners who return a ballot may authorize the Board of Supervisors to renew and expand the District. This petition does not represent a final decision.

APN	Parcel Address (if known)		Parcel Assessment	Parcel %
0785 -081	388 FULTON ST 302		\$195.66	0.01%
		Totals:	\$195.66	0.01%
Yes, I per	tition the Board of Supervisors to initiate spe	cial assessment i	proceedings.	
			0	
	not petition the Board of Supervisors to initi	•	•	
		•	•	
		•	•	
No, I do		•	•	

PLEASE RETURN BY APRIL 12, 2019 TO:

Representative Contact Phone or Email

Print Name of Owner or Authorized Representative

Civic Center Community Benefit District 901 Market Street, Suite 490 San Francisco, CA 94103 Email: info@sfciviccenter.org

- 1. We are the owner(s) of property, or are authorized to represent the owner(s), within the proposed special assessment district to be named the "Civic Center Community Benefit District" (hereafter "Civic Center CBD" or "District"), the boundaries of which are shown on the attached map and in the Management Plan for the Civic Center CBD* (hereafter "Plan").
- 2. We are or represent the persons and/or entities that would be obligated to pay the special assessments for the services, improvements and activities as described in the Plan. If the proposed District is established by the Board of Supervisors following the ballot election and public hearing, assessments would be collected for the first 15 years (July 1, 2019 – June 30, 2034). Expenditure of those collected assessments for up to 6 months after the end of the assessment collection period (December 31, 2034), at which point the District would terminate if not renewed.
- 3. We petition the Board of Supervisors to initiate special assessment district proceedings in accordance with applicable state and local laws (California Streets and Highways Code Sections 36600 et sq. "Property and Business Improvement District Law of 1994" as augmented by the City and County of San Francisco Business and Tax Regulation Code Article 15 "Business Improvement District Procedure Code").
- 4. We understand that upon receipt of this petition signed by property owners (or authorized representative of property owners) who will pay more than thirty percent (30%) of the proposed assessments, the Board of Supervisors may initiate proceedings to renew and expand the District. These proceedings will include balloting of property owners under which majority of weighted property owners who return a ballot may authorize the Board of Supervisors to renew and expand the District. This petition does not represent a final decision.

APN	Parcel Address (if known)	Parcel Assessment	Parcel %
0351 -069	83 MCALLISTER ST 208	\$214.95	0.01%
		Totals: \$214.95	0.01%
Yes, I pet	tition the Board of Supervisors to initiate spe	cial assessment proceedings.	
,	tition the beard of caper liberate to minute ope		
j No, Ido	not petition the Board of Supervisors to initia	ate special assessment proceedings.	÷
No, I do	not petition the Board of Supervisors to initia	ate special assessment proceedings.	2
No, I do	not petition the Board of Supervisors to initia	ate special assessment proceedings.	
No, I do	not petition the Board of Supervisors to inition	ate special assessment proceedings.	
Mo, I do	not petition the Board of Supervisors to initia	ate special assessment proceedings. 03/22/2019	
Muly	not petition the Board of Supervisors to initial	ote special assessment proceedings. 03(22/2019 Date	
Muly	127	03/22/2019	
Muly	er or Authorized Representative	03/22/2019	NET

PLEASE RETURN BY APRIL 12, 2019 TO:

Civic Center Community Benefit District 901 Market Street, Suite 490 San Francisco, CA 94103

Email: info@sfciviccenter.org

- 1. We are the owner(s) of property, or are authorized to represent the owner(s), within the proposed special assessment district to be named the "Civic Center Community Benefit District" (hereafter "Civic Center CBD" or "District"), the boundaries of which are shown on the attached map and in the Management Plan for the Civic Center CBD* (hereafter "Plan").
- 2. We are or represent the persons and/or entities that would be obligated to pay the special assessments for the services, improvements and activities as described in the Plan. If the proposed District is established by the Board of Supervisors following the ballot election and public hearing, assessments would be collected for the first 15 years (July 1, 2019 June 30, 2034). Expenditure of those collected assessments for up to 6 months after the end of the assessment collection period (December 31, 2034), at which point the District would terminate if not renewed.
- 3. We petition the Board of Supervisors to initiate special assessment district proceedings in accordance with applicable state and local laws (California Streets and Highways Code Sections 36600 et sq. "Property and Business Improvement District Law of 1994" as augmented by the City and County of San Francisco Business and Tax Regulation Code Article 15 "Business Improvement District Procedure Code").
- 4. We understand that upon receipt of this petition signed by property owners (or authorized representative of property owners) who will pay more than thirty percent (30%) of the proposed assessments, the Board of Supervisors may initiate proceedings to renew and expand the District. These proceedings will include balloting of property owners under which majority of weighted property owners who return a ballot may authorize the Board of Supervisors to renew and expand the District. This petition does not represent a final decision.

.egal Owner: E <i>F</i>	AND R FICHTEN TR		
.PN	Parcel Address (if known)	Parcel Assessme	nt Parcel %
768 -063	720 GOUGH ST 63	\$220.58	0.01%
			· · · · · · · · · · · · · · · · · · ·
		Totals: \$220.58	0.01%
			· · · · · · · · · · · · · · · · · · ·
Tima		· _	
· · · · · · · · · · · · · · · · · · ·	Meiman	3-30-	-17
Signature of Owr	Mecunan ner or Authorized Representative	3-30 - Date	- 1 7

PLEASE RETURN BY APRIL 12, 2019 TO:

Representative Contact Phone or Email

Print Name of Owner or Authorized Representative

Civic Center Community Benefit District 901 Market Street, Suite 490 San Francisco, CA 94103 Email: info@sfciviccenter.org

- 1. We are the owner(s) of property, or are authorized to represent the owner(s), within the proposed special assessment district to be named the "Civic Center Community Benefit District" (hereafter "Civic Center CBD" or "District"), the boundaries of which are shown on the attached map and in the Management Plan for the Civic Center CBD* (hereafter "Plan").
- 2. We are or represent the persons and/or entities that would be obligated to pay the special assessments for the services, improvements and activities as described in the Plan. If the proposed District is established by the Board of Supervisors following the ballot election and public hearing, assessments would be collected for the first 15 years (July 1, 2019 June 30, 2034). Expenditure of those collected assessments for up to 6 months after the end of the assessment collection period (December 31, 2034), at which point the District would terminate if not renewed.
- 3. We petition the Board of Supervisors to initiate special assessment district proceedings in accordance with applicable state and local laws (California Streets and Highways Code Sections 36600 et sq. "Property and Business Improvement District Law of 1994" as augmented by the City and County of San Francisco Business and Tax Regulation Code Article 15 "Business Improvement District Procedure Code").
- 4. We understand that upon receipt of this petition signed by property owners (or authorized representative of property owners) who will pay more than thirty percent (30%) of the proposed assessments, the Board of Supervisors may initiate proceedings to renew and expand the District. These proceedings will include balloting of property owners under which majority of weighted property owners who return a ballot may authorize the Board of Supervisors to renew and expand the District. This petition does not represent a final decision.

Legal Owner: CHO	DU LINDA C			
APN	Parcel Address (if known)		Parcel Assessment	Parcel %
0834 -050	77 VAN NESS AVE #509		\$94.79	0.00%
	·			· .
		Totals:	\$94.79	0.00%
			1 - 1	
		3	3/8/2019	
Signature of Own	er or Authorized Representative		l Date	
LINDA	- CHON ALANO			
Print Name of Ow	ner or Authorized Representative	Repres	entative Contact Phone or E	mail

PLEASE RETURN BY APRIL 12, 2019 TO:

Civic Center Community Benefit District 901 Market Street, Suite 490 San Francisco, CA 94103 Email: info@sfciviccenter.org

- 1. We are the owner(s) of property, or are authorized to represent the owner(s), within the proposed special assessment district to be named the "Civic Center CBD" or "District"), the boundaries of which are shown on the attached map and in the Management Plan for the Civic Center CBD* (hereafter "Plan").
- 2. We are or represent the persons and/or entities that would be obligated to pay the special assessments for the services, improvements and activities as described in the Plan. If the proposed District is established by the Board of Supervisors following the ballot election and public hearing, assessments would be collected for the first 15 years (July 1, 2019 June 30, 2034). Expenditure of those collected assessments for up to 6 months after the end of the assessment collection period (December 31, 2034), at which point the District would terminate if not renewed.
- 3. We petition the Board of Supervisors to initiate special assessment district proceedings in accordance with applicable state and local laws (California Streets and Highways Code Sections 36600 et sq. "Property and Business Improvement District Law of 1994" as augmented by the City and County of San Francisco Business and Tax Regulation Code Article 15 "Business Improvement District Procedure Code").
- 4. We understand that upon receipt of this petition signed by property owners (or authorized representative of property owners) who will pay more than thirty percent (30%) of the proposed assessments, the Board of Supervisors may initiate proceedings to renew and expand the District. These proceedings will include balloting of property owners under which majority of weighted property owners who return a ballot may authorize the Board of Supervisors to renew and expand the District. This petition does not represent a final decision.

APN ·	Parcel Address (if known)		Parcel Assessment	Parcel %
0809 -030	350 HAYES ST		\$123.33	0.00%
		,		· :
		Totals:	\$123.33	0.00%
Nos Inc	stition the Board of Supervisors to initiate sp	acial assassment n	ro coadinár	
res, i pe	tition the Board of Supervisors to initiate sp	ieciai assessment pi	oceedings.	
No Ide				
100,100	not petition the Board of Supervisors to init	tiate special assessn	nent proceedings.	4,
	not petition the Board of Supervisors to init	tiate special assessn	nent proceedings.	
100,100	not petition the Board of Supervisors to init	tiate special assessn	nent proceedings.	
No, ruo	not petition the Board of Supervisors to init	tiate special assessn	nent proceedings.	
Jun "	5 New, 1766	tiate special assessn		
Jun "	not petition the Board of Supervisors to init	tiate special assessn		
Jun "	5 New, 1766	tiate special assessn	3-28-19	
Jun	5 New, 1766	tiate special assessn	3-28-19	sigo yaluoo c

PLEASE RETURN BY APRIL 12, 2019 TO:

Civic Center Community Benefit District 901 Market Street, Suite 490 San Francisco, CA 94103 Email: info@sfciviccenter.org

- 1. We are the owner(s) of property, or are authorized to represent the owner(s), within the proposed special assessment district to be named the "Civic Center Community Benefit District" (hereafter "Civic Center CBD" or "District"), the boundaries of which are shown on the attached map and in the Management Plan for the Civic Center CBD* (hereafter "Plan").
- 2. We are or represent the persons and/or entities that would be obligated to pay the special assessments for the services, improvements and activities as described in the Plan. If the proposed District is established by the Board of Supervisors following the ballot election and public hearing, assessments would be collected for the first 15 years (July 1, 2019 June 30, 2034). Expenditure of those collected assessments for up to 6 months after the end of the assessment collection period (December 31, 2034), at which point the District would terminate if not renewed.
- 3. We petition the Board of Supervisors to initiate special assessment district proceedings in accordance with applicable state and local laws (California Streets and Highways Code Sections 36600 et sq. "Property and Business Improvement District Law of 1994" as augmented by the City and County of San Francisco Business and Tax Regulation Code Article 15 "Business Improvement District Procedure Code").
- 4. We understand that upon receipt of this petition signed by property owners (or authorized representative of property owners) who will pay more than thirty percent (30%) of the proposed assessments, the Board of Supervisors may initiate proceedings to renew and expand the District. These proceedings will include balloting of property owners under which majority of weighted property owners who return a ballot may authorize the Board of Supervisors to renew and expand the District. This petition does not represent a final decision.

APN Parcel Address (if known) Parcel Assessment Parcel %

0837 - 111 11 FRANKLIN ST 402 \$107.79 0.00%

Totals: \$107.79 0.00%

Yes, I petition the Board of Supervisors to initiate special assessment proceedings.

No, I do not petition the Board of Supervisors to initiate special assessment proceedings.

3/2/2/20/4

Print Name of Owner or Authorized Representative

Representative Contact Phone of Email

PLEASE RETURN BY APRIL 12, 2019 TO:

Civic Center Community Benefit District 901 Market Street, Suite 490 San Francisco, CA 94103 Email: info@sfciviccenter.org

- 1. We are the owner(s) of property, or are authorized to represent the owner(s), within the proposed special assessment district to be named the "Civic Center Community Benefit District" (hereafter "Civic Center CBD" or "District"), the boundaries of which are shown on the attached map and in the Management Plan for the Civic Center CBD* (hereafter "Plan").
- 2. We are or represent the persons and/or entities that would be obligated to pay the special assessments for the services, improvements and activities as described in the Plan. If the proposed District is established by the Board of Supervisors following the ballot election and public hearing, assessments would be collected for the first 15 years (July 1, 2019 June 30, 2034). Expenditure of those collected assessments for up to 6 months after the end of the assessment collection period (December 31, 2034), at which point the District would terminate if not renewed.
- **3.** We petition the Board of Supervisors to initiate special assessment district proceedings in accordance with applicable state and local laws (California Streets and Highways Code Sections 36600 et sq. "Property and Business Improvement District Law of 1994" as augmented by the City and County of San Francisco Business and Tax Regulation Code Article 15 "Business Improvement District Procedure Code").
- 4. We understand that upon receipt of this petition signed by property owners (or authorized representative of property owners) who will pay more than thirty percent (30%) of the proposed assessments, the Board of Supervisors may initiate proceedings to renew and expand the District. These proceedings will include balloting of property owners under which majority of weighted property owners who return a ballot may authorize the Board of Supervisors to renew and expand the District. This petition does not represent a final decision.

Legal Owner: RITO	CHIE MARK J			
APN	Parcel Address (if known)		Parcel Assessment	Parcel %
0834 -055	77 VAN NESS AVE #604		\$147.86	0.00%
				•
		Totals:	\$147.86	0.00%
parameter variables and the second				
And Signature of Owner	1		1 -7	
DIBITATION CONTINU	or Authorized Representative		Date Date	12019

PLEASE RETURN BY APRIL 12, 2019 TO:

Representative Contact Phone or Email

Print Name of Owner or Authorized Representative

Civic Center Community Benefit District 901 Market Street, Suite 490 San Francisco, CA 94103 Email: info@sfciviccenter.org

- 1. We are the owner(s) of property, or are authorized to represent the owner(s), within the proposed special assessment district to be named the "Civic Center Community Benefit District" (hereafter "Civic Center CBD" or "District"), the boundaries of which are shown on the attached map and in the Management Plan for the Civic Center CBD* (hereafter "Plan").
- 2. We are or represent the persons and/or entities that would be obligated to pay the special assessments for the services, improvements and activities as described in the Plan. If the proposed District is established by the Board of Supervisors following the ballot election and public hearing, assessments would be collected for the first 15 years (July 1, 2019 June 30, 2034). Expenditure of those collected assessments for up to 6 months after the end of the assessment collection period (December 31, 2034), at which point the District would terminate if not renewed.
- 3. We petition the Board of Supervisors to initiate special assessment district proceedings in accordance with applicable state and local laws (California Streets and Highways Code Sections 36600 et sq. "Property and Business Improvement District Law of 1994" as augmented by the City and County of San Francisco Business and Tax Regulation Code Article 15 "Business Improvement District Procedure Code").
- 4. We understand that upon receipt of this petition signed by property owners (or authorized representative of property owners) who will pay more than thirty percent (30%) of the proposed assessments, the Board of Supervisors may initiate proceedings to renew and expand the District. These proceedings will include balloting of property owners under which majority of weighted property owners who return a ballot may authorize the Board of Supervisors to renew and expand the District. This petition does not represent a final decision.

APN	Parcel Address (if known)	Par	cel Assessment	Parcel %
0351 -104	83 MCALLISTER ST 504	\$11	2.20	0.00%
		Totals: \$11	2.20	0.00%
	ition the Board of Supervisors to initiate spe	·		•
110,140	to pention the board of supervisors to make	ace special assessinen	- Productings	
			7/20/10	
			2/20/19	
Signature of Own	er or Authorized Representative)/ 20/ 19 Date	
_	er or Authorized Representative $\mathcal{E}\mathcal{T}$ $\mathcal{L}\mathcal{E}\mathcal{W}$		5/20/19 bate 4/5-531-6	6680

PLEASE RETURN BY APRIL 12, 2019 TO:

Civic Center Community Benefit District 901 Market Street, Suite 490 San Francisco, CA 94103

Email: info@sfciviccenter.org

- 1. We are the owner(s) of property, or are authorized to represent the owner(s), within the proposed special assessment district to be named the "Civic Center Community Benefit District" (hereafter "Civic Center CBD" or "District"), the boundaries of which are shown on the attached map and in the Management Plan for the Civic Center CBD* (hereafter "Plan").
- 2. We are or represent the persons and/or entities that would be obligated to pay the special assessments for the services, improvements and activities as described in the Plan. If the proposed District is established by the Board of Supervisors following the ballot election and public hearing, assessments would be collected for the first 15 years (July 1, 2019 June 30, 2034). Expenditure of those collected assessments for up to 6 months after the end of the assessment collection period (December 31, 2034), at which point the District would terminate if not renewed.
- 3. We petition the Board of Supervisors to initiate special assessment district proceedings in accordance with applicable state and local laws (California Streets and Highways Code Sections 36600 et sq. "Property and Business Improvement District Law of 1994" as augmented by the City and County of San Francisco Business and Tax Regulation Code Article 15 "Business Improvement District Procedure Code").
- 4. We understand that upon receipt of this petition signed by property owners (or authorized representative of property owners) who will pay more than thirty percent (30%) of the proposed assessments, the Board of Supervisors may initiate proceedings to renew and expand the District. These proceedings will include balloting of property owners under which majority of weighted property owners who return a ballot may authorize the Board of Supervisors to renew and expand the District. This petition does not represent a final decision.

APN .	Parcel Address (if known)	•	Parcel Assessment	Parcel %
0834 -067	77 VAN NESS AVE #706		\$145.24	0.00%
		Totals:	\$145.24	0.00%
Yes, I pet	ition the Board of Supervisors to initiate spec	cial assessment p	roceedings.	
No, I do	not petition the Board of Supervisors to initia	ite special assessi	ment proceedings.	•
			· · · · · · · · · · · · · · · · · · ·	
	1 1		. 1	
4.	7 1 / 1		/ /	
	Ted that		3/20/19	
Signature of Own	er or Authorized Representative		5/20/19 Date	
Signature of Own	er or Authorized Representative		5/20/19 Date)
Signature of Own	er or Authorized Representative	<u></u>	S/20/19 Date Surfer (e)	mecon

PLEASE RETURN BY APRIL 12, 2019 TO:

Civic Center Community Benefit District 901 Market Street, Suite 490 San Francisco, CA 94103 Email: info@sfciviccenter.org

- 1. We are the owner(s) of property, or are authorized to represent the owner(s), within the proposed special assessment district to be named the "Civic Center Community Benefit District" (hereafter "Civic Center CBD" or "District"), the boundaries of which are shown on the attached map and in the Management Plan for the Civic Center CBD* (hereafter "Plan").
- 2. We are or represent the persons and/or entities that would be obligated to pay the special assessments for the services, improvements and activities as described in the Plan. If the proposed District is established by the Board of Supervisors following the ballot election and public hearing, assessments would be collected for the first 15 years (July 1, 2019 June 30, 2034). Expenditure of those collected assessments for up to 6 months after the end of the assessment collection period (December 31, 2034), at which point the District would terminate if not renewed.
- 3. We petition the Board of Supervisors to initiate special assessment district proceedings in accordance with applicable state and local laws (California Streets and Highways Code Sections 36600 et sq. "Property and Business Improvement District Law of 1994" as augmented by the City and County of San Francisco Business and Tax Regulation Code Article 15 "Business Improvement District Procedure Code").
- 4. We understand that upon receipt of this petition signed by property owners (or authorized representative of property owners) who will pay more than thirty percent (30%) of the proposed assessments, the Board of Supervisors may initiate proceedings to renew and expand the District. These proceedings will include balloting of property owners under which majority of weighted property owners who return a ballot may authorize the Board of Supervisors to renew and expand the District. This petition does not represent a final decision.

_	TSON MITCHELL F			•
APN	Parcel Address (if known)		Parcel Assessment	Parcel %
0854 -150	31 PAGE ST 302		\$145.12	0.00%
. A		Totals:	\$145.12	0.00%
<u> </u>	etition the Board of Supervisors to initiate spen not petition the Board of Supervisors to initi		•	
Signature of Que	ner or Authorized Representative		3-21-19 Date	

PLEASE RETURN BY APRIL 12, 2019 TO:

Civic Center Community Benefit District 901 Market Street, Suite 490 San Francisco, CA 94103 Email: info@sfciviccenter.org

TO RENEW AND EXPAND THE CIVIC CENTER COMMUNITY BENEFIT DISTRICT

- 1. We are the owner(s) of property, or are authorized to represent the owner(s), within the proposed special assessment district to be named the "Civic Center Community Benefit District" (hereafter "Civic Center CBD" or "District"), the boundaries of which are shown on the attached map and in the Management Plan for the Civic Center CBD* (hereafter "Plan").
- 2. We are or represent the persons and/or entities that would be obligated to pay the special assessments for the services, improvements and activities as described in the Plan. If the proposed District is established by the Board of Supervisors following the ballot election and public hearing, assessments would be collected for the first 15 years (July 1, 2019 June 30, 2034). Expenditure of those collected assessments for up to 6 months after the end of the assessment collection period (December 31, 2034), at which point the District would terminate if not renewed.
- 3. We petition the Board of Supervisors to initiate special assessment district proceedings in accordance with applicable state and local laws (California Streets and Highways Code Sections 36600 et sq. "Property and Business Improvement District Law of 1994" as augmented by the City and County of San Francisco Business and Tax Regulation Code Article 15 "Business Improvement District Procedure Code").
- 4. We understand that upon receipt of this petition signed by property owners (or authorized representative of property owners) who will pay more than thirty percent (30%) of the proposed assessments, the Board of Supervisors may initiate proceedings to renew and expand the District. These proceedings will include balloting of property owners under which majority of weighted property owners who return a ballot may authorize the Board of Supervisors to renew and expand the District. This petition does not represent a final decision.

APN	Parcel Address (if known)	Parcel	Assessment	Parcel %
0834 -062	77 VAN NESS AVE #701	\$145.0)6	0.00%
		,		
		Totals: \$145.0)6 ·	0.00%
Yes, I pet	ition the Board of Supervisors to initiate spe	cial assessment proceed	ings.	
- Yand	•	•		
No, I do r	ot petition the Board of Supervisors to initia	te special assessment p	roceedings.	
			· · · · · · · · · · · · · · · · · · ·	
Roberto	Thomson, Trustee	2-2	MAR 20	19
	Thomson Trustee er or Authorized Representative	2-2	Date To	19
		2-2		19
Signature of Owne		2-2		19

PLEASE RETURN BY APRIL 12, 2019 TO:

Civic Center Community Benefit District 901 Market Street, Suite 490 San Francisco, CA 94103 Email: info@sfciviccenter.org

- 1. We are the owner(s) of property, or are authorized to represent the owner(s), within the proposed special assessment district to be named the "Civic Center Community Benefit District" (hereafter "Civic Center CBD" or "District"), the boundaries of which are shown on the attached map and in the Management Plan for the Civic Center CBD* (hereafter "Plan").
- 2. We are or represent the persons and/or entities that would be obligated to pay the special assessments for the services, improvements and activities as described in the Plan. If the proposed District is established by the Board of Supervisors following the ballot election and public hearing, assessments would be collected for the first 15 years (July 1, 2019 June 30, 2034). Expenditure of those collected assessments for up to 6 months after the end of the assessment collection period (December 31, 2034), at which point the District would terminate if not renewed.
- 3. We petition the Board of Supervisors to initiate special assessment district proceedings in accordance with applicable state and local laws (California Streets and Highways Code Sections 36600 et sq. "Property and Business Improvement District Law of 1994" as augmented by the City and County of San Francisco Business and Tax Regulation Code Article 15 "Business Improvement District Procedure Code").
- 4. We understand that upon receipt of this petition signed by property owners (or authorized representative of property owners) who will pay more than thirty percent (30%) of the proposed assessments, the Board of Supervisors may initiate proceedings to renew and expand the District. These proceedings will include balloting of property owners under which majority of weighted property owners who return a ballot may authorize the Board of Supervisors to renew and expand the District. This petition does not represent a final decision.

Legal Owner: NA	VENTI STEPHEN		
APN	Parcel Address (if known)	Parcel Assessment	Parcel %
0854 -071	55 PAGE ST 511	\$107.22	0.00%
		Totals: \$107.22	0.00%
	tition the Board of Supervisors to initiate spe not petition the Board of Supervisors to initi		
Signature of Own	ner or Authorized Representative	3/20/19 Date	
	HEN NAVENTT where or Authorized Representative	STEVE. NAVENTI © Representative Contact Phone or E	

PLEASE RETURN BY APRIL 12, 2019 TO:

Civic Center Community Benefit District 901 Market Street, Suite 490 San Francisco, CA 94103 Email: info@sfciviccenter.org

- 1. We are the owner(s) of property, or are authorized to represent the owner(s), within the proposed special assessment district to be named the "Civic Center Community Benefit District" (hereafter "Civic Center CBD" or "District"), the boundaries of which are shown on the attached map and in the Management Plan for the Civic Center CBD* (hereafter "Plan").
- 2. We are or represent the persons and/or entities that would be obligated to pay the special assessments for the services, improvements and activities as described in the Plan. If the proposed District is established by the Board of Supervisors following the ballot election and public hearing, assessments would be collected for the first 15 years (July 1, 2019 June 30, 2034). Expenditure of those collected assessments for up to 6 months after the end of the assessment collection period (December 31, 2034), at which point the District would terminate if not renewed.
- **3.** We petition the Board of Supervisors to initiate special assessment district proceedings in accordance with applicable state and local laws (California Streets and Highways Code Sections 36600 et sq. "Property and Business Improvement District Law of 1994" as augmented by the City and County of San Francisco Business and Tax Regulation Code Article 15 "Business Improvement District Procedure Code").
- 4. We understand that upon receipt of this petition signed by property owners (or authorized representative of property owners) who will pay more than thirty percent (30%) of the proposed assessments, the Board of Supervisors may initiate proceedings to renew and expand the District. These proceedings will include balloting of property owners under which majority of weighted property owners who return a ballot may authorize the Board of Supervisors to renew and expand the District. This petition does not represent a final decision.

PN	Parcel Address (if known)	Parcel Assessment	Parcel %
834 -060	77 VAN NESS AVE #609	\$94.96	0.00%
		Totals: \$94.96	0.00%
<u> </u>		,	
	ition the Board of Supervisors to initiate spe		
	, ,		
	, ,		
No, I do r	, ,		

PLEASE RETURN BY APRIL 12, 2019 TO:

Civic Center Community Benefit District 901 Market Street, Suite 490 San Francisco, CA 94103 Email: info@sfciviccenter.org

- 1. We are the owner(s) of property, or are authorized to represent the owner(s), within the proposed special assessment district to be named the "Civic Center Community Benefit District" (hereafter "Civic Center CBD" or "District"), the boundaries of which are shown on the attached map and in the Management Plan for the Civic Center CBD* (hereafter "Plan").
- 2. We are or represent the persons and/or entities that would be obligated to pay the special assessments for the services, improvements and activities as described in the Plan. If the proposed District is established by the Board of Supervisors following the ballot election and public hearing, assessments would be collected for the first 15 years (July 1, 2019 June 30, 2034). Expenditure of those collected assessments for up to 6 months after the end of the assessment collection period (December 31, 2034), at which point the District would terminate if not renewed.
- 3. We petition the Board of Supervisors to initiate special assessment district proceedings in accordance with applicable state and local laws (California Streets and Highways Code Sections 36600 et sq. "Property and Business Improvement District Law of 1994" as augmented by the City and County of San Francisco Business and Tax Regulation Code Article 15 "Business Improvement District Procedure Code").
- 4. We understand that upon receipt of this petition signed by property owners (or authorized representative of property owners) who will pay more than thirty percent (30%) of the proposed assessments, the Board of Supervisors may initiate proceedings to renew and expand the District. These proceedings will include balloting of property owners under which majority of weighted property owners who return a ballot may authorize the Board of Supervisors to renew and expand the District. This petition does not represent a final decision.

egal Owner: NA	ATHAN LOUIS KUGLAND TRUST		•
APN	Parcel Address (if known)	Parcel Assessment	Parcel %
)854 -056	55 PAGE ST 415	\$79.01	0.00%
		Totals: \$79.01	0.00%
		•	
4	Kunland	2019-03-	-24
Signature of Owr	ner or Authorized Representative	Date	
1110	•		

PLEASE RETURN BY APRIL 12, 2019 TO:

Representative Contact Phone or Email

Print Name of Owner or Authorized Representative

Civic Center Community Benefit District 901 Market Street, Suite 490 San Francisco, CA 94103 Email: info@sfciviccenter.org

- 1. We are the owner(s) of property, or are authorized to represent the owner(s), within the proposed special assessment district to be named the "Civic Center Community Benefit District" (hereafter "Civic Center CBD" or "District"), the boundaries of which are shown on the attached map and in the Management Plan for the Civic Center CBD* (hereafter "Plan").
- 2. We are or represent the persons and/or entities that would be obligated to pay the special assessments for the services, improvements and activities as described in the Plan. If the proposed District is established by the Board of Supervisors following the ballot election and public hearing, assessments would be collected for the first 15 years (July 1, 2019 June 30, 2034). Expenditure of those collected assessments for up to 6 months after the end of the assessment collection period (December 31, 2034), at which point the District would terminate if not renewed.
- 3. We petition the Board of Supervisors to initiate special assessment district proceedings in accordance with applicable state and local laws (California Streets and Highways Code Sections 36600 et sq. "Property and Business Improvement District Law of 1994" as augmented by the City and County of San Francisco Business and Tax Regulation Code Article 15 "Business Improvement District Procedure Code").
- **4.** We understand that upon receipt of this petition signed by property owners (or authorized representative of property owners) who will pay more than thirty percent (30%) of the proposed assessments, the Board of Supervisors may initiate proceedings to renew and expand the District. These proceedings will include balloting of property owners under which majority of weighted property owners who return a ballot may authorize the Board of Supervisors to renew and expand the District. This petition does not represent a final decision.

egai Owner: MA	RY L CHRISTIE REVOCABLE TRUS			
APN	Parcel Address (if known)	Parc	el Assessment	Parcel %
854 -108	55 PAGE ST 711	\$107	7.22	0.00%
,				
		Totals: \$107	7.22	0.00%
Yes, I pet	ition the Board of Supervisors to initiate spe	cial assessment procee	edings.	
المريح		,	. •	
No, I do r	not petition the Board of Supervisors to initia	ite special assessment	proceedings.	•
		**		
~# · · · · · · · · · · · · · · · · · · ·	01-4:	-7 /	///	- 10
May L.		Ju	Min 22,	2017
Signature of Owne	er or Authorized Representative		Date	
		- 620. 0	tie mluo	amoil.
Mary L	. Christe	CVIIS	T'e M'90	Jamarica
	mar or Authorized Penrecentative			

PLEASE RETURN BY APRIL 12, 2019 TO:

Civic Center Community Benefit District 901 Market Street, Suite 490 San Francisco, CA 94103 Email: info@sfciviccenter.org

- 1. We are the owner(s) of property, or are authorized to represent the owner(s), within the proposed special assessment district to be named the "Civic Center Community Benefit District" (hereafter "Civic Center CBD" or "District"), the boundaries of which are shown on the attached map and in the Management Plan for the Civic Center CBD* (hereafter "Plan").
- 2. We are or represent the persons and/or entities that would be obligated to pay the special assessments for the services, improvements and activities as described in the Plan. If the proposed District is established by the Board of Supervisors following the ballot election and public hearing, assessments would be collected for the first 15 years (July 1, 2019 June 30, 2034). Expenditure of those collected assessments for up to 6 months after the end of the assessment collection period (December 31, 2034), at which point the District would terminate if not renewed.
- 3. We petition the Board of Supervisors to initiate special assessment district proceedings in accordance with applicable state and local laws (California Streets and Highways Code Sections 36600 et sq. "Property and Business Improvement District Law of 1994" as augmented by the City and County of San Francisco Business and Tax Regulation Code Article 15 "Business Improvement District Procedure Code").
- 4. We understand that upon receipt of this petition signed by property owners (or authorized representative of property owners) who will pay more than thirty percent (30%) of the proposed assessments, the Board of Supervisors may initiate proceedings to renew and expand the District. These proceedings will include balloting of property owners under which majority of weighted property owners who return a ballot may authorize the Board of Supervisors to renew and expand the District. This petition does not represent a final decision.

Legal Owner: ALARCON JASON Parcel Address (if known) APN Parcel Assessment Parcel % 0837 -112 11 FRANKLIN ST 403 \$91.54 0.00% Totals: \$91.54 0.00% Yes, I petition the Board of Supervisors to initiate special assessment proceedings. No, I do not petition the Board of Supervisors to initiate special assessment proceedings. Signature of Owner or Authorized Representative Print Name of Owner or Authorized Representative Representative Contact Phone or Email

PLEASE RETURN BY APRIL 12, 2019 TO:

Civic Center Community Benefit District 901 Market Street, Suite 490 San Francisco, CA 94103 Email: info@sfciviccenter.org

- 1. We are the owner(s) of property, or are authorized to represent the owner(s), within the proposed special assessment district to be named the "Civic Center Community Benefit District" (hereafter "Civic Center CBD" or "District"), the boundaries of which are shown on the attached map and in the Management Plan for the Civic Center CBD* (hereafter "Plan").
- 2. We are or represent the persons and/or entities that would be obligated to pay the special assessments for the services, improvements and activities as described in the Plan. If the proposed District is established by the Board of Supervisors following the ballot election and public hearing, assessments would be collected for the first 15 years (July 1, 2019 June 30, 2034). Expenditure of those collected assessments for up to 6 months after the end of the assessment collection period (December 31, 2034), at which point the District would terminate if not renewed.
- 3. We petition the Board of Supervisors to initiate special assessment district proceedings in accordance with applicable state and local laws (California Streets and Highways Code Sections 36600 et sq. "Property and Business Improvement District Law of 1994" as augmented by the City and County of San Francisco Business and Tax Regulation Code Article 15 "Business Improvement District Procedure Code").
- 4. We understand that upon receipt of this petition signed by property owners (or authorized representative of property owners) who will pay more than thirty percent (30%) of the proposed assessments, the Board of Supervisors may initiate proceedings to renew and expand the District. These proceedings will include balloting of property owners under which majority of weighted property owners who return a ballot may authorize the Board of Supervisors to renew and expand the District. This petition does not represent a final decision.

Legal Owner: KEI	MP DEAN			•	
APN	Parcel Address (if know	wn)		Parcel Assessment	Parcel %
0854 -015	55 PAGE ST 212			\$113.70	0.00%
			Totals:	\$113.70	0.00%
houseneeds	tition the Board of Supervisors t not petition the Board of Superv		* 1		
				· · · · · · · · · · · · · · · · · · ·	
	Y _/			3-21-2019	
Signature of Own	ner or Authorized Representative	2	-	Date	
The all	Yana		\sim	PanKKeimak	6 mail ca

PLEASE RETURN BY APRIL 12, 2019 TO:

Civic Center Community Benefit District 901 Market Street, Suite 490 San Francisco, CA 94103 Email: info@sfciviccenter.org

- 1. We are the owner(s) of property, or are authorized to represent the owner(s), within the proposed special assessment district to be named the "Civic Center Community Benefit District" (hereafter "Civic Center CBD" or "District"), the boundaries of which are shown on the attached map and in the Management Plan for the Civic Center CBD* (hereafter "Plan").
- 2. We are or represent the persons and/or entities that would be obligated to pay the special assessments for the services, improvements and activities as described in the Plan. If the proposed District is established by the Board of Supervisors following the ballot election and public hearing, assessments would be collected for the first 15 years (July 1, 2019 June 30, 2034). Expenditure of those collected assessments for up to 6 months after the end of the assessment collection period (December 31, 2034), at which point the District would terminate if not renewed.
- 3. We petition the Board of Supervisors to initiate special assessment district proceedings in accordance with applicable state and local laws (California Streets and Highways Code Sections 36600 et sq. "Property and Business Improvement District Law of 1994" as augmented by the City and County of San Francisco Business and Tax Regulation Code Article 15 "Business Improvement District Procedure Code").
- 4. We understand that upon receipt of this petition signed by property owners (or authorized representative of property owners) who will pay more than thirty percent (30%) of the proposed assessments, the Board of Supervisors may initiate proceedings to renew and expand the District. These proceedings will include balloting of property owners under which majority of weighted property owners who return a ballot may authorize the Board of Supervisors to renew and expand the District. This petition does not represent a final decision.

APN	Parcel Address (if known)	Parcel Assessment	Parcel %
0854 -061	55 PAGE ST 420	\$110.54	0.00%
•			
		Totals: \$110.54	0.00%
Yes, I pet	ition the Board of Supervisors to initiate spe	cial assessment proceedings.	
No ldo	not petition the Board of Supervisors to initia	ato special assessment proceedings	•
NO, 1 do 1	for petition the board of Supervisors to find	ite special assessment proceedings.	
X	4)	4/2/19	•
Signature of Own	er or Authorized Representative		
	,		
LVIS MII	LER		~ .
. 1/1 > 1/1 1			
Varia la co		Representative Contact Phone	a11.600

PLEASE RETURN BY APRIL 12, 2019 TO:

Civic Center Community Benefit District 901 Market Street, Suite 490 San Francisco, CA 94103 Email: info@sfciviccenter.org

- 1. We are the owner(s) of property, or are authorized to represent the owner(s), within the proposed special assessment district to be named the "Civic Center Community Benefit District" (hereafter "Civic Center CBD" or "District"), the boundaries of which are shown on the attached map and in the Management Plan for the Civic Center CBD* (hereafter "Plan").
- 2. We are or represent the persons and/or entities that would be obligated to pay the special assessments for the services, improvements and activities as described in the Plan. If the proposed District is established by the Board of Supervisors following the ballot election and public hearing, assessments would be collected for the first 15 years (July 1, 2019 June 30, 2034). Expenditure of those collected assessments for up to 6 months after the end of the assessment collection period (December 31, 2034), at which point the District would terminate if not renewed.
- **3.** We petition the Board of Supervisors to initiate special assessment district proceedings in accordance with applicable state and local laws (California Streets and Highways Code Sections 36600 et sq. "Property and Business Improvement District Law of 1994" as augmented by the City and County of San Francisco Business and Tax Regulation Code Article 15 "Business Improvement District Procedure Code").
- 4. We understand that upon receipt of this petition signed by property owners (or authorized representative of property owners) who will pay more than thirty percent (30%) of the proposed assessments, the Board of Supervisors may initiate proceedings to renew and expand the District. These proceedings will include balloting of property owners under which majority of weighted property owners who return a ballot may authorize the Board of Supervisors to renew and expand the District. This petition does not represent a final decision.

Yes, I petition the Board of Supervisors to initiate special assessment proceedings. No, I do not petition the Board of Supervisors to initiate special assessment proceedings. A 2 1 9 gnature of Owner or Authorized Representative	PN	Parcel Address (if known)	P	arcel Assessment	Parcel %
Yes, I petition the Board of Supervisors to initiate special assessment proceedings. No, I do not petition the Board of Supervisors to initiate special assessment proceedings. 4 2 4	337 -118	11 FRANKLIN ST 503	\$!	91.54	0.00%
No, I do not petition the Board of Supervisors to initiate special assessment proceedings. 4219			Totals: \$	91.54	0.00%
D20 4/2/19	Voc Inst	itian the Board of Supervisors to initiate spe	sial assassment ass	an adinge	
gnature of Owner or Authorized Representative 4 2 1 9 Date			•		
3 anature of Owner or Authorized Representative Date			•		
gnature of Owner or Authorized Representative Date			•		
			•		
	No, I do r	not petition the Board of Supervisors to initia	•	ent proceedings.	

PLEASE RETURN BY APRIL 12, 2019 TO:

Civic Center Community Benefit District 901 Market Street, Suite 490 San Francisco, CA 94103 Email: info@sfciviccenter.org

- 1. We are the owner(s) of property, or are authorized to represent the owner(s), within the proposed special assessment district to be named the "Civic Center Community Benefit District" (hereafter "Civic Center CBD" or "District"), the boundaries of which are shown on the attached map and in the Management Plan for the Civic Center CBD* (hereafter "Plan").
- 2. We are or represent the persons and/or entities that would be obligated to pay the special assessments for the services, improvements and activities as described in the Plan. If the proposed District is established by the Board of Supervisors following the ballot election and public hearing, assessments would be collected for the first 15 years (July 1, 2019 – June 30, 2034). Expenditure of those collected assessments for up to 6 months after the end of the assessment collection period (December 31, 2034), at which point the District would terminate if not renewed.
- 3. We petition the Board of Supervisors to initiate special assessment district proceedings in accordance with applicable state and local laws (California Streets and Highways Code Sections 36600 et sq. "Property and Business Improvement District Law of 1994" as augmented by the City and County of San Francisco Business and Tax Regulation Code Article 15 "Business Improvement District Procedure Code").
- 4. We understand that upon receipt of this petition signed by property owners (or authorized representative of property owners) who will pay more than thirty percent (30%) of the proposed assessments, the Board of Supervisors may initiate proceedings to renew and expand the District. These proceedings will include balloting of property owners under which majority of weighted property owners who return a ballot may authorize the Board of Supervisors to renew and expand the District. This petition does not represent a final decision.

Legal Owner: KUC	SIONATA	·	•	
APN	Parcel Address (if known)		Parcel Assessment	Parcel %
0351 -072	83 MCALLISTER ST 211		\$116.07	0.00%
		Totals:	\$116.07	0.00%
1 × 1 × 1 × 1	triangle Describer Committee and the triber and			
Yes, I pet	ition the Board of Supervisors to initiate spe	ecial assessment	proceedings.	
No Idor	not petition the Board of Supervisors to initi	ista charisl sceed	sment proceedings	
No, 1001	for petition the board of Supervisors to find	ate special asses.	sittetit proceedings,	
			. 1	
AR	celer		4/3/19	
Signature of Own	er or Authorized Representative		Date	
5,6,14,14,2,5,7,5	or or matrio meet representative			* · · · · · · · · · · · · · · · · · · ·
Joa	nn Kuð		joann kuo @	grand. con
	mar or Authorized Penrasantativa	Popros	antative Contact Phone or Fr	

PLEASE RETURN BY APRIL 12, 2019 TO:

Civic Center Community Benefit District 901 Market Street, Suite 490 San Francisco, CA 94103

Email: info@sfciviccenter.org

- 1. We are the owner(s) of property, or are authorized to represent the owner(s), within the proposed special assessment district to be named the "Civic Center CBD" or "District"), the boundaries of which are shown on the attached map and in the Management Plan for the Civic Center CBD* (hereafter "Plan").
- 2. We are or represent the persons and/or entities that would be obligated to pay the special assessments for the services, improvements and activities as described in the Plan. If the proposed District is established by the Board of Supervisors following the ballot election and public hearing, assessments would be collected for the first 15 years (July 1, 2019 June 30, 2034). Expenditure of those collected assessments for up to 6 months after the end of the assessment collection period (December 31, 2034), at which point the District would terminate if not renewed.
- 3. We petition the Board of Supervisors to initiate special assessment district proceedings in accordance with applicable state and local laws (California Streets and Highways Code Sections 36600 et sq. "Property and Business Improvement District Law of 1994" as augmented by the City and County of San Francisco Business and Tax Regulation Code Article 15 "Business Improvement District Procedure Code").
- 4. We understand that upon receipt of this petition signed by property owners (or authorized representative of property owners) who will pay more than thirty percent (30%) of the proposed assessments, the Board of Supervisors may initiate proceedings to renew and expand the District. These proceedings will include balloting of property owners under which majority of weighted property owners who return a ballot may authorize the Board of Supervisors to renew and expand the District. This petition does not represent a final decision.

Legal Owner: AGO	GARWAL ASHOK & RENU		•	
APN	Parcel Address (if known)		Parcel Assessment	Parcel %
0834 -073	77 VAN NESS AVE #802		\$91.30	0.00%
		Totals:	\$91.30	0.00%
	ition the Board of Supervisors to initiate spons of petition the Board of Supervisors to init			
A	My		3-24-19	
Signature of Owner	er or Authorized Representative		Date	
Ashok	AGGARWAL	_ ~	14-697-9540	
Drint Name of Ow	nor or Authorized Representative	Popros	antativa Contact Phone or Em	sil

PLEASE RETURN BY APRIL 12, 2019 TO:

Civic Center Community Benefit District 901 Market Street, Suite 490 San Francisco, CA 94103 Email: info@sfciviccenter.org

- 1. We are the owner(s) of property, or are authorized to represent the owner(s), within the proposed special assessment district to be named the "Civic Center Community Benefit District" (hereafter "Civic Center CBD" or "District"), the boundaries of which are shown on the attached map and in the Management Plan for the Civic Center CBD* (hereafter "Plan").
- 2. We are or represent the persons and/or entities that would be obligated to pay the special assessments for the services, improvements and activities as described in the Plan. If the proposed District is established by the Board of Supervisors following the ballot election and public hearing, assessments would be collected for the first 15 years (July 1, 2019 June 30, 2034). Expenditure of those collected assessments for up to 6 months after the end of the assessment collection period (December 31, 2034), at which point the District would terminate if not renewed.
- 3. We petition the Board of Supervisors to initiate special assessment district proceedings in accordance with applicable state and local laws (California Streets and Highways Code Sections 36600 et sq. "Property and Business Improvement District Law of 1994" as augmented by the City and County of San Francisco Business and Tax Regulation Code Article 15 "Business Improvement District Procedure Code").
- 4. We understand that upon receipt of this petition signed by property owners (or authorized representative of property owners) who will pay more than thirty percent (30%) of the proposed assessments, the Board of Supervisors may initiate proceedings to renew and expand the District. These proceedings will include balloting of property owners under which majority of weighted property owners who return a ballot may authorize the Board of Supervisors to renew and expand the District. This petition does not represent a final decision.

APN	Parcel Address (if known)	Parcel Assessment Parcel %
0351 -089	83 MCALLISTER ST 402	\$110.05 0.00%
	•	
		Totals: \$110.05 0.00%
Yes, I pet	ition the Board of Supervisors to initiate spe	ecial assessment proceedings.
No Ido	not petition the Board of Supervisors to initi	ata spacial assassment areas adiags
140,100	not petition the board of Supervisors to mite	ate special assessment proceedings.
140,100	not pertion the board of Supervisors to mitte	ate special assessment proceedings.
110,100	O Supervisors to mitta	
No, rao	Show the Board of Supervisors to mitter	
	er or Authorized Representative	26 March 2019, Date
Signature of Own	er or Authorized Representative	26 March 2019
Signature of Own	er or Authorized Representative	26 March 2019 Date
Signature of Own	Blenda	26 March 2019
Signature of Own	er or Authorized Representative RARNETT	26 March 2019 Date 858-205-5748 or

Civic Center Community Benefit District 901 Market Street, Suite 490 San Francisco, CA 94103

Email: info@sfciviccenter.org

- 1. We are the owner(s) of property, or are authorized to represent the owner(s), within the proposed special assessment district to be named the "Civic Center CBD" or "District"), the boundaries of which are shown on the attached map and in the Management Plan for the Civic Center CBD* (hereafter "Plan").
- 2. We are or represent the persons and/or entities that would be obligated to pay the special assessments for the services, improvements and activities as described in the Plan. If the proposed District is established by the Board of Supervisors following the ballot election and public hearing, assessments would be collected for the first 15 years (July 1, 2019 June 30, 2034). Expenditure of those collected assessments for up to 6 months after the end of the assessment collection period (December 31, 2034), at which point the District would terminate if not renewed.
- **3.** We petition the Board of Supervisors to initiate special assessment district proceedings in accordance with applicable state and local laws (California Streets and Highways Code Sections 36600 et sq. "Property and Business Improvement District Law of 1994" as augmented by the City and County of San Francisco Business and Tax Regulation Code Article 15 "Business Improvement District Procedure Code").
- 4. We understand that upon receipt of this petition signed by property owners (or authorized representative of property owners) who will pay more than thirty percent (30%) of the proposed assessments, the Board of Supervisors may initiate proceedings to renew and expand the District. These proceedings will include balloting of property owners under which majority of weighted property owners who return a ballot may authorize the Board of Supervisors to renew and expand the District. This petition does not represent a final decision.

Legal Owner: MI	JRPHY TRUST	•		•	•
APN	Parcel Address (if known)		Parcel Assessment	Parcel %	
0351 -079	83 MCALLISTER ST 305		\$108.33	0.00%	
-		Totals:	\$108.33	0.00%	
	tition the Board of Supervisors to initiate spe not petition the Board of Supervisors to initia		•	·	
	· .				
	mhy		3/29/19		•
Signature of Own	er or Authorized Representative		Date		
Jost M	lurphy		jodiamurph	y.net	
Print Name of Ov	vner or Authorized Representative	Represe	entative Contact Phone or Er	mail	

PLEASE RETURN BY APRIL 12, 2019 TO:

Civic Center Community Benefit District 901 Market Street, Suite 490 San Francisco, CA 94103 Email: info@sfciviccenter.org

- 1. We are the owner(s) of property, or are authorized to represent the owner(s), within the proposed special assessment district to be named the "Civic Center Community Benefit District" (hereafter "Civic Center CBD" or "District"), the boundaries of which are shown on the attached map and in the Management Plan for the Civic Center CBD* (hereafter "Plan").
- 2. We are or represent the persons and/or entities that would be obligated to pay the special assessments for the services, improvements and activities as described in the Plan. If the proposed District is established by the Board of Supervisors following the ballot election and public hearing, assessments would be collected for the first 15 years (July 1, 2019 June 30, 2034). Expenditure of those collected assessments for up to 6 months after the end of the assessment collection period (December 31, 2034), at which point the District would terminate if not renewed.
- 3. We petition the Board of Supervisors to initiate special assessment district proceedings in accordance with applicable state and local laws (California Streets and Highways Code Sections 36600 et sq. "Property and Business Improvement District Law of 1994" as augmented by the City and County of San Francisco Business and Tax Regulation Code Article 15 "Business Improvement District Procedure Code").
- 4. We understand that upon receipt of this petition signed by property owners (or authorized representative of property owners) who will pay more than thirty percent (30%) of the proposed assessments, the Board of Supervisors may initiate proceedings to renew and expand the District. These proceedings will include balloting of property owners under which majority of weighted property owners who return a ballot may authorize the Board of Supervisors to renew and expand the District. This petition does not represent a final decision.

Legal Owner: BR	OWN PATRICIA					
APN	Parcel Address (if known)		Parcel Assessment		Parcel %	
0351 -084	83 MCALLISTER ST 310		\$113.49		0.00%	
			•			
		Totals:	\$113.49		0.00%	
Yes, I pe	tition the Board of Supervisors to initiate speci	al assessment	proceedings. Of U	y if	one	e
No, I do	not petition the Board of Supervisors to initiate	e special asses	sment proceedings.	0	ay	eek.
			heef's is	What	UD	vie.
			Claime	<u> 4. C</u>	nce	a year
Latr	icia Brown		4-3-1	19	· 	July,
Signature of Own	ner or Authorized Representative		Date			
- 1) ,			425-848	3-911	45	
Tati	RICIEL Stown		brown &	970	sbeg	10601.
Print Name of Ov	wner or Authorized Representative	Repres	entative Contact Phon	e or Email	\bigcup	·nef

PLEASE RETURN BY APRIL 12, 2019 TO:

Civic Center Community Benefit District 901 Market Street, Suite 490 San Francisco, CA 94103 Email: info@sfciviccenter.org

- 1. We are the owner(s) of property, or are authorized to represent the owner(s), within the proposed special assessment district to be named the "Civic Center CBD" or "District"), the boundaries of which are shown on the attached map and in the Management Plan for the Civic Center CBD* (hereafter "Plan").
- 2. We are or represent the persons and/or entities that would be obligated to pay the special assessments for the services, improvements and activities as described in the Plan. If the proposed District is established by the Board of Supervisors following the ballot election and public hearing, assessments would be collected for the first 15 years (July 1, 2019 June 30, 2034). Expenditure of those collected assessments for up to 6 months after the end of the assessment collection period (December 31, 2034), at which point the District would terminate if not renewed.
- 3. We petition the Board of Supervisors to initiate special assessment district proceedings in accordance with applicable state and local laws (California Streets and Highways Code Sections 36600 et sq. "Property and Business Improvement District Law of 1994" as augmented by the City and County of San Francisco Business and Tax Regulation Code Article 15 "Business Improvement District Procedure Code").
- 4. We understand that upon receipt of this petition signed by property owners (or authorized representative of property owners) who will pay more than thirty percent (30%) of the proposed assessments, the Board of Supervisors may initiate proceedings to renew and expand the District. These proceedings will include balloting of property owners under which majority of weighted property owners who return a ballot may authorize the Board of Supervisors to renew and expand the District. This petition does not represent a final decision.

Legal Owner: RICH	IARDS TRUST			
APN	Parcel Address (if known)	Parcel Asse	essment	Parcel %
0834 -061	77 VAN NESS AVE #610	\$152.05		0.00%
. ,		Totals: \$152.05		0.00%
	tion the Board of Supervisors to initiate spot petition the Board of Supervisors to init			
Signature of Owner	r or Authorized Representative	415)999- nvichar	- 12019 - 8512 Le Q 2mai	
Print Name of Own	ner or Authorized Representative	Representative Con	~ · · · · · · · · · · · · · · · · · · ·	11. 2000

PLEASE RETURN BY APRIL 12, 2019 TO:

Civic Center Community Benefit District 901 Market Street, Suite 490 San Francisco, CA 94103 Email: info@sfciviccenter.org

- 1. We are the owner(s) of property, or are authorized to represent the owner(s), within the proposed special assessment district to be named the "Civic Center Community Benefit District" (hereafter "Civic Center CBD" or "District"), the boundaries of which are shown on the attached map and in the Management Plan for the Civic Center CBD* (hereafter "Plan").
- 2. We are or represent the persons and/or entities that would be obligated to pay the special assessments for the services, improvements and activities as described in the Plan. If the proposed District is established by the Board of Supervisors following the ballot election and public hearing, assessments would be collected for the first 15 years (July 1, 2019 June 30, 2034). Expenditure of those collected assessments for up to 6 months after the end of the assessment collection period (December 31, 2034), at which point the District would terminate if not renewed.
- 3. We petition the Board of Supervisors to initiate special assessment district proceedings in accordance with applicable state and local laws (California Streets and Highways Code Sections 36600 et sq. "Property and Business Improvement District Law of 1994" as augmented by the City and County of San Francisco Business and Tax Regulation Code Article 15 "Business Improvement District Procedure Code").
- 4. We understand that upon receipt of this petition signed by property owners (or authorized representative of property owners) who will pay more than thirty percent (30%) of the proposed assessments, the Board of Supervisors may initiate proceedings to renew and expand the District. These proceedings will include balloting of property owners under which majority of weighted property owners who return a ballot may authorize the Board of Supervisors to renew and expand the District. This petition does not represent a final decision.

	Parcel Address (if known)	Parcel Assessment	Parcel %
837 -114	11 FRANKLIN ST 405	\$112.53	0.00%
		Totals: \$112.53	0.00%
Yes I net	ition the Board of Supervisors to initiate spe	ecial assessment proceedings	
	•		
No, I do i	not petition the Board of Supervisors to initi	ate special assessment proceedings.	
			,
<u> </u>			
		1 10 0 0	0
roclan		april 10, 201	9
Soe GU Signatule of Own	er or Authorized Representative	open 10, 201	9
	er or Authorized Representative	Open 10, 201 Date (415)601-7094	9

PLEASE RETURN BY APRIL 12, 2019 TO:

Representative Contact Phone or Email

Print Name of Owner or Authorized Representative

Civic Center Community Benefit District 901 Market Street, Suite 490 San Francisco, CA 94103 Email: info@sfciviccenter.org

- 1. We are the owner(s) of property, or are authorized to represent the owner(s), within the proposed special assessment district to be named the "Civic Center Community Benefit District" (hereafter "Civic Center CBD" or "District"), the boundaries of which are shown on the attached map and in the Management Plan for the Civic Center CBD* (hereafter "Plan").
- 2. We are or represent the persons and/or entities that would be obligated to pay the special assessments for the services, improvements and activities as described in the Plan. If the proposed District is established by the Board of Supervisors following the ballot election and public hearing, assessments would be collected for the first 15 years (July 1, 2019 June 30, 2034). Expenditure of those collected assessments for up to 6 months after the end of the assessment collection period (December 31, 2034), at which point the District would terminate if not renewed.
- **3.** We petition the Board of Supervisors to initiate special assessment district proceedings in accordance with applicable state and local laws (California Streets and Highways Code Sections 36600 et sq. "Property and Business Improvement District Law of 1994" as augmented by the City and County of San Francisco Business and Tax Regulation Code Article 15 "Business Improvement District Procedure Code").
- 4. We understand that upon receipt of this petition signed by property owners (or authorized representative of property owners) who will pay more than thirty percent (30%) of the proposed assessments, the Board of Supervisors may initiate proceedings to renew and expand the District. These proceedings will include balloting of property owners under which majority of weighted property owners who return a ballot may authorize the Board of Supervisors to renew and expand the District. This petition does not represent a final decision.

APN	Parcel Address (if known)	Parcel Assessment	Parcel %
0834 -065	77 VAN NESS AVE #704	\$147.68	0.00%
		Totals: \$147.68	0.00%
Yes, I pet	ition the Board of Supervisors to initiate sp	ecial assessment proceedings.	
	not petition the Board of Supervisors to init		
		1.1	
Mayora Signature of Owner	er or Authorized Representative	4//0//9 Date	
Michae	1 E. Mendonca	michael 77 VN	agmail.com

PLEASE RETURN BY APRIL 12, 2019 TO:

Print Name of Owner or Authorized Representative

Representative Contact Phone or Email

Civic Center Community Benefit District 901 Market Street, Suite 490 San Francisco, CA 94103 Email: info@sfciviccenter.org

- 1. We are the owner(s) of property, or are authorized to represent the owner(s), within the proposed special assessment district to be named the "Civic Center Community Benefit District" (hereafter "Civic Center CBD" or "District"), the boundaries of which are shown on the attached map and in the Management Plan for the Civic Center CBD* (hereafter "Plan").
- 2. We are or represent the persons and/or entities that would be obligated to pay the special assessments for the services, improvements and activities as described in the Plan. If the proposed District is established by the Board of Supervisors following the ballot election and public hearing, assessments would be collected for the first 15 years (July 1, 2019 June 30, 2034). Expenditure of those collected assessments for up to 6 months after the end of the assessment collection period (December 31, 2034), at which point the District would terminate if not renewed.
- 3. We petition the Board of Supervisors to initiate special assessment district proceedings in accordance with applicable state and local laws (California Streets and Highways Code Sections 36600 et sq. "Property and Business Improvement District Law of 1994" as augmented by the City and County of San Francisco Business and Tax Regulation Code Article 15 "Business Improvement District Procedure Code").
- 4. We understand that upon receipt of this petition signed by property owners (or authorized representative of property owners) who will pay more than thirty percent (30%) of the proposed assessments, the Board of Supervisors may initiate proceedings to renew and expand the District. These proceedings will include balloting of property owners under which majority of weighted property owners who return a ballot may authorize the Board of Supervisors to renew and expand the District. This petition does not represent a final decision.

Legal Owner: YEH	THEODORE				
APN	Parcel Address (if known)		Parcel Assessment	Parcel %	
0834 -072	77 VAN NESS AVE #801		\$145.76	0.00%	
		Totals:	\$145.76	0.00%	
	ition the Board of Supervisors to initiate spen				
MA	<i>f</i>		4/11/19		
Signature of which	or Apthorized Representative		Date -		
Theodore	Yeh	Ty	yeh26@gmail.com		, .
Print Name of Ow	mer or Authorized Representative .	Repres	entative Contact Phone	or Email	

PLEASE RETURN BY APRIL 12, 2019 TO:

Civic Center Community Benefit District 901 Market Street, Suite 490 San Francisco, CA 94103 Email: info@sfciviccenter.org

- 1. We are the owner(s) of property, or are authorized to represent the owner(s), within the proposed special assessment district to be named the "Civic Center Community Benefit District" (hereafter "Civic Center CBD" or "District"), the boundaries of which are shown on the attached map and in the Management Plan for the Civic Center CBD* (hereafter "Plan").
- 2. We are or represent the persons and/or entities that would be obligated to pay the special assessments for the services, improvements and activities as described in the Plan. If the proposed District is established by the Board of Supervisors following the ballot election and public hearing, assessments would be collected for the first 15 years (July 1, 2019 June 30, 2034). Expenditure of those collected assessments for up to 6 months after the end of the assessment collection period (December 31, -2034), at which point the District would terminate if not renewed.
- 3. We petition the Board of Supervisors to initiate special assessment district proceedings in accordance with applicable state and local laws (California Streets and Highways Code Sections 36600 et sq. "Property and Business Improvement District Law of 1994" as augmented by the City and County of San Francisco Business and Tax Regulation Code Article 15 "Business Improvement District Procedure Code").
- 4. We understand that upon receipt of this petition signed by property owners (or authorized representative of property owners) who will pay more than thirty percent (30%) of the proposed assessments, the Board of Supervisors may initiate proceedings to renew and expand the District. These proceedings will include balloting of property owners under which majority of weighted property owners who return a ballot may authorize the Board of Supervisors to renew and expand the District. This petition does not represent a final decision.

APN	Parcel Address (if known)		Parcel Assessment	Parcel %
0854 -018	55 PAGE ST 215		\$141.92	0.00%
		Totals	: \$141.92	0.00%
res, i per	ition the Board of Supervisors to initia	ate special assessifieri	proceedings.	
res, r per	ition the board of Supervisors to mitte	ate special assessment	procedings.	
	not petition the Board of Supervisors			
No, I do i	not petition the Board of Supervisors			
No, I do i	not petition the Board of Supervisors			
No, I do i	not petition the Board of Supervisors			
No, I do i				
No, I do i	and petition the Board of Supervisors	to initiate special asse:	ssment proceedings.	(172

PLEASE RETURN BY APRIL 12, 2019 TO:

Representative Contact Phone or Email

Print Name of Owner or Authorized Representative

Civic Center Community Benefit District 901 Market Street, Suite 490 San Francisco, CA 94103 Email: info@sfciviccenter.org

- 1. We are the owner(s) of property, or are authorized to represent the owner(s), within the proposed special assessment district to be named the "Civic Center Community Benefit District" (hereafter "Civic Center CBD" or "District"), the boundaries of which are shown on the attached map and in the Management Plan for the Civic Center CBD* (hereafter "Plan").
- 2. We are or represent the persons and/or entities that would be obligated to pay the special assessments for the services, improvements and activities as described in the Plan. If the proposed District is established by the Board of Supervisors following the ballot election and public hearing, assessments would be collected for the first 15 years (July 1, 2019 June 30, 2034). Expenditure of those collected assessments for up to 6 months after the end of the assessment collection period (December 31, 2034), at which point the District would terminate if not renewed.
- 3. We petition the Board of Supervisors to initiate special assessment district proceedings in accordance with applicable state and local laws (California Streets and Highways Code Sections 36600 et.sq. "Property and Business Improvement District Law of 1994" as augmented by the City and County of San Francisco Business and Tax Regulation Code Article 15 "Business Improvement District Procedure Code").
- 4. We understand that upon receipt of this petition signed by property owners (or authorized representative of property owners) who will pay more than thirty percent (30%) of the proposed assessments, the Board of Supervisors may initiate proceedings to renew and expand the District. These proceedings will include balloting of property owners under which majority of weighted property owners who return a ballot may authorize the Board of Supervisors to renew and expand the District. This petition does not represent a final decision.

APN	Parcel Address (if known)	Parcel Assessment	Parcel %
0351 -022	1182 MARKET ST	\$39,399.82	1.22%
		Totals: \$39,399.82	1.22%
	•		
Yes, I pet	tition the Board of Supervisors to initiate spe	cial assessment proceedings.	•
	tition the Board of Supervisors to initiate spe		
			· · · · · · · · · · · · · · · · · · ·
No, Tdo	not petition the Board of Supervisors to initial	ate special assessment proceedings.	
No, Tdo		ote special assessment proceedings. Oth/lo/lo	hollandlashnst.co

PLEASE RETURN BY APRIL 12, 2019 TO:

Civic Center Community Benefit District 901 Market Street, Suite 490 San Francisco, CA 94103 Email: info@sfciviccenter.org

- 1. We are the owner(s) of property, or are authorized to represent the owner(s), within the proposed special assessment district to be named the "Civic Center CBD" or "District"), the boundaries of which are shown on the attached map and in the Management Plan for the Civic Center CBD* (hereafter "Plan").
- 2. We are or represent the persons and/or entities that would be obligated to pay the special assessments for the services, improvements and activities as described in the Plan. If the proposed District is established by the Board of Supervisors following the ballot election and public hearing, assessments would be collected for the first 15 years (July 1, 2019 June 30, 2034). Expenditure of those collected assessments for up to 6 months after the end of the assessment collection period (December 31, 2034), at which point the District would terminate if not renewed.
- **3.** We petition the Board of Supervisors to initiate special assessment district proceedings in accordance with applicable state and local laws (California Streets and Highways Code Sections 36600 et sq. "Property and Business Improvement District Law of 1994" as augmented by the City and County of San Francisco Business and Tax Regulation Code Article 15 "Business Improvement District Procedure Code").
- 4. We understand that upon receipt of this petition signed by property owners (or authorized representative of property owners) who will pay more than thirty percent (30%) of the proposed assessments, the Board of Supervisors may initiate proceedings to renew and expand the District. These proceedings will include balloting of property owners under which majority of weighted property owners who return a ballot may authorize the Board of Supervisors to renew and expand the District. This petition does not represent a final decision.

APN	Parcel Address (if known)	Parcel Assessn	nent Parcel %
0351 -066	83 MCALLISTER ST	\$109.19	0.00%
		Totals: \$109.19	0.00%
No, I do i	not petition the Board of Supervisors to initia	te special assessment proceedin	gs. NO
			3-140
Sinta	Authorized Payroog testing	3/22	169
Signature of Own	er or Authorized Representative	3/27 Date	0 GMAIL CO.

PLEASE RETURN BY APRIL 12, 2019 TO:

Civic Center Community Benefit District 901 Market Street, Suite 490 San Francisco, CA 94103 Email: info@sfciviccenter.org

- 1. We are the owner(s) of property, or are authorized to represent the owner(s), within the proposed special assessment district to be named the "Civic Center Community Benefit District" (hereafter "Civic Center CBD" or "District"), the boundaries of which are shown on the attached map and in the Management Plan for the Civic Center CBD* (hereafter "Plan").
- 2. We are or represent the persons and/or entities that would be obligated to pay the special assessments for the services, improvements and activities as described in the Plan. If the proposed District is established by the Board of Supervisors following the ballot election and public hearing, assessments would be collected for the first 15 years (July 1, 2019 June 30, 2034). Expenditure of those collected assessments for up to 6 months after the end of the assessment collection period (December 31, 2034), at which point the District would terminate if not renewed.
- 3. We petition the Board of Supervisors to initiate special assessment district proceedings in accordance with applicable state and local laws (California Streets and Highways Code Sections 36600 et sq. "Property and Business Improvement District Law of 1994" as augmented by the City and County of San Francisco Business and Tax Regulation Code Article 15 "Business Improvement District Procedure Code").
- 4. We understand that upon receipt of this petition signed by property owners (or authorized representative of property owners) who will pay more than thirty percent (30%) of the proposed assessments, the Board of Supervisors may initiate proceedings to renew and expand the District. These proceedings will include balloting of property owners under which majority of weighted property owners who return a ballot may authorize the Board of Supervisors to renew and expand the District. This petition does not represent a final decision.

IPN	Parcel Address (if known)	Pa	ircel Assessment	Parcel %
351 -093	83-91 MCALLISTER ST	\$1	171.96	0.01%
			•	
		Totals: \$1	171.96	0.01%
[32] No. 10 to 10				
No, Ido r	not petition the Board of Supervisors to init	iate special assessme	ent proceedings.	
. No, I do r	not petition the Board of Supervisors to init	ate special assessme	ent proceedings.	
No, I do r	not petition the Board of Supervisors to init	ate special assessme	ent proceedings. 3-24-19	
0	not petition the Board of Supervisors to init	ate special assessme		

PLEASE RETURN BY APRIL 12, 2019 TO:

Representative Contact Phone or Email

Print Name of Owner or Authorized Representative

Civic Center Community Benefit District 901 Market Street, Suite 490 San Francisco, CA 94103 Email: info@sfciviccenter.org

- 1. We are the owner(s) of property, or are authorized to represent the owner(s), within the proposed special assessment district to be named the "Civic Center Community Benefit District" (hereafter "Civic Center CBD" or "District"), the boundaries of which are shown on the attached map and in the Management Plan for the Civic Center CBD* (hereafter "Plan").
- 2. We are or represent the persons and/or entities that would be obligated to pay the special assessments for the services, improvements and activities as described in the Plan. If the proposed District is established by the Board of Supervisors following the ballot election and public hearing, assessments would be collected for the first 15 years (July 1, 2019 June 30, 2034). Expenditure of those collected assessments for up to 6 months after the end of the assessment collection period (December 31, 2034), at which point the District would terminate if not renewed.
- **3.** We petition the Board of Supervisors to initiate special assessment district proceedings in accordance with applicable state and local laws (California Streets and Highways Code Sections 36600 et sq. "Property and Business Improvement District Law of 1994" as augmented by the City and County of San Francisco Business and Tax Regulation Code Article 15 "Business Improvement District Procedure Code").
- 4. We understand that upon receipt of this petition signed by property owners (or authorized representative of property owners) who will pay more than thirty percent (30%) of the proposed assessments, the Board of Supervisors may initiate proceedings to renew and expand the District. These proceedings will include balloting of property owners under which majority of weighted property owners who return a ballot may authorize the Board of Supervisors to renew and expand the District. This petition does not represent a final decision.

Legal Owner: SAI	NTOS NEPTALI & THERESA		
APN	Parcel Address (if known)	Parcel Assessment Parcel %	
0351 -094	83 MCALLISTER ST 407	\$174.97 0.01%	
•		Totals: \$174.97 0.01%	
No, I do i	not petition the Board of Supervisors to initi	ite special assessment proceedings.	
L. Carlina		. 5/05/17	
Signature of Own	er or Authorized Representative	Date	
Times	RESO CANTES	topsantice Year a	
Print Name of Ow	mer or Authorized Representative	Representative Contact Phone or Email	

PLEASE RETURN BY APRIL 12, 2019 TO:

Civic Center Community Benefit District 901 Market Street, Suite 490 San Francisco, CA 94103 Email: info@sfciviccenter.org

- 1. We are the owner(s) of property, or are authorized to represent the owner(s), within the proposed special assessment district to be named the "Civic Center Community Benefit District" (hereafter "Civic Center CBD" or "District"), the boundaries of which are shown on the attached map and in the Management Plan for the Civic Center CBD* (hereafter "Plan").
- 2. We are or represent the persons and/or entities that would be obligated to pay the special assessments for the services, improvements and activities as described in the Plan. If the proposed District is established by the Board of Supervisors following the ballot election and public hearing, assessments would be collected for the first 15 years (July 1, 2019 June 30, 2034). Expenditure of those collected assessments for up to 6 months after the end of the assessment collection period (December 31, 2034), at which point the District would terminate if not renewed.
- 3. We petition the Board of Supervisors to initiate special assessment district proceedings in accordance with applicable state and local laws (California Streets and Highways Code Sections 36600 et sq. "Property and Business Improvement District Law of 1994" as augmented by the City and County of San Francisco Business and Tax Regulation Code Article 15 "Business Improvement District Procedure Code").
- 4. We understand that upon receipt of this petition signed by property owners (or authorized representative of property owners) who will pay more than thirty percent (30%) of the proposed assessments, the Board of Supervisors may initiate proceedings to renew and expand the District. These proceedings will include balloting of property owners under which majority of weighted property owners who return a ballot may authorize the Board of Supervisors to renew and expand the District. This petition does not represent a final decision.

PN	Parcel Address (if known)		Parcel Assessment	Parcel %
351 -098	83-91 MCALLISTER ST		\$113.49	0.00%
		Totals:	\$113.49	0.00%
Yes, I petit	ion the Board of Supervisors to initiate spe	ecial assessment	proceedings.	
No John	at matition the Doord of Cumonicors to initi	ata spasial assass	mont proceedings	
No, I do no	ot petition the Board of Supervisors to initi	are special asses:	ment proceedings.	
* * * * * * * * * * * * * * * * * * * *				
· · ·			· · · · · · · · · · · · · · · · · · ·	· ·
		·		· · · · · · · · · · · · · · · · · · ·
		·	Si Man a	m /Q
teche	X Calton		21 MAR 2	0/9
jenature of Owner	or Authorized Representative		21 MAR 2 Date	0/9
ignature of Owner	r or Authorized Representative			0/9
ignature of Owner	r or Authorized Representative			0/9
ignature of Owner	r or Authorized Representative			0/9

PLEASE RETURN BY APRIL 12, 2019 TO:

Civic Center Community Benefit District 901 Market Street, Suite 490 San Francisco, CA 94103 Email: info@sfciviccenter.org

- 1. We are the owner(s) of property, or are authorized to represent the owner(s), within the proposed special assessment district to be named the "Civic Center CBD" or "District"), the boundaries of which are shown on the attached map and in the Management Plan for the Civic Center CBD* (hereafter "Plan").
- 2. We are or represent the persons and/or entities that would be obligated to pay the special assessments for the services, improvements and activities as described in the Plan. If the proposed District is established by the Board of Supervisors following the ballot election and public hearing, assessments would be collected for the first 15 years (July 1, 2019 June 30, 2034). Expenditure of those collected assessments for up to 6 months after the end of the assessment collection period (December 31, 2034), at which point the District would terminate if not renewed.
- 3. We petition the Board of Supervisors to initiate special assessment district proceedings in accordance with applicable state and local laws (California Streets and Highways Code Sections 36600 et sq. "Property and Business Improvement District Law of 1994" as augmented by the City and County of San Francisco Business and Tax Regulation Code Article 15 "Business Improvement District Procedure Code").
- 4. We understand that upon receipt of this petition signed by property owners (or authorized representative of property owners) who will pay more than thirty percent (30%) of the proposed assessments, the Board of Supervisors may initiate proceedings to renew and expand the District. These proceedings will include balloting of property owners under which majority of weighted property owners who return a ballot may authorize the Board of Supervisors to renew and expand the District. This petition does not represent a final decision.

Legal Owner: 690 VAN NESS LLC

APN Parcel Address (if known) Parcel Assessment Parcel %
0763 -012 690 VAN NESS AVE \$3,886.47 0.12%

Totals: \$3,886.47 0.12%

Yes, I petition the Board of Supervisors to initiate special assessment proceedings.

No, I do not petition the Board of Supervisors to initiate special assessment proceedings.

Signature of Owner or Authorized Representative

TAMBLE SHAM

ACO -438-3280

PLEASE RETURN BY APRIL 12, 2019 TO:

Print Name of Owner or Authorized Representative

Civic Center Community Benefit District 901 Market Street, Suite 490 San Francisco, CA 94103 Email: info@sfciviccenter.org

- 1. We are the owner(s) of property, or are authorized to represent the owner(s), within the proposed special assessment district to be named the "Civic Center Community Benefit District" (hereafter "Civic Center CBD" or "District"), the boundaries of which are shown on the attached map and in the Management Plan for the Civic Center CBD* (hereafter "Plan").
- 2. We are or represent the persons and/or entities that would be obligated to pay the special assessments for the services, improvements and activities as described in the Plan. If the proposed District is established by the Board of Supervisors following the ballot election and public hearing, assessments would be collected for the first 15 years (July 1, 2019 June 30, 2034). Expenditure of those collected assessments for up to 6 months after the end of the assessment collection period (December 31, 2034), at which point the District would terminate if not renewed.
- 3. We petition the Board of Supervisors to initiate special assessment district proceedings in accordance with applicable state and local laws (California Streets and Highways Code Sections 36600 et sq. "Property and Business Improvement District Law of 1994" as augmented by the City and County of San Francisco Business and Tax Regulation Code Article 15 "Business Improvement District Procedure Code").
- 4. We understand that upon receipt of this petition signed by property owners (or authorized representative of property owners) who will pay more than thirty percent (30%) of the proposed assessments, the Board of Supervisors may initiate proceedings to renew and expand the District. These proceedings will include balloting of property owners under which majority of weighted property owners who return a ballot may authorize the Board of Supervisors to renew and expand the District. This petition does not represent a final decision.

Legal Owner: KUL	J FAMILY TRUST		
APN	Parcel Address (if known)	Parcel Assessment	Parcel %
0768 -028	785 GOLDEN GATE AVE 303	\$330.36	0.01%
		Totals: \$330.36	0.01%
Yes, I pet	ition the Board of Supervisors to initiate spec	cial assessment proceedings.	
No, I do r	not petition the Board of Supervisors to initia	te special assessment proceedings.	
		. 1	
É	Mis	3/25/19	
Signature of Own	er or Authorized Representative	Date	
Ellir K	(00	· · · · · · · · · · · · · · · · · · ·	

PLEASE RETURN BY APRIL 12, 2019 TO:

Representative Contact Phone or Email

Print Name of Owner or Authorized Representative

Civic Center Community Benefit District 901 Market Street, Suite 490 San Francisco, CA 94103 Email: info@sfciviccenter.org

- 1. We are the owner(s) of property, or are authorized to represent the owner(s), within the proposed special assessment district to be named the "Civic Center CBD" or "District"), the boundaries of which are shown on the attached map and in the Management Plan for the Civic Center CBD* (hereafter "Plan").
- 2. We are or represent the persons and/or entities that would be obligated to pay the special assessments for the services, improvements and activities as described in the Plan. If the proposed District is established by the Board of Supervisors following the ballot election and public hearing, assessments would be collected for the first 15 years (July 1, 2019 June 30, 2034). Expenditure of those collected assessments for up to 6 months after the end of the assessment collection period (December 31, 2034), at which point the District would terminate if not renewed.
- 3. We petition the Board of Supervisors to initiate special assessment district proceedings in accordance with applicable state and local laws (California Streets and Highways Code Sections 36600 et sq. "Property and Business Improvement District Law of 1994" as augmented by the City and County of San Francisco Business and Tax Regulation Code Article 15 "Business Improvement District Procedure Code").
- 4. We understand that upon receipt of this petition signed by property owners (or authorized representative of property owners) who will pay more than thirty percent (30%) of the proposed assessments, the Board of Supervisors may initiate proceedings to renew and expand the District. These proceedings will include balloting of property owners under which majority of weighted property owners who return a ballot may authorize the Board of Supervisors to renew and expand the District. This petition does not represent a final decision.

Legal Owner: LAS	SICH CATHERINE A BUTLER			
APN	Parcel Address (if known)		Parcel Assessment	Parcel %
0768 -029	785 GOLDEN GATE AVE 304		\$327.80	0.01%
		•	٠.	
		Totals:	\$327.80	0.01%
	·			
	not petition the Board of Supervisors to initia			
(XX	nch		3/24/19	•
Signature of Own	er or Authorized Representative		Date	
Catherin	ie Butter Lasich	C	ablasich e gm. entative Contact Phone or Er	ail. iom
Print Name of Ow	ner or Authorized Representative	Repres	entative Contact Phone or Er	mail

PLEASE RETURN BY APRIL 12, 2019 TO:

Civic Center Community Benefit District 901 Market Street, Suite 490 San Francisco, CA 94103 Email: info@sfciviccenter.org

- 1. We are the owner(s) of property, or are authorized to represent the owner(s), within the proposed special assessment district to be named the "Civic Center Community Benefit District" (hereafter "Civic Center CBD" or "District"), the boundaries of which are shown on the attached map and in the Management Plan for the Civic Center CBD* (hereafter "Plan").
- 2. We are or represent the persons and/or entities that would be obligated to pay the special assessments for the services, improvements and activities as described in the Plan. If the proposed District is established by the Board of Supervisors following the ballot election and public hearing, assessments would be collected for the first 15 years (July 1, 2019 – June 30, 2034). Expenditure of those collected assessments for up to 6 months after the end of the assessment collection period (December 31, 2034), at which point the District would terminate if not renewed.
- 3. We petition the Board of Supervisors to initiate special assessment district proceedings in accordance with applicable state and local laws (California Streets and Highways Code Sections 36600 et sq. "Property and Business Improvement District Law of 1994" as augmented by the City and County of San Francisco Business and Tax Regulation Code Article 15 "Business Improvement District Procedure Code").
- 4. We understand that upon receipt of this petition signed by property owners (or authorized representative of property owners) who will pay more than thirty percent (30%) of the proposed assessments, the Board of Supervisors may initiate proceedings to renew and expand the District. These proceedings will include balloting of property owners under which majority of weighted property owners who return a ballot may authorize the Board of Supervisors to renew and expand the District. This petition does not represent a final decision.

Legal Owner: NG	YUXUAN			
APN	Parcel Address (if known)		Parcel Assessment	Parcel %
0768 -034	785 GOLDEN GATE AVE 404		\$327.23	0.01%
		Totals:	\$327.23	0.01%
	tition the Board of Supervisors to initiate spec			
Signature of Own	er or Authorized Representative		3 24 19 Date	
YUXU	an Na			
Print Name of Ov	vner or Authorized Representative	Represe	entative Contact Phone or Ei	mail

PLEASE RETURN BY APRIL 12, 2019 TO:

· Civic Center Community Benefit District 901 Market Street, Suite 490 San Francisco, CA 94103

Email: info@sfciviccenter.org

- 1. We are the owner(s) of property, or are authorized to represent the owner(s), within the proposed special assessment district to be named the "Civic Center CBD" or "District", the boundaries of which are shown on the attached map and in the Management Plan for the Civic Center CBD* (hereafter "Plan").
- 2. We are or represent the persons and/or entities that would be obligated to pay the special assessments for the services, improvements and activities as described in the Plan. If the proposed District is established by the Board of Supervisors following the ballot election and public hearing, assessments would be collected for the first 15 years (July 1, 2019 June 30, 2034). Expenditure of those collected assessments for up to 6 months after the end of the assessment collection period (December 31, 2034), at which point the District would terminate if not renewed.
- 3. We petition the Board of Supervisors to initiate special assessment district proceedings in accordance with applicable state and local laws (California Streets and Highways Code Sections 36600 et sq. "Property and Business Improvement District Law of 1994" as augmented by the City and County of San Francisco Business and Tax Regulation Code Article 15 "Business Improvement District Procedure Code").
- 4. We understand that upon receipt of this petition signed by property owners (or authorized representative of property owners) who will pay more than thirty percent (30%) of the proposed assessments, the Board of Supervisors may initiate proceedings to renew and expand the District. These proceedings will include balloting of property owners under which majority of weighted property owners who return a ballot may authorize the Board of Supervisors to renew and expand the District. This petition does not represent a final decision.

Legal Owner: THA	ADDEUS M TRELA REVOC TRUST			
APN	Parcel Address (if known)		Parcel Assessment	Parcel %
0768 -035	720 GOUGH ST 25	•	\$225.89	0.01%
		•		
		Totals:	\$225.89	0.01%
	•			
				· · · · · · · · · · · · · · · · · · ·
<u>Maca</u> Signature of Owne	Wests M. Trela er or Authorized Representative		March 27	2018
Thad	leas M. Thela	-		
Print Name of Ow	ner or Authorized Representative	Represe	entative Contact Phone or E	mail

PLEASE RETURN BY APRIL 12, 2019 TO:

Civic Center Community Benefit District 901 Market Street, Suite 490 San Francisco, CA 94103 Email: info@sfciviccenter.org

- 1. We are the owner(s) of property, or are authorized to represent the owner(s), within the proposed special assessment district to be named the "Civic Center Community Benefit District" (hereafter "Civic Center CBD" or "District"), the boundaries of which are shown on the attached map and in the Management Plan for the Civic Center CBD* (hereafter "Plan").
- 2. We are or represent the persons and/or entities that would be obligated to pay the special assessments for the services, improvements and activities as described in the Plan. If the proposed District is established by the Board of Supervisors following the ballot election and public hearing, assessments would be collected for the first 15 years (July 1, 2019 June 30, 2034). Expenditure of those collected assessments for up to 6 months after the end of the assessment collection period (December 31, 2034), at which point the District would terminate if not renewed.
- 3. We petition the Board of Supervisors to initiate special assessment district proceedings in accordance with applicable state and local laws (California Streets and Highways Code Sections 36600 et sq. "Property and Business Improvement District Law of 1994" as augmented by the City and County of San Francisco Business and Tax Regulation Code Article 15 "Business Improvement District Procedure Code").
- 4. We understand that upon receipt of this petition signed by property owners (or authorized representative of property owners) who will pay more than thirty percent (30%) of the proposed assessments, the Board of Supervisors may initiate proceedings to renew and expand the District. These proceedings will include balloting of property owners under which majority of weighted property owners who return a ballot may authorize the Board of Supervisors to renew and expand the District. This petition does not represent a final decision.

Legal Owner: THA	ADDEUS M TRELA REVOC TR			
APN	Parcel Address (if known)		Parcel Assessment	Parcel %
0768 -044	720 GOUGH ST 44		\$291.15	0.01%
	- · · · · ·			
		Totals:	\$291.15	0.01%
No, I do r	not petition the Board of Supervisors to initiate	e special asses	sment proceedings.	
Signature of Own	Leus M. Trela er or Authorized Representative		March 27	, 2018
Thado	leus M. Trela			

PLEASE RETURN BY APRIL 12, 2019 TO:

Representative Contact Phone or Email

Print Name of Owner or Authorized Representative

Civic Center Community Benefit District 901 Market Street, Suite 490 San Francisco, CA 94103 Email: info@sfciviccenter.org

- 1. We are the owner(s) of property, or are authorized to represent the owner(s), within the proposed special assessment district to be named the "Civic Center CBD" or "District"), the boundaries of which are shown on the attached map and in the Management Plan for the Civic Center CBD* (hereafter "Plan").
- 2. We are or represent the persons and/or entities that would be obligated to pay the special assessments for the services, improvements and activities as described in the Plan. If the proposed District is established by the Board of Supervisors following the ballot election and public hearing, assessments would be collected for the first 15 years (July 1, 2019 June 30, 2034). Expenditure of those collected assessments for up to 6 months after the end of the assessment collection period (December 31, 2034), at which point the District would terminate if not renewed.
- 3. We petition the Board of Supervisors to initiate special assessment district proceedings in accordance with applicable state and local laws (California Streets and Highways Code Sections 36600 et sq. "Property and Business Improvement District Law of 1994" as augmented by the City and County of San Francisco Business and Tax Regulation Code Article 15 "Business Improvement District Procedure Code").
- 4. We understand that upon receipt of this petition signed by property owners (or authorized representative of property owners) who will pay more than thirty percent (30%) of the proposed assessments, the Board of Supervisors may initiate proceedings to renew and expand the District. These proceedings will include balloting of property owners under which majority of weighted property owners who return a ballot may authorize the Board of Supervisors to renew and expand the District. This petition does not represent a final decision.

Legal Owner: Al	BALOS VICTOR			
APN	Parcel Address (if known)		Parcel Assessment	Parcel %
0768 -047	720 GOUGH ST 47		\$324.34	0.01%
*				
		Totals:	\$324.34	0.01%
	etition the Board of Supervisors to initiate spents not petition the Board of Supervisors to initi			
	· A	· · · · · · · · · · · · · · · · · · ·	3 00:10	- Victoria de la compansión de la compan
Signature of Ow	ner of Authorized Representative	·	3-29-19 Date	
Print Name of O	or Aba los wner or Authorized Representative	<u>VQ</u> Represi	57200 GMA entative Contact Phone or Er	IL . COM

PLEASE RETURN BY APRIL 12, 2019 TO:

Civic Center Community Benefit District 901 Market Street, Suite 490 San Francisco, CA 94103 Email: info@sfciviccenter.org

- 1. We are the owner(s) of property, or are authorized to represent the owner(s), within the proposed special assessment district to be named the "Civic Center Community Benefit District" (hereafter "Civic Center CBD" or "District"), the boundaries of which are shown on the attached map and in the Management Plan for the Civic Center CBD* (hereafter "Plan").
- 2. We are or represent the persons and/or entities that would be obligated to pay the special assessments for the services, improvements and activities as described in the Plan. If the proposed District is established by the Board of Supervisors following the ballot election and public hearing, assessments would be collected for the first 15 years (July 1, 2019 June 30, 2034). Expenditure of those collected assessments for up to 6 months after the end of the assessment collection period (December 31, 2034), at which point the District would terminate if not renewed.
- 3. We petition the Board of Supervisors to initiate special assessment district proceedings in accordance with applicable state and local laws (California Streets and Highways Code Sections 36600 et sq. "Property and Business Improvement District Law of 1994" as augmented by the City and County of San Francisco Business and Tax Regulation Code Article 15 "Business Improvement District Procedure Code").
- 4. We understand that upon receipt of this petition signed by property owners (or authorized representative of property owners) who will pay more than thirty percent (30%) of the proposed assessments, the Board of Supervisors may initiate proceedings to renew and expand the District. These proceedings will include balloting of property owners under which majority of weighted property owners who return a ballot may authorize the Board of Supervisors to renew and expand the District. This petition does not represent a final decision.

	Parcel Address (if known)		Parcel Assessment	Parcel %
768 -066	720 GOUGH ST 59		\$301.55	0.01%
		Totals:	\$301.55	0.01%
Yes, I pe	tition the Board of Supervisors to initiate spe	ecial assessment	proceedings.	
\subseteq				
No, I do	not petition the Board of Supervisors to initi	ate special assess	sment proceedings.	
				•
			1	
1	1		4	
1	1 1			
Lang	J. Lach	4	16/19	
1 0 1	er of Authorized Representative	4		
/ 6	per of Authorized Representative	_ 4	6 1 9 Date	
1 0 1	er of Authorized Representative	4		
1 0 1	er of Authorized Representative	_ 4		
ignature of Qw	ner of Authorized Representative	4		

PLEASE RETURN BY APRIL 12, 2019 TO:

Civic Center Community Benefit District 901 Market Street, Suite 490 San Francisco, CA 94103 Email: info@sfciviccenter.org

The full Civic Center CBD Management Plan and Engineer's Report can be found at http://www.sfciviccenter.org. For more information regarding formation of the Civic Center CBD, or if you believe any of the information stated in this petition is incorrect, please contact the Civic Center CBD at info@sfciviccenter.org.

Spending precious doubles for clean up is never ending & Useless in San Francisco. It must be addressed & Useless in San Francisco. It must be addressed

- 1. We are the owner(s) of property, or are authorized to represent the owner(s), within the proposed special assessment district to be named the "Civic Center Community Benefit District" (hereafter "Civic Center CBD" or "District"), the boundaries of which are shown on the attached map and in the Management Plan for the Civic Center CBD* (hereafter "Plan").
- 2. We are or represent the persons and/or entities that would be obligated to pay the special assessments for the services, improvements and activities as described in the Plan. If the proposed District is established by the Board of Supervisors following the ballot election and public hearing, assessments would be collected for the first 15 years (July 1, 2019 June 30, 2034). Expenditure of those collected assessments for up to 6 months after the end of the assessment collection period (December 31, 2034), at which point the District would terminate if not renewed.
- 3. We petition the Board of Supervisors to initiate special assessment district proceedings in accordance with applicable state and local laws (California Streets and Highways Code Sections 36600 et sq. "Property and Business Improvement District Law of 1994" as augmented by the City and County of San Francisco Business and Tax Regulation Code Article 15 "Business Improvement District Procedure Code").
- 4. We understand that upon receipt of this petition signed by property owners (or authorized representative of property owners) who will pay more than thirty percent (30%) of the proposed assessments, the Board of Supervisors may initiate proceedings to renew and expand the District. These proceedings will include balloting of property owners under which majority of weighted property owners who return a ballot may authorize the Board of Supervisors to renew and expand the District. This petition does not represent a final decision.

Legal Owner: JO	YCE KOLOMYJEC 2011 TRUST			
APN	Parcel Address (if known)		Parcel Assessment	Parcel %
0768 -069	720 GOUGH ST 69		\$227.88	0.01%
		Totals:	\$227.88	0.01%
	tition the Board of Supervisors to initiate spo		· .	· .
No, I do	not petition the Board of Supervisors to initi	ate special assess	sment proceedings.	
Signature of Own	er or Authorized Representative	·	3/30/10 Date	-
JOYCE Brist Name of Co	KOLO MYSEC vner or Authorized Representative		107 49 entative Contact Phone or E	

PLEASE RETURN BY APRIL 12, 2019 TO:

Civic Center Community Benefit District 901 Market Street, Suite 490 San Francisco, CA 94103 Email: info@sfciviccenter.org

- 1. We are the owner(s) of property, or are authorized to represent the owner(s), within the proposed special assessment district to be named the "Civic Center Community Benefit District" (hereafter "Civic Center CBD" or "District"), the boundaries of which are shown on the attached map and in the Management Plan for the Civic Center CBD* (hereafter "Plan").
- 2. We are or represent the persons and/or entities that would be obligated to pay the special assessments for the services, improvements and activities as described in the Plan. If the proposed District is established by the Board of Supervisors following the ballot election and public hearing, assessments would be collected for the first 15 years (July 1, 2019 June 30, 2034). Expenditure of those collected assessments for up to 6 months after the end of the assessment collection period (December 31, 2034), at which point the District would terminate if not renewed.
- 3. We petition the Board of Supervisors to initiate special assessment district proceedings in accordance with applicable state and local laws (California Streets and Highways Code Sections 36600 et sq. "Property and Business Improvement District Law of 1994" as augmented by the City and County of San Francisco Business and Tax Regulation Code Article 15 "Business Improvement District Procedure Code").
- 4. We understand that upon receipt of this petition signed by property owners (or authorized representative of property owners) who will pay more than thirty percent (30%) of the proposed assessments, the Board of Supervisors may initiate proceedings to renew and expand the District. These proceedings will include balloting of property owners under which majority of weighted property owners who return a ballot may authorize the Board of Supervisors to renew and expand the District. This petition does not represent a final decision.

Legal Owner: WR	APE C WAYNE & WONG HARRY			
APN	Parcel Address (if known)		Parcel Assessment	Parcel %
0768 -071	785 GOLDEN GATE AVE 405		\$327.23	0.01%
			•	
		Totals:	\$327.23	0.01%
Yes, I pet	ition the Board of Supervisors to initiate spec	ial assessment	proceedings.	
No, I do r	not petition the Board of Supervisors to initiat	te special assess	sment proceedings.	
4				
1/	\bigcap	<u> </u>	3//-	
102		•	3/22/19	•
Signature of Own	er or Authorized Representative /		Date	
1/1/16				
	UMO/NOS		3/22/19	9
Print Name of Ow	vney or Authorized Representative	Repres	entative Contact Phone or Er	mail
	/	•	<i>t</i>	,

PLEASE RETURN BY APRIL 12, 2019 TO:

Civic Center Community Benefit District
901 Market Street, Suite 490
San Francisco, CA 94103
Email: info@sfciviccenter.org

- 1. We are the owner(s) of property, or are authorized to represent the owner(s), within the proposed special assessment district to be named the "Civic Center CBD" or "District"), the boundaries of which are shown on the attached map and in the Management Plan for the Civic Center CBD* (hereafter "Plan").
- 2. We are or represent the persons and/or entities that would be obligated to pay the special assessments for the services, improvements and activities as described in the Plan. If the proposed District is established by the Board of Supervisors following the ballot election and public hearing, assessments would be collected for the first 15 years (July 1, 2019 June 30, 2034). Expenditure of those collected assessments for up to 6 months after the end of the assessment collection period (December 31, 2034), at which point the District would terminate if not renewed.
- 3. We petition the Board of Supervisors to initiate special assessment district proceedings in accordance with applicable state and local laws (California Streets and Highways Code Sections 36600 et sq. "Property and Business Improvement District Law of 1994" as augmented by the City and County of San Francisco Business and Tax Regulation Code Article 15 "Business Improvement District Procedure Code").
- 4. We understand that upon receipt of this petition signed by property owners (or authorized representative of property owners) who will pay more than thirty percent (30%) of the proposed assessments, the Board of Supervisors may initiate proceedings to renew and expand the District. These proceedings will include balloting of property owners under which majority of weighted property owners who return a ballot may authorize the Board of Supervisors to renew and expand the District. This petition does not represent a final decision.

Legal Owner: RO	DRIGUEZ OLGA R		
APN	Parcel Address (if known)	Parcel Assessment Par	cel %
0785 -129	388 FULTON ST 609	\$91.93 0.0	0%
		Totals: \$91.93 0.0	0%
Yes, I pet	tition the Board of Supervisors to initiate sp	cial assessment proceedings.	
No, I do	not petition the Board of Supervisors to init	ate special assessment proceedings.	
	0 1 (· alladia	
Signatura of Own	er or Authorized Representative	Date	
Signature of Own	er of Authorized Aprescribative	Date	
Olga R	? Podnavez	orod 225 photmail	DM
Print Name of Ow	vner or Authorized Representative	Representative Contact Phone or Email	

PLEASE RETURN BY APRIL 12, 2019 TO:

Civic Center Community Benefit District 901 Market Street, Suite 490 San Francisco, CA 94103 Email: info@sfciviccenter.org

- 1. We are the owner(s) of property, or are authorized to represent the owner(s), within the proposed special assessment district to be named the "Civic Center Community Benefit District" (hereafter "Civic Center CBD" or "District"), the boundaries of which are shown on the attached map and in the Management Plan for the Civic Center CBD* (hereafter "Plan").
- 2. We are or represent the persons and/or entities that would be obligated to pay the special assessments for the services, improvements and activities as described in the Plan. If the proposed District is established by the Board of Supervisors following the ballot election and public hearing, assessments would be collected for the first 15 years (July 1, 2019 June 30, 2034). Expenditure of those collected assessments for up to 6 months after the end of the assessment collection period (December 31, 2034), at which point the District would terminate if not renewed.
- 3. We petition the Board of Supervisors to initiate special assessment district proceedings in accordance with applicable state and local laws (California Streets and Highways Code Sections 36600 et sq. "Property and Business Improvement District Law of 1994" as augmented by the City and County of San Francisco Business and Tax Regulation Code Article 15 "Business Improvement District Procedure Code").
- 4. We understand that upon receipt of this petition signed by property owners (or authorized representative of property owners) who will pay more than thirty percent (30%) of the proposed assessments, the Board of Supervisors may initiate proceedings to renew and expand the District. These proceedings will include balloting of property owners under which majority of weighted property owners who return a ballot may authorize the Board of Supervisors to renew and expand the District. This petition does not represent a final decision.

APN Parcel Address (if known) Parcel Assessment 0809 -037 342 HAYES ST G \$226.58 Need Armed Guards Totals: \$226.58 Yes, I petition the Board of Supervisors to initiate special assessment proceedings. No, I do not petition the Board of Supervisors to initiate special assessment proceedings.	
Need Armed Guards Totals: \$226.58 Yes, I petition the Board of Supervisors to initiate special assessment proceedings.	Parcel %
Yes, I petition the Board of Supervisors to initiate special assessment proceedings.	0.01%
Yes, I petition the Board of Supervisors to initiate special assessment proceedings.	•
Yes, I petition the Board of Supervisors to initiate special assessment proceedings.	9-0.01% 9-DVUG54
No, I do not petition the Board of Supervisors to initiate special assessment proceedings.	`
Signature of Qwner or Authorized Representative Date Date	219
MARY SUZN EDINGAN Print Name of Owner or Authorized Representative Representative Contact Phone or En	79

PLEASE RETURN BY APRIL 12, 2019 TO:

Civic Center Community Benefit District 901 Market Street, Suite 490 San Francisco, CA 94103 Email: info@sfciviccenter.org

- 1. We are the owner(s) of property, or are authorized to represent the owner(s), within the proposed special assessment district to be named the "Civic Center Community Benefit District" (hereafter "Civic Center CBD" or "District"), the boundaries of which are shown on the attached map and in the Management Plan for the Civic Center CBD* (hereafter "Plan").
- 2. We are or represent the persons and/or entities that would be obligated to pay the special assessments for the services, improvements and activities as described in the Plan. If the proposed District is established by the Board of Supervisors following the ballot election and public hearing, assessments would be collected for the first 15 years (July 1, 2019 June 30, 2034). Expenditure of those collected assessments for up to 6 months after the end of the assessment collection period (December 31, 2034), at which point the District would terminate if not renewed.
- 3. We petition the Board of Supervisors to initiate special assessment district proceedings in accordance with applicable state and local laws (California Streets and Highways Code Sections 36600 et sq. "Property and Business Improvement District Law of 1994" as augmented by the City and County of San Francisco Business and Tax Regulation Code Article 15 "Business Improvement District Procedure Code").
- 4. We understand that upon receipt of this petition signed by property owners (or authorized representative of property owners) who will pay more than thirty percent (30%) of the proposed assessments, the Board of Supervisors may initiate proceedings to renew and expand the District. These proceedings will include balloting of property owners under which majority of weighted property owners who return a ballot may authorize the Board of Supervisors to renew and expand the District. This petition does not represent a final decision.

Legal Owner: LEE	FAMILY TRUST					•					
APN	Parcel Addres	s (if known)			Parcel Ass	sessment		Parcel 9	%		
0816 -014	347-351 HAYE	S ST		•	\$1,782.28		•.	0.06%			
	•			T-4-1	64 702 20			0.05%	_		
				iotais:	\$1,782.28	,		0.06%			
Yes, I peti	ition the Board of Supe	ervisors to initi	ate special asse	ssment p	oroceeding	s.					
	not petition the Board										L
Afficiant Afficiant Control of the C	APPROX. 3				•	_	15 YEAR	SI S	700	LONG	Ť
Danie	l J. Lee	TTE		. <i>L</i>	1-5-	-201	9				
_	er or Authorized Repre し	_				Date	•				
LEE F	AMILY TR	UST	•	j	-408	-268	8-0926				
Drint Name of Ove	ner or Authorized Ren	recentative		Ranrace	antative Co	ntact Phon	o or Email				

PLEASE RETURN BY APRIL 12, 2019 TO:

Civic Center Community Benefit District 901 Market Street, Suite 490 San Francisco, CA 94103 Email: info@sfciviccenter.org

The full Civic Center CBD Management Plan and Engineer's Report can be found at http://www.sfciviccenter.org. For more information regarding formation of the Civic Center CBD, or if you believe any of the information stated in this petition is incorrect, please contact the Civic Center CBD at info@sfciviccenter.org.

* I WOULD SUPPERT A 10-YEAR PERIOD AND 50% INCREASE
FROM PERIOD

1566

- 1. We are the owner(s) of property, or are authorized to represent the owner(s), within the proposed special assessment district to be named the "Civic Center Community Benefit District" (hereafter "Civic Center CBD" or "District"), the boundaries of which are shown on the attached map and in the Management Plan for the Civic Center CBD* (hereafter "Plan").
- 2. We are or represent the persons and/or entities that would be obligated to pay the special assessments for the services, improvements and activities as described in the Plan. If the proposed District is established by the Board of Supervisors following the ballot election and public hearing, assessments would be collected for the first 15 years (July 1, 2019 June 30, 2034). Expenditure of those collected assessments for up to 6 months after the end of the assessment collection period (December 31, 2034), at which point the District would terminate if not renewed.
- 3. We petition the Board of Supervisors to initiate special assessment district proceedings in accordance with applicable state and local laws (California Streets and Highways Code Sections 36600 et sq. "Property and Business Improvement District Law of 1994" as augmented by the City and County of San Francisco Business and Tax Regulation Code Article 15 "Business Improvement District Procedure Code").
- 4. We understand that upon receipt of this petition signed by property owners (or authorized representative of property owners) who will pay more than thirty percent (30%) of the proposed assessments, the Board of Supervisors may initiate proceedings to renew and expand the District. These proceedings will include balloting of property owners under which majority of weighted property owners who return a ballot may authorize the Board of Supervisors to renew and expand the District. This petition does not represent a final decision.

APN	Parcel Address (if known)	Parcel Assessment	Parcel %
0816 -015	335 HAYES ST	\$2,197.11	0.07%
		Totals: \$2,197.11	0.07%
Yes, I pet	ition the Board of Supervisors to initiate spec	cial assessment proceedings.	
No Idor	not petition the Board of Supervisors to initia	te special assessment proceedings	
110,1001	Tot petition the board of Supervisors to midd	te special account proceedings.	
	1		· · · · · · · · · · · · · · · · · · ·
	<i>//</i>		
-forte fi	Agent for owner	3/27/2019	•
Signature of Own	Agent for owner er or Authorized Representative	3/27/2019 Date	
Signature of Own	Agent for owner er or Authorized Representative		•
Signature of Own	er or Authorized Representative		•

PLEASE RETURN BY APRIL 12, 2019 TO:

Civic Center Community Benefit District 901 Market Street, Suite 490 San Francisco, CA 94103 Email: info@sfciviccenter.org

- 1. We are the owner(s) of property, or are authorized to represent the owner(s), within the proposed special assessment district to be named the "Civic Center Community Benefit District" (hereafter "Civic Center CBD" or "District"), the boundaries of which are shown on the attached map and in the Management Plan for the Civic Center CBD* (hereafter "Plan").
- 2. We are or represent the persons and/or entities that would be obligated to pay the special assessments for the services, improvements and activities as described in the Plan. If the proposed District is established by the Board of Supervisors following the ballot election and public hearing, assessments would be collected for the first 15 years (July 1, 2019 June 30, 2034). Expenditure of those collected assessments for up to 6 months after the end of the assessment collection period (December 31, 2034), at which point the District would terminate if not renewed.
- 3. We petition the Board of Supervisors to initiate special assessment district proceedings in accordance with applicable state and local laws (California Streets and Highways Code Sections 36600 et sq. "Property and Business Improvement District Law of 1994" as augmented by the City and County of San Francisco Business and Tax Regulation Code Article 15 "Business Improvement District Procedure Code").
- 4. We understand that upon receipt of this petition signed by property owners (or authorized representative of property owners) who will pay more than thirty percent (30%) of the proposed assessments, the Board of Supervisors may initiate proceedings to renew and expand the District. These proceedings will include balloting of property owners under which majority of weighted property owners who return a ballot may authorize the Board of Supervisors to renew and expand the District. This petition does not represent a final decision.

APN	Parcel Address (if known)	Parcel A	ssessment	Parcel %
0816 -024	282-284 LINDEN ST	\$540.10		0.02%
	•	Totals: \$540.10		0.02%
140,7401	not petition the Board of Supervisors to initia	ite special assessment pro	ceedings.	
No, 1401	not petition the Board of Supervisors to Initia	ite special assessment pro	oceedings.	
July 1	Rad Augus	ite special assessment pro	ach Inia	,
Mejoh	Addustration the Board of Supervisors to Initial Control of Supervisors to	ite special assessment pro	nceedings.	,
Mejoh	Barlauin	22/Ma	nch froig	,
Mejoh	Barlauin	22/Ma (45) 6	nch froig	, 7

PLEASE RETURN BY APRIL 12, 2019 TO:

Civic Center Community Benefit District 901 Market Street, Suite 490 San Francisco, CA 94103 Email: info@sfciviccenter.org

- 1. We are the owner(s) of property, or are authorized to represent the owner(s), within the proposed special assessment district to be named the "Civic Center Community Benefit District" (hereafter "Civic Center CBD" or "District"), the boundaries of which are shown on the attached map and in the Management Plan for the Civic Center CBD* (hereafter "Plan").
- 2. We are or represent the persons and/or entities that would be obligated to pay the special assessments for the services, improvements and activities as described in the Plan. If the proposed District is established by the Board of Supervisors following the ballot election and public hearing, assessments would be collected for the first 15 years (July 1, 2019 June 30, 2034). Expenditure of those collected assessments for up to 6 months after the end of the assessment collection period (December 31, 2034), at which point the District would terminate if not renewed.
- 3. We petition the Board of Supervisors to initiate special assessment district proceedings in accordance with applicable state and local laws (California Streets and Highways Code Sections 36600 et sq. "Property and Business Improvement District Law of 1994" as augmented by the City and County of San Francisco Business and Tax Regulation Code Article 15 "Business Improvement District Procedure Code").
- 4. We understand that upon receipt of this petition signed by property owners (or authorized representative of property owners) who will pay more than thirty percent (30%) of the proposed assessments, the Board of Supervisors may initiate proceedings to renew and expand the District. These proceedings will include balloting of property owners under which majority of weighted property owners who return a ballot may authorize the Board of Supervisors to renew and expand the District. This petition does not represent a final decision.

Legal Owner: GU	JTHRIDGE KARSTEN		
APN	Parcel Address (if known)	Parcel Assessment	Parcel %
0816 -068	234 LINDEN ST	\$328.05	0.01%
		Totals: \$328.05	0.01%
No, I do	not petition the Board of Supervisors to ir	nitiate special assessment proceedings.	
No, I do	not petition the Board of Supervisors to ir	nitiate special assessment proceedings.	
s 7			
	10010C	3/11/19	•.
Standard of Own	ner or Authorized Representative	Date	
signature of Owl	rer of Authorized Representative	Date	•
KARTEN	S JHRIK IE	KARTY® SWIC	NET
1 1 1 2			

PLEASE RETURN BY APRIL 12, 2019 TO:

Civic Center Community Benefit District 901 Market Street, Suite 490 San Francisco, CA 94103 Email: info@sfciviccenter.org

- 1. We are the owner(s) of property, or are authorized to represent the owner(s), within the proposed special assessment district to be named the "Civic Center CBD" or "District"), the boundaries of which are shown on the attached map and in the Management Plan for the Civic Center CBD* (hereafter "Plan").
- 2. We are or represent the persons and/or entities that would be obligated to pay the special assessments for the services, improvements and activities as described in the Plan. If the proposed District is established by the Board of Supervisors following the ballot election and public hearing, assessments would be collected for the first 15 years (July 1, 2019 June 30, 2034). Expenditure of those collected assessments for up to 6 months after the end of the assessment collection period (December 31, 2034), at which point the District would terminate if not renewed.
- 3. We petition the Board of Supervisors to initiate special assessment district proceedings in accordance with applicable state and local laws (California Streets and Highways Code Sections 36600 et sq. "Property and Business Improvement District Law of 1994" as augmented by the City and County of San Francisco Business and Tax Regulation Code Article 15 "Business Improvement District Procedure Code").
- 4. We understand that upon receipt of this petition signed by property owners (or authorized representative of property owners) who will pay more than thirty percent (30%) of the proposed assessments, the Board of Supervisors may initiate proceedings to renew and expand the District. These proceedings will include balloting of property owners under which majority of weighted property owners who return a ballot may authorize the Board of Supervisors to renew and expand the District. This petition does not represent a final decision.

Legal Owner: CHI	U WONG FAMILY LIVING TRUST				
APN	Parcel Address (if known	1)		Parcel Assessment	Parcel %
0816 -103	240 LINDEN ST	,		\$331.34	0.01%
			Totals:	\$331.34	0.01%
	ition the Board of Supervisors to not petition the Board of Supervis	•	·	- -	
Signature of Owner	er or Authorized Representative	· ·		MINCh 21, 2010 Date	
Daina					

PLEASE RETURN BY APRIL 12, 2019 TO:

Civic Center Community Benefit District 901 Market Street, Suite 490 San Francisco, CA 94103 Email: info@sfciviccenter.org

- 1. We are the owner(s) of property, or are authorized to represent the owner(s), within the proposed special assessment district to be named the "Civic Center Community Benefit District" (hereafter "Civic Center CBD" or "District"), the boundaries of which are shown on the attached map and in the Management Plan for the Civic Center CBD* (hereafter "Plan").
- 2. We are or represent the persons and/or entities that would be obligated to pay the special assessments for the services, improvements and activities as described in the Plan. If the proposed District is established by the Board of Supervisors following the ballot election and public hearing, assessments would be collected for the first 15 years (July 1, 2019 June 30, 2034). Expenditure of those collected assessments for up to 6 months after the end of the assessment collection period (December 31, 2034), at which point the District would terminate if not renewed.
- 3. We petition the Board of Supervisors to initiate special assessment district proceedings in accordance with applicable state and local laws (California Streets and Highways Code Sections 36600 et sq. "Property and Business Improvement District Law of 1994" as augmented by the City and County of San Francisco Business and Tax Regulation Code Article 15 "Business Improvement District Procedure Code").
- 4. We understand that upon receipt of this petition signed by property owners (or authorized representative of property owners) who will pay more than thirty percent (30%) of the proposed assessments, the Board of Supervisors may initiate proceedings to renew and expand the District. These proceedings will include balloting of property owners under which majority of weighted property owners who return a ballot may authorize the Board of Supervisors to renew and expand the District. This petition does not represent a final decision.

Legal Owner:	NATIONAL	CENTER	FOR INTERNATIO
Ū			

APN	Parcel Address (if known)	Parcel Assessment	Parcel %
0833 -003	131-150 OAK ST	\$26,788.08	0.83%
0833 -015	230 FELL ST	\$4,151.77	0.13%
0837 -067	129 OAK ST	\$7,480.70	0.23%
		Totals: \$38,420.55	1.19%

	Yes, I petition the Board of Supervisors to initiate special assessment proceedings.
ÌX	No, I do not petition the Board of Supervisors to initiate special assessment proceedings

Signature of Owner or Authorized Representative

Print Name of Owner or Authorized Representative

729/19 Date

415-865-6040 daniela noisst.org

PLEASE RETURN BY APRIL 12, 2019 TO:

Civic Center Community Benefit District 901 Market Street, Suite 490 San Francisco, CA 94103 Email: info@sfciviccenter.org

- 1. We are the owner(s) of property, or are authorized to represent the owner(s), within the proposed special assessment district to be named the "Civic Center CBD" or "District"), the boundaries of which are shown on the attached map and in the Management Plan for the Civic Center CBD* (hereafter "Plan").
- 2. We are or represent the persons and/or entities that would be obligated to pay the special assessments for the services, improvements and activities as described in the Plan. If the proposed District is established by the Board of Supervisors following the ballot election and public hearing, assessments would be collected for the first 15 years (July 1, 2019 June 30, 2034). Expenditure of those collected assessments for up to 6 months after the end of the assessment collection period (December 31, 2034), at which point the District would terminate if not renewed.
- 3. We petition the Board of Supervisors to initiate special assessment district proceedings in accordance with applicable state and local laws (California Streets and Highways Code Sections 36600 et sq. "Property and Business Improvement District Law of 1994" as augmented by the City and County of San Francisco Business and Tax Regulation Code Article 15 "Business Improvement District Procedure Code").
- 4. We understand that upon receipt of this petition signed by property owners (or authorized representative of property owners) who will pay more than thirty percent (30%) of the proposed assessments, the Board of Supervisors may initiate proceedings to renew and expand the District. These proceedings will include balloting of property owners under which majority of weighted property owners who return a ballot may authorize the Board of Supervisors to renew and expand the District. This petition does not represent a final decision.

Legal Owner: GO	OUGH & FELL LLC			
APN	Parcel Address (if known)		Parcel Assessment	Parcel %
0833 -014	230-298 GOUGH ST		\$3,675.36	0.11%
		Totals:	\$3,675.36	0.11%
No, I do	not petition the Board of Supervisors to initiate spec	cial.assess	sment proceedings.	
Signature of Own	ner or Authorized Representative	Fell	3 7 7 Date	019.
La la	wner or Authorized Representative	Renres	415-613-	7195

PLEASE RETURN BY APRIL 12, 2019 TO:

Civic Center Community Benefit District 901 Market Street, Suite 490 San Francisco, CA 94103 Email: info@sfciviccenter.org

- 1. We are the owner(s) of property, or are authorized to represent the owner(s), within the proposed special assessment district to be named the "Civic Center Community Benefit District" (hereafter "Civic Center CBD" or "District"), the boundaries of which are shown on the attached map and in the Management Plan for the Civic Center CBD* (hereafter "Plan").
- 2. We are or represent the persons and/or entities that would be obligated to pay the special assessments for the services, improvements and activities as described in the Plan. If the proposed District is established by the Board of Supervisors following the ballot election and public hearing, assessments would be collected for the first 15 years (July 1, 2019 – June 30, 2034). Expenditure of those collected assessments for up to 6 months after the end of the assessment collection period (December 31, 2034), at which point the District would terminate if not renewed.
- 3. We petition the Board of Supervisors to initiate special assessment district proceedings in accordance with applicable state and local laws (California Streets and Highways Code Sections 36600 et sq. "Property and Business Improvement District Law of 1994" as augmented by the City and County of San Francisco Business and Tax Regulation Code Article 15 "Business Improvement District Procedure Code").
- 4. We understand that upon receipt of this petition signed by property owners (or authorized representative of property owners) who will pay more than thirty percent (30%) of the proposed assessments, the Board of Supervisors may initiate proceedings to renew and expand the District. These proceedings will include balloting of property owners under which majority of weighted property owners who return a ballot may authorize the Board of Supervisors to renew and expand the District. This petition does not represent a final decision.

Legal Owner: EXI	MPT TRUST THE			
APN	Parcel Address (if known)		Parcel Assessment	Parcel %
0834 -008	110 FRANKLIN ST		\$6,004.64	0.19%
		Totals:	\$6,004.64	0.19%
Yes, I pe	tition the Board of Supervisors to initiate spe	ecial assessment į	oroceedings.	
		•		
No, I do	not petition the Board of Supervisors to initi	ate special assess	ment proceedings.	
			•	
		· ·	,	-
	1		1	
8. Jan () -	1 Nustro		3/12/19	
Signature of Olyn				
Signature of Own	ver as Authorized Pobiscontative		Dita	
	ner or Authorized Representative		Date	
	ner or Authorized Representative		Date	
Emily Izing	Losenverg Trustur		Date Date Date Date	ion

PLEASE RETURN BY APRIL 12, 2019 TO:

Civic Center Community Benefit District 901 Market Street, Suite 490 San Francisco, CA 94103

Email: info@sfciviccenter.org

FELL SMEST SAYS MO

PETITION TO THE SAN FRANCISCO BOARD OF SUPERVISORS TO RENEW AND EXPAND THE CIVIC CENTER COMMUNITY BENEFIT DISTRICT

- 1. We are the owner(s) of property, or are authorized to represent the owner(s), within the proposed special assessment district to be named the "Civic Center CBD" or "District"), the boundaries of which are shown on the attached map and in the Management Plan for the Civic Center CBD* (hereafter "Plan").
- 2. We are or represent the persons and/or entities that would be obligated to pay the special assessments for the services, improvements and activities as described in the Plan. If the proposed District is established by the Board of Supervisors following the ballot election and public hearing, assessments would be collected for the first 15 years (July 1, 2019 June 30, 2034). Expenditure of those collected assessments for up to 6 months after the end of the assessment collection period (December 31, 2034), at which point the District would terminate if not renewed.
- 3. We petition the Board of Supervisors to initiate special assessment district proceedings in accordance with applicable state and local laws (California Streets and Highways Code Sections 36600 et sq. "Property and Business Improvement District Law of 1994" as augmented by the City and County of San Francisco Business and Tax Regulation Code Article 15 "Business Improvement District Procedure Code").
- **4.** We understand that upon receipt of this petition signed by property owners (or authorized representative of property owners) who will pay more than thirty percent (30%) of the proposed assessments, the Board of Supervisors may initiate proceedings to renew and expand the District. These proceedings will include balloting of property owners under which majority of weighted property owners who return a ballot may authorize the Board of Supervisors to renew and expand the District. This petition does not represent a final decision.

						,
Legal Owner: CCW	/ TRUST	1000				
APN	Parcel Address (i	f known)		Parcel Assessment	Parcel %	· ·
0834 -016	155 FELL ST			\$1,900.26	0.06%	•
•					•	
			Totals:	\$1,900.26	0.06%	
	· .					
Yes, I peti	tion the Board of Supervi	sors to initiate special	assessment	proceedings.		
No Idon	ot petition the Board of S	Supervisors to initiate s	necial access	ment proceedings		
10,100 II		supervisors to initiate s	peciai assess	silient proceedings.	~ ~ ~ ~	Tal.
	1220001	<u> </u>	101	11.12 W	14A7 H	7.01/6
		\supset				
			~	2/23/19		
Citratura of Own	r or Authorized Represen	- tativa		Date		
Signature of Owne	Or Authorized Achresen	llauve		. Date	·	
	· · · · · · · · · · · · · · · · · · ·		11.7	1 00011	•	
1 HM YOK	HOI MHIL	·	911	111958)		
Print Name of Owi	ner or Authorized Repres	entative	Repres	entative Contact Phone	or Email	
<u> </u>		. — . — v)	1 0 5 /2	in wir	BLONCK 3	
£ 3	5m 10	MEUSIL			12000	•
7 -		PLEASE RETURN BY Civic Center Comm				
	\sim)	901 Market St	•	· ·		
\mathcal{O}	\mathcal{M} .		co, CA 94103			
	·	Email: info@s				•
				·		
The full Civic Cent	er CBD Management Plan	and Engineer's Report	t can be four	nd at http://www.sfc	iviccenter.org, For	more

information regarding formation of the Civic Center CBD, or if you believe any of the information stated in this petition is incorrect.

please contact the Civic Center CBD at info@sfciviccenter.org.

ALGINTI THE REMEWAL 1574 TAR

- 1. We are the owner(s) of property, or are authorized to represent the owner(s), within the proposed special assessment district to be named the "Civic Center Community Benefit District" (hereafter "Civic Center CBD" or "District"), the boundaries of which are shown on the attached map and in the Management Plan for the Civic Center CBD* (hereafter "Plan").
- 2. We are or represent the persons and/or entities that would be obligated to pay the special assessments for the services, improvements and activities as described in the Plan. If the proposed District is established by the Board of Supervisors following the ballot election and public hearing, assessments would be collected for the first 15 years (July 1, 2019 June 30, 2034). Expenditure of those collected assessments for up to 6 months after the end of the assessment collection period (December 31, 2034), at which point the District would terminate if not renewed.
- 3. We petition the Board of Supervisors to initiate special assessment district proceedings in accordance with applicable state and local laws (California Streets and Highways Code Sections 36600 et sq. "Property and Business Improvement District Law of 1994" as augmented by the City and County of San Francisco Business and Tax Regulation Code Article 15 "Business Improvement District Procedure Code").
- 4. We understand that upon receipt of this petition signed by property owners (or authorized representative of property owners) who will pay more than thirty percent (30%) of the proposed assessments, the Board of Supervisors may initiate proceedings to renew and expand the District. These proceedings will include balloting of property owners under which majority of weighted property owners who return a ballot may authorize the Board of Supervisors to renew and expand the District. This petition does not represent a final decision.

PN	Parcel Address (if known)		Parcel Assessment	Parcel %
834 -047	77 VAN NESS AVE #506		\$146.29	0.00%
		Totals:	\$146.29	0.00%
Yes, I pet	ition the Board of Supervisors to initiate spe	cial assessment _l	proceedings.	•
No Idor				
L/ 110, 140 i	not petition the Board of Supervisors to initia	ite special assess	ment proceedings.	
V 1 110, 140 1	not petition the Board of Supervisors to initia	ite special assess	ment proceedings.	
2- W	not petition the Board of Supervisors to Initia		ment proceedings. 3 レンの「しな	

PLEASE RETURN BY APRIL 12, 2019 TO:

Print Name of Owner or Authorized Representative

Representative Contact Phone or Email

Civic Center Community Benefit District 901 Market Street, Suite 490 San Francisco, CA 94103 Email: info@sfciviccenter.org

- 1. We are the owner(s) of property, or are authorized to represent the owner(s), within the proposed special assessment district to be named the "Civic Center Community Benefit District" (hereafter "Civic Center CBD" or "District"), the boundaries of which are shown on the attached map and in the Management Plan for the Civic Center CBD* (hereafter "Plan").
- 2. We are or represent the persons and/or entities that would be obligated to pay the special assessments for the services, improvements and activities as described in the Plan. If the proposed District is established by the Board of Supervisors following the ballot election and public hearing, assessments would be collected for the first 15 years (July 1, 2019 June 30, 2034). Expenditure of those collected assessments for up to 6 months after the end of the assessment collection period (December 31, 2034), at which point the District would terminate if not renewed.
- 3. We petition the Board of Supervisors to initiate special assessment district proceedings in accordance with applicable state and local laws (California Streets and Highways Code Sections 36600 et sq. "Property and Business Improvement District Law of 1994" as augmented by the City and County of San Francisco Business and Tax Regulation Code Article 15 "Business Improvement District Procedure Code").
- 4. We understand that upon receipt of this petition signed by property owners (or authorized representative of property owners) who will pay more than thirty percent (30%) of the proposed assessments, the Board of Supervisors may initiate proceedings to renew and expand the District. These proceedings will include balloting of property owners under which majority of weighted property owners who return a ballot may authorize the Board of Supervisors to renew and expand the District. This petition does not represent a final decision.

Legal Owner: YAI	NG SHUCHUN		
APN	Parcel Address (if known)	Parcel Assessment	Parcel %
0837 -108	11 FRANKLIN ST 305	\$112.53	0.00%
		Totals: \$112.53	0.00%
	tition the Board of Supervisors to initiate spe	cial assessment proceedings. $m{h}_{i}^{i}$ ate special assessment proceedings. $m{h}_{i}^{i}$	y correpanies should pa
Signature of Own	er or Authorized Representative	0312012019	
Shach Print Name of Ow	vner or Authorized Representative	Yang Shuhun 2 22) Representative Contact Phone or	My rail. (o~

PLEASE RETURN BY APRIL 12, 2019 TO:

Civic Center Community Benefit District 901 Market Street, Suite 490 San Francisco, CA 94103 Email: info@sfciviccenter.org

- 1. We are the owner(s) of property, or are authorized to represent the owner(s), within the proposed special assessment district to be named the "Civic Center Community Benefit District" (hereafter "Civic Center CBD" or "District"), the boundaries of which are shown on the attached map and in the Management Plan for the Civic Center CBD* (hereafter "Plan").
- 2. We are or represent the persons and/or entities that would be obligated to pay the special assessments for the services, improvements and activities as described in the Plan. If the proposed District is established by the Board of Supervisors following the ballot election and public hearing, assessments would be collected for the first 15 years (July 1, 2019 June 30, 2034). Expenditure of those collected assessments for up to 6 months after the end of the assessment collection period (December 31, 2034), at which point the District would terminate if not renewed.
- 3. We petition the Board of Supervisors to initiate special assessment district proceedings in accordance with applicable state and local laws (California Streets and Highways Code Sections 36600 et sq. "Property and Business Improvement District Law of 1994" as augmented by the City and County of San Francisco Business and Tax Regulation Code Article 15 "Business Improvement District Procedure Code").
- 4. We understand that upon receipt of this petition signed by property owners (or authorized representative of property owners) who will pay more than thirty percent (30%) of the proposed assessments, the Board of Supervisors may initiate proceedings to renew and expand the District. These proceedings will include balloting of property owners under which majority of weighted property owners who return a ballot may authorize the Board of Supervisors to renew and expand the District. This petition does not represent a final decision.

Legal Owner: SHA	ANAHAN CHRISTOPHER			
APN	Parcel Address (if known)		Parcel Assessment	Parcel %
0854 -035	55 PAGE ST 315		\$124,49	0.00%
		Totals:	\$124.49	0.00%
Yes, I pet	ition the Board of Supervisors to initiate spe	ecial assessment	proceedings.	
No Idor	not petition the Board of Supervisors to initi	ate special assess	sment proceedings	
[A] No, (ao (to pension the sound of supervisors to find	ate special asses.	Smem proceedings.	•
21			2 125 120 0	
Signature of Own	er or Authorized Representative	·	5/20/2019 Date	•
Christool	er Shanahan	CS	shanahan09@	yahoo.com
	ner or Authorized Representative	Repres	entative Contact Phone or E	mail

PLEASE RETURN BY APRIL 12, 2019 TO:

Civic Center Community Benefit District 901 Market Street, Suite 490 San Francisco, CA 94103 Email: info@sfciviccenter.org

- 1. We are the owner(s) of property, or are authorized to represent the owner(s), within the proposed special assessment district to be named the "Civic Center Community Benefit District" (hereafter "Civic Center CBD" or "District"), the boundaries of which are shown on the attached map and in the Management Plan for the Civic Center CBD* (hereafter "Plan").
- 2. We are or represent the persons and/or entities that would be obligated to pay the special assessments for the services, improvements and activities as described in the Plan. If the proposed District is established by the Board of Supervisors following the ballot election and public hearing, assessments would be collected for the first 15 years (July 1, 2019 June 30, 2034). Expenditure of those collected assessments for up to 6 months after the end of the assessment collection period (December 31, 2034), at which point the District would terminate if not renewed.
- 3. We petition the Board of Supervisors to initiate special assessment district proceedings in accordance with applicable state and local laws (California Streets and Highways Code Sections 36600 et sq. "Property and Business Improvement District Law of 1994" as augmented by the City and County of San Francisco Business and Tax Regulation Code Article 15 "Business Improvement District Procedure Code").
- **4.** We understand that upon receipt of this petition signed by property owners (or authorized representative of property owners) who will pay more than thirty percent (30%) of the proposed assessments, the Board of Supervisors may initiate proceedings to renew and expand the District. These proceedings will include balloting of property owners under which majority of weighted property owners who return a ballot may authorize the Board of Supervisors to renew and expand the District. This petition does not represent a final decision.

Legal Owner: LIN	IG CHOOI CHOOI		
APN	Parcel Address (if known)	Parcel Assessment	Parcel %
0854 -148	31 PAGE ST 206	\$161.46	0.00%
		Totals: \$161.46	0.00%
No, I do	not petition the Board of Supervisors to initi	ate special assessment proceedings.	
No, I do	not petition the Board of Supervisors to initi	ate special assessment proceedings.	·
Signature, of Own	ie or Authorized Representative	APR · 10 · 19	· · · · · · · · · · · · · · · · · · ·
CHOOL	CHOO! LING	lingsallie @ya	hoo com

PLEASE RETURN BY APRIL 12, 2019 TO:

Print Name of Owner or Authorized Representative

Representative Contact Phone or Email

Civic Center Community Benefit District 901 Market Street, Suite 490 San Francisco, CA 94103 Email: info@sfciviccenter.org

- 1. We are the owner(s) of property, or are authorized to represent the owner(s), within the proposed special assessment district to be named the "Civic Center Community Benefit District" (hereafter "Civic Center CBD" or "District"), the boundaries of which are shown on the attached map and in the Management Plan for the Civic Center CBD* (hereafter "Plan").
- 2. We are or represent the persons and/or entities that would be obligated to pay the special assessments for the services, improvements and activities as described in the Plan. If the proposed District is established by the Board of Supervisors following the ballot election and public hearing, assessments would be collected for the first 15 years (July 1, 2019 – June 30, 2034). Expenditure of those collected assessments for up to 6 months after the end of the assessment collection period (December 31. 2034), at which point the District would terminate if not renewed.
- 3. We petition the Board of Supervisors to initiate special assessment district proceedings in accordance with applicable state and local laws (California Streets and Highways Code Sections 36600 et sq. "Property and Business Improvement District Law of 1994" as augmented by the City and County of San Francisco Business and Tax Regulation Code Article 15 "Business Improvement District Procedure Code").
- 4. We understand that upon receipt of this petition signed by property owners (or authorized representative of property owners) who will pay more than thirty percent (30%) of the proposed assessments, the Board of Supervisors may initiate proceedings to renew and expand the District. These proceedings will include balloting of property owners under which majority of weighted property owners who return a ballot may authorize the Board of Supervisors to renew and expand the District. This petition does not represent a final decision.

APN	Parcel Address (if known)		Parcel Assessment	Parcel %
0854 -078	55 PAGE ST 518		\$66.56	0.00%
		Totals:	\$66.56	0.00%
No, I do	not petition the Board of Supervisors to initi	ate special asses	sment proceedings.	
USE THE:		•		RA PARKIA
USE THE:	»t	•		RA PARKIN
USE THE:		•		RAPARKIA
Bh		•		RAPARKIN
Bh	#87 DOLLARS YOU COL METER TICKE	•	FROM ME FOI LEVABLE! 3/25/10	RAPARKIA

PLEASE RETURN BY APRIL 12, 2019 TO:

Civic Center Community Benefit District 901 Market Street, Suite 490 San Francisco, CA 94103

Email: info@sfciviccenter.org

Office of the Mayor san francisco



LONDON N. BREED MAYOR

Slo

TO:

Angela Calvillo, Clerk of the Board of Supervisors

FROM:

Sophia Kittler

RE:

Resolution of Intention - Renewal and Expansion - Civic Center

Community Benefit District

DATE:

April 30, 2019

Resolution declaring the intention of the Board of Supervisors to renew and expand a property-based business improvement district known as the "Civic Center Community Benefit District" and levy a multi-year assessment on all parcels in the district; approving the management district plan and engineer's report and proposed boundaries map for the district; ordering and setting a time and place for a public hearing of the Board of Supervisors, sitting as a Committee of the Whole, on July 16, 2019 at 3:00 p.m.; approving the form of the Notice of Public Hearing and Assessment Ballot Proceeding, and Assessment Ballot; directing environmental findings; and directing the Clerk of the Board of Supervisors to give notice of the public hearing and balloting, as required by law.

Please note that Supervisors Haney and Brown are co-sponsors of this legislation.

Should you have any questions, please contact Sophia Kittler at 415-554-6153.

SK