Recording Requested by and when Recorded Mail to:

Helen Mar Office of Economic and Workforce Development 1 Dr. Carlton B. Goodlett Place, Room 448, San Francisco, CA 94102

CUNTURNED COPY of document reserved

07/08/2019,2019K791779

On This document that and the compared with the original state of the compared wither original state of the compared with the

APN: (Block/Lot):

Situs (Street Address):

Resolution to Establish (Renew and Expand) – North of Market/Tenderloin Community Benefit District (Assessment Diagram)

Title



City and County of San Francisco

City Hall 1 Dr. Carlton B. Goodlett Place San Francisco, CA 94102-4689

Certified Copy

Resolution

190469 [Resolution to Establish (Renew and Expand) - North of Market/Tenderloin Community Benefit District]

Sponsor: Haney

Resolution to establish (renew and expand) the property-based business improvement district known as the "North of Market/Tenderloin Community Benefit District," ordering the levy and collection of assessments against property located in that District for 15 years commencing with FY2019-2020, subject to conditions as specified; and making environmental findings.

6/25/2019 Board of Supervisors - ADOPTED

Ayes: 10 - Brown, Fewer, Haney, Mandelman, Mar, Peskin, Safai, Stefani, Walton and Yee

Excused: 1 - Ronen

6/28/2019 Mayor - APPROVED

STATE OF CALIFORNIA CITY AND COUNTY OF SAN FRANCISCO

CLERK'S CERTIFICATE

I do hereby certify that the foregoing Resolution is a full, true, and correct copy of the original thereof on file in this office.

IN WITNESS WHEREOF, I have hereunto set my hand and affixed the offical seal of the City and County of San Francisco.

July 03, 2019

Date

Angela Calvillo Clerk of the Board

[Resolution to Establish (Renew and Expand) - North of Market/Tenderloin Community Benefit District]

Resolution to establish (renew and expand) the property-based business improvement district known as the "North of Market/Tenderloin Community Benefit District," ordering the levy and collection of assessments against property located in that District for 15 years commencing with FY2019-2020, subject to conditions as specified; and making environmental findings.

WHEREAS, Pursuant to the Property and Business Improvement Law of 1994, California Streets and Highways Code, Sections 36600 et seq. ("1994 Act"), as augmented by Article 15 of the San Francisco Business and Tax Regulations Code ("Article 15"), collectively, the "Business Assessment Law," the Board of Supervisors adopted Resolution No. 195-19, entitled "Resolution declaring the intention of the Board of Supervisors to renew and expand a property-based business improvement district known as the

'North of Market/Tenderloin Community Benefit District' and levy a multi-year assessment on all parcels in the district; approving the management district plan and engineer's report and proposed boundaries map for the district; ordering and setting a time and place for a public hearing of the Board of Supervisors, sitting as a Committee of the Whole, on June 25, 2019, at 3:00 p.m.; approving the form of the Notice of Public Hearing and Assessment Ballot Proceeding, and Assessment Ballot; directing environmental findings; and directing the Clerk of the Board of Supervisors to give notice of the public hearing and balloting, as required by law." (the "Resolution of Intention," Board of Supervisors File No. 190363); and

WHEREAS, The Resolution of Intention to renew and expand the North of Market/Tenderloin Community Benefit District (the "North of Market/Tenderloin CBD" or "District"), among other things, approved the North of Market/Tenderloin CBD Management

District Plan (the "District Management Plan"), a detailed District Assessment Engineer's Report, a Boundaries Map, and the form of the Notice of Public Hearing and Assessment Ballot Proceeding, that are all on file with Clerk of the Board of Supervisors in File No. 190363; and

WHEREAS, The Board of Supervisors caused notice of a public hearing concerning the proposed formation of the North of Market/Tenderloin CBD, and the proposed levy of assessments against property located within the District for a period of 15 years, from FY2019-2020 through FY2033-2034; and

WHEREAS, The Board of Supervisors has caused ballots to be mailed to the record owner of each parcel proposed to be assessed within the District, as required by law; and

WHEREAS, A District Management Plan was filed with the Board on April 23, 2019, containing information about the proposed district and assessments as required by California Streets and Highways Code, Section 36622; and

WHEREAS, A detailed Engineer's Report dated January 2019, was filed with the Clerk of the Board on April 23, 2019, as prepared by Terrance E. Lowell, California Registered Professional Engineer No. 13398, entitled "North of Market/Tenderloin Community Benefit District Engineer's Report," supporting the assessments within the proposed district; and

WHEREAS, A Proposed Boundaries Map was submitted to the Clerk of the Board of Supervisors pursuant to California Streets and Highways Code, Section 3110 on April 23, 2019; and

WHEREAS, A public hearing concerning the proposed formation of the North of Market/Tenderloin CBD and the proposed levy of assessments within such District was held pursuant to the notice on June 25, 2019, at 3 p.m., in the Board's Legislative Chambers located on the Second Floor of City Hall, 1 Dr. Carlton B. Goodlett Place, San Francisco, California; and

1

2

WHEREAS, At the public hearing, the testimony of all interested persons for or against the proposed formation of the District, the levy of assessments on property within the District, the extent of the District, and the furnishing of specified types of improvements, services and activities within the District, was heard and considered, and a full, fair and complete meeting and hearing was held; and

WHEREAS, The Board of Supervisors heard and considered all objections or protests to the proposed assessments and the Director of the Department of Elections tabulated the assessment ballots submitted and not withdrawn, in support of or in opposition to the proposed assessments, and the Clerk of the Board determined that a majority of the ballots cast (weighted according to the proportional financial obligations of the property) by the owners of record of the property located within the proposed District did not oppose establishing the proposed District; and

WHEREAS, The public interest, convenience and necessity require the renewal and expansion of the proposed North of Market/Tenderloin Community Benefit District; and

WHEREAS, In the opinion of the Board of Supervisors, the property within the District will be specially benefited by the improvements, services and activities funded by the assessments; and no assessment has been imposed on any parcel which exceeds the reasonable cost of the proportional special benefit conferred on that parcel; now, therefore, be it

RESOLVED, That the Board of Supervisors declares as follows:

Section 1. MANAGEMENT DISTRICT PLAN, DISTRICT ASSESSMENT ENGINEER'S REPORT, AND BOUNDARIES MAP. The Board hereby approves the January 2019, Management District Plan and District Assessment Engineer's Report, including the estimates of the costs of the property-related services, activities and improvements set forth in the plan, and the assessment of said costs on the properties that will specially benefit from

such services, activities and improvements. The Board also hereby approves the January 2019, Boundaries, showing the exterior boundaries of the District, and ratifies and approves the Assessment Ballot and the City's use of such ballot, which Assessment Ballot is on file with the Clerk of the Board of Supervisors in File No. 190363 and is hereby declared to be a part of the Resolution as if set forth fully herein. A copy of the January 2019, Management District Plan, the District Assessment Engineer's Report, and the Boundaries Map are on file with the Clerk of the Board of Supervisors in File No. 190363, which is hereby declared to be a part of the Resolution as if set forth fully herein.

Section 2. FINDING OF NO MAJORITY PROTEST. The Board of Supervisors hereby finds that a majority protest does not exist as defined in Section 4(e) of Article XIIID of the California Constitution and Section 53753 of the California Government Code with respect to the renewal and expansion of the North of Market/Tenderloin Community Benefit District. All objections or protests both written and oral, are hereby duly overruled.

Section 3. ESTABLISHMENT OF DISTRICT. Pursuant to the 1994 Act and Article 15, the renewed and expanded property-based business improvement district designated as the "North of Market/Tenderloin Community Benefit District" is hereby established.

Section 4. DESCRIPTION OF DISTRICT. The North of Market/Tenderloin Community Benefit District shall include all parcels of real property within the district. The proposed District contains approximately 800 identified parcels located on approximately 41 whole or partial blocks.

Specifically, the exterior District boundaries are:

- Polk Street from O'Farrell Street to Turk Street
- Turk Street (north side only) from Polk Street to Larkin Street
- Larkin Street (east side only) from Turk Street to McAllister Street
- McAllister Street (north side only) from Larkin Street to Leavenworth

• Market Street (north side only) from Charles J Brenham Place to Mason Street

- Mason Street (west side only) from Market Street to O'Farrell Street
- O'Farrell Street (south side only) from Mason Street to Taylor Street
- O'Farrell Street from Taylor Street to Larkin Street

 O'Farrell Street from Larkin Street to Polk Street, excluding APN 0716-002 Reference should be made to the detailed maps and the lists of parcels identified by Assessor Parcel Number that are contained in the January 2019, Management District Plan, in order to determine which specific parcels are included in the North of Market/Tenderloin Community Benefit District.

Section 5. FINDING OF BENEFIT. The Board of Supervisors hereby finds that the property within the District will be benefited by the improvements and activities funded by the assessments proposed to be levied.

Section 6. SYSTEM OF ASSESSMENTS. (a) Annual assessments will be levied to pay for the activities to be provided within the District, commencing with FY2019-2020, and continuing for 15 years, ending with FY2033-2034. For purposes of levying and collecting assessments within the District, a fiscal year shall commence on each July 1st and end on the following June 30th.

(b) The amount of the proposed assessments to be levied and collected for FY2019-2020 shall be a maximum of \$1,963,840.10 (as shown in the Management District Plan and the Engineer's Report dated January 2019,). The amount of assessments to be levied and collected in fiscal years 2 through 15 may be increased annually by the North of Market/Tenderloin Community Benefit District corporation Board of Directors by an amount not to exceed the change in the Consumer Price Index for All Urban Consumers in the San Francisco-Oakland-San Jose Consolidated Metropolitan Statistical Area, or 4%, whichever is more.

(c) The method and basis of levying and collecting the assessment shall be as set forth in the District Management Plan.

(1) The levy of the assessments shall commence with FY2019-2020. Each year the assessment shall be due and payable in two equal installments. The first installment shall be due on November 1 of each fiscal year during the life of the District, and shall become delinquent on December 10 of that fiscal year. The second installment shall be due on February 1 of each fiscal year during the life of the District, and shall become delinquent on April 10 of that fiscal year.

(2) Nonpayment of the assessment shall have the same lien priority and delinquent payment penalties and be subject to the same enforcement procedures and remedies as the ad valorem property tax. All delinquent payment of assessments shall be subject to interest and penalties. The City Treasurer and Tax Collector will enforce imposition of interest and penalties and collection of delinquent assessments pursuant to the Business Assessment Law and City Business and Tax Regulations Code Article 6, as each may be amended from time to time.

Section 7. USE OF REVENUES. The proposed property-related services, improvements and activities for the District include:

Clean and Safe: The Clean and Safe portion of this program includes, but is not limited to, sidewalk cleaning, sidewalk pressure washing, trash collection, graffiti removal, landscape maintenance,, Safe Passage, block safety groups, a camera network, and public space activation.

Marketing and Economic Development: Marketing and Economic Development includes, but is not limited to, destination marketing, branding, events, media relations, website, and district stakeholder outreach

Administration: Administration includes, but is not limited to, a professional staff to properly manage programs, communicate with stakeholders, to provide leadership, and represent the community with one clear voice. Also included are office expenses, professional services, organizational expenses such as insurance, the cost to conduct a yearly financial review.

Contingency/Reserve/City Fees: Contingency/reserve/city fees include, but is not limited to, an operating reserve budget as a contingency for any payment of delinquencies, uncollectible assessments, Community Benefit District renewal efforts, and/or unseen budget adjustments.

Section 8. AUTHORITY TO CONTRACT. The Board of Supervisors may contract with a separate private entity to administer the improvements, services and activities set forth in Section 7, as provided in California Streets and Highways Code, Sections 36612 and 36650. Any such entity shall hold the funds it receives from the City and County of San Francisco ("City") in trust for the improvements, services and activities set forth in Section 7. Any such entity that holds funds in trust for purposes related to the contract shall deliver, at no expense to the City, a balance sheet and the related statement of income and cash flows for each fiscal year, all in reasonable detail acceptable to City, reviewed by a Certified Public Accountant (CPA); this review shall include a statement of negative assurance from the CPA. In addition, or alternatively, the Controller in his or her discretion or the Office of Economic and Workforce Development in its discretion, may require the private entity to deliver, at no expense to the City, an annual independent audit report by a Certified Public Accountant of all such funds. The CPA review and/or audit may be funded from assessment proceeds as part of the general administration of the District. At all times the Board of Supervisors shall reserve full rights of accounting of these funds. The Office of Economic and Workforce

Development shall be the City agency responsible for coordination between the City and the District.

Section 9. AMENDMENTS. The properties in the District established by this Resolution shall be subject to any amendments to the 1994 Act, and City Business and Tax Regulations Code, Article 6 and Article 15.

Section 10. RECORDATION OF NOTICE AND DIAGRAM. The County Clerk is hereby authorized and directed to record a notice and an assessment diagram pursuant to Section 36627 of the California Streets and Highways Code, following adoption of this Resolution.

Section 11. LEVY OF ASSESSMENT. The adoption of this Resolution and recordation of the notice and assessment diagram pursuant to Section 36627 of the California Streets and Highways Code constitutes the levy of an assessment in each of the fiscal years referred to in the District Management Plan. Each year, the Assessor shall enter on the County Assessment Roll opposite each lot or parcel of land the amount of the assessment and such assessment shall be collected in the same manner as the County property taxes are collected.

Section 12. BASELINE SERVICES. To ensure that assessment revenues from the District are used to enhance the current level of services provided by the City within the District, the establishment of the District will not affect the City's policy to continue to provide the same level of service to the areas encompassed by the District as it provides to other similar areas of the City for the duration of the District, provided, however, that in the event of a significant downturn in citywide revenues, the Board of Supervisors may reduce the level of municipal services citywide, including within the District.

Section 13. ENVIRONMENTAL FINDINGS. The Planning Department has determined that the actions contemplated in this Resolution are in compliance with the

California Environmental Quality Act (California Public Resources Code, Sections 21000 *et seq.*). Said determination is on file with the Clerk of the Board of Supervisors in File No. 190469, which is hereby declared to be a part of this Resolution as if set forth fully herein.



City and County of San Francisco Tails

City Hall 1 Dr. Carlton B. Goodlett Place San Francisco, CA 94102-4689

Resolution

File Number: 190469

Date Passed: June 25, 2019

Resolution to establish (renew and expand) the property-based business improvement district known as the "North of Market/Tenderloin Community Benefit District," ordering the levy and collection of assessments against property located in that District for 15 years commencing with FY2019-2020, subject to conditions as specified; and making environmental findings.

June 25, 2019 Board of Supervisors - ADOPTED

Ayes: 10 - Brown, Fewer, Haney, Mandelman, Mar, Peskin, Safai, Stefani, Walton and Yee

Excused: 1 - Ronen

File No. 190469

I hereby certify that the foregoing Resolution was ADOPTED on 6/25/2019 by the Board of Supervisors of the City and County of San Francisco.

Angela Calvillo Clerk of the Board

London N. Breed Mayor

Date Approved

Book 001 Page 151

Assessment/CFD Map

SAID RESOLUTION NO. <u>297-19</u>, TOGETHER WITH THE STATUTORILY REQUIRED MANAGEMENT DISTRICT PLAN AND CERTIFIED ENGINEER'S REPORT FOR THIS DISTRICT AS ALSO APPROVED BY THE BOARD OF SUPERVISORS, ARE ON FILE WITH THE BOARD OF SUPERVISORS AND ARE SUBMITTED WITH THE ASSESSMENT DIAGRAM TO THE OFFICE OF THE ASSESSOR-RECORDER FOR THE CITY AND COUNTY OF SAN FRANCISCO FOR RECORDING. REFERENCE IS MADE TO THE MANAGEMENT DISTRICT PLAN, ENGINEER'S REPORT AND ASSESSMENT DIAGRAM, FOR THE AMOUNT OF EACH ASSESSMENT LEVIED AGAINST EACH PARCEL OF LAND SHOWN ON THE ASSESSMENT DIAGRAM.

UPON RECORDATION BY THE COUNTY ASSESSOR-RECORDER, A CONFIRMED COPY OF THE ASSESSMENT DIAGRAM WILL BE FILED WITH THE CLERK OF THE BOARD OF SUPERVISORS FOR THE CITY AND COUNTY OF SAN FRANCISCO, AND A NOTICE OF ASSESSMENT WILL BE ISSUED PURSUANT TO CALIFORNIA ST.S AND HIGHWAYS CODE §§3114 AND 36627.

Alisa ometa

✤ ANGELA CALVILLO, CLERK OF THE BOARD OF SUPERVISORS, CITY AND COUNTY OF SAN FRANCISCO

grinen Un

CARMEN CHU, ASSESSOR-RECORDER, CITY AND COUNTY OF SAN FRANCISCO

FOR PARTICULARS OF THE LINES AND DIMENSIONS OF ASSESSORS PARCELS, REFERENCE IS MADE TO THE MAPS OF THE ASSESSOR OF THE CITY AND COUNTY OF SAN FRANCISCO

CONSTRUCTION OF document recorded

07/08/2019,2019K791780

→E

MASON ST

1

17

18

5

6

2

MASON ST

1A

31

16

331

34

S

8 7

7 6

On This Scatthers re This document is a well een compared with the original CD 3 MCC TO A COPSELCT RECORDER

LEGEND

CBD Boundary Lot Boundary 378 Block Number



)1 Page 152 Book

Assessment/CFD Map (1) AN ASSESSMENT WAS LEVIED BY THE BOARD OF SUPERVISORS FOR THE CITY AND COUNTY OF SAN FRANCISCO, STATE OF CALIFORNIA, ON THE LOTS, PIECES, AND PARCELS OF LAND SHOWN ON THIS ASSESSMENT DIAGRAM. THE LEVY OF ASSESSMENTS WAS APPROVED BY THE BOARD OF SUPERVISORS ON JONE 25, 2019 AND SIGNED BY THE MAYOR ON JONE 28, 20 RESOLUTION NO. 297-19. THE ASSESSMENT <u>_, 2019</u>. DIAGRAM WAS FILED IN THE OFFICE OF THE CLERK OF THE BOARD OF SUPERVISORS FOR THE CITY AND COUNTY OF SAN FRANCISCO. ON _____ , 2019

297-19 , TOGETHER WITH SAID RESOLUTION NO. _ THE STATUTORILY REQUIRED MANAGEMENT DISTRICT PLAN AND CERTIFIED ENGINEER'S REPORT FOR THIS DISTRICT AS ALSO APPROVED BY THE BOARD OF SUPERVISORS, ARE ON FILE WITH THE BOARD OF SUPERVISORS AND ARE SUBMITTED WITH THE ASSESSMENT DIAGRAM TO THE OFFICE OF THE ASSESSOR-RECORDER FOR THE CITY AND COUNTY OF SAN FRANCISCO FOR RECORDING. REFERENCE IS MADE TO THE MANAGEMENT DISTRICT PLAN, ENGINEER'S REPORT AND ASSESSMENT DIAGRAM, FOR THE AMOUNT OF EACH ASSESSMENT LEVIED AGAINST EACH PARCEL OF LAND SHOWN ON THE ASSESSMENT DIAGRAM.

UPON RECORDATION BY THE COUNTY ASSESSOR-RECORDER, A CONFIRMED COPY OF THE ASSESSMENT DIAGRAM WILL BE FILED WITH THE CLERK OF THE BOARD OF SUPERVISORS FOR THE CITY AND COUNTY OF SAN FRANCISCO, AND A NOTICE OF ASSESSMENT WILL BE ISSUED PURSUANT TO CALIFORNIA ST.S AND HIGHWAYS CODE §§3114 AND 36627.

isa mera

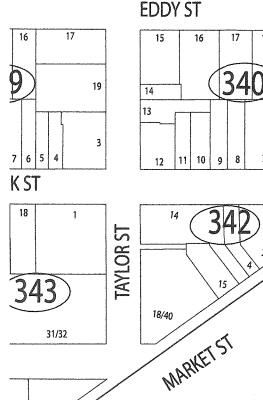
ANGELA CALVILLO, CLERK OF THE BOARD OF SUPERVISORS, CITY AND COUNTY OF SAN FRANCISCO

(2) THE ASSESSMENT DIAGRAM AND RESOLUTION NO.____291-19___ TOGETHER WITH THE MANAGEMENT DISTRICT PLAN AND ENGINEER'S REPORT FOR THIS ASSESSMENT DISTRICT, THAT WERE SUBMITTED FOR RECORDING BY THE CLERK OF THE BOARD OF SUPERVISORS (SEE PARAGRAPH NO. 1 ABOVE), WERE RECORDED BY THE ASSESSOR-RECORDER FOR THE CITY AND COUNTY OF SAN FRANCISCO, STATE OF CALIFORNIA ON _______, 20____, THE ASSESSMENT DIAGRAM WAS FILED IN BOOK ______ OF MAPS OF ASSESSMENT AND COMMUNITY FACILITIES DISTRICTS AT PAGE(S) 5-153, IN THE OFFICE OF THE ASSESSOR-RECORDER, CITY AND COUNTY OF, SAN FRANCISCO, STATE OF CALIFORNIA, AT THE HOUR OF ____O'CLOCK

annen Chn

CARMEN CHU, ASSESSOR-RECORDER, CITY AND COUNTY OF SAN FRANCISCO

FOR PARTICULARS OF THE LINES AND DIMENSIONS OF ASSESSORS PARCELS, REFERENCE IS MADE TO THE MAPS OF THE ASSESSOR OF THE CITY AND COUNTY OF SAN FRANCISCO



17

18

7

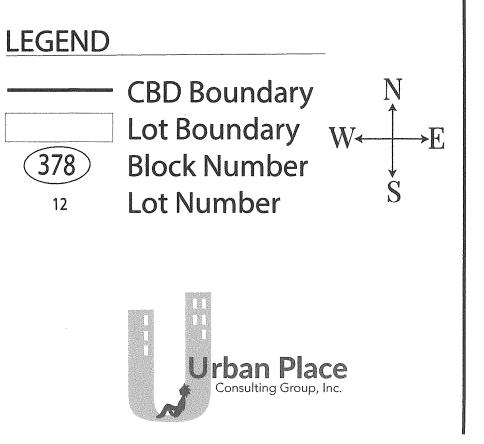
8

6 5 **WASON ST**

4

AS

.



Book Page (1) AN ASSESSMENT WAS LEVIED BY THE BOARD OF SUPERVISORS FOR THE CITY AND COUNTY OF SAN FRANCISCO, STATE OF CALIFORNIA, ON THE LOTS, PIECES, AND PARCELS OF LAND SHOWN ON THIS ASSESSMENT DIAGRAM. THE LEVY OF ASSESSMENTS WAS APPROVED BY THE BOARD OF SUPERVISORS ON ______, 2019 AND SIGNED BY THE MAYOR ON ______ ____, 2019, DIAGRAM WAS FILED IN THE OFFICE OF THE CLERK OF THE BOARD OF SUPERVISORS FOR THE CITY AND COUNTY OF SAN FRANCISCO. ON _____ 2____

SAID RESOLUTION NO. <u>297-19</u>, TOGETHER WITH THE STATUTORILY REQUIRED MANAGEMENT DISTRICT PLAN AND CERTIFIED ENGINEER'S REPORT FOR THIS DISTRICT AS ALSO APPROVED BY THE BOARD OF SUPERVISORS, ARE ON FILE WITH THE BOARD OF SUPERVISORS AND ARE SUBMITTED WITH THE ASSESSMENT DIAGRAM TO THE OFFICE OF THE ASSESSOR-RECORDER FOR THE CITY AND COUNTY OF SAN FRANCISCO FOR RECORDING. REFERENCE IS MADE TO THE MANAGEMENT DISTRICT PLAN, ENGINEER'S REPORT AND ASSESSMENT DIAGRAM, FOR THE AMOUNT OF EACH ASSESSMENT LEVIED AGAINST EACH PARCEL OF LAND SHOWN ON THE ASSESSMENT DIAGRAM.

UPON RECORDATION BY THE COUNTY ASSESSOR-RECORDER, A CONFIRMED COPY OF THE ASSESSMENT DIAGRAM WILL BE FILED WITH THE CLERK OF THE BOARD OF SUPERVISORS FOR THE CITY AND COUNTY OF SAN FRANCISCO, AND A NOTICE OF ASSESSMENT WILL BE ISSUED PURSUANT TO CALIFORNIA ST.S AND HIGHWAYS CODE §§3114 AND 36627.

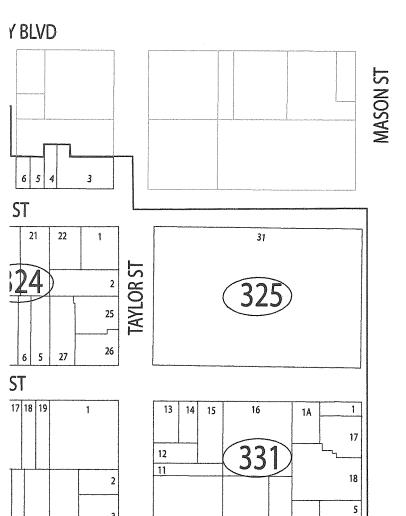
isa mera

ANGELA CALVILLO, CLERK OF THE BOARD OF SUPERVISORS, CITY AND COUNTY OF SAN FRANCISCO


jennen Chn

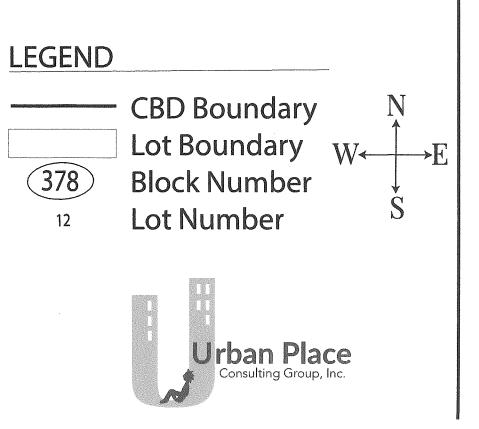
CARMEN CHU, ASSESSOR-RECORDER, CITY AND COUNTY OF SAN FRANCISCO

FOR PARTICULARS OF THE LINES AND DIMENSIONS OF ASSESSORS PARCELS, REFERENCE IS MADE TO THE MAPS OF THE ASSESSOR OF THE CITY AND COUNTY OF SAN FRANCISCO



5





ASSESSMENT DIAGRAM FOR THE ASSESSMENT DISTRICT KNOWN AS NORTH OF MARKET/TENDERLOIN COMMUNITY BENEFIT DISTRICT, SAN FRANCISCO, STATE OF CALIFORNIA Map 1 of 3

A Property and Business Improvement District Established in the City and County of San Francisco, State of California, Under Part 7 of the California ST.s and Highways Code ("Property and Business Improvement District Law of 1994," §§36600 et seq.) and Article 15 of the San Francisco Business and Tax Regulations Code



(1)	AN ASSESSMENT WAS LEVIED BY THE BOARD OF SUPERVISORS FOR THE CITY AND COUNTY OF SAN FRANCISCO, STATE OF CALIFORNIA, ON THE LOTS, PIECES, AND PARCELS OF LAND SHOWN ON THIS ASSESSMENT DIAGRAM. THE LEVY OF ASSESSMENTS WAS APPROVED BY THE BOARD OF SUPERVISORS ON, 20 AND SIGNED BY THE MAYOR ON, 20,
	RESOLUTION NO THE ASSESSMENT
	DIAGRAM WAS FILED IN THE OFFICE OF THE CLERK OF THE BOARD OF SUPERVISORS FOR THE CITY AND COUNTY OF SAN FRANCISCO, ON, 20
	SAID RESOLUTION NO, TOGETHER WITH

STATUTURILT REQUIRED MANAGEMENT DISTRICT PLAN AND CERTIFIED ENGINEER'S REPORT FOR THIS DISTRICT AS ALSO APPROVED BY THE BOARD OF SUPERVISORS, ARE ON FILE WITH THE BOARD OF SUPERVISORS AND ARE SUBMITTED WITH THE ASSESSMENT DIAGRAM TO THE OFFICE OF THE ASSESSOR-RECORDER FOR THE CITY AND COUNTY OF SAN FRANCISCO FOR RECORDING. REFERENCE IS MADE TO THE MANAGEMENT DISTRICT PLAN, ENGINEER'S REPORT AND ASSESSMENT DIAGRAM, FOR THE AMOUNT OF EACH ASSESSMENT LEVIED AGAINST EACH PARCEL OF LAND SHOWN

UPON RECORDATION BY THE COUNTY ASSESSOR-RECORDER, A CONFIRMED COPY OF THE ASSESSMENT DIAGRAM WILL BE FILED WITH THE CLERK OF THE BOARD OF SUPERVISORS FOR THE CITY AND COUNTY OF SAN FRANCISCO, AND A NOTICE OF ASSESSMENT WILL BE ISSUED PURSUANT TO CALIFORNIA ST.S

ANGELA CALVILLO, CLERK OF THE BOARD OF SUPERVISORS, CITY AND COUNTY OF SAN FRANCISCO

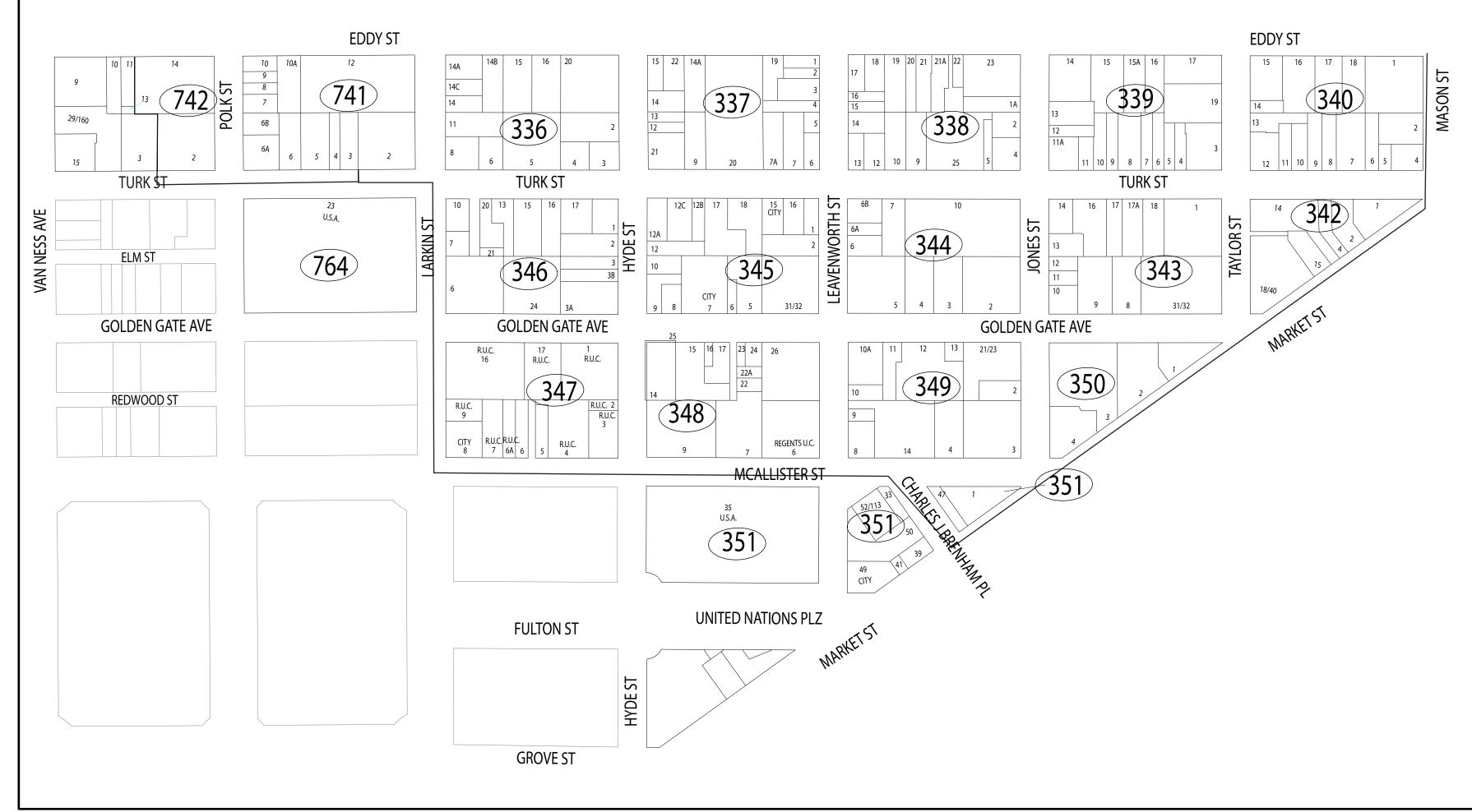
TOGETHER WITH THE MANAGEMENT ASSESSMENT DISTRICT, THAT WERE SUBMITTED FOR RECORDING BY THE CLERK OF THE BOARD OF SUPERVISORS (SEE PARAGRAPH NO. 1 ABOVE), WERE RECORDED BY THE ASSESSOR-RECORDER FOR THE CITY AND COUNTY OF SAN _, 20___. THE ASSESSMENT OF MAPS OF ASSESSMENT AND COMMUNITY FACILITIES DISTRICTS AT ASSESSOR-RECORDER, CITY AND COUNTY OF SAN FRANCISCO, STATE OF CALIFORNIA, AT THE HOUR OF ____O'CLOCK

CARMEN CHU. ASSESSOR-RECORDER. CITY AND COUNTY OF

FOR PARTICULARS OF THE LINES AND DIMENSIONS OF ASSESSORS PARCELS, REFERENCE IS MADE TO THE MAPS OF THE ASSESSOR OF THE CITY AND COUNTY OF SAN FRANCISCO

ASSESSMENT DIAGRAM FOR THE ASSESSMENT DISTRICT KNOWN AS NORTH OF MARKET/TENDERLOIN COMMUNITY BENEFIT DISTRICT, SAN FRANCISCO, STATE OF CALIFORNIA Map 2 of 3

A Property and Business Improvement District Established in the City and County of San Francisco, State of California, Under Part 7 of the California ST.s and Highways Code ("Property and Business Improvement District Law of 1994," §§36600 et seq.) and Article 15 of the San Francisco Business and Tax Regulations Code



(1) AN ASSESSMENT WAS LEVIED BY THE BOARD OF SUPERVISORS FOR THE CITY AND COUNTY OF SAN FRANCISCO, STATE OF CALIFORNIA, ON THE LOTS, PIECES, AND PARCELS OF LAND SHOWN ON THIS ASSESSMENT DIAGRAM. THE LEVY OF ASSESSMENTS WAS APPROVED BY THE BOARD OF SUPERVISORS ON ______, 20___, AND SIGNED BY THE MAYOR ON ______, 20__, RESOLUTION NO. ______. THE ASSESSMENT DIAGRAM WAS FILED IN THE OFFICE OF THE CLERK OF THE BOARD OF SUPERVISORS FOR THE CITY AND COUNTY OF SAN FRANCISCO, ON ______, 20__.

SAID RESOLUTION NO. _____, TOGETHER WITH THE STATUTORILY REQUIRED MANAGEMENT DISTRICT PLAN AND CERTIFIED ENGINEER'S REPORT FOR THIS DISTRICT AS ALSO APPROVED BY THE BOARD OF SUPERVISORS, ARE ON FILE WITH THE BOARD OF SUPERVISORS AND ARE SUBMITTED WITH THE ASSESSMENT DIAGRAM TO THE OFFICE OF THE ASSESSOR-RECORDER FOR THE CITY AND COUNTY OF SAN FRANCISCO FOR RECORDING. REFERENCE IS MADE TO THE MANAGEMENT DISTRICT PLAN, ENGINEER'S REPORT AND ASSESSMENT DIAGRAM, FOR THE AMOUNT OF EACH ASSESSMENT LEVIED AGAINST EACH PARCEL OF LAND SHOWN ON THE ASSESSMENT DIAGRAM.

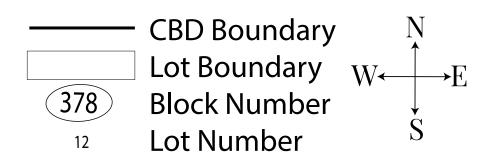
UPON RECORDATION BY THE COUNTY ASSESSOR-RECORDER, A CONFIRMED COPY OF THE ASSESSMENT DIAGRAM WILL BE FILED WITH THE CLERK OF THE BOARD OF SUPERVISORS FOR THE CITY AND COUNTY OF SAN FRANCISCO, AND A NOTICE OF ASSESSMENT WILL BE ISSUED PURSUANT TO CALIFORNIA ST.S AND HIGHWAYS CODE §§3114 AND 36627.

ANGELA CALVILLO, CLERK OF THE BOARD OF SUPERVISORS, CITY AND COUNTY OF SAN FRANCISCO

CARMEN CHU, ASSESSOR-RECORDER, CITY AND COUNTY OF SAN FRANCISCO

FOR PARTICULARS OF THE LINES AND DIMENSIONS OF ASSESSORS PARCELS, REFERENCE IS MADE TO THE MAPS OF THE ASSESSOR OF THE CITY AND COUNTY OF SAN FRANCISCO

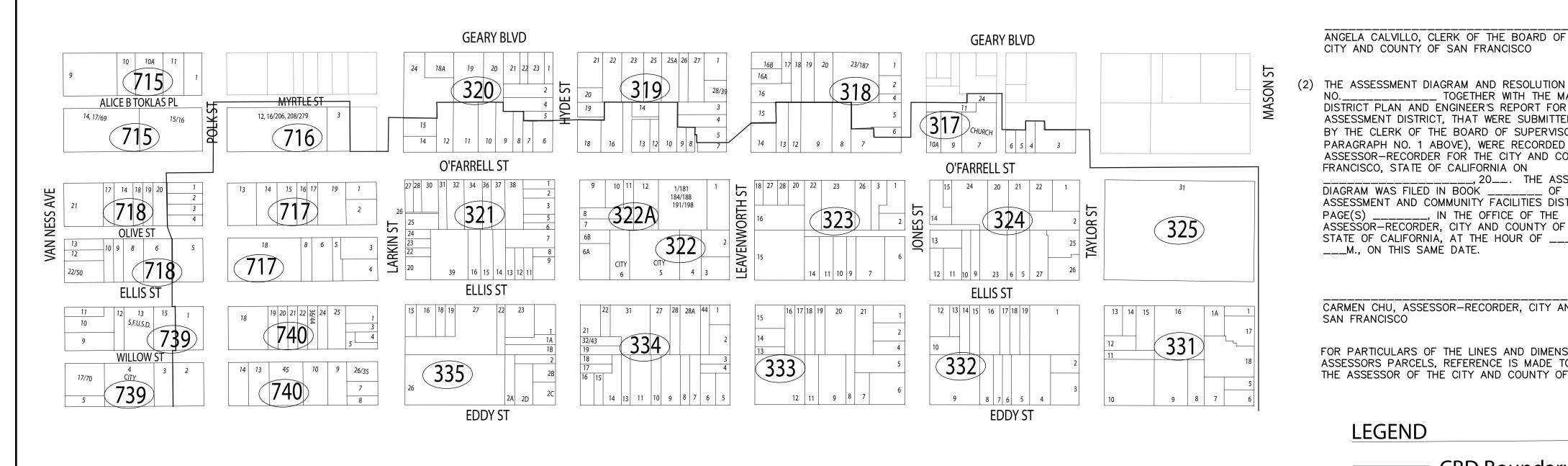
LEGEND





ASSESSMENT DIAGRAM FOR THE ASSESSMENT DISTRICT KNOWN AS NORTH OF MARKET/TENDERLOIN COMMUNITY BENEFIT DISTRICT, SAN FRANCISCO, STATE OF CALIFORNIA Map 3 of 3

A Property and Business Improvement District Established in the City and County of San Francisco, State of California, Under Part 7 of the California ST.s and Highways Code ("Property and Business Improvement District Law of 1994," §§36600 et seq.) and Article 15 of the San Francisco Business and Tax Regulations Code



(1)	AN ASSESSMENT WAS LEVIED BY THE BOARD OF SUPERVISORS FOR THE CITY AND COUNTY OF SAN FRANCISCO, STATE OF CALIFORNIA, ON THE LOTS, PIECES, AND PARCELS OF LAND SHOWN ON THIS ASSESSMENT DIAGRAM. THE LEVY OF
	ASSESSMENTS WAS APPROVED BY THE BOARD OF
	SUPERVISORS ON, 20_ AND
	SIGNED BY THE MAYOR ON, 20,
	RESOLUTION NO THE ASSESSMENT
	DIAGRAM WAS FILED IN THE OFFICE OF THE CLERK OF THE
	BOARD OF SUPERVISORS FOR THE CITY AND COUNTY OF SAN
	FRANCISCO, ON, 20 .

SAID RESOLUTION NO. __ TOGETHER WITH THE STATUTORILY REQUIRED MANAGEMENT DISTRICT PLAN AND CERTIFIED ENGINEER'S REPORT FOR THIS DISTRICT AS ALSO APPROVED BY THE BOARD OF SUPERVISORS, ARE ON FILE WITH THE BOARD OF SUPERVISORS AND ARE SUBMITTED WITH THE ASSESSMENT DIAGRAM TO THE OFFICE OF THE ASSESSOR-RECORDER FOR THE CITY AND COUNTY OF SAN FRANCISCO FOR RECORDING. REFERENCE IS MADE TO THE MANAGEMENT DISTRICT PLAN, ENGINEER'S REPORT AND ASSESSMENT DIAGRAM, FOR THE AMOUNT OF EACH ASSESSMENT LEVIED AGAINST EACH PARCEL OF LAND SHOWN ON THE ASSESSMENT DIAGRAM.

UPON RECORDATION BY THE COUNTY ASSESSOR-RECORDER, A CONFIRMED COPY OF THE ASSESSMENT DIAGRAM WILL BE FILED WITH THE CLERK OF THE BOARD OF SUPERVISORS FOR THE CITY AND COUNTY OF SAN FRANCISCO, AND A NOTICE OF ASSESSMENT WILL BE ISSUED PURSUANT TO CALIFORNIA ST.S AND HIGHWAYS CODE §§3114 AND 36627.

ANGELA CALVILLO, CLERK OF THE BOARD OF SUPERVISORS, CITY AND COUNTY OF SAN FRANCISCO

_ TOGETHER WITH THE MANAGEMENT

ASSESSMENT DISTRICT, THAT WERE SUBMITTED FOR RECORDING BY THE CLERK OF THE BOARD OF SUPERVISORS (SEE PARAGRAPH NO. 1 ABOVE), WERE RECORDED BY THE ASSESSOR-RECORDER FOR THE CITY AND COUNTY OF SAN FRANCISCO, STATE OF CALIFORNIA ON ,20__. THE ASSESSMENT DIAGRAM WAS FILED IN BOOK OF MAPS OF ASSESSMENT AND COMMUNITY FACILITIES DISTRICTS AT ___, IN THE OFFICE OF THE PAGE(S) ____ ASSESSOR-RECORDER, CITY AND COUNTY OF SAN FRANCISCO, STATE OF CALIFORNIA, AT THE HOUR OF ____O'CLOCK ___M., ON THIS SAME DATE.

DISTRICT PLAN AND ENGINEER'S REPORT FOR THIS

CARMEN CHU, ASSESSOR-RECORDER, CITY AND COUNTY OF SAN FRANCISCO

FOR PARTICULARS OF THE LINES AND DIMENSIONS OF ASSESSORS PARCELS, REFERENCE IS MADE TO THE MAPS OF THE ASSESSOR OF THE CITY AND COUNTY OF SAN FRANCISCO

LEGEND

NO._

