OWNER'S STATEMENT

MY COMMISSION EXPIRES: May 20, 2021

COUNTY OF PRINCIPAL PLACE OF BUSINESS: San Francisco

WE HEREBY STATE THAT WE ARE THE OWNERS AND THE HOLDERS OF SECURITY INTEREST OR HAVE SOME RIGHT, TITLE, OR INTEREST IN AND TO THE REAL PROPERTY INCLUDED WITHIN THE SUBDIVISION SHOWN ON THIS MAP; THAT WE ARE THE ONLY PERSONS HAVING ANY RECORD TITLE INTEREST IN THE SUBDIVIDED PROPERTY WHOSE CONSENT IS NECESSARY TO PASS CLEAR TITLE TO SAID REAL PROPERTY; AND THAT WE HEREBY CONSENT TO THE PREPARATION AND RECORDATION OF THIS FINAL TRANSFER MAP NO. 10008 AS

	FORMERLY CP DEVELOPMENT CO., LP, A DELAWARE LIMITED PARTNERSHIP
BY:	Diva 58 2019
NAME: TITLE:	KOFI BONNER VICE PRESIDENT
BY:	JUNE 28, 2019
NAME: TITLE:	SUHEIL TOTAH MCE PRESIDENT DATE
OWI	ER'S ACKNOWLEDGEMENT
IDENTITY	PUBLIC OR OTHER OFFICER COMPLETING THIS CERTIFICATE VERIFIES ONLY THE F THE INDIVIDUAL WHO SIGNED THE DOCUMENT TO WHICH THIS CERTIFICATE IS AND NOT THE TRUTHFULNESS, ACCURACY, OR VALIDITY OF THAT DOCUMENT.
	ALIFORNIA }
ON	, 20 19, BEFORE ME, The Law, A
THE BASE WITHIN IN AUTHORIZ	LIC, PERSONALLY APPEARED LOCAL WHO PROVED TO ME ON F SATISFACTORY EVIDENCE TO BE THE PERSON(ID, WHOSE NAME(ID) IS/MEE SUBSCRIBED TO THE RUMENT AND ACKNOWLEDGED TO ME THAT HE/BHS/THEW EXECUTED THE SAME IN HIS/MER/THEIR CAPACITY(NEO), AND THAT BY HIS/MER/THEIR SIGNATURE(ID) ON THE INSTRUMENT THE PERSON(IT) UPON BEHALF OF WHICH THE PERSON(IT) ACTED, EXECUTED THE INSTRUMENT.
	IDER PENALTY OF PERJURY UNDER THE LAWS OF THE STATE OF CALIFORNIA THAT THE FOREGOII IS TRUE AND CORRECT.
WITNESS	HAND AND OFFICIAL SEAL:
SIGNATUR	Sho uu Saa NAME (PRINT): Ting M. Lau
	IS OPTIONAL IF THE FOLLOWING INFORMATION OS COMPETED:
NOTARY F	LIC, STATE OF CA COMMISSION NUMBER: 2198023
	ON EXPIRES: Yhou 20, 1024
	PRINCIPAL PLACE OF BUSINESS: SON FRANCISCO
OWN	ER'S ACKNOWLEDGEMENT
IDENTITY	PUBLIC OR OTHER OFFICER COMPLETING THIS CERTIFICATE VERIFIES ONLY THE THE INDIVIDUAL WHO SIGNED THE DOCUMENT TO WHICH THIS CERTIFICATE IS AND NOT THE TRUTHFULNESS, ACCURACY, OR VALIDITY OF THAT DOCUMENT.
STATE OF	LIFORNIA I
ON	are 18 , 2019, BEFORE ME, Tina M. Lau, A
THE BASIS MITHIN INS AUTHORIZE	LIC, PERSONALLY APPEARED , WHO PROVED TO ME ON F SATISFACTORY EVIDENCE TO BE THE PERSON(S), WHOSE NAME(S) IS/ARE SUBSCRIBED TO THE UMENT AND ACKNOWLEDGED TO ME THAT HE/SHE/THEN EXECUTED THE SAME IN HIS/HER/THEN CAPACITY(NES), AND THAT BY HIS/HER/THEN SIGNATURE(S), ON THE INSTRUMENT THE PERSON(S) TY UPON BEHALF OF WHICH THE PERSON(S) ACTED, EXECUTED THE INSTRUMENT.
	DER PENALTY OF PERJURY UNDER THE LAWS OF THE STATE OF CALIFORNIA THAT THE FOREGOIN IS TRUE AND CORRECT.
ARAURAR	HAND AND OFFICIAL SEAL:
	TAND AND OFFICIAL SEAL.
MITNESS N	AND UN FACE NAME (PRINT): Tima M. LAU
MITNESS N	

SURVEYOR'S STATEMENT

THIS MAP WAS PREPARED BY ME OR UNDER MY DIRECTION AND IS BASED UPON A FIELD SURVEY IN CONFORMANCE WITH THE REQUIRENCE OF THE SUBDIVISION MAP ACT AND LOCAL DORINANCE AT THE REQUEST OF CP DEVELOPMENT CO., LP IN MARCH 2019. I HERBEY STATE THAT ALL OF THE MONUMENTS ARE OF THE CHARACTER AND OCCUPY THE POSITIONS INDICATED, OR THAT THEY WILL BE SET IN THOSE POSITIONS WITHIN FIVE YEARS OF THE FILING OF THIS MAP, AND THAT THE MONUMENTS ARE, OR WILL BE, SUFFICIENT TO ENABLE THE SURVEY TO BE RETRACED, AND THAT THIS FINAL MAP SUBSTANTIALLY CONFORMS TO THE CONDITIONALLY APPROVED TENTATIVE MAP.

SABRIJA KYLE PACK

Z7 JUN 19 DATE



CITY AND COUNTY SURVEYOR'S STATEMENT

I HEREBY STATE THAT I HAVE EXAMINED THIS MAP; THAT THE SUBDIVISION AS SHOWN IS SUBSTANTIALLY THE SAME AS IT APPEARED ON THE TENTATIVE MAP, AND ANY APPROVED ALTERATIONS THEREOF; THAT ALL PROVISIONS OF THE CALIFORNIA SUBDIVISION MAP ACT AND ANY LOCAL ORDINANCES APPLICABLE AT THE TIME OF APPROVAL OF THE TENTATIVE MAP, IF ANY, HAVE BEEN COMPLIED WITH; AND THAT I AM SATISFIED THIS MAP IS TECHNICALLY CORRECT.

BRUCE R. STORRS, CITY AND COUNTY SURVEYOR. CITY AND COUNTY OF SAN FRANCISCO

BY: STORRS, LS 6914

DATE: 2019 2019



APPROVALS	AF	PR	10	IAI	S
-----------	----	----	----	-----	---

THIS MAP IS APPROVED THIS ______ DAY OF ______

20___, BY ORDER NO. _____

MOHAMMED NURU
DIRECTOR OF PUBLIC WORKS AND ADVISORY AGENCY
CITY AND COUNTY OF SAN FRANCISCO
STATE OF CALIFORNIA

DATE

APPROVED AS TO FORM

DENNIS J. HERRERA, CITY ATTORNEY

DEPUTY CITY ATTORNEY
CITY AND COUNTY OF SAN FRANCISCO

DATE

CLERK'S STATEMENT

I, ANGELA CALVILLO, CLERK OF THE BOARD OF SUPERVISORS OF THE CITY AND COUNTY OF SAN FRANCISCO, STATE OF CALIFORNIA, HEREBY STATE THAT SAID BOARD OF SUPERVISORS BY ITS MOTION NO. _______ ADOPTED ______,

20___, APPROVED THIS MAP ENTITLED "FINAL TRANSFER MAP NO. 10008".

IN TESTIMONY WHEREOF I HAVE HEREUNTO SUBSCRIBED MY HAND AND CAUSED THE SEAL OF THIS OFFICE TO BE AFFIXED.

CLERK OF THE BOARD OF SUPERVISORS CITY AND COUNTY OF SAN FRANCISCO STATE OF CALIFORNIA DATE

TAX STATEMENT

I, ANGELA CALVILLO, CLERK OF THE BOARD OF SUPERVISORS OF THE CITY AND COUNTY OF SAN FRANCISCO, STATE OF CALIFORNIA, DO HERBY STATE THAT THE SUBDIVIDER HAS FILED A STATEMENT FROM THE TREASURER AND TAX COLLECTOR OF THE CITY AND COUNTY OF SAN FRANCISCO, SHOWING THAT ACCORDING TO THE RECORDS OF HIS OR HER OFFICE THERE ARE NO LIENS AGAINST THIS SUBDIVISION OR ANY PART THEREOF FOR UNPAID STATE, COUNTY, MUNICIPAL OR LOCAL TAXES, OR SPECIAL ASSESSMENTS COLLECTED AS TAXES.

DATED THIS	DAY OF	, 20
CLERK OF THE BOARD OF SUPERV CITY AND COUNTY OF SAN FRANC STATE OF CALIFORNIA		

BOARD OF SUPERVISORS APPROVAL

ON .							20_		_ TH	E B	OARD	OF SU	PERVISO	OR'S	OF T	
CITY	AND	COUNTY	OF	SAN	FRANC	CISCO,	STAT	E OF	CALL	FOR	NIA AI	PROVE	D AND	PAS	SED	мопо
NO.		-				A CO	PY OF	WHIC	CH IS	ON	FILE	IN THE	OFFICE	OF	THE	BOAR
OF S	UPER	VISORS I	NF	LE N	0											

SOILS REPORT

STATE OF CALIFORNIA

A SOILS REPORT ON THIS PROPERTY PREPARED BY ENGEO INCORPORATED, DATED AUGUST 14, 2013, PROJECT NO. 8472.001.001, HAS BEEN FILED AT THE OFFICE OF THE CITY ENGINEER,

COUNTY RECORDER'S STATEMENT

20011	i i idocoi	ULICE	, 01	LILI	14/1	VALL	4.1	
LED THIS _		_ DAY OF		1	V	-	_ 20	
	M., IN BOOK	OF	SURVEY	MAPS,	AT	PAGE		AT TH
QUEST OF N	ORTH AMERICAN TITLE	COMPANY.						
Y:								
	RECORDER	ANGICCO	73					
	RECORDER COUNTY OF SAN FR	ANCISCO						

FINAL TRANSFER MAP 10008 CANDLESTICK POINT PID 7879 SUB-PHASE CP-02

BEING A 1 LOT AND 2 REMAINDER LOT PHASED SUBDIVISION
BEING A SUBDIVISION OF A PORTION OF LOT 1 OF FINAL TRANSFER MAP 8404,
RECORDED DECEMBER 5, 2014, IN BOOK FF OF SURVEY MAPS, AT PAGES 24-33,
SAN FRANCISCO COUNTY RECORDS

CITY AND COUNTY OF SAN FRANCISCO, CALIFORNIA Carlson, Barbee & Gibson, Inc.

CIVIL ENGINEERS • SURVEYORS • PLANNERS
SAN RAMON CALIFORNIA

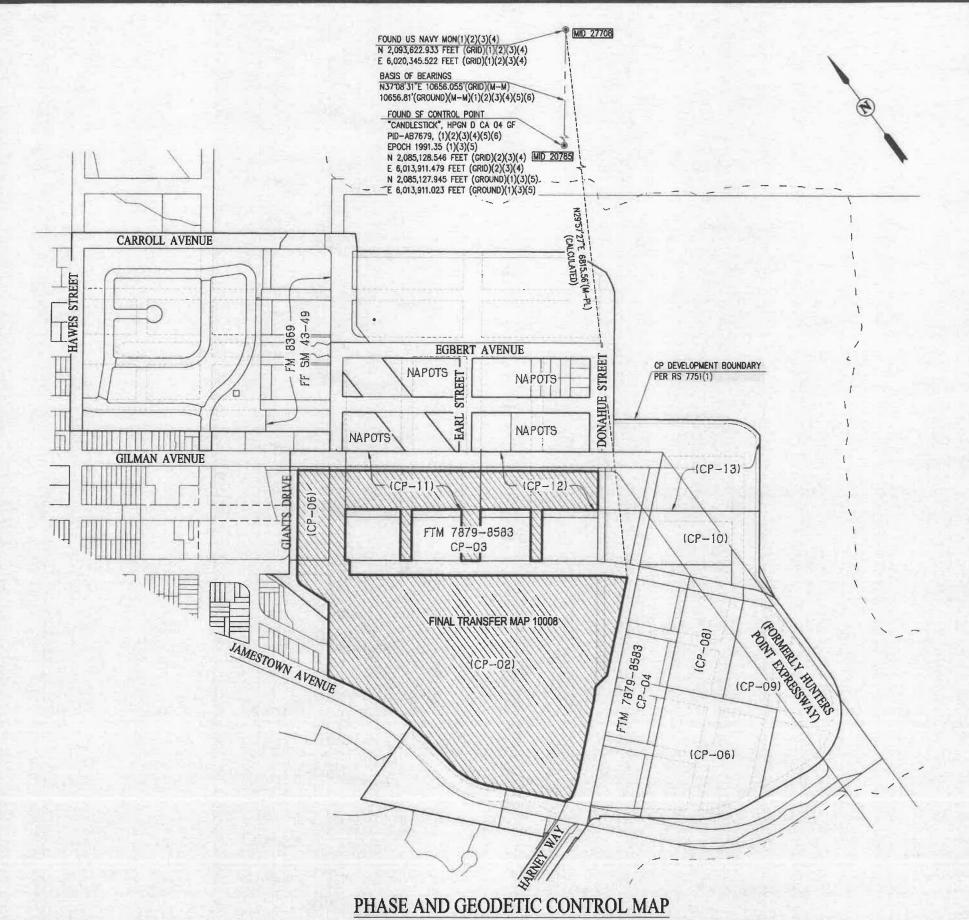
JUNE 2019

JOB NO. 1804-040

490 JAMESTOWN AVENUE

APN 5000-042

SHEET 1 OF 6



BASIS OF BEARINGS

THE BASIS OF BEARINGS FOR THIS SURVEY IS BETWEEN "US NAVY MONUMENT" AND "CANDLESTICK", THE BEARING BEING N37'08'31"E PER RECORD OF SURVEY 7751 (EE SURVEY MAPS 206). DISTANCES SHOWN HEREON ARE GROUND DISTANCES IN U.S. SURVEY FEET.

LEGEND

SUBDIVISION BOUNDARY LINE CP DEVELOPMENT BOUNDARY EXISTING PROPERTY LINE

MEAN HIGH TIDE LINE PER RS 7753 (3)

APPROXIMATE FUTURE PROPERTY LINE

(M-M)MONUMENT TO MONUMENT (M-PL) MONUMENT TO PROPERTY LINE APN ASSESSOR'S PARCEL NUMBER (CP-01) INDICATES PHASE NUMBER NOT A PART OF THIS SUBDIVISION NAPOTS MID XXXXX MONUMENT IDENTIFICATION NUMBER

REFERENCES

- INDICATES REFERENCE NUMBER
- RECORD OF SURVEY 7751, FILED JULY 18, 2014, IN BOOK EE OF SURVEY MAPS, PAGES 206-219, IN THE OFFICE OF THE COUNTY RECORDER.
- FINAL TRANSFER MAP 8404, FILED DECEMBER 5, 2014, IN BOOK FF OF SURVEY MAPS, PAGES 24-33, IN THE OFFICE OF THE COUNTY RECORDER.
- RECORD OF SURVEY 7753, FILED JULY 30, 2014, IN BOOK EE OF SURVEY MAPS, PAGES 232-248, IN THE OFFICE OF THE COUNTY RECORDER.
- RECORD OF SURVEY 8365, FILED DECEMBER 5, 2014, IN BOOK FF OF SURVEY MAPS, PAGES 34-39, IN THE OFFICE OF THE COUNTY RECORDER.
- RECORD OF SURVEY 8462, FILED DECEMBER 1, 2017, IN BOOK GG OF SURVEY MAPS, PAGES 209-212, IN THE OFFICE OF THE COUNTY RECORDER.
- FINAL TRANSFER MAP 7879-8583, FILED AUGUST 16, 2016, IN BOOK GG OF SURVEY MAPS, PAGES 73-78, IN THE OFFICE OF THE COUNTY RECORDER.

NOTES

- DEVELOPMENT PHASES SHOWN FOR INFORMATIONAL PURPOSES ONLY AND ARE SUBJECT TO CHANGE.
- MONUMENTS SHOWN IN THE BASIS OF BEARINGS WERE FOUND AS NOTED IN MAY
- THIS MAP CREATES LOTS FOR CONVEYANCING AND FINANCING PURPOSES, ADDITIONAL ACTIONS ARE REQUIRED TO ESTABLISH DEVELOPMENT RIGHTS. THE LAND WITHIN THIS SUBDIVISION IS ALSO WITHIN THE SUBDIVISION PROPOSED BY VESTING TENTATIVE SUBDIVISION MAP 7878, CONDITIONALLY APPROVED JUNE 20, 2014 BY DPW ORDER 182724. DEVELOPMENT PURSUANT TO VTSM 7878 WILL REQUIRE COMPLIANCE WITH CONDITIONS AS SET OUT IN ORDER 182724.

FINAL TRANSFER MAP 10008 CANDLESTICK POINT

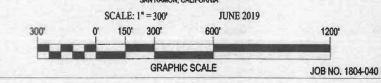
PID 7879 SUB-PHASE CP-02

BEING A 1 LOT AND 2 REMAINDER LOT PHASED SUBDIVISION BEING A SUBDIVISION OF A PORTION OF LOT 1 OF FINAL TRANSFER MAP 8404, RECORDED DECEMBER 5, 2014, IN BOOK FF OF SURVEY MAPS, AT PAGES 24-33, SAN FRANCISCO COUNTY RECORDS

CITY AND COUNTY OF SAN FRANCISCO, CALIFORNIA

Carlson, Barbee & Gibson, Inc.

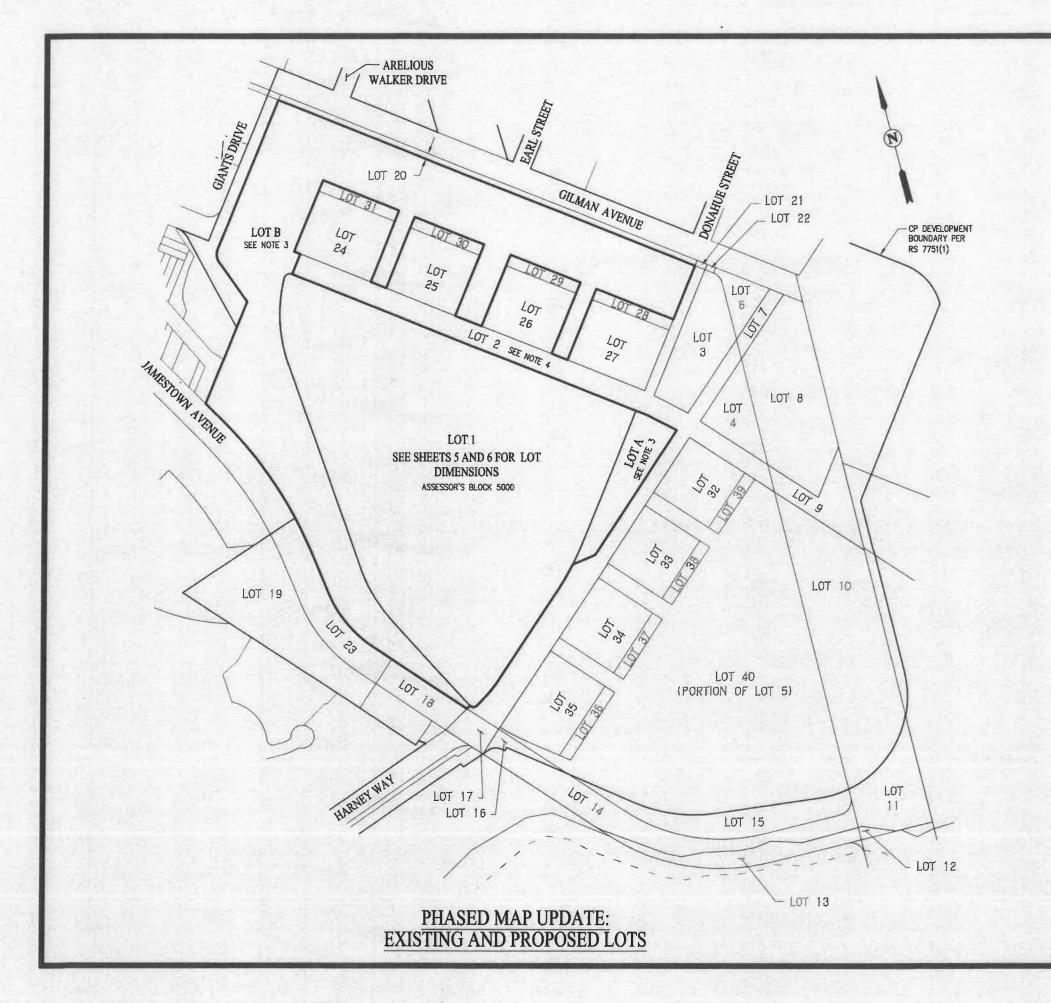
CIVIL ENGINEERS . SURVEYORS . PLANNERS SAN RAMON, CALIFORNIA



490 JAMESTOWN AVENUE

APN 5000-042

SHEET 2 OF 6



LEGEND

SUBDIVISION BOUNDARY LINE EXISTING PROPERTY LINE MEAN HIGH TIDE LINE PER RS 7753 (3)

LOT 24 LOT 20

INDICATES A LOT THAT IS PART OF THE IS PHASED MAP INDICATES A LOT THAT IS OUTSIDE OF THE IS PHASED MAP

NOTES

- SEE SHEET 4 FOR LOT INFORMATION.
 SEE SHEET 5 FOR CP-02 LOT DIMENSIONS
 PURSUANT TO DPW ORDER 182725 WHICH APPROVED TENTATIVE TRANSFER MAP NO. 7879, ONE OR MORE FINAL TRANSFER MAPS MAY BE PROCESSED AND RECORDED OVER LOT A AND LOT B.
- LOT 2, CREATED ON FINAL TRANSFER MAP 8404 FILED DECEMBER 5, 2014 IN BOOK FF OF SURVEY MAPS, PAGES 24—33, IS PLANNED TO PROVIDE STREET ACCESS TO LOTS CREATED ON THIS MAP. THE DEDICATION OF LOT 2 IS PLANNED IN CONNECTION WITH A FUTURE SUBDIVISION MAP. NO DEVELOPMENT OF THE LOTS CREATED ON THIS MAP WILL BE PERMITTED ABSENT SUCH DEDICATION OR EQUIVALENT ASSURANCE OF STREET ACCESS.

REFERENCES

- INDICATES REFERENCE NUMBER
- RECORD OF SURVEY 7751 (FF SURVEY MAPS 206)
- FINAL TRANSFER MAP 8404 (FF SURVEY MAPS 24)
- FINAL TRANSFER MAP 7879-8583 (GG SURVEY MAPS 73)

SEE SHEET 2 FOR ADDITIONAL REFERENCE INFORMATION.

FINAL TRANSFER MAP 10008 CANDLESTICK POINT

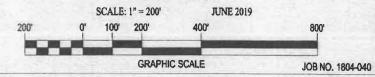
PID 7879 SUB-PHASE CP-02

BEING A 1 LOT AND 2 REMAINDER LOT PHASED SUBDIVISION BEING A SUBDIVISION OF A PORTION OF LOT 1 OF FINAL TRANSFER MAP 8404, RECORDED DECEMBER 5, 2014, IN BOOK FF OF SURVEY MAPS, AT PAGES 24-33, SAN FRANCISCO COUNTY RECORDS

CITY AND COUNTY OF SAN FRANCISCO, CALIFORNIA

Carlson, Barbee & Gibson, Inc.

CIVIL ENGINEERS . SURVEYORS . PLANNERS SAN RAMON, CALIFORNIA



490 JAMESTOWN AVENUE

APN 5000-042

SHEET 3 OF 6

LOT NO.	REFERENCE MAP	AREA	ASSESSOR'S LOT NO.	STATUS
LOT 1	FTM 8404 (2)	2,028,759 SF±	5000-002 (RETIRED)	RETIRED
LOT 2	FTM 8404 (2)	250,315 SF±	5000-003	UNCHANGED
LOT 3	FTM 8404 (2)	68,448 SF±	5000-004	UNCHANGED
LOT 4	FTM 8404 (2)	34,845 SF±	5000-005	UNCHANGED
LOT 5	FTM 8404 (2)	921,403 SF±	5000-006 (RETIRED)	RETIRED
LOT 6	FTM 8404 (2)	19,457 SF±	5000007	UNCHANGED
LOT 7	FTM 8404 (2)	11,901 SF±	5000-008	UNCHANGED
LOT 8	FTM 8404 (2)	138,683 SF±	5000-009	UNCHANGED
LOT 9	FTM 8404 (2)	39,052 SF±	5000-010	UNCHANGED
LOT 10	FTM 8404 (2)	212,314 SF±	5000-011	UNCHANGED
LOT 11	FTM 8404 (2)	58,175 SF±	5000-012	UNCHANGED
LOT 12	FTM 8404 (2)	2,995 SF±	5000-013	UNCHANGED
LOT 13	FTM 8404 (2)	37,821 SF±	5000-014	UNCHANGED
LOT 14	FTM 8404 (2)	91,361 SF±	5000-015	UNCHANGED
LOT 15	FTM 8404 (2)	63,831 SF±	5000-016	UNCHANGED
LOT 16	FTM 8404 (2)	7,859 SF±	5000-017	UNCHANGED
LOT 17	FTM 8404 (2)	13,913 SF±	5000-018	UNCHANGED
LOT 18	FTM 8404 (2)	29,859 SF±	5000-019	UNCHANGED
LOT 19	FTM 8404 (2)	124,261 SF±	5000-020	UNCHANGED
LOT 20	FTM 8404 (2)	30,694 SF±	5000-021	UNCHANGED
LOT 21	FTM 8404 (2)	730 SF±	5000-022	UNCHANGED
LOT 22	FTM 8404 (2)	620 SF±	5000-023	UNCHANGED
LOT 23	FTM 8404 (2)	62,390 SF±	5000-024	UNCHANCED
LOT 24	FTM 7879-8583 (6)	63,019 SF±	5000-025	UNCHANGED
LOT 25	FTM 7879-8583 (6)	57,183 SF±	5000-026	UNCHANGED
LOT 26	FTM 7879-8583 (6)	57,183 SF±	5000-027	UNCHANGED
LOT 27	FTM 7879-8583 (6)	63,714 SF±	5000-028	UNCHANGED
LOT 28	FTM 7879-8583 (6)	11,409 SF±	5000-029	UNCHANGED
LOT 29	FTM 7879-8583 (6)	10,240 SF±	5000-030	UNCHANGED
LOT 30	FTM 7879-8583 (6)	10,240 SF±	5000-031	UNCHANGED
LOT 31	FTM 7879-8583 (6)	11,285 SF±	5000-032	UNCHANGED
LOT 32	FTM 7879-8583 (6)	50,147 SF±	5000-033	UNCHANGED
LOT 33	FTM 7879-8583 (6)	52,722 SF±	5000-034	UNCHANGED
LOT 34	FTM 7879-8583 (6)	54,243 SF±	5000-035	UNCHANGED
LOT 35	FTM 7879-8583 (6)	66,542 SF±	5000-036	UNCHANGED
LOT 36	FTM 7879-8583 (6)	11,198 SF±	5000-037	UNCHANGED
LOT 37	FTM 7879-8583 (6)	9,800 SF±	5000-038	UNCHANGED
LOT 38	FTM 7879-8583 (6)	9,440 SF±	5000-039	UNCHANGED
LOT 39	FTM 7879-8583 (6)	8,979 SF±	5000-040	UNCHANGED
LOT 40*	FTM 7879-8583 (6)	658,332 SF±	5000-040	UNCHANGED
LOT 41**	FTM 7879-8583 (6)	1,744,486 SF±	5000-041 (RETIRED)	RETIRED, SEE TABLE OF NEW

LOT NO.	REFERENCE MAP	AREA	ASSESSOR'S LOT NO.	STATUS		
FORMER LOT 41**	FTM 7879-8583 (2)	1,744,486 SF±	5000-042 (RETIRED)	RETIRED		
LOT 1	FTM 10008	971,450 SF±	5000-043	NEW		
LOT B	FTM 10008	717,550 SF±	5000-044	NEW		
LOT A	FTM 10008	55,486 SF±	5000-045	NEW		
	TOTAL AREA:	1,744,486 SF±				

REFERENCES

INDICATES REFERENCE NUMBER

FINAL TRANSFER MAP 8404 (FF SURVEY MAPS 24)

(6) FINAL TRANSFER MAP 7879-8583 (GG SUYEY MAPS 73) SEE SHEET 2 FOR ADDITIONAL REFERENCE INFORMATION.

NOTES

PER (2): LOT 40 IS THE REMAINDER OF LOT 5(1) AND IS NOT INCLUDED WITHIN THE BOUNDS OF THIS PHASED MAP. IT IS NUMBERED FOR EASE OF FUTURE REFERENCE AND IS NOT A MAP—ACT COMPLIANT LOT. PER (2): LOT 41 IS THE REMAINDER OF LOT 1(1) AND IS NOT INCLUDED WITHIN THE BOUNDS OF THIS PHASED MAP. IT IS NUMBERED FOR EASE

OF FUTURE REFERENCE AND IS NOT A MAP-ACT COMPLIANT LOT.

FINAL TRANSFER MAP 10008 CANDLESTICK POINT PID 7879 SUB-PHASE CP-02

BEING A 1 LOT AND 2 REMAINDER LOT PHASED SUBDIVISION BEING A SUBDIVISION OF A PORTION OF LOT 1 OF FINAL TRANSFER MAP 8404, RECORDED DECEMBER 5, 2014, IN BOOK FF OF SURVEY MAPS, AT PAGES 24-33, SAN FRANCISCO COUNTY RECORDS

CITY AND COUNTY OF SAN FRANCISCO, CALIFORNIA

Carlson, Barbee & Gibson, Inc. CIVIL ENGINEERS . SURVEYORS . PLANNERS

SAN RAMON, CALIFORNIA JUNE 2019

JOB NO. 1804-040

PHASED MAP UPDATE: NEW LOTS AND NEW ASSESSOR PARCEL NUMBERS

490 JAMESTOWN AVENUE

APN 5000-042

SHEET 4 OF 6

