Recording Requested by and when Recorded Mail to:

Helen Mar Office of Economic and Workforce Development 1 Dr. Carlton B. Goodlett Place, Room 448, San Francisco, CA 94102

CONFORMED COPY of document recorded 07/19/2019,2019K796013 07/19/2019,2019K796013

This documers has nee been compared with the original SAN FRANCISCO ASSESSER RECORDER

APN: (Block/Lot):

Situs (Street Address):

Resolution to Establish (Renew and Expand) – Union Square Business Improvement District (Assessment Diagram)

Title



City and County of San Francisco

City Hall 1 Dr. Carlton B. Goodlett Place San Francisco, CA 94102-4689

Certified Copy

Resolution

190562 [Resolution to Establish (Renew and Expand) - Union Square Business Improvement District]

Sponsors: Peskin; Haney

Resolution to establish (renew and expand) the property-based business improvement district known as the "Union Square Business Improvement District," ordering the levy and collection of assessments against property located in that district for ten years commencing with FY2019-2020, subject to conditions as specified; and making environmental findings. (Department of Economic and Workforce Development)

7/9/2019 Board of Supervisors - ADOPTED

Ayes: 10 - Brown, Fewer, Haney, Mandelman, Mar, Peskin, Ronen, Safai, Walton and Yee

Excused: 1 - Stefani

7/12/2019 Mayor - APPROVED

STATE OF CALIFORNIA CITY AND COUNTY OF SAN FRANCISCO

CLERK'S CERTIFICATE

I do hereby certify that the foregoing Resolution is a full, true, and correct copy of the original thereof on file in this office.

IN WITNESS WHEREOF, I have hereunto set my hand and affixed the offical seal of the City and County of San Francisco.

July 18, 2019 Date

Angela Calvillo Clerk of the Board

FILE NO. 190562

RESOLUTION NO. 309-19

[Resolution to Establish (Renew and Expand) - Union Square Business Improvement District]

Resolution to establish (renew and expand) the property-based business improvement district known as the "Union Square Business Improvement District," ordering the levy and collection of assessments against property located in that district for ten years commencing with FY2019-2020, subject to conditions as specified; and making environmental findings.

WHEREAS, Pursuant to the Property and Business Improvement Law of 1994, California Streets and Highways Code, Sections 36600 et seq. ("1994 Act"), as augmented by Article 15 of the San Francisco Business and Tax Regulations Code ("Article 15"), collectively, the "Business Assessment Law," the Board of Supervisors adopted Resolution No. 221-19, entitled "Resolution declaring the intention of the Board of Supervisors to renew and expand a property-based business improvement district known as the 'Union Square Business Improvement District' and levy a multi-year assessment on all parcels in the district; approving the management district plan and engineer's report and proposed boundaries map for the district; ordering and setting a time and place for a public hearing of the Board of Supervisors, sitting as a Committee of the Whole, on July 9, 2019, at 3:00 p.m.; approving the form of the Notice of Public Hearing and Assessment Ballot Proceeding, and Assessment Ballot; directing environmental findings; and directing the Clerk of the Board of Supervisors to give notice of the public hearing and balloting, as required by law." (the "Resolution of Intention," Board of Supervisors File No. 190427); and

WHEREAS, The Resolution of Intention to renew and expand the Union Square Business Improvement District (the "Union Square BID" or "District"), among other things, approved the Union Square BID Management District Plan (the "District Management Plan"),

a detailed District Assessment Engineer's Report, a Boundaries Map, and the form of the Notice of Public Hearing and Assessment Ballot Proceeding, that are all on file with Clerk of the Board of Supervisors in File No. 190427; and

WHEREAS, The Board of Supervisors caused notice of a public hearing concerning the proposed formation (renewal and expansion) of the Union Square BID, and the proposed levy of assessments against property located within the District for a period of ten years, from FYs 2019-2020 through 2028-2029; and

WHEREAS, The Board of Supervisors has caused ballots to be mailed to the record owner of each parcel proposed to be assessed within the District, as required by law; and

WHEREAS, A District Management Plan was filed with the Board on May 7, 2019, containing information about the proposed district and assessments as required by California Streets and Highways Code, Section 36622; and

WHEREAS, A detailed Engineer's Report dated January 2019, was filed with the Clerk of the Board on May 7, 2019, as prepared by John G. Egan, California Registered Professional Engineer No. 14853, entitled "Renewal Engineer's Report For: Union Square Business Improvement District," supporting the assessments within the proposed district; and

WHEREAS, A Proposed Boundaries Map was submitted to the Clerk of the Board of Supervisors pursuant to California Streets and Highways Code, Section 3110 on May 7, 2019; and

WHEREAS, A public hearing concerning the proposed formation (renewal and expansion) of the Union Square BID and the proposed levy of assessments within such District was held pursuant to the notice on July 9, 2019, at 3 p.m., in the Board's Legislative Chambers located on the Second Floor of City Hall, 1 Dr. Carlton B. Goodlett Place, San Francisco, California; and

WHEREAS, At the public hearing, the testimony of all interested persons for or against the proposed formation (renewal and expansion) of the District, the levy of assessments on property within the District, the extent of the District, and the furnishing of specified types of improvements, services and activities within the District, was heard and considered, and a full, fair and complete meeting and hearing was held; and

WHEREAS, The Board of Supervisors heard and considered all objections or protests to the proposed assessments and the Director of the Department of Elections tabulated the assessment ballots submitted and not withdrawn, in support of or in opposition to the proposed assessments, and the Clerk of the Board determined that a majority of the ballots cast (weighted according to the proportional financial obligations of the property) by the owners of record of the property located within the proposed District did not oppose establishing the proposed District; and

WHEREAS, The public interest, convenience and necessity require the renewal and expansion of the proposed (renewed and expanded) Union Square Business Improvement District; and

WHEREAS, In the opinion of the Board of Supervisors, the property within the District will be specially benefited by the improvements, services and activities funded by the assessments; and no assessment has been imposed on any parcel which exceeds the reasonable cost of the proportional special benefit conferred on that parcel; now, therefore be it

RESOLVED, That the Board of Supervisors declares as follows:

Section 1. MANAGEMENT DISTRICT PLAN, DISTRICT ASSESSMENT ENGINEER'S REPORT, AND BOUNDARIES MAP. The Board hereby approves the January 2019, Management District Plan and the January 2019 District Assessment Engineer's Report, including the estimates of the costs of the property-related services, activities and

improvements set forth in the plan, and the assessment of said costs on the properties that will specially benefit from such services, activities and improvements. The Board also hereby approves the January 2019 Boundaries, showing the exterior boundaries of the District, and ratifies and approves the Assessment Ballot and the City's use of such ballot, which Assessment Ballot is on file with the Clerk of the Board of Supervisors in File No. 190427 and is hereby declared to be a part of the Resolution as if set forth fully herein. A copy of the January 2019 Management District Plan, the January 2019 District Assessment Engineer's Report, and the Boundaries Map are on file with the Clerk of the Board of Supervisors in File No. 190427, which is hereby declared to be a part of this Resolution as if set forth fully herein.

Section 2. FINDING OF NO MAJORITY PROTEST. The Board of Supervisors hereby finds that a majority protest does not exist as defined in Section 4(e) of Article XIIID of the California Constitution and Section 53753 of the California Government Code with respect to the renewal and expansion of the Union Square Business Improvement District. All objections or protests both written and oral, are hereby duly overruled.

Section 3. ESTABLISHMENT OF DISTRICT. Pursuant to the 1994 Act and Article 15, the renewed and expanded property-based business improvement district designated as the "Union Square Business Improvement District" is hereby established.

Section 4. DESCRIPTION OF DISTRICT. The Union Square Business Improvement District shall include all parcels of real property within the district. The proposed District contains approximately 620 identified parcels located on approximately 27 whole or partial blocks.

Specifically, the exterior District boundaries are:

- South side of Geary Street from Shannon Alley to Taylor Street
- South side of Post Street from Taylor Street to Mason Street
- South side of Bush Street from Mason Street to the west side of Kearney Street

North side of Market Street from Kearney Street to Cyril Magnin including parcel 1 2 0341 -013 on the West intersection of Cyril Magnin and Market Streets 3 South side of Market Street from 4th street to 5th street including parcel 3706 -047 on the east corner of 4th and Market Streets 4 West side of Kearney Street from Market Street to Bush Street 5 East side of Mason Street from Eddy Street to O'Farrell Street 6 East side of Mason Street from Post Street to Bush Street 7 East side of Taylor Street from Geary Street to Post Street 8 9 East side of Shannon Alley from O'Farrell Street & Geary Street (0317 - 002, 0317 -10 026, and 0317 -027). Reference should be made to the detailed maps and the lists of parcels identified by 11 Assessor Parcel Number that are contained in the January 2019, Management District Plan. 12 in order to determine which specific parcels are included in the Union Square Business 13 Improvement District. 14 Section 5. FINDING OF BENEFIT. The Board of Supervisors hereby finds that the 15 property within the District will be benefited by the improvements and activities funded by the 16 17 assessments proposed to be levied. 18 Section 6. SYSTEM OF ASSESSMENTS. a) Annual assessments will be levied to 19 pay for the activities to be provided within the District, commencing with FY2019-2020, and continuing for ten years, ending with FY2028-2029. For purposes of levying and collecting 20 21 assessments within the District, a fiscal year shall commence on each July 1st and end on the following June 30th. 22 23

b) The amount of the proposed assessments to be levied and collected for
FY2019-2020 shall be a maximum of \$6,036,110.88 (as shown in the Management District
Plan and Engineer's Report dated January 2019). The amount of assessments to be levied

Supervisors Peskin; Haney BOARD OF SUPERVISORS

24

25

and collected in fiscal years two through ten may be increased annually by the Union Square Business Improvement District corporation Board of Directors by an amount not to exceed the change in the Consumer Price Index for All Urban Consumers in the San Francisco-Oakland-San Jose Consolidated Metropolitan Statistical Area, or 5%, whichever is more.

c) The method and basis of levying and collecting the assessment shall be as set forth in the District Management Plan.

1) The levy of the assessments shall commence with FY2019-2020. Each year the assessment shall be due and payable in two equal installments. The first installment shall be due on November 1 of each fiscal year during the life of the District, and shall become delinquent on December 10 of that fiscal year. The second installment shall be due on February 1 of each fiscal year during the life of the District, and shall become delinquent on April 10 of that fiscal year.

2) Nonpayment of the assessment shall have the same lien priority and delinquent payment penalties and be subject to the same enforcement procedures and remedies as the ad valorem property tax. All delinquent payment of assessments shall be subject to interest and penalties. The City Treasurer and Tax Collector will enforce imposition of interest and penalties and collection of delinquent assessments pursuant to the Business Assessment Law and City Business and Tax Regulations Code Article 6, as each may be amended from time to time.

Section 7. USE OF REVENUES. The proposed property-related services, improvements and activities for the District include:

Clean and Safe: The Clean portion of this program includes, but is not limited to, sidewalk cleaning, sidewalk pressure washing, trash collection, graffiti removal, landscape maintenance. The Safe portion of this program includes, but is not limited to, Community Service Ambassadors, and security cameras.

Marketing: Marketing includes, but is not limited to, destination marketing, wayfinding and district signage, branding, public space activations, media relations, website, streetscape improvements, advocacy, and district stakeholder outreach.

Administration: Administration includes, but is not limited to, a professional staff to properly manage programs, communicate with stakeholders, to provide leadership, and represent the community with one clear voice. Also included are office expenses, professional services, organizational expenses such as insurance, the cost to conduct a yearly financial review, and other services related to organizational activities.

Section 8. **AUTHORITY TO CONTRACT.** The Board of Supervisors may contract with a separate private entity to administer the improvements, services and activities set forth in Section 7, as provided in California Streets and Highways Code, Sections 36612 and 36650. Any such entity shall hold the funds it receives from the City and County of San Francisco ("City") in trust for the improvements, services and activities set forth in Section 7. Any such entity that holds funds in trust for purposes related to the contract shall deliver, at no expense to the City, a balance sheet and the related statement of income and cash flows for each fiscal year, all in reasonable detail acceptable to City, reviewed by a Certified Public Accountant (CPA); this review shall include a statement of negative assurance from the CPA. In addition, or alternatively, the Controller in his or her discretion or the Office of Economic and Workforce Development in its discretion, may require the private entity to deliver, at no expense to the City, an annual independent audit report by a Certified Public Accountant of all such funds. The CPA review and/or audit may be funded from assessment proceeds as part of the general administration of the District. At all times the Board of Supervisors shall reserve full rights of accounting of these funds. The Office of Economic and Workforce Development shall be the City agency responsible for coordination between the City and the District.

Section 9. **AMENDMENTS**. The properties in the District established by this Resolution shall be subject to any amendments to the 1994 Act, and City Business and Tax Regulations Code, Article 6 and Article 15.

Section 10. RECORDATION OF NOTICE AND DIAGRAM. The County Clerk is hereby authorized and directed to record a notice and an assessment diagram pursuant to Section 36627 of the California Streets and Highways Code, following adoption of this Resolution.

Section 11. LEVY OF ASSESSMENT. The adoption of this Resolution and recordation of the notice and assessment diagram pursuant to Section 36627 of the California Streets and Highways Code constitutes the levy of an assessment in each of the fiscal years referred to in the District Management Plan. Each year, the Assessor shall enter on the County Assessment Roll opposite each lot or parcel of land the amount of the assessment and such assessment shall be collected in the same manner as the County property taxes are collected.

Section 12. BASELINE SERVICES. To ensure that assessment revenues from the District are used to enhance the current level of services provided by the City within the District, the establishment of the District will not affect the City's policy to continue to provide the same level of service to the areas encompassed by the District as it provides to other similar areas of the City for the duration of the District, provided, however, that in the event of a significant downturn in citywide revenues, the Board of Supervisors may reduce the level of municipal services citywide, including within the District.

Section 13. ENVIRONMENTAL FINDINGS. The Planning Department has determined that the actions contemplated in this Resolution are in compliance with the California Environmental Quality Act (California Public Resources Code, Sections 21000

et seq.). Said determination is on file with the Clerk of the Board of Supervisors in File No. <u>190562</u>, which is hereby declared to be a part of this Resolution as if set forth fully herein.



City and County of San Francisco Tails

City Hall 1 Dr. Carlton B. Goodlett Place San Francisco, CA 94102-4689

Resolution

File Number: 190562

Date Passed: July 09, 2019

Resolution to establish (renew and expand) the property-based business improvement district known as the "Union Square Business Improvement District," ordering the levy and collection of assessments against property located in that district for ten years commencing with FY2019-2020, subject to conditions as specified; and making environmental findings.

July 09, 2019 Board of Supervisors - ADOPTED

Ayes: 10 - Brown, Fewer, Haney, Mandelman, Mar, Peskin, Ronen, Safai, Walton and Yee Excused: 1 - Stefani

File No. 190562

I hereby certify that the foregoing Resolution was ADOPTED on 7/9/2019 by the Board of Supervisors of the City and County of San Francisco.

Angela Calvillo Clerk of the Board

London N. Breed Mayor

7.12.19

Date Approved

Assessment/CFD Map

accoment/CED Man

Book 001 Page 154

(1) AN ASSESSMENT WAS LEVIED BY THE BOARD OF SUPERVISORS FOR THE CITY AND COUNTY OF SAN FRANCISCO, STATE OF CALIFORNIA, ON THE LOTS, PIECES, AND PARCELS OF LAND SHOWN ON THIS ASSESSMENT DIAGRAM. THE LEVY OF ASSESSMENTS WAS APPROVED BY THE BOARD OF SUPERVISORS ON _________, 2019 AND SIGNED BY THE MAYOR ON ________, 2019, RESOLUTION NO. _______, 2019 AND SIGNED BY THE ASSESSMENT DIAGRAM WAS FILED IN THE OFFICE OF THE CLERK OF THE BOARD OF SUPERVISORS FOR THE CITY AND COUNTY OF SAN FRANCISCO, ON _______, 2019.

SAID RESOLUTION NO. <u>309-19</u>, TOGETHER WITH THE STATUTORILY REQUIRED MANAGEMENT DISTRICT PLAN AND CERTIFIED ENGINEER'S REPORT FOR THIS DISTRICT AS ALSO APPROVED BY THE BOARD OF SUPERVISORS, ARE ON FILE WITH THE BOARD OF SUPERVISORS AND ARE SUBMITTED WITH THE ASSESSMENT DIAGRAM TO THE OFFICE OF THE ASSESSOR-RECORDER FOR THE CITY AND COUNTY OF SAN FRANCISCO FOR RECORDING. REFERENCE IS MADE TO THE MANAGEMENT DISTRICT PLAN, ENGINEER'S REPORT AND ASSESSMENT DIAGRAM, FOR THE AMOUNT OF EACH ASSESSMENT LEVIED AGAINST EACH PARCEL OF LAND SHOWN ON THE ASSESSMENT DIAGRAM.

UPON RECORDATION BY THE COUNTY ASSESSOR-RECORDER, A CONFIRMED COPY OF THE ASSESSMENT DIAGRAM WILL BE FILED WITH THE CLERK OF THE BOARD OF SUPERVISORS FOR THE CITY AND COUNTY OF SAN FRANCISCO, AND A NOTICE OF ASSESSMENT WILL BE ISSUED PURSUANT TO CALIFORNIA ST.S AND HIGHWAYS CODE §§3114 AND 36627.

=2 SARIAGO

ANGELA CALVILLO, CLERK OF THE BOARD OF SUPERVISORS, CITY AND COUNTY OF SAN FRANCISCO

(2) THE ASSESSMENT DIAGRAM AND RESOLUTION NO. <u>309-19</u> TOGETHER WITH THE MANAGEMENT DISTRICT PLAN AND ENGINEER'S REPORT FOR THIS ASSESSMENT DISTRICT, THAT WERE SUBMITTED FOR RECORDING BY THE CLERK OF THE BOARD OF SUPERVISORS (SEE PARAGRAPH NO. 1 ABOVE), WERE RECORDED BY THE ASSESSOR-RECORDER FOR THE CITY AND COUNTY OF SAN FRANCISCO, STATE OF CALIFORNIA ON <u>1417-19</u>, 2019. THE ASSESSMENT DIAGRAM WAS FILED IN BOOK <u>1641-190</u>, 2019. OF MAPS OF ASSESSMENT AND COMMUNITY FACILITIES DISTRICTS AT PAGE(S) <u>154-150</u>, IN THE OFFICE OF THE ASSESSOR-RECORDER, CITY AND COUNTY OF SAN FRANCISCO, STATE OF CALIFORNIA, AT THE HOUR OF O'CLOCK PM, ON THIS SAME DATE.

114 ennen

recorded



NOTES: FOR PARTICULARS OF THE LINES AND DIMENSIONS OF ASSESSORS PARCELS, REFERENCE IS MADE TO THE MAPS OF THE ASSESSOR OF THE CITY AND COUNTY OF SAN FRANCISCO

MAP LEGEND

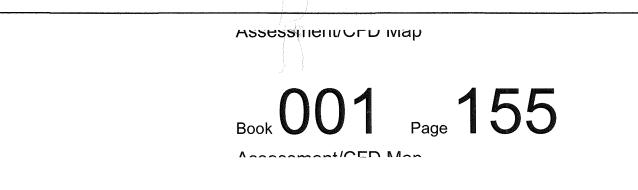
----- Zone One Parcel Boundary

CARMEN CHU, ASSESSOR-RECORDER, CITY AND COUNTY OF SAN FRANCISCO

— Zone Two Parcel Boundary

308 Block Number

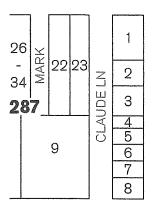




(1) AN ASSESSMENT WAS LEVIED BY THE BOARD OF SUPERVISORS FOR THE CITY AND COUNTY OF SAN FRANCISCO, STATE OF CALIFORNIA, ON THE LOTS, PIECES, AND PARCELS OF LAND SHOWN ON THIS ASSESSMENT DIAGRAM. THE LEVY OF ASSESSMENTS WAS APPROVED BY THE BOARD OF SUPERVISORS ON ___________, 2019 AND SIGNED BY THE MAYOR ON ______________. 2019, RESOLUTION NO. ________. THE ASSESSMENT DIAGRAM WAS FILED IN THE OFFICE OF THE CLERK OF THE BOARD OF SUPERVISORS FOR THE CITY AND COUNTY OF SAN FRANCISCO, ON ________, 2019.

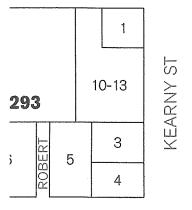
SAID RESOLUTION NO. <u>309-19</u>, TOGETHER WITH THE STATUTORILY REQUIRED MANAGEMENT DISTRICT PLAN AND CERTIFIED ENGINEER'S REPORT FOR THIS DISTRICT AS ALSO APPROVED BY THE BOARD OF SUPERVISORS, ARE ON FILE WITH THE BOARD OF SUPERVISORS AND ARE SUBMITTED WITH THE ASSESSMENT DIAGRAM TO THE OFFICE OF THE ASSESSOR-RECORDER FOR THE CITY AND COUNTY OF SAN FRANCISCO FOR RECORDING. REFERENCE IS MADE TO THE MANAGEMENT DISTRICT PLAN, ENGINEER'S REPORT AND ASSESSMENT DIAGRAM, FOR THE AMOUNT OF EACH ASSESSMENT LEVIED AGAINST EACH PARCEL OF LAND SHOWN ON THE ASSESSMENT DIAGRAM.

UPON RECORDATION BY THE COUNTY ASSESSOR-RECORDER, A CONFIRMED COPY OF THE ASSESSMENT DIAGRAM WILL BE FILED WITH THE CLERK OF THE BOARD OF SUPERVISORS FOR THE CITY AND COUNTY OF SAN FRANCISCO, AND A NOTICE OF ASSESSMENT WILL BE ISSUED PURSUANT TO CALIFORNIA ST.S AND HIGHWAYS CODE §§3114 AND 36627.

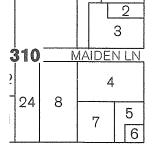


-9 CLOVIDO

ANGELA CALVILLO, CLERK OF THE BOARD OF SUPERVISORS, CITY AND COUNTY OF SAN FRANCISCO



(2) THE ASSESSMENT DIAGRAM AND RESOLUTION NO. <u>209</u> <u>19</u> TOGETHER WITH THE MANAGEMENT DISTRICT PLAN AND ENGINEER'S REPORT FOR THIS ASSESSMENT DISTRICT, THAT WERE SUBMITTED FOR RECORDING BY THE CLERK OF THE BOARD OF SUPERVISORS (SEE PARAGRAPH NO. 1 ABOVE), WERE RECORDED BY THE ASSESSOR-RECORDER FOR THE CITY AND COUNTY OF SAN FRANCISCO, STATE OF CALIFORNIA ON <u>447</u> <u>9</u>, 2019. THE ASSESSMENT DIAGRAM WAS FILED IN BOOK <u>7</u> OF MAPS OF ASSESSMENT AND COMMUNITY FACILITIES DISTRICTS AT PAGE(S) <u>154</u> <u>156</u>, IN THE OFFICE OF THE ASSESSOR-RECORDER, CITY AND COUNTY OF SAN FRANCISCO, STATE OF CALIFORNIA, AT THE HOUR OF <u>3:12</u> O'CLOCK M, ON THIS SAME DATE.



22

1

21

CARMEN CHU, ASSESSOR-RECORDER, CITY AND COUNTY OF SAN FRANCISCO

NOTES: FOR PARTICULARS OF THE LINES AND DIMENSIONS OF ASSESSORS PARCELS, REFERENCE IS MADE TO THE MAPS OF THE ASSESSOR OF THE CITY AND COUNTY OF SAN FRANCISCO

N

minen

MAP LEGEND

- Zone One Parcel Boundary
- Zone Two Parcel Boundary

308 Block Number

I



Assessment/OFD wap

001 Page 156

SAID RESOLUTION NO. <u>309-19</u>, TOGETHER WITH THE STATUTORILY REQUIRED MANAGEMENT DISTRICT PLAN AND CERTIFIED ENGINEER'S REPORT FOR THIS DISTRICT AS ALSO APPROVED BY THE BOARD OF SUPERVISORS, ARE ON FILE WITH THE BOARD OF SUPERVISORS AND ARE SUBMITTED WITH THE ASSESSMENT DIAGRAM TO THE OFFICE OF THE ASSESSOR-RECORDER FOR THE CITY AND COUNTY OF SAN FRANCISCO FOR RECORDING. REFERENCE IS MADE TO THE MANAGEMENT DISTRICT PLAN, ENGINEER'S REPORT AND ASSESSMENT DIAGRAM, FOR THE AMOUNT OF EACH ASSESSMENT LEVIED AGAINST EACH PARCEL OF LAND SHOWN ON THE ASSESSMENT DIAGRAM.

UPON RECORDATION BY THE COUNTY ASSESSOR-RECORDER, A CONFIRMED COPY OF THE ASSESSMENT DIAGRAM WILL BE FILED WITH THE CLERK OF THE BOARD OF SUPERVISORS FOR THE CITY AND COUNTY OF SAN FRANCISCO, AND A NOTICE OF ASSESSMENT WILL BE ISSUED PURSUANT TO CALIFORNIA ST.S AND HIGHWAYS CODE §§3114 AND 36627.

head alvidro

ANGELA CALVILLO, CLERK OF THE BOARD OF SUPERVISORS, CITY AND COUNTY OF SAN FRANCISCO

31 9 312

Jermen Chn

CARMEN CHU, ASSESSOR-RECORDER, CITY AND COUNTY OF SAN FRANCISCO

NOTES: FOR PARTICULARS OF THE LINES AND DIMENSIONS OF ASSESSORS PARCELS, REFERENCE IS MADE TO THE MAPS OF THE ASSESSOR OF THE CITY AND COUNTY OF SAN FRANCISCO

Ν

MAP LEGEND

- Zone One Parcel Boundary
- Zone Two Parcel Boundary
- **308** Block Number

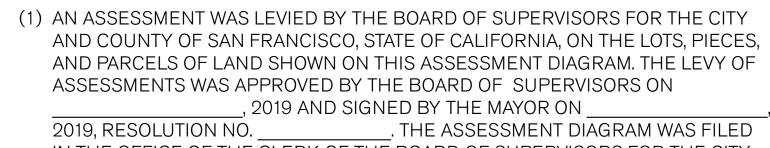


ASSESSMENT DIAGRAM FOR THE ASSESSMENT DISTRICT KNOWN AS THE UNION SQUARE BUSINESS IMPROVEMENT DISTRICT

Sheet 1 of 3

A Property and Business Improvement District Established in the City and County of San Francisco, State of California, Under Part 7 of the California ST.s and Highways Code ("Property and Business Improvement District Law of 1994," §§36600 et seq.) and Article 15 of the San Francisco Business and Tax Regulations Code





IN THE OFFICE OF THE CLERK OF THE BOARD OF SUPERVISORS FOR THE CITY AND COUNTY OF SAN FRANCISCO, ON , 2019. SAID RESOLUTION NO. _____, TOGETHER WITH THE STATUTORILY

REQUIRED MANAGEMENT DISTRICT PLAN AND CERTIFIED ENGINEER'S REPORT FOR THIS DISTRICT AS ALSO APPROVED BY THE BOARD OF SUPERVISORS, ARE ON FILE WITH THE BOARD OF SUPERVISORS AND ARE SUBMITTED WITH THE ASSESSMENT DIAGRAM TO THE OFFICE OF THE ASSESSOR-RECORDER FOR THE CITY AND COUNTY OF SAN FRANCISCO FOR RECORDING. REFERENCE IS MADE TO THE MANAGEMENT DISTRICT PLAN, ENGINEER'S REPORT AND ASSESSMENT DIAGRAM, FOR THE AMOUNT OF EACH ASSESSMENT LEVIED AGAINST EACH PARCEL OF LAND SHOWN ON THE ASSESSMENT DIAGRAM.

UPON RECORDATION BY THE COUNTY ASSESSOR-RECORDER, A CONFIRMED COPY OF THE ASSESSMENT DIAGRAM WILL BE FILED WITH THE CLERK OF THE BOARD OF SUPERVISORS FOR THE CITY AND COUNTY OF SAN FRANCISCO, AND A NOTICE OF ASSESSMENT WILL BE ISSUED PURSUANT TO CALIFORNIA ST.S. AND HIGHWAYS CODE §§3114 AND 36627.

ANGELA CALVILLO, CLERK OF THE BOARD OF SUPERVISORS, CITY AND COUNTY OF SAN FRANCISCO

(2) THE ASSESSMENT DIAGRAM AND RESOLUTION NO. TOGETHER WITH THE MANAGEMENT DISTRICT PLAN AND ENGINEER'S REPORT FOR THIS ASSESSMENT DISTRICT, THAT WERE SUBMITTED FOR RECORDING BY THE CLERK OF THE BOARD OF SUPERVISORS (SEE PARAGRAPH NO. 1 ABOVE), WERE RECORDED BY THE ASSESSOR-RECORDER FOR THE CITY AND COUNTY OF SAN FRANCISCO, STATE OF CALIFORNIA ON , 2019. THE ASSESSMENT DIAGRAM WAS FILED IN BOOK OF MAPS OF ASSESSMENT AND COMMUNITY FACILITIES DISTRICTS AT PAGE(S) , IN THE OFFICE OF THE ASSESSOR-RECORDER, CITY AND COUNTY OF SAN FRANCISCO, STATE OF CALIFORNIA, AT THE HOUR OF O'CLOCK _____M., ON THIS SAME DATE.

CARMEN CHU, ASSESSOR-RECORDER, CITY AND COUNTY OF SAN FRANCISCO

NOTES: FOR PARTICULARS OF THE LINES AND DIMENSIONS OF ASSESSORS PARCELS, REFERENCE IS MADE TO THE MAPS OF THE ASSESSOR OF THE CITY AND COUNTY OF SAN FRANCISCO

MAP LEGEND

- Zone One Parcel Boundary
- Zone Two Parcel Boundary
- 308 Block Number
- 1 Lot Number

UNION SQUARE

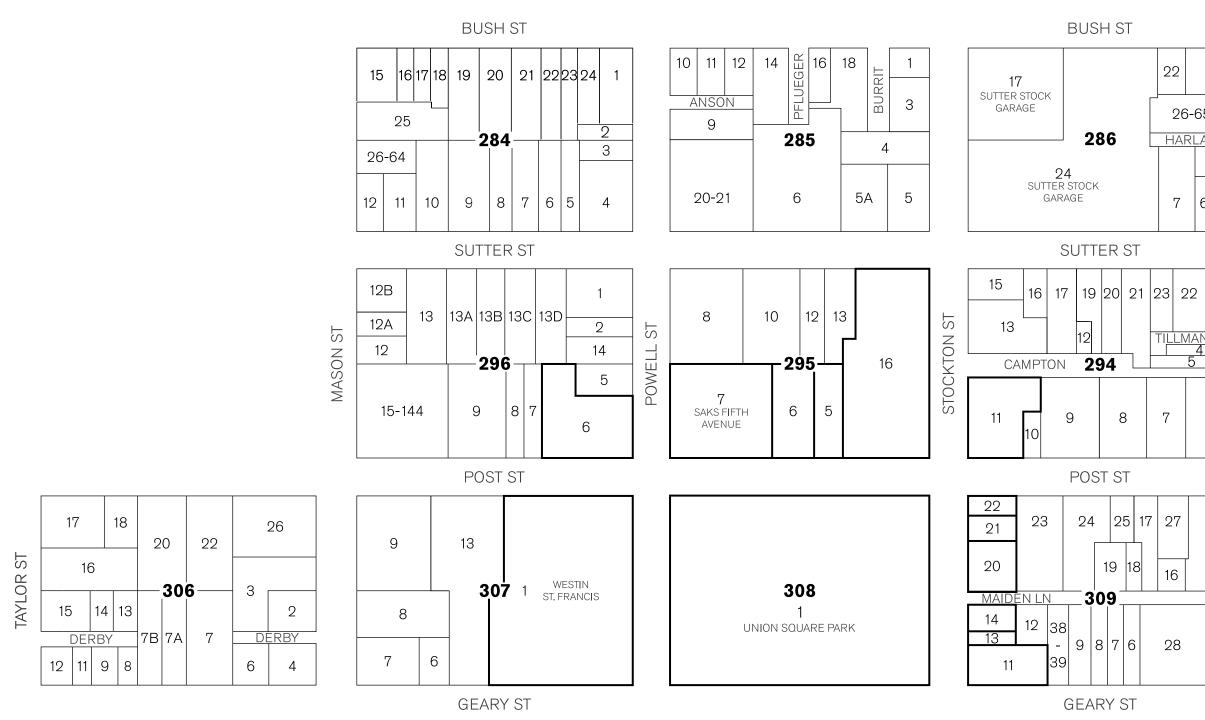
UNION SQUARE **BUSINESS IMPROVEMENT** DISTRICT



ASSESSMENT DIAGRAM FOR THE ASSESSMENT DISTRICT KNOWN AS THE UNION SQUARE BUSINESS IMPROVEMENT DISTRICT

Sheet 2 of 3

A Property and Business Improvement District Established in the City and County of San Francisco, State of California, Under Part 7 of the California ST.s and Highways Code ("Property and Business Improvement District Law of 1994," §§36600 et seq.) and Article 15 of the San Francisco Business and Tax Regulations Code



(1) AN ASSESSMENT WAS LEVIED BY THE BOARD OF SUPERVISORS FOR THE CITY AND COUNTY OF SAN FRANCISCO, STATE OF CALIFORNIA, ON THE LOTS, PIECES, AND PARCELS OF LAND SHOWN ON THIS ASSESSMENT DIAGRAM. THE LEVY OF ASSESSMENTS WAS APPROVED BY THE BOARD OF SUPERVISORS ON , 2019 AND SIGNED BY THE MAYOR ON 2019, RESOLUTION NO. . THE ASSESSMENT DIAGRAM WAS FILED IN THE OFFICE OF THE CLERK OF THE BOARD OF SUPERVISORS FOR THE CITY

AND COUNTY OF SAN FRANCISCO, ON , 2019.

SAID RESOLUTION NO. ____, TOGETHER WITH THE STATUTORILY REQUIRED MANAGEMENT DISTRICT PLAN AND CERTIFIED ENGINEER'S REPORT FOR THIS DISTRICT AS ALSO APPROVED BY THE BOARD OF SUPERVISORS, ARE ON FILE WITH THE BOARD OF SUPERVISORS AND ARE SUBMITTED WITH THE ASSESSMENT DIAGRAM TO THE OFFICE OF THE ASSESSOR-RECORDER FOR THE CITY AND COUNTY OF SAN FRANCISCO FOR RECORDING. REFERENCE IS MADE TO THE MANAGEMENT DISTRICT PLAN, ENGINEER'S REPORT AND ASSESSMENT DIAGRAM, FOR THE AMOUNT OF EACH ASSESSMENT LEVIED AGAINST EACH PARCEL OF LAND SHOWN ON THE ASSESSMENT DIAGRAM.

UPON RECORDATION BY THE COUNTY ASSESSOR-RECORDER, A CONFIRMED COPY OF THE ASSESSMENT DIAGRAM WILL BE FILED WITH THE CLERK OF THE BOARD OF SUPERVISORS FOR THE CITY AND COUNTY OF SAN FRANCISCO, AND A NOTICE OF ASSESSMENT WILL BE ISSUED PURSUANT TO CALIFORNIA ST.S. AND HIGHWAYS CODE §§3114 AND 36627.

ANGELA CALVILLO, CLERK OF THE BOARD OF SUPERVISORS, CITY AND COUNTY OF SAN FRANCISCO

(2) THE ASSESSMENT DIAGRAM AND RESOLUTION NO. TOGETHER WITH THE MANAGEMENT DISTRICT PLAN AND ENGINEER'S REPORT FOR THIS ASSESSMENT DISTRICT, THAT WERE SUBMITTED FOR RECORDING BY THE CLERK OF THE BOARD OF SUPERVISORS (SEE PARAGRAPH NO. 1 ABOVE), WERE RECORDED BY THE ASSESSOR-RECORDER FOR THE CITY AND COUNTY OF SAN FRANCISCO, STATE OF CALIFORNIA ON , 2019. THE ASSESSMENT DIAGRAM WAS FILED IN BOOK OF MAPS OF ASSESSMENT AND COMMUNITY FACILITIES DISTRICTS AT PAGE(S) , IN THE OFFICE OF THE ASSESSOR-RECORDER, CITY AND COUNTY OF SAN FRANCISCO, STATE OF CALIFORNIA, AT THE HOUR OF O'CLOCK _____M., ON THIS SAME DATE.

CARMEN CHU, ASSESSOR-RECORDER, CITY AND COUNTY OF SAN FRANCISCO

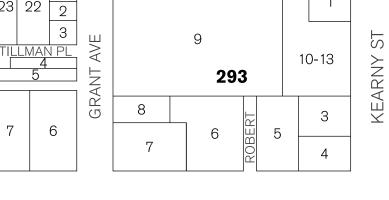
NOTES: FOR PARTICULARS OF THE LINES AND DIMENSIONS OF ASSESSORS PARCELS, REFERENCE IS MADE TO THE MAPS OF THE ASSESSOR OF THE CITY AND COUNTY OF SAN FRANCISCO

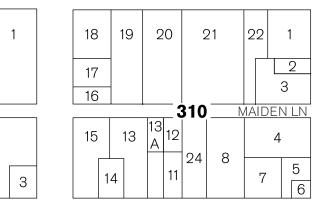
- MAP LEGEND
- Zone One Parcel Boundary
- Zone Two Parcel Boundary
- 308 Block Number
- 1 Lot Number

UNION SQUARE

UNION SQUARE **BUSINESS IMPROVEMENT** DISTRICT







7

16

28



ASSESSMENT DIAGRAM FOR THE ASSESSMENT DISTRICT KNOWN AS THE UNION SQUARE BUSINESS IMPROVEMENT DISTRICT

Sheet 3 of 3

A Property and Business Improvement District Established in the City and County of San Francisco, State of California, Under Part 7 of the California ST.s and Highways Code ("Property and Business Improvement District Law of 1994," §§36600 et seq.) and Article 15 of the San Francisco Business and Tax Regulations Code



(1) AN ASSESSMENT WAS LEVIED BY THE BOARD OF SUPERVISORS FOR THE CITY AND COUNTY OF SAN FRANCISCO, STATE OF CALIFORNIA, ON THE LOTS, PIECES, AND PARCELS OF LAND SHOWN ON THIS ASSESSMENT DIAGRAM. THE LEVY OF ASSESSMENTS WAS APPROVED BY THE BOARD OF SUPERVISORS ON _, 2019 AND SIGNED BY THE MAYOR ON 2019, RESOLUTION NO. . THE ASSESSMENT DIAGRAM WAS FILED IN THE OFFICE OF THE CLERK OF THE BOARD OF SUPERVISORS FOR THE CITY

AND COUNTY OF SAN FRANCISCO, ON , 2019.

SAID RESOLUTION NO. _____, TOGETHER WITH THE STATUTORILY REQUIRED MANAGEMENT DISTRICT PLAN AND CERTIFIED ENGINEER'S REPORT FOR THIS DISTRICT AS ALSO APPROVED BY THE BOARD OF SUPERVISORS, ARE ON FILE WITH THE BOARD OF SUPERVISORS AND ARE SUBMITTED WITH THE ASSESSMENT DIAGRAM TO THE OFFICE OF THE ASSESSOR-RECORDER FOR THE CITY AND COUNTY OF SAN FRANCISCO FOR RECORDING. REFERENCE IS MADE TO THE MANAGEMENT DISTRICT PLAN, ENGINEER'S REPORT AND ASSESSMENT DIAGRAM, FOR THE AMOUNT OF EACH ASSESSMENT LEVIED AGAINST EACH PARCEL OF LAND SHOWN ON THE ASSESSMENT DIAGRAM.

UPON RECORDATION BY THE COUNTY ASSESSOR-RECORDER. A CONFIRMED COPY OF THE ASSESSMENT DIAGRAM WILL BE FILED WITH THE CLERK OF THE BOARD OF SUPERVISORS FOR THE CITY AND COUNTY OF SAN FRANCISCO, AND A NOTICE OF ASSESSMENT WILL BE ISSUED PURSUANT TO CALIFORNIA ST.S. AND HIGHWAYS CODE §§3114 AND 36627.

ANGELA CALVILLO, CLERK OF THE BOARD OF SUPERVISORS, CITY AND COUNTY OF SAN FRANCISCO

(2) THE ASSESSMENT DIAGRAM AND RESOLUTION NO. TOGETHER WITH THE MANAGEMENT DISTRICT PLAN AND ENGINEER'S REPORT FOR THIS ASSESSMENT DISTRICT, THAT WERE SUBMITTED FOR RECORDING BY THE CLERK OF THE BOARD OF SUPERVISORS (SEE PARAGRAPH NO. 1 ABOVE), WERE RECORDED BY THE ASSESSOR-RECORDER FOR THE CITY AND COUNTY OF SAN FRANCISCO, STATE OF CALIFORNIA ON , 2019. THE ASSESSMENT DIAGRAM WAS FILED IN BOOK OF MAPS OF ASSESSMENT AND COMMUNITY FACILITIES DISTRICTS AT PAGE(S) , IN THE OFFICE OF THE ASSESSOR-RECORDER, CITY AND COUNTY OF SAN FRANCISCO, STATE OF CALIFORNIA, AT THE HOUR OF O'CLOCK _____M., ON THIS SAME DATE.

CARMEN CHU, ASSESSOR-RECORDER, CITY AND COUNTY OF SAN FRANCISCO

NOTES: FOR PARTICULARS OF THE LINES AND DIMENSIONS OF ASSESSORS PARCELS. REFERENCE IS MADE TO THE MAPS OF THE ASSESSOR OF THE CITY AND COUNTY OF SAN FRANCISCO

- MAP LEGEND
- Zone One Parcel Boundary
- Zone Two Parcel Boundary
- 308 Block Number
- 1 Lot Number



UNION SQUARE **BUSINESS IMPROVEMENT** DISTRICT

