Recording Requested by and when Recorded Mail to:

Helen Mar Office of Economic and Workforce Development 1 Dr. Carlton B. Goodlett Place, Room 448, San Francisco, CA 94102

ONFORMED COPY of document recorded 08/01/2019,2019K808412 08/01/2019,2019K808412

THE COCONECT ESS are even compared with the diginal SAN FRANCIOCO ASSESSOR-RECORDER

APN: (Block/Lot):

Situs (Street Address):

Resolution to Establish – Downtown Community Benefit District (Assessment Diagram)

Title



City and County of San Francisco Certified Copy

City Hall
1 Dr. Carlton B. Goodlett Place
San Francisco, CA 94102-4689

Resolution

190564

[Resolution to Establish - Downtown Community Benefit District]

Sponsor: Peskin

Resolution to establish the property-based business improvement district known as the "Downtown Community Benefit District," ordering the levy and collection of assessments against property located in that district for 15 years commencing with FY2019-2020, subject to conditions as specified; and affirming the Planning Department's determination under the California Environmental Quality Act. (Department of Economic and Workforce Development)

7/16/2019 Board of Supervisors - ADOPTED

Ayes: 10 - Brown, Fewer, Haney, Mandelman, Peskin, Ronen, Safai, Stefani, Walton

and Yee

Excused: 1 - Mar

7/26/2019 Mayor - APPROVED

STATE OF CALIFORNIA
CITY AND COUNTY OF SAN FRANCISCO

CLERK'S CERTIFICATE

I do hereby certify that the foregoing Resolution is a full, true, and correct copy of the original thereof on file in this office.

IN WITNESS WHEREOF, I have hereunto set my hand and affixed the offical seal of the City and County of San Francisco.

July 31, 2019

Date

Angela Calvillo

Clerk of the Board

10

11 12

14 15

13

16 17

18

19 20

21

22 23

24

25

[Resolution to Establish - Downtown Community Benefit District]

Resolution to establish the property-based business improvement district known as the "Downtown Community Benefit District," ordering the levy and collection of assessments against property located in that district for 15 years commencing with FY2019-2020, subject to conditions as specified; and affirming the Planning Department's determination under the California Environmental Quality Act.

WHEREAS, Pursuant to the Property and Business Improvement Law of 1994. California Streets and Highways Code, Sections 36600 et seg. ("1994 Act"), as augmented by Article 15 of the San Francisco Business and Tax Regulations Code ("Article 15"), collectively, the "Business Assessment Law," the Board of Supervisors adopted Resolution No. 237-19, entitled "Resolution declaring the intention of the Board of Supervisors to establish a propertybased business improvement district known as the 'Downtown Community Benefit District' and levy a multi-year assessment on all parcels in the district; approving the management district plan, engineer's report, and proposed boundaries map for the district; ordering and setting a time and place for a public hearing thereon; approving the form of the Notice of Public Hearing and Assessment Ballot Proceeding, and Assessment Ballot: directing environmental findings; and directing the Clerk of the Board of Supervisors to give notice of the public hearing and balloting as required by law" (the "Resolution of Intention," Board of Supervisors File No. 190426); and

WHEREAS, The Resolution of Intention to establish the Downtown Community Benefit District (the "Downtown CBD" or "District"), among other things, approved the Downtown CBD Management District Plan (the "District Management Plan"), a detailed District Assessment Engineer's Report, a Boundaries Map, and the form of the Notice of Public Hearing and

Assessment Ballot Proceeding, that are all on file with Clerk of the Board of Supervisors in File No. 190426; and

WHEREAS, The Board of Supervisors caused notice of a public hearing concerning the proposed formation of the Downtown CBD, and the proposed levy of assessments against property located within the District for a period of 15 years, from FYs 2019-2020 through 2033-2034; and

WHEREAS, The Board of Supervisors has caused ballots to be mailed to the record owner of each parcel proposed to be assessed within the District, as required by law; and,

WHEREAS, A District Management Plan was filed with the Board on May 14, 2019, containing information about the proposed district and assessments as required by California Streets and Highways Code, Section 36622; and

WHEREAS, A detailed Engineer's Report dated April 2019 was filed with the Clerk of the Board on May 14, 2019, as prepared by Edward V. Henning, California Registered Professional Engineer No. 26549, entitled "Downtown Community Benefit District, District Assessment Engineer's Report," supporting the assessments within the proposed district; and

WHEREAS, A Proposed Boundaries Map was submitted to the Clerk of the Board of Supervisors pursuant to California Streets and Highways Code, Section 3110, on May 14, 2019; and

WHEREAS, A public hearing concerning the proposed formation of the Downtown CBD and the proposed levy of assessments within such District was held pursuant to the notice on July 16, 2019, at 3:00 p.m., in the Board's Legislative Chamber located on the Second Floor of City Hall, 1 Dr. Carlton B. Goodlett Place, San Francisco, California; and

WHEREAS, At the public hearing, the testimony of all interested persons for or against the proposed formation of the District, the levy of assessments on property within the District, the extent of the District, and the furnishing of specified types of improvements, services and

activities within the District, was heard and considered, and a full, fair and complete meeting and hearing was held; and

WHEREAS, The Board of Supervisors heard and considered all objections or protests to the proposed assessments and the Director of the Department of Elections tabulated the assessment ballots submitted and not withdrawn, in support of or in opposition to the proposed assessments, and the Clerk of the Board determined that a majority of the ballots cast (weighted according to the proportional financial obligations of the property) by the owners of record of the property located within the proposed District did not oppose establishing the proposed District; and

WHEREAS, The public interest, convenience and necessity require the establishment of the proposed Downtown Community Benefit District; and

WHEREAS, In the opinion of the Board of Supervisors, the property within the District will be specially benefited by the improvements, services and activities funded by the assessments; and no assessment has been imposed on any parcel which exceeds the reasonable cost of the proportional special benefit conferred on that parcel; now, therefore, be it

RESOLVED, That the Board of Supervisors declares as follows:

Section 1. MANAGEMENT DISTRICT PLAN, DISTRICT ASSESSMENT
ENGINEER'S REPORT, AND BOUNDARIES MAP. The Board hereby approves the
April 2019 Management District Plan and District Assessment Engineer's Report, including
the estimates of the costs of the property-related services, activities and improvements set
forth in the plan, and the assessment of said costs on the properties that will specially benefit
from such services, activities and improvements. The Board also hereby approves the April
2019 Boundaries, showing the exterior boundaries of the District, and ratifies and approves
the Assessment Ballot and the City's use of such ballot, which Assessment Ballot is on file

with the Clerk of the Board of Supervisors in File No. 190426 and is hereby declared to be a part of the Resolution as if set forth fully herein. A copy of the April 2019 Management District Plan, the District Assessment Engineer's Report, and the Boundaries Map are on file with the Clerk of the Board of Supervisors in File No. 190426, which is hereby declared to be a part of this Resolution as if set forth fully herein.

Section 2. FINDING OF NO MAJORITY PROTEST. The Board of Supervisors hereby finds that a majority protest does not exist as defined in Section 4(e) of Article XIIID of the California Constitution and Section 53753 of the California Government Code with respect to the formation of the Downtown Community Benefit District. All objections or protests both written and oral, are hereby duly overruled.

Section 3. ESTABLISHMENT OF DISTRICT. Pursuant to the 1994 Act and Article 15, the property-based business improvement district designated as the "Downtown Community Benefit District" is hereby established.

Section 4. DESCRIPTION OF DISTRICT. The Downtown Community Benefit District shall include all parcels of real property within the district. The proposed District contains approximately 669 identified parcels located on approximately 43 whole or partial blocks.

Specifically, the exterior District boundaries are:

- Eastern Boundary: From the southwestern parcel of the intersection of Howard Street and the Embarcadero running northward along the west side of the Embarcadero to the parcel at (APN) 3714-019.
- Southern Boundary: Parcels on the south side of Market Street, not included in the Transbay/East Cut CBD, have been included in the Downtown CBD boundaries.
 This is to prevent any parcels from being excluded from either CBD. The only parcel not included on the south side of Market is the Federal Reserve building

because, based upon CBD billing experience in San Francisco, the General Services Agency refuses to pay into the assessment district, and therefore should not receive the special benefits funded from the CBD. The boundaries are therefore as follows: From the southwestern parcel of the intersection of Howard Street and the Embarcadero, running westward to the parcel at the northeastern corner of the intersection of Howard and Spear Street. Continuing northward along the eastern side of Spear Street to Market Street. Continuing westward on Market Street and running south to mid-block Market to Mission on the west side of Main Street. Continuing along a line which includes all the parcels that border the current East Cut Community Benefit District westward to 2nd Street. Continuing northward along the western side of 2nd Street to Market Street, continuing westward down the middle of Market Street to the parcel at the northeastern parcel at the intersection of Kearny Street and Market Street.

• Northern Boundary: From the northern side of the Hyatt hotel at the northeastern parcel at the intersection of Market Street and Drumm Street, running westward along the southern side of Sacramento Street up to the intersection of Sacramento and Battery Street. Then moving northward, up west side of Battery until reaching Washington Street, then heading one block west bound (south side only) to Sansome. Continuing northbound on Sansome (including only the west side of the Street), to the intersection of Sansome and Pacific Avenue. Then heading west bound on Pacific including only the parcels along the south side of Pacific until the boundaries reach the intersection of Pacific and Montgomery. From that point, the CBD includes parcels on both sides of Pacific Avenue up to the parcels just east of the two parcels at Columbus and Pacific. Those two parcels (0176-016 and 0163-012) have not been included because they are included in a study of the expansion

- of the current Top of Broadway CBD, and because the 1994 Act prohibits the same parcel from being included in two separate property-based assessment districts.
- Western Boundary: From the parcel at the northeastern corner of the intersection of Market Street and Kearny Street, continue northbound along the east side of Kearny Street to the parcel at the southeastern corner of the intersection of Sacramento Street and Kearny Street. Continue eastward to mid-block to the parcel APN 0227 011 and run on the west side of that parcel up to mid-block on Clay Street. Include the western side of the parcels APN 0208 -026 028, 29-61 to the middle of the intersection of Washington and Montgomery Streets. along the middle of the street of Montgomery Street up to Jackson Street, head west to mid-block and include the parcels on both sides of Pacific Avenue, excluding all parcels fronting along Columbus Avenue as those parcels are anticipated to be included in an expansion of the Top of Broadway CBD.

Reference should be made to the detailed maps and the lists of parcels identified by Assessor Parcel Number that are contained in the April 2019 Management District Plan, in order to determine which specific parcels are included in the Downtown Community Benefit District.

Section 5. FINDING OF BENEFIT. The Board of Supervisors hereby finds that the property within the District will be benefited by the improvements and activities funded by the assessments proposed to be levied.

Section 6. SYSTEM OF ASSESSMENTS. (a) Annual assessments will be levied to pay for the activities to be provided within the District, commencing with FY2019-2020, and continuing for 15 years, ending with FY2033-2034. For purposes of levying and collecting assessments within the District, a fiscal year shall commence on each July 1st and end on the following June 30th.

- (b) The amount of the proposed assessments to be levied and collected for FY2019-2020 shall be a maximum of \$3,873,491.14 (as shown in the Management District Plan dated April 2019 and Engineer's Report dated April 2019). The amount of assessments to be levied and collected in fiscal years two through 15 may be increased annually by the Downtown Community Benefit District corporation Board of Directors by an amount not to exceed five percent (5%).
- (c) The method and basis of levying and collecting the assessment shall be as set forth in the District Management Plan.
- (1) The levy of the assessments shall commence with FY2019-2020. Each year the assessment shall be due and payable in two equal installments. The first installment shall be due on November 1 of each fiscal year during the life of the District, and shall become delinquent on December 10 of that fiscal year. The second installment shall be due on February 1 of each fiscal year during the life of the District, and shall become delinquent on April 10 of that fiscal year.
- (2) Nonpayment of the assessment shall have the same lien priority and delinquent payment penalties and be subject to the same enforcement procedures and remedies as the ad valorem property tax. All delinquent payment of assessments shall be subject to interest and penalties. The City Treasurer and Tax Collector will enforce imposition of interest and penalties and collection of delinquent assessments pursuant to the Business Assessment Law and City Business and Tax Regulations Code Article 6, as each may be amended from time to time.
- **Section 7. USE OF REVENUES**. The proposed property-related services, improvements and activities for the District include:

Civil Sidewalks/Mobility Management. Civil Sidewalks/Mobility Management include, but is not limited to, sidewalk and gutter sweeping, sidewalk steam cleaning, trash removal,

graffiti removal, tree and vegetation maintenance, public space maintenance, maintenance of existing and new public spaces, responding to quality of life issues, implementing the "Live Well, Live Safe" program, advocacy for increased resources to improve traffic management at major intersections throughout the District, additional traffic and mobility efforts such as shared of improved parking, possible community valet program, and updated commercial and other special parking zones and curb cuts.

District Identity and Streetscape Improvements. District and Streetscape
Improvements include, but is not limited to, branding of the Financial District, Jackson Square
and the Downtown CBD parcels on the south side of Market Street so a positive image is
promoted to the public and the new tenants, funding website development and updates,
funding an App development, management and coordination of special events, hiring a social
media company, hiring a public relations firm, installation of holiday and seasonal decorations,
creating unique banner programs to tie the district together, funding and planning public art
displays, funding logo development, funding public space design and improvements, creating
programs that fund business attractions workshops and fairs to attract future tenants.

Program Management and Reserve. Program Management and Reserve includes, but is not limited to, staff and administrative costs, advocacy for improved traffic management with the San Francisco Municipal Transportation Agency, paying for Directors and Officers as well as General Liability Insurance, office related expenses, financial reporting and accounting expenses, legal work-related costs, relations with other CBDs and the City, delinquencies, City and County fees, reserves.

Section 8. AUTHORITY TO CONTRACT. The Board of Supervisors may contract with a separate private entity to administer the improvements, services and activities set forth in Section 7, as provided in California Streets and Highways Code, Sections 36612 and 36650. Any such entity shall hold the funds it receives from the City and County of San

Francisco ("City") in trust for the improvements, services and activities set forth in Section 7. Any such entity that holds funds in trust for purposes related to the contract shall deliver, at no expense to the City, a balance sheet and the related statement of income and cash flows for each fiscal year, all in reasonable detail acceptable to City, reviewed by a Certified Public Accountant (CPA); this review shall include a statement of negative assurance from the CPA. In addition, or alternatively, the Controller in his or her discretion or the Office of Economic and Workforce Development in its discretion, may require the private entity to deliver, at no expense to the City, an annual independent audit report by a Certified Public Accountant of all such funds. The CPA review and/or audit may be funded from assessment proceeds as part of the general administration of the District. At all times the Board of Supervisors shall reserve full rights of accounting of these funds. The Office of Economic and Workforce Development shall be the City agency responsible for coordination between the City and the District.

Section 9. AMENDMENTS. The properties in the District established by this

Resolution shall be subject to any amendments to the 1994 Act, and City Business and Tax

Regulations Code Article 6 and Article 15.

Section 10. RECORDATION OF NOTICE AND DIAGRAM. The County Clerk is hereby authorized and directed to record a notice and an assessment diagram pursuant to Section 36627 of the California Streets and Highways Code, following adoption of this Resolution.

Section 11. LEVY OF ASSESSMENT. The adoption of this Resolution and recordation of the notice and assessment diagram pursuant to Section 36627 of the California Streets and Highways Code constitutes the levy of an assessment in each of the fiscal years referred to in the District Management Plan. Each year, the Assessor shall enter on the County Assessment Roll opposite each lot or parcel of land the amount of the assessment

and such assessment shall be collected in the same manner as the County property taxes are collected.

Section 12. BASELINE SERVICES. To ensure that assessment revenues from the District are used to enhance the current level of services provided by the City within the District, the establishment of the District will not affect the City's policy to continue to provide the same level of service to the areas encompassed by the District as it provides to other similar areas of the City for the duration of the District, provided, however, that in the event of a significant downturn in citywide revenues, the Board of Supervisors may reduce the level of municipal services citywide, including within the District.

Section 13. ENVIRONMENTAL FINDINGS. The Planning Department has determined that the actions contemplated in this Resolution are in compliance with the California Environmental Quality Act (California Public Resources Code sections 21000 *et seq.*). Said determination is on file with the Clerk of the Board of Supervisors in File No. 190564, which is hereby declared to be a part of this Resolution as if set forth fully herein.



City and County of San Francisco Tails

City Hall 1 Dr. Carlton B. Goodlett Place San Francisco, CA 94102-4689

Resolution

File Number:

190564

Date Passed: July 16, 2019

Resolution to establish the property-based business improvement district known as the "Downtown Community Benefit District," ordering the levy and collection of assessments against property located in that district for 15 years commencing with FY2019-2020, subject to conditions as specified; and affirming the Planning Department's determination under the California Environmental Quality Act.

July 16, 2019 Board of Supervisors - ADOPTED

Ayes: 10 - Brown, Fewer, Haney, Mandelman, Peskin, Ronen, Safai, Stefani, Walton and Yee

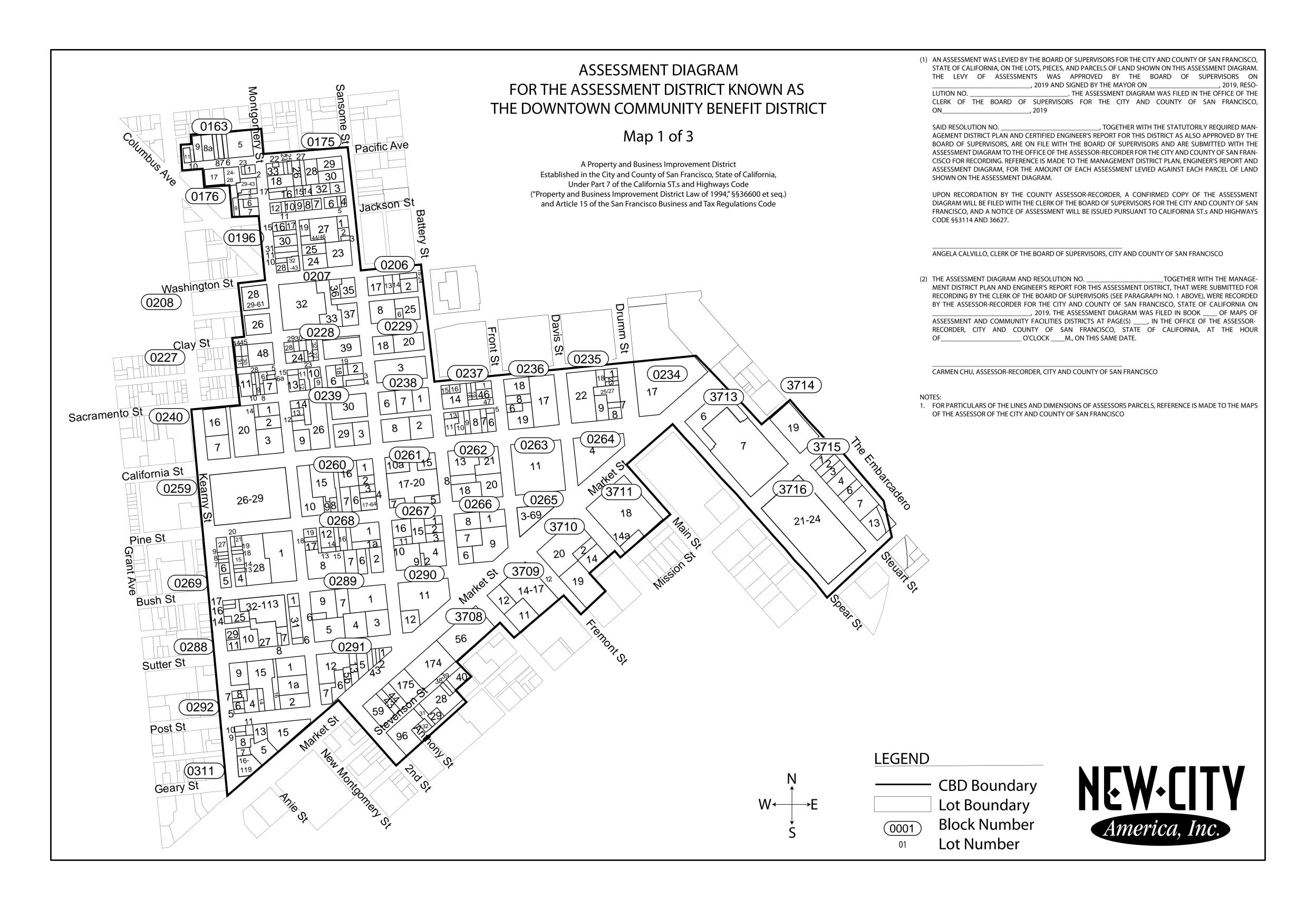
Excused: 1 - Mar

File No. 190564

I hereby certify that the foregoing Resolution was ADOPTED on 7/16/2019 by the Board of Supervisors of the City and County of San Francisco.

> Angela Calvillo Clerk of the Board

London N. Breed Mayor



ASSESSMENT DIAGRAM FOR THE ASSESSMENT DISTRICT KNOWN AS THE DOWNTOWN COMMUNITY BENEFIT DISTRICT

(1) AN ASSESSMENT WAS LEVIED BY THE BOARD OF SUPERVISORS FOR THE CITY AND COUNTY OF SAN FRANCISCO,

LUTION NO.

SAID RESOLUTION NO.

Lot Number

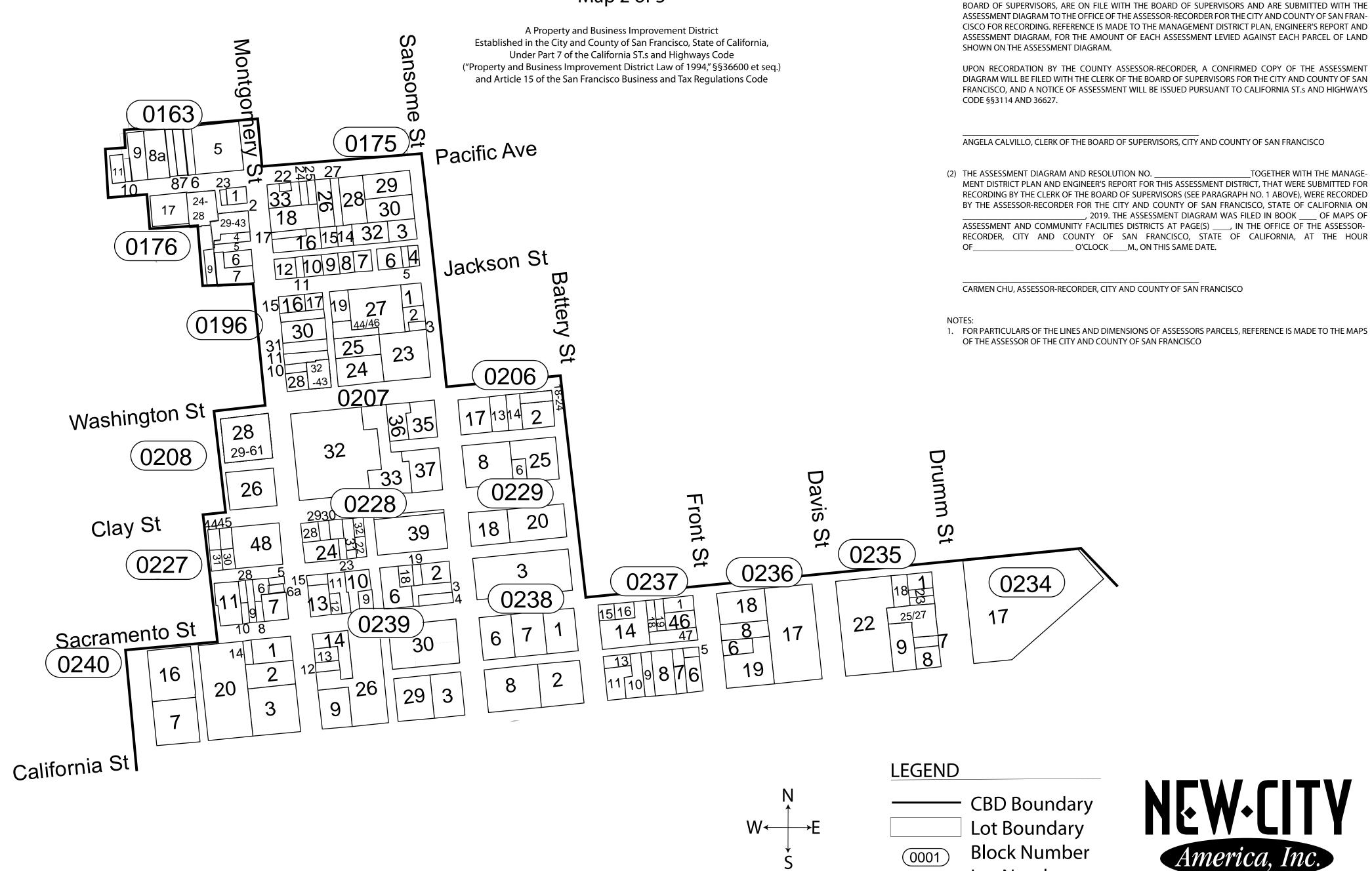
CLERK OF THE BOARD OF SUPERVISORS FOR THE CITY AND COUNTY OF SAN FRANCISCO,

AGEMENT DISTRICT PLAN AND CERTIFIED ENGINEER'S REPORT FOR THIS DISTRICT AS ALSO APPROVED BY THE

THE ASSESSMENT DIAGRAM WAS FILED IN THE OFFICE OF THE

, TOGETHER WITH THE STATUTORILY REQUIRED MAN-

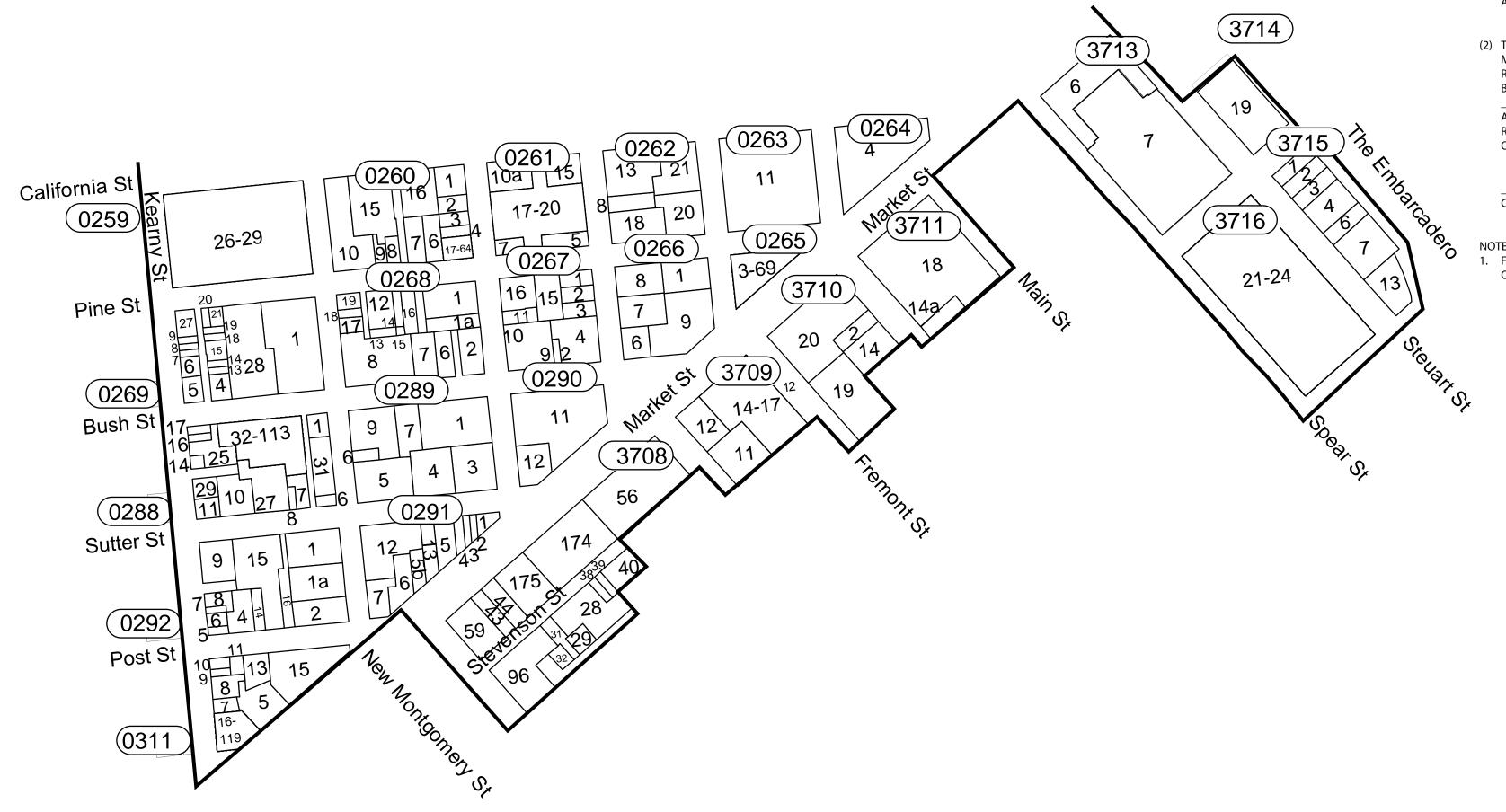
Map 2 of 3



ASSESSMENT DIAGRAM FOR THE ASSESSMENT DISTRICT KNOWN AS THE DOWNTOWN COMMUNITY BENEFIT DISTRICT

Map 3 of 3

A Property and Business Improvement District
Established in the City and County of San Francisco, State of California,
Under Part 7 of the California ST.s and Highways Code
("Property and Business Improvement District Law of 1994," §§36600 et seq.)
and Article 15 of the San Francisco Business and Tax Regulations Code



(1) AN ASSESSMENT WAS LEVIED BY THE BOARD OF SUPERVISORS FOR THE CITY AND COUNTY OF SAN FRANCISCO, STATE OF CALIFORNIA, ON THE LOTS, PIECES, AND PARCELS OF LAND SHOWN ON THIS ASSESSMENT DIAGRAM. THE LEVY OF ASSESSMENTS WAS APPROVED BY THE BOARD OF SUPERVISORS ON ________, 2019 AND SIGNED BY THE MAYOR ON ________, 2019, RESOLUTION NO. ________. THE ASSESSMENT DIAGRAM WAS FILED IN THE OFFICE OF THE CLERK OF THE BOARD OF SUPERVISORS FOR THE CITY AND COUNTY OF SAN FRANCISCO,

SAID RESOLUTION NO. ________, TOGETHER WITH THE STATUTORILY REQUIRED MANAGEMENT DISTRICT PLAN AND CERTIFIED ENGINEER'S REPORT FOR THIS DISTRICT AS ALSO APPROVED BY THE BOARD OF SUPERVISORS, ARE ON FILE WITH THE BOARD OF SUPERVISORS AND ARE SUBMITTED WITH THE ASSESSMENT DIAGRAM TO THE OFFICE OF THE ASSESSOR-RECORDER FOR THE CITY AND COUNTY OF SAN FRANCISCO FOR RECORDING. REFERENCE IS MADE TO THE MANAGEMENT DISTRICT PLAN, ENGINEER'S REPORT AND ASSESSMENT DIAGRAM, FOR THE AMOUNT OF EACH ASSESSMENT LEVIED AGAINST EACH PARCEL OF LAND SHOWN ON THE ASSESSMENT DIAGRAM.

UPON RECORDATION BY THE COUNTY ASSESSOR-RECORDER, A CONFIRMED COPY OF THE ASSESSMENT DIAGRAM WILL BE FILED WITH THE CLERK OF THE BOARD OF SUPERVISORS FOR THE CITY AND COUNTY OF SAN FRANCISCO, AND A NOTICE OF ASSESSMENT WILL BE ISSUED PURSUANT TO CALIFORNIA ST.s AND HIGHWAYS CODE §§3114 AND 36627.

ANGELA CALVILLO, CLERK OF THE BOARD OF SUPERVISORS, CITY AND COUNTY OF SAN FRANCISCO

(2) THE ASSESSMENT DIAGRAM AND RESOLUTION NO. ________TOGETHER WITH THE MANAGE-MENT DISTRICT PLAN AND ENGINEER'S REPORT FOR THIS ASSESSMENT DISTRICT, THAT WERE SUBMITTED FOR RECORDING BY THE CLERK OF THE BOARD OF SUPERVISORS (SEE PARAGRAPH NO. 1 ABOVE), WERE RECORDED BY THE ASSESSOR-RECORDER FOR THE CITY AND COUNTY OF SAN FRANCISCO, STATE OF CALIFORNIA ON _______, 2019. THE ASSESSMENT DIAGRAM WAS FILED IN BOOK _____ OF MAPS OF ASSESSMENT AND COMMUNITY FACILITIES DISTRICTS AT PAGE(S) _____, IN THE OFFICE OF THE ASSESSOR-RECORDER, CITY AND COUNTY OF SAN FRANCISCO, STATE OF CALIFORNIA, AT THE HOUR OF _______ O'CLOCK ____M., ON THIS SAME DATE.

CARMEN CHU, ASSESSOR-RECORDER, CITY AND COUNTY OF SAN FRANCISCO

IOTES:

1. FOR PARTICULARS OF THE LINES AND DIMENSIONS OF ASSESSORS PARCELS, REFERENCE IS MADE TO THE MAPS OF THE ASSESSOR OF THE CITY AND COUNTY OF SAN FRANCISCO

LEGEND

CBD Boundary

Lot Boundary

Block Number

101 Lot Number



/N AS **DISTRICT**

пia,

: seg.) de

(1) AN ASSESSMENT WAS LEVIED BY THE BOARD OF SUPERVISORS FOR THE CITY AND COUNTY OF SAN FRANCISCO, STATE OF CALIFORNIA, ON THE LOTS, PIECES, AND PARCELS OF LAND SHOWN ON THIS ASSESSMENT DIAGRAM. LUTION NO. 327-19 ... THE ASSESSMENT DIACRAMA MAG 511 TO THE ASSESSMENT DIACRAMA MAG 5 CLERK OF THE BOARD OF SUPERVISORS FOR THE CITY AND COUNTY OF SAN FRANCISCO,

327-19 _, TOGETHER WITH THE STATUTORILY REQUIRED MAN-SAID RESOLUTION NO. AGEMENT DISTRICT PLAN AND CERTIFIED ENGINEER'S REPORT FOR THIS DISTRICT AS ALSO APPROVED BY THE BOARD OF SUPERVISORS, ARE ON FILE WITH THE BOARD OF SUPERVISORS AND ARE SUBMITTED WITH THE ASSESSMENT DIAGRAM TO THE OFFICE OF THE ASSESSOR-RECORDER FOR THE CITY AND COUNTY OF SAN FRAN-CISCO FOR RECORDING. REFERENCE IS MADE TO THE MANAGEMENT DISTRICT PLAN, ENGINEER'S REPORT AND ASSESSMENT DIAGRAM, FOR THE AMOUNT OF EACH ASSESSMENT LEVIED AGAINST EACH PARCEL OF LAND SHOWN ON THE ASSESSMENT DIAGRAM.

UPON RECORDATION BY THE COUNTY ASSESSOR-RECORDER, A CONFIRMED COPY OF THE ASSESSMENT DIAGRAM WILL BE FILED WITH THE CLERK OF THE BOARD OF SUPERVISORS FOR THE CITY AND COUNTY OF SAN FRANCISCO, AND A NOTICE OF ASSESSMENT WILL BE ISSUED PURSUANT TO CALIFORNIA ST.S AND HIGHWAYS CODE §§3114 AND 36627.

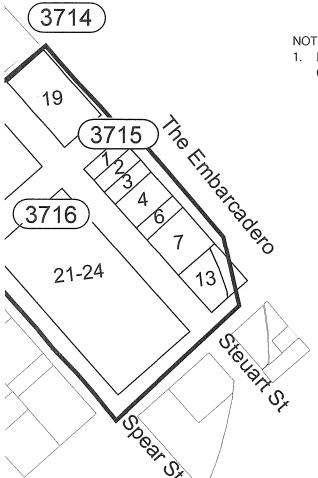
ANGELA CALVILLO, CLERK OF THE BOARD OF SUPERVISORS, CITY AND COUNTY OF SAN FRANCISCO

(2) THE ASSESSMENT DIAGRAM AND RESOLUTION NO. 327-19 TOGETHER WITH THE MANAGE-MENT DISTRICT PLAN AND ENGINEER'S REPORT FOR THIS ASSESSMENT DISTRICT, THAT WERE SUBMITTED FOR RECORDING BY THE CLERK OF THE BOARD OF SUPERVISORS (SEE PARAGRAPH NO. 1 ABOVE), WERE RECORDED BY THE ASSESSOR-RECORDER FOR THE CITY AND COUNTY OF SAN FRANCISCO, STATE OF CALIFORNIA ON 8/1/2019 , 2019. The assessment diagram was filed in book 1 of maps of ASSESSMENT AND COMMUNITY FACILITIES DISTRICTS AT PAGE(S) 137-1319 THE OFFICE OF THE ASSESSOR-RECORDER, CITY AND COUNTY OF SAN FRANCISCO, STATE OF CALIFORNIA, AT THE HOUR OF $\frac{2.53}{}$ O'CLOCK $\frac{P}{}$ M., ON THIS SAME DATE.

SESSOR-RECORDER, CITY AND COUNTY OF SAN FRANCISCO

NOTES:

1. FOR PARTICULARS OF THE LINES AND DIMENSIONS OF ASSESSORS PARCELS, REFERENCE IS MADE TO THE MAPS OF THE ASSESSOR OF THE CITY AND COUNTY OF SAN FRANCISCO



CONFORMED COPY of document recorded

08/01/2019,2019K808413

This document result result composed with the ciginal SAN FRANCISCO ACJESCON-RECORDER

LEGEND

0001

CBD Boundary Lot Boundary **Block Number** 1 at Nimhar



01 Page 158

/N AS DISTRICT

ıia,

: seq.) de SAID RESOLUTION NO. 317-19, TOGETHER WITH THE STATUTORILY REQUIRED MANAGEMENT DISTRICT PLAN AND CERTIFIED ENGINEER'S REPORT FOR THIS DISTRICT AS ALSO APPROVED BY THE BOARD OF SUPERVISORS, ARE ON FILE WITH THE BOARD OF SUPERVISORS AND ARE SUBMITTED WITH THE ASSESSMENT DIAGRAM TO THE OFFICE OF THE ASSESSOR-RECORDER FOR THE CITY AND COUNTY OF SAN FRANCISCO FOR RECORDING. REFERENCE IS MADE TO THE MANAGEMENT DISTRICT PLAN, ENGINEER'S REPORT AND ASSESSMENT DIAGRAM, FOR THE AMOUNT OF EACH ASSESSMENT LEVIED AGAINST EACH PARCEL OF LAND SHOWN ON THE ASSESSMENT DIAGRAM.

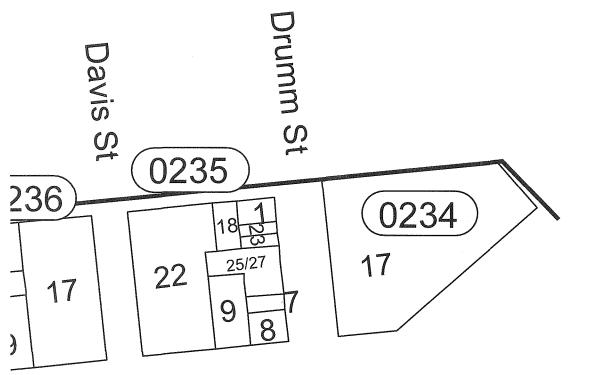
UPON RECORDATION BY THE COUNTY ASSESSOR-RECORDER, A CONFIRMED COPY OF THE ASSESSMENT DIAGRAM WILL BE FILED WITH THE CLERK OF THE BOARD OF SUPERVISORS FOR THE CITY AND COUNTY OF SAN FRANCISCO, AND A NOTICE OF ASSESSMENT WILL BE ISSUED PURSUANT TO CALIFORNIA ST.s AND HIGHWAYS CODE §§3114 AND 36627.

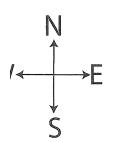
ANGELA CALVILLO, CLERK OF THE BOARD OF SUPERVISORS, CITY AND COUNTY OF SAN FRANCISCO

CARMEN CHU, ASSESSOR-RECORDER CITY AND COUNTY OF SAN FRANCISCO

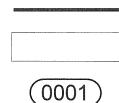
NOTES:

1. FOR PARTICULARS OF THE LINES AND DIMENSIONS OF ASSESSORS PARCELS, REFERENCE IS MADE TO THE MAPS OF THE ASSESSOR OF THE CITY AND COUNTY OF SAN FRANCISCO





LEGEND



CBD Boundary
Lot Boundary
Block Number



DISTRICT

пia,

de

: seq.)

(1) AN ASSESSMENT WAS LEVIED BY THE BOARD OF SUPERVISORS FOR THE CITY AND COUNTY OF SAN FRANCISCO, STATE OF CALIFORNIA, ON THE LOTS, PIECES, AND PARCELS OF LAND SHOWN ON THIS ASSESSMENT DIAGRAM. LEVY OF ASSESSMENTS WAS APPROVED BY THE BOARD OF SUPERVISORS ON JULY 16 LUTION NO. _. THE ASSESSMENT DIAGRAM WAS FILED IN THE OFFICE OF THE CLERK OF THE BOARD OF SUPERVISORS FOR THE CITY AND COUNTY OF SAN FRANCISCO, July 30

327-19 SAID RESOLUTION NO. , TOGETHER WITH THE STATUTORILY REQUIRED MAN-AGEMENT DISTRICT PLAN AND CERTIFIED ENGINEER'S REPORT FOR THIS DISTRICT AS ALSO APPROVED BY THE BOARD OF SUPERVISORS. ARE ON FILE WITH THE BOARD OF SUPERVISORS AND ARE SUBMITTED WITH THE ASSESSMENT DIAGRAM TO THE OFFICE OF THE ASSESSOR-RECORDER FOR THE CITY AND COUNTY OF SAN FRAN-CISCO FOR RECORDING. REFERENCE IS MADE TO THE MANAGEMENT DISTRICT PLAN, ENGINEER'S REPORT AND ASSESSMENT DIAGRAM, FOR THE AMOUNT OF EACH ASSESSMENT LEVIED AGAINST EACH PARCEL OF LAND SHOWN ON THE ASSESSMENT DIAGRAM.

UPON RECORDATION BY THE COUNTY ASSESSOR-RECORDER, A CONFIRMED COPY OF THE ASSESSMENT DIAGRAM WILL BE FILED WITH THE CLERK OF THE BOARD OF SUPERVISORS FOR THE CITY AND COUNTY OF SAN FRANCISCO, AND A NOTICE OF ASSESSMENT WILL BE ISSUED PURSUANT TO CALIFORNIA ST.s AND HIGHWAYS CODE §§3114 AND 36627.

ANGELA CALVILLO, CLERK OF THE BOARD OF SUPERVISORS, CITY AND COUNTY OF SAN FRANCISCO

327-19 (2) THE ASSESSMENT DIAGRAM AND RESOLUTION NO. TOGETHER WITH THE MANAGE-MENT DISTRICT PLAN AND ENGINEER'S REPORT FOR THIS ASSESSMENT DISTRICT, THAT WERE SUBMITTED FOR RECORDING BY THE CLERK OF THE BOARD OF SUPERVISORS (SEE PARAGRAPH NO. 1 ABOVE), WERE RECORDED BY THE ASSESSOR-RECORDER FOR THE CITY AND COUNTY OF SAN FRANCISCO, STATE OF CALIFORNIA ON _, 2019. The assessment diagram was filed in book _/_ of maps of ASSESSMENT AND COMMUNITY FACILITIES DISTRICTS AT PAGE(S)/57-1/11/18 THE OFFICE OF THE ASSESSOR-RECORDER, CITY AND COUNTY OF SAN FRANCISCO, STATE OF CALIFORNIA, AT THE HOUR OF 2:3 O'CLOCK M., ON THIS SAME DATE.

CARMEN & HU, ASSESSOR-RECORDER, CITY AND COUNTY OF SAN FRANCISCO

NOTES:

1. FOR PARTICULARS OF THE LINES AND DIMENSIONS OF ASSESSORS PARCELS, REFERENCE IS MADE TO THE MAPS OF THE ASSESSOR OF THE CITY AND COUNTY OF SAN FRANCISCO

21-24

LEGEND

CBD Boundary Lot Boundary **Block Number** 0001 Lot Number 01

