BOARD of SUPERVISORS



City Hall
Dr. Carlton B. Goodlett Place, Room 244
San Francisco 94102-4689
Tel. No. 554-5184
Fax No. 554-5163
TDD/TTY No. 554-5227

MEMORANDUM

LAND USE AND TRANSPORTATION COMMITTEE SAN FRANCISCO BOARD OF SUPERVISORS

TO: Supervisor Aaron Peskin, Chair, Land Use and Transportation Committee

FROM: Erica Major, Assistant Clerk, Land Use and Transportation Committee

DATE: January 14, 2020

SUBJECT: COMMITTEE REPORT, BOARD MEETING

Tuesday, January 14, 2020

The following file should be presented as a **COMMITTEE REPORT** at the Board meeting, Tuesday, January 14, 2020. This item was acted upon at the Committee Meeting on Monday, January 13, 2020, at 1:30 p.m., by the votes indicated.

Item No. 38 File No. 191260

Ordinance amending the Planning Code to establish 1) the Inner Balboa Street Neighborhood Commercial District (NCD) generally including the properties along Balboa Street between 2nd and 8th Avenues, 2) the Outer Balboa Street NCD generally including the properties along Balboa Street between 32nd and 39th Avenues, 3) the Bayview NCD generally including the properties along 3rd Street from Yosemite to Jerrold Avenues, 4) the Cortland Avenue NCD generally including the properties along Cortland Avenue between Bonview and Folsom Streets, 5) the Geary Boulevard NCD generally including the properties along Geary Boulevard between Masonic and 28th Avenues, 6) the Mission Bernal NCD generally including the properties along Mission Street between Cesar Chavez and Randall Streets, 7) the San Bruno Avenue NCD generally including the properties along San Bruno Avenue between Hale and Olmstead Streets, 8) the Cole Valley NCD generally including the properties along Cole Street from Frederick to Grattan Streets and some parcels north of Carl Street and south of Parnassus, 9) the Lakeside Village NCD generally including the properties along Ocean Avenue between Junipero Serra Boulevard to 19th Avenue, 10) the Lower Haight Street NCD generally including the properties along Haight Street between Webster and Steiner Streets, 11) the Lower Polk Street NCD generally including non-contiguous properties along Polk Street from Geary Boulevard to Golden Gate Avenue with frontage on Geary Boulevard, Golden Gate Avenue, and other side streets, and 12) the Inner Taraval NCD generally including the properties along Taraval Street from 19th to Forest Side Avenues; amending the Zoning Map to include the new Neighborhood Commercial Districts; affirming the

Planning Department's determination under the California Environmental Quality Act; making findings of consistency with the General Plan, and the eight priority policies of Planning Code, Section 101.1; and adopting findings of public necessity, convenience, and welfare under Planning Code, Section 302.

AMENDED, AMENDMENT OF THE WHOLE BEARING SAME TITLE

Vote: Supervisor Aaron Peskin - Aye

Supervisor Ahsha Safai - Aye Supervisor Dean Preston - Aye

RECOMMENDED AS AMENDED A COMMITTEE REPORT

Vote: Supervisor Aaron Peskin - Aye Supervisor Ahsha Safai - Aye Supervisor Dean Preston - Aye

c: Board of Supervisors
Angela Calvillo, Clerk of the Board
Alisa Somera, Legislative Deputy
Anne Pearson, Deputy City Attorney

File No.	191260	Committee Item No.	2
		Board Item No.	38

COMMITTEE/BOARD OF SUPERVISORS

AGENDA PACKET CONTENTS LIST

Committee: <u>l</u>	_and Use and Transportation Committee Dat	e <u>January 13, 2020</u>		
Board of Supervisors Meeting Date January 14,				
Cmte Board				
	Motion Resolution Ordinance Legislative Digest Budget and Legislative Analyst Report Youth Commission Report Introduction Form Department/Agency Cover Letter and/or R MOU Grant Information Form Grant Budget Subcontract Budget Contract/Agreement Form 126 – Ethics Commission Award Letter	eport		
	Application			
	Public Correspondence			
OTHER	(Use back side if additional space is need	ed)		
	Referral CEQA 121719 Referral PC 121719 CEQA Determination 121919 Referral CEQA 122319 Referral PC 122319 Hearing Notice 011320 Committe Report Memo 011420			
Completed b		uary 9, 2020		
Completed b	y: <u>Erica Major</u> Date Jan	uary 14, 2020		

20

21

22

23

24

25

[Planning Code, Zoning Map - Establishing 12 Named Neighborhood Commercial Districts]

Ordinance amending the Planning Code to establish 1) the Inner Balboa Street Neighborhood Commercial District (NCD) generally including the properties along Balboa Street between 2nd and 8th Avenues, 2) the Outer Balboa Street NCD generally including the properties along Balboa Street between 32nd and 39th Avenues, 3) the Bayview NCD generally including the properties along 3rd Street from Yosemite to Jerrold Avenues, 4) the Cortland Avenue NCD generally including the properties along Cortland Avenue between Bonview and Folsom Streets, 5) the Geary Boulevard NCD generally including the properties along Geary Boulevard between Masonic and 28th Avenues, 6) the Mission Bernal NCD generally including the properties along Mission Street between Cesar Chavez and Randall Streets, 7) the San Bruno Avenue NCD generally including the properties along San Bruno Avenue between Hale and Olmstead Streets, 8) the Cole Valley NCD generally including the properties along Cole Street from Frederick to Grattan Streets and some parcels north of Carl Street and south of Parnassus, 9) the Lakeside Village NCD generally including the properties along Ocean Avenue between Junipero Serra Boulevard to 19th Avenue, 10) the Lower Haight Street NCD generally including the properties along Haight Street between Webster and Steiner Streets, 11) the Lower Polk Street NCD generally including noncontiguous properties along Polk Street from Geary Boulevard to Golden Gate Avenue with frontage on Geary Boulevard, Golden Gate Avenue, and other side streets, and 12) the Inner Taraval NCD generally including the properties along Taraval Street from 19th to Forest Side Avenues; amending the Zoning Map to include the new Neighborhood Commercial Districts; affirming the Planning Department's determination under the California Environmental Quality Act; making findings of consistency with the General

NOTE:

///

Plan, and the eight priority policies of Planning Code, Section 101.1; and adopting findings of public necessity, convenience, and welfare under Planning Code, Section 302.

Unchanged Code text and uncodified text are in plain Arial font.

Additions to Codes are in <u>single-underline italics Times New Roman font</u>.

Deletions to Codes are in <u>strikethrough italics Times New Roman font</u>.

Board amendment additions are in <u>double-underlined Arial font</u>.

Board amendment deletions are in <u>strikethrough Arial font</u>.

Asterisks (* * * *) indicate the omission of unchanged Code subsections or parts of tables.

Be it ordained by the People of the City and County of San Francisco: Section 1. Findings.

- (a) The Planning Department has determined that the actions contemplated in this ordinance comply with the California Environmental Quality Act (California Public Resources Code Sections 21000 et seq.). Said determination is on file with the Clerk of the Board of Supervisors in File No. 191260 and is incorporated herein by reference. The Board affirms this determination.
- (b) On January 9, 2020, the Planning Commission, in Resolution No. 20611, adopted findings that the actions contemplated in this ordinance are consistent, on balance, with the City's General Plan and eight priority policies of Planning Code Section 101.1. The Board adopts these findings as its own. A copy of said Resolution is on file with the Clerk of the Board of Supervisors in File No. 191260, and is incorporated herein by reference
- (c) Pursuant to Planning Code Section 302, this Board finds that this Planning Code amendment will serve the public necessity, convenience, and welfare for the reasons set forth

in Planning Commission Resolution No. 20611, and the Board incorporates such reasons herein by reference.

Section 2. The Planning Code is hereby amended by amending Sections 201 and 781.5, and adding Sections 727, 735, 736, 737, 738, 739, 740, 741, 742, 743, 744 and 745, to read as follows:

SEC. 201. CLASSES OF USE DISTRICTS.

In order to carry out the purposes and provisions of this Code, the City is hereby divided into the following classes of use districts:

10

Named Neighborhood Commercial Districts

* * * *

15

16

22

23

24 25 (Defined in Sec. 702(a)(1))

Lakeside Village NCD (Defined in Sec. 727)

Inner Balboa Street Neighborhood Commercial District (Defined in Sec. 735)

Outer Balboa Street Neighborhood Commercial District (Defined in Sec. 736)

Bayview Neighborhood Commercial District (Defined in Sec. 737)

Cortland Avenue Neighborhood Commercial District (Defined in Sec. 738)

Geary Boulevard Neighborhood Commercial District (Defined in Sec. 739)

Mission Bernal Neighborhood Commercial District (Defined in Sec. 740)

San Bruno Avenue Neighborhood Commercial District (Defined in Sec. 741)

Cole Valley Neighborhood Commercial District (Defined in Sec. 742)

Lower Haight Street Neighborhood Commercial District (Defined in Sec. 743)

Lower Polk Street Neighborhood Commercial District (Defined in Sec. 744)

Inner Taraval Street Neighborhood Commercial District (Defined in Sec. 745)

SEC. 727. LAKESIDE VILLAGE NEIGHBORHOOD COMMERCIAL DISTRICT.

The Lakeside Village Neighborhood Commercial District is located in the southwestern part of the City and stretches along Ocean Avenue from Junipero Serra Boulevard to 19th Avenue. It is a neighborhood serving shopping corridor nestled among single-family homes. Lakeside Village has small ground-floor retail, restaurant, and medical office space and is serviced by the M-line streetcar.

Building controls for the Lakeside Village Neighborhood Commercial District promote lowintensity development which is compatible with the existing scale and character of the District.

Commercial development is limited to one story. Rear yard requirements at all levels preserve existing backyard space.

Commercial use provisions encourage the full range of neighborhood-serving convenience retail sales and services at the first story provided that the use size generally is limited to 3,000 square feet. However, commercial uses and features which could impact residential livability are prohibited, such as auto uses, financial services, general advertising signs, drive-up facilities, hotels, and latenight activity; eating and drinking establishments are restricted, depending upon the intensity of such uses in nearby commercial districts.

Housing development in new buildings is encouraged above the ground story. Existing residential units are protected by prohibitions of conversions above the ground story and limitations on demolitions. Accessory Dwelling Units are permitted within the District pursuant to Sections 207(c)(4) and 207(c)(6) of this Code.

<u>Table 727. LAKESIDE VILLAGE NEIGHBORHOOD COMMERCIAL DISTRICT</u> <u>ZONING CONTROL TABLE</u>

		<u>Lakeside Village NCD</u>
		<u>Controls</u>
BUILDING ST	<u>CANDARDS</u>	

Massing and Setbacks		
Height and Bulk Limits.	§§ 102, 105, 106, 250— 252, 260, 261.1, 270, 271. See also Height and Bulk District Maps	Varies, but generally 26-X. See Height and Bulk Map Sheet HT12 for more information. Height sculpting required on Alleys per § 261.1.
5 Foot Height Bonus for Active Ground Floor Uses	<u>§ 263.20</u>	P in some districts
<u>Rear Yard</u>	§§ 130, 134, 134(a)(e), 136	Required at grade level and at each succeeding level or Story: 25% of lot depth, but in no case less than 15 feet
Front Setback and Side Yard	§§ 130, 131, 132, 133	Not Required.
Street Frontage and Pu	ublic Realm	
Streetscape and Pedestrian Improvements	§ 138.1	<u>Required</u>
Street Frontage Requirements	§ 145.1	Required; controls apply to above-grade parking setbacks, parking and loading entrances, active uses, ground floor ceiling height, street-facing ground-level spaces, transparency and fenestration, and gates, railings, and grillwork. Exceptions permitted for historic buildings.
Ground Floor Commercial	§ 145.4	Required on some streets, see § 145.4 for specific districts.
Vehicular Access Restrictions	§ 155(r)	Restricted on some streets, see § 155(r) for specific districts
<u>Miscellaneous</u>		
Lot Size (Per Development)	§§ 102, 121.1	P up to 4,999 square feet; C 5,000 square feet and above
Planned Unit Development	§ 304	<u>C</u>
Awning	§ 136.1	<u>P</u>
Canopy or Marquee	§ 136.1	<u>NP</u>

Signs	§\$ 262, 602-604, 607, 607.1, 608, 609	As permitted by § 607.1
General Advertising Signs	§§ 262, 602,604, 608, 609, 610, 611	<u>NP</u>
Design Guidelines	General Plan Commerce and Industry Element	Subject to the Urban Design Guidelines

Zoning Category	§ References		<u>Controls</u>	
RESIDENTIAL STAN	DARDS AND USES			
Development Standard	<u>Is</u>			
<u>Usable Open Space</u> [Per Dwelling Unit]	<u>§§ 135, 136</u>		e feet per unit if priv it if common	eate, or 133 square
Off-Street Parking Requirements	§§ 145.1, 150, 151, 153 - 156, 161, 166, 204.5	per § 151 car parking	king required. Max 1 Bike parking requ g is provided, car sh hen a project has 5	uired per §155.2. If hare spaces are
<u>Dwelling Unit Mix</u>	<u>§§ 207.6, 207.7</u>	Not require	e <u>d</u>	
Use Characteristics				
Single Room Occupancy	§ 102	<u>P</u>		
Student Housing	§ 102	<u>P</u>		
Residential Uses		Controls by Story		
1		<u>1st</u>	<u>2nd</u>	<u>3rd+</u>
<u>Residential Uses</u>	§ 102	<u>P</u>	<u>P</u>	<u>P</u>
Accessory Dwelling Unit Density	§§102, 207(c)(4), 207(c)(6)	<u>P per Plan</u> 207(c)(6).	ning Code Sections	207(c)(4) and
Dwelling Unit Density	§§ 102, 207	density per	800 square foot lot on the mitted in the neares hichever is greater.	

Group Housing Density § 208		1 bedroom per 275 square foot lot area, or the density permitted in the nearest Residential District, whichever is greater.		
<u>Homeless Shelters</u> <u>Density</u>	§§ 102, 208	Density limits regulated by the Administrative Code		<u>Administrative</u>
Senior Housing Density	§§ 102, 202.2(f), 207	P up to twice the number of dwelling units otherwise permitted as a Principal Use in the district and meeting all the requirements of 202.2(f)(1). C up to twice the number of dwelling units otherwise permitted as a Principal Use the district and meeting all requirements of 202.2(f)(1), except for § 202.2(f)(1)(D)(iv), related to location.		ipal Use in the vuirements of § number of dwelling Principal Use in vuirements of §
Loss of Dwelling Units	Controls by Story			
		<u>1st</u>	<u>2nd</u>	<u>3rd+</u>
Residential Conversion	§ 317	<u>C</u>	<u>NP</u>	<u>NP</u>
Residential Demolition and Merger	§ 317	<u>C</u>	<u>C</u>	<u>C</u>

Zoning Category	§ References	<u>Controls</u>
NON-RESIDENTIAL STANDARDS		

Development Standards				
Floor Area Ratio	§§ 102, 123, 124	<u>1.8 to 1</u>		
<u>Use Size</u>	<u>§ 102</u>	P up to 2,999 square feet; C 3,000 square feet and above		
Off-Street Parking Requirements	§§ 145.1, 150, 151, 153 - 156, 161, 166, 204.5	No car parking required. Maximum permitted per § 151. Bike parking required per Section 155.2. Car share spaces required when a project has 25 or more parking spaces per §166.		

Off-Street Freight Loading	§§ 150, 152, 153 - 155, 161, 204.5		l if gross floor are feet. Exceptions p	
Commercial Use Chard	<u>icteristics</u>			
Drive-up Facility	§ 102	<u>NP</u>		
Formula Retail	§§ 102, 303.1	<u>C</u>		
Hours of Operation	<u>§ 102</u>	<u>P 6 a.m 11 p</u>	о.т.; С 11 р.т 2	a.m.
<u>Maritime Use</u>	§ 102	<u>NP</u>		
Open Air Sales	§§ 102, 703(b)	See § 703(b)		
Outdoor Activity Area	§ 102, 145.2	P if located in front of building; C if located elsewhere		C if located
Walk-up Facility	<u>§ 102</u>	<u>P</u>		
MOM DEGIDENCIAL	Here		Controls by Stor	Y
NON-RESIDENTIAL	<u>USES</u>	<u>1st</u>	<u>2nd</u>	<u>3rd+</u>
Agricultural Use Categ	<u>ory</u>			
Agriculture, Industrial	§§ 102, 202.2(c)	<u>NP</u>	<u>NP</u>	<u>NP</u>
Agriculture, Large Scale Urban	§§ 102, 202.2(c)	<u>C</u>	<u>C</u>	<u>C</u>
Agriculture, Neighborhood	§§ 102, 202.2(c)	<u>P</u>	<u>P</u>	<u>P</u>
Automotive Use Catego	<u>ory</u>			
Automotive Uses*	§ 102	<u>NP</u>	<u>NP</u>	<u>NP</u>
Parking Garage, Private	§ 102	<u>C</u>	<u>C</u>	<u>C</u>
Parking Garage, Public	<u>§ 102</u>	<u>C</u>	<u>NP</u>	<u>NP</u>
Parking Lot, Private	§§ 102, 142, 156	<u>C</u>	<u>C</u>	<u>C</u>
Parking Lot, Public	§§ 102, 142, 156	<u>C</u>	<u>NP</u>	<u>NP</u>
Entertainment, Arts and Recreation Use Category				

	T ·	<u> </u>		
Entertainment, Arts and Recreation Uses*	§§ 102, 202.4	<u>NP</u>	<u>NP</u>	<u>NP</u>
Arts Activities	§ 102	<u>NP</u>	<u>NP</u>	<u>NP</u>
Entertainment, General	§ 102	<u>C</u>	<u>NP</u>	<u>NP</u>
Entertainment, Nighttime	§ 102	<u>C</u>	<u>NP</u>	<u>NP</u>
Open Recreation Area	<u>§ 102</u>	<u>C</u>	<u>C</u>	<u>C</u> .
Passive Outdoor Recreation	§ 102	<u>C</u>	<u>C</u>	<u>C</u>
Industrial Use Categor	<u> </u>			
Industrial Uses	§ 102, 202.2(d)	<u>NP</u>	<u>NP</u>	<u>NP</u>
Institutional Use Categ	<u>gory</u>			
<u>Institutional Uses*</u>	§ 102	<u>P</u>	<u>C</u>	<u>NP</u>
Child Care Facility	§ 102	<u>P</u>	<u>P</u> .	<u>P</u>
<u>Hospital</u>	§ 102	<u>NP</u>	<u>NP</u>	<u>NP</u>
<u>Medical Cannabis</u> <u>Dispensary</u>	§§ 102, 202.2(e)	<u>NP</u>	<u>NP</u>	<u>NP</u>
Public Facilities	§ 102	<u>C</u>	<u>C</u>	<u>C</u>
Religious Institution	§ 102	<u>P</u>	<u>C</u>	<u>NP</u>
<u>Residential Care</u> <u>Facility</u>	<u>§ 102</u>	<u>P</u>	<u>P</u>	<u>P</u>
Sales and Service Use	<u>Category</u>			
Retail Sales and Service Uses*	<u>§ 102</u>	<u>P</u>	<u>NP</u>	<u>NP</u>
<u>Adult Business</u>	<u>§ 102</u>	<u>NP</u>	<u>NP</u>	<u>NP</u>
Animal Hospital	<u>§ 102</u>	<u>NP</u>	<u>NP</u>	<u>NP</u>
<u>Bar</u>	§§ 102, 202.2(a)	<u>P</u>	<u>NP</u>	<u>NP</u>
Cannabis Retail	§§ 102, 202.2(a)	<u>NP</u>	<u>NP</u>	<u>NP</u>

	1
	2
	3
	4
	5
	6
	7
	8
	9
1	0
1	1
1	2
1	3
1	4
1	5
1	6
1	7
1	8
1	9
2	0
2	1
2	2
2	3
2	4

El:1.1. D-4:1	C 102	AID	T N/D	ND		
Flexible Retail	§ 102	NP	<u>NP</u>	<u>NP</u>		
<u>Gym</u>	<u>§ 102</u>	<u>P</u>	<u>NP</u>	<u>NP</u>		
<u>Hotel</u>	§ 102	<u>NP</u>	<u>NP</u>	<u>NP</u>		
<u>Kennel</u>	<u>§ 102</u>	<u>NP</u>	<u>NP</u>	<u>NP</u>		
<u>Liquor Store</u>	<u>§ 102</u>	<u>P</u>	<u>NP</u>	<u>NP</u>		
Massage Establishment	<u>§ 102</u>	<u>NP</u>	<u>NP</u>	<u>NP</u>		
Massage, Foot/Chair	<u>§ 102</u>	<u>NP</u>	<u>NP</u>	<u>NP</u>		
<u>Mortuary</u>	§ 102	<u>NP</u>	<u>NP</u>	<u>NP</u>		
<u>Motel</u>	§§ 102, 202.2(a)	<u>NP</u>	<u>NP</u>	<u>NP</u>		
Services, Financial	<u>§ 102</u>	<u>NP</u>	<u>NP</u>	<u>NP</u>		
<u>Services, Fringe</u> <u>Financial</u>	<u>§ 102</u>	<u>NP</u>	<u>NP</u>	<u>NP</u>		
Services, Health	§ 102	<u>P</u>	<u>NP</u>	<u>NP</u>		
<u>Services,</u> <u>Instructional</u>	<u>§ 102</u>	<u>P</u>	<u>NP</u>	<u>NP</u>		
Services, Limited Financial	<u>§ 102</u>	<u>P</u> .	<u>NP</u>	<u>NP</u>		
Services, Personal	§ 102	<u>P</u>	<u>NP</u>	<u>NP</u>		
Services, Retail Professional	§ 102	<u>P</u>	<u>NP</u>	<u>NP</u>		
Storage, Self	§ 102	<u>NP</u>	<u>NP</u>	<u>NP</u>		
Tobacco Paraphernalia Establishment	<u>§ 102</u>	<u>C</u>	<u>NP</u>	<u>NP</u>		
<u>Trade Shop</u>	§ 102	<u>P</u>	<u>NP</u>	<u>NP</u>		
Non-Retail Sales and Service*	<u>§ 102</u>	<u>NP</u>	<u>NP</u>	<u>NP</u>		
Design Professional	§ 102	<u>P</u>	<u>NP</u>	<u>NP</u>		
Trade Office	<u>§ 102</u>	<u>P</u>	<u>NP</u>	<u>NP</u>		
Utility and Infrastructu	Utility and Infrastructure Use Category					

Utility and Infrastructure*	<u>§ 102</u>	<u>C(5)</u>	<u>C(5)</u>	<u>C(1)</u>
<u>Power Plant</u>	§ 102	<u>NP</u>	<u>NP</u>	<u>NP</u>
Public Utilities Yard	<u>§ 102</u>	<u>NP</u>	<u>NP</u>	<u>NP</u>

^{*} Not listed below

(1) C if a Macro WTS Facility; P if a Micro WTS Facility.

SEC. 735. INNER BALBOA STREET NEIGHBORHOOD COMMERCIAL DISTRICT.

The Inner Balboa Street Neighborhood Commercial District is located along Balboa Street

between 2nd Avenue and 8th Avenue in the Richmond District of San Francisco. The District is a smallscale linear shopping street which provides convenience goods and services to the surrounding
neighborhood as well as limited comparison shopping goods for a wider market.

The Inner Balboa Street Neighborhood Commercial District controls provide for mixed-use

buildings which approximate or slightly exceed the standard development pattern. Rear yard

requirements above the ground story and at residential levels preserve open space corridors of interior

blocks.

Most new commercial development is permitted at the ground and second stories.

Neighborhood-serving businesses are strongly encouraged. Eating and drinking and entertainment uses, however, are confined to the ground story. The second story may be used by some retail stores, personal services, and medical, business and professional offices. Parking and hotels are monitored at all stories. Limits on late-night activity, drive-up facilities, and other automobile uses protect the livability within and around the District, and promote continuous retail frontage.

Housing development in new buildings is encouraged above the ground story. Existing residential units are protected by limitations on demolition and upper-story conversions. Accessory

Dwelling Units are permitted within the District pursuant to Sections 207(c)(4) and 207(c)(6) of this Code.

Table 735. INNER BALBOA STREET NEIGHBORHOOD COMMERCIAL DISTRICT ZONING CONTROL TABLE

		Inner Balboa Street NCD
Zoning Category	§ References	<u>Controls</u>
BUILDING STANDA	RDS	
Massing and Setbacks		
Height and Bulk Limits.	§§ 102, 105, 106, 250–252, 260, 261.1, 270, 271. See also Height and Bulk District Maps	Varies, but generally 40-X. See Height and Bulk Map Sheet HT03 for more information. Height sculpting required on Alleys per § 261.1.
5 Foot Height Bonus for Active Ground Floor Uses Zoned 40-X or 50-X	§ 263.20	<u>P</u>
<u>Rear Yard</u>	§§ 130, 134, 134(a)(e), 136	Required at the Second Story and at each succeeding level or Story of the building, and at the First Story if it contains a Dwelling Unit: 25% of lot depth, but in no case less than 15 feet
Front Setback and Side Yard	§§ 130, 131, 132, 133	Not Required.
Street Frontage and P	ublic Realm	
Streetscape and Pedestrian Improvements	§ 138.1	<u>Required</u>
Street Frontage Requirements	§ 145.1	Required; controls apply to above-grade parking setbacks, parking and loading entrances, active uses, ground floor ceiling height, street-facing groundlevel spaces, transparency and fenestration, and

		gates, railings, and grillwork. Exceptions permitted for historic buildings.
<u>Ground Floor</u> <u>Commercial</u>	<u>§ 145.4</u>	Required on some streets, see § 145.4 for specific districts.
Vehicular Access Restrictions	§ 155(r)	Restricted on some streets, see § 155(r) for specific districts
<u>Miscellaneous</u>		
Lot Size (Per Development)	§§ 102, 121.1	P up to 9,999 square feet; C 10,000 square feet and above
Planned Unit Development	§ 304	<u>C</u>
Awning, Canopy or Marquee	<u>§ 136.1</u>	<u>P</u>
<u>Signs</u>	§§ 262, 602-604, 607, 607.1, 608, 609	As permitted by § 607.1
General Advertising Signs	§§ 262, 602,604, 608, 609, 610, 611	<u>NP</u>
Design Guidelines	General Plan Commerce and Industry Element	Subject to the Urban Design Guidelines

Zoning Category	§ References	<u>Controls</u>
RESIDENTIAL STANDARDS AND USES		

Development Standards					
Usable Open Space [Per Dwelling Unit]	§§ 135, 136	100 square feet per unit if private, or 133 square feet per unit if common			
Off-Street Parking Requirements	§§ 145.1, 150, 151, 153 - 156, 161, 166, 204.5	No car parking required. Maximum permitted per § 151. Bike parking required per §155.2. If car parking is provided, car share spaces are required when a project has 50 units or more per §166.			
Dwelling Unit Mix	§§ 207.6 <u>, 207.7</u>	Not required			

Use Characteristics					
Single Room Occupancy	§ 102	<u>P</u>			
Student Housing	§ 102	<u>P</u>			
Residential Uses	·	<u>c</u>	Controls by Story		
		<u>1st</u>	<u>2nd</u>	<u>3rd+</u>	
<u>Residential Uses</u>	§ 102	<u>P</u>	<u>P</u>	<u>P</u>	
Accessory Dwelling Unit Density	§§102, 207(c)(4), 207(c)(6)	<u>P per Planning C</u> 207(c)(6).	ode Sections 207	7(c)(4) and	
Dwelling Unit Density	§§ 102, 207	1 unit per 800 square foot lot area, or the density permitted in the nearest Residential District, whichever is greater.			
Group Housing Density	§ 208	1 bedroom per 275 square foot lot area, or the density permitted in the nearest Residential District, whichever is greater.			
Homeless Shelter Density	§§ 102, 208	Density limits regulated by the Administrative Code			
Senior Housing Density	§§ 102, 202.2(f), 207	P up to twice the number of Dwelling Units otherwise permitted as a Principal Use in the district and meeting all the requirements of § 202.2(f)(1). C up to twice the number of Dwelling Units otherwise permitted as a Principal Use in the district and meeting all requirements of § 202.2(f)(1), except for § 202.2(f)(1)(D)(iv), related to location.			
Loss of Dwelling Units		Controls by Story			
·		<u>1st</u>	<u>2nd</u>	<u>3rd+</u>	
Residential Conversion	§ 317	<u>C</u>	<u>C</u>	<u>NP</u>	
Residential Demolition and Merger	§ 317	<u>C</u>	<u>C</u>	<u>C</u>	

Zoning Category	§ References	<u>Controls</u>		
NON-RESIDENTIAL STANDARDS AND USES				

Development Standards						
Floor Area Ratio	§§ 102, 123, 124	2.5 to 1				
<u>Use Size</u>	§§ 102, 121.2	P up to 3,999 squ and above	P up to 3,999 square feet; C 4,000 square feet and above			
Off-Street Parking Requirements	§§ 145.1, 150, 151, 153 - 156, 161, 166, 204.5	No car parking. Maximum permitted per § 151. Bike parking required per Section 155.2. Car share spaces required when a project has 25 or more parking spaces per § 166.				
Off-Street Freight Loading	§§ 150, 152, 153 - 155, 161, 204.5		None required if Gross Floor Area is less than 10,000 square feet. Exceptions permitted per §§ 155 and 161.			
Commercial Use Cha	racteristics					
Drive-up Facility	§ 102	<u>NP</u>				
<u>Formula Retail</u>	§§ 102, 303.1	<u>C</u>				
Hours of Operation	§ 102	<u>P 6 a.m 2 a.m.; C 2 a.m 6 a.m.</u>				
Maritime Use	<u>§ 102</u>	<u>NP</u>				
Open Air Sales	§§ 102, 703(b)	See § 703(b)				
Outdoor Activity Area	§§ 102, 145.2	P if located in fro	nt; C if located el	sewhere		
Walk-up Facility	<u>§ 102</u>	<u>P</u>				
MONI DECIDENTIAL	uara	Controls by Story				
<u>NON-RESIDENTIAL</u>	, USES	<u>1st</u>	<u>2nd</u>	<u>3rd+</u>		
Agricultural Use Cate	gory			!		
Agriculture, Industrial	§§ 102, 202.2(c)	<u>NP</u>	<u>NP</u>	<u>NP</u>		
Agriculture, Large Scale Urban	§§ 102, 202.2(c)	<u>C</u>	<u>C</u>	<u>C</u>		
Agriculture, Neighborhood	§§ 102, 202.2(c)	<u>P</u>	<u>P</u>	<u>P</u>		

Automotive Use Category						
Automotive Uses*	§ 102	<u>NP</u>	<u>NP</u>	<u>NP</u>		
Automotive Repair	§ 102	<u>C</u>	<u>NP</u>	<u>NP</u>		
Automotive Service Station	§§ 102, 202.2(b)	<u>C</u>	<u>NP</u>	<u>NP</u>		
Gas Station	§§ 102, 187.1, 202.2(b)	<u>C</u>	<u>NP</u>	<u>NP</u>		
<u>Parking Garage,</u> <u>Private</u>	<u>§ 102</u>	<u>C</u>	<u>C</u>	<u>C</u>		
Parking Garage, Public	<u>§ 102</u>	<u>C</u>	<u>C</u>	<u>C</u>		
Parking Lot, Private	§§ 102, 142, 156	<u>C</u>	<u>C</u> .	<u>C</u>		
Parking Lot, Public	§§ 102, 142, 156	<u>C</u>	<u>C</u>	<u>C</u>		
Entertainment, Arts a	nd Recreation Use Categor	<u> </u>				
Entertainment, Arts and Recreation Uses*	§ 102	NP NP	<u>NP</u>	<u>NP</u>		
Arts Activities	§ 102	<u>P</u>	<u>C</u>	<u>C</u>		
Entertainment, General	<u>§ 102</u>	<u>P</u>	<u>NP</u>	<u>NP</u>		
Entertainment, Nighttime	§ 102	<u>P</u>	<u>NP</u>	<u>NP</u>		
Movie Theater	§§ 102, 202.4	<u>P</u>	<u>NP</u>	<u>NP</u>		
Open Recreation Area	<u>§ 102</u>	<u>C</u>	<u>C</u>	<u>C</u>		
Passive Outdoor Recreation	<u>§ 102</u>	<u>C</u>	<u>C</u>	<u>C</u>		
Industrial Use Catego	Industrial Use Category					
Industrial Uses	§ 102, 202.2(d)	<u>NP</u>	<u>NP</u>	<u>NP</u>		
Institutional Use Cate	gory					
<u>Institutional Uses*</u>	§ 102	<u>P</u>	<u>C</u>	<u>C</u>		
Child Care Facility	§ 102	<u>P</u>	<u>P</u>	<u>P</u>		

<u>Hospital</u>	§ 102	<u>NP</u>	<u>NP</u>	<u>NP</u>
Medical Cannabis Dispensary**	§§ 102, 202.2(e)	<u>DR</u>	<u>DR</u>	<u>NP</u>
Public Facilities	§ 102	<u>C</u>	<u>Ċ</u>	<u>C</u>
Residential Care Facility	<u>§ 102</u>	<u>P</u>	<u>P</u>	<u>P</u>
Sales and Service Use	Category			
Retail Sales and Service Uses*	§ 102	<u>P</u>	<u>P</u> .	<u>NP</u>
<u>Adult Business</u>	<u>§ 102</u>	<u>NP</u>	<u>NP</u>	<u>NP</u>
Animal Hospital	<u>§ 102</u>	<u>C</u>	<u>NP</u>	<u>NP</u>
<u>Bar</u>	§§ 102, 202.2(a)	<u>P</u>	<u>NP</u>	<u>NP</u>
<u>Cannabis Retail</u>	§§ 102, 202.2(a)	<u>C</u>	<u>C</u>	<u>NP</u>
<u>Flexible Retail</u>	<u>§ 102</u>	<u>P</u>	<u>NP</u>	<u>NP</u>
<u>Hotel</u>	<u>§ 102</u>	<u>C</u>	<u>C</u>	<u>C</u>
<u>Kennel</u>	<u>§ 102</u>	<u>C</u>	<u>NP</u>	<u>NP</u>
<u>Liquor Store</u>	§ 102	<u>P</u>	<u>NP</u>	<u>NP</u>
<u>Massage</u> <u>Establishment</u>	<u>§ 102</u>	<u>C</u>	<u>NP</u>	<u>NP</u>
Massage, Foot/Chair	<u>§ 102</u>	<u>P</u>	<u>NP</u>	<u>NP</u>
<u>Mortuary</u>	<u>§ 102</u>	<u>NP</u>	<u>NP</u>	<u>NP</u>
<u>Motel</u>	§§ 102, 202.2(a)	<u>NP</u>	<u>NP</u>	<u>NP</u>
Restaurant	§§ 102, 202.2(a)	<u>P</u>	<u>NP</u>	<u>NP</u>
Restaurant, Limited	§§ 102, 202.2(a)	<u>P</u>	<u>NP</u>	<u>NP</u>
Services, Financial	<u>§ 102</u>	<u>P</u>	<u>C</u>	<u>NP</u>
Services, Fringe Financial	<u>§ 102</u>	<u>P(1)</u>	<u>NP</u>	<u>NP</u>
<u>Services, Limited</u> <u>Financial</u>	<u>§ 102</u>	<u>P</u>	<u>NP</u>	<u>NP</u>
Storage, Self	§ 102	<u>NP</u>	<u>NP</u>	<u>NP</u>

Tobacco Paraphernalia Establishment	§ 102	<u>C</u>	<u>NP</u>	<u>NP</u>
Trade Shop	§ 102	<u>P</u>	<u>C</u>	<u>NP</u>
Non-Retail Sales and Service*	§ 102	<u>NP</u>	<u>NP</u>	<u>NP</u>
<u>Design Professional</u>	<u>§ 102</u>	<u>P</u>	<u>P</u>	<u>NP</u>
Trade Office	<u>§ 102</u>	<u>P</u>	<u>P</u>	<u>NP</u>
Utility and Infrastruct	ure Use Category			
Utility and Infrastructure*	§ 102	<u>C(2)</u>	<u>C(2)</u>	<u>C(2)</u>
Power Plant	§ 102	<u>NP</u>	<u>NP</u>	<u>NP</u>
Public Utilities Yard	<u>§ 102</u>	<u>NP</u>	<u>NP</u>	<u>NP</u>

^{*} Not listed below

(1) FRINGE FINANCIAL SERVICE RESTRICTED USE DISTRICT. Fringe Financial Services are NP within any FFSRUD and its one-quarter mile buffer pursuant to Section 249.35. Outside any FFSRUD and its one-quarter mile buffer, Fringe Financial Services are P subject to the restrictions set forth in Section 249.35(c)(3).

(2) C if a Macro WTS Facility; P if a Micro WTS Facility.

SEC 736. OUTER BALBOA STREET NEIGHBORHOOD COMMERCIAL DISTRICT.

The Outer Balboa Street Neighborhood Commercial District is located along Balboa Street between 32nd Avenue and 39th Avenue in the Richmond District of San Francisco. The District is a small-scale linear shopping street which provides convenience goods and services to the surrounding neighborhood as well as limited comparison shopping goods for a wider market.

The Outer Balboa Street Neighborhood Commercial District controls provide for mixed-use buildings which approximate or slightly exceed the standard development pattern. Rear yard requirements above the ground story and at residential levels preserve open space corridors of interior blocks.

Most new commercial development is permitted at the ground and second stories. Neighborhood-serving businesses are strongly encouraged. Eating and drinking and entertainment uses, however, are confined to the ground story. The second story may be used by some retail stores, personal services, and medical, business and professional offices. Parking and hotels are monitored at all stories. Limits on late-night activity, drive-up facilities, and other automobile uses protect the livability within and around the District, and promote continuous retail frontage.

Housing development in new buildings is encouraged above the ground story. Existing residential units are protected by limitations on demolition and upper-story conversions. Accessory Dwelling Units are permitted within the District pursuant to subsections 207(c)(4) and (c)(6) of this Code.

Table 736. OUTER BALBOA STREET NEIGHBORHOOD COMMERCIAL DISTRICT **ZONING CONTROL TABLE**

		Outer Balboa Street NCD
Zoning Category	§ References	<u>Controls</u>
BUILDING STANDA	IRDS	
Massing and Setbacks	5	
Height and Bulk Limits.	§§ 102, 105, 106, 250– 252, 260, 261.1, 270, 271. See also Height and Bulk District Maps	Varies, but generally 40-X. See Height and Bulk Map Sheet HT04 for more information. Height sculpting required on Alleys per § 261.1.
5 Foot Height Bonus for Active Ground Floor Uses zoned 40-X or 50-X	§ 263.20	<u>P</u>
<u>Rear Yard</u>	§§ 130, 134, 134(a)(e), 136	Required at the Second Story and at each succeeding level or Story of the building, and at the First Story if it contains a Dwelling Unit: 25% of lot depth, but in no case less than 15 feet

Front Setback and Side Yard	§§ 130, 131, 132, 133	Not Required.
Street Frontage and Public Realm		
Streetscape and Pedestrian Improvements	<u>§ 138.1</u>	<u>Required</u>
Street Frontage Requirements	<u>§ 145.1</u>	Required; controls apply to above-grade parking setbacks, parking and loading entrances, active uses, ground floor ceiling height, street-facing ground-level spaces, transparency and fenestration, and gates, railings, and grillwork. Exceptions permitted for historic buildings.
Ground Floor Commercial	§ 145.4	Required on some streets, see § 145.4 for specific districts.
Vehicular Access Restrictions	§ 155(r)	Restricted on some streets, see § 155(r) for specific districts
Miscellaneous		
Lot Size (Per Development)	§§ 102, 121.1	P up to 9,999 square feet; C 10,000 square feet and above
Planned Unit Development	<u>§ 304</u>	<u>C</u>
Awning, Canopy or Marquee	§ 136.1	<u>P</u>
<u>Signs</u>	§§ 262, 602-604, 607, 607.1, 608, 609	As permitted by § 607.1
General Advertising Signs	§§ 262, 602,604, 608, 609, 610, 611	<u>NP</u>
Design Guidelines	General Plan Commerce and Industry Element	Subject to the Urban Design Guidelines

Zoning Category	§ References	<u>Controls</u>
RESIDENTIAL STANDARDS AND USES		

Development Standar	Development Standards			
Usable Open Space [Per Dwelling Unit]	§§ 135, 136	100 square feet pe feet per unit if com	r unit if private, or nmon	133 square
Off-Street Parking Requirements	§§ 145.1, 150, 151, 153 - 156, 161, 166, 204.5	151. Bike parking parking is provide	quired. Maximum p required per §155. d, car share spaces s 50 units or more p	2. If car s are required
<u>Dwelling Unit Mix</u>	§§ 207.6, 207.7	Not required		
<u>Use Characteristics</u>				
Single Room Occupancy	§ 102	<u>P</u>		
Student Housing	§ 102	<u>P</u>		
<u>Residential Uses</u>		<u>c</u>	Controls by Story	
		<u>1st</u>	<u>2nd</u>	<u>3rd+</u>
<u>Residential Uses</u>	§ 102	<u>P</u>	<u>P</u>	<u>P</u>
Accessory Dwelling Unit Density	§§102, 207(c)(4), 207(c)(6)	<u>P per Planning Co</u> 207(c)(6).	ode Sections 207(c)	<u>(4) and</u>
Dwelling Unit Density	§§ 102, 207		are foot lot area, o carest Residential er.	
Group Housing Density	<u>§ 208</u>	; -	5 square foot lot ar in the nearest Resid r is greater.	
<u>Homeless Shelter</u> <u>Density</u>	§§ 102, 208	Density limits regu	ılated by the Admir	nistrative Code
Senior Housing Density	§§ 102, 202.2(f), 207	otherwise permitte district and meetin 202.2(f)(1). C up to Units otherwise pe district and meetin	number of Dwelling and as a Principal Ung all the requirement of twice the number armitted as a Principal II requirements for § 202.2(f)(1)(I	se in the ents of § of Dwelling ipal Use in the of §

Loss of Dwelling Units		<u>c</u>	Controls by Story	
		<u>1st</u>	<u>2nd</u>	<u>3rd+</u>
Residential Conversion	§ 317	<u>C</u>	<u>C</u>	<u>NP</u>
Residential Demolition and Merger	§ 317	<u>C</u>	<u>C</u>	<u>C</u>

Zoning Category	§ References	<u>Controls</u>
NON-RESIDENTIAL STANDARDS AND USES		

Development Standards			
Floor Area Ratio	§§ 102, 123, 124	2.5 to 1	
<u>Use Size</u>	§§ 102, 121.2	P up to 3,999 square feet; C 4,000 square feet and above	
Off-Street Parking Requirements	§§ 145.1, 150, 151, 153 - 156, 161, 166, 204.5	No car parking. Maximum permitted per § 151. Bike parking required per Section 155.2. Car share spaces required when a project has 25 or more parking spaces per § 166.	
<u>Off-Street Freight</u> <u>Loading</u>	§§ 150, 152, 153 - 155, 161, 204.5	None required if Gross Floor Area is less than 10,000 square feet. Exceptions permitted per §§ 155 and 161.	
Commercial Use Char	acteristics	·	
<u>Drive-up Facility</u>	<u>§ 102</u>	<u>NP</u>	
Formula Retail	§§ 102, 303.1	<u>C</u>	
Hours of Operation	§ 102	<u>P 6 a.m 2 a.m.; C 2 a.m 6 a.m.</u>	
<u>Maritime Use</u>	<u>§ 102</u>	<u>NP</u>	
<u>Open Air Sales</u>	§§ 102, 703(b)	<u>See § 703(b)</u>	
<u>Outdoor Activity</u> <u>Area</u>	§§ 102, 145.2	P if located in front; C if located elsewhere	
Walk-up Facility	§ 102	<u>P</u>	

NON-RESIDENTIAL USES		Controls by Story			
NON-RESIDENTIAL	IVOIV-RESIDERTIAL OSES		<u>2nd</u>	<u>3rd+</u>	
Agricultural Use Cates	Agricultural Use Category				
<u>Agriculture,</u> <u>Industrial</u>	§§ 102, 202.2(c)	<u>NP</u>	<u>NP</u>	<u>NP</u>	
Agriculture, Large Scale Urban	§§ 102, 202.2(c)	<u>C</u>	<u>C</u>	<u>C</u>	
Agriculture, Neighborhood	§§ 102, 202.2(c)	<u>P</u>	<u>P</u>	<u>P</u>	
Automotive Use Catego	<u>orv</u>	,	-	-	
Automotive Uses*	§ 102	<u>NP</u>	<u>NP</u>	<u>NP</u>	
Automotive Repair	<u>§ 102</u>	<u>C</u>	<u>NP</u>	<u>NP</u>	
Automotive Service Station	§§ 102, 202.2(b)	<u>C</u> .	<u>NP</u>	<u>NP</u>	
Gas Station	§§ 102, 187.1, 202.2(b)	<u>C</u>	<u>NP</u>	<u>NP</u>	
Parking Garage, Private	<u>§ 102</u>	<u>C</u>	<u>C</u>	<u>C</u>	
Parking Garage, Public	<u>§ 102</u>	<u>C</u>	<u>C</u>	<u>C</u>	
Parking Lot, Private	§§ 102, 142, 156	<u>C</u>	<u>C</u>	<u>C</u>	
Parking Lot, Public	§§ 102, 142, 156	<u>C</u>	<u>C</u>	<u>C</u>	
Entertainment, Arts an	d Recreation Use Catego	<u>ory</u>			
Entertainment, Arts and Recreation Uses*	<u>§ 102</u>	<u>NP</u>	<u>NP</u>	<u>NP</u>	
Arts Activities	§ 102	<u>P</u>	<u>C</u>	<u>C</u>	
Entertainment, General	<u>§ 102</u>	<u>P</u>	<u>NP</u>	<u>NP</u>	
Entertainment, Nighttime	<u>§ 102</u>	<u>P</u> .	<u>NP</u>	<u>NP</u>	
Movie Theater	§§ 102, 202.4	<u>P</u>	<u>NP</u>	<u>NP</u>	

Open Recreation Area	§ 102	<u>C</u>	<u>C</u>	<u>C</u>
Passive Outdoor Recreation	§ 102	<u>C</u>	<u>C</u>	<u>C</u>
Industrial Use Categor	v			
Industrial Uses	§ 102, 202.2(d)	<u>NP</u>	<u>NP</u>	<u>NP</u>
Institutional Use Cates	<u>gory</u>			
<u>Institutional Uses*</u>	§ 102	<u>P</u>	<u>C</u>	<u>C</u>
Child Care Facility	§ 102	<u>P</u>	<u>P</u>	<u>P</u>
<u>Hospital</u>	§ 102	<u>NP</u>	<u>NP</u>	<u>NP</u>
Medical Cannabis Dispensary**	§§ 102, 202.2(e)	<u>DR</u>	<u>DR</u>	<u>NP</u>
Public Facilities	§ 102	<u>C</u>	<u>C</u>	<u>C</u>
Residential Care Facility	§ 102	<u>P</u>	<u>P</u>	<u>P</u>
Sales and Service Use	<u>Category</u>			
Retail Sales and Service Uses*	§ 102	<u>P</u>	<u>P</u>	<u>NP</u>
<u>Adult Business</u>	§ 102	<u>NP</u>	<u>NP</u>	<u>NP</u>
<u>Animal Hospital</u>	§ 102	<u>C</u>	<u>NP</u>	<u>NP</u>
<u>Bar</u>	§§ 102, 202.2(a)	<u>P</u>	<u>NP</u>	<u>NP</u>
Cannabis Retail	§§ 102, 202.2(a)	<u>C</u>	<u>C</u>	<u>NP</u>
Flexible Retail	<u>§ 102</u>	<u>P</u>	<u>NP</u>	<u>NP</u>
<u>Hotel</u>	§ 102	<u>C</u>	<u>C</u>	<u>C</u>
<u>Kennel</u>	<u>§ 102</u>	<u>C</u>	<u>NP</u>	<u>NP</u>
<u>Liquor Store</u>	<u>§ 102</u>	<u>P</u>	<u>NP</u>	<u>NP</u>
<u>Massage</u> <u>Establishment</u>	<u>§ 102</u>	<u>C</u>	<u>NP</u>	<u>NP</u>
Massage, Foot/Chair	<u>§ 102</u>	<u>P</u>	<u>NP</u>	<u>NP</u>
<u>Mortuary</u>	§ 102	<u>NP</u>	<u>NP</u>	<u>NP</u>

			T	
<u>Motel</u>	§§ 102, 202.2(a)	<u>NP</u>	<u>NP</u>	<u>NP</u>
Restaurant	§§ 102, 202.2(a)	<u>P</u>	<u>NP</u>	<u>NP</u>
Restaurant, Limited	§§ 102, 202.2(a)	<u>P</u>	<u>NP</u>	<u>NP</u>
Services, Financial	§ 102	<u>P</u>	<u>C</u>	<u>NP</u>
<u>Services, Fringe</u> <u>Financial</u>	<u>§ 102</u>	<u>P(1)</u>	<u>NP</u>	<u>NP</u>
<u>Services, Limited</u> <u>Financial</u>	<u>§ 102</u>	<u>P</u>	<u>NP</u>	<u>NP</u>
Storage, Self	§ 102	<u>NP</u>	<u>NP</u>	<u>NP</u>
Tobacco Paraphernalia Establishment	<u>§ 102</u>	<u>C</u>	<u>NP</u>	<u>NP</u>
<u>Trade Shop</u>	§ 102	<u>P</u>	<u>C</u>	<u>NP</u>
Non-Retail Sales and Service*	<u>§ 102</u>	<u>NP</u>	<u>NP</u>	<u>NP</u>
Design Professional	<u>§ 102</u>	<u>P</u>	<u>P</u>	<u>NP</u>
Trade Office	<u>§ 102</u>	<u>P</u>	<u>P</u>	<u>NP</u>
Utility and Infrastructure Use Category				
Utility and Infrastructure*	§ 102	<u>C(2)</u>	<u>C(2)</u>	<u>C(2)</u>
Power Plant	<u>§ 102</u>	<u>NP</u>	<u>NP</u>	<u>NP</u>
Public Utilities Yard	<u>§ 102</u>	<u>NP</u>	<u>NP</u>	<u>NP</u>

* Not listed below

(1) FRINGE FINANCIAL SERVICE RESTRICTED USE DISTRICT. Fringe Financial Services are NP within any FFSRUD and its one-quarter mile buffer pursuant to Section 249.35. Outside any FFSRUD and its one-quarter mile buffer, Fringe Financial Services are P subject to the restrictions set forth in Section 249.35(c)(3).

(2) C if a Macro WTS Facility; P if a Micro WTS Facility.

SEC. 737. BAYVIEW NEIGHBORHOOD COMMERCIAL DISTRICT.

The Bayview Neighborhood Commercial District is located along Third Street between

Yosemite and Jerrold Avenues. It is a linear district located along a heavily trafficked thoroughfare
which also serves as a major transit route. In addition to providing convenience goods and services to
the surrounding neighborhood, the District offers a wide variety of comparison and specialty goods
and services to a population greater than the immediate neighborhood.

The building standards permit moderately large commercial uses and buildings. Rear yards are protected at residential levels.

A diversified commercial environment is encouraged for the District, and a wide variety of uses are permitted with special emphasis on neighborhood-serving businesses. Eating and drinking, entertainment, financial service, and certain auto uses generally are permitted with certain limitations at the first and second stories. Other retail businesses, personal services, and offices are permitted at all stories of new buildings. Limited storage and administrative service activities are permitted with some restrictions.

Housing development in new buildings is encouraged above the second story. Existing residential units are protected by limitations on demolitions and upper-story conversions. Accessory Dwelling Units are permitted within the District pursuant to Sections 207(c)(4) and 207(c)(6) of this Code.

<u>Table 737. BAYVIEW NEIGHBORHOOD COMMERCIAL DISTRICT</u> <u>ZONING CONTROL TABLE</u>

		Bayview NCD
Zoning Category	§ References	<u>Controls</u>
BUILDING STANDARDS		
Massing and Setbacks		

· · · · · · · · · · · · · · · · · · ·	
§§ 102, 105, 106, 250– 252, 260, 261.1, 270, 271. See also Height and Bulk District Maps	Varies, but generally 40-X. See Height and Bulk Map Sheet HT10 for more information. Height sculpting required on Alleys per § 261.1.
§ 263.20	P in some districts
§§ 130, 134, 134(a)(e), 136	Required at the lowest Story containing a Dwelling Unit, and at each succeeding level or Story of the Building: 25% of lot depth, but in no case less than 15 feet. (6)
§§ 131, 132, 133	Not Required.
Public Realm	
<u>§ 138.1</u>	<u>Required</u>
<u>§ 145.1</u>	Required; controls apply to above-grade parking setbacks, parking and loading entrances, active uses, ground floor ceiling height, street-facing ground-level spaces, transparency and fenestration, and gates, railings, and grillwork. Exceptions permitted for historic buildings.
§ 145.4	Required on some streets, see § 145.4 for specific districts.
§ 155(r)	Restricted on some streets, see § 155(r) for specific districts
• .	
§ 102, 121.1	P up to 9,999 square feet; C 10,000 square feet and above
<u>§ 304</u>	<u>C</u>
§§ 102, 136	<u>P</u>
§§ 102, 136	<u>P</u>
	252, 260, 261.1, 270, 271. See also Height and Bulk District Maps \$ 263.20 \$\$\$ 130, 134, 134(a)(e), 136 \$\$\$\$ 131, 132, 133 Public Realm \$ 138.1 \$ 145.1 \$ 102, 121.1 \$ 304 \$\$\$\$ 102, 136

Signs	§§ 262, 602-604, 607, 608, 609	As permitted by § 607.1
General Advertising Signs	§§ 262, 602,604, 608, 609, 610, 611	<u>NP</u>
Design Guidelines	General Plan Commerce and Industry Element	Subject to the Urban Design Guidelines

Zoning Category	§ References	<u>Controls</u>
RESIDENTIAL STANDARDS AND USES		

Development Standards						
Usable Open Space [Per Dwelling Unit]	§§ 135, 136	80 square feet per unit if private, or 100 square feet per unit if common				
Off-Street Parking Requirements	§§ 145.1, 150, 151, 153 - 156, 161, 166, 204.5	No car parking required. Maximum permitted per § 151. Bike parking required per § 155.2. If car parking is provided, car share spaces are required when a project has 50 units or more per § 166.				
<u>Dwelling Unit Mix</u>	§§ 207.6, 207.7	Not required				
<u>Use Characteristics</u>						
Single Room Occupancy	§ 102	<u>P</u>				
Student Housing	§ 102	<u>P</u>				
D 11 (111		Controls by Story				
Residential Uses		<u>1st</u>	<u>2nd</u>	<u>3rd+</u>		
<u>Residential Uses</u>	§ 102	<u>P</u>	<u>P</u>	<u>P</u>		
Accessory Dwelling Unit Density	§§ 102, 207(c)(4), 207(c)(6)	P per Planning Code Sections 207(c)(4) and 207(c)(6).				
<u>Dwelling Unit</u> <u>Density</u>	§§ 102, 207	1 unit per 600 square foot lot area, or the density permitted in the nearest Residential District, whichever is greater.				

Group Housing Density	<u>§ 208</u>	1 bedroom per 210 square foot lot area, or the density permitted in the nearest Residential District, whichever is greater.		
Homeless Shelter Density	§§ 102, 208	Density limits regulated by the Administrative <u>Code</u>		
Senior Housing Density	§§ 102, 202.2(f), 207	P up to twice the number of Dwelling Units otherwise permitted as a Principal Use in the district and meeting all the requirements of § 202.2(f)(1). C up to twice the number of Dwelling Units otherwise permitted as a Principal Use in the district and meeting all requirements of § 202.2(f)(1), except for § 202.2(f)(1)(D)(iv), related to location.		
Loss of Dwalling Units		Controls by Story		
Loss of Dwelling Units		<u>1st</u>	<u>2nd</u>	<u>3rd+</u>
Residential Conversion	§ 317	<u>C</u>	<u>C</u>	<u>C(1)</u>
Residential Demolition and Merger	§ 317	<u>C</u>	<u>C</u>	<u>C</u>

Zoning Category	§ References	<u>Controls</u>
NON-RESIDENTIAL STANDARDS		

Development Standards				
Floor Area Ratio	§§ 102, 123, 124	<u>3.6 to 1</u>		
<u>Use Size</u>	§§ 102, 121.2	P up to 5,999 square feet; C 6,000 square feet and above		
Off-Street Parking Requirements	§§ 145.1, 150, 151, 153 - 156, 161, 166, 204.5	No car parking required. Maximum permitted per § 151. Bike parking required per Section 155.2. Car share spaces required when a project has 25 or more parking spaces per § 166.		

Off-Street Freight Loading	§§ 150, 152, 153 - 155, 161, 204.5	None required if Gross Floor Area is less than 10,000 square feet. Exceptions permitted per §§ 155 and 161.					
Commercial Use Char	Commercial Use Characteristics						
Drive-up Facility	§ 102	<u>NP</u>					
Formula Retail	§§ 102, 303.1	<u>C</u>					
Hours of Operation	§ 102	No limit					
<u>Maritime Use</u>	§ 102	<u>NP</u>					
<u>Open Air Sales</u>	§§ 102, 703(b)	<u>See § 703(b)</u>					
Outdoor Activity Area	§§ 102, 145.2(a)	P if located in front; C if located elsewhere					
<u>Walk-up Facility</u>	§ 102	<u>P</u>					
MAN DECIDENTIAL	MON DEGIDENCE AT MODO		Controls by Story				
NON-RESIDENTIAL	USES	<u>1st</u>	<u>2nd</u>	<u>3rd+</u>			
Agricultural Use Cates	gory						
<u>Agriculture,</u> <u>Industrial</u>	§§ 102, 202.2(c)	<u>NP</u>	<u>NP</u>	<u>NP</u>			
Agriculture, Large Scale Urban	§§ 102, 202.2(c)	<u>C</u>	<u>C</u>	<u>C</u>			
Agriculture, Neighborhood	§§ 102, 202.2(c)	<u>P</u>	<u>P</u>	<u>P</u>			
Automotive Use Catego	<u>ory</u>						
Automotive Uses*	§§ 102, 187.1, 202.2(b), 202.5	<u>C</u>	<u>NP</u>	<u>NP</u>			
<u>Automotive Repair</u>	§ 102	<u>C</u>	<u>C</u>	<u>NP</u>			
Parking Garage, Private	§ 102	<u>C</u>	<u>C</u>	<u>C</u>			
<u>Parking Garage,</u> <u>Public</u>	§ 102	<u>C</u>	<u>C</u>	<u>C</u>			
Parking Lot, Private	§§ 102, 142, 156	<u>C</u>	<u>C</u>	<u>C</u>			
Parking Lot, Public	§§ 102, 142, 156	<u>C</u>	<u>C</u>	<u>C</u>			

Service, Motor Vehicle Tow	<u>§ 102</u>	<u>NP</u>	<u>NP</u>	<u>NP</u>	
<u>Service, Parcel</u> <u>Delivery</u>	<u>§ 102</u>	<u>NP</u>	<u>NP</u>	<u>NP</u>	
<u>Vehicle Storage</u> <u>Garage</u>	§ 102	<u>NP</u>	<u>NP</u>	<u>NP</u>	
Vehicle Storage Lot	§ 102	<u>NP</u>	<u>NP</u>	<u>NP</u>	
Entertainment, Arts an	d Recreation Use Category	<u> </u>			
Entertainment, Arts and Recreation Uses*	<u>§ 102</u>	<u>NP</u>	<u>NP</u>	<u>NP</u>	
Arts Activities	§ 102	<u>P</u>	<u>C</u>	<u>C</u>	
Entertainment, General	§ 102	<u>P</u>	<u>P</u>	<u>NP</u>	
Entertainment, Nighttime	<u>§ 102</u>	<u>P</u>	<u>P</u>	<u>NP</u>	
Movie Theater	§§ 102, 202.4	<u>P</u>	<u>P</u>	<u>NP</u>	
Open Recreation Area	<u>§ 102</u>	<u>C</u>	<u>C</u>	<u>C</u>	
Passive Outdoor Recreation	§ 102	<u>C</u>	<u>C</u>	<u>C</u>	
Industrial Use Categor	Ľ				
<u>Industrial Uses</u>	§ 102	<u>NP</u>	<u>NP</u>	<u>NP</u>	
Institutional Use Categ	ory				
Institutional Uses*	§ 102	<u>P</u>	<u>P</u>	<u>P</u>	
<u>Hospital</u>	§ 102	<u>C</u>	<u>C</u>	<u>C</u>	
Job Training	<u>§ 102</u>	<u>P</u>	<u>P</u>	<u>P</u>	
<u>Medical Cannabis</u> Dispensary**	§§ 102, 202.2(e)	<u>DR</u>	<u>DR</u>	<u>NP</u>	
Public Facilities	§ 102	<u>C</u>	<u>C</u>	<u>C</u>	
Sales and Service Use Category					

1
2
3
4
5
6
7
8
9
10
11
12
13
14
15
16
17
18
19
20
21
22
23
24
25

Retail Sales and Service Uses*	§§ 102, 202.3	<u>P</u>	<u>P</u>	<u>P</u>
<u>Adult Business</u>	§ 102	<u>C</u> .	<u>C</u>	<u>NP</u>
Animal Hospital	§ 102	<u>C</u>	<u>C</u>	<u>NP</u>
<u>Bar</u>	§§ 102, 202.2(a)	<u>P(2)</u>	<u>P(2)</u>	<u>NP</u>
Cannabis Retail	§§ 102, 202.2(a)	<u>C</u>	<u>C</u>	<u>NP</u>
Flexible Retail	§ 102	<u>P</u>	<u>NP</u>	<u>NP</u>
<u>Hotel</u>	<u>§ 102</u>	<u>C</u>	<u>C</u>	<u>C</u> .
<u>Kennel</u>	§ 102	<u>C</u>	<u>C</u>	<u>NP</u>
<u>Liquor Store</u>	§ 102	<u>NP</u>	<u>NP</u>	<u>NP</u>
<u>Massage</u> <u>Establishment</u>	§ 102, 303(o)	<u>C</u>	<u>C</u>	NP
Massage, Foot/Chair	<u>§ 102</u>	<u>P</u>	<u>C</u>	<u>NP</u>
<u>Mortuary</u>	§ 102	<u>C</u>	<u>C</u>	<u>C</u>
<u>Motel</u>	§§ 102, 202.2(a)	<u>NP</u>	<u>NP</u>	<u>NP</u>
<u>Restaurant</u>	§§ 102, 202.2(a)	<u>P(2)</u>	<u>P(2)</u>	<u>NP</u>
Restaurant, Limited	§§ 102, 202.2(a)	<u>P(2)</u>	<u>P(2)</u>	<u>NP</u>
Retail Sales and Service, General	<u>§ 102</u>	<u>P</u>	<u>P</u>	<u>P(2)</u>
Services, Financial	<u>§ 102</u>	<u>P</u>	<u>P</u>	<u>NP</u> .
<u>Services, Fringe</u> <u>Financial</u>	<u>§ 102</u>	<u>P(3)</u>	<u>NP(3)</u>	<u>NP(3)</u>
<u>Services, Limited</u> <u>Financial</u>	<u>§ 102</u>	<u>P</u>	<u>P</u>	<u>NP</u>
Storage, Self	<u>§.102</u>	<u>C</u>	<u>C</u>	<u>C</u>
<u>Tobacco</u> <u>Paraphernalia</u> <u>Establishment</u>	<u>§ 102</u>	<u>C</u>	<u>NP</u>	<u>NP</u>
Trade Shop	§ 102	<u>P</u>	<u>C</u>	<u>C</u>
Non-Retail Sales and Service*	<u>§ 102</u>	<u>NP</u>	<u>NP</u>	<u>NP</u>

3	
4	
5	
6	
7	
8	
9	
10	
11	
12	
13	
14	-
15	
16	
17	
18	
19	

Design Professional	<u>§ 102</u>	<u>P</u>	<u>P</u>	<u>P</u>
<u>Service, Non-Retail</u> <u>Professional</u>	<u>§ 102</u>	<u>C</u>	<u>C</u>	<u>C</u>
Storage, Commercial	§ 102	<u>C</u>	<u>C</u>	<u>C</u>
<u>Trade Office</u>	<u>§ 102</u>	<u>P</u>	<u>P</u>	<u>P</u>
Utility and Infrastructi	ıre Use Category	-		
Utility and Infrastructure*	§ 102	<u>C(4)</u>	<u>C(4)</u>	<u>C(4)</u>
Power Plant	<u>§ 102</u>	<u>NP</u>	<u>NP</u>	<u>NP</u>
Public Utilities Yard	§ 102	<u>NP</u>	<u>NP</u>	<u>NP</u>

* Not listed below

(1) THIRD FLOOR RESIDENTIAL CONVERSION:

Boundaries: Applicable to the Bayview NCD

Controls: A Residential Use may be converted to an Institutional Use, other than a Medical Cannabis Dispensary, as a Conditional Use on the third story and above if in addition to the criteria set forth in Section 303, the Commission finds that:

- (a) The structure in which the Residential Use is to be converted has been found eligible for listing on the National Register of Historic Places;
 - (b) The proposed use is to be operated by a nonprofit public benefit corporation; and
 - (c) No legally residing residential tenants will be displaced.

(2) THIRD STREET SPECIAL USE DISTRICT

Boundaries: Applicable only to the portion of the Third Street SUD as shown on Sectional Map 10 SU zoned NC-3.

Controls: Off-sale retail liquor sales are NP; drive-up facilities for Restaurants and Limited-Restaurants are C.

- (3) FRINGE FINANCIAL SERVICE RESTRICTED USE DISTRICT. Fringe Financial Services are NP within any FFSRUD and its one-quarter mile buffer pursuant to Section 249.35. Outside any FFSRUD and its one-quarter mile buffer, Fringe Financial Services are P subject to the restrictions set forth in Section 249.3 $\hat{5}(c)(3)$.
 - (4) C if a Macro WTS Facility; P if a Micro WTS Facility.

///

21

22

23

24

25

///

SEC. 738. CORTLAND AVENUE NEIGHBORHOOD COMMERCIAL DISTRICT.

The Cortland Avenue Neighborhood Commercial District is located along Cortland Avenue between Bonview and Folsom Streets. The District is a small-scale linear shopping street which provides convenience goods and services to the surrounding neighborhood as well as limited comparison shopping goods for a wider market.

The Cortland Avenue Neighborhood Commercial District controls provide for mixed-use buildings which approximate or slightly exceed the standard development pattern. Rear yard requirements above the ground story and at residential levels preserve open space corridors of interior blocks.

Most new commercial development is permitted at the ground and second stories.

Neighborhood-serving businesses are strongly encouraged. Eating and drinking and entertainment uses, however, are confined to the ground story. The second story may be used by some retail stores, personal services, and medical, business and professional offices. Parking and hotels are monitored at all stories. Limits on late-night activity, drive-up facilities, and other automobile uses protect the livability within and around the District, and promote continuous retail frontage.

Housing development in new buildings is encouraged above the ground story. Existing residential units are protected by limitations on demolition and upper-story conversions. Accessory Dwelling Units are permitted within the District pursuant to Sections 207(c)(4) and 207(c)(6) of this Code.

<u>Table 738. CORTLAND AVENUE NEIGHBORHOOD COMMERCIAL DISTRICT</u> <u>ZONING CONTROL TABLE</u>

		Cortland Avenue NCD
Zoning Category	§ References	<u>Controls</u>
BUILDING STAN	<u>DARDS</u>	

Massing and Setbacks	<u> </u>	
Height and Bulk Limits.	\$\$ 102, 105, 106, 250–252, 260, 261.1, 270, 271. See also <u>Height and Bulk</u> <u>District Maps</u>	Varies, but generally 40-X. See Height and Bulk Map Sheet HT11 for more information. Height sculpting required on Alleys per § 261.1.
5 Foot Height Bonus for Active Ground Floor Uses	§ 263.20	P in some districts
<u>Rear Yard</u>	§§ 130, 134, 134(a)(e), 136	Required at the Second Story and at each succeeding level or Story of the building, and at the First Story if it contains a Dwelling Unit: 25% of lot depth, but in no case less than 15 feet
Front Setback and Side Yard	§§ 130, 131, 132, 133	Not Required.
Street Frontage and P	<u>'ublic Realm</u>	
Streetscape and Pedestrian Improvements	§ 138.1	<u>Required</u>
Street Frontage Requirements	§ 145.1	Required; controls apply to above-grade parking setbacks, parking and loading entrances, active uses, ground floor ceiling height, street-facing ground-level spaces, transparency and fenestration, and gates, railings, and grillwork. Exceptions permitted for historic buildings.
Ground Floor Commercial	§ 145.4	Required on some streets, see § 145.4 for specific districts.
Vehicular Access Restrictions	§ 155(r)	Restricted on some streets, see § 155(r) for specific districts
<u>Miscellaneous</u>		
Lot Size (Per Development)	§§ 102, 121.1	P up to 9,999 square feet; C 10,000 square feet and above
Planned Unit Development	<u>§ 304</u>	<u>C</u>
Awning, Canopy or Marquee	§ 136.1	<u>P</u>

<u>Signs</u>	§§ 262, 602-604, 607, 607.1, 608, 609	As permitted by § 607.1
General Advertising Signs	§§ 262, 602,604, 608, 609, 610, 611	<u>NP</u>
Design Guidelines	General Plan Commerce and Industry Element	Subject to the Urban Design Guidelines

Zoning Category	§ References	<u>Controls</u>
RESIDENTIAL STAN	NDARDS AND USES	,

Development Standards					
Usable Open Space [Per Dwelling Unit]	§§ 135, 136	100 square feet per unit if private, or 133 square feet per unit if common			
Off-Street Parking Requirements	§§ 145.1, 150, 151, 153 - 156, 161, 166, 204.5	No car parking required. Maximum permitted per § 151. Bike parking required per §155.2. If car parking is provided, car share spaces are required when a project has 50 units or more per §166.			
Dwelling Unit Mix	§§ 207.6, 207.7	Not required	Not required		
Use Characteristics					
Single Room Occupancy	§ 102	<u>P</u>			
Student Housing	§ 102	<u>P</u>			
Residential Uses		<u>C</u>	ontrols by Story		
		<u>1st</u>	<u>2nd</u>	<u>3rd+</u>	
<u>Residential Uses</u>	§ 102	<u>P</u> <u>P</u> <u>P</u>			
Accessory Dwelling Unit Density	§§102, 207(c)(4), 207(c)(6)	P per Planning Code Sections 207(c)(4) and 207(c)(6).			
<u>Dwelling Unit</u> <u>Density</u>	§§ 102, 207	1 unit per 800 square foot lot area, or the density permitted in the nearest Residential District, whichever is greater.			

Group Housing <u>Density</u>	§ 208	1 bedroom per 275 square foot lot area, or the density permitted in the nearest Residential District, whichever is greater.			
<u>Homeless Shelter</u> <u>Density</u>	§§ 102, 208	Density limits regulated by the Administrative Code			
Senior Housing <u>Density</u>	§§ 102, 202.2(f), 207	P up to twice the number of Dwelling Units otherwise permitted as a Principal Use in the district and meeting all the requirements of \$\\$ 202.2(f)(1). C up to twice the number of Dwelling Units otherwise permitted as a Principal Use in the district and meeting all requirements of \$\\$ 202.2(f)(1), except for \$\\$ 202.2(f)(1)(D)(iv), related to location.			
Loss of Dwelling Units		Controls by Story			
		<u>1st</u> <u>2nd</u> <u>3rd+</u>			
<u>Residential</u> <u>Conversion</u>	§ 317	\underline{C} \underline{C} \underline{NP}			
<u>Residential</u> <u>Demolition and</u> <u>Merger</u>	§ 317	<u>C</u>	<u>C</u>	<u>C</u>	

Zoning Category	<u>§ References</u>	<u>Controls</u>
NON-RESIDENTIAL	STANDARDS AND US	<u>ES</u>

Development Standards				
Floor Area Ratio	§§ 102, 123, 124	2.5 to 1		
<u>Use Size</u>	§§ 102, 121.2	P up to 3,999 square feet; C 4,000 square feet and above		
Off-Street Parking Requirements	§§ 145.1, 150, 151, 153 - 156, 161, 166, 204.5	No car parking. Maximum permitted per § 151. Bike parking required per Section 155.2. Car share spaces required when a project has 25 or more parking spaces per § 166.		

Off-Street Freight Loading	§§ 150, 152, 153 - 155, 161, 204.5	None required if Gross Floor Area is less than 10,000 square feet. Exceptions permitted per §§ 155 and 161.				
Commercial Use Cha	Commercial Use Characteristics					
Drive-up Facility	§ 102	<u>NP</u>	<u>NP</u>			
<u>Formula Retail</u>	§§ 102, 303.1	<u>C</u>				
Hours of Operation	§ 102	P 6 a.m 2 a.m.; C	C 2 a.m 6 a.m.			
Maritime Use	§ 102	<u>NP</u>				
<u>Open Air Sales</u>	§§ 102, 703(b)	See § 703(b)				
Outdoor Activity Area	§§ 102, 145.2	P if located in fron	t; C if located el	lsewhere		
Walk-up Facility	§ 102	<u>P</u>				
ALON DEGINERALLY LIGER		<u>C</u>	ontrols by Story			
NON-RESIDENTIAL	<u>NON-RESIDENTIAL USES</u>		<u>2nd</u>	<u>3rd+</u>		
Agricultural Use Category				,		
Agriculture, Industrial	§§ 102, 202.2(c)	<u>NP</u>	<u>NP</u>	<u>NP</u>		
Agriculture, Large Scale Urban	§§ 102, 202.2(c)	<u>C</u>	<u>C</u>	<u>C</u>		
Agriculture, Neighborhood	§§ 102, 202.2(c)	<u>P</u>	<u>P</u>	<u>P</u>		
Automotive Use Categ	ory					
Automotive Uses*	§ 102	<u>NP</u>	<u>NP</u>	<u>NP</u>		
<u>Automotive Repair</u>	§ 102	<u>C</u>	<u>NP</u>	<u>NP</u>		
Automotive Service Station	§§ 102, 202.2(b)	<u>C</u>	<u>NP</u>	<u>NP</u>		
Gas Station	§§ 102, 187.1, 202.2(b)	<u>C</u>	<u>NP</u>	<u>NP</u>		
Parking Garage, Private	<u>§ 102</u>	<u>C</u>	<u>C</u>	<u>C</u>		
Parking Garage, Public	<u>§ 102</u>	<u>C</u>	<u>C</u>	<u>C</u>		

	§§ 102, 142, 156	<u>C</u>	C		
		<u> </u>	<u>C</u>	<u>C</u>	
Parking Lot, Public	§§ 102, 142, 156	<u>C</u>	<u>C</u>	<u>C</u>	
Entertainment, Arts and Recreation Use Category					
Entertainment, Arts and Recreation Uses*	<u>§ 102</u>	<u>NP</u>	<u>NP</u>	<u>NP</u>	
Arts Activities	§ 102	<u>NP</u>	<u>NP</u>	<u>NP</u>	
Entertainment, General	<u>§ 102</u>	<u>P</u>	<u>NP</u>	<u>NP</u>	
Entertainment, Nighttime	<u>§ 102</u>	<u>P</u>	<u>NP</u>	<u>NP</u>	
Movie Theater	§§ 102, 202.4	<u>P</u>	<u>NP</u>	<u>NP</u>	
Open Recreation Area	<u>§ 102</u>	<u>C</u>	<u>C</u>	<u>C</u>	
Passive Outdoor Recreation	§ 102	<u>C</u>	<u>C</u>	<u>C</u>	
Industrial Use Categor	<u>v</u>				
<u>Industrial Uses</u>	§ 102, 202.2(d)	<u>NP</u> .	<u>NP</u>	<u>NP</u>	
Institutional Use Categ	<u>ory</u>				
<u>Institutional Uses*</u>	§ 102	<u>P</u>	<u>C</u>	<u>C</u>	
Child Care Facility	<u>§ 102</u>	<u>P</u>	<u>P</u>	<u>P</u>	
<u>Hospital</u>	<u>§ 102</u>	<u>NP</u>	<u>NP</u>	<u>NP</u>	
Medical Cannabis Dispensary**	§§ 102, 202.2(e)	<u>DR</u>	<u>DR</u>	<u>NP</u>	
<u>Public Facilities</u>	<u>§ 102</u>	<u>C</u>	<u>C</u>	<u>C</u>	
<u>Residential Care</u> <u>Facility</u>	<u>§ 102</u>	<u>P</u>	<u>P</u>	<u>P</u>	
Sales and Service Use (Category				
Retail Sales and Service Uses*	§ 102	<u>P</u>	<u>P</u>	<u>NP</u>	
<u>Adult Business</u>	§ 102	<u>NP</u>	<u>NP</u>	<u>NP</u>	

Animal Hospital	<u>§ 102</u>	<u>C</u>	<u>NP</u>	<u>NP</u>
<u>Bar</u>	§§ 102, 202.2(a)	<u>P</u>	<u>NP</u>	<u>NP</u>
Cannabis Retail	§§ 102, 202.2(a)	<u>C</u>	<u>C</u>	<u>NP</u>
Flexible Retail	<u>§ 102</u>	<u>NP</u>	<u>NP</u>	<u>NP</u>
<u>Hotel</u>	§ 102	<u>C</u>	<u>C</u>	<u>C</u>
<u>Kennel</u>	<u>§ 102</u>	<u>C</u>	<u>NP</u>	<u>NP</u>
<u>Liquor Store</u>	<u>§ 102</u>	<u>P</u>	<u>NP</u>	<u>NP</u>
<u>Massage</u> <u>Establishment</u>	<u>§ 102</u>	<u>C</u>	<u>NP</u>	<u>NP</u>
<u>Massage,</u> <u>Foot/Chair</u>	<u>§ 102</u>	<u>P</u>	<u>NP</u>	<u>NP</u>
Mortuary	<u>§ 102</u>	<u>NP</u>	<u>NP</u>	<u>NP</u>
<u>Motel</u>	§§ 102, 202.2(a)	<u>NP</u>	<u>NP</u>	<u>NP</u>
Restaurant	§§ 102, 202.2(a)	<u>P</u>	<u>NP</u>	<u>NP</u>
Restaurant, Limited	§§ 102, 202.2(a)	<u>P</u>	<u>NP</u>	<u>NP</u>
Services, Financial	<u>§ 102</u>	<u>P</u>	<u>C</u>	<u>NP</u>
Services, Fringe Financial	<u>§ 102</u>	<u>P(1)</u>	<u>NP</u>	<u>NP</u>
Services, Limited Financial	§ 102	<u>P</u>	<u>NP</u>	<u>NP</u>
Storage, Self	§ 102	<u>NP</u>	<u>NP</u>	<u>NP</u>
Tobacco Paraphernalia Establishment	§ 102	<u>C</u>	<u>NP</u>	<u>NP</u>
<u>Trade Shop</u>	§ 102	<u>P</u>	<u>C</u>	<u>NP</u>
Non-Retail Sales and Service*	<u>§ 102</u>	<u>NP</u>	<u>NP</u>	<u>NP</u>
<u>Design Professional</u>	§ 102	<u>P</u>	<u>P</u>	<u>NP</u>
<u>Trade Office</u>	§ 102	<u>P</u>	<u>P</u>	<u>NP</u>
Utility and Infrastruct	ure Use Category			

Utility and Infrastructure*	<u>§ 102</u>	C(2)	<u>C(2)</u>	<u>C(2)</u>
Power Plant	<u>§ 102</u>	<u>NP</u>	<u>NP</u>	<u>NP</u>
Public Utilities Yard	§ 102	<u>NP</u>	<u>NP</u>	<u>NP</u>

* Not listed below

(1) FRINGE FINANCIAL SERVICE RESTRICTED USE DISTRICT. Fringe Financial Services are NP within any FFSRUD and its one-quarter mile buffer pursuant to Section 249.35. Outside any FFSRUD and its one-quarter mile buffer, Fringe Financial Services are P subject to the restrictions set forth in Section 249.35(c)(3).

(2) C if a Macro WTS Facility; P if a Micro WTS Facility.

SEC. 739. GEARY BOULEVARD NEIGHBORHOOD COMMERCIAL DISTRICT.

The Geary Boulevard Neighborhood Commercial District is located along Geary Boulevard between Masonic and 28th Avenues. It is a linear district located along a heavily trafficked thoroughfare which also serves as a major transit route. In addition to providing convenience goods and services to the surrounding neighborhood, the District offers a wide variety of comparison and specialty goods and services to a population greater than the immediate neighborhood.

The building standards permit moderately large commercial uses and buildings. Rear yards are protected at residential levels.

A diversified commercial environment is encouraged for the District, and a wide variety of uses are permitted with special emphasis on neighborhood-serving businesses. Eating and drinking, entertainment, financial service, and certain auto uses generally are permitted with certain limitations at the first and second stories. Other retail businesses, personal services, and offices are permitted at all stories of new buildings. Limited storage and administrative service activities are permitted with some restrictions.

Housing development in new buildings is encouraged above the second story. Existing residential units are protected by limitations on demolitions and upper-story conversions. Accessory

<u>Dwelling Units are permitted within the District pursuant to Sections 207(c)(4) and 207(c)(6) of this Code.</u>

<u>Table 739. GEARY BOULEVARD NEIGHBORHOOD COMMERCIAL DISTRICT</u> <u>ZONING CONTROL TABLE</u>

		Geary Boulevard NCD
Zoning Category	§ References	<u>Controls</u>
BUILDING STANDARDS		

Massing and Setbacks	<u>:</u>	. *
Height and Bulk Limits	§§ 102, 105, 106, 250–252, 260, 261.1, 270, 271. See also Height and Bulk District Maps	Varies, but generally 40-X. See Height and Bulk Map Sheets HT03-04 for more information. Height sculpting required on Alleys per § 261.1.
5 Foot Height Bonus for Active Ground Floor Uses	<u>§ 263.20</u>	P(1) in some districts
Rear Yard	§§ 130, 134, 134(a)(e), 136	Required at the lowest Story containing a Dwelling Unit, and at each succeeding level or Story of the Building: 25% of lot depth, but in no case less than 15 feet. (6)
Front Setback and Side Yard	§§ 131, 132, 133	Not Required.
Street Frontage and P	ublic Realm	
Streetscape and Pedestrian Improvements	<u>§ 138.1</u>	<u>Required</u>
Street Frontage Requirements	<u>§ 145.1</u>	Required; controls apply to above-grade parking setbacks, parking and loading entrances, active uses, ground floor ceiling height, street-facing ground-level spaces, transparency and fenestration, and gates, railings, and grillwork. Exceptions permitted for historic buildings.

Ground Floor Commercial	<u>§ 145.4</u>	Required on some streets, see § 145.4 for specific districts.
<u>Vehicular Access</u> <u>Restrictions</u>	§ 155(r)	Restricted on some streets, see § 155(r) for specific districts
<u>Miscellaneous</u>		
Lot Size (Per Development)	§ 102, 121.1	P up to 9,999 square feet; C 10,000 square feet and above
Planned Unit Development	§ 304	<u>C</u>
Awning	§§ 102, 136	<u>P</u>
Canopy or Marquee	§§ 102, 136	<u>P</u>
<u>Signs</u>	§§ 262, 602-604, 607, 608, 609	As permitted by § 607.1
General Advertising Signs	§§ 262, 602,604, 608, 609, 610, 611	<u>NP</u>
<u>Design Guidelines</u>	General Plan Commerce and Industry Element	Subject to the Urban Design Guidelines

Zoning Category	§ References	<u>Controls</u>		
RESIDENTIAL STAI	RESIDENTIAL STANDARDS AND USES			
Development Standar	<u>ds</u>			
Usable Open Space [Per Dwelling Unit]	§§ 135, 136	80 square feet per unit if private, or 100 square feet per unit if common		
Off-Street Parking Requirements	§§ 145.1, 150, 151, 153 - 156, 161, 166, 204.5	No car parking required. Maximum permitted per § 151. Bike parking required per § 155.2. If car parking is provided, car share spaces are required when a project has 50 units or more per § 166.		
<u>Dwelling Unit Mix</u>	§§ 207.6, 207.7	<u>Not required</u>		
Use Characteristics		·		
Single Room Occupancy	<u>§ 102</u>	<u>P</u>		
Student Housing	§ 102	<u>P</u>		

Residential Uses		Controls by Story		
	<u>1st</u>	<u>2nd</u>	<u>3rd+</u>	
§ 102	<u>P</u>	<u>P</u>	<u>P</u>	
§§ 102, 207(c)(4), 207(c)(6)	<u>P per Planning Cod</u> 207(c)(6).	de Sections 207(c	<u>e)(4) and</u>	
§§ 102, 207	permitted in the nea	<u>arest R</u> esidentia		
<u>§ 208</u>	density permitted in	the nearest Res		
§§ 102, 208	Density limits regul	lated by the Admi	inistrative Code	
<u>§§ 102, 202.2(f), 207</u>	otherwise permitted district and meeting 202.2(f)(1). C up to Units otherwise per district and meeting	l as a Principal (g all the requirem twice the numbe mitted as a Princ g all requirement.	Use in the nents of § Is of Dwelling the cipal Use in the sof §	
	Controls by Story			
<u>S</u>	<u>1st</u>	<u>2nd</u>	<u>3rd+</u>	
§ 317	<u>C</u>	<u>C</u>	<u>C(2)</u>	
§ 317	<u>C</u>	<u>C</u>	<u>C</u>	
	\$\\$\\$ 102, 207(c)(4), \\ \(\) 207(c)(6) \\ \[\\$\\$\\$\\$\\$\\$\\$\\$\\$\\$\\$\\$\\$\\$\\$\\$\\$\\$\	\$ 102 \$\frac{\psi}{\psi} 102, 207(c)(4), 207(c)(6). \$\frac{\psi}{\psi} 102, 207 \$\frac{\psi}{\psi} 102, 208 \$\frac{\psi}{\psi} 102, 208 \$\frac{\psi}{\psi} 102, 208 \$\frac{\psi}{\psi} 102, 202.2(f), 207 \$\fra	§ 102 P P \$\frac{\$\\$}{2}\$\tag{102}, 207(c)(6) P per Planning Code Sections 207(c) 207(c)(6). \$\frac{\$\\$}{2}\$\tag{102}, 207 \$\frac{1}{2}\$\text{unit per 600 square foot lot area, opermitted in the nearest Residential whichever is greater. \$\frac{\$\\$}{2}08 \$\frac{1}{2}\$\text{bedroom per 210 square foot lot and density permitted in the nearest Residential whichever is greater. \$\frac{\$\\$}{2}08 \$Density limits regulated by the Admit otherwise permitted as a Principal Units of the number of Dwelling of the requirem and district and meeting all the requirem 202.2(f)(1). C up to twice the number of Units otherwise permitted as a Principal Units otherwise permitted	

Zoning Category	§ References	<u>Controls</u>
NON-RESIDENTIAL STANDARDS		
Development Standards		
Floor Area Ratio	§§ 102, 123, 124	3.6 to 1

<u>Use Size</u>	§§ 102, 121.2	P up to 5,999 squa	re feet; C 6,000 so	quare feet and
Off-Street Parking Requirements	§§ 145.1, 150, 151, 153 - 156, 161, 166, 204.5	No car parking req 151. Bike parking t share spaces requir more parking space	required per Secti red when a projec	on 155.2. Car
Off-Street Freight Loading	§§ 150, 152, 153 - 155, 161, 204.5	None required if G 10,000 square feet. and 161.		
Commercial Use Char	racteristics			
Drive-up Facility	<u>§ 102</u>	<u>NP</u>		
Formula Retail	§§ 102, 303.1	<u>C</u>		
Hours of Operation	<u>§ 102</u>	<u>No limit</u>		
Maritime Use	§ 102	<u>NP</u>		
Open Air Sales	§§ 102, 703(b)	<u>See § 703(b)</u>		
Outdoor Activity Area	§§ 102, 145.2(a)	P if located in fron	t; C if located else	ewhere
Walk-up Facility	§ 102	<u>P</u>		
MONI DECIDENCE A	ucea	Controls by Story		
<u>NON-RESIDENTIAL USES</u>		<u>1st</u>	<u>2nd</u>	<u>3rd+</u>
Agricultural Use Cate	gory			
Agriculture, Industrial	§§ 102, 202.2(c)	<u>NP</u>	<u>NP</u>	<u>NP</u>
Agriculture, Large Scale Urban	§§ 102, 202.2(c)	<u>C</u>	<u>C</u>	<u>C</u>
Agriculture, Neighborhood	§§ 102, 202.2(c)	<u>P</u>	<u>P</u>	<u>P</u>
Automotive Use Categ	<u>ory</u>			
Automotive Uses*	§§ 102, 187.1, 202.2(b), 202.5	<u>C</u>	<u>NP</u>	<u>NP</u>
Automotive Repair	<u>§ 102</u>	<u>C</u>	<u>C</u>	<u>NP</u>

p				
<u>Parking Garage,</u> <u>Private</u>	<u>§ 102</u>	<u>C</u>	<u>C</u>	<u>C</u>
Parking Garage, Public	§ 102	<u>C</u>	<u>C</u>	<u>C</u>
Parking Lot, Private	§§ 102, 142, 156	<u>C</u>	<u>C</u>	<u>C</u>
Parking Lot, Public	§§ 102, 142, 156	<u>C</u>	<u>C</u>	<u>C</u>
Service, Motor Vehicle Tow	<u>§ 102</u>	<u>NP</u>	<u>NP</u>	<u>NP</u>
<u>Service, Parcel</u> <u>Delivery</u>	<u>§ 102</u>	<u>NP</u>	<u>NP</u>	<u>NP</u>
<u>Vehicle Storage</u> <u>Garage</u>	§ 102	<u>NP</u>	<u>NP</u>	<u>NP</u>
Vehicle Storage Lot	§ 102	<u>NP</u>	<u>NP</u>	<u>NP</u>
Entertainment, Arts a	nd Recreation Use Cate	gory		
Entertainment, Arts and Recreation Uses*	§ 102	<u>NP</u>	<u>NP</u>	<u>NP</u>
Arts Activities	§ 102	<u>NP</u>	<u>NP</u>	<u>NP</u>
Entertainment, General	§ 102	<u>P</u>	<u>P</u>	<u>NP</u>
Entertainment, Nighttime	§ 102	<u>P</u>	<u>P</u>	<u>NP</u>
Movie Theater	§§ 102, 202.4	<u>P</u>	<u>P</u>	<u>NP</u>
Open Recreation Area	<u>§ 102</u>	<u>C</u>	<u>C</u>	<u>C</u>
Passive Outdoor Recreation	<u>§ 102</u>	<u>C</u>	<u>C</u>	<u>C</u>
Industrial Use Category				
<u>Industrial Uses</u>	§ 102	<u>NP</u>	<u>NP</u>	<u>NP</u>
Institutional Use Cate	gory			
Institutional Uses*	<u>§ 102</u>	<u>P</u>	<u>P</u>	<u>P</u>
<u>Hospital</u>	<u>§ 102</u>	<u>C</u>	<u>C</u>	<u>C</u>

<u> </u>	T			
Job Training	<u>§ 102</u>	<u>P</u>	<u>P</u>	<u>P</u>
Medical Cannabis Dispensary**	§§ 102, 202.2(e)	<u>DR</u>	<u>DR</u>	<u>NP</u>
Public Facilities	<u>§ 102</u>	<u>C</u>	<u>C</u>	<u>C</u>
Sales and Service Use	. Category			
Retail Sales and Service Uses*	§§ 102, 202.3	<u>P</u>	<u>P</u>	<u>P</u>
<u>Adult Business</u>	<u>§ 102</u>	<u>C</u>	<u>C</u>	<u>NP</u>
Animal Hospital	<u>§ 102</u>	<u>C</u>	<u>C</u>	<u>NP</u>
<u>Bar</u>	§§ 102, 202.2(a)	<u>P</u>	<u>P</u>	<u>NP</u>
Cannabis Retail	§§ 102, 202.2(a)	<u>C</u>	<u>C</u>	<u>NP</u>
Flexible Retail	<u>§ 102</u>	<u>NP(6)</u>	<u>NP</u>	<u>NP</u>
<u>Hotel</u>	<u>§ 102</u>	<u>C</u> .	<u>C</u>	<u>C</u>
<u>Kennel</u>	<u>§ 102</u>	<u>C</u>	<u>C</u>	<u>NP</u>
<u>Liquor Store</u>	<u>§ 102</u>	<u>NP</u>	<u>NP</u>	<u>NP</u>
Massage Establishment	§ 102, 303(o)	<u>C</u>	<u>C</u>	<u>NP</u>
Massage, Foot/Chair	<u>§ 102</u>	<u>P</u>	<u>C</u>	<u>NP</u>
Mortuary	§ 102	<u>C</u>	<u>C</u>	<u>C</u>
<u>Motel</u>	§§ 102, 202.2(a)	<u>NP</u>	<u>NP</u>	<u>NP</u>
<u>Restaurant</u>	§§ 102, 202.2(a)	<u>P</u>	<u>P</u>	<u>NP</u>
<u>Restaurant, Limited</u>	§§ 102, 202.2(a)	<u>P</u>	<u>P</u>	<u>NP</u>
Retail Sales and Service, General	<u>§ 102</u>	<u>P(3)</u>	<u>P(3)</u>	<u>P</u>
Services, Financial	§ 102	<u>P</u>	<u>P</u>	<u>NP</u>
Services, Fringe Financial	§ 102	<u>P(4)</u>	<u>NP</u>	<u>NP</u>
Services, Limited Financial	§ 102	<u>P</u>	<u>P</u>	<u>NP</u>
Storage, Self	§ 102	<u>C</u>	<u>C</u>	<u>C</u>

			· · · · · · · · · · · · · · · · · · ·	
Tobacco Paraphernalia Establishment	<u>§ 102</u>	<u>C</u>	<u>NP</u>	<u>NP</u>
<u>Trade Shop</u>	§ 102	<u>P</u>	<u>C</u>	<u>C</u>
Non-Retail Sales and Service*	<u>§ 102</u>	<u>NP</u>	<u>NP</u>	<u>NP</u>
Design Professional	§ 102	<u>P</u>	<u>P</u>	<u>P</u>
Service, Non-Retail Professional	<u>§ 102</u>	<u>C</u>	Ċ	<u>C</u>
Storage, Commercial	<u>§ 102</u>	<u>C</u>	<u>C</u>	<u>C</u>
<u>Trade Office</u>	§ 102	<u>P</u>	<u>P</u>	<u>P</u>
Utility and Infrastruct	Utility and Infrastructure Use Category			
Utility and Infrastructure*	<u>§ 102</u>	<u>C(5)</u>	<u>C(5)</u>	<u>C(5)</u>
Power Plant	<u>§ 102</u>	<u>NP</u>	<u>NP</u>	<u>NP</u>
Public Utilities Yard	§ 102	<u>NP</u>	<u>NP</u>	<u>NP</u>

* Not listed below

(1) Additional 5 feet for NC-3 parcels zoned 40' or 50' with an Active Use on the ground floor within the following areas: Geary from Masonic Avenue to 28th Avenue, except for parcels on the north side of Geary Boulevard between Palm Avenue and Parker Avenue, see § 263.20.

(2) THIRD FLOOR RESIDENTIAL CONVERSION:

Boundaries: Applicable to the Geary Boulevard NCD

Controls: A Residential Use may be converted to an Institutional Use, other than a Medical Cannabis Dispensary, as a Conditional Use on the third story and above if in addition to the criteria set forth in Section 303, the Commission finds that:

- (a) The structure in which the Residential Use is to be converted has been found eligible for listing on the National Register of Historic Places;
 - (b) The proposed use is to be operated by a nonprofit public benefit corporation; and (c) No legally residing residential tenants will be displaced.
- (3) GEARY BOULEVARD FORMULA RETAIL PET SUPPLY STORE AND FORMULA RETAIL EATING AND DRINKING SUBDISTRICT: Applicable only for the portion of the Geary Boulevard NCD between 14th and 28th Avenues as mapped on Sectional Maps 3 SU and 4 SU. Formula Retail pet supply stores and formula retail eating and drinking uses are NP.

- (4) FRINGE FINANCIAL SERVICE RESTRICTED USE DISTRICT. Fringe Financial Services are NP within any FFSRUD and its one-quarter mile buffer pursuant to Section 249.35. Outside any FFSRUD and its one-quarter mile buffer, Fringe Financial Services are P subject to the restrictions set forth in Section 249.35(c)(3).
 - (5) C if a Macro WTS Facility; P if a Micro WTS Facility.
 - (6) P in the geographic area described as Flexible Retail Zones in Section 202.9.
 - (7) C in the geographic area described as Flexible Retail Zones in Section 202.9.

SEC. 740. MISSION BERNAL NEIGHBORHOOD COMMERCIAL DISTRICT.

The Mission Bernal Neighborhood Commercial District is located along Mission Street between

Cesar Chavez and Randall Streets. It is a linear district located along a heavily trafficked thoroughfare

which also serves as a major transit route. In addition to providing convenience goods and services to

the surrounding neighborhood, the District offers a wide variety of comparison and specialty goods

and services to a population greater than the immediate neighborhood.

The building standards permit moderately large commercial uses and buildings. Rear yards are protected at residential levels.

A diversified commercial environment is encouraged for the District, and a wide variety of uses are permitted with special emphasis on neighborhood-serving businesses. Eating and drinking, entertainment, financial service, and certain auto uses generally are permitted with certain limitations at the first and second stories. Other retail businesses, personal services, and offices are permitted at all stories of new buildings. Limited storage and administrative service activities are permitted with some restrictions.

Housing development in new buildings is encouraged above the second story. Existing residential units are protected by limitations on demolitions and upper-story conversions. Accessory Dwelling Units are permitted within the District pursuant to Sections 207(c)(4) and 207(c)(6) of this Code.

<u>Table 740. MISSION BERNAL NEIGHBORHOOD COMMERCIAL DISTRICT</u> <u>ZONING CONTROL TABLE</u>

		<u>Mission Bernal NCD</u>
Zoning Category	§ References	<u>Controls</u>
BUILDING STANDARDS		

-				
Massing and Setbacks	Massing and Setbacks			
Height and Bulk Limits	§§ 102, 105, 106, 250–252, 260, 261.1, 270, 271. See also Height and Bulk District Maps	Varies, but generally 40-X. See Height and Bulk Map Sheets HT07and HT11 for more information. Height sculpting required on Alleys per § 261.1.		
5 Foot Height Bonus for Active Ground Floor Uses	§ 263.20	P in some districts		
<u>Rear Yard</u>	§§ 130, 134, 134(a)(e), 136	Required at the lowest Story containing a Dwelling Unit, and at each succeeding level or Story of the Building: 25% of lot depth, but in no case less than 15 feet. (6)		
Front Setback and Side Yard	§§ 131, 132, 133	Not Required.		
Street Frontage and Pu	blic Realm			
Streetscape and Pedestrian Improvements	§ 138.1	<u>Required</u>		
Street Frontage Requirements	<u>§ 145.1</u>	Required; controls apply to above-grade parking setbacks, parking and loading entrances, active uses, ground floor ceiling height, street-facing ground-level spaces, transparency and fenestration, and gates, railings, and grillwork. Exceptions permitted for historic buildings.		
Ground Floor Commercial	§ 145.4	Required on some streets, see § 145.4 for specific districts.		

Vehicular Access Restrictions	§ 155(r)	Restricted on some streets, see § 155(r) for specific districts
Miscellaneous		
Lot Size (Per Development)	§ 102, 121.1	P up to 9,999 square feet; C 10,000 square feet and above
Planned Unit Development	§ 304	<u>C</u>
<u>Awning</u>	§§ 102, 136	<u>P</u>
Canopy or Marquee	§§ 102, 136	<u>P</u>
<u>Signs</u>	§§ 262, 602-604, 607, 608, 609	As permitted by § 607.1
General Advertising Signs	§§ 262, 602,604, 608, 609, 610, 611	<u>NP</u>
Design Guidelines	General Plan Commerce and Industry Element	Subject to the Urban Design Guidelines

Zoning Category	§ References	<u>Controls</u>
RESIDENTIAL STANDARDS AND USES		
Development Standards		
Usable Open Space [Per Dwelling Unit]	§§ 135, 136	80 square feet per unit if private, or 100 square feet per unit if common
Off-Street Parking Requirements	§§ 145.1, 150, 151, 153 - 156, 161, 166, 204.5	No car parking required. Maximum permitted per § 151. Bike parking required per § 155.2. If car parking is provided, car share spaces are required when a project has 50 units or more per § 166.
Dwelling Unit Mix	§§ 207.6, 207.7	Not required
Use Characteristics		
Single Room Occupancy	§ 102	<u>P</u>
Student Housing	§ 102	<u>P</u>
Residential Uses		Controls by Story

		<u>1st</u>	<u>2nd</u>	<u>3rd+</u>
<u>Residential Uses</u>	§ 102	<u>P</u>	<u>P</u>	<u>P</u>
Accessory Dwelling Unit Density	§§ 102, 207(c)(4), 207(c)(6)	P per Planning (207(c)(6).	Code Sections 207((c)(4) and
Dwelling Unit Density	§§ 102, 207		ruare foot lot area, nearest Residentia ater.	
Group Housing Density	<u>§ 208</u>		10 square foot lot of the lot of	
Homeless Shelter Density	§§ 102, 208	Density limits re	gulated by the Adm	ninistrative Code
Senior Housing Density	§§ 102, 202.2(f), 207	otherwise permit district and meet 202.2(f)(1). C up Units otherwise district and meet	number of Dwelling ted as a Principal ting all the required to twice the number permitted as a Principal requirement for § 202.2(f)(1)	Use in the ments of § er of Dwelling acipal Use in the ts of §
T CD III TI		Controls by Story		
Loss of Dwelling Units		<u>1st</u>	<u>2nd</u>	<u>3rd+</u>
Residential Conversion	§ 317	<u>C</u>	<u>C</u>	<u>C(1)</u>
Residential Demolition and Merger	<u>§ 317</u>	<u>C</u>	<u>C</u>	<u>C</u>

Zoning Category	§ References	<u>Controls</u>	
NON-RESIDENTIAL STANDARDS			
Development Standa	Development Standards		
Floor Area Ratio	§§ 102, 123, 124	3.6 to 1	

	T	Τ		
<u>Use Size</u>	§§ 102, 121.2	<u>P up to 5,999 sq</u> <u>above</u>	nuare feet; C 6,000 s	equare feet and
Off-Street Parking Requirements	§§ 145.1, 150, 151, 153 - 156, 161, 166, 204.5	151. Bike parkir	required. Maximum ng required per Sect quired when a proje paces per § 166.	ion 155.2. Car
Off-Street Freight Loading	§§ 150, 152, 153 - 155, 161, 204.5]	f Gross Floor Area (eet. Exceptions perm	
Commercial Use Chara	<u>cteristics</u>			
Drive-up Facility	§ 102	<u>NP</u>		
Formula Retail	§§ 102, 303.1	<u>C</u>		
Hours of Operation	<u>§ 102</u>	<u>No limit</u>		
<u>Maritime Use</u>	§ 102	<u>NP</u>		
<u>Open Air Sales</u>	§§ 102, 703(b)	See § 703(b)		
Outdoor Activity Area	§§ 102, 145.2(a)	P if located in front; C if located elsewhere		<u>ewhere</u>
Walk-up Facility	§ 102	<u>P</u>		
NON DECIDENTIAL I	TCEC	Controls by Story		
NON-RESIDENTIAL U	<u> DBES</u>	<u>1st</u>	<u>2nd</u>	<u>3rd+</u>
Agricultural Use Catego	or <u>y</u>			
Agriculture, Industrial	§§ 102, 202.2(c)	<u>NP</u>	<u>NP</u>	<u>NP</u>
Agriculture, Large Scale Urban	§§ 102, 202.2(c)	<u>C</u>	<u>C</u>	<u>C</u>
Agriculture, Neighborhood	§§ 102, 202.2(c)	<u>P</u>	<u>P</u>	<u>P</u>
Automotive Use Categor	Ľ			
Automotive Uses*	§§ 102, 187.1, 202.2(b), 202.5	<u>C</u>	<u>NP</u>	<u>NP</u>
Automotive Repair	<u>§ 102</u>	<u>C</u>	<u>C</u>	<u>NP</u>
Parking Garage, Private	<u>§ 102</u>	<u>C</u>	<u>C</u>	<u>C</u>

Parking Garage,	§ 102	<u>C</u>	<u>C</u>	<u>C</u>
Public Parking Lot, Private		<u>C</u>	<u>C</u>	<u>C</u>
	§§ 102, 142, 156			· · · · · · · · · · · · · · · · · · ·
Parking Lot, Public	§§ 102, 142, 156	<u>C</u>	<u>C</u>	<u>C</u>
<u>Service, Motor</u> <u>Vehicle Tow</u>	<u>§ 102</u>	<u>NP</u>	<u>NP</u>	<u>NP</u>
Service, Parcel Delivery	<u>§ 102</u>	<u>NP</u>	<u>NP</u>	<u>NP</u>
<u>Vehicle Storage</u> <u>Garage</u>	<u>§ 102</u>	<u>NP</u>	<u>NP</u>	<u>NP</u>
<u>Vehicle Storage Lot</u>	§ 102	<u>NP</u>	<u>NP</u>	<u>NP</u>
Entertainment, Arts and	l Recreation Use Catego	<u>ry</u>		
Entertainment, Arts and Recreation Uses*	§ 102	<u>NP</u>	<u>NP</u>	<u>NP</u>
Arts Activities	§ 102	<u>NP</u>	<u>NP</u>	<u>NP</u>
Entertainment, General	§ 102	<u>P</u>	<u>P</u>	<u>NP</u>
Entertainment, Nighttime	§ 102	<u>P</u>	<u>P</u>	<u>NP</u>
Movie Theater	§§ 102, 202.4	<u>P</u>	<u>P</u>	<u>NP</u>
Open Recreation Area	§ 102	<u>C</u> .	<u>C</u>	<u>C</u>
<u>Passive Outdoor</u> <u>Recreation</u>	<u>§ 102</u>	<u>C</u>	<u>C</u>	<u>C</u> .
Industrial Use Category				
Industrial Uses	<u>§ 102</u>	<u>NP</u>	<u>NP</u>	<u>NP</u>
Institutional Use Category				
Institutional Uses*	<u>§ 102</u>	<u>P</u>	<u>P</u>	<u>P</u>
<u>Hospital</u>	<u>§ 102</u>	<u>C</u>	<u>C</u>	<u>C</u>
Job Training	<u>§ 102</u>	<u>P</u>	<u>P</u>	<u>P</u>
Medical Cannabis Dispensary**	§§ 102, 202.2(e)	<u>DR</u>	<u>DR</u>	<u>NP</u>

Public Facilities	§ 102	<u>C</u>	<u>C</u>	<u>C</u>	
Sales and Service Use (Sales and Service Use Category				
Retail Sales and Service Uses*	§§ 102, 202.3	<u>P</u>	<u>P</u>	<u>P</u>	
<u>Adult Business</u>	§ 102	<u>C</u>	<u>C</u>	<u>NP</u>	
<u>Animal Hospital</u>	<u>§ 102</u>	<u>C</u>	<u>C</u>	<u>NP</u>	
<u>Bar</u>	§§ 102, 202.2(a)	<u>P(3)</u>	<u>P)</u>	<u>NP</u>	
<u>Cannabis Retail</u>	§§ 102, 202.2(a)	<u>C</u>	<u>C</u>	<u>NP</u>	
Flexible Retail	<u>§ 102</u>	<u>NP(3)</u>	<u>NP</u>	<u>NP</u>	
<u>Hotel</u>	<u>§ 102</u>	<u>C</u>	<u>C</u>	<u>C</u>	
<u>Kennel</u>	§ 102	<u>C</u>	<u>C</u>	<u>NP</u>	
<u>Liquor Store</u>	<u>§ 102</u>	<u>NP</u>	<u>NP</u>	<u>NP</u>	
<u>Massage</u> <u>Establishment</u>	§ 102, 303(o)	<u>C</u>	<u>C</u>	<u>NP</u>	
Massage, Foot/Chair	§ 102	<u>P</u>	<u>C</u>	<u>NP</u>	
<u>Mortuary</u>	§ 102	<u>C</u>	<u>C</u>	<u>C</u>	
<u>Motel</u>	§§ 102, 202.2(a)	<u>NP</u>	<u>NP</u>	<u>NP</u>	
<u>Restaurant</u>	§§ 102, 202.2(a)	<u>P(2)</u>	<u>P(2)</u>	<u>NP</u>	
Restaurant, Limited	§§ 102, 202.2(a)	<u>P(2)</u>	<u>P(2)</u>	<u>NP</u>	
<u>Retail Sales and</u> <u>Service, General</u>	<u>§ 102</u>	<u>P</u>	<u>P</u>	<u>P</u>	
Services, Financial	<u>§ 102</u>	<u>P</u>	<u>P</u>	<u>NP</u>	
<u>Services, Fringe</u> <u>Financial</u>	<u>§ 102</u>	<u>P(3)</u>	<u>NP</u>	<u>NP</u>	
<u>Services, Limited</u> <u>Financial</u>	<u>§ 102</u>	<u>P</u>	<u>P</u>	<u>NP</u>	
Storage, Self	<u>§ 102</u>	<u>C</u>	<u>C</u>	<u>C</u>	
<u>Tobacco</u> <u>Paraphernalia</u> <u>Establishment</u>	<u>§ 102</u>	<u>C</u>	<u>NP</u>	<u>NP</u>	
<u>Trade Shop</u>	<u>§ 102</u>	<u>P</u>	<u>C</u>	<u>C</u>	

Non-Retail Sales and Service*	§ 102	<u>NP</u>	<u>NP</u>	<u>NP</u>
Design Professional	§ 102	<u>P</u>	<u>P</u>	<u>P</u>
<u>Service, Non-Retail</u> <u>Professional</u>	§ 102	<u>C</u>	<u>C</u>	<u>C</u>
Storage, Commercial	<u>§ 102</u>	<u>C</u>	<u>C</u>	<u>C</u>
<u>Trade Office</u>	<u>§ 102</u>	<u>P</u>	<u>P</u>	<u>P</u>
Utility and Infrastructure Use Category				
Utility and Infrastructure*	§ 102	<u>C(2)</u>	<u>C(4)</u>	<u>C(4)</u>
Power Plant	§ 102	<u>NP</u>	<u>NP</u>	<u>NP</u>
Public Utilities Yard	<u>§ 102</u>	<u>NP</u>	<u>NP</u>	<u>NP</u>

* Not listed below

(1) THIRD FLOOR RESIDENTIAL CONVERSION:

Boundaries: Applicable to the Mission Bernal NCD

Controls: A Residential Use may be converted to an Institutional Use, other than a Medical Cannabis Dispensary, as a Conditional Use on the third story and above if in addition to the criteria set forth in Section 303, the Commission finds that:

- (a) The structure in which the Residential Use is to be converted has been found eligible for listing on the National Register of Historic Places;
 - (b) The proposed use is to be operated by a nonprofit public benefit corporation; and
 - (c) No legally residing residential tenants will be displaced.

(2) MISSION STREET FORMULA RETAIL RESTAURANT SUBDISTRICT Boundaries: Generally applicable only for the portion of the Mission Bernal Neighborhood Commercial District between 14th and Randall Streets, as designated on Sectional Map 7SU of the Zoning Map.

Controls: Formula Retail Restaurants and Limited Restaurants are NP.

- (3) FRINGE FINANCIAL SERVICE RESTRICTED USE DISTRICT. Fringe Financial Services are NP within any FFSRUD and its one-quarter mile buffer pursuant to Section 249.35. Outside any FFSRUD and its one-quarter mile buffer, Fringe Financial Services are P subject to the restrictions set forth in Section 249.35(c)(3).
 - (4) C if a Macro WTS Facility; P if a Micro WTS Facility.

SEC. 741. SAN BRUNO AVENUE NEIGHBORHOOD COMMERCIAL DISTRICT.

The San Bruno Avenue Neighborhood Commercial District is located along San Bruno Avenue

between Hale and Olmstead Streets. The District is a small-scale linear shopping street which provides

convenience goods and services to the surrounding neighborhood as well as limited comparison

shopping goods for a wider market.

The San Bruno Avenue District controls provide for mixed-use buildings which approximate or slightly exceed the standard development pattern. Rear yard requirements above the ground story and at residential levels preserve open space corridors of interior blocks.

Most new commercial development is permitted at the ground and second stories.

Neighborhood-serving businesses are strongly encouraged. Eating and drinking and entertainment uses, however, are confined to the ground story. The second story may be used by some retail stores, personal services, and medical, business, and professional offices. Parking and hotels are monitored at all stories. Limits on late-night activity, drive-up facilities, and other automobile uses protect the livability within and around the district, and promote continuous retail frontage.

Housing development in new buildings is encouraged above the ground story. Existing residential units are protected by limitations on demolition and upper-story conversions. Accessory Dwelling Units are permitted within the District pursuant to subsections 207(c)(4) and (c)(6) of this Code.

<u>Table 741. SAN BRUNO AVENUE NEIGHBORHOOD COMMERCIAL DISTRICT</u> <u>ZONING CONTROL TABLE</u>

		San Bruno Avenue NCD
Zoning Category	§ References	<u>Controls</u>
BUILDING STANI	DARDS	
Massing and Setbac	<u>cks</u>	

Height and Bulk Limits.	§\$ 102, 105, 106, 250— 252, 260, 261.1, 270, 271. See also Height and Bulk District Maps	Varies, but generally 40-X. See Height and Bulk Map Sheet HT10 for more information. Height sculpting required on Alleys per § 261.1.
5 Foot Height Bonus for Active Ground Floor Uses	<u>§ 263.20</u>	<u>P</u> ~
Rear Yard	§§ 130, 134, 134(a)(e), 136	Required at the Second Story and at each succeeding level or Story of the building, and at the First Story if it contains a Dwelling Unit: 25% of lot depth, but in no case less than 15 feet
Front Setback and Side Yard	§§ 130, 131, 132, 133	Not Required.
Street Frontage and P	ublic Realm	
Streetscape and Pedestrian Improvements	§ 138.1	<u>Required</u>
Street Frontage Requirements	<u>§ 145.1</u>	Required; controls apply to above-grade parking setbacks, parking and loading entrances, active uses, ground floor ceiling height, street-facing ground-level spaces, transparency and fenestration, and gates, railings, and grillwork. Exceptions permitted for historic buildings.
Ground Floor Commercial	§ 145.4	Required on some streets, see § 145.4 for specific districts.
Vehicular Access Restrictions	§ 155(r)	Restricted on some streets, see § 155(r) for specific districts
<u>Miscellaneous</u>		
Lot Size (Per Development)	§§ 102, 121.1	P up to 9,999 square feet; C 10,000 square feet and above
<u>Planned Unit</u> <u>Development</u>	<u>§ 304</u>	<u>C</u>
Awning, Canopy or Marquee	<u>§ 136.1</u>	<u>P</u>
<u>Signs</u>	§§ 262, 602-604, 607, 607.1, 608, 609	As permitted by § 607.1

General Advertising Signs	§§ 262, 602,604, 608, 609, 610, 611	<u>NP</u>
Design Guidelines	General Plan Commerce and Industry Element	Subject to the Urban Design Guidelines

Zoning Category	§ References	<u>Controls</u>
RESIDENTIAL STAI	RESIDENTIAL STANDARDS AND USES	

Development Standards				
Usable Open Space [Per Dwelling Unit]	§§ 135, 136	100 square fee feet per unit if	et per unit if private, c common	or 133 square
Off-Street Parking Requirements	§§ 145.1, 150, 151, 153 - 156, 161, 166, 204.5	No car parking required. Maximum permitted per § 151. Bike parking required per §155.2. If car parking is provided, car share spaces are required when a project has 50 units or more per §166.		
<u>Dwelling Unit Mix</u>	§§ 207.6, 207.7	Not required		
<u>Use Characteristics</u>				
Single Room Occupancy	§ 102	<u>P</u>		
Student Housing	§ 102	<u>P</u>		
Residential Uses		Controls by Story		
		<u>1st</u>	<u>2nd</u>	<u>3rd+</u>
<u>Residential Uses</u>	§ 102	<u>P</u>	<u>P</u>	<u>P</u>
Accessory Dwelling Unit Density	§§102, 207(c)(4), 207(c)(6)	<u>P per Planning</u> 207(c)(6).	g Code Sections 207(<u>'c)(4) and</u>
Dwelling Unit Density	§§ 102, 207	1 unit per 800 square foot lot area, or the density permitted in the nearest Residential District, whichever is greater.		

Group Housing Density	<u>§ 208</u>	density permit	· 275 square foot lot ted in the nearest Re never is greater.	
Homeless Shelter Density	§§ 102, 208	Density limits Code	regulated by the Adn	<u>iinistrative</u>
Senior Housing Density	<u>§§ 102, 202.2(f), 207</u>	P up to twice the number of Dwelling Units otherwise permitted as a Principal Use in the district and meeting all the requirements of § 202.2(f)(1). C up to twice the number of Dwelling Units otherwise permitted as a Principal Use in the district and meeting all requirements of § 202.2(f)(1), except for § 202.2(f)(1)(D)(iv), related to location.		Use in the ments of § er of Dwelling ncipal Use in ments of §
Loss of Dwelling Units		Controls by Story		
		<u>1st</u>	<u>2nd</u>	<u>3rd+</u>
Residential Conversion	<u>§ 317</u>	<u>C</u>	<u>C</u>	<u>NP</u>
Residential Demolition and Merger	§ 317	<u>C</u>	<u>C</u>	<u>C</u>

\underline{z}	oning Category	<u>§ References</u>	<u>Controls</u>	
Δ	NON-RESIDENTIAL STANDARDS AND USES			

Development Standards		
Floor Area Ratio	§§ 102, 123, 124	2.5 to 1
<u>Use Size</u>	§§ 102, 121.2	P up to 3,999 square feet; C 4,000 square feet and above
<u>Off-Street Parking</u> <u>Requirements</u>	§§ 145.1, 150, 151, 153 - 156, 161, 166, 204.5	No car parking. Maximum permitted per § 151. Bike parking required per Section 155.2. Car share spaces required when a project has 25 or more parking spaces per § 166.
Off-Street Freight Loading	§§ 150, 152, 153 - 155, 161, 204.5	None required if Gross Floor Area is less than 10,000 square feet. Exceptions permitted per §§ 155 and 161.
Commercial Use Charac	teristics	

<u>Drive-up Facility</u>	<u>§ 102</u>	<u>NP</u>		
Formula Retail	§§ 102, 303.1	<u>C</u>		
Hours of Operation	§ 102	<u>P 6 a.m 2 a.m</u>	а.; С 2 а.т 6 а.т	•
Maritime Use	§ 102	<u>NP</u>		
<u>Öpen Air Sales</u>	§§ 102, 703(b)	See § 703(b)		
Outdoor Activity Area	§§ 102, 145.2	P if located in f	ront; C if located e	lsewher <u>e</u>
Walk-up Facility	§ 102	<u>P</u>		
			Controls by Story	
NON-RESIDENTIAL U	/ <u>SES</u>	<u>1st</u>	<u>2nd</u>	<u>3rd+</u>
Agricultural Use Catego	<u>ory</u>			
Agriculture, Industrial	§§ 102, 202.2(c)	<u>NP</u>	<u>NP</u>	<u>NP</u>
Agriculture, Large Scale Urban	§§ 102, 202.2(c)	<u>C</u>	<u>C</u>	<u>C</u>
Agriculture, Neighborhood	§§ 102, 202.2(c)	<u>P</u>	<u>P</u>	<u>P</u>
Automotive Use Categor	<u>עי</u>	· ·		
Automotive Uses*	§ 102	<u>NP</u>	<u>NP</u>	<u>NP</u>
Automotive Repair	§ 102	<u>C</u>	<u>NP</u>	<u>NP</u>
Automotive Service Station	§§ 102, 202.2(b)	<u>C</u>	<u>NP</u>	<u>NP</u>
Gas Station	§§ 102, 187.1, 202.2(b)	<u>C</u>	<u>NP</u>	<u>NP</u>
Parking Garage, Private	§ 102	<u>C</u>	<u>C</u>	<u>C</u>
Parking Garage, Public	§ 102	<u>C</u>	<u>C</u>	<u>C</u>
Parking Lot, Private	§§ 102, 142, 156	<u>C</u>	<u>C</u>	<u>C</u>
Parking Lot, Public	§§ 102, 142, 156	<u>C</u>	<u>C</u>	<u>C</u>
Entertainment, Arts and	Recreation Use Catego	<u>rv</u>		
				

	4		<u></u>	
Entertainment, Arts and Recreation Uses*	<u>§ 102</u>	<u>NP</u>	<u>NP</u>	<u>NP</u>
Arts Activities	§ 102	<u>NP</u>	<u>NP</u>	<u>NP</u>
Entertainment, General	<u>§ 102</u>	<u>P</u>	<u>NP</u>	<u>NP</u>
Entertainment, Nighttime	§ 102	<u>P</u>	<u>NP</u>	<u>NP</u>
Movie Theater	§§ 102, 202.4	<u>P</u>	<u>NP</u>	<u>NP</u>
Open Recreation Area	<u>§ 102</u>	<u>C</u>	<u>C</u>	<u>C</u>
Passive Outdoor Recreation	<u>§ 102</u>	<u>C</u>	<u>C</u>	<u>C</u>
Industrial Use Category				
Industrial Uses	§ 102, 202.2(d)	<u>NP</u>	<u>NP</u>	<u>NP</u>
Institutional Use Categor	ry			
Institutional Uses*	§ 102	<u>P</u>	<u>C</u>	<u>C</u>
Child Care Facility	§ 102	<u>P</u>	<u>P</u>	<u>P</u>
<u>Hospital</u>	§ 102	<u>NP</u>	<u>NP</u>	<u>NP</u>
<u>Medical Cannabis</u> <u>Dispensary**</u>	§§ 102, 202.2(e)	<u>DR</u>	<u>DR</u>	<u>NP</u>
Public Facilities	§ 102	<u>C</u>	<u>C</u>	<u>C</u>
<u>Residential Care</u> <u>Facility</u>	<u>§ 102</u>	<u>P</u>	<u>P</u>	<u>P</u>
Sales and Service Use Ca	<u>itegory</u>			
Retail Sales and Service Uses*	§ 102	<u>P</u>	<u>P</u>	<u>NP</u>
<u>Adult Business</u>	<u>§ 102</u>	<u>NP</u>	<u>NP</u>	<u>NP</u>
Animal Hospital	<u>§ 102</u>	<u>C</u>	<u>NP</u>	<u>NP</u>
<u>Bar</u>	§§ 102, 202.2(a)	<u>P</u>	<u>NP</u>	<u>NP</u>
Cannabis Retail	§§ 102, 202.2(a)	<u>C</u>	<u>C</u>	<u>NP</u>
Flexible Retail	<u>§ 102</u>	<u>NP</u>	<u>NP</u>	<u>NP</u>
<u>Hotel</u>	<u>§ 102</u>	<u>C</u>	<u>C</u>	<u>C</u>

<u>Kennel</u>	§ 102	<u>C</u>	<u>NP</u>	<u>NP</u>	
<u>Liquor Store</u>	§ 102	<u>P</u>	<u>NP</u>	<u>NP</u>	
Massage Establishment	<u>§ 102</u>	<u>C</u>	<u>NP</u>	<u>NP</u>	
Massage, Foot/Chair	§ 102	<u>P</u>	<u>NP</u>	<u>NP</u>	
<u>Mortuary</u>	§ 102	<u>NP</u>	<u>NP</u>	<u>NP</u>	
<u>Motel</u>	§§ 102, 202.2(a)	<u>NP</u>	<u>NP</u>	<u>NP</u>	
Restaurant	§§ 102, 202.2(a)	<u>P</u>	<u>NP</u>	<u>NP</u>	
Restaurant, Limited	§§ 102, 202.2(a)	<u>P</u>	<u>NP</u>	<u>NP</u>	
Services, Financial	§ 102	<u>P</u>	<u>C</u>	<u>NP</u>	
<u>Services, Fringe</u> <u>Financial</u>	§ 102	<u>P(1)</u>	<u>NP</u>	<u>NP</u>	
<u>Services, Limited</u> <u>Financial</u>	§ 102	<u>P</u>	<u>NP</u>	<u>NP</u>	
Storage, Self	<u>§ 102</u>	<u>NP</u>	<u>NP</u>	<u>NP</u>	
Tobacco Paraphernalia Establishment	§ 102	<u>C</u>	<u>NP</u>	<u>NP</u>	
Trade Shop	§ 102	<u>P</u>	<u>C</u>	<u>NP</u>	
Non-Retail Sales and Service*	§ 102	<u>NP</u>	<u>NP</u>	<u>NP</u>	
Design Professional	§ 102	<u>P</u>	<u>P</u>	<u>NP</u>	
Trade Office	§ 102	<u>P</u>	<u>P</u>	<u>NP</u>	
Utility and Infrastructure Use Category					
Utility and Infrastructure*	<u>§ 102</u>	<u>C(2)</u>	<u>C(2)</u>	<u>C(2)</u>	
Power Plant	§ 102	<u>NP</u>	<u>NP</u>	<u>NP</u>	
Public Utilities Yard	<u>§ 102</u>	<u>NP</u>	<u>NP</u>	<u>NP</u>	

^{*} Not listed below

(1) FRINGE FINANCIAL SERVICE RESTRICTED USE DISTRICT. Fringe Financial Services are NP within any FFSRUD and its one-quarter mile buffer pursuant to Section 249.35. Outside any FFSRUD and its one-quarter mile buffer, Fringe Financial Services are P subject to the restrictions set forth in Section 249.35(c)(3).

(2) C if a Macro WTS Facility; P if a Micro WTS Facility.

SEC. 742. COLE VALLEY NEIGHBORHOOD COMMERCIAL DISTRICT.

The Cole Valley Neighborhood Commercial District is located along Cole Street from

Frederick to Grattan Streets and includes some parcels north of Carl Street and south of Parnassus. It

is a local shopping district with a mix of retail uses in a residential neighborhood that is near a transit

line.

Building controls for the Cole Valley Neighborhood Commercial District promote low-intensity development which is compatible with the existing scale and character of the area. Commercial development is limited to one story. Rear yard requirements at all levels preserve existing backyard space.

Commercial use provisions encourage the full range of neighborhood-serving convenience retail sales and services at the first story provided that the use size generally is limited to 3,000 square feet. However, commercial uses and features which could impact residential livability are prohibited, such as auto uses, financial services, general advertising signs, drive-up facilities, hotels, and latenight activity; eating and drinking establishments are restricted, depending upon the intensity of such uses in nearby commercial districts.

Housing development in new buildings is encouraged above the ground story. Existing residential units are protected by prohibitions of conversions above the ground story and limitations on demolitions. Accessory Dwelling Units are permitted within the District pursuant to Sections 207(c)(4) and 207(c)(6) of this Code.

Table 742. COLE VALLEY NEIGHBORHOOD COMMERCIAL DISTRICT ZONING CONTROL TABLE

		Cole Valley NCD	
		<u>Controls</u>	
BUILDING STANDA	<u>RDS</u>		
Massing and Setbacks			
<u>Height and Bulk</u> <u>Limits.</u>	§§ 102, 105, 106, 250– 252, 260, 261.1, 270, 271. See also Height and Bulk District Maps	Varies, but generally 40-X. See Height and Bulk Map Sheet HT06 for more information. Height sculpting required on Alleys per § 261.1.	
5 Foot Height Bonus for Active Ground Floor Uses	<u>§ 263.20</u>	P in some districts	
<u>Rear Yard</u>	§§ 130, 134, 134(a)(e), 136	Required at grade level and at each succeeding level or Story: 25% of lot depth, but in no case less than 15 feet	
Front Setback and Side Yard	§§ 130, 131, 132, 133	Not Required.	
Street Frontage and Pu	ublic Realm		
Streetscape and Pedestrian Improvements	<u>§ 138.1</u>	<u>Required</u>	
Street Frontage Requirements	<u>§ 145.1</u>	Required; controls apply to above-grade parking setbacks, parking and loading entrances, active uses, ground floor ceiling height, street-facing ground-level spaces, transparency and fenestration, and gates, railings, and grillwork. Exceptions permitted for historic buildings.	
<u>Ground Floor</u> <u>Commercial</u>	<u>§ 145.4</u>	Required on some streets, see § 145.4 for specific districts.	
<u>Vehicular Access</u> <u>Restrictions</u>	§ 155(r)	Restricted on some streets, see § 155(r) for specific districts	
<u>Miscellaneous</u>			
<u>Lot Size (Per</u> <u>Development)</u>	§§ 102, 121.1	P up to 4,999 square feet; C 5,000 square feet and above	

Planned Unit Development	<u>§ 304</u>	<u>C</u>
<u>Awning</u>	§ 136.1	<u>P</u>
Canopy or Marquee	§ 136.1	<u>NP</u>
<u>Signs</u>	§§ 262, 602-604, 607, 607.1, 608, 609	As permitted by § 607.1
General Advertising Signs	§§ 262, 602,604, 608, 609, 610, 611	<u>NP</u>
<u>Design Guidelines</u>	General Plan Commerce and Industry Element	Subject to the Urban Design Guidelines

Zoning Category	§ References		<u>Controls</u>	
RESIDENTIAL STAN	DARDS AND USES			
Development Standard	<u>'s</u>			
Usable Open Space [Per Dwelling Unit]	§§ 135, 136	, -	feet per unit if priv it if common	ate, or 133 square
Off-Street Parking Requirements	§§ 145.1, 150, 151, 153 - 156, 161, 166, 204.5	No car parking required. Maximum permitted per § 151.1. Bike parking required per §155.2. car parking is provided, car share spaces are required when a project has 50 units or more per §166.		ired per §155.2. If pare spaces are
Dwelling Unit Mix	§§ 207.6, 207.7	Not required		
Use Characteristics	,			
Single Room Occupancy	§ 102	<u>P</u>		
Student Housing	§ 102	<u>P</u>		
Residential Uses		Controls by Story		
	·	<u>1st</u>	<u>2nd</u>	<u>3rd+</u>
<u>Residential Uses</u>	§ 102	<u>P</u>	<u>P</u>	<u>P</u>
Accessory Dwelling Unit Density	§§102, 207(c)(4), 207(c)(6)	<u>P per Plan.</u> 207(c)(6).	ning Code Sections	207(c)(4) and

Dwelling Unit Density	§§ 102, 207	density per	800 square foot lot o mitted in the neares hichever is greater.	
Group Housing Density	<u>§ 208</u>	density per	1 bedroom per 275 square foot lot area, or the density permitted in the nearest Residential District, whichever is greater.	
<u>Homeless Shelters</u> <u>Density</u>	§§ 102, 208	<u>Density lin</u> <u>Code</u>	nits regulated by the	<u>Administrative</u>
Senior Housing Density	§§ 102, 202.2(f), 207	P up to twice the number of Dwelling Units otherwise permitted as a Principal Use in the district and meeting all the requirements of § 202.2(f)(1). C up to twice the number of Dwelling Units otherwise permitted as a Principal Use in the district and meeting all requirements of § 202.2(f)(1), except for § 202.2(f)(1)(D)(iv), related to location.		ripal Use in the nuirements of § number of nitted as a neeting all except for §
Loss of Dwelling Units		Controls by Story		
		<u>1st</u>	<u>2nd</u>	<u>3rd+</u>
Residential Conversion	§ 317	<u>C</u>	<u>NP</u>	<u>NP</u>
Residential Demolition and Merger	§ 317	<u>C</u>	<u>C</u>	<u>C</u>

Zoning Category	§ References	<u>Controls</u>	
NON-RESIDENTIAL STANDARDS			

Development Standards						
Floor Area Ratio	§§ 102 , 123, 124	1.8 to 1				
<u>Use Size</u>	<u>§ 102</u>	P up to 2,999 square feet; C 3,000 square feet and above				
Off-Street Parking Requirements	§§ 145.1, 150, 151, 153 - 156, 161, 166, 204.5	No car parking required. Maximum permitted per § 151. Bike parking required per Section				

·		155.2. Car share spaces required when a project has 25 or more parking spaces per §166.						
Off-Street Freight Loading	§§ 150, 152, 153 - 155, 161, 204.5	None required if gross floor area is less than 10,000 square feet. Exceptions permitted per §§ 155 and 161.						
Commercial Use Characteristics								
Drive-up Facility	§ 102	<u>NP</u>						
Formula Retail	§§ 102, 303.1	<u>C</u>						
Hours of Operation	§ 102	P 6 a.m 11]	<u>P 6 a.m 11 p.m.; C 11 p.m 2 a.m.</u>					
Maritime Use	§ 102	<u>NP</u>						
Open Air Sales	§§ 102, 703(b)	See § 703(b)						
Outdoor Activity Area	§ 102, 145.2	P if located in front of building; C if located elsewhere						
Walk-up Facility	§ 102	<u>P</u>	<u>P</u>					
MOM DECIDENTIAL	rana		Controls by Story					
NON-RESIDENTIAL	<u>USES</u>	<u>1st</u>	<u>2nd</u>	<u>3rd+</u>				
Agricultural Use Categ	gory							
Agriculture, Industrial	§§ 102, 202.2(c)	<u>NP</u>	<u>NP</u>	<u>NP</u>				
Agriculture, Large Scale Urban	§§ 102, 202.2(c)	<u>C</u>	<u>C</u>	<u>C</u>				
Agriculture, Neighborhood	§§ 102, 202.2(c)	<u>P</u>	<u>P</u>	<u>P</u>				
Automotive Use Category								
Automotive Uses*	§ 102	<u>NP</u>	<u>NP</u>	<u>NP</u>				
Parking Garage, Private	<u>§ 102</u>	<u>C</u>	<u>C</u>	<u>C</u>				
Parking Garage, Public	<u>§ 102</u>	<u>C</u>	<u>NP</u>	<u>NP</u>				
Parking Lot, Private	§§ 102, 142, 156	<u>C</u>	<u>C</u>	<u>C</u>				
Parking Lot, Public	§§ 102, 142, 156	<u>C</u>	<u>NP</u>	<u>NP</u>				

Entertainment, Arts and Recreation Use Category							
Entertainment, Arts and Recreation Uses*	§§ 102, 202.4	NP NP	<u>NP</u>	<u>NP</u>			
<u>Arts Activities</u>	§ 102	<u>P</u>	<u>C</u> .	<u>C</u>			
Entertainment, General	<u>§ 102</u>	<u>C</u>	<u>NP</u>	<u>NP</u>			
Entertainment, Nighttime	§ 102	<u>C</u>	<u>NP</u>	<u>NP</u>			
Open Recreation Area	<u>§ 102</u>	<u>C</u>	<u>C</u>	<u>C</u>			
Passive Outdoor Recreation	§ 102	<u>C</u>	<u>C</u>	<u>C</u>			
Industrial Use Category							
Industrial Uses	§ 102, 202.2(d)	<u>NP</u>	<u>NP</u>	<u>NP</u>			
Institutional Use Category							
Institutional Uses*	§ 102	<u>P</u>	<u>C</u>	<u>NP</u>			
Child Care Facility	§ 102	<u>P</u>	<u>P</u>	<u>P</u>			
<u>Hospital</u>	§ 102	<u>NP</u>	<u>NP</u>	<u>NP</u>			
Medical Cannabis Dispensary	§§ 102, 202.2(e)	<u>NP</u>	<u>NP</u>	<u>NP</u>			
Public Facilities	§ 102	<u>C</u>	<u>C</u>	<u>C</u> .			
Religious Institution	§ 102	<u>P</u>	<u>C</u>	<u>NP</u>			
<u>Residential Care</u> <u>Facility</u>	<u>§ 102</u>	<u>P</u>	<u>P</u>	<u>P</u>			
Sales and Service Use Category							
Retail Sales and Service Uses*	§ 102	<u>P</u>	<u>NP</u>	<u>NP</u>			
Adult Business	§ 102	<u>NP</u>	<u>NP</u>	<u>NP</u>			
Animal Hospital	§ 102	<u>NP</u>	<u>NP</u>	<u>NP</u>			
<u>Bar</u>	§§ 102, 202.2(a)	<u>P</u>	<u>NP</u>	<u>NP</u>			

Cannabis Retail	§§ 102, 202.2(a)	NP	NP	NP
Flexible Retail	§ 102	$\frac{\overline{P}}{P}$	NP	NP
<u>Gym</u>	§ 102	<u>P</u>	<u>NP</u>	NP
<u>Hotel</u>	§ 102	<u>NP</u>	<u>NP</u>	<u>NP</u>
<u>Kennel</u>	§ 102	<u>NP</u>	<u>NP</u>	<u>NP</u>
Liquor Store	<u>§ 102</u>	· <u>P</u>	<u>NP</u>	<u>NP</u>
Massage Establishment	§ 102	<u>NP</u>	<u>NP</u>	<u>NP</u>
Massage, Foot/Chair	§ 102	<u>NP</u>	<u>NP</u>	<u>NP</u>
<u>Mortuary</u>	§ 102	<u>NP</u>	<u>NP</u>	<u>NP</u>
<u>Motel</u>	§§ 102, 202.2(a)	<u>NP</u>	<u>NP</u>	<u>NP</u>
Services, Financial	<u>§ 102</u>	<u>NP</u>	<u>NP</u>	<u>NP</u>
<u>Services, Fringe</u> <u>Financial</u>	<u>§ 102</u>	<u>NP</u>	<u>NP</u>	<u>NP</u>
Services, Health	<u>§ 102</u>	<u>P</u>	<u>NP</u>	<u>NP</u>
<u>Services,</u> <u>Instructional</u>	§ 102	<u>P</u>	<u>NP</u>	<u>NP</u>
Services, Limited Financial	§ 102	<u>P</u>	<u>NP</u>	<u>NP</u>
Services, Personal	§ 102	<u>P</u>	<u>NP</u>	<u>NP</u>
<u>Services, Retail</u> <u>Professional</u>	<u>§ 102</u>	<u>P</u>	<u>NP</u>	<u>NP</u>
Storage, Self	<u>§ 102</u>	<u>NP</u>	<u>NP</u>	<u>NP</u>
<u>Tobacco</u> <u>Paraphernalia</u> <u>Establishment</u>	§ 102	<u>C</u>	<u>NP</u>	<u>NP</u>
<u>Trade Shop</u>	<u>§ 102</u>	<u>P</u>	<u>NP</u>	<u>NP</u>
Non-Retail Sales and Service*	§ 102	<u>NP</u>	<u>NP</u>	<u>NP</u>
Design Professional	§ 102	<u>P</u> .	<u>NP</u>	<u>NP</u>
<u>Trade Office</u>	§ 102	<u>P</u>	<u>NP</u>	<u>NP</u>

Utility and Infrastructure Use Category					
Utility and Infrastructure*§ 102C(1)C(1)					
Power Plant	<u>§ 102</u>	<u>NP</u>	<u>NP</u>	<u>NP</u>	
Public Utilities Yard	§ 102	<u>NP</u>	<u>NP</u>	<u>NP</u>	

^{*} Not listed below

(1) C if a Macro WTS Facility; P if a Micro WTS Facility.

SEC. 743. LOWER HAIGHT STREET NEIGHBORHOOD COMMERCIAL DISTRICT.

The Lower Haight Street Neighborhood Commercial District is located along Haight Street between Webster and Steiner Streets. The District is a small-scale linear shopping street which provides convenience goods and services to the surrounding neighborhood as well as limited comparison shopping goods for a wider market.

The District controls provide for mixed-use buildings which approximate or slightly exceed the standard development pattern. Rear yard requirements above the ground story and at residential levels preserve open space corridors of interior blocks.

Most new commercial development is permitted at the ground and second stories.

Neighborhood-serving businesses are strongly encouraged. Eating and drinking and entertainment uses, however, are confined to the ground story. The second story may be used by some retail stores, personal services, and medical, business and professional offices. Parking and hotels are monitored at all stories. Limits on late-night activity, drive-up facilities, and other automobile uses protect the livability within and around the District, and promote continuous retail frontage.

Housing development in new buildings is encouraged above the ground story. Existing residential units are protected by limitations on demolition and upper-story conversions. Accessory Dwelling Units are permitted within the District pursuant to Sections 207(c)(4) and 207(c)(6) of this Code.

<u>Table 743. LOWER HAIGHT STREET NEIGHBORHOOD COMMERCIAL DISTRICT</u> <u>ZONING CONTROL TABLE</u>

		.
		Lower Haight Street NCD
Zoning Category	§ References	<u>Controls</u>
BUILDING STANDA	<u>RDS</u>	
Massing and Setbacks		
Height and Bulk Limits.	§§ 102, 105, 106, 250–252, 260, 261.1, 270, 271. See also Height and Bulk District Maps	Varies, but generally 40-X. See Height and Bulk Map Sheet HT07 for more information. Height sculpting required on Alleys per § 261.1.
5 Foot Height Bonus for Active Ground Floor Uses Zoned 40-X or 50-X	<u>§ 263.20</u>	<u>P</u>
<u>Rear Yard</u>	§§ 130, 134, 134(a)(e), 136	Required at the Second Story and at each succeeding level or Story of the building, and at the First Story if it contains a Dwelling Unit: 25% of lot depth, but in no case less than 15 feet
Front Setback and Side Yard	§§ 130, 131, 132, 133	Not Required.
Street Frontage and P	ublic Realm	
Streetscape and Pedestrian Improvements	§ 138.1	<u>Required</u>
Street Frontage Requirements	<u>§ 145.1</u>	Required; controls apply to above-grade parking setbacks, parking and loading entrances, active uses, ground floor ceiling height, street-facing ground-level spaces, transparency and fenestration, and gates, railings, and grillwork. Exceptions permitted for historic buildings.
Ground Floor Commercial	<u>§ 145.4</u>	Required on some streets, see § 145.4 for specific districts.

Vehicular Access Restrictions	§ 155(r)	Restricted on some streets, see § 155(r) for specific districts
<u>Miscellaneous</u>		
Lot Size (Per Development)	§§ 102, 121.1	P up to 9,999 square feet; C 10,000 square feet and above
Planned Unit Development	<u>§ 304</u>	Ċ
Awning, Canopy or Marquee	§ 136.1	<u>P</u>
<u>Signs</u>	§§ 262, 602-604, 607, 607.1, 608, 609	As permitted by § 607.1
<u>General Advertising</u> <u>Signs</u>	§§ 262, 602,604, 608, 609, 610, 611	NP
<u>Design Guidelines</u>	General Plan Commerce and Industry Element	Subject to the Urban Design Guidelines

Zoning Category	§ References	<u>Controls</u>	
RESIDENTIAL STANDARDS AND USES			

<u>Development Standards</u>					
Usable Open Space [Per Dwelling Unit]	§§ 135, 136	100 square feet per unit if private, or 133 square feet per unit if common			
Off-Street Parking Requirements	§§ 145.1, 150, 151, 153 - 156, 161, 166, 204.5	No car parking required. Maximum permitted per § 151. Bike parking required per §155.2. If car parking is provided, car share spaces are required when a project has 50 units or more per §166.			
<u>Dwelling Unit Mix</u>	§§ 207.6, 207.7	Not required			
Use Characteristics					
Single Room Occupancy	<u>§ 102</u>	<u>P</u>			
Student Housing	<u>§ 102</u>	<u>P</u>			

Residential Uses		Controls by Story			
		<u>1st</u> <u>2nd</u> <u>3rd+</u>			
<u>Residential Uses</u>	§ 102	<u>P</u>	<u>P</u>	<u>P</u>	
Accessory Dwelling Unit Density	§§102, 207(c)(4), 207(c)(6)	P per Planning C 207(c)(6).	ode Sections 207	7(c)(4) and	
Dwelling Unit Density	§§ 102, 207	1 unit per 800 squ permitted in the n whichever is grea	<u>earest R</u> esident		
Group Housing Density	<u>§ 208</u>	1 bedroom per 275 square foot lot area, or the density permitted in the nearest Residential District, whichever is greater.			
<u>Homeless Shelter</u> <u>Density</u>	§§ 102, 208	Density limits regulated by the Administrative Code			
Senior Housing Density	§§ 102, 202.2(f), 207	P up to twice the number of Dwelling Units otherwise permitted as a Principal Use in the district and meeting all the requirements of § 202.2(f)(1). C up to twice the number of Dwelling Units otherwise permitted as a Principal Use in the district and meeting all requirements of § 202.2(f)(1), except for § 202.2(f)(1)(D)(iv), related to location.			
Loss of Dwelling Units		Controls by Story			
		<u>1st</u>	<u>2nd</u>	<u>3rd+</u>	
<u>Residential</u> <u>Conversion</u>	<u>§ 317</u>	<u>C</u>	<u>C</u>	<u>NP</u>	
Residential Demolition and Merger	§ 317	<u>C</u>	<u>C</u>	<u>C</u>	

Zoning Category	§ References	<u>Controls</u>
NON-RESIDENTIAL	STANDARDS AND USES	·

Development Standards

Use Size \$\sum_{\sum_{\text{Size}}} \sum_{\sum_{\text{Size}}} \sum_{\text{Size}} \sum_{\text{Size}} \sum_{\text{Dup to 3,999 square feet; C 4,000 square feet}} \frac{P up to 3,999 square feet; C 4,000 square feet}{and above} \frac{Off-Street Parking}{and above} \frac{No car parking. Maximum permitted per \\$ 151.}{Bike parking required per Section 155.2. Car} \frac{share spaces required when a project has 25 or more parking spaces per \\$ 166.}{more parking spaces per \\$ 166.} \text{\text{Off-Street Freight Loading}} \\$\\$\\$\\$\\$\\$\\$\\$\\$\\$\\$\\$\\$\\$\\$\\$\\$\\$\\$	Floor Area Ratio	§§ 102, 123, 124	2.5 to 1		-			
Off-Street Parking Requirements §§ 145.1, 150, 151, 153 - 156, 161, 166, 204.5 Bike parking required per Section 155.2. Car share spaces required when a project has 25 or more parking spaces per § 166. Off-Street Freight Loading §§ 150, 152, 153 - 155, 161, 204.5 None required if Gross Floor Area is less than 10,000 square feet. Exceptions permitted per §§ 155 and 161. Commercial Use Characteristics NP Drive-up Facility § 102 NP Formula Retail § 102, 303.1 C Hours of Operation § 102 NP Maritime Use § 102 NP Open Air Sales §§ 102, 703(b) See § 703(b) Outdoor Activity Area §§ 102, 145.2 P if located in front; C if located elsewhere Walk-up Facility § 102 P NON-RESIDENTIAL USES Ist 2nd 3rd+ Agricultural Use Category Agriculture, Large §\$ 102, 202.2(c) NP NP NP Agriculture, Large §\$ 102, 202.2(c) P P P P Secale Urban \$\$ 102, 202.2(c) P P P P Automotive Use Category <td< td=""><td>·</td><td></td><td colspan="4">P up to 3,999 square feet; C 4,000 square feet</td></td<>	·		P up to 3,999 square feet; C 4,000 square feet					
10,204.5 10,204.5 10,204.5 10,204.5 10,204.5 10,000 square feet. Exceptions permitted per \$\frac{\pi}{8}\$ 155 and 161.		~ ~	Bike parking req share spaces req	Bike parking required per Section 155.2. Car share spaces required when a project has 25 or				
Drive-up Facility § 102 NP Formula Retail §§ 102, 303.1 C Hours of Operation § 102 P 6 a.m 2 a.m.; C 2 a.m 6 a.m. Maritime Use § 102 NP Open Air Sales §§ 102, 703(b) See § 703(b) Outdoor Activity Area §§ 102, 145.2 P if located in front; C if located elsewhere Walk-up Facility § 102 P NON-RESIDENTIAL USES Ist 2nd 3rd+ Agricultural Use Category Agriculture, Industrial §§ 102, 202.2(c) NP NP NP Agriculture, Large Scale Urban §§ 102, 202.2(c) C C C Agriculture, Neighborhood §§ 102, 202.2(c) P P P Automotive Use Category Automotive Uses* § 102 NP NP NP			10,000 square fe					
Formula Retail §§ 102, 303.1 C Hours of Operation § 102 P6 a.m 2 a.m.; C 2 a.m 6 a.m. Maritime Use § 102 NP Open Air Sales §§ 102, 703(b) See § 703(b) Outdoor Activity Area §§ 102, 145.2 P if located in front; C if located elsewhere Walk-up Facility § 102 P NON-RESIDENTIAL USES Ist 2nd 3rd+ Agricultural Use Category Agriculture, Iss §§ 102, 202.2(c) NP NP NP Agriculture, Large Scale Urban §§ 102, 202.2(c) C C C C Agriculture, Neighborhood §§ 102, 202.2(c) P P P P Automotive Use Category Automotive Uses* § 102 NP NP NP NP	Commercial Use Cha	Commercial Use Characteristics						
Hours of Operation \$ 102	Drive-up Facility	§ 102	<u>NP</u>					
Maritime Use § 102 NP Open Air Sales §§ 102, 703(b) See § 703(b) Outdoor Activity Area §§ 102, 145.2 P if located in front; C if located elsewhere Walk-up Facility § 102 P Controls by Story Isi 2nd 3rd+ Agricultural Use Category Agriculture, Ising Industrial NP NP NP Agriculture, Large Scale Urban \$§ 102, 202.2(c) C C C Agriculture, Neighborhood \$§ 102, 202.2(c) P P P Automotive Use Category Automotive Uses* \$ 102 NP NP NP	Formula Retail	§§ 102, 303.1	<u>C</u>					
Open Air Sales §§ 102, 703(b) See § 703(b) Outdoor Activity Area §§ 102, 145.2 P if located in front; C if located elsewhere Walk-up Facility § 102 P Controls by Story NON-RESIDENTIAL USES Ist 2nd 3rd+ Agricultural Use Category Agriculture, Industrial NP NP NP Agriculture, Large Scale Urban §§ 102, 202.2(c) C C C Agriculture, Neighborhood §§ 102, 202.2(c) P P P Automotive Use Category NP NP NP Automotive Uses* § 102 NP NP NP	Hours of Operation	§ 102	<u>P 6 a.m 2 a.m.; C 2 a.m 6 a.m.</u>					
Outdoor Activity Area \$\\$\$ 102, 145.2 P if located in front; C if located elsewhere Walk-up Facility \$\\$ 102 P Controls by Story NON-RESIDENTIAL USES 1st 2nd 3rd+ Agricultural Use Category Agriculture, Industrial \$\\$\$ 102, 202.2(c) NP NP NP Agriculture, Large Scale Urban \$\\$\$ 102, 202.2(c) C C C Agriculture, Neighborhood \$\\$\$ 102, 202.2(c) P P P Automotive Use Category Automotive Uses* \$ 102 NP NP NP	Maritime Use	§ 102	<u>NP</u>					
Area \$\\$ 102, 145.2 P tylocated in front; C tylocated elsewhere Walk-up Facility \$\\$ 102 P NON-RESIDENTIAL USES Controls by Story Ist 2nd 3rd+ Agricultural Use Category NP NP NP Agriculture, Iarge Scale Urban \$\\$ 102, 202.2(c) C C C Agriculture, Neighborhood \$\\$ 102, 202.2(c) P P P Automotive Use Category Automotive Uses* \$ 102 NP NP NP	<u>Open Air Sales</u>	§§ 102, 703(b)	See § 703(b)					
NON-RESIDENTIAL USES 1st 2nd 3rd+		§§ 102, 145.2	P if located in front; C if located elsewhere					
NON-RESIDENTIAL USES 1st 2nd 3rd+ Agricultural Use Category Agriculture, Industrial \$\\$ 102, 202.2(c) NP NP NP Agriculture, Large Scale Urban \$\\$ 102, 202.2(c) C C C Agriculture, Neighborhood \$\\$ 102, 202.2(c) P P P Automotive Use Category Automotive Uses* \$ 102 NP NP NP	Walk-up Facility	§ 102	<u>P</u>					
Agricultural Use Category NP NP NP Agriculture, Industrial \$\\$ 102, 202.2(c) NP NP NP Agriculture, Large Scale Urban \$\\$ 102, 202.2(c) C C C Agriculture, Neighborhood \$\\$ 102, 202.2(c) P P P Automotive Use Category Automotive Uses* \$ 102 NP NP NP	MONE DEGED ENVIRON	LIGER	Controls by Story					
Agriculture, Industrial §§ 102, 202.2(c) NP NP NP NP Agriculture, Large Scale Urban §§ 102, 202.2(c) C C C C Agriculture, Neighborhood §§ 102, 202.2(c) P P P P Automotive Use Category NP NP NP NP	NON-RESIDENTIAL	L USES	<u>1st</u>	<u>2nd</u>	<u>3rd+</u>			
Industrial \$\frac{\partial}{2}{202.2(c)}\$ NP NP NP Agriculture, Large Scale Urban \$\frac{\partial}{2}{202.2(c)}\$ C C C Agriculture, Neighborhood \$\frac{\partial}{2}{202.2(c)}\$ P P P Automotive Use Category Automotive Uses* \$\frac{\partial}{2}{202.2(c)}\$ NP NP NP	Agricultural Use Cate	gory						
Scale Urban \$\frac{\partial}{2} 102, 202.2(c) C C C Agriculture, Neighborhood \$\frac{\partial}{2} 102, 202.2(c) P P P Automotive Use Category Automotive Uses* \$\frac{102}{2} NP NP NP		§§ 102, 202.2(c)	<u>NP</u>	NP NP	<u>NP</u>			
Neighborhood \$\$ 102, 202.2(c) P P P Automotive Use Category Automotive Uses* \$ 102 NP NP NP		§§ 102, 202.2(c)	C C					
Automotive Uses* § 102 NP NP NP		§§ 102, 202.2(c)	<u>P</u>					
	Automotive Use Categ	<u>vory</u>		,				
Automotive Repair§ 102 C NP NP	Automotive Uses*	§ 102	<u>NP</u>	<u>NP</u>	<u>NP</u>			
	Automotive Repair	§ 102	<u>C</u>	<u>NP</u>	<u>NP</u>			

<u>Automotive Service</u> <u>Station</u>	§§ 102, 202.2(b)	<u>C</u>	<u>NP</u>	<u>NP</u>	
Gas Station	§§ 102, 187.1, 202.2(b)	<u>C</u>	<u>NP</u>	<u>NP</u>	
<u>Parking Garage,</u> <u>Private</u>	<u>§ 102</u>	<u>C</u>	<u>C</u>	<u>C</u>	
Parking Garage, Public	<u>§ 102</u>	<u>C</u>	<u>C</u>	<u>C</u>	
Parking Lot, Private	§§ 102, 142, 156	<u>C</u>	<u>C</u>	<u>C</u>	
Parking Lot, Public	§§ 102, 142, 156	<u>C</u>	<u>C</u>	<u>C</u>	
Entertainment, Arts a	nd Recreation Use Categor	Ľ			
Entertainment, Arts and Recreation Uses*	<u>§ 102</u>	<u>NP</u>	<u>NP</u>	<u>NP</u>	
Arts Activities	§ 102	<u>P</u>	<u>C</u>	<u>C</u>	
Entertainment, General	§ 102	<u>P</u>	<u>NP</u>	<u>NP</u>	
Entertainment, Nighttime	<u>§ 102</u>	<u>P</u>	<u>NP</u>	<u>NP</u>	
Movie Theater	§§ 102, 202.4	<u>P</u>	<u>NP</u>	<u>NP</u>	
Open Recreation Area	<u>§ 102</u>	<u>C</u>	<u>C</u>	<u>C</u>	
<u>Passive Outdoor</u> <u>Recreation</u>	<u>§ 102</u>	<u>C</u>	<u>C</u>	<u>C</u>	
Industrial Use Catego	<u>ry</u>				
<u>Industrial Uses</u>	§ 102, 202.2(d)	<u>NP</u>	<u>NP</u>	<u>NP</u>	
Institutional Use Category					
<u>Institutional Uses*</u>	<u>§ 102</u>	<u>P</u>	<u>C</u>	<u>C</u>	
Child Care Facility	<u>§ 102</u>	<u>P</u>	<u>P</u>	<u>P</u> .	
<u>Hospital</u>	<u>§ 102</u>	<u>NP</u>	<u>NP</u>	<u>NP</u>	
Medical Cannabis Dispensary**	§§ 102, 202.2(e)	<u>DR</u>	<u>DR</u>	<u>NP</u>	

Public Facilities	§ 102	<u>C</u>	<u>C</u>	<u>C</u>
Residential Care Facility	§ 102	<u>P</u>	<u>P</u>	<u>P</u>
Sales and Service Use	Category			
Retail Sales and Service Uses*	§ 102	<u>P</u>	<u>P</u>	<u>NP</u>
<u>Adult Business</u>	§ 102	<u>NP</u>	<u>NP</u>	<u>NP</u>
Animal Hospital	§ 102	<u>C</u>	<u>NP</u>	<u>NP</u>
<u>Bar</u>	§§ 102, 202.2(a)	<u>P</u>	<u>NP</u>	<u>NP</u>
Cannabis Retail	§§ 102, 202.2(a)	<u>C</u>	<u>C</u>	<u>NP</u>
Flexible Retail	§ 102	<u>P</u>	<u>NP</u>	<u>NP</u>
<u>Hotel</u>	§ 102	<u>C</u>	<u>C</u>	<u>C</u>
<u>Kennel</u>	§ 102	<u>C</u>	<u>NP</u>	<u>NP</u>
Liquor Store	§ 102	<u>P</u>	<u>NP</u>	<u>NP</u>
Massage Establishment	<u>§ 102</u>	<u>C</u>	<u>NP</u>	<u>NP</u>
Massage, Foot/Chair	<u>§ 102</u>	<u>P</u>	<u>NP</u>	<u>NP</u>
<u>Mortuary</u>	§ 102	<u>NP</u>	<u>NP</u>	<u>NP</u>
<u>Motel</u>	§§ 102, 202.2(a)	<u>NP</u>	<u>NP</u>	<u>NP</u>
Restaurant	§§ 102, 202.2(a)	<u>P</u>	<u>NP</u>	<u>NP</u>
Restaurant, Limited	§§ 102, 202.2(a)	<u>P</u>	<u>NP</u>	<u>NP</u>
Services, Financial	§ 102	<u>P</u>	<u>C</u>	<u>NP</u>
Services, Fringe Financial	<u>§ 102</u>	<u>P(1)</u> .	<u>NP</u>	<u>NP</u>
Services, Limited Financial	<u>§ 102</u>	<u>P</u>	<u>NP</u>	<u>NP</u>
Storage, Self	§ 102	<u>NP</u>	<u>NP</u>	<u>NP</u>
Tobacco Paraphernalia Establishment	§ 102	<u>C</u>	<u>NP</u>	<u>NP</u>

Trade Shop	§ 102	<u>P</u>	<u>C</u>	<u>NP</u>
Non-Retail Sales and Service*	§ 102	<u>NP</u> .	<u>NP</u>	<u>NP</u>
<u>Design Professional</u>	§ 102	<u>P</u> .	<u>P</u>	<u>NP</u>
<u>Trade Office</u>	§ 102	<u>P</u>	<u>P</u>	<u>NP</u>
Utility and Infrastruct	ure Use Category			
Utility and Infrastructure*	§ 102	<u>C(2)</u>	<u>C(2)</u>	<u>C(2)</u>
Power Plant	§ 102	<u>NP</u>	<u>NP</u>	<u>NP</u>
Public Utilities Yard	§ 102	<u>NP</u>	<u>NP</u>	<u>NP</u>

* Not listed below

(1) FRINGE FINANCIAL SERVICE RESTRICTED USE DISTRICT. Fringe Financial Services are NP within any FFSRUD and its one-quarter mile buffer pursuant to Section 249.35. Outside any FFSRUD and its one-quarter mile buffer, Fringe Financial Services are P subject to the restrictions set forth in Section 249.35(c)(3).

(2) C if a Macro WTS Facility; P if a Micro WTS Facility.

SEC. 744. LOWER POLK STREET NEIGHBORHOOD COMMERCIAL DISTRICT.

The Lower Polk Street Neighborhood Commercial District is located along Polk Street and includes non-contiguous parcels from Geary Street to Golden Gate Avenue with frontage on Geary Street, Golden Gate Avenue, and other side streets.

The District is located along a heavily trafficked thoroughfare which also serves as a major transit route. In addition to providing convenience goods and services to the surrounding neighborhood, the District offers a wide variety of comparison and specialty goods and services to a population greater than the immediate neighborhood.

The building standards permit moderately large commercial uses and buildings. Rear yards are protected at residential levels.

A diversified commercial environment is encouraged for the District, and a wide variety of uses are permitted with special emphasis on neighborhood-serving businesses. Eating and drinking, entertainment, financial service, and certain auto uses generally are permitted with certain limitations at the first and second stories. Other retail businesses, personal services, and offices are permitted at all stories of new buildings. Limited storage and administrative service activities are permitted with some restrictions.

Housing development in new buildings is encouraged above the second story. Existing residential units are protected by limitations on demolitions and upper-story conversions. Accessory Dwelling Units are permitted within the District pursuant to Sections 207(c)(4) and 207(c)(6) of this Code.

<u>Table 744. LOWER POLK STREET NEIGHBORHOOD COMMERCIAL DISTRICT</u> <u>ZONING CONTROL TABLE</u>

		Lower Polk Street NCD
Zoning Category	§ References	<u>Controls</u>
BUILDING STAND	<u>ARDS</u>	

Massing and Setbacks		
Height and Bulk Limits	§§ 102, 105, 106, 250–252, 260, 261.1, 270, 271. See also Height and Bulk District Maps	Varies, but generally 130-E. See Height and Bulk Map Sheet HT02 more information. Height sculpting required on Alleys per § 261.1.
5 Foot Height Bonus for Active Ground Floor Uses	<u>§ 263.20</u>	P in some districts
<u>Rear Yard</u>	§§ 130, 134, 134(a)(e), 136	Required at the lowest Story containing a Dwelling Unit, and at each succeeding level or Story of the Building: 25% of lot depth, but in no case less than 15 feet. (6)

RESIDENTIAL STAN	DARDS AND USES	
Zoning Category	§ References	<u>Controls</u>
<u>Design Guidelines</u>	General Plan Commerce and Industry Element	Subject to the Urban Design Guidelines
General Advertising Signs	§§ 262, 602,604, 608, 609, 610, 611	<u>NP</u>
<u>Signs</u>	§§ 262, 602-604, 607, 608, 609	As permitted by § 607.1
Canopy or Marquee	§§ 102, 136	<u>P</u>
Awning	§§ 102, 136	<u>P</u>
<u>Planned Unit</u> <u>Development</u>	§ 304	<u>C</u>
Lot Size (Per Development)	§ 102, 121.1	P up to 9,999 square feet; C 10,000 square feet and above
Miscellaneous		
Vehicular Access Restrictions	§ 155(r)	Restricted on some streets, see § 155(r) for specific districts
<u>Ground Floor</u> <u>Commercial</u>	<u>§ 145.4</u>	Required on some streets, see § 145.4 for specific districts.
<u>Street Frontage</u> <u>Requirements</u>	<u>§ 145.1</u>	Required; controls apply to above-grade parking setbacks, parking and loading entrances, active uses, ground floor ceiling height, street-facing ground-level spaces, transparency and fenestration, and gates, railings, and grillwork. Exceptions permitted for historic buildings.
Streetscape and Pedestrian Improvements	<u>§ 138.1</u>	Required
Street Frontage and P	ublic Realm	
Front Setback and Side Yard	§§ 131, 132, 133	Not Required.

Development Standards

<u>Usable Open Space</u> [Per Dwelling Unit]	§§ 135, 136	80 square feet per unit if private, or 100 square feer unit if common		r 100 square feet
Off-Street Parking Requirements	§§ 145.1, 150, 151, 153 - 156, 161, 166, 204.5	No car parking required. Maximum permitted per § 151. Bike parking required per § 155.2. If car parking is provided, car share spaces are required when a project has 50 units or more per § 166.		55.2. If car ces are required
Dwelling Unit Mix	§§ 207.6, 207.7	Not required		
<u>Use Characteristics</u>				
Single Room Occupancy	<u>§ 102</u>	<u>P</u>		
Student Housing	<u>§ 102</u>	<u>P</u>		
Residential Uses			Controls by Story	
<u>Kesmenimi Oses</u>		<u>1st</u>	<u>2nd</u>	<u>3rd+</u>
<u>Residential Uses</u>	<u>§ 102</u>	<u>P</u>	<u>P</u>	<u>P</u>
Accessory Dwelling Unit Density	§§ 102, 207(c)(4), 207(c)(6)	P per Planning Code Sections 207(c)(4) and 207(c)(6).		<u>(c)(4) and</u>
Dwelling Unit Density	§§ 102, 207	1 unit per 600 square foot lot area, or the density permitted in the nearest Residential District, whichever is greater.		
Group Housing Density	<u>§ 208</u>	1 bedroom per 210 square foot lot area, or the density permitted in the nearest Residential District, whichever is greater.		
Homeless Shelter Density	§§ 102, 208	Density limits regulated by the Administrative Code		ninistrative Code
Senior Housing Density	§§ 102, 202.2(f), 207	P up to twice the number of Dwelling Units otherwise permitted as a Principal Use in the district and meeting all the requirements of § 202.2(f)(1). C up to twice the number of Dwelling Units otherwise permitted as a Principal Use in the district and meeting all requirements of § 202.2(f)(1), except for § 202.2(f)(1)(D)(iv), related to location.		
Loss of Dwelling Units			Controls by Story	
Loss of Dwelling Units		<u>1st</u>	<u>2nd</u>	<u>3rd+</u>

Residential Conversion	<u>§ 317</u>	<u>C</u>	<u>C</u>	<u>C(1)</u>
Residential Demolition and Merger	<u>§ 317</u>	<u>C</u>	<u>C</u>	<u>C</u>

Zoning Category	§ References		<u>Controls</u>	
NON-RESIDENTIAL S	STANDARDS			
Development Standard	ls			***************************************
Floor Area Ratio	§§ 102, 123, 124	3.6 to 1		
<u>Use Size</u>	§§ 102, 121.2	P up to 5,999 sq above	uare feet; C 6,000 s	square feet and
Off-Street Parking Requirements	§§ 145.1, 150, 151, 153 - 156, 161, 166, 204.5	No car parking required. Maximum permitted per § 151. Bike parking required per Section 155.2. Car share spaces required when a project has 25 or more parking spaces per § 166.		ion 155.2. Car
Off-Street Freight Loading	§§ 150, 152, 153 - 155, 161, 204.5	None required if Gross Floor Area is less than 10,000 square feet. Exceptions permitted per §§ 155 and 161.		
<u>Commercial Use Chara</u>	<u>cteristics</u>			
<u>Drive-up Facility</u>	<u>§ 102</u>	<u>NP</u>		
Formula Retail	§§ 102, 303.1	<u>C</u>		
Hours of Operation	<u>§ 102</u>	No limit		
Maritime Use	§ 102	<u>NP</u>		
<u>Open Air Sales</u>	§§ 102, 703(b)	See § 703(b)		
Outdoor Activity Area	§§ 102, 145.2(a)	P if located in front; C if located elsewhere		<u>rewhere</u>
Walk-up Facility	§ 102	<u>P</u>		
NON-RESIDENTIAL USES			Controls by Story	
		<u>1st</u>	<u>2nd</u>	<u>3rd+</u>
Agricultural Use Catego	ory			
Agriculture, Industrial	§§ 102, 202.2(c)	<u>NP</u>	<u>NP</u>	<u>NP</u>

,	·	·	·	ę
Agriculture, Large Scale Urban	§§ 102, 202.2(c)	<u>C</u>	<u>C</u>	<u>C</u>
Agriculture, Neighborhood	§§ 102, 202.2(c)	<u>P</u>	<u>P</u>	<u>P</u>
Automotive Use Categor	<u>ry</u>			
Automotive Uses*	§§ 102, 187.1, 202.2(b), 202.5	<u>C</u>	<u>NP</u>	<u>NP</u>
Automotive Repair	§ 102	<u>C</u>	<u>C</u>	<u>NP</u>
Parking Garage, Private	§ 102	<u>C</u>	<u>C</u>	<u>C</u>
Parking Garage, Public	<u>§ 102</u>	<u>C</u>	<u>C</u>	<u>C</u>
Parking Lot, Private	§§ 102, 142, 156	<u>C</u>	<u>C</u>	<u>C</u>
Parking Lot, Public	§§ 102, 142, 156	<u>C</u>	<u>C</u>	<u>C</u>
Service, Motor Vehicle Tow	<u>§ 102</u>	<u>NP</u>	<u>NP</u>	<u>NP</u>
<u>Service, Parcel</u> <u>Delivery</u>	<u>§ 102</u>	<u>NP</u>	<u>NP</u>	<u>NP</u>
<u>Vehicle Storage</u> <u>Garage</u>	<u>§ 102</u>	<u>NP</u>	<u>NP</u>	<u>NP</u>
Vehicle Storage Lot	<u>§ 102</u>	<u>NP</u>	<u>NP</u>	<u>NP</u>
Entertainment, Arts and	l Recreation Use Catego	<u>ry</u>		
Entertainment, Arts and Recreation Uses*	<u>§ 102</u>	<u>NP</u>	<u>NP</u>	<u>NP</u>
Arts Activities	§ 102	<u>NP</u>	<u>NP</u>	<u>NP</u>
Entertainment, General	<u>§ 102</u>	<u>P</u>	<u>P</u>	<u>NP</u>
Entertainment, Nighttime	<u>§ 102</u>	<u>P</u>	<u>P</u>	<u>NP</u>
Movie Theater	§§ 102, 202.4	<u>P</u>	<u>P</u>	<u>NP</u>
Open Recreation Area	§ 102	<u>C</u>	<u>C</u> .	<u>C</u>

	T	T	<u> </u>	T		
Passive Outdoor Recreation.	§ 102	<u>C</u>	<u>C</u>	<u>C</u>		
Industrial Use Category	Industrial Use Category					
<u>Industrial Uses</u>	<u>§ 102</u>	<u>NP</u>	<u>NP</u>	<u>NP</u>		
Institutional Use Catego	<u>ory</u>					
<u>Institutional Uses*</u>	<u>§ 102</u>	<u>P</u>	<u>P</u>	<u>P</u>		
<u>Hospital</u>	§ 102	<u>C</u>	<u>C</u>	<u>C</u>		
Job Training	<u>§ 102</u>	<u>P</u>	<u>P</u>	<u>P</u>		
Medical Cannabis Dispensary**	§§ 102, 202.2(e)	<u>DR</u>	<u>DR</u>	<u>NP</u>		
<u>Public Facilities</u>	<u>§ 102</u>	<u>C</u>	<u>C</u>	<u>C</u>		
Sales and Service Use C	<u>Category</u>					
Retail Sales and Service Uses*	§§ 102, 202.3	<u>P</u>	<u>P</u>	<u>P</u>		
Adult Business	§ 102	<u>C</u>	<u>C</u>	<u>NP</u>		
Animal Hospital	§ 102	<u>C</u> .	<u>C</u>	<u>NP</u>		
<u>Bar</u>	§§ 102, 202.2(a)	<u>P)</u>	<u>P)</u>	<u>NP</u>		
Cannabis Retail	§§ 102, 202.2(a)	<u>C</u>	<u>C</u>	<u>NP</u>		
<u>Flexible Retail</u>	<u>§ 102</u>	<u>NP</u>	<u>NP</u>	<u>NP</u>		
<u>Hotel</u>	<u>§ 102</u>	<u>C</u>	<u>C</u>	<u>C</u>		
<u>Kennel</u>	<u>§ 102</u>	<u>C</u>	<u>C</u>	<u>NP</u>		
<u>Liquor Store</u>	§ 102	<u>NP</u>	<u>NP</u>	<u>NP</u>		
<u>Massage</u> <u>Establishment</u>	§ 102, 303(o)	<u>C</u>	<u>C</u>	<u>NP</u>		
Massage, Foot/Chair	§ 102	<u>P</u>	<u>C</u>	<u>NP</u>		
<u>Mortuary</u>	§ 102	<u>C</u>	<u>C</u> .	<u>C</u>		
<u>Motel</u>	§§ 102, 202.2(a)	<u>NP</u>	<u>NP</u>	<u>NP</u>		
Restaurant	§§ 102, 202.2(a)	<u>P</u>	<u>P</u>	<u>NP</u>		
Restaurant, Limited	§§ 102, 202.2(a)	<u>P</u>	<u>P</u>	<u>NP</u>		

		T		1
Retail Sales and Service, General	<u>§ 102</u>	<u>P</u>	<u>P</u>	<u>P</u>
Services, Financial	§ 102	<u>P</u>	<u>P</u>	<u>NP</u>
Services, Fringe Financial	<u>§ 102</u>	<u>P(2)</u>	<u>NP</u>	<u>NP</u>
Services, Limited Financial	<u>§ 102</u>	<u>P</u>	<u>P</u>	<u>NP</u>
Storage, Self	<u>§ 102</u>	<u>C</u>	<u>C</u>	<u>C</u>
<u>Tobacco</u> <u>Paraphernalia</u> <u>Establishment</u>	<u>§ 102</u>	<u>C</u>	<u>NP</u>	<u>NP</u>
<u>Trade Shop</u>	§ 102	<u>P</u>	<u>C</u>	<u>C</u>
Non-Retail Sales and Service*	§ 102	<u>NP</u>	NP	<u>NP</u>
Design Professional	§ 102	<u>P</u>	<u>P</u>	<u>P</u>
<u>Service, Non-Retail</u> <u>Professional</u>	<u>§ 102</u>	<u>C</u>	<u>C</u> .	<u>C</u>
Storage, Commercial	§ 102	<u>C</u>	<u>C</u>	<u>C</u>
<u>Trade Office</u>	§ 102	<u>P</u>	<u>P</u>	<u>P</u> .
Utility and Infrastructure Use Category				
Utility and Infrastructure*	<u>§ 102</u>	<u>C(3)</u>	<u>C(3)</u>	<u>C(3)</u>
<u>Power Plant</u>	§ 102	<u>NP</u>	<u>NP</u>	<u>NP</u>
Public Utilities Yard	§ 102	<u>NP</u>	<u>NP</u>	<u>NP</u>

* Not listed below

(1) THIRD FLOOR RESIDENTIAL CONVERSION:

Boundaries: Applicable to the Lower Polk Street NCD

Controls: A Residential Use may be converted to an Institutional Use, other than a Medical Cannabis Dispensary, as a Conditional Use on the third story and above if in addition to the criteria set forth in Section 303, the Commission finds that:

(a) The structure in which the Residential Use is to be converted has been found eligible for listing on the National Register of Historic Places;

- (b) The proposed use is to be operated by a nonprofit public benefit corporation; and (c) No legally residing residential tenants will be displaced.
- (2) FRINGE FINANCIAL SERVICE RESTRICTED USE DISTRICT. Fringe Financial Services are NP within any FFSRUD and its one-quarter mile buffer pursuant to Section 249.35. Outside any FFSRUD and its one-quarter mile buffer, Fringe Financial Services are P subject to the restrictions set forth in Section 249.35(c)(3).
 - (3) C if a Macro WTS Facility; P if a Micro WTS Facility.

SEC. 745. INNER TARAVAL STREET NEIGHBORHOOD COMMERCIAL DISTRICT.

The Inner Taraval Street Neighborhood Commercial District is located along Taraval Street

between 19th and Forest Side Avenues in the Inner Sunset neighborhood. It is separated from the

Taraval Street Neighborhood Commercial District by 19th Avenue. The District is a small-scale linear shopping street which provides convenience goods and services to the surrounding neighborhood as well as limited comparison shopping goods for a wider market.

The District controls provide for mixed-use buildings which approximate or slightly exceed the standard development pattern. Rear yard requirements above the ground story and at residential levels preserve open space corridors of interior blocks.

Most new commercial development is permitted at the ground and second stories.

Neighborhood-serving businesses are strongly encouraged. Eating and drinking and entertainment uses, however, are confined to the ground story. The second story may be used by some retail stores, personal services, and medical, business and professional offices. Parking and hotels are monitored at all stories. Limits on late-night activity, drive-up facilities, and other automobile uses protect the livability within and around the District, and promote continuous retail frontage.

Housing development in new buildings is encouraged above the ground story. Existing residential units are protected by limitations on demolition and upper-story conversions. Accessory Dwelling Units are permitted within the District pursuant to Sections 207(c)(4) and 207(c)(6) of this Code.

<u>Table 745. INNER TARAVAL STREET NEIGHBORHOOD COMMERCIAL DISTRICT</u> <u>ZONING CONTROL TABLE</u>

}		<u>Inner Taraval Street NCD</u>
Zoning Category	§ References	<u>Controls</u>
BUILDING STANDA	<u>RDS</u>	· · · · · · · · · · · · · · · · · · ·
Massing and Setbacks	7	
Height and Bulk Limits.	§§ 102, 105, 106, 250–252, 260, 261.1, 270, 271. See also Height and Bulk District Maps	Varies, but generally 40-X. See Height and Bulk Map Sheets HT06 for more information. Height sculpting required on Alleys per § 261.1.
5 Foot Height Bonus for Active Ground Floor Uses Zoned 40-X or 50-X	§ 263.20	<u>P</u>
<u>Rear Yard</u>	§§ 130, 134, 134(a)(e), 136	Required at the Second Story and at each succeeding level or Story of the building, and at the First Story if it contains a Dwelling Unit: 25% of lot depth, but in no case less than 15 feet
Front Setback and Side Yard	§§ 130, 131, 132, 133	Not Required.
Street Frontage and P	ublic Realm	
Streetscape and Pedestrian Improvements	§ 138.1	<u>Required</u>
Street Frontage Requirements	<u>§ 145.1</u>	Required; controls apply to above-grade parking setbacks, parking and loading entrances, active uses, ground floor ceiling height, street-facing ground-level spaces, transparency and fenestration, and gates, railings, and grillwork. Exceptions permitted for historic buildings.
Ground Floor Commercial	<u>§ 145.4</u>	Required on some streets, see § 145.4 for specific districts.

<u>Vehicular Access</u> <u>Restrictions</u>	§ 155(r)	Restricted on some streets, see § 155(r) for specific districts
Miscellaneous		
Lot Size (Per Development)	§§ 102, 121.1	P up to 9,999 square feet; C 10,000 square feet and above
Planned Unit Development	§ 304	<u>C</u>
Awning, Canopy or Marquee	§ 136.1	<u>P</u>
Signs	§\$ 262, 602-604, 607, 607.1, 608, 609	As permitted by § 607.1
General Advertising Signs	§\$ 262, 602,604, 608, 609, 610, 611	<u>NP</u>
Design Guidelines	General Plan Commerce and Industry Element	Subject to the Urban Design Guidelines

Zoning Category	§ References	<u>Controls</u>
RESIDENTIAL STANDARDS AND USES		

Development Standards				
Usable Open Space [Per Dwelling Unit]	§§ 135, 136	100 square feet per unit if private, or 133 square feet per unit if common		
Off-Street Parking Requirements	§§ 145.1, 150, 151, 153 - 156, 161, 166, 204.5	No car parking required. Maximum permitted per § 151. Bike parking required per §155.2. If car parking is provided, car share spaces are required when a project has 50 units or more per §166.		
<u>Dwelling Unit Mix</u>	§§ 207.6, 207.7	<u>Not required</u>		
Use Characteristics				
Single Room Occupancy	§ 102	<u>P</u>		
Student Housing	<u>§ 102</u>	<u>P</u>		

Residential Uses		Controls by Story		
		<u>1st</u>	<u>2nd</u>	<u>3rd+</u>
<u>Residential Uses</u>	<u>§ 102</u>	<u>P</u>	<u>P</u>	<u>P</u>
Accessory Dwelling Unit Density	§§102, 207(c)(4), 207(c)(6)	P per Planning C 207(c)(6).	ode Sections 207	7 <u>(c)(4) and</u>
Dwelling Unit Density	§§ 102, 207	1 unit per 800 squ permitted in the n whichever is grea	<u>earest R</u> esident	
Group Housing Density	<u>§ 208</u>	1 bedroom per 275 square foot lot area, or the density permitted in the nearest Residential District, whichever is greater.		
Homeless Shelter Density	§§ 102, 208	Density limits regulated by the Administrative Code		
Senior Housing Density	§§ 102, 202.2(f), 207	P up to twice the number of Dwelling Units otherwise permitted as a Principal Use in the district and meeting all the requirements of § 202.2(f)(1). C up to twice the number of Dwelling Units otherwise permitted as a Principal Use in the district and meeting all requirements of § 202.2(f)(1), except for § 202.2(f)(1)(D)(iv), related to location.		
Loss of Dwelling Units		<u>c</u>	ontrols by Story	
		<u>1st</u>	<u>2nd</u>	<u>3rd+</u>
Residential Conversion	§ 317	<u>C</u>	<u>C</u>	<u>NP</u>
Residential Demolition and Merger	§ 317	<u>C</u>	<u>C</u>	<u>C</u>

Zoning Category	§ References	<u>Controls</u>
NON-RESIDENTIAL	, STANDARDS AND USES	

Development Standards

P				
Floor Area Ratio	§§ 102, 123, 124	2.5 to 1		
<u>Use Size</u>	§§ 102, 121.2	P up to 3,999 square feet; C 4,000 square feet and above		
Off-Street Parking Requirements	§§ 145.1, 150, 151, 153 - 156, 161, 166, 204.5	No car parking. Maximum permitted per § 151. Bike parking required per Section 155.2. Car share spaces required when a project has 25 or more parking spaces per § 166.		
Off-Street Freight Loading	§§ 150, 152, 153 - 155, 161, 204.5	1	Gross Floor Area et. Exceptions per	
Commercial Use Characteristics				
Drive-up Facility	§ 102	<u>NP</u>		
<u>Formula Retail</u>	§§ 102, 303.1	<u>C</u>		
Hours of Operation	§ 102	P 6 a.m 2 a.m.; C 2 a.m 6 a.m.		
<u>Maritime Use</u>	<u>§ 102</u>	<u>NP</u>		
<u>Open Air Sales</u>	§§ 102, 703(b)	See § 703(b)		
Outdoor Activity Area	§§ 102, 145.2	P if located in front; C if located elsewhere		
Walk-up Facility	§ 102	<u>P</u>		
NON PECIDENTIAL	TICEC	Controls by Story		
NON-RESIDENTIAL	, USES	<u>1st</u>	<u>2nd</u>	<u>3rd+</u>
Agricultural Use Cate	<u>gory</u>			
Agriculture, Industrial	§§ 102, 202.2(c)	<u>NP</u>	<u>NP</u>	<u>NP</u>
Agriculture, Large Scale Urban	§§ 102, 202.2(c)	<u>C</u>	<u>C</u>	<u>C</u>
<u>Agriculture,</u> <u>Neighborhood</u>	§§ 102, 202.2(c)	<u>P</u> <u>P</u> <u>P</u>		
Automotive Use Categ	<u>rory</u>			
<u>Automotive Uses*</u>	<u>§ 102</u>	<u>NP</u>	<u>NP</u>	<u>NP</u>
Automotive Repair	<u>§ 102</u>	<u>C</u>	<u>NP</u>	<u>NP</u>

	T	Y			
<u>Automotive Service</u> <u>Station</u>	§§ 102, 202.2(b)	<u>C</u>	NP	<u>NP</u>	
Gas Station	§§ 102, 187.1, 202.2(b)	<u>C</u>	<u>NP</u>	<u>NP</u>	
Parking Garage, Private	<u>§ 102</u>	<u>C</u>	<u>C</u>	<u>C</u>	
<u>Parking Garage,</u> <u>Public</u>	<u>§ 102</u>	<u>C</u>	<u>C</u>	<u>C</u>	
Parking Lot, Private	§§ 102, 142, 156	<u>C</u>	<u>C</u>	<u>C</u>	
Parking Lot, Public	§§ 102, 142, 156	<u>C</u>	<u>C</u>	<u>C</u>	
Entertainment, Arts a	nd Recreation Use Categor	Ľ			
Entertainment, Arts and Recreation Uses*	§ 102	<u>NP</u>	<u>NP</u>	<u>NP</u>	
Arts Activities	§ 102	<u>P</u>	<u>C</u>	<u>C</u>	
Entertainment, General	<u>§ 102</u>	<u>P</u>	<u>NP</u>	<u>NP</u>	
Entertainment, Nighttime	<u>§ 102</u>	<u>P</u>	<u>NP</u>	<u>NP</u>	
Movie Theater	§§ 102, 202.4	<u>P</u>	<u>NP</u>	<u>NP</u>	
Open Recreation Area	<u>§ 102</u>	<u>C</u>	<u>C</u>	<u>C</u>	
Passive Outdoor Recreation	<u>§ 102</u>	<u>C</u>	<u>C</u>	<u>C</u>	
Industrial Use Catego	<u>ry</u>				
<u>Industrial Uses</u>	§ 102, 202.2(d)	<u>NP</u>	<u>NP</u>	<u>NP</u>	
Institutional Use Cate	Institutional Use Category				
<u>Institutional Uses*</u>	§ 102	<u>P</u>	<u>C</u>	<u>C</u>	
Child Care Facility	§ 102	<u>P</u>	<u>P</u>	<u>P</u>	
<u>Hospital</u>	§ 102	<u>NP</u>	<u>NP</u>	<u>NP</u>	
Medical Cannabis Dispensary**	§§ 102, 202.2(e)	<u>DR</u>	<u>DR</u>	<u>NP</u>	

<u>Public Facilities</u>	<u>§ 102</u>	<u>C</u>	<u>C</u>	<u>C</u>
Residential Care Facility	<u>§ 102</u>	<u>P</u>	<u>P</u>	<u>P</u>
Sales and Service Use	Category			
Retail Sales and Service Uses*	<u>§ 102</u>	<u>P</u>	<u>P</u>	<u>NP</u>
<u>Adult Business</u>	§ 102	<u>NP</u>	<u>NP</u>	<u>NP</u>
<u>Animal Hospital</u>	§ 102	<u>C</u>	<u>NP</u>	<u>NP</u>
<u>Bar</u>	§§ 102, 202.2(a)	<u>P</u>	<u>NP</u>	<u>NP</u>
<u>Cannabis Retail</u>	§§ 102, 202.2(a)	<u>C</u>	<u>C</u>	<u>NP</u>
<u>Flexible Retail</u>	§ 102	<u>P</u>	<u>NP</u>	<u>NP</u>
<u>Hotel</u>	§ 102	<u>C</u>	<u>C</u>	<u>C</u>
<u>Kennel</u>	§ 102	<u>C</u>	<u>NP</u>	<u>NP</u>
<u>Liquor Store</u>	§ 102	<u>P</u>	<u>NP</u>	<u>NP</u>
<u>Massage</u> <u>Establishment</u>	<u>§ 102</u>	<u>C</u>	<u>NP</u>	<u>NP</u>
Massage, Foot/Chair	§ 102	<u>P</u>	<u>NP</u> .	<u>NP</u>
<u>Mortuary</u>	§ 102	<u>NP</u>	<u>NP</u>	<u>NP</u>
<u>Motel</u>	§§ 102, 202.2(a)	<u>NP</u>	<u>NP</u>	<u>NP</u>
Restaurant	§§ 102, 202.2(a)	<u>P(1)</u>	<u>NP</u>	<u>NP</u>
Restaurant, Limited	§§ 102, 202.2(a)	<u>P(1)</u>	<u>NP</u>	<u>NP</u>
Services, Financial	<u>§ 102</u>	<u>P</u>	<u>C</u>	<u>NP</u>
Services, Fringe Financial	§ 102	<u>P(2)</u>	<u>NP</u>	<u>NP</u>
Services, Limited Financial	<u>§ 102</u>	<u>P</u>	<u>NP</u>	<u>NP</u>
Storage, Self	<u>§ 102</u>	<u>NP</u>	<u>NP</u>	<u>NP</u>
Tobacco Paraphernalia Establishment	<u>§ 102</u>	<u>C</u>	<u>NP</u>	<u>NP</u>

<u>Trade Shop</u>	<u>§ 102</u>	<u>P</u>	<u>C</u>	<u>NP</u>
Non-Retail Sales and Service*	§ 102	<u>NP</u>	<u>NP</u>	<u>NP</u>
Design Professional	§ 102	<u>P</u>	<u>P</u>	<u>NP</u>
Trade Office	§ 102	<u>P</u>	<u>P</u>	<u>NP</u>
Utility and Infrastruct	ure Use Category			
Utility and Infrastructure*	§ 102	<u>C(3)</u>	<u>C(3)</u>	<u>C(3)</u>
Power Plant	§ 102	<u>NP</u>	<u>NP</u>	<u>NP</u>
Public Utilities Yard	§ 102	<u>NP</u>	<u>NP</u>	<u>NP</u>

* Not listed below

- (1) TARAVAL STREET RESTAURANT SUBDISTRICT: Applicable for the Taraval Street NCD between 12th and 19th Avenues as mapped on Sectional Maps 5 SU and 6 SU. Restaurants, Limited-Restaurants are C; Formula Retail Restaurants and Limited-Restaurants are NP.
- (2) FRINGE FINANCIAL SERVICE RESTRICTED USE DISTRICT. Fringe Financial Services are NP within any FFSRUD and its one-quarter mile buffer pursuant to Section 249.35. Outside any FFSRUD and its one-quarter mile buffer, Fringe Financial Services are P subject to the restrictions set forth in Section 249.35(c)(3).
 - (3) C if a Macro WTS Facility; P if a Micro WTS Facility.

SEC. 781.5. MISSION STREET FORMULA RETAIL RESTAURANT SUBDISTRICT.

- (a) **Purpose.** In order to preserve the mix and variety of goods and services provided to the Mission neighborhood and City residents and prevent further proliferation of formula retail restaurant uses, there shall be a Mission Street Formula Retail Restaurant Subdistrict, generally applicable <u>only</u> for the <u>portion of the Mission Bernal Neighborhood</u>

 <u>Commercial District NC-3-zoned portion of Mission Street</u> between 14th and Randall Streets, as designated on Sectional Map 7SU of the Zoning Map.
 - (b) Controls. The following provisions shall apply within such Subdistrict:

- (1) A Limited-Restaurant use or a Restaurant use that are also Formula Retail uses, as defined in Planning Code Section 303.1, shall not be permitted in this Subdistrict.
- (2) The provisions of Sections 180 through 186.1 of this Code shall govern Formula Retail Limited-Restaurants and Restaurants which existed lawfully at the effective date of this Code in this Subdistrict.

Section 3. Sectional Map ZN02 of the Zoning Map of the City and County of San Francisco is hereby amended, as follows:

Block and Lot Number	Use District To Be Superseded	Use District Hereby Approved	Zoning Map Sheet
0715010	NC-3	Lower Polk Street NCD	ZN02
0717013	NC-3	Lower Polk Street NCD	ZN02
0718002	NC-3	Lower Polk Street NCD	ZN02
0739002	NC-3	Lower Polk Street NCD	ZN02
0742002	NC-3	Lower Polk Street NCD	ZN02
0715001	NC-3	Lower Polk Street NCD	ZN02
0718003	NC-3	Lower Polk Street NCD	ZN02
0763016	NC-3	Lower Polk Street NCD	ZN02
0717014	NC-3	Lower Polk Street NCD	ZN02
0718001	NC-3	Lower Polk Street NCD	ZN02
0763007	NC-3	Lower Polk Street NCD	ZN02
0717015	NC-3	Lower Polk Street NCD	ZN02
0763001	NC-3	Lower Polk Street NCD	ZN02
0715010A	NC-3	Lower Polk Street NCD	ZN02
0715011	NC-3	Lower Polk Street NCD	ZN02
0718005	NC-3	Lower Polk Street NCD	ZN02
0717018	NC-3	Lower Polk Street NCD	ZN02
0739015	NC-3	Lower Polk Street NCD	ZN02
0716280	NC-3	Lower Polk Street NCD	ZN02
0718004	NC-3	Lower Polk Street NCD	ZN02
0740018	NC-3	Lower Polk Street NCD	ZN02
0763002	NC-3	Lower Polk Street NCD	ZN02
0739001	NC-3	Lower Polk Street NCD	ZN02
0763006	NC-3	Lower Polk Street NCD	ZN02
0763005	NC-3	Lower Polk Street NCD	ZN02

Block and Lot Number	Use District To Be Superseded	Use District Hereby Approved	Zoning Map Sheet
1545027	NC-2	Inner Balboa Street NCD	ZN03
1546017	NC-2	Inner Balboa Street NCD	ZN03
1546018	NC-2	Inner Balboa Street NCD	ZN03
1546018A	NC-2	Inner Balboa Street NCD	ZN03
1546018B	NC-2	Inner Balboa Street NCD	ZN03
1546018C	NC-2	Inner Balboa Street NCD	ZN03
1546019	NC-2	Inner Balboa Street NCD	ZN03
1546020	NC-2	Inner Balboa Street NCD	ŻN03
1547024	NC-2	Inner Balboa Street NCD	ZN03
1547025	NC-2	Inner Balboa Street NCD	ZN03
1547026	NC-2	Inner Balboa Street NCD	ZN03
1547027	NC-2	Inner Balboa Street NCD	ZN03
1548023	NC-2	Inner Balboa Street NCD	ZN03
1548025	NC-2	Inner Balboa Street NCD	ZN03
1548026	NC-2	Inner Balboa Street NCD	ZN03
1548027	NC-2	Inner Balboa Street NCD	ZN03
1549018	NC-2	Inner Balboa Street NCD	ZN03
1549019	NC-2	Inner Balboa Street NCD	ZN03
1549020	NC-2	Inner Balboa Street NCD	ZN03
1549022	NC-2	Inner Balboa Street NCD	ZN03
1549023	NC-2	Inner Balboa Street NCD	ZN03
1549024	NC-2	Inner Balboa Street NCD	ZN03
1549025	NC-2	Inner Balboa Street NCD	ZN03
1549026	NC-2	Inner Balboa Street NCD	ZN03
1549026A	NC-2	Inner Balboa Street NCD	ZN03
1549054	NC-2	Inner Balboa Street NCD	ZN03
1549055	NC-2	Inner Balboa Street NCD	ZN03
1549056	NC-2	Inner Balboa Street NCD	ZN03
1549057	NC-2	Inner Balboa Street NCD	ZN03
1549071	NC-2	Inner Balboa Street NCD	ZN03
1549072	NC-2	Inner Balboa Street NCD	ZN03
1549073	NC-2	Inner Balboa Street NCD	ZN03
1637001	NC-2	Inner Balboa Street NCD	ZN03
1638001	NC-2	Inner Balboa Street NCD	ZN03
1638030	NC-2	Inner Balboa Street NCD	ZN03
1638031	NC-2	Inner Balboa Street NCD	ZN03
1638032	NC-2	Inner Balboa Street NCD	ZN03
1639001	NC-2	Inner Balboa Street NCD	ZN03
1639046	NC-2	Inner Balboa Street NCD	ZN03

}				
,	1639047	NC-2	Inner Balboa Street NCD	ZN03
1	1639048	NC-2	Inner Balboa Street NCD	ZN03
2	1640001	NC-2	Inner Balboa Street NCD	ZN03
4	1640051	NC-2	Inner Balboa Street NCD	ZN03
3	1640054	NC-2	Inner Balboa Street NCD	ZN03
	1640055	NC-2	Inner Balboa Street NCD	ZN03
4	1641001	NC-2	Inner Balboa Street NCD	ZN03
	1641049	NC-2	Inner Balboa Street NCD	ZN03
5	1641050	NC-2	Inner Balboa Street NCD	ZN03
	1641051	NC-2	Inner Balboa Street NCD	ZN03
6	1061048	NC-3	Geary Boulevard NCD	ZN03
7	1061018	NC-3	Geary Boulevard NCD	ZN03
1	1061023	NC-3	Geary Boulevard NCD	ZN03
8	1062022	NC-3	Geary Boulevard NCD	ZN03
	1062023	NC-3	Geary Boulevard NCD	ZN03
9	1062024	NC-3	Geary Boulevard NCD	ZN03
	1062025	NC-3	Geary Boulevard NCD	ZN03
10	1062026	NC-3	Geary Boulevard NCD	ZN03
	1062027	NC-3	Geary Boulevard NCD	ZN03
11	1063019	NC-3	Geary Boulevard NCD	ZN03
12	1063023	NC-3	Geary Boulevard NCD	ZN03
12	1063026	NC-3	Geary Boulevard NCD	ZN03
13	1064023	NC-3	Geary Boulevard NCD	ZN03
	1064024	NC-3	Geary Boulevard NCD	ZN03
14	1064031	NC-3	Geary Boulevard NCD	ZN03
	1064032	NC-3	Geary Boulevard NCD	ZN03
15	1064060	NC-3	Geary Boulevard NCD	ZN03
40	1065023	NC-3	Geary Boulevard NCD	ZN03
16	1065026A	NC-3	Geary Boulevard NCD	ZN03
17	1065053	NC-3	Geary Boulevard NCD	ZN03
11	1066021	NC-3	Geary Boulevard NCD	ZN03
18	1066022	NC-3	Geary Boulevard NCD	ZN03
,	1066023	NC-3	Geary Boulevard NCD	ZN03
19	1066026	NC-3	Geary Boulevard NCD	ZN03
_	1066027	NC-3	Geary Boulevard NCD	ZN03
20	1067021	NC-3	Geary Boulevard NCD	ZN03
24	1066057	NC-3	Geary Boulevard NCD	ZN03
21	1066060	NC-3	Geary Boulevard NCD	ZN03
22	1066061	NC-3	Geary Boulevard NCD	ZN03
	1066062	NC-3	Geary Boulevard NCD	ZN03
23	1066063	NC-3	Geary Boulevard NCD	ZN03
	1066064	NC-3	Geary Boulevard NCD	ZN03
24	1066065	NC-3	Geary Boulevard NCD	ZN03
_	1066066	NC-3	Geary Boulevard NCD	ZN03
25	1066067	NC-3	Geary Boulevard NCD	ZN03

	1067019	NC-3	Geary Boulevard NCD	ZN03
1	1067020	NC-3	Geary Boulevard NCD	ZN03
_	1067023	NC-3	Geary Boulevard NCD	ZN03
2	1067052	NC-3	Geary Boulevard NCD	ZN03
3	1067054	NC-3	Geary Boulevard NCD	ZN03
J	1067055	NC-3	Geary Boulevard NCD	ZN03
4	1067056	NC-3	Geary Boulevard NCD	ZN03
	1067057	NC-3	Geary Boulevard NCD	ZN03
5	1067058	NC-3	Geary Boulevard NCD	ZN03
_	1067059	NC-3	Geary Boulevard NCD	ZN03
6	1068001J	NC-3	Geary Boulevard NCD	ZN03
- II	1068002	NC-3	Geary Boulevard NCD	ZN03
7	1069013	NC-3	Geary Boulevard NCD	ZN03
8	1069015	NC-3	Geary Boulevard NCD	ZN03
۱۱ ۲	1069016	NC-3	Geary Boulevard NCD	ZN03
9	1069017B	NC-3	Geary Boulevard NCD	ZN03
	1069017C	NC-3	Geary Boulevard NCD	ZN03
10	1069045	NC-3	Geary Boulevard NCD	ZN03
	1070001A	NC-3	Geary Boulevard NCD	ZN03
11	1070003	NC-3	Geary Boulevard NCD	ZN03
40	1071001	NC-3	Geary Boulevard NCD	ZN03
12	1071003	NC-3	Geary Boulevard NCD	ZN03
13	1071004	NC-3	Geary Boulevard NCD	ZN03
13	1083004A	NC-3	Geary Boulevard NCD	ZN03
14	1083006	NC-3	Geary Boulevard NCD	ZN03
	1083007	NC-3	Geary Boulevard NCD	ZN03
15	1083009	NC-3	Geary Boulevard NCD	ZN03
	1084003	NC-3	Geary Boulevard NCD	ZN03
16	1084003A	NC-3	Geary Boulevard NCD	ZN03
47	1084003B	NC-3	Geary Boulevard NCD	ZN03
17	1084005	NC-3	Geary Boulevard NCD	ZN03
18	1084010	NC-3	Geary Boulevard NCD	ZN03
	1084011	NC-3	Geary Boulevard NCD	ZN03
19	1084012	NC-3	Geary Boulevard NCD	ZN03
	1084013	NC-3	Geary Boulevard NCD	ZN03
20	1084014	NC-3	Geary Boulevard NCD	ZN03
[[1084015	NC-3	Geary Boulevard NCD	ZN03
21	1084016	NC-3	Geary Boulevard NCD	ZN03
20	1084017	NC-3	Geary Boulevard NCD	ZN03
22	1084018	NC-3	Geary Boulevard NCD	ZN03
23	1084019	NC-3	Geary Boulevard NCD	ZN03
20	1084020	NC-3	Geary Boulevard NCD	ZN03
24	1084021	NC-3	Geary Boulevard NCD	ZN03
	1084022	NC-3	Geary Boulevard NCD	ZN03
25	1084023	NC-3	Geary Boulevard NCD	ZN03
24 25	1084022	NC-3	Geary Boulevard NCD	ZN03

,	1084024	NC-3	Geary Boulevard NCD	ZN03
1	1084025	NC-3	Geary Boulevard NCD	ZN03
2	1084026	NC-3	Geary Boulevard NCD	ZN03
2	1085001	NC-3	Geary Boulevard NCD	ZN03
3	1085029	NC-3	Geary Boulevard NCD	ZN03
	1085030	NC-3	Geary Boulevard NCD	ZN03
4	1085031	NC-3	Geary Boulevard NCD	ZN03
***************************************	1085068	NC-3	Geary Boulevard NCD	ZN03
5	1085044	NC-3	Geary Boulevard NCD	ZN03
	1085045	NC-3	Geary Boulevard NCD	ZN03
6	1085046	NC-3	Geary Boulevard NCD	ZN03
7	1085047	NC-3	Geary Boulevard NCD	ZN03
/	1085048	NC-3	Geary Boulevard NCD	ZN03
8	1085049	NC-3	Geary Boulevard NCD	ZN03
	1085050	NC-3	Geary Boulevard NCD	ZN03
9	1085051	NC-3	Geary Boulevard NCD	ZN03
	1085052	NC-3	Geary Boulevard NCD	ZN03
10	1085053	NC-3	Geary Boulevard NCD	ZN03 ·
11	1085054	NC-3	Geary Boulevard NCD	ZN03
11	1085055	NC-3	Geary Boulevard NCD	ZN03
40	1085056	NC-3	Geary Boulevard NCD	ZN03
12	1085057	NC-3	Geary Boulevard NCD	ZN03
13	1085058	NC-3	Geary Boulevard NCD	ZN03
13	1085059	NC-3	Geary Boulevard NCD	ZN03
14	1085060	NC-3	Geary Boulevard NCD	ZN03
- 1	1085061	NC-3	Geary Boulevard NCD	ZN03
15	1085062	NC-3	Geary Boulevard NCD	ZN03
	1085063	NC-3	Geary Boulevard NCD	ZN03
16	1085064	NC-3	Geary Boulevard NCD	ZN03
47	1085065	NC-3	Geary Boulevard NCD	ZN03
17	1085066	NC-3	Geary Boulevard NCD	ZN03
18	1085067	NC-3	Geary Boulevard NCD	ZN03
10	1085069	NC-3	Geary Boulevard NCD	ZN03
19	1085070	NC-3	Geary Boulevard NCD	ZN03
	1085071	NC-3	Geary Boulevard NCD	ZN03
20	1085072	NC-3	Geary Boulevard NCD	ZN03
	1085073	NC-3	Geary Boulevard NCD	ZN03
21	1085074	NC-3	Geary Boulevard NCD	ZN03
00	1085075	NC-3	Geary Boulevard NCD	ZN03
22	1085076	NC-3	Geary Boulevard NCD	ZN03
23	1085077	NC-3	Geary Boulevard NCD	ZN03
۷۵	1085078	NC-3	Geary Boulevard NCD	ZN03
24	1086001	NC-3	Geary Boulevard NCD	ZN03
- '	1086025	NC-3	Geary Boulevard NCD	ZN03
25	1086027	NC-3	Geary Boulevard NCD	ZN03

	1087001	NC-3	Geary Boulevard NCD	ZN03
1	1087022	NC-3	Geary Boulevard NCD	ZN03
2	1087024	NC-3	Geary Boulevard NCD	ZN03
2	1087026	NC-3	Geary Boulevard NCD	ZN03
3	1088001	NC-3	Geary Boulevard NCD	ZN03
	1088028	NC-3	Geary Boulevard NCD	ZN03
4	1088029	NC-3	Geary Boulevard NCD	ZN03
	1088030	NC-3	Geary Boulevard NCD	ZN03
5	1088031	NC-3	Geary Boulevard NCD	ZN03
	1088033	NC-3	Geary Boulevard NCD	ZN03
6	1088046	NC-3	Geary Boulevard NCD	ZN03
7	1088047	NC-3	Geary Boulevard NCD	ZN03
7	1088048	NC-3	Geary Boulevard NCD	ZN03
8	1088049	NC-3	Geary Boulevard NCD	ZN03
0	1088053	NC-3	Geary Boulevard NCD	ZN03
9	1088054	NC-3	Geary Boulevard NCD	ZN03
-	1088055	NC-3	Geary Boulevard NCD	ZN03
10	1088056	NC-3	Geary Boulevard NCD	ZN03
	1088057	NC-3	Geary Boulevard NCD	ZN03
11	1088058	NC-3	Geary Boulevard NCD	ZN03
40	1088059	NC-3	Geary Boulevard NCD	ZN03
12	1088060	NC-3	Geary Boulevard NCD	ZN03
13	1088061	NC-3	Geary Boulevard NCD	ZN03
13	1088062	NC-3	Geary Boulevard NCD	ZN03
14	1089001	NC-3	Geary Boulevard NCD	ZN03
	1089025	NC-3	Geary Boulevard NCD	ZN03
15	1089026	NC-3	Geary Boulevard NCD	ZN03
	1089028	NC-3	Geary Boulevard NCD	ZN03
16	1089029	NC-3	Geary Boulevard NCD	ZN03
4	1089030	NC-3	Geary Boulevard NCD	ZN03
17	1089031	NC-3	Geary Boulevard NCD	ZN03
18	1089032	NC-3	Geary Boulevard NCD	ZN03
10	1090001	NC-3	Geary Boulevard NCD	ZN03
19	1090024	NC-3	Geary Boulevard NCD	ZN03
.	1090026	NC-3	Geary Boulevard NCD	ZN03
20	1090027	NC-3	Geary Boulevard NCD	ZN03 .
	1090042	NC-3	Geary Boulevard NCD	ZN03
21	1091001	NC-3	Geary Boulevard NCD	ZN03
00	1091024	NC-3	Geary Boulevard NCD	ZN03
22	1091025	NC-3	Geary Boulevard NCD	ZN03
23	1091032	NC-3	Geary Boulevard NCD	ZN03
23	1092001	NC-3	Geary Boulevard NCD	ZN03
24	1092002	NC-3	Geary Boulevard NCD	ZN03
	1092031	NC-3	Geary Boulevard NCD	ZN03
25	1092032	NC-3	Geary Boulevard NCD	ZN03
11				

		,		
4	1092036	NC-3	Geary Boulevard NCD	ZN03
1	1092050	NC-3	Geary Boulevard NCD	ZN03
2	1092051	NC-3	Geary Boulevard NCD	ZN03
-	1092052	NC-3	Geary Boulevard NCD	ZN03
3	1092053	NC-3	Geary Boulevard NCD	ZN03
	1092054	NC-3	Geary Boulevard NCD	ZN03
4	1092055	NC-3	Geary Boulevard NCD	ZN03
	1092056	NC-3	Geary Boulevard NCD	ZN03
5	1092057	NC-3	Geary Boulevard NCD	ZN03
	1092058	NC-3	Geary Boulevard NCD	ZN03
6	1092059	NC-3	Geary Boulevard NCD	ZN03
7	1092060	NC-3	Geary Boulevard NCD	ZN03
/	1092061	NC-3	Geary Boulevard NCD	ZN03
8	1092062	NC-3	Geary Boulevard NCD	ZN03
	1092063	NC-3	Geary Boulevard NCD	ZN03
9	1092064	NC-3	Geary Boulevard NCD	ZN03
A.C. A.C. DEPENDANCE	1092065	NC-3	Geary Boulevard NCD	ZN03
10	1092066	NC-3	Geary Boulevard NCD	ZN03
	1092067	NC-3	Geary Boulevard NCD	ZN03
11	1092068	NC-3	Geary Boulevard NCD	ZN03
12	1092069	NC-3	Geary Boulevard NCD	ZN03
12	1092070	NC-3	Geary Boulevard NCD	ZN03
13	1092071	NC-3	Geary Boulevard NCD	ZN03
	1092072	NC-3	Geary Boulevard NCD	ZN03
14	1092073	NC-3	Geary Boulevard NCD	ZN03
	1433009	NC-3	Geary Boulevard NCD	ZN03
15	1433013	NC-3	Geary Boulevard NCD	ZN03
	1433014	NC-3	Geary Boulevard NCD	ZN03
16	1433061	NC-3	Geary Boulevard NCD	ZN03
47	1433065	NC-3	Geary Boulevard NCD	ZN03
17	1433066	NC-3	Geary Boulevard NCD	ZN03
18	1433067	NC-3	Geary Boulevard NCD	ZN03
10	1433068	NC-3	Geary Boulevard NCD	ZN03
19	1433069	NC-3	Geary Boulevard NCD	ZN03
	1434017	NC-3	Geary Boulevard NCD	ZN03
20	1434018	NC-3	Geary Boulevard NCD	ZN03
	1434019	NC-3	Geary Boulevard NCD	ZN03
21	1434020	NC-3	Geary Boulevard NCD	ZN03
00	1434046	NC-3	Geary Boulevard NCD	ZN03
22	1435013B	NC-3	Geary Boulevard NCD	ZN03
22	1435014	NC-3	Geary Boulevard NCD	ZN03
23	1435016	NC-3	Geary Boulevard NCD	ZN03
24	1435017	NC-3	Geary Boulevard NCD	ZN03
	1435018	NC-3	Geary Boulevard NCD	ZN03
25	1435019	NC-3	Geary Boulevard NCD	ZN03

			· · · · · · · · · · · · · · · · · · ·	
,	1435020	NC-3	Geary Boulevard NCD	ZN03
1	1435047	NC-3	Geary Boulevard NCD	ZN03
2	1436017	NC-3	Geary Boulevard NCD	ZN03
- 11	1436018	NC-3	Geary Boulevard NCD	ZN03
3	1436019	NC-3	Geary Boulevard NCD	ZN03
	1436020	NC-3	Geary Boulevard NCD	ZN03
4	1436021	NC-3	Geary Boulevard NCD	ZN03
	1436022	NC-3	Geary Boulevard NCD	ZN03
5	1436023	NC-3	Geary Boulevard NCD	ZN03
	1436048	NC-3	Geary Boulevard NCD	ZN03
6	1436049	NC-3	Geary Boulevard NCD	ZN03
7	1436050	NC-3	Geary Boulevard NCD	ZN03
'	1436051	NC-3	Geary Boulevard NCD	ZN03
8	1436052	NC-3	Geary Boulevard NCD	ZN03
	1436053	NC-3	Geary Boulevard NCD	ZN03
9	1436054	NC-3	Geary Boulevard NCD	ZN03
	1437016	NC-3	Geary Boulevard NCD	ZN03
10	1437017	NC-3	Geary Boulevard NCD	ZN03
	1437018	NC-3	Geary Boulevard NCD	ZN03
11	1437019	NC-3	Geary Boulevard NCD	ZN03
12	1437019A	NC-3	Geary Boulevard NCD	ZN03
12	1437020	NC-3	Geary Boulevard NCD	ZN03
13	1437021	NC-3	Geary Boulevard NCD	ZN03
	1437046	NC-3	Geary Boulevard NCD	ZN03
14	1438010	NC-3	Geary Boulevard NCD	ZN03
	1438011	NC-3	Geary Boulevard NCD	ZN03
15	1438012	NC-3	Geary Boulevard NCD	ZN03
	1438013	NC-3	Geary Boulevard NCD	ZN03
16	1438014	NC-3	Geary Boulevard NCD	ZN03
17	1438016	NC-3	Geary Boulevard NCD	ZN03
17	1438017	NC-3	Geary Boulevard NCD	ZN03
18	1438017A	NC-3	Geary Boulevard NCD	ZN03
'0	1438018	NC-3	Geary Boulevard NCD	ZN03
19	1438019	NC-3	Geary Boulevard NCD	ZN03
	1438020	NC-3	Geary Boulevard NCD	ZN03
20	1438021	NC-3	Geary Boulevard NCD	ZN03
	1438022	NC-3	Geary Boulevard NCD	ZN03
21	1438023	NC-3	Geary Boulevard NCD	ZN03
22	1438024	NC-3	Geary Boulevard NCD	ZN03
22	1438051	NC-3	Geary Boulevard NCD	ZN03
23	1438052	NC-3	Geary Boulevard NCD	ZN03
-	1439019	NC-3	Geary Boulevard NCD	ZN03
24	1439020	NC-3	Geary Boulevard NCD	ZN03
	1439021	NC-3	Geary Boulevard NCD	ZN03
25	1439022	NC-3	Geary Boulevard NCD	ZN03
H				

1		•		
	1439023	NC-3	Geary Boulevard NCD	ZN03
1	1439055	NC-3	Geary Boulevard NCD	ZN03
2	1439056	NC-3	Geary Boulevard NCD	ZN03
~	1439057	NC-3	Geary Boulevard NCD	ZN03
3	1439059	NC-3	Geary Boulevard NCD	ZN03
	1439060	NC-3	Geary Boulevard NCD	ZN03
4	1439061	NC-3	Geary Boulevard NCD	ZN03
	1439063	NC-3	Geary Boulevard NCD	ZN03
5	1439064	NC-3	Geary Boulevard NCD	ZN03
	1440021	NC-3	Geary Boulevard NCD	ZN03
6	1440039	NC-3	Geary Boulevard NCD	ZN03
7	1441018	NC-3	Geary Boulevard NCD	ZN03
1	1441035	NC-3	Geary Boulevard NCD	ZN03
8	1442020	NC-3	Geary Boulevard NCD	ZN03
	1442021	NC-3	Geary Boulevard NCD	ZN03
9	1442024	NC-3	Geary Boulevard NCD	ZN03
	1442025	NC-3	Geary Boulevard NCD	ZN03
10	1442026	NC-3	Geary Boulevard NCD	ZN03
	1442026A	NC-3	Geary Boulevard NCD	ZN03
11	1442049	NC-3	Geary Boulevard NCD	ZN03
40	1443016	NC-3	Geary Boulevard NCD	ZN03
12	1443019	NC-3	Geary Boulevard NCD	ZN03
13	1443020	NC-3	Geary Boulevard NCD	ZN03
	1443024	NC-3	Geary Boulevard NCD	ZN03
14	1443042	NC-3	Geary Boulevard NCD	ZN03
	1444018	NC-3	Geary Boulevard NCD	ZN03
15	1444018A	NC-3	Geary Boulevard NCD	ZN03
	1444019	NC-3	Geary Boulevard NCD	ZN03
16	1444021	NC-3	Geary Boulevard NCD	ZN03
47	1444022	NC-3	Geary Boulevard NCD	ZN03
17	1444023	NC-3	Geary Boulevard NCD	ZN03
18	1446024	NC-3	Geary Boulevard NCD	ZN03
10	1446025	NC-3	Geary Boulevard NCD	ZN03
19	1446026	NC-3	Geary Boulevard NCD	ZN03
	1446027	NC-3	Geary Boulevard NCD	ZN03
20	1446028	NC-3	Geary Boulevard NCD	ZN03
	1447019	NC-3	Geary Boulevard NCD	ZN03
21	1447020A	NC-3	Geary Boulevard NCD	ZN03
22	1447021	NC-3	Geary Boulevard NCD	ZN03
22	1447023	NC-3	Geary Boulevard NCD	ZN03
23	1447023C	NC-3	Geary Boulevard NCD	ZN03
23	1447049	NC-3	Geary Boulevard NCD	ZN03
24	1447050	NC-3	Geary Boulevard NCD	ZN03
-	1447051	NC-3	Geary Boulevard NCD	ZN03
25	1448045	NC-3	Geary Boulevard NCD	ZN03
- 11				

1	1449019	NC-3	Geary Boulevard NCD	ZN03
I	1449019A	NC-3	Geary Boulevard NCD	ZN03
2	1449020	NC-3	Geary Boulevard NCD	ZN03
_	1449021	NC-3	Geary Boulevard NCD	ZN03
3	1449021A	NC-3	Geary Boulevard NCD	ZN03
	1449021B	NC-3	Geary Boulevard NCD	ZN03
4	1449022	NC-3	Geary Boulevard NCD	ZN03
_	1449024	NC-3	Geary Boulevard NCD	ZN03
5	1450019A	NC-3	Geary Boulevard NCD	ZN03
	1450019B	NC-3	Geary Boulevard NCD	ZN03
6	1450048	NC-3	Geary Boulevard NCD	ZN03
7	1450049	NC-3	Geary Boulevard NCD	ZN03
'	1450051	NC-3	Geary Boulevard NCD	ZN03
8	1450056	NC-3	Geary Boulevard NCD	ZN03
	1450057	NC-3	Geary Boulevard NCD	ZN03
9	1450058	NC-3	Geary Boulevard NCD	ZN03
	1450059	NC-3	Geary Boulevard NCD	ZN03
10	1450060	NC-3	Geary Boulevard NCD	ZN03
	1450061	NC-3	Geary Boulevard NCD	ZN03
11	1450062	NC-3	Geary Boulevard NCD	ZN03
40	1450063	NC-3	Geary Boulevard NCD	ZN03
12	1450064	NC-3	Geary Boulevard NCD	ZN03
13	1450065	NC-3	Geary Boulevard NCD	ZN03
10	1450066	. NC-3	Geary Boulevard NCD	ZN03
14	1450067	NC-3	Geary Boulevard NCD	ZN03
	1450068	NC-3	Geary Boulevard NCD	ZN03
15	1450069	NC-3	Geary Boulevard NCD	ZN03
	1450070	NC-3	Geary Boulevard NCD	ZN03
16	1450071	NC-3	Geary Boulevard NCD	ZN03
47	1450072	NC-3	Geary Boulevard NCD	ZN03
17	1450073	NC-3	Geary Boulevard NCD	ZN03
18	1450074	NC-3	Geary Boulevard NCD	ZN03
	1450075	NC-3	Geary Boulevard NCD	ZN03
19	1450076	NC-3	Geary Boulevard NCD	ZN03
	1450077	NC-3	Geary Boulevard NCD	ZN03
20	1450078	NC-3	Geary Boulevard NCD	ZN03
	1450079	NC-3	Geary Boulevard NCD	ZN03
21	1450080	NC-3	Geary Boulevard NCD	ZN03
00	1450081	NC-3	Geary Boulevard NCD	ZN03
22	1450082	NC-3	Geary Boulevard NCD	ZN03
23	1450083	NC-3	Geary Boulevard NCD	ZN03
20	1450084	NC-3	Geary Boulevard NCD	ZN03
24	1450085	NC-3	Geary Boulevard NCD	ZN03
- ·	1450086	NC-3	Geary Boulevard NCD	ZN03
25	1450087	NC-3	Geary Boulevard NCD	ZN03

	Management of the Control of the Con			
4	1450088	NC-3	Geary Boulevard NCD	ZN03
1	1450089	NC-3	Geary Boulevard NCD	ZN03
2	1450090	NC-3	Geary Boulevard NCD	ZN03
2	1450091	NC-3	Geary Boulevard NCD	ZN03
3	1450092	NC-3	Geary Boulevard NCD	ZN03
Ū	1450093	NC-3	Geary Boulevard NCD	ZN03
4	1450094	· NC-3	Geary Boulevard NCD	ZN03
	1450095	NC-3	Geary Boulevard NCD	ZN03
5	1450096	NC-3	Geary Boulevard NCD	ZN03
_	1450097	NC-3	Geary Boulevard NCD	ZN03
6	1450098	NC-3	Geary Boulevard NCD	ZN03
7	1450099	NC-3	Geary Boulevard NCD	ZN03
1	1450100	NC-3	Geary Boulevard NCD	ZN03
8	1450101	NC-3	Geary Boulevard NCD	ZN03
J	1450102	NC-3	Geary Boulevard NCD	ZN03
9	1450103	NC-3	Geary Boulevard NCD	ZN03
	1450104	NC-3	Geary Boulevard NCD	ZN03
10	1450105	NC-3	Geary Boulevard NCD	ZN03
	1450106	NC-3	Geary Boulevard NCD	ZN03
11	1450107	NC-3	Geary Boulevard NCD	ZN03
40	1450108	NC-3	Geary Boulevard NCD	ZN03
12	1450109	NC-3	Geary Boulevard NCD	ZN03
13	1450110	NC-3	Geary Boulevard NCD	ZN03
10	1450111	NC-3	Geary Boulevard NCD	ZN03 .
14	1450112	NC-3	Geary Boulevard NCD	ZN03
	1450113	NC-3	Geary Boulevard NCD	ZN03
15	1450114	NC-3	Geary Boulevard NCD	ZN03
	1450115	NC-3	Geary Boulevard NCD	ZN03
16	1450116	NC-3	Geary Boulevard NCD	ZN03
47	1450117	NC-3	Geary Boulevard NCD	ZN03
17	1450118	NC-3	Geary Boulevard NCD	ZN03
18	1450119	NC-3	Geary Boulevard NCD	ZN03
10	1450120	NC-3	Geary Boulevard NCD	ZN03
19	1450121	NC-3	Geary Boulevard NCD	ZN03
	1450122	NC-3	Geary Boulevard NCD	ZN03
20	1450123	NC-3	Geary Boulevard NCD	ZN03
	1450124	NC-3	Geary Boulevard NCD	ZN03
21	1450125	NC-3	Geary Boulevard NCD	ZN03
00	1450126	NC-3	Geary Boulevard NCD	ZN03
22	1450127	NC-3	Geary Boulevard NCD	ZN03
23	1450128	NC-3	Geary Boulevard NCD	ZN03
20	1450129	NC-3	Geary Boulevard NCD	ZN03
24	1450130	NC-3	Geary Boulevard NCD	ZN03
- '	1450131	NC-3	Geary Boulevard NCD	ZN03
25	1450132	NC-3	Geary Boulevard NCD	ZN03
l				

,	1450133	NC-3	Geary Boulevard NCD	ZN03
1	1450134	NC-3	Geary Boulevard NCD	ZN03
2	1450135	NC-3	Geary Boulevard NCD	ZN03
2	1450136	NC-3	Geary Boulevard NCD	ZN03
3	1450137	NC-3	Geary Boulevard NCD	ZN03
	1450138	NC-3	Geary Boulevard NCD	ZN03
4	1450139	NC-3	Geary Boulevard NCD	ZN03
- []	1450140	NC-3	Geary Boulevard NCD	ZN03
5	1450141	NC-3	Geary Boulevard NCD	ZN03
	1526001	NC-3	Geary Boulevard NCD	ZN03
6	1526029	NC-3	Geary Boulevard NCD	ZN03
7	1526031	NC-3	Geary Boulevard NCD	ZN03
'	1526033	NC-3	Geary Boulevard NCD	ZN03
8	1526034	NC-3	Geary Boulevard NCD	ZN03
·	1526035	NC-3	Geary Boulevard NCD	ZN03
9	1527001	NC-3	Geary Boulevard NCD	ZN03
- 1	1527036	NC-3	Geary Boulevard NCD	ZN03
10	1527037	NC-3	Geary Boulevard NCD	ZN03
	1527038	NC-3	Geary Boulevard NCD	ZN03
11	1528001	NC-3	Geary Boulevard NCD	ZN03
40	1528033	NC-3	Geary Boulevard NCD	ZN03
12	1528035	NC-3	Geary Boulevard NCD	ZN03
13	1528036	NC-3	Geary Boulevard NCD	ZN03
13	1528038	NC-3	Geary Boulevard NCD	ZN03
14	1528039	NC-3	Geary Boulevard NCD	ZN03
· ·	1528040	NC-3	Geary Boulevard NCD	ZN03
15	1528041	NC-3	Geary Boulevard NCD	ZN03
[]	1528042	NC-3	Geary Boulevard NCD	ZN03
16	1529001	NC-3	Geary Boulevard NCD	ZN03
47	1529043	NC-3	Geary Boulevard NCD	ZN03
17	1529044	NC-3	Geary Boulevard NCD	ZN03
18	1529045	NC-3	Geary Boulevard NCD	ZN03
	1529046	NC-3	Geary Boulevard NCD	ZN03
19	1529047	NC-3	Geary Boulevard NCD	ZN03
	1529048	NC-3	Geary Boulevard NCD	ZN03
20	1529049	NC-3	Geary Boulevard NCD	ZN03
. 11	1530001	NC-3	Geary Boulevard NCD	ZN03
21	1530028	NC-3	Geary Boulevard NCD	ZN03
00	1530029	NC-3	Geary Boulevard NCD	ZN03
22	1530031	NC-3	Geary Boulevard NCD	ZN03
23	1532032D	NC-3	Geary Boulevard NCD	ZN03
23	1532032E	NC-3	Geary Boulevard NCD	ZN03
24	1532032F	NC-3	Geary Boulevard NCD	ZN03
- ·	1532042	NC-3	Geary Boulevard NCD	ZN03
25	1532043	NC-3	Geary Boulevard NCD	ZN03

- 11				
	1532044	NC-3	Geary Boulevard NCD	ZN03
1	1532045	NC-3	Geary Boulevard NCD	ZN03
2	1532046	NC-3	Geary Boulevard NCD	ZN03
ا ۲	1532047	NC-3	Geary Boulevard NCD	ZN03
3	1532048	NC-3	Geary Boulevard NCD	ZN03
	1532049	NC-3	Geary Boulevard NCD	ZN03
4	1532050	NC-3	Geary Boulevard NCD	ZN03
	1532051	NC-3	Geary Boulevard NCD	ZN03
5	1532052	NC-3	Geary Boulevard NCD	ZN03
	1532053	NC-3	Geary Boulevard NCD	ZN03
6	1532054	NC-3	Geary Boulevard NCD	ZN03
7	1532055	NC-3	Geary Boulevard NCD	ZN03
'	1532056	NC-3	Geary Boulevard NCD	ZN03
8	1532057	NC-3	Geary Boulevard NCD	ZN03
	1532058	NC-3	Geary Boulevard NCD	ZN03
9	1533001	NC-3	Geary Boulevard NCD	ZN03
	1533040	NC-3	Geary Boulevard NCD	ZN03
10	1533041	NC-3	Geary Boulevard NCD	ZN03
	1533042	NC-3	Geary Boulevard NCD	ZN03
11	1533042A	NC-3	Geary Boulevard NCD	ZN03
40	1533043	NC-3	Geary Boulevard NCD	ZN03
12	1533044	NC-3	Geary Boulevard NCD	ZN03
13	1534001	NC-3	Geary Boulevard NCD	ZN03
13	1534038	NC-3	Geary Boulevard NCD	ZN03
14	1534039	NC-3	Geary Boulevard NCD	ZN03
· ·	1534040	NC-3	Geary Boulevard NCD	ZN03
15	1534041	NC-3	Geary Boulevard NCD	ZN03
	1534042	NC-3	Geary Boulevard NCD	ZN03
16	1535001	NC-3	Geary Boulevard NCD	ZN03
47	1535041	NC-3	Geary Boulevard NCD	ZN03
17	1535046	NC-3	Geary Boulevard NCD	ZN03
18	1536001	NC-3	Geary Boulevard NCD	ZN03
10	1536041	NC-3	Geary Boulevard NCD	ZN0.3
19	1536043	NC-3	Geary Boulevard NCD	ZN03
	1536048	NC-3	Geary Boulevard NCD	ZN03
20	1537001	NC-3	Geary Boulevard NCD	ZN03
	1537044	NC-3	Geary Boulevard NCD	ZN03
21	1537049	NC-3	Geary Boulevard NCD	ZN03
00	1537050	NC-3	Geary Boulevard NCD	ZN03
22	1537051	NC-3	Geary Boulevard NCD	ZN03
23	1537052	NC-3	Geary Boulevard NCD	ZN03
23	1537053	NC-3	Geary Boulevard NCD	ZN03
24	1537054	NC-3	Geary Boulevard NCD	ZN03
- ·	1537055	NC-3	Geary Boulevard NCD	ZN03
25	1537056	NC-3	Geary Boulevard NCD	ZN03
20	1007000	110-3	Geary Doulevard NOD	LINUS

js.				
	1537057	NC-3	Geary Boulevard NCD	ZN03
1	1537058	NC-3	Geary Boulevard NCD	ZN03
2	1537059	NC-3	Geary Boulevard NCD	ZN03
2	1537060	NC-3	Geary Boulevard NCD	ZN03
3	1537061	NC-3	Geary Boulevard NCD	ZN03
	1537062	NC-3	Geary Boulevard NCD	ZN03
4	1537063	NC-3	Geary Boulevard NCD	ZN03
	1537064	NC-3	Geary Boulevard NCD	ZN03
5	1537065	NC-3	Geary Boulevard NCD	ZN03
_	1537066	NC-3	Geary Boulevard NCD	ZN03
6	1537067	NC-3	Geary Boulevard NCD	ZN03
- II	1537068	NC-3	Geary Boulevard NCD	ZN03
7	1537069	NC-3	Geary Boulevard NCD	ZN03
8	1537070	NC-3	Geary Boulevard NCD	ZN03
	1537071	NC-3	Geary Boulevard NCD	ZN03
9	1537072	NC-3	Geary Boulevard NCD	ZN03
	1538001	NC-3	Geary Boulevard NCD	ZN03
10	1538031	NC-3	Geary Boulevard NCD	ZN03
	1538033	NC-3	Geary Boulevard NCD	ZN03
11	1538034	NC-3	Geary Boulevard NCD	ZN03
12	1538035	NC-3	Geary Boulevard NCD	ZN03
12	1538036	NC-3	Geary Boulevard NCD	ZN03
13	1538037	NC-3	Geary Boulevard NCD	ZN03
.	1539003	NC-3/RM-1	Geary Boulevard NCD/RM-1	ZN03
14	1540001A	NC-3	Geary Boulevard NCD	ZN03
	1540050	NC-3	Geary Boulevard NCD	ZN03
15	1540051	NC-3	Geary Boulevard NCD	ZN03
40	1541001	NC-3	Geary Boulevard NCD	ZN03
16	1541002	NC-3	Geary Boulevard NCD	ZN03
17	1541040	NC-3	Geary Boulevard NCD	ZN03
17	1541042	NC-3	Geary Boulevard NCD	ZN03
18	1541045	NC-3	Geary Boulevard NCD	ZN03
	1542001	NC-3	Geary Boulevard NCD	ZN03
19	1542042	NC-3	Geary Boulevard NCD	ZN03
	1542045	NC-3	Geary Boulevard NCD	ZN03
20	1542046	NC-3	Geary Boulevard NCD	ZN03
24	1542047	NC-3	Geary Boulevard NCD	ZN03
21	1542048	NC-3	Geary Boulevard NCD	ZN03
22	1543042	NC-3	Geary Boulevard NCD	ZN03
	1543043	NC-3	Geary Boulevard NCD	ZN03
23	1543044	NC-3	Geary Boulevard NCD	ZN03
	1543045	NC-3	Geary Boulevard NCD	ZN03
24	1543046	NC-3	Geary Boulevard NCD	ZN03
0-	1543047	NC-3	Geary Boulevard NCD	ZN03
25	1543050	NC-3	Geary Boulevard NCD	ZN03

1543051	NC-3	Geary Boulevard NCD	ZN03
1543052	NC-3	Geary Boulevard NCD	ZN03
1543053	NC-3	Geary Boulevard NCD	ZN03
1543054	NC-3	Geary Boulevard NCD	ZN03
1543055	NC-3	Geary Boulevard NCD	ZN03
1543056	NC-3	Geary Boulevard NCD	ZN03
1543057	NC-3	Geary Boulevard NCD	ZN03
1543058	NC-3	Geary Boulevard NCD	ZN03
1543059	NC-3	Geary Boulevard NCD	ZN03
1543060	NC-3	Geary Boulevard NCD	ZN03
1543061	NC-3	Geary Boulevard NCD	ZN03
1543062	NC-3	Geary Boulevard NCD	ZN03
1543063	NC-3	Geary Boulevard NCD	ZN03

Section 5. Sheet ZN04 of the Zoning Map of the City and County of San Francisco is hereby amended, as follows:

Block and Lot Number	Use District To Be Superseded	Use District Hereby Approved	Zoning Map Sheet
1575018	NC-2	Outer Balboa Street NCD	ZN04
1576007	NC-2	Outer Balboa Street NCD	ZN04
1576008	NC-2	Outer Balboa Street NCD	ZN04
1576009	NC-2	Outer Balboa Street NCD	ZN04
1576010	NC-2	Outer Balboa Street NCD	ZN04
1576011	NC-2	Outer Balboa Street NCD	ZN04
1576014	NC-2	Outer Balboa Street NCD	ZN04
1576015	NC-2	Outer Balboa Street NCD	ZN04
1576020	NC-2	Outer Balboa Street NCD	ZN04
1576021	NC-2	Outer Balboa Street NCD	ZN04
1577013	NC-2	Outer Balboa Street NCD	ZN04
1577013A	NC-2	Outer Balboa Street NCD	ZN04
1577013B	NC-2	Outer Balboa Street NCD	ZN04
1577013C	NC-2	Outer Balboa Street NCD	ZN04
1577013D	NC-2	Outer Balboa Street NCD	ZN04
1577013E	NC-2	Outer Balboa Street NCD	ZN04
1577013F	NC-2	Outer Balboa Street NCD	ZN04
1578014	NC-2	Outer Balboa Street NCD	ZN04
1578014A	NC-2	Outer Balboa Street NCD	ZN04
1578014B	NC-2	Outer Balboa Street NCD	ZN04
1578014C	NC-2	Outer Balboa Street NCD	ZN04
1578014D	NC-2	Outer Balboa Street NCD	ZN04
1578014G	NC-2	Outer Balboa Street NCD	ZN04
1578041	NC-2	Outer Balboa Street NCD	ZN04

4	1578042	NC-2	Outer Balboa Street NCD	ZN04
. 1	1578043	NC-2	Outer Balboa Street NCD	ZN04
2	1578044	NC-2	Outer Balboa Street NCD	ZN04
_	1579017	NC-2	Outer Balboa Street NCD	ZN04
3	1579017G	NC-2	Outer Balboa Street NCD	ZN04
	1579020	NC-2	Outer Balboa Street NCD	ZN04
4	1579021	NC-2	Outer Balboa Street NCD	ZN04
	1579022	NC-2	Outer Balboa Street NCD	ZN04
5	1579023	NC-2	Outer Balboa Street NCD	ZN04
	1579024	NC-2	Outer Balboa Street NCD	ZN04
6	1579025	NC-2	Outer Balboa Street NCD	ZN04
7	1579026	NC-2	Outer Balboa Street NCD	ZN04
1	1579027	NC-2	Outer Balboa Street NCD	ZN04
8	1579028	NC-2	Outer Balboa Street NCD	ZN04
	1579029	NC-2	Outer Balboa Street NCD	ZN04
9	1579030	NC-2	Outer Balboa Street NCD	ZN04
	1579031	NC-2	Outer Balboa Street NCD	ZN04
10	1579032	NC-2	Outer Balboa Street NCD	ZN04
	1579033	NC-2	Outer Balboa Street NCD	ZN04
11	1579034	NC-2	Outer Balboa Street NCD	ZN04
40	1579035	NC-2	Outer Balboa Street NCD	ZN04
12	1579036	NC-2	Outer Balboa Street NCD	ZN04
13	1579037	NC-2	Outer Balboa Street NCD	ZN04
10	1579038	NC-2	Outer Balboa Street NCD	ZN04
14	1579039	NC-2	Outer Balboa Street NCD	ZN04
	1580003A	NC-2	Outer Balboa Street NCD	ZN04
15	1580005	NC-2	Outer Balboa Street NCD	ZN04
	1580005A	NC-2	Outer Balboa Street NCD	ZN04
16	1580005B	NC-2	Outer Balboa Street NCD	ZN04
47	1580005C	NC-2	Outer Balboa Street NCD	ZN04
17	1580005F	NC-2	Outer Balboa Street NCD	ZN04
18	1580005G	NC-2	Outer Balboa Street NCD	ZN04
10	1581007G	NC-2	Outer Balboa Street NCD	ZN04
19	1581007H	NC-2	Outer Balboa Street NCD	ZN04
	15810071	NC-2	Outer Balboa Street NCD	ZN04
20	1581007J	NC-2	Outer Balboa Street NCD	ZN04
	1581010	NC-2	Outer Balboa Street NCD	ZN04
21	1581033	NC-2	Outer Balboa Street NCD	ZN04
00	1581034	NC-2	Outer Balboa Street NCD	ZN04
22	1581035	NC-2	Outer Balboa Street NCD	ZN04
23	1606001	NC-2	Outer Balboa Street NCD	ZN04
23	1606044	NC-2	Outer Balboa Street NCD	ZN04
24	1606045	NC-2	Outer Balboa Street NCD	ZN04
- '	1606046	NC-2	Outer Balboa Street NCD	ZN04
25	1606047	NC-2	Outer Balboa Street NCD	ZN04

	1606048	NC-2	Outer Balboa Street NCD	ZN04
1	1606049	NC-2	Outer Balboa Street NCD	ZN04
2	1606050	NC-2	Outer Balboa Street NCD	ZN04
2	1606051	NC-2	Outer Balboa Street NCD	ZN04
3	1606052	NC-2	Outer Balboa Street NCD	ZN04
	1606053	NC-2	Outer Balboa Street NCD	ZN04
4	1606054	NC-2	Outer Balboa Street NCD	ZN04
	1606055	NC-2	Outer Balboa Street NCD	ZN04
5	1606056	NC-2	Outer Balboa Street NCD	ZN04
	1606057	NC-2	Outer Balboa Street NCD	ZN04
6	1606058	NC-2	Outer Balboa Street NCD	ZN04
7	1606059	NC-2	Outer Balboa Street NCD	ZN04
/	1606060	NC-2	Outer Balboa Street NCD	ZN04
8	1607001	NC-2	Outer Balboa Street NCD	ZN04
0 1	1607022B	NC-2	Outer Balboa Street NCD	ZN04
9	1607022C	NC-2	Outer Balboa Street NCD	ZN04
- 11	1607023	NC-2	Outer Balboa Street NCD	ZN04
10	1607024	NC-2	Outer Balboa Street NCD	ZN04
	1607025	NC-2	Outer Balboa Street NCD	ZN04
11	1608001	NC-2	Outer Balboa Street NCD	ZN04
40	1608018	NC-2	Outer Balboa Street NCD	ZN04
12	1608019	NC-2	Outer Balboa Street NCD	ZN04
13	1609001	NC-2	Outer Balboa Street NCD	ZN04
13	1609021F	NC-2	Outer Balboa Street NCD	ZN04
14	1609022	NC-2	Outer Balboa Street NCD	ZN04
•	1609022A	NC-2	Outer Balboa Street NCD	ZN04
15	1609023	NC-2	Outer Balboa Street NCD	ZN04
	1610001	NC-2	Outer Balboa Street NCD	ZN04
16	1610033	NC-2	Outer Balboa Street NCD	ZN04
47	1610037	NC-2	Outer Balboa Street NCD	ZN04
17	1610039	NC-2	Outer Balboa Street NCD	ZN04
18	1610040	NC-2	Outer Balboa Street NCD	ZN04
10	1611001	NC-2	Outer Balboa Street NCD	ZN04
19	1611001A	NC-2	Outer Balboa Street NCD	ZN04
.	1611001C	NC-2	Outer Balboa Street NCD	ZN04
20	1611001E	NC-2	Outer Balboa Street NCD	ZN04
	1611001F	NC-2	Outer Balboa Street NCD	ZN04
21	1611001G	NC-2	Outer Balboa Street NCD	ZN04
00	1611001H	NC-2	Outer Balboa Street NCD	ZN04
22	1612023	NC-2	Outer Balboa Street NCD	ZN04
23	1612024	NC-2	Outer Balboa Street NCD	ZN04
23	1612025	NC-2	Outer Balboa Street NCD	ZN04
24	1451019	NC-3	Geary Boulevard NCD	ZN04
- '	1451020	NC-3	Geary Boulevard NCD	ZN04
25	1451022	NC-3	Geary Boulevard NCD	ZN04

	1451023	NC-3	Geary Boulevard NCD	ZŇ04	
1	1451024	NC-3	Geary Boulevard NCD	ZN04	
2	1451026	NC-3	Geary Boulevard NCD	ZN04	
2	1451047	NC-3	Geary Boulevard NCD	ZN04	
3	1452019	NC-3	Geary Boulevard NCD	ZN04	
	1452020	NC-3	Geary Boulevard NCD	ZN04	
4	1452021	NC-3	Geary Boulevard NCD	ZN04	
	1452022	NC-3	Geary Boulevard NCD	ZN04	
5	1452045	NC-3	Geary Boulevard NCD	ZN04	
	1453017A	NC-3	Geary Boulevard NCD	ZN04	Į.
6	1453018	NC-3	Geary Boulevard NCD	ZN04	
7	1453019	NC-3	Geary Boulevard NCD	ZN04	
<i>'</i>	1453020	NC-3	Geary Boulevard NCD	ZN04	
8	1453022	NC-3	Geary Boulevard NCD	ZN04	
	1453023	NC-3	Geary Boulevard NCD	ZN04	
9	1453024	NC-3	Geary Boulevard NCD	ZN04	
	1454018	NC-3	Geary Boulevard NCD	ZN04	
10	1454019	NC-3	Geary Boulevard NCD	ZN04	
	1454021	NC-3	Geary Boulevard NCD	ZN04	
11	1454022	NC-3	Geary Boulevard NCD	ZN04	
12	1454022A	NC-3	Geary Boulevard NCD	ZN04	
12	1454022E	NC-3	Geary Boulevard NCD	ZN04	
13	1454022F	NC-3	Geary Boulevard NCD	ZN04	
	1456016	NC-3	Geary Boulevard NCD	ZN04	
14	1456019	NC-3	Geary Boulevard NCD	ZN04	
	1456020	NC-3	Geary Boulevard NCD	ZN04	
15	1456021	NC-3	Geary Boulevard NCD	ZN04	
	1456022	NC-3	Geary Boulevard NCD	ZN04	
16	1456023	NC-3	Geary Boulevard NCD	ZN04	
ا جا	1456052	NC-3	Geary Boulevard NCD	ZN04	
17	1456053	NC-3	Geary Boulevard NCD	ZN04	
18	1456054	NC-3	Geary Boulevard NCD	ZN04	
'	1456055	NC-3	Geary Boulevard NCD	ZN04	
19	1456056	NC-3	Geary Boulevard NCD	ZN04	
	1456057	NC-3	Geary Boulevard NCD	ZN04	
20	1456058	NC-3	Geary Boulevard NCD	ZN04	
	1457019	NC-3	Geary Boulevard NCD	ZN04	
21	1457020	NC-3	Geary Boulevard NCD	ZN04	
,,	1457021	NC-3	Geary Boulevard NCD	ZN04	
22	1457022	NC-3	Geary Boulevard NCD	ZN04	
23	1457022A	NC-3	Geary Boulevard NCD	ZN04	
.5	1457023	NC-3	Geary Boulevard NCD	ZN04	
24	1457024	NC-3	Geary Boulevard NCD	ZN04	
- ·	1457069	NC-3	Geary Boulevard NCD	ZN04	
25	1458018	NC-3	Geary Boulevard NCD	ZN04	

ا بر	1458023	NC-3	Geary Boulevard NCD	ZN04
1	1458041	NC-3	Geary Boulevard NCD	ZN04
2	1459005	NC-3	Geary Boulevard NCD	ZN04
2	1459006	NC-3	Geary Boulevard NCD	ZN04
3	1459008	NC-3	Geary Boulevard NCD	ZN04
	1459009	NC-3	Geary Boulevard NCD	ZN04
4	1459010	NC-3	Geary Boulevard NCD	ZN04
	1459033	NC-3	Geary Boulevard NCD	ZN04
5	1517037	NC-3	Geary Boulevard NCD	ZN04
_	1518001	NC-3	Geary Boulevard NCD	ZN04
6	1518027A	NC-3	Geary Boulevard NCD	ZN04
-,	1518028	NC-3	Geary Boulevard NCD	ZN04
7	1518029	NC-3	Geary Boulevard NCD	ZN04
8	1518033	NC-3	Geary Boulevard NCD	ZN04
0	1519001	NC-3	Geary Boulevard NCD	ZN04
9	1519035A	NC-3	Geary Boulevard NCD	ZN04
	1519036	NC-3	Geary Boulevard NCD	ZN04
10	1519037	NC-3	Geary Boulevard NCD	ZN04
	1519039	NC-3	Geary Boulevard NCD	ZN04
11	1519043	NC-3	Geary Boulevard NCD	ZN04
40	1519044	NC-3	Geary Boulevard NCD	ZN04
12	1519045	NC-3	Geary Boulevard NCD	ZN04
13	1519046	NC-3	Geary Boulevard NCD	ZN04
13	1519047	NC-3	Geary Boulevard NCD	ZN04
14	1519048	NC-3	Geary Boulevard NCD	ZN04
· ·	1519049	NC-3	Geary Boulevard NCD	ZN04
15	1519050	NC-3	Geary Boulevard NCD	ZN04
	1519051	NC-3	Geary Boulevard NCD	ZN04
16	1519052	NC-3	Geary Boulevard NCD	ZN04
, ,	1519053	NC-3	Geary Boulevard NCD	ZN04
17	1520035	NC-3	Geary Boulevard NCD	ZN04
18	1520036	NC-3	Geary Boulevard NCD	ZN04
10	1520037	NC-3	Geary Boulevard NCD	ZN04
19	1520038	NC-3	Geary Boulevard NCD	ZN04
.	1520039	NC-3	Geary Boulevard NCD	ZN04
20	1520040	NC-3	Geary Boulevard NCD	ZN04
	1520043	NC-3	Geary Boulevard NCD	ZN04
21	1521001	NC-3	Geary Boulevard NCD	ZN04
	1521033	NC-3	Geary Boulevard NCD	ZN04
22	1521034	NC-3	Geary Boulevard NCD	ZN04
, I	1521034A	NC-3	Geary Boulevard NCD	ZN04
23	1521034B	NC-3	Geary Boulevard NCD	ZN04
24	1521035	NC-3	Geary Boulevard NCD	ZN04
- '	1521036	NC-3	Geary Boulevard NCD	ZN04
25	1522001	NC-3	Geary Boulevard NCD	ZN04

1	
2	
3	
4	
5	
6	
7	
8	
9	
10	
11	
12	,
13	
14	
15	
16	***************************************
17	
18 -	
19	
20	
21	
22	
23	
24	

1522034B	NC-3	Geary Boulevard NCD	ZN04
1522034D	NC-3	Geary Boulevard NCD	ZN04
1522035	NC-3	Geary Boulevard NCD	ZN04
1522036	NC-3	Geary Boulevard NCD	ZN04
1522037	NC-3	Geary Boulevard NCD	ZN04
1522038	NC-3	Geary Boulevard NCD	ZN04
1523001	NC-3	Geary Boulevard NCD	ZN04
1523046	NC-3	Geary Boulevard NCD	ZN04
1523046A	NC-3	Geary Boulevard NCD	ZN04
1523046B	NC-3	Geary Boulevard NCD	ZN04
1523047	NC-3	Geary Boulevard NCD	ZN04
1523048	NC-3	Geary Boulevard NCD	ZN04
1523049	NC-3	Geary Boulevard NCD	ZN04
1524001	NC-3	Geary Boulevard NCD	ZN04
1524036	NC-3	Geary Boulevard NCD	ZN04
1524037	NC-3	Geary Boulevard NCD	ZN04
1524039	NC-3	Geary Boulevard NCD	ZN04
1524040	NC-3	Geary Boulevard NCD	ZN04
1525001	NC-3	Geary Boulevard NCD	ZN04
1525040B	NC-3	Geary Boulevard NCD	ZN04
1525040C	NC-3	Geary Boulevard NCD	ZN04
1525040D	NC-3	Geary Boulevard NCD	ZN04
1525041	NC-3	Geary Boulevard NCD	ZN04
1525042	NC-3	Geary Boulevard NCD	ZN04
1525043	NC-3	Geary Boulevard NCD	ZN04

Section 6. Sheet ZN06 of the Zoning Map of the City and County of San Francisco is hereby amended, as follows:

Block and Lot Number	Use District To Be Superseded	Use District Hereby Approved	Zoning Map Sheet
1271025	NC-1	Cole Valley NCD	ZN06
1272002	NC-1	Cole Valley NCD	ZN06
1268028	NC-1	Cole Valley NCD	ZN06
1268057	NC-1	Cole Valley NCD	ZN06
1272001	NC-1	Cole Valley NCD	ZN06
1267009	NC-1	Cole Valley NCD	ZN06
1271024	NC-1	Cole Valley NCD	ZN06
1271026	NC-1	Cole Valley NCD	ZN06
1278022	NC-1	Cole Valley NCD	ZN06
1272003	NC-1	Cole Valley NCD	ZN06
1272004	NC-1	Cole Valley NCD	ZN06
1268056	NC-1	Cole Valley NCD	ZN06
1271024A	NC-1	Cole Valley NCD	ZN06
1271024B	NC-1	Cole Valley NCD	ZN06

4	1268055	NC-1	Cole Valley NCD	ZN06	
1	1272005	NC-1	Cole Valley NCD	ZN06	
2	1268026	NC-1	Cole Valley NCD	ZN06	
2	1268029	NC-1	Cole Valley NCD	ZN06	
3	2341014	NC-2	Inner Taraval NCD	ZN06	
	2341015	NC-2	Inner Taraval NCD	ZN06	
4	2341017	NC-2	Inner Taraval NCD	ZN06	
	2341018	NC-2	Inner Taraval NCD	ZN06	
5	2341040	NC-2	Inner Taraval NCD	ZN06	
0	2341041	NC-2	Inner Taraval NCD	ZN06	
6	2341042	NC-2	Inner Taraval NCD	ZN06	
7	2341043	NC-2	Inner Taraval NCD	ZN06	-
ı	2342016A	NC-2	Inner Taraval NCD	ZN06	
8	2342017	NC-2	Inner Taraval NCD	ZN06	
	2342018	NC-2	Inner Taraval NCD	ZN06	
9	2342019	NC-2	Inner Taraval NCD	ZN06	a de la constante de la consta
	2342020 -	NC-2	Inner Taraval NCD	ZN06	
10	2342021	NC-2	Inner Taraval NCD	ZN06	
44	2342022	NC-2	Inner Taraval NCD	ZN06	
11	2343017	NC-2	Inner Taraval NCD	ZN06	
12	2343018	NC-2	Inner Taraval NCD	ZN06	
12	2343019	NC-2	Inner Taraval NCD	ZN06	
13	2343019A	NC-2	Inner Taraval NCD	ZN06	
	2343020	NC-2	Inner Taraval NCD	ZN06	
14	2343021	NC-2	Inner Taraval NCD	ZN06	
	2343040	NC-2	Inner Taraval NCD	ZN06	
15	2343041	NC-2	Inner Taraval NCD	ZN06	
40	2343042	NC-2	Inner Taraval NCD	ZN06	
16	2344A018	NC-2	Inner Taraval NCD	ZN06	
17	2344A018A	NC-2	Inner Taraval NCD	ZN06	
11	2344A018B	NC-2	Inner Taraval NCD	ZN06	
18	2344A018C	NC-2	Inner Taraval NCD	ZN06	
	2344A018D	NC-2	Inner Taraval NCD	ZN06	
19	2344A019A	NC-2	Inner Taraval NCD	ZN06	
	2344A019B	NC-2	Inner Taraval NCD	ZN06	
20	2344A019C	NC-2	Inner Taraval NCD	ZN06	
24	2344A019D	NC-2	Inner Taraval NCD	ZN06	
21	2344A038	NC-2	Inner Taraval NCD	ZN06	
22	2345A018	NC-2	Inner Taraval NCD	ZN06	
	2345A019	NC-2	Inner Taraval NCD	ZN06	
23	2345A020	NC-2	Inner Taraval NCD	ZN06	
-	2345A021	NC-2	Inner Taraval NCD	ZN06	
24	2345A022	NC-2	Inner Taraval NCD	ZN06	
	2345A023	NC-2	Inner Taraval NCD	ZN06	
25	2345A024	NC-2	Inner Taraval NCD	ZN06	

	· •				
4	2345A025	NC-2	Inner Taraval NCD	ZN06	
1	2345A026	NC-2	Inner Taraval NCD	ZN06	
2	2346009	NC-2	Inner Taraval NCD	ZN06	
2	2346010	NC-2	Inner Taraval NCD	ZN06	
3	2346014	NC-2	Inner Taraval NCD	ZN06	
	2347009A	NC-2	Inner Taraval NCD	ZN06	
4	2347010	NC-2	Inner Taraval NCD	ZN06	
	2347011	NC-2	Inner Taraval NCD	ZN06	
5	2347028	NC-2	Inner Taraval NCD	ZN06	
•	2347029	NC-2	Inner Taraval NCD	ZN06	
6	2347030	NC-2	Inner Taraval NCD	ZN06	
7	2347031	NC-2	Inner Taraval NCD	ZN06	
'	2407001	NC-2	Inner Taraval NCD	ZN06	
8	2407028A	NC-2	Inner Taraval NCD	ZN06	
	2407029	NC-2	Inner Taraval NCD	ZN06	
9	2407033	NC-2	Inner Taraval NCD	ZN06	
	2407040	NC-2	Inner Taraval NCD	ZN06	
10	2407041	NC-2	Inner Taraval NCD	ZN06	
	2407042	NC-2	Inner Taraval NCD	ZN06	
11	2407043	NC-2	Inner Taraval NCD	ZN06	
12	2407044	NC-2	Inner Taraval NCD	ZN06	
12	2407045	NC-2	Inner Taraval NCD	ZN06	
13	2407046	NC-2	Inner Taraval NCD	ZN06	
	2408001	NC-2	Inner Taraval NCD	ZN06	
14	2408041	NC-2	Inner Taraval NCD	ZN06	
	2408044	NC-2	Inner Taraval NCD	ZN06	
15	2408047	NC-2	Inner Taraval NCD	ZN06	
40	2408048	NC-2	Inner Taraval NCD	ZN06	
16	2408051	NC-2	Inner Taraval NCD	ZN06	
17	2408052	NC-2	Inner Taraval NCD	ZN06	
''	2408053	NC-2	Inner Taraval NCD	ZN06	
18	2408054	NC-2	Inner Taraval NCD	ZN06	
	2408055	NC-2	Inner Taraval NCD	ZN06	
19	2408056	NC-2	Inner Taraval NCD	ZN06	
	2408057	NC-2	Inner Taraval NCD	ZN06	
20	2408058	NC-2	Inner Taraval NCD	ZN06	
04	2409001	NC-2	Inner Taraval NCD	ZN06	
21	2409036	NC-2	Inner Taraval NCD	ZN06	
22	2409037	NC-2	Inner Taraval NCD	ZN06	
~~	2409038	NC-2	Inner Taraval NCD	ZN06	_
23	2409041	NC-2	Inner Taraval NCD	ZN06	
	2409042	NC-2	Inner Taraval NCD	ZN06	_
24	2409043	NC-2	Inner Taraval NCD	ZN06	\dashv
	2409061	NC-2	Inner Taraval NCD	ZN06	
25	2410027	NC-2	Inner Taraval NCD	ZN06	

2410029	NC-2	Inner Taraval NCD	ZN06	
2410029A	NC-2	Inner Taraval NCD	ZN06	
2410029B	NC-2	Inner Taraval NCD	ZN06	
2410029C	NC-2	Inner Taraval NCD	ZN06	
2410031	NC-2	Inner Taraval NCD	ZN06	
2410041	NC-2	Inner Taraval NCD	ZN06	
2410042	NC-2	Inner Taraval NCD	ZN06	
2411001	NC-2	Inner Taraval NCD	ZN06	
2411021M	NC-2	Inner Taraval NCD	ZN06	
2411022	NC-2	Inner Taraval NCD	ZN06	
2411023	NC-2	Inner Taraval NCD	ZN06	
2412034	NC-2	Inner Taraval NCD	ZN06	
2412036	NC-2	Inner Taraval NCD	ZN06	
2412037	NC-2	Inner Taraval NCD	ZN06	
2412038	NC-2	Inner Taraval NCD	ZN06	
2412039	NC-2	Inner Taraval NCD	ZN06	
2413014	NC-2	Inner Taraval NCD	ZN06	
2413038	NC-2	Inner Taraval NCD	ZN06	

Section 7. Sheet ZN07 of the Zoning Map of the City and County of San Francisco is hereby amended, as follows:

Block and Lot Number	Use District To Be Superseded	Use District Hereby Approved	Zoning Map Sheet
5501034	NC-3/RH-2	Mission Bernal NCD/RH-2	ZN07
5501044	NC-3	Mission Bernal NCD	ZN07
5501044A	NC-3	Mission Bernal NCD	ZN07
5501045	NC-3	Mission Bernal NCD	ZN07
5501046	NC-3	Mission Bernal NCD	ZN07
5501047	NC-3	Mission Bernal NCD	ZN07
5501048	NC-3	Mission Bernal NCD	ZN07
5501050	NC-3	Mission Bernal NCD	ZN07
5501051	NC-3	Mission Bernal NCD	ZN07
5501079	NC-3/RH-2	Mission Bernal NCD/RH-2	ZN07
5501082	NC-3	Mission Bernal NCD	ZN07
5501083	NC-3	Mission Bernal NCD	ZN07
5501084	NC-3	Mission Bernal NCD	ZN07
5518016	NC-3	Mission Bernal NCD	ZN07
5518017	NC-3	Mission Bernal NCD	ZN07
5518018	NC-3	Mission Bernal NCD	ZN07
5518019	NC-3	Mission Bernal NCD	ZN07
5518031	NC-3	Mission Bernal NCD	ZN07
5518032	NC-3	Mission Bernal NCD	ZN07
5518033	NC-3	Mission Bernal NCD	ZN07

,	5518034	NC-3	Mission Bernal NCD	ZN07
1	5518035	NC-3	Mission Bernal NCD	ZN07
2	5518036	NC-3	Mission Bernal NCD	ZN07
2	5518037	NC-3	Mission Bernal NCD	ZN07
3	5518038	NC-3	Mission Bernal NCD	ZN07
	5518039	NC-3	Mission Bernal NCD	ZN07
4	5518040	NC-3	Mission Bernal NCD	ZN07
	5518041	NC-3	Mission Bernal NCD	ZN07
5	5518042	NC-3	Mission Bernal NCD	ZN07
_	5518043	NC-3	Mission Bernal NCD	ZN07
6	5518044	NC-3	Mission Bernal NCD	ZN07
7	5518045	NC-3	Mission Bernal NCD	ZN07
′	5518046	NC-3	Mission Bernal NCD	ZN07
8	5609012	NC-3	Mission Bernal NCD	ZN07
	5609015	NC-3	Mission Bernal NCD	ZN07
9	5609016	NC-3	Mission Bernal NCD	ZN07
	5609017	NC-3	Mission Bernal NCD	ZN07
10	5609028	NC-3	Mission Bernal NCD	ZN07
	5609029	NC-3	Mission Bernal NCD	ZN07
11	5615028	NC-3	Mission Bernal NCD	ZN07
12	5615033	NC-3	Mission Bernal NCD	ZN07
12	5615034	NC-3	Mission Bernal NCD	ZN07
13	5615035	NC-3	Mission Bernal NCD	ZN07
	5615036	NC-3	Mission Bernal NCD	ZN07
14	5615036A	NC-3/RH-2	Mission Bernal NCD/RH-2	ZN07
	5615037	NC-3/RH-2	Mission Bernal NCD/RH-2	ZN07
15	5615038	NC-3	Mission Bernal NCD	ZN07
	5615039	NC-3	Mission Bernal NCD	ZN07
16	5615040	NC-3	Mission Bernal NCD	ZN07
17	5615041	NC-3	Mission Bernal NCD	ZN07
17	5615042	NC-3	Mission Bernal NCD	ZN07
18	5615045	NC-3	Mission Bernal NCD	ZN07
10	5615049	NC-3	Mission Bernal NCD	ZN07
19	5615050	NC-3	Mission Bernal NCD	ZN07
	5615051	NC-3	Mission Bernal NCD	ZN07
20	5615052	NC-3	Mission Bernal NCD	ZN07
	5615070	NC-3/RH-2	Mission Bernal NCD/RH-2	ZN07
21	5615071	NC-3	Mission Bernal NCD	ZN07
22	5615073	NC-3/RH-2	Mission Bernal NCD/RH-2	ZN07
22	5615078	NC-3	Mission Bernal NCD	ZN07
23	5615079	NC-3	Mission Bernal NCD	ZN07
20	5615080	NC-3	Mission Bernal NCD	ZN07
24	5615082	NC-3	Mission Bernal NCD	ZN07
-	5615083	NC-3	Mission Bernal NCD	ZN07
25	5615084	NC-3	Mission Bernal NCD	ZN07

5615085	NC-3	Mission Bernal NCD	ZN07
5615086	NC-3	Mission Bernal NCD	ZN07
5615087	NC-3	Mission Bernal NCD	ZN07
5615088	NC-3	Mission Bernal NCD	ZN07
5615089	NC-3	Mission Bernal NCD	ZN07
5615090	NC-3	Mission Bernal NCD	ZN07
5615091	NC-3	Mission Bernal NCD	ZN07
5615092	NC-3	Mission Bernal NCD	ZN07
5615093	NC-3	Mission Bernal NCD	ZN07
5615094	NC-3	Mission Bernal NCD	ZN07
5615095	NC-3	Mission Bernal NCD	ZN07
5615096	NC-3	Mission Bernal NCD	ZN07
5615097	NC-3	Mission Bernal NCD	ZN07
5615098	NC-3	Mission Bernal NCD	ZN07
5615099	NC-3/RH-2	Mission Bernal NCD/RH-2	ZN07
5615100	NC-3/RH-2	Mission Bernal NCD/RH-2	ZN07
5615101	NC-3/RH-2	Mission Bernal NCD/RH-2	ZN07
5615102	NC-3	Mission Bernal NCD	ZN07
5615103	· NC-3	Mission Bernal NCD	ZN07
5615104	NC-3	Mission Bernal NCD	ZN07
5615105	NC-3	Mission Bernal NCD	ZN07
5615106	NC-3	Mission Bernal NCD	ZN07
5615107	NC-3	Mission Bernal NCD	ZN07
5615108	NC-3	Mission Bernal NCD	ZN07
5615109	NC-3	Mission Bernal NCD	ZN07
5615110	NC-3	Mission Bernal NCD	ZN07
5615111	NC-3	Mission Bernal NCD	ZN07
5615113	NC-3	Mission Bernal NCD	ZN07
5615114	NC-3	Mission Bernal NCD	ZN07
5615115	NC-3	Mission Bernal NCD	ZN07
5615116	NC-3	Mission Bernal NCD	ZN07
6574001B	NC-3	Mission Bernal NCD	ZN07
6574005	NC-3	Mission Bernal NCD	ZN07
6574006	NC-3	Mission Bernal NCD	ZN07
6574007	NC-3	Mission Bernal NCD	ZN07
6574011	NC-3	Mission Bernal NCD	ZN07
6574012	NC-3	Mission Bernal NCD	ZN07
6574013	NC-3	Mission Bernal NCD	ZN07
6574016	NC-3	Mission Bernal NCD	ZN07
6574017	NC-3	Mission Bernal NCD	ZN07
6574018	NC-3	Mission Bernal NCD	ZN07
6574019	NC-3	Mission Bernal NCD	ZN07
6574020	NC-3	Mission Bernal NCD	ZN07
6574021	NC-3	Mission Bernal NCD	ZN07
6574022	NC-3	Mission Bernal NCD	ZN07

COLUMN TO THE PARTY.	0574000			
1	6574023	NC-3	Mission Bernal NCD	ZN07
Topographic Company	6574031	NC-3	Mission Bernal NCD	ZN07
2	6574032	NC-3	Mission Bernal NCD	ZN07
100000	6574033	NC-3	Mission Bernal NCD	ZN07
3	6574034	NC-3	Mission Bernal NCD	ZN07
-	6574035	NC-3	Mission Bernal NCD	ZN07
4	6574036	NC-3	Mission Bernal NCD	ZN07
_	6574037	NC-3	Mission Bernal NCD	ZN07
5	6574038	NC-3	Mission Bernal NCD	ZN07
6	6574039	NC-3	Mission Bernal NCD	ZN07
6	6574040	NC-3	Mission Bernal NCD	ZN07
7	6574041	NC-3	Mission Bernal NCD	ZN07
1	6574042	NC-3	Mission Bernal NCD	ZN07
8	6574043	NC-3	Mission Bernal NCD	ZN07
	6574044	NC-3	Mission Bernal NCD	ZN07
9	6574045	NC-3	Mission Bernal NCD	ZN07
	6574047	NC-3	Mission Bernal NCD	ZN07
10	6574048	NC-3	Mission Bernal NCD	ZN07
	6574049	NC-3	Mission Bernal NCD	ZN07
11	6574050	NC-3	Mission Bernal NCD	ZN07
12	6574051	NC-3	Mission Bernal NCD	ZN07
12	6574052	NC-3	Mission Bernal NCD	ZN07
13	6574053	NC-3	Mission Bernal NCD	ZN07
.0	6574054	NC-3	Mission Bernal NCD	ZN07
14	6574055	NC-3	Mission Bernal NCD	ZN07
	6574056	NC-3	Mission Bernal NCD	ZN07
15	6574057	NC-3	Mission Bernal NCD	ZN07
.	6574058	NC-3	Mission Bernal NCD	ZN07
16	6574059	NC-3	Mission Bernal NCD	ZN07
47	6574060	NC-3	Mission Bernal NCD	ZN07
17	6574061	NC-3	Mission Bernal NCD	ZN07
18	6574062	NC-3	Mission Bernal NCD	ZN07
10	6574063	NC-3	Mission Bernal NCD	ZN07
19	6574064	NC-3	Mission Bernal NCD	ZN07
	6574065	NC-3	Mission Bernal NCD	ZN07
20	6574066	NC-3	Mission Bernal NCD	ZN07
To a series	6574067	NC-3	Mission Bernal NCD	ZN07
21	6574068	NC-3	Mission Bernal NCD	ZN07
	6574069	NC-3	Mission Bernal NCD	ZN07
22	6596001	NC-3	Mission Bernal NCD	ZN07
22	6596001A	NC-3	Mission Bernal NCD	ZN07
23	6596001B	NC-3	Mission Bernal NCD	ZN07
24	6596002	NC-3	Mission Bernal NCD	ZN07
_	6596002A	NC-3	Mission Bernal NCD	ZN07
25	6596003	NC-3	Mission Bernal NCD	ZN07

	6596004	NC 2	Missian Parnal MCD	7007
1		NC-3	Mission Bernal NCD	ZN07
	6596005	NC-3	Mission Bernal NCD	ZN07
2	6596006	NC-3	Mission Bernal NCD	ZN07
	6596007	NC-3	Mission Bernal NCD	ZN07
3	6596007A	NC-3	Mission Bernal NCD	ZN07
	6596010	NC-3	Mission Bernal NCD	ZN07 .
4	6596011	NC-3	Mission Bernal NCD	ZN07
_	6596015	NC-3	Mission Bernal NCD	ZN07
5	6596017	NC-3	Mission Bernal NCD	ZN07
6	6596022	NC-3	Mission Bernal NCD	ZN07
0	6596023	NC-3	Mission Bernal NCD	ZN07
7	6596024	NC-3	Mission Bernal NCD	ZN07
′	6596025	NC-3	Mission Bernal NCD.	ZN07.
8	6596026	NC-3	Mission Bernal NCD	ZN07
	6596027	NC-3	Mission Bernal NCD	ZN07
9	6596028	NC-3	Mission Bernal NCD	ZN07
	6596029	NC-3	Mission Bernal NCD	ZN07
10	6596030	NC-3	Mission Bernal NCD	ZN07
.	6596031	NC-3	Mission Bernal NCD	ZN07
11	6596032	NC-3	Mission Bernal NCD	ZN07
40	6596033	NC-3	Mission Bernal NCD	ZN07
12	6596034	NC-3	Mission Bernal NCD	- ZN07
13	6596035	NC-3	Mission Bernal NCD	ZN07
13	6596036	NC-3	Mission Bernal NCD	ZN07
14	6596037	NC-3	Mission Bernal NCD	ZN07
•	6596038	NC-3	Mission Bernal NCD	ZN07
15	6596039	NC-3	Mission Bernal NCD	ZN07
. []	6596040	NC-3	Mission Bernal NCD	ZN07
16	6596041	NC-3	Mission Bernal NCD	ZN07
	6596042	NC-3	Mission Bernal NCD	ZN07
17	6596043	NC-3	Mission Bernal NCD	ZN07
40	6596044	NC-3	Mission Bernal NCD	ZN07
18 ∥	6596045	NC-3	Mission Bernal NCD	ZN07
19	6596046	NC-3	Mission Bernal NCD	ZN07
	6596047	NC-3	Mission Bernal NCD	ZN07
20	6596048	NC-3	Mission Bernal NCD	ZN07
_	6596049	NC-3	Mission Bernal NCD	ZN07
21	6596050	NC-3	Mission Bernal NCD	ZN07
	6596051	NC-3	Mission Bernal NCD	ZN07
22	6596052	NC-3	Mission Bernal NCD	ZN07
	6596053	NC-3	Mission Bernal NCD	ZN07
23	6596054	NC-3	Mission Bernal NCD	ZN07
04	6596055	NC-3	Mission Bernal NCD	ZN07
24	6596056	NC-3	Mission Bernal NCD	ZN07
25	6596057	NC-3	Mission Bernal NCD	ZN07
25	_ 000001	140-2	I MISSION DELIGITACE	ZINU/

1	6596058	NC-3	Mission Bernal NCD	ZN07
ı	6596059	NC-3	Mission Bernal NCD	ZN07
2	6596060	NC-3	Mission Bernal NCD	ZN07
-	6596061	NC-3	Mission Bernal NCD	ZN07
3	6596062	NC-3	Mission Bernal NCD	ZN07
	6596063	NC-3	Mission Bernal NCD	ZN07
4	6597018	NC-3	Mission Bernal NCD	ZN07
	6597021	NC-3	Mission Bernal NCD	ZN07
5	6597047	NC-3	Mission Bernal NCD	ZN07
	6597048	NC-3	Mission Bernal NCD	ZN07
6	6635001	NC-3	Mission Bernal NCD	ZN07
7	6635003	NC-3	Mission Bernal NCD	ZN07
'	6635004	NC-3	Mission Bernal NCD	ZN07
8	6635005	NC-3	Mission Bernal NCD	ZN07
	6635016	NC-3	Mission Bernal NCD	ZN07
9	6635017	NC-3	Mission Bernal NCD	ZN07
	6635018	NC-3	Mission Bernal NCD	ZN07
10	6635032	NC-3	Mission Bernal NCD	ZN07
	6635043	NC-3	Mission Bernal NCD	ZN07
11	6635044	NC-3	Mission Bernal NCD	ZN07
12	6635045	NC-3	Mission Bernal NCD	ZN07
14	6635046	NC-3	Mission Bernal NCD	ZN07
13	6635047	NC-3	Mission Bernal NCD	ZN07
	6635049	NC-3	Mission Bernal NCD	ZN07
14	6635050	NC-3	Mission Bernal NCD	ZN07
	6635051	NC-3	Mission Bernal NCD	ZN07
15	6635053	NC-3	Mission Bernal NCD	ZN07
40	6635054	NC-3	Mission Bernal NCD	ZN07
16	6635055	NC-3	Mission Bernal NCD	ZN07
17	6635056	NC-3	Mission Bernal NCD	ZN07
1/	6635057	NC-3	Mission Bernal NCD	ZN07
18	6635058	NC-3	Mission Bernal NCD	ZN07
.	6635059	NC-3	Mission Bernal NCD	ZN07
19	0847006	NC-2	Lower Haight Street NCD	ZN07
	0847007	NC-2	Lower Haight Street NCD	ZN07
20	0848004	NC-2	Lower Haight Street NCD	ZN07
<u> </u>	0848005	NC-2	Lower Haight Street NCD	ZN07
21	0848006	NC-2	Lower Haight Street NCD	ZN07
22	0848006B	NC-2	Lower Haight Street NCD	ZN07
~~	0848007	NC-2	Lower Haight Street NCD	ZN07
23	0848008	NC-2	Lower Haight Street NCD	ZN07
	0848009	NC-2	Lower Haight Street NCD	ZN07
24	0848010	NC-2	Lower Haight Street NCD	ZN07
	0848011	NC-2	Lower Haight Street NCD	ZN07
25	0848024	NC-2	Lower Haight Street NCD	ZN07 .

0848025	NC-2	Lower Haight Street NCD	ZN07
0848026	NC-2	Lower Haight Street NCD	ZN07
0848027	NC-2	Lower Haight Street NCD	ZN07
0848028	NC-2	Lower Haight Street NCD	ZN07
0848029	NC-2	Lower Haight Street NCD	ZN07
0848030	NC-2	Lower Haight Street NCD	ZN07
0848031	NC-2	Lower Haight Street NCD	ZN07
0848032	NC-2	Lower Haight Street NCD	ZN07
0848033	NC-2	Lower Haight Street NCD	ZN07
0848034	NC-2	Lower Haight Street NCD	ZN07
0848035	NC-2	Lower Haight Street NCD	ZN07
0848036	NC-2	Lower Haight Street NCD	ZN07
0848037	NC-2	Lower Haight Street NCD	ZN07
0848038	NC-2	Lower Haight Street NCD	ZN07
0848039	NC-2	Lower Haight Street NCD	ZN07
0848040	NC-2	Lower Haight Street NCD	ZN07
0848041	NC-2	Lower Haight Street NCD	ZN07
0849008	NC-2	Lower Haight Street NCD	ZN07
0849009	NC-2	Lower Haight Street NCD	ZN07
0849010	NC-2	Lower Haight Street NCD	ZN07
0849011	NC-2	Lower Haight Street NCD	ZN07
0849012	NC-2	Lower Haight Street NCD	ZN07
0849013	NC-2	Lower Haight Street NCD	ZN07
0849014	NC-2	Lower Haight Street NCD	ZN07
0849015	NC-2	Lower Haight Street NCD	ZN07
0849016	NC-2	Lower Haight Street NCD	ZN07
0849017	NC-2	Lower Haight Street NCD	ZN07
0849018	NC-2	Lower Haight Street NCD	ZN07
0849019	NC-2	Lower Haight Street NCD	ZN07
0849020	NC-2	Lower Haight Street NCD	ZN07
0859001	NC-2	Lower Haight Street NCD	ZN07
0859025	NC-2	Lower Haight Street NCD	ZN07
0859027	NC-2/RH-3	Lower Haight Street NCD/RH-3	ZN07
0859028	NC-2	Lower Haight Street NCD	ZN07
0859028A	NC-2	Lower Haight Street NCD	ZN07
0859028B	NC-2	Lower Haight Street NCD	ZN07
0859029	NC-2	Lower Haight Street NCD	ZN07
0859030	NC-2	Lower Haight Street NCD	ZN07
0859031	NC-2	Lower Haight Street NCD	ZN07
0859038	NC-2	Lower Haight Street NCD	ZN07
0859039	NC-2	Lower Haight Street NCD	ZN07
0860002	NC-2	Lower Haight Street NCD	ZN07
0860024	NC-2	Lower Haight Street NCD	ZN07
0860025	NC-2	Lower Haight Street NCD	ZN07
0860026	NC-2	Lower Haight Street NCD	ZN07

1	
2	
3	
4	
5	
6	
7	
8	***************************************
9	
10	
11	
12	
13	
14	
15	-
16	***************************************
17	***************************************
18	
19	
20	
21	

23

24

0860027	NC-2	Lower Haight Street NCD	ZN07
0860028	NC-2	Lower Haight Street NCD	ZN07
0860029	NC-2	Lower Haight Street NCD	ZN07
0860037	NC-2	Lower Haight Street NCD	ZN07
0860038	NC-2	Lower Haight Street NCD	ZN07
0860041	NC-2	Lower Haight Street NCD	ZN07
0860042	NC-2	Lower Haight Street NCD	ZN07
0860043	NC-2	Lower Haight Street NCD	ZN07 .
0860060	NC-2	Lower Haight Street NCD	ZN07
0860061	NC-2	Lower Haight Street NCD	ZN07
0860062	NC-2	Lower Haight Street NCD	ZN07
0860066	NC-2	Lower Haight Street NCD	ZN07
0860067	NC-2	Lower Haight Street NCD	ZN07
0860068	NC-2	Lower Haight Street NCD	ZN07
0860085	NC-2	Lower Haight Street NCD	ZN07
0860086	NC-2	Lower Haight Street NCD	ZN07
0860087	NC-2	Lower Haight Street NCD	ZN07
0860097	NC-2	Lower Haight Street NCD	ZN07
0860098	NC-2	Lower Haight Street NCD	ZN07
0860099	NC-2	Lower Haight Street NCD	ZN07
0860100	NC-2	Lower Haight Street NCD	ZN07
0860101	NC-2	Lower Haight Street NCD	ZN07
0860103	NC-2	Lower Haight Street NCD	ZN07
0860104	NC-2	Lower Haight Street NCD	ZN07
0860105	NC-2	Lower Haight Street NCD	ZN07
0860106	NC-2	Lower Haight Street NCD	ZN07
0861001	NC-2	Lower Haight Street NCD	ZN07
0861035	NC-2	Lower Haight Street NCD	ZN07

Section 8. Sectional Map ZN10 of the Zoning Map of the City and County of San Francisco is hereby amended, as follows:

Block and Lot Number	Use District To Be Superseded	Use District Hereby Approved	Zoning Map Sheet
5273013A	NC-3	Bayview NCD	ZN10
5273014	NC-3	Bayview NCD	ZN10
5278015	NC-3	Bayview NCD	ZN10
5278016	NC-3	Bayview NCD	ZN10
5278027	NC-3	Bayview NCD	ZN10
5278028	NC-3	Bayview NCD	ZN10
5278029	NC-3	Bayview NCD	ZN10
5278030	NC-3	Bayview NCD	ZN10
5278031	NC-3	Bayview NCD	ZN10
5278032	NC-3	Bayview NCD	ZN10

5278033	NC-3	Bayview NCD	ZN10
5278034	NC-3	Bayview NCD	ZN10
5278035	NC-3	Bayview NCD	ZN10
5278036	NC-3	Bayview NCD	ZN10
5278037	NC-3	Bayview NCD	ZN10
5278038	NC-3	Bayview NCD	ZN10
5278039	NC-3	Bayview NCD	ZN10
5278040	NC-3	Bayview NCD	ZN10
5278041	NC-3	Bayview NCD	ZN10
5278042	NC-3	Bayview NCD	ZN10
5278043	NC-3	Bayview NCD	ZN10
5278044	NC-3	Bayview NCD	ZN10
5279004	NC-3	Bayview NCD	ZN10
5291008	NC-3	Bayview NCD	ZN10
5291017B	NC-3	Bayview NCD	ZN10
5291018	NC-3	Bayview NCD	ZN10
5291027	NC-3	Bayview NCD	ZN10
5291028	NC-3	Bayview NCD	ZN10
5291033	NC-3	Bayview NCD	ZN10
5296016	NC-3	Bayview NCD	ZN10
5296017	NC-3	Bayview NCD	ZN10
5296018	NC-3	Bayview NCD	ZN10
5296019	NC-3	Bayview NCD	ZN10
5296020	NC-3	Bayview NCD	ZN10
5296021	NC-3	Bayview NCD	ZN10
5296023A	NC-3	Bayview NCD	ZN10
5296023B	NC-3	Bayview NCD	ZN10
5296031	NC-3	Bayview NCD	ZN10
5296033	NC-3	Bayview NCD	ZN10
5306004	NC-3	Bayview NCD	ZN10
5306005	NC-3	Bayview NCD	ZN10
5306022	NC-3	Bayview NCD	ZN10
5306023	NC-3	Bayview NCD	ZN10
5306024	NC-3	Bayview NCD	ZN10
5306025	NC-3	Bayview NCD	ZN10
5306026	NC-3	Bayview NCD	ZN10
5306027	NC-3	Bayview NCD	ZN10
5306028	NC-3	Bayview NCD	ZN10
5306029	NC-3	Bayview NCD	ZN10
5311003	NC-3	Bayview NCD	ZN10
5311026	NC-3	Bayview NCD	ZN10
5311027	NC-3	Bayview NCD	ZN10
5311030	NC-3	Bayview NCD	ZN10
5311033	NC-3	Bayview NCD	ZN10
5311035	NC-3	Bayview NCD	ZN10

- 11				
	5322001	NC-3	Bayview NCD	ZN10
1	5322002	NC-3	Bayview NCD	ZN10
2	5322040	NC-3	Bayview NCD	ZN10
2	5322041	NC-3	Bayview NCD	ZN10
3	5322043	NC-3	Bayview NCD	ZN10
J	5322050	NC-3	Bayview NCD	ZN10
4	5322051	NC-3	Bayview NCD	. ZN10
	5322052	NC-3	Bayview NCD	ZN10
5	5322053	NC-3	Bayview NCD	ZN10
_	5322054	NC-3	Bayview NCD	ZN10
3	5322055	NC-3	Bayview NCD	ZN10
7	5322056	NC-3	Bayview NCD	ZN10
′	5322057	NC-3	Bayview NCD	ZN10
8	5322058	NC-3	Bayview NCD	ZN10
	5322059	NC-3	Bayview NCD	ZN10
9	5322060	NC-3	Bayview NCD	ZN10
	5322061	NC-3	Bayview NCD	ZN10
0	5322062	NC-3	Bayview NCD	ZN10
. 11	5322063	NC-3	Bayview NCD	ZN10
1	5322064	NC-3	Bayview NCD	ZN10
2	5322065	NC-3	Bayview NCD	ZN10
<	5322066	NC-3	Bayview NCD	ZN10
3	5322067	NC-3	Bayview NCD	ZN10
	5322068	NC-3	Bayview NCD	ZN10
4	5322069	NC-3	Bayview NCD	ZN10
	5323013	NC-3	Bayview NCD	ZN10
5	5323014	NC-3	Bayview NCD	ZN10
_	5323014A	NC-3	Bayview NCD	ZN10
3	5323015	NC-3	Bayview NCD	ZN10
- II	5323015A	NC-3	Bayview NCD	ZN10
7	5323015B	NC-3	Bayview NCD	ZN10
3	5326011	NC-3	Bayview NCD	ZN10
,	5326012	NC-3	Bayview NCD	ZN10
9	5326028	NC-3	Bayview NCD	ZN10
	5327001	NC-3	Bayview NCD	ZN10
) C	5327002	NC-3	Bayview NCD	ZN10
	5327003	NC-3	Bayview NCD	ZN10
1 -	5327004	NC-3	Bayview NCD	ZN10
$\langle \parallel \rangle$	5327005	NC-3	Bayview NCD	ZN10
2	5327006	NC-3	Bayview NCD	ZN10
3	5327007	NC-3	Bayview NCD	ZN10
, II	5327008	NC-3	Bayview NCD	ZN10
4	5327050	NC-3	Bayview NCD	ZN10
	5338001	NC-3	Bayview NCD	ZN10
5	5338002	NC-3	Bayview NCD	ZN10

5338005	NC-3	Bayview NCD	ZN10
5338006	NC-3	Bayview NCD	· ZN10
5338053	NC-3	Bayview NCD	ZN10 ·
5339007A	NC-3	Bayview NCD	ZN10
5339008	NC-3	Bayview NCD	ZN10
5339009	NC-3	Bayview NCD	ZN10
5339010	NC-3	Bayview NCD	ZN10
5339011	NC-3	Bayview NCD	ZN10
5342007	NC-3	Bayview NCD	ZN10
5342008	NC-3	Bayview NCD	ZN10
5342009A	NC-3	Bayview NCD	ZN10
5342010	NC-3	Bayview NCD	ZN10
5358003	NC-3	Bayview NCD	ZN10
5358004	NC-3	Bayview NCD	ZN10
5358005A	NC-3	Bayview NCD	ZN10
5358008	NC-3	Bayview NCD	ZN10
5358009	NC-3	Bayview NCD	ZN10
5358011A	NC-3	Bayview NCD	ZN10
5358012	NC-3	Bayview NCD	ZN10
5358013	NC-3	Bayview NCD	ZN10
5358014	NC-3	Bayview NCD	ZN10
5358015	NC-3	Bayview NCD	ZN10
5358016	NC-3	Bayview NCD	ZN10
5358025	NC-3	Bayview NCD	ZN10
5358026	NC-3	Bayview NCD	ZN10
5358027	NC-3	Bayview NCD	ZN10
5358029	NC-3	Bayview NCD	ZN10
5359004	NC-3	Bayview NCD	ZN10
5359004A	NC-3	Bayview NCD	ZN10
5359004B	NC-3	Bayview NCD	ZN10
5359005	NC-3	Bayview NCD	ZN10
5362003	NC-3	Bayview NCD	ZN10
5362004	NC-3	Bayview NCD	ZN10
5385001	. NC-3	Bayview NCD	ZN10
5385001A	NC-3	Bayview NCD	ZN10
5385002	NC-3	Bayview NCD	ZN10
5385003	NC-3	Bayview NCD	ZN10
5387010	NC-3	Bayview NCD	ZN10
5387022	NC-3	Bayview NCD	ZN10
5387023	NC-3	Bayview NCD	ZN10
5387024	NC-3	Bayview NCD	ZN10
5387025	NC-3	Bayview NCD	ZN10
5387026	NC-3	Bayview NCD	ZN10
5387027	NC-3	Bayview NCD	ZN10
5387028	NC-3	Bayview NCD	ZN10

	5387029	NC-3	Bayview NCD	ZN10
	5387030	NC-3	Bayview NCD	ZN10
2	5387031	NC-3	Bayview NCD	ZN10
-	5387032	NC-3	Bayview NCD	ZN10
3	5387033	NC-3	Bayview NCD	ZN10
	5411001	NC-3	Bayview NCD	ZN10
4	5411002	NC-3	Bayview NCD	ZN10
_	5411003	NC-3	Bayview NCD	ZN10
5	5411004	NC-3	Bayview NCD	ZN10
اا	5411005	NC-3	Bayview NCD	ZN10
6	5411006	NC-3	Bayview NCD	ZN10
7	5411007	NC-3	Bayview NCD	ZN10
′	5411008	NC-3	Bayview NCD	ZN10
8	5411009	NC-3	Bayview NCD	ZN10
	5411010	NC-3	Bayview NCD	ZN10
9	5411011	NC-3	Bayview NCD	ZN10
	5411014	NC-3	Bayview NCD	ZN10
0	5411015	NC-3	Bayview NCD	ZN10
,	5411016	NC-3	Bayview NCD	ZN10
1	5411017	NC-3	Bayview NCD	ZN10
2	5411018	NC-3	Bayview NCD	ZN10
2	5411042	NC-3	Bayview NCD	ZN10
3	5411043	NC-3	Bayview NCD	ZN10
о _{II}	5411044	NC-3	Bayview NCD	ZN10
4	5411045	NC-3	Bayview NCD	ZN10
	5411046	NC-3	Bayview NCD	ZN10
5	5411047	NC-3	Bayview NCD	ZN10
_	5411048	NC-3	Bayview NCD	ZN10
6	5411049	NC-3	Bayview NCD	ZN10
7	5411050	NC-3	Bayview NCD	ZN10
7	5413017	NC-3	Bayview NCD	ZN10
8	5437033A	NC-2	San Bruno Avenue NCD	ZN10
٠	5437034	NC-2	San Bruno Avenue NCD	ZN10
9	5437035	NC-2	San Bruno Avenue NCD	ZN10
	5437038	NC-2	San Bruno Avenue NCD	ZN10
0	5437039	NC-2	San Bruno Avenue NCD	ZN10
.	5437040	NC-2	San Bruno Avenue NCD	ZN10
1	5437041	NC-2	San Bruno Avenue NCD	ZN10
<u>,</u>	5437042	NC-2	San Bruno Avenue NCD	ZN10
2	5438021	NC-2	San Bruno Avenue NCD	ZN10
3	5438022	NC-2	San Bruno Avenue NCD	ZN10
٠	5438023	NC-2	San Bruno Avenue NCD	ZN10
4	5438026	NC-2	San Bruno Avenue NCD	ZN10
	5438032	NC-2	San Bruno Avenue NCD	ZN10
5	5438037	NC-2	San Bruno Avenue NCD	ZN10

- 11				T - N. C.
	5438038	NC-2	San Bruno Avenue NCD	ZN10
	5438039	NC-2	San Bruno Avenue NCD	ZN10
	5438040	NC-2	San Bruno Avenue NCD	ZN10
	5438042	NC-2	San Bruno Avenue NCD	ZN10
.]]	5438043	NC-2	San Bruno Avenue NCD	ZN10
	5438044	NC-2	San Bruno Avenue NCD	ZN10
.	5438045	NC-2	San Bruno Avenue NCD	ZN10
	5449024	NC-2	San Bruno Avenue NCD	ZN10
	5449025	NC-2	San Bruno Avenue NCD	ZN10
	5449026	NC-2	San Bruno Avenue NCD	ZN10
	5449027	NC-2	San Bruno Avenue NCD	ZN10
	5449028	NC-2	San Bruno Avenue NCD	ZN10
	5449029	NC-2	San Bruno Avenue NCD	ZN10
	5449031	NC-2	San Bruno Avenue NCD	ZN10
	5449032	NC-2	San Bruno Avenue NCD	ZN10
	5449034	NC-2	San Bruno Avenue NCD	ZN10
	5450017	NC-2	San Bruno Avenue NCD	ZN10
	5450018	NC-2	San Bruno Avenue NCD	ZN10
	5450019	NC-2	San Bruno Avenue NCD	ZN10
	5450020	NC-2	San Bruno Avenue NCD	ZN10
	5450021	NC-2	San Bruno Avenue NCD	ZN10
	5450025	NC-2	San Bruno Avenue NCD	ZN10
	5450026	NC-2	San Bruno Avenue NCD	ZN10
	5450027	NC-2	San Bruno Avenue NCD	ZN10
	5450028	NC-2	San Bruno Avenue NCD	ZN10
	5450032	NC-2	San Bruno Avenue NCD	ZN10
	5450033	NC-2	San Bruno Avenue NCD	ZN10
	5450035	NC-2	San Bruno Avenue NCD	ZN10
	5457022	NC-2	San Bruno Avenue NCD	ZN10
	5457023	NC-2	San Bruno Avenue NCD	ZN10
	5457024	NC-2	San Bruno Avenue NCD	ZN10
	5457027	NC-2	San Bruno Avenue NCD	ZN10
	5457028	NC-2	San Bruno Avenue NCD	ZN10
	5457029	NC-2	San Bruno Avenue NCD	ZN10
	5457030	NC-2	San Bruno Avenue NCD	ZN10
	5457031	NC-2	San Bruno Avenue NCD	ZN10
	5457032	NC-2	San Bruno Avenue NCD	ZN10
	5457035	NC-2	San Bruno Avenue NCD	ZN10
	5457037	NC-2	San Bruno Avenue NCD	ZN10
	5457038	NC-2	San Bruno Avenue NCD	ZN10
	5458010	NC-2	San Bruno Avenue NCD	ZN10
	5458017	NC-2	San Bruno Avenue NCD	ZN10
11	5458018	NC-2	San Bruno Avenue NCD	ZN10
- 11	1 0 .000 10	1.10 2	Jan Diano Mondo NOD	
	5458019	NC-2	San Bruno Avenue NCD	ZN10

And the Contract of the Contra		,		
	5458025	NC-2	San Bruno Avenue NCD	ZN10
1	5458026	NC-2	San Bruno Avenue NCD	ZN10
2	5458028	NC-2	San Bruno Avenue NCD	ZN10
_	5467007	NC-2	San Bruno Avenue NCD	ZN10
3	5467010	NC-2	San Bruno Avenue NCD	ZN10
	5467011	NC-2	San Bruno Avenue NCD	ZN10
4	5467012	NC-2	San Bruno Avenue NCD	ZN10
	5467014	NC-2	San Bruno Avenue NCD	ZN10
5	5467015	NC-2	San Bruno Avenue NCD	ZN10
	5467016	NC-2	San Bruno Avenue NCD	ZN10
6	5467017	NC-2	San Bruno Avenue NCD	ZN10
7	5467017C	NC-2	San Bruno Avenue NCD	ZN10
'	5467018	NC-2	San Bruno Avenue NCD	ZN10
8	5467022	NC-2	San Bruno Avenue NCD	ZN10 -
	5467024	NC-2	San Bruno Avenue NCD	ZN10
9	5467025	NC-2	San Bruno Avenue NCD	ZN10
7	5467026	NC-2	San Bruno Avenue NCD	ZN10
10	5467027	NC-2	San Bruno Avenue NCD	ZN10
.	5467029	NC-2	San Bruno Avenue NCD	ZN10
11	5467030	NC-2	San Bruno Avenue NCD	ZN10
10	5467031	· NC-2	San Bruno Avenue NCD	ZN10
12	5467032	NC-2	San Bruno Avenue NCD	ZN10
13	5881001	NC-2	San Bruno Avenue NCD	ZN10
	5881002	NC-2	San Bruno Avenue NCD	ZN10
14	5881003	NC-2	San Bruno Avenue NCD	ZN10
	5881004	NC-2	San Bruno Avenue NCD	ZN10
15	5881005	NC-2	San Bruno Avenue NCD	ZN10
.	5881020	NC-2	San Bruno Avenue NCD	ZN10
16	5881021	NC-2	San Bruno Avenue NCD	ZN10
47	5881022	NC-2	San Bruno Avenue NCD	ZN10
17	5924002A	NC-2	San Bruno Avenue NCD	ZN10
18	5924003	NC-2	San Bruno Avenue NCD	ZN10
	5924003A	NC-2	San Bruno Avenue NCD	ZN10
19	5924005	NC-2	San Bruno Avenue NCD	ZN10
			San Bruno Avenue	
20	5924022	NC-2/RH-2	NCD/RH-2	ZN10
	5924023	NC-2	San Bruno Avenue NCD	ZN10
21	5924024	NC-2	San Bruno Avenue NCD	ZN10
00	5925003	NC-2	San Bruno Avenue NCD	ZN10
22	5925004	NC-2	San Bruno Avenue NCD	ZN10
22	5925005	NC-2	San Bruno Avenue NCD	ZN10
23	5925006	NC-2	San Bruno Avenue NCD	ZN10
24	5925012	NC-2	San Bruno Avenue NCD	ZN10
~~	5925031	NC-2	San Bruno Avenue NCD	ZN10
25	5925033	NC-2	San Bruno Avenue NCD	ZN10
	5925034	NC-2	San Bruno Avenue NCD	ZN10

5925035	NC-2		
	110-2	San Bruno Avenue NCD	ZN10
5981003	NC-2	San Bruno Avenue NCD	ZN10
5981004	NC-2	San Bruno Avenue NCD	ZN10
5981005	NC-2	San Bruno Avenue NCD	ZN10
5981006	NC-2	San Bruno Avenue NCD	ZN10
5981007	NC-2	San Bruno Avenue NCD	ZN10
5981008	NC-2	San Bruno Avenue NCD	ZN10
5981009	NC-2	San Bruno Avenue NCD	ZN10
5981010B	NC-2	San Bruno Avenue NCD	ZN10
5981011	NC-2	San Bruno Avenue NCD	ZN10
5981012A	NC-2	San Bruno Avenue NCD	ZN10
5981031	NC-2	San Bruno Avenue NCD	ZN10
5981032	NC-2	San Bruno Avenue NCD	ZN10
5981033	NC-2	San Bruno Avenue NCD	ZN10
5981034		San Bruno Avenue NCD	ZN10
5981035		San Bruno Avenue NCD	ZN10
			ZN10
		San Bruno Avenue NCD	ZN10
5982002B			ZN10
5982002C			ZN10
5982003		San Bruno Avenue NCD	ZN10
5982003A	NC-2	San Bruno Avenue NCD	ZN10
5982004	NC-2	San Bruno Avenue NCD	ZN10
5982004A	NC-2	San Bruno Avenue NCD	ZN10
5982004B	NC-2	San Bruno Avenue NCD	ZN10
5982004C	NC-2	San Bruno Avenue NCD	ZN10
5982009	NC-2	San Bruno Avenue NCD	ZN10 .
6048001	NC-2	San Bruno Avenue NCD	ZN10
6048001A	NC-2	San Bruno Avenue NCD	ZN10
6048001B	NC-2	San Bruno Avenue NCD	ZN10
6048001C	NC-2	San Bruno Avenue NCD	ZN10
6048002	NC-2	San Bruno Avenue NCD	ZN10
6048005	NC-2	San Bruno Avenue NCD	ZN10
6048006		San Bruno Avenue NCD	ZN10
6048010	NC-2	San Bruno Avenue NCD	ZN10
6048011	NC-2	San Bruno Avenue NCD	ZN10
6048012	NC-2	San Bruno Avenue NCD	ZN10
6048013	NC-2	San Bruno Avenue NCD	ZN10
6048014	NC-2	San Bruno Avenue NCD	ZN10
6048032	NC-2	San Bruno Avenue NCD	ZN10
6048036	NC-2/RH-2	San Bruno Avenue NCD/RH-2	ZN10
	5981005 5981006 5981007 5981008 5981009 5981010B 5981011 5981031 5981032 5981033 5981034 5981035 5981036 5981037 5981038 5982001 5982002 5982002B 5982002C 5982003 5982003A 5982004 5982004A 5982004A 5982004A 5982004B 5982004C 5982009 6048001 6048001A 6048001B 6048001C 6048001 6048001 6048001 6048001 6048011 6048011 6048012 6048013 6048014 6048032	5981005 NC-2 5981006 NC-2 5981007 NC-2 5981008 NC-2 5981009 NC-2 5981009 NC-2 5981009 NC-2 5981009 NC-2 5981010B NC-2 5981011 NC-2 5981032 NC-2 5981033 NC-2 5981034 NC-2 5981035 NC-2 5981036 NC-2 5981037 NC-2 5981038 NC-2 5982001 NC-2 5982002 NC-2 5982002B NC-2 5982002C NC-2 5982003 NC-2 5982004 NC-2 5982004 NC-2 5982004A NC-2 5982004B NC-2 5982004C NC-2 5982004B NC-2 5982004C NC-2 6048001 NC-2 6048001B NC-2	5981006 NC-2 San Bruno Avenue NCD 5981007 NC-2 San Bruno Avenue NCD 5981007 NC-2 San Bruno Avenue NCD 5981008 NC-2 San Bruno Avenue NCD 5981009 NC-2 San Bruno Avenue NCD 5981010B NC-2 San Bruno Avenue NCD 5981011 NC-2 San Bruno Avenue NCD 5981012A NC-2 San Bruno Avenue NCD 5981031 NC-2 San Bruno Avenue NCD 5981032 NC-2 San Bruno Avenue NCD 5981033 NC-2 San Bruno Avenue NCD 5981034 NC-2 San Bruno Avenue NCD 5981035 NC-2 San Bruno Avenue NCD 5981036 NC-2 San Bruno Avenue NCD 5981037 NC-2 San Bruno Avenue NCD 5981038 NC-2 San Bruno Avenue NCD 5982001 NC-2 San Bruno Avenue NCD 5982002 NC-2 San Bruno Avenue NCD 5982002B NC-2 San Bruno Avenue NCD 5982002C NC-2

		San Bruno Avenue	
6048037	NC-2/RH-2	NCD/RH-2	ZN10
6049001	NC-2	San Bruno Avenue NCD	ZN10
6049002	NC-2	San Bruno Avenue NCD	ZN10
6049002A	NC-2	San Bruno Avenue NCD	ZN10
6049003	NC-2	San Bruno Avenue NCD	ZN10
6049004	NC-2	San Bruno Avenue NCD	ZN10
6049005	NC-2	San Bruno Avenue NCD	ZN10
6049006	NC-2	San Bruno Avenue NCD	ZN10
6049007	NC-2	San Bruno Avenue NCD	ZN10
6049008	NC-2	San Bruno Avenue NCD	ZN10
6049009	NC-2	San Bruno Avenue NCD	ZN10
6049010	NC-2	San Bruno Avenue NCD	ZN10
6049011	NC-2	San Bruno Avenue NCD	ZN10
6049012	NC-2	San Bruno Avenue NCD	ZN10
6049013	NC-2	San Bruno Avenue NCD	ZN10
6049031	NC-2	San Bruno Avenue NCD	ZN10
6121009A	NC-2	San Bruno Avenue NCD	ZN10
6121010A	NC-2	San Bruno Avenue NCD	ZN10
6121026	NC-2	San Bruno Avenue NCD	ZN10
6122001	NC-2	San Bruno Avenue NCD	ZN10
6122022	NC-2	San Bruno Avenue NCD	ZN10

Section 9. Sectional Map ZN11 of the Zoning Map of the City and County of San Francisco is hereby amended, as follows:

Block and Lot Number	Use District To Be Superseded	Use District Hereby Approved	Zoning Map Sheet
5659017A	NC-2	Cortland Avenue NCD	ZN11
5660016	NC-2	Cortland Avenue NCD	ZN11
5660017	NC-2	Cortland Avenue NCD	ZN11
5660018	NC-2	Cortland Avenue NCD	ZN11
5660019	NC-2	Cortland Avenue NCD	ZN11 •
5660020	NC-2	Cortland Avenue NCD	ZN11
5660038	NC-2	Cortland Avenue NCD	ZN11
5660039	NC-2	Cortland Avenue NCD	ZN11
5660040	NC-2	Cortland Avenue NCD	ZN11
5661017	NC-2	Cortland Avenue NCD	ZN11
5661018	NC-2	Cortland Avenue NCD	ZN11
5661019	NC-2	Cortland Avenue NCD	ZN11
5661020	NC-2	Cortland Avenue NCD	ZN11
5661021	NC-2	Cortland Avenue NCD	ZN11
5661022	NC-2	Cortland Avenue NCD	ZN11
5662017	NC-2	Cortland Avenue NCD	ZN11

- 11		•		
	5662017A	NC-2	Cortland Avenue NCD	ZN11
	5662017B	NC-2	Cortland Avenue NCD	ZN11
<u>. </u>	5663017	NC-2	Cortland Avenue NCD	ZN11
.	5663017A	NC-2	Cortland Avenue NCD	ZN11
3	5663019	NC-2	Cortland Avenue NCD	ZN11
	5663019A	NC-2	Cortland Avenue NCD	ZN11
-]]	5663038	NC-2	Cortland Avenue NCD	ZN11
	5664016	NC-2	Cortland Avenue NCD	ZN11
,	5664017	NC-2	Cortland Avenue NCD	ZN11
	5664018	NC-2	Cortland Avenue NCD	ZN11
	5664019	NC-2	Cortland Avenue NCD	ZN11
.	5665016	NC-2	Cortland Avenue NCD	ZN11
	5665017	NC-2	Cortland Avenue NCD	ZN11
	5665018	NC-2	Cortland Avenue NCD	ZN11
	5665019	NC-2	Cortland Avenue NCD	ZN11
	5665020	NC-2	Cortland Avenue NCD	ZN11
	5665021	. NC-2	Cortland Avenue NCD	ZN11
	5666016	NC-2	Cortland Avenue NCD	ZN11
	5666017	NC-2	Cortland Avenue NCD	ZN11
	5666018	NC-2	Cortland Avenue NCD	ZN11
	5666033	NC-2	Cortland Avenue NCD	ZN11
	5666034	NC-2	Cortland Avenue NCD	ZN11
	5667013	NC-2	Cortland Avenue NCD	ZN11
	5667014	NC-2	Cortland Avenue NCD	ZN11
	5667015	NC-2	Cortland Avenue NCD	ZN11
	5667016	NC-2	Cortland Avenue NCD	ZN11
	5667017	NC-2	Cortland Avenue NCD	ZN11
	5667018	NC-2	Cortland Avenue NCD	ZN11
	5668017	NC-2	Cortland Avenue NCD	ZN11
	5668018	NC-2	Cortland Avenue NCD	ZN11
	5668019	NC-2	Cortland Avenue NCD	ZN11
	5668020	NC-2	Cortland Avenue NCD	ZN11
	5669014	NC-2	Cortland Avenue NCD	ZN11
	5677001	NC-2	Cortland Avenue NCD	ZN11
	5677031	NC-2	Cortland Avenue NCD	ZN11
	5677032	NC-2	Cortland Avenue NCD	ZN11
	5677033	NC-2	Cortland Avenue NCD	ZN11
	5678001	NC-2	Cortland Avenue NCD	ZN11
	5678022	NC-2	Cortland Avenue NCD	ZN11
	5678023	NC-2	Cortland Avenue NCD	ZN11
	5678024	NC-2	Cortland Avenue NCD	ZN11
	5678025	NC-2	Cortland Avenue NCD	ZN11
	5678026	NC-2	Cortland Avenue NCD	ZN11
	5678027	NC-2	Cortland Avenue NCD	ZN11
	5678028	NC-2	Cortland Avenue NCD	ZN11

4	5678029	NC-2	Cortland Avenue NCD	ZN11
1	5678030	NC-2	Cortland Avenue NCD	ZN11
2	5678031	NC-2	Cortland Avenue NCD	ZN11
2	5680001	NC-2	Cortland Avenue NCD	ZN11
3	5680006A	NC-2	Cortland Avenue NCD	ZN11
J	5680008	NC-2	Cortland Avenue NCD	ZN11
4	5680009	NC-2	Cortland Avenue NCD	ZN11
	5680010	NC-2	Cortland Avenue NCD	ZN11
5	5682001	NC-2	Cortland Avenue NCD	ZN11
	5682002	NC-2	Cortland Avenue NCD	ZN11
6	5682009	NC-2	Cortland Avenue NCD	ZN11
7	5682011	NC-2	Cortland Avenue NCD	ZN11
7	5683001	NC-2	Cortland Avenue NCD	ZN11
8	5683001A	NC-2	Cortland Avenue NCD	ZN11
	5683010	NC-2	Cortland Avenue NCD	ZN11
9	5683011	NC-2	Cortland Avenue NCD	ZN11
	5683021	NC-2	Cortland Avenue NCD	ZN11
10	5683022	NC-2	Cortland Avenue NCD	ZN11
	5684018	NC-2	Cortland Avenue NCD	ZN11
11	5642020	NC-3	Mission Bernal NCD	ZN11
40	5642027	NC-3	Mission Bernal NCD	ZN11
12	5642028	NC-3	Mission Bernal NCD	ZN11
13	5642049	NC-3	Mission Bernal NCD	ZN11
13	5642050	NC-3	Mission Bernal NCD	ZN11
14	5642063	NC-3	Mission Bernal NCD	ZN11
	5642064	NC-3	Mission Bernal NCD	ZN11
15	5642065	NC-3	Mission Bernal NCD	ZN11
	5673018	NC-3	Mission Bernal NCD	ZN11
16	5673019	NC-3	Mission Bernal NCD	ZN11
47	5673020	NC-3	Mission Bernal NCD	ZN11
17	5673021	NC-3	Mission Bernal NCD	ZN11
18	5673022	NC-3	Mission Bernal NCD	ZN11
10	5673023	NC-3/RH-2	Mission Bernal NCD/RH-2	ZN11
19	5673024	NC-3	Mission Bernal NCD	ZN11
	5673025	NC-3	Mission Bernal NCD	ZN11
20	5673039	NC-3	Mission Bernal NCD	ZN11
	5673040	NC-3	Mission Bernal NCD	ZN11
21	5673041	NC-3	Mission Bernal NCD	ZN11
00	5673051	NC-3	Mission Bernal NCD	ZN11
22	5673052	NC-3	Mission Bernal NCD	ZN11
23	5673053	NC-3	Mission Bernal NCD	ZN11
ا ت	5673054	NC-3	Mission Bernal NCD	ZN11
24	5673055	NC-3	Mission Bernal NCD	ZN11
- 1	5674020	NC-3	Mission Bernal NCD	ZN11
25	5674021	NC-3	Mission Bernal NCD	ZN11

2
3
4
5
6
7
8
9
10
11
12
13
14
15
16
17
18
19
20

22

23

24

25

5674022	NC-3	Missian Pernel NCD	ZN11 .
	NC-3	Mission Bernal NCD	ZN11
5674023		Mission Bernal NCD	
5712045	NC-3	Mission Bernal NCD	ZN11
6660011	NC-3	Mission Bernal NCD	ZN11
6660005	NC-3	Mission Bernal NCD	ZN11
6660006	NC-3	Mission Bernal NCD	ZN11
6660007	NC-3	Mission Bernal NCD	ZN11
6660008	NC-3	Mission Bernal NCD	ZN11
6660009	NC-3	Mission Bernal NCD	ZN11
6660010	NC-3	Mission Bernal NCD	ZN11
6660012	NC-3	Mission Bernal NCD	ZN11
6660013	NC-3	Mission Bernal NCD	ZN11
6660015	NC-3	Mission Bernal NCD	ZN11
6660016	NC-3	Mission Bernal NCD	ZN11
6660023	NC-3	Mission Bernal NCD	ZN11
6660024	NC-3	Mission Bernal NCD	ZN11 .
6660025	NC-3	Mission Bernal NCD	ZN11
6660026	NC-3	Mission Bernal NCD	ZN11
6660028A	NC-3	Mission Bernal NCD	ZN11
6660028B	NC-3	Mission Bernal NCD	ZN11
6660050	NC-3	Mission Bernal NCD	ZN11
6660055	NC-3/RH-2	Mission Bernal NCD/RH-2	ZN11
6660058	NC-3	Mission Bernal NCD	ZN11
6660059	NC-3	Mission Bernal NCD	ZN11
6660060	NC-3	Mission Bernal NCD	ZN11
6660061	NC-3	Mission Bernal NCD	ZN11

Section 10. Sectional Map ZN12 of the Zoning Map of the City and County of San Francisco is hereby amended, as follows:

Block and Lot Number	Use District To Be Superseded	Use District Hereby Approved	Zoning Map Sheet
7226021C	NC-1	Lakeside Village NCD	ZN12
7226021	NC-1	Lakeside Village NCD	ZN12
7226019	NC-1	Lakeside Village NCD	ZN12
7226020	NC-1	Lakeside Village NCD	ZN12
7225013	NC-1	Lakeside Village NCD	ZN12
7224002	NC-1	Lakeside Village NCD	ZN12
7226021A	NC-1	Lakeside Village NCD.	ZN12
7225014A	NC-1	Lakeside Village NCD	ZN12
7225014	NC-1	Lakeside Village NCD	ZN12
7226021B	NC-1	Lakeside Village NCD	ZN12
7223003	NC-1	Lakeside Village NCD	ZN12
7224002A	NC-1	Lakeside Village NCD	ZN12

7220003	NC-1	Lakeside Village NCD	ZN12
7224002B	NC-1	Lakeside Village NCD	ZN12
7226019A	NC-1	Lakeside Village NCD	ZN12
7225014C	NC-1	Lakeside Village NCD	ZN12
7220003A	NC-1	Lakeside Village NCD	ZN12
7223003A	NC-1	Lakeside Village NCD	ZN12
7226022	NC-1	Lakeside Village NCD	ZN12
7223004	NC-1	Lakeside Village NCD	ZN12
7226023	NC-1	Lakeside Village NCD	ZN12
7226017	NC-1	Lakeside Village NCD	ZN12

Section 11. Effective Date. This ordinance shall become effective 30 days after enactment. Enactment occurs when the Mayor signs the ordinance, the Mayor returns the ordinance unsigned or does not sign the ordinance within ten days of receiving it, or the Board of Supervisors overrides the Mayor's veto of the ordinance.

Section 12. Scope of Ordinance. In enacting this ordinance, the Board of Supervisors intends to amend only those words, phrases, paragraphs, subsections, sections, articles, numbers, punctuation marks, charts, diagrams, or any other constituent parts of the Municipal Code that are explicitly shown in this ordinance as additions, deletions, Board amendment additions, and Board amendment deletions in accordance with the "Note" that appears under the official title of the ordinance.

APPROVED AS TO FORM:

DENNIS J. HERRERA, City Attorney

By:

JUDITH A. BOYAJIAN Deputy City Attorney

n:\legana\as2020\2000229\01419089.docx

REVISED LEGISLATIVE DIGEST

(1/13/2020, Amended in Committee)

[Planning Code, Zoning Map - Establishing 12 Named Neighborhood Commercial Districts]

Ordinance amending the Planning Code to establish 1) the Inner Balboa Street Neighborhood Commercial District (NCD) generally including the properties along Balboa Street between 2nd and 8th Avenues, 2) the Outer Balboa Street NCD generally including the properties along Balboa Street between 32nd and 39th Avenues, 3) the Bayview NCD generally including the properties along 3rd Street from Yosemite to Jerrold Avenues, 4) the Cortland Avenue NCD generally including the properties along Cortland Avenue between Bonview and Folsom Streets, 5) the Geary Boulevard NCD generally including the properties along Geary Boulevard between Masonic and 28th Avenues, 6) the Mission Bernal NCD generally including the properties along Mission Street between Cesar Chavez and Randall Streets, 7) the San Bruno Avenue NCD generally including the properties along San Bruno Avenue between Hale and Olmstead Streets, 8) the Cole Valley NCD generally including the properties along Cole Street from Frederick to Grattan Streets and some parcels north of Carl Street and south of Parnassus, 9) the Lakeside Village NCD generally including the properties along Ocean Avenue between Junipero Serra Boulevard to 19th Avenue, 10) the Lower Haight Street NCD generally including the properties along Haight Street between Webster and Steiner Streets, 11) the Lower Polk Street NCD generally including noncontiguous properties along Polk Street from Geary Boulevard to Golden Gate Avenue with frontage on Geary Boulevard, Golden Gate Avenue, and other side streets, and 12) the Inner Taraval NCD generally including the properties along Taraval Street from 19th to Forest Side Avenues; amending the Zoning Map to include the new Neighborhood Commercial Districts; affirming the Planning Department's determination under the California Environmental Quality Act; making findings of consistency with the General Plan, and the eight priority policies of Planning Code, Section 101.1; and adopting findings of public necessity, convenience, and welfare under Planning Code, Section 302.

Existing Law

Article 7 of the Planning Code establishes Neighborhood Commercial Districts (NCDs) with specific controls. These NCDs include General Neighborhood Commercial Districts – NC-1, NC-2, NC-3, and NC-S – as well as Named Neighborhood Commercial Districts.

As described in Planning Code Section 702(a)(1), NCDs are low to high density mixed-use neighborhoods of varying scale around historical neighborhood commercial centers. They are intended to support neighborhood-serving uses on the lower floors and housing above. While these Districts tend to be linear commercial corridors, they may also include small clusters of commercial activity in Residential Districts. Individually named NCDs are intended to provide

BOARD OF SUPERVISORS Page 1

for more targeted residential and commercial controls to fit the needs of their respective neighborhoods.

Amendments to Current Law

This ordinance establishes twelve Named Neighborhood Commercial Districts that were formerly zoned as either NC-1, NC-2 or NC-3. While there is a new Zoning Control Table for each new Named Neighborhood Commercial District, the zoning controls imposed are the same as those applicable to the area under the current NC-1, NC-2 or NC-3 zoning.

Background Information

This legislation creates the names and boundaries for the new Named Neighborhood Commercial Districts. While the current zoning controls have been retained in the new Zoning Control Tables, the legislative intent is to develop more targeted residential and commercial controls to fit the needs of the respective neighborhoods in the future after consultation with the Planning Department and individuals and groups in the affected neighborhoods. Establishing the names and boundaries of the newly-named NCDs now will both facilitate the development of these more targeted controls as well as ensure that if the vacancy tax proposal that will be on the ballot in March, 2020 passes, it will apply to these commercial areas.

n:\legana\as2019\2000229\01414323.docx

BOARD OF SUPERVISORS Page 2

BOARD of SUPERVISORS



City Hall
Dr. Carlton B. Goodlett Place, Room 244
San Francisco 94102-4689
Tel. No. 554-5184
Fax No. 554-5163
TDD/TTY No. 554-5227

December 17, 2019

File No. 191260

Lisa Gibson Environmental Review Officer Planning Department 1650 Mission Street, Ste. 400 San Francisco, CA 94103

Dear Ms. Gibson:

On December 10, 2019, Supervisor Ronen introduced the following proposed legislation:

File No. 191260

Ordinance amending the Planning Code to establish 1) the Inner Balboa Street Neighborhood Commercial District generally including the properties along Balboa Street between 2nd and 8th Avenues, 2) the Outer Balboa Street Neighborhood Commercial District generally including the properties along Balboa Street between 32nd and 39th Avenues, 3) the Bayview Neighborhood Commercial District generally including the properties along 3rd Street from Yosemite to Jerrold Avenues, 4) the Cortland Avenue Neighborhood Commercial District generally including the properties along Cortland Avenue between Bonview and Folsom Streets, 5) the Geary Boulevard Neighborhood Commercial District generally including the properties along Geary Boulevard between Masonic and 28th Avenues, 6) the Mission Bernal Neighborhood Commercial District generally including the properties along Mission Street between Cesar Chavez and Randall Streets, and 7) the San Bruno Avenue Neighborhood Commercial District generally including the properties along San Bruno Avenue between Hale and Olmstead Streets; amending the Zoning Map to include the new Neighborhood Commercial Districts; affirming the Planning Department's determination under the California Environmental Quality Act; making findings of consistency with the General Plan, and the eight priority policies of Planning Code, Section 101.1; and adopting findings of public necessity, convenience, and welfare under Planning Code, Section 302.

This legislation is being transmitted to you for environmental review.

Angela Calvillo, Clerk of the Board

By: Erica Major, Assistant Clerk
Land Use and Transportation Committee

joy

navarrete

Digitally signed by joy navarrete
DN: dc=org, dc=sfgov,
dc=cityplanning,
ou=Environmental Planning,
cn=joy navarrete,
email=iov.navarrete@sfgov.org

Attachment

 Joy Navarrete, Environmental Planning Don Lewis, Environmental Planning Not defined as a project under CEQA Guidelines Sections 15378 and 15060(c)(2) because it would not result in a direct or indirect physical change in the environment. January 10, 2020

Re:

Ms. Angela Calvillo, Clerk Honorable Supervisor Ronen Board of Supervisors City and County of San Francisco City Hall, Room 244 1 Dr. Carlton B. Goodlett Place San Francisco, CA 94102

Transmittal of Planning Department Case Number 2019-022569PCA:

Establishing twelve named neighborhood commercial districts

Board File No. 191260

Planning Commission Recommendation: <u>Approval</u>

Dear Ms. Calvillo and Supervisor Ronen,

On January 9, 2020, the Planning Commission conducted a duly noticed public hearing at a regularly scheduled meeting to consider the proposed Ordinance, introduced by Supervisor Ronen that would amend the Planning Code and Zoning Maps to establish 1) the Inner Balboa Street Neighborhood Commercial District (NCD) generally including the properties along Balboa Street between 2nd and 8th Avenues, 2) the Outer Balboa Street NCD generally including the properties along Balboa Street between 32nd and 39th Avenues, 3) the Bayview NCD generally including the properties along 3rd Street from Yosemite to Jerrold Avenues, 4) the Cortland Avenue NCD generally including the properties along Cortland Avenue between Bonview and Folsom Streets, 5) the Geary Boulevard NCD generally including the properties along Geary Boulevard between Masonic and 28th Avenues, 6) the Mission Bernal NCD generally including the properties along Mission Street between Cesar Chavez and Randall Streets, 7) the San Bruno Avenue NCD generally including the properties along San Bruno Avenue between Hale and Olmstead Streets, 8) the Cole Valley NCD generally including the properties along Cole Street from Frederick to Grattan Streets and some parcels north of Carl Street and south of Parnassus, 9) the Lakeside Village NCD generally including the properties along Ocean Avenue between Junipero Serra Boulevard to 19th Avenue, 10) the Lower Haight Street NCD generally including the properties along Haight Street between Webster and Steiner Streets, 11) the Lower Polk Street NCD generally including non-contiguous properties along Polk Street from Geary Street to Golden Gate Avenue with frontage on Geary Street, Golden Gate Avenue, and other side streets, and 12) the Inner Taraval NCD generally including the properties along Taraval Street from 19th to Forest Side Avenues.

At the hearing the Planning Commission recommended approval.

The proposed amendments are not defined as a project under CEQA Guidelines Section 15060(c)(2) and 15378 because they do not result in a physical change in the environment.

1650 Mission St. Suite 400 San Francisco, CA 94103-2479

Reception:

415.558.6378

Fax:

415.558.6409

Planning Information: **415.558.6377**

Establishing twelve named neighborhood commercial districts

Please find attached documents relating to the actions of the Commission. If you have any questions or require further information please do not hesitate to contact me.

Sincerely,

Aaron D. Starr

Manager of Legislative Affairs

cc:

Judy Boyajian, Deputy City Attorney Amy Beinart, Aide to Supervisor Ronen Erica Major, Office of the Clerk of the Board

Attachments:

Planning Commission Resolutions Planning Department Executive Summary

Executive Summary Planning Code Text & Zoning Map Amendment

HEARING DATE: JANUARY 9, 2019 90-DAY DEADLINE: MARCH 22, 2020 1650 Mission St. Suite 400 San Francisco, CA 94103-2479

Reception: 415.558.6378

Fax: **415.558.6409**

Project Name: Establishing Twelve Named Neighborhood Commercial Districts

Case Number: 2019-022569PCA/MAP [Board File No. 191260]

Initiated by: Supervisor Ronen / Introduced December 17, 2019

Audrey Merlone, Legislative Affairs

audrey.merlone@sfgov.org, 415-575-9129

Reviewed by: Aaron Starr, Manager of Legislative Affairs

aaron.starr@sfgov.org, 415-558-6362

Recommendation: Approval

Planning Information: 415.558.6377

PLANNING CODE AMENDMENT

Staff Contact:

The proposed Ordinance would amend the Planning Code and Zoning Maps to establish 1) the Inner Balboa Street Neighborhood Commercial District (NCD) generally including the properties along Balboa Street between 2nd and 8th Avenues, 2) the Outer Balboa Street NCD generally including the properties along Balboa Street between 32nd and 39th Avenues, 3) the Bayview NCD generally including the properties along 3rd Street from Yosemite to Jerrold Avenues, 4) the Cortland Avenue NCD generally including the properties along Cortland Avenue between Bonview and Folsom Streets, 5) the Geary Boulevard NCD generally including the properties along Geary Boulevard between Masonic and 28th Avenues, 6) the Mission Bernal NCD generally including the properties along Mission Street between Cesar Chavez and Randall Streets, 7) the San Bruno Avenue NCD generally including the properties along San Bruno Avenue between Hale and Olmstead Streets, 8) the Cole Valley NCD generally including the properties along Cole Street from Frederick to Grattan Streets and some parcels north of Carl Street and south of Parnassus, 9) the Lakeside Village NCD generally including the properties along Ocean Avenue between Junipero Serra Boulevard to 19th Avenue, 10) the Lower Haight Street NCD generally including the properties along Haight Street between Webster and Steiner Streets, 11) the Lower Polk Street NCD generally including non-contiguous properties along Polk Street from Geary Street to Golden Gate Avenue with frontage on Geary Street, Golden Gate Avenue, and other side streets, and 12) the Inner Taraval NCD generally including the properties along Taraval Street from 19th to Forest Side Avenues.

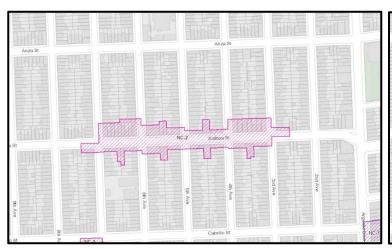
The Way It Is Now:

The twelve districts subject to the rezoning are a mix of Neighborhood Commercial Cluster (NC-1), Small-Scale Neighborhood Commercial (NC-2), and Moderate-Scale Neighborhood Commercial (NC-3) Districts.

The Way It Would Be:

Twelve NC Districts in the city would be rezoned as follows:

1. The Inner Balboa Street Neighborhood Commercial District (below, left): Generally including the properties along Balboa Street between 2nd and 8th Avenues;





- 2. **The Outer Balboa Street Neighborhood Commercial District (above, right):** Generally including the properties along Balboa Street between 32nd and 39th Avenues;
- 3. **The Bayview Neighborhood Commercial District (below, left):** Generally including the properties along 3rd Street from Yosemite to Jerrold Avenues;





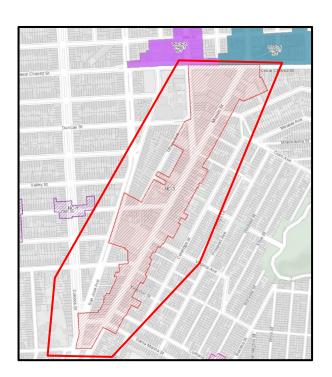
4. **The Cortland Avenue Neighborhood Commercial District (above, right):** Generally including the properties along Cortland Avenue between Bonview and Folsom Streets;

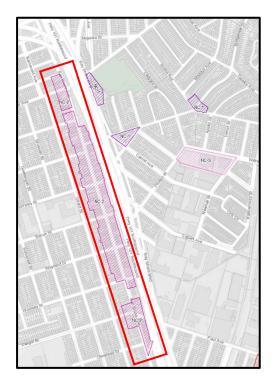
SAN FRANCISCO
PLANNING DEPARTMENT
2

5. **The Geary Boulevard Neighborhood Commercial District:** Generally including the properties along Geary Boulevard between Masonic and 28th Avenues;



6. **The Mission Bernal Neighborhood Commercial District (below, left):** Generally including the properties along Mission Street between Cesar Chavez and Randall Streets;





7. **The San Bruno Avenue Neighborhood Commercial District (above, right):** Generally including the properties along San Bruno Avenue between Hale and Olmstead Streets;

8. **The Cole Valley NCD (below, left)**: Generally including the properties along Cole Street from Frederick to Grattan Streets and some parcels north of Carl Street and south of Parnassus;





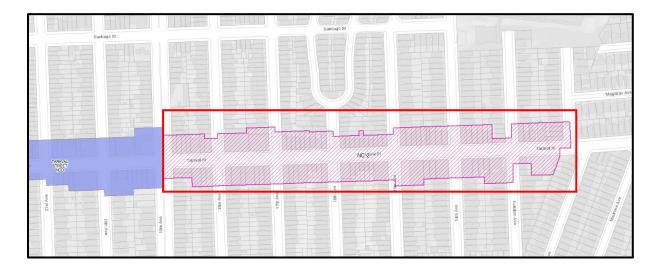
- 9. **The Lakeside Village NCD (above, right)**: Generally including the properties along Ocean Avenue between Junipero Serra Boulevard to 19th Avenue;
- 10. **The Lower Haight Street NCD (above, right):** Generally including the properties along Haight Street between Webster and Steiner Streets;



11. **The Lower Polk Street NCD**: Generally including non-contiguous properties along Polk Street from Geary Street to Golden Gate Avenue with frontage on Geary Street, Golden Gate Avenue, and other side streets;



12. **The Inner Taraval NCD**: Generally including the properties along Taraval Street from 19th to Forest Side Avenues.



BACKGROUND

A proposition that would amend the Business and Tax Regulations Code and Administrative Code will be under consideration at the March 3, 2020 consolidated election. If approved, the ordinance would impose an annual tax on persons that keep ground floor commercial space in Named Neighborhood Commercial Districts vacant. The tax will only apply to those Named NCD's that existed prior to March 3, 2020. *This* Ordinance is being considered at this time so that the identified districts are subject to the new vacancy tax should it pass; however, the Department finds that each district in this Ordinance would benefit from becoming a named NC District even if the proposed tax does not pass. Naming each district will help create a sense of identity and allow greater flexibility and control over land use policy.

ISSUES AND CONSIDERATIONS

Named Neighborhood Commercial Districts

San Francisco is known as a city with many distinct neighborhoods whose diverse characteristics are expressed on their commercial streets. Many of these neighborhood shopping areas reflect the surrounding neighborhood's diversity and historic characteristics. Neighborhood commercial districts also constitute an important part of the city's economic base, contributing to the city's fiscal stability through property and business taxes, and providing employment opportunities for residents. They create a public domain where individuals can choose from a wide array of activities as well as have opportunities for leisure, cultural activities and entertainment. Many districts maintain an active street life and pedestrian character which enhances the city's stature as a walking city.

Changes that are made to a named commercial district only apply to that district, whereas changes made to NC-1, NC-2, and NC-3 Districts apply city wide.

Named neighborhood commercial districts allow for more tailored controls and help to protect or enhance unique characteristics associated with a neighborhood. Changes that are made to a named commercial district only apply to that district, whereas changes made to NC-1, NC-2, and NC-3 Districts apply city wide. For example, if a named NCD wants to control the number of nail salons because of an over concentration, then the controls for that named NCD can be changed to prohibit or require Conditional Use authorization for Personal Service uses. Conversely, if a neighborhood wants to encourage a type of use, the controls for that named NCD can be changed so that use is principally permitted.

One such example is the Third Street corridor in the Bayview. As the primary artery running through the middle of the Bayview Hunters Point neighborhood, Third Street serves as the primary commercial strip for the district. The area has been identified in both the Bayview Hunters Point Area Plan, and the Bayview Hunters Point Redevelopment Plan, and as an Office of Community Investment and Infrastructure project area. A 1995 update to the Bayview Hunters Point Area Plan identified an overconcentration of liquor stores and lack of essential neighborhood retail services. As a result, an Alcohol Restricted Use District was established along Third Street. Over the last two decades, this RUD has fostered the establishment of a larger variety of commercial uses along Third Street that serve the surrounding neighborhood. The establishment of the Bayview Neighborhood Commercial District will further the ability of the neighborhood to identify specific over or under-concentrations of uses and tailor zoning controls along Third Street to solve for any unbalance in use types.

Converting NC-1 Districts

SAN FRANCISCO
PLANNING DEPARTMENT

Generally, the Department has not supported creating Named NC Districts where NC-1 zoning currently exists. Typically, these districts are small clusters of commercial spaces that are often surrounded by residential zoning. These districts don't usually stand as hubs for commercial activity and tend to serve the needs of the immediately adjacent neighbors. However, there are two NC-1 districts being converted to named NC Districts in this ordinance; Lakeside Village and Cole Valley. Both districts have distinct character and while currently zoned NC-1, help define the neighborhoods identity and serve as a neighborhood hub, like other Named NC Districts. Both districts have light rail line access, which emphasizes their prominence in the nearby communities (the M Oceanview runs directly through Lakeside village and the N Judah serves Cole Valley), and they also have distinct architectural aesthetics.

General Plan Compliance

The proposed Ordinance is in accordance with the Commerce and Industry Element of the San Francisco General Plan's Objective 2 to maintain and enhance a sound and diverse economic base and fiscal structure for the city. The Ordinance is also in accordance with Policy 6.1 of the Commerce and Industry Element to ensure and encourage the retention and provision of neighborhood-serving goods and services in the city's neighborhood commercial districts, while recognizing and encouraging diversity among the districts. The creation of new named neighborhood commercial districts will further the ability of each district to identify their own particular land use needs and craft zoning controls that emulate the neighborhood's vision, thereby creating an environment that will attract commercial activity to the city.

Racial and Social Equity Analysis

Understanding the benefits, burdens and opportunities to advance racial and social equity that proposed Planning Code and Zoning Map amendments provide is part of the Department's Racial and Social Equity Initiative. This is also consistent with the Mayor's Citywide Strategic Initiatives for equity and accountability and with the forthcoming Office of Racial Equity, which will require all Departments to conduct this analysis

The Planning Code amendments in the proposed Ordinance would further racial and social equity by giving each of the neighborhoods the ability to tailor their commercial corridor's zoning controls to fit the needs of their citizens. This includes making controls more permissive than the rest of the city if a Use could be of value to that neighborhood's residents or making controls on a Use much stricter if that neighborhood feels that use has become a detriment to the neighborhood. Many of the long-standing businesses in these commercial districts provide goods and services at accessible prices to the adjacent, lower-income residents. These businesses also frequently hire from the adjacent neighborhood, serving a source of employment for the neighborhood's youth and lower skilled workers. Any tailoring of uses in the future should therefore prioritize examining the barriers for entry for lower-income business owners and focus on creating controls that understand and accommodate the community's needs for services, goods, and employment.

Implementation

The Department has determined that this ordinance will not impact our current implementation procedures.

RECOMMENDATION

The Department recommends that the Commission approve the proposed Ordinance and adopt the attached Draft Resolution to that effect.

SAN FRANCISCO
PLANNING DEPARTMENT 7

BASIS FOR RECOMMENDATION

The Department recommends that the Commission approve the proposed Ordinance because the continuing viability of a neighborhood commercial district is dependent primarily on its ability to provide required services and maintain customer patronage. The successful district provides a variety of goods and services in an atmosphere of safety, convenience, and attractiveness. Establishing these twelve named neighborhood commercial districts will allow each of the unique and varied corridors to identify the specific needs of their districts and tailor the zoning controls to fit those needs. Creating the ability for each district to adapt their zoning controls as necessary assures the continuation of safe, convenient, and attractive commercial corridors.

REQUIRED COMMISSION ACTION

The proposed Ordinance is before the Commission so that it may approve it, reject it, or approve it with modifications.

ENVIRONMENTAL REVIEW

The proposed amendments are not defined as a project under CEQA Guidelines Section 15060(c)(2) and 15378 because they do not result in a physical change in the environment.

PUBLIC COMMENT

As of the date of this report, the Planning Department has not received any public comment regarding the proposed Ordinance.

Attachments:

Exhibit A: Draft Planning Commission Resolution

Exhibit B: Full-sized Maps of Proposed Named NC Districts

Exhibit C: Board of Supervisors File No. 191260

SAN FRANCISCO
PLANNING DEPARTMENT

8

Planning Commission Resolution No. 20611

HEARING DATE JANUARY 9, 2020

1650 Mission St. Suite 400 San Francisco, CA 94103-2479

Reception: **415.558.6378**

Fax:

415.558.6409

Planning Information: **415.558.6377**

Project Name:

Establishing Twelve Named Neighborhood Commercial Districts

Case Number:

2019-022569PCA/MAP [Board File No. 191260] Supervisor Ronen / Introduced December 17, 2019

Initiated by: Staff Contact:

Audrey Merlone, Legislative Affairs

audrey.merlone@sfgov.org, 415-575-9129

Reviewed by:

Aaron D Starr, Manager of Legislative Affairs

aaron.starr@sfgov.org, 415-558-6362

RESOLUTION APPROVING THE GEARY BOULEVARD NCD OF A PROPOSED ORDINANCE THAT WOULD AMEND THE PLANNING CODE AND ZONING MAP TO ESTABLISH 1) THE INNER BALBOA STREET NEIGHBORHOOD COMMERCIAL DISTRICT (NCD) GENERALLY INCLUDING THE PROPERTIES ALONG BALBOA STREET BETWEEN 2ND AND 8TH AVENUES, 2) THE OUTER BALBOA STREET NCD GENERALLY INCLUDING THE PROPERTIES ALONG BALBOA STREET BETWEEN 32ND AND 39TH AVENUES, 3) THE BAYVIEW NCD GENERALLY INCLUDING THE PROPERTIES ALONG 3RD STREET FROM YOSEMITE TO JERROLD AVENUES, 4) THE CORTLAND AVENUE NCD GENERALLY INCLUDING THE PROPERTIES ALONG CORTLAND AVENUE BETWEEN BONVIEW AND FOLSOM STREETS, 5) THE GEARY BOULEVARD NCD GENERALLY INCLUDING THE PROPERTIES ALONG GEARY BOULEVARD BETWEEN MASONIC AND 28TH AVENUES, 6) THE MISSION BERNAL NCD GENERALLY INCLUDING THE PROPERTIES ALONG MISSION STREET BETWEEN CESAR CHAVEZ AND RANDALL STREETS, 7) THE SAN BRUNO AVENUE NCD GENERALLY INCLUDING THE PROPERTIES ALONG SAN BRUNO AVENUE BETWEEN HALE AND OLMSTEAD STREETS, 8) THE COLE VALLEY NCD GENERALLY INCLUDING THE PROPERTIES ALONG COLE STREET FROM FREDERICK TO GRATTAN STREETS AND SOME PARCELS NORTH OF CARL STREET AND SOUTH OF PARNASSUS, 9) THE LAKESIDE VILLAGE NCD GENERALLY INCLUDING THE PROPERTIES ALONG OCEAN AVENUE BETWEEN JUNIPERO SERRA BOULEVARD TO 19TH AVENUE, 10) THE LOWER HAIGHT STREET NCD GENERALLY INCLUDING THE PROPERTIES ALONG HAIGHT STREET BETWEEN WEBSTER AND STEINER STREETS, 11) THE LOWER POLK STREET NCD GENERALLY INCLUDING NON-CONTIGUOUS PROPERTIES ALONG POLK STREET FROM GEARY BOULEVARD TO GOLDEN GATE AVENUE WITH FRONTAGE ON GEARY BOULEVARD, GOLDEN GATE AVENUE, AND OTHER SIDE STREETS, AND 12) THE INNER TARAVAL NCD GENERALLY INCLUDING THE PROPERTIES ALONG TARAVAL STREET FROM 19TH TO FOREST SIDE AVENUES: AND AMEND THE ZONING MAP TO INCLUDE THE NEW NEIGHBORHOOD COMMERCIAL DISTRICTS; ADOPTING FINDINGS, INCLUDING **ENVIRONMENTAL FINDINGS. PLANNING CODE SECTION 302 FINDINGS, AND FINDINGS** OF CONSISTENCY WITH THE GENERAL PLAN AND PLANNING CODE SECTION 101.1.

WHEREAS, on December 17, 2019 Supervisors Ronen, Fewer, Walton, Haney, Preston and Yee introduced a proposed Ordinance under Board of Supervisors (hereinafter "Board") File Number 191260, which would amend the Planning Code and Zoning Map to establish 1) the Inner Balboa Street Neighborhood Commercial District (NCD) generally including the properties along Balboa Street between 2nd and 8th Avenues, 2) the Outer Balboa Street NCD generally including the properties along Balboa Street between 32nd and 39th Avenues, 3) the Bayview NCD generally including the properties along 3rd Street from Yosemite to Jerrold Avenues, 4) the Cortland Avenue NCD generally including the properties along Cortland Avenue between Bonview and Folsom Streets, 5) the Geary Boulevard NCD generally including the properties along Geary Boulevard between Masonic and 28th Avenues, 6) the Mission Bernal NCD generally including the properties along Mission Street between Cesar Chavez and Randall Streets, 7) the San Bruno Avenue NCD generally including the properties along San Bruno Avenue between Hale and Olmstead Streets, 8) the Cole Valley NCD generally including the properties along Cole Street from Frederick to Grattan Streets and some parcels north of Carl Street and south of Parnassus, 9) the Lakeside Village NCD generally including the properties along Ocean Avenue between Junipero Serra Boulevard to 19th Avenue, 10) the Lower Haight Street NCD generally including the properties along Haight Street between Webster and Steiner Streets, 11) the Lower Polk Street NCD generally including non-contiguous properties along Polk Street from Geary Boulevard to Golden Gate Avenue with frontage on Geary Boulevard, Golden Gate Avenue, and other side streets, and 12) the Inner Taraval NCD generally including the properties along Taraval Street from 19th to Forest Side Avenues; and amend the Zoning Map to include the new Neighborhood Commercial Districts;

WHEREAS, The Planning Commission (hereinafter "Commission") conducted a duly noticed public hearing at a regularly scheduled meeting to consider the establishment of the Geary Boulevard NCD as described in the proposed Ordinance on January 9, 2020; and,

WHEREAS, the proposed Ordinance has been determined to be categorically exempt from environmental review under the California Environmental Quality Act Sections 15060(c)(2) and 15378; and

WHEREAS, the Planning Commission has heard and considered the testimony presented to it at the public hearing and has further considered written materials and oral testimony presented on behalf of Department staff and other interested parties; and

WHEREAS, all pertinent documents may be found in the files of the Department, as the custodian of records, at 1650 Mission Street, Suite 400, San Francisco; and

WHEREAS, the Planning Commission has reviewed the proposed Ordinance; and

WHEREAS, the Planning Commission finds from the facts presented that the public necessity, convenience, and general welfare require the proposed amendment; and

MOVED, that the Planning Commission hereby **approves** the establishment of the Geary Boulevard NCD as part of the proposed ordinance.

FINDINGS

Having reviewed the materials identified in the preamble above, and having heard all testimony and arguments, this Commission finds, concludes, and determines as follows:

The Commission finds the proposed Ordinance is in accordance with the General Plan as it will maintain and enhance a sound and diverse economic base and fiscal structure for the city. The Ordinance will also ensure and encourage the retention and provision of neighborhood-serving goods and services in the city's neighborhood commercial districts, while recognizing and encouraging diversity among the districts. The creation of new named neighborhood commercial districts will further the ability of each district to identify their own particular land use needs and craft zoning controls that emulate the neighborhood's vision, thereby creating an environment that will attract commercial activity to the city.

- 1. In the City's FY 12-13 budget, responsibility for providing strategic direction, planning and oversight of early care and education programs was consolidated in the new agency, OECE
- 2. The proposed Ordinance will correct the Planning Code so that it is in line with the City's current practices and adopted budget.
- 3. **General Plan Compliance.** The proposed Ordinance is consistent with the following Objectives and Policies of the General Plan:

COMMERCE AND INDUSTRY ELEMENT

OBJECTIVE 6

MAINTAIN AND STRENGTHEN VIABLE NEIGHBORHOOD COMMERCIAL AREAS EASILY ACCESSIBLE TO CITY RESIDENTS.

Policy 6.1

Ensure and encourage the retention and provision of neighborhood-serving goods and services in the city's neighborhood commercial districts, while recognizing and encouraging diversity among the districts.

Policy 6.6

Adopt specific zoning districts, which conform to a generalized neighborhood commercial land use and density plan.

The proposed Ordinance will enhance the essential character of neighborhood commercial districts by encouraging and protecting uses which provide necessary goods and services to the surrounding neighborhoods and which are compatible in scale or type with the district in which they are to be located.

BAYVIEW AREA PLAN

OBJECTIVE 2

IMPROVE USE OF LAND ON THIRD STREET BY CREATING COMPACT COMMERCIAL AREAS, ESTABLISHING NODES FOR COMPLEMENTARY USES, AND RESTRICTING UNHEALTHY USES.

Policy 2.1

Improve the physical and social character of Third Street to make it a more livable environment.

Policy 2.4

Encourage new mixed-use projects in defined nodes along Third Street to strengthen the corridor as the commercial spine of the neighborhood.

The establishment of the Bayview Neighborhood Commercial District will further the ability of the neighborhood to identify specific over or under-concentrations of uses and tailor zoning controls along Third Street to solve for any unbalance in use types.

- 4. **Planning Code Section 101 Findings.** The proposed amendments to the Planning Code are consistent with the eight Priority Policies set forth in Section 101.1(b) of the Planning Code in that:
 - 1. That existing neighborhood-serving retail uses be preserved and enhanced and future opportunities for resident employment in and ownership of such businesses enhanced;
 - The proposed Ordinance would not have a negative effect on neighborhood serving retail uses and will not have a negative effect on opportunities for resident employment in and ownership of neighborhood-serving retail.
 - 2. That existing housing and neighborhood character be conserved and protected in order to preserve the cultural and economic diversity of our neighborhoods;
 - The proposed Ordinance would not have a negative effect on housing or neighborhood character.
 - 3. That the City's supply of affordable housing be preserved and enhanced;
 - The proposed Ordinance would not have an adverse effect on the City's supply of affordable housing.
 - 4. That commuter traffic not impede MUNI transit service or overburden our streets or neighborhood parking;
 - The proposed Ordinance would not result in commuter traffic impeding MUNI transit service or overburdening the streets or neighborhood parking.
 - 5. That a diverse economic base be maintained by protecting our industrial and service sectors from displacement due to commercial office development, and that future opportunities for resident employment and ownership in these sectors be enhanced;
 - The proposed Ordinance would not cause displacement of the industrial or service sectors due to office development, and future opportunities for resident employment or ownership in these sectors would not be impaired.

6. That the City achieve the greatest possible preparedness to protect against injury and loss of life in an earthquake;

The proposed Ordinance would not have an adverse effect on City's preparedness against injury and loss of life in an earthquake.

7. That the landmarks and historic buildings be preserved;

The proposed Ordinance would not have an adverse effect on the City's Landmarks and historic buildings.

8. That our parks and open space and their access to sunlight and vistas be protected from development;

The proposed Ordinance would not have an adverse effect on the City's parks and open space and their access to sunlight and vistas.

5. **Planning Code Section 302 Findings.** The Planning Commission finds from the facts presented that the public necessity, convenience and general welfare require the proposed amendments to the Planning Code as set forth in Section 302.

NOW THEREFORE BE IT RESOLVED that the Commission hereby APPROVES the proposed Ordinance as described in this Resolution.

I hereby certify that the foregoing Resolution was adopted by the Commission at its meeting on January 9, 2020.

Commission Secretary

AYES:

Fung, Johnson, Koppel, Melgar, Moore

NOES:

None

ABSENT:

Richards

RECUSED:

Diamond

ADOPTED:

January 9, 2020

Planning Commission Resolution No. 20612

HEARING DATE: JANUARY 9, 2020

1650 Mission St. Suite 400 San Francisco, CA 94103-2479

Reception: 415.558.6378

Fax:

415.558.6409

Planning Information: 415.558.6377

Project Name:

Establishing Twelve Named Neighborhood Commercial Districts

Case Number:

2019-022569PCA/MAP [Board File No. 191260] Supervisor Ronen / Introduced December 17, 2019

Initiated by: Staff Contact:

Audrey Merlone, Legislative Affairs audrey.merlone@sfgov.org, 415-575-9129

Reviewed by:

Aaron D Starr, Manager of Legislative Affairs

aaron.starr@sfgov.org, 415-558-6362

RESOLUTION **APPROVING** THE INNER BALBOA STREET **NEIGHBORHOOD** COMMERCIAL DISTRICT (NCD), THE OUTER BALBOA STREET NCD, THE BAYVIEW NCD, THE CORTLAND AVENUE NCD, THE MISSION BERNAL NCD, THE SAN BRUNO AVENUE NCD, THE COLE VALLEY NCD, THE LAKESIDE VILLAGE NCD, THE LOWER HAIGHT STREET NCD, THE LOWER POLK STREET NCD, AND THE INNER TARAVAL NCD; OF A PROPOSED ORDINANCE THAT WOULD AMEND THE PLANNING CODE AND ZONING MAP TO ESTABLISH 1) THE INNER BALBOA STREET NEIGHBORHOOD COMMERCIAL DISTRICT (NCD) GENERALLY INCLUDING THE PROPERTIES ALONG BALBOA STREET BETWEEN 2ND AND 8TH AVENUES, 2) THE OUTER BALBOA STREET NCD GENERALLY INCLUDING THE PROPERTIES ALONG BALBOA STREET BETWEEN 32ND AND 39TH AVENUES, 3) THE BAYVIEW NCD GENERALLY INCLUDING THE PROPERTIES ALONG 3RD STREET FROM YOSEMITE TO JERROLD AVENUES, 4) THE CORTLAND AVENUE NCD GENERALLY INCLUDING THE PROPERTIES ALONG CORTLAND AVENUE BETWEEN BONVIEW AND FOLSOM STREETS, 5) THE GEARY BOULEVARD NCD GENERALLY INCLUDING THE PROPERTIES ALONG GEARY BOULEVARD BETWEEN MASONIC AND 28TH AVENUES, 6) THE MISSION BERNAL NCD GENERALLY INCLUDING THE PROPERTIES ALONG MISSION STREET BETWEEN CESAR CHAVEZ AND RANDALL STREETS, 7) THE SAN BRUNO AVENUE NCD GENERALLY INCLUDING THE PROPERTIES ALONG SAN BRUNO AVENUE BETWEEN HALE AND OLMSTEAD STREETS. 8) THE COLE VALLEY NCD GENERALLY INCLUDING THE PROPERTIES ALONG COLE STREET FROM FREDERICK TO GRATTAN STREETS AND SOME PARCELS NORTH OF CARL STREET AND SOUTH OF PARNASSUS, 9) THE LAKESIDE VILLAGE NCD GENERALLY INCLUDING THE PROPERTIES ALONG OCEAN AVENUE BETWEEN JUNIPERO SERRA BOULEVARD TO 19TH AVENUE, 10) THE LOWER HAIGHT STREET NCD GENERALLY INCLUDING THE PROPERTIES ALONG HAIGHT STREET BETWEEN WEBSTER AND STEINER STREETS, 11) THE LOWER POLK STREET NCD GENERALLY INCLUDING NON-CONTIGUOUS PROPERTIES ALONG POLK STREET FROM GEARY BOULEVARD TO GOLDEN GATE AVENUE WITH FRONTAGE ON GEARY BOULEVARD, GOLDEN GATE AVENUE, AND OTHER SIDE STREETS, AND 12) THE INNER TARAVAL NCD GENERALLY INCLUDING THE PROPERTIES ALONG TARAVAL STREET FROM 19TH TO FOREST SIDE AVENUES; AND AMEND THE ZONING MAP TO INCLUDE THE NEW NEIGHBORHOOD COMMERCIAL DISTRICTS; ADOPTING FINDINGS, INCLUDING ENVIRONMENTAL FINDINGS, PLANNING CODE SECTION 302 FINDINGS, AND FINDINGS OF CONSISTENCY WITH THE GENERAL PLAN AND PLANNING CODE SECTION 101.1.

WHEREAS, on December 17, 2019 Supervisors Ronen, Fewer, Walton, Haney, Preston and Yee introduced a proposed Ordinance under Board of Supervisors (hereinafter "Board") File Number 191260, which would amend the Planning Code and Zoning Map to establish 1) the Inner Balboa Street Neighborhood Commercial District (NCD) generally including the properties along Balboa Street between 2nd and 8th Avenues, 2) the Outer Balboa Street NCD generally including the properties along Balboa Street between 32nd and 39th Avenues, 3) the Bayview NCD generally including the properties along 3rd Street from Yosemite to Jerrold Avenues, 4) the Cortland Avenue NCD generally including the properties along Cortland Avenue between Bonview and Folsom Streets, 5) the Geary Boulevard NCD generally including the properties along Geary Boulevard between Masonic and 28th Avenues, 6) the Mission Bernal NCD generally including the properties along Mission Street between Cesar Chavez and Randall Streets, 7) the San Bruno Avenue NCD generally including the properties along San Bruno Avenue between Hale and Olmstead Streets, 8) the Cole Valley NCD generally including the properties along Cole Street from Frederick to Grattan Streets and some parcels north of Carl Street and south of Parnassus, 9) the Lakeside Village NCD generally including the properties along Ocean Avenue between Junipero Serra Boulevard to 19th Avenue, 10) the Lower Haight Street NCD generally including the properties along Haight Street between Webster and Steiner Streets, 11) the Lower Polk Street NCD generally including non-contiguous properties along Polk Street from Geary Boulevard to Golden Gate Avenue with frontage on Geary Boulevard, Golden Gate Avenue, and other side streets, and 12) the Inner Taraval NCD generally including the properties along Taraval Street from 19th to Forest Side Avenues; and amend the Zoning Map to include the new Neighborhood Commercial Districts;

WHEREAS, The Planning Commission (hereinafter "Commission") conducted a duly noticed public hearing at a regularly scheduled meeting to consider the establishment of the Inner Balboa Street Neighborhood Commercial District (NCD), the Outer Balboa Street NCD, the Bayview NCD, the Cortland Avenue NCD, the Mission Bernal NCD, the San Bruno Avenue NCD, the Cole Valley NCD, the Lakeside Village NCD, the Lower Haight Street NCD, the Lower Polk Street NCD, and the Inner Taraval NCD; as described in the proposed Ordinance on January 9, 2020; and,

WHEREAS, the proposed Ordinance has been determined to be categorically exempt from environmental review under the California Environmental Quality Act Sections 15060(c)(2) and 15378; and

WHEREAS, the Planning Commission has heard and considered the testimony presented to it at the public hearing and has further considered written materials and oral testimony presented on behalf of Department staff and other interested parties; and

WHEREAS, all pertinent documents may be found in the files of the Department, as the Custodian of Records, at 1650 Mission Street, Suite 400, San Francisco; and

WHEREAS, the Planning Commission has reviewed the proposed Ordinance; and

WHEREAS, the Planning Commission finds from the facts presented that the public necessity, convenience, and general welfare require the proposed amendment; and

MOVED, that the Planning Commission hereby **approves** the establishment of the Inner Balboa Street Neighborhood Commercial District (NCD), the Outer Balboa Street NCD, the Bayview NCD, the Cortland Avenue NCD, the Mission Bernal NCD, the San Bruno Avenue NCD, the Cole Valley NCD, the Lakeside Village NCD, the Lower Haight Street NCD, the Lower Polk Street NCD, and the Inner Taraval NCD; as part of the proposed ordinance.

FINDINGS

Having reviewed the materials identified in the preamble above, and having heard all testimony and arguments, this Commission finds, concludes, and determines as follows:

The Commission finds the proposed Ordinance is in accordance with the General Plan as it will maintain and enhance a sound and diverse economic base and fiscal structure for the city. The Ordinance will also ensure and encourage the retention and provision of neighborhood-serving goods and services in the city's neighborhood commercial districts, while recognizing and encouraging diversity among the districts. The creation of new named neighborhood commercial districts will further the ability of each district to identify their own particular land use needs and craft zoning controls that emulate the neighborhood's vision, thereby creating an environment that will attract commercial activity to the city.

- 1. In the City's FY 12-13 budget, responsibility for providing strategic direction, planning and oversight of early care and education programs was consolidated in the new agency, OECE
- 2. The proposed Ordinance will correct the Planning Code so that it is in line with the City's current practices and adopted budget.
- 3. **General Plan Compliance.** The proposed Ordinance is consistent with the following Objectives and Policies of the General Plan:

COMMERCE AND INDUSTRY ELEMENT

OBJECTIVE 6

MAINTAIN AND STRENGTHEN VIABLE NEIGHBORHOOD COMMERCIAL AREAS EASILY ACCESSIBLE TO CITY RESIDENTS.

Policy 6.1

Ensure and encourage the retention and provision of neighborhood-serving goods and services in the city's neighborhood commercial districts, while recognizing and encouraging diversity among the districts.

Policy 6.6

Adopt specific zoning districts, which conform to a generalized neighborhood commercial land use and density plan.

The proposed Ordinance will enhance the essential character of neighborhood commercial districts by encouraging and protecting uses which provide necessary goods and services to the surrounding neighborhoods and which are compatible in scale or type with the district in which they are to be located.

BAYVIEW AREA PLAN

OBJECTIVE 2

IMPROVE USE OF LAND ON THIRD STREET BY CREATING COMPACT COMMERCIAL AREAS, ESTABLISHING NODES FOR COMPLEMENTARY USES, AND RESTRICTING UNHEALTHY USES.

Policy 2.1

Improve the physical and social character of Third Street to make it a more livable environment.

Policy 2.4

Encourage new mixed-use projects in defined nodes along Third Street to strengthen the corridor as the commercial spine of the neighborhood.

The establishment of the Bayview Neighborhood Commercial District will further the ability of the neighborhood to identify specific over or under-concentrations of uses and tailor zoning controls along Third Street to solve for any unbalance in use types.

- 4. **Planning Code Section 101 Findings.** The proposed amendments to the Planning Code are consistent with the eight Priority Policies set forth in Section 101.1(b) of the Planning Code in that:
 - 1. That existing neighborhood-serving retail uses be preserved and enhanced and future opportunities for resident employment in and ownership of such businesses enhanced;
 - The proposed Ordinance would not have a negative effect on neighborhood serving retail uses and will not have a negative effect on opportunities for resident employment in and ownership of neighborhood-serving retail.
 - 2. That existing housing and neighborhood character be conserved and protected in order to preserve the cultural and economic diversity of our neighborhoods;
 - The proposed Ordinance would not have a negative effect on housing or neighborhood character.
 - 3. That the City's supply of affordable housing be preserved and enhanced;
 - The proposed Ordinance would not have an adverse effect on the City's supply of affordable housing.
 - 4. That commuter traffic not impede MUNI transit service or overburden our streets or neighborhood parking;

The proposed Ordinance would not result in commuter traffic impeding MUNI transit service or overburdening the streets or neighborhood parking.

CASE NO.2019-022569PCA/MAP **Establishing Twelve Named Neighborhood Commercial Districts**

5. That a diverse economic base be maintained by protecting our industrial and service sectors from displacement due to commercial office development, and that future opportunities for resident employment and ownership in these sectors be enhanced;

The proposed Ordinance would not cause displacement of the industrial or service sectors due to office development, and future opportunities for resident employment or ownership in these sectors would not be impaired.

6. That the City achieve the greatest possible preparedness to protect against injury and loss of life in an earthquake;

The proposed Ordinance would not have an adverse effect on City's preparedness against injury and loss of life in an earthquake.

7. That the landmarks and historic buildings be preserved;

The proposed Ordinance would not have an adverse effect on the City's Landmarks and historic buildings.

8. That our parks and open space and their access to sunlight and vistas be protected from development;

The proposed Ordinance would not have an adverse effect on the City's parks and open space and their access to sunlight and vistas.

5. Planning Code Section 302 Findings. The Planning Commission finds from the facts presented that the public necessity, convenience and general welfare require the proposed amendments to the Planning Code as set forth in Section 302.

NOW THEREFORE BE IT RESOLVED that the Commission hereby APPROVES the proposed Ordinance as described in this Resolution.

I hereby certify that the foregoing Resolution was adopted by the Commission at its meeting on January 9, 2020.

> Jonas P. Ioni Commission Secretary

AYES:

Diamond, Fung, Johnson, Koppel, Melgar, Moore

NOES:

None

ABSENT:

Richards

ADOPTED:

January 9, 2020



City Hall
Dr. Carlton B. Goodlett Place, Room 244
San Francisco 94102-4689
Tel. No. 554-5184
Fax No. 554-5163
TDD/TTY No. 554-5227

December 23, 2019

File No. 191260-2

Lisa Gibson Environmental Review Officer Planning Department 1650 Mission Street, Ste. 400 San Francisco, CA 94103

Dear Ms. Gibson:

On December 17, 2019, Supervisor Ronen introduced the following substitute legislation:

File No. 191260-2

Ordinance amending the Planning Code to establish 1) the Inner Balboa Street Neighborhood Commercial District (NCD) generally including the properties along Balboa Street between 2nd and 8th Avenues, 2) the Outer Balboa Street NCD generally including the properties along Balboa Street between 32nd and 39th Avenues, 3) the Bayview NCD generally including the properties along 3rd Street from Yosemite to Jerrold Avenues, 4) the Cortland Avenue NCD generally including the properties along Cortland Avenue between Bonview and Folsom Streets, 5) the Geary Boulevard NCD generally including the properties along Geary Boulevard between Masonic and 28th Avenues, 6) the Mission Bernal NCD generally including the properties along Mission Street between Cesar Chavez and Randall Streets, 7) the San Bruno Avenue NCD generally including the properties along San Bruno Avenue between Hale and Olmstead Streets, 8) the Cole Valley NCD generally including the properties along Cole Street from Frederick to Grattan Streets and some parcels north of Carl Street and south of Parnassus, 9) the Lakeside Village NCD generally including the properties along Ocean Avenue between Junipero Serra Boulevard to 19th Avenue, 10) the Lower Haight Street NCD generally including the properties along Haight Street between Webster and Steiner Streets, 11) the Lower Polk Street NCD generally including non-contiguous properties along Polk Street from Geary Boulevard to Golden Gate Avenue with frontage on

Geary Boulevard, Golden Gate Avenue, and other side streets, and 12) the Inner Taraval NCD generally including the properties along Taraval Street from 19th to Forest Side Avenues; amending the Zoning Map to include the new Neighborhood Commercial Districts; affirming the Planning Department's determination under the California Environmental Quality Act; making findings of consistency with the General Plan, and the eight priority policies of Planning Code, Section 101.1; and adopting findings of public necessity, convenience, and welfare under Planning Code, Section 302.

This legislation is being transmitted to you for environmental review.

Angela Calvillo, Clerk of the Board

By: Erica Major, Assistant Clerk

Land Use and Transportation Committee

Attachment

c: Joy Navarrete, Environmental Planning Don Lewis, Environmental Planning



City Hall
1 Dr. Carlton B. Goodlett Place, Room 244
San Francisco 94102-4689
Tel. No. 554-5184
Fax No. 554-5163
TDD/TTY No. 554-5227

December 23, 2019

Planning Commission Attn: Jonas Ionin 1650 Mission Street, Ste. 400 San Francisco, CA 94103

Dear Commissioners:

On December 17, 2019, Supervisor Ronen introduced the following substitute legislation:

File No. 191260-2

Ordinance amending the Planning Code to establish 1) the Inner Balboa Street Neighborhood Commercial District (NCD) generally including the properties along Balboa Street between 2nd and 8th Avenues, 2) the Outer Balboa Street NCD generally including the properties along Balboa Street between 32nd and 39th Avenues, 3) the Bayview NCD generally including the properties along 3rd Street from Yosemite to Jerrold Avenues, 4) the Cortland Avenue NCD generally including the properties along Cortland Avenue between Bonview and Folsom Streets, 5) the Geary Boulevard NCD generally including the properties along Geary Boulevard between Masonic and 28th Avenues, 6) the Mission Bernal NCD generally including the properties along Mission Street between Cesar Chavez and Randall Streets, 7) the San Bruno Avenue NCD generally including the properties along San Bruno Avenue between Hale and Olmstead Streets, 8) the Cole Valley NCD generally including the properties along Cole Street from Frederick to Grattan Streets and some parcels north of Carl Street and south of Parnassus, 9) the Lakeside Village NCD generally including the properties along Ocean Avenue between Junipero Serra Boulevard to 19th Avenue. 10) the Lower Haight Street NCD generally including the properties along Haight Street between Webster and Steiner Streets, 11) the Lower Polk Street NCD generally including non-contiguous properties along Polk Street from Geary Boulevard to Golden Gate Avenue with frontage on Geary Boulevard, Golden Gate Avenue, and other side streets, and 12) the Inner Taraval NCD generally including the properties along Taraval Street

from 19th to Forest Side Avenues; amending the Zoning Map to include the new Neighborhood Commercial Districts; affirming the Planning Department's determination under the California Environmental Quality Act; making findings of consistency with the General Plan, and the eight priority policies of Planning Code, Section 101.1; and adopting findings of public necessity, convenience, and welfare under Planning Code, Section 302.

The proposed ordinance is being transmitted pursuant to Planning Code, Section 302(b), for public hearing and recommendation. The ordinance is pending before the Land Use and Transportation Committee and will be scheduled for hearing upon receipt of your response.

Angela Calvillo, Clerk of the Board

By: Erica Major, Assistant Clerk

Land Use and Transportation Committee

c: John Rahaim, Director of Planning
Dan Sider, Director of Executive Programs
Aaron Starr, Manager of Legislative Affairs
Adam Varat, Acting Director of Citywide Planning
Corey Teague, Zoning Administrator
Scott Sanchez, Acting Deputy Zoning Administrator
Lisa Gibson, Environmental Review Officer
Devyani Jain, Deputy Environmental Review Officer
Joy Navarrete, Environmental Planning
Don Lewis, Environmental Planning



City Hall
1 Dr. Carlton B. Goodlett Place, Room 244
San Francisco 94102-4689
Tel. No. 554-5184
Fax No. 554-5163
TDD/TTY No. 554-5227

December 17, 2019

Planning Commission Attn: Jonas Ionin 1650 Mission Street, Ste. 400 San Francisco, CA 94103

Dear Commissioners:

On December 10, 2019, Supervisor Ronen submitted the following proposed legislation:

File No. 191260

Ordinance amending the Planning Code to establish 1) the Inner Balboa Street Neighborhood Commercial District generally including the properties along Balboa Street between 2nd and 8th Avenues, 2) the Outer Balboa Street Neighborhood Commercial District generally including the properties along Balboa Street between 32nd and 39th Avenues, 3) the Bayview Neighborhood Commercial District generally including the properties along 3rd Street from Yosemite to Jerrold Avenues, 4) the Cortland Avenue Neighborhood Commercial District generally including the properties along Cortland Avenue between Bonview and Folsom Streets, 5) the Geary Boulevard Neighborhood Commercial District generally including the properties along Geary Boulevard between Masonic and 28th Avenues, 6) the Mission Bernal Neighborhood Commercial District generally including the properties along Mission Street between Cesar Chavez and Randall Streets, and 7) the San Bruno Avenue Neighborhood Commercial District generally including the properties along San Bruno Avenue between Hale and Olmstead Streets; amending the Zoning Map to include the new Neighborhood Commercial Districts; affirming the Planning Department's determination under the California Environmental Quality Act; making findings of consistency with the General Plan, and the eight priority policies of Planning Code, Section 101.1; and adopting findings of public necessity, convenience, and welfare under Planning Code, Section 302.

The proposed ordinance is being transmitted pursuant to Planning Code, Section 302(b), for public hearing and recommendation. The ordinance is pending before the Land Use and Transportation Committee and will be scheduled for hearing upon receipt of your response.

Angela Calvillo, Clerk of the Board

By: Erica Major, Assistant Clerk

Land Use and Transportation Committee

C: John Rahaim, Director
Scott Sanchez, Acting Deputy Zoning Administrator
Corey Teague, Zoning Administrator
Lisa Gibson, Environmental Review Officer
Devyani Jain, Deputy Environmental Review Officer
Adam Varat, Acting Director of Citywide Planning
Dan Sider, Director of Executive Programs
Aaron Starr, Manager of Legislative Affairs
Joy Navarrete, Environmental Planning
Don Lewis, Environmental Planning



City Hall
Dr. Carlton B. Goodlett Place, Room 244
San Francisco 94102-4689
Tel. No. 554-5184
Fax No. 554-5163
TDD/TTY No. 554-5227

December 17, 2019

File No. 191260

Lisa Gibson Environmental Review Officer Planning Department 1650 Mission Street, Ste. 400 San Francisco, CA 94103

Dear Ms. Gibson:

On December 10, 2019, Supervisor Ronen introduced the following proposed legislation:

File No. 191260

Ordinance amending the Planning Code to establish 1) the Inner Balboa Street Neighborhood Commercial District generally including the properties along Balboa Street between 2nd and 8th Avenues, 2) the Outer Balboa Street Neighborhood Commercial District generally including the properties along Balboa Street between 32nd and 39th Avenues, 3) the Bayview Neighborhood Commercial District generally including the properties along 3rd Street from Yosemite to Jerrold Avenues, 4) the Cortland Avenue Neighborhood Commercial District generally including the properties along Cortland Avenue between Bonview and Folsom Streets, 5) the Geary Boulevard Neighborhood Commercial District generally including the properties along Geary Boulevard between Masonic and 28th Avenues, 6) the Mission Bernal Neighborhood Commercial District generally including the properties along Mission Street between Cesar Chavez and Randall Streets, and 7) the San Bruno Avenue Neighborhood Commercial District generally including the properties along San Bruno Avenue between Hale and Olmstead Streets; amending the Zoning Map to include the new Neighborhood Commercial Districts; affirming the Planning Department's determination under the California Environmental Quality Act; making findings of consistency with the General Plan, and the eight priority policies of Planning Code, Section 101.1; and adopting findings of public necessity, convenience, and welfare under Planning Code, Section 302.

This legislation is being transmitted to you for environmental review.

Angela Calvillo, Clerk of the Board

By: Erica Major, Assistant Clerk

Land Use and Transportation Committee

Attachment

c: Joy Navarrete, Environmental Planning Don Lewis, Environmental Planning



City Hall
1 Dr. Carlton B. Goodlett Place, Room 244
San Francisco 94102-4689
Tel. No. 554-5184
Fax No. 554-5163
TDD/TTY No. 554-5227

NOTICE OF PUBLIC HEARING BOARD OF SUPERVISORS OF THE CITY AND COUNTY OF SAN FRANCISCO

LAND USE AND TRANSPORTATION COMMITTEE

NOTICE IS HEREBY GIVEN THAT the Land Use and Transportation Committee will hold a public hearing to consider the following proposal and said public hearing will be held as follows, at which time all interested parties may attend and be heard:

Date:

Monday, January 13, 2020

Time:

1:30 p.m.

Location:

Legislative Chamber, Room 250, located at City Hall 1 Dr. Carlton B. Goodlett Place, San Francisco, CA

Subjects:

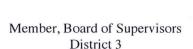
File No. 191260. Ordinance amending the Planning Code to establish 1) the Inner Balboa Street Neighborhood Commercial District (NCD) generally including the properties along Balboa Street between 2nd and 8th Avenues, 2) the Outer Balboa Street NCD generally including the properties along Balboa Street between 32nd and 39th Avenues, 3) the Bayview NCD generally including the properties along 3rd Street from Yosemite to Jerrold Avenues, 4) the Cortland Avenue NCD generally including the properties along Cortland Avenue between Bonview and Folsom Streets, 5) the Geary Boulevard NCD generally including the properties along Geary Boulevard between Masonic and 28th Avenues, 6) the Mission Bernal NCD generally including the properties along Mission Street between Cesar Chavez and Randall Streets, 7) the San Bruno Avenue NCD generally including the properties along San Bruno Avenue between Hale and Olmstead Streets, 8) the Cole Valley NCD generally including the properties along Cole Street from Frederick to Grattan Streets and some parcels north of Carl Street and south of Parnassus, 9) the Lakeside Village NCD generally including the properties along Ocean Avenue between Junipero Serra Boulevard to 19th Avenue, 10) the Lower Haight Street NCD generally including the properties along Haight Street between Webster and Steiner Streets, 11) the Lower Polk Street NCD generally including noncontiguous properties along Polk Street from Geary Boulevard to Golden Gate Avenue with frontage on Geary Boulevard, Golden Gate Avenue, and other side streets, and 12) the Inner Taraval NCD generally including the properties along Taraval Street from 19th to Forest Side Avenues; amending the Zoning Map to include the new Neighborhood Commercial Districts; affirming the Planning Department's determination under the California Environmental Quality Act; making findings of consistency with the General Plan, and the eight priority policies of Planning Code, Section 101.1; and adopting findings of public necessity, convenience, and welfare under Planning Code, Section 302.

Land Use and Transportation committee December 20, 2019
File No. 191260
Page 2

In accordance with Administrative Code, Section 67.7-1, persons who are unable to attend the hearing on this matter may submit written comments to the City prior to the time the hearing begins. These comments will be made part of the official public record in this matter, and shall be brought to the attention of the members of the Committee. Written comments should be addressed to Angela Calvillo, Clerk of the Board, City Hall, 1 Dr. Carlton B. Goodlett Place, Room 244, San Francisco, CA 94102. Information relating to this matter can be found in the Legislative Research Center at stigov.legistar.com/legislation. Meeting agenda information relating to this matter will be available for public review on Friday, January 10, 2020.

Angela Calvillo, Clerk of the Board

DATED/PUBLISHED/POSTED: January 3, 2020





City and County of San Francisco

BOARD OF SUPERVISO SAN FRANCISCO 2020 JAN -9 AM 9: 5:

AARON PESKIN 佩斯金 市參事

DATE:

January 6, 2020

TO:

Angela Calvillo

Clerk of the Board of Supervisors

FROM:

Supervisor Aaron Peskin, Chair, Land Use and Transportation Committee

RE:

Land Use and Transportation Committee

COMMITTEE REPORTS

Pursuant to Board Rule 4.20, as Chair of the Land Use and Transportation Committee, I have deemed the following matters are of an urgent nature and request they be considered by the full Board on Tuesday, January 14, 2020, as Committee Reports:



191260

Planning Code, Zoning Map - Establishing 12 Named Neighborhood Commercial Districts

Ordinance amending the Planning Code to establish 1) the Inner Balboa Street Neighborhood Commercial District (NCD) generally including the properties along Balboa Street between 2nd and 8th Avenues, 2) the Outer Balboa Street NCD generally including the properties along Balboa Street between 32nd and 39th Avenues, 3) the Bayview NCD generally including the properties along 3rd Street from Yosemite to Jerrold Avenues, 4) the Cortland Avenue NCD generally including the properties along Cortland Avenue between Bonview and Folsom Streets, 5) the Geary Boulevard NCD generally including the properties along Geary Boulevard between Masonic and 28th Avenues, 6) the Mission Bernal NCD generally including the properties along Mission Street between Cesar Chavez and Randall Streets, 7) the San Bruno Avenue NCD generally including the properties along San Bruno Avenue between Hale and Olmstead Streets, 8) the Cole Valley NCD generally including the properties along Cole Street from Frederick to Grattan Streets and some parcels north of Carl Street and south of Parnassus, 9) the Lakeside Village NCD generally including the properties along Ocean Avenue between Junipero Serra Boulevard to 19th Avenue, 10) the Lower Haight Street NCD generally including the properties along Haight Street between Webster and Steiner Streets, 11) the Lower Polk Street NCD generally including noncontiguous properties along Polk Street from Geary Boulevard to Golden Gate Avenue with frontage on Geary Boulevard, Golden Gate Avenue, and other side streets, and 12) the Inner Taraval NCD generally including the properties along Taraval Street from 19th to Forest Side Avenues; amending the Zoning Map to include the new Neighborhood Commercial Districts; affirming the Planning Department's determination under the California Environmental Quality Act; making findings of consistency with the General Plan, and the eight priority policies of Planning Code, Section 101.1; and adopting findings of public necessity, convenience, and welfare under Planning Code, Section 302.

COMMITTEE REPORT MEMORANDUM

Land Use and Transportation Committee

191179

Resolution of Intent to Vacate Streets - A Portion of Vallejo Street Rightof-Way and a Portion of Davis Street Right-of-Way - Teatro ZinZanni Project

Resolution declaring the intention of the Board of Supervisors to order the vacation of the Vallejo Street right-of-way generally bounded by Assessor's Parcel Block No. 0138, Lot No. 001, and Assessor's Parcel Block No. 0139, Lot No. 002, between Davis Street and The Embarcadero and a portion of the Davis Street right-of-way generally located between Broadway Street and The Embarcadero, as part of the improvements for the Teatro ZinZanni hotel, theater, and public park development project on Seawall Lots 323 and 324; and setting the hearing date for all persons interested in the proposed vacation of said public right-of-way.

These matters will be heard in the Land Use and Transportation Committee at a Regular Meeting on Monday, January 13, 2020, at 1:30 p.m.

For Clerk's Use Only

Introduction Form

By a Member of the Board of Supervisors or Mayor

2019 DEC 17 PM 4: 54 Time stamp or meeting date

I hereby submit the following item for introduction (select only one):	ting date
1. For reference to Committee. (An Ordinance, Resolution, Motion or Charter Amendment).	
2. Request for next printed agenda Without Reference to Committee.	
3. Request for hearing on a subject matter at Committee.	
4. Request for letter beginning:"Supervisor	inquiries"
5. City Attorney Request.	
6. Call File No. from Committee.	
7. Budget Analyst request (attached written motion).	
8. Substitute Legislation File No. 191260	
9. Reactivate File No.	
10. Topic submitted for Mayoral Appearance before the BOS on	
Please check the appropriate boxes. The proposed legislation should be forwarded to the following	
Small Business Commission	
Planning Commission Building Inspection Commission	
Note: For the Imperative Agenda (a resolution not on the printed agenda), use the Imperative F	orm.
Sponsor(s):	
Ronen; Fewer, Walton, Mar, Preston, Haney	
Subject: [Planning Code, Zoning Map - Establishing Twelve Named Neighborhood Commercial Districts]	
[1 fainting Code, Zoning wap - Establishing 1 weive Named Neighborhood Commercial Districts]	
	* **
The text is listed:	
See attached.	
Signature of Sponsoring Supervisor:	

Print Form

Introduction Form

By a Member of the Board of Supervisors or Mayor

I hereby submit the following item for introduction (select only one):

RECEIVED
BOARD OF SUPERVISORS
SAN FRANCISCO

2019DEC 10 PM 3: 24
or meeting date Ak

1. For reference to Committee. (An Ordinance, Resolution, Motion or Charter Amendment). 2. Request for next printed agenda Without Reference to Committee. 3. Request for hearing on a subject matter at Committee. 4. Request for letter beginning: "Supervisor inquiries" 5. City Attorney Request. 6. Call File No. from Committee. 7. Budget Analyst request (attached written motion). 8. Substitute Legislation File No. 9. Reactivate File No. 10. Topic submitted for Mayoral Appearance before the BOS on Please check the appropriate boxes. The proposed legislation should be forwarded to the following: Small Business Commission ☐ Youth Commission Ethics Commission Planning Commission Building Inspection Commission Note: For the Imperative Agenda (a resolution not on the printed agenda), use the Imperative Form. Sponsor(s): Ronen; Fewer, Walton Subject: [Planning Code, Zoning Map - Establishing Seven Named Neighborhood Commercial Districts]

The text is listed:

Ordinance amending the Planning Code to establish 1) the Inner Balboa Street Neighborhood Commercial District generally including the properties along Balboa Street between 2nd and 8th Avenues, 2) the Outer Balboa Street Neighborhood Commercial District generally including the properties along Balboa Street between 32nd and 39th Avenues, 3) the Bayview Neighborhood Commercial District generally including the properties along 3rd Street from Yosemite to Jerrold Avenues, 4) the Cortland Avenue Neighborhood Commercial District generally including the properties along Cortland Avenue between Bonview and Folsom Streets, 5) the Geary Boulevard Neighborhood Commercial District generally including the properties along Geary Boulevard between Masonic and 28th Avenues, 6) the Mission Bernal Neighborhood Commercial District generally including the properties along Mission Street between Cesar Chavez and Randall Streets, and 7) the San Bruno Avenue Neighborhood Commercial District generally including the properties along San Bruno Avenue between Hale and Olmstead Streets; amending the Zoning Map to include the new Neighborhood Commercial Districts; affirming the Planning Department's determination under the California Environmental Quality Act; making findings of consistency with the General Plan

and the eight priority policies of Planning Code, Section 101.1; and ac	dopting fundings of public necessity,	_
convenience, and welfare under Planning Code, Section 302.		
		_

Signature of Sponsoring Supervisor: Kono

For Clerk's Use Only